

IMPORTANT NOTICE:

The Government Printing Works will not be held responsible for any errors that might occur due to the submission of incomplete / incorrect / illegible copy.

NO FUTURE QUERIES WILL BE HANDLED IN CONNECTION WITH THE ABOVE.

Contents

		Page
		No.
Transport, Depa	artment of	
Cross Border	Road Transport Agency: Applications for Permits	
	Menlyn	3
Applications of	concerning Operating Licences	
	Goodwood	
	Johannesburg – GPGWR289	170
	Johannesburg – GPGWR290	
	Johannesburg – GPGWR294	234
	Johannesburg – GPGWR295	572
	Johannesburg – GPGWR296	
	Johannesburg – GPGWR297	
	Johannesburg – GPGWR300	713
	Johannesburg – NMBTSHW87	721
	Port Elizabeth — GGECWD265	798

CROSS-BORDER ROAD TRANSPORT AGENCY

APPLICATIONS FOR PERMITS

Particulars in respect of applications for permits as submitted to the Cross-Border Road Transport Agency, indicating, firstly, the reference number, and then-

- (i) the name of the applicant and the name of the applicant's representative, if applicable;
- (ii) the country of departure, destination and, where applicable, transit;
- (iii) the applicant's postal address or, in the case of a representative applying on behalf of the applicant, the representative's postal address;
- (iv) the number and type of vehicles, including the carrying capacity of each vehicle; and
- (v) a full route description

Particulars concerning any existing authorization of the applicant must be available for scrutiny at the offices of the Agency.

In terms of the regulation 3 of the Cross-Border Road Transport Regulations, 1998, if any interested party wants to object to an application being granted, he or she has to do so by putting the reasons therefor in writing and handing over five copies thereof personally, or by posting them by registered post, to the Regulatory Committee, and so handing over or posting one copy thereof to the applicant or his or her representative, within 21 days of the publication in the Gazette.

MENLYN

Address to which representations must be submitted:

The Chief Executive Officer, PO Box 560, Menlyn, 0063 and the respective applicant.

Full particulars in respect of each applicant are open to inspection at the Regulatory Committee, Glen Manor Office Block, Building No 3, Frikkie de Beer Street, Menlyn, Pretoria, 0063.

O.P. 889690(2) MOYO O I.N. 7601086263181(3) Regions: Republic of South Africa/Zimbabwe (4) C/O MOGALE CITY CROSS BORDER TRANSPORT P O BOX 9481 TOEKOMRUS 1739(5) **New Permit**(6) 2 x 16 passenger Micro bus(7) Taxi Passengers and their personal effects from Leratong Taxi Rank in Mogale City, into Market Street, into Luipaards Street, onto the R28, onto the N14, onto the N1 pass Pretoria, Polokwane, Makhado and Musina to the RSA/Zimbabwe Border at Beit Bridge Border Post, onto the A4, proceed and pass Bubi, Mwenezi, Ngundu, Masvingo, Chivu and Beatrice to Harare Taxi Rank. Return via the same route in reverse. Subject to the condition that on the forward journey passengers may be picked up from Leratong Taxi Rank in Mogale City and set down at Harare Taxi Rank, in Zimbabwe and that on the return journey passengers may be picked up from Harare Taxi Rank in Zimbabwe and set down at Leratong Taxi Rank in Mogale City. No intermediate passengers may be conveyed on the route.

O.P. 889791(2) KGARANE D I.N. 6307085961087(3) Regions: Republic of South Africa/Botswana (4) C/O MAHIKENG CENTRAL CROSS BORDER TAXI ASSOCIATION PO BOX 1944 MAHIKENG 2745(5) **New Permit**(6) 1 x 16 passenger Micro bus(7) Taxi passengers and their personal effects from Mahikeng Bus and Taxi Rank, into Hatchard Street, into Nelson Mandela Drive to the RSA/Botswana border at Ramatlabama border post, onto the Al pass Rakhuna, onto the Bl0 pass Phitsane, Dinatshane and Bethel to Good Hope Taxi Rank in Botswana. Return via the same route in reverse. Subject to the condition that on the forward journey passengers will be picked up from Mahikeng Bus and Taxi Rank and set down at Good Hope Taxi Rank in Botswana and that on the return journey passengers will be picked up from Good Hope Taxi Rank in Botswana and set down at Mahikeng Bus and Taxi Rank. No intermediate passengers may be conveyed on the route.

O.P. 889793(2) MOLEFE IM I.N. 6303206039085(3) Regions: Republic of South Africa/Botswana (4) C/O MAHIKENG CENTRAL CROSS BORDER TAXI ASSOCIATION PO BOX 1944 MAHIKENG 2745(5) **New Permit**(6) 1 x 16 passenger Micro bus(7) Taxi passengers and their personal effects from Mahikeng Bus and Taxi Rank, into Hatchard Street, into Nelson Mandela Drive to the RSA/Botswana border at Ramatlabama border post, onto the A1 pass Rakhuna, onto the B10 pass Phitsane, Dinatshane and Bethel to Good Hope Taxi Rank in Botswana. Return via the same route in reverse. Subject to the condition that on the forward journey passengers will be picked up from Mahikeng Bus and Taxi Rank and set down at Good Hope Taxi Rank in Botswana and that on the return journey passengers will be picked up from Good Hope Taxi Rank in Botswana and set down at Mahikeng Bus and Taxi Rank. No intermediate passengers may be conveyed on the route.

O.P. 889800(2) MUNTSWU KA I.N. 7208286333085(3) Regions: Republic of South Africa/Zimbabwe (4) C/O BEITBRIDGE TAXI ASSOCIATION PO BOX 1138 MUSINA 0900(5) **New Permit**(6) 1 x 16 passenger Micro bus(7) Taxi passengers and their personal effects from Musina Taxi Rank, onto the N1 North to the RSA/Zimbabwe border at Beit Bridge border post, left into an unnamed road to Dulubadzimu Bus and Taxi Rank. Return via the same route in reverse. Subject to the condition that on the forward journey passengers will only be picked up from Musina Taxi Rank in Musina and set down at Dulubadzimu Bus and Taxi Rank in Zimbabwe and that on the return journey passengers will only be picked up from Autor to the return journey passengers will only be picked up from the return journey passengers will only be not that and the forward that on the return journey passengers will only be picked up from bulubadzimu Bus and Taxi Rank in Zimbabwe and set down at Musina Taxi Rank in Simbabwe and that on the return journey passengers will only be picked up from Dulubadzimu Bus and Taxi Rank in Zimbabwe and set down at Musina Taxi Rank in Musina. No intermediate passengers may be conveyed on the route.

O.P. 889915(2) 2J TRANSPORT AND PROJECTS PTY LTD I.N. 201533875307 Regions: Republic of South Africa/Zimbabwe (4) C/O BEITBRIDGE TAXI ASSOCIATION PO BOX 1138 MUSINA 0900(5) **New Permit**(6) 1 x 23 passenger Midi-Bus(7) Taxi passengers and their personal effects from Musina Taxi Rank onto the N1 North to the RSA/Zimbabwe border at Beit Bridge border post, left into an unnamed road to Dulubadzimu Bus and Taxi Rank. Return via the same route in reverse. Subject to the condition that on the forward journey passengers will only be picked up from Musina Taxi Rank in Musina and set down at Dulubadzimu Bus and Taxi Rank in Zimbabwe and that on the return journey passengers will only be picked up from Ausina Taxi Rank in Taxi Rank in Musina Rank in Musina Taxi Rank in Musina Taxi Rank in Musina Rank in Musina Rank in Musina Taxi Rank in Musina Rank In

O.P. 890238(2) SIBIYA J S I.N. 6807045468081(3) Regions: Republic of South Africa/Zimbabwe (4) C/O TSHWANE CROSS-BORDER TAXI ASSOCIATION PO BOX 576 DENNEBOOM 0160(5) **New Permit**(6) 1 x 16 passenger Micro bus(7) Taxi Passengers and their personal effects from 7TH avenue Barber Street in Marabastad, into Boom Street, into Voortrekker Road, pass Gezina, into Fred Nicholson Street, into Michael Brink Street, into Stormvoël Road, onto the N1 pass Hammanskraal, Modimolle, Mookgophong and Polokwane, onto the N1 pass Makhado and Musina to the RSA/Zimbabwe Border at Beit Bridge Border Post, onto the A4, proceed and pass Bubi to Ngundu, turn right onto the A10, pass Triangle, Chiredzi, proceed and turn right onto the A16 to Chipinge Taxi Rank in Zimbabwe. Return via the same route in reverse. Subject to the condition that on the forward journey passengers may be picked up only from 7TH avenue Barber Street in Marabastad Taxi Rank in Pretoria and set down at Chipinge Taxi Rank in Zimbabwe and that on the return journey passengers may be picked up only from find that on the return journey passengers may be picked up only from Rank in Zimbabwe and set down at 7TH avenue Barber Street in Marabastad Taxi Rank in Marabastad Taxi Rank in Pretoria. No intermediate passengers may be conveyed on the route.

O.P. 890239(2) SIBIYA J S I.N. 6807045468081(3) Regions: Republic of South Africa/Mozambique (4) C/O IVORY PARK TAXI ASSOCIATION P O BOX 4693 HALFWAY HOUSE 1685(5) New Permit(6) 1 x 16 passenger Micro bus(7) Taxi Passengers and their personal effects from Kopanong Taxi Rank, Market Street in Ivory Park, into Umnotho Crescent, into Kilomero Street, into Semo Molelo Drive, onto the R25 pass Babsfontein, onto the R50, onto the N12, onto the N4 at Witbank pass Middelburg, Belfast, Machadodorp, Waterval Boven, Ngodwana, Nelspruit, Kaapmuiden, Malelane and Komatipoort to the RSA/Mozambique border at Lebombo/Ressano Garcia border post, onto the EN4 pass Moamba Tollgate and Matola Tollgate, Maputo onto the EN1 pass Macia, Xai-Xai, Inharrime, Maxixe, Massinga to Beira Taxi Rank. Return via the same route in reverse. Subject to the condition that on the forward journey passengers may only be picked up from Ivory Park Taxi Rank and set down at Beira Taxi Rank in Mozambique and that on the return journey passengers may be picked up only from Beira Taxi Rank in Mozambique and set down at Ivory Park Taxi Rank. No intermediate passengers may be conveyed on the route.

O.P. 890580(2) BUSCOR (PTY) LTD I.N. 200001887807 (3) Regions: Republic of South Africa -Tourism (4) PO BOX 14400 LYTTELTON 0140(5) New Permit(6) 2 x 55 passenger BUS LUXURY (Above 30 Passengers) (7) SOUTH AFRICA-SWAZILAND: Tourists and their personal effects from points within South Africa to points within Swaziland through the RSA/Swaziland border at (see list below); and/or tourists from points within Swaziland to points within South Africa through the Swaziland/RSA border at (see border post list below): South Africa/Swaziland: Mananga Border Gate; Jeppe's Reef/Matsamo; Josefsdal/Bulembu; Oshoek/Ngwenya; Waverley/Lunatsi; Nerston/Sandlane; Houtkop; Bothashoop/Gege; Onverwacht/Salitje; Mahamba; Emahlathini/Sicunusa; Golela/Lavumisa. SWAZILAND - MOZAMBIQUE: Tourists and their personal effects from points within Swaziland to points within Mozambique through the Swaziland/Mozambique border at border post (see list below); and/or tourists and their personal effects from points within Mozambique to points within Swaziland through the Mozambique/Swaziland border at (see border post list below): Swaziland/Mozambique: Lomahasha/Namaacha; Mhlumeni/Goba Fronteira. MOZAMBIQUE-MALAWI: Tourists and their personal effects from points within Mozambique to points within Malawi through the Mozambique/Malawi border at (see border post list below); and/or tourists and their personal effects from points within Malawi to points within Mozambique through the Malawi/Mozambique border at (see border post list below): Mozambique/Malawi: Ulongwe/Dedza; Zobue/Mwanza; Milange/Mulanje; Mandimba/Chiponde. MOZAMBIQUE-ZIMBABWE: Tourists and their personal effects from points within Mozambique to points within Zimbabwe through the Mozambique/Zimbabwe border at (see border post list below); and/or tourists and their personal effects from points within Zimbabwe to points within Mozambique through the Mozambique/Zimbabwe border at: (see border post list below): Mozambique/Zimbabwe: Chicualacuala/Sango; Espungabera/Mount Selinda; Machipanda/Forbes-Mutare; Rotanda/Cashel; Cochemane/Nyamapanda; Mukumbura/Mukumbura; Zomba/Kanyemba. SOUTH AFRICA-MOZAMBIQUE: Tourists and their personal effects from points within South Africa to points within Mozambique through the RSA/Mozambique border at (see border post list below); and/or tourists and their personal effects from points within Mozambique to points within South Africa through the Mozambique/RSA border at (see border post list below): South Africa/Mozambique: Lebombo/Ressano Garcia; Kosi Bay (Tourist use only); Giriyondo (Tourist use only); Pafuri (Tourist use only). SOUTH AFRICA-ZIMBABWE: Tourists and their personal effects from points within South Africa points within Zimbabwe through the RSA/Zimbabwe border at (see border post list below); and/or tourists and their personal effects from points within Zimbabwe to points within South Africa through the Zimbabwe/RSA border at (see border post list below): South Africa/Zimbabwe: Beit Bridge/Beit Bridge. ZIMBABWE-ZAMBIA: Tourists and their personal effects from points within Zimbabwe to points within Zambia through the Zimbabwe/Zambia border at (see border post list below); and/or tourists and their personal effects from points within Zambia to points within Zimbabwe through the Zambia/Zimbabwe border at (see border post list below): Zimbabwe/Zambia: Victoria Falls/Livingstone; Kariba; Chirundu. ZAMBIA-MALAWI: Tourists and their personal effects from points within Zambia to points within Malawi through the Zambia/Malawi border at (see border post list below); and/or tourists and their personal effects from points within Malawi to points within Zambia through the Malawi/Zambia border at (see border post list below): Zambia/Malawi: Chipata/Mchinji: Chitipa/Nyika Plateau. ZIMBABWE-BOTSWANA: Tourists and their personal effects from points within Zimbabwe to points within Botswana through the Zimbabwe/Botswana border at (see border post list below); and/or tourists and their personal effects from points within Botswana to points within Zimbabwe through the Botswana/Zimbabwe border at (see border post list below): Zimbabwe/Botswana: Kazungula/Kazungula Road; Pandamatenga; Plumtree/Ramokawebana. **SOUTH** AFRICA-BOTSWANA: Tourists and their personal effects from points within South Africa to points within Botswana through the RSA/Botswana border at (see border post list below); and/or tourists and their personal effects from points within Botswana to points within South Africa through the Botswana/RSA border at (see border post list below): South Africa/Botswana: Boshoek; Bray; Derdepoort/Sikwane; Gemsbok; Groblersbrug/Martin's Drift; Kopfontein/Tlokweng; Makgobistad; McCarthysrust; Middelputs; Makopong; Platjan/Baine's Drift; Pontdrift/Mashatu; Ramatlabama; Skilpadshek/Pioneer Gate; Stockpoort/Parr's Halt; Swartkoppiesfontein/Ramotswa; Zanzibar. BOTSWANA-ZAMBIA: Tourists and their personal effects from points within Botswana to points within Zambia through the Botswana/Zambia border at (see border post list below); and/or tourists and their personal effects from points within Zambia to points within Botswana through the Zambia/Botswana border at (see border post list below): Botswana/ Zambia: Kazungula Ferry/Kazungula Ferry; Ferry/Kazungula Ferry. **BOTSWANA-NAMIBIA**: Tourists and their personal effects from points within Botswana to points within Namibia through the Botswana/Namibia border at (see border post list below); and/or tourists and their personal effects from points within

Namibia to points within Botswana through the Namibia/Botswana border at (see border post list below): Botswana/Namibia: Ngoma Bridge/Ngoma; Shakawe/Muhembo; Buitepos/Mamuno. NAMIBIA-ZAMBIA: Tourists and their personal effects from points within Namibia to points within Zambia through the Namibia/Zambia border at (see border post list below); and/or tourists and their personal effects from points within Zambia to points within Namibia through the Zambia/Namibia border at (see border post list below): Namibia/Zambia: Katima Mulilo/Sesheke. SOUTH AFRICA-NAMIBIA: Tourists and their personal effects from points within South Africa to points within Namibia through the RSA/Namibia border at: (see border post list below); and/or tourists and their personal effects from points within Namibia to points within South Africa through the Namibia/RSA border at (see border post list below): South Africa/Namibia: Klein Menasse/Rietfontein; Nakop/Ariamsvlei; Noenieput; Onseepkans/Velloorsdrift; Vioolsdrift/Noordoewer; Mata-Mata (Tourist use only); Welverdiend; Sendelingsdrif (Tourist use only). SOUTH AFRICA-LESOTHO: Tourists and their personal effects from points within South Africa to points within Lesotho through the RSA/Lesotho border at: (see border post list below); and/or tourists and their personal effects from points within Lesotho to points within South Africa through the Lesotho/RSA border at (see border post list below): South Africa/Lesotho: Caledonspoort; Ficksburg Bridge/Maputsoe; Makhaleen Bridge; Maseru Bridge; Monantsa's Pass; Ongeluksnek; Peka Bridge; Qacha's Nek; Ramatseliso's Gate; Sani Pass; Sepapu's Gate; Bushman's Nek/Nkonkoana; Tele Bridge; Van Rooyen's Gate/Mafeteng. General Condition: Any tour conducted in terms of this permit and route description must start and/or end within the Republic of South Africa.

O.P. 890581(2) BUSCOR (PTY) LTD I.N. 200001887807 (3) Regions: Republic of South Africa -Tourism (4) PO BOX 14400 LYTTELTON 0140(5) **New Permit**(6) 2 x 34 passenger BUS LUXURY (Above 30 Passengers)(7) SOUTH AFRICA-SWAZILAND: Tourists and their personal effects from points within South Africa to points within Swaziland through the RSA/Swaziland border at (see list below); and/or tourists from points within Swaziland to points within South Africa through the Swaziland/RSA border at (see border post list below): South Africa/Swaziland: Mananga Border Gate; Jeppe's Reef/Matsamo; Josefsdal/Bulembu; Oshoek/Ngwenya; Waverley/Lunatsi; Nerston/Sandlane; Houtkop; Bothashoop/Gege; Onverwacht/Salitje; Mahamba; Emahlathini/Sicunusa; Golela/Lavumisa. SWAZILAND - MOZAMBIQUE: Tourists and their personal effects from points within Swaziland to points within Mozambique through the Swaziland/Mozambique border at border post (see list below); and/or tourists and their personal effects from points within Mozambique to points within Swaziland through the Mozambique/Swaziland border at (see border post list below): Swaziland/Mozambique: Lomahasha/Namaacha; Mhlumeni/Goba Fronteira. MOZAMBIQUE-MALAWI: Tourists and their personal effects from points within Mozambique to points within Malawi through the Mozambique/Malawi border at (see border post list below); and/or tourists and their personal effects from points within Malawi to points within Mozambique through the Malawi/Mozambique border at (see border post list below): Mozambique/Malawi: Ulongwe/Dedza; Zobue/Mwanza; Milange/Mulanje; Mandimba/Chiponde. MOZAMBIQUE-ZIMBABWE: Tourists and their personal effects from points within Mozambique to points within Zimbabwe through the Mozambique/Zimbabwe border at (see border post list below); and/or tourists and their personal effects from points within Zimbabwe to points within Mozambique through the Mozambique/Zimbabwe border at: (see border post list below): Mozambique/Zimbabwe: Chicualacuala/Sango; Espungabera/Mount Selinda; Machipanda/Forbes-Mutare; Rotanda/Cashel; Cochemane/Nyamapanda; Mukumbura/Mukumbura; Zomba/Kanyemba. SOUTH AFRICA-MOZAMBIQUE: Tourists and their personal effects from points within South Africa to points within Mozambique through the RSA/Mozambique border at (see border post list below); and/or tourists and their personal effects from points within Mozambique to points within South Africa through the Mozambique/RSA border at (see border post list below): South Africa/Mozambique: Lebombo/Ressano Garcia; Kosi Bay (Tourist use only); Giriyondo (Tourist use only); Pafuri (Tourist use only). SOUTH AFRICA-ZIMBABWE: Tourists and their personal effects from points within South Africa to points within Zimbabwe through the RSA/Zimbabwe border at (see border post list below); and/or tourists and their personal effects from points within Zimbabwe to points within South Africa through the Zimbabwe/RSA border at (see border post list below): South Africa/Zimbabwe: Beit Bridge/Beit Bridge. **ZIMBABWE-ZAMBIA:** Tourists and their personal effects from points within Zimbabwe to points within Zambia through the Zimbabwe/Zambia border at (see border post list below); and/or tourists and their personal effects from points within Zambia to points within Zimbabwe through the Zambia/Zimbabwe border at (see border post list below): Zimbabwe/Zambia: Victoria Falls/Livingstone; Kariba; Chirundu. ZAMBIA-MALAWI: Tourists and their personal effects from points within Zambia to points within Malawi through the Zambia/Malawi border at (see border post list below); and/or tourists and their personal effects from points within Malawi to points within Zambia through the Malawi/Zambia border at (see border post list below): Zambia/Malawi: Chipata/Mchinji: Chitipa/Nyika Plateau. ZIMBABWE-BOTSWANA: Tourists and their personal effects from points within Zimbabwe to points within Botswana through the Zimbabwe/Botswana border at (see border post list below); and/or tourists and their personal effects from points within Botswana to points within Zimbabwe through the Botswana/Zimbabwe border at (see border post list below): Zimbabwe/Botswana: Kazungula/Kazungula Road; Pandamatenga; Plumtree/Ramokawebana. SOUTH AFRICA-BOTSWANA: Tourists and their personal effects from points within South Africa to points within Botswana through the RSA/Botswana border at (see border post list below); and/or tourists and their personal effects from points within Botswana to points within South Africa through the Botswana/RSA border at (see border post list below): South Africa/Botswana: Boshoek; Bray; Derdepoort/Sikwane; Gemsbok; Groblersbrug/Martin's Drift; Kopfontein/Tlokweng; Makgobistad;

McCarthysrust; Middelputs; Makopong; Platjan/Baine's Drift; Pontdrift/Mashatu; Ramatlabama; Skilpadshek/Pioneer Gate; Stockpoort/Parr's Halt; Swartkoppiesfontein/Ramotswa; Zanzibar. BOTSWANA-ZAMBIA: Tourists and their personal effects from points within Botswana to points within Zambia through the Botswana/Zambia border at (see border post list below); and/or tourists and their personal effects from points within Zambia to points within Botswana through the Zambia/Botswana border at (see border post list below): Botswana/ Zambia: Kazungula Zambia/Botswana border at (see border post list below): Botswana/ Zambia: Kazungula Ferry/Kazungula Ferry; Ferry/Kazungula Ferry. **BOTSWANA-NAMIBIA**: Tourists and their personal effects from points within Botswana to points within Namibia through the Botswana/Namibia border at (see border post list below); and/or tourists and their personal effects from points within Namibia to points within Botswana through the Namibia/Botswana border at (see border post list below): Botswana/Namibia: Ngoma Bridge/Ngoma; Shakawe/Muhembo; Buitepos/Mamuno. NAMIBIA-ZAMBIA: Tourists and their personal effects from points within Namibia to points within Zambia through the Namibia/Zambia border at (see border post list below); and/or tourists and their personal effects from points within Zambia to points within Namibia through the Zambia/Namibia border at (see border post list below): Namibia/Zambia: Katima Mulilo/Sesheke. SOUTH AFRICA-NAMIBIA: Tourists and their personal effects from points within South Africa to points within Namibia through the RSA/Namibia border at: (see border post list below); and/or tourists and their personal effects from points within Namibia to points within South Africa through the Namibia/RSA border at (see border post list below): South Africa/Namibia: Klein Menasse/Rietfontein; Nakop/Ariamsvlei; Noenieput; Onseepkans/Velloorsdrift; Vioolsdrift/Noordoewer; Mata-Mata (Tourist use only); Welverdiend; Sendelingsdrif (Tourist use only). SOUTH AFRICA-LESOTHO: Tourists and their personal effects from points within South Africa to points within Lesotho through the RSA/Lesotho border at: (see border post list below); and/or tourists and their personal effects from points within Lesotho to points within South Africa through the Lesotho/RSA border at (see border post list below): South Africa/Lesotho: Caledonspoort; Ficksburg Bridge/Maputsoe; Makhaleen Bridge; Maseru Bridge; Monantsa's Pass; Ongeluksnek; Peka Bridge; Qacha's Nek; Ramatseliso's Gate; Sani Pass; Sepapu's Gate; Bushman's Nek/Nkonkoana; Tele Bridge; Van Rooyen's Gate/Mafeteng. General Condition: Any tour conducted in terms of this permit and route description must start and/or end within the Republic of South Africa.

O.P. 890794(2) ANNEAL INVESTMENTS (PTY) LTD I.N. 200301630607(3) Regions: Republic of South Africa - Tourism (4) PO BOX 282 HALFWAY HOUSE 1685(5) New Permit(6) 2 x 36 passenger BUS LUXURY (Above 30 Passengers) (7) SOUTH AFRICA-SWAZILAND: Tourists and their personal effects from points within South Africa to points within Swaziland through the RSA/Swaziland border at (see list below); and/or tourists from points within Swaziland to points within South Africa through the Swaziland/RSA border at (see border post list below): South Africa/Swaziland: Mananga Border Gate; Jeppe's Reef/Matsamo; Josefsdal/Bulembu; Oshoek/Ngwenya; Waverley/Lunatsi; Nerston/Sandlane; Houtkop; Bothashoop/Gege; Onverwacht/Salitje; Mahamba; Emahlathini/Sicunusa; Golela/Lavumisa. SWAZILAND - MOZAMBIQUE: Tourists and their personal effects from points within Swaziland to points within Mozambique through the Swaziland/Mozambique border at border post (see list below); and/or tourists and their personal effects from points within Mozambique to points within Swaziland through the Mozambique/Swaziland border at (see border post list below): Swaziland/Mozambique: Lomahasha/Namaacha; Mhlumeni/Goba Fronteira. MOZAMBIQUE-MALAWI: Tourists and their personal effects from points within Mozambique to points within Malawi through the Mozambique/Malawi border at (see border post list below); and/or tourists and their personal border at (see border post list below): Mozambique/Malawi: Ulongwe/Dedza; Zobue/Mwanza; Milange/Mulanje; Mandimba/Chiponde. MOZAMBIQUE-ZIMBABWE: Tourists and their personal effects from points within Mozambique to points within Zimbabwe through the Mozambique/Zimbabwe border at (see border post list below); and/or tourists and their personal effects from points within Zimbabwe to points within Mozambique through the Mozambique/Zimbabwe border at: (see border post list below): Mozambique/Zimbabwe: Chicualacuala/Sango; Espungabera/Mount Selinda; Machipanda/Forbes-Mutare; Rotanda/Cashel; Cochemane/Nyamapanda; Mukumbura/Mukumbura; Zomba/Kanyemba. SOUTH AFRICA-MOZAMBIQUE: Tourists and their personal effects from points within South Africa to points within Mozambique through the RSA/Mozambique border at (see border post list below); and/or tourists and their personal effects from points within Mozambique to points within South Africa through the Mozambique/RSA border at (see border post list below): South Africa/Mozambique: Lebombo/Ressano Garcia; Kosi Bay (Tourist use only); Giriyondo (Tourist use only); Pafuri (Tourist use only). SOUTH AFRICA-ZIMBABWE: Tourists and their personal effects from points within South Africa to points within Zimbabwe through the RSA/Zimbabwe border at (see border post list below); and/or tourists and their personal effects from points within Zimbabwe to points within South Africa through the Zimbabwe/RSA border at (see border post list below): South Africa/Zimbabwe: Beit Bridge/Beit Bridge. ZIMBABWE-ZAMBIA: Tourists and their personal effects from points within Zimbabwe to points within Zambia through the Zimbabwe/Zambia border at (see border post list below); and/or tourists and their personal effects from points within Zambia to points within Zimbabwe through the Zambia/Zimbabwe border at (see border post list below): Zimbabwe/Zambia: Victoria Falls/Livingstone; Kariba; Chirundu. ZAMBIA-MALAWI: Tourists and their personal effects from points within Zambia to points within Malawi through the Zambia/Malawi border at (see border post list below); and/or tourists and their personal effects from points within Malawi to points within Zambia through the Malawi/Zambia border at (see border post list below): Zambia/Malawi: Chipata/Mchinji: Chitipa/Nyika Plateau. ZIMBABWE-BOTSWANA: Tourists and their personal effects

from points within Zimbabwe to points within Botswana through the Zimbabwe/Botswana border at (see border post list below); and/or tourists and their personal effects from points within Botswana to points within Zimbabwe through the Botswana/Zimbabwe border at (see border post list below): Zimbabwe/Botswana: Kazungula/Kazungula Road; Pandamatenga; Plumtree/Ramokawebana. SOUTH AFRICA-BOTSWANA: Tourists and their personal effects from points within South Africa to points within Botswana through the RSA/Botswana border at (see border post list below); and/or tourists and their personal effects from points within Botswana to points within South Africa through the Botswana/RSA border at (see border post list below): South Africa/Botswana: Boshoek; Bray; Derdepoort/Sikwane; Gemsbok; Groblersbrug/Martin's Drift; Kopfontein/Tlokweng; Makgobistad; McCarthysrust; Middelputs; Makopong; Platjan/Baine's Drift; Pontdrift/Mashatu; Ramatlabama; Skilpadshek/Pioneer Gate; Stockpoort/Parr's Halt; Swartkoppiesfontein/Ramotswa; Zanzibar. BOTSWANA-ZAMBIA: Tourists and their personal effects from points within Botswana to points within Zambia through the Botswana/Zambia border at (see border post list below); and/or tourists and their personal effects from points within Zambia to points within Botswana through the Zambia/Botswana border at (see border post list below): Botswana/ Zambia: Kazungula Ferry/Kazungula Ferry. BOTSWANA-NAMIBIA: Tourists and their personal effects from points within Botswana to points within Namibia through the Botswana/Namibia border at (see border post list below); and/or tourists and their personal effects from points within Namibia to points within Botswana through the Namibia/Botswana border at (see border post list below): Botswana/Namibia: Ngoma Bridge/Ngoma; Shakawe/Muhembo; Buitepos/Mamuno. NAMIBIA-ZAMBIA: Tourists and their personal effects from points within Namibia to points within Zambia through the Namibia/Zambia border at (see border post list below); and/or tourists and their personal effects from points within Zambia to points within Namibia through the Zambia/Namibia border at (see border post list below): Namibia/Zambia: Katima Mulilo/Sesheke. SOUTH AFRICA-NAMIBIA: Tourists and their personal effects from points within South Africa to points within Namibia through the RSA/Namibia border at: (see border post list below); and/or tourists and their personal effects from points within Namibia to points within South Africa through the Namibia/RSA border at (see border post list below): South Africa/Namibia: Klein Menasse/Rietfontein; Nakop/Ariamsvlei; Noenieput; Onseepkans/Velloorsdrift; Vioolsdrift/Noordoewer; Mata-Mata (Tourist use only); Welverdiend; Sendelingsdrif (Tourist use only). SOUTH AFRICA-LESOTHO: Tourists and their personal effects from points within South Africa to points within Lesotho through the RSA/Lesotho border at: (see border post list below); and/or tourists and their personal effects from points within Lesotho to points within South Africa through the Lesotho/RSA border at (see border post list below): South Africa/Lesotho: Caledonspoort; Ficksburg Bridge/Maputsoe; Makhaleen Bridge; Maseru Bridge; Monantsa's Pass; Ongeluksnek; Peka Bridge; Qacha's Nek; Ramatseliso's Gate; Sani Pass; Sepapu's Gate; Bushman's Nek/Nkonkoana; Tele Bridge; Van Rooyen's Gate/Mafeteng. General Condition: Any tour conducted in terms of this permit and route description must start and/or end within the Republic of South Africa.

O.P. 890825(2) JENMAN AFRICAN SAFARI'S (PTY) LTD I.N. 201403702107(3) Regions: Republic of South Africa - Tourism (4) P O BOX 36146 GLOSSDERRY CAPE TOWN 7708(5) New Permit(6) 1 x 15 passenger Micro bus(7) SOUTH AFRICA-SWAZILAND: Tourists and their personal effects from points within South Africa to points within Swaziland through the RSA/Swaziland border at (see list below); and/or tourists from points within Swaziland to points within South Africa through the Swaziland/RSA border at (see border post list below): South Africa/Swaziland: Mananga Border Gate; Jeppe's Reef/Matsamo; Josefsdal/Bulembu; Oshoek/Ngwenya; Waverley/Lunatsi; Nerston/Sandlane; Houtkop; Bothashoop/Gege; Onverwacht/Salitje; Mahamba; Emahlathini/Sicunusa; Golela/Lavumisa. SWAZILAND - MOZAMBIQUE: Tourists and their personal effects from points within Swaziland to points within Mozambigue through the Swaziland/Mozambigue border at border post (see list below); and/or tourists and their personal effects from points within Mozambique to points within Swaziland through the Mozambique/Swaziland border at (see border post list below): Swaziland/Mozambique: Lomahasha/Namaacha; Mhlumeni/Goba Fronteira. MOZAMBIQUE-MALAWI: Tourists and their personal effects from points within Mozambique to points within Malawi through the Mozambique/Malawi border at (see border post list below); and/or tourists and their personal effects from points within Malawi to points within Mozambique through the Malawi/Mozambique border at (see border post list below): Mozambique/Malawi: Ulongwe/Dedza; Zobue/Mwanza; Milange/Mulanje; Mandimba/Chiponde. MOZAMBIQUE-ZIMBABWE: Tourists and their personal effects from points within Mozambique to points within Zimbabwe through the Mozambique/Zimbabwe border at (see border post list below); and/or tourists and their personal effects from points within Zimbabwe to points within Mozambique through the Mozambique/Zimbabwe border at: (see border post list below): Mozambique/Zimbabwe: Chicualacuala/Sango; Espungabera/Mount Selinda; Machipanda/Forbes-Mutare; Rotanda/Cashel; Cochemane/Nyamapanda; Mukumbura/Mukumbura; Zomba/Kanyemba. SOUTH AFRICA-MOZAMBIQUE: Tourists and their personal effects from points within South Africa to points within Mozambique through the RSA/Mozambique border at (see border post list below); and/or tourists and their personal effects from points within Mozambique to points within South Africa through the Mozambique/RSA border at (see border post list below): South Africa/Mozambique: Lebombo/Ressano Garcia; Kosi Bay (Tourist use only); Giriyondo (Tourist use only); Pafuri (Tourist use only). SOUTH AFRICA-ZIMBABWE: Tourists and their personal effects from points within South Africa to points within Zimbabwe through the RSA/Zimbabwe border at (see border post list below); and/or tourists and their personal effects from points within Zimbabwe to points within South Africa through the Zimbabwe/RSA border at (see border post list below): South Africa/Zimbabwe: Beit

Bridge/Beit Bridge. **ZIMBABWE-ZAMBIA:** Tourists and their personal effects from points within Zimbabwe to points within Zambia through the Zimbabwe/Zambia border at (see border post list below); and/or tourists and their personal effects from points within Zambia to points within Zimbabwe through the Zambia/Zimbabwe border at (see border post list below): Zimbabwe/Zambia: Victoria Falls/Livingstone; Kariba; Chirundu. ZAMBIA-MALAWI: Tourists and their personal effects from points within Zambia to points within Malawi through the Zambia/Malawi border at (see border post list below); and/or tourists and their personal effects from points within Malawi to points within Zambia through the Malawi/Zambia border at (see border post list below): Zambia/Malawi: Chipata/Mchinji: Chitipa/Nyika Plateau. ZIMBABWE-BOTSWANA: Tourists and their personal effects from points within Zimbabwe to points within Botswana through the Zimbabwe/Botswana border at (see border post list below); and/or tourists and their personal effects from points within Botswana to points within Zimbabwe through the Botswana/Zimbabwe border at (see border post list below): Zimbabwe/Botswana: Kazungula/Kazungula Road; Pandamatenga; Plumtree/Ramokawebana. SOUTH AFRICA-BOTSWANA: Tourists and their personal effects from points within South Africa to points within Botswana through the RSA/Botswana border at (see border post list below); and/or tourists and their personal effects from points within Botswana to points within South Africa through the Botswana/RSA border at (see border post list below): South Africa/Botswana: Boshoek; Bray; Derdepoort/Sikwane; Gemsbok; Groblersbrug/Martin's Drift; Kopfontein/Tlokweng; Makgobistad; McCarthysrust; Middelputs; Makopong; Platjan/Baine's Drift; Pontdrift/Mashatu; Ramatlabama; Skilpadshek/Pioneer Gate; Stockpoort/Parr's Halt; Swartkoppiesfontein/Ramotswa; Zanzibar. BOTSWANA-ZAMBIA: Tourists and their personal effects from points within Botswana to points within Zambia through the Botswana/Zambia border at (see border post list below); and/or tourists and Their personal effects from points within Zambia to points within Botswana through the Zambia/Botswana border at (see border post list below): Botswana/ Zambia: Kazungula Ferry/Kazungula Ferry; Ferry/Kazungula Ferry. BOTSWANA-NAMIBIA: Tourists and their personal effects from points within Botswana to points within Namibia through the Botswana/Namibia border at (see border post list below); and/or tourists and their personal effects from points within Namibia to points within Botswana through the Namibia/Botswana border at (see border post list below): Botswana/Namibia: Ngoma Bridge/Ngoma; Shakawe/Muhembo; Buitepos/Mamuno. **NAMIBIA-ZAMBIA**: Tourists and their personal effects from points within Namibia to points within Zambia through the Namibia/Zambia border at (see border post list below); and/or tourists and their personal effects from points within Zambia to points within Namibia through the Zambia/Namibia border at (see border post list below): Namibia/Zambia: Katima Mulilo/Sesheke. SOUTH AFRICA-NAMIBIA: Tourists and their personal effects from points within South Africa to points within Namibia through the RSA/Namibia border at: (see border post list below); and/or tourists and their personal effects from points within Namibia to points within South Africa through the Namibia/RSA border at (see border post list below): South Africa/Namibia: Klein Menasse/Rietfontein; Nakop/Ariamsvlei; Noenieput; Onseepkans/Velloorsdrift; Vioolsdrift/Noordoewer; Mata-Mata (Tourist use only); Welverdiend; Sendelingsdrif (Tourist use only). SOUTH AFRICA-LESOTHO: Tourists and their personal effects from points within South Africa to points within Lesotho through the RSA/Lesotho border at: (see border post list below); and/or tourists and their personal effects from points within Lesotho to points within South Africa through the Lesotho/RSA border at (see border post list below): South Africa/Lesotho: Caledonspoort; Ficksburg Bridge/Maputsoe; Makhaleen Bridge; Maseru Bridge; Monantsa's Pass; Ongeluksnek; Peka Bridge; Qacha's Nek; Ramatseliso's Gate; Sani Pass; Sepapu's Gate; Bushman's Nek/Nkonkoana; Tele Bridge; Van Rooyen's Gate/Mafeteng. General Condition: Any tour conducted in terms of this permit and route description must start and/or end within the Republic of South Africa.

O.P. 891144(2) HLONGWANE EG I.N. 6004280767084 (3) Regions: Republic of South Africa/Zimbabwe (4) C/O NANCEFIELD TAXI ASSOCIATION BOX 499 MUSINA 0900(5) **New Permit**(6) 1 x 15 passenger Micro bus(7) Taxi passengers and their personal effects from Musina Taxi Rank, onto the N1, onto the R10, into Nancefield Location with Ralph Small Street, into Elias Ramuthivheli Street, into Pontdrift Road, onto the R572 to the RSA/Zimbabwe border at Beit Bridge border post, pass West Nicholson and Gwanda to the Entumbane District Commercial Centre Bus Terminus in Bulawayo, Zimbabwe. Return via the same route in reverse. Subject to the condition that on the forward journey passengers may only be picked up from Musina Taxi Rank and set down at Entumbane District Commercial Centre Bus Terminus in Bulawayo, Zimbabwe and that on the return journey passengers may only be picked up from Entumbane District Commercial Centre Bus Terminus in Bulawayo, Zimbabwe and set down at the Musina Taxi Rank. No intermediate passengers may be conveyed on the route.

O.P. 891412(2) NOMAD ADVENTURE TOURS AND HOLIDAYS CC I.N. 200711121223(3) Regions: Republic of South Africa - Tourism (4) PO BOX 2600 SOMERSET WEST 7129(5) **New Permit**(6) 2 x 27 passenger M3 Midi-bus (24-34 Passengers)(7) **SOUTH AFRICA-SWAZILAND**: Tourists and their personal effects from points within South Africa to points within Swaziland through the RSA/Swaziland border at (see list below); and/or tourists from points within Swaziland to points within South Africa through the Swaziland/RSA border at (see border post list below): South Africa/Swaziland: Mananga Border Gate; Jeppe's Reef/Matsamo; Josefsdal/Bulembu; Oshoek/Ngwenya; Waverley/Lunats; Nerston/Sandlane; Houtkop; Bothashoop/Gege; Onverwacht/Salitje; Mahamba; Emahlathini/Sicunusa; Golela/Lavumisa. **SWAZILAND - MOZAMBIQUE**: Tourists and their personal effects from points within Swaziland to points within Mozambique through the Swaziland/Mozambique border at border post (see

list below); and/or tourists and their personal effects from points within Mozambique to points within Swaziland through the Mozambique/Swaziland border at (see border post list below): Swaziland/Mozambique: Lomahasha/Namaacha; Mhlumeni/Goba Fronteira. **MOZAMBIQUE-MALAWI**: Tourists and their personal effects from points within Mozambique to points within Malawi through the Mozambique/Malawi border at (see border post list below); and/or tourists and their personal effects from points within Malawi to points within Mozambique through the Malawi/Mozambique border at (see border post list below): Mozambique/Malawi: Ulongwe/Dedza; Zobue/Mwanza; Milange/Mulanje; Mandimba/Chiponde. MOZAMBIQUE-ZIMBABWE: Tourists and their personal effects from points within Mozambique to points within Zimbabwe through the Mozambique/Zimbabwe border at (see border post list below); and/or tourists and their personal effects from points within Zimbabwe to points within Mozambique through the Mozambique/Zimbabwe border at: (see border post list below): Mozambique/Zimbabwe: Chicualacuala/Sango; Espungabera/Mount Selinda; Machipanda/Forbes-Mutare; Rotanda/Cashel; Cochemane/Nyamapanda; Mukumbura/Mukumbura; Zomba/Kanyemba. SOUTH AFRICA-MOZAMBIQUE: Tourists and their personal effects from points within South Africa to points within Mozambique through the RSA/Mozambique border at (see border post list below); and/or tourists and their personal effects from points within Mozambique to points within South Africa through the Mozambique/RSA border at (see border post list below): South Africa/Mozambique: Lebombo/Ressano Garcia; Kosi Bay (Tourist use only); Giriyondo (Tourist use only); Pafuri (Tourist use only). SOUTH AFRICA-ZIMBABWE: Tourists and their personal effects from points within South Africa points within Zimbabwe through the RSA/Zimbabwe border at (see border post list below); and/or tourists and their personal effects from points within Zimbabwe to points within South Africa through the Zimbabwe/RSA border at (see border post list below): South Africa/Zimbabwe: Beit Bridge/Beit Bridge. **ZIMBABWE-ZAMBIA**: Tourists and their personal effects from points within Zimbabwe to points within Zambia through the Zimbabwe/Zambia border at (see border post list below); and/or tourists and their personal effects from points within Zambia to points within Zimbabwe through the Zambia/Zimbabwe border at (see border post list below): Zimbabwe/Zambia: Victoria Falls/Livingstone; Kariba; Chirundu. ZAMBIA-MALAWI: Tourists and their personal effects from points within Zambia to points within Malawi through the Zambia/Malawi border at (see border post list below); and/or tourists and their personal effects from points within Malawi to points within Zambia through the Malawi/Zambia border at (see border post list below): Zambia/Malawi: Chipata/Mchinji: Chitipa/Nyika Plateau. ZIMBABWE-BOTSWANA: Tourists and their personal effects from points within Zimbabwe to points within Botswana through the Zimbabwe/Botswana border at (see border post list below); and/or tourists and their personal effects from points within Botswana to points within Zimbabwe through the Botswana/Zimbabwe border at (see border post list below): Zimbabwe/Botswana: Kazungula/Kazungula Road; Pandamatenga; Plumtree/Ramokawebana. SOUTH AFRICA-BOTSWANA: Tourists and their personal effects from points within South Africa to points within Botswana through the RSA/Botswana border at (see border post list below); and/or tourists and their personal effects from points within Botswana to points within South Africa through the Botswana/RSA border at (see border post list below): South Africa/Botswana: Boshoek; Bray; Derdepoort/Sikwane; Gemsbok; Groblersbrug/Martin's Drift; Kopfontein/Tlokweng; Makgobistad; McCarthysrust; Middelputs; Makopong; Platjan/Baine's Drift; Pontdrift/Mashatu; Ramatlabama; Skilpadshek/Pioneer Gate; Stockpoort/Parr's Halt; Swartkoppiesfontein/Ramotswa; Zanzibar. BOTSWANA-ZAMBIA: Tourists and their personal effects from points within Botswana to points within Zambia through the Botswana/Zambia border at (see border post list below); and/or tourists and their personal effects from points within Zambia to points within Botswana through the Zambia/Botswana border at (see border post list below): Botswana/ Zambia: Kazungula Ferry/Kazungula Ferry; Ferry/Kazungula Ferry. **BOTSWANA-NAMIBIA:** Tourists and their personal effects from points within Botswana to points within Namibia through the Botswana/Namibia border at (see border post list below); and/or tourists and their personal effects from points within Namibia to points within Botswana through the Namibia/Botswana border at (see border post list below): Botswana/Namibia: Ngoma Bridge/Ngoma; Shakawe/Muhembo; Buitepos/Mamuno. NAMIBIA-ZAMBIA: Tourists and their personal effects from points within Namibia to points within Zambia through the Namibia/Zambia border at (see border post list below); and/or tourists and their personal effects from points within Zambia to points within Namibia through the Zambia/Namibia border at (see border post list below): Namibia/Zambia: Katima Mulilo/Sesheke. SOUTH AFRICA-NAMIBIA: Tourists and their personal effects from points within South Africa to points within Namibia through the RSA/Namibia border at: (see border post list below); and/or tourists and their personal effects from points within Namibia to points within South Africa through the Namibia/RSA border at (see border post list below): South Africa/Namibia: Klein Menasse/Rietfontein; Nakop/Ariamsvlei; Noenieput; Onseepkans/Velloorsdrift; Vioolsdrift/Noordoewer; Mata-Mata (Tourist use only); Welverdiend; Sendelingsdrif (Tourist use only). SOUTH AFRICA-LESOTHO: Tourists and their personal effects from points within South Africa to points within Lesotho through RSA/Lesotho border at: (see border post list below); and/or tourists and their personal effects from points within Lesotho to points within South Africa through the Lesotho/RSA border at (see border post list below): South Africa/Lesotho: Caledonspoort; Ficksburg Bridge/Maputsoe; Makhaleen Bridge; Maseru Bridge; Monantsa's Pass; Ongeluksnek; Peka Bridge; Qacha's Nek; Ramatseliso's Gate; Sani Pass; Sepapu's Gate; Bushman's Nek/Nkonkoana; Tele Bridge; Van Rooyen's Gate/Mafeteng. General Condition: Any tour conducted in terms of this permit and route description must start and/or end within the Republic of South Africa.

No. 41034 11

APPLICATIONS CONCERNING OPERATING LICENCES

Particulars in respect of applications concerning operating licences and permits (as submitted to the respective Provincial Regulatory Entities/Operating Licensing Boards or the National Public Transport Regulator) indicating, firstly, the reference number, and then—

- (a) the name of the applicant;
- (b) the place where the applicant conducts his/her/its business or wishes to conduct such business, as well as his/her/its postal address;
- (c) the nature of the application, that is whether it is an application for-
 - (i) the granting of an operating licence;
 - (ii) the granting of additional authority;
 - (iii) the amendment of a route;
 - (iv) the amendment of a time-table;
 - (v) the amendment of tariffs;
 - (vi) the transfer of an operating licence or permit;
 - (vii) the change of the name of the undertaking concerned;
 - (viii) an additional vehicle with existing authorisation; or,
 - (ix) the conversion of a permit to an operating licence (conversion from radius/area based permit to route specific operating licence in case of a minibus taxi-type or scheduled service);

as well as, in the case of an application contemplated in (ii) to (ix)-

- (x) the number of the operating licence or permit concerned.
- (d) the number and type of the vehicle or vehicles, including the passenger carrying capacity of the vehicle or vehicles involved in the application;
- (e) the nature of the public transport or proposed public transport; and
- (f) the points between or the route or routes along or the area or areas within which the public transport is conducted or the proposed public transport is to be conducted,

where any of (a) to (f) above are applicable, are published below in terms of section 59 of the National Land Transport Act, 2009 (Act No. 5 of 2009).

In terms of regulation 17 (4) of the National Land Transport Regulations, 2009, written representations supporting or opposing these applications must be lodged by hand with, or sent by registered post, electronic mail (e-mail) or fax to, the Provincial Regulatory Entity/Operating Licensing Board concerned/Public Transport Regulatory Entity, in quadruplicate and lodged by hand with, or sent by registered post, e-mail or fax to, the applicant at his/her/its advertised address [see (b) above], in single copy, within 21 (twenty-one) days from the date of this publication.

AANSOEKE AANGAANDE BEDRYFSLISENSIES

Besonderhede ten opsigte van aansoeke om bedryfslisensies en permitte (soos by die onderskeie Provinsiale Reguleringsentiteite/Bedryfslisensierade of die Nasionale Openbare Vervoerreguleerder), met aanduiding van, eerstens die verwysingsnommer, en dan-

- (a) die naam van die aansoeker;
- (b) die plek waar die aansoeker sy/haar besigheid dryf of wil dryf, asook sy/haar posadres;
- (c) die aard van die aansoek, dit wil sê of dit 'n aansoek is om-
 - (i) die toestaan van 'n bedryfslisensie;
 - (ii) die toestaan van bykomende magtiging;
 - (iii) die wysiging van 'n roete;
 - (iv) die wysiging van 'n tydtafel;
 - (v) die wysiging van tariewe;
 - (vi) die oordrag van 'n bedryfslisensie of permit;
 - (vii) die verandering van die naam van die betrokke onderneming;
 - (viii) 'n bykomende voertuig met bestaande magtiging; of
 - (ix) die omskakeling van 'n permit in 'n bedryfslisensie (omskakeling van radius/gebiedgebaseerde permit na roetespesifieke bedryfslisensie in die geval van 'n minibus taxitipe of geskeduleerde diens);

asook in die geval van 'n aansoek in (ii) tot (ix) bedoel-

- (x) die nommer van die betrokke bedryfslisensie of permit;
- (d) die getal en tipe voertuig of voertuie, met inbegrip van die passasierdravermoë van die voertuig of voertuie wat by die aansoek betrokke is;
- (e) die aard van die openbare vervoer of voorgenome openbare vervoer; en,
- (f) die punte waartussen, die roete of roetes waaroor, of die gebied of geiede waarbinne die openbare vervoer of voorgestelde openbare vervoer onderneem word of staan te word,

waar enige van (a) tot (f) hierbo van toepassing is, word ingevolge artikel 59 van die Wet op Nasionale Landvervoer, 2009 (Wet No. 5 van 2009), hieronder gepubliseer.

Ingevolge regulasie 17 (4) van die Nasionale Landvervoerregulasies, 2009, moet skriftelike vertoë ter ondersteuning of bestryding van hierdie aansoeke, binne 21 (een-en-twintig) dae vanaf die datum van hierdie publikasie, in viervoud, óf per hand ingedien word by, óf per geregistreerde pos gestuur word aan, die betrokke Provinsiale Reguleringsentiteit/Bedryfslisensieraad of die Nasionale Openbare Vervoerreguleerder en in enkelvoud óf per hand ingedien word óf per geregistreerde pos gestuur word aan die aansoeker by sy gepubliseerde adres [kyk (b) hierbo].

GOODWOOD

Address to which representations must be submitted: The Secretary, Local Road Transportation Board, Private Bag X8, Goodwood, 7460, and the respective applicant.

Adres waarheen vertoë gerig moet word: Die Sekretaris, Plaaslike Padvervoerraad, Privaat Sak X8, Goodwood, 7460, en die betrokke applikant.

Full particulars in respect of each application are open to inspection at the Local Road Transportation Board's Office, 5 Magnolia, Valencia Park, 1201.

Volle besonderhede ten opsigte van elke aansoek lê ter insae by die Plaaslike Padvervoerraad se Kantoor, Magnolia 5, Valencia Park, 1201.

FROM/VAN: 2017/08/11 FROM/VAN: 2017/08/11 TO/TOT: 2017/08/11 TO/TOT: 2017/08/11 OP.8376474. (2) CENGIMBO DIBANISA LENNOX DL ID NO 6412315753088. (3) DISTRICT: CALEDON. POSTAL ADDRESS: SANTA SITE, RDP HOUSE NO 4527, CALEDON, 7230. (4) ADDITIONAL AUTHORITY, PERMIT NO. 1841015/3 FROM CENGIMBO DIBANISA LENNOX DL (15 X PASSENGERS, DISTRICT: CALEDON). (5) 1 X 15 PASSENGERS. (6) THE CONVEYANCE OF OTHER. (7) AUTHORITY:

Permit No. 1841015/3 ADDITIONAL AUTHORITY

Y67 CALEDON - WILLOWVALE - 1

FROM CALEDON TAXI RANK AT CARCHART STREET AND TURN LEFT ON R316 TO N2 AND TURN RIGHT TO RIVIERSONDEREND: SWELLENDAM, HEIDELBERG, RIVERSDALE, ALBERTINA, MOSSELBAY, GEORGE, KNYSNA, PORT ELIZABETH, GRAHAMSTOWN, PEDDIE, KING WILLIAMS TOWN, EAST LONDON, BUTTERWORTH, IDUTYWA AND TURN RIGHT ON R408 TO WILLOWVALE TAXI RANK. Y68 CALEDON - WILLOWVALE - 2

The office offic

FROM CALEDON TAXI RANK AT CARCHART STREET AND TURN LEFT ON R316 TO N2 AND TURN LEFT PROCEED TO N2 AND TURN RIGHT ON R321 TO VILLIERSDORP, WORCESTER AND TURN RIGHT ON N1 LAINGSBURG, BEAUFORT WEST TURN RIGHT ON R61 TO ABERDEEN AND TURN LEFT ON N9 TO GRAAFF REINET THROUGH CRADOCK TO TARKASTAD, QUEENSTOWN, COFIMVABA AND TURN RIGHT ON R409 TO TSOMO, NQAMAKWE AND TURN LEFT ON N2 TO BUTTERWORTH, IDUTYWA AND TURN RIGHT ON R408 TO WILLOWVALE TAXI RANK.

Y69 CALEDON - WILLOWVALE - 3

FROM CALEDON TAXI RANK AT CARCHART STREET AND TURN LEFT ON R316 TO N2 AND TURN LEFT PROCEED TO N2 AND TURN RIGHT ON R321 TO VILLIERSDORP, WORCESTER AND TURN RIGHT ON N1 LAINGSBURG, BEAUFORT WEST TURN RIGHT ON R61 TO ABERDEEN AND TURN LEFT ON N9 TO GRAAFF REINET ALONG THE N9 TO MIDDLEBURG TO R56 THROUGH STEYNSBURG, MOLTENO, DORDRACH, INDWE, ELLIOT, UGIE, MACLEAR, MOUNT FLETCHER, MATATIEL, KOKSTAD AND TURN RIGHT ON N2 TO MTATA, IDUTYWA AND TURN LEFT ON R408 TO WILLOWVALE TAXI RANK. Y70 CALEDON - WILLOWVALE - 4

FROM CALEDON TAXI RANK AT CARCHART STREET AND TURN LEFT ON R316 TO N2 AND TURN LEFT PROCEED TO N2 AND TURN RIGHT ON R321 TO VILLIERSDORP, WORCESTER AND TURN RIGHT ON N1 LAINGSBURG, BEAUFORT WEST TURN RIGHT ON R61 TO ABERDEEN AND TURN LEFT ON N9 TO GRAAFF REINET THROUGH CRADOCK TO TARKASTAD, KOMANI AND TURN LEFT ON R410, LADYFRERE, CALA, ELLIOT, UGIE, MACLEAR, TSOLO AND TURN RIGHT ON N2 TO MTATA PROCEED TO IDUTYWA AND TURN LEFT ON R408 TO WILLOWVALE TAXI RANK.

Y71 CALEDON - WILLOWVALE - 5

FROM CALEDON TAXI RANK AT CARCHART STREET AND TURN LEFT ON R316 TO N2 AND TURN LEFT PROCEED TO N2 AND TURN RIGHT ON R321 TO VILLIERSDORP, WORCESTER AND TURN RIGHT ON N1 LAINGSBURG, BEAUFORT WEST TURN RIGHT ON R61 TO ABERDEEN AND TURN LEFT ON N9 AND TURN RIGHT ON R75 AND TURN LEFT ON R63 TO PEARSTON, SOMERSET EAST AND PROCEED ON R63 TO COOKHOUSE AND TURN LEFT ON N10 AND TURN RIGHT ON R63 TO BEDFORT, ADELAIDE, FOR BEAUFORT, ALICE, KING WILLIAMS TOWN, KOMGA AND TURN LEFT ON N2 TO BUTTERWORTH, IDUTYWA AND TURN RIGHT ON R408 TO WILLOWVALE TAXI RANK. Y72 CALEDON - WILLOWVALE - 6

FROM CALEDON TAXI RANK AT CARCHART STREET AND TURN LEFT ON R316 TO N2 PROCEED TO N2 AND TURN RIGHT ON R321 TO VILLIERSDORP, WORCESTER AND TURN RIGHT ON N1 LAINGSBURG, BEAUFORT WEST TURN RIGHT ON R61 TO ABERDEEN AND TURN LEFT ON N9 TO GRAAFF REINET THROUGH CRADOCK, TARKASTAD, KOMANI PROCEED ON R61 TO COFIMVABA, NGCOBO AND TURN RIGHT ON N2 TO IDUTYWA AND TURN LEFT ON R408 TO WILLOWVALE TAXI RANK. OP.8378317. (2) BRIESIES KELVIN K ID NO 6107095128085. (3) DISTRICT: MOSSELBAAI. POSTAL ADDRESS: POSBUS 2037, MOSSELBAAI, 6500. (4) NEW APPLICATION. (5) 1 X 42 PASSENGERS. (6) THE CONVEYANCE OF OTHER. (7) AUTHORITY: LEARNER TRANSPORT TRANSPORTATION OF JCC CAMP LEARNERS OVER A RETURN DISTANCE OF 12.6KM FROM JCC CAMP (THEMBALETHU SINETHEMBA EDUCARE CENTRE) TO INDWE SECONDARY SCHOOL AND RETURN. THIS AUTHORITY IS VALID FROM 01 APRIL 2016 UNTIL 31 MARCH 2018. SCHOLAR SERVICE THE CONVEYANCE OF LEANERS FROM PICK-UP POINTS IN THE RESIDENTIAL AREAS OF MOSSEL BAY NAMELY ASLA AND CIVIC PARK, TO THEIR RESPECTIVE SCHOOL AT RIDGEVIEW PRIMARY AND RETURN. TIME TABLE MORNINGS : 06H00 - 08H00 AFTERNOONS: 14H00 - 15H30 SCHOLARS SERVICES THE CONVEYANCE OF LEARNERS FROM THEIR PLACE OF RESIDENCE IN MOSSEL BAY. ASLA AND CIVIC PARK TO THEIR RESPECTIVE SCHOOL NAMELY DIAZ PRIMARY SCHOOL AND RETURN.CONTRACT VALID FROM 01 JUNE 2016 UNTILL 30 MAY 2019. TIMETABLE MORNING: 06H30 - 07H00 AFTERNOON: 14H00 - 15H30 CHARTER SERVICE FROM PICK UP POINTS WITHIN MOSSEL BAY TO PLACES SITUATED WITHIN THE BOUNDARIES OF SOUTH AFRICA AND RETURN. OP.8379082. (2) MDITSHWA BONGANI ID NO 8402255703084. (3) DISTRICT: KNYSNA. POSTAL ADDRESS: P O BOX 2653, KNYSNA, KNYSNA, 6570. (4) ADDITIONAL AUTHORITY, PERMIT NO. 1867451/1 FROM MDITSHWA BONGANI (15 X PASSENGERS, DISTRICT: KNYSNA). (5) 1 X 15 PASSENGERS. (6) THE CONVEYANCE OF TAXI PASSENGERS. (7) AUTHORITY: Permit No. 1867451/1 ADDITIONAL AUTHORITY P80 KNYSNA SAMLAM TAXI RANK - CAPE TOWN FROM SANLAM TAXI RANK IN KNYSNA JOIN THE N2 VIA SEDGEFIELD VIA WILDERNESS VIA GEORGE VIA MOSSEL BAIY VIA ALBERTINA VIA RIVERSDALE VIA SWELLENDAM VIA RIVIERSONDEREND VIA SOMERSET WEST PROCEED TO CAPE TOWN TAXI RANK DROP OFF, NYANGA TAXI RANK DROP OFF, KHAYELITHSA RANK DROP OFF AND BELLVILLE TAXI RANK DROP OFF AND COME BACK SAME ROUTE. P81 KNYSNA SANLAM TAXI RANK - EAST LONDON FROM SANLAM TAXI RANK IN KNYSNA JOIN THE N2 VIA PLETTENEBRG BAY VIA HUMANSDORP VIA JEFFREYS BAY VIA PORT ELIZABETH VIA PORT ALFRED PROCEED TO EAST LONDON TAXI RANK DROP OFF. P82 KNYSNA SANLAM RANK - KEISKAMAHOEK FROM SANLAM TAXI RANK IN KNYSNA JOIN THE N2 PASS PLETTENBERG BAY PASS HUMANSDORP PASS JEFFREYS BAY PASS PORT ELIZABETH PASS GRAHAMSTOWN PASS FORT BEAUFORT PASS ALICE PASS MIDDLEDRIFT PASS DEBENEK TURN LEFT PASS NTABAKANDODA AND PROCEED TO KEISKAMAHOEK TAXI RANK DROP OFF. **P83 KNYSNA SANLAM TAXI RANK - QUEENSTOWN** FROM SANLAM TAXI RANK IN KNYSNA JOIN N2 PASS PLETTENBERG BAY PASS HUMANSDORP PASS JEFFREYS BAY PASS PORT ELIZABETH PASS GRAHAMSTOWN PASS FORT BEAUFORT PASS SEYMOUR PASS WHITTLESEA PROCEED TO QUEENSTOWN TAXI RANK DROPP

OFF

P84 KNYSNA SANLAM TAXI RANK - LUSIKISIKI

FROM SANLAM TAXI RANK IN KNYSNA TURN LEFT TO JOIN N2 VIA PLETTENBERG BAY VIA HUMANSDORP VIA JEFFREYS BAY VIA PORT ELIZABETH VIA GRAHAMSTOWN VIA PEDDIE VIA KING WILLIAMS TOWN VIA KOMGA VIA BUTTERWORTH VIA IDUTYWA VIA UMTATA VIA LIBODE VIA PORT ST. JOHNS PROCEED TO LUSIKISIKI TAXI RANK DROP OFF

P85 KNYSNA SANLAM TAXI RANK - UMTATA

FROM SANLAM TAXI RANK IN KNYSNA TURN LEFT TO JOIN THE N2 PASS PLETTENBERG BAY PASS HUMANSDORP PASS JEFFREYS BAY PASS GRAHAMSTOWN PASS FORT BEAUFORT PASS CATHCART PASS COFIMVABA PASS ENGCOBO PROCEED TO UMTATA TAXI RANK DROP OFF

P86 KNYSNA SANLAM TAXI RANK - PORT ELIZABETH

FROM SANLAM TAXI RANK IN KNYSNA TURN LEFT TO N2 VIA PLETTENBERG BAY VIA HUMANSDORP VIA JEFFREYS BAY PROCEED TO PORT ELIZABETH TURN LEFT TO STRUANDALE ROAD TO DAKU ROAD TO NJOLI SQUARE TAXI RANK DROP OFF. N14 KNYSNA - KING WILLIAMS TOWN

FROM THE TAXI RANK TO NELSON STREET, TURN RIGHT AT THE ROBOT, TURN RIGHT AGAIN OUT OF TOWN, ON N2, VIA PLETTENBERGBAY, VIA HUMANSDORP, PORT ELIZABETH, GRAHAMSTOWN, PEDDIE AND KING WILLIAMS TOWN, DROP OFF AT THE RANK IN KING WILLIAMS TOWN, COME BACK TO PORT ELIZABETH, LOAD AT THE RANK AND RETURN TO KNYSNA.

T88 KNYSNA - KHAYELITSHA, SITE B

FROM SANLAM TAXI RANK IN KNYSNA TURN LEFT JOIN N2 VIA SEDGEFIELD VIA WILDERNESS VIA GEORGE VIA MOSSELBAY VIA ALBERTINIA VIA RIVERSDALE VIA SWELLENDAM VIA RIVIERSONDEREND VIA SOMERSET WEST AND PROCEED TO KHAYALITSHA TAXI RANK, SITE B, DROP OFF AND RETURN. P24 KNYSNA - PLETTENBERG BAY

FROM TAXI RANK IN NELSON STREET ,KNYSNA ALONG THE N2 TO PLETTENBERG BAY TURN OFF FOR KWANOKUTHULA ,RIGHT TO SHUBA STREET DROP OFF IN KWANOKUTHULA TAXI RANK AND RETURN TO KNYSNA WITH THE SAME ROUTE NO PASSENGERS TO BE PICKED UP, ONLY DROP OFF AND RETURN ALONG THE SAME ROUTE. W42 KNYSNA - SEDGEFIELD

FROM KNYSNA TAXI RANK IN NELSON STREET ONTO N2 TO SEDGEFIELD TAXI RANK IN VINK STREET AND RETURN. V64 KNYSNA - JOHANNESBURG

FROM SANLAM TAXI RANK IN KNYSNA VIA SEDGEFIELD VIA GEORGE VIA OUDTSHOORN VIA DE RUST VIA BEAUFORT WEST VIA COLESBURG VIA BLOEMFONTEIN VIA WELKOM VIA KROONSTAD TO JOHANNESBURG PARK STATION TAXI RANK. DROP OFF AND PICK UP AND RETURN ALONG THE SAME ROUTE.

OP.8379090. (2) BOTHA BEN B ID NO 7008135261085. (3) DISTRICT: OUDTSHOORN. POSTAL ADDRESS: SWEATZSTRAAT 1129, DYSSELSDORP, 6628. (4) ADDITIONAL AUTHORITY, PERMIT NO. 519062/8 FROM BOTHA BEN B (14 X PASSENGERS, DISTRICT: OUDTSHOORN). (5) 1 X 14 PASSENGERS. (6) THE CONVEYANCE OF OTHER. (7) AUTHORITY: Permit No. 519062/8

ADDITIONAL AUTHORITY

CHARTER SERVICE

FROM PICK UP POINTS SITUATED AT DYSSELDORP TO POINTS WITHIN THE REPUBLIC OF SOUTH AFRICA AND RETURN. 905 DYSSELSDORP - OUDTHOORN

VANAF TAXI STAANPLEK TE HOOF POSKANTOOR DYSSELSDORP NA OMLIGGENDE PLASE WOLWEKLOOF, MIDDELPLAAS, WARMKRAAL, NEZ'S RIVIER, KAMMANASIE, ROOIHEUWEL OOR DIE OUDTSHOORN SPOORWEGSTASIE PAD, REGS IN LANGENHOVENWEG, OUDTSHOORN, IN HOOGSTRAAT, REGS IN REAGANSTRAAT, LINKS IN BOLAND BANK ARKADE TOT BY UNIEPLEIN OUDTSHOORN EN TERUG OOR DIESELFDE ROETE. 906 DYSSELSDORP - OUDTSHOORN

VANAF TAXI STAANPLEK TE HOOF POSKANTOOR DYSSELSDORP, LINKS IN OUDTSHOORNLAAN, REGS IN ASTERSTRAAT, LINKS IN LEEUBEKKIELAAN, FOUNTAIN VILLAGE VIEW DYSSELSDORP, OOR IN OUDTSHOORNLAAN, TERUG TOT BY DYSSELSWEG AANSLUITING, LINKS IN ADONISWEG, REGS IN KAMMANASIE PAD TOT BY N 12 AANSLUITING, LANGS N 12 MET OP- EN AFLAAI BY OUDTSHOORN BEGRAFPLAAS, OUDTSHOORN GHOLFBANE, REGS IN ST SAVIOURSTRAAT, DERICK FISH VOLSTRUIS PRODUKTE FABRIEK, TERUG IN VOORTREKKERWEG, SKOEN FABRIEK VOORTREKKERWEG, RADEMEYERS VOORTREKKERWEG, WESBANK, KKLK PARKWEG, KPA HOSPITAAL PARKWEG, INFANTERIE SKOOL PARKWEG, REGS IN VAN DER RIETSTRAAT, REGS IN KERKSTRAAT NA UNIESTRAAT OUDTSHOORN EN TERUG OOR DIESELFDE ROETE. 868 DYSSELSDORP - DE RUST

VANAF TAXI STAANPLEK TE HOOF POSKANTOOR DYSSELSDORP, VIA N12 NA HERRIE SE PLEK TE HOOFSTRAAT DE RUST EN TERUG OOR DIESELFDE ROETE. M90 DYSSELSDORP (OUDTSHOORN) - KLAARSTROOM

VANAF DYSSELSDORP TAXI RANK OOR DIE N12 NATIONALE PAD DEUR DE RUST, DEUR MEIRINGSPOORT, LINKS IN HOOFSTRAAT KLAARSTROOM TOT BY TAXI STAANPLEK GEMEENSKAPSAAL KLAARSTROOM EN TERUG. P60 DYSSELSDORP - OUDTSHOORN

VANAF DYSSELSDORP TAXI RANK DYSSELSWEG, LINKS ADONISWEG, REGS KAMMANASIE PAD LINKS OP N12 NASIONALE PAD OOR IN VOORTEKKERWEG OUDTSHOORN REGS ADDERLEYSTRAAT LINKS IN BONDSTRAAT NA OUDTSHOORN TAXI RANK EN TERUG. P61 DYSSELSDORP - OUDTSHOORN

FROM DYSSELSDORP TAXI RANK DYSSEL ROAD LEFT ADONIS ROAD KAMMANASIE ROAD LEFT ONTO N12 NATIONAL ROAD WITH PICK UP AND DROP OFF POINTS AT HAZANJACHT VAN WYKSKRAAL, JOHNSON'S BRICKS, BRIDGTON TURN OFF LEFT RAND STREET IN INDUSTRIAL AREA, RIGHT REDEMEYER STREET, RIGHT PARK ROAD RIGHT KERK STREET RIGHT HOOG STREET LEFT BOND STREET PROCEED TO OUDTSHOORN TAXI RANK AND RETURN.

OP.8379091. (2) BOTHA BEN B ID NO 7008135261085. (3) DISTRICT: OUDTSHOORN. POSTAL ADDRESS: SWEATZSTRAAT 1129, DYSSELSDORP, 6628. (4) ADDITIONAL AUTHORITY, PERMIT NO. 509139/15 FROM BOTHA BEN B (15 X PASSENGERS, DISTRICT: OUDTSHOORN). (5) 1 X 15 PASSENGERS. (6) THE CONVEYANCE OF TAXI PASSENGERS. (7) AUTHORITY:

Permit No. 509139/15 ADDITIONAL AUTHORITY

CHARTER SERVICE

FROM PICK UP POINTS SITUATED AT DYSSELDORP TO POINTS WITHIN THE REPUBLIC OF SOUTH AFRICA AND RETURN. 905 DYSSELSDORP - OUDTHOORN

VANAF TAXI STAANPLEK TE HOOF POSKANTOOR DYSSELSDORP NA OMLIGGENDE PLASE WOLWEKLOOF, MIDDELPLAAS, WARMKRAAL, NEZ'S RIVIER, KAMMANASIE, ROOIHEUWEL OOR DIE OUDTSHOORN SPOORWEGSTASIE PAD, REGS IN LANGENHOVENWEG, OUDTSHOORN, IN HOOGSTRAAT, REGS IN REAGANSTRAAT, LINKS IN BOLAND BANK ARKADE TOT BY UNIEPLEIN OUDTSHOORN EN TERUG OOR DIESELFDE ROETE. 906 DYSSELSDORP - OUDTSHOORN

VANAF TAXI STAANPLEK TE HOOF POSKANTOOR DYSSELSDORP, LINKS IN OUDTSHOORNLAAN, REGS IN ASTERSTRAAT, LINKS IN LEEUBEKKIELAAN, FOUNTAIN

VILLAGE VIEW DYSSELSDORP, OOR IN OUDTSHOORNLAAN, TERUG TOT BY DYSSELSWEG AANSLUITING, LINKS IN ADONISWEG, REGS IN KAMMANASIE PAD TOT BY N 12 AANSLUITING, LANGS N 12 MET OP- EN AFLAAI BY OUDTSHOORN BEGRAFPLAAS, OUDTSHOORN GHOLFBANE, REGS IN ST SAVIOURSTRAAT, DERICK FISH VOLSTRUIS PRODUKTE FABRIEK, TERUG IN VOORTREKKERWEG, SKOEN FABRIEK VOORTREKKERWEG, RADEMEYERS VOORTREKKERWEG, WESBANK, KKLK PARKWEG, KPA HOSPITAAL PARKWEG, INFANTERIE SKOOL PARKWEG, REGS IN VAN DER RIETSTRAAT, REGS IN KERKSTRAAT NA UNIESTRAAT OUDTSHOORN EN TERUG OOR DIESELFDE ROETE. M90 DYSSELSDORP (OUDTSHOORN) - KLAARSTROOM

VANAF DYSSELSDORP TAXI RANK OOR DIE N12 NATIONALE PAD DEUR DE RUST, DEUR MEIRINGSPOORT, LINKS IN HOOFSTRAAT KLAARSTROOM TOT BY TAXI STAANPLEK GEMEENSKAPSAAL KLAARSTROOM EN TERUG. P60 DYSSELSDORP - OUDTSHOORN

VANAF DYSSELSDORP TAXI RANK DYSSELSWEG, LINKS ADONISWEG, REGS KAMMANASIE PAD LINKS OP N12 NASIONALE PAD OOR IN VOORTEKKERWEG OUDTSHOORN REGS ADDERLEYSTRAAT LINKS IN BONDSTRAAT NA OUDTSHOORN TAXI RANK EN TERUG. P61 DYSSELSDORP - OUDTSHOORN

VANAF DYSSELSDORP TAXI RANK DYSSELWEG, LINKS ADONISWEG REGS KAMMANASIE PAD, LINKS N12 NASIONALE PAD MET OP EN AFLAAI PUNTE TE HAZANJACHT, VAN WYKSKRAAL, JOHNSON'S BRICKS, BRIDGTON AFRIT LINKS RANDSTRAAT INDUSTRIELE GEBIED, REGS REDEMEYERSTRAAT, REGS PARKWEG, REGS KERKSTRAAT, REGS HOOGSTRAAT, LINKS BONDSTRAAT NA OUDTSHOORN NA OUDTSHOORN TAXI RANK EN TERUG.

868 DYSSELSDORP - DE RUST

VANAF TAXI STAANPLEK TE HOOF POSKANTOOR DYSSELSDORP, VIA N12 NA HERRIE SE PLEK TE HOOFSTRAAT DE RUST EN TERUG OOR DIESELFDE ROETE.

OP.8379295. (2) JANTJIES RICHARD ZOLILE RZ ID NO 5902265701088. (3) DISTRICT: KNYSNA. POSTAL ADDRESS: P.O. BOX 1353, KNYSNA, 6570. (4) ADDITIONAL AUTHORITY, PERMIT NO. 514464/1 FROM JANTJIES RICHARD ZOLILE RZ (15 X PASSENGERS, DISTRICT: KNYSNA). (5) 1 X 15 PASSENGERS. (6) THE CONVEYANCE OF ORGANISED PARTIES. (7) AUTHORITY:

Permit No. 514464/1 ADDITIONAL AUTHORITY

867 KNYSNA - KNYSNA

FROM TAXI RANK AT KNYSNA TO POINTS WITHIN THE MUNICIPAL AREA OF KNYSNA AND RETURN. P86 KNYSNA SANLAM TAXI RANK - PORT ELIZABETH

FROM SANLAM TAXI RANK IN KNYSNA TURN LEFT TO N2 VIA PLETTENBERG BAY VIA HUMANSDORP VIA JEFFREYS BAY PROCEED TO PORT ELIZABETH TURN LEFT TO STRUANDALE ROAD TO DAKU ROAD TO NJOLI SQUARE TAXI RANK DROP OFF. P83 KNYSNA SANLAM TAXI RANK - QUEENSTOWN

FROM SANLAM TAXI RANK IN KNYSNA JOIN N2 PASS PLETTENBERG BAY PASS HUMANSDORP PASS JEFFREYS BAY PASS PORT ELIZABETH PASS GRAHAMSTOWN PASS FORT BEAUFORT PASS SEYMOUR PASS WHITTLESEA PROCEED TO QUEENSTOWN TAXI RANK DROPP OFF.

P24 KNYSNA - PLETTENBERG BAY

FROM TAXI RANK IN NELSON STREET ,KNYSNA ALONG THE N2 TO PLETTENBERG BAY ,TURN OFF FOR KWANOKUTHULA ,RIGHT TO SHUBA STREET DROP OFF IN KWANOKUTHULA TAXI RANK AND RETURN TO KNYSNA WITH THE SAME ROUTE,NO PASSENGERS TO BE PICKED UP , ONLY DROP OFF AND RETURN ALONG THE SAME ROUTE. P81 KNYSNA SANLAM TAXI RANK - EAST LONDON

FROM SANLAM TAXI RANK IN KNYSNA JOIN THE N2 VIA PLETTENEBRG BAY VIA

HUMANSDORP VIA JEFFREYS BAY VIA PORT ELIZABETH VIA PORT ALFRED PROCEED TO EAST LONDON TAXI RANK DROP OFF. P85 KNYSNA SANLAM TAXI RANK - UMTATA

FROM SANLAM TAXI RANK IN KNYSNA TURN LEFT TO JOIN THE N2 PASS PLETTENBERG BAY PASS HUMANSDORP PASS JEFFREYS BAY PASS GRAHAMSTOWN PASS FORT BEAUFORT PASS CATHCART PASS COFIMVABA PASS ENGCOBO PROCEED TO UMTATA TAXI RANK DROP OFF.

P82 KNYSNA SANLAM RANK - KEISKAMAHOEK

FROM SANLAM TAXI RANK IN KNYSNA JOIN THE N2 PASS PLETTENBERG BAY PASS HUMANSDORP PASS JEFFREYS BAY PASS PORT ELIZABETH PASS GRAHAMSTOWN PASS FORT BEAUFORT PASS ALICE PASS MIDDLEDRIFT PASS DEBENEK TURN LEFT PASS NTABAKANDODA AND PROCEED TO KEISKAMAHOEK TAXI RANK DROP OFF. P84 KNYSNA SANLAM TAXI RANK - LUSIKISIKI

FROM SANLAM TAXI RANK IN KNYSNA TURN LEFT TO JOIN N2 VIA PLETTENBERG BAY VIA HUMANSDORP VIA JEFFREYS BAY VIA PORT ELIZABETH VIA GRAHAMSTOWN VIA PEDDIE VIA KING WILLIAMS TOWN VIA KOMGA VIA BUTTERWORTH VIA IDUTYWA VIA UMTATA VIA LIBODE VIA PORT ST. JOHNS PROCEED TO LUSIKISIKI TAXI RANK DROP OFF.

U46 SANLAM TAXI RANK - MATATIELE

FROM SANLAM TAXI RANK IN KNYSNA TURN LEFT JOIN N2 PASS PLETTENBERG BAY PASS HUMANSDORP PASS JEFFREYS BAY PASS PORT ELIZABETH PASS FORT BEAUFORT PASS SEYMOUR PASS WHITTLESEA PASS QUEENSTOWN PASS LADY FRERE PASS CALA PASS ELLIOT PASS UGIE PASS MACLEAR PASS MOUNT FLETCHER AND PROCEED TO MATATIELE DROP - OFF AND PICK- UP AND RETURN ALONG THE SAME ROUTE. U47 SANLAM TAXI RANK - QUMBU

FROM SANLAM TAXI RANK IN KNYSNA TURN LEFT JOIN N2 PASS PLETTENBERG BAY PASS HUMANSDORP PASS JEFFREYS BAY PASS PORT ELIZABETH PASS GRAHAMSTOWN PASS PEDDIE PASS KING WILLIAMS TOWN PASS KOMGA PASS BUTTERWORTH PASS IDUTYWA PASS UMTATA PASS TSOLO PROCEED TO QUMBU DROP-OFF AND PICK- UP AND RETURN ALONG THE SAME ROUTE.

U48 SANLAM TAXI RANK - ELLIOT

FROM SANLAM TAXI RANK IN KNYSNA TURN RIGHT JOIN N2 PASS WILDERNESS PASS GEORGE PASS UNIONDALE PASS WILLOWMORE PASS ABERDEEN PASS GRAAF REINET PASS CRADOCK PASS TARKASTAD PASS QUEENSTOWN PASS LADY FRERE PASS CALA PROCEED TO ELLIOT DROP-OFF AND PICK-UP AND RETURN ALONG THE SAME ROUTE. N14 KNYSNA - KING WILLIAMS TOWN

FROM THE TAXI RANK TO NELSON STREET, TURN RIGHT AT THE ROBOT, TURN RIGHT AGAIN OUT OF TOWN, ON N2, VIA PLETTENBERGBAY, VIA HUMANSDORP, PORT ELIZABETH, GRAHAMSTOWN, PEDDIE AND KING WILLIAMS TOWN, DROP OFF AT THE RANK IN KING WILLIAMS TOWN, COME BACK TO PORT ELIZABETH, LOAD AT THE RANK AND RETURN TO KNYSNA.

V64 KNYSNA - JOHANNESBURG

FROM SANLAM TAXI RANK IN KNYSNA VIA SEDGEFIELD VIA GEORGE VIA OUDTSHOORN VIA DE RUST VIA BEAUFORT WEST VIA COLESBURG VIA BLOEMFONTEIN VIA WELKOM VIA KROONSTAD TO JOHANNESBURG PARK STATION TAXI RANK. DROP OFF AND PICK UP AND RETURN ALONG THE SAME ROUTE. W42 KNYSNA - SEDGEFIELD

FROM KNYSNA TAXI RANK IN NELSON STREET ONTO N2 TO SEDGEFIELD TAXI RANK IN VINK STREET AND RETURN. T88 KNYSNA - KHAYELITSHA, SITE B

FROM SANLAM TAXI RANK IN KNYSNA TURN LEFT JOIN N2 VIA SEDGEFIELD VIA WILDERNESS VIA GEORGE VIA MOSSELBAY VIA ALBERTINIA VIA RIVERSDALE VIA

SWELLENDAM VIA RIVIERSONDEREND VIA SOMERSET WEST AND PROCEED TO KHAYALITSHA TAXI RANK, SITE B, DROP OFF AND RETURN P10 KNYSNA - GEORGE FROM THE RANK IN NELSON STREET ONTO THE N2 TOWARDS GEORGE ONTO COURTWAY STREET LEFT INTO MEADE STREET RIGHT INTO DONNERAILLE SQUARE ,DROP OFF ONLY AND RETURN ALONG THE SAME ROUTE P80 KNYSNA SAMLAM TAXI RANK - CAPE TOWN FROM SANLAM TAXI RANK IN KNYSNA JOIN THE N2 VIA SEDGEFIELD VIA WILDERNESS VIA GEORGE VIA MOSSEL BAY VIA ALBERTINA VIA RIVERSDALE VIA SWELLENDAM VIA RIVIERSONDEREND VIA SOMERSET WEST PROCEED TO CAPE TOWN TAXI RANK DROP OFF, NYANGA TAXI RANK DROP OFF, KHAYELITHSA RANK DROP OFF AND BELLVILLE TAXI RANK DROP OFF AND COME BACK SAME ROUTE. 974 KNYSNA - DAMSEBOS FROM TAXI RANK IN NELSON STREET KNYSNA, RIGHT INTO GEORGE STREET, LEFT INTO MARKET STREET, RIGHT INTO MAIN ROAD, STRAIGHT ONTO THE N2 PROCEED TO TURN-OFF FOR DAMSEBOS TO DAMSEBOS AND RETURN ALONG THE SAME ROUTE. Y4 KNYSNA - OUDTSHOORN FROM SANLAM TAXI RANK IN KNYSNA, ONTO N2, VIA WILDERNESS, VIA GEORGE, OVER OUTENIQUA PASS, PROCEED TO UNION SQUARE OUDTSHOORN TAXI RANK AND RETURN ALONG THE SAME ROUTE. X25 KNYSNA - MOSSELBAY FROM SANLAN TAXI RANK VIA KNYSNA TOWN, SEDGEFIELD, WILDERNESS, GEORGE TO LONG DISTANCE TAXI RANK KWANONQUABA AND MIKEVA LONG DISTANCE TAXI RANK AND RETURN VIA SAME ROUTE. X38 KNYSNA - ELLIOT FROM SANLAM TAXI RANK VIA PLETTENBERG BAY, PORT ELIZABETH, GRAHAMSTOWN, BISHO, QUMBI, NGQAMAKHWE, TSOMO, ELLIOT AND RETURN VIA SAME ROUTE. H81 KNYSNA - WITLOKASIE VANAF TAXI STAANPLEK TE NELSONSTRAAT, KNYSNA, REGS IN ST. GEORGESSTRAAT, REGS IN RAWSONSTRAAT, REGS IN GRAYSTRAAT WAT LATER CONCORDIAWEG RAAK, TOT BY DIE FINALE AFLAAIPUNT, WAT EN DRAAI-AREA IS REGOOR DIE MUNISIPALE SUB-BRANDWEERSTASIE, WITLOKASIE EN TERUG OOR DIESELFDE ROETE. Y4 KNYSNA - OUDTSHOORN FROM SANLAM TAXI RANK IN KNYSNA, ONTO N2, VIA WILDERNESS, VIA GEORGE, OVER OUTENIQUA PASS, PROCEED TO UNION SQUARE OUDTSHOORN TAXI RANK AND RETURN ALONG THE SAME ROUTE. OP.8379337. (2) XOLELA BAMBATA ID NO 8312285630084. (3) DISTRICT: MOSSELBAAI. POSTAL ADDRESS: 123 BOKWE STREET, KWANONQABA, MOSSEL BAY, 6506. (4) NEW APPLICATION. (5) 1 X 15 PASSENGERS. (6) THE CONVEYANCE OF TAXI PASSENGERS. (7) AUTHORITY: 858 MOSSEL BAY - MOSSEL BAY FROM THE TAXI RANK IN MOSSEL BAY TO POINTS WITHIN THE MUNICIPAL AREA OF MOSSEL BAY AND RETURN. N1 MOSSEL BAY - STERKSPRUIT FROM MOSSEL BAY TAXI RANK MAYIXHALE STREET, KWANONQABA RANK, LEFT IN LOUIS FOURIE ROAD, LEFT INTO LINK ROAD ONTO N2 OFF-RAMP, GEORGE AIRPORT (MR347). JOIN TR101 TO BLANCO AND PROCEED WITH N9, UNIONDALE, WILLOWMORE, ABERDEEN, GRAAFF-REINETTE, MIDDELBURG, TURN LEFT JOIN R61, TO STEYNBURG, PROCEED STRAIGHT AND TURN LEFT, BURGERSDORP, ALIWAL NORTH, TURN LEFT, LADY GREY, TURN LEFT TO STERKSPRUIT AND RETURN, SUBJECT TO THE CONDITION THAT NO PASSENGERS ARE TO BE PICKED UP AFTER LEAVING MOSSEL BAY AND ON THE RETURN

JOURNEY THAT NO PASSENGERS ARE TO BE SET DOWN BEFORE REACHING MOSSEL BAY.

N2 MOSSEL BAY - UMTATA

FROM MOSSEL BAY TAXI RANK MAYIXHALE STREET, KWANONQABA RANK, LEFT IN LOUIS FOURIE ROAD, LEFT INTO LINK ROAD ONTO N2 OFF-RAMP, VIA GEORGE AIRPORT (MR347), JOIN TR101 TO BLANCO AND PROCEED WITH N9, UNIONDALE, WILLOWMORE, ABERDEEN, GRAAFF-REINETTE, TURN RIGHT TO CRADOCK, TARKASTAD, QUEENSTOWN, COFIMVABA, ENGCOBO, UMTATA AND RETURN SUBJECT TO THE CONDITION THAT NO PASSENGERS ARE TO BE PICKED UP AFTER LEAVING MOSSEL BAY AND ON THE RETURN JOURNEY THAT NO PASSENGERS TO BE SET DOWN BEFORE REACHING MOSSEL BAY. P79 MOSSELBAY - LUSIKISIKI

FROM MOSSEL BAY VIA N2, GEORGE, KNYSNA, PLETTENEBRG BAY, TSITSIKAMA, PORT ELIZABETH, UITENHAGE, COLCHESTER, CRADOCK, PORT ALFRED, GRAHAMSTOWN, PEDDIE, KING WILLIAMS TOWN, BISHO, KOMGA, BUTTERWORTH, IDUTYWA, UMTATA TO LUSIKISIKI AND RETURN. J9 MOSSELBAAI - OUDTSHOORN

J9 MOSSELBAAI - OUDTSHOORN

VANAF MOSSELBAAI TAXI STAANPLEK DRAAI REGS IN MARSHSTRAAT, DRAAI REGS LOUIS FOURIEWEG, OOR ROBINSENPAS, DRAAI REGS IN VOORTREKKERSTRAAT, LINKS IN ADDERLEYSTRAAT, LINKS IN BONDSTRAAT TOT BY UNIEPLEIN TAXI STAANPLEK OUDTSHOORN EN TERUG OOR DIESELFDE ROETE. V28 MOSSEL BAY - MITCHELL'S PLAIN

FROM MOSSEL BAY LONG DISTANCE TAXI RANK JOIN N2 VIA SWELLENDAM VIA HEIDELBERG VIA CALEDON VIA GRABOUW VIA SOMERSET WEST TO MITCHELL'S PLAIN LONG DISTANCE TAXI RANK AND RETURN ALONG THE SAME ROUTE. W84 MOSSEL BAY - PORT ELIZABETH (NORWICH RANK)

FROM MOSSEL BAY TAXI RANK JOIN N2 VIA GEORGE SMALL TOWNS AND VILLAGE / FARMS VIA WILDERNESS VIA SEDGEFIELD VIA KNYSNA VIA PLETTENBERG BAY VIA TSITSIKAMA VIA HUMANSDORP TO PORT ELIZABETH (NORWICH RANK) AND RETURN.

OP.8379350. (2) BEN BRANDAN GERTSE ID NO 9601025200086. (3) DISTRICT: OUDTSHOORN. POSTAL ADDRESS: 35 JOHNSON STREET, DYSSELSDORP, DYSSELSDORP, 6628. (4) ADDITIONAL AUTHORITY, PERMIT NO. 1882649/0 FROM BEN BRANDAN GERTSE (15 X PASSENGERS, DISTRICT: OUDTSHOORN). (5) 1 X 15 PASSENGERS. (6) THE CONVEYANCE OF OTHER. (7) AUTHORITY: Permit No. 1882649/0

ADDITIONAL AUTHORITY

868 DYSSELSDORP - DE RUST

FROM TAXI RANK AT MAIN POST OFFICE DYSSELDORP VIA N12 TO HERRIE SE PLEK AT MAIN STREET DE RUST AND RETURN ALONG THE SAME ROUTE. 905 DYSSELSDORP - OUDTHOORN

VANAF TAXI STAANPLEK TE HOOF POSKANTOOR DYSSELSDORP NA OMLIGGENDE PLASE WOLWEKLOOF, MIDDELPLAAS, WARMKRAAL, NEZ'S RIVIER, KAMMANASIE, ROOIHEUWEL OOR DIE OUDTSHOORN SPOORWEGSTASIE PAD, REGS IN LANGENHOVENWEG, OUDTSHOORN, IN HOOGSTRAAT, REGS IN REAGANSTRAAT, LINKS IN BOLAND BANK ARKADE TOT BY UNIEPLEIN OUDTSHOORN EN TERUG OOR DIESELFDE ROETE. 906 DYSSELSDORP - OUDTSHOORN

VANAF TAXI STAANPLEK TE HOOF POSKANTOOR DYSSELSDORP, LINKS IN OUDTSHOORNLAAN, REGS IN ASTERSTRAAT, LINKS IN LEEUBEKKIELAAN, FOUNTAIN VILLAGE VIEW DYSSELSDORP, OOR IN OUDTSHOORNLAAN, TERUG TOT BY DYSSELSWEG AANSLUITING, LINKS IN ADONISWEG, REGS IN KAMMANASIE PAD TOT BY N 12 AANSLUITING, LANGS N 12 MET OP- EN AFLAAI BY OUDTSHOORN BEGRAFPLAAS, OUDTSHOORN GHOLFBANE, REGS IN ST SAVIOURSTRAAT, DERICK FISH VOLSTRUIS PRODUKTE FABRIEK, TERUG IN VOORTREKKERWEG, SKOEN FABRIEK VOORTREKKERWEG, RADEMEYERS VOORTREKKERWEG, WESBANK, KKLK PARKWEG, KPA HOSPITAAL PARKWEG, INFANTERIE SKOOL PARKWEG, REGS IN VAN DER RIETSTRAAT, REGS IN KERKSTRAAT NA UNIESTRAAT OUDTSHOORN EN TERUG OOR DIESELFDE ROETE.

P58 DYSSELSDORP - GEORGE

VANAF DYSSELSDORP TAXI RANK, LINKS ADONISWEG, REGS ADONISWEG, LINKS N12 NASIONALE PAD, OOR IN VOORTREKKER WEG OUDTSHOORN, LINKS HOOGSTRAAT, LANGENHOVENWEG, OOR IN N12 VIA WABOOMSKRAAL DEUR OUTENIQUA BERG PAS OOR IN LANGENHOVENWEG, GEORGE HEBERNIASTRAAT REGS CRADOCKSTRAAT NA GEORGE TAXI RANK EN TERUG OOR DIESELFDE ROETE. P59 DYSSELSDORP - CALITZDORP

VANAF DYSSELSDORP TAXI RANK DYSSELSWEG, LINKS ADONISWEG, REGS NA N12, NASIONALE PAD LINKS AFDRAAI OOR IN VOORTREKKERWEG OUDTSHOORN, OOR OP DIE R62 OORWELBEDACHT, KRUNRIVIER OOR IN VOORTREKKERWEG CALITZDORP, REGS NA TAXI STAANPLEK GEMEENSKAPSAAL CALITZDORP EN TERUG. P60 DYSSELSDORP - OUDTSHOORN

VANAF DYSSELSDORP TAXI RANK DYSSELSWEG, LINKS ADONISWEG, REGS KAMMANASIE PAD LINKS OP N12, NASIONALE PAD OOR IN VOORTREKKERWEG OUDTSHOORN REGS ADDERLEYSTRAAT LINKS IN BONDSTRAAT NA OUDTSHOORN TAXI RANK EN TERUG.

OP.8379406. (2) PONI FRANCE SIPIWO FS ID NO 6302205922085. (3) DISTRICT: KNYSNA. POSTAL ADDRESS: P O. BOX 88, PLETTENBERG BAY, 6600. (4) ADDITIONAL AUTHORITY, PERMIT NO. 1789937/4 FROM PONI FRANCE SIPIWO FS (15 X PASSENGERS, DISTRICT: KNYSNA). (5) 1 X 15 PASSENGERS. (6) THE CONVEYANCE OF TAXI PASSENGERS. (7) AUTHORITY:

Permit No. 1789937/4 MINIBUS TAXI SERVICES ADDITIONAL AUTHORITY

X31 KWANOKUTHULA - KEURBOOMS

FROM KWANOKUTHULA TAXI RANK INTO SISHUBA STREET, RIGHT ONTO N2 RIGHT TO KEURBOOMS STAND AND RETURN ALONG THE SAME ROUTE. X41 KWANOKUTHULA - MARKETSQUARE

FROM THE TAXI RANK AT THE CORNER OF SKOSANA AND SISHUBA STREET, KWANOKUTHULA, INTO SISHUBA STREET, RIGHT INTO N2, ALONG N2, RIGHT INTO MARINE DRIVE, LEFT INTO SEAWITCH AVENUE, TO TAXI RANK IN PLETTENBERG BAY, FROM PLETTENBERG BAY TAXI RANK, LEFT INTO HIGH STREET, LEFT TO BEACON WAY, THROUGH INTO MARKET SQUARE AND RETURN ALONG THE SAME ROUTE. 088 KWANOKUTHULA - KHAYELITSHA

FROM KWANOKUTHULATAXI RANK TURN LEFT INTO SKOSANA STREET THEN RIGHT INTO SISHUBA STREET, PROCEED TO THE N2 AND TURN LEFT AT THE N2, PROCEED ON THE N2 VIA KNYSNA, VIA TEMBALETHU, VIA MOSSELBAY, PASS RIVERSDALE, PASS SWELLENDAM, PASS RIVIERSONDEREND, PASS GRABOUW VIA SOMERSET WEST, PROCEED TO KHAYELITSHA RANK, DROP OFF AND PICK UP AND RETURN VIA SAME ROUTE. 095 PLETTENBERG BAY - OUDTSHOORN

FROM PLETTENBERG BAY TAXI RANK VIA KNYSNA VIA MOSSELBAY PROCEED TO OUDTSHOORN TAXI RANK AND RETURN VIA THE SAME ROUTE. X39 PLETTENBERG BAY - GEORGE

FROM PLETTENBERG BAY TAXI RANK INTO MARINE DRIVE, LEFT ONTO N2 VIA KNYSNA, VIA SEDGEFIELD, VIA WILDERNESS, PROCEED TO GEORGE AND RETURN ALONG THE SAME ROUTE.

X40 PLETTENBERG BAY - MOSSELBAY

FROM PLETTENBERG BAY TAXI RANK, TURN RIGHT INTO MARINE DRIVE, LEFT ONTO N2, PROCEED VIA KNYSNA, VIA SEDGEFIELD, VIA WILDERNESS, VIA GEORGE, LEFT OFF N2 TO LANGEBERG MALL, TURN RIGHT AND PROCEED TO MOSSELBAY TAXI RANK AND RETURN ALONG THE SAME ROUTE.

OP.8379433. (2) SUPERBUS SERVICES CC ID NO 199102897823. (3) DISTRICT: WYNBERG. POSTAL ADDRESS: 57 CASTLE TOWN ROAD, WYNBERG, 7824. (4) NEW APPLICATION. (5) 1 X 15 PASSENGERS. (6) THE CONVEYANCE OF OTHER. (7) AUTHORITY: STAFF SERVICE (WOOLWORTHS)

THE CONVEYANCE OF STAFF FROM THEIR RESIDENCES SITUATED IN SOUTH PENINSULA, SOUTHERN SUBURBS, NORTHERN SUBURBS, CAPE FLATS AND WEST COAST TO THEIR PLACE OF EMPLOYMENT AT WOOLWORTHS - CAPE GATE AND RETURN AS PER TIMETABLE. TIMETABLE:

WEEKDAYS, WEEKENDS AND PUBLIC HOLIDAYS

01H00 - 02H30 20H00 - 22H00 STAFF SERVICE (TORRE PARTS & COMPONENTS)

THE CONVEYANCE OF STAFF FROM THEIR RESIDENCES SITUATED IN SOUTH PENINSULA, SOUTHERN SUBURBS, NORTHERN SUBURBS, CAPE FLATS AND WEST COAST TO THEIR PLACE OF EMPLOYMENT AT TORRE PARTS & COMPONENTS (PTY) LTD AND RETURN AS PER TIMETABLE. TIMETABLE:

WEEKDAYS: 19H00 - 20H30 20H00 - 21H30 WEEKENDS & HOLIDAYS: 05H45 - 07H30 15H00 - 17H00 STAFF SERVICE (WINCHESTER MANSIONS HOTEL)

THE CONVEYANCE OF STAFF FROM THEIR RESIDENCES SITUATED IN SOUTH PENINSULA, SOUTHERN SUBURBS, NORTHERN SUBURBS, CAPE FLATS AND WEST COAST TO THEIR PLACE OF EMPLOYMENT AT WINCHESTER MANSIONS HOTEL IN SEA POINT AND RETURN AS PER TIMETABLE. TIMETABLE:

WEEKDAYS, WEEKENDS AND HOLIDAYS:

23H00 TO 02H00 STAFF SERVICE (CAPE GRACE HOTEL)

THE CONVEYANCE OF STAFF FROM THEIR RESIDENCES SITUATED IN SOUTH PENINSULA, SOUTHERN SUBURBS, NORTHERN SUBURBS, CAPE FLATS AND WEST COAST TO THEIR PLACE OF EMPLOYMENT AT CAPE GRACE HOTEL AT THE V & A WATERFRONT AND RETURN AS PER TIMETABLE.

TIMETABLE:

THE CONVEYANCE OF STAFF FROM THEIR RESIDENCES SITUATED IN SOUTH PENINSULA, SOUTHERN SUBURBS, NORTHERN SUBURBS, CAPE FLATS AND WEST COAST TO THEIR PLACE OF EMPLOYMENT AT FAURECIA EMISSIONS CONTROL TECHNOLOGIES IN RETREAT AND RETURN AS PER TIMETABLE. TIMETABLE: (WEEKDAYS, WEEKENDS AND HOLIDAYS)

MORNINGS: 04H30 - 09H00 AFTERNOON: 12H30 - 17H30 EVENINGS: 18H30 - 20H30 NIGHT: 21H00 - 00H30 SCHOLAR SERVICE

THE CONVEYANCE OF SCHOLARS FROM THEIR RESIDENCES IN SOUTH PENINSULA, SOUTHERN SUBURBS, NORTHERN SUBURBS, CAPE FLATS AND WEST COAST TO THEIR RESPECTIVE SCHOOLS NAMELY UNITED HERZLIA SCHOOL, FISH HOEK HIGH SCHOOL, BERGVLIET PRIMARY SCHOOL, SHILOAH CHRISTIAN SCHOOL, RUSTENBERG GIRLS HIGH SCHOOL AND WYNBERG BOYS HIGH SCHOOL AND RETURN AS PER TIMETABLE. TIMETABLE:

MORNINGS: 06H00 TO 08H00 AFTERNOONS: 13H30 TO 18H00

OP.8379434. (2) SUPERBUS SERVICES CC ID NO 199102897823. (3) DISTRICT: WYNBERG. POSTAL ADDRESS: 57 CASTLE TOWN ROAD, WYNBERG, 7824. (4) NEW APPLICATION. (5) 1 X 15 PASSENGERS. (6) THE CONVEYANCE OF OTHER. (7) AUTHORITY: STAFF SERVICE (WOOLWORTHS)

THE CONVEYANCE OF STAFF FROM THEIR RESIDENCES SITUATED IN SOUTH PENINSULA, SOUTHERN SUBURBS, NORTHERN SUBURBS, CAPE FLATS AND WEST COAST TO THEIR PLACE OF EMPLOYMENT AT WOOLWORTHS - CAPE GATE AND RETURN AS PER TIMETABLE. TIMETABLE:

WEEKDAYS, WEEKENDS AND PUBLIC HOLIDAYS

01H00 - 02H30 20H00 - 22H00 STAFF SERVICE (TORRE PARTS & COMPONENTS)

THE CONVEYANCE OF STAFF FROM THEIR RESIDENCES SITUATED IN SOUTH PENINSULA, SOUTHERN SUBURBS, NORTHERN SUBURBS, CAPE FLATS AND WEST COAST TO THEIR PLACE OF EMPLOYMENT AT TORRE PARTS & COMPONENTS (PTY) LTD AND RETURN AS PER TIMETABLE. TIMETABLE:

WEEKDAYS: 19H00 - 20H30 20H00 - 21H30 WEEKENDS & HOLIDAYS: 05H45 - 07H30 15H00 - 17H00 STAFF SERVICE (WINCHESTER MANSIONS HOTEL)

THE CONVEYANCE OF STAFF FROM THEIR RESIDENCES SITUATED IN SOUTH PENINSULA, SOUTHERN SUBURBS, NORTHERN SUBURBS, CAPE FLATS AND WEST COAST TO THEIR PLACE OF EMPLOYMENT AT WINCHESTER MANSIONS HOTEL IN SEA POINT AND RETURN AS PER TIMETABLE. TIMETABLE:

WEEKDAYS, WEEKENDS AND HOLIDAYS:

23H00 TO 02H00 STAFF SERVICE (CAPE GRACE HOTEL)

THE CONVEYANCE OF STAFF FROM THEIR RESIDENCES SITUATED IN SOUTH PENINSULA, SOUTHERN SUBURBS, NORTHERN SUBURBS, CAPE FLATS AND WEST COAST TO THEIR PLACE OF EMPLOYMENT AT CAPE GRACE HOTEL AT THE V & A WATERFRONT AND RETURN AS PER TIMETABLE. TIMETABLE:

WEEKDAYS: 01H00 - 03H00

20H00 - 22H30 23H30 - 01H30 WEEKENDS & 01H00 - 03H00 HOLIDAYS 03H30 - 06H00 05H30 - 07H00 20H00 - 22H30 23H30 - 01H30 STAFF SERVICE (FAURECIA EMISSIONS CONTROL TECHNOLOGIES)

THE CONVEYANCE OF STAFF FROM THEIR RESIDENCES SITUATED IN SOUTH PENINSULA, SOUTHERN SUBURBS, NORTHERN SUBURBS, CAPE FLATS AND WEST COAST TO THEIR PLACE OF EMPLOYMENT AT FAURECIA EMISSIONS CONTROL TECHNOLOGIES IN RETREAT AND RETURN AS PER TIMETABLE. TIMETABLE: (WEEKDAYS, WEEKENDS AND HOLIDAYS)

MORNINGS: 04H30 - 09H00 AFTERNOON: 12H30 - 17H30 EVENINGS: 18H30 - 20H30 NIGHT: 21H00 - 00H30 SCHOLAR SERVICE

03H30 - 06H00

THE CONVEYANCE OF SCHOLARS FROM THEIR RESIDENCES IN SOUTH PENINSULA, SOUTHERN SUBURBS, NORTHERN SUBURBS, CAPE FLATS AND WEST COAST TO THEIR RESPECTIVE SCHOOLS NAMELY UNITED HERZLIA SCHOOL, FISH HOEK HIGH SCHOOL, BERGVLIET PRIMARY SCHOOL, SHILOAH CHRISTIAN SCHOOL, RUSTENBERG GIRLS HIGH SCHOOL AND WYNBERG BOYS HIGH SCHOOL AND RETURN AS PER TIMETABLE. TIMETABLE:

MORNINGS: 06H00 TO 08H00 AFTERNOONS: 13H30 TO 18H00

OP.8379435. (2) SUPERBUS SERVICES CC ID NO 199102897823. (3) DISTRICT: WYNBERG. POSTAL ADDRESS: 57 CASTLE TOWN ROAD, WYNBERG, 7824. (4) NEW APPLICATION. (5) 1 X 15 PASSENGERS. (6) THE CONVEYANCE OF OTHER. (7) AUTHORITY: STAFF SERVICE (WOOLWORTHS)

THE CONVEYANCE OF STAFF FROM THEIR RESIDENCES SITUATED IN SOUTH PENINSULA, SOUTHERN SUBURBS, NORTHERN SUBURBS, CAPE FLATS AND WEST COAST TO THEIR PLACE OF EMPLOYMENT AT WOOLWORTHS - CAPE GATE AND RETURN AS PER TIMETABLE. TIMETABLE:

WEEKDAYS, WEEKENDS AND PUBLIC HOLIDAYS

01H00 - 02H30 20H00 - 22H00 STAFF SERVICE (TORRE PARTS & COMPONENTS)

THE CONVEYANCE OF STAFF FROM THEIR RESIDENCES SITUATED IN SOUTH PENINSULA, SOUTHERN SUBURBS, NORTHERN SUBURBS, CAPE FLATS AND WEST COAST TO THEIR PLACE OF EMPLOYMENT AT TORRE PARTS & COMPONENTS (PTY) LTD AND RETURN AS PER TIMETABLE. TIMETABLE:

WEEKDAYS: 19H00 - 20H30 20H00 - 21H30 WEEKENDS & HOLIDAYS: 05H45 - 07H30 15H00 - 17H00 STAFF SERVICE (WINCHESTER MANSIONS HOTEL)

THE CONVEYANCE OF STAFF FROM THEIR RESIDENCES SITUATED IN SOUTH PENINSULA, SOUTHERN SUBURBS, NORTHERN SUBURBS, CAPE FLATS AND WEST COAST TO THEIR

PLACE OF EMPLOYMENT AT WINCHESTER MANSIONS HOTEL IN SEA POINT AND RETURN AS PER TIMETABLE TIMETABLE: WEEKDAYS, WEEKENDS AND HOLIDAYS: 23H00 TO 02H00 STAFF SERVICE (CAPE GRACE HOTEL) THE CONVEYANCE OF STAFF FROM THEIR RESIDENCES SITUATED IN SOUTH PENINSULA, SOUTHERN SUBURBS, NORTHERN SUBURBS, CAPE FLATS AND WEST COAST TO THEIR PLACE OF EMPLOYMENT AT CAPE GRACE HOTEL AT THE V & A WATERFRONT AND RETURN AS PER TIMETABLE. TIMETABLE: WEEKDAYS: 01H00 - 03H00 03H30 - 06H00 20H00 - 22H30 23H30 - 01H30 WEEKENDS & 01H00 - 03H00 HOLIDAYS 03H30 - 06H00 05H30 - 07H00 20H00 - 22H30 23H30 - 01H30 STAFF SERVICE (FAURECIA EMISSIONS CONTROL TECHNOLOGIES) THE CONVEYANCE OF STAFF FROM THEIR RESIDENCES SITUATED IN SOUTH PENINSULA, SOUTHERN SUBURBS, NORTHERN SUBURBS, CAPE FLATS AND WEST COAST TO THEIR PLACE OF EMPLOYMENT AT FAURECIA EMISSIONS CONTROL TECHNOLOGIES IN RETREAT AND RETURN AS PER TIMETABLE. TIMETABLE: (WEEKDAYS, WEEKENDS AND HOLIDAYS) MORNINGS: 04H30 - 09H00 AFTERNOON: 12H30 - 17H30 EVENINGS: 18H30 - 20H30 NIGHT: 21H00 - 00H30 SCHOLAR SERVICE THE CONVEYANCE OF SCHOLARS FROM THEIR RESIDENCES IN SOUTH PENINSULA, SOUTHERN SUBURBS, NORTHERN SUBURBS, CAPE FLATS AND WEST COAST TO THEIR RESPECTIVE SCHOOLS NAMELY UNITED HERZLIA SCHOOL, FISH HOEK HIGH SCHOOL, BERGVLIET PRIMARY SCHOOL, SHILOAH CHRISTIAN SCHOOL, RUSTENBERG GIRLS HIGH SCHOOL AND WYNBERG BOYS HIGH SCHOOL AND RETURN AS PER TIMETABLE. TIMETABLE: MORNINGS: 06H00 TO 08H00 AFTERNOONS: 13H30 TO 18H00 OP.8379436. (2) SUPERBUS SERVICES CC ID NO 199102897823. (3) DISTRICT: WYNBERG. POSTAL ADDRESS: 57 CASTLE TOWN ROAD, WYNBERG, 7824. (4) NEW APPLICATION. (5) 1 X 16 PASSENGERS. (6) THE CONVEYANCE OF OTHER. (7) AUTHORITY: STAFF SERVICE (WOOLWORTHS) THE CONVEYANCE OF STAFF FROM THEIR RESIDENCES SITUATED IN SOUTH PENINSULA, SOUTHERN SUBURBS, NORTHERN SUBURBS, CAPE FLATS AND WEST COAST TO THEIR PLACE OF EMPLOYMENT AT WOOLWORTHS - CAPE GATE AND RETURN AS PER TIMETABLE. TIMETABLE: WEEKDAYS, WEEKENDS AND PUBLIC HOLIDAYS 01H00 - 02H30

20H00 - 22H00

STAFF SERVICE (TORRE PARTS & COMPONENTS)

THE CONVEYANCE OF STAFF FROM THEIR RESIDENCES SITUATED IN SOUTH PENINSULA. SOUTHERN SUBURBS, NORTHERN SUBURBS, CAPE FLATS AND WEST COAST TO THEIR PLACE OF EMPLOYMENT AT TORRE PARTS & COMPONENTS (PTY) LTD AND RETURN AS PER TIMETABLE. TIMETABLE: WEEKDAYS: 19H00 - 20H30 20H00 - 21H30 WEEKENDS & HOLIDAYS: 05H45 - 07H30 15H00 - 17H00 STAFF SERVICE (WINCHESTER MANSIONS HOTEL) THE CONVEYANCE OF STAFF FROM THEIR RESIDENCES SITUATED IN SOUTH PENINSULA, SOUTHERN SUBURBS, NORTHERN SUBURBS, CAPE FLATS AND WEST COAST TO THEIR PLACE OF EMPLOYMENT AT WINCHESTER MANSIONS HOTEL IN SEA POINT AND RETURN AS PER TIMETABLE. TIMETABLE: WEEKDAYS. WEEKENDS AND HOLIDAYS: 23H00 TO 02H00 STAFF SERVICE (CAPE GRACE HOTEL) THE CONVEYANCE OF STAFF FROM THEIR RESIDENCES SITUATED IN SOUTH PENINSULA, SOUTHERN SUBURBS, NORTHERN SUBURBS, CAPE FLATS AND WEST COAST TO THEIR PLACE OF EMPLOYMENT AT CAPE GRACE HOTEL AT THE V & A WATERFRONT AND RETURN AS PER TIMETABLE. TIMETABLE: WEEKDAYS: 01H00 - 03H00 03H30 - 06H00 20H00 - 22H30 23H30 - 01H30 WEEKENDS & 01H00 - 03H00 03H30 - 06H00 HOLIDAYS 05H30 - 07H00 20H00 - 22H30 23H30 - 01H30 STAFF SERVICE (FAURECIA EMISSIONS CONTROL TECHNOLOGIES) THE CONVEYANCE OF STAFF FROM THEIR RESIDENCES SITUATED IN SOUTH PENINSULA, SOUTHERN SUBURBS, NORTHERN SUBURBS, CAPE FLATS AND WEST COAST TO THEIR PLACE OF EMPLOYMENT AT FAURECIA EMISSIONS CONTROL TECHNOLOGIES IN RETREAT AND RETURN AS PER TIMETABLE. TIMETABLE: (WEEKDAYS, WEEKENDS AND HOLIDAYS) MORNINGS: 04H30 - 09H00 AFTERNOON: 12H30 - 17H30 EVENINGS: 18H30 - 20H30 NIGHT: 21H00 - 00H30 SCHOLAR SERVICE THE CONVEYANCE OF SCHOLARS FROM THEIR RESIDENCES IN SOUTH PENINSULA, SOUTHERN SUBURBS, NORTHERN SUBURBS, CAPE FLATS AND WEST COAST TO THEIR RESPECTIVE SCHOOLS NAMELY UNITED HERZLIA SCHOOL, FISH HOEK HIGH SCHOOL, BERGVLIET PRIMARY SCHOOL, SHILOAH CHRISTIAN SCHOOL, RUSTENBERG GIRLS HIGH SCHOOL AND WYNBERG BOYS HIGH SCHOOL AND RETURN AS PER TIMETABLE. TIMETABLE:

MORNINGS: 06H00 TO 08H00

AFTERNOONS: 13H30 TO 18H00

WEEKDAYS, WEEKENDS AND PUBLIC HOLIDAYS

01H00 - 02H30 20H00 - 22H00 STAFF SERVICE (TORRE PARTS & COMPONENTS)

THE CONVEYANCE OF STAFF FROM THEIR RESIDENCES SITUATED IN SOUTH PENINSULA, SOUTHERN SUBURBS, NORTHERN SUBURBS, CAPE FLATS AND WEST COAST TO THEIR PLACE OF EMPLOYMENT AT TORRE PARTS & COMPONENTS (PTY) LTD AND RETURN AS PER TIMETABLE. TIMETABLE:

WEEKDAYS: 19H00 - 20H30 20H00 - 21H30 WEEKENDS & HOLIDAYS: 05H45 - 07H30 15H00 - 17H00 STAFF SERVICE (WINCHESTER MANSIONS HOTEL)

THE CONVEYANCE OF STAFF FROM THEIR RESIDENCES SITUATED IN SOUTH PENINSULA, SOUTHERN SUBURBS, NORTHERN SUBURBS, CAPE FLATS AND WEST COAST TO THEIR PLACE OF EMPLOYMENT AT WINCHESTER MANSIONS HOTEL IN SEA POINT AND RETURN AS PER TIMETABLE. TIMETABLE:

WEEKDAYS, WEEKENDS AND HOLIDAYS:

23H00 TO 02H00 STAFF SERVICE (CAPE GRACE HOTEL)

THE CONVEYANCE OF STAFF FROM THEIR RESIDENCES SITUATED IN SOUTH PENINSULA, SOUTHERN SUBURBS, NORTHERN SUBURBS, CAPE FLATS AND WEST COAST TO THEIR PLACE OF EMPLOYMENT AT CAPE GRACE HOTEL AT THE V & A WATERFRONT AND RETURN AS PER TIMETABLE. TIMETABLE:

WEEKDAYS: 01H00 - 03H00 03H30 - 06H00 20H00 - 22H30 23H30 - 01H30 WEEKENDS & 01H00 - 03H00 HOLIDAYS 03H30 - 06H00 05H30 - 07H00 20H00 - 22H30 23H30 - 01H30 STAFF SERVICE (FAURECIA EMISSIONS CONTROL TECHNOLOGIES)

THE CONVEYANCE OF STAFF FROM THEIR RESIDENCES SITUATED IN SOUTH PENINSULA, SOUTHERN SUBURBS, NORTHERN SUBURBS, CAPE FLATS AND WEST COAST TO THEIR PLACE OF EMPLOYMENT AT FAURECIA EMISSIONS CONTROL TECHNOLOGIES IN RETREAT AND RETURN AS PER TIMETABLE.

TIMETABLE: (WEEKDAYS, WEEKENDS AND HOLIDAYS)

MORNINGS: 04H30 - 09H00 AFTERNOON: 12H30 - 17H30 EVENINGS: 18H30 - 20H30 NIGHT: 21H00 - 00H30 SCHOLAR SERVICE

THE CONVEYANCE OF SCHOLARS FROM THEIR RESIDENCES IN SOUTH PENINSULA, SOUTHERN SUBURBS, NORTHERN SUBURBS, CAPE FLATS AND WEST COAST TO THEIR RESPECTIVE SCHOOLS NAMELY UNITED HERZLIA SCHOOL, FISH HOEK HIGH SCHOOL, BERGVLIET PRIMARY SCHOOL, SHILOAH CHRISTIAN SCHOOL, RUSTENBERG GIRLS HIGH SCHOOL AND WYNBERG BOYS HIGH SCHOOL AND RETURN AS PER TIMETABLE. TIMETABLE:

MORNINGS: 06H00 TO 08H00 AFTERNOONS: 13H30 TO 18H00

OP.8379438. (2) SUPERBUS SERVICES CC ID NO 199102897823. (3) DISTRICT: WYNBERG. POSTAL ADDRESS: 57 CASTLE TOWN ROAD, WYNBERG, 7824. (4) NEW APPLICATION. (5) 1 X 15 PASSENGERS. (6) THE CONVEYANCE OF OTHER. (7) AUTHORITY: STAFF SERVICE (WOOLWORTHS)

THE CONVEYANCE OF STAFF FROM THEIR RESIDENCES SITUATED IN SOUTH PENINSULA, SOUTHERN SUBURBS, NORTHERN SUBURBS, CAPE FLATS AND WEST COAST TO THEIR PLACE OF EMPLOYMENT AT WOOLWORTHS - CAPE GATE AND RETURN AS PER TIMETABLE. TIMETABLE:

WEEKDAYS, WEEKENDS AND PUBLIC HOLIDAYS

01H00 - 02H30 20H00 - 22H00 STAFF SERVICE (TORRE PARTS & COMPONENTS)

THE CONVEYANCE OF STAFF FROM THEIR RESIDENCES SITUATED IN SOUTH PENINSULA, SOUTHERN SUBURBS, NORTHERN SUBURBS, CAPE FLATS AND WEST COAST TO THEIR PLACE OF EMPLOYMENT AT TORRE PARTS & COMPONENTS (PTY) LTD AND RETURN AS PER TIMETABLE. TIMETABLE:

WEEKDAYS: 19H00 - 20H30 20H00 - 21H30 WEEKENDS & HOLIDAYS: 05H45 - 07H30 15H00 - 17H00 STAFF SERVICE (WINCHESTER MANSIONS HOTEL)

THE CONVEYANCE OF STAFF FROM THEIR RESIDENCES SITUATED IN SOUTH PENINSULA, SOUTHERN SUBURBS, NORTHERN SUBURBS, CAPE FLATS AND WEST COAST TO THEIR PLACE OF EMPLOYMENT AT WINCHESTER MANSIONS HOTEL IN SEA POINT AND RETURN AS PER TIMETABLE. TIMETABLE:

WEEKDAYS, WEEKENDS AND HOLIDAYS:

23H00 TO 02H00 STAFF SERVICE (CAPE GRACE HOTEL)

THE CONVEYANCE OF STAFF FROM THEIR RESIDENCES SITUATED IN SOUTH PENINSULA, SOUTHERN SUBURBS, NORTHERN SUBURBS, CAPE FLATS AND WEST COAST TO THEIR PLACE OF EMPLOYMENT AT CAPE GRACE HOTEL AT THE V & A WATERFRONT AND RETURN AS PER TIMETABLE. TIMETABLE:

WEEKDAYS: 01H00 - 03H00 03H30 - 06H00 20H00 - 22H30 23H30 - 01H30 WEEKENDS & 01H00 - 03H00 03H30 - 06H00 HOLIDAYS 05H30 - 07H00 20H00 - 22H30 23H30 - 01H30 STAFF SERVICE (FAURECIA EMISSIONS CONTROL TECHNOLOGIES) _____ THE CONVEYANCE OF STAFF FROM THEIR RESIDENCES SITUATED IN SOUTH PENINSULA, SOUTHERN SUBURBS, NORTHERN SUBURBS, CAPE FLATS AND WEST COAST TO THEIR PLACE OF EMPLOYMENT AT FAURECIA EMISSIONS CONTROL TECHNOLOGIES IN RETREAT AND RETURN AS PER TIMETABLE. TIMETABLE: (WEEKDAYS, WEEKENDS AND HOLIDAYS) MORNINGS: 04H30 - 09H00 AFTERNOON: 12H30 - 17H30 EVENINGS: 18H30 - 20H30 NIGHT: 21H00 - 00H30 SCHOLAR SERVICE THE CONVEYANCE OF SCHOLARS FROM THEIR RESIDENCES IN SOUTH PENINSULA, SOUTHERN SUBURBS, NORTHERN SUBURBS, CAPE FLATS AND WEST COAST TO THEIR RESPECTIVE SCHOOLS NAMELY UNITED HERZLIA SCHOOL, FISH HOEK HIGH SCHOOL, BERGVLIET PRIMARY SCHOOL, SHILOAH CHRISTIAN SCHOOL, RUSTENBERG GIRLS HIGH SCHOOL AND WYNBERG BOYS HIGH SCHOOL AND RETURN AS PER TIMETABLE. TIMETABLE: MORNINGS: 06H00 TO 08H00 AFTERNOONS: 13H30 TO 18H00 OP.8379439. (2) SUPERBUS SERVICES CC ID NO 199102897823. (3) DISTRICT: WYNBERG. POSTAL ADDRESS: 57 CASTLE TOWN ROAD, WYNBERG, 7824. (4) NEW APPLICATION. (5) 1 X 13 PASSENGERS. (6) THE CONVEYANCE OF OTHER. (7) AUTHORITY: STAFF SERVICE (WOOLWORTHS) THE CONVEYANCE OF STAFF FROM THEIR RESIDENCES SITUATED IN SOUTH PENINSULA. SOUTHERN SUBURBS, NORTHERN SUBURBS, CAPE FLATS AND WEST COAST TO THEIR PLACE OF EMPLOYMENT AT WOOLWORTHS - CAPE GATE AND RETURN AS PER TIMETABLE. TIMETABLE: WEEKDAYS, WEEKENDS AND PUBLIC HOLIDAYS _____ 01H00 - 02H30 20H00 - 22H00 STAFF SERVICE (TORRE PARTS & COMPONENTS) THE CONVEYANCE OF STAFF FROM THEIR RESIDENCES SITUATED IN SOUTH PENINSULA, SOUTHERN SUBURBS, NORTHERN SUBURBS, CAPE FLATS AND WEST COAST TO THEIR PLACE OF EMPLOYMENT AT TORRE PARTS & COMPONENTS (PTY) LTD AND RETURN AS PER TIMETABLE. TIMETABLE: WEEKDAYS: 19H00 - 20H30 20H00 - 21H30 WEEKENDS & HOLIDAYS: 05H45 - 07H30 15H00 - 17H00 STAFF SERVICE (WINCHESTER MANSIONS HOTEL) _____

THE CONVEYANCE OF STAFF FROM THEIR RESIDENCES SITUATED IN SOUTH PENINSULA, SOUTHERN SUBURBS, NORTHERN SUBURBS, CAPE FLATS AND WEST COAST TO THEIR PLACE OF EMPLOYMENT AT WINCHESTER MANSIONS HOTEL IN SEA POINT AND RETURN AS PER TIMETABLE. TIMETABLE: WEEKDAYS, WEEKENDS AND HOLIDAYS: 23H00 TO 02H00 STAFF SERVICE (CAPE GRACE HOTEL) THE CONVEYANCE OF STAFF FROM THEIR RESIDENCES SITUATED IN SOUTH PENINSULA, SOUTHERN SUBURBS, NORTHERN SUBURBS, CAPE FLATS AND WEST COAST TO THEIR PLACE OF EMPLOYMENT AT CAPE GRACE HOTEL AT THE V & A WATERFRONT AND RETURN AS PER TIMETABLE. TIMETABLE: WEEKDAYS: 01H00 - 03H00 03H30 - 06H00 20H00 - 22H30 23H30 - 01H30 WEEKENDS & 01H00 - 03H00 HOLIDAYS 03H30 - 06H00 05H30 - 07H00 20H00 - 22H30 23H30 - 01H30 STAFF SERVICE (FAURECIA EMISSIONS CONTROL TECHNOLOGIES) THE CONVEYANCE OF STAFF FROM THEIR RESIDENCES SITUATED IN SOUTH PENINSULA, SOUTHERN SUBURBS, NORTHERN SUBURBS, CAPE FLATS AND WEST COAST TO THEIR PLACE OF EMPLOYMENT AT FAURECIA EMISSIONS CONTROL TECHNOLOGIES IN RETREAT AND RETURN AS PER TIMETABLE. TIMETABLE: (WEEKDAYS, WEEKENDS AND HOLIDAYS) MORNINGS: 04H30 - 09H00 AFTERNOON: 12H30 - 17H30 EVENINGS: 18H30 - 20H30 NIGHT: 21H00 - 00H30 SCHOLAR SERVICE THE CONVEYANCE OF SCHOLARS FROM THEIR RESIDENCES IN SOUTH PENINSULA, SOUTHERN SUBURBS, NORTHERN SUBURBS, CAPE FLATS AND WEST COAST TO THEIR RESPECTIVE SCHOOLS NAMELY UNITED HERZLIA SCHOOL, FISH HOEK HIGH SCHOOL, BERGVLIET PRIMARY SCHOOL, SHILOAH CHRISTIAN SCHOOL, RUSTENBERG GIRLS HIGH SCHOOL AND WYNBERG BOYS HIGH SCHOOL AND RETURN AS PER TIMETABLE. TIMETABLE: MORNINGS: 06H00 TO 08H00 AFTERNOONS: 13H30 TO 18H00 OP.8379440. (2) SUPERBUS SERVICES CC ID NO 199102897823. (3) DISTRICT: WYNBERG. POSTAL ADDRESS: 57 CASTLE TOWN ROAD, WYNBERG, 7824. (4) NEW APPLICATION. (5) 1 X 16 PASSENGERS. (6) THE CONVEYANCE OF OTHER. (7) AUTHORITY: STAFF SERVICE (WOOLWORTHS) THE CONVEYANCE OF STAFF FROM THEIR RESIDENCES SITUATED IN SOUTH PENINSULA. SOUTHERN SUBURBS, NORTHERN SUBURBS, CAPE FLATS AND WEST COAST TO THEIR PLACE OF EMPLOYMENT AT WOOLWORTHS - CAPE GATE AND RETURN AS PER TIMETABLE. TIMETABLE:

WEEKDAYS, WEEKENDS AND PUBLIC HOLIDAYS

01H00 - 02H30 20H00 - 22H00

STAFF SERVICE (TORRE PARTS & COMPONENTS) THE CONVEYANCE OF STAFF FROM THEIR RESIDENCES SITUATED IN SOUTH PENINSULA, SOUTHERN SUBURBS, NORTHERN SUBURBS, CAPE FLATS AND WEST COAST TO THEIR PLACE OF EMPLOYMENT AT TORRE PARTS & COMPONENTS (PTY) LTD AND RETURN AS PER TIMETABLE. TIMETABLE: 19H00 - 20H30 WEEKDAYS: 20H00 - 21H30 WEEKENDS & HOLIDAYS: 05H45 - 07H30 15H00 - 17H00 STAFF SERVICE (WINCHESTER MANSIONS HOTEL) THE CONVEYANCE OF STAFF FROM THEIR RESIDENCES SITUATED IN SOUTH PENINSULA, SOUTHERN SUBURBS, NORTHERN SUBURBS, CAPE FLATS AND WEST COAST TO THEIR PLACE OF EMPLOYMENT AT WINCHESTER MANSIONS HOTEL IN SEA POINT AND RETURN AS PER TIMETABLE. TIMETABLE: WEEKDAYS, WEEKENDS AND HOLIDAYS: 23H00 TO 02H00 STAFF SERVICE (CAPE GRACE HOTEL) THE CONVEYANCE OF STAFF FROM THEIR RESIDENCES SITUATED IN SOUTH PENINSULA, SOUTHERN SUBURBS, NORTHERN SUBURBS, CAPE FLATS AND WEST COAST TO THEIR PLACE OF EMPLOYMENT AT CAPE GRACE HOTEL AT THE V & A WATERFRONT AND RETURN AS PER TIMETABLE. TIMETABLE: WEEKDAYS: 01H00 - 03H00 03H30 - 06H00 20H00 - 22H30 23H30 - 01H30 WEEKENDS & 01H00 - 03H00 HOLIDAYS 03H30 - 06H00 05H30 - 07H00 20H00 - 22H30 23H30 - 01H30 STAFF SERVICE (FAURECIA EMISSIONS CONTROL TECHNOLOGIES) THE CONVEYANCE OF STAFF FROM THEIR RESIDENCES SITUATED IN SOUTH PENINSULA, SOUTHERN SUBURBS, NORTHERN SUBURBS, CAPE FLATS AND WEST COAST TO THEIR PLACE OF EMPLOYMENT AT FAURECIA EMISSIONS CONTROL TECHNOLOGIES IN RETREAT AND RETURN AS PER TIMETABLE. TIMETABLE: (WEEKDAYS, WEEKENDS AND HOLIDAYS) MORNINGS: 04H30 - 09H00 AFTERNOON: 12H30 - 17H30 EVENINGS: 18H30 - 20H30 NIGHT: 21H00 - 00H30 SCHOLAR SERVICE THE CONVEYANCE OF SCHOLARS FROM THEIR RESIDENCES IN SOUTH PENINSULA, SOUTHERN SUBURBS, NORTHERN SUBURBS, CAPE FLATS AND WEST COAST TO THEIR RESPECTIVE SCHOOLS NAMELY UNITED HERZLIA SCHOOL, FISH HOEK HIGH SCHOOL, BERGVLIET PRIMARY SCHOOL, SHILOAH CHRISTIAN SCHOOL, RUSTENBERG GIRLS HIGH SCHOOL AND WYNBERG BOYS HIGH SCHOOL AND RETURN AS PER TIMETABLE. TIMETABLE:

MORNINGS: 06H00 TO 08H00 AFTERNOONS: 13H30 TO 18H00

OP.8379581. (2) ELLERS PATRICK FRANCOIS PETER PFP ID NO 6704135161082. (3) DISTRICT: KUILSRIVIER. POSTAL ADDRESS: 16 CRESSEL STREET, SAREPTA, KUILSRIVER, 7580. (4) NEW APPLICATION. (5) 1 X 16 PASSENGERS. (6) THE CONVEYANCE OF OTHER. (7) AUTHORITY: CHARTER SERVICE

FROM PICK UP POINTS SITUATED WITHIN A RADIUS OF 35 KILOMETRES FROM PLACES BUSINESS SITUATED AT 16 CRESSEL STREET, DESHAMDOM, KUILSRIVER TO POINTS WITHIN THE REPUBLIC OF SOUTH AFRICA AND RETURN. STAFF SERVICE

THE CONVEYANCE OF STAFF FROM THEIR PLACES OF RESIDENCE SITUATED IN EERSTE RIVER, MFULENI, KUILSRIVER, WESBANK, DELFT, BELHAR, BELLVILLE, RAVENSMEAD, KRAAIFONTEIN, WALACEDENE, BLOEKOMBOS, DURBANVILLE, KHAYELITSHA AND LANGA TO THEIR PLACE OF EMPLOYMENT NAMELY SHOPRITE CHECKERS AND RETURN. TIME TABLE

MORNING: 03H00 - 06H30 EVENING: 20H00 - 23H00 SCHOLAR SERVICE

THE CONVEYANCE OF LEARNERS FROM THEIR PLACES OF RESIDENCE SITUATED IN ZEVENWACHT, HIGHBURY PARK, SUMMERVILLE, BARDALE PHASE 1 AND 2, BLACKHEATH, DELFT, JAGTERSHOF, BELHAR AND KUILSRIVER TO THIER RESPECTIVE SCHOOLS NAMELY ROUXVILLE PRIMARY SCHOOL AND BET-EL SCHOOL FOR EPILEPTICS AND RETURN. TIME TABLE

MORNING: 05H30 - 08H00 AFTERNOON: 12H15 - 18H30

OP.8379918. (2) LEMCO TRANSPORT (PTY) LTD ID NO 201202585307. (3) DISTRICT: GOODWOOD. POSTAL ADDRESS: 54 VICTORY AVENUE, PINELANDS, CAPE TOWN, 7405 C/O MR G J SPEELMAN P O BOX 328, ELSIES RIVER, 7490. (4) NEW APPLICATION. (5) 1 X 4 PASSENGERS. (6) THE CONVEYANCE OF OTHER. (7) AUTHORITY:

CHARTER SERVICE

FROM PICK UP POINTS WITHIN A RADIUS OF 30 KILOMETRES FROM PLACE OF BUSINESS SITUATED AT 54 VICTORY AVENUE, PINELANDS TO POINTS WITHIN THE REPUBLIC OF SOUTH AFRICA AND RETURN.

OP.8379950. (2) VUSANI TEMBA ARNOLD TA ID NO 5806105614080. (3) DISTRICT: WORCESTER. POSTAL ADDRESS: P.O. BOX 397, HIGH STREET, WORCESTER, 6850. (4) NEW APPLICATION. (5) 1 X 16 PASSENGERS. (6) THE CONVEYANCE OF TAXI PASSENGERS. (7) AUTHORITY: 972 WORCESTER - WORCESTER

FROM TAXI RANK AT MUNNIKENJIN CENTRE WORCESTER TO BLOCHS INTO DURBAN STREET TO OK BAZAARS INTO MAIN STREET INTO GREY STREET LEFT INTO ALLISTER ROAD STRAIGHT INTO WEST MINISTER STREET LEFT INTO EXCELSIOR ROAD RIGHT INTO FISCHER STREET RIGHT INTO MARK STREET RIGHT INTO DANIEL STREET LEFT INTO SPRINGVELD STREET LEFT NEETLING STREET LEFT INTO HUYSTEEN STREET RIGHT INTO VILJOEN STREET LEFT INTO HOOG STREET AND RETURN TO MUNNIKSENJIN CENTRE RETURN INTO DURBAN STREET DOWN INTO LE SEUER STREET RIGHT INTO SAMPSON STREET INTO VILLIERSDORP ROAD RIGHT INTO ALBATROS STREET LEFT INTO FISANT STREET RIGHT INTO ALBATROS STREET LEFT INTO VILLIERSDORP ROAD RIGHT INTO DURBAN STREET AND RETURN TO MUNNIKSENJIN CENTRE. 992 ZWELENTEMBA - WORCESTER

FROM TAXI RANK AT ZWELENTEMBA, INTO POLLET DRIVE, LEFT INTO HIGH STREET, LEFT INTO GREY STREET, RIGHT INTO RUSSELL STREET, LEFT INTO PORTER STREET,

LEFT INTO DURBAN STREET, RIGHT INTO GREY STREET TO TAXI RANK AT MUNNIKS ENGINE CENTRE WORCESTER AND RETURN VIA DURBAN STREET, LEFT INTO VAN RIEBEECK STREET, RIGHT INTO HIGH STREET, RIGHT INTO POLLET DRIVE, LEFT INTO MAYINJANA AVENUE, RIGHT INTO NDZITSHE ROAD, RIGHT INTO FULANG STREET, RIGHT INTO MAKOALA ROAD, RIGHT INTO THEOHA AVENUE TO RANK AT ZWELENTEMBA. A87 WORCESTER - BELLVILLE

FROM TAXI RANK AT TULBACH STREET WORCESTER INTO TRAPPE STREET RIGHT INTO TRAPPE STREET TILL N1 INTERSECTION LEFT ONTO N1 ALONG N1 THROUGH THE TUNNEL TILL BELLVILLE/DURBANVILLE TURN OFF LEFT INTO INTO DURBAN ROAD ALONG DURBAN ROAD LEFT INTO STASIE ROAD TILL TAXI RANK AT BELLVILLE AND RETURN ALONG THE SAME ROUTE.

C39 WORCESTER - QUEENSTOWN

FROM TAXI RANK IN TULBAGH STREET WORCESTER, RIGHT INTO TULBAGH STREET, LEFT INTO BARING STREET, LEFT INTO KERK STREET, LEFT INTO RIEBEECK STREET, RIGHT ONTO N1, ALONG N1 TO BEAUFORT WEST, IN DONKIN STREET, RIGHT INTO VOORTEKKER STREET, INTO R61, ALONG R61 TO ABERDEEN, LEFT ONTO R57 TO GRAAFF REINET, INTO KOLLEGE STREET TO CHURCH STREET GRAAFF REINET, RIGHT TO CALEDON STREET, ALONG R57, THEN ALONG THE R61 TO CRADOCK, INTO MORTIMER STREET CRADOCK, ALONG R32 TO COOKHOUSE, BACK ALONG R32 TO CRADOCK, THEN ALONG R61 TO QUEENSTOWN, RIGHT INTO ROBERTSON ROAD, RIGHT INTO CALDERWOOD STREET TO TAXI RANK IN CALDERWOOD STREET QUEENSTOWN AND RETURN ALONG THE SAME ROUTE. G29 GONIWE PARK VILLIERSDORP - WORCESTER

FROM TAXI RANK AT TELEPHONE BOOTH AT GONIWE PARK VILLIERSDORP RIGHT INTO MAMESILLA STREET LEFT INTO BUITEKANT STREET ALONG VILLIERSDORP ROAD (R43) ALONG MAIN ROAD 298 (OLD RAWSONVILLE ROAD ALONG DURBAN STREET RIGHT INTO LESUER STREET TILL TAXI RANK AT LESUEUR STREET WORCESTER AND RETURN ALONG THE SAME ROUTE.

C48 WORCESTER - STERKSPRUIT

FROM TAXI RANK IN TULBAGH STREET WORCESTER, RIGHT INTO TULBAGH STREET, LEFT INTO BARING STREET, LEFT INTO KERK STREET, LEFT INTO RIEBEECK STREET, RIGHT ONTO N1, ALONG N1 TO COLESBERG, RIGHT ONTO R58, ALONG R58 TO LADY GREY, INTO R605 TO TAXI RANK IN STERKSPRUIT AND RETURN ALONG THE SAME ROUTE. C40 WORCESTER - COFFEE BAY

FROM TAXI RANK IN TULBAGH STREET WORCESTER, RIGHT INTO TULBAGH STREET, LEFT INTO BARING STREET, LEFT INTO KERK STREET, LEFT INTO RIEBEECK STREET, RIGHT ONTO N1, ALONG N1 TO BEAUFORT WEST, IN DONKIN STREET, RIGHT INTO VOORTEKKER STREET, INTO R61, ALONG R61 TO ABERDEEN, LEFT ONTO R57 TO GRAAFF REINET, INTO KOLLEGE STREET TO CHURCH STREET GRAAFF REINET, RIGHT TO CALEDON STREET, ALONG R57, THEN ALONG THE R61 TO CRADOCK, INTO MORTIMER STREET CRADOCK, ALONG R32 TO COOKHOUSE, BACK ALONG R32 TO CRADOCK, THEN ALONG R61 TO QUEENSTOWN, RIGHT INTO ROBERTSON ROAD, RIGHT INTO CALDERWOOD STREET TO TAXI RANK IN CALDERWOOD STREET QUEENSTOWN, RIGHT INTO CATHCART ROAD, ALONG R61 THROUGH COFIMVABA, ENCOBO, UMTATA TO COFFEE BAY AND RETURN ALONG THE SAME ROUTE.

C41 WORCESTER - CALA

FROM TAXI RANK IN TULBAGH STREET WORCESTER, RIGHT INTO TULBAGH STREET, LEFT INTO BARING STREET, LEFT INTO KERK STREET, LEFT INTO RIEBEECK STREET, RIGHT ONTO N1, ALONG N1 TO BEAUFORT WEST, IN DONKIN STREET, RIGHT INTO VOORTEKKER STREET, INTO R61, ALONG R61 TO GRAAFF REINETT, ALONG R63 TO DIMBAZA, ONTO N2 TO KING WILLIAM'S TOWN, ALONG R30 TO QUEENSTOWN, ALONG R393 TO CALA AND RETURN ALONG THE SAME ROUTE.

C42 WORCESTER - MOUNT FLETCHER

FROM TAXI RANK IN TULBAGH STREET WORCESTER, RIGHT INTO TULBAGH STREET, LEFT INTO BARING STREET, LEFT INTO KERK STREET, LEFT INTO RIEBEECK STREET, RIGHT ONTO N1, ALONG N1 TO HANOVER, RIGHT INTO R32 TO MIDDLEBURG, ALONG THE R56

TO MACLEAR, RIGHT ON R396 TO TSOLO, LEFT ONTO N2 TO HARDING, RETURN ONTO N2 TO KOKSTAD, ONTO R56 TO MOUNT FLETCHER AND RETURN ALONG THE SAME ROUTE. C43 WORCESTER - IDUTYWA

FROM TAXI RANK IN TULBAGH STREET WORCESTER, RIGHT INTO TULBAGH STREET, LEFT INTO BARING STREET, OVER KERK STREET, LEFT INTO HIGH STREET, RIGHT ONTO R60 THROUGH ROBERTSON AND ASHTON, RIGHT TO SWELLENDAM, LEFT ONTO N2, ALONG N2 TO COLCHESTER, RIGHT INTO R72 TO EAST LONDON, LEFT ONTO N2 TO IDUTYWA AND RETURN ALONG THE SAME ROUTE. C44 WORCESTER - DORDRECHT

FROM TAXI RANK IN TULBAGH STREET WORCESTER, RIGHT INTO TULBAGH STREET, LEFT INTO BARING STREET, LEFT INTO KERK STREET, LEFT INTO RIEBEECK STREET, RIGHT ONTO N1, ALONG N1 TO BEAUFORT WEST, IN DONKIN STREET, RIGHT INTO VOORTEKKER STREET, INTO R61, ALONG R61 TO ABERDEEN, LEFT ONTO R57 TO GRAAFF REINET, INTO KOLLEGE STREET TO CHURCH STREET GRAAFF REINET, RIGHT TO CALEDON STREET, ALONG R57, THEN ALONG THE R61 TO CRADOCK, INTO MORTIMER STREET CRADOCK, ALONG R32 TO COOKHOUSE, LEFT ONTO R61 THROUGH TARKASTAD, LEFT INTO CATHCART ROAD, LEFT TO DORDRECHT TO TAXI RANK AT DORDRECHT AND RETURN ALONG THE SAME ROUTE.

C45 WORCESTER - INDWE

FROM TAXI RANK IN TULBAGH STREET WORCESTER, RIGHT INTO TULBAGH STREET, LEFT INTO BARING STREET, LEFT INTO KERK STREET, LEFT INTO RIEBEECK STREET, RIGHT ONTO N1, ALONG N1 TO HANOVER, RIGHT INTO R32 TO MIDDELBURG, INTO R56 TO LADY FRERE, INTO R396 TO TAXI RANK IN INDWE AND RETURN ALONG THE SAME ROUTE.

C46 WORCESTER - KING WILLIAMSTOWN

FROM TAXI RANK IN TULBAGH STREET WORCESTER, RIGHT INTO TULBAGH STREET, LEFT INTO BARING STREET, OVER KERK STREET, LEFT INTO HIGH STREET, RIGHT ONTO R60 THROUGH ROBERTSON AND ASHTON, RIGHT TO SWELLENDAM, LEFT ONTO N2, ALONG N2 TO TAXI RANK IN KING WILLIAMSTOWN AND RETURN ALONG THE SAME ROUTE. C47 WORCESTER - BUTTERWORTH

FROM TAXI RANK IN TULBAGH STREET WORCESTER, RIGHT INTO TULBAGH STREET, LEFT INTO BARING STREET, LEFT INTO KERK STREET, LEFT INTO RIEBEECK STREET, RIGHT ONTO N1, ALONG N1 TO BEAUFORT WEST, IN DONKIN STREET, RIGHT INTO VOORTEKKER STREET, INTO R61, ALONG R61 TO ABERDEEN, LEFT ONTO R57 TO GRAAFF-REINET, ALONG R57 TO TAXI RANK IN WELLOW VALLEY STREET BUTTERWORTH AND RETURN ALONG THE SAME ROUTE.

F5 WORCESTER - MDANTSANE

FROM TAXI RANK IN TULBAGH STREET WORCESTER, LEFT INTO TULBAGH STREET, RIGHT INTO BARING STREET, LEFT INTO KERK STREET, LEFT INTO RIEBEECK STREET, RIGHT ONTO N1, ALONG N1 TO BEAUFORT WEST, RIGHT INTO R61, ALONG R61 TOWARDS GRAAFF REINETTE, TURN RIGHT TO PPORT ELIZABETH, THROUGH JANSENVILLE, SOMERSET EAST, ADELAIDE, FORT BEAUFORT, MADALA, ALICE, KING WILLIAMS TOWN TO MDANTSANE AND RETURN ALONG THE SAME ROUTE. E82 WORCESTER - UMTATA

FROM TAXI RANK IN TULBAGH STREET WORCESTER, LEFT INTO TULBAGH STREET, RIGHT INTO BARING STREET, LEFT INTO KERK STREET, LEFT INTO RIEBEECK STREET, RIGHT ONTO N1, ALONG N1 TO BEAUFORT WEST, IN DONKIN STREET, RIGHT INTO VOORTEKKER STREET, INTO R61, ALONG R61 TO ABERDEEN, LEFT ONTO R57 TO GRAAFF REINET, INTO KOLLEGE STREET TO CHURCH STREET GRAAFF REINET, RIGHT TO CALEDON STREET, ALONG R57, THEN ALONG THE R61 TO CRADOCK, INTO MORTIMER STREET CRADOCK, ALONG R32 TO COOKHOUSE, BACK ALONG R32 TO CRADOCK, THEN ALONG R61 TO QUEENSTOWN, RIGHT INTO ROBERTSON ROAD, RIGHT INTO CALDERWOOD STREET TO TAXI RANK IN CALDERWOOD STREET QUEENSTOWN, RIGHT INTO CATHCART ROAD, ALONG R61 TO TAXI RANK IN UMTATA AND RETURN ALONG THE SAME ROUTE. H65 RAWSONVILLE - SLANGHOEK FROM RAWSONVILLE POST OFFICE INTO RIEBEECK STREET LEFT ONTO THE DR1398 ROUTE CROSS THE OLD N1 TO SLANGHOEK AND RETURN. H66 RAWSONVILLE - VOORSORG - LOUWSHOEK

FROM RAWSONVILLE POST OFFICE CROSS INTO RIEBEECK STREET ONTO THE R43 WORCESTER ROAD, RIGHT WITH DR1389 TO VOORSORG AND LOUWSHOEK AND RETURN. H67 RAWSONVILLE - GOUDINI

FROM RAWSONVILLE POST OFFICE CROSS INTO RIEBEECK STREET CROSS INTO OLD N1 TILL MAIN ROAD 298 GOUDINI AND RETURN. H68 RAWSONVILLE - WORCESTER

FROM RAWSONVILLE POST OFFICE INTO RIEBEECK STREET TO WORCESTER WITH R43 WHICH BECOMES DURBAN STREET RIGHT INTO GREY STREET TO TAXI RANK AT MUNNIKS ENGIN CENTRE, WORCESTER AND RETURN. S10 WORCESTER - RAWSONVILLE

FROM WORCESTER MUNNIKS ENGIN CENTRE TAXI RANK RIGHT INTO GREY STREET RIGHT INTO DURBAN STREET ONTO R43 TO TAXI RANK IN RIEBEECK STREET, RAWSONVILLE POST OFFICE AND RETURN ALONG THE SAME ROUTE. R86 WORCESTER - BRANDWACHT

FROM TAXI RANK AT MUNNIK ENGIN CENTRE AT GREY STREET LEFT INTO HOOG STREET RIGHT INTO TRAPPER STREET TILL N1 INTERSECTION CROSS N1 TO BRANDWACHT TILL BRANDWACHT AND RETURN. R87 WORCESTER - BREERIVIER

FROM TAXI RANK AT MUNNIK ENGIN CENTRE AT GREY STREET LEFT INTO RUSSEL STREET RIGHT INTO NAPIER STREET LEFT INTO HOOG STREET RIGHT INTO TRAPPER STREET TILL N1 INTERSECTION LEFT ONTO N1 RIGHT ONTO R43 TO OLIFANTSBERG GOUDINI BOTHASHAL BREERIVER AND RETURN. R88 WORCESTER - DE WET

FROM TAXI RANK AT MUNNIK ENGIN CENTRE AT GREY STREET WORCESTER INTO ADDERLEY STREET RIGHT INTO HOOG STREET LEFT INTO N1 TILL DE WET AND RETURN LEFT CROSS N1 TURN LEFT CROSS THE BRIDGE AND SERVICE THE SURROUNDED FARM

LEFT CROSS N1 TURN LEFT CROSS THE BRIDGE AND SERVICE THE SURROUNDED FARMS OVERHEK FARMS AND RETURN ALONG THE SAME ROUTE TO MUNNIK ENGIN CENTRE AT GREY STREET WORCESTER. R90 WORCESTER - BOSSIESVELD

FROM TAXI RANK AT MUNNIK ENGIN CENTRE AT GREY STREET WORCESTER LEFT INTO DURBAN STREET LEFT ONTO R43 VILLIERSDORP PAN AANDEDOONS, KWAGGASKLOOF, MODDERGATE STETEIN TILL BOSSIESVELD FARMS AND RETURN WITH SAME ROUTE. R43 TUIN STREET MALMESBURY - WESBANK MALMESBURY

FROM TAXI RANK AT TUIN STREET MALMESBURY RIGHT INTO BOKOMO ROAD INTO DARLING ROAD PROCEED TO POINTS WITHIN THE SUBURB OF WESBANK SITUATED WITHIN THE MUNICIPAL AREA OF MALMESBURY AND RETURN. R46 CAPE AGULHAS - BREDASDORP

FROM CAPE AGULHAS TO BREDASDORP TAXI FROM RANK IN MAIN ROAD STRUISBAAI TO BREDASDORP TO THE TAXI RANK AT CORNER SEALY STREET AND DIRKY UYS STREET BREDASDORP AND RETURN.

OP.8379952. (2) VUSANI TEMBA ARNOLD TA ID NO 5806105614080. (3) DISTRICT: WORCESTER. POSTAL ADDRESS: P.O. BOX 397, HIGH STREET, WORCESTER, 6850. (4) NEW APPLICATION. (5) 1 X 16 PASSENGERS. (6) THE CONVEYANCE OF TAXI PASSENGERS. (7) AUTHORITY: H65 RAWSONVILLE - SLANGHOEK

FROM RAWSONVILLE POST OFFICE INTO RIEBEECK STREET LEFT ONTO THE DR1398 ROUTE CROSS THE OLD N1 TO SLANGHOEK AND RETURN.

H66 RAWSONVILLE - VOORSORG - LOUWSHOEK

FROM RAWSONVILLE POST OFFICE CROSS INTO RIEBEECK STREET ONTO THE R43 WORCESTER ROAD, RIGHT WITH DR1389 TO VOORSORG AND LOUWSHOEK AND RETURN. H67 RAWSONVILLE - GOUDINI

FROM RAWSONVILLE POST OFFICE CROSS INTO RIEBEECK STREET CROSS INTO OLD N1 TILL MAIN ROAD 298 GOUDINI AND RETURN. H68 RAWSONVILLE - WORCESTER

FROM RAWSONVILLE POST OFFICE INTO RIEBEECK STREET TO WORCESTER WITH R43 WHICH BECOMES DURBAN STREET RIGHT INTO GREY STREET TO TAXI RANK AT MUNNIKS ENGIN CENTRE, WORCESTER AND RETURN. S10 WORCESTER - RAWSONVILLE

FROM WORCESTER MUNNIKS ENGIN CENTRE TAXI RANK RIGHT INTO GREY STREET RIGHT INTO DURBAN STREET ONTO R43 TO TAXI RANK IN RIEBEECK STREET, RAWSONVILLE POST OFFICE AND RETURN ALONG THE SAME ROUTE. R86 WORCESTER - BRANDWACHT

FROM TAXI RANK AT MUNNIK ENGIN CENTRE AT GREY STREET LEFT INTO HOOG STREET RIGHT INTO TRAPPER STREET TILL N1 INTERSECTION CROSS N1 TO BRANDWACHT TILL BRANDWACHT AND RETURN. R87 WORCESTER - BREERIVIER

FROM TAXI RANK AT MUNNIK ENGIN CENTRE AT GREY STREET LEFT INTO RUSSEL STREET RIGHT INTO NAPIER STREET LEFT INTO HOOG STREET RIGHT INTO TRAPPER STREET TILL N1 INTERSECTION LEFT ONTO N1 RIGHT ONTO R43 TO OLIFANTSBERG GOUDINI BOTHASHAL BREERIVER AND RETURN. R88 WORCESTER - DE WET

FROM TAXI RANK AT MUNNIK ENGIN CENTRE AT GREY STREET WORCESTER INTO ADDERLEY STREET RIGHT INTO HOOG STREET LEFT INTO N1 TILL DE WET AND RETURN LEFT CROSS N1 TURN LEFT CROSS THE BRIDGE AND SERVICE THE SURROUNDED FARMS OVERHEK FARMS AND RETURN ALONG THE SAME ROUTE TO MUNNIK ENGIN CENTRE AT GREY STREET WORCESTER. R89 WORCESTER - NUY

VANAF TAXI HOU AREA GELEE TE MUNNIKS ENJIN SENTRUM TE GREYSTRAAT WORCESTER REGS IN DURBANSTRAAT REGS IN R60 TOT BY NUY, LINKS TOT IN NUY PLASE EN TERUG TOT BY OVERHEK, LINKS TOT BY AANDEDOORNS PLASE IN R43 REGS IN AANDEDOORNS PAD GREYSTRAAT LINKS DURBANSTRAAT TOT BY BLOCK IN DURBANSTRAAT EN TERUG.

R90 WORCESTER - BOSSIESVELD

FROM TAXI RANK AT MUNNIK ENGIN CENTRE AT GREY STREET WORCESTER LEFT INTO DURBAN STREET LEFT ONTO R43 VILLIERSDORP PAN AANDEDOONS, KWAGGASKLOOF, MODDERGATE STETEIN TILL BOSSIESVELD FARMS AND RETURN WITH SAME ROUTE. R91 WORCESTER - HAMANSHOF SHOP

FROM TAXI RANK AT MUNNIK ENGIN CENTRE AT GREY STREET WORCESTER LEFT INTO GREY STREET INTO AANDEDOORNS ROAD LEFT ONTO R43 TO VILLIERSDORP LEFT ONTO THE P1349 ROAD TILL HAMANSHOF SHOP AND RETURN ALONG THE SAME ROUTE RIGHT ONTO THE 01357 ROAD TO ALFALFA FARMS, HOUMOET FARMS AND RETURN ALONG THE SAME ROUTE.

F5 WORCESTER - MDANTSANE

FROM TAXI RANK IN TULBAGH STREET WORCESTER, LEFT INTO TULBAGH STREET, RIGHT INTO BARING STREET, LEFT INTO KERK STREET, LEFT INTO RIEBEECK STREET, RIGHT ONTO N1, ALONG N1 TO BEAUFORT WEST, RIGHT INTO R61, ALONG R61 TOWARDS GRAAFF REINETTE, TURN RIGHT TO PPORT ELIZABETH, THROUGH JANSENVILLE, SOMERSET EAST, ADELAIDE, FORT BEAUFORT, MADALA, ALICE, KING WILLIAMS TOWN TO MDANTSANE AND RETURN ALONG THE SAME ROUTE. R46 CAPE AGULHAS - BREDASDORP

FROM CAPE AGULHAS TO BREDASDORP TAXI FROM RANK IN MAIN ROAD STRUISBAAI TO BREDASDORP TO THE TAXI RANK AT CORNER SEALY STREET AND DIRKY UYS STREET BREDASDORP AND RETURN. R43 TUIN STREET MALMESBURY - WESBANK MALMESBURY

FROM TAXI RANK AT TUIN STREET MALMESBURY RIGHT INTO BOKOMO ROAD INTO DARLING ROAD PROCEED TO POINTS WITHIN THE SUBURB OF WESBANK SITUATED WITHIN THE MUNICIPAL AREA OF MALMESBURY AND RETURN. C39 WORCESTER - QUEENSTOWN

FROM TAXI RANK IN TULBAGH STREET WORCESTER, RIGHT INTO TULBAGH STREET, LEFT INTO BARING STREET, LEFT INTO KERK STREET, LEFT INTO RIEBEECK STREET, RIGHT ONTO N1, ALONG N1 TO BEAUFORT WEST, IN DONKIN STREET, RIGHT INTO VOORTEKKER STREET, INTO R61, ALONG R61 TO ABERDEEN, LEFT ONTO R57 TO GRAAFF REINET, INTO KOLLEGE STREET TO CHURCH STREET GRAAFF REINET, RIGHT TO CALEDON STREET, ALONG R57, THEN ALONG THE R61 TO CRADOCK, INTO MORTIMER STREET CRADOCK, ALONG R32 TO COOKHOUSE, BACK ALONG R32 TO CRADOCK, THEN ALONG R61 TO QUEENSTOWN, RIGHT INTO ROBERTSON ROAD, RIGHT INTO CALDERWOOD STREET TO TAXI RANK IN CALDERWOOD STREET QUEENSTOWN AND RETURN ALONG THE SAME ROUTE. G29 GONIWE PARK VILLIERSDORP - WORCESTER

FROM TAXI RANK AT TELEPHONE BOOTH AT GONIWE PARK VILLIERSDORP RIGHT INTO MAMESILLA STREET LEFT INTO BUITEKANT STREET ALONG VILLIERSDORP ROAD (R43) ALONG MAIN ROAD 298 (OLD RAWSONVILLE ROAD ALONG DURBAN STREET RIGHT INTO LESUER STREET TILL TAXI RANK AT LESUEUR STREET WORCESTER AND RETURN ALONG THE SAME ROUTE.

C48 WORCESTER - STERKSPRUIT

FROM TAXI RANK IN TULBAGH STREET WORCESTER, RIGHT INTO TULBAGH STREET, LEFT INTO BARING STREET, LEFT INTO KERK STREET, LEFT INTO RIEBEECK STREET, RIGHT ONTO N1, ALONG N1 TO COLESBERG, RIGHT ONTO R58, ALONG R58 TO LADY GREY, INTO R605 TO TAXI RANK IN STERKSPRUIT AND RETURN ALONG THE SAME ROUTE.

OP.8379953. (2) VUSANI TEMBA ARNOLD TA ID NO 5806105614080. (3) DISTRICT: WORCESTER. POSTAL ADDRESS: P.O. BOX 397, HIGH STREET, WORCESTER, 6850. (4) NEW APPLICATION. (5) 1 X 15 PASSENGERS. (6) THE CONVEYANCE OF TAXI PASSENGERS. (7) AUTHORITY: H65 RAWSONVILLE - SLANGHOEK

FROM RAWSONVILLE POST OFFICE INTO RIEBEECK STREET LEFT ONTO THE DR1398 ROUTE CROSS THE OLD N1 TO SLANGHOEK AND RETURN. H66 RAWSONVILLE - VOORSORG - LOUWSHOEK

FROM RAWSONVILLE POST OFFICE CROSS INTO RIEBEECK STREET ONTO THE R43 WORCESTER ROAD, RIGHT WITH DR1389 TO VOORSORG AND LOUWSHOEK AND RETURN. H67 RAWSONVILLE - GOUDINI

FROM RAWSONVILLE POST OFFICE CROSS INTO RIEBEECK STREET CROSS INTO OLD N1 TILL MAIN ROAD 298 GOUDINI AND RETURN. H68 RAWSONVILLE - WORCESTER

FROM RAWSONVILLE POST OFFICE INTO RIEBEECK STREET TO WORCESTER WITH R43 WHICH BECOMES DURBAN STREET RIGHT INTO GREY STREET TO TAXI RANK AT MUNNIKS ENGIN CENTRE, WORCESTER AND RETURN. S10 WORCESTER - RAWSONVILLE

FROM WORCESTER MUNNIKS ENGIN CENTRE TAXI RANK RIGHT INTO GREY STREET RIGHT INTO DURBAN STREET ONTO R43 TO TAXI RANK IN RIEBEECK STREET, RAWSONVILLE POST OFFICE AND RETURN ALONG THE SAME ROUTE. R86 WORCESTER - BRANDWACHT FROM TAXI RANK AT MUNNIK ENGIN CENTRE AT GREY STREET LEFT INTO HOOG STREET RIGHT INTO TRAPPER STREET TILL N1 INTERSECTION CROSS N1 TO BRANDWACHT TILL BRANDWACHT AND RETURN. R87 WORCESTER - BREERIVIER

FROM TAXI RANK AT MUNNIK ENGIN CENTRE AT GREY STREET LEFT INTO RUSSEL STREET RIGHT INTO NAPIER STREET LEFT INTO HOOG STREET RIGHT INTO TRAPPER STREET TILL N1 INTERSECTION LEFT ONTO N1 RIGHT ONTO R43 TO OLIFANTSBERG GOUDINI BOTHASHAL BREERIVER AND RETURN. R88 WORCESTER - DE WET

FROM TAXI RANK AT MUNNIK ENGIN CENTRE AT GREY STREET WORCESTER INTO ADDERLEY STREET RIGHT INTO HOOG STREET LEFT INTO N1 TILL DE WET AND RETURN LEFT CROSS N1 TURN LEFT CROSS THE BRIDGE AND SERVICE THE SURROUNDED FARMS OVERHEK FARMS AND RETURN ALONG THE SAME ROUTE TO MUNNIK ENGIN CENTRE AT GREY STREET WORCESTER. R89 WORCESTER - NUY

VANAF TAXI HOU AREA GELEE TE MUNNIKS ENJIN SENTRUM TE GREYSTRAAT WORCESTER REGS IN DURBANSTRAAT REGS IN R60 TOT BY NUY, LINKS TOT IN NUY PLASE EN TERUG TOT BY OVERHEK, LINKS TOT BY AANDEDOORNS PLASE IN R43 REGS IN AANDEDOORNS PAD GREYSTRAAT LINKS DURBANSTRAAT TOT BY BLOCK IN DURBANSTRAAT EN TERUG.

R90 WORCESTER - BOSSIESVELD

FROM TAXI RANK AT MUNNIK ENGIN CENTRE AT GREY STREET WORCESTER LEFT INTO DURBAN STREET LEFT ONTO R43 VILLIERSDORP PAN AANDEDOONS, KWAGGASKLOOF, MODDERGATE STETEIN TILL BOSSIESVELD FARMS AND RETURN WITH SAME ROUTE. R91 WORCESTER - HAMANSHOF SHOP

FROM TAXI RANK AT MUNNIK ENGIN CENTRE AT GREY STREET WORCESTER LEFT INTO GREY STREET INTO AANDEDOORNS ROAD LEFT ONTO R43 TO VILLIERSDORP LEFT ONTO THE P1349 ROAD TILL HAMANSHOF SHOP AND RETURN ALONG THE SAME ROUTE RIGHT ONTO THE 01357 ROAD TO ALFALFA FARMS, HOUMOET FARMS AND RETURN ALONG THE SAME ROUTE.

F5 WORCESTER - MDANTSANE

FROM TAXI RANK IN TULBAGH STREET WORCESTER, LEFT INTO TULBAGH STREET, RIGHT INTO BARING STREET, LEFT INTO KERK STREET, LEFT INTO RIEBEECK STREET, RIGHT ONTO N1, ALONG N1 TO BEAUFORT WEST, RIGHT INTO R61, ALONG R61 TOWARDS GRAAFF REINETTE, TURN RIGHT TO PPORT ELIZABETH, THROUGH JANSENVILLE, SOMERSET EAST, ADELAIDE, FORT BEAUFORT, MADALA, ALICE, KING WILLIAMS TOWN TO MDANTSANE AND RETURN ALONG THE SAME ROUTE. R46 CAPE AGULHAS - BREDASDORP

FROM CAPE AGULHAS TO BREDASDORP TAXI FROM RANK IN MAIN ROAD STRUISBAAI TO BREDASDORP TO THE TAXI RANK AT CORNER SEALY STREET AND DIRKY UYS STREET BREDASDORP AND RETURN.

R43 TUIN STREET MALMESBURY - WESBANK MALMESBURY

FROM TAXI RANK AT TUIN STREET MALMESBURY RIGHT INTO BOKOMO ROAD INTO DARLING ROAD PROCEED TO POINTS WITHIN THE SUBURB OF WESBANK SITUATED WITHIN THE MUNICIPAL AREA OF MALMESBURY AND RETURN. C39 WORCESTER - QUEENSTOWN

FROM TAXI RANK IN TULBAGH STREET WORCESTER, RIGHT INTO TULBAGH STREET, LEFT INTO BARING STREET, LEFT INTO KERK STREET, LEFT INTO RIEBEECK STREET, RIGHT ONTO N1, ALONG N1 TO BEAUFORT WEST, IN DONKIN STREET, RIGHT INTO VOORTEKKER STREET, INTO R61, ALONG R61 TO ABERDEEN, LEFT ONTO R57 TO GRAAFF REINET, INTO KOLLEGE STREET TO CHURCH STREET GRAAFF REINET, RIGHT TO CALEDON STREET, ALONG R57, THEN ALONG THE R61 TO CRADOCK, INTO MORTIMER STREET CRADOCK, ALONG R32 TO COOKHOUSE, BACK ALONG R32 TO CRADOCK, THEN ALONG R61 TO QUEENSTOWN, RIGHT INTO ROBERTSON ROAD, RIGHT INTO CALDERWOOD STREET TO TAXI RANK IN CALDERWOOD STREET QUEENSTOWN AND RETURN ALONG THE SAME ROUTE. G29 GONIWE PARK VILLIERSDORP - WORCESTER

FROM TAXI RANK AT TELEPHONE BOOTH AT GONIWE PARK VILLIERSDORP RIGHT INTO MAMESILLA STREET LEFT INTO BUITEKANT STREET ALONG VILLIERSDORP ROAD (R43) ALONG MAIN ROAD 298 (OLD RAWSONVILLE ROAD ALONG DURBAN STREET RIGHT INTO LESUER STREET TILL TAXI RANK AT LESUEUR STREET WORCESTER AND RETURN ALONG THE SAME ROUTE.

C48 WORCESTER - STERKSPRUIT

FROM TAXI RANK IN TULBAGH STREET WORCESTER, RIGHT INTO TULBAGH STREET, LEFT INTO BARING STREET, LEFT INTO KERK STREET, LEFT INTO RIEBEECK STREET, RIGHT ONTO N1, ALONG N1 TO COLESBERG, RIGHT ONTO R58, ALONG R58 TO LADY GREY, INTO R605 TO TAXI RANK IN STERKSPRUIT AND RETURN ALONG THE SAME ROUTE.

OP.8379954. (2) VUSANI TEMBA ARNOLD TA ID NO 5806105614080. (3) DISTRICT: WORCESTER. POSTAL ADDRESS: P.O. BOX 397, HIGH STREET, WORCESTER, 6850. (4) NEW APPLICATION. (5) 1 X 16 PASSENGERS. (6) THE CONVEYANCE OF TAXI PASSENGERS. (7) AUTHORITY: 972 WORCESTER - WORCESTER

FROM TAXI RANK AT MUNNIKENJIN CENTRE WORCESTER TO BLOCHS INTO DURBAN STREET TO OK BAZAARS INTO MAIN STREET INTO GREY STREET LEFT INTO ALLISTER ROAD STRAIGHT INTO WEST MINISTER STREET LEFT INTO EXCELSIOR ROAD RIGHT INTO FISCHER STREET RIGHT INTO MARK STREET RIGHT INTO DANIEL STREET LEFT INTO SPRINGVELD STREET LEFT NEETLING STREET LEFT INTO HUYSTEEN STREET RIGHT INTO VILJOEN STREET LEFT INTO HOOG STREET AND RETURN TO MUNNIKSENJIN CENTRE RETURN INTO DURBAN STREET DOWN INTO LE SEUER STREET RIGHT INTO SAMPSON STREET INTO VILLIERSDORP ROAD RIGHT INTO ALBATROS STREET LEFT INTO FISANT STREET RIGHT INTO ALBATROS STREET LEFT INTO VILLIERSDORP ROAD RIGHT INTO DURBAN STREET AND RETURN TO MUNNIKSENJIN CENTRE. 992 ZWELENTEMBA - WORCESTER

FROM TAXI RANK AT ZWELENTEMBA, INTO POLLET DRIVE, LEFT INTO HIGH STREET, LEFT INTO GREY STREET, RIGHT INTO RUSSELL STREET, LEFT INTO PORTER STREET, LEFT INTO DURBAN STREET, RIGHT INTO GREY STREET TO TAXI RANK AT MUNNIKS ENGINE CENTRE WORCESTER AND RETURN VIA DURBAN STREET, LEFT INTO VAN RIEBEECK STREET, RIGHT INTO HIGH STREET, RIGHT INTO POLLET DRIVE, LEFT INTO MAYINJANA AVENUE, RIGHT INTO NDZITSHE ROAD, RIGHT INTO FULANG STREET, RIGHT INTO MAKOALA ROAD, RIGHT INTO THEOHA AVENUE TO RANK AT ZWELENTEMBA. A87 WORCESTER - BELLVILLE

FROM TAXI RANK AT TULBACH STREET WORCESTER INTO TRAPPE STREET RIGHT INTO TRAPPE STREET TILL N1 INTERSECTION LEFT ONTO N1 ALONG N1 THROUGH THE TUNNEL TILL BELLVILLE/DURBANVILLE TURN OFF LEFT INTO INTO DURBAN ROAD ALONG DURBAN ROAD LEFT INTO STASIE ROAD TILL TAXI RANK AT BELLVILLE AND RETURN ALONG THE SAME ROUTE.

C39 WORCESTER - QUEENSTOWN

FROM TAXI RANK IN TULBAGH STREET WORCESTER, RIGHT INTO TULBAGH STREET, LEFT INTO BARING STREET, LEFT INTO KERK STREET, LEFT INTO RIEBEECK STREET, RIGHT ONTO N1, ALONG N1 TO BEAUFORT WEST, IN DONKIN STREET, RIGHT INTO VOORTEKKER STREET, INTO R61, ALONG R61 TO ABERDEEN, LEFT ONTO R57 TO GRAAFF REINET, INTO KOLLEGE STREET TO CHURCH STREET GRAAFF REINET, RIGHT TO CALEDON STREET, ALONG R57, THEN ALONG THE R61 TO CRADOCK, INTO MORTIMER STREET CRADOCK, ALONG R32 TO COOKHOUSE, BACK ALONG R32 TO CRADOCK, THEN ALONG R61 TO QUEENSTOWN, RIGHT INTO ROBERTSON ROAD, RIGHT INTO CALDERWOOD STREET TO TAXI RANK IN CALDERWOOD STREET QUEENSTOWN AND RETURN ALONG THE SAME ROUTE. G29 GONIWE PARK VILLIERSDORP - WORCESTER

FROM TAXI RANK AT TELEPHONE BOOTH AT GONIWE PARK VILLIERSDORP RIGHT INTO

MAMESILLA STREET LEFT INTO BUITEKANT STREET ALONG VILLIERSDORP ROAD (R43) ALONG MAIN ROAD 298 (OLD RAWSONVILLE ROAD ALONG DURBAN STREET RIGHT INTO LESUER STREET TILL TAXI RANK AT LESUEUR STREET WORCESTER AND RETURN ALONG THE SAME ROUTE. C48 WORCESTER - STERKSPRUIT

FROM TAXI RANK IN TULBAGH STREET WORCESTER, RIGHT INTO TULBAGH STREET, LEFT INTO BARING STREET, LEFT INTO KERK STREET, LEFT INTO RIEBEECK STREET, RIGHT ONTO N1, ALONG N1 TO COLESBERG, RIGHT ONTO R58, ALONG R58 TO LADY GREY, INTO R605 TO TAXI RANK IN STERKSPRUIT AND RETURN ALONG THE SAME ROUTE. C40 WORCESTER - COFFEE BAY

FROM TAXI RANK IN TULBAGH STREET WORCESTER, RIGHT INTO TULBAGH STREET, LEFT INTO BARING STREET, LEFT INTO KERK STREET, LEFT INTO RIEBEECK STREET, RIGHT ONTO N1, ALONG N1 TO BEAUFORT WEST, IN DONKIN STREET, RIGHT INTO VOORTEKKER STREET, INTO R61, ALONG R61 TO ABERDEEN, LEFT ONTO R57 TO GRAAFF REINET, INTO KOLLEGE STREET TO CHURCH STREET GRAAFF REINET, RIGHT TO CALEDON STREET, ALONG R57, THEN ALONG THE R61 TO CRADOCK, INTO MORTIMER STREET CRADOCK, ALONG R32 TO COOKHOUSE, BACK ALONG R32 TO CRADOCK, THEN ALONG R61 TO QUEENSTOWN, RIGHT INTO ROBERTSON ROAD, RIGHT INTO CALDERWOOD STREET TO TAXI RANK IN CALDERWOOD STREET QUEENSTOWN, RIGHT INTO CATHCART ROAD, ALONG R61 THROUGH COFIMVABA, ENCOBO, UMTATA TO COFFEE BAY AND RETURN ALONG THE SAME ROUTE.

C41 WORCESTER - CALA

FROM TAXI RANK IN TULBAGH STREET WORCESTER, RIGHT INTO TULBAGH STREET, LEFT INTO BARING STREET, LEFT INTO KERK STREET, LEFT INTO RIEBEECK STREET, RIGHT ONTO N1, ALONG N1 TO BEAUFORT WEST, IN DONKIN STREET, RIGHT INTO VOORTEKKER STREET, INTO R61, ALONG R61 TO GRAAFF REINETT, ALONG R63 TO DIMBAZA, ONTO N2 TO KING WILLIAM'S TOWN, ALONG R30 TO QUEENSTOWN, ALONG R393 TO CALA AND RETURN ALONG THE SAME ROUTE. C42 WORCESTER - MOUNT FLETCHER

FROM TAXI RANK IN TULBAGH STREET WORCESTER, RIGHT INTO TULBAGH STREET, LEFT INTO BARING STREET, LEFT INTO KERK STREET, LEFT INTO RIEBEECK STREET, RIGHT ONTO N1, ALONG N1 TO HANOVER, RIGHT INTO R32 TO MIDDLEBURG, ALONG THE R56 TO MACLEAR, RIGHT ON R396 TO TSOLO, LEFT ONTO N2 TO HARDING, RETURN ONTO N2 TO KOKSTAD, ONTO R56 TO MOUNT FLETCHER AND RETURN ALONG THE SAME ROUTE. C43 WORCESTER - IDUTYWA

FROM TAXI RANK IN TULBAGH STREET WORCESTER, RIGHT INTO TULBAGH STREET, LEFT INTO BARING STREET, OVER KERK STREET, LEFT INTO HIGH STREET, RIGHT ONTO R60 THROUGH ROBERTSON AND ASHTON, RIGHT TO SWELLENDAM, LEFT ONTO N2, ALONG N2 TO COLCHESTER, RIGHT INTO R72 TO EAST LONDON, LEFT ONTO N2 TO IDUTYWA AND RETURN ALONG THE SAME ROUTE.

C44 WORCESTER - DORDRECHT

FROM TAXI RANK IN TULBAGH STREET WORCESTER, RIGHT INTO TULBAGH STREET, LEFT INTO BARING STREET, LEFT INTO KERK STREET, LEFT INTO RIEBEECK STREET, RIGHT ONTO N1, ALONG N1 TO BEAUFORT WEST, IN DONKIN STREET, RIGHT INTO VOORTEKKER STREET, INTO R61, ALONG R61 TO ABERDEEN, LEFT ONTO R57 TO GRAAFF REINET, INTO KOLLEGE STREET TO CHURCH STREET GRAAFF REINET, RIGHT TO CALEDON STREET, ALONG R57, THEN ALONG THE R61 TO CRADOCK, INTO MORTIMER STREET CRADOCK, ALONG R32 TO COOKHOUSE, LEFT ONTO R61 THROUGH TARKASTAD, LEFT INTO CATHCART ROAD, LEFT TO DORDRECHT TO TAXI RANK AT DORDRECHT AND RETURN ALONG THE SAME ROUTE. C45 WORCESTER - INDWE

040 WORGEOTER

FROM TAXI RANK IN TULBAGH STREET WORCESTER, RIGHT INTO TULBAGH STREET, LEFT INTO BARING STREET, LEFT INTO KERK STREET, LEFT INTO RIEBEECK STREET, RIGHT ONTO N1, ALONG N1 TO HANOVER, RIGHT INTO R32 TO MIDDELBURG, INTO R56 TO LADY FRERE, INTO R396 TO TAXI RANK IN INDWE AND RETURN ALONG THE SAME

ROUTE.

C46 WORCESTER - KING WILLIAMSTOWN

FROM TAXI RANK IN TULBAGH STREET WORCESTER, RIGHT INTO TULBAGH STREET, LEFT INTO BARING STREET, OVER KERK STREET, LEFT INTO HIGH STREET, RIGHT ONTO R60 THROUGH ROBERTSON AND ASHTON, RIGHT TO SWELLENDAM, LEFT ONTO N2, ALONG N2 TO TAXI RANK IN KING WILLIAMSTOWN AND RETURN ALONG THE SAME ROUTE. C47 WORCESTER - BUTTERWORTH

FROM TAXI RANK IN TULBAGH STREET WORCESTER, RIGHT INTO TULBAGH STREET, LEFT INTO BARING STREET, LEFT INTO KERK STREET, LEFT INTO RIEBEECK STREET, RIGHT ONTO N1, ALONG N1 TO BEAUFORT WEST, IN DONKIN STREET, RIGHT INTO VOORTEKKER STREET, INTO R61, ALONG R61 TO ABERDEEN, LEFT ONTO R57 TO GRAAFF-REINET, ALONG R57 TO TAXI RANK IN WELLOW VALLEY STREET BUTTERWORTH AND RETURN ALONG THE SAME ROUTE.

F5 WORCESTER - MDANTSANE

FROM TAXI RANK IN TULBAGH STREET WORCESTER, LEFT INTO TULBAGH STREET, RIGHT INTO BARING STREET, LEFT INTO KERK STREET, LEFT INTO RIEBEECK STREET, RIGHT ONTO N1, ALONG N1 TO BEAUFORT WEST, RIGHT INTO R61, ALONG R61 TOWARDS GRAAFF REINETTE, TURN RIGHT TO PPORT ELIZABETH, THROUGH JANSENVILLE, SOMERSET EAST, ADELAIDE, FORT BEAUFORT, MADALA, ALICE, KING WILLIAMS TOWN TO MDANTSANE AND RETURN ALONG THE SAME ROUTE. E82 WORCESTER - UMTATA

FROM TAXI RANK IN TULBAGH STREET WORCESTER, LEFT INTO TULBAGH STREET, RIGHT INTO BARING STREET, LEFT INTO KERK STREET, LEFT INTO RIEBEECK STREET, RIGHT ONTO N1, ALONG N1 TO BEAUFORT WEST, IN DONKIN STREET, RIGHT INTO VOORTEKKER STREET, INTO R61, ALONG R61 TO ABERDEEN, LEFT ONTO R57 TO GRAAFF REINET, INTO KOLLEGE STREET TO CHURCH STREET GRAAFF REINET, RIGHT TO CALEDON STREET, ALONG R57, THEN ALONG THE R61 TO CRADOCK, INTO MORTIMER STREET CRADOCK, ALONG R32 TO COOKHOUSE, BACK ALONG R32 TO CRADOCK, THEN ALONG R61 TO QUEENSTOWN, RIGHT INTO ROBERTSON ROAD, RIGHT INTO CALDERWOOD STREET TO TAXI RANK IN CALDERWOOD STREET QUEENSTOWN, RIGHT INTO CATHCART ROAD, ALONG R61 TO TAXI RANK IN UMTATA AND RETURN ALONG THE SAME ROUTE. H65 RAWSONVILLE - SLANGHOEK

FROM RAWSONVILLE POST OFFICE INTO RIEBEECK STREET LEFT ONTO THE DR1398 ROUTE CROSS THE OLD N1 TO SLANGHOEK AND RETURN. H66 RAWSONVILLE - VOORSORG - LOUWSHOEK

FROM RAWSONVILLE POST OFFICE CROSS INTO RIEBEECK STREET ONTO THE R43 WORCESTER ROAD, RIGHT WITH DR1389 TO VOORSORG AND LOUWSHOEK AND RETURN. H67 RAWSONVILLE - GOUDINI

FROM RAWSONVILLE POST OFFICE CROSS INTO RIEBEECK STREET CROSS INTO OLD N1 TILL MAIN ROAD 298 GOUDINI AND RETURN. H68 RAWSONVILLE - WORCESTER

FROM RAWSONVILLE POST OFFICE INTO RIEBEECK STREET TO WORCESTER WITH R43 WHICH BECOMES DURBAN STREET RIGHT INTO GREY STREET TO TAXI RANK AT MUNNIKS ENGIN CENTRE, WORCESTER AND RETURN. S10 WORCESTER - RAWSONVILLE

FROM WORCESTER MUNNIKS ENGIN CENTRE TAXI RANK RIGHT INTO GREY STREET RIGHT INTO DURBAN STREET ONTO R43 TO TAXI RANK IN RIEBEECK STREET, RAWSONVILLE POST OFFICE AND RETURN ALONG THE SAME ROUTE. R86 WORCESTER - BRANDWACHT

FROM TAXI RANK AT MUNNIK ENGIN CENTRE AT GREY STREET LEFT INTO HOOG STREET RIGHT INTO TRAPPER STREET TILL N1 INTERSECTION CROSS N1 TO BRANDWACHT TILL BRANDWACHT AND RETURN.

R87 WORCESTER - BREERIVIER

FROM TAXI RANK AT MUNNIK ENGIN CENTRE AT GREY STREET LEFT INTO RUSSEL STREET RIGHT INTO NAPIER STREET LEFT INTO HOOG STREET RIGHT INTO TRAPPER STREET TILL N1 INTERSECTION LEFT ONTO N1 RIGHT ONTO R43 TO OLIFANTSBERG GOUDINI BOTHASHAL BREERIVER AND RETURN. R88 WORCESTER - DE WET

FROM TAXI RANK AT MUNNIK ENGIN CENTRE AT GREY STREET WORCESTER INTO ADDERLEY STREET RIGHT INTO HOOG STREET LEFT INTO N1 TILL DE WET AND RETURN LEFT CROSS N1 TURN LEFT CROSS THE BRIDGE AND SERVICE THE SURROUNDED FARMS OVERHEK FARMS AND RETURN ALONG THE SAME ROUTE TO MUNNIK ENGIN CENTRE AT GREY STREET WORCESTER. R90 WORCESTER - BOSSIESVELD

FROM TAXI RANK AT MUNNIK ENGIN CENTRE AT GREY STREET WORCESTER LEFT INTO DURBAN STREET LEFT ONTO R43 VILLIERSDORP PAN AANDEDOONS, KWAGGASKLOOF, MODDERGATE STETEIN TILL BOSSIESVELD FARMS AND RETURN WITH SAME ROUTE. R43 TUIN STREET MALMESBURY - WESBANK MALMESBURY

FROM TAXI RANK AT TUIN STREET MALMESBURY RIGHT INTO BOKOMO ROAD INTO DARLING ROAD PROCEED TO POINTS WITHIN THE SUBURB OF WESBANK SITUATED WITHIN THE MUNICIPAL AREA OF MALMESBURY AND RETURN. R46 CAPE AGULHAS - BREDASDORP

FROM CAPE AGULHAS TO BREDASDORP TAXI FROM RANK IN MAIN ROAD STRUISBAAI TO BREDASDORP TO THE TAXI RANK AT CORNER SEALY STREET AND DIRKY UYS STREET BREDASDORP AND RETURN.

OP.8379957. (2) CLINTON PATRICK WALKER CPW ID NO 6706075184081. (3) DISTRICT: STRAND. POSTAL ADDRESS: 7 BEACHCOMBER ROAD, GORDONS BAY, CAPE TOWN, 7150. (4) NEW APPLICATION. (5) 1 X 4 PASSENGERS. (6) THE CONVEYANCE OF OTHER. (7) AUTHORITY: CHARTER SERVICE

FROM PICK UP POINTS WITHIN A RADIUS OF 50 KILOMETRES FROM PLACE OF BUSINESS SITUATED AT 7 BEACHCOMBER ROAD, GORDONS BAY TO POINTS WITHIN THE REPUBLIC OF SOUTH AFRICA AND RETURN.

OP.8379968. (2) WRANKMORE NADIA MARGHERITA NM ID NO 7709050111086. (3) DISTRICT: SIMONSTAD. POSTAL ADDRESS: 61 MILNER ROAD, HOUT BAY, CAPE TOWN, 8001. (4) NEW APPLICATION. (5) 1 X 5 PASSENGERS. (6) THE CONVEYANCE OF OTHER. (7) AUTHORITY: METERED TAXI SERVICE

FROM HOLDERS PLACE OF BUSINESS SITUATED AT 61 MILNER ROAD, HOUT BAY TO POINTS WITHIN A RADIUS OF 35 KILOMETRES AND RETURN.

OP.8379984. (2) HELPUS MASAPHO HM ID NO 5809055625080. (3) DISTRICT: WYNBERG. POSTAL ADDRESS: 20 PLUM CRESCENT, THEMBANI, KHAYELITSHA, 7784. (4) NEW APPLICATION. (5) 1 X 14 PASSENGERS. (6) THE CONVEYANCE OF OTHER. (7) AUTHORITY: CHARTER SERVICE

FROM PICK UP POINTS WITHIN A RADIUS OF 20 KILOMETRES FROM PLACE OF BUSINESS SITUATED AT 20 PLUM STREET, THEMBANI, KHAYELITSHA TO POINTS WITHIN THE REPUBLIC OF SOUTH AFRICA AND RETURN. SCHOLAR SERVICE

THE CONVEYANCE OF LEARNERS FROM THEIR PLACE OF RESIDENCES IN MAKHAZA, MANDELA PARK, KHAYELITSHA, SITE C, SITE B AND KHWEZI TO THEIR SCHOOLS NAMELY MANDALAY PRIMARY, MANDALAY EDUCARE CENTRE AND RIDGEVILLE PRIMARY SCHOOL AND RETURN. TIMETABLE

MORNINGS: 05H45 - 07H30 AFTERNOONS: 16H00 - 17H15

OP.8379985. (2) BOKWE SIVUYILE S ID NO 7811145451087. (3) DISTRICT: WYNBERG. POSTAL ADDRESS: 58 SINQOLAMTHI STREET, LITHA PARK, KHAYELITSHA, 7784. (4) ADDITIONAL AUTHORITY, PERMIT NO. 1785269/8 FROM BOKWE SIVUYILE S (11 X PASSENGERS, DISTRICT: WYNBERG). (5) 1 X 11 PASSENGERS. (6) THE CONVEYANCE OF TAXI PASSENGERS. (7) AUTHORITY:

Permit No. 1785269/8

ADDITIONAL AUTHORITY

E9 KHAYELITSHA - EAST LONDON

FROM TAXI RANK AT THE TREK GARAGE IN KHAYELITSHA, INTO LANSDOWNE ROAD, LEFT INTO MEW WAY, RIGHT ONTO N2, ALONG N2 TO KING WILLIAMS TOWN, ALONG N2 TO THE AMALINDA OFF-RAMP IN EAST LONDON, PROCEED ALONG THE OFF-RAMP TO THE STOP STREET, TURN RIGHT INTO VOORTREKKER ROAD AND PROCEED ALONG VOORTREKKER ROAD WHICH BECOMES AMALINDA MAIN ROAD TO THE FRERE HOSPITAL, TURN RIGHT INTO LENNOX ROAD AND PROCEED TO THE 4 WAY STOP AT THE ORIENTAL PLAZA, PROCEED ALONG MILNER ROAD TO THE STOP STREET, TURN RIGHT INTO ST. JOHN'S ROAD TO THE ROBOT, THEN TURN LEFT INTO NORTH WEST EXPRESS WAY, PROCEED ALONG NORTH WEST EXPRESS WAY WHICH BECOMES BUFFALO STREET, TURN INTO EAST LONDON TAXI CITY RANK AND RETURN. E8 KHAYELITSHA - EAST LONDON

FROM TAXI RANK AT THE TREK GARAGE IN KHAYELITSHA, INTO LANSDOWNE ROAD, LEFT INTO MEW WAY, RIGHT ONTO N2, ALONG N2 TO PORT ELIZABETH, INTO R72, ALONG R72 TO TAXI RANK IN EAST LONDON AND RETURN ALONG THE SAME ROUTE. M39 KHAYELITSHA - EAST LONDON

FROM KHAYELITSHA VIA SOMERSET WEST, SWELLENDAM, RIVERSDALE, GEORGE, KNYSNA, HUMANSDORP, PORT ELIZABETH, GRAHAMSTOWN, PEDDIE, KING WILLIAM'S TOWN TO EAST LONDON AND RETURN SUBJECT TO THE CONDITION THAT NO PERSONS MAY BE PICKED UP ON THE FORWARD JOURNEY AFTER LEAVING KHAYELITSHA AND ON THE RETURN JOURNEY NO PERSONS TO BE PICKED UP AFTER LEAVING EAST LONDON AND NOT SET DOWN BEFORE REACHING KHAYELITSHA. 064 KHAYELITSHA - EAST LONDON

FROM KHAYELITSHA, LEFT INTO MEW WAY, RIGHT ONTO N2, PAST SOMERSET WEST, GRABOUW, CALEDON, SWELLENDAM, RIVERSDALE, GEORGE, KNYSNA, HUMANSDORP, PORT ELIZABETH, GRAHAMSTOWN, FORT BEAUFORT, ALICE, KING WILLIAMS TOWN, MDANTSANE TO EAST LONDON AND RETURN THE SAME ROUTE. M41 KHAYELITSHA - EAST LONDON

FROM KHAYELITSHA VIA PAARL, WORCESTER, TOUWSRIVER, LAINGSBURG, LEEU GAMKA, BEAUFORT WEST, ABERDEEN, PEARSTON, SOMERSET EAST, COOKHOUSE, ADELAIDE, FORT BEAUFORT TO MDALA AND FROM TANDALA TO EAST LONDON VIA KING WILLIAM'S TOWN AND RETURN. SUBJECT TO THE CONDITION THAT NO PERSONS MAY BE PICKED UP ON THE FORWARD JOURNEY AFTER LEAVING KHAYELITSHA AND ON THE RETURN JOURNEY NO PERSONS MAY BE SET DOWN BEFORE REACHING KHAYELITSHA. 536 KHAYELITSHA - UMTATA

FROM THE TREK GARAGE IN LANSDOWNE ROAD KHAYELITSHA, LEFT INTO MEW WAY, LEFT ONTO N2, LEFT ONTO R300, ONTO N1, ALONG N1 UNTIL BEAUFORT WEST, RIGHT INTO R61, ALONG R61 UNTIL UMTATA, R61 BECOMES MAIN ROAD UMTATA TO TAXI RANK IN MAIN ROAD UMTATA AND RETURN ALONG THE SAME ROUTE. 537 KHAYELITSHA - EAST LONDON

FROM THE TREK GARAGE IN LANSDOWNE ROAD KHAYELITSHA, LEFT INTO MEW WAY, LEFT ONTO N2, LEFT ONTO R300, ONTO N1, ALONG N1 UNTIL BEAUFORT WEST, RIGHT INTO R61, ALONG R61 TOWARDS GRAAFF REINETTE, TURN RIGHT TO PORT ELIZABETH, THROUGH JANSENVILLE, SOMERSET EAST, ADELAIDE, FORT BEAUFORT, MADALA, ALICE, KING WILLIAMS TOWN TO EAST LONDON AND RETURN ALONG THE SAME ROUTE. F55 KHAYELITSHA - KING WILLIAMS TOWN

FROM TAXI RANK AT THE TREK GARAGE IN KHAYELITSHA, INTO LANSDOWNE ROAD, LEFT INTO MEW WAY, RIGHT ONTO N2, ALONG N2 TO KING WILLIAMSTOWN AND RETURN ALONG THE SAME ROUTE. L79 KHAYELITSHA - LADY FRERE

FROM TAXI RANK AT THE TREK GARAGE IN LANSDOWNE ROAD KHAYELITSHA, LEFT INTO MEW WAY, LEFT ONTO R300, ONTO N1 ALONG N1 TO BEAUFORT WEST INTO DONKIN STREET, RIGHT INTO VOORTREKKER STREET, INTO R61, ALONG R61 TO ABERDEEN, LEFT ONTO R57 TO GRAAF REINET, THEN ALONG THE R61 TO QUEENSTOWN, STRAIGHT TO LADY FRERE AND RETURN THE SAME ROUTE. L80 KHAYELITSHA - WILLOWVALE

FROM TAXI RANK AT THE TREK GARAGE IN LANSDOWNE ROAD KHAYELITSHA, LEFT INTO MEW WAY, LEFT ONTO R300, ONTO N1 ALONG N1 TO BEAUFORT WEST, INTO DONKIN STREET, RIGHT INTO VOORTREKKER STREET, INTO R61, ALONG R61 TO ABERDEEN, LEFT ONTO R57 TO GRAAFF REINET, THEN ALONG THE R61 TO QUEENSTOWN, COFIMVABA, TSOMO, NGQAMAKHWE, BUTTERWORTH, IDUTYWA STRAIGHT TO WILLOWVALE AND RETURN.

M51 KHAYELITSHA - MATATIELE

FROM TAXI RANK AT THE TREK GARAGE IN LANSDOWNE ROAD KHAYELITSHA, LEFT INTO MEW-WAY, LEFT ONTO R300, ONTO N1 ALONG N1 TO BEAUFORT WEST, INTO DONKIN STREET, RIGHT INTO VOORTREKKER STREET, INTO R61 TO ABERDEEN, LEFT ONTO R57 TO GRAAF REINET, LEFT ONTO N10 TO MIDDELBURG, LEFT ONTO R58 TO STEYNSBURG, MOLTENO, DORDRECHT, ELLIOT, INDWE, MACLEAR, MOUNT FLETCHER STRAIGHT TO MATATIELE AND RETURN THE SAME ROUTE. M44 KHAYELITSHA - MATATIELE

FROM THE TAXI RANK AT THE TREK GARAGE IN LANSDOWNE ROAD KHAYELITSHA, LEFT INTO MEW WAY, LEFT ONTO R300, ONTO N1 ALONG N1 TO BEAUFORT WEST, INTO DONKIN STREET, RIGHT INTO VOORTREKKER STREET, ONTO R61 TO ABERDEEN, LEFT ONTO R57 TO GRAAF REINETT, LEFT ONTO N10 TO MIDDELBURG, LEFT ONTO R58 TO STEYNSBURG, MOLTENO, DORDRECHT, ELLIOT, INDWE, MACLEAR, MOUNT FLETCHER STRAIGHT TO MATATIELE AND RETURN THE SAME ROUTE.

E98 KHAYELITSHA - UMTATA

FROM THE TAXI RANK AT THE TREK GARAGE IN LANSDOWNE ROAD KHAYELITSHA, LEFT INTO MEW WAY, LEFT ONTO R300, ONTO N1, ALONG N1 TO BEAUFORT WEST, INTO DONKIN STREET, RIGHT INTO VOORTREKKER STREET, INTO R61, ALONG R61 TO ABERDEEN, LEFT ONTO R57 TO GRAAFF REINET, THEN ALONG THE R61 TO QUEENSTOWN, RIGHT INTO ROBERTSON ROAD, RIGHT INTO CALDERWOOD STREET TO TAXI RANK IN CALDERWOOD STREET QUEENSTOWN, INTO R61 TO TAXI RANK IN UMTATA AND RETURN ALONG THE SAME ROUTE.

E99 KHAYELITSHA - MDANTSANE

FROM THE TREK GARAGE IN LANSDOWNE ROAD KHAYELITSHA, LEFT INTO MEW WAY, LEFT ONTO N2, LEFT ONTO R300, ONTO N1, ALONG N1 TO BEAUFORT WEST, RIGHT INTO R61, ALONG R61 TOWARDS GRAAFF REINETTE, TURN RIGHT TO PORT ELIZABETH, THROUGH JANSENVILLE, SOMERSET EAST, ADELAIDE, FORT BEAUFORT, MADALA, ALICE, KING WILLIAMS TOWN TO MDANTSANE AND RETURN ALONG THE SAME ROUTE SUBJECT TO THE CONDITION THAT ON THE FORWARD JOURNEY NO PASSENGERS ARE PICKED -UP AFTER LEAVING KHAYELITSHA AND ON THE RETURN JOURNEY NO PASSENGERS ARE DROPPED-OFF BEFORE REACHING KHAYELITSHA. O60 KHAYELITSHA - MDANTSANE

000 KHATELITSHA- MDANTS

FROM KHAYELITSHA LEFT INTO MEW WAY, LEFT ONTO R300, RIGHT ONTO N1 ALONG N1 TO BEAUFORT WEST RIGHT ONTO R61 TO ABERDEEN, RIGHT ONTO R63 TO KEISKAMMAHOEK, PROCEED ALONG R352 TO TANDALA, LEFT ONTO N2 TO KING WILLIAMS TOWN, RIGHT INTO WELLINGTON STREET TO TAXI RANK IN KING WILLIAMS TOWN, MDANTSANE AND RETURN THE SAME ROUTE.

O61 KHAYELITSHA - MDANTSANE

FROM KHAYELITSHA LEFT INTO MEW WAY, RIGHT ONTO N2, PAST SOMERSET WEST, GRABOUW, CALEDON, SWELLENDAM, RIVERSDALE, GEORGE, KNYSNA, HUMANSDORP, PORT ELIZABETH, GRAHAMSTOWN TO FISH RIVER NEAR PEDDIE AND RAY TO KING WILLIAMS TOWN MDANTSANE AND RETURN THE SAME ROUTE. O62 KHAYELITSHA - UMTATA

FROM KHAYELITSHA, LEFT ONTO R300, ONTO N1 ALONG N1 TO BEAUFORT WEST, RIGHT ONTO R61 TOWARDS GRAAF REINET , PEARSTON , THROUGH JANSENVILLE, SOMERSET EAST, ADELAIDE, FORT BEAUFORT, MADALA, ALICE, KING WILLIAMS TOWN, BISHO, KOMGA, BUTTERWORTH, IDUTYWA, UMTATA AND RETURN THE SAME ROUTE. **O63 KHAYELITSHA - QUEENSTOWN**

FROM KHAYELITSHA, LEFT ONTO R300 ONTO N1, ALONG N1 TO BEAUFORT WEST, RIGHT INTO R61 TOWARDS GRAAF REINET, PEARSTON THROUGH JANSENVILLE, SOMERSET EAST, ADELAIDE, FORT BEAUFORT, TURN LEFT SEYMOUR, SADA, WHITTLESEA, CATHCART, QUEENSTOWN AND RETURN THE SAME ROUTE. C38 KHAYELITSHA - QUEENSTOWN

FROM THE TAXI RANK AT THE TREK GARAGE IN LANSDOWNE ROAD KHAYELITSHA. LEFT INTO MEW WAY, LEFT ONTO R300, ONTO N1, ALONG N1 TO BEAUFORT WEST, INTO DONKIN STREET, RIGHT INTO VOORTREKKER STREET, INTO R61, ALONG R61 TO ABERDEEN, LEFT ONTO R57 TO GRAAFF REINET, THEN ALONG THE R61 TO QUEENSTOWN, RIGHT INTO ROBERTSON ROAD, RIGHT INTO CALDERWOOD STREET TO TAXI RANK IN CALDERWOOD STREET QUEENSTOWN AND RETURN ALONG THE SAME ROUTE. F44 KHAYELITSHA - IDUTYWA

FROM TAXI RANK AT TREK GARAGE IN LANSDOWNE ROAD KHAYELITSHA, LEFT INTO MEW WAY, LEFT ONTO N2, ALONG N2 TO R300, ONTO R300 TO N1, ONTO N1 TO WORCESTER, RIGHT ONTO R60 THROUGH ROBERTSON AND ASHTON, RIGHT TO SWELLENDAM, LEFT ONTO N2, ALONG N2 TO COLCHESTER, RIGHT INTO R72 TO EAST LONDON, LEFT ONTO N2 TO IDUTYWA AND RETURN ALONG THE SAME ROUTE. L80 KHAYELITSHA - WILLOWVALE

FROM TAXI RANK AT THE TREK GARAGE IN LANSDOWNE ROAD KHAYELITSHA, LEFT INTO MEW WAY, LEFT ONTO R300, ONTO N1 ALONG N1 TO BEAUFORT WEST, INTO DONKIN STREET, RIGHT INTO VOORTREKKER STREET, INTO R61, ALONG R61 TO ABERDEEN, LEFT ONTO R57 TO GRAAFF REINET, THEN ALONG THE R61 TO QUEENSTOWN, COFIMVABA, TSOMO, NGQAMAKHWE, BUTTERWORTH, IDUTYWA STRAIGHT TO WILLOWVALE AND RETURN.

E97 KHAYELITSHA - MDANTSANE

FROM TAXI RANK AT THE TREK GARAGE IN KHAYELITSHA, INTO LANSDOWNE ROAD, LEFT INTO MEW WAY, RIGHT ONTO N2, ALONG N2 TO PORT ELIZABETH, INTO R72, ALONG R72 TO TAXI RANK IN MDANTSANE AND RETURN ALONG THE SAME ROUTE SUBJECT TO THE CONDITION THAT ON THE FORWARD JOURNEY NO PASSENGERS ARE PICKED -UP AFTER LEAVING KHAYELITSHA AND ON THE RETURN JOURNEY NO PASSENGERS ARE DROPPED-OFF BEFORE REACHING KHAYELITSHA. F61 KHAYELITSHA - TELLE BRIDGE

FROM TAXI RANK AT TREK GARAGE IN LANSDOWNE ROAD KHAYELITSHA, LEFT INTO MEW WAY, LEFT ONTO N2, ALONG N2 TO R300, ONTO R300 TO N1, ONTO N1 TO COLESBERG, RIGHT ONTO R58 TO LADY GREY, RIGHT ONTO R393 TO STERKSPRUIT ONTO PALMIET AT TELLE BRIDGE AND RETURN ALONG THE SAME ROUTE. E20 KHAYELITSHA - TSOLO

FROM TAXI RANK AT THE TREK GARAGE KHAYELITSHA, INTO LANSDOWNE ROAD, LEFT INTO MEW WAY, LEFT ONTO N2, ALONG N2, LEFT ONTO R300 TOWARDS N1, ONTO N1, ALONG N1 TO RICHMOND, RIGHT ONTO R398, ALONG R398 TO MIDDELBURG, ONTO R56, ALONG R56 TO INDWE, RIGHT ONTO R396, ALONG R396 TO TAXI RANK AT TSOLO AND RETURN ALONG THE SAME ROUTE.

S52 KHAYELITSHA - EAST LONDON

FROM KHAYELITSHA, LEFT INTO LANSDOWNE ROAD, LEFT INTO MEW WAY, LEFT ONTO N2 OFF-RAMP TO THE R300, ONTO THE N1 PROCERED ALONG THE N1 TO BEAYFORT WEST, RIGHT INTO R61 TOWARDS GRAAF REINET, PEARSTON THROUGH JANSENVILLE, SOMERSET EAST, ADELAIDE, ALICE, FORT BEAUFORT, MADALA, KING WILLIAMS TOWN, BISHO, MDANTSANE, EAST LONDON AND RETURN ALONG THE SAME ROUTE.

S37 KHAYELITSHA - EAST LONDON

FROM KHAYELITSHA, LEFT INTO LANSDOWNE ROAD, LEFT INTO MEW WAY, LEFT ONTO N2 OFF-RAMP TO THE R300, ONTO THE N1 PROCEED ALONG THE N1 TO BEAUFORT WEST, RIGHT INTO R61 TOWARDS GRAAF REINET, PEARSON THROUGH JANSENVILLE, SOMERSET EAST, ADELAIDE, ALICE, FORT BEAUFORT, MADALA, KING WILLIAMS TOWN, BISHO, MDANTSANE, EAST LONDON AND RETURN ALONG THE SAME ROUTE. S74 KHAYELITSHA - TELLE BRIDGE

FROM KHAYELITSHA, LEFT INTO LANSDOWNE ROAD, LEFT INTO MEW WAY, LEFT ONTO N2 OFF-RAMP TO THE R300, ONTO THE N1 PROCEED ALONG THE N1 TO BEAUFORT WEST, THREE SISTERS, RICHMOND, HANOVER, COLESBURG, VENTERSTAD, BURGERSDORP, ALIWAL NORTH, LADY GREY, RIGHT ONTO R393 TO STERKSPRUIT, PALMIET AT TELLE BRIDGE AND RETURN. W25 KHAYELITSHA - UMTATA

FROM KHAYELITSHA SITE C LONG DISTANCE MINIBUS TAXI RANK, SITUATED OFF SOLOMON TSHUKU AVENUE, LEFT INTO SOLOMON TSHUKU, LEFT INTO JEPHTA K MASEMOLA ROAD, LEFT ONTO MEW WAY, LEFT ONTO N2 OFF-RAMP ONTO THE N2, PROCEED STRAIGHT ALONG THE N2, RIGHT ONTO R300 OFF-RAMP STRAIGHT ONTO THE R300, RIGHT ONTO N1 OFFRAMP, PROCEED STRAIGHT ONTO THE N1 TOWARDS BEAUFORT WEST, ABERDEEN, GRAAFF-REINET, CRADOCK, SADA, QUEENSTOWN, COFIMVABA, TSOMO, BUTTERWORTH, IDUTYWA, CENTANE, WILLOWVALE TO UMTATA AND RETURN ALONG THE SAME ROUTE.

W24 KHAYELITSHA - UMTATA

FROM KHAYELITSHA SITE C LONG DISTANCE MINIBUS TAXI RANK, SITUATED OFF SOLOMON TSHUKU AVENUE, LEFT INTO SOLOMON TSHUKU, LEFT INTO JEPHTA K MOSEMELA ROAD, LEFT ONTO MEW WAY, LEFT ONTO N2 OFF-RAMP ONTO THE N2, PROCEED STRAIGHT ALONG THE N2, RIGHT ONTO R300 OFF-RAMP STRAIGHT ONTO THE R300, RIGHT ONTO N1 OFF RAMP, PROCEED STRAIGHT ONTO THE N1 0FF-RAMP, PROCEED STRAIGHT ONTO THE N1 TOWARDS BEAUFORT WEST, ABERDEEN, GRAAFF-REINET, CRADOCK, SADA, QUEENSTOWN, COFIMVABA, ENGCOBO TO UMTATA AND RETURN ALONG THE SAME ROUTE. R30 KHAYELITSHA - UMTATA

FROM KHAYELITHSA LEFT INTO LANSDOWNE ROAD LEFT INTO MEW WAY LEFT ONTO N2 OFF RAMP TO THE R300 ONTO N1 TO BEAUFORT WEST RIGHT ONTO R61 TOWARDS GRAAF REINET, PEARSTON THROUGH JANSENVILLE, SOMERSET EAST, ADELAIDE, ALICE, FORT BEAUFORT, MADALA, KING WILLIAMS TOWN, BISHO, MDANTSANE, EAST LONDON AND RETURN ALONG THE SAME ROUTE. R28 KHAYELITSHA - TSOLO

FROM KHAYELITSHA LEFT INTO LANSDOWNE ROAD LEFT INTO MEW WAY LEFT ONTO N2 OFF RAMP TO THE R300 ONTO N1 TO BEAUFORT WEST INTO DONKIN STREET RIGHT INTO VOORTREKKER ROAD INTO R61 TO ABERDEEN LEFT ONTO R57 TO GRAAF REINET LEFT ONTO N10 TO MIDDELBURG LEFT ONTO R58 TO STEYNBURG, MOLTENO, DORDRECHT, ELLIOT, MACLEAR, TSOLO AND RETURN ALONG THE SAME ROUTE. S75 KHAYELITSHA - UMTATA

FROM KHAYELITSHA, LEFT INTO LANSDOWNE ROAD, LEFT INTO MEW WAY, LEFT ONTO N2 OFF-RAMP TO THE R300, ONTO N1 TO BEAUFORT WEST INTO DONKIN STREET, RIGHT INTO VOORTREKKER ROAD INTO R61 ALONG R61 TO ABERDEEN, LEFT ONTO R57 TO GRAAFF REINET THEN ALONG THE R61 TO QUEENSTOWN, COFIMVABA, ENGCOBO STRAIGHT TO UMTATA AND RETURN. S37 KHAYELITSHA - EAST LONDON

FROM KHAYELITSHA, LEFT INTO LANSDOWNE ROAD, LEFT INTO MEW WAY, LEFT ONTO N2 OFF-RAMP TO THE R300, ONTO THE N1 PROCEED ALONG THE N1 TO BEAUFORT WEST, RIGHT INTO R61 TOWARDS GRAAF REINET, PEARSON THROUGH JANSENVILLE, SOMERSET EAST, ADELAIDE, ALICE, FORT BEAUFORT, MADALA, KING WILLIAMS TOWN, BISHO, MDANTSANE, EAST LONDON AND RETURN ALONG THE SAME ROUTE. S39 KHAYELITSHA - UMTATA

FROM KHAYELITSHA, LEFT INTO LANSDOWNE ROAD, LEFT INTO MEW WAY, LEFT ONTO N2 OFF RAMP TO THE R300, ONTO N1 TO BEAUFORT WEST INTO DONKIN STREET, RIGHT INTO VOORTREKKER ROAD INTO R61 ALONG R61 TO ABERDEEN, LEFT ONTO R57 TO GRAAF REINET THEN ALONG THE R61 TO QUEENSTOWN, COFIMVABA, ENGCOBO STRAIGHT TO UMTATA AND RETURN. X73 KHAYELITSHA - PHILIPPI EAST

FROM TAXI RANK IN KHAYELITSHA SITE C OFF SOLOMON TSHULU, RIGHT INTO LANSDOWNE ROAD, LEFT INTO LUZUKO DR INTO NGQWANGI DR, ACROSS MARKET STREET,RIGHT INTO ACACIA, LEFT INTO SHEFFIELD ROAD, LEFT INTO NGULUBE DR TO PHILIPPI STATION RANK, DROP OFF ONLY AND RETURN ALONG THE SAME ROUTE. X74 KHAYELITSHA - SAMORA MARCHEL

FROM TAXI RANK IN KHAYELITSHA SITE C - OFF SOLOMON TSHUKU, RIGHT INTO LANSDOWN ROAD, LEFT INTO SHEFFIELD ROAD, LEFT INTO NEW EISLEBEEN, RIGHT INTO WHITE HART LANE, ACROSS OLIVER TAMBO TO RANK IN SAMORA MARCHELL DROP OFF ONLY AND RETURN ALONG THE SAME ROUTE

OP.8379997. (2) SITOLOTOLO JONGITHEMBA SJ ID NO 7402036027085. (3) DISTRICT: WYNBERG. POSTAL ADDRESS: ZONE 16 BLOCK 13, BLUE LINE HOSTELS, LANGA, 7455 C/O THEMBEKA GLORIA NKOPO ZONE 21 - 8, LANGA, 7455. (4) NEW APPLICATION. (5) 1 X 14 PASSENGERS. (6) THE CONVEYANCE OF TAXI PASSENGERS. (7) AUTHORITY: MINIBUS TAXI SERVICE

9 LANGA - CAPE TOWN

FROM TAXI RANK AT LANGA OPPOSITE MUNICIPAL OFFICES, ALONG WASHINGTON DRIVE, LEFT INTO BHUNGA ROAD, RIGHT ONTO N2, SETTLERS WAY, ALONG EASTERN BOULEVARD, LEFT INTO OSWALD PIROW ROAD, RIGHT INTO TOP DECK CAPE TOWN RAILWAY STATION CAPE TOWN AND RETURN ALONG THE SAME ROUTE. C98 LANGA - KILLARNEY

FROM TAXI RANK IN WASHINGTON STREET LANGA, INTO WASHINGTON STREET, LEFT INTO VANGUARD DRIVE, ONTO N7, LEFT INTO BOSMANSDAM ROAD, RIGHT INTO MONTAGUE DRIVE, RIGHT INTO KOEBERG ROAD, ALONG KOEBERG ROAD TO TAXI RANK AT KILLARNEY AND RETURN ALONG THE SAME ROUTE. H4 LANGA - KING WILLIAMSTOWN

FROM TAXI RANK LANGA, ALONG WASHINGTON STREET, TURN LEFT ONTO VANGAURD DRIVE, GOODWOOD, N7, TURN LEFT ONTO N1, ALONG N1 TO BEAUFORT WEST, RIGHT ONTO R61, ALONG R61 TO ABERDEEN, LEFT ONTO R57 TO GRAAFF-REINET, RIGHT ONTO R63 TO KEISKAMMAHOEK, PROCEED ALONG R352 TO TANDALA, LEFT ONTO N2 TO KING WILLIAMSTOWN, RIGHT INTO WELLINGTON STREET TO TAXI RANK IN KING WILLIAMSTOWN AND RETURN ALONG THE SAME ROUTE. C50 LANGA - EAST LONDON

FROM TAXI RANK IN LANGA, RIGHT INTO WASHINGTON STREET, RIGHT INTO VANGUARD DRIVE, LEFT ONTO N2, ALONG N2 TO PORT ELIZABETH, LEFT INTO COMMERCIAL STREET, INTO MATI STREET, RIGHT INTO NTSHENGISA STREET, LEFT INTO NJOLI STREET, INTO TAXI RANK IN NJOLI STREET, BACK INTO N2, ALONG N2 UNTIL M4 TURN-OFF PAST BERLIN, LEFT ONTO M4, INTO MDANTSANE ACCESS, LEFT INTO WOOLWASH STREET, RIGHT ONTO M4 MAIN ROAD WHICH BECOMES AMALINDA STREET, RIGHT INTO M1 WHICH BECOMES OXFORD STREET, ALONG OXFORD STREET TO TAXI RANK IN EAST LONDON AND RETURN ALONG THE SAME ROUTE. C49 LANGA - UMTATA

FROM TAXI RANK IN LANGA, RIGHT INTO WASHINGTON STREET, LEFT INTO VANGUARD DRIVE, LEFT ONTO OFF-RAMP ONTO N1 TOWARD PAARL, ALONG N1 TO BEAUFORT WEST, IN DONKIN STREET, RIGHT INTO VOORTEKKER STREET, INTO R61, ALONG R61 TO ABERDEEN, LEFT ONTO R57 TO GRAAFF REINET, THEN ALONG THE R61 TO CRADOCK, ALONG R61 TO QUEENSTOWN, ALONG R61 THROUGH ST MARKS, LEFT INTO MAHALA ROAD, INTO COFIMVABA STREET, INTO R61 TO UMTATA, LEFT INTO MADELA STREET TO TAXI RANK IN UMTATA AND RETURN ALONG THE SAME ROUTE.

OP.8379998. (2) SITOLOTOLO JONGITHEMBA SJ ID NO 7402036027085. (3) DISTRICT: WYNBERG. POSTAL ADDRESS: ZONE 16 BLOCK 13, BLUE LINE HOSTELS, LANGA, 7455 C/O THEMBEKA GLORIA NKOPO ZONE 21 - 8, LANGA, 7455. (4) NEW APPLICATION. (5) 1 X 15 PASSENGERS. (6) THE CONVEYANCE OF TAXI PASSENGERS. (7) AUTHORITY: MINIBUS TAXI SERVICE

9 LANGA - CAPE TOWN

FROM TAXI RANK AT LANGA OPPOSITE MUNICIPAL OFFICES, ALONG WASHINGTON DRIVE, LEFT INTO BHUNGA ROAD, RIGHT ONTO N2, SETTLERS WAY, ALONG EASTERN BOULEVARD, LEFT INTO OSWALD PIROW ROAD, RIGHT INTO TOP DECK CAPE TOWN RAILWAY STATION CAPE TOWN AND RETURN ALONG THE SAME ROUTE. C98 LANGA - KILLARNEY

FROM TAXI RANK IN WASHINGTON STREET LANGA, INTO WASHINGTON STREET, LEFT INTO VANGUARD DRIVE, ONTO N7, LEFT INTO BOSMANSDAM ROAD, RIGHT INTO MONTAGUE DRIVE, RIGHT INTO KOEBERG ROAD, ALONG KOEBERG ROAD TO TAXI RANK AT KILLARNEY AND RETURN ALONG THE SAME ROUTE. H4 LANGA - KING WILLIAMSTOWN

FROM TAXI RANK LANGA, ALONG WASHINGTON STREET, TURN LEFT ONTO VANGAURD DRIVE, GOODWOOD, N7, TURN LEFT ONTO N1, ALONG N1 TO BEAUFORT WEST, RIGHT ONTO R61, ALONG R61 TO ABERDEEN, LEFT ONTO R57 TO GRAAFF-REINET, RIGHT ONTO R63 TO KEISKAMMAHOEK, PROCEED ALONG R352 TO TANDALA, LEFT ONTO N2 TO KING WILLIAMSTOWN, RIGHT INTO WELLINGTON STREET TO TAXI RANK IN KING WILLIAMSTOWN AND RETURN ALONG THE SAME ROUTE. C50 LANGA - EAST LONDON

FROM TAXI RANK IN LANGA, RIGHT INTO WASHINGTON STREET, RIGHT INTO VANGUARD DRIVE, LEFT ONTO N2, ALONG N2 TO PORT ELIZABETH, LEFT INTO COMMERCIAL STREET, INTO MATI STREET, RIGHT INTO NTSHENGISA STREET, LEFT INTO NJOLI STREET, INTO TAXI RANK IN NJOLI STREET, BACK INTO N2, ALONG N2 UNTIL M4 TURN-OFF PAST BERLIN, LEFT ONTO M4, INTO MDANTSANE ACCESS, LEFT INTO WOOLWASH STREET, RIGHT ONTO M4 MAIN ROAD WHICH BECOMES AMALINDA STREET, RIGHT INTO M1 WHICH BECOMES OXFORD STREET, ALONG OXFORD STREET TO TAXI RANK IN EAST LONDON AND RETURN ALONG THE SAME ROUTE. C49 LANGA - UMTATA

FROM TAXI RANK IN LANGA, RIGHT INTO WASHINGTON STREET, LEFT INTO VANGUARD DRIVE, LEFT ONTO OFF-RAMP ONTO N1 TOWARD PAARL, ALONG N1 TO BEAUFORT WEST, IN DONKIN STREET, RIGHT INTO VOORTEKKER STREET, INTO R61, ALONG R61 TO ABERDEEN, LEFT ONTO R57 TO GRAAFF REINET, THEN ALONG THE R61 TO CRADOCK, ALONG R61 TO QUEENSTOWN, ALONG R61 THROUGH ST MARKS, LEFT INTO MAHALA ROAD, INTO COFIMVABA STREET, INTO R61 TO UMTATA, LEFT INTO MADELA STREET TO TAXI RANK IN UMTATA AND RETURN ALONG THE SAME ROUTE.

OP.8380001. (2) DANIELS DONOVAN D ID NO 7601175153087. (3) DISTRICT: WYNBERG. POSTAL ADDRESS: 56 KOMLOSSY STREET, CAFDA, RETREAT, 7945. (4) NEW APPLICATION. (5) 1 X 15 PASSENGERS. (6) THE CONVEYANCE OF OTHER. (7) AUTHORITY: CHARTER SERVICE

FROM PICK UP POINTS SITUATED WITHIN A RADIUS OF 35 KILOMETRES FROM PLACE OF BUSINESS SITUATED AT 56 KOMLOSSY STREET, CAFDA, RETREAT TO POINTS WITHIN THE REPUBLIC OF SOUTH AFRICA AND RETURN.

OP.8380003. (2) DIEN MOGAMAD ALLIE DMA ID NO 5603095105082. (3) DISTRICT: WYNBERG. POSTAL ADDRESS: 39 MURITZ WAY, CONISTON PARK, STEENBERG, 7945. (4) NEW APPLICATION. (5) 1 X 15 PASSENGERS. (6) THE CONVEYANCE OF OTHER. (7) AUTHORITY: CHARTER SERVICE

FROM PICK U POINTS SITUATED WITHIN A RADIUS OF 35 KILOMETRES FROM PLACE OF BUSINESS SITUATED AT 39 MURITZ WAY, CONISTON PARK TO POINTS WITHIN THE REPUBLIC OF SOUTH AFRICA AND RETURN. SCHOLAR SERVICE

THE CONVEYANCE OF LEARNERS FROM THEIR PLACES OF RESIDENCE SITUATED IN CONISTON PARK, SUERDON PARK, LAVENDER HILL, SEA WINDS, RETREAT AND STEENBERG TO THEIR RESPECTIVE SCHOOL NAMELY MUHAMMADEYAH PRIMARY SCHOOL AND FLOREAT PRIMARY SCHOOL AND RETURN. TIME TABLE

MORNING: 06H00 - 08H00 AFTERNOON: 10H45 - 16H00

OP.8380028. (2) QOLOTHANI MAKHOSIKAZI SOCIAL & CULTURAL QMS ID NO 200900641408. (3) DISTRICT: PAARL. POSTAL ADDRESS: 18 GLENHOLDT STREET, CHARLSTON, PAARL, 7646. (4) NEW APPLICATION. (5) 1 X 14 PASSENGERS. (6) THE CONVEYANCE OF OTHER. (7) AUTHORITY: CHARTER SERVICE

FROM PICK UP POINTS SITUATED WITHIN A RADIUS OF 35 KILOMETRES FROM PLACE OF BUSINESS SITUATED AT 18 GLEDHOLDT STREET, CHARLESTON HILL, PAARL TO POINTS WITHIN THE REPUBLIC OF SOUTH AFRICA AND RETURN. SCHOLAR SERVICE

THE CONVEYANCE OF LEARNERS FROM THEIR PLACES OF RESIDENCE SITUATED IN GROENDAL AND SMARTIE TOWN, PAARL TO THEIR RESPECTIVE SCHOOL NAMELY VUKUKHANYE EDUCARE CENTRE AND RETURN. TIME TABLE

MORNING: 06H00 - 08H00 AFTERNOON: 12H00 - 16H00

OP.8380053. (2) MPANDE BONGANI BETHWELL BB ID NO 6105225708081. (3) DISTRICT: BELLVILLE. POSTAL ADDRESS: 1231 MOLETSANE STREET, NEW CROSS ROADS, NYANGA, 7750 C/O T. BUSO P.O. BOX 33052, NYANGA EAST, 7755. (4) NEW APPLICATION. (5) 1 X 15 PASSENGERS. (6) THE CONVEYANCE OF TAXI PASSENGERS. (7) AUTHORITY: MINIBUS TAXI SERVICE

404 BELLVILLE - BLOEKOMBOS

FROM BELLVILLE TAXI RANK BELLVILLE, INTO CHARL MALAN STREET, RIGHT INTO VOORTREKKER ROAD, LEFT INTO OLD PAARL ROAD, RIGHT INTO NORTHPINE DRIVE, INTO BUITENSINGEL, INTO PARK AVENUE, INTO BOESAK STREET, RIGHT INTO FIRST GATE TO WALLACEDENE, INTO SECOND GATE INTO BLOEKOMBOS AND RETURN ALONG THE SAME ROUTE. 405 BELLVILLE - BLOEKOMBOS

FROM BELLVILLE TAXI RANK BELLVILLE, INTO CHARL MALAN STREET, RIGHT INTO VOORTREKKER ROAD, LEFT INTO OLD PAARL ROAD, RIGHT INTO BOTFONTEIN ROAD, LEFT INTO BOESAK STREET, RIGHT INTO FIRST GATE AT WALLACEDENE, INTO SECOND GATE AT BLOEKOMBOS AND RETURN ALONG THE SAME ROUTE. 40 BELLVILLE - WALLACEDENE

FROM TAXI RANK AT BELLVILLE RAILWAY STATION, RIGHT INTO CHARL MALAN STREET, RIGHT INTO VOORTREKKER ROAD, LEFT INTO OLD PAARL ROAD PAST BRACKENFELL, NORTHPINE, SCOTTSDENE TO WALLACEDENE TURN-OFF TO TAXI RANK WALLACEDENE AND RETURN ALONG THE SAME ROUTE. 601 BELLVILLE - WELGEMOED

FROM TAXI RANK AT BELLVILLE, INTO STATION ROAD, RIGHT INTO DURBAN ROAD, LEFT INTO AJ WEST ROAD, LEFT INTO MARKET STREET, RIGHT INTO LANDROS STREET, LEFT INTO VOORTREKKER ROAD, RIGHT INTO LINCOLN AVENUE, LEFT INTO FRANS CONRADIE DRIVE, RIGHT INTO MIKE PIENAAR DRIVE, LEFT AT KARL BREMER TO DROP-OFF AND PICK-UP, LEFT INTO MIKE PIENAAR, INTO JIP DE JAGER DRIVE, RIGHT INTO VAN RIEBEECKHOF ROAD TO WELGEDACHT, WELGEMOED TO DROP-OFF AND PICK-UP ONLY AND RETURN ALONG THE SAME ROUTE. 602 BELLVILLE - WELGEMOED

FROM TAXI RANK AT BELLVILLE, INTO STATION ROAD, RIGHT INTO DURBAN ROAD, LEFT INTO AJ WEST ROAD, LEFT INTO MARKET STREET, RIGHT INTO LANDROS STREET, LEFT INTO VOORTREKKER ROAD, RIGHT INTO LINCOLN AVENUE, LEFT INTO HENDRIK VERVOED ROAD, RIGHT INTO JIP DE JAGER DRIVE, RIGHT INTO VAN RIEBEECKHOF ROAD TO WELGEDACHT, WELGEMOED TO DROP-OFF AND PICK-UP ONLY AND RETURN ALONG THE SAME ROUTE.

175 BELLVILLE - EVERSDAL

FROM TAXI RANK IN BELLVILLE, INTO CHARL MALAN STREET, RIGHT INTO VOORTREKKER ROAD, LEFT WITH OLD PAARL ROAD, LEFT INTO BILL BEZUDENHOUT AVENUE, RIGHT INTO SUIKERBOSSIE STREET, LEFT INTO OLD OAK ROAD, RIGHT INTO PANORAMA ROAD, LEFT INTO MOUNTAINVIEW, RIGHT INTO EDELWEIS STREET, RIGHT INTO KENDAL ROAD, RIGHT INTO SONDAL CROSS EVERSDAL ROAD INTO MOPANIE STREET, LEFT INTO BETHANIE STREET, RIGHT INTO VYEBOOM STREET, EVERSDAL AND RETURN AS FOLLOW: RIGHT INTO HEBRON STREET CROSS EVERSDAL ROAD, INTO CHANTELEUR CROSS MOUNTANVIEW INTO PANORAM ROAD CROSS OLD PAARL ROAD, INTO SONNEBLOM STREET, LEFT INTO BILL BEZUIDENHOUT, RIGHT INTO OLD PAARL ROAD, RIGHT INTO VOORTREKKER ROAD, LEFT INTO CHARL MALAN STREET TO TAXI RANK IN BELLVILLE RAILWAY STATION. F77 BELLVILLE - MITCHELLS PLAIN

FIT BELLVILLE - WITCHELLS FLAI

FROM TAXI RANK IN BELLVILLE, INTO CHARL MALAN STREET, RIGHT INTO VOORTREKKER ROAD, RIGHT INTO R300, ALONG R300, LEFT INTO AZ BERMAN ROAD, RIGHT INTO IMPERIAL ROAD, RIGHT INTO FIRST AVENUE TO MITCHELLS PLAIN TAXI RANK MITCHELLS PLAIN AND RETURN ALONG THE SAME ROUTE. 4 BELLVILLE - MOWBRAY

FROM THE TAXI RANK AT BELLVILLE, RIGHT INTO CHARL MALAN STREET, RIGHT INTO BELLRAIL ROAD, RIGHT INTO MODDERDAM ROAD WHICH BECOMES DUINEFONTEIN ROAD, RIGHT INTO KLIPFONTEIN ROAD, ALONG KLIPFONTEIN ROAD WHICH BECOMES DURBAN ROAD TO TAXI RANK AT MOWBRAY RAILWAY STATION AND RETURN ALONG THE SAME ROUTE.

2 BELLVILLE - NYANGA

FROM TAXI RANK AT BELLVILLE, RIGHT INTO CHARL MALAN STREET, RIGHT INTO BELLRAIL ROAD, RIGHT INTO MODDERDAM ROAD, LEFT INTO BORCHARDS QUARRY ROAD, RIGHT INTO NY 108, LEFT INTO OWEN ROAD, LEFT INTO MILLERS ROAD, RIGHT INTO ZWELITSHA DRIVE, RIGHT INTO SITHANDATHU ROAD TO NYANGA TAXI RANK AND RETURN ALONG THE SAME ROUTE.

P55 BELLVILLE - TYGER VALLEY MALL VIA TYGER WATERFRONT

FROM BELLVILLE PUBLIC TRANSPORT INTERCHANGE, LEFT INTO BELLRAIL ROAD, RIGHT INTO CHARL MALAN, LEFT VOORTREKKER ROAD, RIGHT INTO DURBAN ROAD, LEFT INTO BILL BEZUIDENHOUT, RIGHT INTO FRANS CONRADIE, (DROP OFF ONLY AT WOODBRIDGE SHOPPING CENTRE AND TYGER WATERFRONT AREA, RIGHT INTO TYGER VALLEY MALL AND RETURN ALONG THE SAME ROUTE.

G30 BELLVILLE - UMTATA

FROM TAXI RANK AT BELLVILLE IN CHARL MALAN STREET RIGHT INTO VOORTREKKER STREET LEFT ONTO R300 RIGHT ONTO N1 ALONG N1 PROCEED UNTIL BEAUFORT WEST RIGHT ONTO R61 ALONG R61 AND PROCEED UNTIL ABERDEEN LEFT ONTO R57 AND PROCEED UNTIL GRAAF-REINET RIGHT ONTO R62 ALONG R61 UNTIL TAXI RANK AT UMTATA AND RETURN ALONG THE SAME ROUTE. J23 BELLVILLE - EAST LONDON

FROM BELLVILLE TAXI RANK INTO CHARL MALAN, RIGHT VOORTREKKER ROAD, RIGHT R300, LEFT N2, PROCEED ON N2 PAST SOMERST WEST, GRABOUW, CALEDON, RIVIERSONDEREND, RIVERSDAL, MOSSEL BAY, GEORGE, KNYSNA, PLETTENBERG BAY, HUMANSDORP, PORT ELIZABETH, GRAHAMSTOWN ONTO R72, ALONG R72 TO TAXI RANK IN EAST LONDON AND RETURN ALONG THE SAME ROUTE. M42 BELLVILLE - EAST LONDON

FROM BELLVILLE VIA PAARL, WORCESTER, TOUWSRIVER, LAINGSBURG, LEEU GAMKA, BEAUFORT WEST, ABERDEEN, PEARSTON, SOMERSET EAST, COOKHOUSE, ADELAIDE, FORT BEAUFORT, ALICE, MIDDELDRIFT, KEISKAMMAHOEK, KING WILLIAM'S TOWN, BISHO TO EAST LONDON AND RETURN ALONG THE SAME ROUTE.

OP.8380054. (2) MPANDE BONGANI BETHWELL BB ID NO 6105225708081. (3) DISTRICT: BELLVILLE. POSTAL ADDRESS: 1231 MOLETSANE STREET, NEW CROSS ROADS, NYANGA, 7750 C/O T. BUSO P.O. BOX 33052, NYANGA EAST, 7755. (4) NEW APPLICATION. (5) 1 X 15 PASSENGERS. (6) THE CONVEYANCE OF TAXI PASSENGERS. (7) AUTHORITY: MINIBUS TAXI SERVICE

1 BELLVILLE - DURBANVILLE

FROM TAXI RANK AT BELLVILLE, LEFT INTO STATION ROAD, RIGHT INTO DURBAN ROAD WHICH BECOMES WILLIE VAN SCHOOR ROAD, LEFT INTO BILL BEZUIDENHOUT ROAD, RIGHT INTO TYGER VALLEY CENTRE, RIGHT INTO OLD OAK ROAD, LEFT INTO DURBANVILLE ROAD, RIGHT INTO WELLINGTON ROAD, LEFT INTO NEW STREET, RIGHT INTO DURBANVILLE TAXI RANK AND RETURN ALONG THE SAME ROUTE. 404 BELLVILLE - BLOEKOMBOS

FROM BELLVILLE TAXI RANK BELLVILLE, INTO CHARL MALAN STREET, RIGHT INTO VOORTREKKER ROAD, LEFT INTO OLD PAARL ROAD, RIGHT INTO NORTHPINE DRIVE, INTO BUITENSINGEL, INTO PARK AVENUE, INTO BOESAK STREET, RIGHT INTO FIRST GATE TO WALLACEDENE, INTO SECOND GATE INTO BLOEKOMBOS AND RETURN ALONG THE SAME ROUTE.

G30 BELLVILLE - UMTATA

FROM TAXI RANK AT BELLVILLE IN CHARL MALAN STREET RIGHT INTO VOORTREKKER STREET LEFT ONTO R300 RIGHT ONTO N1 ALONG N1 PROCEED UNTIL BEAUFORT WEST RIGHT ONTO R61 ALONG R61 AND PROCEED UNTIL ABERDEEN LEFT ONTO R57 AND PROCEED UNTIL GRAAF-REINET RIGHT ONTO R62 ALONG R61 UNTIL TAXI RANK AT UMTATA AND RETURN ALONG THE SAME ROUTE. M42 BELLVILLE - EAST LONDON

FROM BELLVILLE VIA PAARL, WORCESTER, TOUWSRIVER, LAINGSBURG, LEEU GAMKA, BEAUFORT WEST, ABERDEEN, PEARSTON, SOMERSET EAST, COOKHOUSE, ADELAIDE, FORT BEAUFORT, ALICE, MIDDELDRIFT, KEISKAMMAHOEK, KING WILLIAM'S TOWN, BISHO TO EAST LONDON AND RETURN ALONG THE SAME ROUTE. J23 BELLVILLE - EAST LONDON

FROM BELLVILLE TAXI RANK INTO CHARL MALAN, RIGHT VOORTREKKER ROAD, RIGHT R300, LEFT N2, PROCEED ON N2 PAST SOMERST WEST, GRABOUW, CALEDON, RIVIERSONDEREND, RIVERSDAL, MOSSEL BAY, GEORGE, KNYSNA, PLETTENBERG BAY, HUMANSDORP, PORT ELIZABETH, GRAHAMSTOWN ONTO R72, ALONG R72 TO TAXI RANK IN EAST LONDON AND RETURN ALONG THE SAME ROUTE. H56 BELLVILLE - HERMANUS FROM TAXI RANK AT BELLVILLE CHARL MALAN STREET RIGHT INTO VOORTREKKER STREET RIGHT INTO R300 LEFT INTO N2 ALONG N2 TO SOMERSET WEST, GRABOUW, BOTRIVER LEFT INTO HAWSTON, ZWELIHLENA HERMANUS TAXI RANK AND RETURN ALONG THE SAME ROUTE. H57 BELLVILLE - WORCESTER

FROM TAXI RANK AT BELLVILLE LEFT INTO CHARL MALAN STREET RIGHT INTO VOORTREKKER STREET LEFT INTO R300 KUILSRIVER NATIONAL ROAD RIGHT N1 PASS PAARL TILL FIRST ROBOT TILL WORCESTER TURN RIGHT INTO BRANDWEG ROAD ALONG RABIE AVENUE LEFT INTO TULBACH STREET TILL TAXI RANK AT THE CORNER OF BARING AND TULBACH STREET AT WORCESTER AND RETURN ALONG THE SAME ROUTE. P54 BELLVILLE - CAPE GATE MALL

FROM BELLVILLE PUBLIC TRANSPORT INTERCHANGE, RIGHT INTO CHARL MALAN LEFT VOORTREKKER RIGHT INTO DURBAN ROAD, RIGHT INTO N1, LEFT INTO OKAVANGO ROAD, RIGHT INTO CAPE GATE CENTRE AND RETURN ALONG THE SAME ROUTE.

OP.8380056. (2) CIMELA ESMOND FUNANI EF ID NO 6412275690080. (3) DISTRICT: BELLVILLE. POSTAL ADDRESS: P O BOX 203, FISANTEKRAAL, DURBANVILLE, 7551. (4) ADDITIONAL AUTHORITY, PERMIT NO. 1847131/3 FROM CIMELA ESMOND FUNANI EF (15 X PASSENGERS, DISTRICT: BELLVILLE). (5) 1 X 15 PASSENGERS. (6) THE CONVEYANCE OF TAXI PASSENGERS. (7) AUTHORITY: Permit No. 1847131/3

ADDITIONAL AUTHORITY

Q74 BELLVILLE - CERES

FROM BELLVILLE TAXI RANK CHARL MALAN ROAD, VOORTREKKER ROAD, R300, N1, KLAPMUTS ROAD TO WELLINGTON ROAD, R303 PAST HERMON, TULBAGH, WOLSELY TO CERES AND RETURN ALONG THE SAME ROUTE. DROP OFF ONLY. R94 BELLVILLE - ROBERTSON

FROM BELLVILLE STATION TRANSPORT INTERCHANGE OFF BELLRAIL ROAD, LEFT INTO BELLRAIL ROAD, RIGHT INTO CHARL MALAN STREET, LEFT INTO VOORTREKKER ROAD, RIGHT INTO DURBAN ROAD (NO PICK UP & DROP OFFS) RIGHT ONTO N1 OFF-RAMP ONTO THE N1 VIA HOOG STREET, LEFT INTO HOOG STREET VIA WORCESTER VIA R60 RIGHT INTO ROBERTSON TAXI RANK AND RETURN ALONG THE SAME ROUTE. H56 BELLVILLE - HERMANUS

FROM TAXI RANK AT BELLVILLE CHARL MALAN STREET RIGHT INTO VOORTREKKER STREET RIGHT INTO R300 LEFT INTO N2 ALONG N2 TO SOMERSET WEST, GRABOUW, BOTRIVER LEFT INTO HAWSTON, ZWELIHLENA HERMANUS TAXI RANK AND RETURN ALONG THE SAME ROUTE. H57 BELLVILLE - WORCESTER

FROM TAXI RANK AT BELLVILLE LEFT INTO CHARL MALAN STREET RIGHT INTO VOORTREKKER STREET LEFT INTO R300 KUILSRIVER NATIONAL ROAD RIGHT N1 PASS PAARL TILL FIRST ROBOT TILL WORCESTER TURN RIGHT INTO BRANDWEG ROAD ALONG RABIE AVENUE LEFT INTO TULBACH STREET TILL TAXI RANK AT THE CORNER OF BARING AND TULBACH STREET AT WORCESTER AND RETURN ALONG THE SAME ROUTE. K91 BELLVILLE - GEORGE

FROM BELLVILLE INTERCHANGE, RIGHT INTO VOORTREKKER ROAD, R300, N2, SOMERSET WEST, GRABOUW, CALEDON, HEIDELBERG, MOSSEL BAY TO GEORGE TAXI RANK AND RETURN ALONG THE SAME ROUTE. N88 BELLVILLE - WORCESTER VIA ASHTON

FROM BELLVILLE INTERCHANGE, VOORTREKKER, RIGHT DURBAN ROAD VIA N1, PAARL, WORCESTER, ROBERTSON, MONTAGUE TO ASHTON TAXI RANK AND RETURN ALONG THE SAME ROUTE. J23 BELLVILLE - EAST LONDON

FROM BELLVILLE TAXI RANK INTO CHARL MALAN, RIGHT VOORTREKKER ROAD, RIGHT R300, LEFT N2, PROCEED ON N2 PAST SOMERST WEST, GRABOUW, CALEDON, RIVIERSONDEREND, RIVERSDAL, MOSSEL BAY, GEORGE, KNYSNA, PLETTENBERG BAY, HUMANSDORP, PORT ELIZABETH, GRAHAMSTOWN ONTO R72, ALONG R72 TO TAXI RANK IN EAST LONDON AND RETURN ALONG THE SAME ROUTE. G30 BELLVILLE - UMTATA

FROM TAXI RANK AT BELLVILLE IN CHARL MALAN STREET RIGHT INTO VOORTREKKER STREET LEFT ONTO R300 RIGHT ONTO N1 ALONG N1 PROCEED UNTIL BEAUFORT WEST RIGHT ONTO R61 ALONG R61 AND PROCEED UNTIL ABERDEEN LEFT ONTO R57 AND PROCEED UNTIL GRAAF-REINET RIGHT ONTO R62 ALONG R61 UNTIL TAXI RANK AT UMTATA AND RETURN ALONG THE SAME ROUTE. T7 BELLVILE - STERKSPRUIT

FROM BELLVILLE STATION TRANSPORT INTERCHANGE OFF BELLRAIL ROAD, LEFT INTO BELLRAIL ROAD, RIGHT INTO CHARL MALAN STREET, LEFT INTO VOORTREKKER ROAD, RIGHT INTO DURBAN ROAD (NO PICK UP AND DROP OFFS) RIGHT ONTO N1 OFF-RAMP ONTO THE N1, VIA PAARL, WORCESTER, LAINGSBURG, BEAUFORT WEST, THREE SISTERS, RICHMOND, HANOVER, VENTERSTAD, BURGERSDORP, ALIWAL NORTH TO STERKSPRUIT AND RETURN ALONG THE SAME ROUTE. T11 BELLVILLE - MATATIELE

FROM BELLVILLE STATION TRANSPORT INTERCHANGE OFF BELLRAIL ROAD, LEFT INTO BELLRAIL ROAD, RIGHT INTO CHARL MALAN STREET, LEFT INTO VOORTREKKER ROAD, RIGHT INTO DURBAN ROAD, (NO PICK UP AND DROP OFFS) RIGHT ONTO N1 OFF-RAMP ONTO N1, VIA PAARL, WORCESTER, LAINGSBURG, BEAUFORT WEST, THREE SISTERS, RICHMOND, HANOVER, MIDDELBURG, STEYNSBURG, MOLTENO, DORDRECHT, ELLIOT, UGIE, MACLEAR, MOUNT FLETCHER TO MATATIELE AND RETURN ALONG THE SAME ROUTE. T12 BELLVILLE - CALA

FROM BELLVILLE STATION TRANSPORT INTERCHANGE OFF BELLRAIL ROAD, LEFT INTO BELLRAIL ROAD, RIGHT INTO CHARL MALAN STREET, LEFT INTO VOORTREKKER ROAD, RIGHT INTO DURBAN ROAD, (NO PICK UP AND DROP OFFS) RIGHT ONTO N1 OFF-RAMP ONTO THE N1, VIA PAARL, WORCESTER, LAINGSBURG, BEAUFORT WEST, ABERDEEN, GRAAFF REINET, CRADOCK, TARKASTAD, QUEENSTOWN, LADY FRERE TO CALA AND RETURN ALONG THE SAME ROUTE. T13 BELLVILLE - WILLOWVALE

FROM BELLVILLE STATIONTRANSPORT INTERCHANGE OFF BELLRAIL ROAD, LEFT INTO BELLRAIL ROAD, RIGHT INTO CHARL MALAN STREET, LEFT INTO VOORTREKKER ROAD, RIGHT INTO DURBAN ROAD, (NO PICK UP AND DROP OFFS) RIGHT ONTO N1 OFF-RAMP ONTO THE N1, VIA PAARL, WORCESTER, LAINGSBURG, BEAUFORT WEST, ABERDEEN, GRAAFF REINET, CRADOCK, TARKASTAD, QUEENSTOWN, COFIMVABA, TSOMO, NGQAMKWE, CENTANE TO WILLOWVALE AND RETURN ALONG THE SAME ROUTE. T3 BELLVILLE - MATATIELE

FROM BELLVILLE STATION TRANSPORT INTERCHANGE OFF BELLRAIL ROAD, LEFT INTO BELLRAIL ROAD, RIGHT INTO CHARL MALAN STREET, LEFT INTO VOORTREKKER ROAD, RIGHT INTO DURBAN ROAD, (NO PICK UP AND DROP OFFS) RIGHT ONTO N1 OFF-RAMP ONTO THE N1 VIA PAARL, WORCESTER, LAINGSBURG, BEAUFORT WEST, ABERDEEN, GRAAFF REINET, MIDDELBURG, STEYNSBURG, MOLTENO,DORDRECHT, INDWE, ELLIOT, UGIE, MACLEAR, MOUNT FLETCHER TO MATATIELE AND RETURN ALONG THE SAME ROUTE. T4 BELLVILLE - MATATIELE

FROM BELLVILLE STATION TRANSPORT INTERCHANGE OFF BELLRAIL ROAD, LEFT INTO BELLRAIL ROAD, RIGHT INTO CHARL MALAN STREET, LEFT INTO VOORTREKKER ROAD, RIGHT INTO DURBAN ROAD, (NO PICK UP AND DROP OFFS) RIGHT ONTO N1 OFF-RAMP ONTO THE N1, VIA PAARL, WORCESTER, LAINGSBURG, BEAUFORT WEST, ABERDEEN, GRAAFF REINET, CRADOCK, TARKASTAD, QUEENSTOWN, LADY FRERE, CALA, ELLIOT, UGIE, MACLEAR, MOUNT FLETCHER TO MATATIELE AND RETURN ALONG THE SAME ROUTE. T5 BELLVILLE - UMTATA

FROM BELLVILLE STATION TRANSPORT INTERCHANGE OFF BELLRAIL ROAD, LEFT INTO BELLRAIL ROAD, RIGHT INTO CHARL MALAN STREET, LEFT INTO VOORTREKKER ROAD, RIGHT INTO DURBAN ROAD, (NO PICK UP AND DROP OFFS) RIGHT ONTO N1 OFF-RAMP ONTO THE N1, VIA PAARL, WORCESTER, LAINGSBURG, BEAUFORT WEST, ABERDEEN, GRAAFF REINET, MIDDELBURG, STEYNSBURG, CRADOCK, SADA, QUEENSTOWN, LADY FRERE, COFIMVABA, TSOMO, ENGCOBO, DORDRECHT, INDWE, UGIE, MACLEAR, TSOLO, QUMBU, MOUNT FRERE, MOUNT FLETCHER, MATATIELE, KOKSTAD, PEARSTON, ADELAIDE, FORT BEAUFORT, ALICE, PEDDIE, KING WILLIAMSTOWN, EAST LONDON, BUTTERWORTH, CENTANE, IDUTYWA, WILLOWVALE TO UMTATA AND RETURN ALONG THE SAME ROUTE. T6 BELLVILLE - KING WILLIAMS TOWN

FROM BELLVILLE STATION TRANSPORT INTERCHANGE OFF BELLRAIL ROAD, LEFT INTO BELLRAIL ROAD, RIGHT INTO CHARL MALAN STREET, LEFT INTO VOORTREKKER ROAD, RIGHT INTO DURBAN ROAD, (NO PICK UP AND DROP OFFS) RIGHT ONTO N1 OFF-RAMP ONTO THE N1, VIA PAARL, WORCESTER, LAINGSBURG, BEAUFORT WEST, ABERDEEN, GRAAFF REINET, CRADOCK, TARKASTAD, QUEENSTOWN, CATHACART, STUTTERHEIM TO KING WILLIAMS TOWN AND RETURN ALONG THE SAME ROUTE. K90 BELLVILLE - KING WILLIAM'S TOWN

BELLVILLE - CHARL MALAN RIGHT VOORTREKKER ROAD LEFT R300 - RIGHT N1 PROCEED OVER N1 PAST PAARL, WORCESTER, DE DOORNS, TOUWSRIVER, LAINGSBURG, BEAUFORT WEST, RIGHT ONTO R61 PAST ABERDEEN, GRAAFF REINET, PROCEED PAST BEDFORD, ADELAIDE, FORT BEAUFORT, PROCEED OVER R63 TURN - LEFT HIGH STREET TO ALICE TAXI RANK. LEFT R63 TO KEISKAMMAHOEK TAXI RANK OPPOSITE POST OFFICE, PROCEED WITH R352 TO TANDALA, LEFT N2. PROCEED ALONG N2 RIGHT TO WELLINGTON STREET TO KING WILLIAM'S TOWN TAXI RANK AND RETURN ALONG THE SAME ROUTE. T8 BELLVILLE - LADY FRERE

FROM BELLVILLE SATION TRANSPORT INTERCHANGE OFF BELLRAIL ROAD, LEFT INTO BELLRAIL ROAD, RIGHT INTO CHARL MALAN STREET, LEFT INTO VOORTREKKER ROAD, RIGHT INTO DURBAN ROAD, (NO PICK UP AND DROP OFFS) RIGHT ONTO N1 OFF-RAMP ONTO THE N1, VIA PAARL, WORCESTER, LAINGSBURG, BEAUFORT WEST, ABERDEEN, GRAAFF REINET, CRADOCK, TARKASTAD, QUEENSTOWN TO LADY FRERE AND RETURN ALONG THE SAME ROUTE. T10 BELLVILLE - IDUTYWA

FROM BELLVILLE STATION TRANSPORT INTERCHANGE OFF BELLRAIL ROAD, LEFT INTO BELLRAIL ROAD, RIGHT INTO CHARL MALAN STREET, LEFT INTO VOORTREKKER ROAD, RIGHT INTO DURBAN ROAD, (NO PICK UP AND DROP OFFS) RIGHT ONTO N1 OFF-RAMP ONTO THE N1, VIA PAARL, WORCESTER, LAINGSBURG, BEAUFORT WEST, ABERDEEN, GRAAFF REINET, CRADOCK, TARKASTAD, QUEENSTOWN, COFIMVABA, TSOMO, NGQAMAKWE, BUTTERWORTH TO IDUTYWA AND RETURN ALONG THE SAME ROUTE V89 BELLVILLE - VREDENDAL

FROM BELLVILLE STATION TRANSPORT INTERCHANGE OFF BELLRAIL ROAD, LEFT INTO BELLRAIL ROAD, RIGHT INTO CHARL MALAN STREET, LEFT INTO VOORTREKKER ROAD, RIGHT INTO DURBAN ROAD, (NO PICK UP & DROP OFFS) LEFT ONTO N1 OFF- RAMP ONTO THE N1, PROCEED ALONG THE N1 RIGHT ONTO N7 OFF-RAMP ONTO N7 PROCEED STRAIGHT ALONG THE N7 TOWARDS MALMESBURY, MOORREESBURG, PIKETBERG, CITRUSDAL, CLANWILLIAMS TOWN, KLAWER TO VREDENDAL AND RETURN ALONG THE SAME ROUTE.

U63 BELLVILLE - POLOKWANE

FROM BELLVILLE STATION TRANSPORT, LEFT INTO BELLRAIL ROAD, RIGHT CHARL MALAN, LEFT INTO VOORTREKKER ROAD, RIGHT INTO DURBAN ROAD, RIGHT ONTO N1 OFF - RAMP ONTO N1 PROCEED STRAIGHT ALONG THE N1 TO PAARL, WORCESTER, LAINGSBURG, BEAUFORT WEST, THREE SISTERS, RICHMOND, HANOVER, COLESBURG, BLOEMFONTEIN, KROONSTAD, JOHANNESBURG, PRETORIA TO POLOKWANE AND RETURN ALONG THE SAME ROUTE. U64 BELLVILLE - DURBAN

FROM BELLVILLE STATION TRANSPORT, LEFT INTO BELLRAIL ROAD, RIGHT CHARL

MALAN, LEFT INTO VOORTREKKER ROAD, RIGHT INTO DURBAN ROAD, RIGHT ONTO N1 OFF - RAMP ONTO N1 PROCEED STRAIGHT ALONG THE N1 TO PAARL, WORCESTER, LAINGSBURG, BEAUFORT WEST, RICHMOND, HANOVER, MIDDELBURG, STEYNSBURG, MOLTENO, DODRECHT, INDWE, ELLIOT, UGIE, MACLEAR, MOUNT FLETCHER, MATATIELE, KOKSTAD TO DURBAN AND RETURN ALONG THE SAME ROUTE. T16 BELLVILLE - PORT ELIZABETH

FROM BELLVILLE STATION TRANSPORT INTERCHANGE OFF BELLRAIL ROAD, LEFT INTO BELLRAIL ROAD, RIGHT INTO CHARL MALAN STREET, LEFT INTO VOORTREKKER ROAD, RIGHT INTO DURBAN ROAD, (NO PICK UP AND DROP OFFS) RIGHT ONTO N1 OFF-RAMP ONTO THE N1, VIA PAARL, WORCESTER, ASHTON, SWELLENDAM, HEIDELBERG, GEORGE, KNYSNA, PLETTENBERG BAY TO PORT ELIZABETH AND RETURN ALONG THE SAME ROUTE. T14 BELLVILLE - UMTATA

FROM BELLVILLE STATION TRANSPORT INTERCHANG OFF BELLRAIL ROAD, LEFT INTO BELLRAIL ROAD, RIGHT INTO CHARL MALAN STREET, LEFT INTO VOORTREKKER ROAD, RIGHT INTO DURBAN ROAD, (NO PICK UP AND DROP OFFS) RIGHT ONTO N1 OFF-RAMP ONTO THE N1, VIA PAARL, WORCESTER, LAINGSBURG, BEAUFORT WEST, ABERDEEN, GRAAFF REINET, CRADOCK, TARKASTAD, QUEENSTOWN, COFIMVABA, TSOMO, NGQAMAKWE, CENTANE, WILLOWVALE, IDUTYWA, ELLIOTDALE, MQANDULI TO UMTATA AND RETURN ALONG THE SAME ROUTE.

U59 BELLVILLE - MOORREESBURG

FROM BELLVILLE STATION TRANSPORT, LEFT INTO BELLRAIL ROAD, RIGHT CHARL MALAN, LEFT INTO VOORTREKKER ROAD, RIGHT INTO DURBAN ROAD, LEFT ONTO N1 OFF - RAMP ONTO N1 PROCEED STRAIGHT ALONG THE N1, RIGHT ONTO N7 OFF - RAMP ONTO THE N7 PROCEED STRAIGHT ALONG THE N7 TO MALMESBURY TO MOORREESBURG AND RETURN ALONG THE SAME ROUTE. R93 BELLVILLE - MALMESBURY

135 DELEVIELE - MAEMIEODO

FROM BELLVILLE STATION TRANSPORT INTERCHANGE OFF BELLRAIL ROAD, LEFT INTO BELLRAIL ROAD, RIGHT INTO CHARL MALAN STREET LEFT INTO VOORTREKKER ROAD, RIGHT INTO DURBAN ROAD (NO PICK AND DROP OFFS) LEFT ONTO N1 OFF-RAMP ONTO THE N1 PROCEED ALONG THE N1 RIGHT ONTO N7 OFF-RAMP PROCEED STRAIGHT ALONG THE N7 TOWARDS MALMESBURY TAXI RANK AND RETURN ALONG THE SAME ROUTE. U61 BELLVILLE - BONNIEVALE

FROM BELLVILLE STATION TRANSPORT, LEFT INTO BELLRAIL ROAD, RIGHT CHARL MALAN, LEFT INTO VOORTREKKER ROAD, RIGHT INTO DURBAN ROAD, RIGHT ONTO N1 OFF - RAMP ONTO N1 PROCEED STRAIGHT ALONG THE N1 TO PAARL, WORCESTER, ROBERTSON PAST ASHTON TURN RIGHT TO BONNIEVALE AND RETURN ALONG THE SAME ROUTE.

N73 BELLVILLE - DU NOON

FROM BELLVILLE TAXI RANK INTO CHARL MALAN LEFT INTO VOORTREKKER RIGHT INTO DURBAN ROAD INTO FRANS CONRADIE INTO MCINTYRE, INTO PLATTEKLOOF ROAD INTO POTSDAM INTO DU NOON TAXI RANK AND RETURN ALONG THE SAME ROUTE. F43 BELLVILLE - ATLANTIS

FROM TAXI RANK AT BELLVILLE RAILWAY STATION BELLVILLE, INTO SOUTH ROAD, RIGHT INTO DURBAN ROAD, ALONG DURBAN ROAD WHICH BECOMES WILLIE VAN SCHOOR ROAD, ALONG WILLIE VAN SCHOOR ROAD WHICH BECOMES DURBANVILLE ROAD, ALONG DURBANVILLE ROAD, AT CIRCLE IN DURBANVILLE INTO KOEBERG ROAD, INTO ADDERLEY STREET, INTO R304, ALONG R304 TO ATLANTIS, LEFT INTO REYGERSDAL ROAD, RIGHT INTO WESFLEUR CIRCLE, LEFT INTO TAXI RANK AT WESFLEUR ATLANTIS AND RETURN ALONG THE SAME ROUTE.

OP.8380058. (2) QALINGE NOLUTHANDO MILLICENT NM ID NO 8405030512084. (3) DISTRICT: STRAND. POSTAL ADDRESS: 1068 DE VELDE ESTATE, DE BEERS AVENUE, SOMERSET WEST, 7130. (4) NEW APPLICATION. (5) 1 X 5 PASSENGERS. (6) THE CONVEYANCE OF OTHER. (7) AUTHORITY: CHARTER SERVICE

FROM PICK UP POINTS SITUATED WITHIN A RADIUS OF 35 KILOMETRES FROM PLACE OF BUSINESS SITUATED AT 1 WENTZEL STREET, STRAND TO POINTS WITHIN THE REPUBLIC OF SOUTH AFRICA AND RETURN.

OP.8380063. (2) ABRAHAMS EREFAAN E ID NO 6711255181089. (3) DISTRICT: CAPE TOWN. POSTAL ADDRESS: 6 RHEMUS ROAD, PHOENIX, MILNERTON, 7441. (4) NEW APPLICATION. (5) 1 X 12 PASSENGERS. (6) THE CONVEYANCE OF OTHER. (7) AUTHORITY: STAFF SERVICE

THE CONVEYANCE OF STAFF FROM THEIR PLACES OF RESIDENCE SITUATED IN GRASSY PARK, HANOVER PARK, ATHLONE, MILNERTON, DU NOON, SEA POINT AND BELLVILLE TO THEIR PLACE OF EMPLOYMENT NAMELY FAIR CAPE, CAPE TOWN TASHAS, CAPE UNION MART AND RETURN ALONG THE SAME ROUTE. TIME TABLE

MORNING: 06H00 - 08H00 AFTERNOON: 12H00 - 22H00 SCHOLAR SERVICE

THE CONVEYANCE OF LEARNERS FROM THEIR PLACES OF RESIDENCE SITUATED IN PHOENIX, MILNERTON, KOEBERG, SUMMERGREENS AND BOTHASIG TO THEIR RESPECTIVE SCHOOLS NAMELY TYGERHOF PRIMARY SCHOOL, WOODBRIDGE PRIMARY SCHOOL, SEAMOUNT PRIMARY SCHOOL, MILNERTON PRIMARY SCHOOL, BOSMANSDAM HIGH SCHOOL AND TAFELBERG HIGH SCHOOL AND RETURN. TIME TABLE

MORNING: 05H45 - 08H00 AFTERNOON: 12H00 - 16H00

OP.8380066. (2) FEBRUARIE VERONICA DAWN VD ID NO 6308160062080. (3) DISTRICT: PAARL. POSTAL ADDRESS: 242 MAGNOLIA STREET, NEDERBURG HEIGHTS, PAARL EAST, 7646. (4) NEW APPLICATION. (5) 1 X 10 PASSENGERS. (6) THE CONVEYANCE OF OTHER. (7) AUTHORITY: CHARTER SERVICE

FROM PICK U POINTS SITUATED WITHIN A RADIUS OF 8 KILOMETRES FROM PLACE OF BUSINESS SITUATED 242 MAGNOMA STREET PAARL TO POINTS WITHIN PAARL AND RETURN. SCHOLAR SERVICE

THE CONVEYANCE OF LEARNERS FROM THEIR PLACES OF RESIDENCE SITUATED AT AMSTELHOF, LANTANA, RIVERSIDE AND NEW ORLEANS TO THEIR RESPECTIVE SCHOOLS NAMLEY PAARLZICHT PRIMARY SCHOOL, NEW ORLEANS SECONDARY SCHOOL, WILLIAM LLOYD PRIMARY SCHOOL AND PAULUS JOUBERT PRIMARY SCHOOL AND RETURN. TIME TABLE

MORNING: 06H50 - 07H50 AFTERNOON: 13H00 - 14H30

OP.8380137. (2) DU PLESSIS MATHILDA BERNICE MB ID NO 5601310049085. (3) DISTRICT: CALEDON. POSTAL ADDRESS: P.O BOX 103, GENADENDAL, 7234. (4) INCREASE OF PASS(31-39), PERMIT NO. 514007/7 FROM DU PLESSIS MATHILDA BERNICE MB (39 X PASSENGERS, DISTRICT: CALEDON). (5) 1 X 39 PASSENGERS. (6) THE CONVEYANCE OF OTHER. (7) AUTHORITY: Permit No. 514007/7

LONG DISTANCE BUS SERVICE

ROETE 1

MET KERKSTRAAT, BEREA, REGS LANGSTRAAT, DAN MET DIE R406 VIA VOORSTEKRAAL, LINKS BERGSTRAAT, GENADENDAL, DAN MET STRYDOMLAAN, REGS JANSENWEG, LINKS VOLKSWEG, REGS STRYDOMLAAN, LINKS R407 VIA BOSMANSKLOOF TOT BY HEUWELKROON KEER TERUG MET DIE R407, LINKS N2, REGS HOOPSTRAAT, CALEDON, DAN MET PLEINSTRAAT TOT BY DIE BUSSTAANPLEK OORKANT DIE SAM MOUTFABRIEK. KEER TERUG MET PLEINSTRAAT, DAN MET HOOPSTRAAT, LINKS N2, REGS R43, GRABOUW, LINKS HOOFWEG, GRABOUW, REGS OU KAAPSEWEG, REGS N2, LINKS MACASSAR AFRIT, LINKS M9, REGS R310, LINKS R102 TOT BY EERSTE RIVIER, LINKS HINDLEWEG (M54) REGS DELFT HOOFWEG, DAN MET BELHAR RYLAAN, LINKS ERICA RYLAAN, REGS SYMPHONYWEG, DAN MET MODDERDAMWEG, LINKS BELRAILWEG REGS NA DIE BUSSTAANPLEK OP DIE OPENBARE PARKEERTERREIN. VANAF DIE OPENBARE PARKEERTERREIN, LINKS MET BELRAILWEG, LINKS MODDERDAMWEG, REGS VOORTREKKERWEG, REGS R300, LINKS A Z BERMAN RYLAAN, REGS AGSTELAAN, LINKS EERSTELAAN, REGS MITCHELL'S PLAIN BUSSTAANPLEK AGTER O K BAZAAR TE VIERDELAAN. KEER TERUG IN DIE TEENOORGESTELDE RIGTING TOT BY A Z BERMAN RYLAAN, LINKS A Z BERMAN, LINKS R300, REGS M7 (VANGUARD RYLAAN) LINKS KLIPFONTEIN WEG, REGS JAN SMUTS RYLAAN, LINKS N2, LINKS STRANDSTRAAT AFRIT, KAAPSTAD, DAN MET STRANDSTRAAT, LINKS AFRIT, KAAPSTAD, DAN MET STRANDSTRAAT, LINKS BUITEKANTSTRAAT TOT BY DIE BUSSTAANPLEK BY DIE KASTEEL. KEER TERUG OOR DIESELFDE ROETE IN DIE TEENOORGESTELDE RIGTING. TYDTAFEL: VRYDAE EN SONDAE VERTREK GENADENDAL 14H30 ARRIVEER KAAPSTAD 17H00 VERTREK KAAPSTAD 18H00 ARRIVEER GENADENDAL 20H30 SATERDAE: VERTREK GENADENDAL 06H30 ARRIVEER KAAPSTAD 09H00 VERTREK KAAPSTAD 13H00 ARRIVEER GENADENDAL 15H30 OOK SOOS EN WANNEER BENODIG. TARIEWE: SOOS OOREENGEKOM MET DIE PASSASIERS. ROETE 2 VANAF ELIM MET DIE ONGEMERKTE PAD VIA PAPIESVLEI, DAN MET DIE R326 VIA STANFORD, DAN MET DIE R43 VIA HERMANUS EN HAWSTON, LINKS N2 VIA STRAND EN SOMERSET WES, LINKS STRANDSTRAAT AFRIT, KAAPSTAD, LINKS BUITENKANT STRAAT TOT BY DIE BUSSTAANPLEK BY DIE KASTEEL. KEER TERUG OOR DIESELFDE ROETE IN DIE TEENOORGESTELDE RIGTING. TYDTAFEL (SLEGS VRYDAE EN SONDAE) VERTREK ELIM 13H00 ARRIVEER KAAPSTAD 16H30 VERTREK KAAPSTAD 18H00 ARRIVEER ELIM 21H30 ROETE 3 VANAF ELIM MET DIE ONGEMERKTE PAD LINKS R317 TOT BY DIE STAANPLEK TE SPAR SUPERMARK, BREDASDORP. KEER TERUG OOR DIESELFDE ROETE IN DIE TEENOORGESTELDE RIGTING. TYDTAFEL SATERDAE VERTREK ELIM 07H30 ARRIVEER BREDASDORP 08H30 VERTREK BREDASDORP 12H00 ARRIVEER ELIM 13H00 OOK SOOS EN WANNEER BENODIG. TARIEWE SOOS OOREENGEKOM. ROETE **BEREA - CALEDON** VANAF DIE KLEUTERSKOOL, KERKSTRAAT, BEREA, MET KERKSTRAAT, REGS LANGSTRAAT,

DAN MET DIE R406 VIA VOORSTEKRAAL, LINKS BERGSTRAAT, GENADENDAL, DAN MET STRYDOMLAAN, LINKS R407 VIA BOSMANSKLOOF TOT BY HEUWELKROON. KEER TERUG MET DIE R407 LINKS N2, REGS HOOPSTRAAT, CALEDON, DAN MET PLEINSTRAAT TOT BY DIE BUSSTRAANPLEK OORKANT DIE SAM MOUTFABRIEK. KEER TERUG OOR DIESELFDE ROETE IN DIE TEENOORGESTELDE RIGTING. TYDTAFEL: MAANDAG TOT SATERDAG

VERTREK BEREA 06H00 ARRIVEER CALEDON 07H00 VERTREK CALEDON 12H00 ARRIVEER BEREA 13H00 VERTREK BEREA 15H00 **ARRIVEER CALEDON 16H00** VERTREK CALEDON 18H15 ARRIVEER BEREA 19H15 OOK SOOS EN WANNEER BENODIG. TARIEWE: SOOS OOREENGEKOM MET DIE PASSASIERS. ROETE

SUNNYSIDE - CALEDON

VANAF GENADENDAL MET DIE R406 VIA BEREA, MODDERASRIVIER, MEULRIVIER, MEERLUSTKLOOF, SUNNYSIDE EN HELDERSTROOM. LINKS R407, REGS R406, LINKS N2, REGS HOOPSTRAAT, CALEDON, DAN PLEINSTRAAT TOT BY DIE BUSSTAANPLEK OORKANT DIE SAM MOUTFABRIEK. KEER TERUG OOR DIESELFDE ROETE IN DIE TEENOORGESTELDE RIGTING. **TYDTAFEL - SATERDAE**

VERTREK SUNNYSIDE 07H00 ARRIVEER CALEDON 08H30 VERTREK CALEDON 13H00 **ARRIVEER SUNNYSIDE 14H30** OOK SOOS EN WANNEER BENODIG. TARIEWE: SOOS OOREENGEKOM MET DIE PASSASIERS. ROETE

GENADENDAL - RIVIERSONDEREND

VANAF STRYDOMSTRAAT TOT BY DIE R406, LINKS MET DIE R406, DAN VIA HOOFWEG, GREYTON, REGS MET DIE RIVIERSONDERENDPAD VIA DIE OAKS, LINDESHOF, GANSKRAAL, LINKS N2 TOT IN RIVIERSONDEREND MARKPLEIN. KEER TERUG OOR DIESELFDE ROETE IN DIE TEENOORGESTELDE RIGTING. **TYDTAFEL - SATERDAE**

VERTREK GENADENDAL 06H30 ARRIVEER RIVIERSONDEREND 08H15 VERTREK RIVIERSONDEREND 13H00 ARRIVEER GENADENDAL 15H00 TARIEWE: SOOS OOREENGEKOM MET DIE PASSASIERS.

STAFF SERVICE

1. PLAAS ARBEIDERS EN HUL PERSOONLIKE BESITTINGS - VANAF PUNTE BINNE GENADENDAL, GREYTON, VOORSTEKRAAL, BEREA EN BOSMANSKLOOF NA PLASE, DIREK GELE‰ BINNE DIE LANDDROSDISTRIK VAN CALEDON EN TERUG. TYDTAFEL: SOOS EN WANNEER BENODIG.

TARIEF: SOOS OOREENGEKOM CHARTER SERVICE

VANAF PUNTE BINNE DIE LANDDROSDISTRIK VAN CALEDON NA PUNTE BINNE DIE RSA EN TFRUG.

SCHOLAR SERVICE

1.CONTRACT NO.B/WCED 1442/10-ROUTE NO. T314 TRANSPORTATION OF 26 LEARNERS OVER A RETURN DISTANCE OF 68.6KM FROM FRANSKRAAL,WABOOMSKLOOF,TUSSENBEIDE,UITKYK,KEMPSRIVIER,CHAVONNES,GROOTVLEI AND KOGRAH TO SWARTBERG PRIMARY SCHOOL AND SWARTBERG SECONDARY SCHOOL. FOR THE DURATION OF THE CONTRACTS OR ANY EXTENTION THEREOF, NOT EXCEEDING 5 YEARS. 2.CONTRACT NO BWCED 1632/10-ROUTE NO 266 TRANSPORTATION OF 51 LEARNERS OVER A RETURN DISTANCE OF 86.4KM FROM KLEINDAM,SKULDSKLOOF,RIETPOEL STATION/WITKLIPPIESKLOOF,ALEXANDERSKLOOF VARSLUG, MAANDAGSOUT RIVER, NATALA, VERONICA AND SHAKESPEAR TO RIVIERSONDEREND PRIMARY SCHOOL. OP.8380162. (2) MPOTULO ALVIN A ID NO 5906155819082. (3) DISTRICT: WYNBERG. POSTAL ADDRESS: 6 HALLEYS STREET, TEMBO KWEZI, KHAYELITSHA, 7785. (4) NEW APPLICATION. (5) 1 X 15 PASSENGERS. (6) THE CONVEYANCE OF OTHER. (7) AUTHORITY: CHARTER SERVICE FROM PICK UP POINTS WITHIN A RADIUS OF 35 KILOMETRES FROM PLACE OF BUSINESS SITUATED AT 6 HALLEY STREET, TEMBOKWE, KHAYELITSHA TO POINTS WITHIN THE REPUBLIC OF SOUTH AFRICA AND RETURN. SCHOLAR SERVICE THE CONVEYANCE OF LEARNERS FROM THEIR PLACE OF RESIDENCES SITUATED AT KHAYELITSHA TO THEIR SCHOOLS NAMLEY THORNTON ROAD PRIMARY, HAZENDAL PRIMARY, REGINA COELI CATHOLIC PRIMARY AND NORMA ROAD PRIMARY SCHOOL AND RETURN. TIMETABLE MORNINGS:06H00 - 08H00 AFTERNOONS: 12H30 - 16H30 OP.8380246. (2) HADIYA LI AFRICAN TOURS ID NO 200900675307. (3) DISTRIK: CAPE TOWN. POSADRES: 6 BAY ROAD, MOUILLE POINT, CAPE TOWN, 8008 P/A S AKOOJEE 15 BEVAN ROAD, GREENHAVEN, ATHLONE, 7764. (4) NUWE AANSOEK. (5) 1 X 16 PASSASIERS. (6) DIE VERVOER VAN ANDER. (7) MAGTIGING: OP.8380259. (2) JACK MAVOTI MZUVUKILE MM ID NO 6703056053088. (3) DISTRICT: KNYSNA. POSTAL ADDRESS: 225 BLOEKOM STREET, THE CRAGS, PLETTENBERG BAY, 6602. (4) NEW APPLICATION. (5) 1 X 15 PASSENGERS. (6) THE CONVEYANCE OF TAXI PASSENGERS. (7) AUTHORITY: THE CRAGS - PLETTENBERG BAY FROM BLOEKOM STREET TAXI RANK, LEFT ONTO N2, LEFT AT BEACON WAY, RIGHT AT HIGH STREET, RIGHT INTO KLOOF STREET INTO THE TAXI RANK AND RETURN VIA THE SAME ROUTE. OP.8380370. (2) JIKELA NDUMISO NICHOLAS NN ID NO 7107225478086. (3) DISTRICT: WYNBERG. POSTAL ADDRESS: 38216 BUZA STREET, HARARE, KHAYELITSHA, 7784 C/O KHAYA KENQA CATA LANGA MOMBRAY, 34 JUNGLE WALK, LANGA, 7455. (4) NEW APPLICATION. (5) 1 X 16 PASSENGERS. (6) THE CONVEYANCE OF OTHER. (7) AUTHORITY: CHARTER SERVICE FROM PICK UP RADIUS OF 35 KM SITUATED FROM A PLACE OF BUSINESS SITUATED AT 38216 BOZA STREET MITCHELL'S PLAIN TO POINTS WITHIN THE REPUBLIC OF SOUTH AFRICA AND RETURN. OP.8380371. (2) BUTANA MPHUTHUMI M ID NO 8803146042089. (3) DISTRICT: WYNBERG. POSTAL

ADDRESS: 14255RHODES CRESCENT, BROWNS FARM, PHILLIPI, 7756 C/O KHAYA KENQA CATA LANGA MOMBRAY, 34 JUNGLE WALK, LANGA, 7455. (4) NEW APPLICATION. (5) 1 X 16 PASSENGERS. (6) THE CONVEYANCE OF OTHER. (7) AUTHORITY: CHARTER SERVICE -----

FROM PICK UP POINTS WITHIN A RADIUS OF 35 KILOMETRES FROM PLACE OF BUSINESS SITUATED AT 14255 RHODES CRESCENT, PHILLIPI TO POINTS WITHIN THE REPUBLIC OF SOUTH AFRICA AND RETURN.

OP.8380372. (2) ZOTE MPHATHI M ID NO 7902225748086. (3) DISTRICT: KUILSRIVIER. POSTAL ADDRESS: 2193 MEMEZA STREET, DRIFTSAND, MFULENI, 7100. (4) NEW APPLICATION. (5) 1 X 16 PASSENGERS. (6) THE CONVEYANCE OF OTHER. (7) AUTHORITY: CHARTER SERVICE

FROM PICK UP POINTS WITHIN A RADIUS OF 50 KILOMETRES FROM PLACE OF BUSINESS SITUATED AT 2193 MEMEZA STREET, DRIFTSAND, MFULENI TO POINTS WITHIN THE REPUBLIC OF SOUTH AFRICA AND RETURN.

OP.8380379. (2) MAKA VICTOR NKOSINATHI NV ID NO 6006065899081. (3) DISTRICT: WYNBERG. POSTAL ADDRESS: 20 IBIS STREET, WESTLAKE VILLAGE, TOKAI, 7945. (4) CHANGE OF PARTICULARS, PERMIT NO. 1879885/0 FROM MAKA VICTOR NKOSINATHI NV (14 X PASSENGERS, DISTRICT: WYNBERG). (5) 1 X 14 PASSENGERS. (6) THE CONVEYANCE OF TAXI PASSENGERS. (7) AUTHORITY:

Permit No. 1879885/0 ADDITIONAL AUTHORITY

14 NYANGA - KILLARNEY

FROM TAXI RANK AT NYANGA, RIGHT INTO EMMS DRIVE, RIGHT INTO SITHANDATU STREET, LEFT INTO NTLANGANO STREET, INTO BORCHARDS QUARRY ROAD, LEFT ONTO N2, RIGHT INTO VANQUARD DRIVE, LEFT AT OFF-RAMP TO BOSMANSDAM ROAD, PROCEED ALONG BOSMANSDAM ROAD, RIGHT INTO MONTAGU DRIVE, RIGHT AT KOEBERG ROAD, LEFT INTO BLAAUWBERG ROAD, RIGHT INTO MARINE DRIVE TO BLUE PETER HOTEL BLAAUWBERG, PROCEED ALONG MARINE DRIVE TO MELKBOSSTRAND, PROCEED OVER THE R27, WEST COAST ROAD TO N7, RIGHT ONTO N7, ALONG N7 TO POTSDAM ROAD, RIGHT ONTO POTSDAM ROAD, ALONG POTSDAM ROAD TO TAXI RANK AT KILLARNEY AND RETURN ALONG THE SAME ROUTE.

OP.8380380. (2) MAKA VICTOR NKOSINATHI NV ID NO 6006065899081. (3) DISTRICT: WYNBERG. POSTAL ADDRESS: 20 IBIS STREET, WESTLAKE VILLAGE, TOKAI, 7945. (4) CHANGE OF PARTICULARS, PERMIT NO. 1876806/0 FROM MAKA VICTOR NKOSINATHI NV (15 X PASSENGERS, DISTRICT: WYNBERG). (5) 1 X 15 PASSENGERS. (6) THE CONVEYANCE OF TAXI PASSENGERS. (7) AUTHORITY:

Permit No. 1876806/0 ADDITIONAL AUTHORITY

16 NYANGA - MOWBRAYRITY

FROM TAXI RANK AT NYANGA, RIGHT INTO EMMS DRIVE, LEFT INTO TERMINUS ROAD, RIGHT INTO NY78, LEFT INTO NY5, RIGHT INTO NY6, LEFT INTO NY108, INTO KLIPFONTEIN ROAD WHICH BECOMES DURBAN ROAD TO TAXI RANK AT THE EASTERN SIDE OF MOWBRAY RAILWAY STATION MOWBRAY AND RETURN ALONG THE SAME ROUTE. 17 NYANGA - CAPE TOWN

FROM TAXI RANK AT NYANGA, RIGHT INTO EMMS DRIVE, RIGHT INTO SITHANDATU STREET, LEFT INTO NTLANGANO STREET, INTO BORCHARDS QUARRY ROAD, LEFT ONTO N2, WHICH BECOMES SETTLERS WAY, EASTERN BOULEVARD, LEFT INTO OSWALD PIROW ROAD, RIGHT INTO TOP DECK CAPE TOWN RAILWAY STATION AND RETURN ALONG THE SAME ROUTE.

OP.8380386. (2) KOTZE WILLEM W ID NO 4812315068084. (3) DISTRICT: VREDENBURG. POSTAL ADDRESS: 14 SUIDDAN STREET, DIAZVILLE, SALDANHA, 7395. (4) NEW APPLICATION. (5) 1 X 14 PASSENGERS. (6) THE CONVEYANCE OF OTHER. (7) AUTHORITY: CHARTER SERVICE

FROM PICK UP POINTS IN THE SALDANHA BAY MUNICIPALITY WITH A RADIUS OF 35 KILOMETRES FROM PLACE OF BUSINESS TO POINTS WITHIN THE REPUBLIC OF SOUTH AFRICA AND RETURN.

SCHOLAR SERVICE

THE CONVEYANCE OF LEARNERS OF ST. ANDREWS PRIMARY SCHOOL, JUBILEE CHILDREN CENTRE, STRANDLOPERTJIE PRE-PRIMARY SCHOOL AND SEEUMEEU PARK PRE-PRIMARY, KIDS DAYS CENTRE FROM THEIR RESIDENCES TO THEIR RESPECTIVE SCHOOLS AND RETURN. TIMETABLE

MORNING 06H30,07H30 - 10H00 AFTERNOON 12H00 - 15H00

OP.8380388. (2) QEGU FUMBATHA F F ID NO 7704275486082. (3) DISTRICT: VREDENBURG. POSTAL ADDRESS: 52 DUIKER STREET, LAINGVILLE, SALDANHA, 7390. (4) CHANGE OF PARTICULARS, PERMIT NO. 520987/10 FROM QEGU FUMBATHA F F (15 X PASSENGERS, DISTRICT: VREDENBURG). (5) 1 X 15 PASSENGERS. (6) THE CONVEYANCE OF TAXI PASSENGERS. (7) AUTHORITY: Permit No. 520987/10

ADDITIONAL AUTHORITY

J41 VREDENBURG - ENGCOBO

FROM TAXI RANK AT VREDENBURG IN STEPHEN STREET RIGHT INTO MARK STREET INTO MAIN STREET TILL THE R27 CROSSING CROSS R27 TO LANGEBAAN ROAD CROSS HOPEFILED TO MOORREESBURG, RIEBEECK WEST, TULBAGH, CERES, LAINGSBURG, LEEU GAMKA, ABERDEEN, GRAAFF-REINET, CRADOCK, TARKASTAD, QUEENSTOWN, COFIMVABA TO ENGCOBO TO TAXI AND RETURN ALONG THE SAME ROUTE. J42 VREDENBURG - MOUNT FLETCHER

FROM THE TAXI RANK IN VREDENBURG INTO STEPHAN STREET RIGHT INTO MARK STREET TO THE MAIN ROAD PROCEED TO THE R27 INTERSECTION CROSS THE R27 INTERSECTION PROCEED TO LANGEBAAN ROAD PASS HOPEFIELD TO MOORREESBURG, RIEBEECK WEST, TULBAGH, CERES, LAINGSBURG, LEEU-GAMKA, ABERDEEN, GRAAF-REINETT, MIDDLEBURG, STEYNSBURG, MOLTENO, DORDRECHT, INWE, ELLIOTSDALE, UGIE, MACLEAR PROCEED TO MOUNT FLETCHER TAXI RANK AND RETURN. X44 VREDENBURG - WESKUS MALL

FROM VREDENBURG TAXI RANK RIGHT INTO JAKOB SADIE STREET, LEFT INTO STEPHAN STREET, RIGHT INTO SALDANHA WAY UNTIL WESKUS MALL TAXI RANK AND RETURN ALONG THE SAME ROUTE. 080 VREDENBURG - UMTATA

000 VREDENBORG - UNITA

FROM VREDEBURG TAXI RANK AT MARK STREET RIGHT INTO MAIN STREET VREDENBURG PROCEED TO THE R27 INTERSECTION PROCEED TO LANGEBAAN ROAD, HOPEFIELD, MOORREESBURG, RIEBEECK WEST, WOLSLEY ONTO THE N1 PROCEED TO TOUWSRIVER, LIANGSBURG, LEEU GAMKA TO BEUAFORT WEST, GRAAF REINETT, CRADOCK, TARKASTAD, QUEENSTOWN, COFIMVABA, ENGCOBO TO UMTATA TAXI RANK AND RETURN ALONG THE SAME ROUTE.

U56 SALDANHA - CENTANI

FROM SALDANHA TAXI RANK ALONG THE R27 ROAD TO MELKBOSSTRAND, CAPE TOWN ALONG N2 TO STRAND, GRABOUW, SWELLENDAM, CALEDON, RIVERSDALE, GEORGE, KNYSNA, PLETTENBERG BAY, PORT ELIZABETH, GRAHAMSTOWN VIA KING WILLIAM'S TOWN, EAST LONDON TO NORTH - EAST EXPRESS WAY TO KOMGA ALONG N2 TO BUTTERWORTH, NCIRANA TO CENTANI AND RETURN ALONG THE SAME. N21 SALDANHA - JOHANNESBURG

VANAF SALDANHA TAXI RANK NA VREDENBURG, REGS OP R27 (EESKUSPAD)NA KAAPSTAD, REGS OP N1 NA PAARL, VERBY TOUWSRIVIER, LAINGSBURG, NA LEEU GAMKA, NA BEAUFORT WEST, THREE SISTERS, LINKS OP M12 NA BRITSTOWN, KIMBERLEY, NA WARRENTOWN, REGS OP M12 NA WOLMARRANSTAD, NA KLERKSDORP NA POTCHEFSTROOM TOT BY JOHANNESBURG STASIE EN TERUG OOR DIESELFDE ROETE. U34 VREDENBURG - WILLOWVALE

FROM TAXI RANK IN VREDENBURG PROCEED TO LANGEBAAN, HOPEFIELD, RIEBEECK -WEST ON THE N1 TO WORCESTER, TOUWSRIVER, LAINGSBURG, LEEU GAMKA, BEAUFORT WEST, ABERDEEN, GRAAF REINET, CRADOCK, TARKASTAD, ENGCOBO, COMFIMVABA, TSOMO, BUTTERWORTH, IDUTYWA TO WILLOWVALE AND RETURN ALONG THE SAME ROUTE.

OP.8380389. (2) DALWAI AMIERODIEN A ID NO 8306245123081. (3) DISTRICT: VREDENBURG. POSTAL ADDRESS: 4 DIEDAM STREET, DIAZVILLE, SALDANHA, 7395. (4) CHANGE OF PARTICULARS, PERMIT NO. 516477/11 FROM DALWAI AMIERODIEN A (14 X PASSENGERS, DISTRICT: VREDENBURG). (5) 1 X 14 PASSENGERS. (6) THE CONVEYANCE OF OTHER. (7) AUTHORITY:

Permit No. 516477/11 ADDITIONAL AUTHORITY

X44 VREDENBURG - WESKUS MALL

FROM VREDENBURG TAXI RANK RIGHT INTO JAKOB SADIE STREET, LEFT INTO STEPHAN STREET, RIGHT INTO SALDANHA WAY UNTIL WESKUS MALL TAXI RANK AND RETURN ALONG THE SAME ROUTE. 923 VREDENBURG - KAKAMAS

FROM TAXI RANK AT JACOB SADIE STREET VREDENBURG LEFT INTO STEPHEN STREET LEFT INTO SALDANHA ROAD RIGHT INTO MAIN ROAD ONTO R45 LEFT ONTO R311 TILL MOORREESBRUG LEFT ONTO N7 TILL SPRINGBOK RIGHT ONTO N14 PASS AGGENYS, POFADDER, KAKAMAS AND RETURN ALONG THE SAME ROUTE. L45 VREDENBURG - ELANDSBAAI

VANAF VREDENBURG TAXI STAANPLEK TE MARKSTRAAT, REGS IN HOOFSTRAAT VREDENBURG TOT BY LAAIPLEK TOT BY PIKETBERG, LINKS OP N7 NA CITRUSDAL, NA CLANWILLIAM, LINKS NA GRAAF WATER, LAMBERTSBAAI NA ELANDSBAAI EN TERUG. J44 VREDENBURG - PORT NOLLOTH

FROM TAXI RANK AT VREDENBURG IN STEPHAN STREET LEFT INTO MARK STREET RIGHT INTO MAIN ROAD VREDENBURG PROCEED TO THE VELDRIFT INTERSECTION LEFT TO STOMPNEUS BAY AND RETURN BACK TO THE VELDRIFT INTERSECTION LEFT TO VELDRIFT RIGHT TO PIKETBERG LEFT ONTO N7 PROCEED TO CITRUSDAL, TO CLANWILLIAM TO KLAWER TO VANRHYNSDORP TO VREDENDAL TO GARIES TO KAMMIESKROON TO SPRINGBOK TO STEINKOPF TO PORT NOLLOTH AND RETURN ALONG THE SAME ROUTE. 926 VREDENBURG - DORINGBAAI

FROM TAXI RANK AT JACOB SADIE STREET VREDENBURG LEFT INTO STEPHEN STREET LEFT INTO SALDANHA ROAD TILL VELDDRIFT ROAD LEFT INTO R399 RIGHT INTO VELDDRIFT MAIN ROAD LEFT AT CEMENT FACTORY DE HOEK RIGHT INTO N7 ALONG N7 TILL R364 TURN OFF ALONG R364 TILL LAMBERTS BAY ONTO R362 TILL DORINGBAAI AND RETURN ALONG THE SAME ROUTE. U56 SALDANHA - CENTANI

COUCH CELL

FROM SALDANHA TAXI RANK ALONG THE R27 ROAD TO MELKBOSSTRAND, CAPE TOWN ALONG N2 TO STRAND, GRABOUW, SWELLENDAM, CALEDON, RIVERSDALE, GEORGE, KNYSNA, PLETTENBERG BAY, PORT ELIZABETH, GRAHAMSTOWN VIA KING WILLIAM'S TOWN, EAST LONDON TO NORTH - EAST EXPRESS WAY TO KOMGA ALONG N2 TO BUTTERWORTH, NCIRANA TO CENTANI AND RETURN ALONG THE SAME. 924 VREDENBURG - UPINGTON

FROM TAXI RANK AT JACOB SADIE STREET VREDENBURG LEFT INTO STEPHEN STREET LEFT INTO SALDANHA ROAD RIGHT INTO MAIN ROAD ONTO R45 LEFT INTO R311 TILL MOORREESBRUG LEFT ONTO N7 PASS VANRHYNSDORP RIGHT ONTO R27 TILL KEIMOS RIGHT ONTO N14 TILL UPINTON AND RETURN ALONG THE SAME ROUTE. U34 VREDENBURG - WILLOWVALE

FROM TAXI RANK IN VREDENBURG PROCEED TO LANGEBAAN, HOPEFIELD, RIEBEECK -WEST ON THE N1 TO WORCESTER, TOUWSRIVER, LAINGSBURG, LEEU GAMKA, BEAUFORT WEST, ABERDEEN, GRAAF REINET, CRADOCK, TARKASTAD, ENGCOBO, COMFIMVABA, TSOMO, BUTTERWORTH, IDUTYWA TO WILLOWVALE AND RETURN ALONG THE SAME ROUTE.

925 VREDENBURG - MALMESBURY

FROM TAXI RANK AT JACOB SADIE STREET VREDENBURG LEFT INTO STEPHEN STREET LEFT INTO SALDANHA ROAD RIGHT INTO MAIN ROAD TILL R45 TO HOPEFIELD FURTHER UP ON R45 TILL N7 INTERSECTION ONTO N7 TILL MALMESBURY AND RETURN ALONG THE SAME ROUTE.

OP.8380391. (2) VAN REENEN DONOVAN BERTRAM DB ID NO 7508245191080. (3) DISTRICT: VREDENBURG. POSTAL ADDRESS: 25 BRYYDEGOM STREET, SALDANHA, SALDANHA, 7395. (4) NEW APPLICATION. (5) 1 X 22 PASSENGERS. (6) THE CONVEYANCE OF OTHER. (7) AUTHORITY: CHARTER SERVICE

FROM PICK UP POINTS IN THE SALDANHA BAY MUNICIPALITY WITH A RADIUS OF 35 KILOMETRES FROM PLACE OF BUSINESS TO POINTS WITHIN THE REPUBLIC OF SOUTH AFRICA AND RETURN. SCHOLAR SERVICE

THE CONVEYANCE OF LEARNERS OF ST.ANDREWS PRIMARY SCHOOL, JUBILEE CHILDREN CENTRE, STRANDLOPERTJIE PRE-PRIMARY SCHOOL, SEEMEEU PARK PRE-PRIMARY AND KIDS DAYCARE CENTRE, FROM THEIR RESIDENCE TO THEIR RESPECTVE SCHOOLS AND RETURN. TIMETABLE

MORNING 06H30,07H30 - 10H00 AFTERNOON 12H00 - 15H00

OP.8380398. (2) MTIYA NOSOMI AGNES NA ID NO 5506120723086. (3) DISTRICT: STELLENBOSCH. POSTAL ADDRESS: D126 MONDE CRESCENT, KHAYAMANDI, STELLENBOSCH, 7600. (4) NEW APPLICATION. (5) 1 X 16 PASSENGERS. (6) THE CONVEYANCE OF OTHER. (7) AUTHORITY:

CHARTER SERVICE

FROM PICKUP POINTS WITHIN THE RADIUS OF 35 KILOMETRES FROM PLACE OF BUSINESS SITUATED AT MONDE CRESCENT, EXTENTION, B126, KHAYAMNANDI, STELLENBOSCH TO POINTS WITHIN THE REPUBLIC OF SOUTH AFRICA AND RETURN.

OP.8380409. (2) ISAACS MOGAMAT THABIT MT ID NO 7206055111088. (3) DISTRICT: CAPE TOWN. POSTAL ADDRESS: 69 UPPER CAMBRIDGE STREET, WOODSTOCK, CAPE TOWN, 8001. (4) NEW APPLICATION. (5) 1 X 5 PASSENGERS. (6) THE CONVEYANCE OF OTHER. (7) AUTHORITY: METERED TAXI SERVICE

FROM THE HOLDER'S PLACE OF BUSINESS SITUATED AT 69 UPPER CAMBRIDGE STREET, WOODSTOCK, CAPE TOWN, 8001 TO PLACES WITHIN A RADIUS OF 35 KILOMETRES AND RETURN. TARIFFS

17 0 011 1

START (FLAG FALL)......R2.00 RATE PER KILOMETRE......R10.00 WAITING RATE PER HOUR......R48.00 (ONLY TO BE CHARGED WHERE THE PASSENGER REQUESTS THE DRIVER/OPERATOR TO WAIT LUGGAGE: FOR THE FIRST 25 KILOGRAMS..NO CHARGE. EVERY EXTRA 25 KILOGRAMS OR PART THEREOF..30C.

OP.8380442. (2) JOSEPH KAROOLS K ID NO 6710275111084. (3) DISTRICT: PAARL. POSTAL ADDRESS: 74 VAN WYKSVLEI, WELTEVREDEN, WELLINGTON, 7654. (4) NEW APPLICATION. (5) 1 X 16 PASSENGERS. (6) THE CONVEYANCE OF OTHER. (7) AUTHORITY: SCHOLAR SERVICE

THE CONVEYANCE OF LEARNERS FROM THEIR PLACE OF RESIDENCE SITUATED IN PAARL AND WELLINGTON TO THEIR RESPECTIVE SCHOOL NAMELY PAUW GEDENK PRIMARY SCHOOL, NEWTON PRIMARY SCHOOL, ST. ALBANS PRIMARY SCHOOL AND RETURN. TIME TABLE -----

MORNINGS - 06H30-08H00 AFTERNOONS - 12H00-15H30

OP.8380444. (2) JOSEPH KAROOLS K ID NO 6710275111084. (3) DISTRICT: PAARL. POSTAL ADDRESS: 74 VAN WYKSVLEI, WELTEVREDEN, WELLINGTON, 7654. (4) NEW APPLICATION. (5) 1 X 16 PASSENGERS. (6) THE CONVEYANCE OF OTHER. (7) AUTHORITY: SCHOLAR SERVICE

THE CONVEYANCE OF LEARNERS FROM THEIR PLACE OF RESIDENCE SITUATED IN PAARL AND WELLINGTON TO THEIR RESPECTIVE SCHOOL NAMELY PAUW GEDENK PRIMARY SCHOOL, NEWTON PRIMARY SCHOOL, ST. ALBANS PRIMARY SCHOOL AND RETURN. TIME TABLE

MORNINGS - 06H30-08H00 AFTERNOONS - 12H00-15H30

OP.8380445. (2) DE BRUIN DANWILL MICHEAL DM ID NO 8501185220083. (3) DISTRICT: PAARL. POSTAL ADDRESS: SMARTIE TOWN, PAARL, PAARL, 7646. (4) NEW APPLICATION. (5) 1 X 16 PASSENGERS. (6) THE CONVEYANCE OF OTHER. (7) AUTHORITY: SCHOLAR SERVICE

THE CONVEYANCE OF LEARNERS FROM THEIR PLACE OF RESIDENCE SITUATED IN PAARL AND WELLINGTON TO THEIR RESPECTIVE SCHOOL NAMELY WELLINGTON HIGH SCHOOL, WELTEVREDE SECONDARY SCHOOL, BERGRIVIER HIGH SCHOOL, ST. ALBANS PRIMARY SCHOOL, WELLINGTON PRIMARY, PAUW GEDENK PRIMARY SCHOOL AND RETURN. TIME TABLE

MORNINGS - 06H30-08H00 AFTERNOONS - 12H00-15H30

OP.8380468. (2) NXAZONKE SANDISO S ID NO 8610215860089. (3) DISTRICT: WYNBERG. POSTAL ADDRESS: KTC, 0783683665, 7755 C/O CATA EYONA CORNER NY1 AND NY 135, GUGULETHU, 7785. (4) ADDITIONAL AUTHORITY, PERMIT NO. 1882057/0 FROM NXAZONKE SANDISO S (15 X PASSENGERS, DISTRICT: WYNBERG). (5) 1 X 15 PASSENGERS. (6) THE CONVEYANCE OF TAXI PASSENGERS. (7) AUTHORITY:

Permit No. 1882057/0 ADDITIONAL AUTHORITY

MINIBUS TAXI (LONG DISTANCE SERVICE)

U75 GUGULETHU -QUEENSTOWN

FROM GUGULETHU EYONA PUBLIC INTERCHANGE, RIGHT INTO STEVE BIKO STREET, LEFT INTO KLIPFONTEIN ROAD, RIGHT INTO DUINEFONTEIN ROAD, RIGHT ONTO N2 ALONG N2, LEFT ONTO R300 PROCEED STRAIGHT ALONG THE R300, RIGHT ONTO N1, ALONG N1 TO BEAUFORT WEST, RIGHT ONTO R61 ALONG R61 TO ABERDEEN, LEFT ONTO R57 TO GRAAFF - REINET RIGHT TO QUEENSTOWN, RIGHT ONTO R61 TO QUEENSTOWN RIGHT INTO ROBINSON STREET, RIGHT INTO CALDEWOOD STREET TO TAXI RANK IN CALDERWOOD STREET, QUEENSTOWN AND RETURN ALONG THE SAME ROUTE. U76 GUGULETHU - TSOLO

FROM GUGULETHU EYONA PUBLIC INTERCHANGE, RIGHT INTO STEVE BIKO STREET, LEFT INTO KLIPFONTEIN ROAD, RIGHT INTO DUINEFONTEIN ROAD, RIGHT ONTO N2 ALONG N2 LEFT ONTO R300 PROCEED STRAIGHT ALONG THE R300 RIGHT ONTO N1 ALONG N1 TO BEAUFORT WEST RIGHT ONTO R61, LEFT ONTO N9 TO GRAAFF - REINET ALONG N9 TO MIDDELBURG RIGHT AT R56 TO STEYNSBURG ALONG R56 TO INDWE VIA MACLEAR ALONG R56 TO TSOLO AND RETURN ALONG THE SAME ROUTE. U77 GUGULETHU - TSOLO

FROM GUGULETHU EYONA PUBLIC INTERCHANGE, RIGHT INTO STEVE BIKO STREET, LEFT INTO KLIPFONTEIN ROAD, RIGHT INTO DUINEFONTEIN ROAD, RIGHT ONTO N2 ALONG N2

LEFT ONTO R300 PROCEED STRAIGHT ALONG THE R300 RIGHT ONTO N1 ALONG N1 TO BEAUFORT WEST RIGHT ONTO R61, LEFT ONTO N9 TO GRAAFF - REINET ALONG N9 TO MIDDELBURG LEFT ONTO R56 TO STEYNBURG INTO MOLTENO, INTO DODRECHT INTO INDWE INTO UGIE INTO MACLEAR TO TSOLO AND RETURN ALONG THE SAME ROUTE. U78 GUGULETHU - MOUNT FLETCHER

FROM GUGULETHU EYONA PUBLIC INTERCHANGE, RIGHT INTO STEVE BIKO STREET, LEFT INTO KLIPFONTEIN ROAD, RIGHT INTO DUINEFONTEIN ROAD, RIGHT ONTO N2 ALONG N2 LEFT ONTO R300 PROCEED STRAIGHT ALONG THE R300 RIGHT ONTO N1 ALONG N1 TO BEAUFORT WEST RIGHT ONTO R61, LEFT ONTO N9 TO GRAAFF - REINET, RIGHT INTO N10 TO CRADOCK, LEFT ONTO R61 TO TARKASTAD, RIGHT ONTO N6 TO QUEENSTOWN, RIGHT INTO ROBINSON STREET, RIGHT INTO CALDERWOOD STREET, INTO LADY FRERE INTO CALA RIGHT INTO R56 TO ELLIOT INTO MACLEAR, LEFT TO MOUNT FLETCHER AND RETURN ALONG THE SAME ROUTE.

U79 GUGULETHU - KING WILLIAMS TOWN

FROM GUGULETHU EYONA PUBLIC INTERCHANGE, RIGHT INTO STEVE BIKO STREET, LEFT INTO KLIPFONTEIN ROAD, RIGHT INTO DUINEFONTEIN ROAD, RIGHT ONTO N2 ALONG N2 TO KING WILLIAMS TOWN AND RETURN ALONG THE SAME ROUTE. U80 GUGULETHU - LUSIKISIKI

FROM GUGULETHU EYONA PUBLIC INTERCHANGE, RIGHT INTO STEVE BIKO STREET, LEFT INTO KLIPFONTEIN ROAD, RIGHT INTO DUINEFONTEIN ROAD, RIGHT ONTO N2 ALONG N2 LEFT ONTO R300 PROCEED STRAIGHT ALONG THE R300 RIGHT ONTO N1 ALONG N1 TO BEAUFORT WEST, RIGHT ONTO R61, LEFT ONTO N9 TO GRAAF-REINET, RIGHT ONTO N10 TO CRADOCK, LEFT ONTO R61 TO TARKASTAD, RIGHT ONTO N6 TO QUEENSTOWN INTO CATHCART RIGHT INTO COFIMVABA INTO ENGCOBO INTO UMTATA LEFT ONTO N2 TO QUMBU INTO MOUNT AYLIFF, MOUNT FLETCHER INTO FLAGSTAFF TO LUSIKISIKI AND RETURN ALONG THE SAME ROUTE. U81 GUGULETHU - PORT ST. JOHNS

FROM GUGULETHU EYONA PUBLIC INTERCHANGE, RIGHT INTO STEVE BIKO STREET, LEFT INTO KLIPFONTEIN ROAD, RIGHT INTO DUINEFONTEIN ROAD, RIGHT ONTO N2 ALONG N2 LEFT ONTO R300 PROCEED STRAIGHT ALONG THE R300 RIGHT ONTO N1 ALONG N1 TO BEAUFORT WEST RIGHT ONTO R61, LEFT ONTO N9 TO GRAAFF - REINET RIGHT ONTO N10 TO CRADOCK FROM N10 RIGHT ONTO R61 TO TARKASTAD RIGHT ONTO N6 TO QUEENSTOWN INTO CATHCART RIGHT INTO COFIMVABA INTO ENGCOBO INTO UMTATA RIGHT INTO BANDINGVILLE INTO LIBODE VIA NTLAZA TO PORT ST. JOHNS AND RETURN ALONG THE SAME ROUTE. U82 GUGULETHU - COFFI BAY

062 GUGULETHU - COFI

FROM GUGULETHU EYONA PUBLIC INTERCHANGE, RIGHT INTO STEVE BIKO STREET, LEFT INTO KLIPFONTEIN ROAD, RIGHT INTO DUINEFONTEIN ROAD, RIGHT ONTO N2 ALONG N2 LEFT ONTO R300 PROCEED STRAIGHT ALONG THE R300 RIGHT ONTO N1 ALONG N1 TO BEAUFORT WEST RIGHT ONTO R61, LEFT ONTO N9 TO GRAAFF - REINET, RIGHT ONTO N10 TO CRADOCK FROM N10 RIGHT ONTO R61 TO TARKASTAD, RIGHT ONTO N6 TO QUEENSTOWN INTO CATHCART RIGHT INTO COFIMVABA INTO ENGCOBO INTO UMTATA RIGHT INTO N2 LEFT INTO VIEDGERSVILLE ROAD TO COFFI BAY AND RETURN ALONG THE SAME ROUTE.

U83 GUGULETHU - LADY FRERE

FROM GUGULETHU EYONA PUBLIC INTERCHANGE, RIGHT INTO STEVE BIKO STREET, LEFT INTO KLIPFONTEIN ROAD, RIGHT INTO DUINEFONTEIN ROAD, RIGHT ONTO N2 ALONG N2 LEFT ONTO R300 PROCEED STRAIGHT ALONG THE R300 RIGHT ONTO N1 ALONG N1 TO BEAUFORT WEST RIGHT ONTO R61 TO ABERDEEN, LEFT ONTO R57 TO GRAAF REINET RIGHT ONTO R61 TO QUEENSTOWN INTO CALDERWOOD STREET TO TAXI RANK IN CALDERWOOD STREET, QUEENSTOWN RIGHT INTO CATHCART STREET ALONG R61 TO TAXI RANK IN LADY FRERE AND RETURN ALONG THE SAME ROUTE. U84 GUGULETHU - BHIZANA

FROM GUGULETHU EYONA PUBLIC INTERCHANGE, RIGHT INTO STEVE BIKO STREET, LEFT INTO KLIPFONTEIN ROAD, RIGHT INTO DUINEFONTEIN ROAD, RIGHT ONTO N2 ALONG N2

LEFT ONTO R300 PROCEED STRAIGHT ALONG THE R300 RIGHT INTO N1 ALONG N1 TO BEAUFORT WEST RIGHT ONTO R61, LEFT ONTO N9 TO GRAAFF - REINET RIGHT ONTO N10 TO CRADOCK FROM N10 RIGHT ONTO R61 TO TARKASTAD RIGHT ONTO N6 TO QUEENSTOWN INTO CATHCART RIGHT INTO COFIMVABA INTO ENGCOBO INTO UMTATA LEFT ONTO N2 TO MOUNT AYLIFF RIGHT ONTO R61 TO BHIZANA AND RETURN ALONG THE SAME ROUTE.

U85 GUGULETHU - ELLIOTDALE (XHORHA)

FROM GUGULETHU EYONA PUBLIC INTERCHANGE, RIGHT INTO STEVE BIKO STREET, LEFT INTO KLIPFONTEIN ROAD, RIGHT INTO DUINEFONTEIN ROAD, RIGHT ONTO N2 ALONG N2 LEFT ONTO R300 PROCEED STRAIGHT ALONG THE R300 RIGHT ONTO N1 ALONG N1 TO BEAUFORT WEST RIGHT ONTO R61, LEFT ONTO N9 TO GRAAFF - REINET RIGHT ONTO N10 TO CRADOCK FROM N10 RIGHT ONTO R61 TO TARKASTAD RIGHT ONTO N6 TO QUEENSTOWN INTO CATHCART RIGHT ONTO R61 TO COFIMVABA RIGHT TO TSOMO INTO NGQAMAKHWE TO NDABAKAZI LEFT ONTO N2 TO BUTTERWORTH INTO IDUTYWA ALONG N2 RIGHT INTO VIEDGERSVILLE INTO MQANDULI TO ELLIOTDALE AND RETURN ALONG THE SAME ROUTE.

U86 GUGULETHU - MDANTSANE

FROM GUGULETHU EYONA PUBLIC INTERCHANGE, RIGHT INTO STEVE BIKO STREET, LEFT INTO KLIPFONTEIN ROAD, RIGHT INTO DUINEFONTEIN ROAD, RIGHT ONTO N2 ALONG N2 LTO MDANTSANE AND RETURN ALONG THE SAME ROUTE. U87 GUGULETHU - MDANTSANE

FROM GUGULETHU EYONA PUBLIC INTERCHANGE, RIGHT INTO STEVE BIKO STREET, LEFT INTO KLIPFONTEIN ROAD, RIGHT INTO DUINEFONTEIN ROAD, RIGHT ONTO N2 ALONG N2 LEFT ONTO R300 PROCEED STRAIGHT ALONG THE R300 RIGHT ONTO N1 ALONG N1 TO BEAUFORT WEST RIGHT ONTO R61, RIGHT ONTO R61 TO ABERDEEN RIGHT ONTO R63 TO KEISKAMMAHOEK PROCEED ALONG R352 TO TANDALA LEFT INTO N2 TO KING WILLIAMS TOWN, MDANTSANE AND RETURN ALONG THE SAME ROUTE.

U88 GUGULETHU - MATATIELE

FROM GUGULETHU EYONA PUBLIC INTERCHANGE, RIGHT INTO STEVE BIKO STREET, LEFT INTO KLIPFONTEIN ROAD, RIGHT INTO DUINEFONTEIN ROAD, RIGHT ONTO N2 ALONG N2 LEFT ONTO R300 PROCEED STRAIGHT ALONG THE R300 RIGHT ONTO N1 ALONG N1 TO BEAUFORT WEST RIGHT ONTO R61, LEFT ONTO N9 TO GRAAFF - REINET ALONG N9 TO MIDDELBURG LEFT ONTO R56 TO STEYNBURG INTO MOLTENO INTO DODRECHT INTO INDWE INTO UGIE INTO MACLEAR LEFT ONTO R410 TO MOUNT FLETCHER TO MATATIELE AND RETURN ALONG THE SAME ROUTE. U89 GUGULETHU - TELLE BRIDGE

FROM GUGULETHU EYONA PUBLIC INTERCHANGE, RIGHT INTO STEVE BIKO STREET, LEFT INTO KLIPFONTEIN ROAD, RIGHT INTO DUINEFONTEIN ROAD, RIGHT ONTO N2 ALONG N2 LEFT ONTO R300 PROCEED STRAIGHT ALONG THE R300 RIGHT ONTO N1 ALONG N1 TO BEAUFORT WEST, THREE SISTERS, RICHMOND, COLESBERG, VENTERSTAD, BURGERSDORP, ALIWAL NORTH, LADY GREY RIGHT ONTO R393 TO STERKSPRUIT, PALMIET TO TELLE BRIDGE AND RETURN ALONG THE SAME ROUTE. U90 GUGULETHU - JOHANNESBURG

FROM GUGULETHU EYONA PUBLIC INTERCHANGE, RIGHT INTO STEVE BIKO STREET, LEFT INTO KLIPFONTEIN ROAD, RIGHT INTO DUINEFONTEIN ROAD, RIGHT ONTO N2 ALONG N2 LEFT ONTO R300 PROCEED STRAIGHT ALONG THE R300 RIGHT ONTO N1 ALONG N1 TO BEAUFORT WEST, THREE SISTERS LEFT ONTO N12 VICTORIA WEST, BRITSTOWN, HOPE TOWN, KIMBERLEY, WARENTON, BLOEMHOF, VENTERSDORP, POTCHEFSTROOM, JOHANNESBURG STRAIGHT TO PRETORIA AND RETURN ALONG THE SAME ROUTE. U91 GUGULETHU - DURBAN

FROM GUGULETHU EYONA PUBLIC INTERCHANGE, RIGHT INTO STEVE BIKO STREET, LEFT INTO KLIPFONTEIN ROAD, RIGHT INTO DUINEFONTEIN ROAD, RIGHT ONTO N2 ALONG N2 LEFT ONTO R300 PROCEED STRAIGHT ALONG THE R300 RIGHT ONTO N1 ALONG N1 TO BEAUFORT WEST INTO COLESBURG TO BLOEMFONTEIN INTO KOPIES INTO PARYS INTO VILLIERS INTO SPRINGS ONTO N3 INTO HARRISMITH ALONG N3 TO PIETERMARITZBURG INTO N3 VIA ETHEKWINI TO DURBAN AND RETURN ALONG THE SAME ROUTE. U92 GUGULETHU - DURBAN

FROM GUGULETHU EYONA PUBLIC INTERCHANGE, RIGHT INTO STEVE BIKO STREET, LEFT INTO KLIPFONTEIN ROAD, RIGHT INTO DUINEFONTEIN ROAD, RIGHT ONTO N2 ALONG N2 LEFT ONTO R300 PROCEED STRAIGHT ALONG THE R300 RIGHT ONTO N1 ALONG N1 TO BEAUFORT WEST RIGHT ONTO R61 ALONG R61 TO UMTATA LEFT ONTO N2 TO KOKSTAD INTO PORT SHEPSTONE ALONG N2 VIA XOPO INTO PIETERMARITZBURG TO DURBAN AND RETURN ALONG THE SAME ROUTE.

OP.8380469. (2) QUBA MADIKIZELA M ID NO 7110155638083. (3) DISTRICT: WYNBERG. POSTAL ADDRESS: NY61 ROOM 28, RJ HOSTEL, GUGULETU, 7750 C/O CATA EYONA CORNER NY1 AND NY 135, GUGULETHU, 7785. (4) NEW APPLICATION. (5) 1 X 15 PASSENGERS. (6) THE CONVEYANCE OF TAXI PASSENGERS. (7) AUTHORITY:

6 GUGULETU - SEA POINT

FROM EYONA TAXI RANK AT GUGULETU, RIGHT INTO NY 1, LEFT INTO NY 3, LEFT INTO NY 78, BACK INTO NY 3, LEFT INTO NY 1, LEFT INTO NY 75, RIGHT INTO NY 72, RIGHT INTO LANSDOWNE ROAD, RIGHT INTO DUINEFONTEIN ROAD, LEFT INTO SETTLERS WAY, ALONG EASTERN BOULEVARD, LEFT INTO OSWALD PIROW ROAD, RIGHT TO DROP -OFF AT TOP DECK CAPE TOWN RAILWAY STATION, LEFT INTO OSWALD PIROW ROAD, LEFT INTO HERTZOG BOULEVARD, LEFT INTO HEERENGRACHT, RIGHT INTO STRAND STREET, RIGHT INTO CHIAPPINI STREET, LEFT INTO SOMERSET ROAD, ALONG SOMERSET ROAD WHICH BECOMES MAIN ROAD TO REGENT STREET SEA POINT (DROP-OFF ONLY) AND RETURN ALONG THE SAME ROUTE SUBJECT TO THE CONDITION THAT PASSENGERS MAY ONLY BE PICKED UP ON THE RETURN JOURNEY AT TOP DECK CAPE TOWN RAILWAY STATION. C15 GUGULETU - SEA POINT

FROM EYONA TAXI RANK AT GUGULETU, RIGHT INTO NY1, LEFT INTO NY3, LEFT INTO NY78, BACK INTO NY3, LEFT INTO NY1, LEFT INTO NY75, RIGHT INTO NY72, RIGHT INTO LANSDOWNE ROAD, RIGHT INTO DUINEFONTEIN ROAD, LEFT INTO N2 WHICH BECOMES SETTLERS WAY, ALONG EASTERN BOULEVARD, LEFT INTO OSWALD PIROW ROAD, RIGHT TO DROP-OFF AT TOP DECK CAPE TOWN RAILWAY STATION, LEFT INTO OSWALD PIROW ROAD, LEFT INTO HERTZOG BOULEVARD, LEFT INTO HEERENGRACHT, RIGHT INTO HANS STRYDOM AVENUE, LEFT INTO BUITENGRACHT STREET, RIGHT INTO SOMERSET ROAD, ALONG SOMERSET ROAD WHICH BECOMES MAIN ROAD TO REGENT STREET SEA POINT(DROP-OFF ONLY) AND RETURN ALONG THE SAME ROUTE SUBJECT TO THE CONDITION THAT ON THE RETURN TRIP PASSENGERS MAY ONLY BE PICKED UP AT TOP DECAPE TOWN RAILWAY STATION. D16 GUGULETU - CAPE TOWN

FROM TAXI RANK AT EYONA GUGULETU, RIGHT INTO NY1, LEFT INTO KLIPFONTEIN ROAD, INTO DURBAN ROAD, INTO ST PETERS ROAD, RIGHT INTO MAIN ROAD MOWBRAY, ALONG MAIN ROAD WHICH BECOMES VICTORIA ROAD, WHICH BECOMES SIR LOWRY ROAD, RIGHT INTO OSWALD PIROW STREET, LEFT INTO TOP DECK CAPE TOWN RAILWAY STATION CAPE TOWN AND RETURN ALONG THE SAME ROUTE. K36 GUGULETU - KILLARNEY

FROM EYONA TAXI RANK, RIGHT INTO NY1, LEFT INTO KLIPFONTEIN ROAD, RIGHT INTO DUINEFONTEIN ROAD, LEFT INTO N2, RIGHT INTO VANGUARD DRIVE, RIGHT INTO VIKING WAY, LEFT INTO SHOWGROUND AVENUE AND DROP-OFF, BACK TO SHOWGROUND AVENUE, RIGHT INTO VIKING WAY, RIGHT INTO VANGUARD DRIVE, JOIN AND CONTINUE WITH N7, LEFT BOSMANSDAMWEG, LEFT INTO CENTURY AVENUE AND DROP-OFF AT RATANGA JUNCTION, RETURN BACK TO CENTURY AVENUE JOIN AND PROCEED WITH MONTAGUE DRIVE, RIGHT AT KOEBERG ROAD, LEFT INTO BLAAUWBERG, PROCEED ALONG MARINE DRIVE TO MELKBOSSTRAND, PROCEED OVER THE R27, WEST COAST ROAD TO N7, RIGHT INTO N7, ALONG N7 TO POTSDAM ROAD, RIGHT INTO POTSDAM ROAD, ALONG POTSDAM ROAD TO TAXI RANK AT KILLARNEY AND RETURN FROM KILLARNEY RIGHT KOEBEROAD, LEFT PLATTEKLOOF ROAD, RIGHT N7 CONTINUE AND JOIN VANGUARD DRIVE, LEFT N2, LEFT DUINEFONTEIN, RIGHT NY1, LEFT NY108, RIGHT NY6, LEFT NY5, RIGHT NY78, RIGHT INTO NY3A, RIGHT INTO NY1, RIGHT INTO EYONA RANK.

J80 GUGULETU - KILLARNEY VIA MELKBOSSTRAND

FROM EYONA RANK GUGULETU, RIGHT INTO NY1, LEFT INTO NY108, RIGHT INTO DUINEFONTEIN, LEFT ONTO N2, RIGHT INTO VANGUARD DRIVE, LEFT INTO BOSMANSDAM ROAD, RIGHT INTO MONTAGUE DRIVE, RIGHT INTO KOEBERG ROAD, LEFT INTO BLAAUWBERG ROAD, RIGHT INTO MARINE DRIVE TO BLUE PETER HOTEL, BLAAUWBERG PROCEED ALONG MARINE DRIVE WHICH BECOMES OTTO DU PLESSIS DRIVE TO MELKBOSSTRAND, PROCEED OVER THE R27 WEST COAST ROAD TO N7, TURN RIGHT AT N7 ALONG N7 TO POTSDAM ROAD, RIGHT INTO POTSDAM ROAD TO TAXI RANK AT KILLARNEY AND RETURN ALONG THE SAME ROUTE.

OP.8380471. (2) EYEUNDER HOLDINGS PTY LTD ID NO 201632286907. (3) DISTRICT: WYNBERG. POSTAL ADDRESS: NY 61 NO 20, SECTION 2, GUGULETHU, 7750 C/O CATA EYONA CORNER NY1 AND NY 135, GUGULETHU, 7785. (4) NEW APPLICATION. (5) 1 X 13 PASSENGERS. (6) THE CONVEYANCE OF OTHER. (7) AUTHORITY: CHARTER SERVICE

CHARIER SERVICE

FROM PICKUP POINTS WITHIN THE RADIUS OF 35 KILOMETRES FROM PLACE OF BUSINESS SITUATED AT NY 61 NUMBER 20, GUGULETHU, 7750 TO POINTS WITHIN THE REPUBLIC OF SOUTH AFRICA AND RETURN. STAFF SERVICE

THE CONVEYANCE OF EMPLOYEES FROM THEIR RESIDENCES SITUATED IN CAPE TOWN CBD, LANGA, NYANGA, GUGULETHU, PHILLIPI, DELFT, MANDALAY, KHAYELITSHA, BLUEDOWNS, EERSTERIVIER, BELLVILLE, DURBANVILLE, SUMMERGREENS, BELHAR AND KUILSRIVER TO THEIR PLACE OF EMPLOYMENT AT PREMIER ATTRACTION 1377 CC AND RETURN ALONG THE SAME ROUTE. TIME TABLE

MORNINGS - 05H00-08H00 AFTERNOONS - 16H00-00H00

OP.8380490. (2) AUNT MANDY'S TRAVELLING ID NO 201114467207. (3) DISTRICT: PAARL. POSTAL ADDRESS: 30 HERITAGE STREET, GROENDAL, FRANSCHOEK, 7690. (4) NEW APPLICATION. (5) 1 X 15 PASSENGERS. (6) THE CONVEYANCE OF OTHER. (7) AUTHORITY: STAFF SERVICE

THE CONVEYANCE OF STAFF IN THE EMPLOY OF REUBENS RESTAURANT FROM THE PLACE OF BUSINESS SITUATED IN FRANSCHOEK TO THEIR RESIDENCES IN GROENDAL, FRANSCHOEK AS PER TIMETABLE. TIMETABLE: (MON - SUN)

22H00 - 00H00 STAFF SERVICE

THE CONVEYANCE OF STAFF IN THE EMPLOY OF BP GARAGE FRANSCHOEK FROM THEIR RESIDENCES SITUATED IN GROENDAL, FRANSCHOEK TO THE PLACE OF BUSINESS SITUATED IN MAIN ROAD, FRANSCHOEK AND RETURN AS PER TIMETABLE. TIMETABLE (MON - SUN)

DEPART GROENDAL: 05H45 DEPART FRANSCHOEK: 18H00, 20H00 AND 22H00 STAFF SERVICE

THE CONVEYANCE OF STAFF IN THE EMPLOY OF LA BOURGOGNE ESTATE FROM THEIR RESIDENCES SITUATED WITHIN A RADIUS OF 25 KILOMETRES FROM HOLDER'S PLACE OF BUSINESS SITUATED AT NO. 30 HERITAGE STREET, GROENDAL TO LA BOURGOGNE ESTATE AND RETURN AS PER TIMETABLE. TIMETABLE (MON - FRI)

DEPART RESIDENCES: 06H15 DEPART ESTATE: 18H00 STAFF SERVICE

THE CONVEYANCE OF STAFF IN THE EMPLOY OF HAUTE CABRIERE FROM GROENDAL CLINIC TO THEIR PLACE OF WORK AT HAUTE CABRIERE IN FRANSCHOEK AND RETURN AS PER TIMETABLE. TIMETABLE: DEPART GROENDAL CLINIC: (MON - FRI): 06H40 DEPART HAUTE CABRIERE: (MON - THURS): 17H00 DEPART HAUTE CABRIERE: (FRIDAYS): 15H00 SCHOLAR SERVICE THE CONVEYANCE OF SCHOLARS FROM THEIR RESIDENCES IN FRANSCHOEK TO THEIR RESPECTIVE SCHOOLS NAMELY GROENDAL PRIMARY SCHOOL, GROENDAL SECONDARY SCHOOL, KHANYISA EDUCARE CENTRE, DALUBUHLE PRIMARY SCHOOL, WES-EIND PRIMARY SCHOOL, KUSASA EARLY LEARNING CANTRE AND FRANSCHOEK HIGH SCHOOL AND RETURN AS PER TIMETABLE. TIMETABLE: MORNINGS: 05H00 TO 08H30 AFTERNOONS: 13H00 TO 16H00 CHARTER SERVICE FROM POINTS SITUATED WITHIN A RADIUS OF 40 KILOMETRES FROM HOLDER'S PLACE OF BUSINESS SITUATED AT NO. 30 HERITAGE STREET, GROENDAL, FRANSCHOEK TO POINTS SITUATED WITHIN THE BOUNDARIES OF THE REPUBLIC OF SOUTH AFRICA AND RETURN. OP.8380526. (2) SOLDATI XOLILE SIDNEY XS ID NO 7012115310086. (3) DISTRICT: SWELLENDAM. POSTAL ADDRESS: 79 DELPHINIUM STREET, SWELLENDAM, 6740. (4) ADDITIONAL AUTHORITY, PERMIT NO. 1880027/0 FROM SOLDATI XOLILE SIDNEY XS (13 X PASSENGERS, DISTRICT: SWELLENDAM). (5) 1 X 13 PASSENGERS. (6) THE CONVEYANCE OF TAXI PASSENGERS. (7) AUTHORITY: Permit No. 1880027/0 ADDITIONAL AUTHORITY CHARTER SERVICE FROM PICK-UP POINTS WITHIN A RADIUS OF 30 KILOMETRES FROM PLACE OF BUSINESS SITUATED AT NO. 79 DELPHINIUM STREET, SWELLENDAM TO POINTS WITHIN THE REPUBLIC OF SOUTH AFRICA AND RETURN. OP.8380561. (2) BOTOMANI DZANAMA HERMINIUS DH ID NO 5703095869081. (3) DISTRICT: MOSSELBAAI. POSTAL ADDRESS: P.O. BOX 806, DA GAMASKOP, MOSSEL BAY, 6501. (4) NEW APPLICATION. (5) 1 X 15 PASSENGERS. (6) THE CONVEYANCE OF TAXI PASSENGERS. (7) AUTHORITY: MINIBUS TAXI SERVICE 858 MOSSEL BAY - MOSSEL BAY FROM THE TAXI RANK IN MOSSEL BAY TO POINTS WITHIN THE MUNICIPAL AREA OF MOSSEL BAY AND RETURN. N1 MOSSELBAY - STERKSPRUIT FROM MOSSELBAY TAXI RANK MAYIXHALE STREET, KWANONQABA RANK, LEFT IN LOUIS FOURIE ROAD, LEFT IN LINK ROAD ON N2 OFFRAMP, GEORGE AIRPORT (MR347), JOIN TR101 TO BLANCO AND PROCEED WITH N9, UNIONDALE, WILLOWMORE, ABERDEEN, GRAAF-REINETTE, MIDDELBURG, TURN LEFT JOIN R61, TO STEYNBURG, PROCEED STRAIGHT AND TURN LEFT, BURGERSDORP, ALIWAL NORTH, TURN LEFT, LADY GREY, TURN LEFT TO STERKSPRUIT AND RETURN, SUBJECT TO THE CONDITION THAT NO PASSENGERS ARE TO BE PICKED UP AFTER LEAVING MOSSELBAY AND ON THE RETURN JOURNEY THAT NO PASSENGERS ARE TO BE SET DOWN BEFORE REACHING MOSSELBAY. N2 MOSSELBAY - UMTATA

FROM MOSSELBAY TAXI RANK MAYIXHALE STREET, KWANONQABA RANK, LEFT IN LOUIS FOURIE ROAD, LEFT IN LINK ROAD ON N2 OFFRAMP, VIA GEORGE AIRPORT (MR347), JOIN TR101 TO BLANCO AND PROCEED WITH N9, UNIONDALE, WILLOWMORE, ABERDEEN, GRAAF-REINETTE, TURN RIGHT TO CRADOCK, TARKASTAD, QUEENSTOWN, COFIMVABA, ENGCOBO, UMTATA AND RETURN SUBJECT TO THE CONDITION THAT NO PASSENGERS ARE TO BE PICKED UP AFTER LEAVING MOSSELBAY AND ON THE RETURN JOURNEY THAT NO PASSENGERS TO BE SET DOWN BEFORE REACHING MOSSELBAY. 075 MOSSEL BAY - LUSIKISIKI

FROM MOSSEL BAY TAXI RANK VIA N2 VIA GEORGE VIA KNYSNA VIA PLETTENBERG BAY VIA HUMANSDORP VIA PORT ELIZABETH VIA KING WILLIAMS TOWN VIA UMTATA TO LUSIKISIKI LONG DISTANCE RANK AND RETURN ALONG THE SAME ROUTE. V28 MOSSEL BAY - MITCHELL'S PLAIN

FROM MOSSEL BAY LONG DISTANCE TAXI RANK VIA N2 VIA RIVERSDALE VIA SWELLENDAM, VIA HEIDELBERG VIA CALEDON VIA GRABOUW VIA SOMERSET WEST TO MITCHELL'S PLAIN AND RETURN BACK WITH THE SAME ROUTE. J9 MOSSEL BAY - OUDTSHOORN

FROM MOSSEL BAY TAXI RANK TURN RIGHT INTO MARSH STREET TURN RIGHT LOUIS FOURIE ROAD CROSS ROBINSEN PASS TURN RIGHT INTO VOORTREKKER STREET LEFT INTO ADDERLEY STREET LEFT INTO BOND STREET PROCEED UNTIL UNION SQUARE TAXI RANK OUDTSHOORN AND RETURN ALONG THE SAME ROUTE. U8 MOSSEL BAY - NGCOBO

FROM MOSSEL BAY LONG DISTANDE TAXI RANK VIA N2, VIA GEORGE VIA KNYSNA VIA PLETTENBERG BAY VIA HUMANSDORP VIA PORT ELIZABETH VIA GRAHAMSTOWN VIA BISHO TO NGCOBO TAXI RANK AND RETURN ALONG THE SAME ROUTE. W84 MOSSEL BAY - PORT ELIZABETH (NORWICH RANK)

FROM MOSSEL BAY TAXI RANK JOIN N2 VIA GEORGE SMALL TOWNS AND VILLAGE / FARMS VIA WILDERNESS VIA SEDGEFIELD VIA KNYSNA VIA PLETTENBERG BAY VIA TSITSIKAMA VIA HUMANSDORP TO PORT ELIZABETH (NORWICH RANK) AND RETURN

OP.8380583. (2) BRIESIES RUBIN KENNETH RK ID NO 5104115111085. (3) DISTRICT: MOSSELBAAI. POSTAL ADDRESS: MARLINSTRAAT 56, UITBREIDING 13, MOSSELBAAI, 6500. (4) NEW APPLICATION. (5) 1 X 15 PASSENGERS. (6) THE CONVEYANCE OF TAXI PASSENGERS. (7) AUTHORITY: MINIBUS TAXI SERVICE

I58 MOSSEL BAY - GEORGE

FROM MARLIN STREET LEFT INTO BILL JEFFREY AVENUE RIGHT LOUIS FOURIE ROAD RIGHT ONTO N2 PROCEED TO KLEIN BRAKRIVER PROCEED TO GROOT BRAKRIVER PROCEED TO BLANCO TO GEORGE TO PACALTSDORP AND ALONG THE SAME ROUTE TO MOSSEL BAY SUBJECT TO THE CONDITION THAT NO PASSENGERS TO BE PICKED UP BETWEEN TOWNS. CHARTER SERVICE

FROM MOSSEL BAY TO POINTS WITHIN THE REPUBLIC OF SOUTH AFRICA AND RETURN. V16 MOSSEL BAY - MITCHELL'S PLAIN LONG DISTANCE TAXI RANK

FROM MIKEVA LOUIS FOURIE AVENUE, D'ALMEIDA MOSSEL BAY 6506, RIGHT INTO BILL JEFFREY AVENUE, RIGHT INTO MOSSEL STREET, LEFT INTO LOUIS FOURIE CONTINUE UNTIL N2 RIGHT INTO STASIE STREET ALBERTINIA SHELL GARAGE LEFT INTO STASIE STREET, RIGHT ONTO N2, RIVERSDALE RIGHT INTO HIGHWAY TO POST OFFICE AND BACK TO N2 RIGHT INTO EKSTEEN STREET TO BP GARAGE TO HEIDELBERG RIGHT INTO EKSTEEN RIGHT INTO N2 LEFT INTO VLEIDAM STATION TO SLANG RIVERAND LEFT TO N2 TO HIGH WAY BACK TO THE POLICE STATION, RIGHT ONTO N2, RIGHT TO SWELLLENDAM REBEL HOTEL TO SWELLENDAM HIGH WAY AND BACK TO N2 LEFT ONTO HIGH WAY CALEDON POST OFFICE AND BACK ONTO N2 LEFT TO BOTRIVIER HIGH WAY PROCEED TO MITCHELLS PLAIN TAXI RANK, 7789 AND BACK ON THE SAME ROUTE. SCHOLAR SERVICE

THE CONVEYANCE OF LEARNERS FROM THEIR RESIDENCE IN MOSSEL BAY TO THEIR RESPECTIVE SCHOOLS NAMELY POINT HIGH, PARK PRIMARY, MILKWOOD PRIMARY, RIDGEVIEW PRIMARY, ERIKA PRIMARY AND SAO BRAS HIGH SCHOOLS AND RETURN ALONG THE SAME ROUTE. TIME TABLE MORNINGS : 06H00 - 08H00 AFTERNOONS: 12H00 - 16H00 OP.8380703. (2) SWARTZ JAN IZAK JI ID NO 6003155060088. (3) DISTRICT: DZANANI. POSTAL ADDRESS: 12 WATERKANTSTRAAT, LUTZVILLE, LUTZVILLE, 8165. (4) NEW APPLICATION. (5) 1 X 16 PASSENGERS. (6) THE CONVEYANCE OF OTHER. (7) AUTHORITY: CHARTER SERVICE VANAF BESIGHEIDSADRES, WATERKANTSTRAAT 12, LUTZVILLE, NA PUNTE BINNE DIE REPUBLIEK VAN SUID AFRIKA EN TERUG. OP.8380712. (2) JACOBS WALLY DAVID WD ID NO 6003025231083. (3) DISTRICT: KNYSNA. POSTAL ADDRESS: PO BOX 1070, KNYSNA, KNYSNA, 6570. (4) NEW APPLICATION. (5) 1 X 15 PASSENGERS. (6) THE CONVEYANCE OF OTHER. (7) AUTHORITY: CHARTER SERVICE FROM PICK UP POINTS WITHIN A RADIUS OF 10 KILOMETRES FROM PLACE OF BUSINESS SITUATED AT 205 NEKKIES, KNYSNA TO POINTS WITHIN THE REPUBLIC OF SOUTH AFRICA AND RETURN. OP.8380717. (2) ABRAHAMS RAFEEGAH R ID NO 8306060222083. (3) DISTRICT: WYNBERG. POSTAL ADDRESS: 35 DUNE DRIVE, WOODLANDS, MITCHELL'S PLAIN, 7785. (4) NEW APPLICATION. (5) 1 X 61 PASSENGERS. (6) THE CONVEYANCE OF OTHER. (7) AUTHORITY: SCHOLAR SERVICES THE CONVEYANCE OF LEARNERS FROM THEIR PLACES OF RESIDENCES SITUATED IN KHAYELITSHA AND DRIFTSANDS TO THEIR RESPECTIVE SCHOOL NAMELY MANZOMTHOMBO SENIOR SECONDARY SCHOOL AND RETURN. TIMETABLE MORNING: 07H00 - 07H50 AFTERNOON: 14H30 OP.8380732. (2) WILLIAMS RONALD CLITH WRC ID NO 6109105087087. (3) DISTRICT: PAARL. POSTAL ADDRESS: 13 ALLEGROS STRAAT, GROENHEUWEL, PAARL, 7646. (4) NEW APPLICATION. (5) 1 X 8 PASSENGERS. (6) THE CONVEYANCE OF OTHER. (7) AUTHORITY: STAFF SERVICE THE CONVEYANCE OF STAFF FROM THEIR RESIDENCES WHICH IS SITUATED IN PAARL, WELLINGTONG TO THEIR PLACE OF EMPLOYMENT NAMELY EPILEPSY SOUTH AFRICA AND RETURN. TIME TABLE MORNING 06H30 - 07H00 AFTERNOON 16H30 - 17H00 SCHOLAR SERVICE THE CONVEYANCE OF LEARNERS FROM THEIR RESIDENCES WHICH IS SITUATED IN PAARL, WELLINGTON TO THEIR RESPECTIVE SCHOOLS NAMELY AL. AZHAR, NEW ORLEANS SECONDARY AND RETURN ALONG THE SAME ROUTE. TIME TABLE MORNING 06H30 - 08H00 AFTERNOON 13H00 - 16H00 CHARTER SERVICE _____

FROM PICK UP POINTS WITHIN A RADIUS OF 35 KILOMETRES FROM PLACE OF BUSINESS WHICH IS SITUATED AT 30 ALLERGO STREET, GROENHEUWEL TO POINTS WITHIN THE REPUBLIC OF SOUTH AFRICA AND RETURN ALONG THE SAME ROUTE.

OP.8380733. (2) CLEOPHAS DANIEL D ID NO 6504195178087. (3) DISTRICT: PAARL. POSTAL ADDRESS: 83 RIVERSIDE STREET, RIVERSIDE PARK, PAARL, 7646. (4) NEW APPLICATION. (5) 1 X 15 PASSENGERS. (6) THE CONVEYANCE OF OTHER. (7) AUTHORITY: SCHOLAR SERVICE

THE CONVEYANCE OF LEARNERS FROM THEIR RESIDENCES WHICH IS SITUATED IN PAARL, DRAKENSTEIN AREA TO THEIR RESPECTIVE SCHOOLS NAMELY NOORDE PAARL, NEW ORLEANS, CHARLESTON HILL PRIMARY PAARLZIGHT, EBENEZER PRIMARY AND RETURN ALONG THE SAME ROUTE. TIME TABLE

MORNING 06H30 - 08H00 AFTRENOON 13H00 - 16H00 CHARTER SERVICE

FROM PICK UP POINTS WITHIN A RADIUS OF 35 KILOMETRES FROM PLACE OF BUSINESS WHICH IS SITUATED AT 83 RIVERSIDE STREET PAARL TO POINTS WITHIN THE REPUBLIC OF SOUTH AFRICA AND RETURN ALONG THE SAME ROUTE.

OP.8380745. (2) TUKALONG PTY LTD ID NO 201653809207. (3) DISTRICT: KNYSNA. POSTAL ADDRESS: 7 HRTZOG STREET, THE ILAND, SEDGEFIELD, 6573. (4) NEW APPLICATION. (5) 1 X 6 PASSENGERS. (6) THE CONVEYANCE OF OTHER. (7) AUTHORITY: TUK - TUK

FROM PLACE OF BUISINESS SITUATED AT 7 HERTZOG STREET, SEDGEFIELD TO PLACES WITHIN SEDGEFIELD AND RETURN.

OP.8380747. (2) TUKALONG PTY LTD ID NO 201653809207. (3) DISTRICT: KNYSNA. POSTAL ADDRESS: 7 HRTZOG STREET, THE ILAND, SEDGEFIELD, 6573. (4) NEW APPLICATION. (5) 1 X 7 PASSENGERS. (6) THE CONVEYANCE OF OTHER. (7) AUTHORITY: TUK - TUK

FROM PLACE OF BUISINESS SITUATED AT 7 HERTZOG STREET, SEDGEFIELD TO PLACES WITHIN SEDGEFIELD AND RETURN.

OP.8380769. (2) MAKRUNE ZENANDE Z ID NO 8211265574082. (3) DISTRICT: WYNBERG. POSTAL ADDRESS: NR 20 SKOTSHOLO STREET, LUZUKO, LOWERCROSSROADS, 7785. (4) NEW APPLICATION. (5) 1 X 16 PASSENGERS. (6) THE CONVEYANCE OF OTHER. (7) AUTHORITY: CHARTER SERVICE

FROM PICK UP POINTS WITHIN THE RADIUS OF 35 KILOMETRES FROM PLACE OF BUSINESS WHICH IS SITUATED AT NO 20 SKMOTSHOLO, STREET LUZUKO PHILLIPI TO POINTS WITHIN THE REPUBLIC OF SOUTH AFRICA AND RETURN ALONG THE SAME ROUTE.

OP.8380854. (2) QOMOYI MCUBUKANI WISEMAN MW ID NO 5812195789089. (3) DISTRICT: VREDENDAL. POSTAL ADDRESS: SPRUITORIFT WYNKELDERS, VREDENDAL, 8160. (4) ADDITIONAL AUTHORITY, PERMIT NO. 1823658/0 FROM QOMOYI MCUBUKANI WISEMAN MW (15 X PASSENGERS, DISTRICT: VREDENDAL). (5) 1 X 15 PASSENGERS. (6) THE CONVEYANCE OF TAXI PASSENGERS. (7) AUTHORITY: Permit No. 1823658/0

ADDITIONAL AUTHORITY

MINIBUS TAXI SERVICE

X37 VREDENDAL - UNIONSKRAAL

FROM VREDENDAL, ONTO THE R27 TO VANRHYNSDORP, RIGHT INTO KORTSTRAAT, LEFT INTO VOORTREKKER STREET TO UNIONSKRAAL AND RETURN ALONG THE SAME ROUTE. W94 VREDENDAL - TRAWAL

VANAF TAXT RANK TE WATERKANTSTRAAT VREDENDAL, LINKS WATERKANTSTRAAT, REGS IN RIVIERSTRAAT, REGS IN VOORTREKKERSTRAAT, VERDER AAN MET R27, REGS IN R362 TOT BY T-AANSLUITING BY N7, REGS IN N7 TOT BY TRAWAL PLASE EN WEER TERUG OOR DIESESELFDE ROETE. Y80 VREDENDAL - VREDENDAL

VANAF TAXI STAANPLEK WATERKANTSTRAAT VREDENDAL, DRAAI REGS NA RIVIERSTRAAT, DRAAI LINKS NA VOORTREKKERSTRAAT, DRAAI REGS IN R27, OP EN AFLAAIPUNT VOOR SUPA QUICK, DRAAI LINKS IN BULTWEG TOT BY TAXI STAANPLEK IN BULTWEG, DRAAI LINKS IN HOOGSTRAAT, DRAAI LINKS TOT BY TAXI STAANPLEK, DRAAI REGS IN CRECHESTRAAT, DRAAI LINKS IN HOOGSTRAAT, DRAAI LINKS IN ULTRASTRAAT TOT BY OP EN AFLAAIPUNT, DRAAI LINKS IN HOOGSTRAAT, DRAAI LINKS IN GEGUNDSTRAAT TOT BY TAXI STAANPLEK, DRAAI LINKS NA MANGAUNG TAXI STAANPLEK IN OLIVER TAMBO STRAAT, DRAAI REGS IN BUITEKANTSTRAAT TOT BY OP EN AFLAAI STAANPLEK H/V DAVID WEBSTER, DRAAI LINKS IN AAS LE FLEUR TOT BY 'DROP AND GO' STAANPLEK VOOR 8 TILL 8, DRAAI LINKS NA CRECHESTRAAT TOT BY OP EN AFLAAI STAANPLEK VOOR ADDIS SHOP, NA HOOGSTRAAT, REGOOR STOP, DRAAI LINKS NA TAXI STAANPLEK, DRAAI REGS IN HOOGSTRAAT TOT IN BULTWEG, DRAAI BY STOP LINKS IN VAN RHYNSTRAAT, DRAAI REGS TOT BY OP EN AFLAAI STAANPLEK BY PARKIE IN PANORAMASINGEL, DRAAI REGS IN VALLEISTRAAT TOT BY OP EN AFLAAI STAANPLEK OP H/V PAMORAMASINGEL, DRAAI LINKS IN VAN RHYNSTRAAT, DRAAI LINKS IN BULTWEG TOT BY TAXI STAANPLEK, DRAAI REGS IN R27 TOT BY OP EN AFLAAIPUNT BY AFDAK BY VALLEI MOTORS, DRAAI LINKS IN VOORTREKKERWEG, DRAAI LINKS IN LOOPSTRAAT TOT BY OP EN AFLAAIPUNT BY WATERKANTSTRAAT TAXI STAANPLEK, DRAAI LINKS IN SENTRAALSTRAAT, DRAAI REGS IN BY NICOR TAXI STAANPLEK VOOR NICOR SENTRUM, DRAAI LINKS IN KERKSTRAAT TOT BY TAXI STAANPLEK BY VREDENDAL MALL EN WEER TERUG OP DIESELFDE ROETE TOT BY WATERKANTSTRAAT TAXI STAANPLEK.

OP.8380969. (2) FUSA MAHLANGENI M ID NO 5408075534081. (3) DISTRICT: WYNBERG. POSTAL ADDRESS: P O BOX 399, KHAYELITSHA, 7784 C/O MENZI MHLATI 3 CARLIE CRESCENT, HUNTERS RETEAT, KUILSRIVER, 7580. (4) NEW APPLICATION. (5) 1 X 13 PASSENGERS. (6) THE CONVEYANCE OF OTHER. (7) AUTHORITY:

CHARTER SERVICE

FUNERAL MOURNERS AND THEIR PERSONAL EFFECTS ACCOMPANYING A COFFIN WITH A CORPSE ON THE FORWARD JOURNEY AND FUNERAL MOURNERS AND THEIR PERSONAL EFFECT ON THE RETURN JOURNEY WITHOUT A CORPSE: FROM GUGULETU AND OLD CROSSROADS TO POINTS WITHIN THE REPUBLIC OF SOUTH AFRICA AND RETURN TO THE PLACE WHERE PARTY WAS PICKED UP IN THE FIRST INSTANCE.

OP.8380986. (2) CULLINAN HOLDINGS LTD T/A IKAPA TOURS ID NO 190200180806. (3) DISTRICT: CAPE TOWN. POSTAL ADDRESS: P.O BOX 102, OBSERVATORY, 7925. (4) AMENDMENT OF ROUTE, PERMIT NO. 1808027/1 FROM CULLINAN HOLDINGS LTD T/A IKAPA TOURS (53 X PASSENGERS, DISTRICT: CAPE TOWN). (5) 1 X 53 PASSENGERS. (6) THE CONVEYANCE OF OTHER. (7) AUTHORITY:

Permit No. 1808027/1 CHARTER SERVICE

CHARIER SER

FROM PLACE OF BUSINESS SITUATED AT NO 94 VOORTREKKER WEG, SALT RIVER 7925 WITHIN A 100 KM RADIUS TO POINTS WITHIN THE RSA AND RETURN. ROUTE AMENDMENT

CHARTER SERVICE

FROM POINTS WITHIN THE REPUBLIC OF SOUTH TO POINTS WITHIN THE REPUBLIC OF SOUTH AFRICA AND RETURN.

OP.8381064. (2) MTINI SIXOLILE S ID NO 7910075854086. (3) DISTRICT: WYNBERG. POSTAL ADDRESS: 4662 ALBERT LUTHULI STREET, VILLAGE 4, PHILLIPI, 7785. (4) ADDITIONAL AUTHORITY, PERMIT NO. 1872982/1 FROM MTINI SIXOLILE S (13 X PASSENGERS, DISTRICT: WYNBERG). (5) 1 X 13 PASSENGERS. (6) THE CONVEYANCE OF TAXI PASSENGERS. (7) AUTHORITY:

Permit No. 1872982/1

ADDITIONAL AUTHORITY

14 NYANGA - KILLARNEY

FROM TAXI RANK AT NYANGA, RIGHT INTO EMMS DRIVE, RIGHT INTO SITHANDATU STREET, LEFT INTO NTLANGANO STREET, INTO BORCHARDS QUARRY ROAD, LEFT ONTO N2, RIGHT INTO VANQUARD DRIVE, LEFT AT OFF-RAMP TO BOSMANSDAM ROAD, PROCEED ALONG BOSMANSDAM ROAD, RIGHT INTO MONTAGU DRIVE, RIGHT AT KOEBERG ROAD, LEFT INTO BLAAUWBERG ROAD, RIGHT INTO MARINE DRIVE TO BLUE PETER HOTEL BLAAUWBERG, PROCEED ALONG MARINE DRIVE TO MELKBOSSTRAND, PROCEED OVER THE R27, WEST COAST ROAD TO N7, RIGHT ONTO N7, ALONG N7 TO POTSDAM ROAD, RIGHT ONTO POTSDAM ROAD, ALONG POTSDAM ROAD TO TAXI RANK AT KILLARNEY AND RETURN ALONG THE SAME ROUTE. 16 NYANGA - MOWBRAY

FROM TAXI RANK AT NYANGA, RIGHT INTO EMMS DRIVE, LEFT INTO TERMINUS ROAD, RIGHT INTO NY78, LEFT INTO NY5, RIGHT INTO NY6, LEFT INTO NY108, INTO KLIPFONTEIN ROAD WHICH BECOMES DURBAN ROAD TO TAXI RANK AT THE EASTERN SIDE OF MOWBRAY RAILWAY STATION MOWBRAY AND RETURN ALONG THE SAME ROUTE.

OP.8381146. (2) QWILISO RICHARD R ID NO 7110135496081. (3) DISTRICT: BELLVILLE. POSTAL ADDRESS: 15103 NOMASI STREET, BLOEKOMBOS, KRAAIFONTEIN, 7570 C/O MR P MLOTYWA P O BOX 12, MAIN ROAD, MFULENI, 7100. (4) ADDITIONAL AUTHORITY, PERMIT NO. 1868281/0 FROM QWILISO RICHARD R (13 X PASSENGERS, DISTRICT: BELLVILLE). (5) 1 X 13 PASSENGERS. (6) THE CONVEYANCE OF OTHER. (7) AUTHORITY:

Permit No. 1868281/0 ADDITIONAL AUTHORITY

MINIBUS TAXI SERVICE

K92 BELLVILLE - STELLENBOSCH

FROM BELLVILLE INTERCHANGE LEFT INTO MODDERDAM ROAD, RIGHT INTO VOORTREKKER ROAD, THAT BECOMES STRAND STREET, LEFT INTO LABELLA ROAD, RIGHT INTO BOTTELARY ROAD, RIGHT ONTO R304, JOINS BIRD ROAD, TO TAXI RANK AND RETURN ALONG THE SAME ROUTE. T5 BELLVILLE - UMTATA

FROM BELLVILLE STATION TRANSPORT INTERCHANGE OFF BELLRAIL ROAD, LEFT INTO BELLRAIL ROAD, RIGHT INTO CHARL MALAN STREET, LEFT INTO VOORTREKKER ROAD, RIGHT INTO DURBAN ROAD, (NO PICK UP AND DROP OFFS) RIGHT ONTO N1 OFF-RAMP ONTO THE N1, VIA PAARL, WORCESTER, LAINGSBURG, BEAUFORT WEST, ABERDEEN, GRAAFF REINET, MIDDELBURG, STEYNSBURG, CRADOCK, SADA, QUEENSTOWN, LADY FRERE, COFIMVABA, TSOMO, ENGCOBO, DORDRECHT, INDWE, UGIE, MACLEAR, TSOLO, QUMBU, MOUNT FRERE, MOUNT FLETCHER, MATATIELE, KOKSTAD, PEARSTON, ADELAIDE, FORT BEAUFORT, ALICE, PEDDIE, KING WILLIAMSTOWN, EAST LONDON, BUTTERWORTH, CENTANE, IDUTYWA, WILLOWVALE TO UMTATA AND RETURN ALONG THE SAME ROUTE. T14 BELLVILLE - UMTATA

FROM BELLVILLE STATION TRANSPORT INTERCHANG OFF BELLRAIL ROAD, LEFT INTO BELLRAIL ROAD, RIGHT INTO CHARL MALAN STREET, LEFT INTO VOORTREKKER ROAD, RIGHT INTO DURBAN ROAD, (NO PICK UP AND DROP OFFS) RIGHT ONTO N1 OFF-RAMP ONTO THE N1, VIA PAARL, WORCESTER, LAINGSBURG, BEAUFORT WEST, ABERDEEN, GRAAFF REINET, CRADOCK, TARKASTAD, QUEENSTOWN, COFIMVABA, TSOMO, NGQAMAKWE, CENTANE, WILLOWVALE, IDUTYWA, ELLIOTDALE, MQANDULI TO UMTATA AND RETURN ALONG THE SAME ROUTE. T8 BELLVILLE - LADY FRERE

-

FROM BELLVILLE SATION TRANSPORT INTERCHANGE OFF BELLRAIL ROAD, LEFT INTO BELLRAIL ROAD, RIGHT INTO CHARL MALAN STREET, LEFT INTO VOORTREKKER ROAD, RIGHT INTO DURBAN ROAD, (NO PICK UP AND DROP OFFS) RIGHT ONTO N1 OFF-RAMP ONTO THE N1, VIA PAARL, WORCESTER, LAINGSBURG, BEAUFORT WEST, ABERDEEN, GRAAFF REINET, CRADOCK, TARKASTAD, QUEENSTOWN TO LADY FRERE AND RETURN ALONG THE SAME ROUTE. T12 BELLVILLE - CALA

FROM BELLVILLE STATION TRANSPORT INTERCHANGE OFF BELLRAIL ROAD, LEFT INTO BELLRAIL ROAD, RIGHT INTO CHARL MALAN STREET, LEFT INTO VOORTREKKER ROAD, RIGHT INTO DURBAN ROAD, (NO PICK UP AND DROP OFFS) RIGHT ONTO N1 OFF-RAMP ONTO THE N1, VIA PAARL, WORCESTER, LAINGSBURG, BEAUFORT WEST, ABERDEEN, GRAAFF REINET, CRADOCK, TARKASTAD, QUEENSTOWN, LADY FRERE TO CALA AND RETURN ALONG THE SAME ROUTE. T10 BELLVILLE - IDUTYWA

FROM BELLVILLE STATION TRANSPORT INTERCHANGE OFF BELLRAIL ROAD, LEFT INTO BELLRAIL ROAD, RIGHT INTO CHARL MALAN STREET, LEFT INTO VOORTREKKER ROAD, RIGHT INTO DURBAN ROAD, (NO PICK UP AND DROP OFFS) RIGHT ONTO N1 OFF-RAMP ONTO THE N1, VIA PAARL, WORCESTER, LAINGSBURG, BEAUFORT WEST, ABERDEEN, GRAAFF REINET, CRADOCK, TARKASTAD, QUEENSTOWN, COFIMVABA, TSOMO, NGQAMAKWE, BUTTERWORTH TO IDUTYWA AND RETURN ALONG THE SAME ROUTE. G30 BELLVILLE - UMTATA

FROM TAXI RANK AT BELLVILLE IN CHARL MALAN STREET RIGHT INTO VOORTREKKER STREET LEFT ONTO R300 RIGHT ONTO N1 ALONG N1 PROCEED UNTIL BEAUFORT WEST RIGHT ONTO R61 ALONG R61 AND PROCEED UNTIL ABERDEEN LEFT ONTO R57 AND PROCEED UNTIL GRAAF-REINET RIGHT ONTO R62 ALONG R61 UNTIL TAXI RANK AT UMTATA AND RETURN ALONG THE SAME ROUTE. T7 BELLVILLE - STERKSPRUIT

FROM BELLVILLE STATION TRANSPORT INTERCHANGE OFF BELLRAIL ROAD, LEFT INTO BELLRAIL ROAD, RIGHT INTO CHARL MALAN STREET, LEFT INTO VOORTREKKER ROAD, RIGHT INTO DURBAN ROAD (NO PICK UP AND DROP OFFS) RIGHT ONTO N1 OFF-RAMP ONTO THE N1, VIA PAARL, WORCESTER, LAINGSBURG, BEAUFORT WEST, THREE SISTERS, RICHMOND, HANOVER, VENTERSTAD, BURGERSDORP, ALIWAL NORTH TO STERKSPRUIT AND RETURN ALONG THE SAME ROUTE. T16 BELLVILLE - PORT ELIZABETH

FROM BELLVILLE STATION TRANSPORT INTERCHANGE OFF BELLRAIL ROAD, LEFT INTO BELLRAIL ROAD, RIGHT INTO CHARL MALAN STREET, LEFT INTO VOORTREKKER ROAD, RIGHT INTO DURBAN ROAD, (NO PICK UP AND DROP OFFS) RIGHT ONTO N1 OFF-RAMP ONTO THE N1, VIA PAARL, WORCESTER, ASHTON, SWELLENDAM, HEIDELBERG, GEORGE, KNYSNA, PLETTENBERG BAY TO PORT ELIZABETH AND RETURN ALONG THE SAME ROUTE. T6 BELLVILLE - KING WILLIAMS TOWN

FROM BELLVILLE STATION TRANSPORT INTERCHANGE OFF BELLRAIL ROAD, LEFT INTO BELLRAIL ROAD, RIGHT INTO CHARL MALAN STREET, LEFT INTO VOORTREKKER ROAD, RIGHT INTO DURBAN ROAD, (NO PICK UP AND DROP OFFS) RIGHT ONTO N1 OFF-RAMP ONTO THE N1, VIA PAARL, WORCESTER, LAINGSBURG, BEAUFORT WEST, ABERDEEN, GRAAFF REINET, CRADOCK, TARKASTAD, QUEENSTOWN, CATHACART, STUTTERHEIM TO KING WILLIAMS TOWN AND RETURN ALONG THE SAME ROUTE. K90 BELLVILLE - KING WILLIAM'S TOWN

BELLVILLE - CHARL MALAN RIGHT VOORTREKKER ROAD LEFT R300 - RIGHT N1 PROCEED OVER N1 PAST PAARL, WORCESTER, DE DOORNS, TOUWSRIVER, LAINGSBURG, BEAUFORT WEST, RIGHT ONTO R61 PAST ABERDEEN, GRAAFF REINET, PROCEED PAST BEDFORD, ADELAIDE, FORT BEAUFORT, PROCEED OVER R63 TURN - LEFT HIGH STREET TO ALICE TAXI RANK. LEFT R63 TO KEISKAMMAHOEK TAXI RANK OPPOSITE POST OFFICE, PROCEED WITH R352 TO TANDALA, LEFT N2. PROCEED ALONG N2 RIGHT TO WELLINGTON STREET TO KING WILLIAM'S TOWN TAXI RANK AND RETURN ALONG THE SAME ROUTE. U64 BELLVILLE - DURBAN

FROM BELLVILLE STATION TRANSPORT, LEFT INTO BELLRAIL ROAD, RIGHT CHARL MALAN, LEFT INTO VOORTREKKER ROAD, RIGHT INTO DURBAN ROAD, RIGHT ONTO N1 OFF - RAMP ONTO N1 PROCEED STRAIGHT ALONG THE N1 TO PAARL, WORCESTER, LAINGSBURG, BEAUFORT WEST, RICHMOND, HANOVER, MIDDELBURG, STEYNSBURG, MOLTENO, DODRECHT, INDWE, ELLIOT, UGIE, MACLEAR, MOUNT FLETCHER, MATATIELE, KOKSTAD TO DURBAN AND RETURN ALONG THE SAME ROUTE. U63 BELLVILLE - POLOKWANE

FROM BELLVILLE STATION TRANSPORT, LEFT INTO BELLRAIL ROAD, RIGHT CHARL MALAN, LEFT INTO VOORTREKKER ROAD, RIGHT INTO DURBAN ROAD, RIGHT ONTO N1 OFF - RAMP ONTO N1 PROCEED STRAIGHT ALONG THE N1 TO PAARL, WORCESTER, LAINGSBURG, BEAUFORT WEST, THREE SISTERS, RICHMOND, HANOVER, COLESBURG, BLOEMFONTEIN, KROONSTAD, JOHANNESBURG, PRETORIA TO POLOKWANE AND RETURN ALONG THE SAME ROUTE.

V89 BELLVILLE - VREDENDAL

FROM BELLVILLE STATION TRANSPORT INTERCHANGE OFF BELLRAIL ROAD, LEFT INTO BELLRAIL ROAD, RIGHT INTO CHARL MALAN STREET, LEFT INTO VOORTREKKER ROAD, RIGHT INTO DURBAN ROAD, (NO PICK UP & DROP OFFS) LEFT ONTO N1 OFF- RAMP ONTO THE N1, PROCEED ALONG THE N1 RIGHT ONTO N7 OFF-RAMP ONTO N7 PROCEED STRAIGHT ALONG THE N7 TOWARDS MALMESBURY, MOORREESBURG, PIKETBERG, CITRUSDAL, CLANWILLIAMS TOWN, KLAWER TO VREDENDAL AND RETURN ALONG THE SAME ROUTE.

U58 BELLVILLE - VILLIERSDORP

FROM BELLVILLE STATION TRANSPORT, RIGHT INTO BELLRAIL ROAD, LEFT INTO ROBERT SOBUKWE ROAD, RIGHT INTO VOORTREKKER ROAD WHICH BECOMES STRAND ROAD, WHICH BECOMES VAN RIEBEECK ROAD (R102) LEFT ONTO THE N2 PROCEED STRAIGHT ALONG THE N2 TO GRABOUW TO VILLIERSDORP AND RETURN ALONG THE SAME ROUTE. T16 BELLVILLE - PORT ELIZABETH

FROM BELLVILLE STATION TRANSPORT INTERCHANGE OFF BELLRAIL ROAD, LEFT INTO BELLRAIL ROAD, RIGHT INTO CHARL MALAN STREET, LEFT INTO VOORTREKKER ROAD, RIGHT INTO DURBAN ROAD, (NO PICK UP AND DROP OFFS) RIGHT ONTO N1 OFF-RAMP ONTO THE N1, VIA PAARL, WORCESTER, ASHTON, SWELLENDAM, HEIDELBERG, GEORGE, KNYSNA, PLETTENBERG BAY TO PORT ELIZABETH AND RETURN ALONG THE SAME ROUTE. T11 BELLVILLE - MATATIELE

FROM BELLVILLE STATION TRANSPORT INTERCHANGE OFF BELLRAIL ROAD, LEFT INTO BELLRAIL ROAD, RIGHT INTO CHARL MALAN STREET, LEFT INTO VOORTREKKER ROAD, RIGHT INTO DURBAN ROAD, (NO PICK UP AND DROP OFFS) RIGHT ONTO N1 OFF-RAMP ONTO N1, VIA PAARL, WORCESTER, LAINGSBURG, BEAUFORT WEST, THREE SISTERS, RICHMOND, HANOVER, MIDDELBURG, STEYNSBURG, MOLTENO, DORDRECHT, ELLIOT, UGIE, MACLEAR, MOUNT FLETCHER TO MATATIELE AND RETURN ALONG THE SAME ROUTE. T3 BELLVILLE - MATATIELE

FROM BELLVILLE STATION TRANSPORT INTERCHANGE OFF BELLRAIL ROAD, LEFT INTO BELLRAIL ROAD, RIGHT INTO CHARL MALAN STREET, LEFT INTO VOORTREKKER ROAD, RIGHT INTO DURBAN ROAD, (NO PICK UP AND DROP OFFS) RIGHT ONTO N1 OFF-RAMP ONTO THE N1 VIA PAARL, WORCESTER, LAINGSBURG, BEAUFORT WEST, ABERDEEN, GRAAFF REINET, MIDDELBURG, STEYNSBURG, MOLTENO, DORDRECHT, INDWE, ELLIOT, UGIE, MACLEAR, MOUNT FLETCHER TO MATATIELE AND RETURN ALONG THE SAME ROUTE. T4 BELLVILLE - MATATIELE

FROM BELLVILLE STATION TRANSPORT INTERCHANGE OFF BELLRAIL ROAD, LEFT INTO BELLRAIL ROAD, RIGHT INTO CHARL MALAN STREET, LEFT INTO VOORTREKKER ROAD, RIGHT INTO DURBAN ROAD, (NO PICK UP AND DROP OFFS) RIGHT ONTO N1 OFF-RAMP ONTO THE N1, VIA PAARL, WORCESTER, LAINGSBURG, BEAUFORT WEST, ABERDEEN, GRAAFF REINET, CRADOCK, TARKASTAD, QUEENSTOWN, LADY FRERE, CALA, ELLIOT, UGIE, MACLEAR, MOUNT FLETCHER TO MATATIELE AND RETURN ALONG THE SAME ROUTE. T13 BELLVILLE - WILLOWVALE

FROM BELLVILLE STATIONTRANSPORT INTERCHANGE OFF BELLRAIL ROAD, LEFT INTO BELLRAIL ROAD, RIGHT INTO CHARL MALAN STREET, LEFT INTO VOORTREKKER ROAD, RIGHT INTO DURBAN ROAD, (NO PICK UP AND DROP OFFS) RIGHT ONTO N1 OFF-RAMP ONTO THE N1, VIA PAARL, WORCESTER, LAINGSBURG, BEAUFORT WEST, ABERDEEN, GRAAFF REINET, CRADOCK, TARKASTAD, QUEENSTOWN, COFIMVABA, TSOMO, NGQAMKWE, CENTANE TO WILLOWVALE AND RETURN ALONG THE SAME ROUTE. T10 BELLVILLE - IDUTYWA

FROM BELLVILLE STATION TRANSPORT INTERCHANGE OFF BELLRAIL ROAD, LEFT INTO BELLRAIL ROAD, RIGHT INTO CHARL MALAN STREET, LEFT INTO VOORTREKKER ROAD, RIGHT INTO DURBAN ROAD, (NO PICK UP AND DROP OFFS) RIGHT ONTO N1 OFF-RAMP ONTO THE N1, VIA PAARL, WORCESTER, LAINGSBURG, BEAUFORT WEST, ABERDEEN, GRAAFF REINET, CRADOCK, TARKASTAD, QUEENSTOWN, COFIMVABA, TSOMO, NGQAMAKWE, BUTTERWORTH TO IDUTYWA AND RETURN ALONG THE SAME ROUTE. N73 BELLVILLE - DU NOON

FROM BELLVILLE TAXI RANK INTO CHARL MALAN LEFT INTO VOORTREKKER RIGHT INTO DURBAN ROAD INTO FRANS CONRADIE INTO MCINTYRE, INTO PLATTEKLOOF ROAD INTO POTSDAM INTO DU NOON TAXI RANK AND RETURN ALONG THE SAME ROUTE. F43 BELLVILLE - ATLANTIS

FROM TAXI RANK AT BELLVILLE RAILWAY STATION BELLVILLE, INTO SOUTH ROAD, RIGHT INTO DURBAN ROAD, ALONG DURBAN ROAD WHICH BECOMES WILLIE VAN SCHOOR ROAD, ALONG WILLIE VAN SCHOOR ROAD WHICH BECOMES DURBANVILLE ROAD, ALONG DURBANVILLE ROAD, AT CIRCLE IN DURBANVILLE INTO KOEBERG ROAD, INTO ADDERLEY STREET, INTO R304, ALONG R304 TO ATLANTIS, LEFT INTO REYGERSDAL ROAD, RIGHT INTO WESFLEUR CIRCLE, LEFT INTO TAXI RANK AT WESFLEUR ATLANTIS AND RETURN ALONG THE SAME ROUTE. Q74 BELLVILLE - CERES

FROM BELLVILLE TAXI RANK CHARL MALAN ROAD, VOORTREKKER ROAD, R300, N1, KLAPMUTS ROAD TO WELLINGTON ROAD, R303 PAST HERMON, TULBAGH, WOLSELY TO CERES AND RETURN ALONG THE SAME ROUTE. DROP OFF ONLY. K91 BELLVILLE - GEORGE

FROM BELLVILLE INTERCHANGE, RIGHT INTO VOORTREKKER ROAD, R300, N2, SOMERSET WEST, GRABOUW, CALEDON, HEIDELBERG, MOSSEL BAY TO GEORGE TAXI RANK AND RETURN ALONG THE SAME ROUTE. H56 BELLVILLE - HERMANUS

FROM TAXI RANK AT BELLVILLE CHARL MALAN STREET RIGHT INTO VOORTREKKER STREET RIGHT INTO R300 LEFT INTO N2 ALONG N2 TO SOMERSET WEST, GRABOUW, BOTRIVER LEFT INTO HAWSTON, ZWELIHLENA HERMANUS TAXI RANK AND RETURN ALONG THE SAME ROUTE.

R94 BELLVILLE - ROBERTSON

FROM BELLVILLE STATION TRANSPORT INTERCHANGE OFF BELLRAIL ROAD, LEFT INTO BELLRAIL ROAD, RIGHT INTO CHARL MALAN STREET, LEFT INTO VOORTREKKER ROAD, RIGHT INTO DURBAN ROAD (NO PICK UP & DROP OFFS) RIGHT ONTO N1 OFF-RAMP ONTO THE N1 VIA HOOG STREET, LEFT INTO HOOG STREET VIA WORCESTER VIA R60 RIGHT INTO ROBERTSON TAXI RANK AND RETURN ALONG THE SAME ROUTE. N88 BELLVILLE - WORCESTER VIA ASHTON

FROM BELLVILLE INTERCHANGE, VOORTREKKER, RIGHT DURBAN ROAD VIA N1, PAARL, WORCESTER, ROBERTSON, MONTAGUE TO ASHTON TAXI RANK AND RETURN ALONG THE SAME ROUTE. H57 BELLVILLE - WORCESTER

FROM TAXI RANK AT BELLVILLE LEFT INTO CHARL MALAN STREET RIGHT INTO VOORTREKKER STREET LEFT INTO R300 KUILSRIVER NATIONAL ROAD RIGHT N1 PASS PAARL TILL FIRST ROBOT TILL WORCESTER TURN RIGHT INTO BRANDWEG ROAD ALONG RABIE AVENUE LEFT INTO TULBACH STREET TILL TAXI RANK AT THE CORNER OF BARING AND TULBACH STREET AT WORCESTER AND RETURN ALONG THE SAME ROUTE. U61 BELLVILLE - BONNIEVALE

FROM BELLVILLE STATION TRANSPORT, LEFT INTO BELLRAIL ROAD, RIGHT CHARL MALAN, LEFT INTO VOORTREKKER ROAD, RIGHT INTO DURBAN ROAD, RIGHT ONTO N1 OFF - RAMP ONTO N1 PROCEED STRAIGHT ALONG THE N1 TO PAARL, WORCESTER, ROBERTSON PAST ASHTON TURN RIGHT TO BONNIEVALE AND RETURN ALONG THE SAME ROUTE.

F20 NORTHPINE - RIEMVASMAAK

FROM TAXI RANK IN NORTHPINE, RIGHT INTO NORTHPINE DRIVE, ALONG NORTHPINE DRIVE WHICH BECOMES BUITEN CIRCLE, RIGHT INTO LABOHEME DRIVE, LEFT INTO BOTFONTEIN DRIVE, INTO VAN RIEBEECK WAY, INTO BRIGHTON WAY, LANGEBERG WAY, LEFT INTO WELLINGTON WAY, INTO R302, ALONG R302 TO MALMESBURY, INTO N7, ALONG N7 TO VAN RHYNSDORP, LEFT INTO VAN RIEBEECK STREET, LEFT INTO TROE-TROE STREET, RIGHT INTO RESIDENTIAL STREET, INTO R27, ALONG R27 TO CALVINIA, RIGHT INTO HOPE STREET, LEFT INTO STATION STREET, RIGHT INTO HOFMEYER STREET, LEFT INTO STATION STREET, RIGHT INTO HOFMEYER STREET, LEFT INTO STATION STREET, RIGHT INTO MAIN ROAD, ALONG R64 TO KAKAMAS, INTO R359 TO AUGRABIES, INTO R359 TO KAKAMAS, LEFT AT TURN-OFF TO RIEMVASMAAK AND RETURN ALONG THE SAME ROUTE. G22 NORTH PINE - UPINGTON

FROM TAXI RANK IN NORTHPINE, RIGHT INTO NORTHPINE DRIVE, ALONG NORTHPINE DRIVE WHICH BECOMES BUITEN CIRCLE, RIGHT INTO LABOHEME DRIVE, LEFT INTO BOTFONTEIN DRIVE, INTO VAN RIEBEECK WAY, INTO BRIGHTON WAY, LANGEBERG WAY, LEFT INTO WELLINGTON WAY, INTO R302, ALONG R302 TO MALMESBURY, INTO N7, ALONG N7 TO VAN RHYNSDORP, LEFT INTO VAN RIEBEECK STREET, LEFT INTO TROE-TROE STREET, RIGHT INTO RESIDENTIAL STREET, INTO R27, ALONG R27 TO CALVINIA, RIGHT INTO HOPE STREET, LEFT INTO STATION STREET, RIGHT INTO HOFMEYER STREET, LEFT INTO STATION STREET, RIGHT INTO HOFMEYER STREET, LEFT INTO STATION STREET, RIGHT INTO MAIN ROAD, ALONG R64 TO KAKAMAS, INTO R359 TO AUGRABIES, INTO R359 TO KAKAMAS, LEFT AT TURN-OFF TO RIEMVASMAAK, LEFT TOWARDS KEIMOES, INTO MAIN ROAD, LEFT INTO R64 TO UPINGTON AND RETURN ALONG THE SAME ROUTE.

THIS OPERATING LICENCE HAS ALREADY BEEN USED FOR SCRAPPING/RECAPITALISATION AND A SECOND APPLICATION FOR SCRAPPING MAY NOT BE MADE WITH THIS OPERATING LICENCE.

OP.8381161. (2) UNITRANS PASSENGER PTY LTD ID NO 196800869907. (3) DISTRICT: VREDENDAL. POSTAL ADDRESS: PO BOX 817, EPPING INDUSTRIAL, CAPE TOWN, 7475. (4) NEW APPLICATION. (5) 1 X 70 PASSENGERS. (6) THE CONVEYANCE OF OTHER. (7) AUTHORITY: STAFF SERVICE

THE CONVEYANCE OF STAFF OF TRONOX WHICH TRADES AS NAMAQUA SAND FROM PICK-UP POINTS WITHIN THE DISTRICT AREA MATZIKAMA MUNICIPALITY WHICH INCLUDES LUDTSVILLE, VREDENDAL, VREDENDAL NORTH, BRANDSE BAAI AND NUWERUSRETURN TO THEIR PLACE OF EMPLOYMENT AND RETURN. TIMETABLE (MON - SUN)

00H30 - 23H59 THE CONVEYANCE OF PERSONS ON A PARTICULAR BUS ROUTE

ROUTE

DEPART FROM DEPOT, RIGHT INTO VERKEER STREET-STOP1 CORNER OF VERKEER & SUIKERHOEK STREET, RIGHT INTO SUIKERHOEK- STOP 2 CORNER OF GYPSUM SLOT, LEFT INTO DOLOMITE - STOP 3 CORNER OF ZIRCON. PROCEED DOWN DOLOMITE - STOP 4 CORNER OF GOETHITE STREET. TURN LEFT INTO KWASIET STREET - STOP 5 CORNER ZIRCON & KWARTSIET STREET. PROCEED TO SUIKERHOEK STREET, TURN RIGHT THEN LEFT IN VERKEER STREET UNTIL STATION ROAD. TURN RIGHT INTO STATION ROAD PROCEED TO MUSKADEL STREET, LEFT AND AGAIN LEFT INTO PALOMINO ROAD- STOP 6 CORNER BARKLINKA. LEFT INTO BARKLINKA AND RIGHT INTO GRENACH CRESENT. STOP 7- PROCEED ALONG BAKLINKA. STOP 8-CNR RIESLING STREET RIGHT INTO MUSKADEL STREET UP TO STATION ROAD LEFT. STOP 9 -N.L.K. PROCEED TO CROSSING RIGHT INTO MAIN ROAD R363 AND PROCEED TILL KOEKENAAP CROSSING.STOP10. CONTINUE WITH R363 TO NUWERUS FOR 3 KILOMETERS TO KOEKENAP CROSSING.STOP11. R227 TILL BRANDSE BAAI. MAIN ROAD BECOMES R2232. RETURN ROUTE IN THE OPPOSITE DIRECTION TIME TABLE : DEPART LUDTSVILLE- 06H15 ARRIVE BRANDSE BAAI- 07H25 DEPART BRANDSE BAAI- 08H05 ARRIVE LUTZVILLE- 08H55 DEPART LUTZVILLE - 18H10 ARRIVE BRANDSE BAAI- 19H15 DEPART BRANDSE BAAI- 20H05 ARRIVE LUTZVILLE -20H55 **ROUTE 2** DEPART DEPOT IN VERKEER STREET, RIGHT INTO SUIKERHOEK STREET. STOP 1. CORNER KWARSIET STREET, PROCEED TO DOLOMITE, LEFT . STOP.2. CORNER ZURCON PROCEED TO CORNER GOETHITE. STOP 3- LEFT INTO KWARTSIET STREET RIGHT INTO SUIKERHOEK STREET TO VERKEER STREET. LEFT AND PROCEED TO STATION ROAD, RIGHT AND PROCEED TO N.L.K(NAMAKWALAND'S ARGRICULTURAL CO-OP)- ASTOP 4. RIGHT INTO R 363 TO KOEKEHOOP CROSSING. STOP -5. CONTINUE WITH R363 TO NUWERUS FOR 3 KILOMETERS AFTER WHICH IT BECOMES R227 FROM KOTZERUS TO BRANDSE BAAI R2232. RETURN ROUTE IN OPPOSITE DIRECTION. TIME TABLE. DEPART LUTZVILLE- 06H30 ARRIVE BRANDSE BAAI- 07H25 DEPART BRANDSE BAAI-16H05 ARRIVE LUTZVILLE- 16H55. DEPART THE DEPOT IN VERKEER STREET, RIGHT INTO STATION ROAD TO MUSKADEL STREET LEFT , LEFT INTO PALMINO WAY. STOP.1. CORNER BARLINKA, LEFT INTO BARLINKA, RIGHT INTO GRENACH CRESENT-. STOP2. PROCEED. STOP 3 CORNER RIESLING STREET, RIGHT INTO MUSKADEL STREET TO STATION WAY. LEFT TO N.L.K-STOP.4. PROCEED TO CROSSING OF R363 TO KOEKENOOP CROSSING. STOP.5 PROCEED WITH R 363 TO NUWERUS FOR 3KM TI KOTZERUS R 227 TILL BRANDSE BAAI R 2232. RETURN ROUTE. TIME TABLE. DEPART LUTZVILLE - 06H00 ARRIVE BRANDSE BAAI - 07H25 DEPART BRANDSE BAAI 16H05 ARRIVE LUTZVILLE - 16H55 **ROUTE 4** DEPART VREDENDAL NORTH, VAN DER MESCHT CRESENT- STOP 1. RIGHT INTO VAN RHYN WAY, LEFT INTO PANORAMA STREET, THEN PANORAMA CRESENT- STOP.2. & 3. DEPART AND TURN LEFT INTO PANORAMA STREET, LEFT INTO VAN RHYN WAY. STOP 4-SINGLEQUATERS, DEPART AND TURN LEFT INTO MAIN ROAD. STOP AT T-JUNCTION TURN RIGHT ONTO R 27 AND STOP AT RAILWAY LINE CROSSING. DEPART TURN RIGHT AT TRAFFIC LIGHT IN CHURCH STREET AND PROCEED ALONG R 363 TO LUTZVILLE. CONTINUE ALONG R363 TO M.S.P. FOLLOW ABOVE ROUTE IN REVERSE TO LUTZVILLE TURN LEFT ONTO STATION WAY. STOP AT NL.K. TURN TOWARDS R 363 AND CONTINUE WITH ROUTE BACK TO VREDENDAL AS IN MORNING. AT VREDENDAL- TRAFFIC LIGHT RIGHT INTO VOORTREKKER WAY, RIGHT INTO LONG STREET, STOP. RIGHT INTO PLANIS STREET, LEFT INTO HOSPITAL STREET. STOP. RIGHT FIRST ROAD RIGHT INTO KOPERASIES STREET STOP.. PROCEED TO ENKELKWATIERE IN VREDENDAL NORTH.FOLLOW SAME ROUTE AS IN THE MORNING ROUTE. ARRIVE AT STARTING POINT- VAN DER MESCH CRESENT. TIME TABLE. DEPART VREDENDAL NORTH 06H30 ARRIVE M.S.P 07H15 DEPART M.S.P 16H05 ARRIVE VREDENDAL NOORD 16H45 **ROUTE 5** DEPARTFROM VREDENDAL NORTH, VAN DER MESCH CRESENT, RIGHT AAT R27 CROSSIN RAILWAY LINE INTO VOORTREKKER ROAD, LEFT AT TRAFFIC LIGHT IN CHURCH STREET, RIGHT INTO LONG STREET. STOP 1 DEPART TURN RIGHT. STOP2 PLEIN STREET. LEFT INTO HOSPITAL STREET- STOP 3 & 4 . RIGHT INTO DAM STREET, INTO KOPERASIE- STOP 5. DEPART AND STOP AT ENKELKWATIERE- STOP 6. DEPART ALONG R363 - STOP 8.PRODUCE MARKET IN R 363, PROCEED STRAIGHT TO LUTZVILLE. EXIT R363 RIGHT INTO STATION .STOP 9. AT N.K.K RETURN WITH STATION ROAD RIGHT ONTO R 363 TO KOEKENAAP. STOP.10. PROCEED ALONG R 363 TO M.S.P.

RETURN ROUTE IN OPPOSITE DIRECTION : TIME TABLE DEPART VREDENDAL NORTH 06H30 ARRIVE M.S.P 07H20 DEPART M.S.P 08H10 ARRIVE VREDENDAL NOORD 08H55 DEPART VREDENDAL NORTH 18H30 ARRIVE M.S.P 19H30 DEPART M.S.P 20H00 ARRIVE VREDENDAL NOORD 21H00 DEPART THE DEPOT IN VERKEER STREET, RIGHT INTO STATION ROAD TO MUSKADEL STREET LEFT , LEFT INTO PALMINO WAY. STOP.1. CORNER BARLINKA, LEFT INTO BARLINKA, RIGHT INTO GRENACH CRESENT -. STOP2. PROCEED. STOP 3 CORNER RIESLING STREET, RIGHT INTO MUSKADEL STREET TO STATION WAY. LEFT TO N.L.K-STOP.4. PROCEED TO CROSSING OF R363 TO KOEKENOOP CROSSING. STOP.5 PROCEED WITH R 363 TO NUWERUS FOR 3KM TI KOTZERUS R 227 TILL BRANDSE BAAI R 2232. TIME TABLE DEPART LUTZVILLE - 06H00 ARRIVE BRANDSE BAAI - 07H25 DEPART BRANDSE BAAI 16H05 ARRIVE LUTZVILLE - 16H55 OP.8381164. (2) ROY JAMES ALASTAIR JA ID NO 7009255061081. (3) DISTRICT: CAPE TOWN. POSTAL ADDRESS: 1 VAN RYNEVELD AVENUE, DEVILS PEAK ESTATE, CAPE TOWN, 8001. (4) NEW APPLICATION. (5) 1 X 5 PASSENGERS. (6) THE CONVEYANCE OF OTHER. (7) AUTHORITY: METERED TAXI SERVICE FROM THE HOLDER'S PLACE OF BUSINESS SITUATED AT NO. 1 VAN RYNEVELD AVENUE, DEVILS PEAK ESTATE, CAPE TOWN TO PLACES WITHIN A RADIUS OF 35 KILOMETRES AND RETURN TARIFF INFORMATION: FLAG FALL : R15.00 RATE PER KILOMETRE : R13.00 WAITING TIME PER HOUR : R60.00 OP.8381199. (2) TSILANA ZWELAKE AUSTIN ZA ID NO 6512215619089. (3) DISTRICT: WYNBERG. POSTAL ADDRESS: 26 NDUNA ROAD, BOGWENI, KHAYELITSHA, 7784. (4) NEW APPLICATION. (5) 1 X 16 PASSENGERS. (6) THE CONVEYANCE OF OTHER. (7) AUTHORITY: CHARTER SERVICE FROM PICK-UP POINTS SITUATED WITHIN A RADIUS OF 50 KILOMETRES FROM PLACE OF BUSINESS SITUATED AT NO. 26 NDUNA ROAD, BONGWENI, KHAYALITSHA TO POINTS WITHIN THE REPUBLIC OF SOUTH AFRICA AND RETURN. OP.8381217. (2) AQELAH MAHATEY A ID NO 7409290121082. (3) DISTRICT: WYNBERG. POSTAL ADDRESS: 35 CARVIER SERVICE, PENLYN ESTATE, LANSDOWN, 7780. (4) NEW APPLICATION. (5) 1 X 6 PASSENGERS. (6) THE CONVEYANCE OF OTHER. (7) AUTHORITY: CHARTER SERVICE FROM PICK-UP POINTS SITUATED WITHIN A 400 KILOMETRE RADIUS FROM PLACE OF BUSINESS SITUATED AT 35 CARLIER CRESCENT, PENLYN ESTATE, LANSDOWNE TO POINTS WITHIN THE REPUBLIC OF SOUTH AFRICA AND RETURN. OP.8381218. (2) AQELAH MAHATEY A ID NO 7409290121082. (3) DISTRICT: WYNBERG. POSTAL ADDRESS: 35 CARVIER SERVICE, PENLYN ESTATE, LANSDOWN, 7780. (4) NEW APPLICATION. (5) 1 X 13 PASSENGERS. (6) THE CONVEYANCE OF OTHER. (7) AUTHORITY: CHARTER SERVICE FROM PICK-UP POINTS SITUATED WITHIN A 400 KILOMETRE RADIUS FROM PLACE OF BUSINESS SITUATED AT 35 CARLIER CRESCENT, PENLYN ESTATE, LANSDOWNE TO POINTS WITHIN THE REPUBLIC OF SOUTH AFRICA AND RETURN. OP.8381219. (2) AQELAH MAHATEY A ID NO 7409290121082. (3) DISTRICT: WYNBERG. POSTAL ADDRESS: 35 CARVIER SERVICE, PENLYN ESTATE, LANSDOWN, 7780. (4) NEW APPLICATION. (5) 1 X 13 PASSENGERS. (6) THE CONVEYANCE OF OTHER. (7) AUTHORITY: CHARTER SERVICE

FROM PICK-UP POINTS SITUATED WITHIN A 400 KILOMETRE RADIUS FROM PLACE OF BUSINESS SITUATED AT 35 CARLIER CRESCENT, PENLYN ESTATE, LANSDOWNE TO POINTS WITHIN THE REPUBLIC OF SOUTH AFRICA AND RETURN.

OP.8381232. (2) NAGELS SAFECAB TRANSPORT ID NO 199600579823. (3) DISTRICT: KIMBERLEY. POSTAL ADDRESS: P O BOX 53215, KENILWORTH, KENILWORTH, 7745. (4) NEW APP (LATE RENEWAL). (5) 1 X 13 PASSENGERS. (6) THE CONVEYANCE OF OTHER. (7) AUTHORITY: CHARTER SERVICE

FROM PLACE OF BUSINESS AT NO 35 WETTON ROAD, KENILWOTH WITHIN A RADIUS OF 20 KILOMETRES TO POINTS WITHIN THE WESTERN CAPE AND RETURN.

OP.8381236. (2) MAYEKE NOMABELE ANGELINA NA ID NO 5204110653089. (3) DISTRICT: WYNBERG. POSTAL ADDRESS: D540 QUMBU ROAD, NYANGA, 7755. (4) ADDITIONAL AUTHORITY, PERMIT NO. 1876261/0 FROM MAYEKE NOMABELE ANGELINA NA (15 X PASSENGERS, DISTRICT: WYNBERG). (5) 1 X 15 PASSENGERS. (6) THE CONVEYANCE OF TAXI PASSENGERS. (7) AUTHORITY:

Permit No. 1876261/0 ADDITIONAL AUTHORITY

MINIBUS TAXI SERVICE

1 BELLVILLE - DURBANVILLE

FROM TAXI RANK AT BELLVILLE, LEFT INTO STATION ROAD, RIGHT INTO DURBAN ROAD WHICH BECOMES WILLIE VAN SCHOOR ROAD, LEFT INTO BILL BEZUIDENHOUT ROAD, RIGHT INTO TYGER VALLEY CENTRE, RIGHT INTO OLD OAK ROAD, LEFT INTO DURBANVILLE ROAD, RIGHT INTO WELLINGTON ROAD, LEFT INTO NEW STREET, RIGHT INTO DURBANVILLE TAXI RANK AND RETURN ALONG THE SAME ROUTE. 2 BELLVILLE - NYANGA

FROM TAXI RANK AT BELLVILLE, RIGHT INTO CHARL MALAN STREET, RIGHT INTO BELLRAIL ROAD, RIGHT INTO MODDERDAM ROAD, LEFT INTO BORCHARDS QUARRY ROAD, RIGHT INTO NY 108, LEFT INTO OWEN ROAD, LEFT INTO MILLERS ROAD, RIGHT INTO ZWELITSHA DRIVE, RIGHT INTO SITHANDATHU ROAD TO NYANGA TAXI RANK AND RETURN ALONG THE SAME ROUTE. 4 BELLVILLE - MOWBRAY

FROM THE TAXI RANK AT BELLVILLE, RIGHT INTO CHARL MALAN STREET, RIGHT INTO BELLRAIL ROAD, RIGHT INTO MODDERDAM ROAD WHICH BECOMES DUINEFONTEIN ROAD, RIGHT INTO KLIPFONTEIN ROAD, ALONG KLIPFONTEIN ROAD WHICH BECOMES DURBAN ROAD TO TAXI RANK AT MOWBRAY RAILWAY STATION AND RETURN ALONG THE SAME ROUTE.

40 BELLVILLE - WALLACEDENE

FROM TAXI RANK AT BELLVILLE RAILWAY STATION, RIGHT INTO CHARL MALAN STREET, RIGHT INTO VOORTREKKER ROAD, LEFT INTO OLD PAARL ROAD PAST BRACKENFELL, NORTHPINE, SCOTTSDENE TO WALLACEDENE TURN-OFF TO TAXI RANK WALLACEDENE AND RETURN ALONG THE SAME ROUTE. **175 BELLVILLE - EVERSDAL**

FROM TAXI RANK IN BELLVILLE, INTO CHARL MALAN STREET, RIGHT INTO VOORTREKKER ROAD, LEFT WITH OLD PAARL ROAD, LEFT INTO BILL BEZUDENHOUT AVENUE, RIGHT INTO SUIKERBOSSIE STREET, LEFT INTO OLD OAK ROAD, RIGHT INTO PANORAMA ROAD, LEFT INTO MOUNTAINVIEW, RIGHT INTO EDELWEIS STREET, RIGHT INTO KENDAL ROAD, RIGHT INTO SONDAL CROSS EVERSDAL ROAD INTO MOPANIE STREET, LEFT INTO BETHANIE STREET, RIGHT INTO VYEBOOM STREET, EVERSDAL AND RETURN AS FOLLOW: RIGHT INTO HEBRON STREET CROSS EVERSDAL ROAD, INTO CHANTELEUR CROSS MOUNTANVIEW INTO PANORAM ROAD CROSS OLD PAARL ROAD, INTO SONNEBLOM STREET, LEFT INTO BILL BEZUIDENHOUT, RIGHT INTO OLD PAARL ROAD, RIGHT INTO VOORTREKKER ROAD, LEFT INTO CHARL MALAN STREET TO TAXI RANK IN BELLVILLE RAILWAY STATION. 601 BELLVILLE - WELGEMOED

FROM TAXI RANK AT BELLVILLE, INTO STATION ROAD, RIGHT INTO DURBAN ROAD, LEFT INTO AJ WEST ROAD, LEFT INTO MARKET STREET, RIGHT INTO LANDROS STREET, LEFT INTO VOORTREKKER ROAD, RIGHT INTO LINCOLN AVENUE, LEFT INTO FRANS CONRADIE DRIVE, RIGHT INTO MIKE PIENAAR DRIVE, LEFT AT KARL BREMER TO DROP-OFF AND PICK-UP, LEFT INTO MIKE PIENAAR, INTO JIP DE JAGER DRIVE, RIGHT INTO VAN RIEBEECKHOF ROAD TO WELGEDACHT, WELGEMOED TO DROP-OFF AND PICK-UP ONLY AND RETURN ALONG THE SAME ROUTE. 602 BELLVILLE - WELGEMOED

FROM TAXI RANK AT BELLVILLE, INTO STATION ROAD, RIGHT INTO DURBAN ROAD, LEFT INTO AJ WEST ROAD, LEFT INTO MARKET STREET, RIGHT INTO LANDROS STREET, LEFT INTO VOORTREKKER ROAD, RIGHT INTO LINCOLN AVENUE, LEFT INTO HENDRIK VERVOED ROAD, RIGHT INTO JIP DE JAGER DRIVE, RIGHT INTO VAN RIEBEECKHOF ROAD TO WELGEDACHT, WELGEMOED TO DROP-OFF AND PICK-UP ONLY AND RETURN ALONG THE SAME ROUTE.

124 BELLVILLE - CAPE TOWN

FROM TAXI RANK IN SUID STREET BELLVILLE, RIGHT INTO CHARL MALAN STREET, LEFT INTO VOORTREKKER ROAD, ALONG VOORTREKKER ROAD THROUGH PAROW, GOODWOOD, MAITLAND AND SALT RIVER, INTO RUSSEL STREET, RIGHT INTO SIR LOWRY ROAD, RIGHT INTO OSWALD PIROW STREET TO TOP DECK CAPE TOWN RAILWAY STATION CAPE TOWN AND RETURN ALONG THE SAME ROUTE. (DROP-OFF ONLY) F77 BELLVILLE - MITCHELLS PLAIN

FROM TAXI RANK IN BELLVILLE, INTO CHARL MALAN STREET, RIGHT INTO VOORTREKKER ROAD, RIGHT INTO R300, ALONG R300, LEFT INTO AZ BERMAN ROAD, RIGHT INTO IMPERIAL ROAD, RIGHT INTO FIRST AVENUE TO MITCHELLS PLAIN TAXI RANK MITCHELLS PLAIN AND RETURN ALONG THE SAME ROUTE. M42 BELLVILLE - EAST LONDON

FROM BELLVILLE VIA PAARL, WORCESTER, TOUWSRIVER, LAINGSBURG, LEEU GAMKA, BEAUFORT WEST, ABERDEEN, PEARSTON, SOMERSET EAST, COOKHOUSE, ADELAIDE, FORT BEAUFORT, ALICE, MIDDELDRIFT, KEISKAMMAHOEK, KING WILLIAM'S TOWN, BISHO TO EAST LONDON AND RETURN ALONG THE SAME ROUTE. 405 BELLVILLE - BLOEKOMBOS

FROM BELLVILLE TAXI RANK BELLVILLE, INTO CHARL MALAN STREET, RIGHT INTO VOORTREKKER ROAD, LEFT INTO OLD PAARL ROAD, RIGHT INTO BOTFONTEIN ROAD, LEFT INTO BOESAK STREET, RIGHT INTO FIRST GATE AT WALLACEDENE, INTO SECOND GATE AT BLOEKOMBOS AND RETURN ALONG THE SAME ROUTE. G30 BELLVILLE - UMTATA

FROM TAXI RANK AT BELLVILLE IN CHARL MALAN STREET RIGHT INTO VOORTREKKER STREET LEFT ONTO R300 RIGHT ONTO N1 ALONG N1 PROCEED UNTIL BEAUFORT WEST RIGHT ONTO R61 ALONG R61 AND PROCEED UNTIL ABERDEEN LEFT ONTO R57 AND PROCEED UNTIL GRAAF-REINET RIGHT ONTO R62 ALONG R61 UNTIL TAXI RANK AT UMTATA AND RETURN ALONG THE SAME ROUTE. J23 BELLVILLE - EAST LONDON

FROM BELLVILLE TAXI RANK INTO CHARL MALAN, RIGHT VOORTREKKER ROAD, RIGHT R300, LEFT N2, PROCEED ON N2 PAST SOMERST WEST, GRABOUW, CALEDON, RIVIERSONDEREND, RIVERSDAL, MOSSEL BAY, GEORGE, KNYSNA, PLETTENBERG BAY, HUMANSDORP, PORT ELIZABETH, GRAHAMSTOWN ONTO R72, ALONG R72 TO TAXI RANK IN EAST LONDON AND RETURN ALONG THE SAME ROUTE. K92 BELLVILLE - STELLENBOSCH

FROM BELLVILLE INTERCHANGE LEFT INTO MODDERDAM ROAD, RIGHT INTO VOORTREKKER ROAD, THAT BECOMES STRAND STREET, LEFT INTO LABELLA ROAD, RIGHT INTO BOTTELARY ROAD, RIGHT ONTO R304, JOINS BIRD ROAD, TO TAXI RANK AND RETURN ALONG THE SAME ROUTE. P51 BELLVILLE - LANGA

FROM BELLVILLE TAXI RANK, CHARL MALAN STREET, LEFT VOORTREKKER ROAD, LEFT VANGUARD DRIVE, RIGHT TO LANGA TAXI RANK AND RETURN ALONG THE SAME ROUTE. K57 BELLVILLE - LOWER CROSS ROADS

FROM TAXI RANK AT BELLVILLE RIGHT INTO CHARL MALAN STREET RIGHT INTO BELLRAIL ROAD RIGHT INTO MODDERDAM ROAD LEFT INTO BORCHARDS QUARRY ROAD RIGHT INTO NY108 LEFT INTO OWEN ROAD LEFT ONTO M5 DRIVE PROCEED TO PHILLIPI NGULUBE ROAD LEFT SYMPHONY ROAD PROCEED RIGHT STOCK ROAD LEFT NGWEBEBA ROAD AND RETURN THE SAME ROUTE. Q56 BELLVILLE - LOWER CROSS ROADS

FROM BELLVILLE INTERCHANGE MODDERDAM ROAD LEFT STELLENBOSCH ROAD RIGHT TO M171 TO SYMPHONY WAY TURN LEFT NONDLWANA ROAD NTLOYIYA ROAD RIGHT QAQNZI STREET LEFT TO LOWER CROSS ROADS TAXI RANK. P72 BELLVILLE - SAMORA

FROM BELLVILLE INTERCHANGE RIGHT INTO BELLRAIL ROAD, ROBERT SOBUKWE ROAD, LEFT INTO BORCHARDS QUARRY, RIGHT MILLER N5, RIGHT NY 6, LEFT NY 108, LEFT NY 1. RIGHT LANSDOWNE LEFT IN DUINEFONTEIN EXTENSION. LEFT INTO VANGUARD DRIVE, LEFT INTO OLIVER TAMBO DRIVE TO RANK AND RETURN ALONG THE SAME ROUTE.

P73 BELLVILLE - GUGULETHU

FROM BELLVILLE INTERCHANGE, RIGHT BELLRAIL ROAD, MODDERDAM ROAD, LEFT BORCHARDS QUARRY RIGHT NY 5, NY 6, LEFT NY 108, LEFT NY 1 TO GUGULETHU TAXI RANK AND RETURN ALONG THE SAME ROUTE. P54 BELLVILLE - CAPE GATE MALL

FROM BELLVILLE PUBLIC TRANSPORT INTERCHANGE, RIGHT INTO CHARL MALAN LEFT VOORTREKKER RIGHT INTO DURBAN ROAD, RIGHT INTO N1, LEFT INTO OKAVANGO ROAD, RIGHT INTO CAPE GATE CENTRE AND RETURN ALONG THE SAME ROUTE. P55 BELLVILLE - TYGER VALLEY MALL VIA TYGER WATERFRONT

FROM BELLVILLE PUBLIC TRANSPORT INTERCHANGE, LEFT INTO BELLRAIL ROAD, RIGHT INTO CHARL MALAN, LEFT VOORTREKKER ROAD, RIGHT INTO DURBAN ROAD, LEFT INTO BILL BEZUIDENHOUT, RIGHT INTO FRANS CONRADIE, (DROP OFF ONLY AT WOODBRIDGE SHOPPING CENTRE AND TYGER WATERFRONT AREA, RIGHT INTO TYGER VALLEY MALL AND RETURN ALONG THE SAME ROUTE. P56 BELLVILLE - VREDEKLOOF

FROM BELLVILLE PUBLIC TRANSPORT INTERCHANGE, BELLRAIL ROAD, LEFT MODDERDAM ROAD, RIGHT VOORTREKKER ROAD, LEFT INTO OLD PAARL, LEFT INTO BILL BEZUIDENHOUT, RIGHT INTO SUIKERBOSSIE ROAD, LEFT INTO OLD OAK, RIGHT INTO EVERSDAL/STELLENRYK, RIGHT INTO DE BRON, RIGHT INTO VREDEKLOOF, LEFT INTO BOULEVARD ROAD, RIGHT INTO DE BRON ROAD AND RETURN ALONG THE SAME ROUTE. J33 BELLVILLE - CENTURY CITY VIA N1

FROM BELLVILLE TAXI RANK INTO SOUTH STREET, RIGHT INTO DURBAN ROAD, LEFT ONTO N1 FREEWAY, LEFT INTO SABLE ROAD, RIGHT INTO RATANGA ROAD AND RIGHT INTO CENTURY CITY TAXI RANK AND RETURN ALONG THE SAME ROUTE. F43 BELLVILLE - ATLANTIS

FROM TAXI RANK AT BELLVILLE RAILWAY STATION BELLVILLE, INTO SOUTH ROAD, RIGHT INTO DURBAN ROAD, ALONG DURBAN ROAD WHICH BECOMES WILLIE VAN SCHOOR ROAD. ALONG WILLIE VAN SCHOOR ROAD WHICH BECOMES DURBANVILLE ROAD. ALONG DURBANVILLE ROAD, AT CIRCLE IN DURBANVILLE INTO KOEBERG ROAD, INTO ADDERLEY STREET, INTO R304, ALONG R304 TO ATLANTIS, LEFT INTO REYGERSDAL ROAD, RIGHT INTO WESFLEUR CIRCLE, LEFT INTO TAXI RANK AT WESFLEUR ATLANTIS AND RETURN ALONG THE SAME ROUTE. **Q74 BELLVILLE - CERES**

FROM BELLVILLE TAXI RANK CHARL MALAN ROAD, VOORTREKKER ROAD, R300, N1, KLAPMUTS ROAD TO WELLINGTON ROAD, R303 PAST HERMON, TULBAGH, WOLSELY TO CERES AND RETURN ALONG THE SAME ROUTE. DROP OFF ONLY. N73 BELLVILLE - DU NOON

FROM BELLVILLE TAXI RANK INTO CHARL MALAN LEFT INTO VOORTREKKER RIGHT INTO DURBAN ROAD INTO FRANS CONRADIE INTO MCINTYRE, INTO PLATTEKLOOF ROAD INTO POTSDAM INTO DU NOON TAXI RANK AND RETURN ALONG THE SAME ROUTE. R94 BELLVILLE - ROBERTSON

FROM BELLVILLE STATION TRANSPORT INTERCHANGE OFF BELLRAIL ROAD, LEFT INTO BELLRAIL ROAD, RIGHT INTO CHARL MALAN STREET, LEFT INTO VOORTREKKER ROAD, RIGHT INTO DURBAN ROAD (NO PICK UP & DROP OFFS) RIGHT ONTO N1 OFF-RAMP ONTO THE N1 VIA HOOG STREET, LEFT INTO HOOG STREET VIA WORCESTER VIA R60 RIGHT INTO ROBERTSON TAXI RANK AND RETURN ALONG THE SAME ROUTE. H56 BELLVILLE - HERMANUS

FROM TAXI RANK AT BELLVILLE CHARL MALAN STREET RIGHT INTO VOORTREKKER STREET RIGHT INTO R300 LEFT INTO N2 ALONG N2 TO SOMERSET WEST, GRABOUW, BOTRIVER LEFT INTO HAWSTON, ZWELIHLENA HERMANUS TAXI RANK AND RETURN ALONG THE SAME ROUTE. H57 BELLVILLE - WORCESTER

FROM TAXI RANK AT BELLVILLE LEFT INTO CHARL MALAN STREET RIGHT INTO VOORTREKKER STREET LEFT INTO R300 KUILSRIVER NATIONAL ROAD RIGHT N1 PASS PAARL TILL FIRST ROBOT TILL WORCESTER TURN RIGHT INTO BRANDWEG ROAD ALONG RABIE AVENUE LEFT INTO TULBACH STREET TILL TAXI RANK AT THE CORNER OF BARING AND TULBACH STREET AT WORCESTER AND RETURN ALONG THE SAME ROUTE. K91 BELLVILLE - GEORGE

FROM BELLVILLE INTERCHANGE, RIGHT INTO VOORTREKKER ROAD, R300, N2, SOMERSET WEST, GRABOUW, CALEDON, HEIDELBERG, MOSSEL BAY TO GEORGE TAXI RANK AND RETURN ALONG THE SAME ROUTE. T7 BELLVILLE - STERKSPRUIT

The beleville of endo

FROM BELLVILLE STATION TRANSPORT INTERCHANGE OFF BELLRAIL ROAD, LEFT INTO BELLRAIL ROAD, RIGHT INTO CHARL MALAN STREET, LEFT INTO VOORTREKKER ROAD, RIGHT INTO DURBAN ROAD (NO PICK UP AND DROP OFFS) RIGHT ONTO N1 OFF-RAMP ONTO THE N1, VIA PAARL, WORCESTER, LAINGSBURG, BEAUFORT WEST, THREE SISTERS, RICHMOND, HANOVER, VENTERSTAD, BURGERSDORP, ALIWAL NORTH TO STERKSPRUIT AND RETURN ALONG THE SAME ROUTE. T11 BELLVILLE - MATATIELE

FROM BELLVILLE STATION TRANSPORT INTERCHANGE OFF BELLRAIL ROAD, LEFT INTO BELLRAIL ROAD, RIGHT INTO CHARL MALAN STREET, LEFT INTO VOORTREKKER ROAD, RIGHT INTO DURBAN ROAD, (NO PICK UP AND DROP OFFS) RIGHT ONTO N1 OFF-RAMP ONTO N1, VIA PAARL, WORCESTER, LAINGSBURG, BEAUFORT WEST, THREE SISTERS, RICHMOND, HANOVER, MIDDELBURG, STEYNSBURG, MOLTENO, DORDRECHT, ELLIOT, UGIE, MACLEAR, MOUNT FLETCHER TO MATATIELE AND RETURN ALONG THE SAME ROUTE. T12 BELLVILLE - CALA

FROM BELLVILLE STATION TRANSPORT INTERCHANGE OFF BELLRAIL ROAD, LEFT INTO BELLRAIL ROAD, RIGHT INTO CHARL MALAN STREET, LEFT INTO VOORTREKKER ROAD, RIGHT INTO DURBAN ROAD, (NO PICK UP AND DROP OFFS) RIGHT ONTO N1 OFF-RAMP ONTO THE N1, VIA PAARL, WORCESTER, LAINGSBURG, BEAUFORT WEST, ABERDEEN, GRAAFF REINET, CRADOCK, TARKASTAD, QUEENSTOWN, LADY FRERE TO CALA AND RETURN ALONG THE SAME ROUTE.

T13 BELLVILLE - WILLOWVALE

FROM BELLVILLE STATIONTRANSPORT INTERCHANGE OFF BELLRAIL ROAD, LEFT INTO BELLRAIL ROAD, RIGHT INTO CHARL MALAN STREET, LEFT INTO VOORTREKKER ROAD, RIGHT INTO DURBAN ROAD, (NO PICK UP AND DROP OFFS) RIGHT ONTO N1 OFF-RAMP ONTO THE N1, VIA PAARL, WORCESTER, LAINGSBURG, BEAUFORT WEST, ABERDEEN, GRAAFF REINET, CRADOCK, TARKASTAD, QUEENSTOWN, COFIMVABA, TSOMO, NGQAMKWE, CENTANE TO WILLOWVALE AND RETURN ALONG THE SAME ROUTE. T3 BELLVILLE - MATATIELE

FROM BELLVILLE STATION TRANSPORT INTERCHANGE OFF BELLRAIL ROAD, LEFT INTO BELLRAIL ROAD, RIGHT INTO CHARL MALAN STREET, LEFT INTO VOORTREKKER ROAD, RIGHT INTO DURBAN ROAD, (NO PICK UP AND DROP OFFS) RIGHT ONTO N1 OFF-RAMP ONTO THE N1 VIA PAARL, WORCESTER, LAINGSBURG, BEAUFORT WEST, ABERDEEN, GRAAFF REINET, MIDDELBURG, STEYNSBURG, MOLTENO, DORDRECHT, INDWE, ELLIOT, UGIE, MACLEAR, MOUNT FLETCHER TO MATATIELE AND RETURN ALONG THE SAME ROUTE. T4 BELLVILLE - MATATIELE

FROM BELLVILLE STATION TRANSPORT INTERCHANGE OFF BELLRAIL ROAD, LEFT INTO BELLRAIL ROAD, RIGHT INTO CHARL MALAN STREET, LEFT INTO VOORTREKKER ROAD, RIGHT INTO DURBAN ROAD, (NO PICK UP AND DROP OFFS) RIGHT ONTO N1 OFF-RAMP ONTO THE N1, VIA PAARL, WORCESTER, LAINGSBURG, BEAUFORT WEST, ABERDEEN, GRAAFF REINET, CRADOCK, TARKASTAD, QUEENSTOWN, LADY FRERE, CALA, ELLIOT, UGIE, MACLEAR, MOUNT FLETCHER TO MATATIELE AND RETURN ALONG THE SAME ROUTE. T5 BELLVILLE - UMTATA

FROM BELLVILLE STATION TRANSPORT INTERCHANGE OFF BELLRAIL ROAD, LEFT INTO BELLRAIL ROAD, RIGHT INTO CHARL MALAN STREET, LEFT INTO VOORTREKKER ROAD, RIGHT INTO DURBAN ROAD, (NO PICK UP AND DROP OFFS) RIGHT ONTO N1 OFF-RAMP ONTO THE N1, VIA PAARL, WORCESTER, LAINGSBURG, BEAUFORT WEST, ABERDEEN, GRAAFF REINET, MIDDELBURG, STEYNSBURG, CRADOCK, SADA, QUEENSTOWN, LADY FRERE, COFIMVABA, TSOMO, ENGCOBO, DORDRECHT, INDWE, UGIE, MACLEAR, TSOLO, QUMBU, MOUNT FRERE, MOUNT FLETCHER, MATATIELE, KOKSTAD, PEARSTON, ADELAIDE, FORT BEAUFORT, ALICE, PEDDIE, KING WILLIAMSTOWN, EAST LONDON, BUTTERWORTH, CENTANE, IDUTYWA, WILLOWVALE TO UMTATA AND RETURN ALONG THE SAME ROUTE. T6 BELLVILLE - KING WILLIAMS TOWN

FROM BELLVILLE STATION TRANSPORT INTERCHANGE OFF BELLRAIL ROAD, LEFT INTO BELLRAIL ROAD, RIGHT INTO CHARL MALAN STREET, LEFT INTO VOORTREKKER ROAD, RIGHT INTO DURBAN ROAD, (NO PICK UP AND DROP OFFS) RIGHT ONTO N1 OFF-RAMP ONTO THE N1, VIA PAARL, WORCESTER, LAINGSBURG, BEAUFORT WEST, ABERDEEN, GRAAFF REINET, CRADOCK, TARKASTAD, QUEENSTOWN, CATHACART, STUTTERHEIM TO KING WILLIAMS TOWN AND RETURN ALONG THE SAME ROUTE. K90 BELLVILLE - KING WILLIAM'S TOWN

BELLVILLE - CHARL MALAN RIGHT VOORTREKKER ROAD LEFT R300 - RIGHT N1 PROCEED OVER N1 PAST PAARL, WORCESTER, DE DOORNS, TOUWSRIVER, LAINGSBURG, BEAUFORT WEST, RIGHT ONTO R61 PAST ABERDEEN, GRAAFF REINET, PROCEED PAST BEDFORD, ADELAIDE, FORT BEAUFORT, PROCEED OVER R63 TURN - LEFT HIGH STREET TO ALICE TAXI RANK. LEFT R63 TO KEISKAMMAHOEK TAXI RANK OPPOSITE POST OFFICE, PROCEED WITH R352 TO TANDALA, LEFT N2. PROCEED ALONG N2 RIGHT TO WELLINGTON STREET TO KING WILLIAM'S TOWN TAXI RANK AND RETURN ALONG THE SAME ROUTE. T8 BELLVILLE - LADY FRERE

FROM BELLVILLE SATION TRANSPORT INTERCHANGE OFF BELLRAIL ROAD, LEFT INTO BELLRAIL ROAD, RIGHT INTO CHARL MALAN STREET, LEFT INTO VOORTREKKER ROAD, RIGHT INTO DURBAN ROAD, (NO PICK UP AND DROP OFFS) RIGHT ONTO N1 OFF-RAMP ONTO THE N1, VIA PAARL, WORCESTER, LAINGSBURG, BEAUFORT WEST, ABERDEEN, GRAAFF REINET, CRADOCK, TARKASTAD, QUEENSTOWN TO LADY FRERE AND RETURN ALONG THE SAME ROUTE. T10 BELLVILLE - IDUTYWA

FROM BELLVILLE STATION TRANSPORT INTERCHANGE OFF BELLRAIL ROAD, LEFT INTO BELLRAIL ROAD, RIGHT INTO CHARL MALAN STREET, LEFT INTO VOORTREKKER ROAD, RIGHT INTO DURBAN ROAD, (NO PICK UP AND DROP OFFS) RIGHT ONTO N1 OFF-RAMP ONTO THE N1, VIA PAARL, WORCESTER, LAINGSBURG, BEAUFORT WEST, ABERDEEN, GRAAFF REINET, CRADOCK, TARKASTAD, QUEENSTOWN, COFIMVABA, TSOMO, NGQAMAKWE, BUTTERWORTH TO IDUTYWA AND RETURN ALONG THE SAME ROUTE. V89 BELLVILLE - VREDENDAL

FROM BELLVILLE STATION TRANSPORT INTERCHANGE OFF BELLRAIL ROAD, LEFT INTO BELLRAIL ROAD, RIGHT INTO CHARL MALAN STREET, LEFT INTO VOORTREKKER ROAD, RIGHT INTO DURBAN ROAD, (NO PICK UP & DROP OFFS) LEFT ONTO N1 OFF- RAMP ONTO THE N1, PROCEED ALONG THE N1 RIGHT ONTO N7 OFF-RAMP ONTO N7 PROCEED STRAIGHT ALONG THE N7 TOWARDS MALMESBURY, MOORREESBURG, PIKETBERG, CITRUSDAL, CLANWILLIAMS TOWN, KLAWER TO VREDENDAL AND RETURN ALONG THE SAME ROUTE.

U61 BELLVILLE - BONNIEVALE

FROM BELLVILLE STATION TRANSPORT, LEFT INTO BELLRAIL ROAD, RIGHT CHARL MALAN, LEFT INTO VOORTREKKER ROAD, RIGHT INTO DURBAN ROAD, RIGHT ONTO N1 OFF - RAMP ONTO N1 PROCEED STRAIGHT ALONG THE N1 TO PAARL, WORCESTER, ROBERTSON PAST ASHTON TURN RIGHT TO BONNIEVALE AND RETURN ALONG THE SAME ROUTE.

U64 BELLVILLE - DURBAN

FROM BELLVILLE STATION TRANSPORT, LEFT INTO BELLRAIL ROAD, RIGHT CHARL MALAN, LEFT INTO VOORTREKKER ROAD, RIGHT INTO DURBAN ROAD, RIGHT ONTO N1 OFF - RAMP ONTO N1 PROCEED STRAIGHT ALONG THE N1 TO PAARL, WORCESTER, LAINGSBURG, BEAUFORT WEST, RICHMOND, HANOVER, MIDDELBURG, STEYNSBURG, MOLTENO, DODRECHT, INDWE, ELLIOT, UGIE, MACLEAR, MOUNT FLETCHER, MATATIELE, KOKSTAD TO DURBAN AND RETURN ALONG THE SAME ROUTE. T16 BELLVILLE - PORT ELIZABETH

FROM BELLVILLE STATION TRANSPORT INTERCHANGE OFF BELLRAIL ROAD, LEFT INTO BELLRAIL ROAD, RIGHT INTO CHARL MALAN STREET, LEFT INTO VOORTREKKER ROAD, RIGHT INTO DURBAN ROAD, (NO PICK UP AND DROP OFFS) RIGHT ONTO N1 OFF-RAMP ONTO THE N1, VIA PAARL, WORCESTER, ASHTON, SWELLENDAM, HEIDELBERG, GEORGE, KNYSNA, PLETTENBERG BAY TO PORT ELIZABETH AND RETURN ALONG THE SAME ROUTE. T14 BELLVILLE - UMTATA

FROM BELLVILLE STATION TRANSPORT INTERCHANG OFF BELLRAIL ROAD, LEFT INTO BELLRAIL ROAD, RIGHT INTO CHARL MALAN STREET, LEFT INTO VOORTREKKER ROAD, RIGHT INTO DURBAN ROAD, (NO PICK UP AND DROP OFFS) RIGHT ONTO N1 OFF-RAMP ONTO THE N1, VIA PAARL, WORCESTER, LAINGSBURG, BEAUFORT WEST, ABERDEEN, GRAAFF REINET, CRADOCK, TARKASTAD, QUEENSTOWN, COFIMVABA, TSOMO, NGQAMAKWE, CENTANE, WILLOWVALE, IDUTYWA, ELLIOTDALE, MQANDULI TO UMTATA AND RETURN ALONG THE SAME ROUTE. U59 BELLVILLE - MOORREESBURG

039 BELEVILLE - NIOO

FROM BELLVILLE STATION TRANSPORT, LEFT INTO BELLRAIL ROAD, RIGHT CHARL MALAN, LEFT INTO VOORTREKKER ROAD, RIGHT INTO DURBAN ROAD, LEFT ONTO N1 OFF - RAMP ONTO N1 PROCEED STRAIGHT ALONG THE N1, RIGHT ONTO N7 OFF - RAMP ONTO THE N7 PROCEED STRAIGHT ALONG THE N7 TO MALMESBURY TO MOORREESBURG AND RETURN ALONG THE SAME ROUTE. N88 BELLVILLE - WORCESTER VIA ASHTON

FROM BELLVILLE INTERCHANGE, VOORTREKKER, RIGHT DURBAN ROAD VIA N1, PAARL, WORCESTER, ROBERTSON, MONTAGUE TO ASHTON TAXI RANK AND RETURN ALONG THE SAME ROUTE.

W96 BELLVILLE - NOMZAMO VIA N2 (R102)

FROM BELLVILLE PUBLIC TRANSPORT INTERCHANGE, RIGHT BELRAIL ROAD, PROCEED STRAIGHT ALONG BELRAIL ROAD, LEFT INTO DE LA HAYE AVENUE, RIGHT INTO STRAND ROAD (R102), WHICH BECOMES VAN RIEBEECK ROAD (R102), PROCEED STRAIGHT ALONG VAN RIEBEECK (R102), WHICH BECOMES OLD MAIN ROAD (R102), LEFT ONTO THE N2, PROCEED STRAIGHT ALONG THE N2, TURN RIGHT INTO HLATHI DRIVE, LEFT INTO MICHAEL STREET, PROCEED STRAIGHT ALONG MICHAEL STREET TO NOMZAMO PUBLIC TRANSPORT INTERCHANGE SITUATED C/O MICHAEL AND MANENGELE ROAD, INTERCHANGE AND RETURN ALONG THE SAME ROUTE, WITH CONDITION THAT NO PASSENGERS BE PICKED UP ALONG THE ROUTE. W97 BELLVILLE - NOMZAMO VIA N2, (R300)

FROM BELLVILLE PUBLIC TRANSPORT INTERCHANGE, RIGHT CHARL MALAN STREET, RIGHT INTO VOORTREKKER ROAD (R102), WHICH BECOME STRAND ROAD (R102), TURN RIGHT ONTO R300) OFF-RAMP ONTO KUILSRIVER ROAD (R300), PROCEED STRAIGHT ALONG KUILS RIVER ROAD (R300), LEFT ONTO THE N2, PROCEED STRAIGHT ALONG THE N2, TURN RIGHT INTO HLATHI DRIVE, LEFT INTO SOLOMON STREET WHICH BECOMES MICHAEL STREET, PROCEED STRAIGHT ALONG MICHAEL STREET TO NOMZAMO PUBLIC TRANSPORT INTERCHANGE SITUATED C/O MICHAEL AND MANENGELE ROAD, INTERCHANGE AND RETURN ALONG THE SAME ROUTE. B97 MBEKWENI - BELLVILLE

FROM TAXI RANK IN MBEKWENI, LEFT INTO MPHAKALASI STREET, LEFT INTO NTSHAMBA STREET, LEFT INTO DROMMEDARIS ROAD, LEFT INTO OOSBOSCH STREET, RIGHT INTO JAN VAN RIEBEECK ROAD, INTO HUGUENOT STATION, INTO AMBAGSVLEI ROAD, RIGHT INTO JAN VAN RIEBEECK ROAD, RIGHT INTO LADY GREY STREET, LEFT INTO BERGRIVER BOULEVARD, LEFT INTO MAIN ROAD, RIGHT ONTO N1, ALONG N1, LEFT INTO DURBAN ROAD BELLVILLE OFF-RAMP, ALONG DURBAN ROAD, LEFT INTO CHURCH STREET TO TAXI FACILITY AT BELLVILLE RAILWAY STATION BELLVILLE AND RETURN ALONG THE SAME ROUTE. N7 GEORGE - WILDERNESS

FROM TAXI RANK THEMBALETHU INTO SANDKRAAL ROAD, RIGHT INTO N2 VIA N2 TO HOLIDAY INN GARAGE WILDERNESS AND RETURN ALONG THE SAME ROUTE.

OP.8381256. (2) MATHIBE AUSTIN BANTU AB ID NO 5702125735080. (3) DISTRICT: WYNBERG. POSTAL ADDRESS: B575A, SITE C, KHAYELITSHA, 7784 C/O CODETA - KHAYELITSHA CODETA KUWAIT RANK; SOLOMON, TSHUKU AVE; TRUST FUND OFFICE, SITE C; KHAYELITSHA, 7784. (4) ADDITIONAL AUTHORITY, PERMIT NO. 502936/3 FROM MATHIBE AUSTIN BANTU AB (15 X PASSENGERS, DISTRICT: WYNBERG). (5) 1 X 15 PASSENGERS. (6) THE CONVEYANCE OF TAXI PASSENGERS. (7) AUTHORITY: Permit No. 502936/3

ADDITIONAL AUTHORITY

X56 KHAYELITSHA - FISH HOEK VIA BLUEROUTE MALL

FROM SITE C TRANSPORT INTERCHANGE SITUATED IN KHAYELITSHA, TURN LEFT INTO GOVAN MBEKI ROAD, RIGHT INTO STEVE BIKO ROAD, LEFT TO SWARTKLIP ROAD, RIGHT TO BADEN POWELL DRIVE AROUND TRAFFIC CIRCLE AT PRINCE GEORGE DRIVE, INTO ROYAL ROAD, INTO BEACH ROAD, INTO ATLANTIC ROAD MUIZENBERG, RIGHT INTO MAIN ROAD, LEFT INTO STEENBERG ROAD, LEFT ONTO SIMON VAN DER STEL (M3), LEFT INTO TOKAI OFF-RAMP, RIGHT INTO TOKAI ROAD TO EMBAYMENT IN TOKAI ROAD, RIGHT INTO MAIN ROAD TO FISH HOEK MAIN ROAD, LEFT INTO BEACH ROAD, LEFT INTO TAXI RANK AT FISH HOEK STATION AND RETURN FROM TAXI RANK FISH HOEK STATION, RIGHT INTO STATION ROAD AND RIGHT INTO MAIN ROAD.

OP.8381258. (2) KHOBOCWANA SIZWE S ID NO 6805225724083. (3) DISTRICT: WYNBERG. POSTAL ADDRESS: 33232 FUKUTHA STREET, MACASSAR, 7784 C/O CODETA - KHAYELITSHA CODETA KUWAIT RANK; SOLOMON, TSHUKU AVE; TRUST FUND OFFICE, SITE C; KHAYELITSHA, 7784. (4) ADDITIONAL AUTHORITY, PERMIT NO. 1527861/10 FROM KHOBOCWANA SIZWE S (15 X PASSENGERS, DISTRICT: WYNBERG). (5) 1 X 15 PASSENGERS. (6) THE CONVEYANCE OF TAXI PASSENGERS. (7) AUTHORITY: Permit No. 1527861/10

ADDITIONAL AUTHORITY

X56 KHAYELITSHA - FISH HOEK VIA BLUEROUTE MALL

FROM SITE C TRANSPORT INTERCHANGE SITUATED IN KHAYELITSHA, TURN LEFT INTO GOVAN MBEKI ROAD, RIGHT INTO STEVE BIKO ROAD, LEFT TO SWARTKLIP ROAD, RIGHT TO BADEN POWELL DRIVE AROUND TRAFFIC CIRCLE AT PRINCE GEORGE DRIVE, INTO ROYAL ROAD, INTO BEACH ROAD, INTO ATLANTIC ROAD MUIZENBERG, RIGHT INTO MAIN ROAD, LEFT INTO STEENBERG ROAD, LEFT ONTO SIMON VAN DER STEL (M3), LEFT INTO TOKAI OFF-RAMP, RIGHT INTO TOKAI ROAD TO EMBAYMENT IN TOKAI ROAD, RIGHT INTO MAIN ROAD TO FISH HOEK MAIN ROAD, LEFT INTO BEACH ROAD, LEFT INTO TAXI RANK AT FISH HOEK STATION AND RETURN FROM TAXI RANK FISH HOEK STATION, RIGHT INTO STATION ROAD AND RIGHT INTO MAIN ROAD.

OP.8381261. (2) MQUKUSE ZAMA ERIC ZE ID NO 6209225839084. (3) DISTRICT: WYNBERG. POSTAL ADDRESS: 17 NYAKRILI STREET, ILITHA PARK, KHAYELITSHA, 7784 C/O CODETA - KHAYELITSHA CODETA KUWAIT RANK; SOLOMON, TSHUKU AVE; TRUST FUND OFFICE, SITE C; KHAYELITSHA, 7784. (4) ADDITIONAL AUTHORITY, PERMIT NO. 1626290/6 FROM MQUKUSE ZAMA ERIC ZE (13 X PASSENGERS, DISTRICT: WYNBERG). (5) 1 X 13 PASSENGERS. (6) THE CONVEYANCE OF TAXI PASSENGERS. (7) AUTHORITY:

Permit No. 1626290/6 ADDITIONAL AUTHORITY

X56 KHAYELITSHA - FISH HOEK VIA BLUEROUTE MALL

FROM SITE C TRANSPORT INTERCHANGE SITUATED IN KHAYELITSHA, TURN LEFT INTO GOVAN MBEKI ROAD, RIGHT INTO STEVE BIKO ROAD, LEFT TO SWARTKLIP ROAD, RIGHT TO BADEN POWELL DRIVE AROUND TRAFFIC CIRCLE AT PRINCE GEORGE DRIVE, INTO ROYAL ROAD, INTO BEACH ROAD, INTO ATLANTIC ROAD MUIZENBERG, RIGHT INTO MAIN ROAD, LEFT INTO STEENBERG ROAD, LEFT ONTO SIMON VAN DER STEL (M3), LEFT INTO TOKAI OFF-RAMP, RIGHT INTO TOKAI ROAD TO EMBAYMENT IN TOKAI ROAD, RIGHT INTO MAIN ROAD TO FISH HOEK MAIN ROAD, LEFT INTO BEACH ROAD, LEFT INTO TAXI RANK AT FISH HOEK STATION AND RETURN FROM TAXI RANK FISH HOEK STATION, RIGHT INTO STATION ROAD AND RIGHT INTO MAIN ROAD.

OP.8381291. (2) FLORENCE VANESSA GAIL VG ID NO 6704090111080. (3) DISTRICT: KUILSRIVIER. POSTAL ADDRESS: 84 WEBNER STREET, RAVENSMEAD, 7490. (4) NEW APP (LATE RENEWAL). (5) 1 X 15 PASSENGERS. (6) THE CONVEYANCE OF TAXI PASSENGERS. (7) AUTHORITY: MINIBUS TAXI SERVICE

C99 WESBANK - KUILSRIVIER

FROM TAXI RANK AT WESBANK SOUTH IN WESBANK MAIN ROAD LEFT INTO FERNKLOOF CIRCLE LEFT INTO WESBANK MAIN ROAD LEFT INTO OU PLAAS CIRCLE CROSS WESBANK MAIN ROAD INTO ROWALIAN CIRCLE INTO WESBANK MAIN ROAD RIGHT INTO HUMERIAL STREET INTO WESBANK MAIN ROAD LEFT INTO WESBANK MAIN ROAD LEFT INTO DIEPWATER CIRCLE CROSS WESBANK MAIN ROAD INTO CANDO STREET LEFT INTO REINDEER CIRCLE RIGHT INTO CANDO STREET RIGHT INTO WESBANK MAIN ROAD LEFT INTO BEAULLAHLAND CIRCLE LEFT INTO WESBANK MAIN ROAD LEFT INTO PASS THROUGH UNNAMED STREETS IN WESBANK LEFT INTO WESBANK MAIN ROAD RIGHT INTO STELLENBOSCH ARTERIAL ROAD LEFT INTO NOOIENSFONTEIN ROAD RIGHT INTO CARINUS ROAD LEFT INTO AT TAXI RANK AT SHOPRITE KUILSRIVER AND RETURN ALONG THE SAME ROUTE.

OP.8381292. (2) MVULA SAJINI S ID NO 5306165674082. (3) DISTRICT: BELLVILLE. POSTAL ADDRESS: 15806 SOBOYCE STREET, BLOEKOMBOS, KRAAIFONTEIN, 7570. (4) ADDITIONAL AUTHORITY, PERMIT NO. 1806486/1 FROM MVULA SAJINI S (15 X PASSENGERS, DISTRICT: BELLVILLE). (5) 1 X 15 PASSENGERS. (6) THE CONVEYANCE OF TAXI PASSENGERS. (7) AUTHORITY:

Permit No. 1806486/1 ADDITIONAL AUTHORITY

MINBUS TAXI SERVICE

K92 BELLVILLE - STELLENBOSCH

FROM BELLVILLE INTERCHANGE LEFT INTO MODDERDAM ROAD, RIGHT INTO VOORTREKKER ROAD, THAT BECOMES STRAND STREET, LEFT INTO LABELLA ROAD, RIGHT INTO BOTTELARY ROAD, RIGHT ONTO R304, JOINS BIRD ROAD, TO TAXI RANK AND RETURN ALONG THE SAME ROUTE. T5 BELLVILLE - UMTATA

FROM BELLVILLE STATION TRANSPORT INTERCHANGE OFF BELLRAIL ROAD, LEFT INTO BELLRAIL ROAD, RIGHT INTO CHARL MALAN STREET, LEFT INTO VOORTREKKER ROAD, RIGHT INTO DURBAN ROAD, (NO PICK UP AND DROP OFFS) RIGHT ONTO N1 OFF-RAMP ONTO THE N1, VIA PAARL, WORCESTER, LAINGSBURG, BEAUFORT WEST, ABERDEEN, GRAAFF REINET, MIDDELBURG, STEYNSBURG, CRADOCK, SADA, QUEENSTOWN, LADY FRERE, COFIMVABA, TSOMO, ENGCOBO, DORDRECHT, INDWE, UGIE, MACLEAR, TSOLO, QUMBU, MOUNT FRERE, MOUNT FLETCHER, MATATIELE, KOKSTAD, PEARSTON, ADELAIDE, FORT BEAUFORT, ALICE, PEDDIE, KING WILLIAMSTOWN, EAST LONDON, BUTTERWORTH, CENTANE, IDUTYWA, WILLOWVALE TO UMTATA AND RETURN ALONG THE SAME ROUTE. T14 BELLVILLE - UMTATA

FROM BELLVILLE STATION TRANSPORT INTERCHANG OFF BELLRAIL ROAD, LEFT INTO BELLRAIL ROAD, RIGHT INTO CHARL MALAN STREET, LEFT INTO VOORTREKKER ROAD, RIGHT INTO DURBAN ROAD, (NO PICK UP AND DROP OFFS) RIGHT ONTO N1 OFF-RAMP ONTO THE N1, VIA PAARL, WORCESTER, LAINGSBURG, BEAUFORT WEST, ABERDEEN, GRAAFF REINET, CRADOCK, TARKASTAD, QUEENSTOWN, COFIMVABA, TSOMO, NGQAMAKWE, CENTANE, WILLOWVALE, IDUTYWA, ELLIOTDALE, MQANDULI TO UMTATA AND RETURN ALONG THE SAME ROUTE.

T8 BELLVILLE - LADY FRERE

FROM BELLVILLE SATION TRANSPORT INTERCHANGE OFF BELLRAIL ROAD, LEFT INTO BELLRAIL ROAD, RIGHT INTO CHARL MALAN STREET, LEFT INTO VOORTREKKER ROAD, RIGHT INTO DURBAN ROAD, (NO PICK UP AND DROP OFFS) RIGHT ONTO N1 OFF-RAMP ONTO THE N1, VIA PAARL, WORCESTER, LAINGSBURG, BEAUFORT WEST, ABERDEEN, GRAAFF REINET, CRADOCK, TARKASTAD, QUEENSTOWN TO LADY FRERE AND RETURN ALONG THE SAME ROUTE. T12 BELLVILLE - CALA

FROM BELLVILLE STATION TRANSPORT INTERCHANGE OFF BELLRAIL ROAD, LEFT INTO BELLRAIL ROAD, RIGHT INTO CHARL MALAN STREET, LEFT INTO VOORTREKKER ROAD, RIGHT INTO DURBAN ROAD, (NO PICK UP AND DROP OFFS) RIGHT ONTO N1 OFF-RAMP ONTO THE N1, VIA PAARL, WORCESTER, LAINGSBURG, BEAUFORT WEST, ABERDEEN, GRAAFF REINET, CRADOCK, TARKASTAD, QUEENSTOWN, LADY FRERE TO CALA AND RETURN ALONG THE SAME ROUTE. T10 BELLVILLE - IDUTYWA

FROM BELLVILLE STATION TRANSPORT INTERCHANGE OFF BELLRAIL ROAD, LEFT INTO BELLRAIL ROAD, RIGHT INTO CHARL MALAN STREET, LEFT INTO VOORTREKKER ROAD, RIGHT INTO DURBAN ROAD, (NO PICK UP AND DROP OFFS) RIGHT ONTO N1 OFF-RAMP ONTO THE N1, VIA PAARL, WORCESTER, LAINGSBURG, BEAUFORT WEST, ABERDEEN, GRAAFF REINET, CRADOCK, TARKASTAD, QUEENSTOWN, COFIMVABA, TSOMO, NGQAMAKWE, BUTTERWORTH TO IDUTYWA AND RETURN ALONG THE SAME ROUTE. G30 BELLVILLE - UMTATA

FROM TAXI RANK AT BELLVILLE IN CHARL MALAN STREET RIGHT INTO VOORTREKKER STREET LEFT ONTO R300 RIGHT ONTO N1 ALONG N1 PROCEED UNTIL BEAUFORT WEST RIGHT ONTO R61 ALONG R61 AND PROCEED UNTIL ABERDEEN LEFT ONTO R57 AND PROCEED UNTIL GRAAF-REINET RIGHT ONTO R62 ALONG R61 UNTIL TAXI RANK AT UMTATA AND RETURN ALONG THE SAME ROUTE. T7 BELLVILLE - STERKSPRUIT

FROM BELLVILLE STATION TRANSPORT INTERCHANGE OFF BELLRAIL ROAD, LEFT INTO BELLRAIL ROAD, RIGHT INTO CHARL MALAN STREET, LEFT INTO VOORTREKKER ROAD, RIGHT INTO DURBAN ROAD (NO PICK UP AND DROP OFFS) RIGHT ONTO N1 OFF-RAMP ONTO THE N1, VIA PAARL, WORCESTER, LAINGSBURG, BEAUFORT WEST, THREE SISTERS, RICHMOND, HANOVER, VENTERSTAD, BURGERSDORP, ALIWAL NORTH TO STERKSPRUIT AND RETURN ALONG THE SAME ROUTE. T16 BELLVILLE - PORT ELIZABETH

FROM BELLVILLE STATION TRANSPORT INTERCHANGE OFF BELLRAIL ROAD, LEFT INTO BELLRAIL ROAD, RIGHT INTO CHARL MALAN STREET, LEFT INTO VOORTREKKER ROAD, RIGHT INTO DURBAN ROAD, (NO PICK UP AND DROP OFFS) RIGHT ONTO N1 OFF-RAMP

ONTO THE N1, VIA PAARL, WORCESTER, ASHTON, SWELLENDAM, HEIDELBERG, GEORGE, KNYSNA, PLETTENBERG BAY TO PORT ELIZABETH AND RETURN ALONG THE SAME ROUTE. T6 BELLVILLE - KING WILLIAMS TOWN

FROM BELLVILLE STATION TRANSPORT INTERCHANGE OFF BELLRAIL ROAD, LEFT INTO BELLRAIL ROAD, RIGHT INTO CHARL MALAN STREET, LEFT INTO VOORTREKKER ROAD, RIGHT INTO DURBAN ROAD, (NO PICK UP AND DROP OFFS) RIGHT ONTO N1 OFF-RAMP ONTO THE N1, VIA PAARL, WORCESTER, LAINGSBURG, BEAUFORT WEST, ABERDEEN, GRAAFF REINET, CRADOCK, TARKASTAD, QUEENSTOWN, CATHACART, STUTTERHEIM TO KING WILLIAMS TOWN AND RETURN ALONG THE SAME ROUTE. K90 BELLVILLE - KING WILLIAM'S TOWN

BELLVILLE - CHARL MALAN RIGHT VOORTREKKER ROAD LEFT R300 - RIGHT N1 PROCEED OVER N1 PAST PAARL, WORCESTER, DE DOORNS, TOUWSRIVER, LAINGSBURG, BEAUFORT WEST, RIGHT ONTO R61 PAST ABERDEEN, GRAAFF REINET, PROCEED PAST BEDFORD, ADELAIDE, FORT BEAUFORT, PROCEED OVER R63 TURN - LEFT HIGH STREET TO ALICE TAXI RANK. LEFT R63 TO KEISKAMMAHOEK TAXI RANK OPPOSITE POST OFFICE, PROCEED WITH R352 TO TANDALA, LEFT N2. PROCEED ALONG N2 RIGHT TO WELLINGTON STREET TO KING WILLIAM'S TOWN TAXI RANK AND RETURN ALONG THE SAME ROUTE. V89 BELLVILLE - VREDENDAL

FROM BELLVILLE STATION TRANSPORT INTERCHANGE OFF BELLRAIL ROAD, LEFT INTO BELLRAIL ROAD, RIGHT INTO CHARL MALAN STREET, LEFT INTO VOORTREKKER ROAD, RIGHT INTO DURBAN ROAD, (NO PICK UP & DROP OFFS) LEFT ONTO N1 OFF- RAMP ONTO THE N1, PROCEED ALONG THE N1 RIGHT ONTO N7 OFF-RAMP ONTO N7 PROCEED STRAIGHT ALONG THE N7 TOWARDS MALMESBURY, MOORREESBURG, PIKETBERG, CITRUSDAL, CLANWILLIAMS TOWN, KLAWER TO VREDENDAL AND RETURN ALONG THE SAME ROUTE.

U58 BELLVILLE - VILLIERSDORP

FROM BELLVILLE STATION TRANSPORT, RIGHT INTO BELLRAIL ROAD, LEFT INTO ROBERT SOBUKWE ROAD, RIGHT INTO VOORTREKKER ROAD WHICH BECOMES STRAND ROAD, WHICH BECOMES VAN RIEBEECK ROAD (R102) LEFT ONTO THE N2 PROCEED STRAIGHT ALONG THE N2 TO GRABOUW TO VILLIERSDORP AND RETURN ALONG THE SAME ROUTE. T11 BELLVILLE - MATATIELE

FROM BELLVILLE STATION TRANSPORT INTERCHANGE OFF BELLRAIL ROAD, LEFT INTO BELLRAIL ROAD, RIGHT INTO CHARL MALAN STREET, LEFT INTO VOORTREKKER ROAD, RIGHT INTO DURBAN ROAD, (NO PICK UP AND DROP OFFS) RIGHT ONTO N1 OFF-RAMP ONTO N1, VIA PAARL, WORCESTER, LAINGSBURG, BEAUFORT WEST, THREE SISTERS, RICHMOND, HANOVER, MIDDELBURG, STEYNSBURG, MOLTENO, DORDRECHT, ELLIOT, UGIE, MACLEAR, MOUNT FLETCHER TO MATATIELE AND RETURN ALONG THE SAME ROUTE. T3 BELLVILLE - MATATIELE

FROM BELLVILLE STATION TRANSPORT INTERCHANGE OFF BELLRAIL ROAD, LEFT INTO BELLRAIL ROAD, RIGHT INTO CHARL MALAN STREET, LEFT INTO VOORTREKKER ROAD, RIGHT INTO DURBAN ROAD, (NO PICK UP AND DROP OFFS) RIGHT ONTO N1 OFF-RAMP ONTO THE N1 VIA PAARL, WORCESTER, LAINGSBURG, BEAUFORT WEST, ABERDEEN, GRAAFF REINET, MIDDELBURG, STEYNSBURG, MOLTENO, DORDRECHT, INDWE, ELLIOT, UGIE, MACLEAR, MOUNT FLETCHER TO MATATIELE AND RETURN ALONG THE SAME ROUTE. T13 BELLVILLE - WILLOWVALE

FROM BELLVILLE STATIONTRANSPORT INTERCHANGE OFF BELLRAIL ROAD, LEFT INTO BELLRAIL ROAD, RIGHT INTO CHARL MALAN STREET, LEFT INTO VOORTREKKER ROAD, RIGHT INTO DURBAN ROAD, (NO PICK UP AND DROP OFFS) RIGHT ONTO N1 OFF-RAMP ONTO THE N1, VIA PAARL, WORCESTER, LAINGSBURG, BEAUFORT WEST, ABERDEEN, GRAAFF REINET, CRADOCK, TARKASTAD, QUEENSTOWN, COFIMVABA, TSOMO, NGQAMKWE, CENTANE TO WILLOWVALE AND RETURN ALONG THE SAME ROUTE. T10 BELLVILLE - IDUTYWA

FROM BELLVILLE STATION TRANSPORT INTERCHANGE OFF BELLRAIL ROAD, LEFT INTO BELLRAIL ROAD, RIGHT INTO CHARL MALAN STREET, LEFT INTO VOORTREKKER ROAD,

RIGHT INTO DURBAN ROAD, (NO PICK UP AND DROP OFFS) RIGHT ONTO N1 OFF-RAMP ONTO THE N1, VIA PAARL, WORCESTER, LAINGSBURG, BEAUFORT WEST, ABERDEEN, GRAAFF REINET, CRADOCK, TARKASTAD, QUEENSTOWN, COFIMVABA, TSOMO, NGQAMAKWE, BUTTERWORTH TO IDUTYWA AND RETURN ALONG THE SAME ROUTE. Q74 BELLVILLE - CERES

FROM BELLVILLE TAXI RANK CHARL MALAN ROAD, VOORTREKKER ROAD, R300, N1, KLAPMUTS ROAD TO WELLINGTON ROAD, R303 PAST HERMON, TULBAGH, WOLSELY TO CERES AND RETURN ALONG THE SAME ROUTE. DROP OFF ONLY. K91 BELLVILLE - GEORGE

FROM BELLVILLE INTERCHANGE, RIGHT INTO VOORTREKKER ROAD, R300, N2, SOMERSET WEST, GRABOUW, CALEDON, HEIDELBERG, MOSSEL BAY TO GEORGE TAXI RANK AND RETURN ALONG THE SAME ROUTE. H56 BELLVILLE - HERMANUS

FROM TAXI RANK AT BELLVILLE CHARL MALAN STREET RIGHT INTO VOORTREKKER STREET RIGHT INTO R300 LEFT INTO N2 ALONG N2 TO SOMERSET WEST, GRABOUW, BOTRIVER LEFT INTO HAWSTON, ZWELIHLENA HERMANUS TAXI RANK AND RETURN ALONG THE SAME ROUTE.

R94 BELLVILLE - ROBERTSON

FROM BELLVILLE STATION TRANSPORT INTERCHANGE OFF BELLRAIL ROAD, LEFT INTO BELLRAIL ROAD, RIGHT INTO CHARL MALAN STREET, LEFT INTO VOORTREKKER ROAD, RIGHT INTO DURBAN ROAD (NO PICK UP & DROP OFFS) RIGHT ONTO N1 OFF-RAMP ONTO THE N1 VIA HOOG STREET, LEFT INTO HOOG STREET VIA WORCESTER VIA R60 RIGHT INTO ROBERTSON TAXI RANK AND RETURN ALONG THE SAME ROUTE. N88 BELLVILLE - WORCESTER VIA ASHTON

FROM BELLVILLE INTERCHANGE, VOORTREKKER, RIGHT DURBAN ROAD VIA N1, PAARL, WORCESTER, ROBERTSON, MONTAGUE TO ASHTON TAXI RANK AND RETURN ALONG THE SAME ROUTE.

U61 BELLVILLE - BONNIEVALE

FROM BELLVILLE STATION TRANSPORT, LEFT INTO BELLRAIL ROAD, RIGHT CHARL MALAN, LEFT INTO VOORTREKKER ROAD, RIGHT INTO DURBAN ROAD, RIGHT ONTO N1 OFF - RAMP ONTO N1 PROCEED STRAIGHT ALONG THE N1 TO PAARL, WORCESTER, ROBERTSON PAST ASHTON TURN RIGHT TO BONNIEVALE AND RETURN ALONG THE SAME ROUTE.

OP.8381314. (2) KROQWANA LUNGILE L ID NO 5703225722085. (3) DISTRICT: WYNBERG. POSTAL ADDRESS: Y19 SITE B, KHAYELITSHA, 7784 C/O CODETA - KHAYELITSHA CODETA KUWAIT RANK; SOLOMON, TSHUKU AVE; TRUST FUND OFFICE, SITE C; KHAYELITSHA, 7784. (4) ADDITIONAL AUTHORITY, PERMIT NO. 1861130/0 FROM KROQWANA LUNGILE L (13 X PASSENGERS, DISTRICT: WYNBERG). (5) 1 X 13 PASSENGERS. (6) THE CONVEYANCE OF TAXI PASSENGERS. (7) AUTHORITY: Permit No. 1861130/0

ADDITIONAL AUTHORITY

MINIBUS TAXI SERVICE

X56 KHAYELITSHA - FISH HOEK VIA BLUEROUTE MALL

FROM SITE C TRANSPORT INTERCHANGE SITUATED IN KHAYELITSHA, TURN LEFT INTO GOVAN MBEKI ROAD, RIGHT INTO STEVE BIKO ROAD, LEFT TO SWARTKLIP ROAD, RIGHT TO BADEN POWELL DRIVE AROUND TRAFFIC CIRCLE AT PRINCE GEORGE DRIVE, INTO ROYAL ROAD, INTO BEACH ROAD, INTO ATLANTIC ROAD MUIZENBERG, RIGHT INTO MAIN ROAD, LEFT INTO STEENBERG ROAD, LEFT ONTO SIMON VAN DER STEL (M3), LEFT INTO TOKAI OFF-RAMP, RIGHT INTO TOKAI ROAD TO EMBAYMENT IN TOKAI ROAD, INTO TAXI RANK AT FISH HOEK STATION AND RETURN FROM TAXI RANK FISH HOEK STATION, RIGHT INTO STATION ROAD AND RIGHT INTO MAIN ROAD. OP.8381315. (2) MQOLO GWENYELA G ID NO 5205155738081. (3) DISTRICT: VREDENBURG. POSTAL ADDRESS: GEORGE KERRIDGE 10417, LOUWVILLE, VREDENBURG, 7385 C/O OLIFANTS RIVIER TAXI ASSOCIATION POSBUS 2099, VREDENDAL, 8160. (4) NEW APPLICATION. (5) 1 X 15 PASSENGERS. (6) THE CONVEYANCE OF TAXI PASSENGERS. (7) AUTHORITY: MINIBUS TAXI SERVICE

928 VREDENBURG - ONGEGUND

FROM TAXI RANK AT JACOB SADIE STREET VREDENBURG LEFT INTO STEPHEN STREET LEFT INTO SALDANHA ROAD LEFT INTO KOOTJIESKLOOF STREET TO LOUWVILLE RIGHT INTO BERGSIG STREET LEFT INTO HOUTKAPPER STREET LEFT INTO VINK STREET TILL SELF BUILD SCHEME SUBURB INTO PETRUS MEYER DRIVE LEFT INTO KOOJIESKLOOF STREET RIGHT INTO SUIKERBOS AVENUE TILL RAILWAY SUBURB RIGHT INTO PETUNIA STREET TILL NAMAKWA SANDS SUBURB INTO LUPINE STREET RETURN INTO PETUNIA STREET RIGHT INTO ERIKA ROAD RIGHT INTO ANAMONE STREET RIGHT INTO R45 TIGHT TO ONGEGUND SUBURB AND RETURN ALONG THE SAME ROUTE. X47 VREDENBURG - LADY FRERE

FROM TAXI RANK VREDENBURG IN STEPHAN STREET, RIGHT INTO MARK STREET, INTO MAIN STREET TILL R27 CROSSING, CROSS R27 TO ROAD, CROSS LANGEBAAN ROAD, CROSS HOPEFIELD TO MOORREERSBURG, RIEBEECK WEST, TULBAGH, CERES, LAINGSBURG, LEEU GAMKA, ABERDEEN, GRAAF REINET, CRADDOCK, TARKASTAD, QUEENSTOWN, LEFT TO LADY FRERE TAXI RANK AND RETURN ALONG THE SAME ROUTE. 080 VREDENBURG - UMTATA

FROM VREDEBURG TAXI RANK AT MARK STREET RIGHT INTO MAIN STREET VREDENBURG PROCEED TO THE R27 INTERSECTION PROCEED TO LANGEBAAN ROAD, HOPEFIELD, MOORREESBURG, RIEBEECK WEST, WOLSLEY ONTO THE N1 PROCEED TO TOUWSRIVER, LIANGSBURG, LEEU GAMKA TO BEUAFORT WEST, GRAAF REINETT, CRADOCK, TARKASTAD, QUEENSTOWN, COFIMVABA, ENGCOBO TO UMTATA TAXI RANK AND RETURN ALONG THE SAME ROUTE.

J42 VREDENBURG - MOUNT FLETCHER

FROM THE TAXI RANK IN VREDENBURG INTO STEPHAN STREET RIGHT INTO MARK STREET TO THE MAIN ROAD PROCEED TO THE R27 INTERSECTION CROSS THE R27 INTERSECTION PROCEED TO LANGEBAAN ROAD PASS HOPEFIELD TO MOORREESBURG, RIEBEECK WEST, TULBAGH, CERES, LAINGSBURG, LEEU-GAMKA, ABERDEEN, GRAAF-REINETT, MIDDLEBURG, STEYNSBURG, MOLTENO, DORDRECHT, INWE, ELLIOTSDALE, UGIE, MACLEAR PROCEED TO MOUNT FLETCHER TAXI RANK AND RETURN. J41 VREDENBURG - ENGCOBO

FROM TAXI RANK AT VREDENBURG IN STEPHEN STREET RIGHT INTO MARK STREET INTO MAIN STREET TILL THE R27 CROSSING CROSS R27 TO LANGEBAAN ROAD CROSS HOPEFILED TO MOORREESBURG, RIEBEECK WEST, TULBAGH, CERES, LAINGSBURG, LEEU GAMKA, ABERDEEN, GRAAFF-REINET, CRADOCK, TARKASTAD, QUEENSTOWN, COFIMVABA TO ENGCOBO TO TAXI AND RETURN ALONG THE SAME ROUTE. U34 VREDENBURG - WILLOWVALE

FROM TAXI RANK IN VREDENBURG PROCEED TO LANGEBAAN, HOPEFIELD, RIEBEECK -WEST ON THE N1 TO WORCESTER, TOUWSRIVER, LAINGSBURG, LEEU GAMKA, BEAUFORT WEST, ABERDEEN, GRAAF REINET, CRADOCK, TARKASTAD, ENGCOBO, COMFIMVABA, TSOMO, BUTTERWORTH, IDUTYWA TO WILLOWVALE AND RETURN ALONG THE SAME ROUTE. U56 SALDANHA - CENTANI

FROM SALDANHA TAXI RANK ALONG THE R27 ROAD TO MELKBOSSTRAND, CAPE TOWN ALONG N2 TO STRAND, GRABOUW, SWELLENDAM, CALEDON, RIVERSDALE, GEORGE, KNYSNA, PLETTENBERG BAY, PORT ELIZABETH, GRAHAMS TOWN VIA KING WILLIAMS TOWN, EAST LONDON TO NORTH - EAST EXPRESS WAY TO KOMGA ALONG N2 TO BUTTERWORTH, NCIRANA TO CENTANI AND RETURN ALONG THE SAME ROUTE.

OP.8381316. (2) POSWAYO NOSISA LOUISA NL ID NO 7409200701080. (3) DISTRICT: VREDENBURG. POSTAL ADDRESS: NACKERDIEN STRAAT NO6, WITTEKLIP LOUWVILLE, VREDENBURG, 7380 C/O

OLIFANTS RIVIER TAXI ASSOCIATION POSBUS 2099, VREDENDAL, 8160. (4) NEW APPLICATION. (5) 1 X 15 PASSENGERS. (6) THE CONVEYANCE OF TAXI PASSENGERS. (7) AUTHORITY: MINIBUS TAXI SERVICE

928 VREDENBURG - ONGEGUND

FROM TAXI RANK AT JACOB SADIE STREET VREDENBURG LEFT INTO STEPHEN STREET LEFT INTO SALDANHA ROAD LEFT INTO KOOTJIESKLOOF STREET TO LOUWVILLE RIGHT INTO BERGSIG STREET LEFT INTO HOUTKAPPER STREET LEFT INTO VINK STREET TILL SELF BUILD SCHEME SUBURB INTO PETRUS MEYER DRIVE LEFT INTO KOOJIESKLOOF STREET RIGHT INTO SUIKERBOS AVENUE TILL RAILWAY SUBURB RIGHT INTO PETUNIA STREET TILL NAMAKWA SANDS SUBURB INTO LUPINE STREET RETURN INTO PETUNIA STREET RIGHT INTO ERIKA ROAD RIGHT INTO ANAMONE STREET RIGHT INTO R45 TIGHT TO ONGEGUND SUBURB AND RETURN ALONG THE SAME ROUTE. X47 VREDENBURG - LADY FRERE

FROM TAXI RANK VREDENBURG IN STEPHAN STREET, RIGHT INTO MARK STREET, INTO MAIN STREET TILL R27 CROSSING, CROSS R27 TO ROAD, CROSS LANGEBAAN ROAD, CROSS HOPEFIELD TO MOORREERSBURG, RIEBEECK WEST, TULBAGH, CERES, LAINGSBURG, LEEU GAMKA, ABERDEEN, GRAAF REINET, CRADDOCK, TARKASTAD, QUEENSTOWN, LEFT TO LADY FRERE TAXI RANK AND RETURN ALONG THE SAME ROUTE. 080 VREDENBURG - UMTATA

FROM VREDEBURG TAXI RANK AT MARK STREET RIGHT INTO MAIN STREET VREDENBURG PROCEED TO THE R27 INTERSECTION PROCEED TO LANGEBAAN ROAD, HOPEFIELD, MOORREESBURG, RIEBEECK WEST, WOLSLEY ONTO THE N1 PROCEED TO TOUWSRIVER, LIANGSBURG, LEEU GAMKA TO BEUAFORT WEST, GRAAF REINETT, CRADOCK, TARKASTAD, QUEENSTOWN, COFIMVABA, ENGCOBO TO UMTATA TAXI RANK AND RETURN ALONG THE SAME ROUTE.

J42 VREDENBURG - MOUNT FLETCHER

FROM THE TAXI RANK IN VREDENBURG INTO STEPHAN STREET RIGHT INTO MARK STREET TO THE MAIN ROAD PROCEED TO THE R27 INTERSECTION CROSS THE R27 INTERSECTION PROCEED TO LANGEBAAN ROAD PASS HOPEFIELD TO MOORREESBURG, RIEBEECK WEST, TULBAGH, CERES, LAINGSBURG, LEEU-GAMKA, ABERDEEN, GRAAF-REINETT, MIDDLEBURG, STEYNSBURG, MOLTENO, DORDRECHT, INWE, ELLIOTSDALE, UGIE, MACLEAR PROCEED TO MOUNT FLETCHER TAXI RANK AND RETURN. J41 VREDENBURG - ENGCOBO

FROM TAXI RANK AT VREDENBURG IN STEPHEN STREET RIGHT INTO MARK STREET INTO MAIN STREET TILL THE R27 CROSSING CROSS R27 TO LANGEBAAN ROAD CROSS HOPEFILED TO MOORREESBURG, RIEBEECK WEST, TULBAGH, CERES, LAINGSBURG, LEEU GAMKA, ABERDEEN, GRAAFF-REINET, CRADOCK, TARKASTAD, QUEENSTOWN, COFIMVABA TO ENGCOBO TO TAXI AND RETURN ALONG THE SAME ROUTE. U34 VREDENBURG - WILLOWVALE

FROM TAXI RANK IN VREDENBURG PROCEED TO LANGEBAAN, HOPEFIELD, RIEBEECK -WEST ON THE N1 TO WORCESTER, TOUWSRIVER, LAINGSBURG, LEEU GAMKA, BEAUFORT WEST, ABERDEEN, GRAAF REINET, CRADOCK, TARKASTAD, ENGCOBO, COMFIMVABA, TSOMO, BUTTERWORTH, IDUTYWA TO WILLOWVALE AND RETURN ALONG THE SAME ROUTE. U56 SALDANHA - CENTANI

FROM SALDANHA TAXI RANK ALONG THE R27 ROAD TO MELKBOSSTRAND, CAPE TOWN ALONG N2 TO STRAND, GRABOUW, SWELLENDAM, CALEDON, RIVERSDALE, GEORGE, KNYSNA, PLETTENBERG BAY, PORT ELIZABETH, GRAHAMS TOWN VIA KING WILLIAMS TOWN, EAST LONDON TO NORTH - EAST EXPRESS WAY TO KOMGA ALONG N2 TO BUTTERWORTH, NCIRANA TO CENTANI AND RETURN ALONG THE SAME ROUTE.

OP.8381317. (2) MQIKELA MTUTUZELI NELSON MN ID NO 7206225548086. (3) DISTRICT: VREDENBURG. POSTAL ADDRESS: P.O. BOX 1314, VREDENBURG, 7380 C/O OLIFANTS RIVIER TAXI ASSOCIATION POSBUS 2099, VREDENDAL, 8160. (4) NEW APPLICATION. (5) 1 X 15 PASSENGERS. (6) THE CONVEYANCE OF TAXI PASSENGERS. (7) AUTHORITY: MINIBUS TAXI SERVICE

928 VREDENBURG - ONGEGUND

FROM TAXI RANK AT JACOB SADIE STREET VREDENBURG LEFT INTO STEPHEN STREET LEFT INTO SALDANHA ROAD LEFT INTO KOOTJIESKLOOF STREET TO LOUWVILLE RIGHT INTO BERGSIG STREET LEFT INTO HOUTKAPPER STREET LEFT INTO VINK STREET TILL SELF BUILD SCHEME SUBURB INTO PETRUS MEYER DRIVE LEFT INTO KOOJIESKLOOF STREET RIGHT INTO SUIKERBOS AVENUE TILL RAILWAY SUBURB RIGHT INTO PETUNIA STREET TILL NAMAKWA SANDS SUBURB INTO LUPINE STREET RETURN INTO PETUNIA STREET RIGHT INTO ERIKA ROAD RIGHT INTO ANAMONE STREET RIGHT INTO R45 TIGHT TO ONGEGUND SUBURB AND RETURN ALONG THE SAME ROUTE. X47 VREDENBURG - LADY FRERE

A47 VREDENBURG - LAD

FROM TAXI RANK VREDENBURG IN STEPHAN STREET, RIGHT INTO MARK STREET, INTO MAIN STREET TILL R27 CROSSING, CROSS R27 TO ROAD, CROSS LANGEBAAN ROAD, CROSS HOPEFIELD TO MOORREERSBURG, RIEBEECK WEST, TULBAGH, CERES, LAINGSBURG, LEEU GAMKA, ABERDEEN, GRAAF REINET, CRADDOCK, TARKASTAD, QUEENSTOWN, LEFT TO LADY FRERE TAXI RANK AND RETURN ALONG THE SAME ROUTE. 080 VREDENBURG - UMTATA

FROM VREDEBURG TAXI RANK AT MARK STREET RIGHT INTO MAIN STREET VREDENBURG PROCEED TO THE R27 INTERSECTION PROCEED TO LANGEBAAN ROAD, HOPEFIELD, MOORREESBURG, RIEBEECK WEST, WOLSLEY ONTO THE N1 PROCEED TO TOUWSRIVER, LIANGSBURG, LEEU GAMKA TO BEUAFORT WEST, GRAAF REINETT, CRADOCK, TARKASTAD, QUEENSTOWN, COFIMVABA, ENGCOBO TO UMTATA TAXI RANK AND RETURN ALONG THE SAME ROUTE.

J42 VREDENBURG - MOUNT FLETCHER

FROM THE TAXI RANK IN VREDENBURG INTO STEPHAN STREET RIGHT INTO MARK STREET TO THE MAIN ROAD PROCEED TO THE R27 INTERSECTION CROSS THE R27 INTERSECTION PROCEED TO LANGEBAAN ROAD PASS HOPEFIELD TO MOORREESBURG, RIEBEECK WEST, TULBAGH, CERES, LAINGSBURG, LEEU-GAMKA, ABERDEEN, GRAAF-REINETT, MIDDLEBURG, STEYNSBURG, MOLTENO, DORDRECHT, INWE, ELLIOTSDALE, UGIE, MACLEAR PROCEED TO MOUNT FLETCHER TAXI RANK AND RETURN. J41 VREDENBURG - ENGCOBO

FROM TAXI RANK AT VREDENBURG IN STEPHEN STREET RIGHT INTO MARK STREET INTO MAIN STREET TILL THE R27 CROSSING CROSS R27 TO LANGEBAAN ROAD CROSS HOPEFILED TO MOORREESBURG, RIEBEECK WEST, TULBAGH, CERES, LAINGSBURG, LEEU GAMKA, ABERDEEN, GRAAFF-REINET, CRADOCK, TARKASTAD, QUEENSTOWN, COFIMVABA TO ENGCOBO TO TAXI AND RETURN ALONG THE SAME ROUTE. U34 VREDENBURG - WILLOWVALE

FROM TAXI RANK IN VREDENBURG PROCEED TO LANGEBAAN, HOPEFIELD, RIEBEECK -WEST ON THE N1 TO WORCESTER, TOUWSRIVER, LAINGSBURG, LEEU GAMKA, BEAUFORT WEST, ABERDEEN, GRAAF REINET, CRADOCK, TARKASTAD, ENGCOBO, COMFIMVABA, TSOMO, BUTTERWORTH, IDUTYWA TO WILLOWVALE AND RETURN ALONG THE SAME ROUTE. U56 SALDANHA - CENTANI

FROM SALDANHA TAXI RANK ALONG THE R27 ROAD TO MELKBOSSTRAND, CAPE TOWN ALONG N2 TO STRAND, GRABOUW, SWELLENDAM, CALEDON, RIVERSDALE, GEORGE, KNYSNA, PLETTENBERG BAY, PORT ELIZABETH, GRAHAMS TOWN VIA KING WILLIAMS TOWN, EAST LONDON TO NORTH - EAST EXPRESS WAY TO KOMGA ALONG N2 TO BUTTERWORTH, NCIRANA TO CENTANI AND RETURN ALONG THE SAME ROUTE.

OP.8381318. (2) MTYWAKU MZIKAYISE M ID NO 8012225907085. (3) DISTRICT: VREDENBURG. POSTAL ADDRESS: 15834 HANNAPARK STREET, VREDENBURG, 7380 C/O OLIFANTS RIVIER TAXI ASSOCIATION POSBUS 2099, VREDENDAL, 8160. (4) NEW APPLICATION. (5) 1 X 15 PASSENGERS. (6) THE CONVEYANCE OF TAXI PASSENGERS. (7) AUTHORITY: MINIBUS TAXI SERVICE

928 VREDENBURG - ONGEGUND

FROM TAXI RANK AT JACOB SADIE STREET VREDENBURG LEFT INTO STEPHEN STREET LEFT INTO SALDANHA ROAD LEFT INTO KOOTJIESKLOOF STREET TO LOUWVILLE RIGHT INTO BERGSIG STREET LEFT INTO HOUTKAPPER STREET LEFT INTO VINK STREET TILL SELF BUILD SCHEME SUBURB INTO PETRUS MEYER DRIVE LEFT INTO KOOJIESKLOOF STREET RIGHT INTO SUIKERBOS AVENUE TILL RAILWAY SUBURB RIGHT INTO PETUNIA STREET TILL NAMAKWA SANDS SUBURB INTO LUPINE STREET RETURN INTO PETUNIA STREET RIGHT INTO ERIKA ROAD RIGHT INTO ANAMONE STREET RIGHT INTO R45 TIGHT TO ONGEGUND SUBURB AND RETURN ALONG THE SAME ROUTE. X47 VREDENBURG - LADY FRERE

FROM TAXI RANK VREDENBURG IN STEPHAN STREET, RIGHT INTO MARK STREET, INTO MAIN STREET TILL R27 CROSSING, CROSS R27 TO ROAD, CROSS LANGEBAAN ROAD, CROSS HOPEFIELD TO MOORREERSBURG, RIEBEECK WEST, TULBAGH, CERES, LAINGSBURG, LEEU GAMKA, ABERDEEN, GRAAF REINET, CRADDOCK, TARKASTAD, QUEENSTOWN, LEFT TO LADY FRERE TAXI RANK AND RETURN ALONG THE SAME ROUTE. 080 VREDENBURG - UMTATA

FROM VREDEBURG TAXI RANK AT MARK STREET RIGHT INTO MAIN STREET VREDENBURG PROCEED TO THE R27 INTERSECTION PROCEED TO LANGEBAAN ROAD, HOPEFIELD, MOORREESBURG, RIEBEECK WEST, WOLSLEY ONTO THE N1 PROCEED TO TOUWSRIVER, LIANGSBURG, LEEU GAMKA TO BEUAFORT WEST, GRAAF REINETT, CRADOCK, TARKASTAD, QUEENSTOWN, COFIMVABA, ENGCOBO TO UMTATA TAXI RANK AND RETURN ALONG THE SAME ROUTE.

J42 VREDENBURG - MOUNT FLETCHER

FROM THE TAXI RANK IN VREDENBURG INTO STEPHAN STREET RIGHT INTO MARK STREET TO THE MAIN ROAD PROCEED TO THE R27 INTERSECTION CROSS THE R27 INTERSECTION PROCEED TO LANGEBAAN ROAD PASS HOPEFIELD TO MOORREESBURG, RIEBEECK WEST, TULBAGH, CERES, LAINGSBURG, LEEU-GAMKA, ABERDEEN, GRAAF-REINETT, MIDDLEBURG, STEYNSBURG, MOLTENO, DORDRECHT, INWE, ELLIOTSDALE, UGIE, MACLEAR PROCEED TO MOUNT FLETCHER TAXI RANK AND RETURN. J41 VREDENBURG - ENGCOBO

FROM TAXI RANK AT VREDENBURG IN STEPHEN STREET RIGHT INTO MARK STREET INTO MAIN STREET TILL THE R27 CROSSING CROSS R27 TO LANGEBAAN ROAD CROSS HOPEFILED TO MOORREESBURG, RIEBEECK WEST, TULBAGH, CERES, LAINGSBURG, LEEU GAMKA, ABERDEEN, GRAAFF-REINET, CRADOCK, TARKASTAD, QUEENSTOWN, COFIMVABA TO ENGCOBO TO TAXI AND RETURN ALONG THE SAME ROUTE. U34 VREDENBURG - WILLOWVALE

FROM TAXI RANK IN VREDENBURG PROCEED TO LANGEBAAN, HOPEFIELD, RIEBEECK -WEST ON THE N1 TO WORCESTER, TOUWSRIVER, LAINGSBURG, LEEU GAMKA, BEAUFORT WEST, ABERDEEN, GRAAF REINET, CRADOCK, TARKASTAD, ENGCOBO, COMFIMVABA, TSOMO, BUTTERWORTH, IDUTYWA TO WILLOWVALE AND RETURN ALONG THE SAME ROUTE. U56 SALDANHA - CENTANI

FROM SALDANHA TAXI RANK ALONG THE R27 ROAD TO MELKBOSSTRAND, CAPE TOWN ALONG N2 TO STRAND, GRABOUW, SWELLENDAM, CALEDON, RIVERSDALE, GEORGE, KNYSNA, PLETTENBERG BAY, PORT ELIZABETH, GRAHAMS TOWN VIA KING WILLIAMS TOWN, EAST LONDON TO NORTH - EAST EXPRESS WAY TO KOMGA ALONG N2 TO BUTTERWORTH, NCIRANA TO CENTANI AND RETURN ALONG THE SAME ROUTE.

OP.8381319. (2) KHWEPHE ZAKHELE Z ID NO 7103155699080. (3) DISTRICT: VREDENBURG. POSTAL ADDRESS: 43 NTEPANG STREET, ONGEGUD, VREDENBURG, 7380 C/O OLIFANTS RIVIER TAXI ASSOCIATION POSBUS 2099, VREDENDAL, 8160. (4) NEW APPLICATION. (5) 1 X 15 PASSENGERS. (6) THE CONVEYANCE OF TAXI PASSENGERS. (7) AUTHORITY: MINIBUS TAXI SERVICE

928 VREDENBURG - ONGEGUND

FROM TAXI RANK AT JACOB SADIE STREET VREDENBURG LEFT INTO STEPHEN STREET LEFT INTO SALDANHA ROAD LEFT INTO KOOTJIESKLOOF STREET TO LOUWVILLE RIGHT INTO BERGSIG STREET LEFT INTO HOUTKAPPER STREET LEFT INTO VINK STREET TILL SELF BUILD SCHEME SUBURB INTO PETRUS MEYER DRIVE LEFT INTO KOOJIESKLOOF STREET RIGHT INTO SUIKERBOS AVENUE TILL RAILWAY SUBURB RIGHT INTO PETUNIA STREET TILL NAMAKWA SANDS SUBURB INTO LUPINE STREET RETURN INTO PETUNIA STREET RIGHT INTO ERIKA ROAD RIGHT INTO ANAMONE STREET RIGHT INTO R45 TIGHT TO ONGEGUND SUBURB AND RETURN ALONG THE SAME ROUTE. X47 VREDENBURG - LADY FRERE

FROM TAXI RANK VREDENBURG IN STEPHAN STREET, RIGHT INTO MARK STREET, INTO MAIN STREET TILL R27 CROSSING, CROSS R27 TO ROAD, CROSS LANGEBAAN ROAD, CROSS HOPEFIELD TO MOORREERSBURG, RIEBEECK WEST, TULBAGH, CERES, LAINGSBURG, LEEU GAMKA, ABERDEEN, GRAAF REINET, CRADDOCK, TARKASTAD, QUEENSTOWN, LEFT TO LADY FRERE TAXI RANK AND RETURN ALONG THE SAME ROUTE. **O80 VREDENBURG - UMTATA**

FROM VREDEBURG TAXI RANK AT MARK STREET RIGHT INTO MAIN STREET VREDENBURG PROCEED TO THE R27 INTERSECTION PROCEED TO LANGEBAAN ROAD, HOPEFIELD. MOORREESBURG, RIEBEECK WEST, WOLSLEY ONTO THE N1 PROCEED TO TOUWSRIVER, LIANGSBURG, LEEU GAMKA TO BEUAFORT WEST, GRAAF REINETT, CRADOCK, TARKASTAD, QUEENSTOWN, COFIMVABA, ENGCOBO TO UMTATA TAXI RANK AND RETURN ALONG THE SAME ROUTE.

J42 VREDENBURG - MOUNT FLETCHER

FROM THE TAXI RANK IN VREDENBURG INTO STEPHAN STREET RIGHT INTO MARK STREET TO THE MAIN ROAD PROCEED TO THE R27 INTERSECTION CROSS THE R27 INTERSECTION PROCEED TO LANGEBAAN ROAD PASS HOPEFIELD TO MOORREESBURG, RIEBEECK WEST, TULBAGH, CERES, LAINGSBURG, LEEU-GAMKA, ABERDEEN, GRAAF-REINETT, MIDDLEBURG, STEYNSBURG, MOLTENO, DORDRECHT, INWE, ELLIOTSDALE, UGIE, MACLEAR PROCEED TO MOUNT FLETCHER TAXI RANK AND RETURN. J41 VREDENBURG - ENGCOBO

FROM TAXI RANK AT VREDENBURG IN STEPHEN STREET RIGHT INTO MARK STREET INTO MAIN STREET TILL THE R27 CROSSING CROSS R27 TO LANGEBAAN ROAD CROSS HOPEFILED TO MOORREESBURG, RIEBEECK WEST, TULBAGH, CERES, LAINGSBURG, LEEU GAMKA, ABERDEEN, GRAAFF-REINET, CRADOCK, TARKASTAD, QUEENSTOWN, COFIMVABA TO ENGCOBO TO TAXI AND RETURN ALONG THE SAME ROUTE. **U34 VREDENBURG - WILLOWVALE**

FROM TAXI RANK IN VREDENBURG PROCEED TO LANGEBAAN, HOPEFIELD, RIEBEECK -WEST ON THE N1 TO WORCESTER, TOUWSRIVER, LAINGSBURG, LEEU GAMKA, BEAUFORT WEST, ABERDEEN, GRAAF REINET, CRADOCK, TARKASTAD, ENGCOBO, COMFIMVABA, TSOMO, BUTTERWORTH, IDUTYWA TO WILLOWVALE AND RETURN ALONG THE SAME ROUTE. U56 SALDANHA - CENTANI

FROM SALDANHA TAXI RANK ALONG THE R27 ROAD TO MELKBOSSTRAND, CAPE TOWN ALONG N2 TO STRAND, GRABOUW, SWELLENDAM, CALEDON, RIVERSDALE, GEORGE, KNYSNA, PLETTENBERG BAY, PORT ELIZABETH, GRAHAMS TOWN VIA KING WILLIAMS TOWN, EAST LONDON TO NORTH - EAST EXPRESS WAY TO KOMGA ALONG N2 TO BUTTERWORTH, NCIRANA TO CENTANI AND RETURN ALONG THE SAME ROUTE.

OP.8381320. (2) MABASO BEUTY PUMELA BP ID NO 7911180326085. (3) DISTRICT: VREDENBURG. POSTAL ADDRESS: NACKERDIEN ST 202, VREDENBURG, VREDENBURG, 7380 C/O OLIFANTS RIVIER TAXI ASSOCIATION POSBUS 2099, VREDENDAL, 8160. (4) NEW APPLICATION. (5) 1 X 15 PASSENGERS. (6) THE CONVEYANCE OF TAXI PASSENGERS. (7) AUTHORITY: MINIBUS TAXI SERVICE

928 VREDENBURG - ONGEGUND

FROM TAXI RANK AT JACOB SADIE STREET VREDENBURG LEFT INTO STEPHEN STREET LEFT INTO SALDANHA ROAD LEFT INTO KOOTJIESKLOOF STREET TO LOUWVILLE RIGHT INTO BERGSIG STREET LEFT INTO HOUTKAPPER STREET LEFT INTO VINK STREET TILL SELF BUILD SCHEME SUBURB INTO PETRUS MEYER DRIVE LEFT INTO KOOJIESKLOOF STREET RIGHT INTO SUIKERBOS AVENUE TILL RAILWAY SUBURB RIGHT INTO PETUNIA STREET TILL NAMAKWA SANDS SUBURB INTO LUPINE STREET RETURN INTO PETUNIA STREET RIGHT INTO ERIKA ROAD RIGHT INTO ANAMONE STREET RIGHT INTO R45 TIGHT TO ONGEGUND SUBURB AND RETURN ALONG THE SAME ROUTE. X47 VREDENBURG - LADY FRERE

FROM TAXI RANK VREDENBURG IN STEPHAN STREET, RIGHT INTO MARK STREET, INTO MAIN STREET TILL R27 CROSSING, CROSS R27 TO ROAD, CROSS LANGEBAAN ROAD, CROSS HOPEFIELD TO MOORREERSBURG, RIEBEECK WEST, TULBAGH, CERES, LAINGSBURG, LEEU GAMKA, ABERDEEN, GRAAF REINET, CRADDOCK, TARKASTAD, QUEENSTOWN, LEFT TO LADY FRERE TAXI RANK AND RETURN ALONG THE SAME ROUTE. 080 VREDENBURG - UMTATA

FROM VREDEBURG TAXI RANK AT MARK STREET RIGHT INTO MAIN STREET VREDENBURG PROCEED TO THE R27 INTERSECTION PROCEED TO LANGEBAAN ROAD, HOPEFIELD, MOORREESBURG, RIEBEECK WEST, WOLSLEY ONTO THE N1 PROCEED TO TOUWSRIVER, LIANGSBURG, LEEU GAMKA TO BEUAFORT WEST, GRAAF REINETT, CRADOCK, TARKASTAD, QUEENSTOWN, COFIMVABA, ENGCOBO TO UMTATA TAXI RANK AND RETURN ALONG THE SAME ROUTE.

J42 VREDENBURG - MOUNT FLETCHER

FROM THE TAXI RANK IN VREDENBURG INTO STEPHAN STREET RIGHT INTO MARK STREET TO THE MAIN ROAD PROCEED TO THE R27 INTERSECTION CROSS THE R27 INTERSECTION PROCEED TO LANGEBAAN ROAD PASS HOPEFIELD TO MOORREESBURG, RIEBEECK WEST, TULBAGH, CERES, LAINGSBURG, LEEU-GAMKA, ABERDEEN, GRAAF-REINETT, MIDDLEBURG, STEYNSBURG, MOLTENO, DORDRECHT, INWE, ELLIOTSDALE, UGIE, MACLEAR PROCEED TO MOUNT FLETCHER TAXI RANK AND RETURN. J41 VREDENBURG - ENGCOBO

FROM TAXI RANK AT VREDENBURG IN STEPHEN STREET RIGHT INTO MARK STREET INTO MAIN STREET TILL THE R27 CROSSING CROSS R27 TO LANGEBAAN ROAD CROSS HOPEFILED TO MOORREESBURG, RIEBEECK WEST, TULBAGH, CERES, LAINGSBURG, LEEU GAMKA, ABERDEEN, GRAAFF-REINET, CRADOCK, TARKASTAD, QUEENSTOWN, COFIMVABA TO ENGCOBO TO TAXI AND RETURN ALONG THE SAME ROUTE.

U34 VREDENBURG - WILLOWVALE

FROM TAXI RANK IN VREDENBURG PROCEED TO LANGEBAAN, HOPEFIELD, RIEBEECK -WEST ON THE N1 TO WORCESTER, TOUWSRIVER, LAINGSBURG, LEEU GAMKA, BEAUFORT WEST, ABERDEEN, GRAAF REINET, CRADOCK, TARKASTAD, ENGCOBO, COMFIMVABA, TSOMO, BUTTERWORTH, IDUTYWA TO WILLOWVALE AND RETURN ALONG THE SAME ROUTE. U56 SALDANHA - CENTANI

FROM SALDANHA TAXI RANK ALONG THE R27 ROAD TO MELKBOSSTRAND, CAPE TOWN ALONG N2 TO STRAND, GRABOUW, SWELLENDAM, CALEDON, RIVERSDALE, GEORGE, KNYSNA, PLETTENBERG BAY, PORT ELIZABETH, GRAHAMS TOWN VIA KING WILLIAMS TOWN, EAST LONDON TO NORTH - EAST EXPRESS WAY TO KOMGA ALONG N2 TO BUTTERWORTH, NCIRANA TO CENTANI AND RETURN ALONG THE SAME ROUTE.

OP.8381321. (2) MFANELO MADAZI M. ID NO 7512257015088. (3) DISTRICT: VREDENBURG. POSTAL ADDRESS: 15834 HANNA PARK STREET, GEORGE CARRIDGE, GEORGE CARRIDGE, 7380 C/O OLIFANTS RIVIER TAXI ASSOCIATION POSBUS 2099, VREDENDAL, 8160. (4) NEW APPLICATION. (5) 1 X 15 PASSENGERS. (6) THE CONVEYANCE OF TAXI PASSENGERS. (7) AUTHORITY: MINIBUS TAXI SERVICE

928 VREDENBURG - ONGEGUND

FROM TAXI RANK AT JACOB SADIE STREET VREDENBURG LEFT INTO STEPHEN STREET LEFT INTO SALDANHA ROAD LEFT INTO KOOTJIESKLOOF STREET TO LOUWVILLE RIGHT INTO BERGSIG STREET LEFT INTO HOUTKAPPER STREET LEFT INTO VINK STREET TILL SELF BUILD SCHEME SUBURB INTO PETRUS MEYER DRIVE LEFT INTO KOOJIESKLOOF STREET RIGHT INTO SUIKERBOS AVENUE TILL RAILWAY SUBURB RIGHT INTO PETUNIA STREET TILL NAMAKWA SANDS SUBURB INTO LUPINE STREET RETURN INTO PETUNIA STREET RIGHT INTO ERIKA ROAD RIGHT INTO ANAMONE STREET RIGHT INTO R45 TIGHT TO ONGEGUND SUBURB AND RETURN ALONG THE SAME ROUTE. X47 VREDENBURG - LADY FRERE

FROM TAXI RANK VREDENBURG IN STEPHAN STREET, RIGHT INTO MARK STREET, INTO MAIN STREET TILL R27 CROSSING, CROSS R27 TO ROAD, CROSS LANGEBAAN ROAD, CROSS HOPEFIELD TO MOORREERSBURG, RIEBEECK WEST, TULBAGH, CERES, LAINGSBURG, LEEU GAMKA, ABERDEEN, GRAAF REINET, CRADDOCK, TARKASTAD, QUEENSTOWN, LEFT TO LADY FRERE TAXI RANK AND RETURN ALONG THE SAME ROUTE. 080 VREDENBURG - UMTATA

FROM VREDEBURG TAXI RANK AT MARK STREET RIGHT INTO MAIN STREET VREDENBURG PROCEED TO THE R27 INTERSECTION PROCEED TO LANGEBAAN ROAD, HOPEFIELD, MOORREESBURG, RIEBEECK WEST, WOLSLEY ONTO THE N1 PROCEED TO TOUWSRIVER, LIANGSBURG, LEEU GAMKA TO BEUAFORT WEST, GRAAF REINETT, CRADOCK, TARKASTAD, QUEENSTOWN, COFIMVABA, ENGCOBO TO UMTATA TAXI RANK AND RETURN ALONG THE SAME ROUTE.

J42 VREDENBURG - MOUNT FLETCHER

FROM THE TAXI RANK IN VREDENBURG INTO STEPHAN STREET RIGHT INTO MARK STREET TO THE MAIN ROAD PROCEED TO THE R27 INTERSECTION CROSS THE R27 INTERSECTION PROCEED TO LANGEBAAN ROAD PASS HOPEFIELD TO MOORREESBURG, RIEBEECK WEST, TULBAGH, CERES, LAINGSBURG, LEEU-GAMKA, ABERDEEN, GRAAF-REINETT, MIDDLEBURG, STEYNSBURG, MOLTENO, DORDRECHT, INWE, ELLIOTSDALE, UGIE, MACLEAR PROCEED TO MOUNT FLETCHER TAXI RANK AND RETURN. J41 VREDENBURG - ENGCOBO

FROM TAXI RANK AT VREDENBURG IN STEPHEN STREET RIGHT INTO MARK STREET INTO MAIN STREET TILL THE R27 CROSSING CROSS R27 TO LANGEBAAN ROAD CROSS HOPEFILED TO MOORREESBURG, RIEBEECK WEST, TULBAGH, CERES, LAINGSBURG, LEEU GAMKA, ABERDEEN, GRAAFF-REINET, CRADOCK, TARKASTAD, QUEENSTOWN, COFIMVABA TO ENGCOBO TO TAXI AND RETURN ALONG THE SAME ROUTE. U34 VREDENBURG - WILLOWVALE

FROM TAXI RANK IN VREDENBURG PROCEED TO LANGEBAAN, HOPEFIELD, RIEBEECK -WEST ON THE N1 TO WORCESTER, TOUWSRIVER, LAINGSBURG, LEEU GAMKA, BEAUFORT WEST, ABERDEEN, GRAAF REINET, CRADOCK, TARKASTAD, ENGCOBO, COMFIMVABA, TSOMO, BUTTERWORTH, IDUTYWA TO WILLOWVALE AND RETURN ALONG THE SAME ROUTE. U56 SALDANHA - CENTANI

FROM SALDANHA TAXI RANK ALONG THE R27 ROAD TO MELKBOSSTRAND, CAPE TOWN ALONG N2 TO STRAND, GRABOUW, SWELLENDAM, CALEDON, RIVERSDALE, GEORGE, KNYSNA, PLETTENBERG BAY, PORT ELIZABETH, GRAHAMS TOWN VIA KING WILLIAMS TOWN, EAST LONDON TO NORTH - EAST EXPRESS WAY TO KOMGA ALONG N2 TO BUTTERWORTH, NCIRANA TO CENTANI AND RETURN ALONG THE SAME ROUTE.

OP.8381322. (2) STEMELA SAMSON S ID NO 7303045729085. (3) DISTRICT: VREDENBURG. POSTAL ADDRESS: 7 FARMER STREET, ONGEGUND, VREDENBURG, 7320 C/O OLIFANTS RIVIER TAXI ASSOCIATION POSBUS 2099, VREDENDAL, 8160. (4) NEW APPLICATION. (5) 1 X 15 PASSENGERS. (6) THE CONVEYANCE OF TAXI PASSENGERS. (7) AUTHORITY: MINIBUS TAXI SERVICE

928 VREDENBURG - ONGEGUND

FROM TAXI RANK AT JACOB SADIE STREET VREDENBURG LEFT INTO STEPHEN STREET LEFT INTO SALDANHA ROAD LEFT INTO KOOTJIESKLOOF STREET TO LOUWVILLE RIGHT INTO BERGSIG STREET LEFT INTO HOUTKAPPER STREET LEFT INTO VINK STREET TILL SELF BUILD SCHEME SUBURB INTO PETRUS MEYER DRIVE LEFT INTO KOOJIESKLOOF STREET RIGHT INTO SUIKERBOS AVENUE TILL RAILWAY SUBURB RIGHT INTO PETUNIA STREET TILL NAMAKWA SANDS SUBURB INTO LUPINE STREET RETURN INTO PETUNIA STREET RIGHT INTO ERIKA ROAD RIGHT INTO ANAMONE STREET RIGHT INTO R45 TIGHT TO ONGEGUND SUBURB AND RETURN ALONG THE SAME ROUTE. X47 VREDENBURG - LADY FRERE

FROM TAXI RANK VREDENBURG IN STEPHAN STREET, RIGHT INTO MARK STREET, INTO MAIN STREET TILL R27 CROSSING, CROSS R27 TO ROAD, CROSS LANGEBAAN ROAD, CROSS HOPEFIELD TO MOORREERSBURG, RIEBEECK WEST, TULBAGH, CERES, LAINGSBURG, LEEU GAMKA, ABERDEEN, GRAAF REINET, CRADDOCK, TARKASTAD, QUEENSTOWN, LEFT TO LADY FRERE TAXI RANK AND RETURN ALONG THE SAME ROUTE. 080 VREDENBURG - UMTATA

FROM VREDEBURG TAXI RANK AT MARK STREET RIGHT INTO MAIN STREET VREDENBURG PROCEED TO THE R27 INTERSECTION PROCEED TO LANGEBAAN ROAD, HOPEFIELD, MOORREESBURG, RIEBEECK WEST, WOLSLEY ONTO THE N1 PROCEED TO TOUWSRIVER, LIANGSBURG, LEEU GAMKA TO BEUAFORT WEST, GRAAF REINETT, CRADOCK, TARKASTAD, QUEENSTOWN, COFIMVABA, ENGCOBO TO UMTATA TAXI RANK AND RETURN ALONG THE SAME ROUTE.

J42 VREDENBURG - MOUNT FLETCHER

FROM THE TAXI RANK IN VREDENBURG INTO STEPHAN STREET RIGHT INTO MARK STREET TO THE MAIN ROAD PROCEED TO THE R27 INTERSECTION CROSS THE R27 INTERSECTION PROCEED TO LANGEBAAN ROAD PASS HOPEFIELD TO MOORREESBURG, RIEBEECK WEST, TULBAGH, CERES, LAINGSBURG, LEEU-GAMKA, ABERDEEN, GRAAF-REINETT, MIDDLEBURG, STEYNSBURG, MOLTENO, DORDRECHT, INWE, ELLIOTSDALE, UGIE, MACLEAR PROCEED TO MOUNT FLETCHER TAXI RANK AND RETURN. J41 VREDENBURG - ENGCOBO

FROM TAXI RANK AT VREDENBURG IN STEPHEN STREET RIGHT INTO MARK STREET INTO MAIN STREET TILL THE R27 CROSSING CROSS R27 TO LANGEBAAN ROAD CROSS HOPEFILED TO MOORREESBURG, RIEBEECK WEST, TULBAGH, CERES, LAINGSBURG, LEEU GAMKA, ABERDEEN, GRAAFF-REINET, CRADOCK, TARKASTAD, QUEENSTOWN, COFIMVABA TO ENGCOBO TO TAXI AND RETURN ALONG THE SAME ROUTE. U34 VREDENBURG - WILLOWVALE

FROM TAXI RANK IN VREDENBURG PROCEED TO LANGEBAAN, HOPEFIELD, RIEBEECK -WEST ON THE N1 TO WORCESTER, TOUWSRIVER, LAINGSBURG, LEEU GAMKA, BEAUFORT WEST, ABERDEEN, GRAAF REINET, CRADOCK, TARKASTAD, ENGCOBO, COMFIMVABA, TSOMO, BUTTERWORTH, IDUTYWA TO WILLOWVALE AND RETURN ALONG THE SAME ROUTE. U56 SALDANHA - CENTANI

FROM SALDANHA TAXI RANK ALONG THE R27 ROAD TO MELKBOSSTRAND, CAPE TOWN ALONG N2 TO STRAND, GRABOUW, SWELLENDAM, CALEDON, RIVERSDALE, GEORGE, KNYSNA, PLETTENBERG BAY, PORT ELIZABETH, GRAHAMS TOWN VIA KING WILLIAMS TOWN, EAST LONDON TO NORTH - EAST EXPRESS WAY TO KOMGA ALONG N2 TO BUTTERWORTH, NCIRANA TO CENTANI AND RETURN ALONG THE SAME ROUTE.

OP.8381395. (2) JEZILE TOBILE T ID NO 8806016115083. (3) DISTRICT: CAPE TOWN. POSTAL ADDRESS: 11 NTSIKIZI AVENUE, JOE SLOVO PARK, MILNERTON, 7441. (4) NEW APPLICATION. (5) 1 X 16 PASSENGERS. (6) THE CONVEYANCE OF OTHER. (7) AUTHORITY: CHARTER SERVICE

FROM PICK UP POINTS WITHIN A RADIUS OF 35 KILOMETRES FROM PLACE OF BUSINESS SITUATED AT NO 11 NTSIKIZI AVENUE, MILNERTON TO POINTS WITHIN THE REPUBLIC OF SOUTH AFRICA AND RETURN.

OP.8381486. (2) THROUGH US TRAVEL ID NO 201650570007. (3) DISTRICT: SIMONSTAD. POSTAL ADDRESS: P O BOX 71, MUIZENBERG, MUIZENBERG, 7950. (4) NEW APPLICATION. (5) 1 X 7 PASSENGERS. (6) THE CONVEYANCE OF OTHER. (7) AUTHORITY: CHARTER SERVICE

FROM PICKUP POINTS WITHIN THE RADIUS OF 35 KILOMETRES FROM PLACE OF BUSINESS SITUATED AT 7 SAND PIPER MEWS, MUIZENBERG TO POINTS WITHIN THE

REPUBLIC OF SOUTH AFRICA AND RETURN.

OP.8381501. (2) MTENGWANE LENNOX SAMKELO LS ID NO 5705305470089. (3) DISTRICT: WYNBERG. POSTAL ADDRESS: L588 NONTSELE STREET, SITE B, KHAYELITSHA, 7784. (4) NEW APPLICATION. (5) 1 X 16 PASSENGERS. (6) THE CONVEYANCE OF TAXI PASSENGERS. (7) AUTHORITY: 473 KHAYELITSHA - SEA POINT

FROM TAXI RANK AT SITE C KHAYELITSHA, LEFT INTO LANSDOWNE ROAD TOWARDS MEW WAY, LEFT AT TRAFFIC SIGNAL AT MEW WAY, LEFT ONTO N2, PROCEED ALONG N2 WHICH BECOMES SETTLERS WAY, ALONG SETTLERS WAY, EASTERN BOULEVARD, INTO TABLE BAY BOULEVARD, RIGHT INTO WESTERN BOULEVARD, ALONG WESTERN BOULEVARD, LEFT INTO ASHSTEAD ROAD, RIGHT INTO MAIN ROAD TO REGENT STREET, RIGHT INTO QUEENS ROAD SEA POINT AND RETURN AS FOLLOWS: INTO REGENT STREET, INTO MAIN ROAD, ALONG MAIN ROAD WHICH BECOMES SOMERSET ROAD, LEFT INTO BUITENGRACHT STREET, RIGHT INTO HANS STRIJDOM AVENUE, LEFT INTO HEERENGRACHT, RIGHT INTO HERTZOG BOULEVARD, RIGHT INTO OSWALD PIROW STREET, RIGHT INTO TOP DECK CAPE TOWN RAILWAY STATION, LEFT INTO OSWALD PIROW STREET, RIGHT INTO EASTERN BOULEVARD, SETTLERS WAY, N2, MEW WAY, LANSDOWNE ROAD TO SITE C KHAYELITSHA. SUBJECT TO THE FOLLOWING CONDITION: 1) THAT PASSENGERS ARE NOT PICKED UP IN SEA POINT, 2) SUBJECT TO THE CONDITION THAT PASSENGERS ARE ONLY PICKED UP AT TOP DECK CAPE TOWN RAILWAY STATION ON THE RETURN JOURNEY AND 3) SUBJECT TO THE CONDITION THAT NO PASSENGERS ARE SET DOWN OR PICKED-UP ON WESTERN BOULEVARD.

607 KHAYELITSHA - CAPE TOWN

FROM TAXI RANK AT SITE C, KHAYELITSHA, RIGHT INTO HOZA STREET, LEFT INTO LANSDOWNE ROAD TOWARDS MEW WAY, LEFT AT TRAFFIC SIGNAL AT MEW WAY, LEFT ONTO N2, PROCEED ALONG N2 WHICH BECOMES SETTLERS WAY, ALONG SETTLERS WAY, INTO EASTERN BOULEVARD, LEFT INTO OSWALD PIROW STREET, RIGHT INTO TOP DECK CAPE TOWN RAILWAY STATION CAPE TOWN AND RETURN ALONG THE SAME ROUTE SUBJECT TO THE CONDITION THAT ON THE FORWARD JOURNEY NO PASSENGERS ARE PICKED-UP OR SET DOWN AFTER THE VEHICLE HAS LEFT KHAYELITSHA AND ONLY DROPPED-OFF AT TOP DECK CAPE TOWN RAILWAY STATION AND ON THE RETURN JOURNEY NO PASSENGERS BE PICKED-UP AFTER LEAVING TOP DECK CAPE TOWN RAILWAY STATION AND ONLY DROPPED-OFF AFTER REACHING KHAYELITSHA.

D27 KHAYELITSHA - SEA POINT

FROM TAXI RANK AT SITE C KHAYELITSHA, LEFT INTO LANSDOWNE ROAD, LEFT INTO MEW WAY, LEFT ONTO N2, PROCEED ALONG N2 WHICH BECOMES SETTLERS WAY, ALONG SETTLERS WAY, INTO EASTERN BOULEVARD, INTO TABLE BAY BOULEVARD, INTO BUITENGRACHT STREET, RIGHT INTO SOMERSET ROAD, ALONG MAIN ROAD, INTO REGENT STREET SEA POINT AND RETURN AS FOLLOWS: INTO REGENT STREET, INTO MAIN ROAD, INTO SOMERSET ROAD, LEFT INTO BUITENGRACHT STREET, RIGHT INTO HANS STRIJDOM AVENUE, LEFT INTO HEERENGRACHT ROAD, RIGHT INTO HERTZOG BOULEVARD, RIGHT INTO OSWALD PIROW STREET, RIGHT INTO TOP DECK CAPE TOWN RAILWAY STATION CAPE TOWN, LEFT INTO OSWALD PIROW STREET, RIGHT INTO EASTERN BOULEVARD, INTO SETTLERS WAY, INTO

MEW WAY, INTO LANSDOWNE ROAD TO TAXI RANK AT SITE C KHAYELITSHA SUBJECT TO THE FOLLOWING CONDITION: 1) THAT PASSENGERS ARE NOT PICKED UP IN SEA POINT, 2) SUBJECT TO THE CONDITION THAT PASSENGERS ARE ONLY PICKED UP AT TOP DECK CAPE TOWN RAILWAY STATION ON THE RETURN JOURNEY AND 3) SUBJECT TO THE CONDITION THAT NO PASSENGERS ARE SET DOWN OR PICKED-UP ON WESTERN BOULEVARD.

E98 KHAYELITSHA - UMTATA

FROM THE TAXI RANK AT THE TREK GARAGE IN LANSDOWNE ROAD KHAYELITSHA, LEFT INTO MEW WAY, LEFT ONTO R300, ONTO N1, ALONG N1 TO BEAUFORT WEST, INTO DONKIN STREET, RIGHT INTO VOORTREKKER STREET, INTO R61, ALONG R61 TO ABERDEEN, LEFT ONTO R57 TO GRAAFF REINET, THEN ALONG THE R61 TO QUEENSTOWN, RIGHT INTO ROBERTSON ROAD, RIGHT INTO CALDERWOOD STREET TO TAXI RANK IN CALDERWOOD STREET QUEENSTOWN, INTO R61 TO TAXI RANK IN UMTATA AND RETURN ALONG THE SAME ROUTE.

E9 KHAYELITSHA - EAST LONDON

FROM TAXI RANK AT THE TREK GARAGE IN KHAYELITSHA, INTO LANSDOWNE ROAD, LEFT INTO MEW WAY, RIGHT ONTO N2, ALONG N2 TO KING WILLIAMS TOWN, ALONG N2 TO THE AMALINDA OFF-RAMP IN EAST LONDON, PROCEED ALONG THE OFF-RAMP TO THE STOP STREET, TURN RIGHT INTO VOORTREKKER ROAD AND PROCEED ALONG VOORTREKKER ROAD WHICH BECOMES AMALINDA MAIN ROAD TO THE FRERE HOSPITAL, TURN RIGHT INTO LENNOX ROAD AND PROCEED TO THE 4 WAY STOP AT THE ORIENTAL PLAZA, PROCEED ALONG MILNER ROAD TO THE STOP STREET, TURN RIGHT INTO ST. JOHN'S ROAD TO THE ROBOT, THEN TURN LEFT INTO NORTH WEST EXPRESS WAY, PROCEED ALONG NORTH WEST EXPRESS WAY WHICH BECOMES BUFFALO STREET, TURN INTO EAST LONDON TAXI CITY RANK AND RETURN.

537 KHAYELITSHA - EAST LONDON

FROM THE TREK GARAGE IN LANSDOWNE ROAD KHAYELITSHA, LEFT INTO MEW WAY, LEFT ONTO N2, LEFT ONTO R300, ONTO N1, ALONG N1 UNTIL BEAUFORT WEST, RIGHT INTO R61, ALONG R61 TOWARDS GRAAFF REINETTE, TURN RIGHT TO PORT ELIZABETH, THROUGH JANSENVILLE, SOMERSET EAST, ADELAIDE, FORT BEAUFORT, MADALA, ALICE, KING WILLIAMS TOWN TO EAST LONDON AND RETURN ALONG THE SAME ROUTE. E20 KHAYELITSHA - TSOLO

FROM TAXI RANK AT THE TREK GARAGE KHAYELITSHA, INTO LANSDOWNE ROAD, LEFT INTO MEW WAY, LEFT ONTO N2, ALONG N2, LEFT ONTO R300 TOWARDS N1, ONTO N1, ALONG N1 TO RICHMOND, RIGHT ONTO R398, ALONG R398 TO MIDDELBURG, ONTO R56, ALONG R56 TO INDWE, RIGHT ONTO R396, ALONG R396 TO TAXI RANK AT TSOLO AND RETURN ALONG THE SAME ROUTE. F44 KHAYELITSHA - IDUTYWA

FROM TAXI RANK AT TREK GARAGE IN LANSDOWNE ROAD KHAYELITSHA, LEFT INTO MEW WAY, LEFT ONTO N2, ALONG N2 TO R300, ONTO R300 TO N1, ONTO N1 TO WORCESTER, RIGHT ONTO R60 THROUGH ROBERTSON AND ASHTON, RIGHT TO SWELLENDAM, LEFT ONTO N2, ALONG N2 TO COLCHESTER, RIGHT INTO R72 TO EAST LONDON, LEFT ONTO N2 TO IDUTYWA AND RETURN ALONG THE SAME ROUTE. F61 KHAYELITSHA - TELLE BRIDGE

FROM TAXI RANK AT TREK GARAGE IN LANSDOWNE ROAD KHAYELITSHA, LEFT INTO MEW WAY, LEFT ONTO N2, ALONG N2 TO R300, ONTO R300 TO N1, ONTO N1 TO COLESBERG, RIGHT ONTO R58 TO LADY GREY, RIGHT ONTO R393 TO STERKSPRUIT ONTO PALMIET AT TELLE BRIDGE AND RETURN ALONG THE SAME ROUTE.

OP.8381503. (2) FIRDOWS DALVI FD ID NO 8505050023084. (3) DISTRICT: WYNBERG. POSTAL ADDRESS: 14 STARLING STREET, RYLANDS, ATHLONE, 8001. (4) NEW APPLICATION. (5) 1 X 5 PASSENGERS. (6) THE CONVEYANCE OF OTHER. (7) AUTHORITY: METERED TAXI SERVICE

FROM HOLDER'S PLACE OF BUSINESS SITUATED AT NO. 14 STARLING STREET, RYLANDS, ATHLONE TO PLACES WITHIN A RADIUS OF 35 KILOMETRES AND RETURN. TARIFF INFORMATION:

FLAG FALL : R15.00 RATE PER KILOMETRE : R13.00 WAITING TIME PER HOUR : R60.00

OP.8381518. (2) SWANEPOEL JUAN RENALDO O'DONOVAN JRO ID NO 6808295131080. (3) DISTRICT: CAPE TOWN. POSTAL ADDRESS: P O BOX 4223, MONTAGU, 6720. (4) ADDITIONAL AUTHORITY, PERMIT NO. 1883454/0 FROM SWANEPOEL JUAN RENALDO O'DONOVAN JRO (60 X PASSENGERS, DISTRICT: CAPE TOWN). (5) 1 X 60 PASSENGERS. (6) THE CONVEYANCE OF OTHER. (7) AUTHORITY: Permit No. 1883454/0

ADDITIONAL AUTHORITY

CHARTER SERVICE

WITH A PICK-UP RADIUS OF 50 KILOMETRES FROM THE PLACE OF BUSINESS SITUATED

AT NO. 48 EIKE AVENUE, MONTAGU TO POINTS WITHIN THE REPUBLIC OF SOUTH AFRICA AND RETURN.

OP.8381520. (2) SWANEPOEL JUAN RENALDO O'DONOVAN JRO ID NO 6808295131080. (3) DISTRICT: MONTAGU. POSTAL ADDRESS: P O BOX 4223, MONTAGU, 6720. (4) NEW APPLICATION. (5) 1 X 14 PASSENGERS. (6) THE CONVEYANCE OF OTHER. (7) AUTHORITY: CHARTER SERVICE

WITH A PICK-UP RADIUS OF 50 KILOMETRES FROM PLACE OF BUSINESS SITUATED AT NO. 48 EIKE AVENUE, MONTAGU TO POINTS WITHIN THE REPUBIC OF SOUTH AFRICA AND RETURN.

OP.8381531. (2) MTIYA NOSOMI AGNES NA ID NO 5506120723086. (3) DISTRICT: STELLENBOSCH. POSTAL ADDRESS: D126 MONDE CRESCENT, KHAYAMANDI, STELLENBOSCH, 7600. (4) NEW APPLICATION. (5) 1 X 15 PASSENGERS. (6) THE CONVEYANCE OF TAXI PASSENGERS. (7) AUTHORITY: 676 STELLENBOSCH - KAYAMANDI

FROM TAXI RANK AT BERGZICHT STELLENBOSCH LEFT INTO MERRIMAN AVENUE LEFT INTO ADAM TAS ROAD RIGHT INTO GEORGE BLAKE AVENUE TILL KAYAMANDI SUBURB AND RETURN AS FOLLOW INTO GEORGE BLAKE AVENUE TO STELLENBOSCH BUSINESS SECTION AND SURROUNDED SUBURBS NAMELY PARADYSKLOOF, ONDER PAPAGAAIBERG, DIE BOORD, DALSIG, KRIGEVILLE, KARINDAL, UNIE PARK, SIMONSWYK, PLAKENBURG INDUSTRIAL AREA AND DEVONALLE INDUSTRIAL AREA SUBJECT TO THE FOLLOWING CONDITIONS 1. PASSENGERS MAY ONLY BE PICK-UP AT BERGZICHT TAXI RANK 2. PASSENGERS MUST BE PICK-UP AT ALL TIMES FROM SHOWN AREAS EXCEPTED BETWEEN 19:00 AND 09:00 AND ONLY IF IT'S A LEGAL PARKING. 677 STELLENBOSCH - KAYAMANDI

FROM TAXI RANK AT BERGZICHT STELLENBOSCH LEFT INTO BIRD STREET TILL KAYAMNDI TRAFFIC LIGHTS TO KAYAMANDI SUBUR AND RETURN AS FOLLOWS RIGHT INTO BIRD STREET TO TO STELLENBOSCH BUSINESS SECTION AND SURROUNDED SUBURBS NAMELY PARADYSKLOOF, ONDER PAPAGAAIBERG, DIE BOORD, DALSIG, KRIGEVILLE, KARINDAL, UNIE PARK, SIMONSWYK, PLAKENBURG INDUSTRIAL AREA AND DEVONALLE INDUSTRIAL AREA SUBJECT TO THE FOLLOWING CONDITIONS 1. PASSENGERS MAY ONLY BE PICK-UP AT BERGZICHT TAXI RANK 2. PASSENGERS MUST BE PICK-UP AT ALL TIMES FROM SHOWN AREAS EXCEPTED BETWEEN 19:00 AND 09:00 AND ONLY IF IT'S A LEGAL PARKING.

Y48 STELLENBOSCH - R310 VIA ANNANDALE ROAD (ROUTE 1)

FROM TAXI RANK AT BERGZICHT STELLENBOSCH, LEFT INTO BIRD STREET, LEFT INTO MERRIMAN AVENUE, LEFT INTO ADAM TAS ROAD, ONTO THE R44, RIGHT INTO TECHNO PARK. FROM TECHNO PARK, RIGHT ONTO THE R44, INTO ANNANDALE ROAD, LEFT ONTO THE R310 (BADEN POWELL DRIVE) UNTIL STELLENBOSCH WC024 BORDER, BACK ONTO THE R310 (BADEN POWELL DRIVE), RIGHT INTO ANNANDALE ROAD, LEFT ONTO THE R44, LEFT INTO TECHNO PARK. FROM TECHNO PARK, LEFT ONTO THE R44 AND THE SURROUNDING SUBURBS NAMELY; PARADYSKLOOF, ONDER PAPEGAAIBERG, DIE BOORD, DALSIG, KRIGEVILLE, KARINDAL, UNIEPARK, SIMONSWYK, PLAKENBERG, INDUSTRIAL AREA AND DEVON VALLEY INDUSTRIAL AREA TO TAXI RANK AT BERGZICHT STELLENBOSCH.

SUBJECT TO THE FOLLOWING CONDITIONS:

* PASSENGERS MAY ONLY BE PICKED-UP AT BERGZICHT TAXI RANK AND NO PASSENGERS TO EMBARK ON THE R44 UNTIL BERGZICHT RANK IS REACHED.

* PASSENGERS CAN ONLY DISEMBARK ON THE FORWARD JOURNEY FROM BERGZICHT TAXI RANK.

* PASSENGERS CAN ONLY EMBARK AT DE ZALZE WITH THE RETURN JOURNEY TO STELLENBOSCH.

* PASSENGERS CAN ONLY EMBARK AT SPIER ON THE R310 (BADEN POWELL DRIVE) WITH THE RETURN JOURNEY TO STELLENBOSCH.

* NO PASSENGERS TO EMBARK OR DISEMBARK ON THE FORWARD AND RETURN JOURNEYS" Y49 STELLENBOSCH - R310 VIA ANNANDALE ROAD (ROUTE 2)

FROM TAXI RANK AT BERGZICHT STELLENBOSCH, LEFT INTO BIRD STREET, LEFT INTO MERRIMAN AVENUE, LEFT INTO ADAM TAS ROAD, ONTO THE R44, RIGHT INTO TECHNO PARK. FROM TECHNO PARK, RIGHT ONTO THE R44, INTO ANNANDALE ROAD, LEFT ONTO THE R310 (BADEN POWELL DRIVE) UNTIL STELLENBOSCH WC024 BORDER, BACK ONTO THE R310 (BADEN POWELL DRIVE), STRAIGHT ALONG THE R310 (BADEN POWELL DRIVE) RIGHT ONTO THE M12 TO TAXI RANK AND BERGZICHT STELLENBOSCH. SUBJECT TO THE FOLLOWING CONDITIONS:

* PASSENGERS MAY ONLY BE PICKED-UP AT BERGZICHT TAXI RANK AND NO PASSENGERS TO EMBARK ON THE R44 UNTIL BERGZICHT RANK IS REACHED.

* PASSENGERS CAN ONLY DISEMBARK ON THE FORWARD JOURNEY FROM BERGZICHT TAXI RANK.

* PASSENGERS CAN ONLY EMBARK AT DE ZALZE WITH THE RETURN JOURNEY TO STELLENBOSCH.

* PASSENGERS CAN ONLY EMBARK AT SPIER ON THE R310 (BADEN POWELL DRIVE) WITH THE RETURN JOURNEY TO STELLENBOSCH.

* NO PASSENGERS TO EMBARK OR DISEMBARK ON THE FORWARD AND RETURN JOURNEYS" Y50 STELLENBOSCH - R310 VIA ANNANDALE ROAD (ROUTE3)

FROM TAXI RANK AT BERGZICHT STELLENBOSCH, LEFT INTO BIRD STREET, LEFT INTO MERRIMAN AVENUE, LEFT INTO ADAM TAS ROAD, ONTO THE R44, RIGHT INTO ADAM TAS ROAD, STRAIGHT ALONG ADAM TAS ROAD, TO THE R310 (BADEN POWELL DRIVE), LEFT ON THE R310 (BADEN POWELL DRIVE), LEFT INTO ANNANDALE ROAD, LEFT ONTO THE R44 LEFT INTO TECHNO PARK. FROM TECHNO PARK, LEFT ONTO THE R44 AND THE SURROUNDING SUBURBS NAMELY; PARADYSKLOOF, ONDER PAPEGAAIBERG, DIE BOORD, DALSIG, KRIGEVILLE, KARINDAL, UNIEPARK, SIMONSWYK TO TAXI RANK AT BERGZICHT STELLENBOSCH.

SUBJECT TO THE FOLLOWING CONDITIONS:

* PASSENGERS MAY ONLY BE PICKED-UP AT BERGZICHT TAXI RANK AND NO PASSENGERS TO EMBARK ON THE R44 UNTIL BERGZICHT RANK IS REACHED.

* PASSENGERS CAN ONLY DISEMBARK ON THE FORWARD JOURNEY FROM BERGZICHT TAXI RANK.

* PASSENGERS CAN ONLY EMBARK AT DE ZALZE WITH THE RETURN JOURNEY TO STELLENBOSCH.

* PASSENGERS CAN ONLY EMBARK AT SPIER ON THE R310 (BADEN POWELL DRIVE) WITH THE RETURN JOURNEY TO STELLENBOSCH.

* NO PASSENGERS TO EMBARK OR DISEMBARK ON THE FORWARD AND RETURN JOURNEYS" SCHOLAR SERVICE

THE CONVEYANCE OF LEARNERS FROM THEIR PLACES OF RESIDENCES SITUATED AT KAYAMANDI STELLENBOSCH TO THEIR RESPECTIVE SCHOOLS NAMELY MONUMENT PARK HIGH AND SIMONSBERG PRIMARY SCHOOL AND RETURN. TIMETABLE

MORNING : 06H05 - 07H30 AFTERNOON : 14H20 - 15H30

OP.8381559. (2) MYINDI SIYANDA S ID NO 7906215495087. (3) DISTRICT: CAPE TOWN. POSTAL ADDRESS: NY 74 NO 4, GUGULETU, 7750. (4) NEW APPLICATION. (5) 1 X 13 PASSENGERS. (6) THE CONVEYANCE OF TAXI PASSENGERS. (7) AUTHORITY:

214 CAPE TOWN HIGH LEVEL ROAD - CAMPS BAY

FROM TAXI RANK AT TOP DECK CAPE TOWN RAILWAY STATION, LEFT INTO OSWALD PIROW ROAD, LEFT INTO HERTZOG BOULEVARD, LEFT INTO HEERENGRACHT, RIGHT INTO HANS STRYDOM, LEFT INTO BUITENGRACHT STREET, RIGHT INTO STRAND STREET, THROUGH DE WATERKANT, CONTINUE ALONG HIGH LEVEL ROAD, RIGHT INTO DE AVENUE, LEFT INTO KLOOF ROAD, RIGHT INTO FIR ROAD, LEFT INTO BROMPTON ROAD WHICH BECOMES RAVINE ROAD, RIGHT INTO VICTORIA ROAD, CONTINUE ALONG VICTORIA ROAD THROUGH BANTRY BAY, CLIFTON TO CAMPS BAY AND RETURN ALONG THE SAME ROUTE. 215 CAPE TOWN MAIN ROAD - CAMPS BAY

FROM TAXI RANK AT TOP DECK CAPE TOWN RAILWAY STATION, LEFT INTO OSWALD PIROW ROAD, LEFT INTO HERTZOG BOULEVARD, LEFT INTO HEERENGRACHT, RIGHT INTO HANS STRYDOM, LEFT INTO BUITENGRACHT STREET, RIGHT INTO SOMERSET ROAD WHICH BECOMES MAIN ROAD GREEN POINT, THROUGH SEA POINT TAKING RIGHT HAND FORK WHICH BECOMES REGENT STREET, LEFT INTO QUEENS ROAD, RIGHT INTO VICTORIA ROAD BANTRY BAY, CONTINUE ALONG VICTORIA ROAD THROUGH CLIFTON TO CAMPS BAY AND RETURN ALONG THE SAME ROUTE.

216 CAPE TOWN KLOOF ROAD - CAMPS BAY

FROM TAXI RANK AT TOP DECK CAPE TOWN RAILWAY STATION, LEFT INTO OSWALD PIROW ROAD, LEFT INTO HERTZOG BOULEVARD, LEFT INTO HEERENGRAGHT, RIGHT INTO HANS STRYDOM, LEFT INTO BUITENGRACHT STREET, CONTINUE ALONG NEW CHURCH STREET, OVER KLOOF NEK TO CAMPS BAY DRIVE, ALONG CAMPS BAY DRIVE TO VICTORIA ROAD THROUGH BANTRY BAY, CLIFTON TO CAMPS BAY AND RETURN ALONG THE SAME ROUTE.

217 CAPE TOWN WESTERN BOULEVARD - CAMPS BAY

FROM TAXI RANK AT TOP DECK CAPE TOWN RAILWAY STATION, LEFT INTO OSWALD PIROW ROAD, LEFT INTO HERTZOG BOULEVARD, LEFT INTO HEERENGRAGHT, RIGHT INTO HANS STRYDOM, ALONG PORT ROAD WHICH BECOMES WESTERN BOULEVARD, WHICH BECOMES BEACH ROAD, THROUGH THREE ANCHOR BAY, CONTINUE ALONG BEACH ROAD, LEFT INTO QUEENS ROAD, RIGHT INTO VICTORIA ROAD, THROUGH BANTRY BAY, CLIFTON TO CAMPS BAY AND RETURN ALONG THE SAME ROUTE. 625 CAPE TOWN - CAMPS BAY

FROM TAXI RANK AT TOP DECK CAPE TOWN RAILWAY STATION CAPE TOWN, RIGHT INTO OSWALD PIROW STREET, RIGHT INTO SIR LOWRY ROAD, INTO DARLING STREET, RIGHT INTO ADDERLEY STREET, PICK-UP AT WOOLWORTHS ONLY, LEFT INTO STRAND STREET, RIGHT INTO CHIAPPINI STREET, LEFT INTO WATERKANT STREET, RIGHT INTO HUDSON STREET, LEFT INTO SOMERSET ROAD, INTO MAIN ROAD, ALONG MAIN ROAD, LEFT INTO QUEENS ROAD, RIGHT INTO VICTORIA ROAD, ALONG VICTORIA ROAD TO TAXI RANK IN MAIN ROAD CAMPS BAY AND RETURN ALONG THE SAME ROUTE. D48 CAPE TOWN - SEA POINT

FROM TAXI RANK AT TOP DECK CAPE TOWN RAILWAY STATION CAPE TOWN, RIGHT INTO OSWALD PIROW STREET, RIGHT INTO SIR LOWRY ROAD, INTO DARLING STREET, RIGHT INTO BUITENKANT STREET, LEFT INTO STRAND STREET, RIGHT INTO ROSE STREET, LEFT INTO WATERKANT STREET, RIGHT INTO CHIAPPINI STREET, LEFT INTO SOMERSET ROAD, INTO MAIN ROAD, ALONG MAIN ROAD, INTO REGENT STREET SEA POINT TO CIRCLE IN SEA POINT AND RETURN ALONG THE SAME ROUTE.

OP.8381562. (2) NGALONKULU LEO LINDA LL ID NO 6703255394085. (3) DISTRICT: WYNBERG. POSTAL ADDRESS: ZONE 8 ROOM 61, LANGA, 7455 C/O CATA EYONA CORNER NY1 AND NY 135, GUGULETHU, 7785. (4) CHANGE OF PARTICULARS, PERMIT NO. 1795224/3 FROM NGALONKULU LEO LINDA LL (15 X PASSENGERS, DISTRICT: WYNBERG). (5) 1 X 15 PASSENGERS. (6) THE CONVEYANCE OF TAXI PASSENGERS. (7) AUTHORITY:

Permit No. 1795224/3 ADDITIONAL AUTHORITY

125 SAMORA MACHEL - MELKBOSSTRAND - KILLARNEY

FROM SAMORA MACHEL TAXI RANK INITO CHRIS HANI CRESCENT, RIGHT INTO OLIVER DRIVE, RIGHT INTO VANGUARD DRIVE, LEFT ONTO N2, RIGHT INTO VANGUARD DRIVE, LEFT AT OFF-RAMP TO BOSMANSDAM ROAD, PROCEED ALONG BOSMANSDAM ROAD, RIGHT INTO MONTAGU DRIVE, RIGHT AT KOEBERG ROAD, LEFT INTO BLAAUWBERG ROAD, RIGHT INTO MARINE DRIVE TO BLUE PETER HOTEL, PROCEED ALONG OTTO DU PLESSIS DRIVE TO MELKBOSSTRAND AND PROCEED OVER THE R27, WEST COAST ROAD TO N7, RIGHT INTO N7 ALONG N7 TO POTSDAM ROAD, RIGHT INTO POTSDAM ROAD ALONG POTSDAM ROAD TO TAXI RANK AT KILLARNEY AND RETURN ALONG THE SAME ROUTE SUBJECT TO THCONDITION ONCE THE VEHICLE LEAVENUES SAMORA MACHEL NO PASSENGERS ARE PICKED UP AND ON RETURN JOURNEY NO PASSENGERS SET DOWN BEFORE SAMORA MACHEL IS REACHED.

N77 SAMORA MACHEL - CAPE TOWN

FROM SAMORA MACHEL, INTO CHRIS HANI CRESCENT, RIGHT INTO OLIVER TAMBO DRIVE, RIGHT INTO VANGUARD DRIVE, LEFT ONTO KLIPFONTEIN ROAD, INTO DURBAN ROAD, INTO ST PETERS ROAD, RIGHT INTO MAIN ROAD MOWBRAY, ALONG MAIN ROAD WHICH BECOMES VICTORIA ROAD, WHICH BECOMES SIR LOWRY ROAD, RIGHT INTO OSWALD PIROW STREET, LEFT INTO TOP DECK, CAPE TOWN RAILWAY STATION CAPE TOWN AND RETURN ALONG THE SAME ROUTE.

OP.8381571. (2) NDARA STEPHEN BOSWELL SB ID NO 4902025601082. (3) DISTRICT: WYNBERG. POSTAL ADDRESS: 22 SAKHWATSHA STREET, ILITHA PARK, KHAYELITSHA, 7784. (4) ADDITIONAL AUTHORITY, PERMIT NO. 1808287/3 FROM NDARA STEPHEN BOSWELL SB (15 X PASSENGERS, DISTRICT: WYNBERG). (5) 1 X 15 PASSENGERS. (6) THE CONVEYANCE OF TAXI PASSENGERS. (7) AUTHORITY: Permit No. 1808287/3

ADDITIONAL AUTHORITY

M66 KHAYELITSHA - BLAAUWBERG

FROM TAXI RANK AT SITE C KHAYELITSHA, LEFT INTO LANSDOWNE ROAD TOWARDS MEW WAY, LEFT AT TRAFFIC SIGNALS AT MEW WAY, LEFT ONTO N2, PROCEED ALONG N2, TURNING INTO VANGUARD DRIVE, LEFT INTO BOSMANSDAM ROAD, RIGHT INTO MONTAGUE DRIVE AND TURN LEFT INTO RACE COURSE ROAD AND TURN RIGHT OTTO DU PLESSIS DRIVE AND TURN LEFT INTO OCEAN DRIVE AND LEFT INTO BAY BEACH AVENUE AND LEFT TO MARINE DRIVE AND RETURN SAME ROUTE LEFT INTO SIR DAVID BIRD AND TURN LEFT OTTO DU PLESIS PROCEED STRAIGHT INTO MELKBOS AND RETURN SAME ROUTE INTO BLAAUWBERG ROAD TO TAXI RANK IN TABLE VIEW RETURN ALONG THE SAME ROUTE.

OP.8381577. (2) CRONJE PIERRE ESTIENNE CPE ID NO 7502175269081. (3) DISTRICT: PAARL. POSTAL ADDRESS: 73 KLEINBOSCH STREET, PAARL, WESTERN CAPE, 7646. (4) NEW APPLICATION. (5) 1 X 8 PASSENGERS. (6) THE CONVEYANCE OF OTHER. (7) AUTHORITY: CHARTER SERVICE

FROM POINTS WITHIN A RADIUS OF 60 KILOMETRES OF PLACE OF BUSINESS SITUATED AT NO. 73 KLEINBOSCH STREET, PAARL TO POINTS WITHIN THE REPUBLIC OF SOUTH AFRICA AND RETURN ON THE SAME ROUTE.

OP.8381578. (2) CRONJE PIERRE ESTIENNE CPE ID NO 7502175269081. (3) DISTRICT: PAARL. POSTAL ADDRESS: 73 KLEINBOSCH STREET, PAARL, WESTERN CAPE, 7646. (4) NEW APPLICATION. (5) 1 X 8 PASSENGERS. (6) THE CONVEYANCE OF OTHER. (7) AUTHORITY: CHARTER SERVICE

FROM POINTS WITHIN A RADIUS OF 60 KILOMETRES OF PLACE OF BUSINESS SITUATED AT NO. 73 KLEINBOSCH STREET, PAARL TO POINTS WITHIN THE REPUBLIC OF SOUTH AFRICA AND RETURN ON THE SAME ROUTE.

OP.8381629. (2) RAHIM ZAHEED Z ID NO 7512275112081. (3) DISTRICT: WYNBERG. POSTAL ADDRESS: 27 WHIMBRELL WAY, EAGLE PARK, GRASSY PARK, 7941. (4) NEW APPLICATION. (5) 1 X 6 PASSENGERS. (6) THE CONVEYANCE OF OTHER. (7) AUTHORITY: CHARTER SERVICE

FROM PICKUP POINTS WITHIN THE RADIUS OF 35 KILOMETRES FROM PLACE OF BUSINESS SITUATED AT 27 WHIMBRELL WAY, EAGLE PARK, GRASSY PARK TO POINTS WITHIN THE REPUBLIC OF SOUTH AFRICA AND RETURN.

OP.8381630. (2) SD TRANSPORT SERVICES PTY LTD ID NO 201617602507. (3) DISTRICT: KUILSRIVIER. POSTAL ADDRESS: 27 MABILLE STREET, MABILLE PARK, KUILSRIVER, 7580. (4) NEW APPLICATION. (5) 1 X 7 PASSENGERS. (6) THE CONVEYANCE OF OTHER. (7) AUTHORITY: CHARTER SERVICE

FROM PICKUP POINTS WITHIN THE RADIUS OF 35 KILOMETRES FROM PLACE OF BUSINESS SITUATED AT 27 MABILLE STREET, MABILLE PARK, KUILSRIVER TO POINTS

WITHIN THE REPUBLIC OF SOUTH AFRICA AND RETURN.

OP.8381636. (2) HUSSEIN AHMED MOHAMMED AM ID NO P00451422. (3) DISTRICT: BELLVILLE. POSTAL ADDRESS: 14 HOF STREET, BELLVILLE, BELLVILLE, 7535. (4) NEW APPLICATION. (5) 1 X 15 PASSENGERS. (6) THE CONVEYANCE OF OTHER. (7) AUTHORITY: CHARTER SERVICE

FROM PICKUP POINTS WITHIN THE RADIUS OF 35 KILOMETRES FROM PLACE OF BUSINESS SITUATED AT 14 HOF STREET, BELLVILLE TO POINTS WITHIN THE REPUBLIC OF SOUTH AFRICA AND RETURN. SCHOLAR SERVICE

THE CONVEYANCE OF LEARNERS FROM THEIR PLACE OF RESIDENCE SITUATED IN BELLVILLE TO THEIR RESPECTIVE SCHOOL NAMELY DARUL ISLAM PRIMARY SCHOOL AND RETURN. TIME TABLE

MORNINGS - 06H20-07H30 AFTERNOONS - 13H00-16H00

OP.8381639. (2) MEHLWENKOMO SIVI S S ID NO 8305056837086. (3) DISTRICT: HERMANUS. POSTAL ADDRESS: HBJT 6 ZIPHUNZANA, ZWELIHLE, HERMANUS, 7200 C/O HERMANUS HAWSTON UNITED TAXI ASSOCIATION 44A GEORGE VILJOEN STREET, HAWSTON, 7202. (4) NEW APPLICATION. (5) 1 X 16 PASSENGERS. (6) THE CONVEYANCE OF TAXI PASSENGERS. (7) AUTHORITY: MINIBUS TAXI SERVICE

Y53 HERMANUS - VERMONT

FROM ZWELIHLE TAXI RANK LEFT TO STOP THEN OVER THE STOP STRAIGHT INTO JIKALEZA STREET LEFT INTO SISULU STREET THEN RIGHT INTO MANDELA STREET TOWARDS STOP. AT THE STOP TURN LEFT INTO MBEKI STREET AT THE STOP TURN RIGHT INTO SCHULPHOEKWEG AT THE ROBOT TURN LEFT INTO R43 THEN AT KIDBROOKE ROBOTS TURN LEFT ON HOOFWEG STRAIGHT UNTIL STOP THEN TURN LEFT VERMONT AVENUE UNTIL CIRCLE THEN TURN RIGHT INTO DUIKER STREET KEEP STRAIGHT THEN RIGHT INTO GLASOLIEN STREET KEEP STRAIGHT THEN RIGHT INTO SEPIA STREET. KEEP STRAIGHT THEN RIGHT INTO AMBER AVENUE KEEP STRAIGHT THEN LEFT INTO KEERBOOM STREET THEN RIGHT INTO LYNX AVENUE TO STOP THEN TURN LEFT INTO R43 TOWARDS ZWELIHLE.

Y54 HERMANUS - SANDBAAI MALL

FROM ZWELIHLE TAXI RANK TO STOP THEN OVER THE STOP STRAIGHT INTO JIKALEZA STREET, LEFT INTO SISULU STREET, KEEP STRAIGHT TO STOP THEN RIGHT INTO SCHULPHOEKWEG UNTIL STOP THEN LEFT INTO BERGSIGWEG TILL AT THE MALL AND RETURN ALONG THE SAME ROUTE. Y55 HERMANUS - KLEINMOND

FROM MALL TO STOP TURN RIGHT ONTO BERGSIGWEG THEN AT THE CIRCLE TURN RIGHT ONTO SANDBAAI HOOFWEG TOWARDS ROBOT. AT THE ROBOT TURN LEFT ONTO R43 TOWARDS BOTRIVIER THEN TURN LEFT ON R44 TOWARDS KLEINMOND TILL AT KLEINMOND TAXI RANK AND RETURN ALONG THE SAME ROUTE. M15 HERMANUS - BELLVILLE STATION

FROM HERMANUS TAXI RANK LEFT TO SPENCE STREET ONTO MAIN ROAD PROCEED RIGHT TO R43 FROM R43 PROCEED LEFT N2 FROM N2 PROCEED RIGHT TO R300 LEFT VOORTREKKER ROAD LEFT TO CHARL MALAN STREET PROCEED TO STOP STREET AT THE MINIBUS TAXI RANK NO 12 AND RETURN ALONG THE SAME ROUTE. M16 HERMANUS - MQANDULI

FROM HERMANUS TAXI RANK LEFT TO SPENCE STREET ONTO MAIN ROAD RIGHT ONTO R43 PROCEED TO N2 LEFT TO R43 PROCEED TO WORCESTER RIGHT ONTO N1, BEAUFORT WEST RIGHT ONTO R61, ABERDEEN TURN LEFT ONTO R57 PROCEES TO GRAAF REINET RIGHT RO CRADOCK PROCEED ONTO R61 TARKASTAD PROCEED TO QUEENSTOWN PROCEED TO R61 PROCEED TO MQANDULI TAXI RANK AND RETURN ALONG THE SAME ROUTE. W53 HERMANUS - ELLIOTDSALE

FROM HERMANUS TAXI RANK TO STANFORD, LEFT ON R326 TOWARDS N2 TURN RIGHT ONTO N2 TOWARDS GEORGE AND PORT ELIZABETH TURN RIGHT IN BUFFALO ROAD TURN LEFT ONTO GREY STREET CONTINUE TO MAITLAND ROAD. R63 TURN LEFT ONTO N2 AND TURN RIGHT INTO ELLIOTSDALE TAXI RANK AND RETURN ON THE SAME ROUTE.

OP.8381640. (2) GROENEWALD ADRIAN GRANT AG ID NO 7705105150087. (3) DISTRICT: STRAND. POSTAL ADDRESS: SESDE STRAAT 89, RUSTHOF, STRAND, 7140. (4) NEW APPLICATION. (5) 1 X 22 PASSENGERS. (6) THE CONVEYANCE OF OTHER. (7) AUTHORITY: CHARTER SERVICE

FROM PICKUP POINTS WITHIN THE RADIUS OF 35 KILOMETRES FROM PLACE OF BUSINESS SITUATED AT 6 DE STRAAT, 89 RUSTHOF STRAND TO POINTS WITHIN THE REPUBLIC OF SOUTH AFRICA AND RETURN. SCHOLAR SERVICE

THE CONVEYANCE OF LEARNERS FROM THEIR PLACE OF RESIDENCE SITUATED IN GORDONSBAY, STRAND, SOMERSET WEST TO THEIR RESPECTIVE SCHOOL NAMELY HOTTENTOTS - HOLLAND HIGH SCHOOL AND DR GJ JOUBERT PRIAMARY SCHOOL AND RETURN. TIME TABLE

MORNINGS - 06H15-07H40 AFTERNOONS - 13H00-16H30

OP.8381646. (2) JANSEN ELAINE JOHANNA EJ ID NO 6811160217083. (3) DISTRICT: KUILSRIVIER. POSTAL ADDRESS: 25 VALOTTA STREET, BRANDTWOOD, KUILSRIVER, 7580. (4) NEW APPLICATION. (5) 1 X 8 PASSENGERS. (6) THE CONVEYANCE OF OTHER. (7) AUTHORITY: SCHOLAR SERVICE

THE CONVEYANCE OF LEARNERS FROM THEIR PLACE OF RESIDENCE SITUATED IN HIGHBURY PARK, BRENTWOOD, VREDELUST AND KULISRIVER TO THEIR RESPECTIVE SCHOOL NAMELY LAERSKOOL MIKIO AND LAERSKOOL DE KUILEN SCHOOL AND RETURN. TIME TABLE

MORNINGS - 06H00-08H00 AFTERNOONS - 12H00-18H00

OP.8381651. (2) KHALA SABELO KS ID NO 7406095576080. (3) DISTRICT: HERMANUS. POSTAL ADDRESS: 8525 KWASA KWASA, ZWELIHLE, HERMANUS, 7200 C/O HERMANUS HAWSTON UNITED TAXI ASSOCIATION 44A GEORGE VILJOEN STREET, HAWSTON, 7202. (4) NEW APPLICATION. (5) 1 X 16 PASSENGERS. (6) THE CONVEYANCE OF TAXI PASSENGERS. (7) AUTHORITY: MINIBUS TAXI SERVICE

Y53 HERMANUS - VERMONT

FROM ZWELIHLE TAXI RANK LEFT TO STOP THEN OVER THE STOP STRAIGHT INTO JIKALEZA STREET LEFT INTO SISULU STREET THEN RIGHT INTO MANDELA STREET TOWARDS STOP. AT THE STOP TURN LEFT INTO MBEKI STREET AT THE STOP TURN RIGHT INTO SCHULPHOEKWEG AT THE ROBOT TURN LEFT INTO R43 THEN AT KIDBROOKE ROBOTS TURN LEFT ON HOOFWEG STRAIGHT UNTIL STOP THEN TURN LEFT VERMONT AVENUE UNTIL CIRCLE THEN TURN RIGHT INTO DUIKER STREET KEEP STRAIGHT THEN RIGHT INTO GLASOLIEN STREET KEEP STRAIGHT THEN RIGHT INTO SEPIA STREET. KEEP STRAIGHT THEN RIGHT INTO AMBER AVENUE KEEP STRAIGHT THEN LEFT INTO KEERBOOM STREET THEN RIGHT INTO LYNX AVENUE TO STOP THEN TURN LEFT INTO R43 TOWARDS ZWELIHLE.

Y54 HERMANUS - SANDBAAI MALL

FROM ZWELIHLE TAXI RANK TO STOP THEN OVER THE STOP STRAIGHT INTO JIKALEZA STREET, LEFT INTO SISULU STREET, KEEP STRAIGHT TO STOP THEN RIGHT INTO

SCHULPHOEKWEG UNTIL STOP THEN LEFT INTO BERGSIGWEG TILL AT THE MALL AND RETURN ALONG THE SAME ROUTE. Y55 HERMANUS - KLEINMOND

FROM MALL TO STOP TURN RIGHT ONTO BERGSIGWEG THEN AT THE CIRCLE TURN RIGHT ONTO SANDBAAI HOOFWEG TOWARDS ROBOT. AT THE ROBOT TURN LEFT ONTO R43 TOWARDS BOTRIVIER THEN TURN LEFT ON R44 TOWARDS KLEINMOND TILL AT KLEINMOND TAXI RANK AND RETURN ALONG THE SAME ROUTE. M15 HERMANUS - BELLVILLE STATION

FROM HERMANUS TAXI RANK LEFT TO SPENCE STREET ONTO MAIN ROAD PROCEED RIGHT TO R43 FROM R43 PROCEED LEFT N2 FROM N2 PROCEED RIGHT TO R300 LEFT VOORTREKKER ROAD LEFT TO CHARL MALAN STREET PROCEED TO STOP STREET AT THE MINIBUS TAXI RANK NO 12 AND RETURN ALONG THE SAME ROUTE. M16 HERMANUS - MQANDULI

FROM HERMANUS TAXI RANK LEFT TO SPENCE STREET ONTO MAIN ROAD RIGHT ONTO R43 PROCEED TO N2 LEFT TO R43 PROCEED TO WORCESTER RIGHT ONTO N1, BEAUFORT WEST RIGHT ONTO R61, ABERDEEN TURN LEFT ONTO R57 PROCEES TO GRAAF REINET RIGHT RO CRADOCK PROCEED ONTO R61 TARKASTAD PROCEED TO QUEENSTOWN PROCEED TO R61 PROCEED TO MQANDULI TAXI RANK AND RETURN ALONG THE SAME ROUTE. W53 HERMANUS - ELLIOTDSALE

FROM HERMANUS TAXI RANK TO STANFORD, LEFT ON R326 TOWARDS N2 TURN RIGHT ONTO N2 TOWARDS GEORGE AND PORT ELIZABETH TURN RIGHT IN BUFFALO ROAD TURN LEFT ONTO GREY STREET CONTINUE TO MAITLAND ROAD. R63 TURN LEFT ONTO N2 AND TURN RIGHT INTO ELLIOTSDALE TAXI RANK AND RETURN ON THE SAME ROUTE. 770 ZWELIHLE HERMANUS - HERMANUS

FROM ZWELIHLE HERMANUS INTO SWARTDAM ROAD INTO MAIN ROAD INTO STILL STREET INTO WESTCLIFF MAIN STREET INTO PATTERSON STREET TO TAXI RANK AT HERMANUS AND RETURN AS FOLLOW INTO ABERDEEN STREET INTO MITCHELL STREET INTO LORD ROBERTSON STREET INTO MAIN STREET INTO 7TH STREET INTO 18TH AVENUE INTO 10TH STREET.

OP.8381653. (2) PONOANE VIVIAN NONTOMBI VN ID NO 5910210665084. (3) DISTRICT: HERMANUS. POSTAL ADDRESS: 111 KOHLAKALA STREET, ZWELIHLE, HERMANUS, 7200 C/O HERMANUS HAWSTON UNITED TAXI ASSOCIATION 44A GEORGE VILJOEN STREET, HAWSTON, 7202. (4) ADDITIONAL AUTHORITY, PERMIT NO. 514233/10 FROM PONOANE VIVIAN NONTOMBI VN (15 X PASSENGERS, DISTRICT: HERMANUS). (5) 1 X 15 PASSENGERS. (6) THE CONVEYANCE OF TAXI PASSENGERS. (7) AUTHORITY:

Permit No. 514233/10

ADDITIONAL AUTHORITY

MINIBUS TAXI SERVICE

M15 HERMANUS - BELLVILLE STATION

FROM HERMANUS TAXI RANK LEFT TO SPENCE STREET ONTO MAIN ROAD PROCEED RIGHT TO R43 FROM R43 PROCEED LEFT N2 FROM N2 PROCEED RIGHT TO R300 LEFT VOORTREKKER ROAD LEFT TO CHARL MALAN STREET PROCEED TO STOP STREET AT THE MINIBUS TAXI RANK NO 12 AND RETURN ALONG THE SAME ROUTE. M16 HERMANUS - MQANDULI

FROM HERMANUS TAXI RANK LEFT TO SPENCE STREET ONTO MAIN ROAD RIGHT ONTO R43 PROCEED TO N2 LEFT TO R43 PROCEED TO WORCESTER RIGHT ONTO N1, BEAUFORT WEST RIGHT ONTO R61, ABERDEEN TURN LEFT ONTO R57 PROCEES TO GRAAF REINET RIGHT RO CRADOCK PROCEED ONTO R61 TARKASTAD PROCEED TO QUEENSTOWN PROCEED TO R61 PROCEED TO MQANDULI TAXI RANK AND RETURN ALONG THE SAME ROUTE. W53 HERMANUS - ELLIOTDSALE

FROM HERMANUS TAXI RANK TO STANFORD, LEFT ON R326 TOWARDS N2 TURN RIGHT ONTO N2 TOWARDS GEORGE AND PORT ELIZABETH TURN RIGHT IN BUFFALO ROAD TURN LEFT ONTO GREY STREET CONTINUE TO MAITLAND ROAD. R63 TURN LEFT ONTO N2 AND TURN RIGHT INTO ELLIOTSDALE TAXI RANK AND RETURN ON THE SAME ROUTE.

OP.8381654. (2) JAMANDILE ZINAKILE JZ ID NO 6309275848082. (3) DISTRICT: HERMANUS. POSTAL ADDRESS: 1694 THABO SQUARE,MTENGWANE, ZWELIHLE, HERMANUS, 7200 C/O HERMANUS HAWSTON UNITED TAXI ASSOCIATION 44A GEORGE VILJOEN STREET, HAWSTON, 7202. (4) NEW APPLICATION. (5) 1 X 16 PASSENGERS. (6) THE CONVEYANCE OF TAXI PASSENGERS. (7) AUTHORITY: MINIBUS TAXI SERVICE

Y53 HERMANUS - VERMONT

FROM ZWELIHLE TAXI RANK LEFT TO STOP THEN OVER THE STOP STRAIGHT INTO JIKALEZA STREET LEFT INTO SISULU STREET THEN RIGHT INTO MANDELA STREET TOWARDS STOP. AT THE STOP TURN LEFT INTO MBEKI STREET AT THE STOP TURN RIGHT INTO SCHULPHOEKWEG AT THE ROBOT TURN LEFT INTO R43 THEN AT KIDBROOKE ROBOTS TURN LEFT ON HOOFWEG STRAIGHT UNTIL STOP THEN TURN LEFT VERMONT AVENUE UNTIL CIRCLE THEN TURN RIGHT INTO DUIKER STREET KEEP STRAIGHT THEN RIGHT INTO GLASOLIEN STREET KEEP STRAIGHT THEN RIGHT INTO SEPIA STREET. KEEP STRAIGHT THEN RIGHT INTO AMBER AVENUE KEEP STRAIGHT THEN LEFT INTO KEERBOOM STREET THEN RIGHT INTO LYNX AVENUE TO STOP THEN TURN LEFT INTO R43 TOWARDS ZWELIHLE.

Y54 HERMANUS - SANDBAAI MALL

FROM ZWELIHLE TAXI RANK TO STOP THEN OVER THE STOP STRAIGHT INTO JIKALEZA STREET, LEFT INTO SISULU STREET, KEEP STRAIGHT TO STOP THEN RIGHT INTO SCHULPHOEKWEG UNTIL STOP THEN LEFT INTO BERGSIGWEG TILL AT THE MALL AND RETURN ALONG THE SAME ROUTE. Y55 HERMANUS - KLEINMOND

FROM MALL TO STOP TURN RIGHT ONTO BERGSIGWEG THEN AT THE CIRCLE TURN RIGHT ONTO SANDBAAI HOOFWEG TOWARDS ROBOT. AT THE ROBOT TURN LEFT ONTO R43 TOWARDS BOTRIVIER THEN TURN LEFT ON R44 TOWARDS KLEINMOND TILL AT KLEINMOND TAXI RANK AND RETURN ALONG THE SAME ROUTE. M15 HERMANUS - BELLVILLE STATION

WITS TERWANUS - BELLVILLE STATION

FROM HERMANUS TAXI RANK LEFT TO SPENCE STREET ONTO MAIN ROAD PROCEED RIGHT TO R43 FROM R43 PROCEED LEFT N2 FROM N2 PROCEED RIGHT TO R300 LEFT VOORTREKKER ROAD LEFT TO CHARL MALAN STREET PROCEED TO STOP STREET AT THE MINIBUS TAXI RANK NO 12 AND RETURN ALONG THE SAME ROUTE. M16 HERMANUS - MQANDULI

FROM HERMANUS TAXI RANK LEFT TO SPENCE STREET ONTO MAIN ROAD RIGHT ONTO R43 PROCEED TO N2 LEFT TO R43 PROCEED TO WORCESTER RIGHT ONTO N1, BEAUFORT WEST RIGHT ONTO R61, ABERDEEN TURN LEFT ONTO R57 PROCEES TO GRAAF REINET RIGHT RO CRADOCK PROCEED ONTO R61 TARKASTAD PROCEED TO QUEENSTOWN PROCEED TO R61 PROCEED TO MQANDULI TAXI RANK AND RETURN ALONG THE SAME ROUTE. W53 HERMANUS - ELLIOTDSALE

FROM HERMANUS TAXI RANK TO STANFORD, LEFT ON R326 TOWARDS N2 TURN RIGHT ONTO N2 TOWARDS GEORGE AND PORT ELIZABETH TURN RIGHT IN BUFFALO ROAD TURN LEFT ONTO GREY STREET CONTINUE TO MAITLAND ROAD. R63 TURN LEFT ONTO N2 AND TURN RIGHT INTO ELLIOTSDALE TAXI RANK AND RETURN ON THE SAME ROUTE. 770 ZWELIHLE HERMANUS - HERMANUS

FROM ZWELIHLE HERMANUS INTO SWARTDAM ROAD INTO MAIN ROAD INTO STILL STREET INTO WESTCLIFF MAIN STREET INTO PATTERSON STREET TO TAXI RANK AT HERMANUS AND RETURN AS FOLLOW INTO ABERDEEN STREET INTO MITCHELL STREET INTO LORD ROBERTSON STREET INTO MAIN STREET INTO 7TH STREET INTO 18TH AVENUE INTO 10TH STREET. OP.8381656. (2) TYINDYI ZUKO AMOS ZA ID NO 8108155445086. (3) DISTRICT: HERMANUS. POSTAL ADDRESS: 642A TSHANDU STREET, HERMANUS, HERMANUS, 7200 C/O HERMANUS HAWSTON UNITED TAXI ASSOCIATION 44A GEORGE VILJOEN STREET, HAWSTON, 7202. (4) NEW APPLICATION. (5) 1 X 14 PASSENGERS. (6) THE CONVEYANCE OF TAXI PASSENGERS. (7) AUTHORITY: MINIBUS TAXI SERVICE

Y53 HERMANUS - VERMONT

FROM ZWELIHLE TAXI RANK LEFT TO STOP THEN OVER THE STOP STRAIGHT INTO JIKALEZA STREET LEFT INTO SISULU STREET THEN RIGHT INTO MANDELA STREET TOWARDS STOP. AT THE STOP TURN LEFT INTO MBEKI STREET AT THE STOP TURN RIGHT INTO SCHULPHOEKWEG AT THE ROBOT TURN LEFT INTO R43 THEN AT KIDBROOKE ROBOTS TURN LEFT ON HOOFWEG STRAIGHT UNTIL STOP THEN TURN LEFT VERMONT AVENUE UNTIL CIRCLE THEN TURN RIGHT INTO DUIKER STREET KEEP STRAIGHT THEN RIGHT INTO GLASOLIEN STREET KEEP STRAIGHT THEN RIGHT INTO SEPIA STREET. KEEP STRAIGHT THEN RIGHT INTO AMBER AVENUE KEEP STRAIGHT THEN LEFT INTO KEERBOOM STREET THEN RIGHT INTO LYNX AVENUE TO STOP THEN TURN LEFT INTO R43 TOWARDS ZWELIHLE.

Y54 HERMANUS - SANDBAAI MALL

FROM ZWELIHLE TAXI RANK TO STOP THEN OVER THE STOP STRAIGHT INTO JIKALEZA STREET, LEFT INTO SISULU STREET, KEEP STRAIGHT TO STOP THEN RIGHT INTO SCHULPHOEKWEG UNTIL STOP THEN LEFT INTO BERGSIGWEG TILL AT THE MALL AND RETURN ALONG THE SAME ROUTE. Y55 HERMANUS - KLEINMOND

FROM MALL TO STOP TURN RIGHT ONTO BERGSIGWEG THEN AT THE CIRCLE TURN RIGHT ONTO SANDBAAI HOOFWEG TOWARDS ROBOT. AT THE ROBOT TURN LEFT ONTO R43 TOWARDS BOTRIVIER THEN TURN LEFT ON R44 TOWARDS KLEINMOND TILL AT KLEINMOND TAXI RANK AND RETURN ALONG THE SAME ROUTE. M15 HERMANUS - BELLVILLE STATION

FROM HERMANUS TAXI RANK LEFT TO SPENCE STREET ONTO MAIN ROAD PROCEED RIGHT TO R43 FROM R43 PROCEED LEFT N2 FROM N2 PROCEED RIGHT TO R300 LEFT VOORTREKKER ROAD LEFT TO CHARL MALAN STREET PROCEED TO STOP STREET AT THE MINIBUS TAXI RANK NO 12 AND RETURN ALONG THE SAME ROUTE. M16 HERMANUS - MQANDULI

FROM HERMANUS TAXI RANK LEFT TO SPENCE STREET ONTO MAIN ROAD RIGHT ONTO R43 PROCEED TO N2 LEFT TO R43 PROCEED TO WORCESTER RIGHT ONTO N1, BEAUFORT WEST RIGHT ONTO R61, ABERDEEN TURN LEFT ONTO R57 PROCEES TO GRAAF REINET RIGHT RO CRADOCK PROCEED ONTO R61 TARKASTAD PROCEED TO QUEENSTOWN PROCEED TO R61 PROCEED TO MQANDULI TAXI RANK AND RETURN ALONG THE SAME ROUTE. W53 HERMANUS - ELLIOTDSALE

FROM HERMANUS TAXI RANK TO STANFORD, LEFT ON R326 TOWARDS N2 TURN RIGHT ONTO N2 TOWARDS GEORGE AND PORT ELIZABETH TURN RIGHT IN BUFFALO ROAD TURN LEFT ONTO GREY STREET CONTINUE TO MAITLAND ROAD. R63 TURN LEFT ONTO N2 AND TURN RIGHT INTO ELLIOTSDALE TAXI RANK AND RETURN ON THE SAME ROUTE. 770 ZWELIHLE HERMANUS - HERMANUS

FROM ZWELIHLE HERMANUS INTO SWARTDAM ROAD INTO MAIN ROAD INTO STILL STREET INTO WESTCLIFF MAIN STREET INTO PATTERSON STREET TO TAXI RANK AT HERMANUS AND RETURN AS FOLLOW INTO ABERDEEN STREET INTO MITCHELL STREET INTO LORD ROBERTSON STREET INTO MAIN STREET INTO 7TH STREET INTO 18TH AVENUE INTO 10TH STREET.

OP.8381658. (2) NOBATA VICTOR NV ID NO 7607105882083. (3) DISTRICT: HERMANUS. POSTAL ADDRESS: 8525 SIKELELA STREET, ZWELIHLE, HERMANUS, 7200 C/O HERMANUS HAWSTON UNITED TAXI ASSOCIATION 44A GEORGE VILJOEN STREET, HAWSTON, 7202. (4) NEW APPLICATION. (5) 1 X 16 PASSENGERS. (6) THE CONVEYANCE OF TAXI PASSENGERS. (7) AUTHORITY: MINIBUS TAXI SERVICE

Y53 HERMANUS - VERMONT

FROM ZWELIHLE TAXI RANK LEFT TO STOP THEN OVER THE STOP STRAIGHT INTO JIKALEZA STREET LEFT INTO SISULU STREET THEN RIGHT INTO MANDELA STREET TOWARDS STOP. AT THE STOP TURN LEFT INTO MBEKI STREET AT THE STOP TURN RIGHT INTO SCHULPHOEKWEG AT THE ROBOT TURN LEFT INTO R43 THEN AT KIDBROOKE ROBOTS TURN LEFT ON HOOFWEG STRAIGHT UNTIL STOP THEN TURN LEFT VERMONT AVENUE UNTIL CIRCLE THEN TURN RIGHT INTO DUIKER STREET KEEP STRAIGHT THEN RIGHT INTO GLASOLIEN STREET KEEP STRAIGHT THEN RIGHT INTO SEPIA STREET. KEEP STRAIGHT THEN RIGHT INTO AMBER AVENUE KEEP STRAIGHT THEN LEFT INTO KEERBOOM STREET THEN RIGHT INTO LYNX AVENUE TO STOP THEN TURN LEFT INTO R43 TOWARDS ZWELIHLE.

Y54 HERMANUS - SANDBAAI MALL

FROM ZWELIHLE TAXI RANK TO STOP THEN OVER THE STOP STRAIGHT INTO JIKALEZA STREET, LEFT INTO SISULU STREET, KEEP STRAIGHT TO STOP THEN RIGHT INTO SCHULPHOEKWEG UNTIL STOP THEN LEFT INTO BERGSIGWEG TILL AT THE MALL AND RETURN ALONG THE SAME ROUTE. Y55 HERMANUS - KLEINMOND

FROM MALL TO STOP TURN RIGHT ONTO BERGSIGWEG THEN AT THE CIRCLE TURN RIGHT ONTO SANDBAAI HOOFWEG TOWARDS ROBOT. AT THE ROBOT TURN LEFT ONTO R43 TOWARDS BOTRIVIER THEN TURN LEFT ON R44 TOWARDS KLEINMOND TILL AT KLEINMOND TAXI RANK AND RETURN ALONG THE SAME ROUTE. M15 HERMANUS - BELLVILLE STATION

FROM HERMANUS TAXI RANK LEFT TO SPENCE STREET ONTO MAIN ROAD PROCEED RIGHT TO R43 FROM R43 PROCEED LEFT N2 FROM N2 PROCEED RIGHT TO R300 LEFT VOORTREKKER ROAD LEFT TO CHARL MALAN STREET PROCEED TO STOP STREET AT THE MINIBUS TAXI RANK NO 12 AND RETURN ALONG THE SAME ROUTE. M16 HERMANUS - MQANDULI

FROM HERMANUS TAXI RANK LEFT TO SPENCE STREET ONTO MAIN ROAD RIGHT ONTO R43 PROCEED TO N2 LEFT TO R43 PROCEED TO WORCESTER RIGHT ONTO N1, BEAUFORT WEST RIGHT ONTO R61, ABERDEEN TURN LEFT ONTO R57 PROCEES TO GRAAF REINET RIGHT RO CRADOCK PROCEED ONTO R61 TARKASTAD PROCEED TO QUEENSTOWN PROCEED TO R61 PROCEED TO MQANDULI TAXI RANK AND RETURN ALONG THE SAME ROUTE. W53 HERMANUS - ELLIOTDSALE

FROM HERMANUS TAXI RANK TO STANFORD, LEFT ON R326 TOWARDS N2 TURN RIGHT ONTO N2 TOWARDS GEORGE AND PORT ELIZABETH TURN RIGHT IN BUFFALO ROAD TURN LEFT ONTO GREY STREET CONTINUE TO MAITLAND ROAD. R63 TURN LEFT ONTO N2 AND TURN RIGHT INTO ELLIOTSDALE TAXI RANK AND RETURN ON THE SAME ROUTE. 770 ZWELIHLE HERMANUS - HERMANUS

FROM ZWELIHLE HERMANUS INTO SWARTDAM ROAD INTO MAIN ROAD INTO STILL STREET INTO WESTCLIFF MAIN STREET INTO PATTERSON STREET TO TAXI RANK AT HERMANUS AND RETURN AS FOLLOW INTO ABERDEEN STREET INTO MITCHELL STREET INTO LORD ROBERTSON STREET INTO MAIN STREET INTO 7TH STREET INTO 18TH AVENUE INTO 10TH STREET.

OP.8381679. (2) SIMON MARGO LINDA ML ID NO 6910210204081. (3) DISTRICT: WYNBERG. POSTAL ADDRESS: 34 CONIFER CLOSE, GREENFIELD, OTTERY, 7780 C/O MENZI MHLATI 3 CARLIE CRESCENT, HUNTERS RETEAT, KUILSRIVER, 7580. (4) NEW APPLICATION. (5) 1 X 9 PASSENGERS. (6) THE CONVEYANCE OF OTHER. (7) AUTHORITY: CHARTER SERVICE

FROM PICKUP POINTS WITHIN THE RADIUS OF 30 KILOMETRES FROM PLACE OF BUSINESS SITUATED AT 34 CONIFER CLOSE, GREENFIELD PARK, OTTERY, 7780 TO POINTS WITHIN THE WESTERN CAPE PROVINCE AND RETURN. OP.8381680. (2) QHUMA FELIX LUNTU FL ID NO 6605315584086. (3) DISTRICT: WYNBERG. POSTAL ADDRESS: 55592 NDABAZI STREET, KUYASA, KHAYELITSHA, 7784 C/O MENZI MHLATI 3 CARLIE CRESCENT, HUNTERS RETEAT, KUILSRIVER, 7580. (4) NEW APPLICATION. (5) 1 X 15 PASSENGERS. (6) THE CONVEYANCE OF OTHER. (7) AUTHORITY: CHARTER SERVICE

FROM PICKUP POINTS WITHIN THE RADIUS OF 30 KILOMETRES FROM PLACE OF BUSINESS SITUATED AT 55592 NDWABAZI STREET, KUYASA, KHAYELITSHA, 7784 TO POINTS WITHIN THE REPUBLIC OF SOUTH AFRICA AND RETURN.

OP.8381705. (2) LEBAEA CHRISTO MOEKETSI DALLAS CMD ID NO 8111085257084. (3) DISTRICT: WORCESTER. POSTAL ADDRESS: 9 MTWAZI ROAD, ZWELETHEMBA, WORCESTER, 6850. (4) ADDITIONAL AUTHORITY, PERMIT NO. 1863447/1 FROM LEBAEA CHRISTO MOEKETSI DALLAS CMD (15 X PASSENGERS, DISTRICT: WORCESTER). (5) 1 X 15 PASSENGERS. (6) THE CONVEYANCE OF TAXI PASSENGERS. (7) AUTHORITY:

Permit No. 1863447/1 ADDITIONAL AUTHORITY

C39 WORCESTER - QUEENSTOWN

FROM TAXI RANK IN TULBAGH STREET WORCESTER, RIGHT INTO TULBAGH STREET, LEFT INTO BARING STREET, LEFT INTO KERK STREET, LEFT INTO RIEBEECK STREET, RIGHT ONTO N1, ALONG N1 TO BEAUFORT WEST, IN DONKIN STREET, RIGHT INTO VOORTEKKER STREET, INTO R61, ALONG R61 TO ABERDEEN, LEFT ONTO R57 TO GRAAFF REINET, INTO KOLLEGE STREET TO CHURCH STREET GRAAFF REINET, RIGHT TO CALEDON STREET, ALONG R57, THEN ALONG THE R61 TO CRADOCK, INTO MORTIMER STREET CRADOCK, ALONG R32 TO COOKHOUSE, BACK ALONG R32 TO CRADOCK, THEN ALONG R61 TO QUEENSTOWN, RIGHT INTO ROBERTSON ROAD, RIGHT INTO CALDERWOOD STREET TO TAXI RANK IN CALDERWOOD STREET QUEENSTOWN AND RETURN ALONG THE SAME ROUTE. G29 GONIWE PARK VILLIERSDORP - WORCESTER

FROM TAXI RANK AT TELEPHONE BOOTH AT GONIWE PARK VILLIERSDORP RIGHT INTO MAMESILLA STREET LEFT INTO BUITEKANT STREET ALONG VILLIERSDORP ROAD (R43) ALONG MAIN ROAD 298 (OLD RAWSONVILLE ROAD ALONG DURBAN STREET RIGHT INTO LESUER STREET TILL TAXI RANK AT LESUEUR STREET WORCESTER AND RETURN ALONG THE SAME ROUTE.

C48 WORCESTER - STERKSPRUIT

FROM TAXI RANK IN TULBAGH STREET WORCESTER, RIGHT INTO TULBAGH STREET, LEFT INTO BARING STREET, LEFT INTO KERK STREET, LEFT INTO RIEBEECK STREET, RIGHT ONTO N1, ALONG N1 TO COLESBERG, RIGHT ONTO R58, ALONG R58 TO LADY GREY, INTO R605 TO TAXI RANK IN STERKSPRUIT AND RETURN ALONG THE SAME ROUTE. H65 RAWSONVILLE - SLANGHOEK

FROM RAWSONVILLE POST OFFICE INTO RIEBEECK STREET LEFT ONTO THE DR1398 ROUTE CROSS THE OLD N1 TO SLANGHOEK AND RETURN. H66 RAWSONVILLE - VOORSORG - LOUWSHOEK

FROM RAWSONVILLE POST OFFICE CROSS INTO RIEBEECK STREET ONTO THE R43 WORCESTER ROAD, RIGHT WITH DR1389 TO VOORSORG AND LOUWSHOEK AND RETURN. H67 RAWSONVILLE - GOUDINI

FROM RAWSONVILLE POST OFFICE CROSS INTO RIEBEECK STREET CROSS INTO OLD N1 TILL MAIN ROAD 298 GOUDINI AND RETURN. H68 RAWSONVILLE - WORCESTER

FROM RAWSONVILLE POST OFFICE INTO RIEBEECK STREET TO WORCESTER WITH R43 WHICH BECOMES DURBAN STREET RIGHT INTO GREY STREET TO TAXI RANK AT MUNNIKS ENGIN CENTRE, WORCESTER AND RETURN. S10 WORCESTER - RAWSONVILLE

FROM WORCESTER MUNNIKS ENGIN CENTRE TAXI RANK RIGHT INTO GREY STREET RIGHT

This gazette is also available free online at www.gpwonline.co.za

INTO DURBAN STREET ONTO R43 TO TAXI RANK IN RIEBEECK STREET, RAWSONVILLE POST OFFICE AND RETURN ALONG THE SAME ROUTE. R86 WORCESTER - BRANDWACHT

FROM TAXI RANK AT MUNNIK ENGIN CENTRE AT GREY STREET LEFT INTO HOOG STREET RIGHT INTO TRAPPER STREET TILL N1 INTERSECTION CROSS N1 TO BRANDWACHT TILL BRANDWACHT AND RETURN. R87 WORCESTER - BREERIVIER

FROM TAXI RANK AT MUNNIK ENGIN CENTRE AT GREY STREET LEFT INTO RUSSEL STREET RIGHT INTO NAPIER STREET LEFT INTO HOOG STREET RIGHT INTO TRAPPER STREET TILL N1 INTERSECTION LEFT ONTO N1 RIGHT ONTO R43 TO OLIFANTSBERG GOUDINI BOTHASHAL BREERIVER AND RETURN. R88 WORCESTER - DE WET

FROM TAXI RANK AT MUNNIK ENGIN CENTRE AT GREY STREET WORCESTER INTO ADDERLEY STREET RIGHT INTO HOOG STREET LEFT INTO N1 TILL DE WET AND RETURN LEFT CROSS N1 TURN LEFT CROSS THE BRIDGE AND SERVICE THE SURROUNDED FARMS OVERHEK FARMS AND RETURN ALONG THE SAME ROUTE TO MUNNIK ENGIN CENTRE AT GREY STREET WORCESTER. R89 WORCESTER - NUY

VANAF TAXI HOU AREA GELEE TE MUNNIKS ENJIN SENTRUM TE GREYSTRAAT WORCESTER REGS IN DURBANSTRAAT REGS IN R60 TOT BY NUY, LINKS TOT IN NUY PLASE EN TERUG TOT BY OVERHEK, LINKS TOT BY AANDEDOORNS PLASE IN R43 REGS IN AANDEDOORNS PAD GREYSTRAAT LINKS DURBANSTRAAT TOT BY BLOCK IN DURBANSTRAAT EN TERUG.

R90 WORCESTER - BOSSIESVELD

FROM TAXI RANK AT MUNNIK ENGIN CENTRE AT GREY STREET WORCESTER LEFT INTO DURBAN STREET LEFT ONTO R43 VILLIERSDORP PAN AANDEDOONS, KWAGGASKLOOF, MODDERGATE STETEIN TILL BOSSIESVELD FARMS AND RETURN WITH SAME ROUTE. R91 WORCESTER - HAMANSHOF SHOP

FROM TAXI RANK AT MUNNIK ENGIN CENTRE AT GREY STREET WORCESTER LEFT INTO GREY STREET INTO AANDEDOORNS ROAD LEFT ONTO R43 TO VILLIERSDORP LEFT ONTO THE P1349 ROAD TILL HAMANSHOF SHOP AND RETURN ALONG THE SAME ROUTE RIGHT ONTO THE 01357 ROAD TO ALFALFA FARMS, HOUMOET FARMS AND RETURN ALONG THE SAME ROUTE.

R43 TUIN STREET MALMESBURY - WESBANK MALMESBURY

FROM TAXI RANK AT TUIN STREET MALMESBURY RIGHT INTO BOKOMO ROAD INTO DARLING ROAD PROCEED TO POINTS WITHIN THE SUBURB OF WESBANK SITUATED WITHIN THE MUNICIPAL AREA OF MALMESBURY AND RETURN. R46 CAPE AGULHAS - BREDASDORP

FROM CAPE AGULHAS TO BREDASDORP TAXI FROM RANK IN MAIN ROAD STRUISBAAI TO BREDASDORP TO THE TAXI RANK AT CORNER SEALY STREET AND DIRKY UYS STREET BREDASDORP AND RETURN. F5 WORCESTER - MDANTSANE

FROM TAXI RANK IN TULBAGH STREET WORCESTER, LEFT INTO TULBAGH STREET, RIGHT INTO BARING STREET, LEFT INTO KERK STREET, LEFT INTO RIEBEECK STREET, RIGHT ONTO N1, ALONG N1 TO BEAUFORT WEST, RIGHT INTO R61, ALONG R61 TOWARDS GRAAFF REINETTE, TURN RIGHT TO PPORT ELIZABETH, THROUGH JANSENVILLE, SOMERSET EAST, ADELAIDE, FORT BEAUFORT, MADALA, ALICE, KING WILLIAMS TOWN TO MDANTSANE AND RETURN ALONG THE SAME ROUTE. C46 WORCESTER - KING WILLIAMSTOWN

FROM TAXI RANK IN TULBAGH STREET WORCESTER, RIGHT INTO TULBAGH STREET, LEFT INTO BARING STREET, OVER KERK STREET, LEFT INTO HIGH STREET, RIGHT ONTO R60 THROUGH ROBERTSON AND ASHTON, RIGHT TO SWELLENDAM, LEFT ONTO N2, ALONG N2

TO TAXI RANK IN KING WILLIAMSTOWN AND RETURN ALONG THE SAME ROUTE. C43 WORCESTER - IDUTYWA

FROM TAXI RANK IN TULBAGH STREET WORCESTER, RIGHT INTO TULBAGH STREET, LEFT INTO BARING STREET, OVER KERK STREET, LEFT INTO HIGH STREET, RIGHT ONTO R60 THROUGH ROBERTSON AND ASHTON, RIGHT TO SWELLENDAM, LEFT ONTO N2, ALONG N2 TO COLCHESTER, RIGHT INTO R72 TO EAST LONDON, LEFT ONTO N2 TO IDUTYWA AND RETURN ALONG THE SAME ROUTE. A87 WORCESTER - BELLVILLE

FROM TAXI RANK AT TULBACH STREET WORCESTER INTO TRAPPE STREET RIGHT INTO TRAPPE STREET TILL N1 INTERSECTION LEFT ONTO N1 ALONG N1 THROUGH THE TUNNEL TILL BELLVILLE/DURBANVILLE TURN OFF LEFT INTO INTO DURBAN ROAD ALONG DURBAN ROAD LEFT INTO STASIE ROAD TILL TAXI RANK AT BELLVILLE AND RETURN ALONG THE SAME ROUTE.

X32 WORCESTER - VILLIERSDORP

FROM BACK OF KC FRUITS IN DURBAN STREET, LEFT INTO DURBAN STREET, LEFT INTO R43 TO VILLIERSDORP TAXI RANK AND RETURN ON THE SAME ROUTE.

OP.8381720. (2) NTSULUMBANA MZWANDILE ABEDNIGO MA ID NO 6610135667087. (3) DISTRICT: VREDENBURG. POSTAL ADDRESS: MIKA STRAAT, 35 ONGEGUND, VREDENBURG, 7380. (4) NEW APPLICATION. (5) 1 X 15 PASSENGERS. (6) THE CONVEYANCE OF TAXI PASSENGERS. (7) AUTHORITY: 928 VREDENBURG - ONGEGUND

FROM TAXI RANK AT JACOB SADIE STREET VREDENBURG LEFT INTO STEPHEN STREET LEFT INTO SALDANHA ROAD LEFT INTO KOOTJIESKLOOF STREET TO LOUWVILLE RIGHT INTO BERGSIG STREET LEFT INTO HOUTKAPPER STREET LEFT INTO VINK STREET TILL SELF BUILD SCHEME SUBURB INTO PETRUS MEYER DRIVE LEFT INTO KOOJIESKLOOF STREET RIGHT INTO SUIKERBOS AVENUE TILL RAILWAY SUBURB RIGHT INTO PETUNIA STREET TILL NAMAKWA SANDS SUBURB INTO LUPINE STREET RETURN INTO PETUNIA STREET RIGHT INTO ERIKA ROAD RIGHT INTO ANAMONE STREET RIGHT INTO R45 TIGHT TO ONGEGUND SUBURB AND RETURN ALONG THE SAME ROUTE. O80 VREDENBURG - UMTATA

FROM VREDEBURG TAXI RANK AT MARK STREET RIGHT INTO MAIN STREET VREDENBURG PROCEED TO THE R27 INTERSECTION PROCEED TO LANGEBAAN ROAD, HOPEFIELD, MOORREESBURG, RIEBEECK WEST, WOLSLEY ONTO THE N1 PROCEED TO TOUWSRIVER, LIANGSBURG, LEEU GAMKA TO BEUAFORT WEST, GRAAF REINETT, CRADOCK, TARKASTAD, QUEENSTOWN, COFIMVABA, ENGCOBO TO UMTATA TAXI RANK AND RETURN ALONG THE SAME ROUTE.

X47 VREDENBURG - LADY FRERE

FROM TAXI RANK VREDENBURG IN STEPHAN STREET, RIGHT INTO MARK STREET, INTO MAIN STREET TILL R27 CROSSING CROSS R27 TO ROAD CROSS LANGEBAAN ROAD CROSS, HOPEFIELD TO MOORREESBURG, RIEBEECK WEST, TULBAGH, CERES, LAINGSBURG, LEEU GAMKA, ABERDEEN, GRAAFF REINET, CRADOCK, TARKASTAD, QUEENSTOWN, LEFT TO LADY FRERE TAXI RANK AND RETURN ON THE SAME ROUTE. J41 VREDENBURG - ENGCOBO

FROM TAXI RANK AT VREDENBURG IN STEPHEN STREET RIGHT INTO MARK STREET INTO MAIN STREET TILL THE R27 CROSSING CROSS R27 TO LANGEBAAN ROAD CROSS HOPEFILED TO MOORREESBURG, RIEBEECK WEST, TULBAGH, CERES, LAINGSBURG, LEEU GAMKA, ABERDEEN, GRAAFF-REINET, CRADOCK, TARKASTAD, QUEENSTOWN, COFIMVABA TO ENGCOBO TO TAXI AND RETURN ALONG THE SAME ROUTE. J42 VREDENBURG - MOUNT FLETCHER

FROM THE TAXI RANK IN VREDENBURG INTO STEPHAN STREET RIGHT INTO MARK STREET TO THE MAIN ROAD PROCEED TO THE R27 INTERSECTION CROSS THE R27 INTERSECTION PROCEED TO LANGEBAAN ROAD PASS HOPEFIELD TO MOORREESBURG, RIEBEECK WEST, TULBAGH, CERES, LAINGSBURG, LEEU-GAMKA, ABERDEEN, GRAAF-REINETT, MIDDLEBURG, STEYNSBURG, MOLTENO, DORDRECHT, INWE, ELLIOTSDALE, UGIE, MACLEAR PROCEED TO MOUNT FLETCHER TAXI RANK AND RETURN. U34 VREDENBURG - WILLOWVALE

FROM TAXI RANK IN VREDENBURG PROCEED TO LANGEBAAN, HOPEFIELD, RIEBEECK -WEST ON THE N1 TO WORCESTER, TOUWSRIVER, LAINGSBURG, LEEU GAMKA, BEAUFORT WEST, ABERDEEN, GRAAF REINET, CRADOCK, TARKASTAD, ENGCOBO, COMFIMVABA, TSOMO, BUTTERWORTH, IDUTYWA TO WILLOWVALE AND RETURN ALONG THE SAME ROUTE. U56 SALDANHA - CENTANI

FROM SALDANHA TAXI RANK ALONG THE R27 ROAD TO MELKBOSSTRAND, CAPE TOWN ALONG N2 TO STRAND, GRABOUW, SWELLENDAM, CALEDON, RIVERSDALE, GEORGE, KNYSNA, PLETTENBERG BAY, PORT ELIZABETH, GRAHAMSTOWN VIA KING WILLIAM'S TOWN, EAST LONDON TO NORTH - EAST EXPRESS WAY TO KOMGA ALONG N2 TO BUTTERWORTH, NCIRANA TO CENTANI AND RETURN ALONG THE SAME.

OP.8381739. (2) TWALA NCAMILE N ID NO 6702205821080. (3) DISTRICT: KUILSRIVIER. POSTAL ADDRESS: 8523 TOWN STREET, MFULENI, EERSTE RIVER, 7100. (4) ADDITIONAL AUTHORITY, PERMIT NO. 1845662/2 FROM TWALA NCAMILE N (15 X PASSENGERS, DISTRICT: KUILSRIVIER). (5) 1 X 15 PASSENGERS. (6) THE CONVEYANCE OF TAXI PASSENGERS. (7) AUTHORITY:

Permit No. 1845662/2 ADDITIONAL AUTHORITY

MINIBUS TAXI SERVICE

E8 KHAYELITSHA - EAST LONDON

FROM TAXI RANK AT THE TREK GARAGE IN KHAYELITSHA, INTO LANSDOWNE ROAD, LEFT INTO MEW WAY, RIGHT ONTO N2, ALONG N2 TO PORT ELIZABETH, INTO R72, ALONG R72 TO TAXI RANK IN EAST LONDON AND RETURN ALONG THE SAME ROUTE. E9 KHAYELITSHA - EAST LONDON

FROM TAXI RANK AT THE TREK GARAGE IN KHAYELITSHA, INTO LANSDOWNE ROAD, LEFT INTO MEW WAY, RIGHT ONTO N2, ALONG N2 TO KING WILLIAMS TOWN, ALONG N2 TO THE AMALINDA OFF-RAMP IN EAST LONDON, PROCEED ALONG THE OFF-RAMP TO THE STOP STREET, TURN RIGHT INTO VOORTREKKER ROAD AND PROCEED ALONG VOORTREKKER ROAD WHICH BECOMES AMALINDA MAIN ROAD TO THE FRERE HOSPITAL, TURN RIGHT INTO LENNOX ROAD AND PROCEED TO THE 4 WAY STOP AT THE ORIENTAL PLAZA, PROCEED ALONG MILNER ROAD TO THE STOP STREET, TURN RIGHT INTO ST. JOHN'S ROAD TO THE ROBOT, THEN TURN LEFT INTO NORTH WEST EXPRESS WAY, PROCEED ALONG NORTH WEST EXPRESS WAY WHICH BECOMES BUFFALO STREET, TURN INTO EAST LONDON TAXI CITY RANK AND RETURN. M39 KHAYELITSHA - EAST LONDON

M39 KHATELITSHA-

FROM KHAYELITSHA VIA SOMERSET WEST, SWELLENDAM, RIVERSDALE, GEORGE, KNYSNA, HUMANSDORP, PORT ELIZABETH, GRAHAMSTOWN, PEDDIE, KING WILLIAM'S TOWN TO EAST LONDON AND RETURN SUBJECT TO THE CONDITION THAT NO PERSONS MAY BE PICKED UP ON THE FORWARD JOURNEY AFTER LEAVING KHAYELITSHA AND ON THE RETURN JOURNEY NO PERSONS TO BE PICKED UP AFTER LEAVING EAST LONDON AND NOT SET DOWN BEFORE REACHING KHAYELITSHA. 064 KHAYELITSHA - EAST LONDON

FROM KHAYELITSHA, LEFT INTO MEW WAY, RIGHT ONTO N2, PAST SOMERSET WEST, GRABOUW, CALEDON, SWELLENDAM, RIVERSDALE, GEORGE, KNYSNA, HUMANSDORP, PORT ELIZABETH, GRAHAMSTOWN, FORT BEAUFORT, ALICE, KING WILLIAMS TOWN, MDANTSANE TO EAST LONDON AND RETURN THE SAME ROUTE. M41 KHAYELITSHA - EAST LONDON

WHAT KHATELITSHA - EAST LOND

FROM KHAYELITSHA VIA PAARL, WORCESTER, TOUWSRIVER, LAINGSBURG, LEEU GAMKA, BEAUFORT WEST, ABERDEEN, PEARSTON, SOMERSET EAST, COOKHOUSE, ADELAIDE, FORT BEAUFORT TO MDALA AND FROM TANDALA TO EAST LONDON VIA KING WILLIAM'S TOWN AND RETURN SUBJECT TO THE CONDITION THAT NO PERSONS MAY BE PICKED UP ON THE FORWARD JOURNEY AFTER LEAVING KHAYELITSHA AND ON THE RETURN JOURNEY NO PERSONS MAY BE SET DOWN BEFORE REACHING KHAYELITSHA. 536 KHAYELITSHA - UMTATA

FROM THE TREK GARAGE IN LANSDOWNE ROAD KHAYELITSHA, LEFT INTO MEW WAY, LEFT ONTO N2, LEFT ONTO R300, ONTO N1, ALONG N1 UNTIL BEAUFORT WEST, RIGHT INTO R61, ALONG R61 UNTIL UMTATA, R61 BECOMES MAIN ROAD UMTATA TO TAXI RANK IN MAIN ROAD UMTATA AND RETURN ALONG THE SAME ROUTE. 537 KHAYELITSHA - EAST LONDON

FROM THE TREK GARAGE IN LANSDOWNE ROAD KHAYELITSHA, LEFT INTO MEW WAY, LEFT ONTO N2, LEFT ONTO R300, ONTO N1, ALONG N1 UNTIL BEAUFORT WEST, RIGHT INTO R61, ALONG R61 TOWARDS GRAAFF REINETTE, TURN RIGHT TO PORT ELIZABETH, THROUGH JANSENVILLE, SOMERSET EAST, ADELAIDE, FORT BEAUFORT, MADALA, ALICE, KING WILLIAMS TOWN TO EAST LONDON AND RETURN ALONG THE SAME ROUTE. F55 KHAYELITSHA - KING WILLIAMS TOWN

FROM TAXI RANK AT THE TREK GARAGE IN KHAYELITSHA, INTO LANSDOWNE ROAD, LEFT INTO MEW WAY, RIGHT ONTO N2, ALONG N2 TO KING WILLIAMSTOWN AND RETURN ALONG THE SAME ROUTE.

L79 KHAYELITSHA - LADY FRERE

FROM TAXI RANK AT THE TREK GARAGE IN LANSDOWNE ROAD KHAYELITSHA, LEFT INTO MEW WAY, LEFT ONTO R300, ONTO N1 ALONG N1 TO BEAUFORT WEST INTO DONKIN STREET, RIGHT INTO VOORTREKKER STREET, INTO R61, ALONG R61 TO ABERDEEN, LEFT ONTO R57 TO GRAAF REINET, THEN ALONG THE R61 TO QUEENSTOWN, STRAIGHT TO LADY FRERE AND RETURN THE SAME ROUTE. L80 KHAYELITSHA - WILLOWVALE

FROM TAXI RANK AT THE TREK GARAGE IN LANSDOWNE ROAD KHAYELITSHA, LEFT INTO MEW WAY, LEFT ONTO R300, ONTO N1 ALONG N1 TO BEAUFORT WEST, INTO DONKIN STREET, RIGHT INTO VOORTREKKER STREET, INTO R61, ALONG R61 TO ABERDEEN, LEFT ONTO R57 TO GRAAFF REINET, THEN ALONG THE R61 TO QUEENSTOWN, COFIMVABA, TSOMO, NGQAMAKHWE, BUTTERWORTH, IDUTYWA STRAIGHT TO WILLOWVALE AND RETURN.

M51 KHAYELITSHA - MATATIELE

FROM TAXI RANK AT THE TREK GARAGE IN LANSDOWNE ROAD KHAYELITSHA, LEFT INTO MEW-WAY, LEFT ONTO R300, ONTO N1 ALONG N1 TO BEAUFORT WEST, INTO DONKIN STREET, RIGHT INTO VOORTREKKER STREET, INTO R61 TO ABERDEEN, LEFT ONTO R57 TO GRAAFF REINET, LEFT ONTO N10 TO MIDDELBURG, LEFT ONTO R58 TO STEYNSBURG, MOLTENO, DORDRECHT, ELLIOT, INDWE, MACLAER, MOUNT FLETCHER STRAIGHT TO MATATIELE AND RETURN THE SAME ROUTE. M44 KHAYELITSHA - MATATIELE

FROM THE TAXI RANK AT THE TREK GARAGE IN LANSDOWNE ROAD KHAYELITSHA, LEFT INTO MEW WAY, LEFT ONTO R300, ONTO N1 ALONG N1 TO BEAUFORT WEST, INTO DONKIN STREET, RIGHT INTO VOORTREKKER STREET, ONTO R61 TO ABERDEEN, LEFT ONTO R57 TO GRAAF REINETT, LEFT ONTO N10 TO MIDDELBURG, LEFT ONTO R58 TO STEYNSBURG, MOLTENO, DORDRECHT, ELLIOT, INDWE, MACLEAR, MOUNT FLETCHER STRAIGHT TO MATATIELE AND RETURN THE SAME ROUTE. E98 KHAYELITSHA - UMTATA

FROM THE TAXI RANK AT THE TREK GARAGE IN LANSDOWNE ROAD KHAYELITSHA, LEFT INTO MEW WAY, LEFT ONTO R300, ONTO N1, ALONG N1 TO BEAUFORT WEST, INTO DONKIN STREET, RIGHT INTO VOORTREKKER STREET, INTO R61, ALONG R61 TO ABERDEEN, LEFT ONTO R57 TO GRAAFF REINET, THEN ALONG THE R61 TO QUEENSTOWN, RIGHT INTO ROBERTSON ROAD, RIGHT INTO CALDERWOOD STREET TO TAXI RANK IN CALDERWOOD STREET QUEENSTOWN, INTO R61 TO TAXI RANK IN UMTATA AND RETURN ALONG THE SAME ROUTE.

E99 KHAYELITSHA - MDANTSANE

FROM THE TREK GARAGE IN LANSDOWNE ROAD KHAYELITSHA, LEFT INTO MEW WAY, LEFT

ONTO N2, LEFT ONTO R300, ONTO N1, ALONG N1 TO BEAUFORT WEST, RIGHT INTO R61, ALONG R61 TOWARDS GRAAFF REINETTE, TURN RIGHT TO PORT ELIZABETH, THROUGH JANSENVILLE, SOMERSET EAST, ADELAIDE, FORT BEAUFORT, MADALA, ALICE, KING WILLIAMS TOWN TO MDANTSANE AND RETURN ALONG THE SAME ROUTE SUBJECT TO THE CONDITION THAT ON THE FORWARD JOURNEY NO PASSENGERS ARE PICKED -UP AFTER LEAVING KHAYELITSHA AND ON THE RETURN JOURNEY NO PASSENGERS ARE DROPPED-OFF BEFORE REACHING KHAYELITSHA. O60 KHAYELITSHA - MDANTSANE

FROM KHAYELITSHA LEFT INTO MEW WAY, LEFT ONTO R300, RIGHT ONTO N1 ALONG N1 TO BEAUFORT WEST RIGHT ONTO R61 TO ABERDEEN, RIGHT ONTO R63 TO KEISKAMMAHOEK, PROCEED ALONG R352 TO TANDALA, LEFT ONTO N2 TO KING WILLIAMS TOWN, RIGHT INTO WELLINGTON STREET TO TAXI RANK IN KING WILLIAMS TOWN, MDANTSANE AND RETURN THE SAME ROUTE. O61 KHAYELITSHA - MDANTSANE

FROM KHAYELITSHA LEFT INTO MEW WAY, RIGHT ONTO N2, PAST SOMERSET WEST, GRABOUW, CALEDON, SWELLENDAM, RIVERSDALE, GEORGE, KNYSNA, HUMANSDORP, PORT ELIZABETH, GRAHAMSTOWN TO FISH RIVER NEAR PEDDIE AND RAY TO KING WILLIAMS TOWN MDANTSANE AND RETURN THE SAME ROUTE. 062 KHAYELITSHA - UMTATA

FROM KHAYELITSHA, LEFT ONTO R300, ONTO N1 ALONG N1 TO BEAUFORT WEST, RIGHT ONTO R61 TOWARDS GRAAF REINET, PEARSTON, THROUGH JANSENVILLE, SOMERSET EAST, ADELAIDE, FORT BEAUFORT, MADALA, ALICE, KING WILLIAMS TOWN, BISHO, KOMGA, BUTTERWORTH, IDUTYWA, UMTATA AND RETURN THE SAME ROUTE. O63 KHAYELITSHA - QUEENSTOWN

FROM KHAYELITSHA, LEFT ONTO R300 ONTO N1, ALONG N1 TO BEAUFORT WEST, RIGHT INTO R61 TOWARDS GRAAF REINET, PEARSTON THROUGH JANSENVILLE, SOMERSET EAST, ADELAIDE, FORT BEAUFORT, TURN LEFT SEYMOUR, SADA, WHITTLESEA, CATHCART, QUEENSTOWN AND RETURN THE SAME ROUTE. C38 KHAYELITSHA - QUEENSTOWN

FROM THE TAXI RANK AT THE TREK GARAGE IN LANSDOWNE ROAD KHAYELITSHA, LEFT INTO MEW WAY, LEFT ONTO R300, ONTO N1, ALONG N1 TO BEAUFORT WEST, INTO DONKIN STREET, RIGHT INTO VOORTREKKER STREET, INTO R61, ALONG R61 TO ABERDEEN, LEFT ONTO R57 TO GRAAFF REINET, THEN ALONG THE R61 TO QUEENSTOWN, RIGHT INTO ROBERTSON ROAD, RIGHT INTO CALDERWOOD STREET TO TAXI RANK IN CALDERWOOD STREET QUEENSTOWN AND RETURN ALONG THE SAME ROUTE. F44 KHAYELITSHA - IDUTYWA

FROM TAXI RANK AT TREK GARAGE IN LANSDOWNE ROAD KHAYELITSHA, LEFT INTO MEW WAY, LEFT ONTO N2, ALONG N2 TO R300, ONTO R300 TO N1, ONTO N1 TO WORCESTER, RIGHT ONTO R60 THROUGH ROBERTSON AND ASHTON, RIGHT TO SWELLENDAM, LEFT ONTO N2, ALONG N2 TO COLCHESTER, RIGHT INTO R72 TO EAST LONDON, LEFT ONTO N2 TO IDUTYWA AND RETURN ALONG THE SAME ROUTE. L80 KHAYELITSHA - WILLOWVALE

FROM TAXI RANK AT THE TREK GARAGE IN LANSDOWNE ROAD KHAYELITSHA, LEFT INTO MEW WAY, LEFT ONTO R300, ONTO N1 ALONG N1 TO BEAUFORT WEST, INTO DONKIN STREET, RIGHT INTO VOORTREKKER STREET, INTO R61, ALONG R61 TO ABERDEEN, LEFT ONTO R57 TO GRAAFF REINET, THEN ALONG THE R61 TO QUEENSTOWN, COFIMVABA, TSOMO, NGQAMAKHWE, BUTTERWORTH, IDUTYWA STRAIGHT TO WILLOWVALE AND RETURN.

E97 KHAYELITSHA - MDANTSANE

FROM TAXI RANK AT THE TREK GARAGE IN KHAYELITSHA, INTO LANSDOWNE ROAD, LEFT INTO MEW WAY, RIGHT ONTO N2, ALONG N2 TO PORT ELIZABETH, INTO R72, ALONG R72 TO TAXI RANK IN MDANTSANE AND RETURN ALONG THE SAME ROUTE SUBJECT TO THE CONDITION THAT ON THE FORWARD JOURNEY NO PASSENGERS ARE PICKED -UP AFTER LEAVING KHAYELITSHA AND ON THE RETURN JOURNEY NO PASSENGERS ARE DROPPED-OFF BEFORE REACHING KHAYELITSHA. F61 KHAYELITSHA - TELLE BRIDGE

FROM TAXI RANK AT TREK GARAGE IN LANSDOWNE ROAD KHAYELITSHA, LEFT INTO MEW WAY, LEFT ONTO N2, ALONG N2 TO R300, ONTO R300 TO N1, ONTO N1 TO COLESBERG, RIGHT ONTO R58 TO LADY GREY, RIGHT ONTO R393 TO STERKSPRUIT ONTO PALMIET AT TELLE BRIDGE AND RETURN ALONG THE SAME ROUTE. E20 KHAYELITSHA - TSOLO

FROM TAXI RANK AT THE TREK GARAGE KHAYELITSHA, INTO LANSDOWNE ROAD, LEFT INTO MEW WAY, LEFT ONTO N2, ALONG N2, LEFT ONTO R300 TOWARDS N1, ONTO N1, ALONG N1 TO RICHMOND, RIGHT ONTO R398, ALONG R398 TO MIDDELBURG, ONTO R56, ALONG R56 TO INDWE, RIGHT ONTO R396, ALONG R396 TO TAXI RANK AT TSOLO AND RETURN ALONG THE SAME ROUTE. S52 KHAYELITSHA - EAST LONDON

FROM KHAYELITSHA, LEFT INTO LANSDOWNE ROAD, LEFT INTO MEW WAY, LEFT ONTO N2 OFF-RAMP TO THE R300, ONTO THE N1 PROCERED ALONG THE N1 TO BEAYFORT WEST, RIGHT INTO R61 TOWARDS GRAAF REINET, PEARSTON THROUGH JANSENVILLE, SOMERSET EAST, ADELAIDE, ALICE, FORT BEAUFORT, MADALA, KING WILLIAMS TOWN, BISHO, MDANTSANE, EAST LONDON AND RETURN ALONG THE SAME ROUTE. S37 KHAYELITSHA - EAST LONDON

FROM KHAYELITSHA, LEFT INTO LANSDOWNE ROAD, LEFT INTO MEW WAY, LEFT ONTO N2 OFF-RAMP TO THE R300, ONTO THE N1 PROCEED ALONG THE N1 TO BEAUFORT WEST, RIGHT INTO R61 TOWARDS GRAAF REINET, PEARSON THROUGH JANSENVILLE, SOMERSET EAST, ADELAIDE, ALICE, FORT BEAUFORT, MADALA, KING WILLIAMS TOWN, BISHO, MDANTSANE, EAST LONDON AND RETURN ALONG THE SAME ROUTE. S74 KHAYELITSHA - TELLE BRIDGE

FROM KHAYELITSHA, LEFT INTO LANSDOWNE ROAD, LEFT INTO MEW WAY, LEFT ONTO N2 OFF-RAMP TO THE R300, ONTO THE N1 PROCEED ALONG THE N1 TO BEAUFORT WEST, THREE SISTERS, RICHMOND, HANOVER, COLESBURG, VENTERSTAD, BURGERSDORP, ALIWAL NORTH, LADY GREY, RIGHT ONTO R393 TO STERKSPRUIT, PALMIET AT TELLE BRIDGE AND RETURN.

W25 KHAYELITSHA - UMTATA

FROM KHAYELITSHA SITE C LONG DISTANCE MINIBUS TAXI RANK, SITUATED OFF SOLOMON TSHUKU AVENUE, LEFT INTO SOLOMON TSHUKU, LEFT INTO JEPHTA K MASEMOLA ROAD, LEFT ONTO MEW WAY, LEFT ONTO N2 OFF-RAMP ONTO THE N2, PROCEED STRAIGHT ALONG THE N2, RIGHT ONTO R300 OFF-RAMP STRAIGHT ONTO THE R300, RIGHT ONTO N1 OFFRAMP, PROCEED STRAIGHT ONTO THE N1 TOWARDS BEAUFORT WEST, ABERDEEN, GRAAFF-REINET, CRADOCK, SADA, QUEENSTOWN, COFIMVABA, TSOMO, BUTTERWORTH, IDUTYWA, CENTANE, WILLOWVALE TO UMTATA AND RETURN ALONG THE SAME ROUTE.

W24 KHAYELITSHA - UMTATA

FROM KHAYELITSHA SITE C LONG DISTANCE MINIBUS TAXI RANK, SITUATED OFF SOLOMON TSHUKU AVENUE, LEFT INTO SOLOMON TSHUKU, LEFT INTO JEPHTA K MOSEMELA ROAD, LEFT ONTO MEW WAY, LEFT ONTO N2 OFF-RAMP ONTO THE N2, PROCEED STRAIGHT ALONG THE N2, RIGHT ONTO R300 OFF-RAMP STRAIGHT ONTO THE R300, RIGHT ONTO N1 OFFRAMP, PROCEED STRAIGHT ONTO THE N1 0FF-RAMP, PROCEED STRAIGHT ONTO THE N1 TOWARDS BEAUFORT WEST, ABERDEEN, GRAAFF-REINET, CRADOCK, SADA, QUEENSTOWN, COFIMVABA, ENGCOBO TO UMTATA AND RETURN ALONG THE SAME ROUTE.

R30 KHAYELITSHA - UMTATA

FROM KHAYELITHSA LEFT INTO LANSDOWNE ROAD LEFT INTO MEW WAY LEFT ONTO N2 OFF RAMP TO THE R300 ONTO N1 TO BEAUFORT WEST RIGHT ONTO R61 TOWARDS GRAAF REINET, PEARSTON THROUGH JANSENVILLE, SOMERSET EAST, ADELAIDE, ALICE, FORT BEAUFORT, MADALA, KING WILLIAMS TOWN, BISHO, MDANTSANE, EAST LONDON AND RETURN ALONG THE SAME ROUTE.

R28 KHAYELITSHA - TSOLO

FROM KHAYELITSHA LEFT INTO LANSDOWNE ROAD LEFT INTO MEW WAY LEFT ONTO N2 OFF RAMP TO THE R300 ONTO N1 TO BEAUFORT WEST INTO DONKIN STREET RIGHT INTO VOORTREKKER ROAD INTO R61 TO ABERDEEN LEFT ONTO R57 TO GRAAF REINET LEFT ONTO N10 TO MIDDELBURG LEFT ONTO R58 TO STEYNBURG, MOLTENO, DORDRECHT, ELLIOT, MACLEAR, TSOLO AND RETURN ALONG THE SAME ROUTE. S75 KHAYELITSHA - UMTATA

FROM KHAYELITSHA, LEFT INTO LANSDOWNE ROAD, LEFT INTO MEW WAY, LEFT ONTO N2 OFF-RAMP TO THE R300, ONTO N1 TO BEAUFORT WEST INTO DONKIN STREET, RIGHT INTO VOORTREKKER ROAD INTO R61 ALONG R61 TO ABERDEEN, LEFT ONTO R57 TO GRAAFF REINET THEN ALONG THE R61 TO QUEENSTOWN, COFIMVABA, ENGCOBO STRAIGHT TO UMTATA AND RETURN. S37 KHAYELITSHA - EAST LONDON

557 KHATLEHSHA-

FROM KHAYELITSHA, LEFT INTO LANSDOWNE ROAD, LEFT INTO MEW WAY, LEFT ONTO N2 OFF-RAMP TO THE R300, ONTO THE N1 PROCEED ALONG THE N1 TO BEAUFORT WEST, RIGHT INTO R61 TOWARDS GRAAF REINET, PEARSON THROUGH JANSENVILLE, SOMERSET EAST, ADELAIDE, ALICE, FORT BEAUFORT, MADALA, KING WILLIAMS TOWN, BISHO, MDANTSANE, EAST LONDON AND RETURN ALONG THE SAME ROUTE. S39 KHAYELITSHA - UMTATA

FROM KHAYELITSHA, LEFT INTO LANSDOWNE ROAD, LEFT INTO MEW WAY, LEFT ONTO N2 OFFRAMP TO THE R300, ONTO N1 TO BEAUFORT WEST INTO DONKIN STREET, RIGHT INTO VOORTREKKER ROAD INTO R61 ALONG R61 TO ABERDEEN, LEFT ONTO R57 TO GRAAF REINET THEN ALONG THE R61 TO QUEENSTOWN, COFIMVABA, ENGCOBO STRAIGHT TO UMTATA AND RETURN.

OP.8381740. (2) MLONZI LUTHANDO L ID NO 8010225171082. (3) DISTRICT: WYNBERG. POSTAL ADDRESS: 4 RUYTERWATCHT MEWS, RUYTERWACHT, GOODWOOD, 7460. (4) NEW APPLICATION. (5) 1 X 22 PASSENGERS. (6) THE CONVEYANCE OF PERSONS ON A PARTICULAR BUS ROUTE. (7) AUTHORITY: ROUTE 1

FROM STOCK RD BUS RANK, PHILLIPI EAST VIA STOCK RD AND TURN LEFT INTO R300, TURN RIGHT INTO N1, PAARL, WORCESTER, LAINGSBURG, LEEU GAMKA, BEAUFORT WEST, ABERDEEN, GRAAF REINET, PEARSTON, COOKHOUSE, SOMERSET WEST, BEDFORD, ADELAIDE, FORT BEAUFORT, ALICE, KING WILLIAM'S TOWN, MARKET SQUARE TO EAST LONDON AND RETURN ALONG THE SAME ROUTE. ROUTE 2

FROM STOCK RD BUS RANK PHILLIPI EAST VIA STOCK ROAD AND TURN LEFR INTO R300, TURN RIGHT INTO N1, PAARL, WORCESTER, LAINGSBURG, BEAUFORT WEST, ABERDEEN, GRAAF REINET, CRADOCK, TARKASTAD, QUEENSTOWN, COFIMVABA, TSOMO, NGQAMAKHWE, TSOMO, IDUTYWA TO WILLOWVALE AND RETURN ALONG THE SAME ROUTE. ROUTE 3

FROM STOCK ROAD BUS RANK, PHILLIPI EAST VIA STOCK ROAD AND TURN LEFT INTO R300 TURN RIGHT INTO N1, PAARL, WORCESTER, LAINGSBURG, LEEU GAMKA, BEAUFORT WEST, ABERDEEN, GRAAF REINET, CRADOCK, TARKASTAD, QUEENSTOWN, COFIMVABA, ENGCOBO, UMTATA, TSOLO, QUMBU TO MOUNT FRERE AND RETURN THE SAME ROUTE. ROUTE 4

FROM STOCK ROAD BUS RANK, PHILLIPI EAST VIA STOCK ROAD AND TURN LEFT INTO R300 TURN RIGHT INTO N1, PAARL, WORCESTER, LAINGSBURG, LEEU GAMKA, BEAUFORT WEST, ABERDEEN, GRAAF REINET, MIDDLEBURG, STEYNSBURG, MOLTENO, DORDRETCH, INDWE, ELLIOT, UGIE, MACLEAR, MOUNT FLETCHER TO MATATIELE AND RETURN. ROUTE 5

FROM STOCK ROAD BUS RANK, PHILLIPI EAST VIA STOCK ROAD AND TURN LEFT INTO R300, TURN RIGHT INTO N1, PAARL, WORCESTER, LAINGSBURG, LEEU GAMKA, BEAUFORT WEST, ABERDEEN, GRAAF REINET, MIDDELBURG, STEYNSBURG, MOLTENO, DORDRETCH, INDWE, ELLIOT, UGIE, MACLEAR, TSOLO, QUMBU, MOUNT FRERE, LIBODE TO LUSIKISIKI AND RETURN. ROUTE 6 FROM STOCK ROAD BUS RANK, PHIILIPI EAST VIA STOCK ROAD TURN LEFT INTO R300, TURN RIGHT INTO N1, PAARL, WORCESTER, LAINGSBURG, LEEU GAMKA, BEAUFORT WEST, THREE SISTERS, RICHMOND, HANOVER, VENTERSTAD, BURGERSDORP, ALIWA NORT ALIWAL NORTH, HERSCHEL, STERKSPRUIT AND RETURN ALONG SAME ROUTE. ROUTE 7 FROM STOCK ROAD BUS RANK PHILLIPI EAST VIA STOCK ROAD AND TURN LEFT INTO R300 TURN RIGHT INTO N1, PAARL, WORCESTER, LAINGSBURG, LEEU GAMKA, BEAFORT WEST, ABERDEEN, GRAAF REINET, CRADOCK, TARKASTAD, QUEENSTOWN, LADY FRERE TO CALA AND RETURN. TIMETABLE: FORWARD JOURNEY JOE GQABI SUNDAY DEPART 11H00; MONDAY DEPART 19H00; TUESDAY DEPART - 19H00; WEDNESDAY DEPART 19H00; THURSDAY DEPART 19H00; FRIDAY DEPART 19H00; SATURDAY DEPART 19H00. WESTERN CAPE AARRIVAL MONDAY 06H00: TUESDAY 10H00: WEDNESDAY 10H00: THURSDAY 10H00; FRIDAY 10H00; SATURDAY 10H00. WESTERN CAPE DEPART SUNDAY 10H00; MONDAY 10H00; TUESDAY 10H00; WEDNESDAY 10H00; THURSDAY 10H00; FRIDAY 10H00; SATURDAY 10H00. JOE GQABI ARRIVAL SUNDAY 06H00; MONDAY 06H00; TUESDAY 06H00; WEDNESDAY 06H00; THURSDAY 06H00; FRIDAY 06H00; SATURDAY 06H00. OP.8381781. (2) ALUTA TRAVEL AND TOURS ID NO 201528840507. (3) DISTRICT: WYNBERG. POSTAL ADDRESS: C426 SIDIMA CRESCENT, KHAYELITSHA, CAPE TOWN, 7784. (4) NEW APPLICATION. (5) 1 X 9 PASSENGERS. (6) THE CONVEYANCE OF OTHER. (7) AUTHORITY: CHARTER SERVICE FROM PICK UP POINTS WITHIN A RADIUS OF 35 KILOMETRES FROM PLACE OF BUSINESS WHICH IS SITUATED AT C426 SIDIMA CRESENT, KHAYELITSHA 7784 TO POINTS WITHIN THE REPUBLIC OF SOUTH AFRICA AND RETURN ALONG SAME ROUTE. OP.8381791. (2) TSULELA BOISELA HOFFMAN BH ID NO 6507105448086. (3) DISTRICT: ROBERTSON. POSTAL ADDRESS: 17 NYAMANA STREET, NKQUBELA, ROBERTSON, 6705. (4) NEW APPLICATION. (5) 1 X 27 PASSENGERS. (6) THE CONVEYANCE OF OTHER. (7) AUTHORITY: STAFF SERVICE THE CONVEYANCE OF STAFF IN THE OUDEWAGENDRFT 1819 CAPE LIME, MAINE CHANCE FARMS FROM ROBERTSON TO THEIR RESIDENCES AND RETURN. TIME TABLE MORNING 06H00 AFTRENOON 18H00 SCHOLAR SERVICE THE CONVEYANCE OF LEARNERS OF ROBERTSON LOGOS CHRISTIAN SCHOOL, DE VILLIERS PRIMARY SCHOOL, NKQUBELA PRIMARY SCHOOL, LANGEBERG SECONDARY SCHOOL, VOORBEREIDING SCHOOL ROBERTSON, ROBERTSON PRIMARY SCHOOL, PRIMARY SCHOOL ROBERTSON FROM THEIR RESIDENCES TO THEIR RESPECTIVE SCHOOLS AND RETURN. TIME TABLE MORNING 06H00 AFTERNOON 14H30 CHARTER SERVICE WITH PICK UP POINTS IN ROBERTSON TO POINTS WITHIN THE REPUBLIC OF SOUTH AFRICA AND RETRUN ALONG THE SAME ROUTE.

OP.8381810. (2) MATSOSO BUTI DAVID BD ID NO 5708095277086. (3) DISTRICT: WORCESTER. POSTAL ADDRESS: AMANDELSTRAAT 1, HEXPARK, WORCESTER, 6850. (4) CHANGE OF PARTICULARS, PERMIT NO. 1633883/6 FROM MATSOSO BUTI DAVID BD (13 X PASSENGERS, DISTRICT: WORCESTER). (5) 1 X 13 PASSENGERS. (6) THE CONVEYANCE OF OTHER. (7) AUTHORITY:

Permit No. 1633883/6 ADDITIONAL AUTHORITY

972 WORCESTER - WORCESTER

FROM TAXI RANK AT MUNNIKENJIN CENTRE WORCESTER TO BLOCHS INTO DURBAN STREET TO OK BAZAARS INTO MAIN STREET INTO GREY STREET LEFT INTO ALLISTER ROAD STRAIGHT INTO WEST MINISTER STREET LEFT INTO EXCELSIOR ROAD RIGHT INTO FISCHER STREET RIGHT INTO MARK STREET RIGHT INTO DANIEL STREET LEFT INTO SPRINGVELD STREET LEFT NEETLING STREET LEFT INTO HUYSTEEN STREET RIGHT INTO VILJOEN STREET LEFT INTO HOOG STREET AND RETURN TO MUNNIKSENJIN CENTRE RETURN INTO DURBAN STREET DOWN INTO LE SEUER STREET RIGHT INTO SAMPSON STREET INTO VILLIERSDORP ROAD RIGHT INTO ALBATROS STREET LEFT INTO FISANT STREET RIGHT INTO ALBATROS STREET LEFT INTO VILLIERSDORP ROAD RIGHT INTO DURBAN STREET AND RETURN TO MUNNIKSENJIN CENTRE. 629 WORCESTER - WORCESTER

FROM TAXI RANK IN MUNNIKS ENGINE CENTRE AT GREY STREET WORCESTER TO POINTS WITHIN THE MUNICIPALITY OF WORCESTER AND RETURN TO MUNNIKS ENGINE CENTRE WORCESTER.

992 ZWELENTEMBA - WORCESTER

FROM TAXI RANK AT ZWELENTEMBA, INTO POLLET DRIVE, LEFT INTO HIGH STREET, LEFT INTO GREY STREET, RIGHT INTO RUSSELL STREET, LEFT INTO PORTER STREET, LEFT INTO DURBAN STREET, RIGHT INTO GREY STREET TO TAXI RANK AT MUNNIKS ENGINE CENTRE WORCESTER AND RETURN VIA DURBAN STREET, LEFT INTO VAN RIEBEECK STREET, RIGHT INTO HIGH STREET, RIGHT INTO POLLET DRIVE, LEFT INTO MAYINJANA AVENUE, RIGHT INTO NDZITSHE ROAD, RIGHT INTO FULANG STREET, RIGHT INTO MAKOALA ROAD, RIGHT INTO THEOHA AVENUE TO RANK AT ZWELENTEMBA.

OP.8381824. (2) SOPAYISA SIYABONGA S ID NO 9704145527089. (3) DISTRICT: KUILSRIVIER. POSTAL ADDRESS: 6 BEAULAHLAND STREET, WESBANK, KUILSRIVER, 7580. (4) NEW APPLICATION. (5) 1 X 16 PASSENGERS. (6) THE CONVEYANCE OF OTHER. (7) AUTHORITY: CHARTER SERVICE

FROM PICK UP POINTS WITHIN A RADIUS OF 35 KILOMETRES FROM PLACE OF BUSINESS WHICH IS SITUATED AT NO 6 BEAULAHLAND STREET WEST BANK KUILSRIVER TO POINTS WITHIN THE REPUBLIC OF SOUTH AFRICA AND RETURN ALONG THE SAME ROUTE.

OP.8381825. (2) NDLAZI BONISILE B ID NO 8405086045088. (3) DISTRICT: CALEDON. POSTAL ADDRESS: 653 GONIWE PARK, VILLIERSDORP, 6848. (4) NEW APPLICATION. (5) 1 X 7 PASSENGERS. (6) THE CONVEYANCE OF OTHER. (7) AUTHORITY: CHARTER SERVICE

FROM PICK UP POINTS WITHIN A RADIUS OF 35 KILOMETRES FROM PLACE OF BUSINESS WHICH IS SITUATED AT GONIWE PARK 653 VILLIERSDORP 6848 TO POINTS WITHIN THE REPUBLIC OF SOUTH AFRICA AND RETURN ALONG THE SAME ROUTE.

OP.8381830. (2) ISSEL ISMAIEL I ID NO 6403065195083. (3) DISTRICT: WYNBERG. POSTAL ADDRESS: 9 RIDGE COURT, WESTRIDGE, MITCHELL'S PLAIN, 7785. (4) NEW APPLICATION. (5) 1 X 15 PASSENGERS. (6) THE CONVEYANCE OF TAXI PASSENGERS. (7) AUTHORITY: MINIBUS TAXI SERVICE

246 HAZELDENE - ROCKLANDS

FROM TAXI RANK IN HAZELDENE AVENUE HAZELDENE MITCHELLS PLAIN, LEFT INTO MERRIDALE AVENUE, RIGHT INTO MONTAGUE DRIVE, INTO CEDARS, LEFT INTO WELTEVREDEN AVENUE, LEFT INTO SPINE ROAD, LEFT INTO PARK AVENUE ROCKLANDS AND RETURN ALONG THE SAME ROUTE. 247 HAZELDENE - WESTRIDGE

FROM TAXI RANK AT HAZELDENE AVENUE HAZELDENE MITCHELLS PLAIN, LEFT INTO WESTPOORT AVENUE, LEFT INTO DE DUIN AVENUE, RIGHT INTO SIMONSIG AVENUE, LEFT INTO PARK AVENUE, LEFT INTO CEDARS WESTRIDGE AND RETURN VIA MONTAGUE AVENUE AND MERRIDALE AVENUE. 248 HAZELDENE - WESTGATE MALL

FROM TAXI RANK AT HAZELDENE AVENUE HAZELDENE MITCHELLS PLAIN, LEFT INTO WESPOORT AVENUE, RIGHT INTO DE DUIN AVENUE, LEFT INTO SILVERSANDS AVENUE, RIGHT INTO PARK AVENUE, RIGHT INTO DAGBREEK AVENUE, LEFT INTO MORGENSTER TO WESTGATE MALL AND RETURN ALONG THE SAME ROUTE. 249 HAZELDENE - WESTGATE MALL VIA SILVERSANDS AVENUE

FROM TAXI RANK AT HAZELDENE AVENUE HAZELDENE MITCHELLS PLAIN, RIGHT INTO MERRIDALE AVENUE, LEFT INTO SILVERSANDS AVENUE, RIGHT INTO DE DUIN AVENUE, LEFT INTO MORGENSTER AVENUE TO WESTGATE MALL AND RETURN ALONG THE SAME ROUTE.

250 HAZELDENE - WESTGATE MALL VIA KAPTEINSKLIP STATION

FROM TAXI RANK AT HAZELDENE AVENUE HAZELDENE MITCHELLS PLAIN, LEFT INTO MERRIDALE AVENUE, OVER SPINE ROAD TO KAPTEINSKLIP STATION, INTO MERRIDALE AVENUE, RIGHT INTO EISLEBEN STREET, INTO BOEING STREET, RIGHT INTO IMPALA STREET, RIGHT INTO SHAKELTON STREET, RIGHT INTO PARK AVENUE, LEFT INTO SPINE ROAD, RIGHT INTO WELTEVREDEN STREET, RIGHT INTO CEDARS, LEFT INTO PARK AVENUE, RIGHT INTO DAGBREEK AVENUE, LEFT INTO MORGENSTER AVENUE TO WESTGATE MALL AND RETURN ALONG THE SAME ROUTE. 251 HAZELDENE - WESTGATE PALM

FROM TAXI RANK AT HAZELDENE AVENUE HAZELDENE MITCHELLS PLAIN, RIGHT INTO MERRIDALE AVENUE, LEFT INTO SILVERSANDS, RIGHT INTO DE DUIN, LEFT INTO MORGENSTER AVENUE, RIGHT INTO FULHAM ROAD TO WESTGATE PALMS AND RETURN ALONG THE SAME ROUTE.

OP.8381832. (2) PARKER AMIEN A ID NO 7605155207086. (3) DISTRICT: SIMONSTAD. POSTAL ADDRESS: 52 ST LUCIA CRESCENT, CONISTON PARK, MUIZENBERG, 7945. (4) NEW APPLICATION. (5) 1 X 60 PASSENGERS. (6) THE CONVEYANCE OF OTHER. (7) AUTHORITY: CHARTER SERVICE

FROM PICK UP POINTS WITHIN A RADIUS OF 35 KILOMETRES FROM PLACE OF BUSINESS WHICH IS SITUATED AT 52 ST LUCIA CRESENT CONISTON PARK MUIZENBERG TO POINTS WITHIN THE REPUBLIC OF SOUTH AFRICA AND RETURN ALONG THE SAME ROUTE.

OP.8381844. (2) WESTGATE SHUTTLES ID NO 201637338207. (3) DISTRICT: WYNBERG. POSTAL ADDRESS: 3 EAST BANK ROAD, ZEEKOEVLEI, ZEEKOEVLEI, 7945. (4) NEW APPLICATION. (5) 1 X 8 PASSENGERS. (6) THE CONVEYANCE OF OTHER. (7) AUTHORITY: STAFF SERVICE

THE CONVEYANCE OF STAFF FROM THEIR PLACES OF RESIDENCE SITUATED IN MITCHELL'S PLAIN, KHAYELITSHA, BELLVILLE, PHILLIPI, GUGULETHU, LANGA, HEIDEVELD, BONTEHEUWEL, HANOVER PARK, BELGRAVIA, CBD, SALT RIVER, WOODSTOCK, CLAREMONT, ATHLONE, WYNBERG, RETREAT, STEENBERG, FISH HOEK, MUIZENBERG, GRASSY PARK, LOTUS RIVER, OTTERY, BLACKHEATH, KUILSRIVER, KRAAIFONTEIN, BLUE DOWNS, BLOUBERGSTRAND, DU NOON, RAVENSMEAD, ELSIES RIVER, SEA POINT, MANENBERG, MAITLAND, TOKAI AND WESTLAKE TO THEIR PLACE OF EMPLOYMENT NAMELY INTERNATIONAL BUSINESS INTELLIGENCE AND RETURN. TIME TABLE

BRACKENFELL WAREHOUSE : MONDAY TO FRIDAY: START 04H00 END 19H00 : START 16H00 END 01H00 SATERDAYS : START 04H30 TO 16H00 SUNDAYS : START 04H30 TO 16H00 BOLT AVE MILLERTON WAREHOUSE MONDAY TO FRIDAY: START 04H00 END 16H00 : START 16H00 END 01H00 SATERDAYS : START 04H30 TO 17H00 EPPING WAREHOUSE MONDAY TO FRIDAY: START 14H00 END 23H00

OP.8381846. (2) WESTGATE SHUTTLES ID NO 201637338207. (3) DISTRICT: WYNBERG. POSTAL ADDRESS: 3 EAST BANK ROAD, ZEEKOEVLEI, ZEEKOEVLEI, 7945. (4) NEW APPLICATION. (5) 1 X 14 PASSENGERS. (6) THE CONVEYANCE OF OTHER. (7) AUTHORITY: STAFF SERVICE

THE CONVEYANCE OF STAFF FROM THEIR PLACES OF RESIDENCE SITUATED IN MITCHELL'S PLAIN, KHAYELITSHA, BELLVILLE, PHILLIPI, GUGULETHU, LANGA, HEIDEVELD, BONTEHEUWEL, HANOVER PARK, BELGRAVIA, CBD, SALT RIVER, WOODSTOCK, CLAREMONT, ATHLONE, WYNBERG, RETREAT, STEENBERG, FISH HOEK, MUIZENBERG, GRASSY PARK, LOTUS RIVER, OTTERY, BLACKHEATH, KUILSRIVER, KRAAIFONTEIN, BLUE DOWNS, BLOUBERGSTRAND, DU NOON, RAVENSMEAD, ELSIES RIVER, SEA POINT, MANENBERG, MAITLAND, TOKAI AND WESTLAKE TO THEIR PLACE OF EMPLOYMENT NAMELY INTERNATIONAL BUSINESS INTELLIGENCE AND RETURN. TIME TABLE

BRACKENFELL WAREHOUSE : MONDAY TO FRIDAY: START 04H00 END 19H00 : START 16H00 END 01H00 SATERDAYS : START 04H30 TO 16H00 SUNDAYS : START 04H30 TO 16H00 BOLT AVE MILLERTON WAREHOUSE MONDAY TO FRIDAY: START 04H00 END 16H00 : START 16H00 END 01H00 SATERDAYS : START 04H30 TO 17H00 EPPING WAREHOUSE MONDAY TO FRIDAY: START 14H00 END 23H00

OP.8381847. (2) WESTGATE SHUTTLES ID NO 201637338207. (3) DISTRICT: WYNBERG. POSTAL ADDRESS: 3 EAST BANK ROAD, ZEEKOEVLEI, ZEEKOEVLEI, 7945. (4) NEW APPLICATION. (5) 1 X 14 PASSENGERS. (6) THE CONVEYANCE OF OTHER. (7) AUTHORITY: STAFF SERVICE

THE CONVEYANCE OF STAFF FROM THEIR PLACES OF RESIDENCE SITUATED IN MITCHELL'S PLAIN, KHAYELITSHA, BELLVILLE, PHILLIPI, GUGULETHU, LANGA, HEIDEVELD, BONTEHEUWEL, HANOVER PARK, BELGRAVIA, CBD, SALT RIVER, WOODSTOCK, CLAREMONT, ATHLONE, WYNBERG, RETREAT, STEENBERG, FISH HOEK, MUIZENBERG, GRASSY PARK, LOTUS RIVER, OTTERY, BLACKHEATH, KUILSRIVER, KRAAIFONTEIN, BLUE DOWNS, BLOUBERGSTRAND, DU NOON, RAVENSMEAD, ELSIES RIVER, SEA POINT, MANENBERG, MAITLAND, TOKAI AND WESTLAKE TO THEIR PLACE OF EMPLOYMENT NAMELY INTERNATIONAL BUSINESS INTELLIGENCE AND RETURN. TIME TABLE

BRACKENFELL WAREHOUSE : MONDAY TO FRIDAY: START 04H00 END 19H00 : START 16H00 END 01H00 SATERDAYS : START 04H30 TO 16H00 SUNDAYS : START 04H30 TO 16H00 BOLT AVE MILLERTON WAREHOUSE MONDAY TO FRIDAY: START 04H00 END 16H00 : START 16H00 END 01H00 SATERDAYS : START 04H30 TO 17H00 EPPING WAREHOUSE MONDAY TO FRIDAY: START 14H00 END 23H00 OP.8381850. (2) NKOHLA MLULAMI M ID NO 8409256422085. (3) DISTRICT: WYNBERG. POSTAL ADDRESS: 24 GALAXY CRESCENT, IKHWEZI PARK, KHAYELITSHA, 7784. (4) NEW APPLICATION. (5) 1 X 15 PASSENGERS. (6) THE CONVEYANCE OF OTHER. (7) AUTHORITY: CHARTER SERVICE

FROM PICK UP POINTS SITUATED WITHIN A RADIUS OF 35 KILOMETRES FROM PLACE OF BUSINESS SITUATED AT 24 GALAXY CRESCENT, IKHWEZI PARK, KHAYELITSHA TO POINTS WITHIN THE REPUBLIC OF SOUTH AFRICA AND RETURN.

OP.8381863. (2) MGULI ABONGILE A ID NO 8709156562082. (3) DISTRICT: WYNBERG. POSTAL ADDRESS: 2568 MASEMULA STREET, MASIPHUMELELE, FISHHOEK, 7975. (4) NEW APPLICATION. (5) 1 X 15 PASSENGERS. (6) THE CONVEYANCE OF OTHER. (7) AUTHORITY: CHARTER SERVICE

FROM PICK UP POINTS SITUATED WITHIN A RADIUS OF 35 KILOMETRES FROM PLACE OF BUSINESS SITUATED AT 10923 ZAZULWANA STREET, BROWN FARM, PHILLIPI TO POINTS WITHIN THE REPUBLIC OF SOUTH AFRICA AND RETURN.

OP.8381864. (2) MGULI ABONGILE A ID NO 8709156562082. (3) DISTRICT: WYNBERG. POSTAL ADDRESS: 2568 MASEMULA STREET, MASIPHUMELELE, FISHHOEK, 7975. (4) NEW APPLICATION. (5) 1 X 15 PASSENGERS. (6) THE CONVEYANCE OF OTHER. (7) AUTHORITY: CHARTER SERVICE

FROM PICK UP POINTS SITUATED WITHIN A RADIUS OF 35 KILOMETRES FROM PLACE OF BUSINESS SITUATED AT 10923 ZAZULWANA STREET, BROWN FARM, PHILLIPI TO POINTS WITHIN THE REPUBLIC OF SOUTH AFRICA AND RETURN.

OP.8381868. (2) PETERS JOSEPH MARTIN JM ID NO 7311165167085. (3) DISTRICT: KUILSRIVIER. POSTAL ADDRESS: 173B VLAMBOOM STREET, BONTEHEUWEL, 7644. (4) NEW APPLICATION. (5) 1 X 16 PASSENGERS. (6) THE CONVEYANCE OF TAXI PASSENGERS. (7) AUTHORITY: MINIBUS TAXI SERVICE

E94 DELFT SOUTH - PAROW

FROM BUS TERMINUS IN MOZART ROAD DELFT, LEFT INTO MANGO DRIVE, RIGHT INTO DELFT MAIN ROAD, RIGHT INTO VOORBRUG AVENUE, RIGHT INTO DELFT MAIN ROAD, OVER STELLENBOSCH ARTERIAL ROAD, INTO BELHAR DRIVE, LEFT INTO BLOEMENDAL ROAD, LEFT INTO BATAVIA STREET, RIGHT INTO DE MIST AVENUE, RIGHT INTO ANREITH AVENUE, RIGHT INTO ALABAMA AVENUE, LEFT INTO BATAVIA ROAD, LEFT INTO HEERENGRACHT AVENUE, LEFT INTO BELHAR DRIVE, LEFT INTO CHESTNUT WAY, OVER ERICA ROAD, INTO AKKERBOOM ROAD, INTO MODDERDAM ROAD, INTO DE LA REY ROAD, RIGHT INTO SANLAM CENTRE PAROW, LEFT INTO DE LA REY ROAD, RIGHT INTO MARK STREET, RIGHT INTO CONNAUGHT ROAD TO PAROW RAILWAY STATION PAROW AND RETURN ALONG THE SAME ROUTE.

E95 DELFT SOUTH - PAROW

FROM BUS TERMINUS IN MOZART ROAD DELFT, LEFT INTO MANGO DRIVE, RIGHT INTO DELFT MAIN ROAD, RIGHT INTO VOORBRUG AVENUE, RIGHT INTO DELFT MAIN ROAD, LEFT INTO STELLENBOSCH ARTERIAL ROAD, INTO ERICA ROAD, INTO AKKERBOOM ROAD, ACROSS MODDERDAM ROAD, INTO DE LA REY ROAD, ALONG DE LA REY ROAD, RIGHT INTO SANLAM CENTRE, LEFT INTO DE LA REY ROAD, RIGHT INTO MARK STREET, RIGHT INTO CONNAUGHT ROAD TO PAROW RAILWAY STATION PAROW AND RETURN ALONG THE SAME ROUTE.

OP.8381878. (2) APRIL JOHANNES J ID NO 6309045178083. (3) DISTRICT: WORCESTER. POSTAL ADDRESS: POSBUS 1046, WORCESTER, WORCESTER, 6850. (4) NEW APPLICATION. (5) 1 X 60 PASSENGERS. (6) THE CONVEYANCE OF OTHER. (7) AUTHORITY: CHARTER SERVICE

FROM PICK UP POINTS SITUATED WITHIN A RADIUS OF 35 KILOMETRES FROM PLACE OF BUSINESS SITUATED AT 8 RABI LAAN , LANGERUG, WORCESTER TO POINTS WITHIN THE

REPUBLIC OF SOUTH AFRICA AND RETURN.

OP.8381900. (2) MOENTI ANDILE BOIKOKOBETSO AB ID NO 8408065567080. (3) DISTRICT: PAARL. POSTAL ADDRESS: W14 MAYIBUYE STREET, MBEKWENI, PAARL, 7646. (4) NEW APPLICATION. (5) 1 X 9 PASSENGERS. (6) THE CONVEYANCE OF OTHER. (7) AUTHORITY: CHARTER SERVICE FROM PICK UP POINTS SITUATED WITHIN A RADIUS OF 4 KILOMETRES FROM PLACE OF BUSINESS SITUATED AT W14 MYIBUYE STREET, MBEKWENI, PAARL TO POINTS WITHIN THE REPUBLIC OF SOUTH AFRICA AND RETURN. STAFF SERVICE THE CONVEYANCE OF STAFF FROM THEIR PLACES OF RESIDENCE SITUATED IN MBEKWENI AND DAL JOSAPHAT TO THEIR PLACE OF EMPLOYMENT NAMELY WIBBY BITS SITUATED IN WELLINGTON AND RETURN. TIME TABLE 07H00 - 15H00 15H00 - 23H00 23H00 - 07H00 **WEEKENDS** 07H00 - 17H00 07H00 - 15H00 OP.8381913. (2) MOHAMED DILSHAAD BEGUM DB ID NO 6703010194085. (3) DISTRICT: BELLVILLE. POSTAL ADDRESS: 6 DROMMEDARIS ROAD, BELLVILLE, 7530. (4) NEW APPLICATION. (5) 1 X 7 PASSENGERS. (6) THE CONVEYANCE OF OTHER. (7) AUTHORITY: CHARTER SERVICE FROM PICK UP POINTS SITUATED WITHIN A RADIUS OF 20 KILOMETRES FROM PLACE OF BUSINESS SITUATED AT 6 DOMMEDARIS STREET, BELLVILLE TO POINTS WITHIN THE WESTERN CAPE AND RETURN. SCHOLAR SERVICE THE CONVEYANCE OF LEARNERS FROM THEIR PLACES OF RESIDENCE SITUATED IN BELLVILLE TO THEIR RESPECTIVE SCHOOLS NAMLEY KASSELSVLEI PRIMARY SCHOOL, BELLVILLE PREPARATORY SCHOOL AND BELLVILLE PRIMARY SCHOOL AND RETURN. TIME TABLE MORNING: 06H00 - 07H50 AFTERNOON: 13H00 - 16H00 OP.8381960. (2) SICELO ZEKELO Z ID NO 7508235588089. (3) DISTRICT: CAPE TOWN. POSTAL ADDRESS: 29206 DUNOON STREET, MILNERTON, 7441. (4) NEW APPLICATION. (5) 1 X 16 PASSENGERS. (6) THE CONVEYANCE OF OTHER. (7) AUTHORITY: CHARTER SERVICE FROM PICK UP POINTS SITUATED WITHIN A RADIUS 35 KILOMETRES FROM PLACE OF BUSINESS SITUATED 29206 DU NOON STREET, KILLARNEY TO POINTS WITHIN THE REPUBLIC OF SOUTH AFRICA AND RETURN. OP.8381970. (2) LITTLE MERMAIDS SWIM SCHOOL ID NO 201202967407. (3) DISTRICT: WYNBERG. POSTAL ADDRESS: SERVICE&TUITION, 13 MANTA WAY, STRANDFONTEIN, 7798. (4) NEW APPLICATION. (5) 1 X 22 PASSENGERS. (6) THE CONVEYANCE OF OTHER. (7) AUTHORITY: CHARTER SERVICE FROM PICK UP POINTS WITHIN A RADIUS OF 35 KILOMETRES FROM PLACE OF BUSINESSSITUATED AT 13 MANTA WAY, STRANDFONTEIN TO POINTS WITHIN THE REPUBLIC OF SOUTH AFRICA AND RETURN ALONG THE SAME ROUTE.

OP.8382001. (2) NGOZI NOMTHANDAZO NOZUKILE NN ID NO 6011280856080. (3) DISTRICT: HEIDELBERG (CAPE). POSTAL ADDRESS: 14019 NCINIBA STREET, WITSAND, ATLANTIS, 7349 C/O CATA WYNBERG/CLAREMONT BRANCH NYANGA TERMINUS, 06 SITHANDATHU AVENUE, NYANGA EAST, 7755. (4) ADDITIONAL AUTHORITY, PERMIT NO. 1826457/0 FROM NGOZI NOMTHANDAZO NOZUKILE NN (13 X PASSENGERS, DISTRICT: HEIDELBERG (CAPE)). (5) 1 X 13 PASSENGERS. (6) THE CONVEYANCE OF OTHER. (7) AUTHORITY:

Permit No. 1826457/0 ADDITIONAL AUTHORITY

CHARTER SERVICE

FROM PICK UP POINTS SITUATED WITHIN A RADIUS OF 50 KILOMETRES FROM PLACE OF BUSINESS SITUATED AT 14019 NCINIBA STREET, WITSAND, ATLANTIS TO POINTS WITHIN THE REPUBLIC OF SOUTH AFRICA AND RETURN.

OP.8382014. (2) LEBUSHO MATSHIDISO GOPOLANG BERNETT MGB ID NO 6310106061085. (3) DISTRICT: KUILSRIVIER. POSTAL ADDRESS: 12 LOVEBIRD DRIVE, SUNBIRD PARK, KUILSRIVER, 7580. (4) NEW APPLICATION. (5) 1 X 21 PASSENGERS. (6) THE CONVEYANCE OF OTHER. (7) AUTHORITY: CHARTER SERVICE

FROM PICK UP POINTS WITHIN A RADIUS OF 35 KILOMETRES FROM PLACE OF BUSINESS SITUTAED AT 12 LOVERBIRD DRIVE SUNBIRD PARK, KUILSRIVER TO POINTS WITHIN REPUBLIC OF SOUTH AFRICA AND RETURN.

OP.8382017. (2) SOBHAYI NONKOLISO GLORIA NG ID NO 6702280994083. (3) DISTRICT: CAPE TOWN. POSTAL ADDRESS: 24160 SIYABONGA STREET, DU NOON, MILNERTON, 7441. (4) NEW APPLICATION. (5) 1 X 15 PASSENGERS. (6) THE CONVEYANCE OF TAXI PASSENGERS. (7) AUTHORITY: MINIBUS TAXI SERVICE

I19 DU NOON - TABLE VIEW - MELKBOSSTRAND

FROM TAXI RANK DU NOON, LEFT INTO POTSDAM ROAD, RIGHT INTO BLAAUWBERG ROAD THEN RIGHT INTO MARINE DRIVE WHICH BECOMES OTTO DU PLESSIS DRIVE, TILL 6TH AVENUE, MELKBOSSTRAND AND RETURN ALONG THE SAME ROUTE. I20 DU NOON - TABLE VIEW - MELKBOSSTRAND

FROM TAXI RANK DU NOON, LEFT INTO POTSDAM ROAD, RIGHT INTO BLAAUWBERG ROAD, THEN RIGHT INTO MARINE DRIVE, WHICH BECOMES OTTO DU PLESSIS DRIVE TILL 6TH AVENUE, MELKBOSSTRAND, THEN PROCEED ALONG OTTO DU PLESSIS DRIVE, TILL R27 WEST COAST ROAD, PROCEED OVER R27 WEST COAST ROAD, TILL N7 INTERSECTION THEN TURN RIGHT INTO N7, THEN RIGHT INTO POTSDAM ROAD TO DU NOON RANK. I22 DU NOON - JOE SLOVO PARK

FROM DU NOON TAXI RANK, LEFT INTO POTSDAM ROAD WHICH BECOMES KOEBERG ROAD, LEFT INTO RACE COURSE ROAD, THEN RIGHT INTO OMURAMBA ROAD THEN RIGHT INTO FREEDOM WAY, AND LEFT INTO KOEBERG ROAD TILL CENTRE POINT, MILNERTON AND RETURN ALONG THE SAME ROUTE. I21 DU NOON - MONTAGUE GARDENS

FROM DU NOON TAXI RANK, LEFT INTO POTSDAM ROAD, WHICH BECOMES KOEBERG ROAD, THEN LEFT IN MONTAGUE DRIVE, MONTAGUE GARDENS AND RETURN ALONG THE SAME ROUTE.


F27 DU NOON - FRANKDALE

FROM TAXI RANK IN DU NOON, LEFT INTO POTSDAM ROAD, LEFT INTO N7, ALONG THE N7, LEFT INTO FRANKDALE AND RETURN ALONG THE SAME ROUTE. SUBJECT TO THE CONDITION THAT ON THE FORWARD JOURNEY, ONCE THE VEHICLE HAS LEFT DU NOON NO FURTHER PASSENGERS WILL BE PICKED UP AND ON THE RETURN JOURNEY NO PASSENGERS TO BE DROPPED OFF BEFORE REACHING DU NOON. F26 DU NOON - MAITLAND RAILWAY STATION MAITLAND

FROM TAXI RANK IN DU NOON LEFT INTO POTSDAM ROAD, WHICH BECOMES KOEBERG

CONTINUES ON PAGE 130 - PART 2

This gazette is also available free online at www.gpwonline.co.za



ROAD, ALONG KOEBERG ROAD, LEFT INTO CORONATION ROAD, RIGHT INTO STATION ROAD TO MAITLAND RAILWAY STATION, MAITLAND AND RETURN ALONG THE SAME ROUTE SUBJECT TO THE CONDITION THAT ON THE FORWARD JOURNEY ONCE THE VEHICLE HAS LEFT DU NOON NO FURTHER PASSENGERS WILL BE PICKED UP AND ON THE RETURN JOURNEY NO PASSENGERS TO BE DROPPED OFF BEFORE REACHING DU NOON. F25 DU NOON - BOTHASIG

FROM TAXI RANK IN DU NOON, LEFT INTO POTSDAM ROAD, INTO KOEBERG ROAD, LEFT INTO MONTAGUE DRIVE, LEFT INTO BOSMANSDAM ROAD, LEFT INTO VRYBURGER ROAD TO BOTHASIG SHOPPING CENTRE BOTHASIG AND RETURN ALONG THE SAME ROUTE SUBJECT TO THE CONDITION THAT ON THE FORWARD JOURNEY ONCE THE VEHICLE HAS LEFT DU NOON NO FURTHER PASSENGERS WILL BE PICKED-UP AND ON THE RETURN JOURNEY NO PASSENGERS TO BE DROPPED-OFF BEFORE REACHING DU NOON. M65 DU NOON - BELLVILLE

FROM DU NOON TAXI RANK INTO POSTDAM ROAD INTO PLATTEKLOOF INTO MCINTYRE, FRANS CONRADIE INTO DURBAN ROAD TO TAXI RANK BELLVILLE AND RETURN. J63 DU-NOON - PARKLANDS

FROM DU NOON TAXI RANK INTO POTSDAM ROAD, RIGHT INTO BLAAUWBERG ROAD, THEN RIGHT INTO GIE ROAD, LEFT INTO PARKLANDS MAIN ROAD, UNTIL SHOPPING CENTRE, LEFT INTO LINK ROAD CROSS R27, WEST COAST ROAD, INTO PORTERFIELD ROAD, RIGHT INTO WILLOW ROAD, RIGHT INTO WINCHESTER ROAD, LEFT INTO SANDOWN ROAD TILL LAST CIRCLE AND RETURN ALONG THE SAME ROUTE TO DU NOON. M67 DU NOON - UMTATA

FROM DU NOON VIA N1 PASS LAINGSBURG, GRAAFF REINET, CRADOCK, QUEENSTOWN TO UMTATA AND RETURN ALONG THE SAME ROUTE. M68 DU NOON - PORT ELIZABETH

FROM DU NOON VIA N2, CALEDON, RIVIERSONDEREND, SWELLENDAM, MOSSEL BAY, GEORGE, KNYSNA, PLETTENBERG BAY TO PORT ELIZABETH AND RETURN ALONG THE SAME ROUTE.

M69 DU NOON - KING WILLIAM'S TOWN

FROM DU NOON VIA N1, LAINGSBURG, BEAUFORT WEST, COOKHOUSE, BEDFORD, ADELAIDE TO KING WILLIAM'S TOWN AND RETURN ALONG THE SAME ROUTE. M70 DU NOON - UGIE

FROM DU NOON VIA N1, LAINGSBURG, BEAUFORT WEST, RICHMOND, MIDDELBURG, STEYNSBURG, DORDRECHT, INDWE, ELLIOT, UGIE AND RETURN ALONG THE SAME ROUTE. J62 DU-NOON - SUMMER GREENS

FROM DU NOON TAXI RANK INTO POTSDAM ROAD, INTO KOEBERG ROAD, LEFT INTO RACE COURSE ROAD, RIGHT INTO OMURAMBA, LEFT INTO FREEDOM, RIGHT INTO MONTAGUE DRIVE, THEN LEFT INTO SUMMER GREENS DRIVE TILL SEVEN ELEVEN SHOPPING CENTRE AND RETURN ALONG THE SAME ROUTE.

OP.8382019. (2) CCA SHUTTLE TOURS AND TRANSFERS ID NO 201514493707. (3) DISTRICT: WYNBERG. POSTAL ADDRESS: 410 FOURTH AVENUE, LOTUS RIVER, LOTUS RIVER, 7941. (4) NEW APPLICATION. (5) 1 X 4 PASSENGERS. (6) THE CONVEYANCE OF OTHER. (7) AUTHORITY: CHARTER SERVICE

FROM PICK UP POINTS SITUATED WITHIN A RADIUS OF 800 KILOMETRES FROM PLACE OF BUSINESS SITUATED AT 401 FOURTH AVENUE, LOTUS RIVER TO POINTS WITHIN THE WESTERN AND EASTERN CAPE AND RETURN.

OP.8382031. (2) SNELL ADRIAN A ID NO 8906035206085. (3) DISTRICT: PAARL. POSTAL ADDRESS: 5 HOUTKAPPER STREET, AMSTELHOF, PAARL, 7646. (4) NEW APPLICATION. (5) 1 X 14 PASSENGERS. (6) THE CONVEYANCE OF OTHER. (7) AUTHORITY: CHARTER SERVICE

FROM PICK UP POINTS SITUATED WITHIN A RADIUS OF 30 KILOMETRES FROM PLACE OF BSUINESS SITUATED 5 HOUTKAPPER STREET, PAARL TO POINTS WITHIN THE REPUBLIC OF SOUTH AFRICA AND RETURN. SCHOLAR SERVICE THE CONVEYANCE OF LEARNERS FROM PLACES OF RESIDENCE SITUATED IN PAARL TO THEIR RESPECTIVE SCHOOL NAMELY KLEIN NEDERBERG SECONDARY AND NEW ORLEANS SECONDARY SCHOOL AND RETURN. TIME TABLE MORNING: 07H00 - 07H50 AFTERNOON: 14H30 - 16H30 STAFF SERVICE THE CONVEYANCE OF STAFF FROM THEIR PLACES OF RESIDENCE SITUATED IN GROENHEWEUL, WELLINGTON, NEDERBERG AND CHICAGO TO THEIR PLACE OF EMPLOYMENT NAMELY DRAKENSTEIN CORRECTIONAL SERVICE AND RETURN. TIME TABLE MORNING: 05H00 - 06H50 AFTERNOON:15H00 - 16H30 EVENING: 22H00 - 01H00 OP.8382051. (2) DAVIDS DEBRA OCTAVIA DO ID NO 7003040231083. (3) DISTRICT: KUILSRIVIER. POSTAL ADDRESS: 18 HEXRIVER CRESCEN, GREENFIELD, BLACKHHEATH, 7580. (4) NEW APPLICATION. (5) 1 X 9 PASSENGERS. (6) THE CONVEYANCE OF OTHER. (7) AUTHORITY: CHARTER SERVICE FROM PICK UP POINTS WITHIN A RADIUS OF 25 KILOMETRES FROM PLACE OF BUSINESS SITUATED AT 18 HEXRIVER CRESCENT, GREENFIELDS, BLACKHEATH TO POINTS WITHIN THE REPUBLIC OF SOUTH AFRICA AND RETURN. SCHOLAR SERVICE THE CONVEYANCE OF LEARNERS FROM THEIR RESIDENCES SITUATED IN WESBANK. MALIBU, BLACKHEATH TO THEIR RESPECTIVE SCHOOLS NAMELY HELDERKRUIN PRIMARY SCHOOL, DENNEMERE PRIMARY SCHOOL, BLACKHEATH HIGH SCHOOL AND MALIBU HIGH SCHOOL AND RETURN AS PER TIMETABLE. TIMETABLE MORNING : 05H00 - 09H00 AFTERNOON : 12H00 - 16H30 OP.8382052. (2) WILLIAMS RANDOLPH RUSSELL RR ID NO 7203175194086. (3) DISTRICT: SIMONSTAD. POSTAL ADDRESS: 11 HERCULES WAY, OCESN VIEW, OCESN VIEW, 7975. (4) NEW APPLICATION. (5) 1 X 13 PASSENGERS. (6) THE CONVEYANCE OF OTHER. (7) AUTHORITY: CHARTER SERVICE FROM PICK UP POINTS WITHIN A RADIUS OF 50 KILOMETRES FROM PLACE OF BUSINESS WHICH IS SITAUTED AT 11 HERCULES WAY, OCEAN VIEW, 7975 TO POINTS WITHIN THE REPUBLIC OF SOUTH AFRICA AND RETURN ALONG THE SAME ROUTE. OP.8382068. (2) RETRO TRAVEL AND TOURS PTY LTD ID NO 201501670607. (3) DISTRICT: WYNBERG. POSTAL ADDRESS: 15 MINOS ROAD, WELTON, WOODLANDS PARK, 7780. (4) NEW APPLICATION. (5) 1 X 8 PASSENGERS. (6) THE CONVEYANCE OF OTHER. (7) AUTHORITY: CHARTER SERVICE FROM PICK UP POINTS WITHIN A RADIUS OF 35 KILOMETRES FROM PLACE OF BUSINESS WHICH IS SITUATED AT 15 MINOS ROAD, WETTON, WOODLANDS PARK TO POINTS WITHIN THE REPUBLIC OF SOUTH AFRICA AND RETURN ALONG THE SAME ROUTE.

OP.8382074. (2) NAZO VUYANI HERMAN VH ID NO 6201026371086. (3) DISTRICT: SIMONSTAD. POSTAL ADDRESS: H1639 MOLOKWANE STREET, HOUT BAY, 7806 C/O HOUT BAY TAXI ASS. P O BOX 26829, IMIZAMO YEHTO, HOUT BAY, 7806. (4) NEW APPLICATION. (5) 1 X 16 PASSENGERS. (6) THE CONVEYANCE OF TAXI PASSENGERS. (7) AUTHORITY: MINIBUS TAXI SERVICE

Y13 HOUT BAY (IMIZAMO YETHU) - CLAREMONT

FROM TAXI RANK SITUATED AT IMZAMO YETHU, RIGHT INTO HOUT BAY ROAD (M63), LEFT INTO RHODES DRIVE (M63), WHICH BECOMES CANTERBURY DRIVE, WHICH BECOMES UPPER BISHOPSCOURT ROAD, PROCEED OVER EDINBURGH DRIVE (M3), WHICH BECOMES STRUBEN ROAD, LEFT INTO BOWWOOD ROAD, WHICH BECOMES STANHOPE ROAD, LEFT INTO CLAREMONT BOULEVARD, LEFT INTO STATION ROAD, TO CLAREMONT STATION PUBLIC TRANSPORT INTERCHANGE AND RETURN AS FOLLOWS: FROM CLAREMONT STATION PUBLIC TRANSPORT INTERCHANGE, RIGHT INTO RALPH STREET, RIGHT INTO CLAREMONT BOULEVARD, RIGHT INTO STATION ROAD, LEFT INTO MAIN ROAD (M4), RIGHT INTO BOWWOOD ROAD, RIGHT INTO NEWLANDS ROAD, INTO PARADISE ROAD (M3), LEFT INTO RHODES DRVE (M63), RIGHT INTO HOUT BAY ROAD (M63), LEFT INTO NR MANDELA ROAD, TO IMIZAMO YETHU TAXI RANK SITUATED IN IMIZAMO YETHU, HOUT BAY. "SPECIAL CONDITIONS - A MAXIMUM OF 5 VEHICLES TO TRAVERSE THE ROUTE BETWEEN HOUT BAY (IMIZAMO YETHU) AND CLAREMONT. - NO PASSENGERS TO BE LOADED OR PICKED UP ALONG THE ROUTE ON EITHER THE FORWARD OR RETURN JOURNEY AFTER DEPARTING THE RANKING FACILITIES. - NO DROPPING OFF OF PASSENGERS ALONG THE ROUTE ON THE RETURN JOURNEY OTHER THAN THE SEGMENT OF THE ROUTE WHICH FALLS WITHIN THE HOUT BAY AREA.

OP.8382075. (2) SIZIBA NONTOBEKO NOSANDA NN ID NO 7309171112087. (3) DISTRICT: SIMONSTAD. POSTAL ADDRESS: H803 PETERSEN STREET, IMIZAMO YETHU, HOUT BAY, 7806 C/O HOUT BAY TAXI ASS. P O BOX 26829, IMIZAMO YEHTO, HOUT BAY, 7806. (4) NEW APPLICATION. (5) 1 X 16 PASSENGERS. (6) THE CONVEYANCE OF TAXI PASSENGERS. (7) AUTHORITY: MINIBUS TAXI SERVICE

O59 WYNBERG VIA VICTORIA HOSPITAL - HOUTBAY

FROM WYNBERG PUBLIC TRANSPORT INTERCHANGE, LEFT INTO MAYNARD, LEFT INTO CHURCH BECAME CARR HILL, LEFT INTO WATERLOO TO VICTORIA HOSPITAL (PICK / DROP OFF ONLY) INTO ALPHEN HILL, RIGHT INTO CONSTANTIA MAIN WHICH BECOME HOUTBAY MAIN, RIGHT INTO PRINCESS INTO HOUTBAY HARBOUR, RIGHT INTO KARBONKEL TO TAXI RANK AND RETURN ALONG THE SAME ROUTE. 26 WYNBERG - HOUT BAY

FROM TAXI RANK AT WYNBERG RAILWAY STATION WYNBERG, LEFT INTO MAYNARD ROAD, LEFT INTO MAIN ROAD, RIGHT INTO CONSTANTIA ROAD, RIGHT INTO BROMMERSVLEI ROAD, LEFT INTO SOUTHERN CROSS DRIVE, LEFT INTO RHODES AVENUE, INTO MAIN ROAD, HOUT BAY, LEFT INTO IMIZAMO YETHU, LEFT INTO MAIN ROAD, RIGHT INTO VICTORIA ROAD, BACK INTO MAIN ROAD, INTO PRINCESS STREET, LEFT INTO NORTHSHORE ROAD INTO HOUT BAY HARBOUR AND RETURN ALONG THE SAME ROUTE. 225 HOUT BAY - WYNBERG

FROM TAXI RANK AT HOUT BAY HARBOUR INTO VICTORIA ROAD, INTO MINI MARKET HOUT BAY, RIGHT INTO VICTORIA ROAD, INTO PRINCESS STREET, INTO MAIN ROAD, INTO SHOPRITE, BACK INTO MAIN ROAD, INTO VICTORIA ROAD, INTO EMPIRE ROAD, INTO VICTORIA ROAD, INTO MAIN ROAD, INTO IMIZAMAYETO, RIGHT INTO MAIN ROAD, LEFT INTO RHODES AVENUE, INTO SOUTHERN CROSS DRIVE, INTO BROMMERSVLEI ROAD, LEFT INTO CONSTANTIA ROAD, LEFT INTO MAIN ROAD, RIGHT INTO STATION ROAD TO WYNBERG RAILWAY STATION AND RETURN ALONG THE SAME ROUTE. 361 WYNBERG - HOUT BAY

FROM TAXI RANK AT WYNBERG RAILWAY STATION WYNBERG, LEFT INTO MAYNARD ROAD, LEFT INTO MAIN ROAD, RIGHT INTO CONSTANTIA ROAD, RIGHT INTO BROMMERSVLEI ROAD, LEFT INTO SOUTHERN CROSS DRIVE, LEFT INTO RHODES AVENUE, INTO MAIN ROAD HOUT BAY, RIGHT INTO DISA RIVER ROAD, LEFT INTO VALLEY ROAD, RIGHT INTO SPAR SHOP, LEFT INTO VICTORIA ROAD, RIGHT INTO KARBONKEL ROAD TO HOUT BAY TAXI RANK HOUT BAY AND RETURN ALONG THE SAME ROUTE.

OP.8382076. (2) LUHABE BONGANI JUSTICE BJ ID NO 6009295723089. (3) DISTRICT: SIMONSTAD. POSTAL ADDRESS: 21 GCISA STREET, HARARE, KHAYELITSHA, 7784 C/O HOUT BAY TAXI ASS. P O BOX 26829, IMIZAMO YEHTO, HOUT BAY, 7806. (4) NEW APPLICATION. (5) 1 X 16 PASSENGERS. (6) THE CONVEYANCE OF TAXI PASSENGERS. (7) AUTHORITY: MINIBUS TAXI SERVICE

O59 WYNBERG VIA VICTORIA HOSPITAL - HOUTBAY

FROM WYNBERG PUBLIC TRANSPORT INTERCHANGE, LEFT INTO MAYNARD, LEFT INTO CHURCH BECAME CARR HILL, LEFT INTO WATERLOO TO VICTORIA HOSPITAL (PICK / DROP OFF ONLY) INTO ALPHEN HILL, RIGHT INTO CONSTANTIA MAIN WHICH BECOME HOUTBAY MAIN, RIGHT INTO PRINCESS INTO HOUTBAY HARBOUR, RIGHT INTO KARBONKEL TO TAXI RANK AND RETURN ALONG THE SAME ROUTE. 26 WYNBERG - HOUT BAY

FROM TAXI RANK AT WYNBERG RAILWAY STATION WYNBERG, LEFT INTO MAYNARD ROAD, LEFT INTO MAIN ROAD, RIGHT INTO CONSTANTIA ROAD, RIGHT INTO BROMMERSVLEI ROAD, LEFT INTO SOUTHERN CROSS DRIVE, LEFT INTO RHODES AVENUE, INTO MAIN ROAD, HOUT BAY, LEFT INTO IMIZAMO YETHU, LEFT INTO MAIN ROAD, RIGHT INTO VICTORIA ROAD, BACK INTO MAIN ROAD, INTO PRINCESS STREET, LEFT INTO NORTHSHORE ROAD INTO HOUT BAY HARBOUR AND RETURN ALONG THE SAME ROUTE. 225 HOUT BAY - WYNBERG

FROM TAXI RANK AT HOUT BAY HARBOUR INTO VICTORIA ROAD, INTO MINI MARKET HOUT BAY, RIGHT INTO VICTORIA ROAD, INTO PRINCESS STREET, INTO MAIN ROAD, INTO SHOPRITE, BACK INTO MAIN ROAD, INTO VICTORIA ROAD, INTO EMPIRE ROAD, INTO VICTORIA ROAD, INTO MAIN ROAD, INTO IMIZAMAYETO, RIGHT INTO MAIN ROAD, LEFT INTO RHODES AVENUE, INTO SOUTHERN CROSS DRIVE, INTO BROMMERSVLEI ROAD, LEFT INTO CONSTANTIA ROAD, LEFT INTO MAIN ROAD, RIGHT INTO STATION ROAD TO WYNBERG RAILWAY STATION AND RETURN ALONG THE SAME ROUTE. 361 WYNBERG - HOUT BAY

FROM TAXI RANK AT WYNBERG RAILWAY STATION WYNBERG, LEFT INTO MAYNARD ROAD, LEFT INTO MAIN ROAD, RIGHT INTO CONSTANTIA ROAD, RIGHT INTO BROMMERSVLEI ROAD, LEFT INTO SOUTHERN CROSS DRIVE, LEFT INTO RHODES AVENUE, INTO MAIN ROAD HOUT BAY, RIGHT INTO DISA RIVER ROAD, LEFT INTO VALLEY ROAD, RIGHT INTO SPAR SHOP, LEFT INTO VICTORIA ROAD, RIGHT INTO KARBONKEL ROAD TO HOUT BAY TAXI RANK HOUT BAY AND RETURN ALONG THE SAME ROUTE.

OP.8382077. (2) MGOPE LUVO RAYMOND LR ID NO 7012295478083. (3) DISTRICT: SIMONSTAD. POSTAL ADDRESS: 7143 FEBRUARY STREET, IMIZAMO YETHU, HOUT BAY, 7608 C/O HOUT BAY TAXI ASS. P O BOX 26829, IMIZAMO YEHTO, HOUT BAY, 7806. (4) NEW APPLICATION. (5) 1 X 16 PASSENGERS. (6) THE CONVEYANCE OF TAXI PASSENGERS. (7) AUTHORITY: MINIBUS TAXI SERVICE

O59 WYNBERG VIA VICTORIA HOSPITAL - HOUTBAY

FROM WYNBERG PUBLIC TRANSPORT INTERCHANGE, LEFT INTO MAYNARD, LEFT INTO CHURCH BECAME CARR HILL, LEFT INTO WATERLOO TO VICTORIA HOSPITAL (PICK / DROP OFF ONLY) INTO ALPHEN HILL, RIGHT INTO CONSTANTIA MAIN WHICH BECOME HOUTBAY MAIN, RIGHT INTO PRINCESS INTO HOUTBAY HARBOUR, RIGHT INTO KARBONKEL TO TAXI RANK AND RETURN ALONG THE SAME ROUTE. 26 WYNBERG - HOUT BAY

FROM TAXI RANK AT WYNBERG RAILWAY STATION WYNBERG, LEFT INTO MAYNARD ROAD, LEFT INTO MAIN ROAD, RIGHT INTO CONSTANTIA ROAD, RIGHT INTO BROMMERSVLEI ROAD, LEFT INTO SOUTHERN CROSS DRIVE, LEFT INTO RHODES AVENUE, INTO MAIN ROAD, HOUT BAY, LEFT INTO IMIZAMO YETHU, LEFT INTO MAIN ROAD, RIGHT INTO VICTORIA ROAD, BACK INTO MAIN ROAD, INTO PRINCESS STREET, LEFT INTO NORTHSHORE ROAD INTO HOUT BAY HARBOUR AND RETURN ALONG THE SAME ROUTE. 225 HOUT BAY - WYNBERG

FROM TAXI RANK AT HOUT BAY HARBOUR INTO VICTORIA ROAD, INTO MINI MARKET HOUT BAY, RIGHT INTO VICTORIA ROAD, INTO PRINCESS STREET, INTO MAIN ROAD, INTO SHOPRITE, BACK INTO MAIN ROAD, INTO VICTORIA ROAD, INTO EMPIRE ROAD, INTO VICTORIA ROAD, INTO MAIN ROAD, INTO IMIZAMAYETO, RIGHT INTO MAIN ROAD, LEFT INTO RHODES AVENUE, INTO SOUTHERN CROSS DRIVE, INTO BROMMERSVLEI ROAD, LEFT INTO CONSTANTIA ROAD, LEFT INTO MAIN ROAD, RIGHT INTO STATION ROAD TO WYNBERG RAILWAY STATION AND RETURN ALONG THE SAME ROUTE. 361 WYNBERG - HOUT BAY

FROM TAXI RANK AT WYNBERG RAILWAY STATION WYNBERG, LEFT INTO MAYNARD ROAD, LEFT INTO MAIN ROAD, RIGHT INTO CONSTANTIA ROAD, RIGHT INTO BROMMERSVLEI ROAD, LEFT INTO SOUTHERN CROSS DRIVE, LEFT INTO RHODES AVENUE, INTO MAIN ROAD HOUT BAY, RIGHT INTO DISA RIVER ROAD, LEFT INTO VALLEY ROAD, RIGHT INTO SPAR SHOP, LEFT INTO VICTORIA ROAD, RIGHT INTO KARBONKEL ROAD TO HOUT BAY TAXI RANK HOUT BAY AND RETURN ALONG THE SAME ROUTE.

OP.8382078. (2) LANGA DANIEL D ID NO 3903035348087. (3) DISTRICT: SIMONSTAD. POSTAL ADDRESS: 67 NEW FLATS, HARBOUR ROAD, HOUT BAY, 7800 C/O HOUT BAY TAXI ASS. P O BOX 26829, IMIZAMO YEHTO, HOUT BAY, 7806. (4) NEW APPLICATION. (5) 1 X 16 PASSENGERS. (6) THE CONVEYANCE OF TAXI PASSENGERS. (7) AUTHORITY: MINIBUS TAXI SERVICE

O59 WYNBERG VIA VICTORIA HOSPITAL - HOUTBAY

FROM WYNBERG PUBLIC TRANSPORT INTERCHANGE, LEFT INTO MAYNARD, LEFT INTO CHURCH BECAME CARR HILL, LEFT INTO WATERLOO TO VICTORIA HOSPITAL (PICK / DROP OFF ONLY) INTO ALPHEN HILL, RIGHT INTO CONSTANTIA MAIN WHICH BECOME HOUTBAY MAIN, RIGHT INTO PRINCESS INTO HOUTBAY HARBOUR, RIGHT INTO KARBONKEL TO TAXI RANK AND RETURN ALONG THE SAME ROUTE. 26 WYNBERG - HOUT BAY

FROM TAXI RANK AT WYNBERG RAILWAY STATION WYNBERG, LEFT INTO MAYNARD ROAD, LEFT INTO MAIN ROAD, RIGHT INTO CONSTANTIA ROAD, RIGHT INTO BROMMERSVLEI ROAD, LEFT INTO SOUTHERN CROSS DRIVE, LEFT INTO RHODES AVENUE, INTO MAIN ROAD, HOUT BAY, LEFT INTO IMIZAMO YETHU, LEFT INTO MAIN ROAD, RIGHT INTO VICTORIA ROAD, BACK INTO MAIN ROAD, INTO PRINCESS STREET, LEFT INTO NORTHSHORE ROAD INTO HOUT BAY HARBOUR AND RETURN ALONG THE SAME ROUTE. 225 HOUT BAY - WYNBERG

FROM TAXI RANK AT HOUT BAY HARBOUR INTO VICTORIA ROAD, INTO MINI MARKET HOUT BAY, RIGHT INTO VICTORIA ROAD, INTO PRINCESS STREET, INTO MAIN ROAD, INTO SHOPRITE, BACK INTO MAIN ROAD, INTO VICTORIA ROAD, INTO EMPIRE ROAD, INTO VICTORIA ROAD, INTO MAIN ROAD, INTO IMIZAMAYETO, RIGHT INTO MAIN ROAD, LEFT INTO RHODES AVENUE, INTO SOUTHERN CROSS DRIVE, INTO BROMMERSVLEI ROAD, LEFT INTO CONSTANTIA ROAD, LEFT INTO MAIN ROAD, RIGHT INTO STATION ROAD TO WYNBERG RAILWAY STATION AND RETURN ALONG THE SAME ROUTE. 361 WYNBERG - HOUT BAY

FROM TAXI RANK AT WYNBERG RAILWAY STATION WYNBERG, LEFT INTO MAYNARD ROAD, LEFT INTO MAIN ROAD, RIGHT INTO CONSTANTIA ROAD, RIGHT INTO BROMMERSVLEI ROAD, LEFT INTO SOUTHERN CROSS DRIVE, LEFT INTO RHODES AVENUE, INTO MAIN ROAD HOUT BAY, RIGHT INTO DISA RIVER ROAD, LEFT INTO VALLEY ROAD, RIGHT INTO SPAR SHOP, LEFT INTO VICTORIA ROAD, RIGHT INTO KARBONKEL ROAD TO HOUT BAY TAXI RANK HOUT BAY AND RETURN ALONG THE SAME ROUTE.

OP.8382079. (2) RAHMAN ABDUL LATIEF AL ID NO 6010145136084. (3) DISTRICT: SIMONSTAD. POSTAL ADDRESS: 51 CLARENCE ROAD, WYNBERG, CAPE TOWN, 7800 C/O HOUT BAY TAXI ASS. P O BOX 26829, IMIZAMO YEHTO, HOUT BAY, 7806. (4) NEW APPLICATION. (5) 1 X 16 PASSENGERS. (6) THE CONVEYANCE OF TAXI PASSENGERS. (7) AUTHORITY:

MINIBUS TAXI SERVICE

O59 WYNBERG VIA VICTORIA HOSPITAL - HOUTBAY

FROM WYNBERG PUBLIC TRANSPORT INTERCHANGE, LEFT INTO MAYNARD, LEFT INTO CHURCH BECAME CARR HILL, LEFT INTO WATERLOO TO VICTORIA HOSPITAL (PICK / DROP OFF ONLY) INTO ALPHEN HILL, RIGHT INTO CONSTANTIA MAIN WHICH BECOME HOUTBAY MAIN, RIGHT INTO PRINCESS INTO HOUTBAY HARBOUR, RIGHT INTO KARBONKEL TO TAXI RANK AND RETURN ALONG THE SAME ROUTE. 26 WYNBERG - HOUT BAY

FROM TAXI RANK AT WYNBERG RAILWAY STATION WYNBERG, LEFT INTO MAYNARD ROAD, LEFT INTO MAIN ROAD, RIGHT INTO CONSTANTIA ROAD, RIGHT INTO BROMMERSVLEI ROAD, LEFT INTO SOUTHERN CROSS DRIVE, LEFT INTO RHODES AVENUE, INTO MAIN ROAD, HOUT BAY, LEFT INTO IMIZAMO YETHU, LEFT INTO MAIN ROAD, RIGHT INTO VICTORIA ROAD, BACK INTO MAIN ROAD, INTO PRINCESS STREET, LEFT INTO NORTHSHORE ROAD INTO HOUT BAY HARBOUR AND RETURN ALONG THE SAME ROUTE. 225 HOUT BAY - WYNBERG

FROM TAXI RANK AT HOUT BAY HARBOUR INTO VICTORIA ROAD, INTO MINI MARKET HOUT BAY, RIGHT INTO VICTORIA ROAD, INTO PRINCESS STREET, INTO MAIN ROAD, INTO SHOPRITE, BACK INTO MAIN ROAD, INTO VICTORIA ROAD, INTO EMPIRE ROAD, INTO VICTORIA ROAD, INTO MAIN ROAD, INTO IMIZAMAYETO, RIGHT INTO MAIN ROAD, LEFT INTO RHODES AVENUE, INTO SOUTHERN CROSS DRIVE, INTO BROMMERSVLEI ROAD, LEFT INTO CONSTANTIA ROAD, LEFT INTO MAIN ROAD, RIGHT INTO STATION ROAD TO WYNBERG RAILWAY STATION AND RETURN ALONG THE SAME ROUTE. 361 WYNBERG - HOUT BAY

FROM TAXI RANK AT WYNBERG RAILWAY STATION WYNBERG, LEFT INTO MAYNARD ROAD, LEFT INTO MAIN ROAD, RIGHT INTO CONSTANTIA ROAD, RIGHT INTO BROMMERSVLEI ROAD, LEFT INTO SOUTHERN CROSS DRIVE, LEFT INTO RHODES AVENUE, INTO MAIN ROAD HOUT BAY, RIGHT INTO DISA RIVER ROAD, LEFT INTO VALLEY ROAD, RIGHT INTO SPAR SHOP, LEFT INTO VICTORIA ROAD, RIGHT INTO KARBONKEL ROAD TO HOUT BAY TAXI RANK HOUT BAY AND RETURN ALONG THE SAME ROUTE.

OP.8382080. (2) NDYAMBOTI TALABANA T ID NO 4904205374084. (3) DISTRICT: SIMONSTAD. POSTAL ADDRESS: P.O BOX 68, STEENBERG, 7947 C/O HOUT BAY TAXI ASS. P O BOX 26829, IMIZAMO YEHTO, HOUT BAY, 7806. (4) NEW APPLICATION. (5) 1 X 16 PASSENGERS. (6) THE CONVEYANCE OF TAXI PASSENGERS. (7) AUTHORITY: MINIBUS TAXI SERVICE

O59 WYNBERG VIA VICTORIA HOSPITAL - HOUTBAY

FROM WYNBERG PUBLIC TRANSPORT INTERCHANGE, LEFT INTO MAYNARD, LEFT INTO CHURCH BECAME CARR HILL, LEFT INTO WATERLOO TO VICTORIA HOSPITAL (PICK / DROP OFF ONLY) INTO ALPHEN HILL, RIGHT INTO CONSTANTIA MAIN WHICH BECOME HOUTBAY MAIN, RIGHT INTO PRINCESS INTO HOUTBAY HARBOUR, RIGHT INTO KARBONKEL TO TAXI RANK AND RETURN ALONG THE SAME ROUTE. 26 WYNBERG - HOUT BAY

FROM TAXI RANK AT WYNBERG RAILWAY STATION WYNBERG, LEFT INTO MAYNARD ROAD, LEFT INTO MAIN ROAD, RIGHT INTO CONSTANTIA ROAD, RIGHT INTO BROMMERSVLEI ROAD, LEFT INTO SOUTHERN CROSS DRIVE, LEFT INTO RHODES AVENUE, INTO MAIN ROAD, HOUT BAY, LEFT INTO IMIZAMO YETHU, LEFT INTO MAIN ROAD, RIGHT INTO VICTORIA ROAD, BACK INTO MAIN ROAD, INTO PRINCESS STREET, LEFT INTO NORTHSHORE ROAD INTO HOUT BAY HARBOUR AND RETURN ALONG THE SAME ROUTE. 225 HOUT BAY - WYNBERG

FROM TAXI RANK AT HOUT BAY HARBOUR INTO VICTORIA ROAD, INTO MINI MARKET HOUT BAY, RIGHT INTO VICTORIA ROAD, INTO PRINCESS STREET, INTO MAIN ROAD, INTO SHOPRITE, BACK INTO MAIN ROAD, INTO VICTORIA ROAD, INTO EMPIRE ROAD, INTO VICTORIA ROAD, INTO MAIN ROAD, INTO IMIZAMAYETO, RIGHT INTO MAIN ROAD, LEFT INTO RHODES AVENUE, INTO SOUTHERN CROSS DRIVE, INTO BROMMERSVLEI ROAD, LEFT INTO CONSTANTIA ROAD, LEFT INTO MAIN ROAD, RIGHT INTO STATION ROAD TO WYNBERG RAILWAY STATION AND RETURN ALONG THE SAME ROUTE. 361 WYNBERG - HOUT BAY

FROM TAXI RANK AT WYNBERG RAILWAY STATION WYNBERG, LEFT INTO MAYNARD ROAD, LEFT INTO MAIN ROAD, RIGHT INTO CONSTANTIA ROAD, RIGHT INTO BROMMERSVLEI ROAD, LEFT INTO SOUTHERN CROSS DRIVE, LEFT INTO RHODES AVENUE, INTO MAIN ROAD HOUT BAY, RIGHT INTO DISA RIVER ROAD, LEFT INTO VALLEY ROAD, RIGHT INTO SPAR SHOP, LEFT INTO VICTORIA ROAD, RIGHT INTO KARBONKEL ROAD TO HOUT BAY TAXI RANK HOUT BAY AND RETURN ALONG THE SAME ROUTE.

OP.8382081. (2) QHUSHEKA WILBERFORCE SINGATHA WS ID NO 7204095825080. (3) DISTRICT: SIMONSTAD. POSTAL ADDRESS: 7049 RARABE AVENUE, IMIZAMO YETH, HOUT BAY, 7806 C/O HOUT BAY TAXI ASS. P O BOX 26829, IMIZAMO YEHTO, HOUT BAY, 7806. (4) NEW APPLICATION. (5) 1 X 16 PASSENGERS. (6) THE CONVEYANCE OF TAXI PASSENGERS. (7) AUTHORITY: MINIBUS TAXI SERVICE

O59 WYNBERG VIA VICTORIA HOSPITAL - HOUTBAY

FROM WYNBERG PUBLIC TRANSPORT INTERCHANGE, LEFT INTO MAYNARD, LEFT INTO CHURCH BECAME CARR HILL, LEFT INTO WATERLOO TO VICTORIA HOSPITAL (PICK / DROP OFF ONLY) INTO ALPHEN HILL, RIGHT INTO CONSTANTIA MAIN WHICH BECOME HOUTBAY MAIN, RIGHT INTO PRINCESS INTO HOUTBAY HARBOUR, RIGHT INTO KARBONKEL TO TAXI RANK AND RETURN ALONG THE SAME ROUTE. 26 WYNBERG - HOUT BAY

FROM TAXI RANK AT WYNBERG RAILWAY STATION WYNBERG, LEFT INTO MAYNARD ROAD, LEFT INTO MAIN ROAD, RIGHT INTO CONSTANTIA ROAD, RIGHT INTO BROMMERSVLEI ROAD, LEFT INTO SOUTHERN CROSS DRIVE, LEFT INTO RHODES AVENUE, INTO MAIN ROAD, HOUT BAY, LEFT INTO IMIZAMO YETHU, LEFT INTO MAIN ROAD, RIGHT INTO VICTORIA ROAD, BACK INTO MAIN ROAD, INTO PRINCESS STREET, LEFT INTO NORTHSHORE ROAD INTO HOUT BAY HARBOUR AND RETURN ALONG THE SAME ROUTE. 225 HOUT BAY - WYNBERG

FROM TAXI RANK AT HOUT BAY HARBOUR INTO VICTORIA ROAD, INTO MINI MARKET HOUT BAY, RIGHT INTO VICTORIA ROAD, INTO PRINCESS STREET, INTO MAIN ROAD, INTO SHOPRITE, BACK INTO MAIN ROAD, INTO VICTORIA ROAD, INTO EMPIRE ROAD, INTO VICTORIA ROAD, INTO MAIN ROAD, INTO IMIZAMAYETO, RIGHT INTO MAIN ROAD, LEFT INTO RHODES AVENUE, INTO SOUTHERN CROSS DRIVE, INTO BROMMERSVLEI ROAD, LEFT INTO CONSTANTIA ROAD, LEFT INTO MAIN ROAD, RIGHT INTO STATION ROAD TO WYNBERG RAILWAY STATION AND RETURN ALONG THE SAME ROUTE. 361 WYNBERG - HOUT BAY

FROM TAXI RANK AT WYNBERG RAILWAY STATION WYNBERG, LEFT INTO MAYNARD ROAD, LEFT INTO MAIN ROAD, RIGHT INTO CONSTANTIA ROAD, RIGHT INTO BROMMERSVLEI ROAD, LEFT INTO SOUTHERN CROSS DRIVE, LEFT INTO RHODES AVENUE, INTO MAIN ROAD HOUT BAY, RIGHT INTO DISA RIVER ROAD, LEFT INTO VALLEY ROAD, RIGHT INTO SPAR SHOP, LEFT INTO VICTORIA ROAD, RIGHT INTO KARBONKEL ROAD TO HOUT BAY TAXI RANK HOUT BAY AND RETURN ALONG THE SAME ROUTE.

OP.8382082. (2) DANIELS SELWYN BRADSHAW SB ID NO 6910125203087. (3) DISTRICT: SIMONSTAD. POSTAL ADDRESS: 4 SYLVESTER ROAD, RETREAT, 7945 C/O HOUT BAY TAXI ASS. P O BOX 26829, IMIZAMO YEHTO, HOUT BAY, 7806. (4) NEW APPLICATION. (5) 1 X 16 PASSENGERS. (6) THE CONVEYANCE OF TAXI PASSENGERS. (7) AUTHORITY: MINIBUS TAXI SERVICE

O59 WYNBERG VIA VICTORIA HOSPITAL - HOUTBAY

FROM WYNBERG PUBLIC TRANSPORT INTERCHANGE, LEFT INTO MAYNARD, LEFT INTO CHURCH BECAME CARR HILL, LEFT INTO WATERLOO TO VICTORIA HOSPITAL (PICK / DROP OFF ONLY) INTO ALPHEN HILL, RIGHT INTO CONSTANTIA MAIN WHICH BECOME

HOUTBAY MAIN, RIGHT INTO PRINCESS INTO HOUTBAY HARBOUR, RIGHT INTO KARBONKEL TO TAXI RANK AND RETURN ALONG THE SAME ROUTE. 26 WYNBERG - HOUT BAY

FROM TAXI RANK AT WYNBERG RAILWAY STATION WYNBERG, LEFT INTO MAYNARD ROAD, LEFT INTO MAIN ROAD, RIGHT INTO CONSTANTIA ROAD, RIGHT INTO BROMMERSVLEI ROAD, LEFT INTO SOUTHERN CROSS DRIVE, LEFT INTO RHODES AVENUE, INTO MAIN ROAD, HOUT BAY, LEFT INTO IMIZAMO YETHU, LEFT INTO MAIN ROAD, RIGHT INTO VICTORIA ROAD, BACK INTO MAIN ROAD, INTO PRINCESS STREET, LEFT INTO NORTHSHORE ROAD INTO HOUT BAY HARBOUR AND RETURN ALONG THE SAME ROUTE. 225 HOUT BAY - WYNBERG

FROM TAXI RANK AT HOUT BAY HARBOUR INTO VICTORIA ROAD, INTO MINI MARKET HOUT BAY, RIGHT INTO VICTORIA ROAD, INTO PRINCESS STREET, INTO MAIN ROAD, INTO SHOPRITE, BACK INTO MAIN ROAD, INTO VICTORIA ROAD, INTO EMPIRE ROAD, INTO VICTORIA ROAD, INTO MAIN ROAD, INTO IMIZAMAYETO, RIGHT INTO MAIN ROAD, LEFT INTO RHODES AVENUE, INTO SOUTHERN CROSS DRIVE, INTO BROMMERSVLEI ROAD, LEFT INTO CONSTANTIA ROAD, LEFT INTO MAIN ROAD, RIGHT INTO STATION ROAD TO WYNBERG RAILWAY STATION AND RETURN ALONG THE SAME ROUTE. 361 WYNBERG - HOUT BAY

FROM TAXI RANK AT WYNBERG RAILWAY STATION WYNBERG, LEFT INTO MAYNARD ROAD, LEFT INTO MAIN ROAD, RIGHT INTO CONSTANTIA ROAD, RIGHT INTO BROMMERSVLEI ROAD, LEFT INTO SOUTHERN CROSS DRIVE, LEFT INTO RHODES AVENUE, INTO MAIN ROAD HOUT BAY, RIGHT INTO DISA RIVER ROAD, LEFT INTO VALLEY ROAD, RIGHT INTO SPAR SHOP, LEFT INTO VICTORIA ROAD, RIGHT INTO KARBONKEL ROAD TO HOUT BAY TAXI RANK HOUT BAY AND RETURN ALONG THE SAME ROUTE.

OP.8382083. (2) NDULI MBUYISENI M ID NO 7907035714087. (3) DISTRICT: SIMONSTAD. POSTAL ADDRESS: 135 SONIWE STREET, IMIZAMO YETHU, HOUT BAY, 7806 C/O HOUT BAY TAXI ASS. P O BOX 26829, IMIZAMO YEHTO, HOUT BAY, 7806. (4) NEW APPLICATION. (5) 1 X 16 PASSENGERS. (6) THE CONVEYANCE OF TAXI PASSENGERS. (7) AUTHORITY: MINIBUS TAXI SERVICE

Y13 HOUT BAY (IMIZAMO YETHU) - CLAREMONT

FROM TAXI RANK SITUATED AT IMZAMO YETHU, RIGHT INTO HOUT BAY ROAD (M63), LEFT INTO RHODES DRIVE (M63), WHICH BECOMES CANTERBURY DRIVE, WHICH BECOMES UPPER BISHOPSCOURT ROAD, PROCEED OVER EDINBURGH DRIVE (M3), WHICH BECOMES STRUBEN ROAD, LEFT INTO BOWWOOD ROAD, WHICH BECOMES STANHOPE ROAD. LEFT INTO CLAREMONT BOULEVARD, LEFT INTO STATION ROAD, TO CLAREMONT STATION PUBLIC TRANSPORT INTERCHANGE AND RETURN AS FOLLOWS: FROM CLAREMONT STATION PUBLIC TRANSPORT INTERCHANGE, RIGHT INTO RALPH STREET, RIGHT INTO CLAREMONT BOULEVARD, RIGHT INTO STATION ROAD, LEFT INTO MAIN ROAD (M4), RIGHT INTO BOWWOOD ROAD, RIGHT INTO NEWLANDS ROAD, INTO PARADISE ROAD (M3), LEFT INTO RHODES DRVE (M63), RIGHT INTO HOUT BAY ROAD (M63), LEFT INTO NR MANDELA ROAD, TO IMIZAMO YETHU TAXI RANK SITUATED IN IMIZAMO YETHU, HOUT BAY. "SPECIAL CONDITIONS - A MAXIMUM OF 5 VEHICLES TO TRAVERSE THE ROUTE BETWEEN HOUT BAY (IMIZAMO YETHU) AND CLAREMONT. - NO PASSENGERS TO BE LOADED OR PICKED UP ALONG THE ROUTE ON EITHER THE FORWARD OR RETURN JOURNEY AFTER DEPARTING THE RANKING FACILITIES. - NO DROPPING OFF OF PASSENGERS ALONG THE ROUTE ON THE RETURN JOURNEY OTHER THAN THE SEGMENT OF THE ROUTE WHICH FALLS WITHIN THE HOUT BAY AREA.

OP.8382085. (2) TYHOPOLWANA SIVUYILE ERIC SE ID NO 7601175784089. (3) DISTRICT: SIMONSTAD. POSTAL ADDRESS: 8 FRANCOLIN CLOSE, WESTLAKE, TOKAI, 7945 C/O HOUT BAY TAXI ASS. P O BOX 26829, IMIZAMO YEHTO, HOUT BAY, 7806. (4) NEW APPLICATION. (5) 1 X 16 PASSENGERS. (6) THE CONVEYANCE OF TAXI PASSENGERS. (7) AUTHORITY: MINIBUS TAXI SERVICE

O59 WYNBERG VIA VICTORIA HOSPITAL - HOUTBAY

FROM WYNBERG PUBLIC TRANSPORT INTERCHANGE, LEFT INTO MAYNARD, LEFT INTO CHURCH BECAME CARR HILL, LEFT INTO WATERLOO TO VICTORIA HOSPITAL (PICK / DROP OFF ONLY) INTO ALPHEN HILL, RIGHT INTO CONSTANTIA MAIN WHICH BECOME HOUTBAY MAIN, RIGHT INTO PRINCESS INTO HOUTBAY HARBOUR, RIGHT INTO KARBONKEL TO TAXI RANK AND RETURN ALONG THE SAME ROUTE. 26 WYNBERG - HOUT BAY

FROM TAXI RANK AT WYNBERG RAILWAY STATION WYNBERG, LEFT INTO MAYNARD ROAD, LEFT INTO MAIN ROAD, RIGHT INTO CONSTANTIA ROAD, RIGHT INTO BROMMERSVLEI ROAD, LEFT INTO SOUTHERN CROSS DRIVE, LEFT INTO RHODES AVENUE, INTO MAIN ROAD, HOUT BAY, LEFT INTO IMIZAMO YETHU, LEFT INTO MAIN ROAD, RIGHT INTO VICTORIA ROAD, BACK INTO MAIN ROAD, INTO PRINCESS STREET, LEFT INTO NORTHSHORE ROAD INTO HOUT BAY HARBOUR AND RETURN ALONG THE SAME ROUTE. 225 HOUT BAY - WYNBERG

FROM TAXI RANK AT HOUT BAY HARBOUR INTO VICTORIA ROAD, INTO MINI MARKET HOUT BAY, RIGHT INTO VICTORIA ROAD, INTO PRINCESS STREET, INTO MAIN ROAD, INTO SHOPRITE, BACK INTO MAIN ROAD, INTO VICTORIA ROAD, INTO EMPIRE ROAD, INTO VICTORIA ROAD, INTO MAIN ROAD, INTO IMIZAMAYETO, RIGHT INTO MAIN ROAD, LEFT INTO RHODES AVENUE, INTO SOUTHERN CROSS DRIVE, INTO BROMMERSVLEI ROAD, LEFT INTO CONSTANTIA ROAD, LEFT INTO MAIN ROAD, RIGHT INTO STATION ROAD TO WYNBERG RAILWAY STATION AND RETURN ALONG THE SAME ROUTE. 361 WYNBERG - HOUT BAY

FROM TAXI RANK AT WYNBERG RAILWAY STATION WYNBERG, LEFT INTO MAYNARD ROAD, LEFT INTO MAIN ROAD, RIGHT INTO CONSTANTIA ROAD, RIGHT INTO BROMMERSVLEI ROAD, LEFT INTO SOUTHERN CROSS DRIVE, LEFT INTO RHODES AVENUE, INTO MAIN ROAD HOUT BAY, RIGHT INTO DISA RIVER ROAD, LEFT INTO VALLEY ROAD, RIGHT INTO SPAR SHOP, LEFT INTO VICTORIA ROAD, RIGHT INTO KARBONKEL ROAD TO HOUT BAY TAXI RANK HOUT BAY AND RETURN ALONG THE SAME ROUTE.

OP.8382086. (2) NQILO MZWAMADODA STEVEN SM ID NO 6101075683086. (3) DISTRICT: SIMONSTAD. POSTAL ADDRESS: 1509 GILL CRESCENT, NEW CROSS ROADS, NYANGA EAST, 7750 C/O HOUT BAY TAXI ASS. P O BOX 26829, IMIZAMO YEHTO, HOUT BAY, 7806. (4) NEW APPLICATION. (5) 1 X 16 PASSENGERS. (6) THE CONVEYANCE OF TAXI PASSENGERS. (7) AUTHORITY: MINIBUS TAXI SERVICE

O59 WYNBERG VIA VICTORIA HOSPITAL - HOUTBAY

FROM WYNBERG PUBLIC TRANSPORT INTERCHANGE, LEFT INTO MAYNARD, LEFT INTO CHURCH BECAME CARR HILL, LEFT INTO WATERLOO TO VICTORIA HOSPITAL (PICK / DROP OFF ONLY) INTO ALPHEN HILL, RIGHT INTO CONSTANTIA MAIN WHICH BECOME HOUTBAY MAIN, RIGHT INTO PRINCESS INTO HOUTBAY HARBOUR, RIGHT INTO KARBONKEL TO TAXI RANK AND RETURN ALONG THE SAME ROUTE. 26 WYNBERG - HOUT BAY

FROM TAXI RANK AT WYNBERG RAILWAY STATION WYNBERG, LEFT INTO MAYNARD ROAD, LEFT INTO MAIN ROAD, RIGHT INTO CONSTANTIA ROAD, RIGHT INTO BROMMERSVLEI ROAD, LEFT INTO SOUTHERN CROSS DRIVE, LEFT INTO RHODES AVENUE, INTO MAIN ROAD, HOUT BAY, LEFT INTO IMIZAMO YETHU, LEFT INTO MAIN ROAD, RIGHT INTO VICTORIA ROAD, BACK INTO MAIN ROAD, INTO PRINCESS STREET, LEFT INTO NORTHSHORE ROAD INTO HOUT BAY HARBOUR AND RETURN ALONG THE SAME ROUTE. 225 HOUT BAY - WYNBERG

FROM TAXI RANK AT HOUT BAY HARBOUR INTO VICTORIA ROAD, INTO MINI MARKET HOUT BAY, RIGHT INTO VICTORIA ROAD, INTO PRINCESS STREET, INTO MAIN ROAD, INTO SHOPRITE, BACK INTO MAIN ROAD, INTO VICTORIA ROAD, INTO EMPIRE ROAD, INTO VICTORIA ROAD, INTO MAIN ROAD, INTO IMIZAMAYETO, RIGHT INTO MAIN ROAD, LEFT INTO RHODES AVENUE, INTO SOUTHERN CROSS DRIVE, INTO BROMMERSVLEI ROAD, LEFT INTO CONSTANTIA ROAD, LEFT INTO MAIN ROAD, RIGHT INTO STATION ROAD TO WYNBERG RAILWAY STATION AND RETURN ALONG THE SAME ROUTE. 361 WYNBERG - HOUT BAY -----

FROM TAXI RANK AT WYNBERG RAILWAY STATION WYNBERG, LEFT INTO MAYNARD ROAD, LEFT INTO MAIN ROAD, RIGHT INTO CONSTANTIA ROAD, RIGHT INTO BROMMERSVLEI ROAD, LEFT INTO SOUTHERN CROSS DRIVE, LEFT INTO RHODES AVENUE, INTO MAIN ROAD HOUT BAY, RIGHT INTO DISA RIVER ROAD, LEFT INTO VALLEY ROAD, RIGHT INTO SPAR SHOP, LEFT INTO VICTORIA ROAD, RIGHT INTO KARBONKEL ROAD TO HOUT BAY TAXI RANK HOUT BAY AND RETURN ALONG THE SAME ROUTE.

OP.8382087. (2) NONGEBEZA NTOZAKHE N ID NO 7403095146089. (3) DISTRICT: SIMONSTAD. POSTAL ADDRESS: H 41 GONIWE STREET, MANDELA PARK, HOUT BAY, 7806 C/O HOUT BAY TAXI ASS. P O BOX 26829, IMIZAMO YEHTO, HOUT BAY, 7806. (4) NEW APPLICATION. (5) 1 X 16 PASSENGERS. (6) THE CONVEYANCE OF TAXI PASSENGERS. (7) AUTHORITY: MINIBUS TAXI SERVICE

Y13 HOUT BAY (IMIZAMO YETHU) - CLAREMONT

FROM TAXI RANK SITUATED AT IMZAMO YETHU, RIGHT INTO HOUT BAY ROAD (M63), LEFT INTO RHODES DRIVE (M63), WHICH BECOMES CANTERBURY DRIVE, WHICH BECOMES UPPER BISHOPSCOURT ROAD, PROCEED OVER EDINBURGH DRIVE (M3), WHICH BECOMES STRUBEN ROAD, LEFT INTO BOWWOOD ROAD, WHICH BECOMES STANHOPE ROAD, LEFT INTO CLAREMONT BOULEVARD, LEFT INTO STATION ROAD, TO CLAREMONT STATION PUBLIC TRANSPORT INTERCHANGE AND RETURN AS FOLLOWS: FROM CLAREMONT STATION PUBLIC TRANSPORT INTERCHANGE, RIGHT INTO RALPH STREET, RIGHT INTO CLAREMONT BOULEVARD, RIGHT INTO STATION ROAD, LEFT INTO MAIN ROAD (M4), RIGHT INTO BOWWOOD ROAD, RIGHT INTO NEWLANDS ROAD, INTO PARADISE ROAD (M3), LEFT INTO RHODES DRVE (M63), RIGHT INTO HOUT BAY ROAD (M63), LEFT INTO NR MANDELA ROAD, TO IMIZAMO YETHU TAXI RANK SITUATED IN IMIZAMO YETHU, HOUT BAY. "SPECIAL CONDITIONS - A MAXIMUM OF 5 VEHICLES TO TRAVERSE THE ROUTE BETWEEN HOUT BAY (IMIZAMO YETHU) AND CLAREMONT. - NO PASSENGERS TO BE LOADED OR PICKED UP ALONG THE ROUTE ON EITHER THE FORWARD OR RETURN JOURNEY AFTER DEPARTING THE RANKING FACILITIES. - NO DROPPING OFF OF PASSENGERS ALONG THE ROUTE ON THE RETURN JOURNEY OTHER THAN THE SEGMENT OF THE ROUTE WHICH FALLS WITHIN THE HOUT BAY AREA.

OP.8382088. (2) HLONGWANE NDUNA WILTON NW ID NO 6408195473086. (3) DISTRICT: SIMONSTAD. POSTAL ADDRESS: 7485 NDONDO AVENUE, IMIZAMO YETHO, HOUT BAY, 7806 C/O HOUT BAY TAXI ASS. P O BOX 26829, IMIZAMO YEHTO, HOUT BAY, 7806. (4) NEW APPLICATION. (5) 1 X 16 PASSENGERS. (6) THE CONVEYANCE OF TAXI PASSENGERS. (7) AUTHORITY: MINIBUS TAXI SERVICE

O59 WYNBERG VIA VICTORIA HOSPITAL - HOUTBAY

FROM WYNBERG PUBLIC TRANSPORT INTERCHANGE, LEFT INTO MAYNARD, LEFT INTO CHURCH BECAME CARR HILL, LEFT INTO WATERLOO TO VICTORIA HOSPITAL (PICK / DROP OFF ONLY) INTO ALPHEN HILL, RIGHT INTO CONSTANTIA MAIN WHICH BECOME HOUTBAY MAIN, RIGHT INTO PRINCESS INTO HOUTBAY HARBOUR, RIGHT INTO KARBONKEL TO TAXI RANK AND RETURN ALONG THE SAME ROUTE. 26 WYNBERG - HOUT BAY

FROM TAXI RANK AT WYNBERG RAILWAY STATION WYNBERG, LEFT INTO MAYNARD ROAD, LEFT INTO MAIN ROAD, RIGHT INTO CONSTANTIA ROAD, RIGHT INTO BROMMERSVLEI ROAD, LEFT INTO SOUTHERN CROSS DRIVE, LEFT INTO RHODES AVENUE, INTO MAIN ROAD, HOUT BAY, LEFT INTO IMIZAMO YETHU, LEFT INTO MAIN ROAD, RIGHT INTO VICTORIA ROAD, BACK INTO MAIN ROAD, INTO PRINCESS STREET, LEFT INTO NORTHSHORE ROAD INTO HOUT BAY HARBOUR AND RETURN ALONG THE SAME ROUTE. 225 HOUT BAY - WYNBERG

FROM TAXI RANK AT HOUT BAY HARBOUR INTO VICTORIA ROAD, INTO MINI MARKET HOUT BAY, RIGHT INTO VICTORIA ROAD, INTO PRINCESS STREET, INTO MAIN ROAD, INTO SHOPRITE, BACK INTO MAIN ROAD, INTO VICTORIA ROAD, INTO EMPIRE ROAD, INTO VICTORIA ROAD, INTO MAIN ROAD, INTO IMIZAMAYETO, RIGHT INTO MAIN ROAD, LEFT INTO RHODES AVENUE, INTO SOUTHERN CROSS DRIVE, INTO BROMMERSVLEI ROAD, LEFT INTO CONSTANTIA ROAD, LEFT INTO MAIN ROAD, RIGHT INTO STATION ROAD TO WYNBERG RAILWAY STATION AND RETURN ALONG THE SAME ROUTE. 361 WYNBERG - HOUT BAY

FROM TAXI RANK AT WYNBERG RAILWAY STATION WYNBERG, LEFT INTO MAYNARD ROAD, LEFT INTO MAIN ROAD, RIGHT INTO CONSTANTIA ROAD, RIGHT INTO BROMMERSVLEI ROAD, LEFT INTO SOUTHERN CROSS DRIVE, LEFT INTO RHODES AVENUE, INTO MAIN ROAD HOUT BAY, RIGHT INTO DISA RIVER ROAD, LEFT INTO VALLEY ROAD, RIGHT INTO SPAR SHOP, LEFT INTO VICTORIA ROAD, RIGHT INTO KARBONKEL ROAD TO HOUT BAY TAXI RANK HOUT BAY AND RETURN ALONG THE SAME ROUTE.

OP.8382089. (2) HLOPHE BONGANI JACOB BJ ID NO 6302045331083. (3) DISTRICT: SIMONSTAD. POSTAL ADDRESS: 7323 NAIDOO AVENUE, IMIZAMO YETHU, HOUT BAY, 7806 C/O HOUT BAY TAXI ASS. P O BOX 26829, IMIZAMO YEHTO, HOUT BAY, 7806. (4) NEW APPLICATION. (5) 1 X 16 PASSENGERS. (6) THE CONVEYANCE OF TAXI PASSENGERS. (7) AUTHORITY: MINIBUS TAXI SERVICE

O59 WYNBERG VIA VICTORIA HOSPITAL - HOUTBAY

FROM WYNBERG PUBLIC TRANSPORT INTERCHANGE, LEFT INTO MAYNARD, LEFT INTO CHURCH BECAME CARR HILL, LEFT INTO WATERLOO TO VICTORIA HOSPITAL (PICK / DROP OFF ONLY) INTO ALPHEN HILL, RIGHT INTO CONSTANTIA MAIN WHICH BECOME HOUTBAY MAIN, RIGHT INTO PRINCESS INTO HOUTBAY HARBOUR, RIGHT INTO KARBONKEL TO TAXI RANK AND RETURN ALONG THE SAME ROUTE. 26 WYNBERG - HOUT BAY

FROM TAXI RANK AT WYNBERG RAILWAY STATION WYNBERG, LEFT INTO MAYNARD ROAD, LEFT INTO MAIN ROAD, RIGHT INTO CONSTANTIA ROAD, RIGHT INTO BROMMERSVLEI ROAD, LEFT INTO SOUTHERN CROSS DRIVE, LEFT INTO RHODES AVENUE, INTO MAIN ROAD, HOUT BAY, LEFT INTO IMIZAMO YETHU, LEFT INTO MAIN ROAD, RIGHT INTO VICTORIA ROAD, BACK INTO MAIN ROAD, INTO PRINCESS STREET, LEFT INTO NORTHSHORE ROAD INTO HOUT BAY HARBOUR AND RETURN ALONG THE SAME ROUTE. 225 HOUT BAY - WYNBERG

FROM TAXI RANK AT HOUT BAY HARBOUR INTO VICTORIA ROAD, INTO MINI MARKET HOUT BAY, RIGHT INTO VICTORIA ROAD, INTO PRINCESS STREET, INTO MAIN ROAD, INTO SHOPRITE, BACK INTO MAIN ROAD, INTO VICTORIA ROAD, INTO EMPIRE ROAD, INTO VICTORIA ROAD, INTO MAIN ROAD, INTO IMIZAMAYETO, RIGHT INTO MAIN ROAD, LEFT INTO RHODES AVENUE, INTO SOUTHERN CROSS DRIVE, INTO BROMMERSVLEI ROAD, LEFT INTO CONSTANTIA ROAD, LEFT INTO MAIN ROAD, RIGHT INTO STATION ROAD TO WYNBERG RAILWAY STATION AND RETURN ALONG THE SAME ROUTE. 361 WYNBERG - HOUT BAY

FROM TAXI RANK AT WYNBERG RAILWAY STATION WYNBERG, LEFT INTO MAYNARD ROAD, LEFT INTO MAIN ROAD, RIGHT INTO CONSTANTIA ROAD, RIGHT INTO BROMMERSVLEI ROAD, LEFT INTO SOUTHERN CROSS DRIVE, LEFT INTO RHODES AVENUE, INTO MAIN ROAD HOUT BAY, RIGHT INTO DISA RIVER ROAD, LEFT INTO VALLEY ROAD, RIGHT INTO SPAR SHOP, LEFT INTO VICTORIA ROAD, RIGHT INTO KARBONKEL ROAD TO HOUT BAY TAXI RANK HOUT BAY AND RETURN ALONG THE SAME ROUTE.

OP.8382090. (2) NDUDE LUZUKO GLORIMAN LG ID NO 6609015715081. (3) DISTRICT: SIMONSTAD. POSTAL ADDRESS: NO 23 TOPCO HOUSES, OLD CROSS ROAD, NYANGA EAST, 7755 C/O HOUT BAY TAXI ASS. P O BOX 26829, IMIZAMO YEHTO, HOUT BAY, 7806. (4) NEW APPLICATION. (5) 1 X 16 PASSENGERS. (6) THE CONVEYANCE OF TAXI PASSENGERS. (7) AUTHORITY: MINIBUS TAXI SERVICE

Y13 HOUT BAY (IMIZAMO YETHU) - CLAREMONT

FROM TAXI RANK SITUATED AT IMZAMO YETHU, RIGHT INTO HOUT BAY ROAD (M63), LEFT INTO RHODES DRIVE (M63), WHICH BECOMES CANTERBURY DRIVE, WHICH BECOMES UPPER BISHOPSCOURT ROAD, PROCEED OVER EDINBURGH DRIVE (M3), WHICH BECOMES STRUBEN ROAD, LEFT INTO BOWWOOD ROAD, WHICH BECOMES STANHOPE ROAD, LEFT INTO CLAREMONT BOULEVARD, LEFT INTO STATION ROAD, TO CLAREMONT STATION PUBLIC TRANSPORT INTERCHANGE AND RETURN AS FOLLOWS: FROM CLAREMONT STATION PUBLIC TRANSPORT INTERCHANGE, RIGHT INTO RALPH STREET, RIGHT INTO CLAREMONT BOULEVARD, RIGHT INTO STATION ROAD, LEFT INTO MAIN ROAD (M4), RIGHT INTO BOWWOOD ROAD, RIGHT INTO NEWLANDS ROAD,INTO PARADISE ROAD (M3), LEFT INTO RHODES DRVE (M63), RIGHT INTO HOUT BAY ROAD (M63), LEFT INTO NR MANDELA ROAD, TO IMIZAMO YETHU TAXI RANK SITUATED IN IMIZAMO YETHU, HOUT BAY. "SPECIAL CONDITIONS - A MAXIMUM OF 5 VEHICLES TO TRAVERSE THE ROUTE BETWEEN HOUT BAY (IMIZAMO YETHU) AND CLAREMONT. - NO PASSENGERS TO BE LOADED OR PICKED UP ALONG THE ROUTE ON EITHER THE FORWARD OR RETURN JOURNEY AFTER DEPARTING THE RANKING FACILITIES. - NO DROPPING OFF OF PASSENGERS ALONG THE ROUTE ON THE RETURN JOURNEY OTHER THAN THE SEGMENT OF THE ROUTE WHICH FALLS WITHIN THE HOUT BAY AREA.

OP.8382091. (2) FILLIPPUS HIYOLWA H ID NO 6607125822086. (3) DISTRICT: SIMONSTAD. POSTAL ADDRESS: P O BOX 26689, HOUT BSY, HOUT BAY, 7872 C/O HOUT BAY TAXI ASS. P O BOX 26829, IMIZAMO YEHTO, HOUT BAY, 7806. (4) NEW APPLICATION. (5) 1 X 16 PASSENGERS. (6) THE CONVEYANCE OF TAXI PASSENGERS. (7) AUTHORITY: MINIBUS TAXI SERVICE

O59 WYNBERG VIA VICTORIA HOSPITAL - HOUTBAY

FROM WYNBERG PUBLIC TRANSPORT INTERCHANGE, LEFT INTO MAYNARD, LEFT INTO CHURCH BECAME CARR HILL, LEFT INTO WATERLOO TO VICTORIA HOSPITAL (PICK / DROP OFF ONLY) INTO ALPHEN HILL, RIGHT INTO CONSTANTIA MAIN WHICH BECOME HOUTBAY MAIN, RIGHT INTO PRINCESS INTO HOUTBAY HARBOUR, RIGHT INTO KARBONKEL TO TAXI RANK AND RETURN ALONG THE SAME ROUTE. 26 WYNBERG - HOUT BAY

FROM TAXI RANK AT WYNBERG RAILWAY STATION WYNBERG, LEFT INTO MAYNARD ROAD, LEFT INTO MAIN ROAD, RIGHT INTO CONSTANTIA ROAD, RIGHT INTO BROMMERSVLEI ROAD, LEFT INTO SOUTHERN CROSS DRIVE, LEFT INTO RHODES AVENUE, INTO MAIN ROAD, HOUT BAY, LEFT INTO IMIZAMO YETHU, LEFT INTO MAIN ROAD, RIGHT INTO VICTORIA ROAD, BACK INTO MAIN ROAD, INTO PRINCESS STREET, LEFT INTO NORTHSHORE ROAD INTO HOUT BAY HARBOUR AND RETURN ALONG THE SAME ROUTE. 225 HOUT BAY - WYNBERG

FROM TAXI RANK AT HOUT BAY HARBOUR INTO VICTORIA ROAD, INTO MINI MARKET HOUT BAY, RIGHT INTO VICTORIA ROAD, INTO PRINCESS STREET, INTO MAIN ROAD, INTO SHOPRITE, BACK INTO MAIN ROAD, INTO VICTORIA ROAD, INTO EMPIRE ROAD, INTO VICTORIA ROAD, INTO MAIN ROAD, INTO IMIZAMAYETO, RIGHT INTO MAIN ROAD, LEFT INTO RHODES AVENUE, INTO SOUTHERN CROSS DRIVE, INTO BROMMERSVLEI ROAD, LEFT INTO CONSTANTIA ROAD, LEFT INTO MAIN ROAD, RIGHT INTO STATION ROAD TO WYNBERG RAILWAY STATION AND RETURN ALONG THE SAME ROUTE. 361 WYNBERG - HOUT BAY

FROM TAXI RANK AT WYNBERG RAILWAY STATION WYNBERG, LEFT INTO MAYNARD ROAD, LEFT INTO MAIN ROAD, RIGHT INTO CONSTANTIA ROAD, RIGHT INTO BROMMERSVLEI ROAD, LEFT INTO SOUTHERN CROSS DRIVE, LEFT INTO RHODES AVENUE, INTO MAIN ROAD HOUT BAY, RIGHT INTO DISA RIVER ROAD, LEFT INTO VALLEY ROAD, RIGHT INTO SPAR SHOP, LEFT INTO VICTORIA ROAD, RIGHT INTO KARBONKEL ROAD TO HOUT BAY TAXI RANK HOUT BAY AND RETURN ALONG THE SAME ROUTE.

OP.8382092. (2) GIYO NDZUZO N ID NO 8605045826086. (3) DISTRICT: SIMONSTAD. POSTAL ADDRESS: X394 GONIWE STREET, IMIZAMO YETHU, HOUT BAY, 7806 C/O HOUT BAY TAXI ASS. P O BOX 26829, IMIZAMO YEHTO, HOUT BAY, 7806. (4) NEW APPLICATION. (5) 1 X 16 PASSENGERS. (6) THE CONVEYANCE OF TAXI PASSENGERS. (7) AUTHORITY: MINIBUS TAXI SERVICE

Y13 HOUT BAY (IMIZAMO YETHU) - CLAREMONT

FROM TAXI RANK SITUATED AT IMZAMO YETHU, RIGHT INTO HOUT BAY ROAD (M63),

LEFT INTO RHODES DRIVE (M63), WHICH BECOMES CANTERBURY DRIVE, WHICH BECOMES UPPER BISHOPSCOURT ROAD, PROCEED OVER EDINBURGH DRIVE (M3), WHICH BECOMES STRUBEN ROAD, LEFT INTO BOWWOOD ROAD, WHICH BECOMES STANHOPE ROAD. LEFT INTO CLAREMONT BOULEVARD, LEFT INTO STATION ROAD, TO CLAREMONT STATION PUBLIC TRANSPORT INTERCHANGE AND RETURN AS FOLLOWS: FROM CLAREMONT STATION PUBLIC TRANSPORT INTERCHANGE, RIGHT INTO RALPH STREET, RIGHT INTO CLAREMONT BOULEVARD, RIGHT INTO STATION ROAD, LEFT INTO MAIN ROAD (M4), RIGHT INTO BOWWOOD ROAD, RIGHT INTO NEWLANDS ROAD, INTO PARADISE ROAD (M3), LEFT INTO RHODES DRVE (M63), RIGHT INTO HOUT BAY ROAD (M63), LEFT INTO NR MANDELA ROAD, TO IMIZAMO YETHU TAXI RANK SITUATED IN IMIZAMO YETHU, HOUT BAY. "SPECIAL CONDITIONS - A MAXIMUM OF 5 VEHICLES TO TRAVERSE THE ROUTE BETWEEN HOUT BAY (IMIZAMO YETHU) AND CLAREMONT. - NO PASSENGERS TO BE LOADED OR PICKED UP ALONG THE ROUTE ON EITHER THE FORWARD OR RETURN JOURNEY AFTER DEPARTING THE RANKING FACILITIES. - NO DROPPING OFF OF PASSENGERS ALONG THE ROUTE ON THE RETURN JOURNEY OTHER THAN THE SEGMENT OF THE ROUTE WHICH FALLS WITHIN THE HOUT BAY AREA.

OP.8382093. (2) CELE NELSON MLULEKI NM ID NO 6211155763086. (3) DISTRICT: SIMONSTAD. POSTAL ADDRESS: E 561 GILI STREET, KHAYELITSHA, 7784 C/O HOUT BAY TAXI ASS. P O BOX 26829, IMIZAMO YEHTO, HOUT BAY, 7806. (4) NEW APPLICATION. (5) 1 X 16 PASSENGERS. (6) THE CONVEYANCE OF TAXI PASSENGERS. (7) AUTHORITY: MINIBUS TAXI SERVICE

O59 WYNBERG VIA VICTORIA HOSPITAL - HOUTBAY

FROM WYNBERG PUBLIC TRANSPORT INTERCHANGE, LEFT INTO MAYNARD, LEFT INTO CHURCH BECAME CARR HILL, LEFT INTO WATERLOO TO VICTORIA HOSPITAL (PICK / DROP OFF ONLY) INTO ALPHEN HILL, RIGHT INTO CONSTANTIA MAIN WHICH BECOME HOUTBAY MAIN, RIGHT INTO PRINCESS INTO HOUTBAY HARBOUR, RIGHT INTO KARBONKEL TO TAXI RANK AND RETURN ALONG THE SAME ROUTE. 26 WYNBERG - HOUT BAY

FROM TAXI RANK AT WYNBERG RAILWAY STATION WYNBERG, LEFT INTO MAYNARD ROAD, LEFT INTO MAIN ROAD, RIGHT INTO CONSTANTIA ROAD, RIGHT INTO BROMMERSVLEI ROAD, LEFT INTO SOUTHERN CROSS DRIVE, LEFT INTO RHODES AVENUE, INTO MAIN ROAD, HOUT BAY, LEFT INTO IMIZAMO YETHU, LEFT INTO MAIN ROAD, RIGHT INTO VICTORIA ROAD, BACK INTO MAIN ROAD, INTO PRINCESS STREET, LEFT INTO NORTHSHORE ROAD INTO HOUT BAY HARBOUR AND RETURN ALONG THE SAME ROUTE. 225 HOUT BAY - WYNBERG

FROM TAXI RANK AT HOUT BAY HARBOUR INTO VICTORIA ROAD, INTO MINI MARKET HOUT BAY, RIGHT INTO VICTORIA ROAD, INTO PRINCESS STREET, INTO MAIN ROAD, INTO SHOPRITE, BACK INTO MAIN ROAD, INTO VICTORIA ROAD, INTO EMPIRE ROAD, INTO VICTORIA ROAD, INTO MAIN ROAD, INTO IMIZAMAYETO, RIGHT INTO MAIN ROAD, LEFT INTO RHODES AVENUE, INTO SOUTHERN CROSS DRIVE, INTO BROMMERSVLEI ROAD, LEFT INTO CONSTANTIA ROAD, LEFT INTO MAIN ROAD, RIGHT INTO STATION ROAD TO WYNBERG RAILWAY STATION AND RETURN ALONG THE SAME ROUTE. 361 WYNBERG - HOUT BAY

FROM TAXI RANK AT WYNBERG RAILWAY STATION WYNBERG, LEFT INTO MAYNARD ROAD, LEFT INTO MAIN ROAD, RIGHT INTO CONSTANTIA ROAD, RIGHT INTO BROMMERSVLEI ROAD, LEFT INTO SOUTHERN CROSS DRIVE, LEFT INTO RHODES AVENUE, INTO MAIN ROAD HOUT BAY, RIGHT INTO DISA RIVER ROAD, LEFT INTO VALLEY ROAD, RIGHT INTO SPAR SHOP, LEFT INTO VICTORIA ROAD, RIGHT INTO KARBONKEL ROAD TO HOUT BAY TAXI RANK HOUT BAY AND RETURN ALONG THE SAME ROUTE.

OP.8382117. (2) FAGMEDA MORRIS F ID NO 7905070267086. (3) DISTRICT: CAPE TOWN. POSTAL ADDRESS: 44 HARDEPPER STREET, BONTEHEUWEL, BONTEHEUWEL, 7764. (4) NEW APPLICATION. (5) 1 X 16 PASSENGERS. (6) THE CONVEYANCE OF OTHER. (7) AUTHORITY: CHARTER SERVICE FROM PICK UP POINTS WITHIN A RADIUS OF 35 KILOMETRES FROM PLACE OF BUSINESS WHICH IS SITUATED AT 155 SURRAN ROAD NEWFIELDS TO POINTS WITHIN THE WESTERN CAPE AND RETURN. SCHOLAR SERVICE THE CONVEYANCE OF LEARNERS FROM THEIR RESIDENCES WHICH IS SITUATED IN BONTEHEUWEL TO THEIR RESPECTIVE SCHOOLS NAMELY MODDERDAM SENIOR AND ACARDIA PRIMARY SCHOOL AND RETURN ALONG THE SAME ROUTE. TIME TABLE MORNING 06H30 - 07H55 AFTERNOON 12H00 - 16H00 OP.8382128. (2) TYEYA MHLANGABEZI T ID NO 8302075664088. (3) DISTRICT: WYNBERG. POSTAL ADDRESS: NO 1250 MADOLO STREET, CROSSROAD, NYANGA, 7750 C/O THEMBEKA GLORIA NKOPO ZONE 21 - 8, LANGA, 7455. (4) NEW APPLICATION. (5) 1 X 15 PASSENGERS. (6) THE CONVEYANCE OF OTHER. (7) AUTHORITY: STAFF SERVICE THE CONVEYANCE OF STAFF FROM THEIR RESIDENCES WHICH IS SITUATED LANGA. NYANGA, GOODWOOD, PARKLANDS, GUGULETHU, KHAYELITSHA TO THEIR RESPECTIVE PLACE OF EMPLOYMENT NAMELY LOVE BREAD COFFEE WATERFRONT AND RETURN ALONG THE SAME ROUTE. TIME TABLE MORNING 06H00 - 08H00 AFTRENOON 12H00 - 16H00 OP.8382133. (2) ALAM JULIA J J ID NO 6605170165088. (3) DISTRICT: HERMANUS. POSTAL ADDRESS: NO.88, ZWELIHLE LOCATION, HERMANUS, 7200. (4) NEW APPLICATION. (5) 1 X 15 PASSENGERS. (6) THE CONVEYANCE OF TAXI PASSENGERS. (7) AUTHORITY: **Y53 HERMANUS - VERMONT** FROM ZWELIHLE TAXI RANK LEFT TO STOP THEN OVER THE STOP STRAIGHT INTO JIKALEZA STREET LEFT INTO SISULU STREET THEN RIGHT INTO MANDELA STREET TOWARDS STOP. AT THE STOP TURN LEFT INTO MBEKI STREET AT THE STOP TURN RIGHT INTO SCHULPHOEKWEG AT THE ROBOT TURN LEFT INTO R43 THEN AT KIDBROOKE ROBOTS TURN LEFT ON HOOFWEG STRAIGHT UNTIL STOP THEN TURN LEFT VERMONT AVENUE UNTIL CIRCLE THEN TURN RIGHT INTO DUIKER STREET KEEP STRAIGHT THEN RIGHT INTO GLASOLIEN STREET KEEP STRAIGHT THEN RIGHT INTO SEPIA STREET. KEEP STRAIGHT THEN RIGHT INTO AMBER AVENUE KEEP STRAIGHT THEN LEFT INTO KEERBOOM STREET THEN RIGHT INTO LYNX AVENUE TO STOP THEN TURN LEFT INTO R43 TOWARDS ZWELIHLE. Y54 HERMANUS - SANDBAAI MALL FROM ZWELIHLE TAXI RANK TO STOP THEN OVER THE STOP STRAIGHT INTO JIKALEZA STREET, LEFT INTO SISULU STREET, KEEP STRAIGHT TO STOP THEN RIGHT INTO SCHULPHOEKWEG UNTIL STOP THEN LEFT INTO BERGSIGWEG TILL AT THE MALL AND RETURN ALONG THE SAME ROUTE. **Y55 HERMANUS - KLEINMOND** FROM MALL TO STOP TURN RIGHT ONTO BERGSIGWEG THEN AT THE CIRCLE TURN RIGHT ONTO SANDBAAI HOOFWEG TOWARDS ROBOT. AT THE ROBOT TURN LEFT ONTO R43 TOWARDS BOTRIVIER THEN TURN LEFT ON R44 TOWARDS KLEINMOND TILL AT KLEINMOND TAXI RANK AND RETURN ALONG THE SAME ROUTE. W53 HERMANUS - ELLIOTDSALE FROM HERMANUS TAXI RANK TO STANFORD, LEFT ON R326 TOWARDS N2 TURN RIGHT

FROM HERMANUS TAXI RANK TO STANFORD, LEFT ON R326 TOWARDS N2 TURN RIGHT ONTO N2 TOWARDS GEORGE AND PORT ELIZABETH TURN RIGHT IN BUFFALO ROAD TURN LEFT ONTO GREY STREET CONTINUE TO MAITLAND ROAD. R63 TURN LEFT ONTO N2 AND TURN RIGHT INTO ELLIOTSDALE TAXI RANK AND RETURN ON THE SAME ROUTE.

M16 HERMANUS - MQANDULI

FROM HERMANUS TAXI RANK LEFT TO SPENCE STREET ONTO MAIN ROAD RIGHT ONTO R43 PROCEED TO N2 LEFT TO R43 PROCEED TO WORCESTER RIGHT ONTO N1, BEAUFORT WEST RIGHT ONTO R61, ABERDEEN TURN LEFT ONTO R57 PROCEES TO GRAAF REINET RIGHT RO CRADOCK PROCEED ONTO R61 TARKASTAD PROCEED TO QUEENSTOWN PROCEED TO R61 PROCEED TO MQANDULI TAXI RANK AND RETURN ALONG THE SAME ROUTE.

OP.8382139. (2) NGCOBO URSULA N ID NO 6602010654082. (3) DISTRICT: WYNBERG. POSTAL ADDRESS: ZONE 21 NO26, LANGA, CAPE TOWN, 7455 C/O THEMBEKA GLORIA NKOPO ZONE 21 - 8, LANGA, 7455. (4) NEW APPLICATION. (5) 1 X 16 PASSENGERS. (6) THE CONVEYANCE OF OTHER. (7) AUTHORITY: SCHOLAR SERVICE

THE CONVEYANCE OF LEARNERS FROM THEIR RESIDENCES WHICH IS SITUATED IN LANGA TO THEIR RESPECTIVE SCHOOL NAMELY GROOTE SCHUUR HIGH SCHOOL AND RETURN. TIME TABLE

MORNING 06H00 - 08H00 AFTERNOON 12H00 - 16H00

OP.8382143. (2) SHENXANI BULELANI WILLIAM BW ID NO 7303105576087. (3) DISTRICT: WYNBERG. POSTAL ADDRESS: 34980 CULA STREET, HARARE, KHAYELITSHA, 7784. (4) NEW APPLICATION. (5) 1 X 16 PASSENGERS. (6) THE CONVEYANCE OF TAXI PASSENGERS. (7) AUTHORITY: 611 KHAYELITSHA - SOMERSET WEST

FROM THE TAXI RANK IN KHAYELITSHA, LEFT INTO BADEN POWELL DRIVE, ALONG BADEN POWELL DRIVE, RIGHT ONTO N2, ALONG N2, LEFT INTO VICTORIA ROAD SOMERSET WEST, RIGHT INTO ANDRIES PRETORUIS STREET TO TAXI RANK AT OK BAZAARS IN SOMERSET WEST AND RETURN ALONG THE SAME ROUTE SUBJECT TO THE FOLLOWING CONDITIONS: NO PASSENGERS ARE LOADED AT SOMERSET WEST AND THAT NO RANKING TAKES PLACE IN SOMERSET WEST. D98 KHAYELITSHA - GRABOUW

FROM TAXI RANK IN SITE C KHAYELITSHA, INTO HOZA STREET, LEFT INTO LANSDOWNE ROAD EXT, LEFT INTO BADEN POWELL DRIVE, RIGHT ONTO N2, ALONG N2, LEFT INTO OU KAAPSE ROAD GRABOUW, INTO MAIN ROAD TO TAXI RANK AT THE PLAIN GRABOUW AND RETURN ALONG THE SAME ROUTE SUBJECT TO THE CONDITION THAT NO PASSENGERS ARE PICKED UP AFTER LEAVING KHAYELITSHA ON THE FORWARD JOURNEY AND ON THE RETURN JOURNEY NO PASSENGERS ARE DROPPED OFF BEFORE REACHING KHAYELITSHA.

OP.8382146. (2) BADUZA WELLINGTON VELILE WV ID NO 7609095950086. (3) DISTRICT: WYNBERG. POSTAL ADDRESS: F 2993 HLATI STREET, NEWLANDS HOSTEL, NYANGA EAST, 7750 C/O CATA EYONA CORNER NY1 AND NY 135, GUGULETHU, 7785. (4) ADDITIONAL AUTHORITY, PERMIT NO. 1883457/0 FROM BADUZA WELLINGTON VELILE WV (15 X PASSENGERS, DISTRICT: WYNBERG). (5) 1 X 15 PASSENGERS. (6) THE CONVEYANCE OF TAXI PASSENGERS. (7) AUTHORITY:

Permit No. 1883457/0 ADDITIONAL AUTHORITY

U75 GUGULETHU - QUEENSTOWN

FROM GUGULETHU EYONA PUBLIC INTERCHANGE, RIGHT INTO STEVE BIKO STREET, LEFT INTO KLIPFONTEIN ROAD, RIGHT INTO DUINEFONTEIN ROAD, RIGHT ONTO N2 ALONG N2, LEFT ONTO R300 PROCEED STRAIGHT ALONG THE R300, RIGHT ONTO N1, ALONG N1 TO BEAUFORT WEST, RIGHT ONTO R61 ALONG R61 TO ABERDEEN, LEFT ONTO R57 TO GRAAFF - REINET RIGHT TO QUEENSTOWN, RIGHT ONTO R61 TO QUEENSTOWN RIGHT INTO ROBINSON STREET, RIGHT INTO CALDEWOOD STREET TO TAXI RANK IN CALDERWOOD STREET, QUEENSTOWN AND RETURN ALONG THE SAME ROUTE. U76 GUGULETHU - TSOLO

FROM GUGULETHU EYONA PUBLIC INTERCHANGE, RIGHT INTO STEVE BIKO STREET, LEFT INTO KLIPFONTEIN ROAD, RIGHT INTO DUINEFONTEIN ROAD, RIGHT ONTO N2 ALONG N2 LEFT ONTO R300 PROCEED STRAIGHT ALONG THE R300 RIGHT ONTO N1 ALONG N1 TO BEAUFORT WEST RIGHT ONTO R61, LEFT ONTO N9 TO GRAAFF - REINET ALONG N9 TO MIDDELBURG RIGHT AT R56 TO STEYNSBURG ALONG R56 TO INDWE VIA MACLEAR ALONG R56 TO TSOLO AND RETURN ALONG THE SAME ROUTE. U77 GUGULETHU - TSOLO

FROM GUGULETHU EYONA PUBLIC INTERCHANGE, RIGHT INTO STEVE BIKO STREET, LEFT INTO KLIPFONTEIN ROAD, RIGHT INTO DUINEFONTEIN ROAD, RIGHT ONTO N2 ALONG N2 LEFT ONTO R300 PROCEED STRAIGHT ALONG THE R300 RIGHT ONTO N1 ALONG N1 TO BEAUFORT WEST RIGHT ONTO R61, LEFT ONTO N9 TO GRAAFF - REINET ALONG N9 TO MIDDELBURG LEFT ONTO R56 TO STEYNBURG INTO MOLTENO, INTO DODRECHT INTO INDWE INTO UGIE INTO MACLEAR TO TSOLO AND RETURN ALONG THE SAME ROUTE. U78 GUGULETHU - MOUNT FLETCHER

FROM GUGULETHU EYONA PUBLIC INTERCHANGE, RIGHT INTO STEVE BIKO STREET, LEFT INTO KLIPFONTEIN ROAD, RIGHT INTO DUINEFONTEIN ROAD, RIGHT ONTO N2 ALONG N2 LEFT ONTO R300 PROCEED STRAIGHT ALONG THE R300 RIGHT ONTO N1 ALONG N1 TO BEAUFORT WEST RIGHT ONTO R61, LEFT ONTO N9 TO GRAAFF - REINET, RIGHT INTO N10 TO CRADOCK, LEFT ONTO R61 TO TARKASTAD, RIGHT ONTO N6 TO QUEENSTOWN, RIGHT INTO ROBINSON STREET, RIGHT INTO CALDERWOOD STREET, INTO LADY FRERE INTO CALA RIGHT INTO R56 TO ELLIOT INTO MACLEAR, LEFT TO MOUNT FLETCHER AND RETURN ALONG THE SAME ROUTE.

U79 GUGULETHU - KING WILLIAMS TOWN

FROM GUGULETHU EYONA PUBLIC INTERCHANGE, RIGHT INTO STEVE BIKO STREET, LEFT INTO KLIPFONTEIN ROAD, RIGHT INTO DUINEFONTEIN ROAD, RIGHT ONTO N2 ALONG N2 TO KING WILLIAMS TOWN AND RETURN ALONG THE SAME ROUTE. U80 GUGULETHU - LUSIKISIKI

FROM GUGULETHU EYONA PUBLIC INTERCHANGE, RIGHT INTO STEVE BIKO STREET, LEFT INTO KLIPFONTEIN ROAD, RIGHT INTO DUINEFONTEIN ROAD, RIGHT ONTO N2 ALONG N2 LEFT ONTO R300 PROCEED STRAIGHT ALONG THE R300 RIGHT ONTO N1 ALONG N1 TO BEAUFORT WEST, RIGHT ONTO R61, LEFT ONTO N9 TO GRAAF-REINET, RIGHT ONTO N10 TO CRADOCK, LEFT ONTO R61 TO TARKASTAD, RIGHT ONTO N6 TO QUEENSTOWN INTO CATHCART RIGHT INTO COFIMVABA INTO ENGCOBO INTO UMTATA LEFT ONTO N2 TO QUMBU INTO MOUNT AYLIFF, MOUNT FLETCHER INTO FLAGSTAFF TO LUSIKISIKI AND RETURN ALONG THE SAME ROUTE. U81 GUGULETHU - PORT ST.JOHNS

FROM GUGULETHU EYONA PUBLIC INTERCHANGE, RIGHT INTO STEVE BIKO STREET, LEFT INTO KLIPFONTEIN ROAD, RIGHT INTO DUINEFONTEIN ROAD, RIGHT ONTO N2 ALONG N2 LEFT ONTO R300 PROCEED STRAIGHT ALONG THE R300 RIGHT ONTO N1 ALONG N1 TO BEAUFORT WEST RIGHT ONTO R61, LEFT ONTO N9 TO GRAAFF - REINET RIGHT ONTO N10 TO CRADOCK FROM N10 RIGHT ONTO R61 TO TARKASTAD RIGHT ONTO N6 TO QUEENSTOWN INTO CATHCART RIGHT INTO COFIMVABA INTO ENGCOBO INTO UMTATA

ALONG THE SAME ROUTE. U82 GUGULETHU - COFFI BAY

FROM GUGULETHU EYONA PUBLIC INTERCHANGE, RIGHT INTO STEVE BIKO STREET, LEFT INTO KLIPFONTEIN ROAD, RIGHT INTO DUINEFONTEIN ROAD, RIGHT ONTO N2 ALONG N2 LEFT ONTO R300 PROCEED STRAIGHT ALONG THE R300 RIGHT ONTO N1 ALONG N1 TO BEAUFORT WEST RIGHT ONTO R61, LEFT ONTO N9 TO GRAAFF - REINET, RIGHT ONTO N10 TO CRADOCK FROM N10 RIGHT ONTO R61 TO TARKASTAD, RIGHT ONTO N6 TO QUEENSTOWN INTO CATHCART RIGHT INTO COFIMVABA INTO ENGCOBO INTO UMTATA RIGHT INTO N2 LEFT INTO VIEDGERSVILLE ROAD TO COFFI BAY AND RETURN ALONG THE SAME ROUTE.

RIGHT INTO BANDINGVILLE INTO LIBODE VIA NTLAZA TO PORT ST.JOHN AND RETURN

U83 GUGULETHU - LADY FRERE

FROM GUGULETHU EYONA PUBLIC INTERCHANGE, RIGHT INTO STEVE BIKO STREET, LEFT INTO KLIPFONTEIN ROAD, RIGHT INTO DUINEFONTEIN ROAD, RIGHT ONTO N2 ALONG N2 LEFT ONTO R300 PROCEED STRAIGHT ALONG THE R300 RIGHT ONTO N1 ALONG N1 TO BEAUFORT WEST RIGHT ONTO R61 TO ABERDEEN, LEFT ONTO R57 TO GRAAF REINET RIGHT ONTO R61 TO QUEENSTOWN INTO CALDERWOOD STREET TO TAXI RANK IN CALDERWOOD STREET, QUEENSTOWN RIGHT INTO CATHCART STREET ALONG R61 TO TAXI RANK IN LADY FRERE AND RETURN ALONG THE SAME ROUTE. U84 GUGULETHU - BHIZANA

FROM GUGULETHU EYONA PUBLIC INTERCHANGE, RIGHT INTO STEVE BIKO STREET, LEFT INTO KLIPFONTEIN ROAD, RIGHT INTO DUINEFONTEIN ROAD, RIGHT ONTO N2 ALONG N2 LEFT ONTO R300 PROCEED STRAIGHT ALONG THE R300 RIGHT INTO N1 ALONG N1 TO BEAUFORT WEST RIGHT ONTO R61, LEFT ONTO N9 TO GRAAFF - REINET RIGHT ONTO N10 TO CRADOCK FROM N10 RIGHT ONTO R61 TO TARKASTAD RIGHT ONTO N6 TO QUEENSTOWN INTO CATHCART RIGHT INTO COFIMVABA INTO ENGCOBO INTO UMTATA LEFT ONTO N2 TO MOUNT AYLIFF RIGHT ONTO R61 TO BHIZANA AND RETURN ALONG THE SAME ROUTE.

U85 GUGULETHU - ELLIOTDALE (XHORHA)

FROM GUGULETHU EYONA PUBLIC INTERCHANGE, RIGHT INTO STEVE BIKO STREET, LEFT INTO KLIPFONTEIN ROAD, RIGHT INTO DUINEFONTEIN ROAD, RIGHT ONTO N2 ALONG N2 LEFT ONTO R300 PROCEED STRAIGHT ALONG THE R300 RIGHT ONTO N1 ALONG N1 TO BEAUFORT WEST RIGHT ONTO R61, LEFT ONTO N9 TO GRAAFF - REINET RIGHT ONTO N10 TO CRADOCK FROM N10 RIGHT ONTO R61 TO TARKASTAD RIGHT ONTO N6 TO QUEENSTOWN INTO CATHCART RIGHT ONTO R61 TO COFIMVABA RIGHT TO TSOMO INTO NGQAMAKHWE TO NDABAKAZI LEFT ONTO N2 TO BUTTERWORTH INTO IDUTYWA ALONG N2 RIGHT INTO VIEDGERSVILLE INTO MQANDULI TO ELLIOTDALE AND RETURN ALONG THE SAME ROUTE.

U86 GUGULETHU - MDANTSANE

FROM GUGULETHU EYONA PUBLIC INTERCHANGE, RIGHT INTO STEVE BIKO STREET, LEFT INTO KLIPFONTEIN ROAD, RIGHT INTO DUINEFONTEIN ROAD, RIGHT ONTO N2 ALONG N2 LTO MDANTSANE AND RETURN ALONG THE SAME ROUTE. U87 GUGULETHU - MDANTSANE

FROM GUGULETHU EYONA PUBLIC INTERCHANGE, RIGHT INTO STEVE BIKO STREET, LEFT INTO KLIPFONTEIN ROAD, RIGHT INTO DUINEFONTEIN ROAD, RIGHT ONTO N2 ALONG N2 LEFT ONTO R300 PROCEED STRAIGHT ALONG THE R300 RIGHT ONTO N1 ALONG N1 TO BEAUFORT WEST RIGHT ONTO R61, RIGHT ONTO R61 TO ABERDEEN RIGHT ONTO R63 TO KEISKAMMAHOEK PROCEED ALONG R352 TO TANDALA LEFT INTO N2 TO KING WILLIAMS TOWN, MDANTSANE AND RETURN ALONG THE SAME ROUTE. U88 GUGULETHU - MATATIELE

FROM GUGULETHU EYONA PUBLIC INTERCHANGE, RIGHT INTO STEVE BIKO STREET, LEFT INTO KLIPFONTEIN ROAD, RIGHT INTO DUINEFONTEIN ROAD, RIGHT ONTO N2 ALONG N2 LEFT ONTO R300 PROCEED STRAIGHT ALONG THE R300 RIGHT ONTO N1 ALONG N1 TO BEAUFORT WEST RIGHT ONTO R61, LEFT ONTO N9 TO GRAAFF - REINET ALONG N9 TO MIDDELBURG LEFT ONTO R56 TO STEYNBURG INTO MOLTENO INTO DODRECHT INTO INDWE INTO UGIE INTO MACLEAR LEFT ONTO R410 TO MOUNT FLETCHER TO MATATIELE AND RETURN ALONG THE SAME ROUTE. U89 GUGULETHU - TELLE BRIDGE

FROM GUGULETHU EYONA PUBLIC INTERCHANGE, RIGHT INTO STEVE BIKO STREET, LEFT INTO KLIPFONTEIN ROAD, RIGHT INTO DUINEFONTEIN ROAD, RIGHT ONTO N2 ALONG N2 LEFT ONTO R300 PROCEED STRAIGHT ALONG THE R300 RIGHT ONTO N1 ALONG N1 TO BEAUFORT WEST, THREE SISTERS, RICHMOND, COLESBERG, VENTERSTAD, BURGERSDORP, ALIWAL NORTH, LADY GREY RIGHT ONTO R393 TO STERKSPRUIT, PALMIET TO TELLE BRIDGE AND RETURN ALONG THE SAME ROUTE. U90 GUGULETHU - JOHANNESBURG

FROM GUGULETHU EYONA PUBLIC INTERCHANGE, RIGHT INTO STEVE BIKO STREET, LEFT INTO KLIPFONTEIN ROAD, RIGHT INTO DUINEFONTEIN ROAD, RIGHT ONTO N2 ALONG N2 LEFT ONTO R300 PROCEED STRAIGHT ALONG THE R300 RIGHT ONTO N1 ALONG N1 TO BEAUFORT WEST, THREE SISTERS LEFT ONTO N12 VICTORIA WEST, BRITSTOWN, HOPE TOWN, KIMBERLEY, WARENTON, BLOEMHOF, VENTERSDORP, POTCHEFSTROOM, JOHANNESBURG STRAIGHT TO PRETORIA AND RETURN ALONG THE SAME ROUTE.

U91 GUGULETHU - DURBAN

FROM GUGULETHU EYONA PUBLIC INTERCHANGE, RIGHT INTO STEVE BIKO STREET, LEFT INTO KLIPFONTEIN ROAD, RIGHT INTO DUINEFONTEIN ROAD, RIGHT ONTO N2 ALONG N2 LEFT ONTO R300 PROCEED STRAIGHT ALONG THE R300 RIGHT ONTO N1 ALONG N1 TO BEAUFORT WEST INTO COLESBURG TO BLOEMFONTEIN INTO KOPIES INTO PARYS INTO VILLIERS INTO SPRINGS ONTO N3 INTO HARRISMITH ALONG N3 TO PIETERMARITZBURG INTO N3 VIA ETHEKWINI TO DURBAN AND RETURN ALONG THE SAME ROUTE. U92 GUGULETHU - DURBAN

FROM GUGULETHU EYONA PUBLIC INTERCHANGE, RIGHT INTO STEVE BIKO STREET, LEFT INTO KLIPFONTEIN ROAD, RIGHT INTO DUINEFONTEIN ROAD, RIGHT ONTO N2 ALONG N2 LEFT ONTO R300 PROCEED STRAIGHT ALONG THE R300 RIGHT ONTO N1 ALONG N1 TO BEAUFORT WEST RIGHT ONTO R61 ALONG R61 TO UMTATA LEFT ONTO N2 TO KOKSTAD INTO PORT SHEPSTONE ALONG N2 VIA XOPO INTO PIETERMARITZBURG TO DURBAN AND RETURN ALONG THE SAME ROUTE.

OP.8382147. (2) MLUNGUZA MZINGABANTU PEACEWELL MP ID NO 6201225737087. (3) DISTRICT: WYNBERG. POSTAL ADDRESS: 41 TAMANI ROAD, HAZELDENE, 7750 C/O CATA EYONA CORNER NY1 AND NY 135, GUGULETHU, 7785. (4) ADDITIONAL AUTHORITY, PERMIT NO. 1880745/0 FROM MLUNGUZA MZINGABANTU PEACEWELL MP (15 X PASSENGERS, DISTRICT: WYNBERG). (5) 1 X 15 PASSENGERS. (6) THE CONVEYANCE OF TAXI PASSENGERS. (7) AUTHORITY:

Permit No. 1880745/0 ADDITIONAL AUTHORITY

U75 GUGULETHU - QUEENSTOWN

FROM GUGULETHU EYONA PUBLIC INTERCHANGE, RIGHT INTO STEVE BIKO STREET, LEFT INTO KLIPFONTEIN ROAD, RIGHT INTO DUINEFONTEIN ROAD, RIGHT ONTO N2 ALONG N2, LEFT ONTO R300 PROCEED STRAIGHT ALONG THE R300, RIGHT ONTO N1, ALONG N1 TO BEAUFORT WEST, RIGHT ONTO R61 ALONG R61 TO ABERDEEN, LEFT ONTO R57 TO GRAAFF - REINET RIGHT TO QUEENSTOWN, RIGHT ONTO R61 TO QUEENSTOWN RIGHT INTO ROBINSON STREET, RIGHT INTO CALDEWOOD STREET TO TAXI RANK IN CALDERWOOD STREET, QUEENSTOWN AND RETURN ALONG THE SAME ROUTE. U76 GUGULETHU - TSOLO

FROM GUGULETHU EYONA PUBLIC INTERCHANGE, RIGHT INTO STEVE BIKO STREET, LEFT INTO KLIPFONTEIN ROAD, RIGHT INTO DUINEFONTEIN ROAD, RIGHT ONTO N2 ALONG N2 LEFT ONTO R300 PROCEED STRAIGHT ALONG THE R300 RIGHT ONTO N1 ALONG N1 TO BEAUFORT WEST RIGHT ONTO R61, LEFT ONTO N9 TO GRAAFF - REINET ALONG N9 TO MIDDELBURG RIGHT AT R56 TO STEYNSBURG ALONG R56 TO INDWE VIA MACLEAR ALONG R56 TO TSOLO AND RETURN ALONG THE SAME ROUTE. U77 GUGULETHU - TSOLO

FROM GUGULETHU EYONA PUBLIC INTERCHANGE, RIGHT INTO STEVE BIKO STREET, LEFT INTO KLIPFONTEIN ROAD, RIGHT INTO DUINEFONTEIN ROAD, RIGHT ONTO N2 ALONG N2 LEFT ONTO R300 PROCEED STRAIGHT ALONG THE R300 RIGHT ONTO N1 ALONG N1 TO BEAUFORT WEST RIGHT ONTO R61, LEFT ONTO N9 TO GRAAFF - REINET ALONG N9 TO MIDDELBURG LEFT ONTO R56 TO STEYNBURG INTO MOLTENO, INTO DODRECHT INTO INDWE INTO UGIE INTO MACLEAR TO TSOLO AND RETURN ALONG THE SAME ROUTE. U78 GUGULETHU - MOUNT FLETCHER

FROM GUGULETHU EYONA PUBLIC INTERCHANGE, RIGHT INTO STEVE BIKO STREET, LEFT INTO KLIPFONTEIN ROAD, RIGHT INTO DUINEFONTEIN ROAD, RIGHT ONTO N2 ALONG N2 LEFT ONTO R300 PROCEED STRAIGHT ALONG THE R300 RIGHT ONTO N1 ALONG N1 TO BEAUFORT WEST RIGHT ONTO R61, LEFT ONTO N9 TO GRAAFF - REINET, RIGHT INTO N10 TO CRADOCK, LEFT ONTO R61 TO TARKASTAD, RIGHT ONTO N6 TO QUEENSTOWN, RIGHT INTO ROBINSON STREET, RIGHT INTO CALDERWOOD STREET, INTO LADY FRERE INTO CALA RIGHT INTO R56 TO ELLIOT INTO MACLEAR, LEFT TO MOUNT FLETCHER AND RETURN ALONG THE SAME ROUTE.

U79 GUGULETHU - KING WILLIAMS TOWN

FROM GUGULETHU EYONA PUBLIC INTERCHANGE, RIGHT INTO STEVE BIKO STREET, LEFT INTO KLIPFONTEIN ROAD, RIGHT INTO DUINEFONTEIN ROAD, RIGHT ONTO N2 ALONG N2 TO KING WILLIAMS TOWN AND RETURN ALONG THE SAME ROUTE. U80 GUGULETHU - LUSIKISIKI

FROM GUGULETHU EYONA PUBLIC INTERCHANGE, RIGHT INTO STEVE BIKO STREET, LEFT INTO KLIPFONTEIN ROAD, RIGHT INTO DUINEFONTEIN ROAD, RIGHT ONTO N2 ALONG N2 LEFT ONTO R300 PROCEED STRAIGHT ALONG THE R300 RIGHT ONTO N1 ALONG N1 TO BEAUFORT WEST, RIGHT ONTO R61, LEFT ONTO N9 TO GRAAF-REINET, RIGHT ONTO N10 TO CRADOCK, LEFT ONTO R61 TO TARKASTAD, RIGHT ONTO N6 TO QUEENSTOWN INTO CATHCART RIGHT INTO COFIMVABA INTO ENGCOBO INTO UMTATA LEFT ONTO N2 TO QUMBU INTO MOUNT AYLIFF, MOUNT FLETCHER INTO FLAGSTAFF TO LUSIKISIKI AND RETURN ALONG THE SAME ROUTE. U81 GUGULETHU - PORT ST.JOHNS

FROM GUGULETHU EYONA PUBLIC INTERCHANGE, RIGHT INTO STEVE BIKO STREET, LEFT INTO KLIPFONTEIN ROAD, RIGHT INTO DUINEFONTEIN ROAD, RIGHT ONTO N2 ALONG N2 LEFT ONTO R300 PROCEED STRAIGHT ALONG THE R300 RIGHT ONTO N1 ALONG N1 TO BEAUFORT WEST RIGHT ONTO R61, LEFT ONTO N9 TO GRAAFF - REINET RIGHT ONTO N10 TO CRADOCK FROM N10 RIGHT ONTO R61 TO TARKASTAD RIGHT ONTO N6 TO QUEENSTOWN INTO CATHCART RIGHT INTO COFIMVABA INTO ENGCOBO INTO UMTATA RIGHT INTO BANDINGVILLE INTO LIBODE VIA NTLAZA TO PORT ST.JOHN AND RETURN ALONG THE SAME ROUTE.

U82 GUGULETHU - COFFI BAY

FROM GUGULETHU EYONA PUBLIC INTERCHANGE, RIGHT INTO STEVE BIKO STREET, LEFT INTO KLIPFONTEIN ROAD, RIGHT INTO DUINEFONTEIN ROAD, RIGHT ONTO N2 ALONG N2 LEFT ONTO R300 PROCEED STRAIGHT ALONG THE R300 RIGHT ONTO N1 ALONG N1 TO BEAUFORT WEST RIGHT ONTO R61, LEFT ONTO N9 TO GRAAFF - REINET, RIGHT ONTO N10 TO CRADOCK FROM N10 RIGHT ONTO R61 TO TARKASTAD, RIGHT ONTO N6 TO QUEENSTOWN INTO CATHCART RIGHT INTO COFIMVABA INTO ENGCOBO INTO UMTATA RIGHT INTO N2 LEFT INTO VIEDGERSVILLE ROAD TO COFFI BAY AND RETURN ALONG THE SAME ROUTE.

U83 GUGULETHU - LADY FRERE

FROM GUGULETHU EYONA PUBLIC INTERCHANGE, RIGHT INTO STEVE BIKO STREET, LEFT INTO KLIPFONTEIN ROAD, RIGHT INTO DUINEFONTEIN ROAD, RIGHT ONTO N2 ALONG N2 LEFT ONTO R300 PROCEED STRAIGHT ALONG THE R300 RIGHT ONTO N1 ALONG N1 TO BEAUFORT WEST RIGHT ONTO R61 TO ABERDEEN, LEFT ONTO R57 TO GRAAF REINET RIGHT ONTO R61 TO QUEENSTOWN INTO CALDERWOOD STREET TO TAXI RANK IN CALDERWOOD STREET, QUEENSTOWN RIGHT INTO CATHCART STREET ALONG R61 TO TAXI RANK IN LADY FRERE AND RETURN ALONG THE SAME ROUTE. U84 GUGULETHU - BHIZANA

FROM GUGULETHU EYONA PUBLIC INTERCHANGE, RIGHT INTO STEVE BIKO STREET, LEFT INTO KLIPFONTEIN ROAD, RIGHT INTO DUINEFONTEIN ROAD, RIGHT ONTO N2 ALONG N2 LEFT ONTO R300 PROCEED STRAIGHT ALONG THE R300 RIGHT INTO N1 ALONG N1 TO BEAUFORT WEST RIGHT ONTO R61, LEFT ONTO N9 TO GRAAFF - REINET RIGHT ONTO N10 TO CRADOCK FROM N10 RIGHT ONTO R61 TO TARKASTAD RIGHT ONTO N6 TO QUEENSTOWN INTO CATHCART RIGHT INTO COFIMVABA INTO ENGCOBO INTO UMTATA LEFT ONTO N2 TO MOUNT AYLIFF RIGHT ONTO R61 TO BHIZANA AND RETURN ALONG THE SAME ROUTE.

U85 GUGULETHU - ELLIOTDALE (XHORHA)

FROM GUGULETHU EYONA PUBLIC INTERCHANGE, RIGHT INTO STEVE BIKO STREET, LEFT INTO KLIPFONTEIN ROAD, RIGHT INTO DUINEFONTEIN ROAD, RIGHT ONTO N2 ALONG N2 LEFT ONTO R300 PROCEED STRAIGHT ALONG THE R300 RIGHT ONTO N1 ALONG N1 TO BEAUFORT WEST RIGHT ONTO R61, LEFT ONTO N9 TO GRAAFF - REINET RIGHT ONTO N10 TO CRADOCK FROM N10 RIGHT ONTO R61 TO TARKASTAD RIGHT ONTO N6 TO QUEENSTOWN INTO CATHCART RIGHT ONTO R61 TO COFIMVABA RIGHT TO TSOMO INTO NGQAMAKHWE TO NDABAKAZI LEFT ONTO N2 TO BUTTERWORTH INTO IDUTYWA ALONG N2 RIGHT INTO VIEDGERSVILLE INTO MQANDULI TO ELLIOTDALE AND RETURN ALONG THE SAME ROUTE. U86 GUGULETHU - MDANTSANE

FROM GUGULETHU EYONA PUBLIC INTERCHANGE, RIGHT INTO STEVE BIKO STREET, LEFT INTO KLIPFONTEIN ROAD, RIGHT INTO DUINEFONTEIN ROAD, RIGHT ONTO N2 ALONG N2 LTO MDANTSANE AND RETURN ALONG THE SAME ROUTE. U87 GUGULETHU - MDANTSANE

FROM GUGULETHU EYONA PUBLIC INTERCHANGE, RIGHT INTO STEVE BIKO STREET, LEFT INTO KLIPFONTEIN ROAD, RIGHT INTO DUINEFONTEIN ROAD, RIGHT ONTO N2 ALONG N2 LEFT ONTO R300 PROCEED STRAIGHT ALONG THE R300 RIGHT ONTO N1 ALONG N1 TO BEAUFORT WEST RIGHT ONTO R61, RIGHT ONTO R61 TO ABERDEEN RIGHT ONTO R63 TO KEISKAMMAHOEK PROCEED ALONG R352 TO TANDALA LEFT INTO N2 TO KING WILLIAMS TOWN, MDANTSANE AND RETURN ALONG THE SAME ROUTE. U88 GUGULETHU - MATATIELE

FROM GUGULETHU EYONA PUBLIC INTERCHANGE, RIGHT INTO STEVE BIKO STREET, LEFT INTO KLIPFONTEIN ROAD, RIGHT INTO DUINEFONTEIN ROAD, RIGHT ONTO N2 ALONG N2 LEFT ONTO R300 PROCEED STRAIGHT ALONG THE R300 RIGHT ONTO N1 ALONG N1 TO BEAUFORT WEST RIGHT ONTO R61, LEFT ONTO N9 TO GRAAFF - REINET ALONG N9 TO MIDDELBURG LEFT ONTO R56 TO STEYNBURG INTO MOLTENO INTO DODRECHT INTO INDWE INTO UGIE INTO MACLEAR LEFT ONTO R410 TO MOUNT FLETCHER TO MATATIELE AND RETURN ALONG THE SAME ROUTE. U89 GUGULETHU - TELLE BRIDGE

FROM GUGULETHU EYONA PUBLIC INTERCHANGE, RIGHT INTO STEVE BIKO STREET, LEFT INTO KLIPFONTEIN ROAD, RIGHT INTO DUINEFONTEIN ROAD, RIGHT ONTO N2 ALONG N2 LEFT ONTO R300 PROCEED STRAIGHT ALONG THE R300 RIGHT ONTO N1 ALONG N1 TO BEAUFORT WEST, THREE SISTERS, RICHMOND, COLESBERG, VENTERSTAD, BURGERSDORP, ALIWAL NORTH, LADY GREY RIGHT ONTO R393 TO STERKSPRUIT, PALMIET TO TELLE BRIDGE AND RETURN ALONG THE SAME ROUTE. U90 GUGULETHU - JOHANNESBURG

FROM GUGULETHU EYONA PUBLIC INTERCHANGE, RIGHT INTO STEVE BIKO STREET, LEFT INTO KLIPFONTEIN ROAD, RIGHT INTO DUINEFONTEIN ROAD, RIGHT ONTO N2 ALONG N2 LEFT ONTO R300 PROCEED STRAIGHT ALONG THE R300 RIGHT ONTO N1 ALONG N1 TO BEAUFORT WEST, THREE SISTERS LEFT ONTO N12 VICTORIA WEST, BRITSTOWN, HOPE TOWN, KIMBERLEY, WARENTON, BLOEMHOF, VENTERSDORP, POTCHEFSTROOM, JOHANNESBURG STRAIGHT TO PRETORIA AND RETURN ALONG THE SAME ROUTE. U91 GUGULETHU - DURBAN

FROM GUGULETHU EYONA PUBLIC INTERCHANGE, RIGHT INTO STEVE BIKO STREET, LEFT INTO KLIPFONTEIN ROAD, RIGHT INTO DUINEFONTEIN ROAD, RIGHT ONTO N2 ALONG N2 LEFT ONTO R300 PROCEED STRAIGHT ALONG THE R300 RIGHT ONTO N1 ALONG N1 TO BEAUFORT WEST INTO COLESBURG TO BLOEMFONTEIN INTO KOPIES INTO PARYS INTO VILLIERS INTO SPRINGS ONTO N3 INTO HARRISMITH ALONG N3 TO PIETERMARITZBURG INTO N3 VIA ETHEKWINI TO DURBAN AND RETURN ALONG THE SAME ROUTE. U92 GUGULETHU - DURBAN

FROM GUGULETHU EYONA PUBLIC INTERCHANGE, RIGHT INTO STEVE BIKO STREET, LEFT INTO KLIPFONTEIN ROAD, RIGHT INTO DUINEFONTEIN ROAD, RIGHT ONTO N2 ALONG N2 LEFT ONTO R300 PROCEED STRAIGHT ALONG THE R300 RIGHT ONTO N1 ALONG N1 TO BEAUFORT WEST RIGHT ONTO R61 ALONG R61 TO UMTATA LEFT ONTO N2 TO KOKSTAD INTO PORT SHEPSTONE ALONG N2 VIA XOPO INTO PIETERMARITZBURG TO DURBAN AND RETURN ALONG THE SAME ROUTE.

OP.8382148. (2) MANTSHUPU NONDUMISO N ID NO 6811251017087. (3) DISTRICT: WYNBERG. POSTAL ADDRESS: 38842 HLOBO STREET, HARARE, KHAYELITSHA, 7784 C/O CATA EYONA CORNER NY1 AND NY 135, GUGULETHU, 7785. (4) ADDITIONAL AUTHORITY, PERMIT NO. 1827967/1 FROM MANTSHUPU NONDUMISO N (14 X PASSENGERS, DISTRICT: WYNBERG). (5) 1 X 14 PASSENGERS. (6) THE CONVEYANCE OF TAXI PASSENGERS. (7) AUTHORITY:

Permit No. 1827967/1

ADDITIONAL AUTHORITY

K36 GUGULETU - KILLARNEY

FROM EYONA TAXI RANK, RIGHT INTO NY1, LEFT INTO KLIPFONTEIN ROAD, RIGHT INTO DUINEFONTEIN ROAD, LEFT INTO N2, RIGHT INTO VANGUARD DRIVE, RIGHT INTO VIKING WAY, LEFT INTO SHOWGROUND AVENUE AND DROP-OFF, BACK TO SHOWGROUND AVENUE, RIGHT INTO VIKING WAY, RIGHT INTO VANGUARD DRIVE, JOIN AND CONTINUE WITH N7, LEFT BOSMANSDAMWEG, LEFT INTO CENTURY AVENUE AND DROP-OFF AT RATANGA JUNCTION, RETURN BACK TO CENTURY AVENUE JOIN AND PROCEED WITH MONTAGUE DRIVE, RIGHT AT KOEBERG ROAD, LEFT INTO BLAAUWBERG, PROCEED ALONG MARINE DRIVE TO MELKBOSSTRAND, PROCEED OVER THE R27, WEST COAST ROAD TO N7, RIGHT INTO N7, ALONG N7 TO POTSDAM ROAD, RIGHT INTO POTSDAM ROAD, ALONG POTSDAM ROAD TO TAXI RANK AT KILLARNEY AND RETURN FROM KILLARNEY RIGHT KOEBERG ROAD, LEFT PLATTEKLOOF ROAD, RIGHT N7 CONTINUE AND JOIN VANGUARD DRIVE, LEFT N2, LEFT DUINEFONTEIN, RIGHT NY1, LEFT NY108, RIGHT NY6, LEFT NY5, RIGHT NY78, RIGHT INTO NY3A, RIGHT INTO NY1, RIGHT INTO EYONA RANK. J80 GUGULETU - KILLARNEY VIA MELKBOSSTRAND

FROM EYONA RANK GUGULETU, RIGHT INTO NY1, LEFT INTO NY108, RIGHT INTO DUINEFONTEIN, LEFT ONTO N2, RIGHT INTO VANGUARD DRIVE, LEFT INTO BOSMANSDAM ROAD, RIGHT INTO MONTAGUE DRIVE, RIGHT INTO KOEBERG ROAD, LEFT INTO BLAAUWBERG ROAD, RIGHT INTO MARINE DRIVE TO BLUE PETER HOTEL, BLAAUWBERG PROCEED ALONG MARINE DRIVE WHICH BECOMES OTTO DU PLESSIS DRIVE TO MELKBOSSTRAND, PROCEED OVER THE R27 WEST COAST ROAD TO N7, TURN RIGHT AT N7 ALONG N7 TO POTSDAM ROAD, RIGHT INTO POTSDAM ROAD TO TAXI RANK AT KILLARNEY AND RETURN ALONG THE SAME ROUTE. M74 GUGULETU - MOWBRAY

FROM TAXI RANK AT EYONA, RIGHT INTO NY1, LEFT INTO KLIPFONTEIN ROAD, ALONG KLIPFONTEIN ROAD WHICH BECOMES DURBAN ROAD INTO PETERS ROAD AT THE EASTERN SIDE OF MOWBRAY AND RETURN. P65 GUGULETU - ATHLONE

FROM GUGULETU, EYONA TAXI RANK, RIGHT INTO NY1, LEFT INTO NY108, WHICH BECOMES KLIPFONTEIN ROAD, TURN RIGHT INTO DOBSON STREET, INTO ATHLONE AND RETURN THE SAME ROUTE.

OP.8382149. (2) MGEDEZI KHAYALETHU ALDRIN KA ID NO 8611116363082. (3) DISTRICT: WYNBERG. POSTAL ADDRESS: E18 NY 119, DARRYBELLE SECTION 3, GUGULETHU, 7750 C/O CATA EYONA CORNER NY1 AND NY 135, GUGULETHU, 7785. (4) ADDITIONAL AUTHORITY, PERMIT NO. 1882525/0 FROM MGEDEZI KHAYALETHU ALDRIN KA (15 X PASSENGERS, DISTRICT: WYNBERG). (5) 1 X 15 PASSENGERS. (6) THE CONVEYANCE OF TAXI PASSENGERS. (7) AUTHORITY:

Permit No. 1882525/0 ADDITIONAL AUTHORITY

U74 GUGULETHU - UMTATA

FROM GUGULETHU EYONA PUBLIC INTERCHANGE, RIGHT INTO STEVE BIKO STREET, LEFT INTO KLIPFONTEIN ROAD, RIGHT INTO DUINEFONTEIN ROAD, RIGHT ONTO N2 ALONG N2 TO TAXI RANK UMTATA AND RETURN ALONG THE SAME ROUTE. U75 GUGULETHU - QUEENSTOWN

OID COCOLETTIC QUEENOIC

FROM GUGULETHU EYONA PUBLIC INTERCHANGE, RIGHT INTO STEVE BIKO STREET, LEFT INTO KLIPFONTEIN ROAD, RIGHT INTO DUINEFONTEIN ROAD, RIGHT ONTO N2 ALONG N2, LEFT ONTO R300 PROCEED STRAIGHT ALONG THE R300, RIGHT ONTO N1, ALONG N1 TO BEAUFORT WEST, RIGHT ONTO R61 ALONG R61 TO ABERDEEN, LEFT ONTO R57 TO GRAAFF - REINET RIGHT TO QUEENSTOWN, RIGHT ONTO R61 TO QUEENSTOWN RIGHT INTO ROBINSON STREET, RIGHT INTO CALDEWOOD STREET TO TAXI RANK IN CALDERWOOD STREET, QUEENSTOWN AND RETURN ALONG THE SAME ROUTE. U76 GUGULETHU - TSOLO

No. 41034 151

FROM GUGULETHU EYONA PUBLIC INTERCHANGE, RIGHT INTO STEVE BIKO STREET, LEFT INTO KLIPFONTEIN ROAD, RIGHT INTO DUINEFONTEIN ROAD, RIGHT ONTO N2 ALONG N2 LEFT ONTO R300 PROCEED STRAIGHT ALONG THE R300 RIGHT ONTO N1 ALONG N1 TO BEAUFORT WEST RIGHT ONTO R61, LEFT ONTO N9 TO GRAAFF - REINET ALONG N9 TO MIDDELBURG RIGHT AT R56 TO STEYNSBURG ALONG R56 TO INDWE VIA MACLEAR ALONG R56 TO TSOLO AND RETURN ALONG THE SAME ROUTE. U77 GUGULETHU - TSOLO

FROM GUGULETHU EYONA PUBLIC INTERCHANGE, RIGHT INTO STEVE BIKO STREET, LEFT INTO KLIPFONTEIN ROAD, RIGHT INTO DUINEFONTEIN ROAD, RIGHT ONTO N2 ALONG N2 LEFT ONTO R300 PROCEED STRAIGHT ALONG THE R300 RIGHT ONTO N1 ALONG N1 TO BEAUFORT WEST RIGHT ONTO R61, LEFT ONTO N9 TO GRAAFF - REINET ALONG N9 TO MIDDELBURG LEFT ONTO R56 TO STEYNBURG INTO MOLTENO, INTO DODRECHT INTO INDWE INTO UGIE INTO MACLEAR TO TSOLO AND RETURN ALONG THE SAME ROUTE. U78 GUGULETHU - MOUNT FLETCHER

FROM GUGULETHU EYONA PUBLIC INTERCHANGE, RIGHT INTO STEVE BIKO STREET, LEFT INTO KLIPFONTEIN ROAD, RIGHT INTO DUINEFONTEIN ROAD, RIGHT ONTO N2 ALONG N2 LEFT ONTO R300 PROCEED STRAIGHT ALONG THE R300 RIGHT ONTO N1 ALONG N1 TO BEAUFORT WEST RIGHT ONTO R61, LEFT ONTO N9 TO GRAAFF - REINET, RIGHT INTO N10 TO CRADOCK, LEFT ONTO R61 TO TARKASTAD, RIGHT ONTO N6 TO QUEENSTOWN, RIGHT INTO ROBINSON STREET, RIGHT INTO CALDERWOOD STREET, INTO LADY FRERE INTO CALA RIGHT INTO R56 TO ELLIOT INTO MACLEAR, LEFT TO MOUNT FLETCHER AND RETURN ALONG THE SAME ROUTE.

U79 GUGULETHU - KING WILLIAMS TOWN

FROM GUGULETHU EYONA PUBLIC INTERCHANGE, RIGHT INTO STEVE BIKO STREET, LEFT INTO KLIPFONTEIN ROAD, RIGHT INTO DUINEFONTEIN ROAD, RIGHT ONTO N2 ALONG N2 TO KING WILLIAMS TOWN AND RETURN ALONG THE SAME ROUTE. U80 GUGULETHU - LUSIKISIKI

FROM GUGULETHU EYONA PUBLIC INTERCHANGE, RIGHT INTO STEVE BIKO STREET, LEFT INTO KLIPFONTEIN ROAD, RIGHT INTO DUINEFONTEIN ROAD, RIGHT ONTO N2 ALONG N2 LEFT ONTO R300 PROCEED STRAIGHT ALONG THE R300 RIGHT ONTO N1 ALONG N1 TO BEAUFORT WEST, RIGHT ONTO R61, LEFT ONTO N9 TO GRAAF-REINET, RIGHT ONTO N10 TO CRADOCK, LEFT ONTO R61 TO TARKASTAD, RIGHT ONTO N6 TO QUEENSTOWN INTO CATHCART RIGHT INTO COFIMVABA INTO ENGCOBO INTO UMTATA LEFT ONTO N2 TO QUMBU INTO MOUNT AYLIFF, MOUNT FLETCHER INTO FLAGSTAFF TO LUSIKISIKI AND RETURN ALONG THE SAME ROUTE. U81 GUGULETHU - PORT ST.JOHNS

FROM GUGULETHU EYONA PUBLIC INTERCHANGE, RIGHT INTO STEVE BIKO STREET, LEFT INTO KLIPFONTEIN ROAD, RIGHT INTO DUINEFONTEIN ROAD, RIGHT ONTO N2 ALONG N2 LEFT ONTO R300 PROCEED STRAIGHT ALONG THE R300 RIGHT ONTO N1 ALONG N1 TO BEAUFORT WEST RIGHT ONTO R61, LEFT ONTO N9 TO GRAAFF - REINET RIGHT ONTO N10 TO CRADOCK FROM N10 RIGHT ONTO R61 TO TARKASTAD RIGHT ONTO N6 TO QUEENSTOWN INTO CATHCART RIGHT INTO COFIMVABA INTO ENGCOBO INTO UMTATA RIGHT INTO BANDINGVILLE INTO LIBODE VIA NTLAZA TO PORT ST.JOHN AND RETURN ALONG THE SAME ROUTE.

U82 GUGULETHU - COFFI BAY

FROM GUGULETHU EYONA PUBLIC INTERCHANGE, RIGHT INTO STEVE BIKO STREET, LEFT INTO KLIPFONTEIN ROAD, RIGHT INTO DUINEFONTEIN ROAD, RIGHT ONTO N2 ALONG N2 LEFT ONTO R300 PROCEED STRAIGHT ALONG THE R300 RIGHT ONTO N1 ALONG N1 TO BEAUFORT WEST RIGHT ONTO R61, LEFT ONTO N9 TO GRAAFF - REINET, RIGHT ONTO N10 TO CRADOCK FROM N10 RIGHT ONTO R61 TO TARKASTAD, RIGHT ONTO N6 TO QUEENSTOWN INTO CATHCART RIGHT INTO COFIMVABA INTO ENGCOBO INTO UMTATA RIGHT INTO N2 LEFT INTO VIEDGERSVILLE ROAD TO COFFI BAY AND RETURN ALONG THE SAME ROUTE.

U83 GUGULETHU - LADY FRERE

FROM GUGULETHU EYONA PUBLIC INTERCHANGE, RIGHT INTO STEVE BIKO STREET, LEFT

INTO KLIPFONTEIN ROAD, RIGHT INTO DUINEFONTEIN ROAD, RIGHT ONTO N2 ALONG N2 LEFT ONTO R300 PROCEED STRAIGHT ALONG THE R300 RIGHT ONTO N1 ALONG N1 TO BEAUFORT WEST RIGHT ONTO R61 TO ABERDEEN, LEFT ONTO R57 TO GRAAF REINET RIGHT ONTO R61 TO QUEENSTOWN INTO CALDERWOOD STREET TO TAXI RANK IN CALDERWOOD STREET, QUEENSTOWN RIGHT INTO CATHCART STREET ALONG R61 TO TAXI RANK IN LADY FRERE AND RETURN ALONG THE SAME ROUTE. U84 GUGULETHU - BHIZANA

FROM GUGULETHU EYONA PUBLIC INTERCHANGE, RIGHT INTO STEVE BIKO STREET, LEFT INTO KLIPFONTEIN ROAD, RIGHT INTO DUINEFONTEIN ROAD, RIGHT ONTO N2 ALONG N2 LEFT ONTO R300 PROCEED STRAIGHT ALONG THE R300 RIGHT INTO N1 ALONG N1 TO BEAUFORT WEST RIGHT ONTO R61, LEFT ONTO N9 TO GRAAFF - REINET RIGHT ONTO N10 TO CRADOCK FROM N10 RIGHT ONTO R61 TO TARKASTAD RIGHT ONTO N6 TO QUEENSTOWN INTO CATHCART RIGHT INTO COFIMVABA INTO ENGCOBO INTO UMTATA LEFT ONTO N2 TO MOUNT AYLIFF RIGHT ONTO R61 TO BHIZANA AND RETURN ALONG THE SAME ROUTE.

U85 GUGULETHU - ELLIOTDALE (XHORHA)

FROM GUGULETHU EYONA PUBLIC INTERCHANGE, RIGHT INTO STEVE BIKO STREET, LEFT INTO KLIPFONTEIN ROAD, RIGHT INTO DUINEFONTEIN ROAD, RIGHT ONTO N2 ALONG N2 LEFT ONTO R300 PROCEED STRAIGHT ALONG THE R300 RIGHT ONTO N1 ALONG N1 TO BEAUFORT WEST RIGHT ONTO R61, LEFT ONTO N9 TO GRAAFF - REINET RIGHT ONTO N10 TO CRADOCK FROM N10 RIGHT ONTO R61 TO TARKASTAD RIGHT ONTO N6 TO QUEENSTOWN INTO CATHCART RIGHT ONTO R61 TO COFIMVABA RIGHT TO TSOMO INTO NGQAMAKHWE TO NDABAKAZI LEFT ONTO N2 TO BUTTERWORTH INTO IDUTYWA ALONG N2 RIGHT INTO VIEDGERSVILLE INTO MQANDULI TO ELLIOTDALE AND RETURN ALONG THE SAME ROUTE.

U86 GUGULETHU - MDANTSANE

FROM GUGULETHU EYONA PUBLIC INTERCHANGE, RIGHT INTO STEVE BIKO STREET, LEFT INTO KLIPFONTEIN ROAD, RIGHT INTO DUINEFONTEIN ROAD, RIGHT ONTO N2 ALONG N2 LTO MDANTSANE AND RETURN ALONG THE SAME ROUTE. U87 GUGULETHU - MDANTSANE

FROM GUGULETHU EYONA PUBLIC INTERCHANGE, RIGHT INTO STEVE BIKO STREET, LEFT INTO KLIPFONTEIN ROAD, RIGHT INTO DUINEFONTEIN ROAD, RIGHT ONTO N2 ALONG N2 LEFT ONTO R300 PROCEED STRAIGHT ALONG THE R300 RIGHT ONTO N1 ALONG N1 TO BEAUFORT WEST RIGHT ONTO R61, RIGHT ONTO R61 TO ABERDEEN RIGHT ONTO R63 TO KEISKAMMAHOEK PROCEED ALONG R352 TO TANDALA LEFT INTO N2 TO KING WILLIAMS TOWN, MDANTSANE AND RETURN ALONG THE SAME ROUTE. U88 GUGULETHU - MATATIELE

FROM GUGULETHU EYONA PUBLIC INTERCHANGE, RIGHT INTO STEVE BIKO STREET, LEFT INTO KLIPFONTEIN ROAD, RIGHT INTO DUINEFONTEIN ROAD, RIGHT ONTO N2 ALONG N2 LEFT ONTO R300 PROCEED STRAIGHT ALONG THE R300 RIGHT ONTO N1 ALONG N1 TO BEAUFORT WEST RIGHT ONTO R61, LEFT ONTO N9 TO GRAAFF - REINET ALONG N9 TO MIDDELBURG LEFT ONTO R56 TO STEYNBURG INTO MOLTENO INTO DODRECHT INTO INDWE INTO UGIE INTO MACLEAR LEFT ONTO R410 TO MOUNT FLETCHER TO MATATIELE AND RETURN ALONG THE SAME ROUTE. U89 GUGULETHU - TELLE BRIDGE

FROM GUGULETHU EYONA PUBLIC INTERCHANGE, RIGHT INTO STEVE BIKO STREET, LEFT INTO KLIPFONTEIN ROAD, RIGHT INTO DUINEFONTEIN ROAD, RIGHT ONTO N2 ALONG N2 LEFT ONTO R300 PROCEED STRAIGHT ALONG THE R300 RIGHT ONTO N1 ALONG N1 TO BEAUFORT WEST, THREE SISTERS, RICHMOND, COLESBERG, VENTERSTAD, BURGERSDORP, ALIWAL NORTH, LADY GREY RIGHT ONTO R393 TO STERKSPRUIT, PALMIET TO TELLE BRIDGE AND RETURN ALONG THE SAME ROUTE. U90 GUGULETHU - JOHANNESBURG

FROM GUGULETHU EYONA PUBLIC INTERCHANGE, RIGHT INTO STEVE BIKO STREET, LEFT INTO KLIPFONTEIN ROAD, RIGHT INTO DUINEFONTEIN ROAD, RIGHT ONTO N2 ALONG N2 LEFT ONTO R300 PROCEED STRAIGHT ALONG THE R300 RIGHT ONTO N1 ALONG N1 TO BEAUFORT WEST, THREE SISTERS LEFT ONTO N12 VICTORIA WEST, BRITSTOWN, HOPE TOWN, KIMBERLEY, WARENTON, BLOEMHOF, VENTERSDORP, POTCHEFSTROOM, JOHANNESBURG STRAIGHT TO PRETORIA AND RETURN ALONG THE SAME ROUTE. U91 GUGULETHU - DURBAN

FROM GUGULETHU EYONA PUBLIC INTERCHANGE, RIGHT INTO STEVE BIKO STREET, LEFT INTO KLIPFONTEIN ROAD, RIGHT INTO DUINEFONTEIN ROAD, RIGHT ONTO N2 ALONG N2 LEFT ONTO R300 PROCEED STRAIGHT ALONG THE R300 RIGHT ONTO N1 ALONG N1 TO BEAUFORT WEST INTO COLESBURG TO BLOEMFONTEIN INTO KOPIES INTO PARYS INTO VILLIERS INTO SPRINGS ONTO N3 INTO HARRISMITH ALONG N3 TO PIETERMARITZBURG INTO N3 VIA ETHEKWINI TO DURBAN AND RETURN ALONG THE SAME ROUTE. U92 GUGULETHU - DURBAN

FROM GUGULETHU EYONA PUBLIC INTERCHANGE, RIGHT INTO STEVE BIKO STREET, LEFT INTO KLIPFONTEIN ROAD, RIGHT INTO DUINEFONTEIN ROAD, RIGHT ONTO N2 ALONG N2 LEFT ONTO R300 PROCEED STRAIGHT ALONG THE R300 RIGHT ONTO N1 ALONG N1 TO BEAUFORT WEST RIGHT ONTO R61 ALONG R61 TO UMTATA LEFT ONTO N2 TO KOKSTAD INTO PORT SHEPSTONE ALONG N2 VIA XOPO INTO PIETERMARITZBURG TO DURBAN AND RETURN ALONG THE SAME ROUTE.

OP.8382156. (2) SIDLAYI MSAWENKOSI M ID NO 7401106238085. (3) DISTRICT: MALMESBURY. POSTAL ADDRESS: 1292 NQANQARHU STREET, WITSAND, ATLANTIS, 7349. (4) NEW APPLICATION. (5) 1 X 16 PASSENGERS. (6) THE CONVEYANCE OF OTHER. (7) AUTHORITY: CHARTER SERVICE

FROM PICK UP POINTS WITHIN A RADIUS OF 35 KILOMETRES FROM PLACE OF BUSINESS WHICH IS SITUATED AT 152 WITSAND SAXON WORLD, ATLANTIS TO POINTS WITHIN THE REPUBLIC OF SOUTH AFRICA AND RETURN ALONG THE SAME ROUTE.

OP.8382167. (2) MTILA NELISWA VIOLET NV ID NO 7008030731083. (3) DISTRICT: WYNBERG. POSTAL ADDRESS: 36 SUNSET STREET, ACACIA PARK, PHILLIPI, 7785 C/O KHAYA KENQA CATA LANGA MOMBRAY, 34 JUNGLE WALK, LANGA, 7455. (4) NEW APPLICATION. (5) 1 X 16 PASSENGERS. (6) THE CONVEYANCE OF OTHER. (7) AUTHORITY: CHARTER SERVICE

FROM PICK UP POINTS SITUATED WITHIN A RADIUS OF 50 KILOMETRES FROM PLACE OF BUSINESS SITUATED AT NO 36 SUNSET STREET, ACACIA PARK, PHILLIPI TP POINTS WITHIN THE REPUBLIC OF SOUTH AFRICA AND RETURN. SCHOLAR SERVICE

THE CONVEYANCE OF LEARNERS FROM THEIR PLACES OF RESIDENCE SITUATED IN PHILLIPI, GUGULETHU, NYANGA AND DELFT TO THEIR RESPECTIVE SCHOOLS NAMELY SOPHAKAMA PRIMARY SCHOOL AND RETURN. TIME TABLE

MORNING: 05H30 - 06H30 AFTERNOON: 14H30 - 16H30

OP.8382173. (2) JIKELA NDUMISO NICHOLAS NN ID NO 7107225478086. (3) DISTRICT: KUILSRIVIER. POSTAL ADDRESS: 38216 BUZA STREET, HARARE, KHAYELITSHA, 7784 C/O KHAYA KENQA CATA LANGA MOMBRAY, 34 JUNGLE WALK, LANGA, 7455. (4) ADDITIONAL AUTHORITY, PERMIT NO. 1853068/0 FROM JIKELA NDUMISO NICHOLAS NN (15 X PASSENGERS, DISTRICT: KUILSRIVIER). (5) 1 X 15 PASSENGERS. (6) THE CONVEYANCE OF TAXI PASSENGERS. (7) AUTHORITY:

Permit No. 1853068/0 ADDITIONAL AUTHORITY

ADDITIONAL ADTITIC

Q78 MFULENI - IDUTYWA

FROM MFULENI TAXI RANK IN MAIN ROAD LEFT INTO EERSTERIVER WAY LEFT INTO ROTTERDAM ROAD LEFT INTO MIDDLE ROAD RIGHT ONTO R300 ONTO N1 ALONG INTO BEAUFORT WEST RIGHT ONTO R61, COFIMVABA TURN RIGHT TO TSOMO, MGQAMAKWE, BUTTERWORTH, IDUTYWA AND RETURN ALONG THE SAME ROUTE. P95 MFULENI - GATYANA

FROM MFULENI TAXI RANK IN EERSTE RIVER THEN LEFT INTO HINDLE ROAD RIGHT ONTO R300 ONTO N1 ALONG GRAAFF REINET, CRADOCK, TARKASTAD, QUEENSTOWN PASS THROUGH TURN LEFT OVER THE BRIDGE INTO COFIMVABA RIGHT INTO TSOMO ALONG NGQAMAKHWE, NDABKAZI, GCUMA, IDUTYWA UNTIL GATYANA AND RETURN TO THE SAME PLACE.

D89 MFULENI - EAST LONDON

FROM TAXI RANK IN MAIN ROAD MFULENI, INTO MAIN ROAD, LEFT INTO EERSTE RIVER WAY, LEFT INTO ROTTERDAM ROAD, LEFT INTO HINDLE ROAD, RIGHT ONTO R300, ONTO N1, ALONG N1 TO BEAUFORT WEST, RIGHT INTO R61, ALONG R61 TO EAST LONDON AND RETURN ALONG THE SAME ROUTE. E57 MFULENI - PORT ELIZABETH

FROM TAXI RANK IN MFULENI, INTO MAIN ROAD, RIGHT INTO EERSTE RIVER WAY, LEFT ONTO N2, ALONG N2 TO PORT ELIZABETH, LEFT INTO IBHAYI, OVER UITENHAGE ROAD, INTO NTSHEKISA ROAD, LEFT INTO NORBONGO ROAD TO TAXI RANK AT NJOLI SQUARE PORT ELIZABETH AND RETURN ALONG THE SAME ROUTE. E56 MFULENI - MACLEAR

FROM TAXI RANK IN MFULENI, INTO MAIN ROAD, LEFT INTO EERSTE RIVER WAY, LEFT INTO ROTTERDAM ROAD, LEFT INTO HINDLE ROAD, RIGHT ONTO R300, ONTO N1, ALONG N1 TO HANOVER, RIGHT INTO R56, ALONG R56 TO TAXI RANK IN MACLEAR AND RETURN ALONG THE SAME ROUTE. E55 MFULENI - UMTATA

FROM TAXI RANK IN MFULENI, INTO MAIN ROAD, LEFT INTO EERSTE RIVER WAY, LEFT INTO ROTTERDAM ROAD, LEFT INTO HINDLE ROAD, RIGHT ONTO R300, ONTO N1, ALONG N1 TO BEAUFORT WEST, RIGHT INTO R61, ALONG R61 TO UMTATA WHICH BECOMES MAIN ROAD UMTATA, TO TAXI RANK IN MAIN ROAD UMTATA AND RETURN ALONG THE SAME ROUTE.

T83 MFULENI - EAST LONDON

FROM MFULENI PUBLIC TRANSPORT INTERCHANGE, SITUATED C/O MFULENI MAIN ROAD AND NQUBELANI ROAD, RIGHT INTO MFULENI MAIN ROAD, LEFT INTO EERSTE RIVER WAY, LEFT INTO FAURE - KLIPFONTEIN ROAD, LEFT INTO HINDLE ROAD, RIGHT ONTO THE R300, ONTO THE N1 PROCEED ALONG THE N1 TO BEAUFORT WEST, RIGHT INTO R61 TOWARDS GRAAFF - REINET, TURN RIGHT INTO PORT ELIZABETH, THROUGH JANSENVILLE, SOMERSET EAST, ADELAIDE, ALICE, FORT BEAUFORT, MADALA, KING WILLIAMS TOWN, BISHO, MDANTSHANE, EAST LONDON AND RETURN ALONG THE SAME ROUTE.

T84 MFULENI - WILLOWVALE

FROM MFULENI PUBLIC TRANSPORT INTERCHANGE, SITUATED C/O MFULENI MAIN ROAD AND NQUBELANI ROAD, RIGHT INTO MFULENI MAIN ROAD, LEFT INTO EERSTE RIVER WAY, LEFT INTO FAURE - KLIPFONTEIN ROAD,LEFT INTO HINDLE ROAD, RIGHT ONTO THE R300, ONTO THE N1 PROCEED ALONG THE N1 TO BEAUFORT WEST, RIGHT INTO R61 COFIMVABA, TURN RIGHT INTO TSOMO, NGQAMAKWE, BUTTERWORTH, IDUTYWA, TURN RIGHT R410 GATYANE, SHUNSHINE RAND WILLOWVALE AND RETURN. M56 MFULENI - TSOLO

FROM MFULENI VIA PAARL, WORCESTER, TOUWSRIVER, LAINGSBURG, LEEU-GAMKA, BEAUFORT-WEST, THREE SISTERS, RICHMOND, MIDDLEBURG, STEYNSBURG, MOLTENO, DORDRECHT, INDWE, ELLIOT, MACLEAR TO REPUBLIC OF SOUTH AFRICAS/TRANSKEI BORDER AT TSOLO AND RETURN: SUBJECT TO THE CONDITION THAT NO PERSONS MAY BE PICKED UP ON THE FORWARD JOURNEY AFTER LEAVING MFULENI AND ON THE RETURN JOURNEY NO PERSONS MAY BE SET DOWN BEFORE REACHING MFULENI. M54 MFULENI - EAST LONDON VIA KING WILLIAM'S TOWN

FROM MFULENI VIA SOMERSET WEST, SWELLENDAM, RIVERSDALE, GEORGE, KNYSNA,

HUMANSDORP, PORT ELIZABETH, GRAHAMSTOWN TO RSA/CISKEI BORDER AT FISH RIVER NEAR PEDDIE AND FROM RSA/CISKEI BORDER AT RAYI TO EAST LONDON VIA KING WILLIAM'S TOWN AND RETURN SUBJECT TO THE CONDITION THAT: 1)NO PERSONS MAY BE PICKED UP ON THE FORWARD JOURNEY AFTER LEAVING MFULENI 2)ON THE RETURN JOURNEY NO PERSONS MAY BE SET DOWN BEFORE REACHING MFULENI.

OP.8382181. (2) ABRAVOO TRADING ID NO 200513663123. (3) DISTRICT: CAPE TOWN. POSTAL ADDRESS: G6 RUSKIN VILLAS, RUSKIN ROAD, PARKLANDS, 7441. (4) NEW APPLICATION. (5) 1 X 4 PASSENGERS. (6) THE CONVEYANCE OF OTHER. (7) AUTHORITY: METERED TAXI SERVICE

WITH A PICK UP RADIUS OF 20 KILOMETES FROM PLACE OF BUSINESS WHICH IS SITUATED AT G6 RUSKIN VILLAS PARKLANDS TO POINTS WITHIN A RADIUS OF 35 KILOMETRES AND RETURN. TARIFFS ------START (FLAG FALL)......R2, 00 FOR EACH KILOMETRE.....R10, 00

WAITING TIME FOR EVERY HOUR WAITING TIME.....R48, 00 (ONLY TO BE CHARGED WHEN THE HIRER REQUESTED THE TAXI TO WAIT) LUGGAGE

FOR THE FIRST 25 KILOGRAMSNO CHARGE FOR EVERY EXTRA 25 KILOGRAMS OR PART THEREOF ... R1, 00

OP.8382182. (2) ABRAVOO TRADING ID NO 200513663123. (3) DISTRICT: CAPE TOWN. POSTAL ADDRESS: G6 RUSKIN VILLAS, RUSKIN ROAD, PARKLANDS, 7441. (4) NEW APPLICATION. (5) 1 X 4 PASSENGERS. (6) THE CONVEYANCE OF OTHER. (7) AUTHORITY: METERED TAXI SERVICE

WITH A PICK UP RADIUS OF 20 KILOMETES FROM PLACE OF BUSINESS WHICH IS SITUATED AT G6 RUSKIN VILLAS PARKLANDS TO POINTS WITHIN A RADIUS OF 35 KILOMETRES AND RETURN. TARIFFS

START (FLAG FALL).....R2, 00 FOR EACH KILOMETRE.....R10, 00 WAITING TIME FOR EVERY HOUR WAITING TIME.....R48, 00 (ONLY TO BE CHARGED WHEN THE HIRER REQUESTED THE TAXI TO WAIT) LUGGAGE

FOR THE FIRST 25 KILOGRAMSNO CHARGE FOR EVERY EXTRA 25 KILOGRAMS OR PART THEREOF ... R1, 00

OP.8382189. (2) NYAMAKAZI THEMBINKOSI T ID NO 7806067069081. (3) DISTRICT: BELLVILLE. POSTAL ADDRESS: 27650 TRONI STREET, WALLACEDENE, KRAAIFONTEIN, 7570. (4) NEW APPLICATION. (5) 1 X 15 PASSENGERS. (6) THE CONVEYANCE OF OTHER. (7) AUTHORITY: CHARTER SERVICE

FROM PICK UP POINTS WITHIN A RADIUS OF 35 KILOMETRES FROM PLACE OF BUSINESS SITUATED AT 27650 TRONI STREET, KRAAIFONTEIN TO POINTS WITHIN REPUBLIC OF SOUTH AFRICA AND RETURN

OP.8382197. (2) LEBAEA CHRISTO MOEKETSI DALLAS CMD ID NO 8111085257084. (3) DISTRICT: WORCESTER. POSTAL ADDRESS: 9 MTWAZI ROAD, ZWELETHEMBA, WORCESTER, 6850 C/O WORCESTER UNITED TAXI ASSO P.O. BOX 545, WORCESTER, 6849. (4) NEW APPLICATION. (5) 1 X 16 PASSENGERS. (6) THE CONVEYANCE OF TAXI PASSENGERS. (7) AUTHORITY: 6MINIBUS TAXI-TYPE SERVICE

6 GUGULETU - SEA POINT

FROM EYONA TAXI RANK AT GUGULETU, RIGHT INTO NY 1, LEFT INTO NY 3, LEFT INTO NY 78, BACK INTO NY 3, LEFT INTO NY 1, LEFT INTO NY 75, RIGHT INTO NY 72, RIGHT INTO LANSDOWNE ROAD, RIGHT INTO DUINEFONTEIN ROAD, LEFT INTO SETTLERS WAY, ALONG EASTERN BOULEVARD, LEFT INTO OSWALD PIROW ROAD, RIGHT TO DROP -OFF AT TOP DECK CAPE TOWN RAILWAY STATION, LEFT INTO OSWALD PIROW ROAD, LEFT INTO HERTZOG BOULEVARD, LEFT INTO HEERENGRACHT, RIGHT INTO STRAND STREET, RIGHT INTO CHIAPPINI STREET, LEFT INTO SOMERSET ROAD, ALONG SOMERSET ROAD WHICH BECOMES MAIN ROAD TO REGENT STREET SEA POINT (DROP-OFF ONLY) AND RETURN ALONG THE SAME ROUTE SUBJECT TO THE CONDITION THAT PASSENGERS MAY ONLY BE PICKED UP ON THE RETURN JOURNEY AT TOP DECK CAPE TOWN RAILWAY STATION. 992 ZWELENTEMBA - WORCESTER

FROM TAXI RANK AT ZWELENTEMBA, INTO POLLET DRIVE, LEFT INTO HIGH STREET. LEFT INTO GREY STREET, RIGHT INTO RUSSELL STREET, LEFT INTO PORTER STREET, LEFT INTO DURBAN STREET, RIGHT INTO GREY STREET TO TAXI RANK AT MUNNIKS ENGINE CENTRE WORCESTER AND RETURN VIA DURBAN STREET, LEFT INTO VAN RIEBEECK STREET, RIGHT INTO HIGH STREET, RIGHT INTO POLLET DRIVE, LEFT INTO MAYINJANA AVENUE, RIGHT INTO NDZITSHE ROAD, RIGHT INTO FULANG STREET, RIGHT INTO MAKOALA ROAD, RIGHT INTO THEOHA AVENUE TO RANK AT ZWELENTEMBA. H65 RAWSONVILLE - SLANGHOEK

FROM RAWSONVILLE POST OFFICE INTO RIEBEECK STREET LEFT ONTO THE DR1398 ROUTE CROSS THE OLD N1 TO SLANGHOEK AND RETURN. H66 RAWSONVILLE - VOORSORG - LOUWSHOEK

FROM RAWSONVILLE POST OFFICE CROSS INTO RIEBEECK STREET ONTO THE R43 WORCESTER ROAD, RIGHT WITH DR1389 TO VOORSORG AND LOUWSHOEK AND RETURN. H67 RAWSONVILLE - GOUDINI

FROM RAWSONVILLE POST OFFICE CROSS INTO RIEBEECK STREET CROSS INTO OLD N1 TILL MAIN ROAD 298 GOUDINI AND RETURN. H68 RAWSONVILLE - WORCESTER

FROM RAWSONVILLE POST OFFICE INTO RIEBEECK STREET TO WORCESTER WITH R43 WHICH BECOMES DURBAN STREET RIGHT INTO GREY STREET TO TAXI RANK AT MUNNIKS ENGIN CENTRE, WORCESTER AND RETURN. 972 WORCESTER - WORCESTER

FROM TAXI RANK AT MUNNIKENJIN CENTRE WORCESTER TO BLOCHS INTO DURBAN STREET TO OK BAZAARS INTO MAIN STREET INTO GREY STREET LEFT INTO ALLISTER ROAD STRAIGHT INTO WEST MINISTER STREET LEFT INTO EXCELSIOR ROAD RIGHT INTO FISCHER STREET RIGHT INTO MARK STREET RIGHT INTO DANIEL STREET LEFT INTO SPRINGVELD STREET LEFT NEETLING STREET LEFT INTO HUYSTEEN STREET RIGHT INTO VILJOEN STREET LEFT INTO HOOG STREET AND RETURN TO MUNNIKSENJIN CENTRE RETURN INTO DURBAN STREET DOWN INTO LE SEUER STREET RIGHT INTO SAMPSON STREET INTO VILLIERSDORP ROAD RIGHT INTO ALBATROS STREET LEFT INTO FISANT STREET RIGHT INTO ALBATROS STREET LEFT INTO VILLIERSDORP ROAD RIGHT INTO DURBAN STREET AND RETURN TO MUNNIKSENJIN CENTRE. A87 WORCESTER - BELLVILLE

FROM TAXI RANK AT TULBACH STREET WORCESTER INTO TRAPPE STREET RIGHT INTO TRAPPE STREET TILL N1 INTERSECTION LEFT ONTO N1 ALONG N1 THROUGH THE TUNNEL TILL BELLVILLE/DURBANVILLE TURN OFF LEFT INTO INTO DURBAN ROAD ALONG DURBAN ROAD LEFT INTO STASIE ROAD TILL TAXI RANK AT BELLVILLE AND RETURN ALONG THE SAME ROUTE.

OP.8382198. (2) KLAAS SINDISWA VERONICA SV ID NO 6805140613080. (3) DISTRICT: WORCESTER. POSTAL ADDRESS: 147 KATLAGTER STRRAT, AVAN PARK, WORCESTER, 6850 C/O WORCESTER UNITED TAXI ASSO P.O. BOX 545, WORCESTER, 6849. (4) NEW APPLICATION. (5) 1 X 16 PASSENGERS. (6) THE CONVEYANCE OF TAXI PASSENGERS. (7) AUTHORITY: MINIBUS TAXI-TYPE SERVICE

C39 WORCESTER - QUEENSTOWN

FROM TAXI RANK IN TULBAGH STREET WORCESTER, RIGHT INTO TULBAGH STREET, LEFT INTO BARING STREET, LEFT INTO KERK STREET, LEFT INTO RIEBEECK STREET, RIGHT ONTO N1, ALONG N1 TO BEAUFORT WEST, IN DONKIN STREET, RIGHT INTO VOORTEKKER STREET, INTO R61, ALONG R61 TO ABERDEEN, LEFT ONTO R57 TO GRAAFF REINET, INTO KOLLEGE STREET TO CHURCH STREET GRAAFF REINET, RIGHT TO CALEDON STREET, ALONG R57, THEN ALONG THE R61 TO CRADOCK, INTO MORTIMER STREET CRADOCK, ALONG R32 TO COOKHOUSE, BACK ALONG R32 TO CRADOCK, THEN ALONG R61 TO QUEENSTOWN, RIGHT INTO ROBERTSON ROAD, RIGHT INTO CALDERWOOD STREET TO TAXI RANK IN CALDERWOOD STREET QUEENSTOWN AND RETURN ALONG THE SAME ROUTE. C48 WORCESTER - STERKSPRUIT

FROM TAXI RANK IN TULBAGH STREET WORCESTER, RIGHT INTO TULBAGH STREET, LEFT INTO BARING STREET, LEFT INTO KERK STREET, LEFT INTO RIEBEECK STREET, RIGHT ONTO N1, ALONG N1 TO COLESBERG, RIGHT ONTO R58, ALONG R58 TO LADY GREY, INTO R605 TO TAXI RANK IN STERKSPRUIT AND RETURN ALONG THE SAME ROUTE. F5 WORCESTER - MDANTSANE

FROM TAXI RANK IN TULBAGH STREET WORCESTER, LEFT INTO TULBAGH STREET, RIGHT INTO BARING STREET, LEFT INTO KERK STREET, LEFT INTO RIEBEECK STREET, RIGHT ONTO N1, ALONG N1 TO BEAUFORT WEST, RIGHT INTO R61, ALONG R61 TOWARDS GRAAFF REINETTE, TURN RIGHT TO PPORT ELIZABETH, THROUGH JANSENVILLE, SOMERSET EAST, ADELAIDE, FORT BEAUFORT, MADALA, ALICE, KING WILLIAMS TOWN TO MDANTSANE AND RETURN ALONG THE SAME ROUTE. E82 WORCESTER - UMTATA

FROM TAXI RANK IN TULBAGH STREET WORCESTER, LEFT INTO TULBAGH STREET, RIGHT INTO BARING STREET, LEFT INTO KERK STREET, LEFT INTO RIEBEECK STREET, RIGHT ONTO N1, ALONG N1 TO BEAUFORT WEST, IN DONKIN STREET, RIGHT INTO VOORTEKKER STREET, INTO R61, ALONG R61 TO ABERDEEN, LEFT ONTO R57 TO GRAAFF REINET, INTO KOLLEGE STREET TO CHURCH STREET GRAAFF REINET, RIGHT TO CALEDON STREET, ALONG R57, THEN ALONG THE R61 TO CRADOCK, INTO MORTIMER STREET CRADOCK, ALONG R32 TO COOKHOUSE, BACK ALONG R32 TO CRADOCK, THEN ALONG R61 TO QUEENSTOWN, RIGHT INTO ROBERTSON ROAD, RIGHT INTO CALDERWOOD STREET TO TAXI RANK IN CALDERWOOD STREET QUEENSTOWN, RIGHT INTO CATHCART ROAD, ALONG R61 TO TAXI RANK IN UMTATA AND RETURN ALONG THE SAME ROUTE. S10 WORCESTER - RAWSONVILLE

FROM WORCESTER MUNNIKS ENGIN CENTRE TAXI RANK RIGHT INTO GREY STREET RIGHT INTO DURBAN STREET ONTO R43 TO TAXI RANK IN RIEBEECK STREET, RAWSONVILLE POST OFFICE AND RETURN ALONG THE SAME ROUTE. H65 RAWSONVILLE - SLANGHOEK

FROM RAWSONVILLE POST OFFICE INTO RIEBEECK STREET LEFT ONTO THE DR1398 ROUTE CROSS THE OLD N1 TO SLANGHOEK AND RETURN. H66 RAWSONVILLE - VOORSORG - LOUWSHOEK

FROM RAWSONVILLE POST OFFICE CROSS INTO RIEBEECK STREET ONTO THE R43 WORCESTER ROAD, RIGHT WITH DR1389 TO VOORSORG AND LOUWSHOEK AND RETURN. H67 RAWSONVILLE - GOUDINI

FROM RAWSONVILLE POST OFFICE CROSS INTO RIEBEECK STREET CROSS INTO OLD N1 TILL MAIN ROAD 298 GOUDINI AND RETURN. H68 RAWSONVILLE - WORCESTER

FROM RAWSONVILLE POST OFFICE INTO RIEBEECK STREET TO WORCESTER WITH R43

WHICH BECOMES DURBAN STREET RIGHT INTO GREY STREET TO TAXI RANK AT MUNNIKS ENGIN CENTRE, WORCESTER AND RETURN. R88 WORCESTER - DE WET

FROM TAXI RANK AT MUNNIK ENGIN CENTRE AT GREY STREET WORCESTER INTO ADDERLEY STREET RIGHT INTO HOOG STREET LEFT INTO N1 TILL DE WET AND RETURN LEFT CROSS N1 TURN LEFT CROSS THE BRIDGE AND SERVICE THE SURROUNDED FARMS OVERHEK FARMS AND RETURN ALONG THE SAME ROUTE TO MUNNIK ENGIN CENTRE AT GREY STREET WORCESTER. R89 WORCESTER - NUY

VANAF TAXI HOU AREA GELEE TE MUNNIKS ENJIN SENTRUM TE GREYSTRAAT WORCESTER REGS IN DURBANSTRAAT REGS IN R60 TOT BY NUY, LINKS TOT IN NUY PLASE EN TERUG TOT BY OVERHEK, LINKS TOT BY AANDEDOORNS PLASE IN R43 REGS IN AANDEDOORNS PAD GREYSTRAAT LINKS DURBANSTRAAT TOT BY BLOCK IN DURBANSTRAAT EN TERUG.

R90 WORCESTER - BOSSIESVELD

FROM TAXI RANK AT MUNNIK ENGIN CENTRE AT GREY STREET WORCESTER LEFT INTO DURBAN STREET LEFT ONTO R43 VILLIERSDORP PAN AANDEDOONS, KWAGGASKLOOF, MODDERGATE STETEIN TILL BOSSIESVELD FARMS AND RETURN WITH SAME ROUTE. R91 WORCESTER - HAMANSHOF SHOP

FROM TAXI RANK AT MUNNIK ENGIN CENTRE AT GREY STREET WORCESTER LEFT INTO GREY STREET INTO AANDEDOORNS ROAD LEFT ONTO R43 TO VILLIERSDORP LEFT ONTO THE P1349 ROAD TILL HAMANSHOF SHOP AND RETURN ALONG THE SAME ROUTE RIGHT ONTO THE 01357 ROAD TO ALFALFA FARMS, HOUMOET FARMS AND RETURN ALONG THE SAME ROUTE.

X32 WORCESTER - VILLIERSDORP

FROM BACK OF KC FRUITS IN DURBAN STREET, LEFT INTO DURBAN STREET, LEFT INTO R43 TO VILLIERSDORP TAXI RANK AND RETURN ON THE SAME ROUTE.

OP.8382200. (2) KLINK CHARLTON VICTOR CV ID NO 7004165240081. (3) DISTRICT: WORCESTER. POSTAL ADDRESS: TAAMBAY STRAAT 23, ROODEWAL, WORCESTER, 6850 C/O WORCESTER UNITED TAXI ASSO P.O. BOX 545, WORCESTER, 6849. (4) CHANGE OF PARTICULARS, PERMIT NO. 1808307/1 FROM KLINK CHARLTON VICTOR CV (15 X PASSENGERS, DISTRICT: WORCESTER). (5) 1 X 15 PASSENGERS. (6) THE CONVEYANCE OF TAXI PASSENGERS. (7) AUTHORITY:

Permit No. 1808307/1 ADDITIONAL AUTHORITY

MINIBUS TAXI-TYPE SERVICE

H67 RAWSONVILLE - GOUDINI

FROM RAWSONVILLE POST OFFICE CROSS INTO RIEBEECK STREET CROSS INTO OLD N1 TILL MAIN ROAD 298 GOUDINI AND RETURN. R86 WORCESTER - BRANDWACHT

FROM TAXI RANK AT MUNNIK ENGIN CENTRE AT GREY STREET LEFT INTO HOOG STREET RIGHT INTO TRAPPER STREET TILL N1 INTERSECTION CROSS N1 TO BRANDWACHT TILL BRANDWACHT AND RETURN. R87 WORCESTER - BREERIVIER

FROM TAXI RANK AT MUNNIK ENGIN CENTRE AT GREY STREET LEFT INTO RUSSEL STREET RIGHT INTO NAPIER STREET LEFT INTO HOOG STREET RIGHT INTO TRAPPER STREET TILL N1 INTERSECTION LEFT ONTO N1 RIGHT ONTO R43 TO OLIFANTSBERG GOUDINI BOTHASHAL BREERIVER AND RETURN. R88 WORCESTER - DE WET

FROM TAXI RANK AT MUNNIK ENGIN CENTRE AT GREY STREET WORCESTER INTO ADDERLEY STREET RIGHT INTO HOOG STREET LEFT INTO N1 TILL DE WET AND RETURN

LEFT CROSS N1 TURN LEFT CROSS THE BRIDGE AND SERVICE THE SURROUNDED FARMS OVERHEK FARMS AND RETURN ALONG THE SAME ROUTE TO MUNNIK ENGIN CENTRE AT GREY STREET WORCESTER. R89 WORCESTER - NUY

VANAF TAXI HOU AREA GELEE TE MUNNIKS ENJIN SENTRUM TE GREYSTRAAT WORCESTER REGS IN DURBANSTRAAT REGS IN R60 TOT BY NUY, LINKS TOT IN NUY PLASE EN TERUG TOT BY OVERHEK, LINKS TOT BY AANDEDOORNS PLASE IN R43 REGS IN AANDEDOORNS PAD GREYSTRAAT LINKS DURBANSTRAAT TOT BY BLOCK IN DURBANSTRAAT EN TERUG.

R90 WORCESTER - BOSSIESVELD

FROM TAXI RANK AT MUNNIK ENGIN CENTRE AT GREY STREET WORCESTER LEFT INTO DURBAN STREET LEFT ONTO R43 VILLIERSDORP PAN AANDEDOONS, KWAGGASKLOOF, MODDERGATE STETEIN TILL BOSSIESVELD FARMS AND RETURN WITH SAME ROUTE. R91 WORCESTER - HAMANSHOF SHOP

FROM TAXI RANK AT MUNNIK ENGIN CENTRE AT GREY STREET WORCESTER LEFT INTO GREY STREET INTO AANDEDOORNS ROAD LEFT ONTO R43 TO VILLIERSDORP LEFT ONTO THE P1349 ROAD TILL HAMANSHOF SHOP AND RETURN ALONG THE SAME ROUTE RIGHT ONTO THE 01357 ROAD TO ALFALFA FARMS, HOUMOET FARMS AND RETURN ALONG THE SAME ROUTE.

C39 WORCESTER - QUEENSTOWN

FROM TAXI RANK IN TULBAGH STREET WORCESTER, RIGHT INTO TULBAGH STREET, LEFT INTO BARING STREET, LEFT INTO KERK STREET, LEFT INTO RIEBEECK STREET, RIGHT ONTO N1, ALONG N1 TO BEAUFORT WEST, IN DONKIN STREET, RIGHT INTO VOORTEKKER STREET, INTO R61, ALONG R61 TO ABERDEEN, LEFT ONTO R57 TO GRAAFF REINET, INTO KOLLEGE STREET TO CHURCH STREET GRAAFF REINET, RIGHT TO CALEDON STREET, ALONG R57, THEN ALONG THE R61 TO CRADOCK, INTO MORTIMER STREET CRADOCK, ALONG R32 TO COOKHOUSE, BACK ALONG R32 TO CRADOCK, THEN ALONG R61 TO QUEENSTOWN, RIGHT INTO ROBERTSON ROAD, RIGHT INTO CALDERWOOD STREET TO TAXI RANK IN CALDERWOOD STREET QUEENSTOWN AND RETURN ALONG THE SAME ROUTE. C48 WORCESTER - STERKSPRUIT

FROM TAXI RANK IN TULBAGH STREET WORCESTER, RIGHT INTO TULBAGH STREET, LEFT INTO BARING STREET, LEFT INTO KERK STREET, LEFT INTO RIEBEECK STREET, RIGHT ONTO N1, ALONG N1 TO COLESBERG, RIGHT ONTO R58, ALONG R58 TO LADY GREY, INTO R605 TO TAXI RANK IN STERKSPRUIT AND RETURN ALONG THE SAME ROUTE. S10 WORCESTER - RAWSONVILLE

FROM WORCESTER MUNNIKS ENGIN CENTRE TAXI RANK RIGHT INTO GREY STREET RIGHT INTO DURBAN STREET ONTO R43 TO TAXI RANK IN RIEBEECK STREET, RAWSONVILLE POST OFFICE AND RETURN ALONG THE SAME ROUTE. C43 WORCESTER - IDUTYWA

FROM TAXI RANK IN TULBAGH STREET WORCESTER, RIGHT INTO TULBAGH STREET, LEFT INTO BARING STREET, OVER KERK STREET, LEFT INTO HIGH STREET, RIGHT ONTO R60 THROUGH ROBERTSON AND ASHTON, RIGHT TO SWELLENDAM, LEFT ONTO N2, ALONG N2 TO COLCHESTER, RIGHT INTO R72 TO EAST LONDON, LEFT ONTO N2 TO IDUTYWA AND RETURN ALONG THE SAME ROUTE. X32 WORCESTER - VILLIERSDORP

FROM BACK OF KC FRUITS IN DURBAN STREET, LEFT INTO DURBAN STREET, LEFT INTO R43 TO VILLIERSDORP TAXI RANK AND RETURN ON THE SAME ROUTE. F5 WORCESTER - MDANTSANE

FROM TAXI RANK IN TULBAGH STREET WORCESTER, LEFT INTO TULBAGH STREET, RIGHT INTO BARING STREET, LEFT INTO KERK STREET, LEFT INTO RIEBEECK STREET, RIGHT ONTO N1, ALONG N1 TO BEAUFORT WEST, RIGHT INTO R61, ALONG R61 TOWARDS GRAAFF REINETTE, TURN RIGHT TO PPORT ELIZABETH, THROUGH JANSENVILLE, SOMERSET EAST, ADELAIDE, FORT BEAUFORT, MADALA, ALICE, KING WILLIAMS TOWN TO MDANTSANE AND RETURN ALONG THE SAME ROUTE. C40 WORCESTER - COFFEE BAY

FROM TAXI RANK IN TULBAGH STREET WORCESTER, RIGHT INTO TULBAGH STREET, LEFT INTO BARING STREET, LEFT INTO KERK STREET, LEFT INTO RIEBEECK STREET, RIGHT ONTO N1, ALONG N1 TO BEAUFORT WEST, IN DONKIN STREET, RIGHT INTO VOORTEKKER STREET, INTO R61, ALONG R61 TO ABERDEEN, LEFT ONTO R57 TO GRAAFF REINET, INTO KOLLEGE STREET TO CHURCH STREET GRAAFF REINET, RIGHT TO CALEDON STREET, ALONG R57, THEN ALONG THE R61 TO CRADOCK, INTO MORTIMER STREET CRADOCK, ALONG R32 TO COOKHOUSE, BACK ALONG R32 TO CRADOCK, THEN ALONG R61 TO AUEENSTOWN, RIGHT INTO ROBERTSON ROAD, RIGHT INTO CALDERWOOD STREET TO TAXI RANK IN CALDERWOOD STREET QUEENSTOWN, RIGHT INTO CATHCART ROAD, ALONG R61 THROUGH COFIMVABA, ENCOBO, UMTATA TO COFFEE BAY AND RETURN ALONG THE SAME ROUTE.

C41 WORCESTER - CALA

FROM TAXI RANK IN TULBAGH STREET WORCESTER, RIGHT INTO TULBAGH STREET, LEFT INTO BARING STREET, LEFT INTO KERK STREET, LEFT INTO RIEBEECK STREET, RIGHT ONTO N1, ALONG N1 TO BEAUFORT WEST, IN DONKIN STREET, RIGHT INTO VOORTEKKER STREET, INTO R61, ALONG R61 TO GRAAFF REINETT, ALONG R63 TO DIMBAZA, ONTO N2 TO KING WILLIAM'S TOWN, ALONG R30 TO QUEENSTOWN, ALONG R393 TO CALA AND RETURN ALONG THE SAME ROUTE. C42 WORCESTER - MOUNT FLETCHER

FROM TAXI RANK IN TULBAGH STREET WORCESTER, RIGHT INTO TULBAGH STREET, LEFT INTO BARING STREET, LEFT INTO KERK STREET, LEFT INTO RIEBEECK STREET, RIGHT ONTO N1, ALONG N1 TO HANOVER, RIGHT INTO R32 TO MIDDLEBURG, ALONG THE R56 TO MACLEAR, RIGHT ON R396 TO TSOLO, LEFT ONTO N2 TO HARDING, RETURN ONTO N2 TO KOKSTAD, ONTO R56 TO MOUNT FLETCHER AND RETURN ALONG THE SAME ROUTE. C43 WORCESTER - IDUTYWA

FROM TAXI RANK IN TULBAGH STREET WORCESTER, RIGHT INTO TULBAGH STREET, LEFT INTO BARING STREET, OVER KERK STREET, LEFT INTO HIGH STREET, RIGHT ONTO R60 THROUGH ROBERTSON AND ASHTON, RIGHT TO SWELLENDAM, LEFT ONTO N2, ALONG N2 TO COLCHESTER, RIGHT INTO R72 TO EAST LONDON, LEFT ONTO N2 TO IDUTYWA AND RETURN ALONG THE SAME ROUTE. C44 WORCESTER - DORDRECHT

FROM TAXI RANK IN TULBAGH STREET WORCESTER, RIGHT INTO TULBAGH STREET, LEFT INTO BARING STREET, LEFT INTO KERK STREET, LEFT INTO RIEBEECK STREET, RIGHT ONTO N1, ALONG N1 TO BEAUFORT WEST, IN DONKIN STREET, RIGHT INTO VOORTEKKER STREET, INTO R61, ALONG R61 TO ABERDEEN, LEFT ONTO R57 TO GRAAFF REINET, INTO KOLLEGE STREET TO CHURCH STREET GRAAFF REINET, RIGHT TO CALEDON STREET, ALONG R57, THEN ALONG THE R61 TO CRADOCK, INTO MORTIMER STREET CRADOCK, ALONG R32 TO COOKHOUSE, LEFT ONTO R61 THROUGH TARKASTAD, LEFT INTO CATHCART ROAD, LEFT TO DORDRECHT TO TAXI RANK AT DORDRECHT AND RETURN ALONG THE SAME ROUTE.

C45 WORCESTER - INDWE

FROM TAXI RANK IN TULBAGH STREET WORCESTER, RIGHT INTO TULBAGH STREET, LEFT INTO BARING STREET, LEFT INTO KERK STREET, LEFT INTO RIEBEECK STREET, RIGHT ONTO N1, ALONG N1 TO HANOVER, RIGHT INTO R32 TO MIDDELBURG, INTO R56 TO LADY FRERE, INTO R396 TO TAXI RANK IN INDWE AND RETURN ALONG THE SAME ROUTE.

C46 WORCESTER - KING WILLIAMSTOWN

FROM TAXI RANK IN TULBAGH STREET WORCESTER, RIGHT INTO TULBAGH STREET, LEFT INTO BARING STREET, OVER KERK STREET, LEFT INTO HIGH STREET, RIGHT ONTO R60 THROUGH ROBERTSON AND ASHTON, RIGHT TO SWELLENDAM, LEFT ONTO N2, ALONG N2 TO TAXI RANK IN KING WILLIAMSTOWN AND RETURN ALONG THE SAME ROUTE. C47 WORCESTER - BUTTERWORTH

FROM TAXI RANK IN TULBAGH STREET WORCESTER, RIGHT INTO TULBAGH STREET, LEFT INTO BARING STREET, LEFT INTO KERK STREET, LEFT INTO RIEBEECK STREET, RIGHT ONTO N1, ALONG N1 TO BEAUFORT WEST, IN DONKIN STREET, RIGHT INTO VOORTEKKER STREET, INTO R61, ALONG R61 TO ABERDEEN, LEFT ONTO R57 TO GRAAFF-REINET, ALONG R57 TO TAXI RANK IN WELLOW VALLEY STREET BUTTERWORTH AND RETURN ALONG THE SAME ROUTE.

E82 WORCESTER - UMTATA

FROM TAXI RANK IN TULBAGH STREET WORCESTER, LEFT INTO TULBAGH STREET, RIGHT INTO BARING STREET, LEFT INTO KERK STREET, LEFT INTO RIEBEECK STREET, RIGHT ONTO N1, ALONG N1 TO BEAUFORT WEST, IN DONKIN STREET, RIGHT INTO VOORTEKKER STREET, INTO R61, ALONG R61 TO ABERDEEN, LEFT ONTO R57 TO GRAAFF REINET, INTO KOLLEGE STREET TO CHURCH STREET GRAAFF REINET, RIGHT TO CALEDON STREET, ALONG R57, THEN ALONG THE R61 TO CRADOCK, INTO MORTIMER STREET CRADOCK, ALONG R32 TO COOKHOUSE, BACK ALONG R32 TO CRADOCK, THEN ALONG R61 TO QUEENSTOWN, RIGHT INTO ROBERTSON ROAD, RIGHT INTO CALDERWOOD STREET TO TAXI RANK IN CALDERWOOD STREET QUEENSTOWN, RIGHT INTO CATHCART ROAD, ALONG R61 TO TAXI RANK IN UMTATA AND RETURN ALONG THE SAME ROUTE.

OP.8382203. (2) SAHABODIEN SHUAB S ID NO 7908085192083. (3) DISTRICT: WORCESTER. POSTAL ADDRESS: 77 EXCELSIIOR WAY, HEX PARK, WORCESTER, 6850. (4) NEW APPLICATION. (5) 1 X 15 PASSENGERS. (6) THE CONVEYANCE OF TAXI PASSENGERS. (7) AUTHORITY: MINIBUS TAXI-TYPE SERVICE

H65 RAWSONVILLE - SLANGHOEK

FROM RAWSONVILLE POST OFFICE INTO RIEBEECK STREET LEFT ONTO THE DR1398 ROUTE CROSS THE OLD N1 TO SLANGHOEK AND RETURN. H66 RAWSONVILLE - VOORSORG - LOUWSHOEK

FROM RAWSONVILLE POST OFFICE CROSS INTO RIEBEECK STREET ONTO THE R43 WORCESTER ROAD, RIGHT WITH DR1389 TO VOORSORG AND LOUWSHOEK AND RETURN. H67 RAWSONVILLE - GOUDINI

FROM RAWSONVILLE POST OFFICE CROSS INTO RIEBEECK STREET CROSS INTO OLD N1 TILL MAIN ROAD 298 GOUDINI AND RETURN. H68 RAWSONVILLE - WORCESTER

FROM RAWSONVILLE POST OFFICE INTO RIEBEECK STREET TO WORCESTER WITH R43 WHICH BECOMES DURBAN STREET RIGHT INTO GREY STREET TO TAXI RANK AT MUNNIKS ENGIN CENTRE, WORCESTER AND RETURN. S10 WORCESTER - RAWSONVILLE

FROM WORCESTER MUNNIKS ENGIN CENTRE TAXI RANK RIGHT INTO GREY STREET RIGHT INTO DURBAN STREET ONTO R43 TO TAXI RANK IN RIEBEECK STREET, RAWSONVILLE POST OFFICE AND RETURN ALONG THE SAME ROUTE. R86 WORCESTER - BRANDWACHT

FROM TAXI RANK AT MUNNIK ENGIN CENTRE AT GREY STREET LEFT INTO HOOG STREET RIGHT INTO TRAPPER STREET TILL N1 INTERSECTION CROSS N1 TO BRANDWACHT TILL BRANDWACHT AND RETURN. R87 WORCESTER - BREERIVIER

FROM TAXI RANK AT MUNNIK ENGIN CENTRE AT GREY STREET LEFT INTO RUSSEL STREET RIGHT INTO NAPIER STREET LEFT INTO HOOG STREET RIGHT INTO TRAPPER STREET TILL N1 INTERSECTION LEFT ONTO N1 RIGHT ONTO R43 TO OLIFANTSBERG GOUDINI BOTHASHAL BREERIVER AND RETURN. R88 WORCESTER - DE WET

FROM TAXI RANK AT MUNNIK ENGIN CENTRE AT GREY STREET WORCESTER INTO ADDERLEY STREET RIGHT INTO HOOG STREET LEFT INTO N1 TILL DE WET AND RETURN LEFT CROSS N1 TURN LEFT CROSS THE BRIDGE AND SERVICE THE SURROUNDED FARMS OVERHEK FARMS AND RETURN ALONG THE SAME ROUTE TO MUNNIK ENGIN CENTRE AT GREY STREET WORCESTER. R90 WORCESTER - BOSSIESVELD

FROM TAXI RANK AT MUNNIK ENGIN CENTRE AT GREY STREET WORCESTER LEFT INTO DURBAN STREET LEFT ONTO R43 VILLIERSDORP PAN AANDEDOONS, KWAGGASKLOOF, MODDERGATE STETEIN TILL BOSSIESVELD FARMS AND RETURN WITH SAME ROUTE. R91 WORCESTER - HAMANSHOF SHOP

FROM TAXI RANK AT MUNNIK ENGIN CENTRE AT GREY STREET WORCESTER LEFT INTO GREY STREET INTO AANDEDOORNS ROAD LEFT ONTO R43 TO VILLIERSDORP LEFT ONTO THE P1349 ROAD TILL HAMANSHOF SHOP AND RETURN ALONG THE SAME ROUTE RIGHT ONTO THE 01357 ROAD TO ALFALFA FARMS, HOUMOET FARMS AND RETURN ALONG THE SAME ROUTE.

G29 GONIWE PARK VILLIERSDORP - WORCESTER

FROM TAXI RANK AT TELEPHONE BOOTH AT GONIWE PARK VILLIERSDORP RIGHT INTO MAMESILLA STREET LEFT INTO BUITEKANT STREET ALONG VILLIERSDORP ROAD (R43) ALONG MAIN ROAD 298 (OLD RAWSONVILLE ROAD ALONG DURBAN STREET RIGHT INTO LESUER STREET TILL TAXI RANK AT LESUEUR STREET WORCESTER AND RETURN ALONG THE SAME ROUTE.

C39 WORCESTER - QUEENSTOWN

FROM TAXI RANK IN TULBAGH STREET WORCESTER, RIGHT INTO TULBAGH STREET, LEFT INTO BARING STREET, LEFT INTO KERK STREET, LEFT INTO RIEBEECK STREET, RIGHT ONTO N1, ALONG N1 TO BEAUFORT WEST, IN DONKIN STREET, RIGHT INTO VOORTEKKER STREET, INTO R61, ALONG R61 TO ABERDEEN, LEFT ONTO R57 TO GRAAFF REINET, INTO KOLLEGE STREET TO CHURCH STREET GRAAFF REINET, RIGHT TO CALEDON STREET, ALONG R57, THEN ALONG THE R61 TO CRADOCK, INTO MORTIMER STREET CRADOCK, ALONG R32 TO COOKHOUSE, BACK ALONG R32 TO CRADOCK, THEN ALONG R61 TO QUEENSTOWN, RIGHT INTO ROBERTSON ROAD, RIGHT INTO CALDERWOOD STREET TO TAXI RANK IN CALDERWOOD STREET QUEENSTOWN AND RETURN ALONG THE SAME ROUTE. F5 WORCESTER - MDANTSANE

FROM TAXI RANK IN TULBAGH STREET WORCESTER, LEFT INTO TULBAGH STREET, RIGHT INTO BARING STREET, LEFT INTO KERK STREET, LEFT INTO RIEBEECK STREET, RIGHT ONTO N1, ALONG N1 TO BEAUFORT WEST, RIGHT INTO R61, ALONG R61 TOWARDS GRAAFF REINETTE, TURN RIGHT TO PPORT ELIZABETH, THROUGH JANSENVILLE, SOMERSET EAST, ADELAIDE, FORT BEAUFORT, MADALA, ALICE, KING WILLIAMS TOWN TO MDANTSANE AND RETURN ALONG THE SAME ROUTE. C40 WORCESTER - COFFEE BAY

FROM TAXI RANK IN TULBAGH STREET WORCESTER, RIGHT INTO TULBAGH STREET, LEFT INTO BARING STREET, LEFT INTO KERK STREET, LEFT INTO RIEBEECK STREET, RIGHT ONTO N1, ALONG N1 TO BEAUFORT WEST, IN DONKIN STREET, RIGHT INTO VOORTEKKER STREET, INTO R61, ALONG R61 TO ABERDEEN, LEFT ONTO R57 TO GRAAFF REINET, INTO KOLLEGE STREET TO CHURCH STREET GRAAFF REINET, RIGHT TO CALEDON STREET, ALONG R57, THEN ALONG THE R61 TO CRADOCK, INTO MORTIMER STREET CRADOCK, ALONG R32 TO COOKHOUSE, BACK ALONG R32 TO CRADOCK, THEN ALONG R61 TO QUEENSTOWN, RIGHT INTO ROBERTSON ROAD, RIGHT INTO CALDERWOOD STREET TO TAXI RANK IN CALDERWOOD STREET QUEENSTOWN, RIGHT INTO CATHCART ROAD, ALONG R61 THROUGH COFIMVABA, ENCOBO, UMTATA TO COFFEE BAY AND RETURN ALONG THE SAME ROUTE.

C41 WORCESTER - CALA

FROM TAXI RANK IN TULBAGH STREET WORCESTER, RIGHT INTO TULBAGH STREET, LEFT INTO BARING STREET, LEFT INTO KERK STREET, LEFT INTO RIEBEECK STREET, RIGHT ONTO N1, ALONG N1 TO BEAUFORT WEST, IN DONKIN STREET, RIGHT INTO VOORTEKKER STREET, INTO R61, ALONG R61 TO GRAAFF REINETT, ALONG R63 TO DIMBAZA, ONTO N2 TO KING WILLIAM'S TOWN, ALONG R30 TO QUEENSTOWN, ALONG R393 TO CALA AND RETURN ALONG THE SAME ROUTE. C42 WORCESTER - MOUNT FLETCHER

This gazette is also available free online at www.gpwonline.co.za

FROM TAXI RANK IN TULBAGH STREET WORCESTER, RIGHT INTO TULBAGH STREET, LEFT INTO BARING STREET, LEFT INTO KERK STREET, LEFT INTO RIEBEECK STREET, RIGHT ONTO N1, ALONG N1 TO HANOVER, RIGHT INTO R32 TO MIDDLEBURG, ALONG THE R56 TO MACLEAR, RIGHT ON R396 TO TSOLO, LEFT ONTO N2 TO HARDING, RETURN ONTO N2 TO KOKSTAD, ONTO R56 TO MOUNT FLETCHER AND RETURN ALONG THE SAME ROUTE. C43 WORCESTER - IDUTYWA

FROM TAXI RANK IN TULBAGH STREET WORCESTER, RIGHT INTO TULBAGH STREET, LEFT INTO BARING STREET, OVER KERK STREET, LEFT INTO HIGH STREET, RIGHT ONTO R60 THROUGH ROBERTSON AND ASHTON, RIGHT TO SWELLENDAM, LEFT ONTO N2, ALONG N2 TO COLCHESTER, RIGHT INTO R72 TO EAST LONDON, LEFT ONTO N2 TO IDUTYWA AND RETURN ALONG THE SAME ROUTE. C44 WORCESTER - DORDRECHT

FROM TAXI RANK IN TULBAGH STREET WORCESTER, RIGHT INTO TULBAGH STREET, LEFT INTO BARING STREET, LEFT INTO KERK STREET, LEFT INTO RIEBEECK STREET, RIGHT ONTO N1, ALONG N1 TO BEAUFORT WEST, IN DONKIN STREET, RIGHT INTO VOORTEKKER STREET, INTO R61, ALONG R61 TO ABERDEEN, LEFT ONTO R57 TO GRAAFF REINET, INTO KOLLEGE STREET TO CHURCH STREET GRAAFF REINET, RIGHT TO CALEDON STREET, ALONG R57, THEN ALONG THE R61 TO CRADOCK, INTO MORTIMER STREET CRADOCK, ALONG R32 TO COOKHOUSE, LEFT ONTO R61 THROUGH TARKASTAD, LEFT INTO CATHCART ROAD, LEFT TO DORDRECHT TO TAXI RANK AT DORDRECHT AND RETURN ALONG THE SAME ROUTE.

C45 WORCESTER - INDWE

FROM TAXI RANK IN TULBAGH STREET WORCESTER, RIGHT INTO TULBAGH STREET, LEFT INTO BARING STREET, LEFT INTO KERK STREET, LEFT INTO RIEBEECK STREET, RIGHT ONTO N1, ALONG N1 TO HANOVER, RIGHT INTO R32 TO MIDDELBURG, INTO R56 TO LADY FRERE, INTO R396 TO TAXI RANK IN INDWE AND RETURN ALONG THE SAME ROUTE.

C46 WORCESTER - KING WILLIAMSTOWN

FROM TAXI RANK IN TULBAGH STREET WORCESTER, RIGHT INTO TULBAGH STREET, LEFT INTO BARING STREET, OVER KERK STREET, LEFT INTO HIGH STREET, RIGHT ONTO R60 THROUGH ROBERTSON AND ASHTON, RIGHT TO SWELLENDAM, LEFT ONTO N2, ALONG N2 TO TAXI RANK IN KING WILLIAMSTOWN AND RETURN ALONG THE SAME ROUTE. C47 WORCESTER - BUTTERWORTH

FROM TAXI RANK IN TULBAGH STREET WORCESTER, RIGHT INTO TULBAGH STREET, LEFT INTO BARING STREET, LEFT INTO KERK STREET, LEFT INTO RIEBEECK STREET, RIGHT ONTO N1, ALONG N1 TO BEAUFORT WEST, IN DONKIN STREET, RIGHT INTO VOORTEKKER STREET, INTO R61, ALONG R61 TO ABERDEEN, LEFT ONTO R57 TO GRAAFF-REINET, ALONG R57 TO TAXI RANK IN WELLOW VALLEY STREET BUTTERWORTH AND RETURN ALONG THE SAME ROUTE.

C48 WORCESTER - STERKSPRUIT

FROM TAXI RANK IN TULBAGH STREET WORCESTER, RIGHT INTO TULBAGH STREET, LEFT INTO BARING STREET, LEFT INTO KERK STREET, LEFT INTO RIEBEECK STREET, RIGHT ONTO N1, ALONG N1 TO COLESBERG, RIGHT ONTO R58, ALONG R58 TO LADY GREY, INTO R605 TO TAXI RANK IN STERKSPRUIT AND RETURN ALONG THE SAME ROUTE. E82 WORCESTER - UMTATA

FROM TAXI RANK IN TULBAGH STREET WORCESTER, LEFT INTO TULBAGH STREET, RIGHT INTO BARING STREET, LEFT INTO KERK STREET, LEFT INTO RIEBEECK STREET, RIGHT ONTO N1, ALONG N1 TO BEAUFORT WEST, IN DONKIN STREET, RIGHT INTO VOORTEKKER STREET, INTO R61, ALONG R61 TO ABERDEEN, LEFT ONTO R57 TO GRAAFF REINET, INTO KOLLEGE STREET TO CHURCH STREET GRAAFF REINET, RIGHT TO CALEDON STREET, ALONG R57, THEN ALONG THE R61 TO CRADOCK, INTO MORTIMER STREET CRADOCK, ALONG R32 TO COOKHOUSE, BACK ALONG R32 TO CRADOCK, THEN ALONG R61 TO QUEENSTOWN, RIGHT INTO ROBERTSON ROAD, RIGHT INTO CALDERWOOD STREET TO TAXI RANK IN CALDERWOOD STREET QUEENSTOWN, RIGHT INTO CATHCART ROAD, ALONG R61 TO TAXI RANK IN UMTATA AND RETURN ALONG THE SAME ROUTE.

OP.8382204. (2) SAHABODIEN SHUAB S ID NO 7908085192083. (3) DISTRICT: WORCESTER. POSTAL ADDRESS: 77 EXCELSIIOR WAY, HEX PARK, WORCESTER, 6850. (4) NEW APPLICATION. (5) 1 X 16 PASSENGERS. (6) THE CONVEYANCE OF TAXI PASSENGERS. (7) AUTHORITY: MINIBUS TAXI-TYPE SERVICE

H65 RAWSONVILLE - SLANGHOEK

FROM RAWSONVILLE POST OFFICE INTO RIEBEECK STREET LEFT ONTO THE DR1398 ROUTE CROSS THE OLD N1 TO SLANGHOEK AND RETURN. H66 RAWSONVILLE - VOORSORG - LOUWSHOEK

FROM RAWSONVILLE POST OFFICE CROSS INTO RIEBEECK STREET ONTO THE R43 WORCESTER ROAD, RIGHT WITH DR1389 TO VOORSORG AND LOUWSHOEK AND RETURN. H67 RAWSONVILLE - GOUDINI

FROM RAWSONVILLE POST OFFICE CROSS INTO RIEBEECK STREET CROSS INTO OLD N1 TILL MAIN ROAD 298 GOUDINI AND RETURN. H68 RAWSONVILLE - WORCESTER

FROM RAWSONVILLE POST OFFICE INTO RIEBEECK STREET TO WORCESTER WITH R43 WHICH BECOMES DURBAN STREET RIGHT INTO GREY STREET TO TAXI RANK AT MUNNIKS ENGIN CENTRE, WORCESTER AND RETURN. S10 WORCESTER - RAWSONVILLE

FROM WORCESTER MUNNIKS ENGIN CENTRE TAXI RANK RIGHT INTO GREY STREET RIGHT INTO DURBAN STREET ONTO R43 TO TAXI RANK IN RIEBEECK STREET, RAWSONVILLE POST OFFICE AND RETURN ALONG THE SAME ROUTE. R86 WORCESTER - BRANDWACHT

FROM TAXI RANK AT MUNNIK ENGIN CENTRE AT GREY STREET LEFT INTO HOOG STREET RIGHT INTO TRAPPER STREET TILL N1 INTERSECTION CROSS N1 TO BRANDWACHT TILL BRANDWACHT AND RETURN. R87 WORCESTER - BREERIVIER

FROM TAXI RANK AT MUNNIK ENGIN CENTRE AT GREY STREET LEFT INTO RUSSEL STREET RIGHT INTO NAPIER STREET LEFT INTO HOOG STREET RIGHT INTO TRAPPER STREET TILL N1 INTERSECTION LEFT ONTO N1 RIGHT ONTO R43 TO OLIFANTSBERG GOUDINI BOTHASHAL BREERIVER AND RETURN. R88 WORCESTER - DE WET

FROM TAXI RANK AT MUNNIK ENGIN CENTRE AT GREY STREET WORCESTER INTO ADDERLEY STREET RIGHT INTO HOOG STREET LEFT INTO N1 TILL DE WET AND RETURN LEFT CROSS N1 TURN LEFT CROSS THE BRIDGE AND SERVICE THE SURROUNDED FARMS OVERHEK FARMS AND RETURN ALONG THE SAME ROUTE TO MUNNIK ENGIN CENTRE AT GREY STREET WORCESTER.

R90 WORCESTER - BOSSIESVELD

FROM TAXI RANK AT MUNNIK ENGIN CENTRE AT GREY STREET WORCESTER LEFT INTO DURBAN STREET LEFT ONTO R43 VILLIERSDORP PAN AANDEDOONS, KWAGGASKLOOF, MODDERGATE STETEIN TILL BOSSIESVELD FARMS AND RETURN WITH SAME ROUTE. R91 WORCESTER - HAMANSHOF SHOP

FROM TAXI RANK AT MUNNIK ENGIN CENTRE AT GREY STREET WORCESTER LEFT INTO GREY STREET INTO AANDEDOORNS ROAD LEFT ONTO R43 TO VILLIERSDORP LEFT ONTO THE P1349 ROAD TILL HAMANSHOF SHOP AND RETURN ALONG THE SAME ROUTE RIGHT ONTO THE 01357 ROAD TO ALFALFA FARMS, HOUMOET FARMS AND RETURN ALONG THE SAME ROUTE.

G29 GONIWE PARK VILLIERSDORP - WORCESTER

FROM TAXI RANK AT TELEPHONE BOOTH AT GONIWE PARK VILLIERSDORP RIGHT INTO

MAMESILLA STREET LEFT INTO BUITEKANT STREET ALONG VILLIERSDORP ROAD (R43) ALONG MAIN ROAD 298 (OLD RAWSONVILLE ROAD ALONG DURBAN STREET RIGHT INTO LESUER STREET TILL TAXI RANK AT LESUEUR STREET WORCESTER AND RETURN ALONG THE SAME ROUTE.

C39 WORCESTER - QUEENSTOWN

FROM TAXI RANK IN TULBAGH STREET WORCESTER, RIGHT INTO TULBAGH STREET, LEFT INTO BARING STREET, LEFT INTO KERK STREET, LEFT INTO RIEBEECK STREET, RIGHT ONTO N1, ALONG N1 TO BEAUFORT WEST, IN DONKIN STREET, RIGHT INTO VOORTEKKER STREET, INTO R61, ALONG R61 TO ABERDEEN, LEFT ONTO R57 TO GRAAFF REINET, INTO KOLLEGE STREET TO CHURCH STREET GRAAFF REINET, RIGHT TO CALEDON STREET, ALONG R57, THEN ALONG THE R61 TO CRADOCK, INTO MORTIMER STREET CRADOCK, ALONG R32 TO COOKHOUSE, BACK ALONG R32 TO CRADOCK, THEN ALONG R61 TO QUEENSTOWN, RIGHT INTO ROBERTSON ROAD, RIGHT INTO CALDERWOOD STREET TO TAXI RANK IN CALDERWOOD STREET QUEENSTOWN AND RETURN ALONG THE SAME ROUTE. F5 WORCESTER - MDANTSANE

FROM TAXI RANK IN TULBAGH STREET WORCESTER, LEFT INTO TULBAGH STREET, RIGHT INTO BARING STREET, LEFT INTO KERK STREET, LEFT INTO RIEBEECK STREET, RIGHT ONTO N1, ALONG N1 TO BEAUFORT WEST, RIGHT INTO R61, ALONG R61 TOWARDS GRAAFF REINETTE, TURN RIGHT TO PPORT ELIZABETH, THROUGH JANSENVILLE, SOMERSET EAST, ADELAIDE, FORT BEAUFORT, MADALA, ALICE, KING WILLIAMS TOWN TO MDANTSANE AND RETURN ALONG THE SAME ROUTE. C40 WORCESTER - COFFEE BAY

FROM TAXI RANK IN TULBAGH STREET WORCESTER, RIGHT INTO TULBAGH STREET, LEFT INTO BARING STREET, LEFT INTO KERK STREET, LEFT INTO RIEBEECK STREET, RIGHT ONTO N1, ALONG N1 TO BEAUFORT WEST, IN DONKIN STREET, RIGHT INTO VOORTEKKER STREET, INTO R61, ALONG R61 TO ABERDEEN, LEFT ONTO R57 TO GRAAFF REINET, INTO KOLLEGE STREET TO CHURCH STREET GRAAFF REINET, RIGHT TO CALEDON STREET, ALONG R57, THEN ALONG THE R61 TO CRADOCK, INTO MORTIMER STREET CRADOCK, ALONG R32 TO COOKHOUSE, BACK ALONG R32 TO CRADOCK, THEN ALONG R61 TO QUEENSTOWN, RIGHT INTO ROBERTSON ROAD, RIGHT INTO CALDERWOOD STREET TO TAXI RANK IN CALDERWOOD STREET QUEENSTOWN, RIGHT INTO CATHCART ROAD, ALONG R61 THROUGH COFIMVABA, ENCOBO, UMTATA TO COFFEE BAY AND RETURN ALONG THE SAME ROUTE.

C41 WORCESTER - CALA

FROM TAXI RANK IN TULBAGH STREET WORCESTER, RIGHT INTO TULBAGH STREET, LEFT INTO BARING STREET, LEFT INTO KERK STREET, LEFT INTO RIEBEECK STREET, RIGHT ONTO N1, ALONG N1 TO BEAUFORT WEST, IN DONKIN STREET, RIGHT INTO VOORTEKKER STREET, INTO R61, ALONG R61 TO GRAAFF REINETT, ALONG R63 TO DIMBAZA, ONTO N2 TO KING WILLIAM'S TOWN, ALONG R30 TO QUEENSTOWN, ALONG R393 TO CALA AND RETURN ALONG THE SAME ROUTE. C42 WORCESTER - MOUNT FLETCHER

FROM TAXI RANK IN TULBAGH STREET WORCESTER, RIGHT INTO TULBAGH STREET, LEFT INTO BARING STREET, LEFT INTO KERK STREET, LEFT INTO RIEBEECK STREET, RIGHT ONTO N1, ALONG N1 TO HANOVER, RIGHT INTO R32 TO MIDDLEBURG, ALONG THE R56 TO MACLEAR, RIGHT ON R396 TO TSOLO, LEFT ONTO N2 TO HARDING, RETURN ONTO N2 TO KOKSTAD, ONTO R56 TO MOUNT FLETCHER AND RETURN ALONG THE SAME ROUTE. C43 WORCESTER - IDUTYWA

FROM TAXI RANK IN TULBAGH STREET WORCESTER, RIGHT INTO TULBAGH STREET, LEFT INTO BARING STREET, OVER KERK STREET, LEFT INTO HIGH STREET, RIGHT ONTO R60 THROUGH ROBERTSON AND ASHTON, RIGHT TO SWELLENDAM, LEFT ONTO N2, ALONG N2 TO COLCHESTER, RIGHT INTO R72 TO EAST LONDON, LEFT ONTO N2 TO IDUTYWA AND RETURN ALONG THE SAME ROUTE. C44 WORCESTER - DORDRECHT

FROM TAXI RANK IN TULBAGH STREET WORCESTER, RIGHT INTO TULBAGH STREET, LEFT INTO BARING STREET, LEFT INTO KERK STREET, LEFT INTO RIEBEECK STREET, RIGHT ONTO N1, ALONG N1 TO BEAUFORT WEST, IN DONKIN STREET, RIGHT INTO VOORTEKKER STREET, INTO R61, ALONG R61 TO ABERDEEN, LEFT ONTO R57 TO GRAAFF REINET, INTO KOLLEGE STREET TO CHURCH STREET GRAAFF REINET, RIGHT TO CALEDON STREET, ALONG R57, THEN ALONG THE R61 TO CRADOCK, INTO MORTIMER STREET CRADOCK, ALONG R32 TO COOKHOUSE, LEFT ONTO R61 THROUGH TARKASTAD, LEFT INTO CATHCART ROAD, LEFT TO DORDRECHT TO TAXI RANK AT DORDRECHT AND RETURN ALONG THE SAME ROUTE. C45 WORCESTER - INDWE

FROM TAXI RANK IN TULBAGH STREET WORCESTER, RIGHT INTO TULBAGH STREET, LEFT INTO BARING STREET, LEFT INTO KERK STREET, LEFT INTO RIEBEECK STREET, RIGHT ONTO N1, ALONG N1 TO HANOVER, RIGHT INTO R32 TO MIDDELBURG, INTO R56 TO LADY FRERE, INTO R396 TO TAXI RANK IN INDWE AND RETURN ALONG THE SAME ROUTE.

C46 WORCESTER - KING WILLIAMSTOWN

FROM TAXI RANK IN TULBAGH STREET WORCESTER, RIGHT INTO TULBAGH STREET, LEFT INTO BARING STREET, OVER KERK STREET, LEFT INTO HIGH STREET, RIGHT ONTO R60 THROUGH ROBERTSON AND ASHTON, RIGHT TO SWELLENDAM, LEFT ONTO N2, ALONG N2 TO TAXI RANK IN KING WILLIAMSTOWN AND RETURN ALONG THE SAME ROUTE. C47 WORCESTER - BUTTERWORTH

FROM TAXI RANK IN TULBAGH STREET WORCESTER, RIGHT INTO TULBAGH STREET, LEFT INTO BARING STREET, LEFT INTO KERK STREET, LEFT INTO RIEBEECK STREET, RIGHT ONTO N1, ALONG N1 TO BEAUFORT WEST, IN DONKIN STREET, RIGHT INTO VOORTEKKER STREET, INTO R61, ALONG R61 TO ABERDEEN, LEFT ONTO R57 TO GRAAFF-REINET, ALONG R57 TO TAXI RANK IN WELLOW VALLEY STREET BUTTERWORTH AND RETURN ALONG THE SAME ROUTE.

C48 WORCESTER - STERKSPRUIT

FROM TAXI RANK IN TULBAGH STREET WORCESTER, RIGHT INTO TULBAGH STREET, LEFT INTO BARING STREET, LEFT INTO KERK STREET, LEFT INTO RIEBEECK STREET, RIGHT ONTO N1, ALONG N1 TO COLESBERG, RIGHT ONTO R58, ALONG R58 TO LADY GREY, INTO R605 TO TAXI RANK IN STERKSPRUIT AND RETURN ALONG THE SAME ROUTE. E82 WORCESTER - UMTATA

FROM TAXI RANK IN TULBAGH STREET WORCESTER, LEFT INTO TULBAGH STREET, RIGHT INTO BARING STREET, LEFT INTO KERK STREET, LEFT INTO RIEBEECK STREET, RIGHT ONTO N1, ALONG N1 TO BEAUFORT WEST, IN DONKIN STREET, RIGHT INTO VOORTEKKER STREET, INTO R61, ALONG R61 TO ABERDEEN, LEFT ONTO R57 TO GRAAFF REINET, INTO KOLLEGE STREET TO CHURCH STREET GRAAFF REINET, RIGHT TO CALEDON STREET, ALONG R57, THEN ALONG THE R61 TO CRADOCK, INTO MORTIMER STREET CRADOCK, ALONG R32 TO COOKHOUSE, BACK ALONG R32 TO CRADOCK, THEN ALONG R61 TO QUEENSTOWN, RIGHT INTO ROBERTSON ROAD, RIGHT INTO CALDERWOOD STREET TO TAXI RANK IN CALDERWOOD STREET QUEENSTOWN, RIGHT INTO CATHCART ROAD, ALONG R61 TO TAXI RANK IN UMTATA AND RETURN ALONG THE SAME ROUTE.

OP.8382205. (2) SAHABODIEN SHUAB S ID NO 7908085192083. (3) DISTRICT: WORCESTER. POSTAL ADDRESS: 77 EXCELSIIOR WAY, HEX PARK, WORCESTER, 6850. (4) NEW APPLICATION. (5) 1 X 15 PASSENGERS. (6) THE CONVEYANCE OF TAXI PASSENGERS. (7) AUTHORITY: MINIBUS TAXI-TYPE SERVICE

H65 RAWSONVILLE - SLANGHOEK

FROM RAWSONVILLE POST OFFICE INTO RIEBEECK STREET LEFT ONTO THE DR1398 ROUTE CROSS THE OLD N1 TO SLANGHOEK AND RETURN. H66 RAWSONVILLE - VOORSORG - LOUWSHOEK

FROM RAWSONVILLE POST OFFICE CROSS INTO RIEBEECK STREET ONTO THE R43 WORCESTER ROAD, RIGHT WITH DR1389 TO VOORSORG AND LOUWSHOEK AND RETURN. H67 RAWSONVILLE - GOUDINI

FROM RAWSONVILLE POST OFFICE CROSS INTO RIEBEECK STREET CROSS INTO OLD N1 TILL MAIN ROAD 298 GOUDINI AND RETURN. H68 RAWSONVILLE - WORCESTER

FROM RAWSONVILLE POST OFFICE INTO RIEBEECK STREET TO WORCESTER WITH R43 WHICH BECOMES DURBAN STREET RIGHT INTO GREY STREET TO TAXI RANK AT MUNNIKS ENGIN CENTRE, WORCESTER AND RETURN. S10 WORCESTER - RAWSONVILLE

FROM WORCESTER MUNNIKS ENGIN CENTRE TAXI RANK RIGHT INTO GREY STREET RIGHT INTO DURBAN STREET ONTO R43 TO TAXI RANK IN RIEBEECK STREET, RAWSONVILLE POST OFFICE AND RETURN ALONG THE SAME ROUTE. R86 WORCESTER - BRANDWACHT

FROM TAXI RANK AT MUNNIK ENGIN CENTRE AT GREY STREET LEFT INTO HOOG STREET RIGHT INTO TRAPPER STREET TILL N1 INTERSECTION CROSS N1 TO BRANDWACHT TILL BRANDWACHT AND RETURN. R87 WORCESTER - BREERIVIER

FROM TAXI RANK AT MUNNIK ENGIN CENTRE AT GREY STREET LEFT INTO RUSSEL STREET RIGHT INTO NAPIER STREET LEFT INTO HOOG STREET RIGHT INTO TRAPPER STREET TILL N1 INTERSECTION LEFT ONTO N1 RIGHT ONTO R43 TO OLIFANTSBERG GOUDINI BOTHASHAL BREERIVER AND RETURN. R88 WORCESTER - DE WET

FROM TAXI RANK AT MUNNIK ENGIN CENTRE AT GREY STREET WORCESTER INTO ADDERLEY STREET RIGHT INTO HOOG STREET LEFT INTO N1 TILL DE WET AND RETURN LEFT CROSS N1 TURN LEFT CROSS THE BRIDGE AND SERVICE THE SURROUNDED FARMS OVERHEK FARMS AND RETURN ALONG THE SAME ROUTE TO MUNNIK ENGIN CENTRE AT GREY STREET WORCESTER. R90 WORCESTER - BOSSIESVELD

FROM TAXI RANK AT MUNNIK ENGIN CENTRE AT GREY STREET WORCESTER LEFT INTO DURBAN STREET LEFT ONTO R43 VILLIERSDORP PAN AANDEDOONS, KWAGGASKLOOF, MODDERGATE STETEIN TILL BOSSIESVELD FARMS AND RETURN WITH SAME ROUTE. R91 WORCESTER - HAMANSHOF SHOP

FROM TAXI RANK AT MUNNIK ENGIN CENTRE AT GREY STREET WORCESTER LEFT INTO GREY STREET INTO AANDEDOORNS ROAD LEFT ONTO R43 TO VILLIERSDORP LEFT ONTO THE P1349 ROAD TILL HAMANSHOF SHOP AND RETURN ALONG THE SAME ROUTE RIGHT ONTO THE 01357 ROAD TO ALFALFA FARMS, HOUMOET FARMS AND RETURN ALONG THE SAME ROUTE.

G29 GONIWE PARK VILLIERSDORP - WORCESTER

FROM TAXI RANK AT TELEPHONE BOOTH AT GONIWE PARK VILLIERSDORP RIGHT INTO MAMESILLA STREET LEFT INTO BUITEKANT STREET ALONG VILLIERSDORP ROAD (R43) ALONG MAIN ROAD 298 (OLD RAWSONVILLE ROAD ALONG DURBAN STREET RIGHT INTO LESUER STREET TILL TAXI RANK AT LESUEUR STREET WORCESTER AND RETURN ALONG THE SAME ROUTE.

C39 WORCESTER - QUEENSTOWN

FROM TAXI RANK IN TULBAGH STREET WORCESTER, RIGHT INTO TULBAGH STREET, LEFT INTO BARING STREET, LEFT INTO KERK STREET, LEFT INTO RIEBEECK STREET, RIGHT ONTO N1, ALONG N1 TO BEAUFORT WEST, IN DONKIN STREET, RIGHT INTO VOORTEKKER STREET, INTO R61, ALONG R61 TO ABERDEEN, LEFT ONTO R57 TO GRAAFF REINET, INTO KOLLEGE STREET TO CHURCH STREET GRAAFF REINET, RIGHT TO CALEDON STREET, ALONG R57, THEN ALONG THE R61 TO CRADOCK, INTO MORTIMER STREET CRADOCK, ALONG R32 TO COOKHOUSE, BACK ALONG R32 TO CRADOCK, THEN ALONG R61 TO QUEENSTOWN, RIGHT INTO ROBERTSON ROAD, RIGHT INTO CALDERWOOD STREET TO TAXI RANK IN CALDERWOOD STREET QUEENSTOWN AND RETURN ALONG THE SAME ROUTE. F5 WORCESTER - MDANTSANE

FROM TAXI RANK IN TULBAGH STREET WORCESTER, LEFT INTO TULBAGH STREET, RIGHT INTO BARING STREET, LEFT INTO KERK STREET, LEFT INTO RIEBEECK STREET, RIGHT ONTO N1, ALONG N1 TO BEAUFORT WEST, RIGHT INTO R61, ALONG R61 TOWARDS GRAAFF REINETTE, TURN RIGHT TO PPORT ELIZABETH, THROUGH JANSENVILLE, SOMERSET EAST, ADELAIDE, FORT BEAUFORT, MADALA, ALICE, KING WILLIAMS TOWN TO MDANTSANE AND RETURN ALONG THE SAME ROUTE. C40 WORCESTER - COFFEE BAY

FROM TAXI RANK IN TULBAGH STREET WORCESTER, RIGHT INTO TULBAGH STREET, LEFT INTO BARING STREET, LEFT INTO KERK STREET, LEFT INTO RIEBEECK STREET, RIGHT ONTO N1, ALONG N1 TO BEAUFORT WEST, IN DONKIN STREET, RIGHT INTO VOORTEKKER STREET, INTO R61, ALONG R61 TO ABERDEEN, LEFT ONTO R57 TO GRAAFF REINET, INTO KOLLEGE STREET TO CHURCH STREET GRAAFF REINET, RIGHT TO CALEDON STREET, ALONG R57, THEN ALONG THE R61 TO CRADOCK, INTO MORTIMER STREET CRADOCK, ALONG R32 TO COOKHOUSE, BACK ALONG R32 TO CRADOCK, THEN ALONG R61 TO QUEENSTOWN, RIGHT INTO ROBERTSON ROAD, RIGHT INTO CALDERWOOD STREET TO TAXI RANK IN CALDERWOOD STREET QUEENSTOWN, RIGHT INTO CATHCART ROAD, ALONG R61 THROUGH COFIMVABA, ENCOBO, UMTATA TO COFFEE BAY AND RETURN ALONG THE SAME ROUTE.

C41 WORCESTER - CALA

FROM TAXI RANK IN TULBAGH STREET WORCESTER, RIGHT INTO TULBAGH STREET, LEFT INTO BARING STREET, LEFT INTO KERK STREET, LEFT INTO RIEBEECK STREET, RIGHT ONTO N1, ALONG N1 TO BEAUFORT WEST, IN DONKIN STREET, RIGHT INTO VOORTEKKER STREET, INTO R61, ALONG R61 TO GRAAFF REINETT, ALONG R63 TO DIMBAZA, ONTO N2 TO KING WILLIAM'S TOWN, ALONG R30 TO QUEENSTOWN, ALONG R393 TO CALA AND RETURN ALONG THE SAME ROUTE. C42 WORCESTER - MOUNT FLETCHER

FROM TAXI RANK IN TULBAGH STREET WORCESTER, RIGHT INTO TULBAGH STREET, LEFT INTO BARING STREET, LEFT INTO KERK STREET, LEFT INTO RIEBEECK STREET, RIGHT ONTO N1, ALONG N1 TO HANOVER, RIGHT INTO R32 TO MIDDLEBURG, ALONG THE R56 TO MACLEAR, RIGHT ON R396 TO TSOLO, LEFT ONTO N2 TO HARDING, RETURN ONTO N2 TO KOKSTAD, ONTO R56 TO MOUNT FLETCHER AND RETURN ALONG THE SAME ROUTE. C43 WORCESTER - IDUTYWA

FROM TAXI RANK IN TULBAGH STREET WORCESTER, RIGHT INTO TULBAGH STREET, LEFT INTO BARING STREET, OVER KERK STREET, LEFT INTO HIGH STREET, RIGHT ONTO R60 THROUGH ROBERTSON AND ASHTON, RIGHT TO SWELLENDAM, LEFT ONTO N2, ALONG N2 TO COLCHESTER, RIGHT INTO R72 TO EAST LONDON, LEFT ONTO N2 TO IDUTYWA AND RETURN ALONG THE SAME ROUTE. C44 WORCESTER - DORDRECHT

FROM TAXI RANK IN TULBAGH STREET WORCESTER, RIGHT INTO TULBAGH STREET, LEFT INTO BARING STREET, LEFT INTO KERK STREET, LEFT INTO RIEBEECK STREET, RIGHT ONTO N1, ALONG N1 TO BEAUFORT WEST, IN DONKIN STREET, RIGHT INTO VOORTEKKER STREET, INTO R61, ALONG R61 TO ABERDEEN, LEFT ONTO R57 TO GRAAFF REINET, INTO KOLLEGE STREET TO CHURCH STREET GRAAFF REINET, RIGHT TO CALEDON STREET, ALONG R57, THEN ALONG THE R61 TO CRADOCK, INTO MORTIMER STREET CRADOCK, ALONG R32 TO COOKHOUSE, LEFT ONTO R61 THROUGH TARKASTAD, LEFT INTO CATHCART ROAD, LEFT TO DORDRECHT TO TAXI RANK AT DORDRECHT AND RETURN ALONG THE SAME ROUTE. C45 WORCESTER - INDWE

C45 WORCESTER - INDWE

FROM TAXI RANK IN TULBAGH STREET WORCESTER, RIGHT INTO TULBAGH STREET, LEFT INTO BARING STREET, LEFT INTO KERK STREET, LEFT INTO RIBBEECK STREET, RIGHT ONTO N1, ALONG N1 TO HANOVER, RIGHT INTO R32 TO MIDDELBURG, INTO R56 TO LADY FRERE, INTO R396 TO TAXI RANK IN INDWE AND RETURN ALONG THE SAME ROUTE.

C46 WORCESTER - KING WILLIAMSTOWN

FROM TAXI RANK IN TULBAGH STREET WORCESTER, RIGHT INTO TULBAGH STREET, LEFT

INTO BARING STREET, OVER KERK STREET, LEFT INTO HIGH STREET, RIGHT ONTO R60 THROUGH ROBERTSON AND ASHTON, RIGHT TO SWELLENDAM, LEFT ONTO N2, ALONG N2 TO TAXI RANK IN KING WILLIAMSTOWN AND RETURN ALONG THE SAME ROUTE. C47 WORCESTER - BUTTERWORTH

FROM TAXI RANK IN TULBAGH STREET WORCESTER, RIGHT INTO TULBAGH STREET, LEFT INTO BARING STREET, LEFT INTO KERK STREET, LEFT INTO RIEBEECK STREET, RIGHT ONTO N1, ALONG N1 TO BEAUFORT WEST, IN DONKIN STREET, RIGHT INTO VOORTEKKER STREET, INTO R61, ALONG R61 TO ABERDEEN, LEFT ONTO R57 TO GRAAFF-REINET, ALONG R57 TO TAXI RANK IN WELLOW VALLEY STREET BUTTERWORTH AND RETURN ALONG THE SAME ROUTE.

C48 WORCESTER - STERKSPRUIT

FROM TAXI RANK IN TULBAGH STREET WORCESTER, RIGHT INTO TULBAGH STREET, LEFT INTO BARING STREET, LEFT INTO KERK STREET, LEFT INTO RIEBEECK STREET, RIGHT ONTO N1, ALONG N1 TO COLESBERG, RIGHT ONTO R58, ALONG R58 TO LADY GREY, INTO R605 TO TAXI RANK IN STERKSPRUIT AND RETURN ALONG THE SAME ROUTE. E82 WORCESTER - UMTATA

FROM TAXI RANK IN TULBAGH STREET WORCESTER, LEFT INTO TULBAGH STREET, RIGHT INTO BARING STREET, LEFT INTO KERK STREET, LEFT INTO RIEBEECK STREET, RIGHT ONTO N1, ALONG N1 TO BEAUFORT WEST, IN DONKIN STREET, RIGHT INTO VOORTEKKER STREET, INTO R61, ALONG R61 TO ABERDEEN, LEFT ONTO R57 TO GRAAFF REINET, INTO KOLLEGE STREET TO CHURCH STREET GRAAFF REINET, RIGHT TO CALEDON STREET, ALONG R57, THEN ALONG THE R61 TO CRADOCK, INTO MORTIMER STREET CRADOCK, ALONG R32 TO COOKHOUSE, BACK ALONG R32 TO CRADOCK, THEN ALONG R61 TO QUEENSTOWN, RIGHT INTO ROBERTSON ROAD, RIGHT INTO CALDERWOOD STREET TO TAXI RANK IN CALDERWOOD STREET QUEENSTOWN, RIGHT INTO CATHCART ROAD, ALONG R61 TO TAXI RANK IN UMTATA AND RETURN ALONG THE SAME ROUTE.

OP.8382219. (2) MAZOKWANA NOMABHASO JULIA NJ ID NO 6510260571080. (3) DISTRICT: WYNBERG. POSTAL ADDRESS: 9 ILILI AVENUE, BONGWENI, KHAYELITSHA, 7784. (4) NEW APPLICATION. (5) 1 X 15 PASSENGERS. (6) THE CONVEYANCE OF OTHER. (7) AUTHORITY: CHARTER SERVICE

FROM PICK UP POINTS WITHIN A RADIUS OF 2 KILOMETRES FROM PLACE OF BUSINESS SITUATED AT 9 LILI AVENUE, BONGWENI, KHAYELITSHA TO POINTS WITHIN THE REPUBLIC OF SOUTH AFRICA AND RETURN.

JOHANNESBURG

Address to which representations must be submitted: The Secretary, Local Road Transportation Board, Private Bag X12, Johannesburg, 2000, and the respective applicant.

Adres waarheen vertoë gerig moet word: Die Sekretaris, Plaaslike Padvervoerraad, Privaat Sak X12, Johannesburg, 2000, en die betrokke applikant.

Full particulars in respect of each application are open to inspection at the Local Road Transportation Board's office.

Volle besonderhede ten opsigte van elke aansoek lê ter insae by die Plaaslike Padvervoerraad se kantoor.

GPGWR289

- 1) AOGPGP0122011 2) PH DERBY 6811105079085 4
- 4) LGPGP01110671 Replacement of Vehicle
- 6)
- 7.1.) Proposed List of Routes
- 7.1.1.) Minibus taxi-type service

- 3) NO 2 ALLIE STREET EXT 9, ELDORADO PARK, JHB, 1812 JOHANNESBURG SOUTHERN SUBURBS TRANSPORT SERVICES
- 5) 1 x 13 (Seating)
- Gazette Number: GPGWR289(MBT APPLICATIONS) (21 Jun 2017)
- 7.1.1.1. ELDORADO PARK EXT 9 TAXI RANK / KLIPTOWN TAXI RANK (Origin), JOHANNESBURG DOORNFONTEIN TAXI RANK (Destination) - GPCOJ(JSSTA)4001(10021E10021F00056752)FROM ELDORADO PARK EXTENSION 9 TAXI RANK, LOAD, PROCEED INTO ST.VINCENT STREET, TURN LET INTO EAST ROAD, PROCEED INTO BOUNDARY ROAD, TURN RIGHT INTO UNION AVENUE, TURN RIGHT INTO BUCKINGHAM AVENUE, TURN LEFT INTO ANYESBURY AVENUE, TURN RIGHT INTO SYD MOLENA STREET, TURN LEFT INTO GEORGE ELLIOT AVENUE, PROCEED AND TURN LEFT INTO CAVENDISH STREET, TURN RIGHT INTO UNION AVENUE, TURN RIGHT INTO MILNERTON STREET, TURN LEFT INTO MAPELABERG ROAD, TUN LEFT INTO WITTEBERG AVENUE, TURN RIGHT INTO UNION AVENUE, TURN LEFT INTO GOLDEN HIGHWAY, TURN RIGHT INTO MAIN ROAD, TURN RIGHT INTO COLUMBINE AVENUE, TURN LEFT INTO M1 NORTH, PROCEED AND RETURN LEFT INTO CROWNWOOD ROAD, TURN RIGHT INTO NORTHERN PARKWAY ROAD, PROCEED INTO ALEMEIN ROAD, TURN LEFT INTO LANDBROUGH STREET, TURN RIGHT INTO BOOYSENS ROAD, PROCEED INTO SAUER STREET, TURN RIGHT INTO BREE STREET, TURN RIGHT INTO BOOYSENS ROAD, PROCEED INTO SAUER STREET, TURN RIGHT INTO BREE STREET, TURN RIGHT INTO END STREET, TURN RIGHT INTO ROCKY STREET, PROCEED INTO ERROR STREET, TURN RIGHT INTO STAIB STREET, PROCEED AND ENTER DOORNFONTEIN TAXI RANK, (CNR. STAIB AND ANGLE STREET)

RETURN ROUTE:

FROM DOORNFONTEIN TAXI RANK, LOAD PROCEED INTO ANGLE STREET, TURN RIGHT INTO VAN BEEK STREET, TURN LEFT INTO ERROR STREET, TURN LEFT INTO HEIDELBERG STREET, PROCEED AND JOIN M2 WEST, PROCEED AND JOIN GOLDEN HIHGWAY, TURN RIGHT INTO UNION AVENUE, TURN LEFT INTO WITTEBERG AVENUE, TURN RIGHT INTO MAPELBERG ROAD, TURN RIGHT INTO MILNERTON STREET, TURN LEFT INTO UNION AVENUE, TURN LEFT INTO BOUNDARY ROAD, PROCEED INTO EAST ROAD, TURN RIGHT INTO ST. VINCENT STREET, PROCEED AND ENTER ELDORADO PARK EXT 9 TAXI RANK, DROP OFF AND LOAD.

7.1.1.2. KLIPTOWN (WALTER SISULU SQUARE TAXI RANK) / ELDORADO PARK (Origin), ORANGE FARM BLUE TAXI RANK (Destination) - GPCOJ(JSSTA)4002(10021G10021H00056753)FROM KLPTOWN WALTER SISULU SQUARE TAXI RANK, LOAD, PROCEED INTO MAIN ROAD, TURN RIGHT INTO BRIDGE ROAD, TURN LEFT INTO FUSCHIA ROAD, TURN RIGHT INTO KLIPSPRUIT VALLEY ROAD, PROCEED INTO R558, TURN LEFT INTO R557, TURN RIGHT INTO GOLDEN HIGHWAY, TURN LEFT INTO UNKNOWN STREET, PROCEED AND ENTER ORANGE FARM BLUE TAXI RANK, DROP OFF AND LOAD.

RETURNING USING SAME ROUTE:

7.1.1.3. KLIPTOWN (WALTER SISULU SQUARE TAXI RANK) / ELDORADO PARK (Origin), LENASIA TAXI RANK (Destination) - GPCOJ(JSSTA)4003(10021G10021P00056754)FROM KLIPTON WALTER SISULU SQUARE TAXI RANK, LOAD, PROCEED INTO MAIN ROAD, TURN RIGHT INTO BRIDGE ROAD, TURN LEFT INTO FUSCIA ROAD, TURN RIGHT INTO KLIPSPRUIT VALLEY ROAD, TURN RIGHT INTO NIRVANA DRIVE, TURN LEFT INTO LENASIA DRIVE, TURN LEFT INTO ROSE AVENUE, TURN RIGHT INTO ELAND STREET, TURN RIGHT INTO ANEMONE AVENUE, PROCEED AND ENTER LENASIA TAXI RANK, (CNR ANEMONE AVENUE AND GEMSBOK STREET), DROP OFF AND LOAD.

RETURN USING SAME ROUTE

7.1.1.4. SOUTHGATE MALL TAXI RANK (Origin), ELDORADO PARK EXTENSION 5 TAXI RANK / KLIPTOWN TAXI RANK / NATURENA (Destination) - GPCOJ(JSSTA)4004(1001YK10021I00056756)FROM SOUTHGATE MALL TAXI RANK, LOAD, PROCEED AND TURN RIGHT INTO COLUMBINE AVENUE, TURN LEFT INTO MAIN ROAD, TURN LEFT INTO FLORA STREET, TURN RIGHT INTO JAN DE NECKER AVENUE, TURN LEFT INTO MALTA ROAD, TURN RIGHT INTO HEFER STREET, TURN LEFT INTO NICOL AVENUE, TURN RIGHT INTO HEFER STREET, PROCEED AND TURN LEFT INTO NICOL AVENUE, TURN RIGHT INTO HEFER STREET, PROCEED AND TURN LEFT INTO ROAD FROM VEREENIGING, TURN LEFT INTO JAN DE NECKER AVENUE, PROCEED INTO HOOF ROAD, PROCEED AND ENTER ELDORADO PARK EXT. 5 TAXI RANK, DROP OFF AND LOAD.

RETURN USING SAME ROUTE

7.1.1.5. SOUTHGATE MALL TAXI RANK (Origin), ELDORADO PARK EXTENSION 5 TAXI RANK / KLIPTOWN TAXI RANK / NATURENA (Destination) - GPOCJ(JSSTA)4004.A1(1001YK10021I00056757)FROM SOUTHGATE MALL TAXI RANK, LOAD, PROCEED AND TURN RIGHT INTO COLUMBINE AVENUE, PROCEED AND LEFT INTO GOLDEN HIGHWAY, TURN RIGHT INTO HOOF ROAD, PROCEED AND ENTER ELDORADO PARK EXT. 5 TAXI RANK, DROP OFF AND LOAD.

RETURN BACK USING SAME ROUTE

7.1.1.6. SOUTHGATE MALL TAXI RANK (Origin), ENNERDALE 1ST AGAAT TAXI RANK (Destination) -GPOCJ(JSSTA)4005(1001YK10021J00056760)FROM SOUTHGATE MALL TAXI RANK, LOAD, TURN LEFT INTO RIFLE RANGE ROAD, PROCEED AND TURN RIGHT INTO COLUMBINE AVENUE, TURN LEFT INTO GOLDEN HIGHWAY, TURN RIGHT INTO R557, TURN RIGHT INTO JAMES STREET, TURN LEFT INTO CARINA ROAD, TURN LEFT INTO POSEIDON STREET, PROCEED AND TURN LEFT INTO PERCY STREET, TURN RIGHT INTO SEVENTH AVENUE, TURN LEFT INTO UNKNOWN STREET, PROCEED INTO OLIVEN STREET, PROCEED INTO GEORGE STREET, TURN LEFT INTO MIMETIET STREET, PROCEED AND ENTER AGAAT ROAD ENNERDALE TAXI RANK, DROP OFF AND LOAD.

RETURN USING SAME ROUTE

7.1.1.7. KLIPTOWN STATION TAXI RANK (Origin), KLIPTOWN INDUSTRY TAXI RANK (Destination) -GPOCJ(JSSTA)4006(10021K10021L00056762)FROM KLIPTOWN STATION TAXI RANK, LOAD, PROCEED INTO STOCKWELL AVENUE, TURN LEFT INTO EAST ROAD, TURN LEFT INTO KIMBERLEY AVENUE, TURN LEFT INTO CAVENDISH ROAD, TURN RIGHT INTO STOCKWELL AVENUE, DROP OFF AND LOAD,

RETURN BACK USING SAME ROUTE

7.1.1.8. KLIPSPRUIT WEST SHOPPING CENTER TAXI RANK (Origin), JOHANNESBURG/ NATURENA / DOORNFONTEIN/ SOUTHGATE (Destination) - GPOCJ(JSSTA)4007(10021M10021N00056763)FROM KLIPSPRUIT WEST SHOPPING CENTER TAXI RANK, LOAD, PROCEED INTO ST. ETIENNE STREET, TURN LEFT INTO KLIPSPRUIT VALLEY ROAD, PROCEED INTO MAIN ROAD, PROCEED INTO HOOF ROAD, PROCEED INTO JAN DE NECKER DRIVE, TURN RIGHT INTO ROAD FROM VEREENIGING, TURN RIGHT INTO UNKNOWN STREET, PROCEED INTO HEFER STREET, TURN LEFT INTO NICOL AVENUE, TURN RIGHT INTO HEFER STREET, TURN LEFT INTO MALTER STREET, TURN RIGHT INTO JAN DE NECKER AVENUE, TURN LEFT INTO FLORA STREET, TURN RIGHT INTO MAIN ROAD, PROCEED INTO RIFLE RANGE ROAD, TURN LEFT INTO SHAKESPEARE AVENUE, TURN RIGHT INTO ALWEN WEST ROAD, PROCEED INTO DORADO ROAD, TURN RIGHT INTO NORTHERN PARKWAY ROAD, PROCEED INTO ALAMEIN ROAD, TURN LEFT INTO LANDSBOROUGH STREET, TURN RIGHT INTO BOOYSENS ROAD, PROCEED INTO SUAER STREET, PROCEED AND ENTER JOHANNESBURG METRO MALL TAXI RANK, DROP OFF AND LOAD.

RETURN USING SAME ROUTE

7.1.1.9. KLIPSPRUIT WEST SHOPPING CENTER TAXI RANK (Origin), JOHANNESBURG METRO MALL TAXI RANK (Destination) - GPOCJ(JSSTA)4007.A1(10021M1001RW00056764)FROM KLIPSPRUIT WEST SHOPPING CENTER TAXI RANK, LOAD, PROCEED INTO ST. ETIENNE STREET, TURN LEFT INTO KLIPSPRUIT VALLEY ROAD, TURN LEFT INTO FUSCIA ROAD, TURN RIGHT INTO BRIDGE ROAD, TURN LEFT INTO MAIN ROAD, TURN RIGHT INTO UNION AVENUE, PROCEED AND TURN LEFT INTO GOLDEN HIGHWAY, PROCEED AND JOIN N1 NORTH, PROCEED AND JOIN N12 EAST, PROCEED AND JOIN M1 NORTH, PROCEED AND TURN LEFT INTO BOOYSENS ROAD, PROCEED INTO SAUER STREET, PROCEED AND ENTER JOHANNESBURG METRO MALL TAXI RANK, DROP OFF AND LOAD.

RETURN USING SAME ROUTE

7.1.1.1 FREEDOM PARK (SHOPRITE) TAXI RANK (Origin), LENASIA TAXI RANK (Destination) -GPOCJ(JSSTA)4008(10021010021P00056765)FREEDOM PARK SHOPRITE TAXI RANK, LOAD, PROCEED INTO JAN DE NECKER DRIVE, PROCEED INTO HOOF ROAD, TURN LEFT INTO CONCORDE ROAD, PROCEED INTO CAVENDISH ROAD, TURN RIGHT INTO KIMBERLEY AVENUE, TURN RIGHT INTO EAST ROAD, TURN LEFT INTO MAIN ROAD, PROCEED INTO KLIPSPRUIT VALLEY ROAD, TIRN RIGHT INTO NIRVANA DRIVE, TURN LEFT INTO LENASIA DRIVE, TURN LEFT INTO ROSE AVENUE, TURN RIGHT INTO ELAND STREET, TURN LEFT INTO ANEMONE AVENUE, PROCEED AND ENTER LENASIA TAXI RANK. (CNR ANEMONE AVENUE AND GEMSBOK STREET)

RETURN USING SAME ROUTE

7.1.1.1 SOUTHGATE MALL TAXI RANK (Origin), JOHANNESBURG DOORNFONTEIN TAXI RANK/ BRAAMFONTEIN/ COMMISSIONER STREET TAXI RANK (Destination) - GPOCJ(JSSTA)4009(1001YK10021T00056766)FROM SOUTHGATE MALL TAXI RANK, LOAD, TURN RIGHT INTO RIFLE RANGE ROAD, TURN LEFT INTO SHAKESPEARE AV EVENUE, TURN RIGHT INTO ALWEN WEST ROAD, PROCEED INTO DORADO AVENUE, TURN RIGHT INTO NORTHERN PARK WAY, PROCEED INTO ALAMEIN ROAD, TURN LEFT INTO LANDSBOROUGH STREET, TURN RIGHT INTO BOOYSENS ROAD, PROCEED INTO SAUER STREET, TURN RIGHT INTO BOOYSENS ROAD, PROCEED INTO SAUER STREET, TURN RIGHT INTO BOOYSENS ROAD, PROCEED INTO ROCKY STREET, PROCEED INTO ERROR STREET, TURN RIGHT INTO STAIB STREET, PROCEED AND ENTER DOORNFONTEIN TAXI RANK, (CNR STAIB STREET)

2

AND ANGLE STREET), DROP OFF AND LOAD.

RETURN USING SAME ROUTE

7.1.1.1 ZAKARIA PARK TAXI RANK (Origin), JOHANNESBURG METRO MALL TAXI RANK (Destination) -GPOCJ(JSSTA)4010(10021U1001RW00056767)FROM ZAKARIA PARK TAXI RANK, LOAD, PROCEED INTO TUMERIC AVENUE, PROCEED INTO CHILLE STREET, TURN RIGHT INTO GOLDEN HIGHWAY, TURN RIGHT INTO JAN DE NECKER DRIVE, PROCEED INTO OLD VEREENIGING ROAD, TURN RIGHT INTO GOLDEN HIGHWAY, TURN RIGHT INTO COLUMBINE AVENUE, TURN LEFT INTO M1 NORTH, PROCEED AND TURN LEFT INTO BOOYSENS ROAD, PROCEED INTO SAUER STREET, PROCEED AND ENTER JOHANNESBURG METRO MALL TAXI RANK, DROP OFF AND LOAD

RETURN USING SAME ROUTE

7.1.1.1 FREEDOM PARK TAXI RANK (Origin), ORANGE FARM BLUE TAXI RANK (Destination) -GPOCJ(JSSTA)4011(10021V10021H00056768)FREEDOM PARK SHOPRITE TAXI RANK, LOAD, PROCEED INTO JAN DE NECKER DRIVE, PROCEED INTO HOOF ROAD, TURN LEFT INTO CONCORDE ROAD, PROCEED INTO CAVENDISH ROAD, PROCEED AND TURN RIGHT INTO GOLDEN HIGHWAY, TURN LEFT INTO UNKNOWN STREET, PROCEED AND ENTER ORANGE FARM BLUE TAXI RANK. DROP OFF AND LOAD

RETURN ROUTE

FROM ORANGE FARM BLUE TAXI RANK, LOAD, TURN RIGHT INTO UNKNOWN STREET, TURN RIGHT INTO GOLDEN HIGHWAY, TURN LEFT INTO UNKNOWN ROAD, PROCEED INTO CAVENDISH ROAD, PROCEED AND TURN RIGHT INTO HOOF ROAD, PROCEED INTO JAN DE NECKER DRIVE, PROCEED AND ENTER FREEDOM PARK TAXI RANK, DROP OFF AND LOAD.

7.1.1.1 KLIPTOWN POST OFFICE WALTER SISULU SQUARE TAXI RANK / ELDORADO PARK (Origin), FREEDOM PARK KLIPTOWN TAXI RANK / NATURENA (Destination) - GPOCJ(JSSTA)4012(10021W10021X00056769)FROM KLIPTOWN WALTER SISULU SQUARE TAXI RANK, LOAD, PROCEED INTO UNION AVENUE, TURN RIGHT INTO MILNERTON STREET, TURN LEFT INTO MAPELABERG ROAD, TURN LEFT INTO WITTERBERG AVENUE, TURN RIGHT INTO UNION AVENUE, TURN LEFT INTO GOLDEN HIGHWAY, TURN LEFT INTO JAN DE NECKER DRIVE, TURN LEFT INTO PARKWAY DRIVE, PROCEED INTO CONVENYOR ROAD, TURN RIGHT INTO FURNACE STREET, TURN RIGHT INTO FOUNDRY STREET, TURN RIGHT INTO FOUNDRY STREET, TURN RIGHT INTO FURNACE STREET, TURN RIGHT INTO FOUNDRY STREET, TURN RIGHT INTO FOUNDRY STREET, TURN RIGHT INTO FOUNDRY DRIVE, TURN LEFT INTO CONCERDED INTO PARKWAY DRIVE, TURN RIGHT INTO FOUNDRY STREET, TURN RIGHT INTO FOUNDRY STREET, TURN RIGHT INTO FOUNDRY STREET, TURN RIGHT INTO FOUNDRY DRIVE, TURN RIGHT INTO CONCERDED INTO PARKWAY DRIVE, TURN RIGHT INTO FOUNDRY STREET, TURN RIGHT INTO FOUNDRY DRIVE, TURN RIGHT INTO FUSIE STREET, TURN RIGHT INTO CONVERYOR ROAD, PROCEED INTO PARKWAY DRIVE, TURN RIGHT INTO JAN DE NECKER DRIVE, PROCEED INTO HOOF ROAD, TURN LEFT INTO CONCORDE ROAD, PROCEED INTO CAVENDISH ROAD, TURN RIGHT INTO KIMBERLEY AVENUE, TURN RIGHT INTO EAST ROAD, PROCEED INTO BOUNDARY ROAD, PROCEED AND ENTER FREEDOM PARK KLIPTOWN TAXI RANK, DROP OFF AND LOAD.

RETURN USING SAME ROUTE

7.1.1.1 SLOVO PARK TAXI RANK / ELDORADO PARK (Origin), JOHANNESBURG METRO MALL TAXI RANK / BRAAMFONTEIN (Destination) - GPCOJ(JSSTA)4013(10021Y10021Z00056770)FROM SLOVO PARK TAXI RANK, LOAD, PROCEED INTO STOCKWELL AVENUE, TURN LEFT INTO CONCORDE TURN RIGHT INTO HOOF ROAD, GOLDEN HIGHWAY, PROCEED AND JOIN M1 NORTH, PROCEED AND TURN LEFT INTO BOOYSENS ROAD, PROCEED STRAIGHT INTO SAUER STREET, PROCEED AND ENTER JOHANNESBURG METRO MALL TAXI RANK, DROP OFF AND LOAD

RETURN ROUTE

FROM JOHANNESBURG METRO MALL TAXI RANK, LOAD, PROCEED AND TURN RIGHT INTO PIM STREET, TURN RIGHT INTO SIMMONDS STREET, TURN RIGHT INTO ANDERSON STREET, TURN LEFT INTO SAUER STREET, PROCEED INTO BOOYSENS ROAD, PROCEED INTO KIMBERLEY ROAD, PROCEED INTO M1 NORTH, PROCEED INTO GOLDEN HIGHWAY, TURN RIGHT INTO HOOF ROAD, TURN LEFT INTO CONCORDE ROAD, TURN RIGHT INTO STOCKWELL AVENUE, PROCEED AND ENTER SLOVO PARK TAXI RANK, DROP OFF AND LOAD.

7.1.1.1 KLIPTOWN TAXI RANK / ELDORADO PARK (Origin), TO NASREC FNB SOCCER STADIUM/ ORMONDE VIEW / AEROTON (Destination) - GPCOJ(JSSTA)4014(10022010022100056771)FROM KLIPTOWN/ ELDORADO PARK TAXI RANK, LOAD, PROCEED ON TO UNION ROAD. TURN LEFT INTO THE GOLDEN HIGHWAY AND PROCEED ON THE R553 JOINING ADCOCK INGHAM AND TURN RIGHT JOINING NASREC ROAD. PROCEED LEFT DOWN NASREC ROAD PASSING THE EXIBITION CENTRE AND TURN LEFT INTO NASREC.

RETURN ON SAME ROUTE

7.1.1.1 KLIPTOWN TAXI RANK / ELDORADO PARK (Origin), TO EDGARDALE TAXI RANK (Destination) -

GPCOJ(JSSTA)4015(10022010022200056772)PROCEED ON THE N1 NORTH TAKE ROODEPOORT TURN OFF LEFT AND JOINS IN TO MAIN REEF ROAD TURN INTO PRESS STREET JOIN UP WITH LOKOMOTIVE STREET TURN LEFT FROM LOKOMOTIVE STREET TURN LEFT INTO HOOP STREET LEADING UP TO EDGARDALE.

RETURN ON SAME ROUTE.

7.1.1.1 KLIPTOWN TAXI RANK / ELDORADO PARK (Origin), TO VLAKFONTEIN TAXI RANK (Destination) -GPCOJ(JSSTA)4016(10022010022300056773)FROM KLIPTOWN TAXI RANK PROCEED TO UNION ROAD AT KLIPTOWN POST OFFICE. AT POST OFFICE TURN RIGHT INTO BOUNDRY ROAD PROCEED DOWN TO NANCEFIELD INDUSTRIAL AREA JOINING THE GOLDEN HIGHWAY. AT GOLDEN HIGHWAY TURN RIGHT AND PROCEED TO EIKENHOF FOURWAY STOP. AT FOURWAY STOP AT EIKENHOF PROCEED ON THE GOLDEN HIGHWAY UP TO ZACHARIA PARK. AT ZACHARIA PARK FILLING STATION (CALTEX) TURN LEFT OFF THE GOLDEN HIGHWAY ONTO TUMARIC DRIVE. DRIVE STRAIGHT AND TURN RIGHT ONTO CLOVE DRIVE PROCEED STRAIGHT AND TURN RIGHT IN BORAGE STREET. DRIVES ALONG THE ROAD UNTIL BY THE T-JUNCTION TURN LEFT INTO VLAKFONTEIN. NEXT TO JUNCTION TURN LEFT INTO THE NEXT INTERSECTION AT THE TERMINAL.

RETURN TRIP THE SAME

- 7.1.1.1 KLIPSPRUIT WEST TAXI RANK (Origin), BRAAMFONTEIN INFORMAL TAXI RANK (Destination) -GPCOJ(JSSTA)4017(10022410022500056774)FROM KLIPSPRUIT WEST SHOPPING CENTER TAXI RANK, LOAD, PROCEED INTO ST.ETTIENNE STREET, TURN LEFT INTO KLIPSPRUIT VALLEY ROAD, PROCEED INTO MAIN ROAD, PROCEED INTO HOOF ROAD, PROCEED INTO JAN DE NECKER DRIVE, TURN RIGHT INTO ROAD FROM VEREENIGING, TURN RIGHT INTO UNKNOWN STREET, PROCEED INTO HEFER STREET, TURN LEFT INTO NICOL AVENUE, TURN RIGHT INTO HEFER STREET, TURN LEFT INOT MALTA STREET, TURN RIGHT INTO JAN DER NECKER AVENUE, TURN LEFT INTO FLORA STREET, TURN RIGHT INTO ALWEN WEST STREET, PROCEED INTO DORADO, TURN LEFT INTO SHAKESPEARE AVENUE, TURN RIGHT INTO ALWEN WEST STREET, PROCEED INTO DORADO ROAD, TURN RIGHT INTO NORTHERN PARKWAY ROAD, PROCEED INTO ALEMIEN ROAD, TURN RIGHT INTO LANDSBROUGH STREET, TURN RIGHT INTO BOOYSENS ROAD, PROCEED INTO SAUER STREET RIGHT INTO DE KORTE UNTIL STATION ROAD, TURNING LEFT AT STATION ROAD AND RIGHT INTO WOLMARANS AND RIGHT ONTO THE M1 SOUTH ON RAMP RETURN TRIP.
- 7.1.1.2 FREEDOM PARK TAXI RANK (Origin), DOORNFONTEIN INFORMAL TAXI RANK (Destination) -GPCOJ(JSSTA)4018(10021V10022600056775)FROM FREEDOM PARK OLD VEREENIN\GING ROAD INTO GOLDEN HIGHWAY PASS (SUNCITY) DIEPLKOOF PRISON VIA MEREDALE MAIN ROAD INTO SOUTHGATE VIA RIFLE RANGE, LEFT INTO SHAKESPEARE, INTO ALWEN WEST PASS WITPOS AND GOLD REEF CITY, SOUTHDALE SHOPPING CENTRE, BOOYSENS ROAD VIA SELBY INTO SAUER STREET, RIGHT INTO BREE STREET, PROCEED TO DOORNFONTEIN.

ALTERNATIVELY FROM BREE STREET, TURN LEFT INTO RISSIK STREET, TURN LEFT INTO DE KORTE STREET, PROCEED TO BRAAMFONTEIN, DROP OFF AND LOAD.

- 7.1.1.2 SOUTHGATE SHOPPING CENTER TAXI RANK (Origin), ELDORADO PARK/ KLIPTOWN TAXI RANK (Destination) -GPCOJ(JSSTA)4019(10022710022800056776)FROM SOUTHGATE VIA NATURENA ONTO MAIN ROAD TO 2 ALTERNATIVE TURNS. STRAIGHT WITH MAIN ROAD OR RIGHT INTO COLUMBINE, LEFT ONTO GOLDEN HIGHWAY, DOWN MAIN ROAD, LEFT AT FLORA STREET, INTO NATURENA, THROUGH TO OLD VEREENIGING ROAD, TO FREEDOM PARK ACROSS GOLDEN HIGHWAY, INTO MAIN ROAD, INTO EXTENSION AND KLIPSPRUIT WEST, GOLDEN HIGHWAY, PAS DEVLAND, TURN RIGHT AT UNION ROAD TO ELDORADO EXTENSION 2, 6, 7, PROCEED TO KLIPTOWN AND KLIPSPRUIT WEST, DROP OFF AND LOAD.
- 7.1.1.2 KLIPSPRUIT WEST TAXI RANK (Origin), SOUTHGATE SHOPPING CENTER TAXI RANK (Destination) -GPCOJ(JSSTA)4020(10022410022700056778)FROM KLIPSPRUIT WEST SHOPPING CENTRE VIA UNION ROAD, ST. ETTIENE STREET VIA FUSCHIA ROAD, INTO BRIDGE STREET VIA KLIPTOWN POST OFFICE, UNION ROAD ONTO GOLDEN HIGHWAY TURN LEFT INTO GOLDEN HIGHWAY, PASS DEVELAND, DIEPKLOOF PRISON, PROCEED TO SOUTHGATE MALL, DROP OFF AND LOAD.
- 7.1.1.2 ELDORADO PARK/ KLIPTOWN TAXI RANK (Origin), JOHANNESBURG / DOORNFONTEIN/ BRAAMFONTEIN (Destination) - GPCOJ(JSSTA)4021(10022810022900056779)FROM EXTENSION 9 KLIPSPRUIT WEST, EXECTRA INTO MAIN ROAD, CROSSING GOLDEN HIGHWAY INTO FREEDOM PARK ALONG OLD VEREENIGING ROAD. RIGHT INTO NATURENA EXTENSION VIA FLORA STREET, STRIAGHT INTO SUNCITY DIEPKLOOF PRISON, INTO MAIN ROAD TO SOUTHGATE SHOPPING CENTRE, INTO RIFLE RANGE ROAD, LEFT INTO SHAKSPEARE VIA WITSPOS, GOLD REEF CITY INTO SOUTHDALE SHOPPING CENTRE, LEFT INTO LANDSBOROUGH STREET, INTO BOOYSENS ROAD, TO SELBY INTO SAUER STREET, RIGHT INTO BREE STREET, PROCEED TO

4

DOORNFONTEIN.

ALTERNATIVELY FROM BREE STREET, TURN LEFT INTO RISSIK STREET, TURN LEFT INTO DE KORTE STREET, PROCEED TO BRAAMFONTEIN, DROP OFF AND LOAD.

7.1.1.2 SOUTHGATE SHOPPING CENTER TAXI RANK (Origin), CORRONATIONVILLE TAXI RANK (Destination) -GPCOJ(JSSTA)4022(10022710022A00056780)EXIT SOUTHGATE ONTO RIFLE RANGE ROAD TURNING RIGHT, PROCEED TURNING LEFT ONTO NASREC ROAD, PROCEED PAST FNB STADIUM, PROCEED STRIGHT UP TO MAIN REEF ROAD, TURN LEFT ON MAIN REEF ROAD, TURN RIGHT AT LINK ROAD, PROCEED TO NEWCLARE ROAD, PROCEEDING ON PRICE STREET, TURN RIGHT INTO FUEL ROAD, TURN RIGHT INTO OUDSHORING STREET AT THE TAXI RANK.

RETURN TRIP THE SAME.

- 7.1.1.2 BUSHKOPPIES ELDORADO PARK (Origin), JOHANNESBURG BRAAMFONTEIN (Destination) -GPCOJ(JSSTA)4023(10022B10022C00056782)FROM BUSHKOPPIES TAXI RANK ON THE CORNER OF STOCKWELL AND PALMERSTON STREET, PROCEED ON STEVE WEG, THROUGH BUSHKOPPIES ESTATES, TURNING LEFT INTO MALBOROUGH STREET, JOINING CONCORDE ROAD, TURNING RIGHT ONTO CONCORDE ROAD, JOINING MAIN ROAD, TURN RIGHT, PROCEED UP TO GOLDEN HIGHWAY PROCEED AND JOIN N1 NORTH, PROCEED AND JOIN N12 EAST, PROCEED AND JOIN M1 NORTH, PROCEED AND TURN LEFT INTO BOOYSENS ROAD, PROCEED INTO SAUER STREET, PROCEED AND ENTER JOHANNESBURG METRO MALL TAXI RANK, DROP OFF AND LOAD.
- 7.1.1.2 NATURENA TAXI RANK/ SUNCITY (Origin), DOORNFONTEIN INFORMAL TAXI RANK (Destination) -GPCOJ(JSSTA)4024(10022D10022600056784)FROM NATURENA TAXI RANK, LOAD, TURN RIGHT INTO JAN DE NECKER STREET, RIGHT INTO MAIN RAOD, PROCEED ONTO RIFLE RANGE ROAD, TURN LEFT ONTO SHAKEPEARE ROAD, PROCEED ONTO NORTHERN PARKWAY ROAD PROCEED PASS GOLD REEF CITY , PROCEED ONTO ALEMEIN STREET, TURN LEFT ONTO LANDSBROUGH ROAD, TURN RIGHT ONTO BOOYSENS ROAD, PROCEED ONTO SAUER STREET, TURN RIGHT ONTO BREE STREET UNTIL DOORNFONTEIN TAXI RANK

RETURN TRIP THE SAME

7.1.1.2 VLAKFONTEIN TAXI RANK (Origin), SOUTHGATE MALL TAXI RANK (Destination) -GPCOJ(JSSTA)4025(10020R1001YK00058553)FROM VLAKFONTEIN TAXI RANK, LOAD, TURN RIGHT INTO GOLDEN HIGHWAY, PROCEED AND PASS ELDORADO PARK, DEVLAND, VIKING AND TURN RIGHT INTO COLUMBINE AVENUE, TURN LEFT INTO SOUTHGATE MALL TAXI RANK, DROP OFF AND LOAD.

RETURN USING SAME ROUTE FROM VLAKFONTEIN TURN RIGHT INTO GOLDEN HIGHWAY, PROCEED INTO JAN DE NECKER, TURN RIGHT INTO HEFER ROAD, PROCEED INTO NATURENA, TURN LEFT INTO MALTA ROAD,TURN RIGHT INTO JAN DE NECKER ROAD, TURN LEFT INTO FLORA STREET, TURN RIGHT INTO MAIN ROAD, TURN RIGHT INTO COLUMBINE ROAD, TURN LEFT INTO SOUTHGATE.

- 1) AOGPGP0122012 2) G V CARELSE 5609270118089
- 4) LGPGP01107289 Transfer of OL

JOHANNESBURG COMMUNITY TAXI ASSOCIATION 5) 1 x 13 (Seating) Gazette Number: GPGWR289(MBT APPLICATIONS) (21 Jun 2017)

3) P.O BOX 969980, BRIXTON, JOHANNESBURG, 2019

7.1.) Proposed List of Routes

6)

- 7.1.1.) Minibus taxi-type service
- 7.1.1.1. Greymont (Northcliff) (Origin), JOHANNESBURG METRO MALL TAXI RANK (Destination) -
 - GPĆOJ(JCTA)3101(1206111001RW00058621)START ROCKCLIFF DRIVE (Č/O ROCKĆLIFF DR AND COLUMBIA RD), CONTINUE FIFTH ROAD, TURN RIGHT NINTH STREET, TURN LEFT WEST ROAD, TURN RIGHT LONG ROAD, TURN LEFT EIGHTH STREET, TURN LEFT MEYER ROAD, CONTINUE JOHANNES ROAD, TURN RIGHT CORONATION STREET, CONTINUE EDWARD ROAD, CONTINUE THORNTON ROAD, TURN LEFT TENBY STREET, TURN RIGHT LEWES ROAD, TURN RIGHT PERTH ROAD, TURN LEFT AKADEMIE ROAD, TURN RIGHT STUDENTE AVENUE, CONTINUE BANFF AVENUE, TURN LEFT HAMPTON AVENUE, TURN RIGHT RIPLEY ROAD, TURN LEFT CAROLINE STREET, TURN LEFT GOUSBLOM STREET, TURN RIGHT AANDBLOM STREET, CONTINUE FIRST STREET, TURN RIGHT KRAUSE STREET, TURN LEFT EIGHTH STREET, TURN RIGHT DE LA REY STREET, CONTINUE SUBWAY STREET, TURN LEFT CARR STREET, TURN RIGHT BURGHERSDORP STREET, CONTINUE BREE STREET, TURN RIGHT KRUIS STREET, TURN RIGHT JEPPE STREET, TURN RIGHT SAUER STREET, END

(C/O SAUER ST AND PIM ST)

RETURN ROUTE

START PIM STREET (C/O PIM ST AND SAUER ST), TURN RIGHT SIMMONDS STREET, TURN RIGHT JEPPE STREET, CONTINUE MINNAAR STREET, TURN RIGHT MALHERBE STREET, TURN LEFT BREE STREET, CONTINUE BURGHERSDORP STREET, TURN LEFT CARR STREET, TURN RIGHT SUBWAY STREET, CONTINUE DE LA REY STREET, TURN LEFT EIGHTH STREET, TURN RIGHT KRAUSE STREET, TURN LEFT FIRST STREET, CONTINUE AANDBLOM STREET, TURN LEFT GOUSBLOM STREET, TURN RIGHT CAROLINE STREET, TURN LEFT SYMONS ROAD, TURN RIGHT COLLINS STREET, TURN RIGHT RIPLEY ROAD, TURN LEFT HAMPTON AVENUE, TURN RIGHT BANFF AVENUE, CONTINUE STUDENTE AVENUE, TURN LEFT AKADEMIE ROAD, TURN RIGHT PERTH ROAD, TURN LEFT LEWES ROAD, TURN LEFT TENBY STREET, TURN RIGHT THORNTON ROAD, CONTINUE EDWARD ROAD, CONTINUE CORONATION STREET, TURN LEFT JOHANNES ROAD, CONTINUE MEYER ROAD, TURN RIGHT STREET, TURN RIGHT LONG ROAD, TURN LEFT WEST ROAD, TURN RIGHT NINTH STREET, TURN LEFT FIFTH ROAD, CONTINUE ROCKCLIFF DRIVE, END (C/O ROCKCLIFF DR AND COLUMBIA RD)

7.1.1.2. BANFIELD - BARKER (Origin), JOHANNESBURG METRO MALL TAXI RANK (Destination) -

GPCOJ(JCTA)3102(1A4D491001RW00058622)START BANFIELD (C/O BANFIELD ST. AND BAKER ST.), TURN LEFT RICHARD ROAD, TURN LEFT BANFIELD, CONTINUE CHARLES, TURN RIGHT HAMILTON, TURN LEFT FUEL, CONTINUE FUEL, CONTINUE HARMONY, TURN RIGHT PORTLAND, CONTINUE HIGH, CONTINUE BARTLETT, TURN RIGHT QUEENS, CONTINUE QUEENS, CONTINUE BREE STREET, CONTINUE BREE STREET, CONTINUE BREE STREET, TURN RIGHT KRUIS STREET, TURN RIGHT JEPPE STREET, TURN RIGHT SAUER STREET, END (C/O SAUER ST. AND PIM ST.)

RETURN ROUTE

START PIM (C/O SAUER ST. AND PIM ST.) , TURN RIGHT SIMMONDS, TURN RIGHT JEPPE, CONTINUE MINNAAR, TURN RIGHT MALHERBE, TURN LEFT BREE, CONTINUE QUEENS, TURN RIGHT QUEENS, TURN LEFT BARTLETT, CONTINUE HIGH, CONTINUE PORTLAND, TURN LEFT HARMONY, CONTINUE FUEL, TURN RIGHT HAMILTON, TURN LEFT CHARLES, TURN RIGHT RICHARD ROAD, TURN RIGHT BANFIELD, END (C/O BANFIELD RD AND BARKER ST)

7.1.1.3. BANFIELD - BARKER (Origin), JOHANNESBURG METRO MALL TAXI RANK (Destination) -

GPCOJ(JCTA)3102.A1(1AAD491001RW00058623)START BANFIELD ROAD (C/O BANFIELD RD AND BAKER RD), CONTINUE CHARLES STREET, TURN RIGHT HAMILTON STREET, TURN LEFT RUBEN AVENUE, TURN RIGHT STEYTLER STREET, TURN LEFT FUEL ROAD, CONTINUE HARMONY STREET, TURN RIGHT PORTLAND AVENUE, CONTINUE HIGH STREET, CONTINUE BARTLETT ROAD, TURN RIGHT QUEENS ROAD, TURN LEFT QUEENS ROAD, CONTINUE BREE STREET, CONTINUE BREE STREET, TURN LEFT END STREET, TURN RIGHT ROCKEY STREET, CONTINUE ERROR STREET, TURN RIGHT SIVEWRIGHT AVENUE, TURN RIGHT CHARLES STREET, CONTINUE MOSELEY STREET, TURN RIGHT END STREET, TURN LEFT JEPPE STREET, TURN RIGHT SAUER STREET, END SAUER STREET (C/O SAUER ST AND PIM ST)

RETURN ROUTE

START PIM STREET (C/O PIM ST AND SAUER ST), TURN RIGHT SIMMONDS STREET, TURN LEFT BREE STREET, TURN LEFT END STREET, TURN RIGHT ROCKEY STREET, CONTINUE ERROR STREET, TURN RIGHT SIVEWRIGHT AVENUE, TURN RIGHT CHARLES STREET, CONTINUE MOSELEY STREET, TURN RIGHT END STREET, TURN LEFT JEPPE STREET, CONTINUE JEPPE STREET, CONTINUE MINNAAR STREET, TURN RIGHT MALHERBE STREET, TURN LEFT BREE STREET, CONTINUE QUEENS ROAD, TURN RIGHT QUEENS ROAD, TURN LEFT BARTLETT ROAD, CONTINUE HIGH STREET, CONTINUE PORTLAND AVENUE, TURN LEFT HARMONY STREET, CONTINUE FUEL STREET, TURN RIGHT STEYTLER ROAD, TURN LEFT RUBEN AVENUE, TURN RIGHT HAMILTON STREET, TURN LEFT CHARLES STREET, CONTINUE BANFIELD ROAD, END BANFIELD ROAD (C/O BANFIELD RD AND BAKER RD)

- 7.1.1.4. Waterval Estate (Northcliff) (Origin), JOHANNESBURG METRO MALL TAXI RANK (Destination) -GPCOJ(JCTA)3103(1206171001RW00058624)START ERIC STREET (C/O ERIC ST AND MAIN ST), CONTINUE GRIFFITH ROAD, TURN LEFT HAMILTON STREET, TURN LEFT RUBEN AVENUE, TURN RIGHT STEYTLER ROAD, TURN LEFT FUEL ROAD, CONTINUE HARMONY STREET, TURN RIGHT PORTLAND AVENUE, CONTINUE HIGH STREET, CONTINUE BARTLETT ROAD, TURN RIGHT QUEENS ROAD, CONTINUE BREE STREET, TURN RIGHT KRUIS STREET, TURN RIGHT JEPPE STREET, TURN RIGHT SAUER STREET, END (C/O SAUER ST AND PIM STREET)
- 7.1.1.5. Waterval Estate (Northcliff) (Origin), JOHANNESBURG METRO MALL TAXI RANK (Destination) -GPCOJ(JCTA)3103.A1(1206171001RW00058625)START ERIC STREET (C/O ERIC ST AND MAIN ST), CONTINUE GRIFFITH ROAD, TURN LEFT HAMILTON STREET, TURN LEFT RUBEN AVENUE, TURN RIGHT STEYTLER ROAD, TURN LEFT FUEL ROAD, CONTINUE HARMONY STREET, TURN RIGHT PORTLAND AVENUE, CONTINUE HIGH STREET, CONTINUE BARTLETT ROAD, TURN RIGHT QUEENS ROAD, CONTINUE BREE STREET, TURN LEFT END STREET, TURN RIGHT ROCKEY STREET, CONTINUE ERROR STREET, TURN RIGHT SIVEWRIGHT AVENUE, TURN RIGHT CHARLES STREET, CONTINUE MOSELEY STREET, TURN RIGHT END STREET, TURN LEFT JEPPE STREET, TURN RIGHT SAUER STREET, END (C/O SAUER ST AND PIM ST)

RETURN ROUTE

START PIM STREET, TURN RIGHT SIMMONDS STREET, TURN LEFT BREE STREET, TURN LEFT END STREET, TURN RIGHT ROCKEY STREET, CONTINUE ERROR STREET, TURN RIGHT SIVEWRIGHT AVENUE, TURN RIGHT CHARLES STREET, CONTINUE MOSELEY STREET, TURN RIGHT END STREET, TURN LEFT JEPPE STREET, CONTINUE JEPPE STREET, CONTINUE MINNAAR STREET, TURN RIGHT MALHERBE STREET, TURN LEFT BREE STREET, CONTINUE QUEENS ROAD, TURN LEFT BARTLETT ROAD, CONTINUE HIGH STREET, CONTINUE PORTLAND AVENUE, TURN LEFT HARMONY STREET, CONTINUE FUEL ROAD, TURN RIGHT STEYTLER ROAD, TURN LEFT RUBEN AVENUE, TURN RIGHT HAMILTON STREET, TURN RIGHT GRIFFITH ROAD, CONTINUE ERIC STREET, END (C/O ERIC ST AND MAIN ST)

7.1.1.6. Delarey (Northcliff) (Origin), JOHANNESBURG METRO MALL TAXI RANK (Destination) -GPCOJ(JCTA)3104(1205F91001RW00058626)START EAST ON ONTDEKKERS ROAD (C/O ONTDEKKERS RD AND SIXTH ST), CONTINUE EAST ON MAIN ROAD, CONTINUE EAST ON PORTLAND AVENUE, CONTINUE EAST ON HIGH STREET, CONTINUE EAST ON BARTLETT ROAD, TURN RIGHT SOUTH ON QUEENS ROAD, CONTINUE EAST ON BREE STREET, TURN RIGHT SOUTH ON KRUIS STREET, TURN RIGHT WEST ON JEPPE STREET, TURN RIGHT NORTH ON SAUER STREET, END (C/O SAUER ST AND PIM ST)

RETURN ROUTE

START EAST ON PIM STREET (C/O SAUER ST AND PIM ST), TURN RIGHT SOUTH ON SIMMONDS STREET, TURN RIGHT WEST ON JEPPE STREET, CONTINUE WEST ON MINNAAR STREET, TURN RIGHT NORTH ON MALHERBE STREET, TURN LEFT WEST ON BREE STREET, CONTINUE WEST ON QUEENS ROAD, TURN LEFT WEST ON BARTLETT ROAD, CONTINUE WEST ON HIGH STREET, CONTINUE WEST ON PORTLAND AVENUE, CONTINUE WEST ON MAIN ROAD, CONTINUE WEST ON ONTDEKKERS ROAD, END (C/O ONTDEKKERS RD AND SIXTH ST)

7.1.1.7. Delarey (Northcliff) (Origin), JOHANNESBURG METRO MALL TAXI RANK (Destination) -GPCOJ(JCTA)3104.A1(1205F91001RW00058627)START ONTDEKKERS ROAD (C/O ONTDEKKERS RD AND SIXTH ST), CONTINUE MAIN ROAD, CONTINUE MAIN ROAD, CONTINUE PORTLAND AVENUE, CONTINUE HIGH STREET, CONTINUE BARTLETT ROAD, TURN RIGHT QUEENS ROAD, TURN LEFT QUEENS ROAD, CONTINUE BREE STREET , CONTINUE BREE STREET , TURN LEFT END STREET, TURN RIGHT ROCKEY STREET, CONTINUE ERROR STREET, TURN RIGHT SIVEWRIGHT AVENUE, TURN RIGHT CHARLES STREET, CONTINUE MOSELEY STREET, TURN RIGHT END STREET, TURN LEFT JEPPE STREET, TURN RIGHT SAUER STREET, END SAUER STREET (C/O SAUER ST AND PIM ST)

RETURN ROUTE

START PIM STREET (C/O PIM ST AND SAUER ST), TURN RIGHT SIMMONDS STREET, TURN LEFT BREE STREET, TURN LEFT END STREET, TURN RIGHT ROCKEY STREET, CONTINUE ERROR STREET, TURN RIGHT SIVEWRIGHT AVENUE, TURN RIGHT CHARLES STREET, CONTINUE MOSELEY STREET, TURN RIGHT END STREET, TURN LEFT JEPPE STREET, CONTINUE JEPPE STREET, CONTINUE MINNAAR STREET, TURN RIGHT MALHERBE STREET, TURN LEFT BREE STREET, CONTINUE QUEENS ROAD, TURN RIGHT QUEENS ROAD, TURN LEFT BARTLETT ROAD, CONTINUE HIGH STREET, CONTINUE PORTLAND AVENUE, CONTINUE MAIN ROAD, CONTINUE MAIN ROAD, CONTINUE ONTDEKKERS ROAD, END ONTDEKKERS ROAD (C/O ONTDEKKERS RD AND SIXTH ST)

7.1.1.8. Claremont (Northcliff) (Origin), JOHANNESBURG METRO MALL TAXI RANK (Destination) -GPCOJ(JCTA)3105(12060X1001RW00058628)START WEST ON KEISKAMMA ROAD (C/O KEISKAMMA RD AND ROSE ST), TURN RIGHT NORTH ON ANTOINETTE STREET, TURN LEFT WEST ON PRINCESS ROAD, TURN LEFT SOUTH ON HOPE STREET, TURN RIGHT WEST ON PLATEAU DRIVE, TURN RIGHT EAST ON MAIN ROAD, CONTINUE EAST ON PORTLAND AVENUE, CONTINUE EAST ON HIGH STREET, CONTINUE EAST ON BARTLETT ROAD, TURN RIGHT SOUTH ON BATTERY STREET, TURN LEFT EAST ON QUEENS ROAD, CONTINUE EAST ON BREE STREET, TURN RIGHT SOUTH ON KRUIS STREET, TURN RIGHT WEST ON JEPPE STREET, TURN RIGHT NORTH ON SAUER STREET, END SAUER STREET (C/O SAUER ST AND PIM ST)

RETURN ROUTE

START PIM STREET (C/O PIM ST AND SAUER ST), TURN RIGHT SOUTH ON SIMMONDS STREET, TURN RIGHT WEST ON JEPPE STREET, CONTINUE WEST ON MINNAAR STREET, TURN RIGHT NORTH ON MALHERBE STREET, TURN LEFT WEST ON BREE STREET, CONTINUE WEST ON QUEENS ROAD, TURN RIGHT NORTH ON BATTERY STREET, TURN LEFT WEST ON BARTLETT ROAD, CONTINUE WEST ON HIGH STREET, CONTINUE WEST ON PORTLAND AVENUE, CONTINUE WEST ON MAIN ROAD, TURN LEFT SOUTH ON PLATEAU DRIVE, TURN LEFT NORTH ON HOPE STREET, TURN RIGHT EAST ON PRINCESS ROAD, TURN RIGHT SOUTH ON ANTOINETTE STREET, TURN LEFT EAST ON KEISKAMMA ROAD, END KEISKAMMA ROAD (KEISKAMMA RD AND ROSE ST)

7.1.1.9. Claremont (Northcliff) (Origin), JOHANNESBURG METRO MALL TAXI RANK (Destination) -

GPCOJ(JCTA)3105.A1(12060X1001RW00058629)START KEISKAMMA ROAD (C/O KEIŚKAMMA RD AND ROSE ST), TURN RIGHT ANTOINETTE STREET, TURN LEFT PRINCESS ROAD, TURN LEFT HOPE STREET, TURN RIGHT PLATEAU DRIVE, TURN RIGHT PLATEAU DRIVE, TURN RIGHT MAIN ROAD , CONTINUE MAIN ROAD , CONTINUE PORTLAND AVENUE, CONTINUE HIGH STREET, CONTINUE BARTLETT ROAD, TURN RIGHT QUEENS ROAD, TURN LEFT QUEENS ROAD, CONTINUE BREE STREET , CONTINUE BREE STREET , TURN LEFT END

7

STREET, TURN RIGHT ROCKEY STREET, CONTINUE ERROR STREET, TURN RIGHT SIVEWRIGHT AVENUE, TURN RIGHT CHARLES STREET, CONTINUE MOSELEY STREET, TURN RIGHT END STREET, TURN LEFT JEPPE STREET, TURN RIGHT SAUER STREET, END SAUER STREET (C/O SAUER ST AND PIM ST)

RETURN ROUTE

START PIM STREET (C/O PIM ST AND SAUER ST), TURN RIGHT SIMMONDS STREET, TURN LEFT BREE STREET, TURN LEFT END STREET, TURN RIGHT ROCKEY STREET, CONTINUE ERROR STREET, TURN RIGHT SIVEWRIGHT AVENUE, TURN RIGHT CHARLES STREET, CONTINUE MOSELEY STREET, TURN RIGHT END STREET, TURN LEFT JEPPE STREET, CONTINUE MINNAAR STREET, TURN RIGHT MALHERBE STREET, TURN LEFT BREE STREET, CONTINUE QUEENS ROAD, TURN RIGHT QUEENS ROAD, TURN LEFT BARTLETT ROAD, CONTINUE HIGH STREET, CONTINUE PORTLAND AVENUE, CONTINUE MAIN ROAD, CONTINUE MAIN ROAD, TURN LEFT PLATEAU DRIVE, TURN LEFT PLATEAU DRIVE, TURN LEFT HOPE STREET, TURN RIGHT PRINCESS ROAD, TURN RIGHT ANTOINETTE STREET, TURN LEFT KEISKAMMA ROAD, END KEISKAMMA ROAD (KEISKAMMA RD AND ROSE ST)

7.1.1.1 Westbury (Northcliff) (Origin), JOHANNESBURG METRO MALL TAXI RANK (Destination) -

GPCOJ(JCTA)3106(1205FJ1001RW00058630)START ERIC STREET (C/O ÈRIC ST AND MAIN RD), CONTINUE EAST ON HARMONY STREET, TURN RIGHT EAST ON PORTLAND AVENUE, CONTINUE EAST ON HIGH STREET, CONTINUE EAST ON BARTLETT ROAD, TURN RIGHT SOUTH ON BATTERY STREET, TURN LEFT EAST ON QUEENS ROAD, CONTINUE EAST ON BREE STREET, TURN RIGHT SOUTH ON KRUIS STREET, TURN RIGHT WEST ON JEPPE STREET, TURN RIGHT NORTH ON SAUER STREET, END (C/O SAUER ST AND PIM ST)

RETURN ROUTE

START WEST ON PIM STREET (C/O SAUER ST AND PIM ST), TURN LEFT SOUTH ON BECKER STREET, TURN RIGHT WEST ON JEPPE STREET, TURN RIGHT NORTH ON QUINN STREET, TURN LEFT WEST ON BREE STREET, CONTINUE WEST ON QUEENS ROAD, TURN RIGHT NORTH ON BATTERY STREET, TURN LEFT WEST ON BARTLETT ROAD, CONTINUE WEST ON HIGH STREET, CONTINUE WEST ON PORTLAND AVENUE, TURN LEFT WEST ON HARMONY STREET, CONTINUE WEST ON FUEL ROAD, TURN RIGHT NORTH ON KRETZSCHMAR STREET, TURN RIGHT NORTH ON DU PLESSIS STREET, TURN LEFT WEST ON MACMILLAN STREET, TURN LEFT SOUTH ON DOWLING AVENUE, TURN RIGHT WEST ON STEYTLER ROAD, TURN LEFT WEST ON GRIFFITH ROAD, TURN LEFT EAST ON HAMILTON STREET, TURN LEFT NORTH ON CROESUS AVENUE, TURN RIGHT EAST ON STEYTLER ROAD, END (C/O ERIC ST AND MAIN RD)

7.1.1.1 Westbury (Northcliff) (Origin), JOHANNESBURG METRO MALL TAXI RANK (Destination) -

GPCOJ(JCTA)3106.A1(1205FJ1001RW00058631)START ERIC STREET (C/O ERIC ST AND MAIN RD), CONTINUE GRIFFITH ROAD, TURN LEFT HAMILTON STREET, TURN LEFT RUBEN AVENUE, TURN RIGHT STEYTLER STREET, TURN LEFT FUEL ROAD, CONTINUE HARMONY STREET, CONTINUE PORTLAND AVENUE, CONTINUE HIGH STREET, CONTINUE BARTLETT ROAD, TURN RIGHT QUEENS ROAD, TURN LEFT QUEENS ROAD, CONTINUE BREE STREET, CONTINUE BREE STREET, TURN LEFT END STREET, TURN RIGHT ROCKEY STREET, CONTINUE ERROR STREET, TURN RIGHT SIVEWRIGHT AVENUE, TURN RIGHT CHARLES STREET, CONTINUE MOSELEY STREET, TURN RIGHT END STREET, TURN LEFT JEPPE STREET, TURN RIGHT SAUER STREET, END SAUER STREET (C/O SAUER ST AND PIM ST)

RETURN ROUTE

START SOUTH ON WEST STREET, TURN LEFT BREE STREET, TURN LEFT END STREET, TURN RIGHT ROCKEY STREET, CONTINUE ERROR STREET, TURN RIGHT SIVEWRIGHT AVENUE, TURN RIGHT CHARLES STREET, CONTINUE MOSELEY STREET, TURN RIGHT END STREET, TURN LEFT JEPPE STREET, CONTINUE WEST ON JEPPE STREET, CONTINUE WEST ON MINNAAR STREET, TURN RIGHT NORTH ON MALHERBE STREET, TURN LEFT WEST ON BREE STREET, CONTINUE WEST ON QUEENS ROAD, TURN LEFT WEST ON BARTLETT ROAD, CONTINUE WEST ON HIGH STREET, CONTINUE WEST ON PORTLAND AVENUE, TURN LEFT WEST ON HARMONY STREET, CONTINUE WEST ON FUEL ROAD, TURN RIGHT NORTH ON STEYTLER ROAD, TURN LEFT SOUTH ON RUBEN AVENUE, TURN RIGHT WEST ON HAMILTON STREET, TURN RIGHT NORTH ON GRIFFITH ROAD, CONTINUE NORTH ON ERIC STREET

7.1.1.1 JOHANNESBURG METRO MALL TAXI RANK (Origin), BRAAMFONTEIN INFORMAL TAXI RANK (Destination) -GPCOJ(JCTA)3107(1001RW10022500058632)START WEST ON PIM STREET (C/O PIM ST AND SAUER ST), TURN LEFT SOUTH ON WEST STREET, TURN LEFT EAST ON BREE STREET, TURN LEFT NORTH ON RISSIK STREET, TURN LEFT WEST ON DE KORTE STREET,

RETURN ROUTE

TURN LEFT SOUTH ON STATION STREET, TURN LEFT EAST ON SMIT STREET, TURN RIGHT SOUTH ON BICCARD STREET, CONTINUE SOUTH ON SIMMONDS STREET, TURN RIGHT WEST ON PIM STREET, END (C/O PIM ST AND SAUER ST)

7.1.1.1 HELEN JOSEPH HOSPITAL TAXI RANK (Origin), DEVILLE - DU TOIT (Destination) -GPCOJ(JCTA)3108(1001XB1A4H1200058633)START PERTH ROAD (C/O PERTH RD AND UNKNOWN ST.), TURN LEFT PORTLAND AVENUE, CONTINUE HIGH STREET, TURN RIGHT INGELBY STREET, TURN LEFT POMEROY AVENUE, CONTINUE PROSERPINE ROAD, TURN RIGHT ST JEROME AVENUE, TURN LEFT PAARLSHOOP, TURN RIGHT PAARLSHOOP ROAD, CONTINUE DEVILLE STREET, END DEVILLE STREET (C/O DEVILLE ST. AND DU TOIT ST.) **RETURN ROUTE**

START DEVILLE STREET (C/O DEVILLE ST. AND DU TOIT ST.), TURN LEFT PAARLSHOOP ROAD, TURN LEFT ST JEROME AVENUE, TURN LEFT PROSERPINE ROAD, CONTINUE POMEROY AVENUE, TURN RIGHT INGELBY STREET, TURN LEFT HIGH STREET, CONTINUE PORTLAND AVENUE, TURN RIGHT PERTH ROAD, END PERTH ROAD (C/O PERTH RD AND UNKNOWN ST.)

7.1.1.1 HELEN JOSEPH HOSPITAL TAXI RANK (Origin), JOHANNESBURG METRO MALL TAXI RANK (Destination) -GPCOJ(JCTA)3109.A1(1001XB1001RW00119201)START PERTH ROAD, TURN LEFT PORTLAND AVENUE, CONTINUE HIGH STREET, CONTINUE BARTLETT ROAD, TURN RIGHT QUEENS ROAD, TURN LEFT QUEENS ROAD, CONTINUE BREE STREET, CONTINUE BREE STREET, TURN RIGHT SIVEWRIGHT AVENUE, TURN RIGHT ROCKEY STREET, CONTINUE ERROR STREET, TURN RIGHT SIVEWRIGHT AVENUE, TURN RIGHT CHARLES STREET, CONTINUE MOSELEY STREET, TURN RIGHT END STREET, TURN RIGHT SAUER STREET, END SAUER STREET (C/O SAUER ST AND PIM ST)

RETURN ROUTE

START PIM STREET (C/O PIM ST AND SAUER ST), TURN RIGHT SIMMONDS STREET, TURN LEFT BREE STREET, TURN LEFT END STREET, TURN RIGHT ROCKEY STREET, CONTINUE ERROR STREET, TURN RIGHT SIVEWRIGHT AVENUE, TURN RIGHT CHARLES STREET, CONTINUE MOSELEY STREET, TURN RIGHT END STREET, TURN LEFT JEPPE STREET, CONTINUE JEPPE STREET, CONTINUE WEST ON MINNAAR STREET, TURN RIGHT NORTH ON MALHERBE STREET, TURN LEFT WEST ON BREE STREET, CONTINUE WEST ON QUEENS ROAD, TURN LEFT WEST ON BARTLETT ROAD, CONTINUE WEST ON HIGH STREET, CONTINUE WEST ON PORTLAND AVENUE, TURN RIGHT EAST ON PERTH ROAD, END PERTH RD.

7.1.1.1 HELEN JOSEPH HOSPITAL TAXI RANK (Origin), JOHANNESBURG METRO MALL TAXI RANK (Destination) -GPCOJ(JCTA)3109(1001XB1001RW00119202)START PERTH ROAD, TURN LEFT EAST ON PORTLAND AVENUE, CONTINUE EAST ON HIGH STREET, CONTINUE EAST ON BARTLETT ROAD, TURN RIGHT SOUTH ON BATTERY STREET, TURN LEFT EAST ON QUEENS ROAD, CONTINUE EAST ON BREE STREET, TURN RIGHT SOUTH ON KRUIS STREET, TURN RIGHT WEST ON JEPPE STREET, TURN RIGHT NORTH ON SAUER STREET, END SAUER STREET (C/O SAUER ST AND PIM ST)

RETURN ROUTE

START EAST ON PIM STREET (C/O SAUER ST AND PIM ST), TURN RIGHT SOUTH ON SIMMONDS STREET, TURN RIGHT WEST ON JEPPE STREET, CONTINUE WEST ON MINNAAR STREET, TURN RIGHT NORTH ON MALHERBE STREET, TURN LEFT WEST ON BREE STREET, CONTINUE WEST ON QUEENS ROAD, TURN RIGHT NORTH ON BATTERY STREET, TURN LEFT WEST ON BARTLETT ROAD, CONTINUE WEST ON HIGH STREET, CONTINUE WEST ON PORTLAND AVENUE, TURN RIGHT EAST ON PERTH ROAD, END PERTH RD.

7.1.1.1 HAMILTON - HARMONY (Origin), JOHANNESBURG METRO MALL TAXI RANK (Destination) -GPCOJ(JCTA)3111(1A4D6L1001RW00119203)START HAMILTON STREET (C/O HAMILTON ST AND HARMONY ST), TURN RIGHT NORTH ON MOLTENO STREET, CONTINUE NORTH ON DORDRECHT STREET, TURN LEFT WEST

ON GLENCAIRN STREET, TURN RIGHT NORTH ON OUDTSHOORN STREET, TURN RIGHT EAST ON FUEL ROAD, CONTINUE EAST ON HARMONY STREET, TURN RIGHT EAST ON PORTLAND AVENUE, CONTINUE EAST ON HIGH STREET, CONTINUE EAST ON BARTLETT ROAD, TURN RIGHT SOUTH ON BATTERY STREET, TURN LEFT EAST ON QUEENS ROAD, CONTINUE EAST ON BREE STREET, TURN RIGHT SOUTH ON KRUIS STREET, TURN RIGHT WEST ON JEPPE STREET, TURN RIGHT NORTH ON SAUER STREET, END SAUER STREET (C/O SAUER ST AND PIM ST)

RETURN ROUTE

START EAST ON PIM STREET (C/O SAUER ST AND PIM ST), TURN RIGHT SOUTH ON SIMMONDS STREET, TURN RIGHT WEST ON JEPPE STREET, CONTINUE WEST ON MINNAAR STREET, TURN RIGHT NORTH ON MALHERBE STREET, TURN LEFT WEST ON BREE STREET, CONTINUE WEST ON QUEENS ROAD, TURN RIGHT NORTH ON BATTERY STREET, TURN LEFT WEST ON BARTLETT ROAD, CONTINUE WEST ON HIGH STREET, CONTINUE WEST ON PORTLAND AVENUE, TURN LEFT WEST ON HARMONY STREET, CONTINUE WEST ON FUEL ROAD, TURN LEFT SOUTH ON OUDTSHOORN STREET, TURN LEFT EAST ON GLENCAIRN STREET, TURN RIGHT SOUTH ON DORDRECHT STREET, CONTINUE SOUTH ON MOLTENO STREET, TURN LEFT EAST ON HAMILTON STREET, END (C/O HAMILTON ST AND HARMONY ST

7.1.1.1 HAMILTON - HARMONY (Origin), JOHANNESBURG METRO MALL TAXI RANK (Destination) -GPCOJ(JCTA)3111.A1(1A4D6L1001RW00119204)START HAMILTON STREET (C/O HAMILTON ST AND HARMONY ST), TURN RIGHT MOLTENO STREET, TURN LEFT DORDRECHT STREET, TURN LEFT GLENCAIRN STREET, TURN RIGHT OUDTSHOORN STREET, TURN RIGHT FUEL ROAD, CONTINUE HARMONY, TURN RIGHT PORTLAND AVENUE, CONTINUE HIGH STREET, CONTINUE BARTLETT ROAD, TURN RIGHT QUEENS ROAD, TURN LEFT QUEENS ROAD, CONTINUE BREE STREET, CONTINUE BREE STREET, TURN LEFT END STREET, TURN RIGHT ROCKEY STREET, CONTINUE ERROR STREET, TURN RIGHT SIVEWRIGHT AVENUE, TURN RIGHT CHARLES STREET, CONTINUE MOSELEY STREET, TURN RIGHT END STREET, TURN LEFT JEPPE STREET, TURN RIGHT SAUER STREET, END SAUER STREET (C/O SAUER ST AND PIM ST)

RETURN ROUTE

START EAST ON PIM STREET (C/O SAUER ST AND PIM ST), TURN RIGHT SOUTH ON SIMMONDS STREET,

9

TURN LEFT EAST ON BREE STREET, TURN LEFT NORTH ON END STREET, TURN RIGHT EAST ON ROCKEY STREET, CONTINUE EAST ON ERROR STREET, TURN RIGHT SOUTH ON SIVEWRIGHT AVENUE, TURN RIGHT WEST ON CHARLES STREET, CONTINUE WEST ON MOSELEY STREET, TURN RIGHT NORTH ON END STREET, TURN LEFT WEST ON JEPPE STREET, CONTINUE WEST ON MINNAAR STREET, TURN RIGHT NORTH ON MALHERBE STREET, TURN LEFT WEST ON BREE STREET, CONTINUE WEST ON QUEENS ROAD, TURN LEFT WEST ON BARTLETT ROAD, CONTINUE WEST ON HIGH STREET, CONTINUE WEST ON PORTLAND AVENUE, TURN LEFT WEST ON HARMONY STREET, TURN LEFT SOUTH ON OUDTSHOORN STREET, TURN LEFT EAST ON GLENCAIRN STREET, TURN RIGHT SOUTH ON DORDRECHT STREET, CONTINUE SOUTH ON MOLTENO STREET, TURN LEFT EAST ON HAMILTON STREET, END (C/O HAMILTON ST AND HARMONY ST)

7.1.1.1 Greymont (Northcliff) (Origin), JOHANNESBURG METRO MALL TAXI RANK (Destination) -GPCOJ(JCTA)3112(1206111001RW00119205)FROM GREYMONT SPAR TAXI RANK, TURN LEFT INTO BERGBRON DRIVE, TURN RIGHT INTO WASHINGTON DRIVE, TURN LEFT INTO COLUMBIA DRIVE, TURN RIGHT INTO ROCKCLIFF, PROCEED INTO 5TH AVENUE, TURN RIGHT INTO 9TH AVENUE, TURN LEFT INTO WEST AVENUE, TURN RIGHT INTO LONG ROAD, TURN LEFT INTO MEYER ROAD, PROCEED INTO JOHANNES ROAD, TURN RIGHT INTO CORONATION ROAD, PROCEED INTO EDWARD ROAD, PROCEED INTO TRIOMF SHOPPING CENTER, OFFLOAD AND LOAD, PROCEED INTO THORNTON ROAD, PROCEED INTO LEWES ROAD, TURN RIGHT INTO PERTH ROAD, TURN LEFT INTO ACADEME ROAD, TURN RIGHT INTO STUDENTE DRIVE, TURN LEFT INTO HUNTLEY, TURN LEFT INTO RIPLEY ROAD, TURN LEFT INTO CAROLINE STREET, TURN LEFT INTO GOUSBLOM STREET, TURN RIGHT INTO AANBLOM STREET, TURN RIGHT INTO KRAUSE STREET, TURN LEFT INTO 8TH STREET, TURN RIGHT INTO DELAREY STREET, PROCEED INTO CARR STREET, TURN RIGHT INTO BURGERSDORP ROAD, TURN LEFT INTO BREE STREET, PROCEED AND TURN RIGHT INTO JEPPE STREET, TURN RIGHT INTO SAUER STREET, TURN RIGHT INTO BREE STREET, PROCEED INTO JOHANNESBURG

RETURN USING SAME ROUTE

1) AOGPGP0122058 2) LK SEPANYA 5405305734085 0

METRO MALL TAXI RANK, OFFLOAD AND LOAD.

4) LGPGP0121788 Transfer of OL

6)

 3) P O BOX 357, RANDFONTEIN, RANDFONTEIN, 1760 RANDFONTEIN TAXI OWNERS ASSOCIATION
 5) 1 x 14 (Seating)
 Gazette Number: GPGWR289(MBT APPLICATIONS) (21 Jun 2017)

7.1.) Proposed List of Routes

- 7.1.1.) Minibus taxi-type service
- 7.1.1.1. MOHLAKENG MAIN TAXI RANK (@ Four Square shopping complex) (Origin), RANDFONTEIN STATION MAIN TAXI RANK (and Village Street Taxi Rank) (Destination) - GPWRDMRATOA1601(1001FZ1001G000050240)FROM MOHLAKENG FOUR SQUARE MAIN TAXI RANK, LOAD, TURN LEFT INTO RALERATA STREET AND PROCEED THROUGH RALERATA STREET AND TURN LEFT INTO R559, AT 4-WAY STOP TURN RIGHT INTO R28, TURN RIGHT INTO FIRST STREET, PROCEED AND TURN LEFT INTO FEDLER STREET, TURN LEFT INTO RANDFONTEIN STATION MAIN TAXI RANK, DROP OFF AND LOAD. RETURN SAME ROUTE

ALTERNATIVELY AFTER R28, PROCEED AND TURN LEFT INTO SECOND STREET, TURN RIGHT INTO VILLAGE STREET, DROP OFF AND LOAD AT VILLAGE TAXI RANK, PROCEED AND TURN LEFT INTO SUTHERLAND STREET, PROCEED AND TURN RIGHT INTO FEDLER STREET AND TURN LEFT INTO THE RANDFONTEIN STATION MAIN TAXI RANK, DROP OFF AND LOAD.

AND RETURN BACK ON THE SAME ROUTE.

7.1.1.2. RANDFONTEIN STATION MAIN TAXI RANK (Origin), CARLETONVILLE MAIN TAXI RANK (Destination) -GPWRDMRATOA1613(1001G110000M10050259)FROM RANDFONTEIN STATION MAIN TAXI RANK, LOAD, TURN RIGHT INTO STATION STREET, TURN LEFT INTO SUTHERLAND STREET, TURN RIGHT INTO FEDLER, PROCEED AND TURN RIGHT INTO MERCEDES ROAD, PROCEED AND TURN RIGHT INTO R559, PROCEED PASS FINSBURY, PROCEED PASS HIGHWAY SPAR, PROCEED PASS VLEIKOP, PROCEED AND TURN RIGHT INTO R501, PROCEED PASS BLYBANK, PROCEED AND JOIN RAILWAY STREET, PROCEED AND TURN LEFT INTO ANNAN ROAD, PROCEED AND TURN RIGHT AT FOURWAY STOP INTO ONYX DRIVE, TURN LEFT INTO CARLTONVILLE MAIN TAXI RANK, DROP OFF AND LOAD.RETURN USING SAME ROUTE

1) AOGPGP0122074 2) AA ERASMUS 7010095145084 6	3) 6 ERA STREET, ELDORADO PARK ESTATE, ELDORADO PARK, 1813 JOHANNESBURG SOUTHERN SUBURBS TRANSPORT SERVICES
4) LGPGP0167846 Transfer of OL	5) 1 x 15 (Seating)
6)	Gazette Number: GPGWR289(MBT APPLICATIONS)

10

~,

(21 Jun 2017)

7.1.) Proposed List of Routes

7.1.1.) Minibus taxi-type service

7.1.1.1. KLIPTOWN TAXI RANK / ELDORADO PARK (Origin), TO VLAKFONTEIN TAXI RANK (Destination) -GPCOJ(JSSTA)4016(10022010022300056773)FROM KLIPTOWN TAXI RANK PROCEED TO UNION ROAD AT KLIPTOWN POST OFFICE. AT POST OFFICE TURN RIGHT INTO BOUNDRY ROAD PROCEED DOWN TO NANCEFIELD INDUSTRIAL AREA JOINING THE GOLDEN HIGHWAY. AT GOLDEN HIGHWAY TURN RIGHT AND PROCEED TO EIKENHOF FOURWAY STOP. AT FOURWAY STOP AT EIKENHOF PROCEED ON THE GOLDEN HIGHWAY UP TO ZACHARIA PARK. AT ZACHARIA PARK FILLING STATION (CALTEX) TURN LEFT OFF THE GOLDEN HIGHWAY ONTO TUMARIC DRIVE. DRIVE STRAIGHT AND TURN RIGHT ONTO CLOVE DRIVE PROCEED STRAIGHT AND TURN RIGHT IN BORAGE STREET. DRIVES ALONG THE ROAD UNTIL BY THE T-JUNCTION TURN LEFT INTO VLAKFONTEIN. NEXT TO JUNCTION TURN LEFT INTO THE NEXT INTERSECTION AT THE TERMINAL.

RETURN TRIP THE SAME

- 7.1.1.2. KLIPSPRUIT WEST TAXI RANK (Origin), BRAAMFONTEIN INFORMAL TAXI RANK (Destination) -GPCOJ(JSSTA)4017(10022410022500056774)FROM KLIPSPRUIT WEST SHOPPING CENTER TAXI RANK, LOAD, PROCEED INTO ST.ETTIENNE STREET, TURN LEFT INTO KLIPSPRUIT VALLEY ROAD, PROCEED INTO MAIN ROAD, PROCEED INTO HOOF ROAD, PROCEED INTO JAN DE NECKER DRIVE, TURN RIGHT INTO ROAD FROM VEREENIGING, TURN RIGHT INTO UNKNOWN STREET, PROCEED INTO HEFER STREET, TURN LEFT INTO NICOL AVENUE, TURN RIGHT INTO HEFER STREET, TURN LEFT INOT MALTA STREET, TURN RIGHT INTO JAN DER NECKER AVENUE, TURN LEFT INTO FLORA STREET, TURN RIGHT INTO ALWEN WEST STREET, PROCEED INTO DORADO, TURN LEFT INTO SHAKESPEARE AVENUE, TURN RIGHT INTO ALWEN WEST STREET, PROCEED INTO DORADO ROAD, TURN RIGHT INTO NORTHERN PARKWAY ROAD, PROCEED INTO ALEMIEN ROAD, TURN RIGHT INTO LANDSBROUGH STREET, TURN RIGHT INTO BOOYSENS ROAD, PROCEED INTO SAUER STREET RIGHT INTO DE KORTE UNTIL STATION ROAD, TURNING LEFT AT STATION ROAD AND RIGHT INTO WOLMARANS AND RIGHT ONTO THE M1 SOUTH ON RAMP RETURN TRIP.
- 7.1.1.3. FREEDOM PARK TAXI RANK (Origin), DOORNFONTEIN INFORMAL TAXI RANK (Destination) -GPCOJ(JSSTA)4018(10021V10022600056775)FROM FREEDOM PARK OLD VEREENIN\GING ROAD INTO GOLDEN HIGHWAY PASS (SUNCITY) DIEPLKOOF PRISON VIA MEREDALE MAIN ROAD INTO SOUTHGATE VIA RIFLE RANGE, LEFT INTO SHAKESPEARE, INTO ALWEN WEST PASS WITPOS AND GOLD REEF CITY, SOUTHDALE SHOPPING CENTRE, BOOYSENS ROAD VIA SELBY INTO SAUER STREET, RIGHT INTO BREE STREET, PROCEED TO DOORNFONTEIN.

ALTERNATIVELY FROM BREE STREET, TURN LEFT INTO RISSIK STREET, TURN LEFT INTO DE KORTE STREET, PROCEED TO BRAAMFONTEIN, DROP OFF AND LOAD.

- 7.1.1.4. SOUTHGATE SHOPPING CENTER TAXI RANK (Origin), ELDORADO PARK/ KLIPTOWN TAXI RANK (Destination) -GPCOJ(JSSTA)4019(10022710022800056776)FROM SOUTHGATE VIA NATURENA ONTO MAIN ROAD TO 2 ALTERNATIVE TURNS. STRAIGHT WITH MAIN ROAD OR RIGHT INTO COLUMBINE, LEFT ONTO GOLDEN HIGHWAY, DOWN MAIN ROAD, LEFT AT FLORA STREET, INTO NATURENA, THROUGH TO OLD VEREENIGING ROAD, TO FREEDOM PARK ACROSS GOLDEN HIGHWAY, INTO MAIN ROAD, INTO EXTENSION AND KLIPSPRUIT WEST, GOLDEN HIGHWAY, PAS DEVLAND, TURN RIGHT AT UNION ROAD TO ELDORADO EXTENSION 2, 6, 7, PROCEED TO KLIPTOWN AND KLIPSPRUIT WEST, DROP OFF AND LOAD.
- 7.1.1.5. KLIPSPRUIT WEST TAXI RANK (Origin), SOUTHGATE SHOPPING CENTER TAXI RANK (Destination) -GPCOJ(JSSTA)4020(10022410022700056778)FROM KLIPSPRUIT WEST SHOPPING CENTRE VIA UNION ROAD, ST. ETTIENE STREET VIA FUSCHIA ROAD, INTO BRIDGE STREET VIA KLIPTOWN POST OFFICE, UNION ROAD ONTO GOLDEN HIGHWAY TURN LEFT INTO GOLDEN HIGHWAY, PASS DEVELAND, DIEPKLOOF PRISON, PROCEED TO SOUTHGATE MALL, DROP OFF AND LOAD.
- 7.1.1.6. ELDORADO PARK/ KLIPTOWN TAXI RANK (Origin), JOHANNESBURG / DOORNFONTEIN/ BRAAMFONTEIN (Destination) - GPCOJ(JSSTA)4021(10022810022900056779)FROM EXTENSION 9 KLIPSPRUIT WEST, EXECTRA INTO MAIN ROAD, CROSSING GOLDEN HIGHWAY INTO FREEDOM PARK ALONG OLD VEREENIGING ROAD. RIGHT INTO NATURENA EXTENSION VIA FLORA STREET, STRIAGHT INTO SUNCITY DIEPKLOOF PRISON, INTO MAIN ROAD TO SOUTHGATE SHOPPING CENTRE, INTO RIFLE RANGE ROAD, LEFT INTO SHAKSPEARE VIA WITSPOS, GOLD REEF CITY INTO SOUTHDALE SHOPPING CENTRE, LEFT INTO LANDSBOROUGH STREET, INTO BOOYSENS ROAD, TO SELBY INTO SAUER STREET, RIGHT INTO BREE STREET, PROCEED TO DOORNFONTEIN.

ALTERNATIVELY FROM BREE STREET, TURN LEFT INTO RISSIK STREET, TURN LEFT INTO DE KORTE STREET, PROCEED TO BRAAMFONTEIN, DROP OFF AND LOAD.

7.1.1.7. SOUTHGATE SHOPPING CENTER TAXI RANK (Origin), CORRONATIONVILLE TAXI RANK (Destination) -GPCOJ(JSSTA)4022(10022710022A00056780)EXIT SOUTHGATE ONTO RIFLE RANGE ROAD TURNING RIGHT, PROCEED TURNING LEFT ONTO NASREC ROAD, PROCEED PAST FNB STADIUM, PROCEED STRIGHT UP TO MAIN REEF ROAD, TURN LEFT ON MAIN REEF ROAD, TURN RIGHT AT LINK ROAD, PROCEED TO NEWCLARE ROAD, PROCEEDING ON PRICE STREET, TURN RIGHT INTO FUEL ROAD, TURN RIGHT INTO OUDSHORING STREET AT THE TAXI RANK.

RETURN TRIP THE SAME.

- 7.1.1.8. BUSHKOPPIES ELDORADO PARK (Origin), JOHANNESBURG BRAAMFONTEIN (Destination) -GPCOJ(JSSTA)4023(10022B10022C00056782)FROM BUSHKOPPIES TAXI RANK ON THE CORNER OF STOCKWELL AND PALMERSTON STREET, PROCEED ON STEVE WEG, THROUGH BUSHKOPPIES ESTATES, TURNING LEFT INTO MALBOROUGH STREET, JOINING CONCORDE ROAD, TURNING RIGHT ONTO CONCORDE ROAD, JOINING MAIN ROAD, TURN RIGHT, PROCEED UP TO GOLDEN HIGHWAY PROCEED AND JOIN N1 NORTH, PROCEED AND JOIN N12 EAST, PROCEED AND JOIN M1 NORTH, PROCEED AND TURN LEFT INTO BOOYSENS ROAD, PROCEED INTO SAUER STREET, PROCEED AND ENTER JOHANNESBURG METRO MALL TAXI RANK, DROP OFF AND LOAD.
- 7.1.1.9. NATURENA TAXI RANK/ SUNCITY (Origin), DOORNFONTEIN INFORMAL TAXI RANK (Destination) -GPCOJ(JSSTA)4024(10022D10022600056784)FROM NATURENA TAXI RANK, LOAD, TURN RIGHT INTO JAN DE NECKER STREET, RIGHT INTO MAIN RAOD, PROCEED ONTO RIFLE RANGE ROAD, TURN LEFT ONTO SHAKEPEARE ROAD, PROCEED ONTO NORTHERN PARKWAY ROAD PROCEED PASS GOLD REEF CITY , PROCEED ONTO ALEMEIN STREET, TURN LEFT ONTO LANDSBROUGH ROAD, TURN RIGHT ONTO BOOYSENS ROAD, PROCEED ONTO SAUER STREET, TURN RIGHT ONTO BREE STREET UNTIL DOORNFONTEIN TAXI RANK

RETURN TRIP THE SAME

7.1.1.1 VLAKFONTEIN TAXI RANK (Origin), SOUTHGATE MALL TAXI RANK (Destination) -GPCOJ(JSSTA)4025(10020R1001YK00058553)FROM VLAKFONTEIN TAXI RANK, LOAD, TURN RIGHT INTO GOLDEN HIGHWAY, PROCEED AND PASS ELDORADO PARK, DEVLAND, VIKING AND TURN RIGHT INTO COLUMBINE AVENUE, TURN LEFT INTO SOUTHGATE MALL TAXI RANK, DROP OFF AND LOAD.

RETURN USING SAME ROUTE

FROM VLAKFONTEIN TURN RIGHT INTO GOLDEN HIGHWAY, PROCEED INTO JAN DE NECKER, TURN RIGHT INTO HEFER ROAD, PROCEED INTO NATURENA, TURN LEFT INTO MALTA ROAD,TURN RIGHT INTO JAN DE NECKER ROAD, TURN LEFT INTO FLORA STREET, TURN RIGHT INTO MAIN ROAD, TURN RIGHT INTO COLUMBINE ROAD, TURN LEFT INTO SOUTHGATE.

7.1.1.1 ELDORADO PARK EXT 9 TAXI RANK / KLIPTOWN TAXI RANK (Origin), JOHANNESBURG DOORNFONTEIN TAXI RANK (Destination) - GPCOJ(JSSTA)4001(10021E10021F00056752)FROM ELDORADO PARK EXTENSION 9 TAXI RANK, LOAD, PROCEED INTO ST.VINCENT STREET, TURN LET INTO EAST ROAD, PROCEED INTO BOUNDARY ROAD, TURN RIGHT INTO UNION AVENUE, TURN RIGHT INTO BUCKINGHAM AVENUE, TURN LEFT INTO ANYESBURY AVENUE, TURN RIGHT INTO SYD MOLENA STREET, TURN LEFT INTO GEORGE ELLIOT AVENUE, PROCEED AND TURN LEFT INTO CAVENDISH STREET, TURN RIGHT INTO UNION AVENUE, TURN RIGHT INTO MILNERTON STREET, TURN LEFT INTO GOLDEN HIGHWAY, TURN RIGHT INTO MAIN ROAD, TURN RIGHT INTO UNION AVENUE, TURN LEFT INTO MAPELABERG ROAD, TUN LEFT INTO MAIN ROAD, TURN RIGHT INTO UNION AVENUE, TURN LEFT INTO GOLDEN HIGHWAY, TURN RIGHT INTO MAIN ROAD, TURN RIGHT INTO COLUMBINE AVENUE, TURN LEFT INTO MAIN ROAD, PROCEED AND RETURN LEFT INTO KOAD, TURN LEFT INTO LANDBROUGH STREET, TURN RIGHT INTO BOOYSENS ROAD, PROCEED INTO ALEMEIN ROAD, TURN LEFT INTO LANDBROUGH STREET, TURN RIGHT INTO BOOYSENS ROAD, PROCEED INTO SAUER STREET, TURN RIGHT INTO BREE STREET, TURN RIGHT INTO END STREET, TURN RIGHT INTO BREE STREET, TURN RIGHT INTO STAIB STREET, TURN RIGHT INTO ROCKY STREET, PROCEED INTO ERROR STREET, TURN RIGHT INTO STAIB STREET, PROCEED AND ENTER DOORNFONTEIN TAXI RANK, (CNR. STAIB AND ANGLE STREET)

RETURN ROUTE:

FROM DOORNFONTEIN TAXI RANK, LOAD PROCEED INTO ANGLE STREET, TURN RIGHT INTO VAN BEEK STREET, TURN LEFT INTO ERROR STREET, TURN LEFT INTO HEIDELBERG STREET, PROCEED AND JOIN M2 WEST, PROCEED AND JOIN GOLDEN HIHGWAY, TURN RIGHT INTO UNION AVENUE, TURN LEFT INTO WITTEBERG AVENUE, TURN RIGHT INTO MAPELBERG ROAD, TURN RIGHT INTO MILNERTON STREET, TURN LEFT INTO UNION AVENUE, TURN LEFT INTO BOUNDARY ROAD, PROCEED INTO EAST ROAD, TURN RIGHT INTO ST. VINCENT STREET, PROCEED AND ENTER ELDORADO PARK EXT 9 TAXI RANK, DROP OFF AND LOAD.

7.1.1.1 KLIPTOWN (WALTER SISULU SQUARE TAXI RANK) / ELDORADO PARK (Origin), ORANGE FARM BLUE TAXI RANK

(Destination) - GPCOJ(JSSTA)4002(10021G10021H00056753)FROM KLPTOWN WALTER SISULU SQUARE TAXI RANK, LOAD, PROCEED INTO MAIN ROAD, TURN RIGHT INTO BRIDGE ROAD, TURN LEFT INTO FUSCHIA ROAD, TURN RIGHT INTO KLIPSPRUIT VALLEY ROAD, PROCEED INTO R558, TURN LEFT INTO R557, TURN RIGHT INTO GOLDEN HIGHWAY, TURN LEFT INTO UNKNOWN STREET, PROCEED AND ENTER ORANGE FARM BLUE TAXI RANK, DROP OFF AND LOAD.

RETURNING USING SAME ROUTE:

7.1.1.1 KLIPTOWN (WALTER SISULU SQUARE TAXI RANK) / ELDORADO PARK (Origin), LENASIA TAXI RANK (Destination) - GPCOJ(JSSTA)4003(10021G10021P00056754)FROM KLIPTON WALTER SISULU SQUARE TAXI RANK, LOAD, PROCEED INTO MAIN ROAD, TURN RIGHT INTO BRIDGE ROAD, TURN LEFT INTO FUSCIA ROAD, TURN RIGHT INTO KLIPSPRUIT VALLEY ROAD, TURN RIGHT INTO NIRVANA DRIVE, TURN LEFT INTO LENASIA DRIVE, TURN LEFT INTO ROSE AVENUE, TURN RIGHT INTO ELAND STREET, TURN RIGHT INTO ANEMONE AVENUE, PROCEED AND ENTER LENASIA TAXI RANK, (CNR ANEMONE AVENUE AND GEMSBOK STREET), DROP OFF AND LOAD.

RETURN USING SAME ROUTE

7.1.1.1 SOUTHGATE MALL TAXI RANK (Origin), ELDORADO PARK EXTENSION 5 TAXI RANK / KLIPTOWN TAXI RANK / NATURENA (Destination) - GPCOJ(JSSTA)4004(1001YK10021I00056756)FROM SOUTHGATE MALL TAXI RANK, LOAD, PROCEED AND TURN RIGHT INTO COLUMBINE AVENUE, TURN LEFT INTO MAIN ROAD, TURN LEFT INTO FLORA STREET, TURN RIGHT INTO JAN DE NECKER AVENUE, TURN LEFT INTO MALTA ROAD, TURN RIGHT INTO HEFER STREET, TURN LEFT INTO NICOL AVENUE, TURN RIGHT INTO HEFER STREET, PROCEED AND TURN LEFT INTO MOLEFT INTO HEFER STREET, PROCEED AND TURN LEFT INTO ROAD FROM VEREENIGING, TURN LEFT INTO JAN DE NECKER AVENUE, PROCEED INTO HOOF ROAD, PROCEED AND ENTER ELDORADO PARK EXT. 5 TAXI RANK, DROP OFF AND LOAD.

RETURN USING SAME ROUTE

7.1.1.1 SOUTHGATE MALL TAXI RANK (Origin), ELDORADO PARK EXTENSION 5 TAXI RANK / KLIPTOWN TAXI RANK / NATURENA (Destination) - GPOCJ(JSSTA)4004.A1(1001YK10021I00056757)FROM SOUTHGATE MALL TAXI RANK, LOAD, PROCEED AND TURN RIGHT INTO COLUMBINE AVENUE, PROCEED AND LEFT INTO GOLDEN HIGHWAY, TURN RIGHT INTO HOOF ROAD, PROCEED AND ENTER ELDORADO PARK EXT. 5 TAXI RANK, DROP OFF AND LOAD.

RETURN BACK USING SAME ROUTE

7.1.1.1 SOUTHGATE MALL TAXI RANK (Origin), ENNERDALE 1ST AGAAT TAXI RANK (Destination) -GPOCJ(JSSTA)4005(1001YK10021J00056760)FROM SOUTHGATE MALL TAXI RANK, LOAD,TURN LEFT INTO RIFLE RANGE ROAD, PROCEED AND TURN RIGHT INTO COLUMBINE AVENUE, TURN LEFT INTO GOLDEN HIGHWAY, TURN RIGHT INTO R557, TURN RIGHT INTO JAMES STREET, TURN LEFT INTO CARINA ROAD, TURN LEFT INTO POSEIDON STREET, PROCEED AND TURN LEFT INTO PERCY STREET, TURN RIGHT INTO SEVENTH AVENUE, TURN LEFT INTO UNKNOWN STREET, PROCEED INTO OLIVEN STREET, PROCEED INTO GEORGE STREET, TURN LEFT INTO MIMETIET STREET, PROCEED AND ENTER AGAAT ROAD ENNERDALE TAXI RANK, DROP OFF AND LOAD.

RETURN USING SAME ROUTE

7.1.1.1 KLIPTOWN STATION TAXI RANK (Origin), KLIPTOWN INDUSTRY TAXI RANK (Destination) -GPOCJ(JSSTA)4006(10021K10021L00056762)FROM KLIPTOWN STATION TAXI RANK, LOAD, PROCEED INTO STOCKWELL AVENUE, TURN LEFT INTO EAST ROAD, TURN LEFT INTO KIMBERLEY AVENUE, TURN LEFT INTO CAVENDISH ROAD, TURN RIGHT INTO STOCKWELL AVENUE, DROP OFF AND LOAD,

RETURN BACK USING SAME ROUTE

7.1.1.1 KLIPSPRUIT WEST SHOPPING CENTER TAXI RANK (Origin), JOHANNESBURG/ NATURENA / DOORNFONTEIN/ SOUTHGATE (Destination) - GPOCJ(JSSTA)4007(10021M10021N00056763)FROM KLIPSPRUIT WEST SHOPPING CENTER TAXI RANK, LOAD, PROCEED INTO ST. ETIENNE STREET, TURN LEFT INTO KLIPSPRUIT VALLEY ROAD, PROCEED INTO MAIN ROAD, PROCEED INTO HOOF ROAD, PROCEED INTO JAN DE NECKER DRIVE, TURN RIGHT INTO ROAD FROM VEREENIGING, TURN RIGHT INTO UNKNOWN STREET, PROCEED INTO HEFER STREET, TURN LEFT INTO NICOL AVENUE, TURN RIGHT INTO HEFER STREET, TURN LEFT INTO MALTER STREET, TURN RIGHT INTO JAN DE NECKER AVENUE, TURN LEFT INTO FLORA STREET, TURN RIGHT INTO MAIN ROAD, PROCEED INTO RIFLE RANGE ROAD, TURN LEFT INTO SHAKESPEARE AVENUE, TURN RIGHT INTO ALWEN WEST ROAD, PROCEED INTO DORADO ROAD, TURN RIGHT INTO NORTHERN PARKWAY ROAD, PROCEED INTO ALAMEIN ROAD, TURN LEFT INTO LANDSBOROUGH STREET, TURN RIGHT INTO BOOYSENS ROAD, PROCEED INTO SUAER STREET, PROCEED AND ENTER JOHANNESBURG METRO MALL TAXI RANK,

DROP OFF AND LOAD.

RETURN USING SAME ROUTE

7.1.1.1 KLIPSPRUIT WEST SHOPPING CENTER TAXI RANK (Origin), JOHANNESBURG METRO MALL TAXI RANK (Destination) - GPOCJ(JSSTA)4007.A1(10021M1001RW00056764)FROM KLIPSPRUIT WEST SHOPPING CENTER TAXI RANK, LOAD, PROCEED INTO ST. ETIENNE STREET, TURN LEFT INTO KLIPSPRUIT VALLEY ROAD, TURN LEFT INTO FUSCIA ROAD, TURN RIGHT INTO BRIDGE ROAD, TURN LEFT INTO MAIN ROAD, TURN RIGHT INTO UNION AVENUE, PROCEED AND TURN LEFT INTO GOLDEN HIGHWAY, PROCEED AND JOIN N1 NORTH, PROCEED AND JOIN N12 EAST, PROCEED AND JOIN M1 NORTH, PROCEED AND TURN LEFT INTO BOOYSENS ROAD, PROCEED INTO SAUER STREET, PROCEED AND ENTER JOHANNESBURG METRO MALL TAXI RANK, DROP OFF AND LOAD.

RETURN USING SAME ROUTE

7.1.1.2 FREEDOM PARK (SHOPRITE) TAXI RANK (Origin), LENASIA TAXI RANK (Destination) -

GPOCJ(JSSTA)4008(10021010021P00056765) FREEDOM PARK SHOPRITE TAXI RANK, LOAD, PROCEED INTO JAN DE NECKER DRIVE, PROCEED INTO HOOF ROAD, TURN LEFT INTO CONCORDE ROAD, PROCEED INTO CAVENDISH ROAD, TURN RIGHT INTO KIMBERLEY AVENUE, TURN RIGHT INTO EAST ROAD, TURN LEFT INTO MAIN ROAD, PROCEED INTO KLIPSPRUIT VALLEY ROAD, TIRN RIGHT INTO NIRVANA DRIVE, TURN LEFT INTO LENASIA DRIVE, TURN LEFT INTO ROSE AVENUE, TURN RIGHT INTO ELAND STREET, TURN LEFT INTO ANEMONE AVENUE, PROCEED AND ENTER LENASIA TAXI RANK. (CNR ANEMONE AVENUE AND GEMSBOK STREET)

RETURN USING SAME ROUTE

7.1.1.2 SOUTHGATE MALL TAXI RANK (Origin), JOHANNESBURG DOORNFONTEIN TAXI RANK/ BRAAMFONTEIN/ COMMISSIONER STREET TAXI RANK (Destination) - GPOCJ(JSSTA)4009(1001YK10021T00056766)FROM SOUTHGATE MALL TAXI RANK, LOAD, TURN RIGHT INTO RIFLE RANGE ROAD, TURN LEFT INTO SHAKESPEARE AV EVENUE, TURN RIGHT INTO ALWEN WEST ROAD, PROCEED INTO DORADO AVENUE, TURN RIGHT INTO NORTHERN PARK WAY, PROCEED INTO ALAMEIN ROAD, TURN LEFT INTO LANDSBOROUGH STREET, TURN RIGHT INTO BOOYSENS ROAD, PROCEED INTO SAUER STREET, TURN RIGHT INTO BOOYSENS ROAD, PROCEED INTO SAUER STREET, TURN RIGHT INTO BOOYSENS ROAD, PROCEED INTO ROCKY STREET, PROCEED INTO BREE STREET, TURN LEFT INTO END STREET, TURN RIGHT INTO ROCKY STREET, PROCEED INTO ERROR STREET, TURN RIGHT INTO STAIB STREET, PROCEED AND ENTER DOORNFONTEIN TAXI RANK, (CNR STAIB STREET AND ANGLE STREET), DROP OFF AND LOAD.

RETURN USING SAME ROUTE

7.1.1.2 ZAKARIA PARK TAXI RANK (Origin), JOHANNESBURG METRO MALL TAXI RANK (Destination) -GPOCJ(JSSTA)4010(10021U1001RW00056767)FROM ZAKARIA PARK TAXI RANK, LOAD, PROCEED INTO TUMERIC AVENUE, PROCEED INTO CHILLE STREET, TURN RIGHT INTO GOLDEN HIGHWAY, TURN RIGHT INTO JAN DE NECKER DRIVE, PROCEED INTO OLD VEREENIGING ROAD, TURN RIGHT INTO GOLDEN HIGHWAY, TURN RIGHT INTO COLUMBINE AVENUE, TURN LEFT INTO M1 NORTH, PROCEED AND TURN LEFT INTO BOOYSENS ROAD, PROCEED INTO SAUER STREET, PROCEED AND ENTER JOHANNESBURG METRO MALL TAXI RANK, DROP OFF AND LOAD

RETURN USING SAME ROUTE

7.1.1.2 FREEDOM PARK TAXI RANK (Origin), ORANGE FARM BLUE TAXI RANK (Destination) -GPOCJ(JSSTA)4011(10021V10021H00056768)FREEDOM PARK SHOPRITE TAXI RANK, LOAD, PROCEED INTO JAN DE NECKER DRIVE, PROCEED INTO HOOF ROAD, TURN LEFT INTO CONCORDE ROAD, PROCEED INTO CAVENDISH ROAD, PROCEED AND TURN RIGHT INTO GOLDEN HIGHWAY, TURN LEFT INTO UNKNOWN STREET, PROCEED AND ENTER ORANGE FARM BLUE TAXI RANK. DROP OFF AND LOAD

RETURN ROUTE

FROM ORANGE FARM BLUE TAXI RANK, LOAD, TURN RIGHT INTO UNKNOWN STREET, TURN RIGHT INTO GOLDEN HIGHWAY, TURN LEFT INTO UNKNOWN ROAD, PROCEED INTO CAVENDISH ROAD, PROCEED AND TURN RIGHT INTO HOOF ROAD, PROCEED INTO JAN DE NECKER DRIVE, PROCEED AND ENTER FREEDOM PARK TAXI RANK, DROP OFF AND LOAD.

7.1.1.2 KLIPTOWN POST OFFICE WALTER SISULU SQUARE TAXI RANK / ELDORADO PARK (Origin), FREEDOM PARK KLIPTOWN TAXI RANK / NATURENA (Destination) - GPOCJ(JSSTA)4012(10021W10021X00056769)FROM KLIPTOWN WALTER SISULU SQUARE TAXI RANK, LOAD, PROCEED INTO UNION AVENUE, TURN RIGHT INTO MILNERTON STREET, TURN LEFT INTO MAPELABERG ROAD, TURN LEFT INTO WITTERBERG AVENUE, TURN RIGHT INTO UNION AVENUE, TURN LEFT INTO GOLDEN HIGHWAY, TURN LEFT INTO JAN DE NECKER DRIVE,

TURN LEFT INTO PARKWAY DRIVE, PROCEED INTO CONVENYOR ROAD, TURN RIGHT INTO FURNACE STREET, TURN RIGHT INTO FOUNDRY STREET, TURN RIGHT INTO AAMBEELD STREET, TURN RIGHT INTO FUSIE STREET, TURN RIGHT INTO CONVERYOR ROAD, PROCEED INTO PARKWAY DRIVE, TURN RIGHT INTO JAN DE NECKER DRIVE, PROCEED INTO HOOF ROAD, TURN LEFT INTO CONCORDE ROAD, PROCEED INTO CAVENDISH ROAD, TURN RIGHT INTO KIMBERLEY AVENUE, TURN RIGHT INTO EAST ROAD, PROCEED INTO BOUNDARY ROAD, PROCEED AND ENTER FREEDOM PARK KLIPTOWN TAXI RANK, DROP OFF AND LOAD.

RETURN USING SAME ROUTE

7.1.1.2 SLOVO PARK TAXI RANK / ELDORADO PARK (Origin), JOHANNESBURG METRO MALL TAXI RANK / BRAAMFONTEIN (Destination) - GPCOJ(JSSTA)4013(10021Y10021Z00056770)FROM SLOVO PARK TAXI RANK, LOAD, PROCEED INTO STOCKWELL AVENUE, TURN LEFT INTO CONCORDE TURN RIGHT INTO HOOF ROAD, GOLDEN HIGHWAY, PROCEED AND JOIN M1 NORTH, PROCEED AND TURN LEFT INTO BOOYSENS ROAD, PROCEED STRAIGHT INTO SAUER STREET, PROCEED AND ENTER JOHANNESBURG METRO MALL TAXI RANK, DROP OFF AND LOAD

RETURN ROUTE

FROM JOHANNESBURG METRO MALL TAXI RANK, LOAD, PROCEED AND TURN RIGHT INTO PIM STREET, TURN RIGHT INTO SIMMONDS STREET, TURN RIGHT INTO ANDERSON STREET, TURN LEFT INTO SAUER STREET, PROCEED INTO BOOYSENS ROAD, PROCEED INTO KIMBERLEY ROAD, PROCEED INTO M1 NORTH, PROCEED INTO GOLDEN HIGHWAY, TURN RIGHT INTO HOOF ROAD, TURN LEFT INTO CONCORDE ROAD, TURN RIGHT INTO STOCKWELL AVENUE, PROCEED AND ENTER SLOVO PARK TAXI RANK, DROP OFF AND LOAD.

7.1.1.2 KLIPTOWN TAXI RANK / ELDORADO PARK (Origin), TO NASREC FNB SOCCER STADIUM/ ORMONDE VIEW / AEROTON (Destination) - GPCOJ(JSSTA)4014(10022010022100056771)FROM KLIPTOWN/ ELDORADO PARK TAXI RANK, LOAD, PROCEED ON TO UNION ROAD. TURN LEFT INTO THE GOLDEN HIGHWAY AND PROCEED ON THE R553 JOINING ADCOCK INGHAM AND TURN RIGHT JOINING NASREC ROAD. PROCEED LEFT DOWN NASREC ROAD PASSING THE EXIBITION CENTRE AND TURN LEFT INTO NASREC.

RETURN ON SAME ROUTE

7.1.1.2 KLIPTOWN TAXI RANK / ELDORADO PARK (Origin), TO EDGARDALE TAXI RANK (Destination) -GPCOJ(JSSTA)4015(10022010022200056772)PROCEED ON THE N1 NORTH TAKE ROODEPOORT TURN OFF LEFT AND JOINS IN TO MAIN REEF ROAD TURN INTO PRESS STREET JOIN UP WITH LOKOMOTIVE STREET TURN LEFT FROM LOKOMOTIVE STREET TURN LEFT INTO HOOP STREET LEADING UP TO EDGARDALE.

RETURN ON SAME ROUTE.

1) AOGPGP0122083 2) DJ LANGEVELDT 8105015151086 9	3) 2713 KIEPERSOL STREET, ELDORADOPARK, JOHANNESBURG, 1813 JOHANNESBURG SOUTHERN SUBURBS TRANSPORT SERVICES		
4) LGPGP0119019 Transfer of OL	5) 1 x 15 (Seating)		
6)	Gazette Number: GPGWR289(MBT APPLICATIONS) (21 Jun 2017)		
7.1) Broppood List of Poutos			

- 7.1.) Proposed List of Routes
- 7.1.1.) Minibus taxi-type service
- 7.1.1.1. ELDORADO PARK EXT 9 TAXI RANK / KLIPTOWN TAXI RANK (Origin), JOHANNESBURG DOORNFONTEIN TAXI RANK (Destination) - GPCOJ(JSSTA)4001(10021E10021F00056752)FROM ELDORADO PARK EXTENSION 9 TAXI RANK, LOAD, PROCEED INTO ST.VINCENT STREET, TURN LET INTO EAST ROAD, PROCEED INTO BOUNDARY ROAD, TURN RIGHT INTO UNION AVENUE, TURN RIGHT INTO BUCKINGHAM AVENUE, TURN LEFT INTO ANYESBURY AVENUE, TURN RIGHT INTO SYD MOLENA STREET, TURN LEFT INTO GEORGE ELLIOT AVENUE, PROCEED AND TURN LEFT INTO CAVENDISH STREET, TURN RIGHT INTO UNION AVENUE, TURN RIGHT INTO MILNERTON STREET, TURN LEFT INTO MAPELABERG ROAD, TUN LEFT INTO WITTEBERG AVENUE, TURN RIGHT INTO UNION AVENUE, TURN LEFT INTO GOLDEN HIGHWAY, TURN RIGHT INTO MAIN ROAD, TURN RIGHT INTO COLUMBINE AVENUE, TURN LEFT INTO M1 NORTH, PROCEED AND RETURN LEFT INTO CROWNWOOD ROAD, TURN RIGHT INTO NORTHERN PARKWAY ROAD, PROCEED INTO ALEMEIN ROAD, TURN LEFT INTO LANDBROUGH STREET, TURN RIGHT INTO BOOYSENS ROAD, PROCEED INTO ALEMEIN ROAD, TURN LEFT INTO LANDBROUGH STREET, TURN RIGHT INTO BOOYSENS ROAD, PROCEED INTO ALEMEIN ROAD, TURN LEFT INTO BREE STREET, TURN LEFT INTO END STREET, TURN RIGHT INTO ROCKY STREET, TURN RIGHT INTO BREE STREET, TURN RIGHT INTO STAIB STREET, PROCEED AND ENTER DOORNFONTEIN TAXI RANK, (CNR. STAIB AND ANGLE STREET)

RETURN ROUTE:

FROM DOORNFONTEIN TAXI RANK, LOAD PROCEED INTO ANGLE STREET, TURN RIGHT INTO VAN BEEK STREET, TURN LEFT INTO ERROR STREET, TURN LEFT INTO HEIDELBERG STREET, PROCEED AND JOIN M2 WEST, PROCEED AND JOIN GOLDEN HIHGWAY, TURN RIGHT INTO UNION AVENUE, TURN LEFT INTO WITTEBERG AVENUE, TURN RIGHT INTO MAPELBERG ROAD, TURN RIGHT INTO MILNERTON STREET, TURN LEFT INTO UNION AVENUE, TURN LEFT INTO BOUNDARY ROAD, PROCEED INTO EAST ROAD, TURN RIGHT INTO ST. VINCENT STREET, PROCEED AND ENTER ELDORADO PARK EXT 9 TAXI RANK, DROP OFF AND LOAD.

7.1.1.2. KLIPTOWN (WALTER SISULU SQUARE TAXI RANK) / ELDORADO PARK (Origin), ORANGE FARM BLUE TAXI RANK (Destination) - GPCOJ(JSSTA)4002(10021G10021H00056753)FROM KLPTOWN WALTER SISULU SQUARE TAXI RANK, LOAD, PROCEED INTO MAIN ROAD, TURN RIGHT INTO BRIDGE ROAD, TURN LEFT INTO FUSCHIA ROAD, TURN RIGHT INTO KLIPSPRUIT VALLEY ROAD, PROCEED INTO R558, TURN LEFT INTO R557, TURN RIGHT INTO GOLDEN HIGHWAY, TURN LEFT INTO UNKNOWN STREET, PROCEED AND ENTER ORANGE FARM BLUE TAXI RANK, DROP OFF AND LOAD.

RETURNING USING SAME ROUTE:

7.1.1.3. KLIPTOWN (WALTER SISULU SQUARE TAXI RANK) / ELDORADO PARK (Origin), LENASIA TAXI RANK (Destination) - GPCOJ(JSSTA)4003(10021G10021P00056754)FROM KLIPTON WALTER SISULU SQUARE TAXI RANK, LOAD, PROCEED INTO MAIN ROAD, TURN RIGHT INTO BRIDGE ROAD, TURN LEFT INTO FUSCIA ROAD, TURN RIGHT INTO KLIPSPRUIT VALLEY ROAD, TURN RIGHT INTO NIRVANA DRIVE, TURN LEFT INTO LENASIA DRIVE, TURN LEFT INTO ROSE AVENUE, TURN RIGHT INTO ELAND STREET, TURN RIGHT INTO ANEMONE AVENUE, PROCEED AND ENTER LENASIA TAXI RANK, (CNR ANEMONE AVENUE AND GEMSBOK STREET), DROP OFF AND LOAD.

RETURN USING SAME ROUTE

7.1.1.4. SOUTHGATE MALL TAXI RANK (Origin), ELDORADO PARK EXTENSION 5 TAXI RANK / KLIPTOWN TAXI RANK / NATURENA (Destination) - GPCOJ(JSSTA)4004(1001YK10021I00056756)FROM SOUTHGATE MALL TAXI RANK, LOAD, PROCEED AND TURN RIGHT INTO COLUMBINE AVENUE, TURN LEFT INTO MAIN ROAD, TURN LEFT INTO FLORA STREET, TURN RIGHT INTO JAN DE NECKER AVENUE, TURN LEFT INTO MALTA ROAD, TURN RIGHT INTO HEFER STREET, TURN LEFT INTO NICOL AVENUE, TURN RIGHT INTO HEFER STREET, PROCEED AND TURN LEFT INTO NICOL AVENUE, TURN RIGHT INTO HEFER STREET, PROCEED AND TURN LEFT INTO ROAD FROM VEREENIGING, TURN LEFT INTO JAN DE NECKER AVENUE, PROCEED INTO HOOF ROAD, PROCEED AND ENTER ELDORADO PARK EXT. 5 TAXI RANK, DROP OFF AND LOAD.

RETURN USING SAME ROUTE

7.1.1.5. SOUTHGATE MALL TAXI RANK (Origin), ELDORADO PARK EXTENSION 5 TAXI RANK / KLIPTOWN TAXI RANK / NATURENA (Destination) - GPOCJ(JSSTA)4004.A1(1001YK10021I00056757)FROM SOUTHGATE MALL TAXI RANK, LOAD, PROCEED AND TURN RIGHT INTO COLUMBINE AVENUE, PROCEED AND LEFT INTO GOLDEN HIGHWAY, TURN RIGHT INTO HOOF ROAD, PROCEED AND ENTER ELDORADO PARK EXT. 5 TAXI RANK, DROP OFF AND LOAD.

RETURN BACK USING SAME ROUTE

7.1.1.6. SOUTHGATE MALL TAXI RANK (Origin), ENNERDALE 1ST AGAAT TAXI RANK (Destination) -GPOCJ(JSSTA)4005(1001YK10021J00056760)FROM SOUTHGATE MALL TAXI RANK, LOAD,TURN LEFT INTO RIFLE RANGE ROAD, PROCEED AND TURN RIGHT INTO COLUMBINE AVENUE, TURN LEFT INTO GOLDEN HIGHWAY, TURN RIGHT INTO R557, TURN RIGHT INTO JAMES STREET, TURN LEFT INTO CARINA ROAD, TURN LEFT INTO POSEIDON STREET, PROCEED AND TURN LEFT INTO PERCY STREET, TURN RIGHT INTO SEVENTH AVENUE, TURN LEFT INTO UNKNOWN STREET, PROCEED INTO OLIVEN STREET, PROCEED INTO GEORGE STREET, TURN LEFT INTO MIMETIET STREET, PROCEED AND ENTER AGAAT ROAD ENNERDALE TAXI RANK, DROP OFF AND LOAD.

RETURN USING SAME ROUTE

7.1.1.7. KLIPTOWN STATION TAXI RANK (Origin), KLIPTOWN INDUSTRY TAXI RANK (Destination) -GPOCJ(JSSTA)4006(10021K10021L00056762)FROM KLIPTOWN STATION TAXI RANK, LOAD, PROCEED INTO STOCKWELL AVENUE, TURN LEFT INTO EAST ROAD, TURN LEFT INTO KIMBERLEY AVENUE, TURN LEFT INTO CAVENDISH ROAD, TURN RIGHT INTO STOCKWELL AVENUE, DROP OFF AND LOAD,

RETURN BACK USING SAME ROUTE

7.1.1.8. KLIPSPRUIT WEST SHOPPING CENTER TAXI RANK (Origin), JOHANNESBURG/ NATURENA / DOORNFONTEIN/ SOUTHGATE (Destination) - GPOCJ(JSSTA)4007(10021M10021N00056763)FROM KLIPSPRUIT WEST SHOPPING

CENTER TAXI RANK, LOAD, PROCEED INTO ST. ETIENNE STREET, TURN LEFT INTO KLIPSPRUIT VALLEY ROAD, PROCEED INTO MAIN ROAD, PROCEED INTO HOOF ROAD, PROCEED INTO JAN DE NECKER DRIVE, TURN RIGHT INTO ROAD FROM VEREENIGING, TURN RIGHT INTO UNKNOWN STREET, PROCEED INTO HEFER STREET, TURN LEFT INTO NICOL AVENUE, TURN RIGHT INTO HEFER STREET, TURN LEFT INTO MALTER STREET, TURN RIGHT INTO JAN DE NECKER AVENUE, TURN LEFT INTO FLORA STREET, TURN RIGHT INTO MAIN ROAD, PROCEED INTO RIFLE RANGE ROAD, TURN LEFT INTO SHAKESPEARE AVENUE, TURN RIGHT INTO ALWEN WEST ROAD, PROCEED INTO DORADO ROAD, TURN RIGHT INTO NORTHERN PARKWAY ROAD, PROCEED INTO ALAMEIN ROAD, TURN LEFT INTO LANDSBOROUGH STREET, TURN RIGHT INTO BOOYSENS ROAD, PROCEED INTO SUAER STREET, PROCEED AND ENTER JOHANNESBURG METRO MALL TAXI RANK, DROP OFF AND LOAD.

RETURN USING SAME ROUTE

7.1.1.9. KLIPSPRUIT WEST SHOPPING CENTER TAXI RANK (Origin), JOHANNESBURG METRO MALL TAXI RANK (Destination) - GPOCJ(JSSTA)4007.A1(10021M1001RW00056764)FROM KLIPSPRUIT WEST SHOPPING CENTER TAXI RANK, LOAD, PROCEED INTO ST. ETIENNE STREET, TURN LEFT INTO KLIPSPRUIT VALLEY ROAD, TURN LEFT INTO FUSCIA ROAD, TURN RIGHT INTO BRIDGE ROAD, TURN LEFT INTO MAIN ROAD, TURN RIGHT INTO UNION AVENUE, PROCEED AND TURN LEFT INTO GOLDEN HIGHWAY, PROCEED AND JOIN N1 NORTH, PROCEED AND JOIN N12 EAST, PROCEED AND JOIN M1 NORTH, PROCEED AND TURN LEFT INTO SAUER STREET, PROCEED AND ENTER JOHANNESBURG METRO MALL TAXI RANK, DROP OFF AND LOAD.

RETURN USING SAME ROUTE

7.1.1.1 FREEDOM PARK (SHOPRITE) TAXI RANK (Origin), LENASIA TAXI RANK (Destination) -

GPOCJ(JSSTA)4008(10021010021P00056765)FREEDOM PARK SHOPRITE TAXI RANK, LOAD, PROCEED INTO JAN DE NECKER DRIVE, PROCEED INTO HOOF ROAD, TURN LEFT INTO CONCORDE ROAD, PROCEED INTO CAVENDISH ROAD, TURN RIGHT INTO KIMBERLEY AVENUE, TURN RIGHT INTO EAST ROAD, TURN LEFT INTO MAIN ROAD, PROCEED INTO KLIPSPRUIT VALLEY ROAD, TIRN RIGHT INTO NIRVANA DRIVE, TURN LEFT INTO LENASIA DRIVE, TURN LEFT INTO ROSE AVENUE, TURN RIGHT INTO ELAND STREET, TURN LEFT INTO ANEMONE AVENUE, PROCEED AND ENTER LENASIA TAXI RANK. (CNR ANEMONE AVENUE AND GEMSBOK STREET)

RETURN USING SAME ROUTE

7.1.1.1 SOUTHGATE MALL TAXI RANK (Origin), JOHANNESBURG DOORNFONTEIN TAXI RANK/ BRAAMFONTEIN/ COMMISSIONER STREET TAXI RANK (Destination) - GPOCJ(JSSTA)4009(1001YK10021T00056766)FROM SOUTHGATE MALL TAXI RANK, LOAD, TURN RIGHT INTO RIFLE RANGE ROAD, TURN LEFT INTO SHAKESPEARE AV EVENUE, TURN RIGHT INTO ALWEN WEST ROAD, PROCEED INTO DORADO AVENUE, TURN RIGHT INTO NORTHERN PARK WAY, PROCEED INTO ALAMEIN ROAD, TURN LEFT INTO LANDSBOROUGH STREET, TURN RIGHT INTO BOOYSENS ROAD, PROCEED INTO SAUER STREET, TURN RIGHT INTO BOOYSENS ROAD, PROCEED INTO SAUER STREET, TURN RIGHT INTO BOOYSENS ROAD, PROCEED INTO ROCKY STREET, PROCEED INTO BREE STREET, TURN LEFT INTO END STREET, TURN RIGHT INTO ROCKY STREET, PROCEED INTO ERROR STREET, TURN RIGHT INTO STAIB STREET, PROCEED AND ENTER DOORNFONTEIN TAXI RANK, (CNR STAIB STREET AND ANGLE STREET), DROP OFF AND LOAD.

RETURN USING SAME ROUTE

7.1.1.1 ZAKARIA PARK TAXI RANK (Origin), JOHANNESBURG METRO MALL TAXI RANK (Destination) -GPOCJ(JSSTA)4010(10021U1001RW00056767)FROM ZAKARIA PARK TAXI RANK, LOAD, PROCEED INTO TUMERIC AVENUE, PROCEED INTO CHILLE STREET, TURN RIGHT INTO GOLDEN HIGHWAY, TURN RIGHT INTO JAN DE NECKER DRIVE, PROCEED INTO OLD VEREENIGING ROAD, TURN RIGHT INTO GOLDEN HIGHWAY, TURN RIGHT INTO COLUMBINE AVENUE, TURN LEFT INTO M1 NORTH, PROCEED AND TURN LEFT INTO BOOYSENS ROAD, PROCEED INTO SAUER STREET, PROCEED AND ENTER JOHANNESBURG METRO MALL TAXI RANK, DROP OFF AND LOAD

RETURN USING SAME ROUTE

7.1.1.1 FREEDOM PARK TAXI RANK (Origin), ORANGE FARM BLUE TAXI RANK (Destination) -GPOCJ(JSSTA)4011(10021V10021H00056768)FREEDOM PARK SHOPRITE TAXI RANK, LOAD, PROCEED INTO JAN DE NECKER DRIVE, PROCEED INTO HOOF ROAD, TURN LEFT INTO CONCORDE ROAD, PROCEED INTO CAVENDISH ROAD, PROCEED AND TURN RIGHT INTO GOLDEN HIGHWAY, TURN LEFT INTO UNKNOWN STREET, PROCEED AND ENTER ORANGE FARM BLUE TAXI RANK. DROP OFF AND LOAD

RETURN ROUTE

FROM ORANGE FARM BLUE TAXI RANK, LOAD, TURN RIGHT INTO UNKNOWN STREET, TURN RIGHT INTO GOLDEN HIGHWAY, TURN LEFT INTO UNKNOWN ROAD, PROCEED INTO CAVENDISH ROAD, PROCEED AND

TURN RIGHT INTO HOOF ROAD, PROCEED INTO JAN DE NECKER DRIVE, PROCEED AND ENTER FREEDOM PARK TAXI RANK, DROP OFF AND LOAD.

7.1.1.1 KLIPTOWN POST OFFICE WALTER SISULU SQUARE TAXI RANK / ELDORADO PARK (Origin), FREEDOM PARK KLIPTOWN TAXI RANK / NATURENA (Destination) - GPOCJ(JSSTA)4012(10021W10021X00056769)FROM KLIPTOWN WALTER SISULU SQUARE TAXI RANK, LOAD, PROCEED INTO UNION AVENUE, TURN RIGHT INTO MILNERTON STREET, TURN LEFT INTO MAPELABERG ROAD, TURN LEFT INTO WITTERBERG AVENUE, TURN RIGHT INTO UNION AVENUE, TURN LEFT INTO GOLDEN HIGHWAY, TURN LEFT INTO JAN DE NECKER DRIVE, TURN LEFT INTO PARKWAY DRIVE, PROCEED INTO CONVENYOR ROAD, TURN RIGHT INTO FURNACE STREET, TURN RIGHT INTO FOUNDRY STREET, TURN RIGHT INTO FOUNDRY STREET, TURN RIGHT INTO FARKWAY DRIVE, PROCEED INTO CONVENYOR ROAD, TURN RIGHT INTO FURNACE STREET, TURN RIGHT INTO CONVERYOR ROAD, PROCEED INTO FOUNDRY STREET, TURN RIGHT INTO FARKWAY DRIVE, TURN RIGHT INTO FOUNDRY STREET, TURN RIGHT INTO FARKWAY DRIVE, TURN RIGHT INTO FUSIE STREET, TURN RIGHT INTO CONVERYOR ROAD, TURN LEFT INTO CONCORDE ROAD, PROCEED INTO CAVENDISH ROAD, TURN RIGHT INTO KIMBERLEY AVENUE, TURN RIGHT INTO EAST ROAD, PROCEED INTO CAVENDISH ROAD, PROCEED AND ENTER FREEDOM PARK KLIPTOWN TAXI RANK, DROP OFF AND LOAD.

RETURN USING SAME ROUTE

7.1.1.1 SLOVO PARK TAXI RANK / ELDORADO PARK (Origin), JOHANNESBURG METRO MALL TAXI RANK / BRAAMFONTEIN (Destination) - GPCOJ(JSSTA)4013(10021Y10021Z00056770)FROM SLOVO PARK TAXI RANK, LOAD, PROCEED INTO STOCKWELL AVENUE, TURN LEFT INTO CONCORDE TURN RIGHT INTO HOOF ROAD, GOLDEN HIGHWAY, PROCEED AND JOIN M1 NORTH, PROCEED AND TURN LEFT INTO BOOYSENS ROAD, PROCEED STRAIGHT INTO SAUER STREET, PROCEED AND ENTER JOHANNESBURG METRO MALL TAXI RANK, DROP OFF AND LOAD

RETURN ROUTE

FROM JOHANNESBURG METRO MALL TAXI RANK, LOAD, PROCEED AND TURN RIGHT INTO PIM STREET, TURN RIGHT INTO SIMMONDS STREET, TURN RIGHT INTO ANDERSON STREET, TURN LEFT INTO SAUER STREET, PROCEED INTO BOOYSENS ROAD, PROCEED INTO KIMBERLEY ROAD, PROCEED INTO M1 NORTH, PROCEED INTO GOLDEN HIGHWAY, TURN RIGHT INTO HOOF ROAD, TURN LEFT INTO CONCORDE ROAD, TURN RIGHT INTO STOCKWELL AVENUE, PROCEED AND ENTER SLOVO PARK TAXI RANK, DROP OFF AND LOAD.

7.1.1.1 KLIPTOWN TAXI RANK / ELDORADO PARK (Origin), TO NASREC FNB SOCCER STADIUM/ ORMONDE VIEW / AEROTON (Destination) - GPCOJ(JSSTA)4014(10022010022100056771)FROM KLIPTOWN/ ELDORADO PARK TAXI RANK, LOAD, PROCEED ON TO UNION ROAD. TURN LEFT INTO THE GOLDEN HIGHWAY AND PROCEED ON THE R553 JOINING ADCOCK INGHAM AND TURN RIGHT JOINING NASREC ROAD. PROCEED LEFT DOWN NASREC ROAD PASSING THE EXIBITION CENTRE AND TURN LEFT INTO NASREC.

RETURN ON SAME ROUTE

7.1.1.1 KLIPTOWN TAXI RANK / ELDORADO PARK (Origin), TO EDGARDALE TAXI RANK (Destination) -GPCOJ(JSSTA)4015(10022010022200056772)PROCEED ON THE N1 NORTH TAKE ROODEPOORT TURN OFF LEFT AND JOINS IN TO MAIN REEF ROAD TURN INTO PRESS STREET JOIN UP WITH LOKOMOTIVE STREET TURN LEFT FROM LOKOMOTIVE STREET TURN LEFT INTO HOOP STREET LEADING UP TO EDGARDALE.

RETURN ON SAME ROUTE.

7.1.1.1 KLIPTOWN TAXI RANK / ELDORADO PARK (Origin), TO VLAKFONTEIN TAXI RANK (Destination) -GPCOJ(JSSTA)4016(10022010022300056773)FROM KLIPTOWN TAXI RANK PROCEED TO UNION ROAD AT KLIPTOWN POST OFFICE. AT POST OFFICE TURN RIGHT INTO BOUNDRY ROAD PROCEED DOWN TO NANCEFIELD INDUSTRIAL AREA JOINING THE GOLDEN HIGHWAY. AT GOLDEN HIGHWAY TURN RIGHT AND PROCEED TO EIKENHOF FOURWAY STOP. AT FOURWAY STOP AT EIKENHOF PROCEED ON THE GOLDEN HIGHWAY UP TO ZACHARIA PARK. AT ZACHARIA PARK FILLING STATION (CALTEX) TURN LEFT OFF THE GOLDEN HIGHWAY ONTO TUMARIC DRIVE. DRIVE STRAIGHT AND TURN RIGHT ONTO CLOVE DRIVE PROCEED STRAIGHT AND TURN RIGHT IN BORAGE STREET. DRIVES ALONG THE ROAD UNTIL BY THE T-JUNCTION TURN LEFT INTO VLAKFONTEIN. NEXT TO JUNCTION TURN LEFT INTO THE NEXT INTERSECTION AT THE TERMINAL.

RETURN TRIP THE SAME

7.1.1.1 KLIPSPRUIT WEST TAXI RANK (Origin), BRAAMFONTEIN INFORMAL TAXI RANK (Destination) -GPCOJ(JSSTA)4017(10022410022500056774)FROM KLIPSPRUIT WEST SHOPPING CENTER TAXI RANK, LOAD, PROCEED INTO ST.ETTIENNE STREET, TURN LEFT INTO KLIPSPRUIT VALLEY ROAD, PROCEED INTO MAIN ROAD, PROCEED INTO HOOF ROAD, PROCEED INTO JAN DE NECKER DRIVE, TURN RIGHT INTO ROAD FROM

VEREENIGING, TURN RIGHT INTO UNKNOWN STREET, PROCEED INTO HEFER STREET, TURN LEFT INTO NICOL AVENUE, TURN RIGHT INTO HEFER STREET, TURN LEFT INOT MALTA STREET, TURN RIGHT INTO JAN DER NECKER AVENUE, TURN LEFT INTO FLORA STREET, TURN RIGHT INTO MAIN ROAD, PROCEED INTO RIFLE RANGE ROAD, TURN LEFT INTO SHAKESPEARE AVENUE, TURN RIGHT INTO ALWEN WEST STREET, PROCEED INTO DORADO ROAD, TURN RIGHT INTO NORTHERN PARKWAY ROAD, PROCEED INTO ALEMIEN ROAD, TURN RIGHT INTO LANDSBROUGH STREET, TURN RIGHT INTO BOOYSENS ROAD, PROCEED INTO SAUER STREET RIGHT INTO BREE STREET– IN BREE STREET TURN RIGHT INTO BE RISSIK STREET, LEFT TO BRAAMFONTEIN AND LEFT INTO DE KORTE UNTIL STATION ROAD, TURNING LEFT AT STATION ROAD AND RIGHT INTO WOLMARANS AND RIGHT ONTO THE M1 SOUTH ON RAMP RETURN TRIP.

7.1.1.2 NATURENA TAXI RANK/ SUNCITY (Origin), DOORNFONTEIN INFORMAL TAXI RANK (Destination) -GPCOJ(JSSTA)4024(10022D10022600056784)FROM NATURENA TAXI RANK, LOAD, TURN RIGHT INTO JAN DE NECKER STREET, RIGHT INTO MAIN RAOD, PROCEED ONTO RIFLE RANGE ROAD, TURN LEFT ONTO SHAKEPEARE ROAD, PROCEED ONTO NORTHERN PARKWAY ROAD PROCEED PASS GOLD REEF CITY , PROCEED ONTO ALEMEIN STREET, TURN LEFT ONTO LANDSBROUGH ROAD, TURN RIGHT ONTO BOOYSENS ROAD, PROCEED ONTO SAUER STREET, TURN RIGHT ONTO BREE STREET UNTIL DOORNFONTEIN TAXI RANK

RETURN TRIP THE SAME

7.1.1.2 VLAKFONTEIN TAXI RANK (Origin), SOUTHGATE MALL TAXI RANK (Destination) -GPCOJ(JSSTA)4025(10020R1001YK00058553)FROM VLAKFONTEIN TAXI RANK, LOAD, TURN RIGHT INTO GOLDEN HIGHWAY, PROCEED AND PASS ELDORADO PARK, DEVLAND, VIKING AND TURN RIGHT INTO COLUMBINE AVENUE, TURN LEFT INTO SOUTHGATE MALL TAXI RANK, DROP OFF AND LOAD.

RETURN USING SAME ROUTE

FROM VLAKFONTEIN TURN RIGHT INTO GOLDEN HIGHWAY, PROCEED INTO JAN DE NECKER, TURN RIGHT INTO HEFER ROAD, PROCEED INTO NATURENA, TURN LEFT INTO MALTA ROAD, TURN RIGHT INTO JAN DE NECKER ROAD, TURN LEFT INTO FLORA STREET, TURN RIGHT INTO MAIN ROAD, TURN RIGHT INTO COLUMBINE ROAD, TURN LEFT INTO SOUTHGATE.

7.1.1.2 SOUTHGATE SHOPPING CENTER TAXI RANK (Origin), CORRONATIONVILLE TAXI RANK (Destination) -GPCOJ(JSSTA)4022(10022710022A00056780)EXIT SOUTHGATE ONTO RIFLE RANGE ROAD TURNING RIGHT, PROCEED TURNING LEFT ONTO NASREC ROAD, PROCEED PAST FNB STADIUM, PROCEED STRIGHT UP TO MAIN REEF ROAD, TURN LEFT ON MAIN REEF ROAD, TURN RIGHT AT LINK ROAD, PROCEED TO NEWCLARE ROAD, PROCEEDING ON PRICE STREET, TURN RIGHT INTO FUEL ROAD, TURN RIGHT INTO OUDSHORING STREET AT THE TAXI RANK.

RETURN TRIP THE SAME.

- 7.1.1.2 BUSHKOPPIES ELDORADO PARK (Origin), JOHANNESBURG BRAAMFONTEIN (Destination) -GPCOJ(JSSTA)4023(10022B10022C00056782)FROM BUSHKOPPIES TAXI RANK ON THE CORNER OF STOCKWELL AND PALMERSTON STREET, PROCEED ON STEVE WEG, THROUGH BUSHKOPPIES ESTATES, TURNING LEFT INTO MALBOROUGH STREET, JOINING CONCORDE ROAD, TURNING RIGHT ONTO CONCORDE ROAD, JOINING MAIN ROAD, TURN RIGHT, PROCEED UP TO GOLDEN HIGHWAY PROCEED AND JOIN N1 NORTH, PROCEED AND JOIN N12 EAST, PROCEED AND JOIN M1 NORTH, PROCEED AND TURN LEFT INTO BOOYSENS ROAD, PROCEED INTO SAUER STREET, PROCEED AND ENTER JOHANNESBURG METRO MALL TAXI RANK, DROP OFF AND LOAD.
- 7.1.1.2 KLIPSPRUIT WEST TAXI RANK (Origin), SOUTHGATE SHOPPING CENTER TAXI RANK (Destination) -GPCOJ(JSSTA)4020(10022410022700056778)FROM KLIPSPRUIT WEST SHOPPING CENTRE VIA UNION ROAD, ST. ETTIENE STREET VIA FUSCHIA ROAD, INTO BRIDGE STREET VIA KLIPTOWN POST OFFICE, UNION ROAD ONTO GOLDEN HIGHWAY TURN LEFT INTO GOLDEN HIGHWAY, PASS DEVELAND, DIEPKLOOF PRISON, PROCEED TO SOUTHGATE MALL, DROP OFF AND LOAD.
- 7.1.1.2 ELDORADO PARK/ KLIPTOWN TAXI RANK (Origin), JOHANNESBURG / DOORNFONTEIN/ BRAAMFONTEIN (Destination) - GPCOJ(JSSTA)4021(10022810022900056779)FROM EXTENSION 9 KLIPSPRUIT WEST, EXECTRA INTO MAIN ROAD, CROSSING GOLDEN HIGHWAY INTO FREEDOM PARK ALONG OLD VEREENIGING ROAD. RIGHT INTO NATURENA EXTENSION VIA FLORA STREET, STRIAGHT INTO SUNCITY DIEPKLOOF PRISON, INTO MAIN ROAD TO SOUTHGATE SHOPPING CENTRE, INTO RIFLE RANGE ROAD, LEFT INTO SHAKSPEARE VIA WITSPOS, GOLD REEF CITY INTO SOUTHDALE SHOPPING CENTRE, LEFT INTO LANDSBOROUGH STREET, INTO BOOYSENS ROAD, TO SELBY INTO SAUER STREET, RIGHT INTO BREE STREET, PROCEED TO DOORNFONTEIN.

ALTERNATIVELY FROM BREE STREET, TURN LEFT INTO RISSIK STREET, TURN LEFT INTO DE KORTE STREET,

PROCEED TO BRAAMFONTEIN, DROP OFF AND LOAD.

7.1.1.2 FREEDOM PARK TAXI RANK (Origin), DOORNFONTEIN INFORMAL TAXI RANK (Destination) -GPCOJ(JSSTA)4018(10021V10022600056775)FROM FREEDOM PARK OLD VEREENIN\GING ROAD INTO GOLDEN HIGHWAY PASS (SUNCITY) DIEPLKOOF PRISON VIA MEREDALE MAIN ROAD INTO SOUTHGATE VIA RIFLE RANGE, LEFT INTO SHAKESPEARE, INTO ALWEN WEST PASS WITPOS AND GOLD REEF CITY, SOUTHDALE SHOPPING CENTRE, BOOYSENS ROAD VIA SELBY INTO SAUER STREET, RIGHT INTO BREE STREET, PROCEED TO DOORNFONTEIN.

ALTERNATIVELY FROM BREE STREET, TURN LEFT INTO RISSIK STREET, TURN LEFT INTO DE KORTE STREET, PROCEED TO BRAAMFONTEIN, DROP OFF AND LOAD.

7.1.1.2 SOUTHGATE SHOPPING CENTER TAXI RANK (Origin), ELDORADO PARK/ KLIPTOWN TAXI RANK (Destination) -GPCOJ(JSSTA)4019(10022710022800056776)FROM SOUTHGATE VIA NATURENA ONTO MAIN ROAD TO 2 ALTERNATIVE TURNS. STRAIGHT WITH MAIN ROAD OR RIGHT INTO COLUMBINE, LEFT ONTO GOLDEN HIGHWAY, DOWN MAIN ROAD, LEFT AT FLORA STREET, INTO NATURENA, THROUGH TO OLD VEREENIGING ROAD, TO FREEDOM PARK ACROSS GOLDEN HIGHWAY, INTO MAIN ROAD, INTO EXTENSION AND KLIPSPRUIT WEST, GOLDEN HIGHWAY, PAS DEVLAND, TURN RIGHT AT UNION ROAD TO ELDORADO EXTENSION 2, 6, 7, PROCEED TO KLIPTOWN AND KLIPSPRUIT WEST, DROP OFF AND LOAD.

JOHANNESBURG

Address to which representations must be submitted: The Secretary, Local Road Transportation Board, Private Bag X12, Johannesburg, 2000, and the respective applicant.

Adres waarheen vertoë gerig moet word: Die Sekretaris, Plaaslike Padvervoerraad, Privaat Sak X12, Johannesburg, 2000, en die betrokke applikant.

Full particulars in respect of each application are open to inspection at the Local Road Transportation Board's office.

Volle besonderhede ten opsigte van elke aansoek lê ter insae by die Plaaslike Padvervoerraad se kantoor.

GPGWR290

1) AOGPGP0121284 2) MAGGIE MOLIKO 7012200411088 3) 11078 EXT 6, LIMPOPO STREET, KAGISO, 1759 5 4) not available New OL 5) 1 x 9 (Seating) Gazette Number: GPGWR290(NMBT APPLICATIONS) 6) (22 Jun 2017) 7.1.) Proposed List of Routes 7.1.1.) Scholar Transport 7.1.1.1. Kagiso (Krugersdorp) (Origin), Randfontein (Randfontein) (Destination) -GPBRCEDUMOLIKOM(1205EM1205EI10244714)The conveyance of Education service: National Route code: Board route code: Destination: To LAERSKOOL WESTGOLD PRIMARY SCHOOL within RANDFONTEIN MUNICIPALITY. Origin: From residential areas in KAGISO MOGALE CITY DISTRICT MUNICIPALITY. Description: Starting at home at 06:30 am in Limpopo Street to load students and go straight down and turn left to Orange Street and go straight and turn right at Vaal street go straight down and turn left at Mameno street and turn left to join Themba Street and go up, turn left to Utlwanong and go straight to Kagiso Avenue, turn right to join Main Reef Road the4n turn right and go straight to Randfontein , then turn left to Hoofrifweg go straight to till Hoofrifweg to primary School. At 14h30pm back to West Gold Primary to pick. Return the same route in reverse to residential area in and around Kagiso and Randfontein areas in the afternoon, last drop off at homes until at 16h00pm. Time Tables: The schedules for this service is as follows: Departure times:06H30AM AND 07H55AM Return times:14H30PM AND 16H00PM Service conditions imposed by the Gauteng Provincial Regulatory Entity: 1. This operating license is subject to all relevant provisions of the National Land Transport Act 05 of 2009, the National Land Transport Regulations of 2009, the Regulations of Gauteng Public Transport Regulatory Entity of 2011, National Road Traffic Act 93 of 1996, Regulations in terms of the National Road Traffic Act, 1996 and all the by-laws relevant to the local authorities where the operator operates. 2. A valid certificate of fitness (COF) must be submitted to the Board on an annual basis, that is, one year from the date of issue. 3. The distinguishing mark issued with the operating licence must be displayed on the vehicle at all times in the manner prescribed. 4. The operator is also allowed to transport individuals or groups of passengers (Learners and educators) to and from their educational institution on unscheduled trips that are concerned exclusively with education-related activities. 5. The holder of this operating licence must have in their vehicle, at all times, a completed passenger list reflecting the name, contact person, contact number and address of each passenger. 6. The vehicle that was approved for the operations shall not be altered without the the Gauteng Provincial Regulatory Entity approval. 7. The authority and conditions contained herein may be reviewed at any time. NOTE: THESE CONDITIONS MUST BE DISPLAYED WITHIN THE VEHICLE AT ALL TIMES. 7.1.2.) Charter service 7.1.2.1. Pretoria (Origin), Pretoria (Destination) - GPBRCCHARTER02(1100HM1100HM00210425)THE CONVEYANCE OF : CHARTER TYPE SERVICES. NATIONAL ROUTE CODE: BOARD ROUTE CODE: GPBRCCHARTER02 DESTINATION: To points with a common destination within the boundaries of the Republic of South Africa and back to points within the province of Gauteng. ORIGIN: From points situated within the Province of Gauteng. DESCRIPTION: Trips must be between points situated within the Province of Gauteng to points with a common destination within the boundaries of the Republic of South Africa and transporting the same group back to the starting points within the Province of Gautena. TIME-TABLE: Pre-arranged trips SERVICE CONDITIONS IMPOSED BY GAUTENG PROVINCIAL REGULATORY ENTITY : 1. This operating license is subject to all relevant provisions of the National Land Transport Act 05 of 2009, the National Land Transport Regulations of 2009, the Regulations of Gauteng Public Transport Regulatory Entity of 2011, National Road Traffic Act 93 of 1996, Regulations in terms of the National Road Traffic Act, 1996 and all the by-laws relevant to the local authority within the applicant's area of operation. 2. A valid certificate of fitness (COF) must be submitted to the Gauteng Provincial Regulatory Entity on an annual basis, that is, one year from the date of issue. 3. The vehicle that was approved for the operations shall not be altered without the approval of the Gauteng Provincial Regulatory Entity. 4. The distinguishing mark issued with the operating licence must be displayed on the vehicle at all times in the manner prescribed. 5. This service is for the conveyance of groups of passengers on pre-arranged trips including special events with a chauffer driven vehicle. 6. A "special event" means a cultural, marriage, funerals, religious, sporting (supporters or participants), recreational event, or any entertainment, conference, exhibition or show, which is to occur or be held on a specific day or a number of

specific consecutive days at a predetermined venue or venues.

7. The vehicle must be marked in the prescribed manner.

8. In the case of a long distance service the holder must keep in the vehicle a complete passenger list as prescribed,

namely, name of passenger, contact person, contact number and address.

9. The authority and conditions contained herein may be reviewed at any time.

NOTE: THESE CONDITIONS MUST BE DISPLAYED WITHIN THE VEHICLE AT ALL TIMES.

1) AOGPGP012143 6	36 2) ISAAC BHEKUYISE SELOI 6302275664088	 73 BEVERLY DRIVE, HILLSHAVEN, WESTONARIA, 1779
not available	New OL	5) 1 x 15 (Seating)
6)		Gazette Number: GPGWR290(NMBT APPLICATIONS) (22 Jun 2017)

7.1.) Proposed List of Routes

7.1.1.) Scholar Transport

7.1.1.1. Hillshaven (Westonaria) (Origin), Glenharvie (Westonaria) (Destination) -GPBRCEDUSELOI(1204V31204UX00245831)The conveyance of Education service: National Route code:

Board route code:

Destination: To PROSPERITUS PRIMARY AND SECONDARY SCHOOLS WITHIN WESTRAND DISTRICT MUNICIPALITY.

Origin: From 73 BEVERLY DRIVE IN WESTONARIA (WESTRAND DISTRICT MUNICIPALITY).

Description: The Education service is specifically for the conveyance of learners, students, pre-school children, and supervisors between places of residence (their) and Education, institutions.

Time Tables: The schedules for this service is as follows:

Departure times: 05H45 AM TO 07H45 AM

Return times: 13H00 PM TO 17H00 PM

DETAILED ROUTE DESCRIPTION:

Depart from house number 73 Beverly Drive in Hillshaven turn right into Mainreef Road, proceed straight into Glenharvie Combined School and turn back to Mainreef Road, turn right into T-junction and proceed straight into Fochville Road, turn left into Southdeep Mine, turn left into T-junction and load at the gate same route back to Mainreef Road, T-junction turn right and proceed straight to the T-junction turn left into Randfontein Road, proceed to crossed road and turn left to Westonaria, turn right at the stop sign offload and return back the same route.

Service conditions imposed by the Gauteng Provincial Regulatory Entity:

1. This operating license is subject to all relevant provisions of the National Land Transport Act 05 of 2009, the National Land Transport Regulations of 2009, the Regulations of Gauteng Public Transport Regulatory Entity of 2011, National Road Traffic Act 93 of 1996, Regulations in terms of the National Road Traffic Act, 1996 and all the by-laws relevant to the local authorities where the operator operates.

2. A valid certificate of fitness (COF) must be submitted to the Board on an annual basis, that is, one year from the date of issue.

3. The distinguishing mark issued with the operating licence must be displayed on the vehicle at all times in the manner prescribed.

4. The operator is also allowed to transport individuals or groups of passengers (Learners and educators) to and from their educational institution on unscheduled trips that are concerned exclusively with education-related activities.
5. The holder of this operating licence must have in their vehicle, at all times, a completed passenger list reflecting the

name, contact person, contact number and address of each passenger.

6. The vehicle that was approved for the operations shall not be altered without the the Gauteng Provincial Regulatory Entity approval.

7. The authority and conditions contained herein may be reviewed at any time.

NOTE: THESÉ CONDITIONS MUST BE DISPLAYED WITHIN THE VEHICLE AT ALL TIMES.

7.1.2.) Charter service

7.1.2.1. Pretoria (Origin), Pretoria (Destination) - GPBRCCHARTER02(1100HM1100HM00210425)THE CONVEYANCE OF : CHARTER TYPE SERVICES.

NATIONAL ROUTE CODE:

BOARD ROUTE CODE:GPBRCCHARTER02

DESTINATION: To points with a common destination within the boundaries of the Republic of South Africa and back to points within the province of Gauteng.

ORIGIN: From points situated within the Province of Gauteng.

DESCRIPTION: Trips must be between points situated within the Province of Gauteng to points with a common destination within the boundaries of the Republic of South Africa and transporting the same group back to the starting points within the Province of Gauteng. TIME-TABLE: Pre-arranged trips.

SERVICE CONDITIONS IMPOSED BY GAUTENG PROVINCIAL REGULATORY ENTITY :

1. This operating license is subject to all relevant provisions of the National Land Transport Act 05 of 2009, the National Land Transport Regulations of 2009, the Regulations of Gauteng Public Transport Regulatory Entity of 2011, National

Road Traffic Act 93 of 1996, Regulations in terms of the National Road Traffic Act, 1996 and all the by-laws relevant to the local authority within the applicant's area of operation.

2. A valid certificate of fitness (COF) must be submitted to the Gauteng Provincial Regulatory Entity on an annual basis, that is, one year from the date of issue.

3. The vehicle that was approved for the operations shall not be altered without the approval of the Gauteng Provincial Regulatory Entity.

4. The distinguishing mark issued with the operating licence must be displayed on the vehicle at all times in the manner prescribed.

5. This service is for the conveyance of groups of passengers on pre-arranged trips including special events with a chauffer driven vehicle.

6. A "special event" means a cultural, marriage, funerals, religious, sporting (supporters or participants), recreational event, or any entertainment, conference, exhibition or show, which is to occur or be held on a specific day or a number of specific consecutive days at a predetermined venue or venues.

7. The vehicle must be marked in the prescribed manner.

8. In the case of a long distance service the holder must keep in the vehicle a complete passenger list as prescribed, namely, name of passenger, contact person, contact number and address.

9. The authority and conditions contained herein may be reviewed at any time.

NOTE: THESE CONDITIONS MUST BE DISPLAYED WITHIN THE VEHICLE AT ALL TIMES.

 AOGPGP0121436 2) ISAAC BHEKUYISE SELOI 8 6302275664088 4) not available New OL 	 73 BEVERLY DRIVE, HILLSHAVEN, WESTONARIA, 1779 1 x 17 (Seating) 		
6)	Gazette Number: GPGWR290(NMBT APPLICATIONS) (22 Jun 2017)		
7.1.) Proposed List of Routes			

7.1.1.) Scholar Transport

7.1.1.1. Hillshaven (Westonaria) (Origin), Glenharvie (Westonaria) (Destination) -

GPBRCEDUSELOI(1204V31204UX00245831)The conveyance of Education service: National Route code:

Board route code:

Destination: To PROSPERITUS PRIMARY AND SECONDARY SCHOOLS WITHIN WESTRAND DISTRICT MUNICIPALITY.

Origin: From 73 BEVERLY DRIVE IN WESTONARIA (WESTRAND DISTRICT MUNICIPALITY).

Description: The Education service is specifically for the conveyance of learners, students, pre-school children, and supervisors between places of residence (their) and Education, institutions.

Time Tables: The schedules for this service is as follows:

Departure times: 05H45 AM TO 07H45 AM

Return times: 13H00 PM TO 17H00 PM DETAILED ROUTE DESCRIPTION:

Depart from house number 73 Beverly Drive in Hillshaven turn right into Mainreef Road, proceed straight into Glenharvie Combined School and turn back to Mainreef Road, turn right into T-junction and proceed straight into Fochville Road, turn left into Southdeep Mine, turn left into T-junction and load at the gate same route back to Mainreef Road, T-junction turn right and proceed straight to the T-junction turn left into Randfontein Road, proceed to crossed road and turn left to Westonaria, turn right at the stop sign offload and return back the same route.

Service conditions imposed by the Gauteng Provincial Regulatory Entity:

1. This operating license is subject to all relevant provisions of the National Land Transport Act 05 of 2009, the National Land Transport Regulations of 2009, the Regulations of Gauteng Public Transport Regulatory Entity of 2011, National Road Traffic Act 93 of 1996, Regulations in terms of the National Road Traffic Act, 1996 and all the by-laws relevant to the local authorities where the operator operates.

2. A valid certificate of fitness (COF) must be submitted to the Board on an annual basis, that is, one year from the date of issue.

3. The distinguishing mark issued with the operating licence must be displayed on the vehicle at all times in the manner prescribed.

4. The operator is also allowed to transport individuals or groups of passengers (Learners and educators) to and from their educational institution on unscheduled trips that are concerned exclusively with education-related activities.

5. The holder of this operating licence must have in their vehicle, at all times, a completed passenger list reflecting the name, contact person, contact number and address of each passenger.

6. The vehicle that was approved for the operations shall not be altered without the the Gauteng Provincial Regulatory Entity approval.

7. The authority and conditions contained herein may be reviewed at any time.

NOTE: THESE CONDITIONS MUST BE DISPLAYED WITHIN THE VEHICLE AT ALL TIMES.

7.1.2.) Charter service

7.1.2.1. Pretoria (Origin), Pretoria (Destination) - GPBRCCHARTER02(1100HM1100HM00210425)THE CONVEYANCE OF : CHARTER TYPE SERVICES.

NATIONAL ROUTE CODE:

BOARD ROUTE CODE: GPBRCCHARTER02

DESTINATION: To points with a common destination within the boundaries of the Republic of South Africa and back to points within the province of Gauteng.

ORIGIN: From points situated within the Province of Gauteng.

DESCRIPTION: Trips must be between points situated within the Province of Gauteng to points with a common

destination within the boundaries of the Republic of South Africa and transporting the same group back to the starting points within the Province of Gauteng.

TIME-TABLE: Pre-arranged trips.

SERVICE CONDITIONS IMPOSED BY GAUTENG PROVINCIAL REGULATORY ENTITY :

1. This operating license is subject to all relevant provisions of the National Land Transport Act 05 of 2009, the National Land Transport Regulations of 2009, the Regulations of Gauteng Public Transport Regulatory Entity of 2011, National Road Traffic Act 93 of 1996, Regulations in terms of the National Road Traffic Act, 1996 and all the by-laws relevant to the local authority within the applicant's area of operation.

2. A valid certificate of fitness (COF) must be submitted to the Gauteng Provincial Regulatory Entity on an annual basis, that is, one year from the date of issue.

3. The vehicle that was approved for the operations shall not be altered without the approval of the Gauteng Provincial Regulatory Entity.

4. The distinguishing mark issued with the operating licence must be displayed on the vehicle at all times in the manner prescribed.

5. This service is for the conveyance of groups of passengers on pre-arranged trips including special events with a chauffer driven vehicle.

6. A "special event" means a cultural, marriage, funerals, religious, sporting (supporters or participants), recreational event, or any entertainment, conference, exhibition or show, which is to occur or be held on a specific day or a number of specific consecutive days at a predetermined venue or venues.

7. The vehicle must be marked in the prescribed manner.

8. In the case of a long distance service the holder must keep in the vehicle a complete passenger list as prescribed, namely, name of passenger, contact person, contact number and address.

9. The authority and conditions contained herein may be reviewed at any time.

NOTE: THESE CONDITIONS MUST BE DISPLAYED WITHIN THE VEHICLE AT ALL TIMES.

1) AOGPGP0121468 2) BESSY EPHRAIM THWANE 8 6504046182080		3) 16620 GEBA ST KRUGERSDOR	FREET, KAGISO EXT 2, P. 1759		
	4) 6)	not available	New OL) 1 x 9 (Seating) azette Number:	GPGWR290(NMBT APPLICATIONS) (22 Jun 2017)

7.1.) Proposed List of Routes

7.1.1.) Scholar Transport

7.1.1.1. Kagiso (Krugersdorp) (Origin), Kagiso Ext (Krugersdorp) (Destination) -

- GPBRCEDUTHWANEBE(1205EM1200Y800244976)The conveyance of Education service: National Route code:
 - Board route code:

Destination: To MADIBA COMPREHENSICE SCHOOL within Mogale City District Municipality.

Origin: : From residential areas in KAGISO in Mogale City District Municipality.

Description: The Education service is specifically for the conveyance of learners, students, pre-school children, and supervisors between places of residence (their) and Education, institutions.

Time Tables: The schedules for this service is as follows:

Departure times:06H00AM AND 07H30AM

Return times:14H00P AND 15H30PM

Service conditions imposed by the Gauteng Provincial Regulatory Entity:

This operating license is subject to all relevant provisions of the National Land Transport Act 05 of 2009, the National Land Transport Regulations of 2009, the Regulations of Gauteng Public Transport Regulatory Entity of 2011, National Road Traffic Act 93 of 1996, Regulations in terms of the National Road Traffic Act, 1996 and all the by-laws relevant to the local authorities where the operator operates.

2. A valid certificate of fitness (COF) must be submitted to the Board on an annual basis, that is, one year from the date of issue.

3. The distinguishing mark issued with the operating licence must be displayed on the vehicle at all times in the manner prescribed.

4. The operator is also allowed to transport individuals or groups of passengers (Learners and educators) to and from their educational institution on unscheduled trips that are concerned exclusively with education-related activities.

5. The holder of this operating licence must have in their vehicle, at all times, a completed passenger list reflecting the name, contact person, contact number and address of each passenger.

6. The vehicle that was approved for the operations shall not be altered without the the Gauteng Provincial Regulatory Entity approval.

7. The authority and conditions contained herein may be reviewed at any time.

NOTE: THESE CONDITIONS MUST BE DISPLAYED WITHIN THE VEHICLE AT ALL TIMES.

7.1.2.) Charter service

7.1.2.1. Pretoria (Origin), Pretoria (Destination) - GPBRCCHARTER02(1100HM1100HM00210425)THE CONVEYANCE OF : CHARTER TYPE SERVICES.

NATIONAL ROUTE CODE:

BOARD ROUTE CODE: GPBRCCHARTER02

DESTINATION: To points with a common destination within the boundaries of the Republic of South Africa and back to points within the province of Gauteng.

ORIGIN: From points situated within the Province of Gauteng.

DESCRIPTION: Trips must be between points situated within the Province of Gauteng to points with a common destination within the boundaries of the Republic of South Africa and transporting the same group back to the starting points within the Province of Gauteng.

TIME-TABLE: Pre-arranged trips.

SERVICE CONDITIONS IMPOSED BY GAUTENG PROVINCIAL REGULATORY ENTITY :

1. This operating license is subject to all relevant provisions of the National Land Transport Act 05 of 2009, the National Land Transport Regulations of 2009, the Regulations of Gauteng Public Transport Regulatory Entity of 2011, National Road Traffic Act 93 of 1996, Regulations in terms of the National Road Traffic Act, 1996 and all the by-laws relevant to the local authority within the applicant's area of operation.

2. A valid certificate of fitness (COF) must be submitted to the Gauteng Provincial Regulatory Entity on an annual basis, that is, one year from the date of issue.

3. The vehicle that was approved for the operations shall not be altered without the approval of the Gauteng Provincial Regulatory Entity.

The distinguishing mark issued with the operating licence must be displayed on the vehicle at all times in the manner prescribed.

5. This service is for the conveyance of groups of passengers on pre-arranged trips including special events with a chauffer driven vehicle.

6. A "special event" means a cultural, marriage, funerals, religious, sporting (supporters or participants), recreational event, or any entertainment, conference, exhibition or show, which is to occur or be held on a specific day or a number of specific consecutive days at a predetermined venue or venues.

7. The vehicle must be marked in the prescribed manner.

8. In the case of a long distance service the holder must keep in the vehicle a complete passenger list as prescribed, namely, name of passenger, contact person, contact number and address.

9. The authority and conditions contained herein may be reviewed at any time.

NOTE: THESE CONDITIONS MUST BE DISPLAYED WITHIN THE VEHICLE AT ALL TIMES.

1) AOGPGP0121468 2) KEKE LEBEKO 5810075614088 9		 6767 SEBENZISA STREET, KAGISO 2, KRUGERSDORP, 1754 	
not available	New OL	5) 1 x 22 (Seating)
6)		Gazette Number:	GPGWR290(NMBT APPLICATIONS) (22 Jun 2017)

7.1.) Proposed List of Routes

7.1.1.) Scholar Transport

7.1.1.1. Kagiso (Krugersdorp) (Origin), Krugersdorp (Krugersdorp) (Destination) -

GPBRCEDULEBEKOIK(1205EM1204SR00244973)The conveyance of Education service: National Route code:

Board route code:

Destination: To SILVERFIELDS PRIMARY SCHOOL, LEWISHAM PRIMARY within Mogale District Municipality. Origin: From residential areas in KAGISO in Mogale District Municipality.

Description: The Education service is specifically for the conveyance of learners, students, pre-school children, and supervisors between places of residence (their) and Education, institutions.

Time Tables: The schedules for this service is as follows:

Departure times:06H00AM AND 07H30AM

Return times:14H00PM AND 15H30PM

Service conditions imposed by the Gauteng Provincial Regulatory Entity:

This operating license is subject to all relevant provisions of the National Land Transport Act 05 of 2009, the National Land Transport Regulations of 2009, the Regulations of Gauteng Public Transport Regulatory Entity of 2011, National Road Traffic Act 93 of 1996, Regulations in terms of the National Road Traffic Act, 1996 and all the by-laws relevant to the local authorities where the operator operates.

2. A valid certificate of fitness (COF) must be submitted to the Board on an annual basis, that is, one year from the date of issue.

3. The distinguishing mark issued with the operating licence must be displayed on the vehicle at all times in the manner prescribed.

4. The operator is also allowed to transport individuals or groups of passengers (Learners and educators) to and from their educational institution on unscheduled trips that are concerned exclusively with education-related activities.

5. The holder of this operating licence must have in their vehicle, at all times, a completed passenger list reflecting the name, contact person, contact number and address of each passenger.

6. The vehicle that was approved for the operations shall not be altered without the the Gauteng Provincial Regulatory Entity approval.

7. The authority and conditions contained herein may be reviewed at any time.

NOTE: THESE CONDITIONS MUST BE DISPLAYED WITHIN THE VEHICLE AT ALL TIMES.

7.1.2.) Charter service

7.1.2.1. Pretoria (Origin), Pretoria (Destination) - GPBRCCHARTER02(1100HM1100HM00210425)THE CONVEYANCE OF : CHARTER TYPE SERVICES.

NATIONAL ROUTE CODE:

BOARD ROUTE CODE:GPBRCCHARTER02

DESTINATION: To points with a common destination within the boundaries of the Republic of South Africa and back to points within the province of Gauteng.

ORIGIN: From points situated within the Province of Gauteng.

DESCRIPTION: Trips must be between points situated within the Province of Gauteng to points with a common destination within the boundaries of the Republic of South Africa and transporting the same group back to the starting points within the Province of Gauteng.

TIME-TABLE: Pre-arranged trips.

SERVICE CONDITIONS IMPOSED BY GAUTENG PROVINCIAL REGULATORY ENTITY :

1. This operating license is subject to all relevant provisions of the National Land Transport Act 05 of 2009, the National Land Transport Regulations of 2009, the Regulations of Gauteng Public Transport Regulatory Entity of 2011, National Road Traffic Act 93 of 1996, Regulations in terms of the National Road Traffic Act, 1996 and all the by-laws relevant to the local authority within the applicant's area of operation.

2. A valid certificate of fitness (COF) must be submitted to the Gauteng Provincial Regulatory Entity on an annual basis, that is, one year from the date of issue.

3. The vehicle that was approved for the operations shall not be altered without the approval of the Gauteng Provincial Regulatory Entity.

4. The distinguishing mark issued with the operating licence must be displayed on the vehicle at all times in the manner prescribed.

5. This service is for the conveyance of groups of passengers on pre-arranged trips including special events with a chauffer driven vehicle.

6. A "special event" means a cultural, marriage, funerals, religious, sporting (supporters or participants), recreational event, or any entertainment, conference, exhibition or show, which is to occur or be held on a specific day or a number of specific consecutive days at a predetermined venue or venues.

7. The vehicle must be marked in the prescribed manner.

8. In the case of a long distance service the holder must keep in the vehicle a complete passenger list as prescribed,

namely, name of passenger, contact person, contact number and address.

9. The authority and conditions contained herein may be reviewed at any time.

NOTE: THESE CONDITIONS MUST BE DISPLAYED WITHIN THE VEHICLE AT ALL TIMES.

1) AOG 0	PGP0121469	9 2) ZODWA MASEKO 6608040300083	3) PO BOX 727, K/	AGISO 2, KAGISO, 1759
4) not a	vailable	New OL	5) 1 x 12 (Seating)	
6)			Gazette Number:	GPGWR290(NMBT APPLICATIONS) (22 Jun 2017)
7.1.) Pr	oposed List c	of Routes		
7.1.1.)	Scholar Tran	sport		
7.1.1.1. Kagiso (Krugersdorp) (Origin), Krugersdorp CBD (Krugersdorp) (Destination) - GPBRCEDUMASEKOZ(1205EM1204SN00246256)The conveyance of Education service: National Route code: Board route code: Destination:: To St. Ursula's School within Mogale City District Municipality.				
Origin: From residential areas in Kagiso in Mogale City District Municipality.				
Description: The Education service is specifically for the conveyance of learners, students, pre-school children, and supervisors between places of residence (their) and Education, institutions.				

Time Tables: The schedules for this service is as follows:

Departure times:05H50AM AND 06H35AM

Return times:14H00PM AND 15H45PM

DETAILED ROUTE DECSRIPTION

Depart from home at 05;50 Ulundi street,turn right Utlhanong proceed turn right Matlhako street ,pick up 05:55 house 4818 ext69.Return to Utlhanong proceed turn right Mahura pick up 06:00 at house 3181,make a U turn to Mahura street turn left proceed turn left Randfontein road, proceed turn left Geba street(traffic lights) proceed ,by Kagiso High School turn right Sibanyoni street,pick up 06:18 house 93337 East Park.Make a U turn back to Geba street,immediately left Otlega street,proceed turn right Kutlwanong street immediately right Nompumelelo street,pick up 06:27 House 8966 Father Gerald Martin street, u turn back to Kutlhwanong turn left proceed turn right Nomaladi street proceed turn left Borobalo street,pick up 06:41 at house 4106,turn back to Nomaladi street turn left proceed turn left Mathlako street then

right Bafokeng street pick up 036:35 house 5370. Proceed turn left Sebenzisa street, proceed, turn right Paddrdekraal road to school in Krugersdorp.Return to residential area same route reverse,drop off the last child at 15:45. Service conditions imposed by the Gauteng Provincial Regulatory Entity:

This operating license is subject to all relevant provisions of the National Land Transport Act 05 of 2009, the National Land Transport Regulations of 2009, the Regulations of Gauteng Public Transport Regulatory Entity of 2011, National Road Traffic Act 93 of 1996, Regulations in terms of the National Road Traffic Act, 1996 and all the by-laws relevant to the local authorities where the operator operates.

2. A valid certificate of fitness (COF) must be submitted to the Board on an annual basis, that is, one year from the date of issue.

3. The distinguishing mark issued with the operating licence must be displayed on the vehicle at all times in the manner prescribed.

4. The operator is also allowed to transport individuals or groups of passengers (Learners and educators) to and from their educational institution on unscheduled trips that are concerned exclusively with education-related activities.

5. The holder of this operating licence must have in their vehicle, at all times, a completed passenger list reflecting the name, contact person, contact number and address of each passenger.

6. The vehicle that was approved for the operations shall not be altered without the the Gauteng Provincial Regulatory Entity approval.

7. The authority and conditions contained herein may be reviewed at any time.

NOTE: THESE CONDITIONS MUST BE DISPLAYED WITHIN THE VEHICLE AT ALL TIMES.

7.1.2.) Charter service

7.1.2.1. Pretoria (Origin), Pretoria (Destination) - GPBRCCHARTER02(1100HM1100HM00210425)THE CONVEYANCE OF : CHARTER TYPE SERVICES.

NATIONAL ROUTE CODE:

BOARD ROUTE CODE: GPBRCCHARTER02

DESTINATION: To points with a common destination within the boundaries of the Republic of South Africa and back to points within the province of Gauteng.

ORIGIN: From points situated within the Province of Gauteng.

DESCRIPTION: Trips must be between points situated within the Province of Gauteng to points with a common destination within the boundaries of the Republic of South Africa and transporting the same group back to the starting points within the Province of Gauteng.

TIME-TABLE: Pre-arranged trips

SERVICE CONDITIONS IMPOSED BY GAUTENG PROVINCIAL REGULATORY ENTITY :

1. This operating license is subject to all relevant provisions of the National Land Transport Act 05 of 2009, the National Land Transport Regulations of 2009, the Regulations of Gauteng Public Transport Regulatory Entity of 2011, National Road Traffic Act 93 of 1996, Regulations in terms of the National Road Traffic Act, 1996 and all the by-laws relevant to the local authority within the applicant's area of operation.

2. A valid certificate of fitness (COF) must be submitted to the Gauteng Provincial Regulatory Entity on an annual basis, that is, one year from the date of issue.

3. The vehicle that was approved for the operations shall not be altered without the approval of the Gauteng Provincial Regulatory Entity.

4. The distinguishing mark issued with the operating licence must be displayed on the vehicle at all times in the manner prescribed.

5. This service is for the conveyance of groups of passengers on pre-arranged trips including special events with a chauffer driven vehicle.

6. A "special event" means a cultural, marriage, funerals, religious, sporting (supporters or participants), recreational event, or any entertainment, conference, exhibition or show, which is to occur or be held on a specific day or a number of specific consecutive days at a predetermined venue or venues.

7. The vehicle must be marked in the prescribed manner.

8. In the case of a long distance service the holder must keep in the vehicle a complete passenger list as prescribed,

namely, name of passenger, contact person, contact number and address.

9. The authority and conditions contained herein may be reviewed at any time.

NOTE: THESE CONDITIONS MUST BE DISPLAYED WITHIN THE VEHICLE AT ALL TIMES.

1) AOGPGP012152	20 2) THEMBA JOSEPH XHAMELA
5	5412225691080
4) not available	New OL

3) 17478 SARAMAHLABA, EXT 12, KAGISO, 1759

5) 1 x 13 (Seating) Gazette Number: GPGWR290(NMBT APPLICATIONS) (22 Jun 2017)

7.1.) Proposed List of Routes

7.1.1.) Scholar Transport

4) not available

6)

7.1.1.1. Kagiso (Krugersdorp) (Origin), Kagiso Ext (Krugersdorp) (Destination) -GPBRCEDUXHAMELATJ(1205EM1200Y800246459)The conveyance of Education service: National Route code: Board route code:

Destination: To BOIPELO SECONDARY SCHOOL within Mogale City District Municipality.

Origin: : From residential areas in KAGISO in Mogale City District Municipality.

Description: The Education service is specifically for the conveyance of learners, students, pre-school children, and supervisors between places of residence (their) and Education, institutions.

Time Tables: The schedules for this service is as follows:

Departure times:05H00AM AND 07H30AM

Return times:14H00PM AND 16H00PM

DETAILED ROUTE DESCRIPTION

Departing from 2931 Selwane street Kagiso, turn left to Sebenza stop pick up, turn right into Kutlwanong stop pick up, make a U turn, turn left into Otlega ,proceed straight at the robot turn left into Geba street stop pick up, turn right into Utlwanong street stop pick up ,proceed turn left to old Randfontein road turn left into WestGold Primary School.Return the same route in reverse to residential area in and around Kagiso areas in the afternoon, last drop off at homes until at 16h00pm.

Service conditions imposed by the Gauteng Provincial Regulatory Entity:

This operating license is subject to all relevant provisions of the National Land Transport Act 05 of 2009, the National Land Transport Regulations of 2009, the Regulations of Gauteng Public Transport Regulatory Entity of 2011, National Road Traffic Act 93 of 1996, Regulations in terms of the National Road Traffic Act, 1996 and all the by-laws relevant to the local authorities where the operator operates.

2. A valid certificate of fitness (COF) must be submitted to the Board on an annual basis, that is, one year from the date of issue.

The distinguishing mark issued with the operating licence must be displayed on the vehicle at all times in the manner prescribed.

4. The operator is also allowed to transport individuals or groups of passengers (Learners and educators) to and from their educational institution on unscheduled trips that are concerned exclusively with education-related activities.

5. The holder of this operating licence must have in their vehicle, at all times, a completed passenger list reflecting the name, contact person, contact number and address of each passenger.

6. The vehicle that was approved for the operations shall not be altered without the the Gauteng Provincial Regulatory Entity approval.

7. The authority and conditions contained herein may be reviewed at any time.

NOTE: THESE CONDITIONS MUST BE DISPLAYED WITHIN THE VEHICLE AT ALL TIMES.

7.1.2.) Charter service

7.1.2.1. Pretoria (Origin), Pretoria (Destination) - GPBRCCHARTER02(1100HM1100HM00210425)THE CONVEYANCE OF : CHARTER TYPE SERVICES.

NATIONAL ROUTE CODE:

BOARD ROUTE CODE:GPBRCCHARTER02

DESTINATION: To points with a common destination within the boundaries of the Republic of South Africa and back to points within the province of Gauteng.

ORIGIN: From points situated within the Province of Gauteng.

DESCRIPTION: Trips must be between points situated within the Province of Gauteng to points with a common destination within the boundaries of the Republic of South Africa and transporting the same group back to the starting points within the Province of Gauteng.

TIME-TABLE: Pre-arranged trips.

SERVICE CONDITIONS IMPOSED BY GAUTENG PROVINCIAL REGULATORY ENTITY :

1. This operating license is subject to all relevant provisions of the National Land Transport Act 05 of 2009, the National Land Transport Regulations of 2009, the Regulations of Gauteng Public Transport Regulatory Entity of 2011, National Road Traffic Act 93 of 1996, Regulations in terms of the National Road Traffic Act, 1996 and all the by-laws relevant to the local authority within the applicant's area of operation.

2. A valid certificate of fitness (COF) must be submitted to the Gauteng Provincial Regulatory Entity on an annual basis, that is, one year from the date of issue.

3. The vehicle that was approved for the operations shall not be altered without the approval of the Gauteng Provincial Regulatory Entity.

4. The distinguishing mark issued with the operating licence must be displayed on the vehicle at all times in the manner prescribed.

5. This service is for the conveyance of groups of passengers on pre-arranged trips including special events with a chauffer driven vehicle.

6. A "special event" means a cultural, marriage, funerals, religious, sporting (supporters or participants), recreational event, or any entertainment, conference, exhibition or show, which is to occur or be held on a specific day or a number of specific consecutive days at a predetermined venue or venues.

7. The vehicle must be marked in the prescribed manner.

8. In the case of a long distance service the holder must keep in the vehicle a complete passenger list as prescribed, namely, name of passenger, contact person, contact number and address.

9. The authority and conditions contained herein may be reviewed at any time.

NOTE: THESE CONDITIONS MUST BE DISPLAYED WITHIN THE VEHICLE AT ALL TIMES.

1) AOGPGP0121585 2) MOKGADI STEPHINA MOTLEPA 3 6111120372080 3) 195117 AMATHEMBU STREET, KAGISO, RIVER SIDE, 1759

6)

not available New OL

5) 1 x 9 (Seating)

Gazette Number: GPGWR290(NMBT APPLICATIONS) (22 Jun 2017)

7.1.) Proposed List of Routes

7.1.1.) Scholar Transport

7.1.1.1. Kagiso Ext (Krugersdorp) (Origin), Krugersdorp CBD (Krugersdorp) (Destination) -

GPBRCEDUMOTLEPAMS(1200Y81204SN00247124)The conveyance of Education service:

National Route code: Board route code:

Destination: To SILVERFIELDS PRIMARY SCHOOL, BOIPELO SECONDARY within Mogale City District Municipality Origin: From residential areas in KAGISO in Mogale City District Municipality

Description: The Education service is specifically for the conveyance of learners, students, pre-school children, and supervisors between places of residence (their) and Education, institutions.

Time Tables: The schedules for this service is as follows:

Departure times:05H00AM AND 07H30AM

Return times: 14H00PM AND 16H00PM

DETAILED ROUTE DESRIPTION

From 2931 Selwane street Kagiso,turn left to Sebenza stop pick up ,turn right into Kutlwanong stop pick ,make a U-turn into Otlega ,proceed straight at robot turn left into Geba street stop pick up,turn right into Utlwanong street stop pick up,drive turn left to old Randfontein road turn left into WestGold Primary School.Return the same route in reverse to residential area in and around KAGISO areas in the afternoon, last drop off at homes until at 15h30pm. Service conditions imposed by the Gauteng Provincial Regulatory Entity:

This operating license is subject to all relevant provisions of the National Land Transport Act 05 of 2009, the National Land Transport Regulations of 2009, the Regulations of Gauteng Public Transport Regulatory Entity of 2011, National Road Traffic Act 93 of 1996, Regulations in terms of the National Road Traffic Act, 1996 and all the by-laws relevant to the local authorities where the operator operates.

2. A valid certificate of fitness (COF) must be submitted to the Board on an annual basis, that is, one year from the date of issue.

3. The distinguishing mark issued with the operating licence must be displayed on the vehicle at all times in the manner prescribed.

4. The operator is also allowed to transport individuals or groups of passengers (Learners and educators) to and from their educational institution on unscheduled trips that are concerned exclusively with education-related activities.

5. The holder of this operating licence must have in their vehicle, at all times, a completed passenger list reflecting the name, contact person, contact number and address of each passenger.

6. The vehicle that was approved for the operations shall not be altered without the the Gauteng Provincial Regulatory Entity approval.

7. The authority and conditions contained herein may be reviewed at any time.

NOTE: THESE CONDITIONS MUST BE DISPLAYED WITHIN THE VEHICLE AT ALL TIMES.

7.1.2.) Charter service

7.1.2.1. Pretoria (Origin), Pretoria (Destination) - GPBRCCHARTER02(1100HM1100HM00210425)THE CONVEYANCE OF : CHARTER TYPE SERVICES.

NATIONAL ROUTE CODE:

BOARD ROUTE CODE: GPBRCCHARTER02

DESTINATION: To points with a common destination within the boundaries of the Republic of South Africa and back to points within the province of Gauteng.

ORIGIN: From points situated within the Province of Gauteng.

DESCRIPTION: Trips must be between points situated within the Province of Gauteng to points with a common destination within the boundaries of the Republic of South Africa and transporting the same group back to the starting points within the Province of Gauteng.

TIME-TABLE: Pre-arranged trips.

SERVICE CONDITIONS IMPOSED BY GAUTENG PROVINCIAL REGULATORY ENTITY :

1. This operating license is subject to all relevant provisions of the National Land Transport Act 05 of 2009, the National Land Transport Regulations of 2009, the Regulations of Gauteng Public Transport Regulatory Entity of 2011, National Road Traffic Act 93 of 1996, Regulations in terms of the National Road Traffic Act, 1996 and all the by-laws relevant to the local authority within the applicant's area of operation.

2. A valid certificate of fitness (COF) must be submitted to the Gauteng Provincial Regulatory Entity on an annual basis, that is, one year from the date of issue.

3. The vehicle that was approved for the operations shall not be altered without the approval of the Gauteng Provincial Regulatory Entity.

4. The distinguishing mark issued with the operating licence must be displayed on the vehicle at all times in the manner prescribed.

5. This service is for the conveyance of groups of passengers on pre-arranged trips including special events with a chauffer driven vehicle.

6. A "special event" means a cultural, marriage, funerals, religious, sporting (supporters or participants), recreational event, or any entertainment, conference, exhibition or show, which is to occur or be held on a specific day or a number of specific consecutive days at a predetermined venue or venues.

....

7. The vehicle must be marked in the prescribed manner.8. In the case of a long distance service the holder must keep in the vehicle a complete passenger list as prescribed,

namely, name of passenger, contact person, contact number and address.

9. The authority and conditions contained herein may be reviewed at any time. NOTE: THESE CONDITIONS MUST BE DISPLAYED WITHIN THE VEHICLE AT ALL TIMES.

 1) AOG 3	PGP012166	2 2) PULE KOOS FUNA	NI 5004075337086	3) 635 LERUMO S	STREET, KAGISO 1, KAGISO, 17	759
4) not a 6)	vailable	New OL		5) 1 x 14 (Seating) Gazette Number:) GPGWR290(NMBT APPLICAT (22 Jun 2017)	IONS)
71) Dr	oposed List	of Poutoo			()	
	Scholar Trai					
,		•				
	GPBRCED National Re Board route Destination Origin: Frod Description supervisors Time Table Departure 1 Return time DETAILED From 635 L street,Ndar ,Ext9,Chief Return the 16:15pm. Service con This operal Land Trans Road Traffi the local au 2. A valid c of issue. 3. The disti prescribed. 4. The oper educationa 5. The hold name, conf 6. The vehic Entity appr 7. The auth NOTE: TH	e code: I: To F.J.L WELLS SCHOM m residential areas in Kag I: The Education service is s between places of reside s: The schedules for this times:06H00AM AND 07H es: 14H30PM AND 16H30 ROUTE DESCRIPTION .eeuw street at 06h00 to 4 mane street via father Ger Mogale ,Madgar street,riv same route in and back to nditions imposed by the G ing license is subject to a sport Regulations of 2009, c Act 93 of 1996, Regulat thorities where the opera ertificate of fitness (COF) nguishing mark issued with ator is also allowed to trart I institution on unschedule er of this operating licence act person, contact numb cle that was approved for toval. prity and conditions conta ESE CONDITIONS MUST	OSEI10246271)The OL within Rand Wei jiso in Mogale City I is specifically for the ence (their) and Edu service is as follows 100AM PPM 456 Motsepe street, ald to Otlega street verside via Kagiso O o residential area in auteng Provincial R II relevant provision the Regulations of ions in terms of the tor operates. must be submitted th the operating lice ensport individuals or e must have in their er and address of e the operations shall ined herein may be	conveyance of Educ st City District Municipality. conveyance of learn ication, institutions. 486 Kaoketsa street Themba street,Hos Cementry to Bongwe and around Kagiso regulatory Entity: s of the National Lar Gauteng Public Tra National Road Traff to the Board on an a nce must be display groups of passenge cerned exclusively w vehicle, at all times, ach passenger. not be altered without reviewed at any tim	cipality. ners, students, pre-school childre t via Datsile ,to Sinqiobile Humph pital View, Tshotsikama street at l eni(FJL Wells School). area in the afternoon last drop of nd Transport Act 05 of 2009, the l nsport Regulatory Entity of 2011, fic Act, 1996 and all the by-laws r annual basis, that is, one year fro ved on the vehicle at all times in th ers (Learners and educators) to a vith education-related activities. a completed passenger list refle but the the Gauteng Provincial Re-	rey Memezi Ext12 if at home at National elevant to m the date he manner and from their cting the
7.1.2.)	Charter serv	lice				
	CHARTER NATIONAL BOARD RO DESTINAT points withi ORIGIN: FI DESCRIPT destination points withi TIME-TABI SERVICE (1. This ope Land Trans Road Traffi	TYPE SERVICES. ROUTE CODE: DUTE CODE:GPBRCCHA ION: To points with a com n the province of Gauteng rom points situated within TON: Trips must be betwee within the boundaries of t n the Province of Gauteng LE: Pre-arranged trips. CONDITIONS IMPOSED rating license is subject to port Regulations of 2009,	ARTER02 Immon destination wi g. the Province of Gat even points situated wi the Republic of Sour g. BY GAUTENG PRC all relevant provision the Regulations of ions in terms of the	thin the boundaries uteng. within the Province of th Africa and transpo DVINCIAL REGULA ons of the National I Gauteng Public Tra National Road Traff	OHM00210425)THE CONVEYAN of the Republic of South Africa an of Gauteng to points with a commorting the same group back to the TORY ENTITY : Land Transport Act 05 of 2009, the nsport Regulatory Entity of 2011, fic Act, 1996 and all the by-laws r	nd back to on e starting National elevant to
						10

2. A valid certificate of fitness (COF) must be submitted to the Gauteng Provincial Regulatory Entity on an annual basis, that is, one year from the date of issue.

3. The vehicle that was approved for the operations shall not be altered without the approval of the Gauteng Provincial Regulatory Entity.

4. The distinguishing mark issued with the operating licence must be displayed on the vehicle at all times in the manner prescribed.

5. This service is for the conveyance of groups of passengers on pre-arranged trips including special events with a chauffer driven vehicle.

6. A "special event" means a cultural, marriage, funerals, religious, sporting (supporters or participants), recreational event, or any entertainment, conference, exhibition or show, which is to occur or be held on a specific day or a number of specific consecutive days at a predetermined venue or venues.

7. The vehicle must be marked in the prescribed manner.

8. In the case of a long distance service the holder must keep in the vehicle a complete passenger list as prescribed, namely, name of passenger, contact person, contact number and address.

The authority and conditions contained herein may be reviewed at any time.

NOTE: THESE CONDITIONS MUST BE DISPLAYED WITHIN THE VEHICLE AT ALL TIMES.

1)	AOGPGP0121691	2) NGWAKO DAVID TLHOKWE 6008305333087	3) BOX 66, GA MC	DGALE, MAGALIESBURG, 1791
4)	not available	New OL	5) 1 x 13 (Seating)	
6)			Gazette Number:	GPGWR290(NMBT APPLICATIONS) (22 Jun 2017)

7.1.) Proposed List of Routes

7.1.1.) Scholar Transport

7.1.1.1. Magaliesburg (Magaliesberg) (Origin), Magaliesburg (Magaliesberg) (Destination) -

GPBRCEDUTLHOKWE(1205E31205E300248200)The conveyance of Education service:

National Route code:

Board route code:

Destination: Mphe Thuto Primary School.

Origin: 494 Maropeng Crescent Magaliesburg.

Description: The Education service is specifically for the conveyance of learners, students, pre-school children, and supervisors between places of residence (their) and Education, institutions.

Time Tables: The schedules for this service is as follows:

Departure times:07:00

Return times:15:45

Service conditions imposed by the Gauteng Provincial Regulatory Entity:

1. This operating license is subject to all relevant provisions of the National Land Transport Act 05 of 2009, the National Land Transport Regulations of 2009, the Regulations of Gauteng Public Transport Regulatory Entity of 2011, National Road Traffic Act 93 of 1996, Regulations in terms of the National Road Traffic Act, 1996 and all the by-laws relevant to the local authorities where the operator operates.

2.A valid certificate of fitness (COF) must be submitted to the Board on an annual basis, that is, one year from the date of issue.

3. The distinguishing mark issued with the operating licence must be displayed on the vehicle at all times in the manner prescribed.

4. The operator is also allowed to transport individuals or groups of passengers (Learners and educators) to and from their educational institution on unscheduled trips that are concerned exclusively with education-related activities.

5. The holder of this operating licence must have in their vehicle, at all times, a completed passenger list reflecting the name, contact person, contact number and address of each passenger.

6. The vehicle that was approved for the operations shall not be altered without the Gauteng Provincial Regulatory Entity approval.

7. The authority and conditions contained herein may be reviewed at any time.

NOTE: THESE CONDITIONS MUST BE DISPLAYED WITHIN THE VEHICLE AT ALL TIMES.

7.1.2.) Charter service

7.1.2.1. Pretoria (Origin), Pretoria (Destination) - GPBRCCHARTER02(1100HM1100HM00210425)THE CONVEYANCE OF : CHARTER TYPE SERVICES.

NATIONAL ROUTE CODE:

BOARD ROUTE CODE: GPBRCCHARTER02

DESTINATION: To points with a common destination within the boundaries of the Republic of South Africa and back to points within the province of Gauteng.

ORIGIN: From points situated within the Province of Gauteng.

DESCRIPTION. Trips must be between points situated within the Province of Gauteng to points with a common destination within the boundaries of the Republic of South Africa and transporting the same group back to the starting points within the Province of Gauteng.

TIME-TABLE: Pre-arranged trips.

GPGWR290(NMBT APPLICATIONS)

(22 Jun 2017)

SERVICE CONDITIONS IMPOSED BY GAUTENG PROVINCIAL REGULATORY ENTITY :

1. This operating license is subject to all relevant provisions of the National Land Transport Act 05 of 2009, the National Land Transport Regulations of 2009, the Regulations of Gauteng Public Transport Regulatory Entity of 2011, National Road Traffic Act 93 of 1996, Regulations in terms of the National Road Traffic Act, 1996 and all the by-laws relevant to the local authority within the applicant's area of operation.

2. A valid certificate of fitness (COF) must be submitted to the Gauteng Provincial Regulatory Entity on an annual basis, that is, one year from the date of issue.

3. The vehicle that was approved for the operations shall not be altered without the approval of the Gauteng Provincial Regulatory Entity.

4. The distinguishing mark issued with the operating licence must be displayed on the vehicle at all times in the manner prescribed.

5. This service is for the conveyance of groups of passengers on pre-arranged trips including special events with a chauffer driven vehicle.

6. A "special event" means a cultural, marriage, funerals, religious, sporting (supporters or participants), recreational event, or any entertainment, conference, exhibition or show, which is to occur or be held on a specific day or a number of specific consecutive days at a predetermined venue or venues.

Gazette Number:

7 The vehicle must be marked in the prescribed manner.

8. In the case of a long distance service the holder must keep in the vehicle a complete passenger list as prescribed, namely, name of passenger, contact person, contact number and address.

The authority and conditions contained herein may be reviewed at any time.

NOTE: THESE CONDITIONS MUST BE DISPLAYED WITHIN THE VEHICLE AT ALL TIMES.

1) AOGPGP0121782 2) MALETEYANE LYDIA KESIMOLOTSE 3) PO BOX 5211, MOHLAKENG, RANDFONTEIN, 1759
3 57060407800894) not availableNew OL5) 1 x 13 (Seating)

6)

7.1.) Proposed List of Routes

7.1.1.) Scholar Transport

7.1.1.1. Finsbury (Randfontein) (Origin), Randfontein (Randfontein) (Destination) -

GPBRCEDUKESIMOLOTSEML(1205DZ1205EI00248579)The conveyance of Education service: National Route code:

Board route code:

Destination: Education, school institutions to be listed.

Origin: Places of residence to be listed.

Description: The Education service is specifically for the conveyance of learners, students, pre-school children, and supervisors between places of residence (their) and Education, institutions.

Time Tables: The schedules for this service is as follows:

Departure times:

Return times:

Depature from 61 Blouberg Street 05h45 proceed to Hexirivier Street, turn left to Drakensberg proceed to R559 road, turn right to Ralerata Street, turn left to Moiloa Street and U-turn back to Ralerata Street, turn right to Nqonyela Street and turn left to Leeuw Street and proceed to Dingane Street thereafter turn right Mohapi Street back to Nqonyela Street and proceed to Jacob Tshweu Street and proceed to Vilakazi Street thereafter turn left to Moshoeshoe Street and turn right to Matsitse Street and proceed right to Lembede Street and thereafter turn left to Moshoeshoe Street and turn right to Street and turn right to Ralerata Street and turn right to Street and turn right to Ralerata Street and turn left to Sandile Street and left to Nokwe Street and turn right back to Nhlapo Street, turn left to Johny Makua Street and proceed to a Selope Thema Street and thereafter proceed to R559 and turn right to R28 turn left Greenhills, arrived at 06h50 at Randfontein Primary School.

13h30 used the same route to take leaners back home 14H00 parked at in the garage at mentioned address.

Service conditions imposed by the Gauteng Provincial Regulatory Entity:

1. This operating license is subject to all relevant provisions of the National Land Transport Act 05 of 2009, the National Land Transport Regulations of 2009, the Regulations of Gauteng Public Transport Regulatory Entity of 2011, National Road Traffic Act 93 of 1996, Regulations in terms of the National Road Traffic Act, 1996 and all the by-laws relevant to the local authorities where the operator operates.

2.A valid certificate of fitness (COF) must be submitted to the Board on an annual basis, that is, one year from the date of issue.

3. The distinguishing mark issued with the operating licence must be displayed on the vehicle at all times in the manner prescribed.

4. The operator is also allowed to transport individuals or groups of passengers (Learners and educators) to and from their educational institution on unscheduled trips that are concerned exclusively with education-related activities.

5. The holder of this operating licence must have in their vehicle, at all times, a completed passenger list reflecting the name, contact person, contact number and address of each passenger.

6. The vehicle that was approved for the operations shall not be altered without the Gauteng Provincial Regulatory Entity approval.

7. The authority and conditions contained herein may be reviewed at any time. NOTE: THESE CONDITIONS MUST BE DISPLAYED WITHIN THE VEHICLE AT ALL TIMES.

7.1.2.) Charter service

7.1.2.1. Pretoria (Origin), Pretoria (Destination) - GPBRCCHARTER02(1100HM1100HM00210425)THE CONVEYANCE OF : CHARTER TYPE SERVICES.

NATIONAL ROUTE CODE:

BOARD ROUTE CODE: GPBRCCHARTER02

DESTINATION: To points with a common destination within the boundaries of the Republic of South Africa and back to points within the province of Gauteng.

ORIGIN: From points situated within the Province of Gauteng.

DESCRIPTION: Trips must be between points situated within the Province of Gauteng to points with a common destination within the boundaries of the Republic of South Africa and transporting the same group back to the starting points within the Province of Gauteng.

TIME-TABLE: Pre-arranged trips.

SERVICE CONDITIONS IMPOSED BY GAUTENG PROVINCIAL REGULATORY ENTITY :

1. This operating license is subject to all relevant provisions of the National Land Transport Act 05 of 2009, the National Land Transport Regulations of 2009, the Regulations of Gauteng Public Transport Regulatory Entity of 2011, National Road Traffic Act 93 of 1996, Regulations in terms of the National Road Traffic Act, 1996 and all the by-laws relevant to the local authority within the applicant's area of operation.

2. A valid certificate of fitness (COF) must be submitted to the Gauteng Provincial Regulatory Entity on an annual basis, that is, one year from the date of issue.

3. The vehicle that was approved for the operations shall not be altered without the approval of the Gauteng Provincial Regulatory Entity.

4. The distinguishing mark issued with the operating licence must be displayed on the vehicle at all times in the manner prescribed.

5. This service is for the conveyance of groups of passengers on pre-arranged trips including special events with a chauffer driven vehicle.

6. A "special event" means a cultural, marriage, funerals, religious, sporting (supporters or participants), recreational event, or any entertainment, conference, exhibition or show, which is to occur or be held on a specific day or a number of specific consecutive days at a predetermined venue or venues.

7. The vehicle must be marked in the prescribed manner.

8. In the case of a long distance service the holder must keep in the vehicle a complete passenger list as prescribed,

namely, name of passenger, contact person, contact number and address.

9. The authority and conditions contained herein may be reviewed at any time.

NOTE: THESE CONDITIONS MUST BE DISPLAYED WITHIN THE VEHICLE AT ALL TIMES.

1) AOGPGP012179	0 2) MICHAEL MAJAWODWA MBOKANE	3) 01 CANARY ST	REET, HILLSHAVEN, WESTONARIA,
2	6506055817084	1779	
not available	New OL	5) 1 x 15 (Seating))
6)		Gazette Number:	GPGWR290(NMBT APPLICATIONS) (22 Jun 2017)

7.1.) Proposed List of Routes

7.1.1.) Scholar Transport

7.1.1.1. Westonaria (Westonaria) (Origin), Westonaria (Westonaria) (Destination) -

GPBRCEDUMBOKANEMM(1204UZ1204UZ00248110)The conveyance of Education service:

National Route code:

Board route code: Destination: HOERSKOOL WESTONARIA.

Origin: WESTONAREA.

Description: The Education service is specifically for the conveyance of learners, students, pre-school children, and supervisors between places of residence (their) and Education, institutions.

Time Tables: The schedules for this service is as follows:

Departure times:6H00 TO 7H00

Return times:13H45 TO 15H30

Service conditions imposed by the Gauteng Provincial Regulatory Entity:

1. This operating license is subject to all relevant provisions of the National Land Transport Act 05 of 2009, the National Land Transport Regulations of 2009, the Regulations of Gauteng Public Transport Regulatory Entity of 2011, National Road Traffic Act 93 of 1996, Regulations in terms of the National Road Traffic Act, 1996 and all the by-laws relevant to the local authorities where the operator operates.

2. A valid certificate of fitness (COF) must be submitted to the Board on an annual basis, that is, one year from the date of issue.

3. The distinguishing mark issued with the operating licence must be displayed on the vehicle at all times in the manner prescribed.

4. The operator is also allowed to transport individuals or groups of passengers (Learners and educators) to and from their educational institution on unscheduled trips that are concerned exclusively with education-related activities.
5. The holder of this operating licence must have in their vehicle, at all times, a completed passenger list reflecting the name, contact person, contact number and address of each passenger.

6. The vehicle that was approved for the operations shall not be altered without the Gauteng Provincial Regulatory Entity approval.

7. The authority and conditions contained herein may be reviewed at any time.

NOTE: THESE CONDITIONS MUST BE DISPLAYED WITHIN THE VEHICLE AT ALL TIMES.

7.1.2.) Charter service

7.1.2.1. Pretoria (Origin), Pretoria (Destination) - GPBRCCHARTER02(1100HM1100HM00210425)THE CONVEYANCE OF : CHARTER TYPE SERVICES.

NATIONAL ROUTE CODE:

BOARD ROUTE CODE: GPBRCCHARTER02

DESTINATION: To points with a common destination within the boundaries of the Republic of South Africa and back to points within the province of Gauteng.

ORIGIN: From points situated within the Province of Gauteng.

DESCRIPTION: Trips must be between points situated within the Province of Gauteng to points with a common destination within the boundaries of the Republic of South Africa and transporting the same group back to the starting points within the Province of Gauteng.

TIME-TABLE: Pre-arranged trips.

SERVICE CONDITIONS IMPOSED BY GAUTENG PROVINCIAL REGULATORY ENTITY :

1. This operating license is subject to all relevant provisions of the National Land Transport Act 05 of 2009, the National Land Transport Regulations of 2009, the Regulations of Gauteng Public Transport Regulatory Entity of 2011, National Road Traffic Act 93 of 1996, Regulations in terms of the National Road Traffic Act, 1996 and all the by-laws relevant to the local authority within the applicant's area of operation.

2. A valid certificate of fitness (COF) must be submitted to the Gauteng Provincial Regulatory Entity on an annual basis, that is, one year from the date of issue.

3. The vehicle that was approved for the operations shall not be altered without the approval of the Gauteng Provincial Regulatory Entity.

4. The distinguishing mark issued with the operating licence must be displayed on the vehicle at all times in the manner prescribed.

5. This service is for the conveyance of groups of passengers on pre-arranged trips including special events with a chauffer driven vehicle.

6. A "special event" means a cultural, marriage, funerals, religious, sporting (supporters or participants), recreational event, or any entertainment, conference, exhibition or show, which is to occur or be held on a specific day or a number of specific consecutive days at a predetermined venue or venues.

7. The vehicle must be marked in the prescribed manner.

8. In the case of a long distance service the holder must keep in the vehicle a complete passenger list as prescribed, namely, name of passenger, contact person, contact number and address.

9. The authority and conditions contained herein may be reviewed at any time.

NOTE: THESE CONDITIONS MUST BE DISPLAYED WITHIN THE VEHICLE AT ALL TIMES.

1) AOGP 4	GP0121792 2) LINEO CHRISTINA TSHESEJANE 7011250727088	3) 80 JOHNSON S WESTONARIA	STREET, WESTONARIA, , 1779		
4) not av	ailable New OL	5) 1 x 13 (Seating)		
6)		Gazette Number:	GPGWR290(NMBT APPLICATIONS) (22 Jun 2017)		
,	posed List of Routes Scholar Transport				
	 7.1.1.1. Westonaria (Westonaria) (Origin), Westonaria (Westonaria) (Destination) - GPBRCEDUTSHESEJANELC(1204UZ1204UZ00248358)The conveyance of Education service: National Route code: Board route code: Destination: Education, school institutions to be listed. Origin: Places of residence to be listed. Description: The Education service is specifically for the conveyance of learners, students, pro school children, and 				

Description: The Education service is specifically for the conveyance of learners, students, pre-school children, and supervisors between places of residence (their) and Education, institutions.

Time Tables: The schedules for this service is as follows:

Departure times: Return times:

I DEPART FROM HOME NUMBER 80 JOHNSON STREET AT 06H15AM THEN TURN LEFT TO CREAN STREET AT PICK UP A CHILD AT NO 56 AT 06H2, THEN GO UP THE SAME STREET TO NUMBER 106, PICK UP 2 KIDS AT 06H25, GO BACK AND TURN INTO EDWARDS AVENUE PICK UP KID AT FLAT NO 6 AT 06H30, TURN LEFT TO THE NORMAND STREET, PICK UP KIDS AT NO 14 AT 06H35, THEN GO UP AND PICK ANOTHER ONEB AT NO 26 AT

06H38,TURN LEFT AND PASS 2 INTERSECTIONS THEN TURN RIGHT IN BOTHA AVENUE AND PICK UP A KID AT NO 88B AT 06H45,GO BACK AND TURN RIGHT INTO GOLD STREET AND PICK UP TWO KIDS AT NO 17 AT 06H50,TAKE A CURVE AND PICK UP A CHILD AT NO 27 AT 06H55,GO UP THE STREET INTO AN INTERSECTION,JUMP THE INTERSECTION AND PICK UP A KID AT CEDAR MANSION FLATS AT 07H03,TURN LEFT TO CHRISTIAAN BUYERS STREET AND PICK UP A KID AT NO 24 AT 07H07 THEN DRIVE TO GERRIT MARITZ PRIMARY SCHOOL,DROP FEW KIDS AT 07H12,THEN GO TO WESTONARIA PRIMARY SCHOOL AND DROP THE LAST BATCH OF KIDS AT 07H20.AFTER SCHOOL I RETURN THE SAME ROUTE IN REVERSE TO RESIDENTIAL AREA IN WESTONARIA AND DROP THEM OFF AT THEIR RESPECTIVE HOMES UNTIL 15H00 Service conditions imposed by the Gauteng Provincial Regulatory Entity:

1. This operating license is subject to all relevant provisions of the National Land Transport Act 05 of 2009, the National Land Transport Regulations of 2009, the Regulations of Gauteng Public Transport Regulatory Entity of 2011, National Road Traffic Act 93 of 1996, Regulations in terms of the National Road Traffic Act, 1996 and all the by-laws relevant to the local authorities where the operator operates.

2.A valid certificate of fitness (COF) must be submitted to the Board on an annual basis, that is, one year from the date of issue.

3. The distinguishing mark issued with the operating licence must be displayed on the vehicle at all times in the manner prescribed.

4. The operator is also allowed to transport individuals or groups of passengers (Learners and educators) to and from their educational institution on unscheduled trips that are concerned exclusively with education-related activities.

5. The holder of this operating licence must have in their vehicle, at all times, a completed passenger list reflecting the name, contact person, contact number and address of each passenger.

6. The vehicle that was approved for the operations shall not be altered without the Gauteng Provincial Regulatory Entity approval.

7. The authority and conditions contained herein may be reviewed at any time.

NOTE: THESE CONDITIONS MUST BE DISPLAYED WITHIN THE VEHICLE AT ALL TIMES.

7.1.2.) Charter service

7.1.2.1. Pretoria (Origin), Pretoria (Destination) - GPBRCCHARTER02(1100HM1100HM00210425)THE CONVEYANCE OF : CHARTER TYPE SERVICES.

NATIONAL ROUTE CODE:

BOARD ROUTE CODE: GPBRCCHARTER02

DESTINATION: To points with a common destination within the boundaries of the Republic of South Africa and back to points within the province of Gauteng.

ORIGIN: From points situated within the Province of Gauteng.

DESCRIPTION: Trips must be between points situated within the Province of Gauteng to points with a common destination within the boundaries of the Republic of South Africa and transporting the same group back to the starting points within the Province of Gauteng.

TIME-TABLE: Pre-arranged trips.

SERVICE CONDITIONS IMPOSED BY GAUTENG PROVINCIAL REGULATORY ENTITY :

1. This operating license is subject to all relevant provisions of the National Land Transport Act 05 of 2009, the National Land Transport Regulations of 2009, the Regulations of Gauteng Public Transport Regulatory Entity of 2011, National Road Traffic Act 93 of 1996, Regulations in terms of the National Road Traffic Act, 1996 and all the by-laws relevant to the local authority within the applicant's area of operation.

2. A valid certificate of fitness (COF) must be submitted to the Gauteng Provincial Regulatory Entity on an annual basis, that is, one year from the date of issue.

3. The vehicle that was approved for the operations shall not be altered without the approval of the Gauteng Provincial Regulatory Entity.

4. The distinguishing mark issued with the operating licence must be displayed on the vehicle at all times in the manner prescribed.

5. This service is for the conveyance of groups of passengers on pre-arranged trips including special events with a chauffer driven vehicle.

6. A "special event" means a cultural, marriage, funerals, religious, sporting (supporters or participants), recreational event, or any entertainment, conference, exhibition or show, which is to occur or be held on a specific day or a number of specific consecutive days at a predetermined venue or venues.

7. The vehicle must be marked in the prescribed manner.

8. In the case of a long distance service the holder must keep in the vehicle a complete passenger list as prescribed, namely, name of passenger, contact person, contact number and address.

9. The authority and conditions contained herein may be reviewed at any time.

NOTE: THESE CONDITIONS MUST BE DISPLAYED WITHIN THE VEHICLE AT ALL TIMES.

1) AOGPGP0121832 2) CHARLANE EMILY FORTUIN 1 7003130192088

4) not available New OL

6)

3) PO BOX 5211, MOHLAKENG, RANDFONTEIN, 1759

5) 1 x 14 (Seating) Gazette Number: GPGWR290(NMBT APPLICATIONS) (22 Jun 2017)

7.1.) Proposed List of Routes

7.1.1.) Scholar Transport

7.1.1.1. Toekomsrus (Randfontein) (Origin), Azaadville (Krugersdorp) (Destination) -

GPBRCEDUFORTUINCE(1205E91205EL10249791)The conveyance of Education service: National Route code:

Board route code:

Destination: To LAERSKOOL WESTGOLD PRIMARY, AHMED TIMOL PRIMARY SCHOOL within RAND WEST CITY Municipality and Mogale City.

Origin: From residential areas in (TOEKOMSRUS)RANDFONTEIN in RAND WEST CITY Municipality.

Description: The Education service is specifically for the conveyance of learners, students, pre-school children, and supervisors between places of residence (their) and Education, institutions.

Time Tables: The schedules for this service is as follows:

Departure times:06h00am and 07h30am

Return times:14h00pm and 15h

DETAILED ROUTE DESCRIPTION

Departure from 21 Pear street Toekomsrus location at 06:00am, proceed to Jukseirivier street, turn left to Strawberry street, proceed to Visriver street, turn right to Diamond street, proceed straight then turn to second left into Ruby street.Proceed straight then turn right back to Diamond street, pass second stop then turn left to Rose street, proceed turn right to Madeliefie street, turn left to Leeubekkie street ,return back to main street proceed straight to West Gold R28 and turn right to Kagiso road ,turn left at the second stop to Azaadville,arrival time 07:30am at Ahmed Timol Secondary School.Return the same route in reverse to residential area in and around Toekomsrus areas in the afternoon, last drop off at homes until at 15h30pm.

Service conditions imposed by the Gauteng Provincial Regulatory Entity:

This operating license is subject to all relevant provisions of the National Land Transport Act 05 of 2009, the National Land Transport Regulations of 2009, the Regulations of Gauteng Public Transport Regulatory Entity of 2011, National Road Traffic Act 93 of 1996, Regulations in terms of the National Road Traffic Act, 1996 and all the by-laws relevant to the local authorities where the operator operates.

2. A valid certificate of fitness (COF) must be submitted to the Board on an annual basis, that is, one year from the date of issue.

3. The distinguishing mark issued with the operating licence must be displayed on the vehicle at all times in the manner prescribed.

4. The operator is also allowed to transport individuals or groups of passengers (Learners and educators) to and from their educational institution on unscheduled trips that are concerned exclusively with education-related activities.

5. The holder of this operating licence must have in their vehicle, at all times, a completed passenger list reflecting the name, contact person, contact number and address of each passenger.

6. The vehicle that was approved for the operations shall not be altered without the the Gauteng Provincial Regulatory Entity approval.

7. The authority and conditions contained herein may be reviewed at any time.

NOTE: THESE CONDITIONS MUST BE DISPLAYED WITHIN THE VEHICLE AT ALL TIMES.

7.1.2.) Charter service

7.1.2.1. Pretoria (Origin), Pretoria (Destination) - GPBRCCHARTER02(1100HM1100HM00210425)THE CONVEYANCE OF : CHARTER TYPE SERVICES.

NATIONAL ROUTE CODE:

BOARD ROUTE CODE: GPBRCCHARTER02

DESTINATION: To points with a common destination within the boundaries of the Republic of South Africa and back to points within the province of Gauteng.

ORIGIN: From points situated within the Province of Gauteng.

DESCRIPTION: Trips must be between points situated within the Province of Gauteng to points with a common destination within the boundaries of the Republic of South Africa and transporting the same group back to the starting points within the Province of Gauteng.

TIME-TABLE: Pre-arranged trips.

SERVICE CONDITIONS IMPOSED BY GAUTENG PROVINCIAL REGULATORY ENTITY :

1. This operating license is subject to all relevant provisions of the National Land Transport Act 05 of 2009, the National Land Transport Regulations of 2009, the Regulations of Gauteng Public Transport Regulatory Entity of 2011, National Road Traffic Act 93 of 1996, Regulations in terms of the National Road Traffic Act, 1996 and all the by-laws relevant to the local authority within the applicant's area of operation.

2. A valid certificate of fitness (COF) must be submitted to the Gauteng Provincial Regulatory Entity on an annual basis, that is, one year from the date of issue.

3. The vehicle that was approved for the operations shall not be altered without the approval of the Gauteng Provincial Regulatory Entity.

4. The distinguishing mark issued with the operating licence must be displayed on the vehicle at all times in the manner prescribed.

5. This service is for the conveyance of groups of passengers on pre-arranged trips including special events with a chauffer driven vehicle.

6. A "special event" means a cultural, marriage, funerals, religious, sporting (supporters or participants), recreational event, or any entertainment, conference, exhibition or show, which is to occur or be held on a specific day or a number of specific consecutive days at a predetermined venue or venues.

7. The vehicle must be marked in the prescribed manner.

8. In the case of a long distance service the holder must keep in the vehicle a complete passenger list as prescribed, namely, name of passenger, contact person, contact number and address. 9. The authority and conditions contained herein may be reviewed at any time. NOTE: THESE CONDITIONS MUST BE DISPLAYED WITHIN THE VEHICLE AT ALL TIMES. 1) AOGPGP0121833 2) MOGODIRI JOSEPH KESIMOLOTSE 3) PO BOX 5211, MOHLAKENG, RANDFONTEIN, 1759 5410255569085 8 4) not available New OL 5) 1 x 15 (Seating) Gazette Number: GPGWR290(NMBT APPLICATIONS) 6) (22 Jun 2017) 7.1.) Proposed List of Routes 7.1.1.) Scholar Transport 7.1.1.1. Finsbury (Randfontein) (Origin), Randfontein (Randfontein) (Destination) -GPBRCEDUKESIMOLOTSEMJ(1205DZ1205EI00250075)The conveyance of Education service: National Route code: Board route code: Destination: RANDFONTEIN PRIMARY SCHOOL & ANNATJIE ACADEMY PRE-SCHOOL. Origin: 61 BLOUBERG STEET IN FINSBURY RANDFONTEIN MUNICIPALITY. Description: The Education service is specifically for the conveyance of learners, students, pre-school children, and supervisors between places of residence (their) and Education, institutions. Time Tables: The schedules for this service is as follows: Departure times:05H45-07H45 Return times:13H30-16H30 DETAILED ROUTE DESCRIPTION: Finsbury to Randfontein Primary Departure from 61 Blouberg Street 05h45 proceed to Hexiriver Street turn right to Majuba Street, first pick up turn right Maluti turn left Zuurberg Street, turn right to Blouberg turn right to Drakensuberg turn to right to Ouderberg, turn right to left Waterberg turn left to Magalies u turn to Waterberg turn right to Zoutpan turn right to Drankensberg turn left to Sneeuberg, u turn to Amatola proceed to Greenhills arrived at 06h15 at Randfontein Primary School and drop off. Mohlakeng to Annatjie Pre-School Depature from 61 Blouberg Street Finsbury (Randfontein) at 05h45 proceed to Hexirivier Street , turn left to Drakensberg proceed to R559 road, turn right to Ralerata Street (Mohlakeng), turn left to Moiloa Street and U-turn back to Ralerata Street, turn right to Ngonyela Street and turn left to Leeuw Street and proceed to Dingane Street thereafter turn right to Mohapi Street back to Nqonyela Street and proceed to Jacob Tshweu Street and proceed to Vilakazi Street then turn left to Moshoeshoe Street and turn right to Matsitse Street and proceed to Lembede Street and turn thereafter left to Madupe Street and turn left to Nhlapo Street and turn right to Ralerata Street and turn left to Sandile Street and left to Nokwe Street and turn right back to Nhlapo Street, turn left to Johny Makua Street and proceed to a Selope Thema Street and thereafter proceed to R559, and turn right to R28 (Main reef road) then turn left Greenhills, arrived at 06h50 at Randfontein Primary School. Parked at Randfontein Primary School during the day. Pick up time is 13h30 at Randfontein Primary School, used the same route to take leaners back to Mohlakeng location, at 16H30 parked in the garage at 61 Blouberg Street Finsbury. Service conditions imposed by the Gauteng Provincial Regulatory Entity: 1. This operating license is subject to all relevant provisions of the National Land Transport Act 05 of 2009, the National Land Transport Regulations of 2009, the Regulations of Gauteng Public Transport Regulatory Entity of 2011, National Road Traffic Act 93 of 1996, Regulations in terms of the National Road Traffic Act, 1996 and all the by-laws relevant to the local authorities where the operator operates. 2. A valid certificate of fitness (COF) must be submitted to the Board on an annual basis, that is, one year from the date of issue. 3. The distinguishing mark issued with the operating licence must be displayed on the vehicle at all times in the manner prescribed. 4. The operator is also allowed to transport individuals or groups of passengers (Learners and educators) to and from their educational institution on unscheduled trips that are concerned exclusively with education-related activities. 5. The holder of this operating licence must have in their vehicle, at all times, a completed passenger list reflecting the name, contact person, contact number and address of each passenger. 6. The vehicle that was approved for the operations shall not be altered without the the Gauteng Provincial Regulatory Entity approval. 7. The authority and conditions contained herein may be reviewed at any time. NOTE: THESE CONDITIONS MUST BE DISPLAYED WITHIN THE VEHICLE AT ALL TIMES. 7.1.2.) Charter service 7.1.2.1. Pretoria (Origin), Pretoria (Destination) - GPBRCCHARTER02(1100HM1100HM00210425)THE CONVEYANCE OF :

BOARD ROUTE CODE:GPBRCCHARTER02

DESTINATION: To points with a common destination within the boundaries of the Republic of South Africa and back to points within the province of Gauteng.

ORIGIN: From points situated within the Province of Gauteng.

DESCRIPTION: Trips must be between points situated within the Province of Gauteng to points with a common destination within the boundaries of the Republic of South Africa and transporting the same group back to the starting points within the Province of Gauteng.

TIME-TABLE: Pre-arranged trips.

SERVICE CONDITIONS IMPOSED BY GAUTENG PROVINCIAL REGULATORY ENTITY :

1. This operating license is subject to all relevant provisions of the National Land Transport Act 05 of 2009, the National Land Transport Regulations of 2009, the Regulations of Gauteng Public Transport Regulatory Entity of 2011, National Road Traffic Act 93 of 1996, Regulations in terms of the National Road Traffic Act, 1996 and all the by-laws relevant to the local authority within the applicant's area of operation.

2. A valid certificate of fitness (COF) must be submitted to the Gauteng Provincial Regulatory Entity on an annual basis, that is, one year from the date of issue.

3. The vehicle that was approved for the operations shall not be altered without the approval of the Gauteng Provincial Regulatory Entity.

4. The distinguishing mark issued with the operating licence must be displayed on the vehicle at all times in the manner prescribed.

5. This service is for the conveyance of groups of passengers on pre-arranged trips including special events with a chauffer driven vehicle.

6. A "special event" means a cultural, marriage, funerals, religious, sporting (supporters or participants), recreational event, or any entertainment, conference, exhibition or show, which is to occur or be held on a specific day or a number of specific consecutive days at a predetermined venue or venues.

7. The vehicle must be marked in the prescribed manner.

8. In the case of a long distance service the holder must keep in the vehicle a complete passenger list as prescribed, namely, name of passenger, contact person, contact number and address.

9. The authority and conditions contained herein may be reviewed at any time.

NOTE: THESÉ CONDITIONS MUST BE DISPLAYED WITHIN THE VEHICLE AT ALL TIMES.

1) AOGPGP0121896 2) EI SELEBALO 7307236021087 6		3) GERMISTON, GERMISTON, GERMISTON, 1400
4) not available 6)	New OL	5) 1 x 13 (Seating) Gazette Number: GPGWR290(NMBT APPLICATIONS) (22 Jun 2017)

7.1.) Proposed List of Routes

7.1.1.) Scholar Transport

7.1.1.1. Mohlakeng (Randfontein) (Origin), Krugersdorp (Krugersdorp) (Destination) -

GPBRCEDUSELEBANO(12056U1204SR10250549)The conveyance of Education service: National Route code:

Board route code:

Destination: ST URSULA'S SCHOOL.

Origin: 1337 PHATUDI STREET IN MOHLAKENG(RANDFONTEIN MUNICIPALITY).

Description: The Education service is specifically for the conveyance of learners, students, pre-school children, and supervisors between places of residence (their) and Education, institutions.

Time Tables: The schedules for this service is as follows:

Departure times:05H00-07H15

Return times:13H00-16H00

DETAILED ROUTE DESCRIPTION:

STARTING POINT; PHATUDI STREET TO RALERATA(MOHLAKENG) TO COMMOTANT STREET - BITCHWOOD ROAD, DUPITA STREET, RAVEN ROAD IN (GREENHILLS) VIA DRANKENSBURG ROAD TO ROCK RICH STREET AND LARK STREET AND PROCEED TO FINSBURY MAIN ROAD TO R28 GOING TO KRUGERSDOP ST URSULA SCHOOL (DROP OFF) COMING BACK USING THE SAME ROUTE.

Service conditions imposed by the Gauteng Provincial Regulatory Entity:

1. This operating license is subject to all relevant provisions of the National Land Transport Act 05 of 2009, the National Land Transport Regulations of 2009, the Regulations of Gauteng Public Transport Regulatory Entity of 2011, National Road Traffic Act 93 of 1996, Regulations in terms of the National Road Traffic Act, 1996 and all the by-laws relevant to the local authorities where the operator operates.

2. A valid certificate of fitness (COF) must be submitted to the Board on an annual basis, that is, one year from the date of issue.

3. The distinguishing mark issued with the operating licence must be displayed on the vehicle at all times in the manner prescribed.

4. The operator is also allowed to transport individuals or groups of passengers (Learners and educators) to and from their educational institution on unscheduled trips that are concerned exclusively with education-related activities.
5. The holder of this operating licence must have in their vehicle, at all times, a completed passenger list reflecting the name, contact person, contact number and address of each passenger.

6. The vehicle that was approved for the operations shall not be altered without the the Gauteng Provincial Regulatory Entity approval.

7. The authority and conditions contained herein may be reviewed at any time.

NOTE: THESE CONDITIONS MUST BE DISPLAYED WITHIN THE VEHICLE AT ALL TIMES.

7.1.2.) Charter service

7.1.2.1. Pretoria (Origin), Pretoria (Destination) - GPBRCCHARTER02(1100HM1100HM00210425)THE CONVEYANCE OF : CHARTER TYPE SERVICES.

NATIONAL ROUTE CODE:

BOARD ROUTE CODE:GPBRCCHARTER02

DESTINATION: To points with a common destination within the boundaries of the Republic of South Africa and back to points within the province of Gauteng.

ORIGIN: From points situated within the Province of Gauteng.

DESCRIPTION: Trips must be between points situated within the Province of Gauteng to points with a common destination within the boundaries of the Republic of South Africa and transporting the same group back to the starting points within the Province of Gauteng.

TIME-TABLE: Pre-arranged trips.

SERVICE CONDITIONS IMPOSED BY GAUTENG PROVINCIAL REGULATORY ENTITY :

1. This operating license is subject to all relevant provisions of the National Land Transport Act 05 of 2009, the National Land Transport Regulations of 2009, the Regulations of Gauteng Public Transport Regulatory Entity of 2011, National Road Traffic Act 93 of 1996, Regulations in terms of the National Road Traffic Act, 1996 and all the by-laws relevant to the local authority within the applicant's area of operation.

2. A valid certificate of fitness (COF) must be submitted to the Gauteng Provincial Regulatory Entity on an annual basis, that is, one year from the date of issue.

3. The vehicle that was approved for the operations shall not be altered without the approval of the Gauteng Provincial Regulatory Entity.

4. The distinguishing mark issued with the operating licence must be displayed on the vehicle at all times in the manner prescribed.

5. This service is for the conveyance of groups of passengers on pre-arranged trips including special events with a chauffer driven vehicle.

6. A "special event" means a cultural, marriage, funerals, religious, sporting (supporters or participants), recreational event, or any entertainment, conference, exhibition or show, which is to occur or be held on a specific day or a number of specific consecutive days at a predetermined venue or venues.

7. The vehicle must be marked in the prescribed manner.

8. In the case of a long distance service the holder must keep in the vehicle a complete passenger list as prescribed,

namely, name of passenger, contact person, contact number and address.

9. The authority and conditions contained herein may be reviewed at any time.

NOTE: THESE CONDITIONS MUST BE DISPLAYED WITHIN THE VEHICLE AT ALL TIMES.

 AOGPGP0121024 2) NTETHO ALFRED MAHANGU 6 6703255413083 4) not available New OL 6) 	 3) 1203 COCKATOO STREET, KAGISO 2, KRUGERSDORP, 1739 5) 1 x 13 (Seating) Gazette Number: GPGWR290(NMBT APPLICATIONS) (22 Jun 2017)
7.1.) Proposed List of Routes7.1.1.) Charter service	
 points within the province of Gauteng. ORIGIN: From points situated within the Province of Ga DESCRIPTION: Trips must be between points situated destination within the boundaries of the Republic of So points within the Province of Gauteng. TIME-TABLE: Pre-arranged trips. SERVICE CONDITIONS IMPOSED BY GAUTENG PF 1. This operating license is subject to all relevant provis Land Transport Regulations of 2009, the Regulations of Road Traffic Act 93 of 1996, Regulations in terms of th the local authority within the applicant's area of operati 2. A valid certificate of fitness (COF) must be submitte that is, one year from the date of issue. 3. The vehicle that was approved for the operating licenses regulatory Entity. 4. The distinguishing mark issued with the operating license is for the conveyance of groups of pass chauffer driven vehicle. 6. A "special event" means a cultural, marriage, funerative event, or any entertainment, conference, exhibition or specific consecutive days at a predetermined venue or 7. The vehicle must be marked in the prescribed manning that the prescribed manning the specific consecutive days at a predetermined venue or 7. The vehicle must be marked in the prescribed manning the specific consecutive days at a predetermined venue or 4. 	within the boundaries of the Republic of South Africa and back to auteng. d within the Province of Gauteng to points with a common pouth Africa and transporting the same group back to the starting ROVINCIAL REGULATORY ENTITY : sions of the National Land Transport Act 05 of 2009, the National of Gauteng Public Transport Regulatory Entity of 2011, National le National Road Traffic Act, 1996 and all the by-laws relevant to ion. ed to the Gauteng Provincial Regulatory Entity on an annual basis, hall not be altered without the approval of the Gauteng Provincial cence must be displayed on the vehicle at all times in the manner sengers on pre-arranged trips including special events with a als, religious, sporting (supporters or participants), recreational show, which is to occur or be held on a specific day or a number of venues. ler. st keep in the vehicle a complete passenger list as prescribed, umber and address. be reviewed at any time.
1) AOGPGP0121214 2) MJ NDLOVU 5404215288084 2	3) 3134 SANGU STREET, KAGISO, KAGISO, 1754

4) not available New OL 6)

5) 1 x 15 (Seating) Gazette Number:

GPGWR290(NMBT APPLICATIONS) (22 Jun 2017)

7.1.) Proposed List of Routes

7.1.1.) Charter service

7.1.1.1. Pretoria (Origin), Pretoria (Destination) - GPBRCCHARTER02(1100HM1100HM00210425)THE CONVEYANCE OF : CHARTER TYPE SERVICES.

NATIONAL ROUTE CODE: BOARD ROUTE CODE: GPBRCCHARTER02

DESTINATION: To points with a common destination within the boundaries of the Republic of South Africa and back to points within the province of Gauteng.

ORIGIN: From points situated within the Province of Gauteng.

DESCRIPTION: Trips must be between points situated within the Province of Gauteng to points with a common destination within the boundaries of the Republic of South Africa and transporting the same group back to the starting points within the Province of Gauteng.

TIME-TABLE: Pre-arranged trips.

SERVICE CONDITIONS IMPOSED BY GAUTENG PROVINCIAL REGULATORY ENTITY :

1. This operating license is subject to all relevant provisions of the National Land Transport Act 05 of 2009, the National Land Transport Regulations of 2009, the Regulations of Gauteng Public Transport Regulatory Entity of 2011, National Road Traffic Act 93 of 1996, Regulations in terms of the National Road Traffic Act, 1996 and all the by-laws relevant to the local authority within the applicant's area of operation.

2. A valid certificate of fitness (COF) must be submitted to the Gauteng Provincial Regulatory Entity on an annual basis, that is, one year from the date of issue.

3. The vehicle that was approved for the operations shall not be altered without the approval of the Gauteng Provincial Regulatory Entity.

4. The distinguishing mark issued with the operating licence must be displayed on the vehicle at all times in the manner prescribed.

5. This service is for the conveyance of groups of passengers on pre-arranged trips including special events with a chauffer driven vehicle.

6. A "special event" means a cultural, marriage, funerals, religious, sporting (supporters or participants), recreational event, or any entertainment, conference, exhibition or show, which is to occur or be held on a specific day or a number of specific consecutive days at a predetermined venue or venues.

7. The vehicle must be marked in the prescribed manner.

8. In the case of a long distance service the holder must keep in the vehicle a complete passenger list as prescribed, namely, name of passenger, contact person, contact number and address.

9. The authority and conditions contained herein may be reviewed at any time.

NOTE: THESE CONDITIONS MUST BE DISPLAYED WITHIN THE VEHICLE AT ALL TIMES.

 1) AOGPGP0121437 7	2) DIMAKATSO DINA TOOANE 7010100625088	3) 470 SEKHELE \$ 1868	STREET, MOLETSANE, SOWETO,
 4) not available 6) 	New OL	5) 1 x 15 (Seating) Gazette Number:	GPGWR290(NMBT APPLICATIONS) (22 Jun 2017)
7.1.) Proposed List c 7.1.1.) Charter servi			
CHARTER NATIONAL BOARD RO DESTINATI points withir ORIGIN: Fro DESCRIPTI destination of points withir TIME-TABL SERVICE C 1. This oper Land Transp Road Traffic the local aut 2. A valid c that is, one y 3. The vehic Regulatory I 4. The distin prescribed. 5. This servi chauffer driv 6. A "specia event, or an specific con 7. The vehic 8. In the cass namely, nam 9. The authon NOTE: THE	year from the date of issue. cle that was approved for the operations sha Entity. iguishing mark issued with the operating lice ice is for the conveyance of groups of passe yen vehicle. I event'' means a cultural, marriage, funerals	ithin the boundaries of within the Province of th Africa and transpo- DVINCIAL REGULAT ions of the National L Gauteng Public Tran National Road Traffin. I to the Gauteng Prov all not be altered with ence must be display engers on pre-arrange s, religious, sporting how, which is to occu- venues. r. t keep in the vehicle a mber and address. e reviewed at any tim WITHIN THE VEHICI	of the Republic of South Africa and back to f Gauteng to points with a common borting the same group back to the starting FORY ENTITY : and Transport Act 05 of 2009, the National hsport Regulatory Entity of 2011, National ic Act, 1996 and all the by-laws relevant to vincial Regulatory Entity on an annual basis, nout the approval of the Gauteng Provincial ed on the vehicle at all times in the manner ed trips including special events with a (supporters or participants), recreational ir or be held on a specific day or a number of a complete passenger list as prescribed, ne.
3	,	,	
 4) not available 6) 	New OL	5) 1 x 22 (Seating) Gazette Number:	GPGWR290(NMBT APPLICATIONS) (22 Jun 2017)
7.1.) Proposed List c 7.1.1.) Charter servi			
7.1.1.1. Pretoria (Or	igin), Pretoria (Destination) - GPBRCCHAR	TER02(1100HM1100	HM00210425)THE CONVEYANCE OF :

CHARTER TYPE SERVICES.

NATIONAL ROUTE CODE:

BOARD ROUTE CODE:GPBRCCHARTER02

DESTINATION: To points with a common destination within the boundaries of the Republic of South Africa and back to points within the province of Gauteng.

ORIGIN: From points situated within the Province of Gauteng.

DESCRIPTION: Trips must be between points situated within the Province of Gauteng to points with a common destination within the boundaries of the Republic of South Africa and transporting the same group back to the starting points within the Province of Gauteng.

TIME-TABLE: Pre-arranged trips.

SERVICE CONDITIONS IMPOSED BY GAUTENG PROVINCIAL REGULATORY ENTITY :

1. This operating license is subject to all relevant provisions of the National Land Transport Act 05 of 2009, the National Land Transport Regulations of 2009, the Regulations of Gauteng Public Transport Regulatory Entity of 2011, National Road Traffic Act 93 of 1996, Regulations in terms of the National Road Traffic Act, 1996 and all the by-laws relevant to the local authority within the applicant's area of operation.

2. A valid certificate of fitness (COF) must be submitted to the Gauteng Provincial Regulatory Entity on an annual basis, that is, one year from the date of issue.

3. The vehicle that was approved for the operations shall not be altered without the approval of the Gauteng Provincial Regulatory Entity.

4. The distinguishing mark issued with the operating licence must be displayed on the vehicle at all times in the manner prescribed.

5. This service is for the conveyance of groups of passengers on pre-arranged trips including special events with a chauffer driven vehicle.

6. A "special event" means a cultural, marriage, funerals, religious, sporting (supporters or participants), recreational event, or any entertainment, conference, exhibition or show, which is to occur or be held on a specific day or a number of specific consecutive days at a predetermined venue or venues.

7. The vehicle must be marked in the prescribed manner.

8. In the case of a long distance service the holder must keep in the vehicle a complete passenger list as prescribed, namely, name of passenger, contact person, contact number and address.

9. The authority and conditions contained herein may be reviewed at any time.

NOTE: THESE CONDITIONS MUST BE DISPLAYED WITHIN THE VEHICLE AT ALL TIMES.

1) AOGPGP0121703 2) OV SEKGAOLELA 8101095808083 2		3) 454 FREDERICK STREET, PRETORIA WEST, PRETORIA, 0001	
not available	New OL	5) 1 x 15 (Seating))
6)		Gazette Number:	GPGWR290(NMBT APPLICATIONS)
			(22 Jun 2017)

7.1.) Proposed List of Routes

7.1.1.) Charter service

7.1.1.1. Pretoria (Origin), Pretoria (Destination) - GPBRCCHARTER02(1100HM1100HM00210425)THE CONVEYANCE OF : CHARTER TYPE SERVICES.

NATIONAL ROUTE CODE: BOARD ROUTE CODE:GPBRCCHARTER02

DECTINATION: To pointe with a common destination within th

DESTINATION: To points with a common destination within the boundaries of the Republic of South Africa and back to points within the province of Gauteng.

ORIGIN: From points situated within the Province of Gauteng.

DESCRIPTION: Trips must be between points situated within the Province of Gauteng to points with a common destination within the boundaries of the Republic of South Africa and transporting the same group back to the starting points within the Province of Gauteng.

TIME-TABLE: Pre-arranged trips.

SERVICE CONDITIONS IMPOSED BY GAUTENG PROVINCIAL REGULATORY ENTITY :

1. This operating license is subject to all relevant provisions of the National Land Transport Act 05 of 2009, the National Land Transport Regulations of 2009, the Regulations of Gauteng Public Transport Regulatory Entity of 2011, National Road Traffic Act 93 of 1996, Regulations in terms of the National Road Traffic Act, 1996 and all the by-laws relevant to the local authority within the applicant's area of operation.

2. A valid certificate of fitness (COF) must be submitted to the Gauteng Provincial Regulatory Entity on an annual basis, that is, one year from the date of issue.

3. The vehicle that was approved for the operations shall not be altered without the approval of the Gauteng Provincial Regulatory Entity.

4. The distinguishing mark issued with the operating licence must be displayed on the vehicle at all times in the manner prescribed.

5. This service is for the conveyance of groups of passengers on pre-arranged trips including special events with a chauffer driven vehicle.

6. A "special event" means a cultural, marriage, funerals, religious, sporting (supporters or participants), recreational event, or any entertainment, conference, exhibition or show, which is to occur or be held on a specific day or a number of specific consecutive days at a predetermined venue or venues.

- 7. The vehicle must be marked in the prescribed manner.8. In the case of a long distance service the holder must keep in the vehicle a complete passenger list as prescribed,
- namely, name of passenger, contact person, contact number and address.

9. The authority and conditions contained herein may be reviewed at any time. NOTE: THESE CONDITIONS MUST BE DISPLAYED WITHIN THE VEHICLE AT ALL TIMES.

1) AOGPGP01217 4	03 2) VUSI NKOSINATHI DUBE 7803096052089	3) PO BOX 12200	, VORNA VALLEY, MIDRAND, 1686
4) not available	New OL	5) 1 x 13 (Seating))
6)		Gazette Number:	GPGWR290(NMBT APPLICATIONS) (22 Jun 2017)
7.1.) Proposed List	of Routes		· · · · ·
7.1.1.) Charter ser	vice		
	Drigin), Pretoria (Destination) - GPBRCC R TYPE SERVICES.	CHARTER02(1100HM1100	0HM00210425)THE CONVEYANCE OF :
NATIONA	L ROUTE CODE:		
	OUTE CODE:GPBRCCHARTER02		
points with	in the province of Gauteng.		of the Republic of South Africa and back to
	From points situated within the Province		of Courtons to points with a common
destination	TION: Trips must be between points situ n within the boundaries of the Republic on nin the Province of Gauteng.		orting the same group back to the starting
	LE: Pre-arranged trips.		
	CONDITIONS IMPOSED BY GAUTEN		
Land Tran	sport Regulations of 2009, the Regulation	ons of Gauteng Public Tra	Land Transport Act 05 of 2009, the National nsport Regulatory Entity of 2011, National fic Act, 1996 and all the by-laws relevant to
the local a	uthority within the applicant's area of op	peration.	vincial Regulatory Entity on an annual basis,
that is, one	e year from the date of issue.	Ū	nout the approval of the Gauteng Provincial
Regulator	y Entity.		ved on the vehicle at all times in the manner
prescribed	l		
	vice is for the conveyance of groups of riven vehicle.	passengers on pre-arrang	led trips including special events with a
event, or a specific co	any entertainment, conference, exhibitio posecutive days at a predetermined ven	n or show, which is to occu ue or venues.	(supporters or participants), recreational ur or be held on a specific day or a number o
	nicle must be marked in the prescribed r		a complete passenger list as prescribed,
	ame of passenger, contact person, cont		a complete passenger list as prescribed,
	hority and conditions contained herein r		ne.
NOTE: TH	HESE CONDITIONS MUST BE DISPLA	YED WITHIN THE VEHIC	LE AT ALL TIMES.
5	03 2) VUSI NKOSINATHI DUBE 7803096052089		, VORNA VALLEY, MIDRAND, 1686
not available	New OL	5) 1 x 22 (Seating)	•
6)		Gazette Number:	GPGWR290(NMBT APPLICATIONS) (22 Jun 2017)
7.1.) Proposed List	of Routes		
7.1.1.) Charter ser	vice		
CHARTER	R TYPE SERVICES.	CHARTER02(1100HM1100	0HM00210425)THE CONVEYANCE OF :
BOARD R	L ROUTE CODE: OUTE CODE:GPBRCCHARTER02 TION: To points with a common destina	tion within the boundaries	of the Republic of South Africa and back to
points with ORIGIN: F	in the province of Gauteng. rom points situated within the Province	of Gauteng.	
destination		uated within the Province of South Africa and transport	of Gauteng to points with a common orting the same group back to the starting
points with	in the Province of Gauteng.		4
			+

TIME-TABLE: Pre-arranged trips.

SERVICE CONDITIONS IMPOSED BY GAUTENG PROVINCIAL REGULATORY ENTITY :

1. This operating license is subject to all relevant provisions of the National Land Transport Act 05 of 2009, the National Land Transport Regulations of 2009, the Regulations of Gauteng Public Transport Regulatory Entity of 2011, National Road Traffic Act 93 of 1996, Regulations in terms of the National Road Traffic Act, 1996 and all the by-laws relevant to the local authority within the applicant's area of operation.

2. A valid certificate of fitness (COF) must be submitted to the Gauteng Provincial Regulatory Entity on an annual basis, that is, one year from the date of issue.

3. The vehicle that was approved for the operations shall not be altered without the approval of the Gauteng Provincial Regulatory Entity.

4. The distinguishing mark issued with the operating licence must be displayed on the vehicle at all times in the manner prescribed.

5. This service is for the conveyance of groups of passengers on pre-arranged trips including special events with a chauffer driven vehicle.

6. A "special event" means a cultural, marriage, funerals, religious, sporting (supporters or participants), recreational event, or any entertainment, conference, exhibition or show, which is to occur or be held on a specific day or a number of specific consecutive days at a predetermined venue or venues.

7. The vehicle must be marked in the prescribed manner.

8. In the case of a long distance service the holder must keep in the vehicle a complete passenger list as prescribed, namely, name of passenger, contact person, contact number and address.

9. The authority and conditions contained herein may be reviewed at any time.

NOTE: THESE CONDITIONS MUST BE DISPLAYED WITHIN THE VEHICLE AT ALL TIMES.

1) AOGPGP0121703 2) VUSI NKOSINATHI DUBE 7 7803096052089	3) PO BOX 12200, VORNA VALLEY, MIDRAND, 1686
4) not available New OL6)	5) 1 x 22 (Seating) Gazette Number: GPGWR290(NMBT APPLICATIONS) (22 Jun 2017)

7.1.) Proposed List of Routes

7.1.1.) Charter service

7.1.1.1. Pretoria (Origin), Pretoria (Destination) - GPBRCCHARTER02(1100HM1100HM00210425)THE CONVEYANCE OF : CHARTER TYPE SERVICES. NATIONAL ROUTE CODE:

BOARD ROUTE CODE:GPBRCCHARTER02

DESTINATION: To points with a common destination within the boundaries of the Republic of South Africa and back to points within the province of Gauteng.

ORIGIN: From points situated within the Province of Gauteng.

DESCRIPTION: Trips must be between points situated within the Province of Gauteng to points with a common destination within the boundaries of the Republic of South Africa and transporting the same group back to the starting points within the Province of Gauteng.

TIME-TABLE: Pre-arranged trips.

SERVICE CONDITIONS IMPOSED BY GAUTENG PROVINCIAL REGULATORY ENTITY :

1. This operating license is subject to all relevant provisions of the National Land Transport Act 05 of 2009, the National Land Transport Regulations of 2009, the Regulations of Gauteng Public Transport Regulatory Entity of 2011, National Road Traffic Act 93 of 1996, Regulations in terms of the National Road Traffic Act, 1996 and all the by-laws relevant to the local authority within the applicant's area of operation.

2. A valid certificate of fitness (COF) must be submitted to the Gauteng Provincial Regulatory Entity on an annual basis, that is, one year from the date of issue.

3. The vehicle that was approved for the operations shall not be altered without the approval of the Gauteng Provincial Regulatory Entity.

4. The distinguishing mark issued with the operating licence must be displayed on the vehicle at all times in the manner prescribed.

5. This service is for the conveyance of groups of passengers on pre-arranged trips including special events with a chauffer driven vehicle.

6. A "special event" means a cultural, marriage, funerals, religious, sporting (supporters or participants), recreational event, or any entertainment, conference, exhibition or show, which is to occur or be held on a specific day or a number of specific consecutive days at a predetermined venue or venues.

7. The vehicle must be marked in the prescribed manner.

8. In the case of a long distance service the holder must keep in the vehicle a complete passenger list as prescribed, namely, name of passenger, contact person, contact number and address.

The authority and conditions contained herein may be reviewed at any time.

NOTE: THESE CONDITIONS MUST BE DISPLAYED WITHIN THE VEHICLE AT ALL TIMES.

1) AOGPGP0121703 2) VUSI NKOSINATHI DUBE 9 7803096052089 3) PO BOX 12200, VORNA VALLEY, MIDRAND, 1686

not available New OL

6)

5) 1 x 22 (Seating) Gazette Number: GPGWR290(NMBT APPLICATIONS) (22 Jun 2017)

7.1.) Proposed List of Routes

7.1.1.) Charter service

7.1.1.1. Pretoria (Origin), Pretoria (Destination) - GPBRCCHARTER02(1100HM1100HM00210425)THE CONVEYANCE OF : CHARTER TYPE SERVICES.

NATIONAL ROUTE CODE:

BOARD ROUTE CODE:GPBRCCHARTER02

DESTINATION: To points with a common destination within the boundaries of the Republic of South Africa and back to points within the province of Gauteng.

ORIGIN: From points situated within the Province of Gauteng.

DESCRIPTION: Trips must be between points situated within the Province of Gauteng to points with a common destination within the boundaries of the Republic of South Africa and transporting the same group back to the starting points within the Province of Gauteng.

TIME-TABLE: Pre-arranged trips.

SERVICE CONDITIONS IMPOSED BY GAUTENG PROVINCIAL REGULATORY ENTITY :

1. This operating license is subject to all relevant provisions of the National Land Transport Act 05 of 2009, the National Land Transport Regulations of 2009, the Regulations of Gauteng Public Transport Regulatory Entity of 2011, National Road Traffic Act 93 of 1996, Regulations in terms of the National Road Traffic Act, 1996 and all the by-laws relevant to the local authority within the applicant's area of operation.

2. A valid certificate of fitness (COF) must be submitted to the Gauteng Provincial Regulatory Entity on an annual basis, that is, one year from the date of issue.

3. The vehicle that was approved for the operations shall not be altered without the approval of the Gauteng Provincial Regulatory Entity.

The distinguishing mark issued with the operating licence must be displayed on the vehicle at all times in the manner prescribed.

5. This service is for the conveyance of groups of passengers on pre-arranged trips including special events with a chauffer driven vehicle.

6. A "special event" means a cultural, marriage, funerals, religious, sporting (supporters or participants), recreational event, or any entertainment, conference, exhibition or show, which is to occur or be held on a specific day or a number of specific consecutive days at a predetermined venue or venues.

7. The vehicle must be marked in the prescribed manner.

8. In the case of a long distance service the holder must keep in the vehicle a complete passenger list as prescribed,

namely, name of passenger, contact person, contact number and address.

9. The authority and conditions contained herein may be reviewed at any time.

NOTE: THESE CONDITIONS MUST BE DISPLAYED WITHIN THE VEHICLE AT ALL TIMES.

1) AOGPGP0121866 2) M.D. MMBADI 8901075295080 0		3) 9389 PHASE 2, BRAAMFISHER, SOWETO, 1875	
 4) not available 6) 	New OL	5) 1 x 15 (Seating) Gazette Number:	GPGWR290(NMBT APPLICATIONS)
			(22 Jun 2017)

7.1.) Proposed List of Routes

7.1.1.) Charter service

7.1.1.1. Pretoria (Origin), Pretoria (Destination) - GPBRCCHARTER02(1100HM1100HM00210425)THE CONVEYANCE OF : CHARTER TYPE SERVICES.

NATIONAL ROUTE CODE:

BOARD ROUTE CODE: GPBRCCHARTER02

DESTINATION: To points with a common destination within the boundaries of the Republic of South Africa and back to points within the province of Gauteng.

ORIGIN: From points situated within the Province of Gauteng.

DESCRIPTION: Trips must be between points situated within the Province of Gauteng to points with a common destination within the boundaries of the Republic of South Africa and transporting the same group back to the starting points within the Province of Gauteng.

TIME-TABLE: Pre-arranged trips.

SERVICE CONDITIONS IMPOSED BY GAUTENG PROVINCIAL REGULATORY ENTITY :

1. This operating license is subject to all relevant provisions of the National Land Transport Act 05 of 2009, the National Land Transport Regulations of 2009, the Regulations of Gauteng Public Transport Regulatory Entity of 2011, National Road Traffic Act 93 of 1996, Regulations in terms of the National Road Traffic Act, 1996 and all the by-laws relevant to the local authority within the applicant's area of operation.

2. A valid certificate of fitness (COF) must be submitted to the Gauteng Provincial Regulatory Entity on an annual basis, that is, one year from the date of issue.

3. The vehicle that was approved for the operations shall not be altered without the approval of the Gauteng Provincial Regulatory Entity.

4. The distinguishing mark issued with the operating licence must be displayed on the vehicle at all times in the manner prescribed.

5. This service is for the conveyance of groups of passengers on pre-arranged trips including special events with a chauffer driven vehicle.

6. A "special event" means a cultural, marriage, funerals, religious, sporting (supporters or participants), recreational event, or any entertainment, conference, exhibition or show, which is to occur or be held on a specific day or a number of specific consecutive days at a predetermined venue or venues.

7. The vehicle must be marked in the prescribed manner.

8. In the case of a long distance service the holder must keep in the vehicle a complete passenger list as prescribed, namely, name of passenger, contact person, contact number and address.

The authority and conditions contained herein may be reviewed at any time.

NOTE: THESE CONDITIONS MUST BE DISPLAYED WITHIN THE VEHICLE AT ALL TIMES.

1) AOGPGP01218 8	366 2) EM MAPHALA 7512126415089	3) 484 MAHOGAN JOHANNESBUR	Y STREET, KIBLERPARK, 3G 2091
4) not available	New OL	5) 1 x 14 (Seating)	(0, 2001
6)		Gazette Number:	GPGWR290(NMBT APPLICATIONS) (22 Jun 2017)
7.1.) Proposed Lis			
7.1.1.) Charter se	rvice		
CHARTE NATIONA BOARD F DESTINA points wit ORIGIN: DESCRIF destinatio points wit TIME-TAI SERVICE 1. This op Land Trai Road Tra the local a 2. A valid that is, on 3. The ve Regulator 4. The dis prescribe 5. This se chauffer of 6. A "spe event, or specific c 7. The ve 8. In the o namely, r 9. The au	he year from the date of issue. ehicle that was approved for the operations ry Entity. stinguishing mark issued with the operating d. ervice is for the conveyance of groups of par- driven vehicle. cial event" means a cultural, marriage, fune	a within the boundaries of Gauteng. ed within the Province of South Africa and transpo PROVINCIAL REGULAT visions of the National L s of Gauteng Public Tran the National Road Traffic ation. ted to the Gauteng Prov shall not be altered with licence must be displaye ssengers on pre-arrange erals, religious, sporting (r show, which is to occu or venues. ner. just keep in the vehicle a number and address.	of the Republic of South Africa and back to f Gauteng to points with a common rting the same group back to the starting ORY ENTITY : and Transport Act 05 of 2009, the National isport Regulatory Entity of 2011, National c Act, 1996 and all the by-laws relevant to rincial Regulatory Entity on an annual basis, out the approval of the Gauteng Provincial ed on the vehicle at all times in the manner ed trips including special events with a (supporters or participants), recreational r or be held on a specific day or a number of a complete passenger list as prescribed, e.
1) AOGPGP01218 6	377 2) T.M KHANTSI 7110205943087	3) 114 PHOLANI S CARLTONVILLE	STREET, LETSATSING VILLAGE,
4) not available	New OL	5) 1 x 22 (Seating)	., 2700
6)		Gazette Number:	GPGWR290(NMBT APPLICATIONS) (22 Jun 2017)
7.1.) Proposed Lis			
	- de -		

7.1.1.) Charter service

7.1.1.1. Pretoria (Origin), Pretoria (Destination) - GPBRCCHARTER02(1100HM1100HM00210425)THE CONVEYANCE OF : CHARTER TYPE SERVICES. NATIONAL ROUTE CODE:

BOARD ROUTE CODE: GPBRCCHARTER02

DESTINATION: To points with a common destination within the boundaries of the Republic of South Africa and back to points within the province of Gauteng.

ORIGIN: From points situated within the Province of Gauteng.

DESCRIPTION: Trips must be between points situated within the Province of Gauteng to points with a common destination within the boundaries of the Republic of South Africa and transporting the same group back to the starting points within the Province of Gauteng.

TIME-TABLE: Pre-arranged trips.

SERVICE CONDITIONS IMPOSED BY GAUTENG PROVINCIAL REGULATORY ENTITY :

1. This operating license is subject to all relevant provisions of the National Land Transport Act 05 of 2009, the National Land Transport Regulations of 2009, the Regulations of Gauteng Public Transport Regulatory Entity of 2011, National Road Traffic Act 93 of 1996, Regulations in terms of the National Road Traffic Act, 1996 and all the by-laws relevant to the local authority within the applicant's area of operation.

2. A valid certificate of fitness (COF) must be submitted to the Gauteng Provincial Regulatory Entity on an annual basis, that is, one year from the date of issue.

3. The vehicle that was approved for the operations shall not be altered without the approval of the Gauteng Provincial Regulatory Entity.

4. The distinguishing mark issued with the operating licence must be displayed on the vehicle at all times in the manner prescribed.

5. This service is for the conveyance of groups of passengers on pre-arranged trips including special events with a chauffer driven vehicle.

6. A "special event" means a cultural, marriage, funerals, religious, sporting (supporters or participants), recreational event, or any entertainment, conference, exhibition or show, which is to occur or be held on a specific day or a number of specific consecutive days at a predetermined venue or venues.

7. The vehicle must be marked in the prescribed manner.

8. In the case of a long distance service the holder must keep in the vehicle a complete passenger list as prescribed, namely, name of passenger, contact person, contact number and address.

9. The authority and conditions contained herein may be reviewed at any time.

NOTE: THESE CONDITIONS MUST BE DISPLAYED WITHIN THE VEHICLE AT ALL TIMES.

	1) AOGPGP0121877 9	2) T.M KHANTSI 7110205943087	3) 114 PHOLANI CARLTONVILL	STREET, LETSATSING VILLAGE, E, 2499
4	 not available 	New OL	5) 1 x 22 (Seating))
(6)		Gazette Number:	GPGWR290(NMBT APPLICATIONS) (22 Jun 2017)

7.1.) Proposed List of Routes

7.1.1.) Charter service

7.1.1.1. Pretoria (Origin), Pretoria (Destination) - GPBRCCHARTER02(1100HM1100HM00210425)THE CONVEYANCE OF : CHARTER TYPE SERVICES.

NATIONAL ROUTE CODE: BOARD ROUTE CODE:GPBRCCHARTER02

DESTINATION: To points with a common destination within the boundaries of the Republic of South Africa and back to points within the province of Gauteng.

ORIGIN: From points situated within the Province of Gauteng.

DESCRIPTION: Trips must be between points situated within the Province of Gauteng to points with a common destination within the boundaries of the Republic of South Africa and transporting the same group back to the starting points within the Province of Gauteng.

TIME-TABLE: Pre-arranged trips.

SERVICE CONDITIONS IMPOSED BY GAUTENG PROVINCIAL REGULATORY ENTITY :

1. This operating license is subject to all relevant provisions of the National Land Transport Act 05 of 2009, the National Land Transport Regulations of 2009, the Regulations of Gauteng Public Transport Regulatory Entity of 2011, National Road Traffic Act 93 of 1996, Regulations in terms of the National Road Traffic Act, 1996 and all the by-laws relevant to the local authority within the applicant's area of operation.

2. A valid certificate of fitness (COF) must be submitted to the Gauteng Provincial Regulatory Entity on an annual basis, that is, one year from the date of issue.

3. The vehicle that was approved for the operations shall not be altered without the approval of the Gauteng Provincial Regulatory Entity.

4. The distinguishing mark issued with the operating licence must be displayed on the vehicle at all times in the manner prescribed.

5. This service is for the conveyance of groups of passengers on pre-arranged trips including special events with a chauffer driven vehicle.

6. A "special event" means a cultural, marriage, funerals, religious, sporting (supporters or participants), recreational event, or any entertainment, conference, exhibition or show, which is to occur or be held on a specific day or a number of specific consecutive days at a predetermined venue or venues.

7. The vehicle must be marked in the prescribed manner.

8. In the case of a long distance service the holder must keep in the vehicle a complete passenger list as prescribed,

namely, name of passenger, contact person, contact number and address. 9. The authority and conditions contained herein may be reviewed at any time. NOTE: THESE CONDITIONS MUST BE DISPLAYED WITHIN THE VEHICLE AT ALL TIMES.

1) AOGPGP012187 7	8 2) T.M KHANTSI 7110205943087	3) 114 PHOLANI CARLTONVILL	STREET, LETSATSING VILLAGE, E, 2499			
4) not available	New OL	5) 1 x 15 (Seating))			
6)		Gazette Number:	GPGWR290(NMBT APPLICATIONS) (22 Jun 2017)			
7.1.) Proposed List	of Routes					
7.1.1.) Charter serv	vice					
CHARTER NATIONAL	rigin), Pretoria (Destination) - GPBRCCHAF TYPE SERVICES. ROUTE CODE: DUTE CODE:GPBRCCHARTER02	RTER02(1100HM1100	0HM00210425)THE CONVEYANCE OF :			
DESTINAT points withi	ION: To points with a common destination v n the province of Gauteng.		of the Republic of South Africa and back to			
ORIGIN: From points situated within the Province of Gauteng. DESCRIPTION: Trips must be between points situated within the Province of Gauteng to points with a common destination within the boundaries of the Republic of South Africa and transporting the same group back to the starting points within the Province of Gauteng.						
1. This ope Land Trans	CONDITIONS IMPOSED BY GAUTENG PR rating license is subject to all relevant provis port Regulations of 2009, the Regulations of c Act 93 of 1996, Regulations in terms of the	sions of the National I of Gauteng Public Tra	Land Transport Act 05 of 2009, the National nsport Regulatory Entity of 2011, National			
the local au	thority within the applicant's area of operation	on.	vincial Regulatory Entity on an annual basis,			
that is, one	year from the date of issue. icle that was approved for the operations sh	-				
Regulatory	Entity.					
prescribed.		ence must be display	yed on the vehicle at all times in the manner			
	vice is for the conveyance of groups of pass iven vehicle.	engers on pre-arrang	ed trips including special events with a			
event, or ar	al event" means a cultural, marriage, funera ny entertainment, conference, exhibition or s nsecutive days at a predetermined venue or	show, which is to occu	(supporters or participants), recreational ur or be held on a specific day or a number of			
8. In the ca	cle must be marked in the prescribed mann se of a long distance service the holder mus me of passenger, contact person, contact n	st keep in the vehicle	a complete passenger list as prescribed,			
9. The auth	ority and conditions contained herein may be ESE CONDITIONS MUST BE DISPLAYED	e reviewed at any tin				
1) AOGPGP012187 0	9 2) T.M KHANTSI 7110205943087	3) 114 PHOLANI CARLTONVILL	STREET, LETSATSING VILLAGE, E, 2499			
4) not available	New OL	5) 1 x 15 (Seating))			
6)		Gazette Number:	GPGWR290(NMBT APPLICATIONS) (22 Jun 2017)			
7.1.) Proposed List						
7.1.1.) Charter serv	lice					
CHARTER	rigin), Pretoria (Destination) - GPBRCCHAF TYPE SERVICES. . ROUTE CODE:	RTER02(1100HM1100	0HM00210425)THE CONVEYANCE OF :			
DESTINAT	DUTE CODE:GPBRCCHARTER02 ION: To points with a common destination v n the province of Gauteng.	vithin the boundaries	of the Republic of South Africa and back to			
ORIGIN: Fr DESCRIPT	om points situated within the Province of Ga ION: Trips must be between points situated within the boundaries of the Republic of So	within the Province of				
points withi	n the Province of Gauteng.		orany the same group back to the starting			
	E: Pre-arranged trips. CONDITIONS IMPOSED BY GAUTENG PR	OVINCIAL REGULA	TORY ENTITY :			
			9			

1. This operating license is subject to all relevant provisions of the National Land Transport Act 05 of 2009, the National Land Transport Regulations of 2009, the Regulations of Gauteng Public Transport Regulatory Entity of 2011, National Road Traffic Act 93 of 1996, Regulations in terms of the National Road Traffic Act, 1996 and all the by-laws relevant to the local authority within the applicant's area of operation.

2. A valid certificate of fitness (COF) must be submitted to the Gauteng Provincial Regulatory Entity on an annual basis, that is, one year from the date of issue.

3. The vehicle that was approved for the operations shall not be altered without the approval of the Gauteng Provincial Regulatory Entity.

4. The distinguishing mark issued with the operating licence must be displayed on the vehicle at all times in the manner prescribed.

5. This service is for the conveyance of groups of passengers on pre-arranged trips including special events with a chauffer driven vehicle.

6. A "special event" means a cultural, marriage, funerals, religious, sporting (supporters or participants), recreational event, or any entertainment, conference, exhibition or show, which is to occur or be held on a specific day or a number of specific consecutive days at a predetermined venue or venues.

7. The vehicle must be marked in the prescribed manner.

8. In the case of a long distance service the holder must keep in the vehicle a complete passenger list as prescribed, namely, name of passenger, contact person, contact number and address.

9. The authority and conditions contained herein may be reviewed at any time.

NOTE: THESE CONDITIONS MUST BE DISPLAYED WITHIN THE VEHICLE AT ALL TIMES.

1) AOGPGP0121879 2) T.M KHANTSI 7110205943087 1 4) not available New OL 6) 3) 114 PHOLANI STREET, LETSATSING VILLAGE, CARLTONVILLE, 2499 5) 1 x 22 (Seating) Gazette Number: GPGWR290(NMBT APPLICATIONS) (22 Jun 2017)

7.1.) Proposed List of Routes

7.1.1.) Charter service

7.1.1.1. Pretoria (Origin), Pretoria (Destination) - GPBRCCHARTER02(1100HM1100HM00210425)THE CONVEYANCE OF : CHARTER TYPE SERVICES.

NATIONAL ROUTE CODE:

BOARD ROUTE CODE: GPBRCCHARTER02

DESTINATION: To points with a common destination within the boundaries of the Republic of South Africa and back to points within the province of Gauteng.

ORIGIN: From points situated within the Province of Gauteng.

DESCRIPTION: Trips must be between points situated within the Province of Gauteng to points with a common destination within the boundaries of the Republic of South Africa and transporting the same group back to the starting points within the Province of Gauteng.

TIME-TABLE: Pre-arranged trips.

SERVICE CONDITIONS IMPOSED BY GAUTENG PROVINCIAL REGULATORY ENTITY :

1. This operating license is subject to all relevant provisions of the National Land Transport Act 05 of 2009, the National Land Transport Regulations of 2009, the Regulations of Gauteng Public Transport Regulatory Entity of 2011, National Road Traffic Act 93 of 1996, Regulations in terms of the National Road Traffic Act, 1996 and all the by-laws relevant to the local authority within the applicant's area of operation.

2. A valid certificate of fitness (COF) must be submitted to the Gauteng Provincial Regulatory Entity on an annual basis, that is, one year from the date of issue.

3. The vehicle that was approved for the operations shall not be altered without the approval of the Gauteng Provincial Regulatory Entity.

4. The distinguishing mark issued with the operating licence must be displayed on the vehicle at all times in the manner prescribed.

5. This service is for the conveyance of groups of passengers on pre-arranged trips including special events with a chauffer driven vehicle.

6. A "special event" means a cultural, marriage, funerals, religious, sporting (supporters or participants), recreational event, or any entertainment, conference, exhibition or show, which is to occur or be held on a specific day or a number of specific consecutive days at a predetermined venue or venues.

7. The vehicle must be marked in the prescribed manner.

8. In the case of a long distance service the holder must keep in the vehicle a complete passenger list as prescribed, namely, name of passenger, contact person, contact number and address.

9. The authority and conditions contained herein may be reviewed at any time.

NOTE: THESÉ CONDITIONS MUST BE DISPLAYED WITHIN THE VEHICLE AT ALL TIMES.

1) AOGPGP0121900 2) VUSI NKOSINATHI DUBE

1 7803096052089

4) not available New OL

3) PO BOX 12200, VORNA VALLEY, MIDRAND, 1686

5) 1 x 7 (Seating) Gazette Number: GPGWR290(NMRT APPI ICATIONS) 10

(22 Jun 2017)

7.1.) Proposed List of Routes

7.1.1.) Charter service

~,

7.1.1.1. Pretoria (Origin), Pretoria (Destination) - GPBRCCHARTER02(1100HM1100HM00210425)THE CONVEYANCE OF : CHARTER TYPE SERVICES.

NATIONAL ROUTE CODE:

BOARD ROUTE CODE:GPBRCCHARTER02

DESTINATION: To points with a common destination within the boundaries of the Republic of South Africa and back to points within the province of Gauteng.

ORIGIN: From points situated within the Province of Gauteng.

DESCRIPTION: Trips must be between points situated within the Province of Gauteng to points with a common destination within the boundaries of the Republic of South Africa and transporting the same group back to the starting points within the Province of Gauteng.

TIME-TABLE: Pre-arranged trips.

SERVICE CONDITIONS IMPOSED BY GAUTENG PROVINCIAL REGULATORY ENTITY :

1. This operating license is subject to all relevant provisions of the National Land Transport Act 05 of 2009, the National Land Transport Regulations of 2009, the Regulations of Gauteng Public Transport Regulatory Entity of 2011, National Road Traffic Act 93 of 1996, Regulations in terms of the National Road Traffic Act, 1996 and all the by-laws relevant to the local authority within the applicant's area of operation.

2. A valid certificate of fitness (COF) must be submitted to the Gauteng Provincial Regulatory Entity on an annual basis, that is, one year from the date of issue.

3. The vehicle that was approved for the operations shall not be altered without the approval of the Gauteng Provincial Regulatory Entity.

4. The distinguishing mark issued with the operating licence must be displayed on the vehicle at all times in the manner prescribed.

5. This service is for the conveyance of groups of passengers on pre-arranged trips including special events with a chauffer driven vehicle.

6. A "special event" means a cultural, marriage, funerals, religious, sporting (supporters or participants), recreational event, or any entertainment, conference, exhibition or show, which is to occur or be held on a specific day or a number of specific consecutive days at a predetermined venue or venues.

7. The vehicle must be marked in the prescribed manner.

8. In the case of a long distance service the holder must keep in the vehicle a complete passenger list as prescribed, namely, name of passenger, contact person, contact number and address.

The authority and conditions contained herein may be reviewed at any time.

NOTE: THESE CONDITIONS MUST BE DISPLAYED WITHIN THE VEHICLE AT ALL TIMES.

1) AOGPGP0121907 2) M.D. MMBADI 8901075295080		3) 9389 PHASE 2, BRAAMFISHER, SOWETO, 1875	
4) not available	New OL	5) 1 x 15 (Seating)	
6)		Gazette Number: GPGWR290(NMBT APPLICATIONS) (22 Jun 2017)	

7.1.) Proposed List of Routes

7.1.1.) Charter service

7.1.1.1. Pretoria (Origin), Pretoria (Destination) - GPBRCCHARTER02(1100HM1100HM00210425)THE CONVEYANCE OF : CHARTER TYPE SERVICES.

NATIONAL ROUTE CODE:

BOARD ROUTE CODE:GPBRCCHARTER02

DESTINATION: To points with a common destination within the boundaries of the Republic of South Africa and back to points within the province of Gauteng.

ORIGIN: From points situated within the Province of Gauteng.

DESCRIPTION: Trips must be between points situated within the Province of Gauteng to points with a common destination within the boundaries of the Republic of South Africa and transporting the same group back to the starting points within the Province of Gauteng.

TIME-TABLE: Pre-arranged trips.

SERVICE CONDITIONS IMPOSED BY GAUTENG PROVINCIAL REGULATORY ENTITY :

1. This operating license is subject to all relevant provisions of the National Land Transport Act 05 of 2009, the National Land Transport Regulations of 2009, the Regulations of Gauteng Public Transport Regulatory Entity of 2011, National Road Traffic Act 93 of 1996, Regulations in terms of the National Road Traffic Act, 1996 and all the by-laws relevant to the local authority within the applicant's area of operation.

2. A valid certificate of fitness (COF) must be submitted to the Gauteng Provincial Regulatory Entity on an annual basis, that is, one year from the date of issue.

3. The vehicle that was approved for the operations shall not be altered without the approval of the Gauteng Provincial Regulatory Entity.

4. The distinguishing mark issued with the operating licence must be displayed on the vehicle at all times in the manner prescribed.

5. This service is for the conveyance of groups of passengers on pre-arranged trips including special events with a chauffer driven vehicle.

6. A "special event" means a cultural, marriage, funerals, religious, sporting (supporters or participants), recreational event, or any entertainment, conference, exhibition or show, which is to occur or be held on a specific day or a number of specific consecutive days at a predetermined venue or venues.

7. The vehicle must be marked in the prescribed manner.

8. In the case of a long distance service the holder must keep in the vehicle a complete passenger list as prescribed, namely, name of passenger, contact person, contact number and address.

9. The authority and conditions contained herein may be reviewed at any time.

NOTE: THESE CONDITIONS MUST BE DISPLAYED WITHIN THE VEHICLE AT ALL TIMES.

8 4) not available New OL	JOHANNESBURG, 2091 5) 1 x 14 (Seating)
6)	Gazette Number: GPGWR290(NMBT APPLICATIONS) (22 Jun 2017)
7.1.) Proposed List of Routes	
7.1.1.) Charter service	
 CHARTER TYPE SERVICES. NATIONAL ROUTE CODE: BOARD ROUTE CODE:GPBRCCHARTER02 DESTINATION: To points with a common destination points within the province of Gauteng. ORIGIN: From points situated within the Province of DESCRIPTION: Trips must be between points situat destination within the Province of Gauteng. TIME-TABLE: Pre-arranged trips. SERVICE CONDITIONS IMPOSED BY GAUTENG F 1. This operating license is subject to all relevant protand transport Regulations of 2009, the Regulations Road Traffic Act 93 of 1996, Regulations in terms of the local authority within the applicant's area of opera 2. A valid certificate of fitness (COF) must be submit that is, one year from the date of issue. 3. The vehicle that was approved for the operations Regulatory Entity. 4. The distinguishing mark issued with the operating prescribed. 5. This service is for the conveyance of groups of pa chauffer driven vehicle. 6. A "special event" means a cultural, marriage, function of specific consecutive days at a predetermined venue 7. The vehicle must be marked in the prescribed main 	ed within the Province of Gauteng to points with a common South Africa and transporting the same group back to the starting PROVINCIAL REGULATORY ENTITY : visions of the National Land Transport Act 05 of 2009, the National s of Gauteng Public Transport Regulatory Entity of 2011, National the National Road Traffic Act, 1996 and all the by-laws relevant to ation. tted to the Gauteng Provincial Regulatory Entity on an annual basis, shall not be altered without the approval of the Gauteng Provincial licence must be displayed on the vehicle at all times in the manner ssengers on pre-arranged trips including special events with a erals, religious, sporting (supporters or participants), recreational or show, which is to occur or be held on a specific day or a number of or venues. nner. nust keep in the vehicle a complete passenger list as prescribed, number and address. y be reviewed at any time.
1) AOGPGP0121907 2) EM MAPHALA 7512126415089 9 4) not available New OL	 3) 484 MAHOGANY STREET, KIBLERPARK, JOHANNESBURG, 2091 5) 1 x 14 (Seating)
6)	Gazette Number: GPGWR290(NMBT APPLICATIONS) (22 Jun 2017)
7.1.) Proposed List of Routes 7.1.1.) Charter service	
7.1.1.1. Pretoria (Origin), Pretoria (Destination) - GPBRCCH, CHARTER TYPE SERVICES. NATIONAL ROUTE CODE:	ARTER02(1100HM1100HM00210425)THE CONVEYANCE OF :

points within the province of Gauteng.

ORIGIN: From points situated within the Province of Gauteng.

DESCRIPTION: Trips must be between points situated within the Province of Gauteng to points with a common destination within the boundaries of the Republic of South Africa and transporting the same group back to the starting points within the Province of Gauteng.

TIME-TABLE: Pre-arranged trips.

SERVICE CONDITIONS IMPOSED BY GAUTENG PROVINCIAL REGULATORY ENTITY :

1. This operating license is subject to all relevant provisions of the National Land Transport Act 05 of 2009, the National Land Transport Regulations of 2009, the Regulations of Gauteng Public Transport Regulatory Entity of 2011, National Road Traffic Act 93 of 1996, Regulations in terms of the National Road Traffic Act, 1996 and all the by-laws relevant to the local authority within the applicant's area of operation.

2. A valid certificate of fitness (COF) must be submitted to the Gauteng Provincial Regulatory Entity on an annual basis, that is, one year from the date of issue.

3. The vehicle that was approved for the operations shall not be altered without the approval of the Gauteng Provincial Regulatory Entity.

4. The distinguishing mark issued with the operating licence must be displayed on the vehicle at all times in the manner prescribed.

5. This service is for the conveyance of groups of passengers on pre-arranged trips including special events with a chauffer driven vehicle.

6. A "special event" means a cultural, marriage, funerals, religious, sporting (supporters or participants), recreational event, or any entertainment, conference, exhibition or show, which is to occur or be held on a specific day or a number of specific consecutive days at a predetermined venue or venues.

7. The vehicle must be marked in the prescribed manner.

8. In the case of a long distance service the holder must keep in the vehicle a complete passenger list as prescribed, namely, name of passenger, contact person, contact number and address.

9. The authority and conditions contained herein may be reviewed at any time.

NOTE: THESE CONDITIONS MUST BE DISPLAYED WITHIN THE VEHICLE AT ALL TIMES.

1) AOGPGP0121908 2) EM MAPHALA 7512126415089 2		 484 MAHOGANY STREET, KIBLERPARK, JOHANNESBURG, 2091 	
4) not available	New OL	5) 1 x 14 (Seating)	
6)			GPGWR290(NMBT APPLICATIONS) (22 Jun 2017)

7.1.) Proposed List of Routes

7.1.1.) Charter service

7.1.1.1. Pretoria (Origin), Pretoria (Destination) - GPBRCCHARTER02(1100HM1100HM00210425)THE CONVEYANCE OF : CHARTER TYPE SERVICES.

NATIONAL ROUTE CODE:

BOARD ROUTE CODE:GPBRCCHARTER02

DESTINATION: To points with a common destination within the boundaries of the Republic of South Africa and back to points within the province of Gauteng.

ORIGIN: From points situated within the Province of Gauteng.

DESCRIPTION: Trips must be between points situated within the Province of Gauteng to points with a common destination within the boundaries of the Republic of South Africa and transporting the same group back to the starting points within the Province of Gauteng.

TIME-TABLE: Pre-arranged trips.

SERVICE CONDITIONS IMPOSED BY GAUTENG PROVINCIAL REGULATORY ENTITY :

1. This operating license is subject to all relevant provisions of the National Land Transport Act 05 of 2009, the National Land Transport Regulations of 2009, the Regulations of Gauteng Public Transport Regulatory Entity of 2011, National Road Traffic Act 93 of 1996, Regulations in terms of the National Road Traffic Act, 1996 and all the by-laws relevant to the local authority within the applicant's area of operation.

2. A valid certificate of fitness (COF) must be submitted to the Gauteng Provincial Regulatory Entity on an annual basis, that is, one year from the date of issue.

3. The vehicle that was approved for the operations shall not be altered without the approval of the Gauteng Provincial Regulatory Entity.

4. The distinguishing mark issued with the operating licence must be displayed on the vehicle at all times in the manner prescribed.

5. This service is for the conveyance of groups of passengers on pre-arranged trips including special events with a chauffer driven vehicle.

6. A "special event" means a cultural, marriage, funerals, religious, sporting (supporters or participants), recreational event, or any entertainment, conference, exhibition or show, which is to occur or be held on a specific day or a number of specific consecutive days at a predetermined venue or venues.

7. The vehicle must be marked in the prescribed manner.

8. In the case of a long distance service the holder must keep in the vehicle a complete passenger list as prescribed, namely, name of passenger, contact person, contact number and address.

9. The authority and conditions contained herein may be reviewed at any time.

NOTE: THESE CONDITIONS MUST BE DISPLAYED WITHIN THE VEHICLE AT ALL TIMES.

´3	2) MALAPE ANDRIES MODISHANA 5603265379087	3) 4529 FAR EAST ALEXANDRA, 2	FBANK, ALEXANDRA TOWNSHIP, 090
not available	New OL	5) 1 x 14 (Seating)	
6)		Gazette Number:	GPGWR290(NMBT APPLICATIONS) (22 Jun 2017)
7.1.) Proposed List o	f Routes		
7.1.1.) Charter servi	се		
 7.1.1.1. Pretoria (Ori CHARTER NATIONAL BOARD RO DESTINATIONAL BOARD RO DESTINATION points within ORIGIN: Fro DESCRIPTI destination v points within TIME-TABLI SERVICE 1. This oper Land Transp Road Traffic the local aut 2. A valid co that is, one y 3. The vehin Regulatory fi 4. The distin prescribed. 5. This servi chauffer driv 6. A "specia event, or an specific con 	igin), Pretoria (Destination) - GPBRCCHART TYPE SERVICES. ROUTE CODE: UTE CODE:GPBRCCHARTER02 ON: To points with a common destination with the province of Gauteng. om points situated within the Province of Gau ON: Trips must be between points situated within the boundaries of the Republic of Sou the Province of Gauteng. E: Pre-arranged trips. ONDITIONS IMPOSED BY GAUTENG PRO ating license is subject to all relevant provisi port Regulations of 2009, the Regulations of Act 93 of 1996, Regulations in terms of the hority within the applicant's area of operation ertificate of fitness (COF) must be submitted year from the date of issue. Cle that was approved for the operating lice ce is for the conveyance of groups of passe yen vehicle. I event'' means a cultural, marriage, funerals y entertainment, conference, exhibition or sh secutive days at a predetermined venue or venue of the securitic venue or venue of venue or venue of venue or venue or venue of venue of venue or venue of venue or venue of venue or venue of venue of venue of venue or venue of	ithin the boundaries of within the Province of th Africa and transpo OVINCIAL REGULAT ons of the National L Gauteng Public Trar National Road Traffi n. I to the Gauteng Prov all not be altered with ence must be displayed ingers on pre-arrange s, religious, sporting how, which is to occur	of the Republic of South Africa and back to f Gauteng to points with a common orting the same group back to the starting TORY ENTITY : and Transport Act 05 of 2009, the National hsport Regulatory Entity of 2011, National ic Act, 1996 and all the by-laws relevant to vincial Regulatory Entity on an annual basis, nout the approval of the Gauteng Provincial ed on the vehicle at all times in the manner ed trips including special events with a
8. In the cas namely, nan	le must be marked in the prescribed manne e of a long distance service the holder must ne of passenger, contact person, contact nu prity and conditions contained herein may be	t keep in the vehicle a mber and address.	

NOTE: THESE CONDITIONS MUST BE DISPLAYED WITHIN THE VEHICLE AT ALL TIMES.

1) AOGPGP0121897 2) LETTERMAN TRANSPORT LETTERMAN PO BOX 3080, PRETORIA, PRETORIA, 001 TRANSPORT AND PROJECTS 2010/044878/23 4) not available New OL 5) 1 x 64 (Seating) Gazette Number: 6)

GPGWR290(NMBT APPLICATIONS) (22 Jun 2017)

- 7.1.) Proposed List of Routes
- 7.1.1.) Charter service

7.1.1.1. Pretoria (Origin), Pretoria (Destination) - GPBRCCHARTER02(1100HM1100HM00210425)THE CONVEYANCE OF : CHARTER TYPE SERVICES.

NATIONAL ROUTE CODE:

BOARD ROUTE CODE: GPBRCCHARTER02

DESTINATION: To points with a common destination within the boundaries of the Republic of South Africa and back to points within the province of Gauteng.

ORIGIN: From points situated within the Province of Gauteng.

DESCRIPTION: Trips must be between points situated within the Province of Gauteng to points with a common destination within the boundaries of the Republic of South Africa and transporting the same group back to the starting points within the Province of Gauteng.

TIME-TABLE: Pre-arranged trips.

SERVICE CONDITIONS IMPOSED BY GAUTENG PROVINCIAL REGULATORY ENTITY :

1. This operating license is subject to all relevant provisions of the National Land Transport Act 05 of 2009, the National Land Transport Regulations of 2009, the Regulations of Gauteng Public Transport Regulatory Entity of 2011, National Road Traffic Act 93 of 1996, Regulations in terms of the National Road Traffic Act, 1996 and all the by-laws relevant to the local authority within the applicant's area of operation.

2. A valid certificate of fitness (COF) must be submitted to the Gauteng Provincial Regulatory Entity on an annual basis, that is, one year from the date of issue.

3. The vehicle that was approved for the operations shall not be altered without the approval of the Gauteng Provincial Regulatory Entity.

4. The distinguishing mark issued with the operating licence must be displayed on the vehicle at all times in the manner prescribed.

5. This service is for the conveyance of groups of passengers on pre-arranged trips including special events with a chauffer driven vehicle.

6. A "special event" means a cultural, marriage, funerals, religious, sporting (supporters or participants), recreational event, or any entertainment, conference, exhibition or show, which is to occur or be held on a specific day or a number of specific consecutive days at a predetermined venue or venues.

7. The vehicle must be marked in the prescribed manner.

8. In the case of a long distance service the holder must keep in the vehicle a complete passenger list as prescribed, namely, name of passenger, contact person, contact number and address.

9. The authority and conditions contained herein may be reviewed at any time.

NOTE: THESE CONDITIONS MUST BE DISPLAYED WITHIN THE VEHICLE AT ALL TIMES.

7.1.2.) Bus-type-service

7.1.2.1. Chiawelo (Doornkop / Soweto) (Origin), Giyani (Greater Giyani Rural) (Destination) -

GPBALOBUS01(1205871208K)10249991)LOADING FROM CHIAWELO BUS TERMINUS AND PROCEED INTO DOBSONVILLE ROAD INTO OLD POTCHEFSTROOM ROAD, PROCEED STRAIGHT NORTH PROCEED STRAIGHT AND TURN LEFT INTO M1 NORRTH PROCEED STRAIGHT PASS JOHANNESBURG ON M1 NORTH, JOIN N1 NORTH AND TURN LEFT ON ALLANDALE ROAD, PROCEED STRAIGHT TURN LEFT INTO DANE ROAD PROCEED AND TURN RIGHT INTO MODDERFONTEIN ROAD, PICK UP AT MAYIBUYE SHOPPING CENTRE (SAVE MORE) TURN RIGHT BACK INTO MODDERFONTEIN ROAD PROCEED AND JOIN MAIN ROAD K101 PROCEEED STRAIGHT, TURN RIGHT ON RIVERSIDE ROAD AND PICK UP NEXT TO SCORE SHOPPING CENTRE (IVORY PARK), PROCEED STRAIGHT, TURN LEFT INTO MAROKANE DRIVE, PROCEED AND TURN RIGHT ON R562 OLIFANTSFONTEIN ROAD, TURN LEFT ON R21 FREEWAY, PROCEED STARIGHT AND JOIN N1 NORTH PROCEED STARIGHT ON N1, AFTER NYL PLAZA STOP AT SASOL GARAGE FOR REFRESHMENTS, PROCEED STRAIGHT ON N1 NORTH PASS POLOKWANE, JOIN R81 TO GIYANI/TZANEEN ROAD PROCEED STRAIGHT TO JOIN R81 DIKGALE AND TURN LEFT AT MOOKETSI FILING STATION, PROCEED TO MAPHALLE ON THE R81 TO GIYANI BUS AND TAXI RANK, AND THEN PROCEED TO MALAMULELE BUS RANK USING R81. OFF LOADING ALONG THE ROUTE FROM MOOKETSI UNTIL MALAMULELE BUS RANK. RETURN VIA THE SAME ROUTE IN REVERSE TO CHIAWELO BUS TERMINUS. FARES:

ADULTS: R200.00 CHILDREN: R160.00 SUNDAY TO MONDAY DEPART CHIAWELO BUS TERMINUS: 05:30 DESTINATION: MALAMULELE BUS RANK: 17:30

7.1.2.2. Pretoria CBD (Pretoria) (Origin), Louis Trichardt (Destination) - GPBALOBUS02(1205N91100C310249994)FROM BOSMAN STATION TURN INTO BOSMAN STREET & RIGHT INTO SCHOEMAN STREETTURN LEFT INTO N1

FREEWAY AND PROCEED STRAIGHT, TURN LEFT INTO MOOKGOPHONG PREVIOUSLY NABOOMSPRUIT FOR REFRESHMENTS, TURN RIGHT INTO N1 FREEWAY INTO POLOKWANE THROUGH N1 AND INTO GROBLER STREET, TURN LEFT INTO LANDROS MAREE STREET AND REJOIN N1 TO THE NORTH PASS MATOKS INTO MAKHADO BUS TERMINALS. RETURN VIA THE SAME ROUTE IN REVERSE TO BOSMAN STATION.

FARES: ADULTS: R200.00 CHILDREN: R160.00 SUNDAY TO MONDAY BOSMAN STATION: 05:30 MAKHADO BUS TERMINALS: 17:30

 1) AOGPGP012 9	21897 2) LETTERMAN TRANSPORT TRANSPORT AND PROJE 2010/044878/23	LETTERMAN) PO BOX 3080, PRETORIA, PRETORIA, 001 CTS
 4) not available 6) 	New OL	5) 1 x 64 (Seating) Gazette Number: GPGWR290(NMBT APPLICATIONS) (22 Jun 2017)
7.1.) Proposed I	List of Routes	
7.1.1.) Charter		
CHART NATIO BOARE DESTIN points v ORIGIN DESCF destina points v TIME-T SERVIO 1. This Land Ti Road T the loca 2. A va that is, 3. The Regula 4. The prescrit 5. This chauffe 6. A "sp event, o specifio 7. The 8. In the namely 9. The s	TER TYPE SERVICES. NAL ROUTE CODE: D ROUTE CODE:GPBRCCHARTER(NATION: To points with a common de within the province of Gauteng. N: From points situated within the Pro RIPTION: Trips must be between point tion within the boundaries of the Rep within the Province of Gauteng. TABLE: Pre-arranged trips. CE CONDITIONS IMPOSED BY GAU operating license is subject to all rele ransport Regulations of 2009, the Re Traffic Act 93 of 1996, Regulations in 1 al authority within the applicant's area alid certificate of fitness (COF) must b one year from the date of issue. vehicle that was approved for the op tory Entity. distinguishing mark issued with the o bed. service is for the conveyance of grou er driven vehicle. pecial event'' means a cultural, marria or any entertainment, conference, exit c consecutive days at a predetermine vehicle must be marked in the prescr e case of a long distance service the r, name of passenger, contact person authority and conditions contained he	estination within the boundaries of the Republic of South Africa and back to vince of Gauteng. Its situated within the Province of Gauteng to points with a common ublic of South Africa and transporting the same group back to the starting JTENG PROVINCIAL REGULATORY ENTITY : vant provisions of the National Land Transport Act 05 of 2009, the National gulations of Gauteng Public Transport Regulatory Entity of 2011, National erms of the National Road Traffic Act, 1996 and all the by-laws relevant to of operation. e submitted to the Gauteng Provincial Regulatory Entity on an annual basis, erations shall not be altered without the approval of the Gauteng Provincial perating licence must be displayed on the vehicle at all times in the manner ps of passengers on pre-arranged trips including special events with a age, funerals, religious, sporting (supporters or participants), recreational hibition or show, which is to occur or be held on a specific day or a number of d venue or venues. bed manner. holder must keep in the vehicle a complete passenger list as prescribed, , contact number and address.
7.1.2.) Bus-type	e-service	
GPBAL DOBSC AND TI NORTH AND TI TURN STRAIC	OBUS01(1205871208KJ10249991)L DNVILLE ROAD INTO OLD POTCHE URN LEFT INTO M1 NORRTH PROO HAND TURN LEFT ON ALLANDALE URN RIGHT INTO MODDERFONTE RIGHT BACK INTO MODDERFONTI GHT, TURN RIGHT ON RIVERSIDE	ani (Greater Giyani Rural) (Destination) - .OADING FROM CHIAWELO BUS TERMINUS AND PROCEED INTO .FSTROOM ROAD, PROCEED STRAIGHT NORTH PROCEED STRAIGHT CEED STRAIGHT PASS JOHANNESBURG ON M1 NORTH, JOIN N1 ROAD, PROCEED STRAIGHT TURN LEFT INTO DANE ROAD PROCEED N ROAD, PICK UP AT MAYIBUYE SHOPPING CENTRE (SAVE MORE) EIN ROAD PROCEED AND JOIN MAIN ROAD K101 PROCEEED ROAD AND PICK UP NEXT TO SCORE SHOPPING CENTRE (IVORY I INTO MAROKANE DRIVE, PROCEED AND TURN RIGHT ON R562

OLIFANTSFONTEIN ROAD, TURN LEFT ON R21 FREEWAY, PROCEED STARIGHT AND JOIN N1 NORTH PROCEED STARIGHT ON N1, AFTER NYL PLAZA STOP AT SASOL GARAGE FOR REFRESHMENTS, PROCEED

STRAIGHT ON N1 NORTH PASS POLOKWANE, JOIN R81 TO GIYANI/TZANEEN ROAD PROCEED STRAIGHT TO JOIN R81 DIKGALE AND TURN LEFT AT MOOKETSI FILING STATION, PROCEED TO MAPHALLE ON THE R81 TO GIYANI BUS AND TAXI RANK, AND THEN PROCEED TO MALAMULELE BUS RANK USING R81. OFF LOADING ALONG THE ROUTE FROM MOOKETSI UNTIL MALAMULELE BUS RANK. RETURN VIA THE SAME ROUTE IN REVERSE TO CHIAWELO BUS TERMINUS. FARES: ADULTS: R200.00 CHILDREN: R160.00 SUNDAY TO MONDAY DEPART CHIAWELO BUS TERMINUS: 05:30 DESTINATION: MALAMULELE BUS RANK: 17:30

7.1.2.2. Pretoria CBD (Pretoria) (Origin), Louis Trichardt (Destination) - GPBALOBUS02(1205N91100C310249994)FROM BOSMAN STATION TURN INTO BOSMAN STREET & RIGHT INTO SCHOEMAN STREETTURN LEFT INTO N1 FREEWAY AND PROCEED STRAIGHT, TURN LEFT INTO MOOKGOPHONG PREVIOUSLY NABOOMSPRUIT FOR REFRESHMENTS, TURN RIGHT INTO N1 FREEWAY INTO POLOKWANE THROUGH N1 AND INTO GROBLER STREET, TURN LEFT INTO LANDROS MAREE STREET AND REJOIN N1 TO THE NORTH PASS MATOKS INTO MAKHADO BUS TERMINALS. RETURN VIA THE SAME ROUTE IN REVERSE TO BOSMAN STATION.

FARES: ADULTS: R200.00 CHILDREN: R160.00 SUNDAY TO MONDAY BOSMAN STATION: 05:30 MAKHADO BUS TERMINALS: 17:30

1) AOGPGP012189	8 2) JAMES SHIMANE MOTSHWANE 5506285668084	3) 41 TAFELBERG 1760	STREET, FINSBURY, FINSBURY,
4) not available	New OL	5) 1 x 22 (Seating)	
6)		Gazette Number:	GPGWR290(NMBT APPLICATIONS) (22 Jun 2017)

7.1.) Proposed List of Routes

7.1.1.) Charter service

7.1.1.1. Pretoria (Origin), Pretoria (Destination) - GPBRCCHARTER02(1100HM1100HM00210425)THE CONVEYANCE OF : CHARTER TYPE SERVICES.

NATIONAL ROUTE CODE:

BOARD ROUTE CODE: GPBRCCHARTER02

DESTINATION: To points with a common destination within the boundaries of the Republic of South Africa and back to points within the province of Gauteng.

ORIGIN: From points situated within the Province of Gauteng.

DESCRIPTION: Trips must be between points situated within the Province of Gauteng to points with a common destination within the boundaries of the Republic of South Africa and transporting the same group back to the starting points within the Province of Gauteng.

TIME-TABLE: Pre-arranged trips.

SERVICE CONDITIONS IMPOSED BY GAUTENG PROVINCIAL REGULATORY ENTITY :

1. This operating license is subject to all relevant provisions of the National Land Transport Act 05 of 2009, the National Land Transport Regulations of 2009, the Regulations of Gauteng Public Transport Regulatory Entity of 2011, National Road Traffic Act 93 of 1996, Regulations in terms of the National Road Traffic Act, 1996 and all the by-laws relevant to the local authority within the applicant's area of operation.

2. A valid certificate of fitness (COF) must be submitted to the Gauteng Provincial Regulatory Entity on an annual basis, that is, one year from the date of issue.

3. The vehicle that was approved for the operations shall not be altered without the approval of the Gauteng Provincial Regulatory Entity.

4. The distinguishing mark issued with the operating licence must be displayed on the vehicle at all times in the manner prescribed.

5. This service is for the conveyance of groups of passengers on pre-arranged trips including special events with a chauffer driven vehicle.

6. A "special event" means a cultural, marriage, funerals, religious, sporting (supporters or participants), recreational event, or any entertainment, conference, exhibition or show, which is to occur or be held on a specific day or a number of specific consecutive days at a predetermined venue or venues.

7. The vehicle must be marked in the prescribed manner.

8. In the case of a long distance service the holder must keep in the vehicle a complete passenger list as prescribed, namely, name of passenger, contact person, contact number and address.

9. The authority and conditions contained herein may be reviewed at any time.

NOTE: THESE CONDITIONS MUST BE DISPLAYED WITHIN THE VEHICLE AT ALL TIMES.

1) AC 8	GPGP012193	1 2) MGHOMA TIVO M TRADING&PROJE	GHOMA TIVO CTS 2007/041889/23	,	STREET, KALAFONG HEIGHTS,
4) not	available	New OL		5) 1 x 65 (Seating)	
6)				Gazette Number:	GPGWR290(NMBT APPLICATIONS) (22 Jun 2017)
71)	Proposed List	of Routes			
,	Charter serv				
,	1. Pretoria (O CHARTER NATIONAL	igin), Pretoria (Destinati TYPE SERVICES. ROUTE CODE:	,	ER02(1100HM1100	HM00210425)THE CONVEYANCE OF :
	DESTINAT points withi	n the province of Gauter	mmon destination with ng.		of the Republic of South Africa and back to
	DESCRIPT		een points situated w	vithin the Province of	f Gauteng to points with a common rting the same group back to the starting
		n the Province of Gauter E: Pre-arranged trips.	ng.		
	SERVICE (1. This ope Land Trans Road Traffi the local au	CONDITIONS IMPOSED rating license is subject port Regulations of 2009 c Act 93 of 1996, Regula thority within the applica	to all relevant provision b, the Regulations of (ations in terms of the I ant's area of operation	ons of the National L Gauteng Public Trar National Road Traffi	and Transport Act 05 of 2009, the National nsport Regulatory Entity of 2011, National c Act, 1996 and all the by-laws relevant to
	that is, one	year from the date of iss	sue.	-	vincial Regulatory Entity on an annual basis, out the approval of the Gauteng Provincial
	Regulatory	Entity.			
	prescribed.	0			ed on the vehicle at all times in the manner
		ice is for the conveyanc ven vehicle.	e of groups of passen	igers on pre-arrange	ed trips including special events with a
	 A "special event, or an specific cor The vehi 	al event" means a cultur ny entertainment, confer isecutive days at a pred cle must be marked in th	ence, exhibition or sho etermined venue or ve ne prescribed manner	ow, which is to occu enues.	(supporters or participants), recreational r or be held on a specific day or a number of a complete passenger list as prescribed,
		me of passenger, contac			
		ority and conditions con			
	NOIE. IN	ESE CONDITIONS MUS	ST DE DISPLATED W		LE AT ALL TIMES.
,	Bus-type-se				
7.1.2.	GPMASHB DOBSONV AND TURN NORTH AN AND TURN TURN RIGI STRAIGHT PARK), PR OLIFANTSI PROCEED STRAIGHT STRAIGHT ON THE RE OFF LOAD ROUTE IN SUNDAY T DEPART C	ILLE ROAD INTO OLD I LEFT INTO M1 NORR ID TURN LEFT ON ALL RIGHT INTO MODDEF T BACK INTO MODDE , TURN RIGHT ON RIV OCEED STRAIGHT, TU FONTEIN ROAD, TURN STARIGHT ON N1, AF ON N1 NORTH PASS I TO JOIN R81 DIKGALE 1 TO GIYANI BUS AND	250843)LOADING FF POTCHEFSTROOM I TH PROCEED STRAI ANDALE ROAD, PRO RECONTEIN ROAD, PI ERSIDE ROAD AND IRN LEFT INTO MAR I LEFT ON R21 FRE FER NYL PLAZA STO POLOKWANE, JOIN E AND TURN LEFT A D TAXI RANK, AND T TE FROM MOOKETS ILO BUS TERMINUS.	ROM CHIAWELO BI ROAD, PROCEED S IGHT PASS JOHAN DCEED STRAIGHT CK UP AT MAYIBU ROCEED AND JOII PICK UP NEXT TO OKANE DRIVE, PR WAY, PROCEED S DP AT SASOL GAR R81 TO GIYANI/TZ T MOOKETSI FILIN HEN PROCEED TC I UNTIL MALAMULI	stination) - US TERMINUS AND PROCEED INTO STRAIGHT NORTH PROCEED STRAIGHT INESBURG ON M1 NORTH, JOIN N1 TURN LEFT INTO DANE ROAD PROCEED YE SHOPPING CENTRE (SAVE MORE) N MAIN ROAD K101 PROCEED SCORE SHOPPING CENTRE (IVORY OCEED AND TURN RIGHT ON R562 STARIGHT AND JOIN N1 NORTH AGE FOR REFRESHMENTS, PROCEED ANEEN ROAD PROCEED IG STATION, PROCEED TO MAPHALLE MALAMULELE BUS RANK USING R81. ELE BUS RANK. RETURN VIA THE SAME
7.1.2.2	GPMASHB SCHOEMA MOOKGOF	N STREETTURN LEFT PHONG PREVIOUSLY N	250844)FROM BOSN INTO N1 FREEWAY JABOOMSPRUIT FO	IAN STATION TUR AND PROCEED ST R REFRESHMENTS	stination) - N INTO BOSMAN STREET & RIGHT INTO TRAIGHT, TURN LEFT INTO S, TURN RIGHT INTO N1 FREEWAY INTO E, JOIN R81 TO GIYANI/TZANEEN ROAD

5

PROCEED

STRAIGHT TO JOIN R81 DIKGALE AND TURN LEFT AT MOOKETSI FILING STATION, PROCEED TO MAPHALLE ON THE R81 TO GIYANI BUS AND TAXI RANK, AND THEN PROCEED TO MALAMULELE BUS RANK USING R81. OFF LOADING ALONG THE ROUTE FROM MOOKETSI UNTIL MALAMULELE BUS RANK. RETURN VIA THE SAME ROUTE IN REVERSE TO BOSMAN STATION SUNDAY TO MONDAY DEPART BOSMAN STATION: 05:30 DESTINATION MALAMULELE BUS RANK: 17:30

FARES: ADULTS: R200.00 CHILDREN: R160.00

1) AOG 1	PGP012193	2 2) MGHOMA TIVO M TRADING&PROJE	GHOMA TIVO CTS 2007/041889/23		STREET, KALAFONG HEIGHTS,
4) not a	vailable	New OL		5) 1 x 69 (Seating)	
6)				Gazette Number:	GPGWR290(NMBT APPLICATIONS) (22 Jun 2017)
7.1.) Pr	oposed List	of Routes			
,	Charter serv				
7.1.1.1	CHARTER NATIONAL BOARD RC DESTINAT points withi ORIGIN: Fr DESCRIPT destination points withi TIME-TABL SERVICE O 1. This ope Land Trans Road Traffit the local au 2. A valid of that is, one 3. The veh Regulatory 4. The distii prescribed. 5. This serv chauffer dri 6. A "specia event, or ar specific cor 7. The vehi 8. In the ca: namely, nai 9. The auth	TYPE SERVICES. ROUTE CODE: DUTE CODE: DUTE CODE:GPBRCCH ON: To points with a co- n the province of Gaute om points situated within ION: Trips must be betw within the boundaries o n the Province of Gaute E: Pre-arranged trips. CONDITIONS IMPOSEI rating license is subject port Regulations of 200 c Act 93 of 1996, Regul thority within the applica ertificate of fitness (CO year from the date of is icle that was approved the Entity. nguishing mark issued w ice is for the conveyand ven vehicle. al event" means a cultur y entertainment, confer secutive days at a predict	ARTER02 mmon destination with ng. n the Province of Gau veen points situated w f the Republic of South ng. D BY GAUTENG PRO to all relevant provisic 9, the Regulations of (ations in terms of the I ant's area of operation F) must be submitted sue. or the operations shall with the operating licer re of groups of passen ral, marriage, funerals ence, exhibition or shu etermined venue or vor the prescribed manner rvice the holder must ct person, contact nun tained herein may be	hin the boundaries of teng. ithin the Province o n Africa and transpo VINCIAL REGULAT ns of the National L Gauteng Public Trar National Road Traffi to the Gauteng Prov I not be altered with nce must be display gers on pre-arrange religious, sporting ow, which is to occu enues.	and Transport Act 05 of 2009, the National hsport Regulatory Entity of 2011, National ic Act, 1996 and all the by-laws relevant to vincial Regulatory Entity on an annual basis, nout the approval of the Gauteng Provincial ed on the vehicle at all times in the manner ed trips including special events with a (supporters or participants), recreational ir or be held on a specific day or a number of a complete passenger list as prescribed, ne.
7.1.2.)	Bus-type-sei	vice			
7.1.2.1.	GPMASHB DOBSONV AND TURN NORTH AN AND TURN TURN RIGI STRAIGHT PARK), PR	ILLE ROAD INTO OLD LEFT INTO M1 NORR D TURN LEFT ON ALL RIGHT INTO MODDEI HT BACK INTO MODDE , TURN RIGHT ON RIV OCEED STRAIGHT, TU	250843)LOADING FF POTCHEFSTROOM I TH PROCEED STRAI ANDALE ROAD, PRO RFONTEIN ROAD, PI ERFONTEIN ROAD P ERSIDE ROAD AND IRN LEFT INTO MAR	ROM CHIAWELÒ B ROAD, PROCEED GHT PASS JOHAN DCEED STRAIGHT CK UP AT MAYIBU ROCEED AND JOII PICK UP NEXT TO OKANE DRIVE, PR	stination) - US TERMINUS AND PROCEED INTO STRAIGHT NORTH PROCEED STRAIGHT INESBURG ON M1 NORTH, JOIN N1 TURN LEFT INTO DANE ROAD PROCEED YE SHOPPING CENTRE (SAVE MORE) N MAIN ROAD K101 PROCEEED SCORE SHOPPING CENTRE (IVORY SOCEED AND TURN RIGHT ON R562 STARIGHT AND JOIN N1 NORTH

PROCEED STARIGHT ON N1, AFTER NYL PLAZA STOP AT SASOL GARAGE FOR REFRESHMENTS, PROCEED

This gazette is also available free online at www.gpwonline.co.za

STRAIGHT ON N1 NORTH PASS POLOKWANE, JOIN R81 TO GIYANI/TZANEEN ROAD PROCEED STRAIGHT TO JOIN R81 DIKGALE AND TURN LEFT AT MOOKETSI FILING STATION, PROCEED TO MAPHALLE ON THE R81 TO GIYANI BUS AND TAXI RANK, AND THEN PROCEED TO MALAMULELE BUS RANK USING R81. OFF LOADING ALONG THE ROUTE FROM MOOKETSI UNTIL MALAMULELE BUS RANK. RETURN VIA THE SAME ROUTE IN REVERSE TO CHIAWELO BUS TERMINUS. SUNDAY TO MONDAY **DEPART CHIAWELO BUS TERMINUS: 05:30** DESTINATION: MALAMULELE BUS RANK: 17:30 7.1.2.2. Dobsonville (Doornkop / Soweto) (Origin), Giyani (Greater Giyani Rural) (Destination) -

GPMASHBUS02(1205851208KJ10250844)FROM BOSMAN STATION TURN INTO BOSMAN STREET & RIGHT INTO SCHOEMAN STREETTURN LEFT INTO N1 FREEWAY AND PROCEED STRAIGHT, TURN LEFT INTO MOOKGOPHONG PREVIOUSLY NABOOMSPRUIT FOR REFRESHMENTS, TURN RIGHT INTO N1 FREEWAY INTO POLOKWANE. PROCEED STRAIGHT ON N1 NORTH PASS POLOKWANE, JOIN R81 TO GIYANI/TZANEEN ROAD PROCEED STRAIGHT TO JOIN R81 DIKGALE AND TURN LEFT AT MOOKETSI FILING STATION, PROCEED TO MAPHALLE ON THE R81 TO GIYANI BUS AND TAXI RANK, AND THEN PROCEED TO MALAMULELE BUS RANK USING R81. OFF LOADING ALONG THE ROUTE FROM MOOKETSI UNTIL MALAMULELE BUS RANK. RETURN VIA THE SAME ROUTE IN REVERSE TO BOSMAN STATION SUNDAY TO MONDAY **DEPART BOSMAN STATION: 05:30**

DESTINATION MALAMULELE BUS RANK: 17:30

FARES: ADULTS: R200.00 CHILDREN: R160.00

New OL

4) not available

1) AOGPGP0121932 2) MGHOMA TIVO MGHOMA TIVO 3) NO 6 THWANE STREET, KALAFONG HEIGHTS, TRADING&PROJECTS 2007/041889/23 PRETORIA, 001 3 5) 1 x 70 (Seating)

GPGWR290(NMBT APPLICATIONS) 6) Gazette Number: (22 Jun 2017) 7.1.) Proposed List of Routes 7.1.1.) Charter service 7.1.1.1. Pretoria (Origin), Pretoria (Destination) - GPBRCCHARTER02(1100HM1100HM00210425)THE CONVEYANCE OF : CHARTER TYPE SERVICES. NATIONAL ROUTE CODE. BOARD ROUTE CODE: GPBRCCHARTER02 DESTINATION: To points with a common destination within the boundaries of the Republic of South Africa and back to points within the province of Gauteng. ORIGIN: From points situated within the Province of Gauteng. DESCRIPTION: Trips must be between points situated within the Province of Gauteng to points with a common destination within the boundaries of the Republic of South Africa and transporting the same group back to the starting points within the Province of Gauteng. TIME-TABLE: Pre-arranged trips. SERVICE CONDITIONS IMPOSED BY GAUTENG PROVINCIAL REGULATORY ENTITY : 1. This operating license is subject to all relevant provisions of the National Land Transport Act 05 of 2009, the National Land Transport Regulations of 2009, the Regulations of Gauteng Public Transport Regulatory Entity of 2011, National Road Traffic Act 93 of 1996, Regulations in terms of the National Road Traffic Act, 1996 and all the by-laws relevant to the local authority within the applicant's area of operation. 2. A valid certificate of fitness (COF) must be submitted to the Gauteng Provincial Regulatory Entity on an annual basis, that is, one year from the date of issue. 3. The vehicle that was approved for the operations shall not be altered without the approval of the Gauteng Provincial Regulatory Entity. 4. The distinguishing mark issued with the operating licence must be displayed on the vehicle at all times in the manner prescribed. 5. This service is for the conveyance of groups of passengers on pre-arranged trips including special events with a chauffer driven vehicle. 6. A "special event" means a cultural, marriage, funerals, religious, sporting (supporters or participants), recreational event, or any entertainment, conference, exhibition or show, which is to occur or be held on a specific day or a number of specific consecutive days at a predetermined venue or venues. 7. The vehicle must be marked in the prescribed manner. 8. In the case of a long distance service the holder must keep in the vehicle a complete passenger list as prescribed, namely, name of passenger, contact person, contact number and address. 9. The authority and conditions contained herein may be reviewed at any time. NOTE: THESE CONDITIONS MUST BE DISPLAYED WITHIN THE VEHICLE AT ALL TIMES. 6

- 7.1.2.) Bus-type-service
- 7.1.2.1. Dobsonville (Doornkop / Soweto) (Origin), Giyani (Greater Giyani Rural) (Destination) -

GPMASHBUS01(1205851208KJ10250843)LOADING FROM CHIAWELO BUS TERMINUS AND PROCEED INTO DOBSONVILLE ROAD INTO OLD POTCHEFSTROOM ROAD, PROCEED STRAIGHT NORTH PROCEED STRAIGHT AND TURN LEFT INTO M1 NORRTH PROCEED STRAIGHT PASS JOHANNESBURG ON M1 NORTH, JOIN N1 NORTH AND TURN LEFT ON ALLANDALE ROAD, PROCEED STRAIGHT TURN LEFT INTO DANE ROAD PROCEED AND TURN RIGHT INTO MODDERFONTEIN ROAD, PICK UP AT MAYIBUYE SHOPPING CENTRE (SAVE MORE) TURN RIGHT BACK INTO MODDERFONTEIN ROAD PROCEED AND JOIN MAIN ROAD K101 PROCEEED STRAIGHT, TURN RIGHT ON RIVERSIDE ROAD AND PICK UP NEXT TO SCORE SHOPPING CENTRE (IVORY PARK), PROCEED STRAIGHT, TURN LEFT INTO MAROKANE DRIVE, PROCEED AND TURN RIGHT ON R562 OLIFANTSFONTEIN ROAD, TURN LEFT ON R21 FREEWAY, PROCEED STARIGHT AND JOIN N1 NORTH PROCEED STARIGHT ON N1, AFTER NYL PLAZA STOP AT SASOL GARAGE FOR REFRESHMENTS, PROCEED STRAIGHT ON N1 NORTH PASS POLOKWANE, JOIN R81 TO GIYANI/TZANEEN ROAD PROCEED STRAIGHT TO JOIN R81 DIKGALE AND TURN LEFT AT MOOKETSI FILING STATION, PROCEED TO MAPHALLE ON THE R81 TO GIYANI BUS AND TAXI RANK, AND THEN PROCEED TO MALAMULELE BUS RANK USING R81. OFF LOADING ALONG THE ROUTE FROM MOOKETSI UNTIL MALAMULELE BUS RANK. RETURN VIA THE SAME ROUTE IN REVERSE TO CHIAWELO BUS TERMINUS. SUNDAY TO MONDAY DEPART CHIAWELO BUS TERMINUS: 05:30 DESTINATION: MALAMULELE BUS RANK: 17:30

7.1.2.2. Dobsonville (Doornkop / Soweto) (Origin), Giyani (Greater Giyani Rural) (Destination) -

GPMASHBUS02(1205851208KJ10250844)FROM BOSMAN STATION TURN INTO BOSMAN STREET & RIGHT INTO SCHOEMAN STREETTURN LEFT INTO N1 FREEWAY AND PROCEED STRAIGHT, TURN LEFT INTO MOOKGOPHONG PREVIOUSLY NABOOMSPRUIT FOR REFRESHMENTS, TURN RIGHT INTO N1 FREEWAY INTO POLOKWANE. PROCEED STRAIGHT ON N1 NORTH PASS POLOKWANE, JOIN R81 TO GIYANI/TZANEEN ROAD PROCEED

STRAIGHT TO JOIN R81 DIKGALE AND TURN LEFT AT MOOKETSI FILING STATION, PROCEED TO MAPHALLE ON THE R81 TO GIYANI BUS AND TAXI RANK, AND THEN PROCEED TO MALAMULELE BUS RANK USING R81. OFF LOADING ALONG THE ROUTE FROM MOOKETSI UNTIL MALAMULELE BUS RANK. RETURN VIA THE SAME ROUTE IN REVERSE TO BOSMAN STATION

SUNDAY TO MONDAY DEPART BOSMAN STATION: 05:30 DESTINATION MALAMULELE BUS RANK: 17:30

FARES: ADULTS: R200.00 CHILDREN: R160.00 1) AOGPGP0121790 2) GEORGE TSHABALALA 7011135491082) 35 GRANT DRIVE, HILLSHAVEN, WESTONARIA, 1780 5) 1 x 13 (Seating) 4) not available New OL 6) Gazette Number: GPGWR290(NMBT APPLICATIONS) (22 Jun 2017) 7.1.) Proposed List of Routes 7.1.1.) Scholar Transport 7.1.1.1. Hillshaven (Westonaria) (Origin), Glenharvie (Westonaria) (Destination) -GPBRCEDUTSHABALALAG(1204V31204UX00248352)The conveyance of Education service: National Route code: Board route code: Destination: Education, school institutions to be listed. Origin: Places of residence to be listed. Description: The Education service is specifically for the conveyance of learners, students, pre-school children, and supervisors between places of residence (their) and Education, institutions. Time Tables: The schedules for this service is as follows: Departure times: Return times: DATE: 15 MARCH 2016 FC 14 NC GP OWNER NUMBERS: 0835844634 Depart from house no 35 grant Street Hill Shaven at 06h05am.Grant Street then turn right Bergendal Street house no 9 then turn right to Alberster Street house no 13 then turn left to Smarag Street house no 2, turn left to Marmer Street house no 18 turn right to Berg ruin Street house no 6 turn right to Beverly Street house no 16 turn right to Topaz Street house no 7 go back to Beverly Street go to Arend Street house no 26 go straight to pick up the learners at Jaspies Street house no 11 then turn right to Kenneth Street house no 18 then go straight to Beverly Main street at 06h45 to Glenharvie Combined School at 07h15 I drop off all the learners at school. Return the same route in reverse to residential area in Hill shaven area in the afternoon last drop off at homes until at 15h35 Service conditions imposed by the Gauteng Provincial Regulatory Entity: 1. This operating license is subject to all relevant provisions of the National Land Transport Act 05 of 2009, the National Land Transport Regulations of 2009, the Regulations of Gauteng Public Transport Regulatory Entity of 2011, National Road Traffic Act 93 of 1996, Regulations in terms of the National Road Traffic Act, 1996 and all the by-laws relevant to the local authorities where the operator operates. 2.A valid certificate of fitness (COF) must be submitted to the Board on an annual basis, that is, one year from the date of issue. 3. The distinguishing mark issued with the operating licence must be displayed on the vehicle at all times in the manner prescribed. 4. The operator is also allowed to transport individuals or groups of passengers (Learners and educators) to and from their educational institution on unscheduled trips that are concerned exclusively with education-related activities. 5 The holder of this operating licence must have in their vehicle, at all times, a completed passenger list reflecting the name, contact person, contact number and address of each passenger. 6. The vehicle that was approved for the operations shall not be altered without the Gauteng Provincial Regulatory Entity approval. 7. The authority and conditions contained herein may be reviewed at any time. NOTE: THESE CONDITIONS MUST BE DISPLAYED WITHIN THE VEHICLE AT ALL TIMES. 7.1.2.) Charter service 7.1.2.1. Pretoria (Origin), Pretoria (Destination) - GPBRCCHARTER02(1100HM1100HM00210425)THE CONVEYANCE OF : CHARTER TYPE SERVICES. NATIONAL ROUTE CODE: BOARD ROUTE CODE: GPBRCCHARTER02 DESTINATION: To points with a common destination within the boundaries of the Republic of South Africa and back to points within the province of Gauteng. ORIGIN: From points situated within the Province of Gauteng. DESCRIPTION: Trips must be between points situated within the Province of Gauteng to points with a common destination within the boundaries of the Republic of South Africa and transporting the same group back to the starting points within the Province of Gauteng. TIME-TABLE: Pre-arranged trips. SERVICE CONDITIONS IMPOSED BY GAUTENG PROVINCIAL REGULATORY ENTITY : 1. This operating license is subject to all relevant provisions of the National Land Transport Act 05 of 2009, the National Land Transport Regulations of 2009, the Regulations of Gauteng Public Transport Regulatory Entity of 2011, National Road Traffic Act 93 of 1996, Regulations in terms of the National Road Traffic Act, 1996 and all the by-laws relevant to the local authority within the applicant's area of operation. 2. A valid certificate of fitness (COF) must be submitted to the Gauteng Provincial Regulatory Entity on an annual basis, that is, one year from the date of issue.

3. The vehicle that was approved for the operations shall not be altered without the approval of the Gauteng Provincial

Regulatory Entity.

4. The distinguishing mark issued with the operating licence must be displayed on the vehicle at all times in the manner prescribed.

5. This service is for the conveyance of groups of passengers on pre-arranged trips including special events with a chauffer driven vehicle.

6. A "special event" means a cultural, marriage, funerals, religious, sporting (supporters or participants), recreational event, or any entertainment, conference, exhibition or show, which is to occur or be held on a specific day or a number of specific consecutive days at a predetermined venue or venues.

7. The vehicle must be marked in the prescribed manner.

8. In the case of a long distance service the holder must keep in the vehicle a complete passenger list as prescribed,

namely, name of passenger, contact person, contact number and address. 9. The authority and conditions contained herein may be reviewed at any time.

NOTE: THESE CONDITIONS MUST BE DISPLAYED WITHIN THE VEHICLE AT ALL TIMES.

JOHANNESBURG

Address to which representations must be submitted: The Secretary, Local Road Transportation Board, Private Bag X12, Johannesburg, 2000, and the respective applicant.

Adres waarheen vertoë gerig moet word: Die Sekretaris, Plaaslike Padvervoerraad, Privaat Sak X12, Johannesburg, 2000, en die betrokke applikant.

Full particulars in respect of each application are open to inspection at the Local Road Transportation Board's office.

Volle besonderhede ten opsigte van elke aansoek lê ter insae by die Plaaslike Padvervoerraad se kantoor.

3) STAND NO 1911, KANYAMAZANE, KANYAMAZANE,

GPGWR294(NEW APPL) (30 Jun

1214 ALEXANDRA TAXI ASSOCIATION

2017)

GPGWR294

5) 1 x 14 (Seating) Gazette Number:

- 1) AOGPGP0110423 2) M.C ZULU 6912015583081
- 4) not available New OL
- 6)

1

- 7.1.) Proposed List of Routes
- 7.1.1.) Minibus taxi-type service
- 7.1.1.1. ALEXANDRA MAIN TAXI RANK @ 15TH AVENUE (Origin), SANDTON MAIN TAXI RANK @ 5TH STREET (Destination) - GPCOJATA0331(1001KI1001KU00051436)FROM ALEXANDRA MAIN TAXI RANK @ 15TH AVENUE, TURN RIGHT INTO ROOSEVELDT. RIGHT INTO WATT STREET, INTO PAN AFRICA TAXI RANK, LEFT INTO 3RD STREET, TURN RIGHT INTO WATT STREET, LEFT INTO MAIN PRETORIA ROAD, TURN RIGHT ARKWRITE ROAD, PROCEED TO GRAYSTON DRIVE, TURN LEFT INTO KATHERINE STREET, TURN RIGHT INTO 5TH STREET TAXI RANK, LEFT INTO RIVONIA ROAD, TURN LEFT INTO WEST STREET, LEFT INTO GRAYSTON DRIVE, TURN RIGHT INTO 11TH AVENUE IN BENMORE, PROCEED INTO PARKMORE BUS TAXI TERMINALS, PROCEED TO PARKMORE GARDEN, TURN RIGHT INTO OLYMPIA AVENUE, PROCEED INTO CALORAIN DRIVE, TURN LEFT INTO BALLYCLARE DRIVE, RIGHT INTO RIVER CLUB SHOPPING CEBTRE, BACK INTO COLORANE DRIVE, LEFT INTO SUMMIT DRIVE, INTO BRYANSTON, TURN RIGHT INTO RIVERSIDE SHOPPING CENTRE, BACK INTO BRYNSTON DRIVE, INTO BRYNSTON SHOPPING CENTRE, BACK INTO BRYSTON DRIVE, INTO SUMMIT DIVE, INTO MORNING SIDE SHOPPING CENTRE, LEFT INTO RIVONIA ROAD VI AMORNING SIDE MANOR, INO RIVONIA BOULEVARD, BACK TO RIVONIA ROAD, LEFT INTO 12TH AVENUE, INTO PETERVALE SHOPPING CETRE, BACK INTO RIVONIA ROAD, LEFT INTO WITKOPEN ROAD, TURN RIGHT INTO PAULSHOF, BACK INTO WITKOPEN ROAD, TURN LEFT IN WILLIAM NICOL INOT MONTECASINO BOULEVARD, BACK IN WILLIAM NICOL DRIVE, VIA SLOWNS SHOPPING CENTER, BACK INTO WILLIAM NICOL, LEFT INTO KING FISHER STREET, PROCEED INTO DOUGLAS SHOPPING CENTRE, BACK INTO WILLIAM NICOL, LEFT INTO FOURWAY SHOPPING CENTRE, BACK INTO WILLIAM NICOL VIA FOURWAYS GARDEN VIA LONEHILL SHOPPING CENTRE, BACK INTO MAIN ROAD, LEFT INTO WITKOPEN, LEFT INTO SUNNINGHILL BUSINESS PARK, TURN BACK WITH NANYUKA STREET INTO BOWLING STREET INTO GALOR MANOR, INTO GALOR MANOR SHOPPING CENTRE, LEFT INTO KELVIN DRIVE, INTO WOODMEAD SHOPPING CENTRE, LEFT INTO MAIN PRETORIA ROAD, INTO GIBSON DRIVE, INTO BARKLEY SHOPPING CENTRE, INTO KELVIN SHOPPING CENTRE, BACK INTO MAIN PRETORIA, INTO WOODLANDS DRIVE, LEFT INTO BOWLING STREET, INTO KRAMERVILLE CBD AREA, INTO CATHRINE STREET, **RIGHT INTO 5TH STREET TAXI RANK**

RETURN WITH THE SAME ROUTE AS ABOVE IN REVERSE

7.1.1.2. ALEXANDRA MAIN TAXI RANK @ 15TH AVENUE (Origin), MIDRAND MAIN TAXI RANK @ HALFWAY HOUSE (Destination) - GPCOJATA0337(1001KI1001KN00051475)FROM ALEXANDRA MAIN TAXI RANK @ 15TH AVENUE, RIGHT INTO ROOSEVELDT STREET, RIGHT INTO WATT STREET, INTO PAN AFRICA TAXI RANK, LEFT INTO 3RD STREET, RIGHT INTO WATT STREET, RIGHT INTO PRETORIA MAIN ROAD, VIA KELVIN, LEFT INTO ALLANDALE ROAD, RIGHT INTO PRETORIA MAIN ROAD, RIGHT INTO MAIN STREET AT MIDRAND MAIN TAXI RANK (OFF-LOAD), BACK TO MAIN STREET, RIGHT INTO OLD PRETORIA ROAD, RIGHT INTO GRAND CENTRAL (OFF-LOAD PASSENGERS) , BACK TO PRETORIA MAIN ROAD, LEFT INTO COOPERATE PARK, BACK TO MAIN PRETORIA ROAD, INTO COOPERATE PARK NORTH, RETURN TO MAIN PRETORIA ROAD, RIGHT INTO OLIFANTS ROAD, LEFT INTO LEVER ROAD IN NOORDWYK, LEFT INTO VODA WORLD, LEFT INTO LE ROUX AVENUE, PROCEED TO CRESWALD STREET, PROCEED TO MIDWAY SHOPPING CENTRE, PROCEED VORNA VALLEY, BACK TO LEVER ROAD, INTO LE ROUX TO HALFWAY HOUSE MAIN TAXI RANK IN MIDRAND.

RETURN JOURNEY: AS DESCRIBED ABOVE IN REVERSE.

7.1.1.3. ALEXANDRA MAIN TAXI RANK @ 15TH AVENUE (Origin), JOHANNESBURG PARK CENTRAL TAXI RANK/JACK MINCER (Destination) - GPCOJATA0326(1001KI1001KS00051476)FROM ALEXANDRA MAIN TAXI RANK @ 15TH AVENUE, RIGHT INTO ROOSEVELDT, RIGHT INTO WATT STREET INTO PAN AFRICA TAXI RANK, LEFT INTO 3RD STREET, RIGHT INTO WATT STREET, LEFT INTO MAIN PRETORIA ROAD PROCEED INTO LOUIS BOTHA AVENUE VIA BALFOUR SHOPPING CENTRE VIA ORANGE GROVE VIA YEOVILLE PROCEED TO CLAREDON PLACE PROCEED TO KLEIN STREET, LEFT INTO BREE STREET, LEFT INTO TWIST STREET INTO JACK MINCER/PARK CENTRAL TAXI RANK.

RETURN JOURNEY: TURN LEFT INTO TWIST INTO CLAREDON PLACE THEN USE THE SAME ROUTE AS ABOVE.

ALTERNATIVE RETURN JOURNEY:

FROM JACK MINCER, LEFT INTO TWIST, TURN RIGHT INTO CLAREDON PLACE, PROCEED TO LOUIS BOTHA, TURN LEFT INTO HOUGHTON DRIVE, PROCEED TO JOE SLOVO DRIVE, RIGHT INTO N1 SOUTH INTO N1 NORTH, OFF-RAMP INTO GREYSTON DRIVE, TURN RIGHT INTO GREYSTON DRIVE, PROCEED TO RAUTENBACH STREET, LEFT INTO FOX STREET, RIGHT INTO THORA CRESENT, LEFT MAIN PRETORIA ROAD, RIGHT INTO 4TH STREET IN MALBORO, RIGHT INTO 1ST AVENUE, LEFT INTO VASCO DA GAMA, RIGHT INTO 16TH AVENUE, RIGHT INTO SELBOURNE STREET INTO 15 TH AVENUE MAIN TAXI RANK.

- 7.1.1.4. ALEXANDRA MAIN TAXI RANK @ 15TH AVENUE (Origin), KEMPTON PARK STATION TAXI RANK (Destination) -GPCOJATA0309(1001KI1001K610051479)FROM ALEXANDRA MAIN TAXI RANK AT 15TH AVENUE, TURN RIGHT INTO ROOSEVELT ROAD, RIGHT INTO WATT STREET, INTO PAN AFRICA TAXI RANK, RIGHT INTO 2ND STREET, TURN LEFT INTO LONDON ROAD, RIGHT INTO CANNING ROAD, PROCEED INTO MAIN ROAD, PROCEED INTO WORDSWORTH ROAD, TURN LEFT INTO MODDERFONTEIN ROAD, CURVE RIGHT INTO JOHANNESBURG ROAD, PROCEED INTO CENTENARY ROAD, LEFT INTO HIGH STREET, LEFT INTO BLOEMFONTEIN AVENUE, INTO BUS AND TAXI TERMINALS IN MODDERFONTEIN, RETURN BACK INTO BLOEMFONTIEN AVENUE, VIA HIGH STREET, VIA FOUNDERS VIEW (DROP OFF & PICK UP) LEFT INTO (R25) KEMPTON PARK PROCEED TO (M39) KEMPTON PARK, TURN LEFT INTO C.R. SWART STREET, TURN RIGHT INTO PRETORIA ROAD, TURN RIGHT INTO KEMPTON PARK TAXI RANK AND BACK, RETURN THE SAME ROUTE IN REVERSE.
- 7.1.1.5. ALEXANDRA MAIN TAXI RANK @ 15TH AVENUE (Origin), ALEXANDRA LOCAL OPERATIONS (Destination) -GPCOJATA0327(1001KI1001L900051483)FROM ALEXANDRA MAIN TAXI RANK AT 15TH AVENUE ALEXANDRA VIA THE FOLLOWING ROUTES TO PAN AFRICA: SELBOURNE STREET, INTO JOE NHLANHLA STREET, VASCO DA GAM, MALBORO, ROOSEVELT, EASTBANK, TSUTSUMANI VILLAGE AND LONDON ROAD, AND BACK INTO THE RANK AT 15TH AVENUE RANK, IN REVERSE.
- 7.1.1.6. ALEXANDRA MAIN TAXI RANK @ 15TH AVENUE (Origin), JOHANNESBURG TEMPORARY ALLOCATED TAXI RANK @ CNR ALBERT & DELVERS STREET (Destination) - GPCOJATA0324(1001KI1001L600051484)FROM ALEXANDRA MAIN TAXI RANK AT 15TH AVENUE, RIGHT INTO ROOSEVELDT STREET, RIGHT INTO WATT STREET INTO PAN AFRICA TAXI RANK, LEFT INTO 3RD STREET, RIGHT INTO WATT STREET, LEFT INTO MAIN PRETORIA ROAD, PROCEED TO LOUIS BOTHA AVENUE, PROCEED TO CLARENDON PLACE, PROCEED TO KLEIN STREET, PROCEED INTO VON WILLIEGH STREET, LEFT INTO JOHANNESBURG TEMPOARY ALLOCATED TAXI RANK @ CORNER OF ALBERT AND DELVERS STREET).

RETURN JOURNEY, WITH THE SAME ROUTE UP TO PAN AFRICA TAXI RANK, LEFT INTO 2ND STREET, PROCEED T0 SELBOURNE STREET, LEFT INTO 12TH AVENUE, RIGHT INTO SELBOURNE NORTH, RIGHT INTO 15TH AVENUE, LEFT INTO SELBOURNE, RIGHT INTO 18TH AVENUE, LEFT INTO ROOSEVELDT VIA EASTBANK, FAR EASTBANK, RIGHT INTO FAR EASTBANK DRIVE, LEFT INTO SOUTH AFRICA CRESCENT IN TSUTSUMANI VILLAGE, BACK USING SAME ROUTE TO 15TH AVENUE TAXI RANK.

7.1.1.7. ALEXANDRA MAIN TAXI RANK @ 15TH AVENUE (Origin), DOORNFONEIN BUS AND TAXI TERMINALS (RANK) (Destination) - GPCOJATA0314(1001KI1001KX00051488)FROM ALEXANDRA MAIN TAXI RANK AT 15TH AVENUE, TURN RIGHT INTO ROOSEVELDT, RIGHT INTO WATT STREET, PROCEED TO PAN AFRICA TAXI RANK TURN LEFT INTO 3RD STREET, TURN RIGHT INTO WATT STREET, TURN LEFT INTO MAIN PRETORIA ROAD PROCEED INTO LOUIS BOTHA AVENUE, TURN LEFT INTO JOE SLOVO DRIVE, LEFT INTO ST ANDREWS STREET, TURN RIGHT INTO BUS AND TAXI TERMINALS IN DOORFONTEIN.

RETURN JOURNEY: TURN RIGHT INTO CHARLES STREET, BACK INTO JOE SLOVO, RETURN JOUNEY AS DESCRIBED ABOVE IN REVERSE.

7.1.1.8. ALEXANDRA MAIN TAXI RANK @ 15TH AVENUE (Origin), SANDRINGHAM MAIN TAXI RANK (Destination) -GPCOJATA0312(1001KI1001KV00051489)FROM ALEXANDRA MAIN TAXI RANK AT 15TH AVENUE, TURN RIGHT INTO ROOSEVELDT, RIGHT INTO WATT STREET, TURN RIGHT INTO PAN AFRICA TAXI RANK, TURN RIGHT INTO 2ND STREET,TURN LEFT INTO JOHANNESBURG ROAD, PROCEED TO PRETORIA ROAD, LEFT INTO MODDERFONTEIN ROAD, PROCEED INTO GEORGE AVENUE, LEFT INTO ANNE STREET, INTO THE SANDRINGHAM MAIN TAXI RANK.

RETURN JOURNEY: SAME AS ROUTE VERIFIED BY KHUTHELE! (* TO BE COPIED AND PASTE)

7.1.1.9. ALEXANDRA MAIN TAXI RANK @ 15TH AVENUE (Origin), EDEN MALL MAIN TAXI RANK (EDENVALE) (Destination) - GPCOJATA0308(1001KI1001KQ00051490)FROM ALEXANDRA MAIN TAXI RANK AT 15TH AVENUE, TURN RIGHT INTO ROOSEVELDT, RIGHT INTO WATT STREET, VIA PAN AFRICA TAXI RANK. TURN RIGHT INTO 2NDSTREET, TURN LEFT INTO LONDON ROAD, RIGHT INTO CANNING AVENUE, PROCEED INTO MAIN ROAD, PROCEED INTO WORDSWORTH ROAD, LEFT INTO MODDERFONTEIN ROAD, RIGHT INTO M37 EDENVALE ROAD, LEFT INTO TERRACE ROAD, VIA SHAKA TAXI RANK, BACK INTO TERRACE ROAD, RIGHT INTO COLUMBUS STREET, PROCEED INTO FOUNTAIN ROAD, TURN LEFT INTO EDENVALE ROAD, OFF LOAD AND PICK UP AT EASTELEIGH TAXI RANK. PROCEED INTO EDENVALE ROAD, TURN LEFT INTO VOORTREKKER AVENUE, TURN LEFT INTO EDEN MALL TAXI RANK, TURN LEFT INTO THIRD STREET, RIGHT INTO VAN RIEBEECK AVENUE, IN RETURN USING THE SAME ROUTES INDICATED ABOVE. 7.1.1.1 JOHANNESBURG JACK MINCER TAXI RANK (Origin), Cresta Mall (Beyers Naude Street) (Destination) -GPCOJ(ATA)0348(1001YI1000EL00123462)FROM 15TH AVENUE TAXI RANK, LOAD, PROCEED INTO ROOSEVELT STREET, PROCEED INTO WATT STREET, PROCEED INTO PAN AFRICA TAXI RANK, PROCEED INTO OLD MAIN PRETORIA ROAD, PROCEED INTO LOUIS BOTHA AVENUE, TURN RIGHT INTO CORLETT DRIVE, TURN LEFT INTO OXFORD ROAD, TURN RIGHT INTO JILICOE DRIVE, TURN LEFT INTO JAN SMUTS AVENUE, TURN RIGHT INTO 7TH AVENUE, PROCEED PASS PARKHURST INTO TANA ROAD, TURN RIGHT INTO LINDEN ROAD, PROCEED INTO 3RD AVENUE, PROCEED AND PASS LINDEN, PROCEED INTO REPUBLIC ROAD, TURN LEFT INTO CRESTA SHOPPING CENTER PARKING AND RETURN

1) AOGPGP0110534 2) WM MTHIYAN	6701095675085 3) LINELANI TEA ROOM, BOX 80, ESHOWE, 3815
6	ALEXANDRA TAXI ASSOCIATION
4) not available New OL6)	5) 1 x 14 (Seating) Gazette Number: GPGWR294(NEW APPL) (30 Jun 2017)

7.1.) Proposed List of Routes

- 7.1.1.) Minibus taxi-type service
- 7.1.1.1. JOHANNESBURG JACK MINCER TAXI RANK (Origin), QUEENS (Parktown Estate) (Destination) -GPCOJATA0341(1001YI135KIH00058476)FROM JOHANNESBURG PARK CENTRAL / JACK MINCER TAXI RANK, LOAD, TURN RIGHT INTO TWIST STREET, TURN LEFT INTO CLARENDON PLACE, TURN LEFT INTO BOUNDARY ROAD, TURN LEFT INTO RIDGE ROAD, TURN RIGHT INTO YORK STREET, PROCEED INTO JUBILEE STREET, TURN RIGHT INTO QUEENS STREET, PROCEED TO JOHANNESBURG HOSPITAL TAXI RANK, DROP OFF AND LOAD.

RETURN ROUTE FROM JOHANNEBSURG HOSPITAL TAXI RANK, LOAD, TURN LEFT INTO JUBILEE STREET, PROCEED AND TURN LEFT INTO RIDGE ROAD, TURN RIGHT INTO BOUNDARY ROAD, TURN RIGHT INTO WILLIES ROAD, TURN LEFT INTO CLAIM STREET, TURN RIGHT INTO PLEIN STREET, PROCEED INTO JOHANNESBURG PARK CENTRAL TAXI RANK, DROP OFF AND LOAD.

- 7.1.1.2. JOHANNESBURG PARK CENTRAL TAXI RANK/JACK MINCER (Origin), NORWOOD BUS AND TAXI TERMINAL AT ATHOL AND HAMLIN STREET (Destination) - GPCOJATA0321(1001KS1001L300051464)FROM JOHANNESBURG PARK CENTRAL TAXI RANK/ JACK MINCER TAXI RANK, LEFT INTO TWIST STREET, INTO CLAREDON PLACE, LOUIS BOTHA, TURN LEFT INTO OSBORN DRIVE, TURN RIGHT INTO GRANT AVENUE, PROCEED INTO 6TH AVENUE, TURN RIGHT INTO NORWOOD SHOPPING CENTRE, BACK INTO 6TH AVENUE, TURN RIGHT INTO HAMLIN EXTENSION, TURN INTO BUS AND TAXI TERMINAL AT ATHOL ROAD, BACK INTO HAMLIN STREET, TURN RIGHT INTO SCOTTS STREET (OFF-LOAD & PICK UP PASSENGERS), BACK INTO HAMLIN STREET, INTO BUS & TAXI TERMINAL AND RETURN VIA THE SAME ROUTE IN REVERSE.
- 7.1.1.3. MIDRAND MAIN TAXI RANK @ HALFWAY HOUSE (Origin), BELLE OMBRE BUS AND TAXI TERMINUS (Destination) -GPCOJATA0307(1001KN1001KK10051469)FROM MIDRAND MAIN TAXI RANK, TURN RIGHT INTO MAIN STREET, TURN RIGHT INTO PRETORIA MAIN ROAD, TURN RIGHT INTO BRAKFONTEIN ROAD, PROCEED TO HIGHVELD CBD AREA, BACK INTO OLD JOHANNESBURG ROAD, TURN RIGHT INTO ROOIHUISKRAAL INTO THE SHOPPING COMPLEX, BACK INTO OLD JOHANNESBURG ROAD, VIA VALHALLA, PROCEED TO VOORTREKKER HOOGTE, INTO POTGIETER STREET, INTO BELLE OMBRE TAXI AND BUS TERMINALS. RETURN JOURNEY INTO SCHUBART STREET INTO THE SAME ROUTE DESCRIBED ABOVE.
- 7.1.1.4. MIDRAND MAIN TAXI RANK @ HALFWAY HOUSE (Origin), RIET-GAT TAXI RANK (MABOPANE) (Destination) -GPCOJATA0333(1001KN1001KJ10051470)FROM MIDRAND TAXI RANK, LOAD, TURN RIGHT INTO SOUTH STREET, tURN RIGHT INTO OLD PRETORIA MAIN ROAD, PROCEED STRAIGHT INTO VALLALA VOORTREKKER HOOGTER, PROCEED STRAIGHT INTO POTGIETER STREET, TURN LEFT BLOED STREET, TURN RIGHT INTO DF MALAN DRIVE WEST, TURN LEFT INTO R80 (MABOPANE HIGHWAY), PROCEED AND TURN LEFT INTO MABOPANE STATION REITGAT TAXI RANK, DROP OFF AND LOAD
- 7.1.1.5. MIDRAND MAIN TAXI RANK @ HALFWAY HOUSE (Origin), CENTURION TAXI RANK (Destination) -GPCOJATA0305(1001KN1001KT10051455)FROM HALFWAY TAXI RANK, RIGHT INTO OLD PRETORIA MAIN ROAD , RIGHT INTO BRAKFONTEIN ROAD, BACK INTO OLD JOHANNESBURG ROAD (R101), RIGHT INTO ROOIHUISKRAAL AVENUE INTO SHOPPING CENTRE , BACK INTO OLD JOHANNESBURG ROAD, RIGHT INTO SAREL BAARD STREET (M25), DROP OFF AND PICK UP AT VICKI DRIVE (CICULAR), BACK INTO SAREL STREET (M25), RIGHT INTO OLD JOHANNESBURG ROAD (R101), RIGHT INTO LENCHEN-AVENUE, PROCCED INTO LENCHEN-AVENUE NORTH, PROCEED INTO SUID STREET, LEFT INTO THE BUS AND TAXI TERMINAL IN CENTURION AND RETURN VIA THE SAME ROUTE IN REVERSE.

7.1.1.6. JOHANNESBURG PARK CENTRAL TAXI RANK/JACK MINCER (Origin), MIDRAND MAIN TAXI RANK @ HALFWAY HOUSE (Destination) - GPCOJATA0339(1001KS1001KN00051463)FROM JOHANNESBURG PARK CENTRAL TAXI RANK/ JACK MINCER IN NOORD STREET INTO TWIST STREET, INTO CLARENDON PLACE, INTO LOUIS BOTHA AVENUE, INTO HOUGHTON DRIVE, INTO N1 NORTH. RIGHT MALBORO DRIVE, LEFT INTO MAIN PRETORIA ROAD VIA KELVIN, RIGHT INTO GIBSON DRIVE, INTO BUCCLEUCH SHOPPING CENTRE, BACK INTO MAIN PRETORIA ROAD, RIGHT INTO WOODMEAD DRIVE, RIGHT INTO WOODMEAD SHOPPING CENTRE (OFF-LOAD & PICK-UP PASSENGERS), BACK INTO WOODMEAD DRIVE, TURN RIGHT INTO R564, WOODMEAD NORTH, TURN LEFT INTO MAIN PRETORIA ROAD, TURN LEFT INTO ALLANDALE DRIVE, TURN RIGHT INTO BEKKER STREET, INTO WATERFALL PARK (OFF-LOAD & PICK-UP PASSENGERS), PROCEED INTO VORNA VALLEY SHOPPING CENTRE, BACK INTO LEVER ROAD, PROCEED TO HALFWAY SHOPPING CENTRE, BACK TO LEVER ROAD, INTO MIDWAY SHOPPING CENTRE, PROCEED TO SUPER SPAR SHOPPING CENTRE, PROCEED TO CARLSWALD SURBURB, BACK INTO LEVER ROAD, PROCEED TO MIDWAY SHOPPING CENTRE, PROCEED INTO VODA WORLD, THEN PROCEED TO NOORDWYK SHOPPING CENTRE, BACK INTO LEVER ROAD, INTO LE ROUX AVE, VIA CENETARY CENTRE, INTO GRAND CENTRAL (OFF-LOAD & PICK UP PASSENGERS), BACK INTO RICHARDS AVENUE, VIA GALLAGER ESTATE, TURN INTO MAIN PRETORIA ROAD, INTO HALFWAY HOUSE TAXI RANK, TURN RIGHT INTO MAIN PRETORIA ROAD VIA CROWTHRONE, BACK INTO MAIN PRETORIA ROAD, INTO COOPERATE PARK INDUSTRY, BACK TO PRETORIA ROAD INTO COOPERATES PARK NORTH, TURN RIGHT INTO SAMRAND PARK, TURN LEFT INTO OLIEVENHOUTBOSCH VIA KOSMOSDAL INDUSTRY (PICK UP & OFF-LOAD), INTO SAMRAND INDUSTRIAL AREA, BACK WITH THE SAME ROUTE TO JOHANNESBURG IN REVERSE.

1) AOGPGP0110571 2) F Buthelezi 5107020436083 5

4) not available New OL

6)

7.1.) Proposed List of Routes

- 7.1.1.) Minibus taxi-type service
- 7.1.1.1. RANDBURG MALL TAXI RANK @ JAN SMUTS & HENDRICK VERWOERD DRIVE (Origin), JOHANNESBURG PARK CENTRAL TAXI RANK/JACK MINCER (Destination) - GPCOJATA0340(1001L81001KS00051471)FROM RANDBURG MALL TAXI RANK AT JAN SMUTS AND HENDRICK VERWOERD AVENUES, TURN RIGHT INTO JAN SMUTS AVENUE, LEFT INTO WELLS AVENUE, PROCEED INTO MAIN AVENUE, RIGHT INTO 4TH AVENUE, PROCEED INTO 7TH AVENUE, LEFT INTO NEW TOWN AVENUE, VIA KILLARNEY, RIGHT INTO JOE SLOVO DRIVE, PROCEED INTO HOUGHTON DRIVE, RIGHT INTO LOUIS BOTHA AVENUE, TURN LEFT INTO CLAIM STREET, TURN RIGHT INTO PLEIN STREET INTO JACK MINCER/PARK CENTRAL TAXI RANK.

RETURN JOURNEY: LEFT INTO TWIST STREET, RIGHT INTO CLAREDON PLACE, THEN FOLLOW THE ROUTE AS ABOVE.

3) P.O BOX 12, NKANDLA, KZN, 3855 ALEXANDRA

2017)

GPGWR294(NEW APPL) (30 Jun

TAXI ASSOCIATION

5) 1 x 14 (Seating)

Gazette Number:

- 7.1.1.2. JOHANNESBURG PARK CENTRAL TAXI RANK/JACK MINCER (Origin), RANDBURG MAIN TAXI RANK @ HOMESTEAD ROAD (Destination) - GPCOJATA0325(1001KS1001L700051457)FROM JOHANNESBURG PARK CENTRAL TAXI RANK, LEFT INTO TWIST STREET PROCEED INTO EMPIRE ROAD, RIGHT INTO JAN SMUTS AVENUE, LEFT INTO RANDBURG TAXI RANK (OFF-LOAD), BACK INTO JAN SMUTS, RIGHT INTO HENDRICK VERWOERD DRIVE, LEFT INTO HOMESTEAD TAXI RANK (OFF-LOAD), BACK INTO HENDRICK VERWOERD INTO MAIN ROAD, TURN LEFT INTO WILLIAM NICOL, INTO SLOWNS SHOPPING CENTRE, BACK INTO WILLIAM NICOL, RIGHT INTO PETER PLACE, INTO HOMESTEAD TAXI RANK. RETURN WITH THE SAME ROUTE AS ABOVE
- 7.1.1.3. JOHANNESBURG PARK CENTRAL TAXI RANK/JACK MINCER (Origin), SANDTON MAIN TAXI RANK @ 5TH STREET (Destination) - GPCOJATA0329(1001KS1001KU00051458)FROM JOHANNESBURG PARK CENTRAL TAXI RANK, LEFT INTO TWIST STREET, RIGHT CLARENDON PLACE, PROCEED TO LOUIS BOTHA, LEFT HOUGHTON DRIVE, PROCEED TO JOE SLOVO DRIVE TURN INTO RIGHT 2ND STREET, LEFT INTO WEST STREET, PROCEED INTO CENTRAL STREET, RIGHT INTO KRUGER STREET, LEFT INTO ATHOL OAKLANDS, VIA BERNAM, LEFT INTO CORLETT DRIVE, RIGHT INTO RUDD, VIA ILLOVO, INTO RIVONIA ROAD, LEFT INTO WITKOPPEN, INTO CAMBRIDGE ROAD IN PETERVALE. BACK TO SANDTON MAIN TAXI RANK AT 5TH STREET AND BACK IN THE SAME ROUTE IN REVERSE.
- 7.1.1.4. JOHANNESBURG PARK CENTRAL TAXI RANK/JACK MINCER (Origin), CENTURION TAXI RANK (Destination) -GPCOJATA0310(1001KS1001KT10051459)FROM JOHANNESBURG PARK CENTRAL TAXI RANK, LEFT INTO TWIST STREET, TURN RIGHT CLARENDON PLACE, PROCEED INTO LOUIS BOTHA AVENUE, LEFT INTO

HOUGHTON DRIVE, PROCEED TO JOE SLOVO DRIVE PROCEED INTO N1 NORTH, RIGHT INTO OLIFANTSFONTEIN OFF RAMP, LEFT INTO OLD PRETORIA ROAD, RIGHT BRAKFONTEIN ROAD, PROCEED INTO HIGHVELD CBD AREA, BACK INTO OLD PRETORIA ROAD, BACK INTO OLD JOHANESSBURG ROAD, RIGHT INTO ROOIHUIS KRAAL AVE INTO THE SHOPPING COMPLEX, BACK INTO OLD JOHANNESBURG ROAD R101, RIGHT INTO SAREL BAAND STREET, M25, PROCEED VICKI DRIVE (CICULAR), SAREL STREET (M25), RIGHT INTO OLD JOHANESSBURG ROAD, (R101), RIGHT INTO LENCHEN AVENUE, NORTH, SUID STREET, TO CENTURION EXISTING TAXI RANK AND RETURN VIA THE SAME ROUTE.

7.1.1.5. JOHANNESBURG PARK CENTRAL TAXI RANK/JACK MINCER (Origin), WATERFRONT/AVENTURA GOLF MAIN TAXI RANK (Destination) - GPCOJATA0318(1001KS1001L100051460)FROM JOHANNESBURG PARK CENTRAL TAXI RANK, LEFT INTO TWIST, PROCEED TO CLAREDON PLACE, PROCEED TO EMPIRE ROAD, RIGHT INTO JAN SMUTS, LEFT INTO REPUBLIC ROAD, LEFT INTO WATER FRONT SHOPPING CENTRE (AVENTURA GOLF MAIN TAXI RANK).

RETURN: THE SAME ROUTE IN REVERSE UP TO EMPIRE ROAD, RIGHT INTO CLAREDON PLACE, RIGHT INTO CLAIM STREET, RIGHT INTO PLEIN STREETINTO JACK MINCER TAXI RANK

7.1.1.6. JOHANNESBURG PARK CENTRAL TAXI RANK/JACK MINCER (Origin), BRYANSTON TEMPORARY ALLOCATED TAXI RANK (Destination) - GPCOJATA0317(1001KS1001L000051461)FROM JOHANNESBURG PARK CENTRAL TAXI RANK, TURN LEFT INTO TWIST STREET, INTO EMPIRE ROAD, RIGHT INTO JAN SMUTS AVENUE, RIGHT INTO WILLIAM NICOL HIGHWAY, INTO BRYANSTON SHOPPING CENTRE TEMPORARY ALLOCATED TAXI RANK AT CORNER HOBART ROAD AND WILLIAM NICOL HIGHWAY.

RETURN: INTO WILLIAM NICOL, VIA SILOWNS BACK INT WILLIAM NICOL, INTO JAN SMUTS, LEFT INTO EMPIRE, RIGHT INTO CLAIM STREET, AND RIGHT INTO PLEIN STREET INTO PARK CENTRAL.

- 7.1.1.7. JOHANNESBURG PARK CENTRAL TAXI RANK/JACK MINCER (Origin), MIDRAND MAIN TAXI RANK @ HALFWAY HOUSE (Destination) - GPCOJATA0339(1001KS1001KN00051463)FROM JOHANNESBURG PARK CENTRAL TAXI RANK/ JACK MINCER IN NOORD STREET INTO TWIST STREET, INTO CLARENDON PLACE, INTO LOUIS BOTHA AVENUE, INTO HOUGHTON DRIVE, INTO N1 NORTH, RIGHT MALBORO DRIVE, LEFT INTO MAIN PRETORIA ROAD VIA KELVIN, RIGHT INTO GIBSON DRIVE, INTO BUCCLEUCH SHOPPING CENTRE, BACK INTO MAIN PRETORIA ROAD, RIGHT INTO WOODMEAD DRIVE, RIGHT INTO WOODMEAD SHOPPING CENTRE (OFF-LOAD & PICK-UP PASSENGERS), BACK INTO WOODMEAD DRIVE, TURN RIGHT INTO R564, WOODMEAD NORTH, TURN LEFT INTO MAIN PRETORIA ROAD, TURN LEFT INTO ALLANDALE DRIVE, TURN RIGHT INTO BEKKER STREET, INTO WATERFALL PARK (OFF-LOAD & PICK-UP PASSENGERS), PROCEED INTO VORNA VALLEY SHOPPING CENTRE, BACK INTO LEVER ROAD, PROCEED TO HALFWAY SHOPPING CENTRE, BACK TO LEVER ROAD, INTO MIDWAY SHOPPING CENTRE, PROCEED TO SUPER SPAR SHOPPING CENTRE, PROCEED TO CARLSWALD SURBURB, BACK INTO LEVER ROAD, PROCEED TO MIDWAY SHOPPING CENTRE, PROCEED INTO VODA WORLD, THEN PROCEED TO NOORDWYK SHOPPING CENTRE, BACK INTO LEVER ROAD, INTO LE ROUX AVE, VIA CENETARY CENTRE, INTO GRAND CENTRAL (OFF-LOAD & PICK UP PASSENGERS), BACK INTO RICHARDS AVENUE, VIA GALLAGER ESTATE, TURN INTO MAIN PRETORIA ROAD, INTO HALFWAY HOUSE TAXI RANK, TURN RIGHT INTO MAIN PRETORIA ROAD VIA CROWTHRONE, BACK INTO MAIN PRETORIA ROAD, INTO COOPERATE PARK INDUSTRY, BACK TO PRETORIA ROAD INTO COOPERATES PARK NORTH, TURN RIGHT INTO SAMRAND PARK, TURN LEFT INTO OLIEVENHOUTBOSCH VIA KOSMOSDAL INDUSTRY (PICK UP & OFF-LOAD), INTO SAMRAND INDUSTRIAL AREA, BACK WITH THE SAME ROUTE TO JOHANNESBURG IN REVERSE.
- 7.1.1.8. JOHANNESBURG PARK CENTRAL TAXI RANK/JACK MINCER (Origin), NORWOOD BUS AND TAXI TERMINAL AT ATHOL AND HAMLIN STREET (Destination) - GPCOJATA0321(1001KS1001L300051464)FROM JOHANNESBURG PARK CENTRAL TAXI RANK/ JACK MINCER TAXI RANK, LEFT INTO TWIST STREET, INTO CLAREDON PLACE, LOUIS BOTHA, TURN LEFT INTO OSBORN DRIVE, TURN RIGHT INTO GRANT AVENUE, PROCEED INTO 6TH AVENUE, TURN RIGHT INTO NORWOOD SHOPPING CENTRE, BACK INTO 6TH AVENUE, TURN RIGHT INTO HAMLIN EXTENSION, TURN INTO BUS AND TAXI TERMINAL AT ATHOL ROAD, BACK INTO HAMLIN STREET, TURN RIGHT INTO SCOTTS STREET (OFF-LOAD & PICK UP PASSENGERS), BACK INTO HAMLIN STREET, INTO BUS & TAXI TERMINAL AND RETURN VIA THE SAME ROUTE IN REVERSE.
- 7.1.1.9. JOHANNESBURG PARK CENTRAL TAXI RANK/JACK MINCER (Origin), FOURWAYS SHOPPING CENTRE MAIN TAXI RANK (Destination) - GPCOJATA0338(1001KS1001LE00051466)FROM JOHANNESBURG PARK CENTRAL TAXI RANK/ JACK MINCER, TURN LEFT INTO TWIST STREET, TURN RIGHT INTO CLAREDON PLACE, PROCEED TO LOUIS BOTHA AVENUE, TURN LEFT INTO HOUGHTON DRIVE, PROCEED TO JOE SLOVO DRIVE, INTO N1 NORTH, PROCEED TO BEN SCHOEMAN INTO ROODEPOORT HIGHWAY, TURN LEFT R511 WILLIAM NICOL DRIVE, TURN SLOWNS SHOPPING CENTER, BACK INTO WILLIAM NICOL, LEFT INTO KING FISCHER STREET, INTO DOUGLASDALE SHOPPING CENTRE, BACK INTO WILLIAM NICOL, TURN RIGHT INTO MONTE CASINO BULARVARD, INTO TAXI RANK AT MONTE CASINO (OFF-LOADING & PICK UP PASSENGERS), TURN LEFT INTO

WITTENKOPEN ROAD, RIGHT INTO PINELOPE STREET, INTO FOURWAYS CROSSING SHOPPING CENTRE, LEFT INTO WILLIAM NICOL, INTO GRAIGAVON STREET, INTO FOURWAY SHOPPING CENTRE (OFF-LOADING PASSENGERS), PROCEED TO ROOS STREET, TURN RIGHT INTO URANIUM STREET, RIGHT INTO LONEHILL BULAVARD INTO LONHILLE SHOPPING CENTRE, INTO TAXI LOADING BAY,

RETURN JOURNEY:

TURN RIGHT INTO LONEHILLE BOULEVARD, TURN LEFT INTO MAIN ROAD LEFT INTO ZINNIA ROAD INTO CASTLE KAYALAMI. BACK INTO MAIN ROAD. TURN RIGHT INTO WITKOPPEN ROAD, RIGHT INTO WILLIAM NICOL, AND LEFT INTO GRAIGAVON INTO FOURWAYS TAXI RANK. BACK TO JOHANNESBURG USING THE SAME ROUTE.

7.1.1.1 JOHANNESBURG PARK CENTRAL TAXI RANK/JACK MINCER (Origin), SANDTON MAIN TAXI RANK @ 5TH STREET (Destination) - GPCOJATA0328(1001KS1001KU00051467)FROM JOHANNESBURG PARK CENTRAL TAXI RANK/ JACK MINCER, TURN LEFT INTO TWIST, TURN RIGHT INTO CLARENDEN PLACE, PROCEED TO LOUIS BOTHA AVENUE, LEFT INTO HOUGHTON DRIVE INTO JOE SLOVO DRIVE, TURN RIGHT INTO NEWTON ROAD, TURN LEFT WEST STREET, PROCEED STRAIGHT INTO CENTRAL STREET. TURN RIGHT INTO PRETORIA STREET VIA OAKLANDS, LEFT INTO KRUGER STREET, TURN LEFT INTO ATHOL OAKLANDS ROADS VIA BERNAM, TURN LEFT INTO CENTRAL AVENUE, TURN RIGHT INTO RIVONIA ROAD. LEFT INTO SANDTON TAXI RANK, BACK INTO RIVONIA ROAD, TURN LEFT INTO GRAYSTON DRIVE, TURN RIGHT INTO 11TH STREET IN BENMORE. VIA PARKMORE BUS AND TAXI TERMINAL, PROCEED TO PARKMORE GARDERNS, TURN RIGHT INTO OLYMPIA AVENUE, PROCEED INTO COLERAINE DRIVE TURN LEFT INTO BALLYCLARE DRIVE, RIGHT INTO RIVER CLUB SHOPPING CETRE, LFET INTO COLERAINE DRIVE, TURN LEFT INTO SUMMIT DRIVE INTO RIVERSIDE SHOPING CENTRE, BACK INTO BRYNSTON DRIVE, BACK INTO SUMMIT DRIVE VIA MORNING SHOPPING CENTRE, PROCEED TO MORNING SIDE MANOR, BACK INTO RIVONIA ROAD, RIGHT INTO RIVONIA BOULERVARD, LEFT INTO 12TH STREET, PETER VALE BACK INTO RIVONIA ROAD, LEFT INTO WITKOPEN, R564, LEFT INTO CAMBRIDGE BUSINESS PARK, INTO CAMBRIDGE ROAD INTO PETER VALE, TURN RIGHT INTO PAULSHOF PROCEED TO UMHLANGA AVENUE, LEFT INTO WITKOPEN ROAD(R564), LEFT INTO RIVONIA ROAD, PROCEED TO LEEUKOP GOLF COURSE.RETURN TO LEEUKOP ROAD INTO THE SHOPPING CENTER, INTO RIVONIA ROAD, LEFT INTO WITKOPEN, LEFT INTO NANYUKI ROAD INT SUNNINGHILL BUSINNES PARK, BACK INTO NANYUKI ROAD INTO BOLLING AVENUE, INTO GALOR MANOR, RIGHT INTO GALOR MANOR SHOPPING CENTER, BACK INTO BOLLING ROAD, STRAIGHT INTO KRAMER VILLE CBD AREA, PROCEED TO CATHRINE STREET, INTO 5TH STREET TAXI RANK IN SANDTON.

 AOGPGP0110641 2) S.S NYANDENI 6112065758085 3) 20 AVENUE ROOM 149, ALEXANDRA, JHB, 2090 ALEXANDRA TAXI ASSOCIATION 4) not available New OL 5) 1 x 15 (Seating) Gazette Number: GPGWR294(NEW APPL) (30 Jun 2017) 				
6) Gazette Number: GPGWR294(NEW APPL) (30 Jun	1) AOGPGP0110641 2) S.S NYANDENI 6112065758085 9			
	 4) not available 6) 	New OL	, (),	GPGWR294(NEW APPL) (30 Jun

7.1.) Proposed List of Routes

7.1.1.) Minibus taxi-type service

- 7.1.1.1. JOHANNESBURG PARK CENTRAL TAXI RANK/JACK MINCER (Origin), LIMBRO PARK BUSINESS CENTRE TEMPORARY ALLOCATED TAXI RANK (Destination) - GPCOJATA0313(1001KS1001KW00051462)FROM JOHANNESBURG PARK CENTRAL TAXI RANK, TURN RIGHT INTO TWIST, CLAREDON PLACE, LOUIS BOTHA AVENUE, RIGHT INTO DUNNATOR, HATHORN, LEFT VILJOEN, JOSEPH AVENUE, ATHOL, JOHANESSBURG ROAD. LEFT INTO 2ND STREET, CORLET DRIVE, VAN DER LINDE, CANNING ROAD, MAIN ROAD, SHAKESPEARE ROAD, RIGHT VICTORIA ROAD, LEFT INTO SHERDIDAN ROAD, RIGHT INTO LONDON ROAD, LEFT INTO 1ST ROAD, LEFT INTO 2ND AVENUE, RIGHT INTO 3RD ROAD, LEFT INTO MALBORO ROAD, RIGHT INTO LIMBRO PARK BUSINESS CENTRE TEMPORARY ALLOCATED TAXI RANK AND RETURN WITH THE SAME ROUTE IN REVERSE.
- 7.1.1.2. JOHANNESBURG PARK CENTRAL TAXI RANK/JACK MINCER (Origin), NORWOOD BUS AND TAXI TERMINAL AT ATHOL AND HAMLIN STREET (Destination) - GPCOJATA0321(1001KS1001L300051464)FROM JOHANNESBURG PARK CENTRAL TAXI RANK/ JACK MINCER TAXI RANK, LEFT INTO TWIST STREET, INTO CLAREDON PLACE, LOUIS BOTHA, TURN LEFT INTO OSBORN DRIVE, TURN RIGHT INTO GRANT AVENUE, PROCEED INTO 6TH AVENUE, TURN RIGHT INTO NORWOOD SHOPPING CENTRE, BACK INTO 6TH AVENUE, TURN RIGHT INTO HAMLIN EXTENSION, TURN INTO BUS AND TAXI TERMINAL AT ATHOL ROAD, BACK INTO HAMLIN STREET, TURN RIGHT INTO SCOTTS STREET (OFF-LOAD & PICK UP PASSENGERS), BACK INTO HAMLIN STREET, INTO BUS & TAXI TERMINAL AND RETURN VIA THE SAME ROUTE IN REVERSE.

7.1.1.3. ALEXANDRA MAIN TAXI RANK @ 15TH AVENUE (Origin), NATALSPRUIT HOSPITAL TAXI RANK IN KATLEHONG (Destination) - GPCOJATA0323(1001KI1001L510051478)FROM ALEXANDRA MAIN TAXI RANK @ 15TH AVENUE, TURN RIGHT INTO ROOSEVELT, TURN RIGHT INTO WATT STREET, TURN LEFT INTO 2ND STREET, TURN INTO PAN AFRICA TAXI RANK, TURN LEFT INTO LONDON ROAD, TURN RIGHT INTO CANNING ROAD, INTO MAIN ROAD THEN PROCEED TO WORDSWORTH ROAD, TURN LEFT INTO MODDERFONTEIN ROAD, LEFT INTO N3, LEFT INTO R103, INTO REEF ROAD, INTO MASAKHANE STREET, INTO KGOTSO STREET, RIGHT INTO NATALSPRUIT TAXI RANK IN KATLEHONG.

RETURN JOURNEY: FROM KATLEHONG WITH THE SAME ROUTE UP TO PAN AFRICA TAXI RANK, LEFT INTO SECOND STREET, RIGHT INTO SELBOURNE STREET, LEFT INTO 12TH AVENUE, RIGHT INTO SELBOURNE NORTH, RIGHT INTO 15TH AVENUE, LEFT INTO SELBOURNE, RIGHT INTO 18TH AVENUE, LEFT INTO ROOSEVELDT VIA FAR EASTBANK, RIGHT INTO FAR EASTBANK DRIVE, LEFT INTO AFRICA STREET, INTO SOUTH AFIRICA CRESCENT INTO TSUTSUMANI VILLAGE AND RETURN TO 15TH AVENUE TAXI RANK.

7.1.1.4. ALEXANDRA MAIN TAXI RANK @ 15TH AVENUE (Origin), JOHANNESBURG PARK CENTRAL TAXI RANK/JACK MINCER (Destination) - GPCOJATA0326(1001KI1001KS00051476)FROM ALEXANDRA MAIN TAXI RANK @ 15TH AVENUE, RIGHT INTO ROOSEVELDT, RIGHT INTO WATT STREET INTO PAN AFRICA TAXI RANK, LEFT INTO 3RD STREET, RIGHT INTO WATT STREET, LEFT INTO MAIN PRETORIA ROAD PROCEED INTO LOUIS BOTHA AVENUE VIA BALFOUR SHOPPING CENTRE VIA ORANGE GROVE VIA YEOVILLE PROCEED TO CLAREDON PLACE PROCEED TO KLEIN STREET, LEFT INTO BREE STREET, LEFT INTO TWIST STREET INTO JACK MINCER/PARK CENTRAL TAXI RANK.

RETURN JOURNEY: TURN LEFT INTO TWIST INTO CLAREDON PLACE THEN USE THE SAME ROUTE AS ABOVE.

ALTERNATIVE RETURN JOURNEY:

FROM JACK MINCER, LEFT INTO TWIST, TURN RIGHT INTO CLAREDON PLACE, PROCEED TO LOUIS BOTHA, TURN LEFT INTO HOUGHTON DRIVE, PROCEED TO JOE SLOVO DRIVE, RIGHT INTO N1 SOUTH INTO N1 NORTH, OFF-RAMP INTO GREYSTON DRIVE, TURN RIGHT INTO GREYSTON DRIVE, PROCEED TO RAUTENBACH STREET, LEFT INTO FOX STREET, RIGHT INTO THORA CRESENT, LEFT MAIN PRETORIA ROAD, RIGHT INTO 4TH STREET IN MALBORO, RIGHT INTO 1ST AVENUE, LEFT INTO VASCO DA GAMA, RIGHT INTO 16TH AVENUE, RIGHT INTO SELBOURNE STREET INTO 15 TH AVENUE MAIN TAXI RANK.

7.1.1.5. ALEXANDRA MAIN TAXI RANK @ 15TH AVENUE (Origin), DOORNFONEIN BUS AND TAXI TERMINALS (RANK) (Destination) - GPCOJATA0314(1001KI1001KX00051488)FROM ALEXANDRA MAIN TAXI RANK AT 15TH AVENUE, TURN RIGHT INTO ROOSEVELDT, RIGHT INTO WATT STREET, PROCEED TO PAN AFRICA TAXI RANK TURN LEFT INTO 3RD STREET, TURN RIGHT INTO WATT STREET, TURN LEFT INTO MAIN PRETORIA ROAD PROCEED INTO LOUIS BOTHA AVENUE, TURN LEFT INTO JOE SLOVO DRIVE, LEFT INTO ST ANDREWS STREET, TURN RIGHT INTO BUS AND TAXI TERMINALS IN DOORFONTEIN.

RETURN JOURNEY: TURN RIGHT INTO CHARLES STREET, BACK INTO JOE SLOVO, RETURN JOUNEY AS DESCRIBED ABOVE IN REVERSE.

7.1.1.6. ALEXANDRA MAIN TAXI RANK @ 15TH AVENUE (Origin), JOHANNESBURG TEMPORARY ALLOCATED TAXI RANK @ CNR ALBERT & DELVERS STREET (Destination) - GPCOJATA0324(1001KI1001L600051484)FROM ALEXANDRA MAIN TAXI RANK AT 15TH AVENUE, RIGHT INTO ROOSEVELDT STREET, RIGHT INTO WATT STREET INTO PAN AFRICA TAXI RANK, LEFT INTO 3RD STREET, RIGHT INTO WATT STREET, LEFT INTO MAIN PRETORIA ROAD, PROCEED TO LOUIS BOTHA AVENUE, PROCEED TO CLARENDON PLACE, PROCEED TO KLEIN STREET, PROCEED INTO VON WILLIEGH STREET, LEFT INTO JOHANNESBURG TEMPOARY ALLOCATED TAXI RANK @ CORNER OF ALBERT AND DELVERS STREET).

RETURN JOURNEY, WITH THE SAME ROUTE UP TO PAN AFRICA TAXI RANK, LEFT INTO 2ND STREET, PROCEED TO SELBOURNE STREET, LEFT INTO 12TH AVENUE, RIGHT INTO SELBOURNE NORTH, RIGHT INTO 15TH AVENUE, LEFT INTO SELBOURNE, RIGHT INTO 18TH AVENUE, LEFT INTO ROOSEVELDT VIA EASTBANK, FAR EASTBANK, RIGHT INTO FAR EASTBANK DRIVE, LEFT INTO SOUTH AFRICA CRESCENT IN TSUTSUMANI VILLAGE, BACK USING SAME ROUTE TO 15TH AVENUE TAXI RANK.

7.1.1.7. ALEXANDRA MAIN TAXI RANK @ 15TH AVENUE (Origin), ALEXANDRA LOCAL OPERATIONS (Destination) -GPCOJATA0327(1001KI1001L900051483)FROM ALEXANDRA MAIN TAXI RANK AT 15TH AVENUE ALEXANDRA VIA THE FOLLOWING ROUTES TO PAN AFRICA: SELBOURNE STREET, INTO JOE NHLANHLA STREET, VASCO DA GAM, MALBORO, ROOSEVELT, EASTBANK, TSUTSUMANI VILLAGE AND LONDON ROAD, AND BACK INTO THE RANK AT 15TH AVENUE RANK, IN REVERSE. 7.1.1.8. JOHANNESBURG JACK MINCER TAXI RANK (Origin), QUEENS (Parktown Estate) (Destination) -GPCOJATA0341(1001YI135KIH00058476)FROM JOHANNESBURG PARK CENTRAL / JACK MINCER TAXI RANK, LOAD, TURN RIGHT INTO TWIST STREET, TURN LEFT INTO CLARENDON PLACE, TURN LEFT INTO BOUNDARY ROAD, TURN LEFT INTO RIDGE ROAD, TURN RIGHT INTO YORK STREET, PROCEED INTO JUBILEE STREET, TURN RIGHT INTO QUEENS STREET, PROCEED TO JOHANNESBURG HOSPITAL TAXI RANK, DROP OFF AND LOAD.

RETURN ROUTE FROM JOHANNEBSURG HOSPITAL TAXI RANK, LOAD, TURN LEFT INTO JUBILEE STREET, PROCEED AND TURN LEFT INTO RIDGE ROAD, TURN RIGHT INTO BOUNDARY ROAD, TURN RIGHT INTO WILLIES ROAD, TURN LEFT INTO CLAIM STREET, TURN RIGHT INTO PLEIN STREET, PROCEED INTO JOHANNESBURG PARK CENTRAL TAXI RANK, DROP OFF AND LOAD.

1) AOGPGP0110642 2) S.S NYANDENI 6112065758085	3) 20 AVENUE ROOM 149, ALEXANDRA, JHB, 2090	
0	ALEXANDRA TAXI ASSOCIATION	
4) not available New OL6)	5) 1 x 15 (Seating) Gazette Number: GPGWR294(NEW APPL) (30 Jun 2017)	

7.1.) Proposed List of Routes

- 7.1.1.) Minibus taxi-type service
- 7.1.1.1. JOHANNESBURG JACK MINCER TAXI RANK (Origin), QUEENS (Parktown Estate) (Destination) -GPCOJATA0341(1001YI135KIH00058476)FROM JOHANNESBURG PARK CENTRAL / JACK MINCER TAXI RANK, LOAD, TURN RIGHT INTO TWIST STREET, TURN LEFT INTO CLARENDON PLACE, TURN LEFT INTO BOUNDARY ROAD, TURN LEFT INTO RIDGE ROAD, TURN RIGHT INTO YORK STREET, PROCEED INTO JUBILEE STREET, TURN RIGHT INTO QUEENS STREET, PROCEED TO JOHANNESBURG HOSPITAL TAXI RANK, DROP OFF AND LOAD.

RETURN ROUTE FROM JOHANNEBSURG HOSPITAL TAXI RANK, LOAD, TURN LEFT INTO JUBILEE STREET, PROCEED AND TURN LEFT INTO RIDGE ROAD, TURN RIGHT INTO BOUNDARY ROAD, TURN RIGHT INTO WILLIES ROAD, TURN LEFT INTO CLAIM STREET, TURN RIGHT INTO PLEIN STREET, PROCEED INTO JOHANNESBURG PARK CENTRAL TAXI RANK, DROP OFF AND LOAD.

- 7.1.1.2. ALEXANDRA MAIN TAXI RANK @ 15TH AVENUE (Origin), ALEXANDRA LOCAL OPERATIONS (Destination) -GPCOJATA0327(1001KI1001L900051483)FROM ALEXANDRA MAIN TAXI RANK AT 15TH AVENUE ALEXANDRA VIA THE FOLLOWING ROUTES TO PAN AFRICA: SELBOURNE STREET, INTO JOE NHLANHLA STREET, VASCO DA GAM, MALBORO, ROOSEVELT, EASTBANK, TSUTSUMANI VILLAGE AND LONDON ROAD, AND BACK INTO THE RANK AT 15TH AVENUE RANK, IN REVERSE.
- 7.1.1.3. ALEXANDRA MAIN TAXI RANK @ 15TH AVENUE (Origin), JOHANNESBURG TEMPORARY ALLOCATED TAXI RANK @ CNR ALBERT & DELVERS STREET (Destination) - GPCOJATA0324(1001KI1001L600051484)FROM ALEXANDRA MAIN TAXI RANK AT 15TH AVENUE, RIGHT INTO ROOSEVELDT STREET, RIGHT INTO WATT STREET INTO PAN AFRICA TAXI RANK, LEFT INTO 3RD STREET, RIGHT INTO WATT STREET, LEFT INTO MAIN PRETORIA ROAD, PROCEED TO LOUIS BOTHA AVENUE, PROCEED TO CLARENDON PLACE, PROCEED TO KLEIN STREET, PROCEED INTO VON WILLIEGH STREET, LEFT INTO JOHANNESBURG TEMPOARY ALLOCATED TAXI RANK @ CORNER OF ALBERT AND DELVERS STREET).

RETURN JOURNEY, WITH THE SAME ROUTE UP TO PAN AFRICA TAXI RANK, LEFT INTO 2ND STREET, PROCEED TO SELBOURNE STREET, LEFT INTO 12TH AVENUE, RIGHT INTO SELBOURNE NORTH, RIGHT INTO 15TH AVENUE, LEFT INTO SELBOURNE, RIGHT INTO 18TH AVENUE, LEFT INTO ROOSEVELDT VIA EASTBANK, FAR EASTBANK, RIGHT INTO FAR EASTBANK DRIVE, LEFT INTO SOUTH AFRICA CRESCENT IN TSUTSUMANI VILLAGE, BACK USING SAME ROUTE TO 15TH AVENUE TAXI RANK.

7.1.1.4. ALEXANDRA MAIN TAXI RANK @ 15TH AVENUE (Origin), DOORNFONEIN BUS AND TAXI TERMINALS (RANK) (Destination) - GPCOJATA0314(1001KI1001KX00051488)FROM ALEXANDRA MAIN TAXI RANK AT 15TH AVENUE, TURN RIGHT INTO ROOSEVELDT, RIGHT INTO WATT STREET, PROCEED TO PAN AFRICA TAXI RANK TURN LEFT INTO 3RD STREET, TURN RIGHT INTO WATT STREET, TURN LEFT INTO MAIN PRETORIA ROAD PROCEED INTO LOUIS BOTHA AVENUE, TURN LEFT INTO JOE SLOVO DRIVE, LEFT INTO ST ANDREWS STREET, TURN RIGHT INTO BUS AND TAXI TERMINALS IN DOORFONTEIN.

RETURN JOURNEY: TURN RIGHT INTO CHARLES STREET, BACK INTO JOE SLOVO, RETURN JOUNEY AS

DESCRIBED ABOVE IN REVERSE.

- 7.1.1.5. JOHANNESBURG PARK CENTRAL TAXI RANK/JACK MINCER (Origin), LIMBRO PARK BUSINESS CENTRE TEMPORARY ALLOCATED TAXI RANK (Destination) - GPCOJATA0332(1001KS1001KW00051456)FROM JCK MINCER PARK CENTRAL TAXI RANK, TURN LEFT INTO TWIST, TURN RIGHT INTO CLARANDON PLACE, PROCEED INTO LOUI BOTHA AVE, TURN RIGHT INTO HATHON STREET, TURNLEFT INTO JOSEPH STREET, TURN RIGHT INTO ATHOL, TURN LEFT INTO JHB ROAD, TURN LEFT MODDERFONTEIN ROAD, TURN LEFT WORDSWORTH STREET, TURN RIGHT INTO SHAKESPEAR STREET,
- 7.1.1.6. ALEXANDRA MAIN TAXI RANK @ 15TH AVENUE (Origin), JOHANNESBURG PARK CENTRAL TAXI RANK/JACK MINCER (Destination) - GPCOJATA0326(1001KI1001KS00051476)FROM ALEXANDRA MAIN TAXI RANK @ 15TH AVENUE, RIGHT INTO ROOSEVELDT, RIGHT INTO WATT STREET INTO PAN AFRICA TAXI RANK, LEFT INTO 3RD STREET, RIGHT INTO WATT STREET, LEFT INTO MAIN PRETORIA ROAD PROCEED INTO LOUIS BOTHA AVENUE VIA BALFOUR SHOPPING CENTRE VIA ORANGE GROVE VIA YEOVILLE PROCEED TO CLAREDON PLACE PROCEED TO KLEIN STREET, LEFT INTO BREE STREET, LEFT INTO TWIST STREET INTO JACK MINCER/PARK CENTRAL TAXI RANK.

RETURN JOURNEY: TURN LEFT INTO TWIST INTO CLAREDON PLACE THEN USE THE SAME ROUTE AS ABOVE.

ALTERNATIVE RETURN JOURNEY:

FROM JACK MINCER, LEFT INTO TWIST, TURN RIGHT INTO CLAREDON PLACE, PROCEED TO LOUIS BOTHA, TURN LEFT INTO HOUGHTON DRIVE, PROCEED TO JOE SLOVO DRIVE, RIGHT INTO N1 SOUTH INTO N1 NORTH, OFF-RAMP INTO GREYSTON DRIVE, TURN RIGHT INTO GREYSTON DRIVE, PROCEED TO RAUTENBACH STREET, LEFT INTO FOX STREET, RIGHT INTO THORA CRESENT, LEFT MAIN PRETORIA ROAD, RIGHT INTO 4TH STREET IN MALBORO, RIGHT INTO 1ST AVENUE, LEFT INTO VASCO DA GAMA, RIGHT INTO 16TH AVENUE, RIGHT INTO SELBOURNE STREET INTO 15 TH AVENUE MAIN TAXI RANK.

7.1.1.7. ALEXANDRA MAIN TAXI RANK @ 15TH AVENUE (Origin), NATALSPRUIT HOSPITAL TAXI RANK IN KATLEHONG (Destination) - GPCOJATA0323(1001KI1001L510051478)FROM ALEXANDRA MAIN TAXI RANK @ 15TH AVENUE, TURN RIGHT INTO ROOSEVELT, TURN RIGHT INTO WATT STREET, TURN LEFT INTO 2ND STREET, TURN INTO PAN AFRICA TAXI RANK, TURN LEFT INTO LONDON ROAD, TURN RIGHT INTO CANNING ROAD, INTO MAIN ROAD THEN PROCEED TO WORDSWORTH ROAD, TURN LEFT INTO MODDERFONTEIN ROAD, LEFT INTO N3, LEFT INTO R103, INTO REEF ROAD, INTO MASAKHANE STREET, INTO KGOTSO STREET, RIGHT INTO NATALSPRUIT TAXI RANK IN KATLEHONG.

RETURN JOURNEY: FROM KATLEHONG WITH THE SAME ROUTE UP TO PAN AFRICA TAXI RANK, LEFT INTO SECOND STREET, RIGHT INTO SELBOURNE STREET, LEFT INTO 12TH AVENUE, RIGHT INTO SELBOURNE NORTH, RIGHT INTO 15TH AVENUE, LEFT INTO SELBOURNE, RIGHT INTO 18TH AVENUE, LEFT INTO ROOSEVELDT VIA FAR EASTBANK, RIGHT INTO FAR EASTBANK DRIVE, LEFT INTO AFRICA STREET, INTO SOUTH AFIRICA CRESCENT INTO TSUTSUMANI VILLAGE AND RETURN TO 15TH AVENUE TAXI RANK.

1) AOGPGP01106	87 2) JL HOBYANI 6003225532082	3) 94 3R
0		ALEXA
not available	New OL	5) 1 x 14 (

4) not available

- 6)

RD AVE, ALEXANDRA, JOHANNESBURG, 2090 ANDRA TAXI ASSOCIATION 5) 1 x 14 (Seating) Gazette Number: GPGWR294(NEW APPL) (30 Jun 2017)

- 7.1.) Proposed List of Routes
- 7.1.1.) Minibus taxi-type service
- 7.1.1.1. JOHANNESBURG PARK CENTRAL TAXI RANK/JACK MINCER (Origin), LIMBRO PARK BUSINESS CENTRE TEMPORARY ALLOCATED TAXI RANK (Destination) - GPCOJATA0332(1001KS1001KW00051456)FROM JCK MINCER PARK CENTRAL TAXI RANK, TURN LEFT INTO TWIST, TURN RIGHT INTO CLARANDON PLACE, PROCEED INTO LOUI BOTHA AVE, TURN RIGHT INTO HATHON STREET, TURNLEFT INTO JOSEPH STREET, TURN RIGHT INTO ATHOL, TURN LEFT INTO JHB ROAD, TURN LEFT MODDERFONTEIN ROAD, TURN LEFT WORDSWORTH STREET, TURN RIGHT INTO SHAKESPEAR STREET,
- 7.1.1.2. JOHANNESBURG PARK CENTRAL TAXI RANK/JACK MINCER (Origin), LIMBRO PARK BUSINESS CENTRE TEMPORARY ALLOCATED TAXI RANK (Destination) - GPCOJATA0313(1001KS1001KW00051462)FROM JOHANNESBURG PARK CENTRAL TAXI RANK, TURN RIGHT INTO TWIST, CLAREDON PLACE, LOUIS BOTHA AVENUE, RIGHT INTO DUNNATOR, HATHORN, LEFT VILJOEN, JOSEPH AVENUE, ATHOL, JOHANESSBURG ROAD. LEFT INTO 2ND STREET, CORLET DRIVE, VAN DER LINDE, CANNING ROAD, MAIN ROAD, SHAKESPEARE ROAD, RIGHT VICTORIA ROAD, LEFT INTO SHERDIDAN ROAD, RIGHT INTO LONDON ROAD, LEFT INTO 1ST

ROAD, LEFT INTO 2ND AVENUE, RIGHT INTO 3RD ROAD, LEFT INTO MALBORO ROAD, RIGHT INTO LIMBRO PARK BUSINESS CENTRE TEMPORARY ALLOCATED TAXI RANK AND RETURN WITH THE SAME ROUTE IN REVERSE.

- 7.1.1.3. JOHANNESBURG PARK CENTRAL TAXI RANK/JACK MINCER (Origin), NORWOOD BUS AND TAXI TERMINAL AT ATHOL AND HAMLIN STREET (Destination) - GPCOJATA0321(1001KS1001L300051464)FROM JOHANNESBURG PARK CENTRAL TAXI RANK/ JACK MINCER TAXI RANK, LEFT INTO TWIST STREET, INTO CLAREDON PLACE, LOUIS BOTHA, TURN LEFT INTO OSBORN DRIVE, TURN RIGHT INTO GRANT AVENUE, PROCEED INTO 6TH AVENUE, TURN RIGHT INTO NORWOOD SHOPPING CENTRE, BACK INTO 6TH AVENUE, TURN RIGHT INTO HAMLIN EXTENSION, TURN INTO BUS AND TAXI TERMINAL AT ATHOL ROAD, BACK INTO HAMLIN STREET, TURN RIGHT INTO SCOTTS STREET (OFF-LOAD & PICK UP PASSENGERS), BACK INTO HAMLIN STREET, INTO BUS & TAXI TERMINAL AND RETURN VIA THE SAME ROUTE IN REVERSE.
- 7.1.1.4. JOHANNESBURG PARK CENTRAL TAXI RANK/JACK MINCER (Origin), MODDERFONTEIN BUS AND TAXI TERMINUS (Destination) - GPCOJATA0322(1001KS1001L400051465)FROM JOHANNESBURG PARK CENTRAL TAXI RANK/ JACK MINCER, TURN LEFT INTO TWIST STREET AND TURN RIGHT INTO CLARENDON PLACE JOINING LOUIS BOTHA AVENUE. PROCEEDING TO ORANGE GROVE AND RIGHT INTO DUNNATOR STREET, LEFT INTO HATHORN STREET STRAIGHT INTO GEORGE AVENUE AND RIGHT INTO CLUB STREET, RIGHT INTO 8TH AVENUE, RIGHT INTO 4TH STREET, TURN LEFT INTO VAN RIEBEECK IN EDENVALE AND PROCEED WITH VAN RIEBEECK STREET, TURN RIGHT INTO GREENSTONE SHOPPING CENTRE, BACK INTO EDENVALE ROAD THEN PROCEED LONGMEADOW BUSSINESS PARK (OFF-LOAD AND LOAD PASSENGERS AT EAST CIRCLE), TURN LEFT INTO MODDERFONTEIN ROAD, (R25), CURVE LEFT INTO JOHANNESBURG ROAD, PROCEEDING INTO CANRENARY STREET, LEFT HIGH STREET, LEFT AGAIN INTO BLOEMFONTEIN AVENUE, UP TO MODDERFONTEIN BUS AND TAXI TERMINUS.

RETURN JOURNEY: BACK INTO BLOEFONTEIN AVENUE, INTO GEORGE STREET, RIGHT INTO MODDERFONTEIN ROAD (R25) CIRCLE, INTO FOUNDERS VIEW BUSINESS INDUSTRY, BACK INTO MODDERFONTEIN ROAD (R25) INTO THE SAME ROUTE DESCRIBED ABOVE TO JOHANNESBURG.

7.1.1.5. ALEXANDRA MAIN TAXI RANK @ 15TH AVENUE (Origin), JOHANNESBURG PARK CENTRAL TAXI RANK/JACK MINCER (Destination) - GPCOJATA0326(1001KI1001KS00051476)FROM ALEXANDRA MAIN TAXI RANK @ 15TH AVENUE, RIGHT INTO ROOSEVELDT, RIGHT INTO WATT STREET INTO PAN AFRICA TAXI RANK, LEFT INTO 3RD STREET, RIGHT INTO WATT STREET, LEFT INTO MAIN PRETORIA ROAD PROCEED INTO LOUIS BOTHA AVENUE VIA BALFOUR SHOPPING CENTRE VIA ORANGE GROVE VIA YEOVILLE PROCEED TO CLAREDON PLACE PROCEED TO KLEIN STREET, LEFT INTO BREE STREET, LEFT INTO TWIST STREET INTO JACK MINCER/PARK CENTRAL TAXI RANK.

RETURN JOURNEY: TURN LEFT INTO TWIST INTO CLAREDON PLACE THEN USE THE SAME ROUTE AS ABOVE.

ALTERNATIVE RETURN JOURNEY:

FROM JACK MINCER, LEFT INTO TWIST, TURN RIGHT INTO CLAREDON PLACE, PROCEED TO LOUIS BOTHA, TURN LEFT INTO HOUGHTON DRIVE, PROCEED TO JOE SLOVO DRIVE, RIGHT INTO N1 SOUTH INTO N1 NORTH, OFF-RAMP INTO GREYSTON DRIVE, TURN RIGHT INTO GREYSTON DRIVE, PROCEED TO RAUTENBACH STREET, LEFT INTO FOX STREET, RIGHT INTO THORA CRESENT, LEFT MAIN PRETORIA ROAD, RIGHT INTO 4TH STREET IN MALBORO, RIGHT INTO 1ST AVENUE, LEFT INTO VASCO DA GAMA, RIGHT INTO 16TH AVENUE, RIGHT INTO SELBOURNE STREET INTO 15 TH AVENUE MAIN TAXI RANK.

7.1.1.6. ALEXANDRA MAIN TAXI RANK @ 15TH AVENUE (Origin), NATALSPRUIT HOSPITAL TAXI RANK IN KATLEHONG (Destination) - GPCOJATA0323(1001KI1001L510051478)FROM ALEXANDRA MAIN TAXI RANK @ 15TH AVENUE, TURN RIGHT INTO ROOSEVELT, TURN RIGHT INTO WATT STREET, TURN LEFT INTO 2ND STREET, TURN INTO PAN AFRICA TAXI RANK, TURN LEFT INTO LONDON ROAD, TURN RIGHT INTO CANNING ROAD, INTO MAIN ROAD THEN PROCEED TO WORDSWORTH ROAD, TURN LEFT INTO MODDERFONTEIN ROAD, LEFT INTO N3, LEFT INTO R103, INTO REEF ROAD, INTO MASAKHANE STREET, INTO KGOTSO STREET, RIGHT INTO NATALSPRUIT TAXI RANK IN KATLEHONG.

RETURN JOURNEY: FROM KATLEHONG WITH THE SAME ROUTE UP TO PAN AFRICA TAXI RANK, LEFT INTO SECOND STREET, RIGHT INTO SELBOURNE STREET, LEFT INTO 12TH AVENUE, RIGHT INTO SELBOURNE NORTH, RIGHT INTO 15TH AVENUE, LEFT INTO SELBOURNE, RIGHT INTO 18TH AVENUE, LEFT INTO ROOSEVELDT VIA FAR EASTBANK, RIGHT INTO FAR EASTBANK DRIVE, LEFT INTO AFRICA STREET, INTO SOUTH AFIRICA CRESCENT INTO TSUTSUMANI VILLAGE AND RETURN TO 15TH AVENUE TAXI RANK.

7.1.1.7. ALEXANDRA MAIN TAXI RANK @ 15TH AVENUE (Origin), ALEXANDRA LOCAL OPERATIONS (Destination) -GPCOJATA0327(1001KI1001L900051483)FROM ALEXANDRA MAIN TAXI RANK AT 15TH AVENUE ALEXANDRA VIA

THE FOLLOWING ROUTES TO PAN AFRICA: SELBOURNE STREET, INTO JOE NHLANHLA STREET, VASCO DA GAM, MALBORO, ROOSEVELT, EASTBANK, TSUTSUMANI VILLAGE AND LONDON ROAD, AND BACK INTO THE RANK AT 15TH AVENUE RANK, IN REVERSE.

7.1.1.8. ALEXANDRA MAIN TAXI RANK @ 15TH AVENUE (Origin), JOHANNESBURG TEMPORARY ALLOCATED TAXI RANK @ CNR ALBERT & DELVERS STREET (Destination) - GPCOJATA0324(1001KI1001L600051484)FROM ALEXANDRA MAIN TAXI RANK AT 15TH AVENUE, RIGHT INTO ROOSEVELDT STREET, RIGHT INTO WATT STREET INTO PAN AFRICA TAXI RANK, LEFT INTO 3RD STREET, RIGHT INTO WATT STREET, LEFT INTO MAIN PRETORIA ROAD, PROCEED TO LOUIS BOTHA AVENUE, PROCEED TO CLARENDON PLACE, PROCEED TO KLEIN STREET, PROCEED INTO VON WILLIEGH STREET, LEFT INTO JOHANNESBURG TEMPOARY ALLOCATED TAXI RANK @ CORNER OF ALBERT AND DELVERS STREET).

RETURN JOURNEY, WITH THE SAME ROUTE UP TO PAN AFRICA TAXI RANK, LEFT INTO 2ND STREET, PROCEED T0 SELBOURNE STREET, LEFT INTO 12TH AVENUE, RIGHT INTO SELBOURNE NORTH, RIGHT INTO 15TH AVENUE, LEFT INTO SELBOURNE, RIGHT INTO 18TH AVENUE, LEFT INTO ROOSEVELDT VIA EASTBANK, FAR EASTBANK, RIGHT INTO FAR EASTBANK DRIVE, LEFT INTO SOUTH AFRICA CRESCENT IN TSUTSUMANI VILLAGE, BACK USING SAME ROUTE TO 15TH AVENUE TAXI RANK.

7.1.1.9. ALEXANDRA MAIN TAXI RANK @ 15TH AVENUE (Origin), DOORNFONEIN BUS AND TAXI TERMINALS (RANK) (Destination) - GPCOJATA0314(1001KI1001KX00051488)FROM ALEXANDRA MAIN TAXI RANK AT 15TH AVENUE, TURN RIGHT INTO ROOSEVELDT, RIGHT INTO WATT STREET, PROCEED TO PAN AFRICA TAXI RANK TURN LEFT INTO 3RD STREET, TURN RIGHT INTO WATT STREET, TURN LEFT INTO MAIN PRETORIA ROAD PROCEED INTO LOUIS BOTHA AVENUE, TURN LEFT INTO JOE SLOVO DRIVE, LEFT INTO ST ANDREWS STREET, TURN RIGHT INTO BUS AND TAXI TERMINALS IN DOORFONTEIN.

RETURN JOURNEY: TURN RIGHT INTO CHARLES STREET, BACK INTO JOE SLOVO, RETURN JOUNEY AS DESCRIBED ABOVE IN REVERSE.

7.1.1.1 JOHANNESBURG JACK MINCER TAXI RANK (Origin), QUEENS (Parktown Estate) (Destination) -GPCOJATA0341(1001YI135KIH00058476)FROM JOHANNESBURG PARK CENTRAL / JACK MINCER TAXI RANK, LOAD, TURN RIGHT INTO TWIST STREET, TURN LEFT INTO CLARENDON PLACE, TURN LEFT INTO BOUNDARY ROAD, TURN LEFT INTO RIDGE ROAD, TURN RIGHT INTO YORK STREET, PROCEED INTO JUBILEE STREET, TURN RIGHT INTO QUEENS STREET, PROCEED TO JOHANNESBURG HOSPITAL TAXI RANK, DROP OFF AND LOAD.

RETURN ROUTE FROM JOHANNEBSURG HOSPITAL TAXI RANK, LOAD, TURN LEFT INTO JUBILEE STREET, PROCEED AND TURN LEFT INTO RIDGE ROAD, TURN RIGHT INTO BOUNDARY ROAD, TURN RIGHT INTO WILLIES ROAD, TURN LEFT INTO CLAIM STREET, TURN RIGHT INTO PLEIN STREET, PROCEED INTO JOHANNESBURG PARK CENTRAL TAXI RANK, DROP OFF AND LOAD.

1)	1) AOGPGP0110689 2) MS NGUBANE 5508155310086 6		3) 3003 SUNTER FAIR, NO. 1 LILY AVENUE ALE ALEXANDRA, JOHANNESBURG, 2001 ALEXANDRA TAXI ASSOCIATION	
4)) not available	New OL	5) 1 x 13 (Seating)	•
6))		Gazette Number:	GPGWR294(NEW APPL) (30 Jun 2017)

- 7.1.) Proposed List of Routes
- 7.1.1.) Minibus taxi-type service
- 7.1.1.1. JOHANNESBURG JACK MINCER TAXI RANK (Origin), QUEENS (Parktown Estate) (Destination) -GPCOJATA0341(1001YI135KIH00058476)FROM JOHANNESBURG PARK CENTRAL / JACK MINCER TAXI RANK, LOAD, TURN RIGHT INTO TWIST STREET, TURN LEFT INTO CLARENDON PLACE, TURN LEFT INTO BOUNDARY ROAD, TURN LEFT INTO RIDGE ROAD, TURN RIGHT INTO YORK STREET, PROCEED INTO JUBILEE STREET, TURN RIGHT INTO QUEENS STREET, PROCEED TO JOHANNESBURG HOSPITAL TAXI RANK, DROP OFF AND LOAD.

RETURN ROUTE

FROM JOHANNEBSURG HOSPITAL TAXI RANK, LOAD, TURN LEFT INTO JUBILEE STREET, PROCEED AND TURN LEFT INTO RIDGE ROAD, TURN RIGHT INTO BOUNDARY ROAD, TURN RIGHT INTO WILLIES ROAD, TURN LEFT INTO CLAIM STREET, TURN RIGHT INTO PLEIN STREET, PROCEED INTO JOHANNESBURG PARK CENTRAL TAXI RANK, DROP OFF AND LOAD.

7.1.1.2. ALEXANDRA MAIN TAXI RANK @ 15TH AVENUE (Origin), JOHANNESBURG PARK CENTRAL TAXI RANK/JACK MINCER (Destination) - GPCOJATA0326(1001KI1001KS00051476)FROM ALEXANDRA MAIN TAXI RANK @ 15TH AVENUE, RIGHT INTO ROOSEVELDT, RIGHT INTO WATT STREET INTO PAN AFRICA TAXI RANK, LEFT INTO 3RD STREET, RIGHT INTO WATT STREET, LEFT INTO MAIN PRETORIA ROAD PROCEED INTO LOUIS BOTHA AVENUE VIA BALFOUR SHOPPING CENTRE VIA ORANGE GROVE VIA YEOVILLE PROCEED TO CLAREDON PLACE PROCEED TO KLEIN STREET, LEFT INTO BREE STREET, LEFT INTO TWIST STREET INTO JACK MINCER/PARK CENTRAL TAXI RANK.

RETURN JOURNEY: TURN LEFT INTO TWIST INTO CLAREDON PLACE THEN USE THE SAME ROUTE AS ABOVE.

ALTERNATIVE RETURN JOURNEY:

FROM JACK MINCER, LEFT INTO TWIST, TURN RIGHT INTO CLAREDON PLACE, PROCEED TO LOUIS BOTHA, TURN LEFT INTO HOUGHTON DRIVE, PROCEED TO JOE SLOVO DRIVE, RIGHT INTO N1 SOUTH INTO N1 NORTH, OFF-RAMP INTO GREYSTON DRIVE, TURN RIGHT INTO GREYSTON DRIVE, PROCEED TO RAUTENBACH STREET, LEFT INTO FOX STREET, RIGHT INTO THORA CRESENT, LEFT MAIN PRETORIA ROAD, RIGHT INTO 4TH STREET IN MALBORO, RIGHT INTO 1ST AVENUE, LEFT INTO VASCO DA GAMA, RIGHT INTO 16TH AVENUE, RIGHT INTO SELBOURNE STREET INTO 15 TH AVENUE MAIN TAXI RANK.

7.1.1.3. ALEXANDRA MAIN TAXI RANK @ 15TH AVENUE (Origin), DOORNFONEIN BUS AND TAXI TERMINALS (RANK) (Destination) - GPCOJATA0314(1001KI1001KX00051488)FROM ALEXANDRA MAIN TAXI RANK AT 15TH AVENUE, TURN RIGHT INTO ROOSEVELDT, RIGHT INTO WATT STREET, PROCEED TO PAN AFRICA TAXI RANK TURN LEFT INTO 3RD STREET, TURN RIGHT INTO WATT STREET, TURN LEFT INTO MAIN PRETORIA ROAD PROCEED INTO LOUIS BOTHA AVENUE, TURN LEFT INTO JOE SLOVO DRIVE, LEFT INTO ST ANDREWS STREET, TURN RIGHT INTO BUS AND TAXI TERMINALS IN DOORFONTEIN.

RETURN JOURNEY: TURN RIGHT INTO CHARLES STREET, BACK INTO JOE SLOVO, RETURN JOUNEY AS DESCRIBED ABOVE IN REVERSE.

- 7.1.1.4. ALEXANDRA MAIN TAXI RANK @ 15TH AVENUE (Origin), ALEXANDRA LOCAL OPERATIONS (Destination) -GPCOJATA0327(1001KI1001L900051483)FROM ALEXANDRA MAIN TAXI RANK AT 15TH AVENUE ALEXANDRA VIA THE FOLLOWING ROUTES TO PAN AFRICA: SELBOURNE STREET, INTO JOE NHLANHLA STREET, VASCO DA GAM, MALBORO, ROOSEVELT, EASTBANK, TSUTSUMANI VILLAGE AND LONDON ROAD, AND BACK INTO THE RANK AT 15TH AVENUE RANK, IN REVERSE.
- 7.1.1.5. ALEXANDRA MAIN TAXI RANK @ 15TH AVENUE (Origin), JOHANNESBURG TEMPORARY ALLOCATED TAXI RANK @ CNR ALBERT & DELVERS STREET (Destination) - GPCOJATA0324(1001KI1001L600051484)FROM ALEXANDRA MAIN TAXI RANK AT 15TH AVENUE, RIGHT INTO ROOSEVELDT STREET, RIGHT INTO WATT STREET INTO PAN AFRICA TAXI RANK, LEFT INTO 3RD STREET, RIGHT INTO WATT STREET, LEFT INTO MAIN PRETORIA ROAD, PROCEED TO LOUIS BOTHA AVENUE, PROCEED TO CLARENDON PLACE, PROCEED TO KLEIN STREET, PROCEED INTO VON WILLIEGH STREET, LEFT INTO JOHANNESBURG TEMPOARY ALLOCATED TAXI RANK @ CORNER OF ALBERT AND DELVERS STREET).

RETURN JOURNEY, WITH THE SAME ROUTE UP TO PAN AFRICA TAXI RANK, LEFT INTO 2ND STREET, PROCEED T0 SELBOURNE STREET, LEFT INTO 12TH AVENUE, RIGHT INTO SELBOURNE NORTH, RIGHT INTO 15TH AVENUE, LEFT INTO SELBOURNE, RIGHT INTO 18TH AVENUE, LEFT INTO ROOSEVELDT VIA EASTBANK, FAR EASTBANK, RIGHT INTO FAR EASTBANK DRIVE, LEFT INTO SOUTH AFRICA CRESCENT IN TSUTSUMANI VILLAGE, BACK USING SAME ROUTE TO 15TH AVENUE TAXI RANK.

- 7.1.1.6. JOHANNESBURG PARK CENTRAL TAXI RANK/JACK MINCER (Origin), NORWOOD BUS AND TAXI TERMINAL AT ATHOL AND HAMLIN STREET (Destination) - GPCOJATA0321(1001KS1001L300051464)FROM JOHANNESBURG PARK CENTRAL TAXI RANK/ JACK MINCER TAXI RANK, LEFT INTO TWIST STREET, INTO CLAREDON PLACE, LOUIS BOTHA, TURN LEFT INTO OSBORN DRIVE, TURN RIGHT INTO GRANT AVENUE, PROCEED INTO 6TH AVENUE, TURN RIGHT INTO NORWOOD SHOPPING CENTRE, BACK INTO 6TH AVENUE, TURN RIGHT INTO HAMLIN EXTENSION, TURN INTO BUS AND TAXI TERMINAL AT ATHOL ROAD, BACK INTO HAMLIN STREET, TURN RIGHT INTO SCOTTS STREET (OFF-LOAD & PICK UP PASSENGERS), BACK INTO HAMLIN STREET, INTO BUS & TAXI TERMINAL AND RETURN VIA THE SAME ROUTE IN REVERSE.
- 7.1.1.7. JOHANNESBURG PARK CENTRAL TAXI RANK/JACK MINCER (Origin), MODDERFONTEIN BUS AND TAXI TERMINUS (Destination) - GPCOJATA0322(1001KS1001L400051465)FROM JOHANNESBURG PARK CENTRAL TAXI RANK/ JACK MINCER, TURN LEFT INTO TWIST STREET AND TURN RIGHT INTO CLARENDON PLACE JOINING

LOUIS BOTHA AVENUE. PROCEEDING TO ORANGE GROVE AND RIGHT INTO DUNNATOR STREET, LEFT INTO HATHORN STREET STRAIGHT INTO GEORGE AVENUE AND RIGHT INTO CLUB STREET, RIGHT INTO 8TH AVENUE, RIGHT INTO 4TH STREET, TURN LEFT INTO VAN RIEBEECK IN EDENVALE AND PROCEED WITH VAN RIEBEECK STREET, TURN RIGHT INTO GREENSTONE SHOPPING CENTRE, BACK INTO EDENVALE ROAD THEN PROCEED LONGMEADOW BUSSINESS PARK (OFF-LOAD AND LOAD PASSENGERS AT EAST CIRCLE), TURN LEFT INTO MODDERFONTEIN ROAD, (R25), CURVE LEFT INTO JOHANNESBURG ROAD, PROCEEDING INTO CANRENARY STREET, LEFT HIGH STREET, LEFT AGAIN INTO BLOEMFONTEIN AVENUE, UP TO MODDERFONTEIN BUS AND TAXI TERMINUS.

RETURN JOURNEY: BACK INTO BLOEFONTEIN AVENUE, INTO GEORGE STREET, RIGHT INTO MODDERFONTEIN ROAD (R25) CIRCLE, INTO FOUNDERS VIEW BUSINESS INDUSTRY, BACK INTO MODDERFONTEIN ROAD (R25) INTO THE SAME ROUTE DESCRIBED ABOVE TO JOHANNESBURG.

7.1.1.8. JOHANNESBURG PARK CENTRAL TAXI RANK/JACK MINCER (Origin), LIMBRO PARK BUSINESS CENTRE TEMPORARY ALLOCATED TAXI RANK (Destination) - GPCOJATA0313(1001KS1001KW00051462)FROM JOHANNESBURG PARK CENTRAL TAXI RANK, TURN RIGHT INTO TWIST, CLAREDON PLACE, LOUIS BOTHA AVENUE, RIGHT INTO DUNNATOR, HATHORN, LEFT VILJOEN, JOSEPH AVENUE, ATHOL, JOHANESSBURG ROAD. LEFT INTO 2ND STREET, CORLET DRIVE, VAN DER LINDE, CANNING ROAD, MAIN ROAD, SHAKESPEARE ROAD, RIGHT VICTORIA ROAD, LEFT INTO SHERDIDAN ROAD, RIGHT INTO LONDON ROAD, LEFT INTO 1ST ROAD, LEFT INTO 2ND AVENUE, RIGHT INTO 3RD ROAD, LEFT INTO MALBORO ROAD, RIGHT INTO LIMBRO PARK BUSINESS CENTRE TEMPORARY ALLOCATED TAXI RANK AND RETURN WITH THE SAME ROUTE IN REVERSE.

 1) AOGPGP0110689 2) MS NGUBANE 5508155310086
 3) 3003 SUNTER FAIR, NO. 1 LILY AVENUE ALE

 9
 ALEXANDRA, JOHANNESBURG, 2001 ALEXANDRA

 4) not available
 New OL
 5) 1 x 15 (Seating)

6)

7.1.) Proposed List of Routes

- 7.1.1.) Minibus taxi-type service
- 7.1.1.1. JOHANNESBURG PARK CENTRAL TAXI RANK/JACK MINCER (Origin), LIMBRO PARK BUSINESS CENTRE TEMPORARY ALLOCATED TAXI RANK (Destination) - GPCOJATA0313(1001KS1001KW00051462)FROM JOHANNESBURG PARK CENTRAL TAXI RANK, TURN RIGHT INTO TWIST, CLAREDON PLACE, LOUIS BOTHA AVENUE, RIGHT INTO DUNNATOR, HATHORN, LEFT VILJOEN, JOSEPH AVENUE, ATHOL, JOHANESSBURG ROAD. LEFT INTO 2ND STREET, CORLET DRIVE, VAN DER LINDE, CANNING ROAD, MAIN ROAD, SHAKESPEARE ROAD, RIGHT VICTORIA ROAD, LEFT INTO SHERDIDAN ROAD, RIGHT INTO LONDON ROAD, LEFT INTO 1ST ROAD, LEFT INTO 2ND AVENUE, RIGHT INTO 3RD ROAD, LEFT INTO MALBORO ROAD, RIGHT INTO LIMBRO PARK BUSINESS CENTRE TEMPORARY ALLOCATED TAXI RANK AND RETURN WITH THE SAME ROUTE IN REVERSE.

Gazette Number:

GPGWR294(NEW APPL) (30 Jun

2017)

7.1.1.2. JOHANNESBURG JACK MINCER TAXI RANK (Origin), QUEENS (Parktown Estate) (Destination) -GPCOJATA0341(1001YI135KIH00058476)FROM JOHANNESBURG PARK CENTRAL / JACK MINCER TAXI RANK, LOAD, TURN RIGHT INTO TWIST STREET, TURN LEFT INTO CLARENDON PLACE, TURN LEFT INTO BOUNDARY ROAD, TURN LEFT INTO RIDGE ROAD, TURN RIGHT INTO YORK STREET, PROCEED INTO JUBILEE STREET, TURN RIGHT INTO QUEENS STREET, PROCEED TO JOHANNESBURG HOSPITAL TAXI RANK, DROP OFF AND LOAD.

RETURN ROUTE

FROM JOHANNEBSURG HOSPITAL TAXI RANK, LOAD, TURN LEFT INTO JUBILEE STREET, PROCEED AND TURN LEFT INTO RIDGE ROAD, TURN RIGHT INTO BOUNDARY ROAD, TURN RIGHT INTO WILLIES ROAD, TURN LEFT INTO CLAIM STREET, TURN RIGHT INTO PLEIN STREET, PROCEED INTO JOHANNESBURG PARK CENTRAL TAXI RANK, DROP OFF AND LOAD.

7.1.1.3. ALEXANDRA MAIN TAXI RANK @ 15TH AVENUE (Origin), DOORNFONEIN BUS AND TAXI TERMINALS (RANK) (Destination) - GPCOJATA0314(1001KI1001KX00051488)FROM ALEXANDRA MAIN TAXI RANK AT 15TH AVENUE, TURN RIGHT INTO ROOSEVELDT, RIGHT INTO WATT STREET, PROCEED TO PAN AFRICA TAXI RANK TURN LEFT INTO 3RD STREET, TURN RIGHT INTO WATT STREET, TURN LEFT INTO MAIN PRETORIA ROAD PROCEED INTO LOUIS BOTHA AVENUE, TURN LEFT INTO JOE SLOVO DRIVE, LEFT INTO ST ANDREWS STREET, TURN RIGHT INTO BUS AND TAXI TERMINALS IN DOORFONTEIN.

RETURN JOURNEY: TURN RIGHT INTO CHARLES STREET, BACK INTO JOE SLOVO, RETURN JOUNEY AS DESCRIBED ABOVE IN REVERSE.

7.1.1.4. ALEXANDRA MAIN TAXI RANK @ 15TH AVENUE (Origin), NATALSPRUIT HOSPITAL TAXI RANK IN KATLEHONG (Destination) - GPCOJATA0323(1001KI1001L510051478)FROM ALEXANDRA MAIN TAXI RANK @ 15TH AVENUE, TURN RIGHT INTO ROOSEVELT, TURN RIGHT INTO WATT STREET, TURN LEFT INTO 2ND STREET, TURN INTO PAN AFRICA TAXI RANK, TURN LEFT INTO LONDON ROAD, TURN RIGHT INTO CANNING ROAD, INTO MAIN ROAD THEN PROCEED TO WORDSWORTH ROAD, TURN LEFT INTO MODDERFONTEIN ROAD, LEFT INTO N3, LEFT INTO R103, INTO REEF ROAD, INTO MASAKHANE STREET, INTO KGOTSO STREET, RIGHT INTO NATALSPRUIT TAXI RANK IN KATLEHONG.

RETURN JOURNEY: FROM KATLEHONG WITH THE SAME ROUTE UP TO PAN AFRICA TAXI RANK, LEFT INTO SECOND STREET, RIGHT INTO SELBOURNE STREET, LEFT INTO 12TH AVENUE, RIGHT INTO SELBOURNE NORTH, RIGHT INTO 15TH AVENUE, LEFT INTO SELBOURNE, RIGHT INTO 18TH AVENUE, LEFT INTO ROOSEVELDT VIA FAR EASTBANK, RIGHT INTO FAR EASTBANK DRIVE, LEFT INTO AFRICA STREET, INTO SOUTH AFIRICA CRESCENT INTO TSUTSUMANI VILLAGE AND RETURN TO 15TH AVENUE TAXI RANK.

- 7.1.1.5. ALEXANDRA MAIN TAXI RANK @ 15TH AVENUE (Origin), ALEXANDRA LOCAL OPERATIONS (Destination) -GPCOJATA0327(1001KI1001L900051483)FROM ALEXANDRA MAIN TAXI RANK AT 15TH AVENUE ALEXANDRA VIA THE FOLLOWING ROUTES TO PAN AFRICA: SELBOURNE STREET, INTO JOE NHLANHLA STREET, VASCO DA GAM, MALBORO, ROOSEVELT, EASTBANK, TSUTSUMANI VILLAGE AND LONDON ROAD, AND BACK INTO THE RANK AT 15TH AVENUE RANK, IN REVERSE.
- 7.1.1.6. ALEXANDRA MAIN TAXI RANK @ 15TH AVENUE (Origin), JOHANNESBURG TEMPORARY ALLOCATED TAXI RANK @ CNR ALBERT & DELVERS STREET (Destination) - GPCOJATA0324(1001KI1001L600051484)FROM ALEXANDRA MAIN TAXI RANK AT 15TH AVENUE, RIGHT INTO ROOSEVELDT STREET, RIGHT INTO WATT STREET INTO PAN AFRICA TAXI RANK, LEFT INTO 3RD STREET, RIGHT INTO WATT STREET, LEFT INTO MAIN PRETORIA ROAD, PROCEED TO LOUIS BOTHA AVENUE, PROCEED TO CLARENDON PLACE, PROCEED TO KLEIN STREET, PROCEED INTO VON WILLIEGH STREET, LEFT INTO JOHANNESBURG TEMPOARY ALLOCATED TAXI RANK @ CORNER OF ALBERT AND DELVERS STREET).

RETURN JOURNEY, WITH THE SAME ROUTE UP TO PAN AFRICA TAXI RANK, LEFT INTO 2ND STREET, PROCEED TO SELBOURNE STREET, LEFT INTO 12TH AVENUE, RIGHT INTO SELBOURNE NORTH, RIGHT INTO 15TH AVENUE, LEFT INTO SELBOURNE, RIGHT INTO 18TH AVENUE, LEFT INTO ROOSEVELDT VIA EASTBANK, FAR EASTBANK, RIGHT INTO FAR EASTBANK DRIVE, LEFT INTO SOUTH AFRICA CRESCENT IN TSUTSUMANI VILLAGE, BACK USING SAME ROUTE TO 15TH AVENUE TAXI RANK.

7.1.1.7. ALEXANDRA MAIN TAXI RANK @ 15TH AVENUE (Origin), JOHANNESBURG PARK CENTRAL TAXI RANK/JACK MINCER (Destination) - GPCOJATA0326(1001KI1001KS00051476)FROM ALEXANDRA MAIN TAXI RANK @ 15TH AVENUE, RIGHT INTO ROOSEVELDT, RIGHT INTO WATT STREET INTO PAN AFRICA TAXI RANK, LEFT INTO 3RD STREET, RIGHT INTO WATT STREET, LEFT INTO MAIN PRETORIA ROAD PROCEED INTO LOUIS BOTHA AVENUE VIA BALFOUR SHOPPING CENTRE VIA ORANGE GROVE VIA YEOVILLE PROCEED TO CLAREDON PLACE PROCEED TO KLEIN STREET, LEFT INTO BREE STREET, LEFT INTO TWIST STREET INTO JACK MINCER/PARK CENTRAL TAXI RANK.

RETURN JOURNEY: TURN LEFT INTO TWIST INTO CLAREDON PLACE THEN USE THE SAME ROUTE AS ABOVE.

ALTERNATIVE RETURN JOURNEY:

FROM JACK MINCER, LEFT INTO TWIST, TURN RIGHT INTO CLAREDON PLACE, PROCEED TO LOUIS BOTHA, TURN LEFT INTO HOUGHTON DRIVE, PROCEED TO JOE SLOVO DRIVE, RIGHT INTO N1 SOUTH INTO N1 NORTH, OFF-RAMP INTO GREYSTON DRIVE, TURN RIGHT INTO GREYSTON DRIVE, PROCEED TO RAUTENBACH STREET, LEFT INTO FOX STREET, RIGHT INTO THORA CRESENT, LEFT MAIN PRETORIA ROAD, RIGHT INTO 4TH STREET IN MALBORO, RIGHT INTO 1ST AVENUE, LEFT INTO VASCO DA GAMA, RIGHT INTO 16TH AVENUE, RIGHT INTO SELBOURNE STREET INTO 15 TH AVENUE MAIN TAXI RANK.

7.1.1.8. JOHANNESBURG PARK CENTRAL TAXI RANK/JACK MINCER (Origin), NORWOOD BUS AND TAXI TERMINAL AT ATHOL AND HAMLIN STREET (Destination) - GPCOJATA0321(1001KS1001L300051464)FROM JOHANNESBURG PARK CENTRAL TAXI RANK/ JACK MINCER TAXI RANK, LEFT INTO TWIST STREET, INTO CLAREDON PLACE, LOUIS BOTHA, TURN LEFT INTO OSBORN DRIVE, TURN RIGHT INTO GRANT AVENUE, PROCEED INTO 6TH AVENUE, TURN RIGHT INTO NORWOOD SHOPPING CENTRE, BACK INTO 6TH AVENUE, TURN RIGHT INTO HAMLIN EXTENSION, TURN INTO BUS AND TAXI TERMINAL AT ATHOL ROAD, BACK INTO HAMLIN STREET, TURN RIGHT INTO SCOTTS STREET (OFF-LOAD & PICK UP PASSENGERS), BACK INTO HAMLIN STREET, INTO BUS & TAXI TERMINAL AND RETURN VIA THE SAME ROUTE IN REVERSE.

3) 21 RHEIM STREET, DELVILLE, GERMISTON, 1401

GPGWR294(NEW APPL) (30 Jun

ALEXANDRA TAXI ASSOCIATION

2017)

5) 1 x 14 (Seating)

Gazette Number:

1) AOGPGP0110699 2) NJ ZITHA 6203125860084

4) not available New OL

6)

- 7.1.) Proposed List of Routes
- 7.1.1.) Minibus taxi-type service
- 7.1.1.1. ALEXANDRA MAIN TAXI RANK @ 15TH AVENUE (Origin), SANDTON MAIN TAXI RANK @ 5TH STREET (Destination) - GPCOJATA0331(1001KI1001KU00051436)FROM ALEXANDRA MAIN TAXI RANK @ 15TH AVENUE, TURN RIGHT INTO ROOSEVELDT, RIGHT INTO WATT STREET, INTO PAN AFRICA TAXI RANK, LEFT INTO 3RD STREET, TURN RIGHT INTO WATT STREET, LEFT INTO MAIN PRETORIA ROAD, TURN RIGHT ARKWRITE ROAD, PROCEED TO GRAYSTON DRIVE, TURN LEFT INTO KATHERINE STREET, TURN RIGHT INTO 5TH STREET TAXI RANK, LEFT INTO RIVONIA ROAD, TURN LEFT INTO WEST STREET, LEFT INTO GRAYSTON DRIVE, TURN RIGHT INTO 11TH AVENUE IN BENMORE, PROCEED INTO PARKMORE BUS TAXI TERMINALS, PROCEED TO PARKMORE GARDEN, TURN RIGHT INTO OLYMPIA AVENUE, PROCEED INTO CALORAIN DRIVE, TURN LEFT INTO BALLYCLARE DRIVE, RIGHT INTO RIVER CLUB SHOPPING CEBTRE, BACK INTO COLORANE DRIVE, LEFT INTO SUMMIT DRIVE, INTO BRYANSTON, TURN RIGHT INTO RIVERSIDE SHOPPING CENTRE, BACK INTO BRYNSTON DRIVE, INTO BRYNSTON SHOPPING CENTRE, BACK INTO BRYSTON DRIVE, INTO SUMMIT DIVE, INTO MORNING SIDE SHOPPING CENTRE, LEFT INTO RIVONIA ROAD VI AMORNING SIDE MANOR, INO RIVONIA BOULEVARD, BACK TO RIVONIA ROAD, LEFT INTO 12TH AVENUE, INTO PETERVALE SHOPPING CETRE, BACK INTO RIVONIA ROAD, LEFT INTO WITKOPEN ROAD, TURN RIGHT INTO PAULSHOF, BACK INTO WITKOPEN ROAD, TURN LEFT IN WILLIAM NICOL INOT MONTECASINO BOULEVARD, BACK IN WILLIAM NICOL DRIVE, VIA SLOWNS SHOPPING CENTER, BACK INTO WILLIAM NICOL, LEFT INTO KING FISHER STREET, PROCEED INTO DOUGLAS SHOPPING CENTRE, BACK INTO WILLIAM NICOL, LEFT INTO FOURWAY SHOPPING CENTRE, BACK INTO WILLIAM NICOL VIA FOURWAYS GARDEN VIA LONEHILL SHOPPING CENTRE, BACK INTO MAIN ROAD. LEFT INTO WITKOPEN, LEFT INTO SUNNINGHILL BUSINESS PARK, TURN BACK WITH NANYUKA STREET INTO BOWLING STREET INTO GALOR MANOR, INTO GALOR MANOR SHOPPING CENTRE, LEFT INTO KELVIN DRIVE, INTO WOODMEAD SHOPPING CENTRE, LEFT INTO MAIN PRETORIA ROAD, INTO GIBSON DRIVE, INTO BARKLEY SHOPPING CENTRE, INTO KELVIN SHOPPING CENTRE, BACK INTO MAIN PRETORIA, INTO WOODLANDS DRIVE, LEFT INTO BOWLING STREET, INTO KRAMERVILLE CBD AREA, INTO CATHRINE STREET, **RIGHT INTO 5TH STREET TAXI RANK**

RETURN WITH THE SAME ROUTE AS ABOVE IN REVERSE

- 7.1.1.2. ALEXANDRA MAIN TAXI RANK @ 15TH AVENUE (Origin), REEDS SHOPPING CENTRE IN ROOIHUISKRAAL (Destination) - GPCOJATA0303(1001KI1001KL10051454)FROM ALEXANDRA MAIN TAXI RANK AT 15TH AVENUE, TURN RIGHT INTO ROOSEVELT, TURN LEFT INTO WATT STREET VIA PAN AFRICA TAXI RANK, BACK INTO WATT STREET, TURN RIGHT INTO MAIN PRETORIA ROAD, TURN LEFT INTO MALBORO AVENUE, TURN RIGHT INTO N1 NORTH, TURN LEFT INTO ROOI HUISKRAAL OFF RAMP (121) OLD JOHANNESBURG ROAD (R101), TURN LEFT INTO UITSIG AVENUE, TURN LEFT INTO ROOI HUISKRAAL AVENUE, THE REEDS MALL TAXI RANK AND RETURN VIA THE SAME ROUTE IN REVERSE.
- 7.1.1.3. MIDRAND MAIN TAXI RANK @ HALFWAY HOUSE (Origin), CENTURION TAXI RANK (Destination) -GPCOJATA0305(1001KN1001KT10051455)FROM HALFWAY TAXI RANK, RIGHT INTO OLD PRETORIA MAIN ROAD , RIGHT INTO BRAKFONTEIN ROAD, BACK INTO OLD JOHANNESBURG ROAD (R101), RIGHT INTO ROOIHUISKRAAL AVENUE INTO SHOPPING CENTRE , BACK INTO OLD JOHANNESBURG ROAD, RIGHT INTO SAREL BAARD STREET (M25), DROP OFF AND PICK UP AT VICKI DRIVE (CICULAR), BACK INTO SAREL STREET (M25), RIGHT INTO OLD JOHANNESBURG ROAD (R101), RIGHT INTO LENCHEN-AVENUE, PROCCED INTO LENCHEN-AVENUE NORTH, PROCEED INTO SUID STREET, LEFT INTO THE BUS AND TAXI TERMINAL IN CENTURION AND RETURN VIA THE SAME ROUTE IN REVERSE.
- 7.1.1.4. JOHANNESBURG PARK CENTRAL TAXI RANK/JACK MINCER (Origin), LIMBRO PARK BUSINESS CENTRE TEMPORARY ALLOCATED TAXI RANK (Destination) - GPCOJATA0332(1001KS1001KW00051456)FROM JCK MINCER PARK CENTRAL TAXI RANK, TURN LEFT INTO TWIST, TURN RIGHT INTO CLARANDON PLACE, PROCEED INTO LOUI BOTHA AVE, TURN RIGHT INTO HATHON STREET, TURNLEFT INTO JOSEPH STREET,

TURN RIGHT INTO ATHOL, TURN LEFT INTO JHB ROAD, TURN LEFT MODDERFONTEIN ROAD, TURN LEFT WORDSWORTH STREET, TURN RIGHT INTO SHAKESPEAR STREET,

- 7.1.1.5. JOHANNESBURG PARK CENTRAL TAXI RANK/JACK MINCER (Origin), RANDBURG MAIN TAXI RANK @ HOMESTEAD ROAD (Destination) - GPCOJATA0325(1001KS1001L700051457)FROM JOHANNESBURG PARK CENTRAL TAXI RANK, LEFT INTO TWIST STREET PROCEED INTO EMPIRE ROAD, RIGHT INTO JAN SMUTS AVENUE, LEFT INTO RANDBURG TAXI RANK (OFF-LOAD), BACK INTO JAN SMUTS, RIGHT INTO HENDRICK VERWOERD DRIVE, LEFT INTO HOMESTEAD TAXI RANK (OFF-LOAD), BACK INTO HENDRICK VERWOERD INTO MAIN ROAD, TURN LEFT INTO WILLIAM NICOL, INTO SLOWNS SHOPPING CENTRE, BACK INTO WILLIAM NICOL, RIGHT INTO PETER PLACE, INTO HOMESTEAD TAXI RANK. RETURN WITH THE SAME ROUTE AS ABOVE
- 7.1.1.6. JOHANNESBURG PARK CENTRAL TAXI RANK/JACK MINCER (Origin), MIDRAND MAIN TAXI RANK @ HALFWAY HOUSE (Destination) - GPCOJATA0339(1001KS1001KN00051463)FROM JOHANNESBURG PARK CENTRAL TAXI RANK/ JÀCK MINCÉR IN NOORD STREET INTO TWIST STREET, INTO CLARENDON PLACE, INTO LOUIS BOTHA AVENUE, INTO HOUGHTON DRIVE, INTO N1 NORTH. RIGHT MALBORO DRIVE, LEFT INTO MAIN PRETORIA ROAD VIA KELVIN, RIGHT INTO GIBSON DRIVE, INTO BUCCLEUCH SHOPPING CENTRE, BACK INTO MAIN PRETORIA ROAD, RIGHT INTO WOODMEAD DRIVE, RIGHT INTO WOODMEAD SHOPPING CENTRE (OFF-LOAD & PICK-UP PASSENGERS), BACK INTO WOODMEAD DRIVE, TURN RIGHT INTO R564, WOODMEAD NORTH, TURN LEFT INTO MAIN PRETORIA ROAD, TURN LEFT INTO ALLANDALE DRIVE, TURN RIGHT INTO BEKKER STREET, INTO WATERFALL PARK (OFF-LOAD & PICK-UP PASSENGERS). PROCEED INTO VORNA VALLEY SHOPPING CENTRE, BACK INTO LEVER ROAD, PROCEED TO HALFWAY SHOPPING CENTRE, BACK TO LEVER ROAD, INTO MIDWAY SHOPPING CENTRE, PROCEED TO SUPER SPAR SHOPPING CENTRE, PROCEED TO CARLSWALD SURBURB, BACK INTO LEVER ROAD, PROCEED TO MIDWAY SHOPPING CENTRE, PROCEED INTO VODA WORLD, THEN PROCEED TO NOORDWYK SHOPPING CENTRE, BACK INTO LEVER ROAD, INTO LE ROUX AVE, VIA CENETARY CENTRE, INTO GRAND CENTRAL (OFF-LOAD & PICK UP PASSENGERS), BACK INTO RICHARDS AVENUE, VIA GALLAGER ESTATE, TURN INTO MAIN PRETORIA ROAD, INTO HALFWAY HOUSE TAXI RANK, TURN RIGHT INTO MAIN PRETORIA ROAD VIA CROWTHRONE, BACK INTO MAIN PRETORIA ROAD, INTO COOPERATE PARK INDUSTRY, BACK TO PRETORIA ROAD INTO COOPERATES PARK NORTH, TURN RIGHT INTO SAMRAND PARK, TURN LEFT INTO OLIEVENHOUTBOSCH VIA KOSMOSDAL INDUSTRY (PICK UP & OFF-LOAD), INTO SAMRAND INDUSTRIAL AREA, BACK WITH THE SAME ROUTE TO JOHANNESBURG IN REVERSE.
- 7.1.1.7. JOHANNESBURG PARK CENTRAL TAXI RANK/JACK MINCER (Origin), NORWOOD BUS AND TAXI TERMINAL AT ATHOL AND HAMLIN STREET (Destination) - GPCOJATA0321(1001KS1001L300051464)FROM JOHANNESBURG PARK CENTRAL TAXI RANK/ JACK MINCER TAXI RANK, LEFT INTO TWIST STREET, INTO CLAREDON PLACE, LOUIS BOTHA, TURN LEFT INTO OSBORN DRIVE, TURN RIGHT INTO GRANT AVENUE, PROCEED INTO 6TH AVENUE, TURN RIGHT INTO NORWOOD SHOPPING CENTRE, BACK INTO 6TH AVENUE, TURN RIGHT INTO HAMLIN EXTENSION, TURN INTO BUS AND TAXI TERMINAL AT ATHOL ROAD, BACK INTO HAMLIN STREET, TURN RIGHT INTO SCOTTS STREET (OFF-LOAD & PICK UP PASSENGERS), BACK INTO HAMLIN STREET, INTO BUS & TAXI TERMINAL AND RETURN VIA THE SAME ROUTE IN REVERSE.
- 7.1.1.8. JOHANNESBURG PARK CENTRAL TAXI RANK/JACK MINCER (Origin), SANDTON MAIN TAXI RANK @ 5TH STREET (Destination) - GPCOJATA0329(1001KS1001KU00051458)FROM JOHANNESBURG PARK CENTRAL TAXI RANK, LEFT INTO TWIST STREET, RIGHT CLARENDON PLACE, PROCEED TO LOUIS BOTHA, LEFT HOUGHTON DRIVE, PROCEED TO JOE SLOVO DRIVE TURN INTO RIGHT 2ND STREET, LEFT INTO WEST STREET, PROCEED INTO CENTRAL STREET, RIGHT INTO KRUGER STREET, LEFT INTO ATHOL OAKLANDS, VIA BERNAM, LEFT INTO CORLETT DRIVE, RIGHT INTO RUDD, VIA ILLOVO, INTO RIVONIA ROAD, LEFT INTO WITKOPPEN, INTO CAMBRIDGE ROAD IN PETERVALE. BACK TO SANDTON MAIN TAXI RANK AT 5TH STREET AND BACK IN THE SAME ROUTE IN REVERSE.
- 7.1.1.9. JOHANNESBURG PARK CENTRAL TAXI RANK/JACK MINCER (Origin), CENTURION TAXI RANK (Destination) -GPCOJATA0310(1001KS1001KT10051459)FROM JOHANNESBURG PARK CENTRAL TAXI RANK, LEFT INTO TWIST STREET, TURN RIGHT CLARENDON PLACE, PROCEED INTO LOUIS BOTHA AVENUE, LEFT INTO HOUGHTON DRIVE, PROCEED TO JOE SLOVO DRIVE PROCEED INTO N1 NORTH, RIGHT INTO OLIFANTSFONTEIN OFF RAMP, LEFT INTO OLD PRETORIA ROAD, RIGHT BRAKFONTEIN ROAD, PROCEED INTO HIGHVELD CBD AREA, BACK INTO OLD PRETORIA ROAD, BACK INTO OLD JOHANESSBURG ROAD, RIGHT INTO ROOIHUIS KRAAL AVE INTO THE SHOPPING COMPLEX, BACK INTO OLD JOHANNESBURG ROAD R101, RIGHT INTO SAREL BAAND STREET, M25,PROCEED VICKI DRIVE (CICULAR), SAREL STREET (M25),RIGHT INTO OLD JOHANESSBURG ROAD, (R101), RIGHT INTO LENCHEN AVENUE, NORTH, SUID STREET, TO CENTURION EXISTING TAXI RANK AND RETURN VIA THE SAME ROUTE.
- 7.1.1.1 JOHANNESBURG PARK CENTRAL TAXI RANK/JACK MINCER (Origin), WATERFRONT/AVENTURA GOLF MAIN TAXI RANK (Destination) - GPCOJATA0318(1001KS1001L100051460)FROM JOHANNESBURG PARK CENTRAL TAXI

RANK, LEFT INTO TWIST, PROCEED TO CLAREDON PLACE, PROCEED TO EMPIRE ROAD, RIGHT INTO JAN SMUTS, LEFT INTO REPUBLIC ROAD, LEFT INTO WATER FRONT SHOPPING CENTRE (AVENTURA GOLF MAIN TAXI RANK).

RETURN: THE SAME ROUTE IN REVERSE UP TO EMPIRE ROAD, RIGHT INTO CLAREDON PLACE, RIGHT INTO CLAIM STREET, RIGHT INTO PLEIN STREETINTO JACK MINCER TAXI RANK

7.1.1.1 JOHANNESBURG PARK CENTRAL TAXI RANK/JACK MINCER (Origin), BRYANSTON TEMPORARY ALLOCATED TAXI RANK (Destination) - GPCOJATA0317(1001KS1001L000051461)FROM JOHANNESBURG PARK CENTRAL TAXI RANK, TURN LEFT INTO TWIST STREET, INTO EMPIRE ROAD, RIGHT INTO JAN SMUTS AVENUE, RIGHT INTO WILLIAM NICOL HIGHWAY, INTO BRYANSTON SHOPPING CENTRE TEMPORARY ALLOCATED TAXI RANK AT CORNER HOBART ROAD AND WILLIAM NICOL HIGHWAY.

RETURN: INTO WILLIAM NICOL, VIA SILOWNS BACK INT WILLIAM NICOL, INTO JAN SMUTS, LEFT INTO EMPIRE, RIGHT INTO CLAIM STREET, AND RIGHT INTO PLEIN STREET INTO PARK CENTRAL.

- 7.1.1.1 JOHANNESBURG PARK CENTRAL TAXI RANK/JACK MINCER (Origin), LIMBRO PARK BUSINESS CENTRE TEMPORARY ALLOCATED TAXI RANK (Destination) - GPCOJATA0313(1001KS1001KW00051462)FROM JOHANNESBURG PARK CENTRAL TAXI RANK, TURN RIGHT INTO TWIST, CLAREDON PLACE, LOUIS BOTHA AVENUE, RIGHT INTO DUNNATOR, HATHORN, LEFT VILJOEN, JOSEPH AVENUE, ATHOL, JOHANESSBURG ROAD. LEFT INTO 2ND STREET, CORLET DRIVE, VAN DER LINDE, CANNING ROAD, MAIN ROAD, SHAKESPEARE ROAD, RIGHT VICTORIA ROAD, LEFT INTO SHERDIDAN ROAD, RIGHT INTO LONDON ROAD, LEFT INTO 1ST ROAD, LEFT INTO 2ND AVENUE, RIGHT INTO 3RD ROAD, LEFT INTO MALBORO ROAD, RIGHT INTO LIMBRO PARK BUSINESS CENTRE TEMPORARY ALLOCATED TAXI RANK AND RETURN WITH THE SAME ROUTE IN REVERSE.
- 7.1.1.1 JOHANNESBURG JACK MINCER TAXI RANK (Origin), Cresta Mall (Beyers Naude Street) (Destination) -GPCOJ(ATA)0348(1001YI1000EL00123462)FROM 15TH AVENUE TAXI RANK, LOAD, PROCEED INTO ROOSEVELT STREET, PROCEED INTO WATT STREET, PROCEED INTO PAN AFRICA TAXI RANK, PROCEED INTO OLD MAIN PRETORIA ROAD, PROCEED INTO LOUIS BOTHA AVENUE, TURN RIGHT INTO CORLETT DRIVE, TURN LEFT INTO OXFORD ROAD, TURN RIGHT INTO JILICOE DRIVE, TURN LEFT INTO JAN SMUTS AVENUE, TURN RIGHT INTO 7TH AVENUE, PROCEED PASS PARKHURST INTO TANA ROAD, TURN RIGHT INTO LINDEN ROAD, PROCEED INTO 3RD AVENUE, PROCEED AND PASS LINDEN, PROCEED INTO REPUBLIC ROAD, TURN LEFT INTO CRESTA SHOPPING CENTER PARKING AND RETURN
- 7.1.1.1 ALEXANDRA MAIN TAXI RANK @ 15TH AVENUE (Origin), SANDRINGHAM MAIN TAXI RANK (Destination) -GPCOJATA0312(1001KI1001KV00051489)FROM ALEXANDRA MAIN TAXI RANK AT 15TH AVENUE, TURN RIGHT INTO ROOSEVELDT, RIGHT INTO WATT STREET, TURN RIGHT INTO PAN AFRICA TAXI RANK, TURN RIGHT INTO 2ND STREET,TURN LEFT INTO JOHANNESBURG ROAD, PROCEED TO PRETORIA ROAD, LEFT INTO MODDERFONTEIN ROAD, PROCEED INTO GEORGE AVENUE, LEFT INTO ANNE STREET, INTO THE SANDRINGHAM MAIN TAXI RANK.

RETURN JOURNEY: SAME AS ROUTE VERIFIED BY KHUTHELE! (* TO BE COPIED AND PASTE)

- 7.1.1.1 ALEXANDRA MAIN TAXI RANK @ 15TH AVENUE (Origin), EDEN MALL MAIN TAXI RANK (EDENVALE) (Destination) - GPCOJATA0308(1001KI1001KQ00051490)FROM ALEXANDRA MAIN TAXI RANK AT 15TH AVENUE, TURN RIGHT INTO ROOSEVELDT, RIGHT INTO WATT STREET, VIA PAN AFRICA TAXI RANK. TURN RIGHT INTO 2NDSTREET, TURN LEFT INTO LONDON ROAD, RIGHT INTO CANNING AVENUE, PROCEED INTO MAIN ROAD, PROCEED INTO WORDSWORTH ROAD, LEFT INTO MODDERFONTEIN ROAD, RIGHT INTO M37 EDENVALE ROAD, LEFT INTO TERRACE ROAD, VIA SHAKA TAXI RANK, BACK INTO TERRACE ROAD, RIGHT INTO COLUMBUS STREET, PROCEED INTO FOUNTAIN ROAD, TURN LEFT INTO EDENVALE ROAD, OFF LOAD AND PICK UP AT EASTELEIGH TAXI RANK. PROCEED INTO EDENVALE ROAD, TURN LEFT INTO VOORTREKKER AVENUE, TURN LEFT INTO EDEN MALL TAXI RANK, TURN LEFT INTO THIRD STREET, RIGHT INTO VAN RIEBEECK AVENUE, IN RETURN USING THE SAME ROUTES INDICATED ABOVE.
- 7.1.1.1 ALEXANDRA MAIN TAXI RANK @ 15TH AVENUE (Origin), KILLARNEY TEMPORARY ALLOCATED TAXI RANK @KILLARNEY AVENUE AND 3RD STREET (Destination) - GPCOJATA0315(1001KI1001KY00051492)FROM ALEXANDRA MAIN TAXI RANK AT 15TH AVENUE, TURN RIGHT INTO ROOSEVELDT, RIGHT INTO WATT STREET, INTO PAN AFRICA TAXI RANK, LEFT INTO 3RD STREET, RIGHT INTO WATT STREET, LEFT INTO MAIN PRETORIA ROAD, PROCEED TO LOUIS BOTHA AVENUE, RIGHT INTO CORLETT DRIVE, LEFT INTO SCOTT STREET, PROCEED TO ATHOL OAKLANDS STREET, RIGHT INTO KRUGER STREEET, RIGHT INTO 17TH STREET, LEFT INTO CENTRE STREET, RIGHT INTO RIVIERA ROAD, LEFT INTO KILLARNEY AVENUE, INTO 3RD STREET AVENUE TAXI RANK.

RETURN JOURNEY: INTO 3TH STREET, INTO KILLARNEY AVENUE INTO 5TH STREET, BECOMES THE SAME AS ABOVE UP TO PAN AFRICA TAXI RANK. OFF-LOAD PASSENGERS THEN TURN LEFT IN 2ND STREET, RIGHT INTO SELBOURNE, LEFT INTO 12TH AVENUE, RIGHT INTO SELBOURNE NORTH, RIGHT INTO 15TH AVENUE, LEFT INTO SELBOURNE, RIGHT INTO 18TH AVENUE, LEFT INTO ROOSEVELDT, RIGHT INTO FAR EASTBANK DRIVE, LEFT INTO SA AVENUE, RIGHT INTO SA CRESCENT INTO TSUTSUNAMI VILLAGE AND RETURN TO 15TH AVENUE TAXI RANK.

7.1.1.1 JOHANNESBURG JACK MINCER TAXI RANK (Origin), QUEENS (Parktown Estate) (Destination) -GPCOJATA0341(1001YI135KIH00058476)FROM JOHANNESBURG PARK CENTRAL / JACK MINCER TAXI RANK, LOAD, TURN RIGHT INTO TWIST STREET, TURN LEFT INTO CLARENDON PLACE, TURN LEFT INTO BOUNDARY ROAD, TURN LEFT INTO RIDGE ROAD, TURN RIGHT INTO YORK STREET, PROCEED INTO JUBILEE STREET, TURN RIGHT INTO QUEENS STREET, PROCEED TO JOHANNESBURG HOSPITAL TAXI RANK, DROP OFF AND LOAD.

RETURN ROUTE

FROM JOHANNEBSURG HOSPITAL TAXI RANK, LOAD, TURN LEFT INTO JUBILEE STREET, PROCEED AND TURN LEFT INTO RIDGE ROAD, TURN RIGHT INTO BOUNDARY ROAD, TURN RIGHT INTO WILLIES ROAD, TURN LEFT INTO CLAIM STREET, TURN RIGHT INTO PLEIN STREET, PROCEED INTO JOHANNESBURG PARK CENTRAL TAXI RANK, DROP OFF AND LOAD.

7.1.1.1 ALEXANDRA MAIN TAXI RANK @ 15TH AVENUE (Origin), NATALSPRUIT HOSPITAL TAXI RANK IN KATLEHONG (Destination) - GPCOJATA0323(1001KI1001L510051478)FROM ALEXANDRA MAIN TAXI RANK @ 15TH AVENUE, TURN RIGHT INTO ROOSEVELT, TURN RIGHT INTO WATT STREET, TURN LEFT INTO 2ND STREET, TURN INTO PAN AFRICA TAXI RANK, TURN LEFT INTO LONDON ROAD, TURN RIGHT INTO CANNING ROAD, INTO MAIN ROAD THEN PROCEED TO WORDSWORTH ROAD, TURN LEFT INTO MODDERFONTEIN ROAD, LEFT INTO N3, LEFT INTO R103, INTO REEF ROAD, INTO MASAKHANE STREET, INTO KGOTSO STREET, RIGHT INTO NATALSPRUIT TAXI RANK IN KATLEHONG.

RETURN JOURNEY: FROM KATLEHONG WITH THE SAME ROUTE UP TO PAN AFRICA TAXI RANK, LEFT INTO SECOND STREET, RIGHT INTO SELBOURNE STREET, LEFT INTO 12TH AVENUE, RIGHT INTO SELBOURNE NORTH, RIGHT INTO 15TH AVENUE, LEFT INTO SELBOURNE, RIGHT INTO 18TH AVENUE, LEFT INTO ROOSEVELDT VIA FAR EASTBANK, RIGHT INTO FAR EASTBANK DRIVE, LEFT INTO AFRICA STREET, INTO SOUTH AFIRICA CRESCENT INTO TSUTSUMANI VILLAGE AND RETURN TO 15TH AVENUE TAXI RANK.

- 7.1.1.1 ALEXANDRA MAIN TAXI RANK @ 15TH AVENUE (Origin), KEMPTON PARK STATION TAXI RANK (Destination) -GPCOJATA0309(1001KI1001K610051479)FROM ALEXANDRA MAIN TAXI RANK AT 15TH AVENUE, TURN RIGHT INTO ROOSEVELT ROAD, RIGHT INTO WATT STREET, INTO PAN AFRICA TAXI RANK, RIGHT INTO 2ND STREET, TURN LEFT INTO LONDON ROAD, RIGHT INTO CANNING ROAD, PROCEED INTO MAIN ROAD, PROCEED INTO WORDSWORTH ROAD, TURN LEFT INTO MODDERFONTEIN ROAD, CURVE RIGHT INTO JOHANNESBURG ROAD, PROCEED INTO CENTENARY ROAD, LEFT INTO HIGH STREET, LEFT INTO BLOEMFONTEIN AVENUE, INTO BUS AND TAXI TERMINALS IN MODDERFONTEIN, RETURN BACK INTO BLOEMFONTIEN AVENUE, VIA HIGH STREET, VIA FOUNDERS VIEW (DROP OFF & PICK UP) LEFT INTO (R25) KEMPTON PARK PROCEED TO (M39) KEMPTON PARK, TURN LEFT INTO C.R. SWART STREET, TURN RIGHT INTO PRETORIA ROAD, TURN RIGHT INTO KEMPTON PARK TAXI RANK AND BACK, RETURN THE SAME ROUTE IN REVERSE.
- 7.1.1.2 ALEXANDRA MAIN TAXI RANK @ 15TH AVENUE (Origin), CRADOCK MAIN TAXI RANK IN ROSEBANK (Destination) - GPCOJATA0320(1001KI1001L200051480)FROM ALEXANDRA MAIN TAXI RANK AT 15TH AVENUE, TURN RIGHT INTO ROOSEVELDT, RIGHT INTO WATT STREET, INTO PAN AFRICA TAXI RANK, LEFT INTO 3RD STREET, RIGHT INTO WATT STREET, LEFT INTO MAIN PRETORIA STREET, PROCEED IN LOUIS BOTHA AVENUE, RIGHT INTO CORLETTE DRIVE, LEFT INTO OXFORD ROAD, RIGHT INTO JELLICO STREET, LEFT INTO JAN SMUTS AVENUE, LEFT INTO BOLTON DRIVE, LEFT INTO OXFORD ROAD, TURN LEFT INTO BIERMAN ROAD, RIGHT INTO CRADOCK TAXI RANK IN ROSEBANK AND RETURN SAME ROUTE IN REVERSE.
- 7.1.1.2 ALEXANDRA MAIN TAXI RANK @ 15TH AVENUE (Origin), GATEWAY/CENTURION MAIN TAXI RANK (Destination) -GPCOJATA0304(1001KI1001KM10051481)FROM ALEXANDRA MAIN TAXI RANK AT 15TH AVENUE, TURN RIGHT INTO ROOSEVELDT, TURN LEFT INTO WATT STREET, VIA PAN AFRICA TAXI RANK, TURN RIGHT INTO MAIN PRETORIA ROAD VIA HALFWAY HOUSE TAXI RANK TURN INTO MAIN PRETORIA ROAD, TURN RIGHT INTO BRAKFONTEIN ROAD OFF-LOAD PROCEED INTO HIGHVELD CBD AREA, BACK INTO OLD JOHANESSBURG ROAD, TURN RIGHT INTO ROOIHUISKRAAL AVENUE, TURN INTO SHOPPING COMPLEX IN CENTURION, BACK TO OLD JOHANNESBURG ROAD TURN RIGHT INTO AT VICKI DRIVE CICULAR), BACK TO SAREL BAARD STREET (M25), BACK TO OLD JOHANESSBURG ROAD (101), RIGHT INTO LENCHEN-AVENUE, PROCEED INTO LENCHEN-AVENUE NORTH, INTO SUID STREET, LEFT INTO THE EXISTING TAXI RANK IN CENTURION AND RETURN VIA THE SAME ROUTE IN REVERSE.

7.1.1.2 ALEXANDRA MAIN TAXI RANK @ 15TH AVENUE (Origin), CRAIGHALL PARK TEMPORARY ALLOCATED TAXI RANK (Destination) - GPCOJATA0316(1001KI1001KZ00051482)FROM ALEXANDRA MAIN TAXI RANK AT 15TH AVENUE, TURN RIGHT ROOSEVELT, RIGHT INTO WATT STREET,INTO PAN AFRICA TAXI RANK, LEFT INT 3RD STREET TURN RIGHT INTO WATT STREET, LEFT INTO PRETORIA MAIN ROAD, PROCEED TO LOUIS BOTHA AVENUE, TURN RIGHT INTO CORLETT DRIVE, TURN LEFT INTO OXFORD, TURN RIGHT INTO JELLICOE, TURN RIGHT INTO JAN SMUTS AVENUE, TURN LEFT INTO CORNRAD DRIVE, TURN LEFT INTO BARKSTON, TURN BACK AT THE PINEGORIE POST OFFICE INTO CORNARD DRIVE, TURN LEFT INTO JAN SMUTS AVENUE, TURN LEFT INTO RANDBURG TAXI MALL.

RETURN JOURNEY: RIGHT INTO JAN SMUTS, LEFT INTO BOMBAS STREET, LEFT INTO OXFORD ROAD, RIGHT INTO CORLETT DRIVE, LEFT INTO LOUIS BOTHA AVENUE, INTO MAIN PRETORIA ROAD, LEFT INTO WATT STREET VIA PAN AFRICA TAXI RANK, LEFT INTO 2ND STREET INTO SELBOURNE, LEFT INTO 12TH AVENUE, RIGHT INTO SELBOURNE NORTH, RIGHT INTO 15TH AVENUE, LEFT INTO SELBOURNE RIGHT INTO 18TH AVENUE, LEFT INTO ROOSEVELDT, VIA EASTBANK, VIA FAR EASTBANK, RIGHT INTO EASTBANK DRIVE, LEFT INTO SOUTH AFRICA, INTO TSUTSUMANI VILLAGE, TRAVEL BACK USING SAME ROUTE TO 15TH AVENUE TAXI RANK

- 7.1.1.2 ALEXANDRA MAIN TAXI RANK @ 15TH AVENUE (Origin), RIET-GAT TAXI RANK (MABOPANE) (Destination) -GPCOJATA0301(1001KI1001KJ10051486)FROM ALEXANDRA MAIN TAXI RANK AT 15TH AVENUE, RIGHT INTO ROOSEVELT, INTO WATT STREET, VIA PAN AFRICA TAXI RANK, BACK TO INTO MAIN PRETORIA ROAD VIA HALFWAY HOUSE INTO OLD JOHANNESBURG ROAD VIA VALHALLA AND VOORTREKKER HOOGTE INTO POTGIETER STREET. TURN LEFT INTO BLOED STREET, TURN RIGHT INTO D.F MALAN DRIVE WEST, LEFT INTO R80, LEFT CURVE AND PROCEED STRAIGHT INTO R80, TURN RIGHT INTO MABOPANE STATION INTO RIET-GAT TAXI RANK, RETURN VIA THE SAME ROUTE IN REVERSE.
- 7.1.1.2 ALEXANDRA MAIN TAXI RANK @ 15TH AVENUE (Origin), BELLE OMBRE BUS AND TAXI TERMINUS (Destination) -GPCOJATA0302(1001KI1001KK10051487)FROM ALEXANDRA MAIN TAXI RANK AT 15TH AVENUE, TURN RIGHT INTO ROOSEVELDT STREET, INTO WATT STREET, VIA PAN AFRICA TAXI RANK, BACK INTO WATT STREET, TURN LEFT INTO MAIN PRETORIA ROAD VIA HALFWAY HOUSE, INTO OLD JOHANESSBURG ROAD VIA VALHALLA, VIA VOORTREKKER HOOGTE INTO POTGIETER STREET, TURN RIGHT INTO SCHUBART STREET, INTO BELLE OMBRE BUS AND TAXI TERMINUS, RETURN VIA SCHUBART STREET, TURN RIGHT INTO STRUBEN STREET, TURN RIGHT INTO POTGIETER STREET AND RETURN VIA THE SAME ROUTE IN REVERSE.
- 7.1.1.2 ALEXANDRA MAIN TAXI RANK @ 15TH AVENUE (Origin), DOORNFONEIN BUS AND TAXI TERMINALS (RANK) (Destination) - GPCOJATA0314(1001KI1001KX00051488)FROM ALEXANDRA MAIN TAXI RANK AT 15TH AVENUE, TURN RIGHT INTO ROOSEVELDT, RIGHT INTO WATT STREET, PROCEED TO PAN AFRICA TAXI RANK TURN LEFT INTO 3RD STREET, TURN RIGHT INTO WATT STREET, TURN LEFT INTO MAIN PRETORIA ROAD PROCEED INTO LOUIS BOTHA AVENUE, TURN LEFT INTO JOE SLOVO DRIVE, LEFT INTO ST ANDREWS STREET, TURN RIGHT INTO BUS AND TAXI TERMINALS IN DOORFONTEIN.

RETURN JOURNEY: TURN RIGHT INTO CHARLES STREET, BACK INTO JOE SLOVO, RETURN JOUNEY AS DESCRIBED ABOVE IN REVERSE.

7.1.1.2 ALEXANDRA MAIN TAXI RANK @ 15TH AVENUE (Origin), JOHANNESBURG TEMPORARY ALLOCATED TAXI RANK @ CNR ALBERT & DELVERS STREET (Destination) - GPCOJATA0324(1001KI1001L600051484)FROM ALEXANDRA MAIN TAXI RANK AT 15TH AVENUE, RIGHT INTO ROOSEVELDT STREET, RIGHT INTO WATT STREET INTO PAN AFRICA TAXI RANK, LEFT INTO 3RD STREET, RIGHT INTO WATT STREET, LEFT INTO MAIN PRETORIA ROAD, PROCEED TO LOUIS BOTHA AVENUE, PROCEED TO CLARENDON PLACE, PROCEED TO KLEIN STREET, PROCEED INTO VON WILLIEGH STREET, LEFT INTO JOHANNESBURG TEMPOARY ALLOCATED TAXI RANK @ CORNER OF ALBERT AND DELVERS STREET).

RETURN JOURNEY, WITH THE SAME ROUTE UP TO PAN AFRICA TAXI RANK, LEFT INTO 2ND STREET, PROCEED T0 SELBOURNE STREET, LEFT INTO 12TH AVENUE, RIGHT INTO SELBOURNE NORTH, RIGHT INTO 15TH AVENUE, LEFT INTO SELBOURNE, RIGHT INTO 18TH AVENUE, LEFT INTO ROOSEVELDT VIA EASTBANK, FAR EASTBANK, RIGHT INTO FAR EASTBANK DRIVE, LEFT INTO SOUTH AFRICA CRESCENT IN TSUTSUMANI VILLAGE, BACK USING SAME ROUTE TO 15TH AVENUE TAXI RANK.

7.1.1.2 ALEXANDRA MAIN TAXI RANK @ 15TH AVENUE (Origin), ALEXANDRA LOCAL OPERATIONS (Destination) -GPCOJATA0327(1001KI1001L900051483)FROM ALEXANDRA MAIN TAXI RANK AT 15TH AVENUE ALEXANDRA VIA THE FOLLOWING ROUTES TO PAN AFRICA: SELBOURNE STREET, INTO JOE NHLANHLA STREET, VASCO DA GAM, MALBORO, ROOSEVELT, EASTBANK, TSUTSUMANI VILLAGE AND LONDON ROAD, AND BACK INTO THE RANK AT 15TH AVENUE RANK, IN REVERSE. 7.1.1.2 ALEXANDRA MAIN TAXI RANK @ 15TH AVENUE (Origin), MIDRAND MAIN TAXI RANK @ HALFWAY HOUSE (Destination) - GPCOJATA0337(1001KI1001KN00051475)FROM ALEXANDRA MAIN TAXI RANK @ 15TH AVENUE, RIGHT INTO ROOSEVELDT STREET, RIGHT INTO WATT STREET, INTO PAN AFRICA TAXI RANK, LEFT INTO 3RD STREET, RIGHT INTO WATT STREET, RIGHT INTO PRETORIA MAIN ROAD, VIA KELVIN, LEFT INTO ALLANDALE ROAD, RIGHT INTO PRETORIA MAIN ROAD, RIGHT INTO PRETORIA MAIN STREET AT MIDRAND MAIN TAXI RANK (OFF-LOAD), BACK TO MAIN STREET, RIGHT INTO OLD PRETORIA ROAD, RIGHT INTO GRAND CENTRAL (OFF-LOAD PASSENGERS), BACK TO PRETORIA MAIN ROAD, LEFT INTO COOPERATE PARK, BACK TO MAIN PRETORIA ROAD, INTO COOPERATE PARK NORTH, RETURN TO MAIN PRETORIA ROAD, RIGHT INTO OLIFANTS ROAD, LEFT INTO LEVER ROAD IN NOORDWYK, LEFT INTO VODA WORLD, LEFT INTO LE ROUX AVENUE, PROCEED TO CRESWALD STREET, PROCEED TO MIDWAY SHOPPING CENTRE, PROCEED VORNA VALLEY, BACK TO LEVER ROAD, INTO LE ROUX TO HALFWAY HOUSE MAIN TAXI RANK IN MIDRAND.

RETURN JOURNEY: AS DESCRIBED ABOVE IN REVERSE.

7.1.1.2 ALEXANDRA MAIN TAXI RANK @ 15TH AVENUE (Origin), RANDBURG MAIN TAXI RANK @ HOMESTEAD AND HENDRICK VERWOERD DRIVE (Destination) - GPCOJATA0330(1001KI1001LA00051474)FROM 15TH AVENUE TAXI RANK, TURN RIGHT INTO ROOSEVELT, TURN RIGHT WATT STREET, INTO PAN AFRICA TAXI RANK, LEFT INTO 3RD STREET, RIGHT INTO WATT, LEFT INTO MAIN PRETORIA ROAD, TURN RIGHT ARKWRIGHT ROAD, PROCEED INTO KATHRINE STREET, PROCEED TO GRAYSTON DRIVE, TURN RIGHT INTO SANDTON DRIVE, TURN RIGHT INTO WILLIAM NICO, TURN LEFT REPUBLIC ROAD, TURN RIGHT JAN SMUTS AVENUE, LEFT INTO RANDBURG MALL TAXI RANK(OFF-LOAD & PICK- UP), LEFT INTO JAN SMUTS AVENUE, RIGHT INTO HENDRICK VERWOERD DRIVE, LEFT INTO HOMESTEAD TAXI RANK

RETURN: TURN LEFT INTO HENDRIK VERWORED DRIVE, RIGHT INTO PETER PLACE, LEFT INTO THE SHOPPING CENTER, RETURN TO HENDRIK VERWOERD DRIVE, LEFT INTO JAN SMUTS, RIGHT INTO RANBURG MALL TAXI RANK, PICK-UP, TRAVEL BACK WITH THE SAME ROUTE AS ABOVE.

7.1.1.3 ALEXANDRA MAIN TAXI RANK @ 15TH AVENUE (Origin), DENVER BUS AND TAXI TERMINUS @ MAIN REEF ROAD (Destination) - GPCOJATA0335(1001KI1001LC10051477)FROM ALEXANDRA MAIN TAXI RANK @ 15TH AVENUE, TURN RIGHT INTO ROOSEVELDT STREET, RIGHT INTO WATT STREET, INTO PAN AFRICA TAXI RANK, LEFT INTO 3RD STREET, RIGHT INTO WATT STREET, INTO MAIN PRETORIA ROAD, PROCEED TO LOUIS BOTHA, TURN , LEFT INTO ACORN AVENUE, LEFT INTO ST PETER ROAD, PROCEED TO BEZUIDENHOUT STREET, PROCEED ECKSTEIN STREET, PROCEED INNES STREET, PROCEED INTO OBSERVATORY AVENUE, JOINING THE CURVE, 5TH STREET, INTO KITCHENER AVENUE, PROCEED TO MARATHON STREET, RIGHT INTO JULES STREET, THEN LEFT INTO 1ST STREET, PROCEED INTO MAIN REEF IN DENVER PROCEED THROUGH TO LOWER GERMISTON(OFF-LOAD AND PICK-UP)

RETURN: USE SAME ROAD UNTIL PAN AFRICA TAXI RANK, LEFT INTO 2ND STREET, PROCEED INTO SELBOURNE, LEFT TO 12TH AVENUE, RIGHT INTO SELBOURNE NORTH, RIGHT INTO 15TH AVENUE, LEFT INTO SELBOURNE, RIGHT TO 18TH AVENUE, LEFT TO ROOSEVELDT VIA EASTBANK, VIA FAR EASTBANK, RIGHT INOT FAR EASTBANK DRIVE, LEFT INTO SOUTH AFRICA CRESCENT IN TSUTSUMANI VILLAGE. BACK TO TAXI RANK IN 15TH AVENUE.

7.1.1.3 ALEXANDRA MAIN TAXI RANK @ 15TH AVENUE (Origin), JOHANNESBURG PARK CENTRAL TAXI RANK/JACK MINCER (Destination) - GPCOJATA0326(1001KI1001KS00051476)FROM ALEXANDRA MAIN TAXI RANK @ 15TH AVENUE, RIGHT INTO ROOSEVELDT, RIGHT INTO WATT STREET INTO PAN AFRICA TAXI RANK, LEFT INTO 3RD STREET, RIGHT INTO WATT STREET, LEFT INTO MAIN PRETORIA ROAD PROCEED INTO LOUIS BOTHA AVENUE VIA BALFOUR SHOPPING CENTRE VIA ORANGE GROVE VIA YEOVILLE PROCEED TO CLAREDON PLACE PROCEED TO KLEIN STREET, LEFT INTO BREE STREET, LEFT INTO TWIST STREET INTO JACK MINCER/PARK CENTRAL TAXI RANK.

RETURN JOURNEY: TURN LEFT INTO TWIST INTO CLAREDON PLACE THEN USE THE SAME ROUTE AS ABOVE.

ALTERNATIVE RETURN JOURNEY:

FROM JACK MINCER, LEFT INTO TWIST, TURN RIGHT INTO CLAREDON PLACE, PROCEED TO LOUIS BOTHA, TURN LEFT INTO HOUGHTON DRIVE, PROCEED TO JOE SLOVO DRIVE, RIGHT INTO N1 SOUTH INTO N1 NORTH, OFF-RAMP INTO GREYSTON DRIVE, TURN RIGHT INTO GREYSTON DRIVE, PROCEED TO RAUTENBACH STREET, LEFT INTO FOX STREET, RIGHT INTO THORA CRESENT, LEFT MAIN PRETORIA ROAD, RIGHT INTO 4TH STREET IN MALBORO, RIGHT INTO 1ST AVENUE, LEFT INTO VASCO DA GAMA, RIGHT INTO 16TH AVENUE, RIGHT INTO SELBOURNE STREET INTO 15 TH AVENUE MAIN TAXI RANK. 7.1.1.3 JOHANNESBURG PARK CENTRAL TAXI RANK/JACK MINCER (Origin), MODDERFONTEIN BUS AND TAXI TERMINUS (Destination) - GPCOJATA0322(1001KS1001L400051465)FROM JOHANNESBURG PARK CENTRAL TAXI RANK/ JACK MINCER, TURN LEFT INTO TWIST STREET AND TURN RIGHT INTO CLARENDON PLACE JOINING LOUIS BOTHA AVENUE. PROCEEDING TO ORANGE GROVE AND RIGHT INTO DUNNATOR STREET, LEFT INTO HATHORN STREET STRAIGHT INTO GEORGE AVENUE AND RIGHT INTO CLUB STREET, RIGHT INTO 8TH AVENUE, RIGHT INTO 4TH STREET, TURN LEFT INTO VAN RIEBEECK IN EDENVALE AND PROCEED WITH VAN RIEBEECK STREET, TURN RIGHT INTO GREENSTONE SHOPPING CENTRE, BACK INTO EDENVALE ROAD THEN PROCEED LONGMEADOW BUSSINESS PARK (OFF-LOAD AND LOAD PASSENGERS AT EAST CIRCLE), TURN LEFT INTO MODDERFONTEIN ROAD, (R25), CURVE LEFT INTO JOHANNESBURG ROAD, PROCEEDING INTO CANRENARY STREET, LEFT HIGH STREET, LEFT AGAIN INTO BLOEMFONTEIN AVENUE, UP TO MODDERFONTEIN BUS AND TAXI TERMINUS.

RETURN JOURNEY: BACK INTO BLOEFONTEIN AVENUE, INTO GEORGE STREET, RIGHT INTO MODDERFONTEIN ROAD (R25) CIRCLE, INTO FOUNDERS VIEW BUSINESS INDUSTRY, BACK INTO MODDERFONTEIN ROAD (R25) INTO THE SAME ROUTE DESCRIBED ABOVE TO JOHANNESBURG.

7.1.1.3 JOHANNESBURG PARK CENTRAL TAXI RANK/JACK MINCER (Origin), FOURWAYS SHOPPING CENTRE MAIN TAXI RANK (Destination) - GPCOJATA0338(1001KS1001LE00051466)FROM JOHANNESBURG PARK CENTRAL TAXI RANK/ JACK MINCER, TURN LEFT INTO TWIST STREET, TURN RIGHT INTO CLAREDON PLACE, PROCEED TO LOUIS BOTHA AVENUE, TURN LEFT INTO HOUGHTON DRIVE, PROCEED TO JOE SLOVO DRIVE, INTO N1 NORTH , PROCEED TO BEN SCHOEMAN INTO ROODEPOORT HIGHWAY, TURN LEFT R511 WILLIAM NICOL DRIVE, TURN SLOWNS SHOPPING CENTER, BACK INTO WILLIAM NICOL, LEFT INTO KING FISCHER STREET, INTO DOUGLASDALE SHOPPING CENTRE, BACK INTO WILLIAM NICOL, TURN RIGHT INTO MONTE CASINO BULARVARD, INTO TAXI RANK AT MONTE CASINO (OFF-LOADING & PICK UP PASSENGERS), TURN LEFT INTO WITTENKOPEN ROAD, RIGHT INTO PINELOPE STREET, INTO FOURWAYS CROSSING SHOPPING CENTRE, LEFT INTO WILLIAM NICOL, INTO GRAIGAVON STREET, INTO FOURWAY SHOPPING CENTRE (OFF-LOADING PASSENGERS), PROCEED TO ROOS STREET, TURN RIGHT INTO URANIUM STREET, RIGHT INTO LONEHILL BULAVARD INTO LONHILLE SHOPPING CENTRE, INTO TAXI LOADING BAY,


RETURN JOURNEY:

TURN RIGHT INTO LONEHILLE BOULEVARD, TURN LEFT INTO MAIN ROAD LEFT INTO ZINNIA ROAD INTO CASTLE KAYALAMI. BACK INTO MAIN ROAD. TURN RIGHT INTO WITKOPPEN ROAD, RIGHT INTO WILLIAM NICOL, AND LEFT INTO GRAIGAVON INTO FOURWAYS TAXI RANK. BACK TO JOHANNESBURG USING THE SAME ROUTE.

- 7.1.1.3 JOHANNESBURG PARK CENTRAL TAXI RANK/JACK MINCER (Origin), SANDTON MAIN TAXI RANK @ 5TH STREET (Destination) - GPCOJATA0328(1001KS1001KU00051467)FROM JOHANNESBURG PARK CENTRAL TAXI RANK/ JACK MINCER, TURN LEFT INTO TWIST, TURN RIGHT INTO CLARENDEN PLACE, PROCEED TO LOUIS BOTHA AVENUE, LEFT INTO HOUGHTON DRIVE INTO JOE SLOVO DRIVE, TURN RIGHT INTO NEWTON ROAD, TURN LEFT WEST STREET, PROCEED STRAIGHT INTO CENTRAL STREET. TURN RIGHT INTO PRETORIA STREET VIA OAKLANDS, LEFT INTO KRUGER STREET, TURN LEFT INTO ATHOL OAKLANDS ROADS VIA BERNAM, TURN LEFT INTO CENTRAL AVENUE, TURN RIGHT INTO RIVONIA ROAD. LEFT INTO SANDTON TAXI RANK, BACK INTO RIVONIA ROAD, TURN LEFT INTO GRAYSTON DRIVE, TURN RIGHT INTO 11TH STREET IN BENMORE. VIA PARKMORE BUS AND TAXI TERMINAL , PROCEED TO PARKMORE GARDERNS, TURN RIGHT INTO OLYMPIA AVENUE, PROCEED INTO COLERAINE DRIVE TURN LEFT INTO BALLYCLARE DRIVE, RIGHT INTO RIVER CLUB SHOPPING CETRE, LFET INTO COLERAINE DRIVE, TURN LEFT INTO SUMMIT DRIVE INTO RIVERSIDE SHOPING CENTRE, BACK INTO BRYNSTON DRIVE, BACK INTO SUMMIT DRIVE VIA MORNING SHOPPING CENTRE, PROCEED TO MORNING SIDE MANOR, BACK INTO RIVONIA ROAD, RIGHT INTO RIVONIA BOULERVARD, LEFT INTO 12TH STREET, PETER VALE BACK INTO RIVONIA ROAD, LEFT INTO WITKOPEN, R564, LEFT INTO CAMBRIDGE BUSINESS PARK. INTO CAMBRIDGE ROAD INTO PETER VALE, TURN RIGHT INTO PAULSHOF PROCEED TO UMHLANGA AVENUE, LEFT INTO WITKOPEN ROAD(R564), LEFT INTO RIVONIA ROAD, PROCEED TO LEEUKOP GOLF COURSE.RETURN TO LEEUKOP ROAD INTO THE SHOPPING CENTER, INTO RIVONIA ROAD, LEFT INTO WITKOPEN, LEFT INTO NANYUKI ROAD INT SUNNINGHILL BUSINNES PARK, BACK INTO NANYUKI ROAD INTO BOLLING AVENUE, INTO GALOR MANOR, RIGHT INTO GALOR MANOR SHOPPING CENTER, BACK INTO BOLLING ROAD, STRAIGHT INTO KRAMER VILLE CBD AREA, PROCEED TO CATHRINE STREET, INTO 5TH STREET TAXI RANK IN SANDTON.
- 7.1.1.3 JOHANNESBURG PARK CENTRAL TAXI RANK/JACK MINCER (Origin), JABULA MAIN TAXI RANK IN EDENVALE (Destination) - GPCOJATA0334(1001KS1001LB10051468)FROM JOHNNESBURG PARK CENTRAL TAXI RANK, TURN LEFT INTO TWIST STREET, TURN RIGHT INTO CLARENDON PLACE, PROCEED TO LOUIS BOTHA, TURN RIGHT INTO 7TH STR, LEFT INTO 9TH, RIGHT INTO 8TH AVENUE, PROCEED TO CLUB STR PROCEED INTO LINKSFIELD ROAD VIA GLENDOWER, INTO 8TH AVENUE, RIGHT INTO 4TH STREET, RIGHT INTO VAN RIEBECK AVENUE (OFF-LOAD AT EDENMALL RANK) BACK INTO VAN RIEBECK STREET (OFF-LOADING AT EASTLEIGH),

CONTINUES ON PAGE 258 - PART 3

This gazette is also available free online at www.gpwonline.co.za



BACK INTO EDENVALE ROAD, RIGHT INTO GREENSTONE SHOPPING CENTRE, BACK INTO EDENVALE ROAD INTO LONG MEADOW CIRCLE, BACK INTO EDENVALE ROAD, INTO VAN RIEBECK STREET, RIGHT INTO 7TH STREET, PROCEED INTO JABULA TAXI RANK IN EDENVALE.

RETURN: FROM 7TH STREET, TURN RIGHT INTO POTGIETER STREET, USING THE SAME ROUTE AS ABOVE IN REVERSE.

- 7.1.1.3 MIDRAND MAIN TAXI RANK @ HALFWAY HOUSE (Origin), BELLE OMBRE BUS AND TAXI TERMINUS (Destination) -GPCOJATA0307(1001KN1001KK10051469)FROM MIDRAND MAIN TAXI RANK, TURN RIGHT INTO MAIN STREET, TURN RIGHT INTO PRETORIA MAIN ROAD, TURN RIGHT INTO BRAKFONTEIN ROAD, PROCEED TO HIGHVELD CBD AREA, BACK INTO OLD JOHANNESBURG ROAD, TURN RIGHT INTO ROOIHUISKRAAL INTO THE SHOPPING COMPLEX, BACK INTO OLD JOHANNESBURG ROAD, VIA VALHALLA, PROCEED TO VOORTREKKER HOOGTE, INTO POTGIETER STREET, INTO BELLE OMBRE TAXI AND BUS TERMINALS. RETURN JOURNEY INTO SCHUBART STREET INTO THE SAME ROUTE DESCRIBED ABOVE.
- 7.1.1.3 MIDRAND MAIN TAXI RANK @ HALFWAY HOUSE (Origin), RIET-GAT TAXI RANK (MABOPANE) (Destination) -GPCOJATA0333(1001KN1001KJ10051470)FROM MIDRAND TAXI RANK, LOAD, TURN RIGHT INTO SOUTH STREET, tURN RIGHT INTO OLD PRETORIA MAIN ROAD, PROCEED STRAIGHT INTO VALLALA VOORTREKKER HOOGTER, PROCEED STRAIGHT INTO POTGIETER STREET, TURN LEFT BLOED STREET, TURN RIGHT INTO DF MALAN DRIVE WEST, TURN LEFT INTO R80 (MABOPANE HIGHWAY), PROCEED AND TURN LEFT INTO MABOPANE STATION REITGAT TAXI RANK, DROP OFF AND LOAD
- 7.1.1.3 RANDBURG MALL TAXI RANK @ JAN SMUTS & HENDRICK VERWOERD DRIVE (Origin), JOHANNESBURG PARK CENTRAL TAXI RANK/JACK MINCER (Destination) - GPCOJATA0340(1001L81001KS00051471)FROM RANDBURG MALL TAXI RANK AT JAN SMUTS AND HENDRICK VERWOERD AVENUES, TURN RIGHT INTO JAN SMUTS AVENUE, LEFT INTO WELLS AVENUE, PROCEED INTO MAIN AVENUE, RIGHT INTO 4TH AVENUE, PROCEED INTO 7TH AVENUE, LEFT INTO NEW TOWN AVENUE, VIA KILLARNEY, RIGHT INTO JOE SLOVO DRIVE, PROCEED INTO HOUGHTON DRIVE, RIGHT INTO LOUIS BOTHA AVENUE, TURN LEFT INTO CLAIM STREET, TURN RIGHT INTO PLEIN STREET INTO JACK MINCER/PARK CENTRAL TAXI RANK.

RETURN JOURNEY: LEFT INTO TWIST STREET, RIGHT INTO CLAREDON PLACE, THEN FOLLOW THE ROUTE AS ABOVE.

7.1.1.3 SANDTON MAIN TAXI RANK @ 5TH STREET (Origin), BELLE OMBRE BUS AND TAXI TERMINUS (Destination) -GPCOJATA0311(1001KU1001KK10051472)FROM SANDTON MAIN TAXI RANK AT 5TH STREET, INTO KATHRINE STREET TURN RIGHT INTO MARLBORO DRIVE, TURN LEFT INTO N1 NORTH PROCEED INTO POTGIETER STREET, INTO BELLE OMBRE TAXI AND BUS AND TERMINALS.

RETURN JOURNEY : INTO SCHUBART AND INTO N1 NO SOUTH, TURN LEFT INTO ROODEPOORT HIGHWAY, TURN LEFT INTO RIVONIA OFF-RAMP INTO RIVONIA ROAD VIA RIVONIA MORNING SIDE , TURN RIGHT INTO SANDTON TAXI RANK.

7.1.1.4 ALEXANDRA MAIN TAXI RANK @ 15TH AVENUE (Origin), EASTGATE MAIN TAXI RANK @ THE SHOPPING CENTRE (Destination) - GPCOJATA0336(1001KI1001LD10051473)STARTING FROM ALEXANDRA MAIN TAXI RANK AT 15TH AVENUE TAXI RANK, TURN RIGHT INTO ROOSEVELDT, RIGHT INTO WATT STREET, INTO PAN AFRICA TAXI RANK, LEFT INTO 3RD STREET, RIGHT INTO WATT STREET, LEFT INTO MAIN PRETORIA ROAD, PROCEED TO LOUIS BOTHA AVENUE, LEFT INTO ATHOL AVENUE, PROCEED LEFT INTO FREDERICK STREET. PROCEED INTO FRIEDLAND AVENUE, INTO QUEENS STREET, LEFT INTO CUMBERLAND ROAD, PROCEED INTO BRADFORD ROAD, LEFT INTO EASTGATE TAXI RANK. (OFFLOAD AND PICK-UP PASSENGERS). RETURN INTO CUMBERLAND ROAD, LEFT INTO BEDFORDVIEW SHOPPING COMPLEX, BACK INTO CUMBERLAND ROAD, LEFT INTO KITCHENER AVENUE THROUGH TO MARATHON STREET, RIGHT INTO JULES STREET, TURN LEFT INTO 1ST STREET JOIN MAIN REEF ROAD, LEFT INTO LOWER GERMISTON ROAD, BACK TO MAIN REEF ROAD, USING THE SAME ROUTES UP TO EASTGATE TAXI RANK.

RETURN JOURNEY: USING THE SAME ROUTE TO PAN AFRICA TAXI RANK, LEFT INTO 2ND STREET, PROCEED TO SELBOURNE, LEFT INTO 12TH AVENUE, RIGHT INTO SELBOURNE NORTH, RIGHT INTO 15TH AVENUE, LEFT INTO SELBOURNE, RIGHT INTO 18TH AVENUE VIA EASTBANK, VIA FAR EASTBANK, RIGHT INTO FAR EASTBANK DRIVE, LEFT INTO SA AVENUE, PROCEED TO SA CRESCENT INTO TSUTSUMANI VILLAGE, BACK INTO TAXI RANK @ 15TH AVENUE

- 1) AOGPGP0110704 2) N.E HLOPHE 6901065629084 9
- 4) not available New OL
- 6)

ASSOCIATION

3) 54EIGHTH AVENUE, ALEXANDRA.

5) 1 x 14 (Seating)

Gazette Number: GPGWR294(NEW APPL) (30 Jun 2017)

JOHANNESBURG, 2090 ALEXANDRA TAXI

- 7.1.) Proposed List of Routes
- 7.1.1.) Minibus taxi-type service
- 7.1.1.1. ALEXANDRA MAIN TAXI RANK @ 15TH AVENUE (Origin), DOORNFONEIN BUS AND TAXI TERMINALS (RANK) (Destination) - GPCOJATA0314(1001KI1001KX00051488)FROM ALEXANDRA MAIN TAXI RANK AT 15TH AVENUE, TURN RIGHT INTO ROOSEVELDT, RIGHT INTO WATT STREET, PROCEED TO PAN AFRICA TAXI RANK TURN LEFT INTO 3RD STREET, TURN RIGHT INTO WATT STREET, TURN LEFT INTO MAIN PRETORIA ROAD PROCEED INTO LOUIS BOTHA AVENUE, TURN LEFT INTO JOE SLOVO DRIVE, LEFT INTO ST ANDREWS STREET, TURN RIGHT INTO BUS AND TAXI TERMINALS IN DOORFONTEIN.

RETURN JOURNEY: TURN RIGHT INTO CHARLES STREET, BACK INTO JOE SLOVO, RETURN JOUNEY AS DESCRIBED ABOVE IN REVERSE.

- 7.1.1.2. ALEXANDRA MAIN TAXI RANK @ 15TH AVENUE (Origin), ALEXANDRA LOCAL OPERATIONS (Destination) -GPCOJATA0327(1001KI1001L900051483)FROM ALEXANDRA MAIN TAXI RANK AT 15TH AVENUE ALEXANDRA VIA THE FOLLOWING ROUTES TO PAN AFRICA: SELBOURNE STREET, INTO JOE NHLANHLA STREET, VASCO DA GAM, MALBORO, ROOSEVELT, EASTBANK, TSUTSUMANI VILLAGE AND LONDON ROAD, AND BACK INTO THE RANK AT 15TH AVENUE RANK, IN REVERSE.
- 7.1.1.3. ALEXANDRA MAIN TAXI RANK @ 15TH AVENUE (Origin), SANDRINGHAM MAIN TAXI RANK (Destination) -GPCOJATA0312(1001KI1001KV00051489)FROM ALEXANDRA MAIN TAXI RANK AT 15TH AVENUE, TURN RIGHT INTO ROOSEVELDT, RIGHT INTO WATT STREET, TURN RIGHT INTO PAN AFRICA TAXI RANK, TURN RIGHT INTO 2ND STREET,TURN LEFT INTO JOHANNESBURG ROAD, PROCEED TO PRETORIA ROAD, LEFT INTO MODDERFONTEIN ROAD, PROCEED INTO GEORGE AVENUE, LEFT INTO ANNE STREET, INTO THE SANDRINGHAM MAIN TAXI RANK.

RETURN JOURNEY: SAME AS ROUTE VERIFIED BY KHUTHELE! (* TO BE COPIED AND PASTE)

7.1.1.4. ALEXANDRA MAIN TAXI RANK @ 15TH AVENUE (Origin), KILLARNEY TEMPORARY ALLOCATED TAXI RANK @KILLARNEY AVENUE AND 3RD STREET (Destination) - GPCOJATA0315(1001KI1001KY00051492)FROM ALEXANDRA MAIN TAXI RANK AT 15TH AVENUE, TURN RIGHT INTO ROOSEVELDT, RIGHT INTO WATT STREET, INTO PAN AFRICA TAXI RANK, LEFT INTO 3RD STREET, RIGHT INTO WATT STREET, LEFT INTO MAIN PRETORIA ROAD, PROCEED TO LOUIS BOTHA AVENUE, RIGHT INTO CORLETT DRIVE, LEFT INTO SCOTT STREET, PROCEED TO ATHOL OAKLANDS STREET, RIGHT INTO KRUGER STREET, RIGHT INTO 17TH STREET, LEFT INTO CENTRE STREET, RIGHT INTO RIVIERA ROAD, LEFT INTO KILLARNEY AVENUE, INTO 3RD STREET AVENUE TAXI RANK.

RETURN JOURNEY: INTO 3TH STREET, INTO KILLARNEY AVENUE INTO 5TH STREET, BECOMES THE SAME AS ABOVE UP TO PAN AFRICA TAXI RANK. OFF-LOAD PASSENGERS THEN TURN LEFT IN 2ND STREET, RIGHT INTO SELBOURNE, LEFT INTO 12TH AVENUE, RIGHT INTO SELBOURNE NORTH, RIGHT INTO 15TH AVENUE, LEFT INTO SELBOURNE, RIGHT INTO 18TH AVENUE, LEFT INTO ROOSEVELDT, RIGHT INTO FAR EASTBANK DRIVE, LEFT INTO SA AVENUE, RIGHT INTO SA CRESCENT INTO TSUTSUNAMI VILLAGE AND RETURN TO 15TH AVENUE TAXI RANK.

- 7.1.1.5. ALEXANDRA MAIN TAXI RANK @ 15TH AVENUE (Origin), EDEN MALL MAIN TAXI RANK (EDENVALE) (Destination) - GPCOJATA0308(1001KI1001KQ00051490)FROM ALEXANDRA MAIN TAXI RANK AT 15TH AVENUE, TURN RIGHT INTO ROOSEVELDT, RIGHT INTO WATT STREET, VIA PAN AFRICA TAXI RANK. TURN RIGHT INTO 2NDSTREET, TURN LEFT INTO LONDON ROAD, RIGHT INTO CANNING AVENUE, PROCEED INTO MAIN ROAD, PROCEED INTO WORDSWORTH ROAD, LEFT INTO MODDERFONTEIN ROAD, RIGHT INTO M37 EDENVALE ROAD, LEFT INTO TERRACE ROAD, VIA SHAKA TAXI RANK, BACK INTO TERRACE ROAD, RIGHT INTO COLUMBUS STREET, PROCEED INTO FOUNTAIN ROAD, TURN LEFT INTO EDENVALE ROAD, OFF LOAD AND PICK UP AT EASTELEIGH TAXI RANK. PROCEED INTO EDENVALE ROAD, TURN LEFT INTO VOORTREKKER AVENUE, TURN LEFT INTO EDEN MALL TAXI RANK, TURN LEFT INTO THIRD STREET, RIGHT INTO VAN RIEBEECK AVENUE, IN RETURN USING THE SAME ROUTES INDICATED ABOVE.
- 7.1.1.6. ALEXANDRA MAIN TAXI RANK @ 15TH AVENUE (Origin), MIDRAND MAIN TAXI RANK @ HALFWAY HOUSE (Destination) GPCOJATA0337(1001KI1001KN00051475)FROM ALEXANDRA MAIN TAXI RANK @ 15TH AVENUE,

RIGHT INTO ROOSEVELDT STREET, RIGHT INTO WATT STREET, INTO PAN AFRICA TAXI RANK, LEFT INTO 3RD STREET, RIGHT INTO WATT STREET, RIGHT INTO PRETORIA MAIN ROAD, VIA KELVIN, LEFT INTO ALLANDALE ROAD, RIGHT INTO PRETORIA MAIN TAXI RANK (OFF-LOAD), BACK TO MAIN STREET, RIGHT INTO OLD PRETORIA ROAD, RIGHT INTO GRAND CENTRAL (OFF-LOAD PASSENGERS), BACK TO PRETORIA MAIN ROAD, LEFT INTO COOPERATE PARK, BACK TO MAIN PRETORIA ROAD, INTO COOPERATE PARK NORTH, RETURN TO MAIN PRETORIA ROAD, RIGHT INTO LEVER ROAD IN NOORDWYK, LEFT INTO VODA WORLD, LEFT INTO LE ROUX AVENUE, PROCEED TO CRESWALD STREET, PROCEED TO MIDWAY SHOPPING CENTRE, PROCEED VORNA VALLEY, BACK TO LEVER ROAD, INTO LE ROUX TO HALFWAY HOUSE MAIN TAXI RANK IN MIDRAND.

RETURN JOURNEY: AS DESCRIBED ABOVE IN REVERSE.

7.1.1.7. ALEXANDRA MAIN TAXI RANK @ 15TH AVENUE (Origin), KEMPTON PARK STATION TAXI RANK (Destination) -GPCOJATA0309(1001KI1001K610051479)FROM ALEXANDRA MAIN TAXI RANK AT 15TH AVENUE, TURN RIGHT INTO ROOSEVELT ROAD, RIGHT INTO WATT STREET, INTO PAN AFRICA TAXI RANK, RIGHT INTO 2ND STREET, TURN LEFT INTO LONDON ROAD, RIGHT INTO CANNING ROAD, PROCEED INTO MAIN ROAD, PROCEED INTO WORDSWORTH ROAD, TURN LEFT INTO MODDERFONTEIN ROAD, CURVE RIGHT INTO JOHANNESBURG ROAD, PROCEED INTO CENTENARY ROAD, LEFT INTO HIGH STREET, LEFT INTO BLOEMFONTEIN AVENUE, INTO BUS AND TAXI TERMINALS IN MODDERFONTEIN, RETURN BACK INTO BLOEMFONTIEN AVENUE, VIA HIGH STREET, VIA FOUNDERS VIEW (DROP OFF & PICK UP) LEFT INTO (R25) KEMPTON PARK PROCEED TO (M39) KEMPTON PARK, TURN LEFT INTO C.R. SWART STREET, TURN RIGHT INTO PRETORIA ROAD, TURN RIGHT INTO KEMPTON PARK TAXI RANK AND BACK, RETURN THE SAME ROUTE IN REVERSE.

 AOGPGP0110720 2) SE SIKHAKHANE 6103085386080 8 4) not available New OL 6) 	 3) 1613 ZIMBABWE LOOP, ALEXANDRA, JOHANNESBURG, 2090 ALEXANDRA TAXI ASSOCIATION 5) 1 x 14 (Seating) Gazette Number: GPGWR294(NEW APPL) (30 Jun 2017)

7.1.) Proposed List of Routes

- 7.1.1.) Minibus taxi-type service
- 7.1.1.1. JOHANNESBURG PARK CENTRAL TAXI RANK/JACK MINCER (Origin), LIMBRO PARK BUSINESS CENTRE TEMPORARY ALLOCATED TAXI RANK (Destination) - GPCOJATA0313(1001KS1001KW00051462)FROM JOHANNESBURG PARK CENTRAL TAXI RANK, TURN RIGHT INTO TWIST, CLAREDON PLACE, LOUIS BOTHA AVENUE, RIGHT INTO DUNNATOR, HATHORN, LEFT VILJOEN, JOSEPH AVENUE, ATHOL, JOHANESSBURG ROAD. LEFT INTO 2ND STREET, CORLET DRIVE, VAN DER LINDE, CANNING ROAD, MAIN ROAD, SHAKESPEARE ROAD, RIGHT VICTORIA ROAD, LEFT INTO SHERDIDAN ROAD, RIGHT INTO LONDON ROAD, LEFT INTO 1ST ROAD, LEFT INTO 2ND AVENUE, RIGHT INTO 3RD ROAD, LEFT INTO MALBORO ROAD, RIGHT INTO LIMBRO PARK BUSINESS CENTRE TEMPORARY ALLOCATED TAXI RANK AND RETURN WITH THE SAME ROUTE IN REVERSE.
- 7.1.1.2. JOHANNESBURG PARK CENTRAL TAXI RANK/JACK MINCER (Origin), NORWOOD BUS AND TAXI TERMINAL AT ATHOL AND HAMLIN STREET (Destination) - GPCOJATA0321(1001KS1001L300051464)FROM JOHANNESBURG PARK CENTRAL TAXI RANK/ JACK MINCER TAXI RANK, LEFT INTO TWIST STREET, INTO CLAREDON PLACE, LOUIS BOTHA, TURN LEFT INTO OSBORN DRIVE, TURN RIGHT INTO GRANT AVENUE, PROCEED INTO 6TH AVENUE, TURN RIGHT INTO NORWOOD SHOPPING CENTRE, BACK INTO 6TH AVENUE, TURN RIGHT INTO HAMLIN EXTENSION, TURN INTO BUS AND TAXI TERMINAL AT ATHOL ROAD, BACK INTO HAMLIN STREET, TURN RIGHT INTO SCOTTS STREET (OFF-LOAD & PICK UP PASSENGERS), BACK INTO HAMLIN STREET, INTO BUS & TAXI TERMINAL AND RETURN VIA THE SAME ROUTE IN REVERSE.
- 7.1.1.3. JOHANNESBURG PARK CENTRAL TAXI RANK/JACK MINCER (Origin), LIMBRO PARK BUSINESS CENTRE TEMPORARY ALLOCATED TAXI RANK (Destination) - GPCOJATA0332(1001KS1001KW00051456)FROM JCK MINCER PARK CENTRAL TAXI RANK, TURN LEFT INTO TWIST, TURN RIGHT INTO CLARANDON PLACE, PROCEED INTO LOUI BOTHA AVE, TURN RIGHT INTO HATHON STREET, TURNLEFT INTO JOSEPH STREET, TURN RIGHT INTO ATHOL, TURN LEFT INTO JHB ROAD, TURN LEFT MODDERFONTEIN ROAD, TURN LEFT WORDSWORTH STREET, TURN RIGHT INTO SHAKESPEAR STREET,
- 7.1.1.4. JOHANNESBURG JACK MINCER TAXI RANK (Origin), QUEENS (Parktown Estate) (Destination) -GPCOJATA0341(1001YI135KIH00058476)FROM JOHANNESBURG PARK CENTRAL / JACK MINCER TAXI RANK, LOAD, TURN RIGHT INTO TWIST STREET, TURN LEFT INTO CLARENDON PLACE, TURN LEFT INTO BOUNDARY ROAD, TURN LEFT INTO RIDGE ROAD, TURN RIGHT INTO YORK STREET, PROCEED INTO JUBILEE STREET,

TURN RIGHT INTO QUEENS STREET, PROCEED TO JOHANNESBURG HOSPITAL TAXI RANK, DROP OFF AND LOAD.

RETURN ROUTE

FROM JOHANNEBSURG HOSPITAL TAXI RANK, LOAD, TURN LEFT INTO JUBILEE STREET, PROCEED AND TURN LEFT INTO RIDGE ROAD, TURN RIGHT INTO BOUNDARY ROAD, TURN RIGHT INTO WILLIES ROAD, TURN LEFT INTO CLAIM STREET, TURN RIGHT INTO PLEIN STREET, PROCEED INTO JOHANNESBURG PARK CENTRAL TAXI RANK, DROP OFF AND LOAD.

7.1.1.5. ALEXANDRA MAIN TAXI RANK @ 15TH AVENUE (Origin), DOORNFONEIN BUS AND TAXI TERMINALS (RANK) (Destination) - GPCOJATA0314(1001KI1001KX00051488)FROM ALEXANDRA MAIN TAXI RANK AT 15TH AVENUE, TURN RIGHT INTO ROOSEVELDT, RIGHT INTO WATT STREET, PROCEED TO PAN AFRICA TAXI RANK TURN LEFT INTO 3RD STREET, TURN RIGHT INTO WATT STREET, TURN LEFT INTO MAIN PRETORIA ROAD PROCEED INTO LOUIS BOTHA AVENUE, TURN LEFT INTO JOE SLOVO DRIVE, LEFT INTO ST ANDREWS STREET, TURN RIGHT INTO BUS AND TAXI TERMINALS IN DOORFONTEIN.

RETURN JOURNEY: TURN RIGHT INTO CHARLES STREET, BACK INTO JOE SLOVO, RETURN JOUNEY AS DESCRIBED ABOVE IN REVERSE.

7.1.1.6. ALEXANDRA MAIN TAXI RANK @ 15TH AVENUE (Origin), JOHANNESBURG TEMPORARY ALLOCATED TAXI RANK @ CNR ALBERT & DELVERS STREET (Destination) - GPCOJATA0324(1001KI1001L600051484)FROM ALEXANDRA MAIN TAXI RANK AT 15TH AVENUE, RIGHT INTO ROOSEVELDT STREET, RIGHT INTO WATT STREET INTO PAN AFRICA TAXI RANK, LEFT INTO 3RD STREET, RIGHT INTO WATT STREET, LEFT INTO MAIN PRETORIA ROAD, PROCEED TO LOUIS BOTHA AVENUE, PROCEED TO CLARENDON PLACE, PROCEED TO KLEIN STREET, PROCEED INTO VON WILLIEGH STREET, LEFT INTO JOHANNESBURG TEMPOARY ALLOCATED TAXI RANK @ CORNER OF ALBERT AND DELVERS STREET).

RETURN JOURNEY, WITH THE SAME ROUTE UP TO PAN AFRICA TAXI RANK, LEFT INTO 2ND STREET, PROCEED TO SELBOURNE STREET, LEFT INTO 12TH AVENUE, RIGHT INTO SELBOURNE NORTH, RIGHT INTO 15TH AVENUE, LEFT INTO SELBOURNE, RIGHT INTO 18TH AVENUE, LEFT INTO ROOSEVELDT VIA EASTBANK, FAR EASTBANK, RIGHT INTO FAR EASTBANK DRIVE, LEFT INTO SOUTH AFRICA CRESCENT IN TSUTSUMANI VILLAGE, BACK USING SAME ROUTE TO 15TH AVENUE TAXI RANK.

7.1.1.7. ALEXANDRA MAIN TAXI RANK @ 15TH AVENUE (Origin), NATALSPRUIT HOSPITAL TAXI RANK IN KATLEHONG (Destination) - GPCOJATA0323(1001KI1001L510051478)FROM ALEXANDRA MAIN TAXI RANK @ 15TH AVENUE, TURN RIGHT INTO ROOSEVELT, TURN RIGHT INTO WATT STREET, TURN LEFT INTO 2ND STREET, TURN INTO PAN AFRICA TAXI RANK, TURN LEFT INTO LONDON ROAD, TURN RIGHT INTO CANNING ROAD, INTO MAIN ROAD THEN PROCEED TO WORDSWORTH ROAD, TURN LEFT INTO MODDERFONTEIN ROAD, LEFT INTO N3, LEFT INTO R103, INTO REEF ROAD, INTO MASAKHANE STREET, INTO KGOTSO STREET, RIGHT INTO NATALSPRUIT TAXI RANK IN KATLEHONG.

RETURN JOURNEY: FROM KATLEHONG WITH THE SAME ROUTE UP TO PAN AFRICA TAXI RANK, LEFT INTO SECOND STREET, RIGHT INTO SELBOURNE STREET, LEFT INTO 12TH AVENUE, RIGHT INTO SELBOURNE NORTH, RIGHT INTO 15TH AVENUE, LEFT INTO SELBOURNE, RIGHT INTO 18TH AVENUE, LEFT INTO ROOSEVELDT VIA FAR EASTBANK, RIGHT INTO FAR EASTBANK DRIVE, LEFT INTO AFRICA STREET, INTO SOUTH AFIRICA CRESCENT INTO TSUTSUMANI VILLAGE AND RETURN TO 15TH AVENUE TAXI RANK.

7.1.1.8. ALEXANDRA MAIN TAXI RANK @ 15TH AVENUE (Origin), JOHANNESBURG PARK CENTRAL TAXI RANK/JACK MINCER (Destination) - GPCOJATA0326(1001KI1001KS00051476)FROM ALEXANDRA MAIN TAXI RANK @ 15TH AVENUE, RIGHT INTO ROOSEVELDT, RIGHT INTO WATT STREET INTO PAN AFRICA TAXI RANK, LEFT INTO 3RD STREET, RIGHT INTO WATT STREET, LEFT INTO MAIN PRETORIA ROAD PROCEED INTO LOUIS BOTHA AVENUE VIA BALFOUR SHOPPING CENTRE VIA ORANGE GROVE VIA YEOVILLE PROCEED TO CLAREDON PLACE PROCEED TO KLEIN STREET, LEFT INTO BREE STREET, LEFT INTO TWIST STREET INTO JACK MINCER/PARK CENTRAL TAXI RANK.

RETURN JOURNEY: TURN LEFT INTO TWIST INTO CLAREDON PLACE THEN USE THE SAME ROUTE AS ABOVE.

ALTERNATIVE RETURN JOURNEY:

FROM JACK MINCER, LEFT INTO TWIST, TURN RIGHT INTO CLAREDON PLACE, PROCEED TO LOUIS BOTHA, TURN LEFT INTO HOUGHTON DRIVE, PROCEED TO JOE SLOVO DRIVE, RIGHT INTO N1 SOUTH INTO N1 NORTH, OFF-RAMP INTO GREYSTON DRIVE, TURN RIGHT INTO GREYSTON DRIVE, PROCEED TO RAUTENBACH STREET, LEFT INTO FOX STREET, RIGHT INTO THORA CRESENT, LEFT MAIN PRETORIA ROAD, RIGHT INTO 4TH STREET IN MALBORO, RIGHT INTO 1ST AVENUE, LEFT INTO VASCO DA GAMA, RIGHT INTO 16TH AVENUE, RIGHT INTO SELBOURNE STREET INTO 15 TH AVENUE MAIN TAXI RANK.

1) AOGPGP0110721 2) SE SIKHAKHANE 6103085386080

4) not available New OL6)

3) 1613 ZIMBABWE LOOP, ALEXANDRA, JOHANNESBURG, 2090 ALEXANDRA TAXI ASSOCIATION
5) 1 x 14 (Seating)
Gazette Number: GPGWR294(NEW APPL) (30 Jun 2017)

7.1.) Proposed List of Routes

- 7.1.1.) Minibus taxi-type service
- 7.1.1.1. ALEXANDRA MAIN TAXI RANK @ 15TH AVENUE (Origin), JOHANNESBURG PARK CENTRAL TAXI RANK/JACK MINCER (Destination) - GPCOJATA0326(1001KI1001KS00051476)FROM ALEXANDRA MAIN TAXI RANK @ 15TH AVENUE, RIGHT INTO ROOSEVELDT, RIGHT INTO WATT STREET INTO PAN AFRICA TAXI RANK, LEFT INTO 3RD STREET, RIGHT INTO WATT STREET, LEFT INTO MAIN PRETORIA ROAD PROCEED INTO LOUIS BOTHA AVENUE VIA BALFOUR SHOPPING CENTRE VIA ORANGE GROVE VIA YEOVILLE PROCEED TO CLAREDON PLACE PROCEED TO KLEIN STREET, LEFT INTO BREE STREET, LEFT INTO TWIST STREET INTO JACK MINCER/PARK CENTRAL TAXI RANK.

RETURN JOURNEY: TURN LEFT INTO TWIST INTO CLAREDON PLACE THEN USE THE SAME ROUTE AS ABOVE.

ALTERNATIVE RETURN JOURNEY:

FROM JACK MINCER, LEFT INTO TWIST, TURN RIGHT INTO CLAREDON PLACE, PROCEED TO LOUIS BOTHA, TURN LEFT INTO HOUGHTON DRIVE, PROCEED TO JOE SLOVO DRIVE, RIGHT INTO N1 SOUTH INTO N1 NORTH, OFF-RAMP INTO GREYSTON DRIVE, TURN RIGHT INTO GREYSTON DRIVE, PROCEED TO RAUTENBACH STREET, LEFT INTO FOX STREET, RIGHT INTO THORA CRESENT, LEFT MAIN PRETORIA ROAD, RIGHT INTO 4TH STREET IN MALBORO, RIGHT INTO 1ST AVENUE, LEFT INTO VASCO DA GAMA, RIGHT INTO 16TH AVENUE, RIGHT INTO SELBOURNE STREET INTO 15 TH AVENUE MAIN TAXI RANK.

7.1.1.2. ALEXANDRA MAIN TAXI RANK @ 15TH AVENUE (Origin), NATALSPRUIT HOSPITAL TAXI RANK IN KATLEHONG (Destination) - GPCOJATA0323(1001KI1001L510051478)FROM ALEXANDRA MAIN TAXI RANK @ 15TH AVENUE, TURN RIGHT INTO ROOSEVELT, TURN RIGHT INTO WATT STREET, TURN LEFT INTO 2ND STREET, TURN INTO PAN AFRICA TAXI RANK, TURN LEFT INTO LONDON ROAD, TURN RIGHT INTO CANNING ROAD, INTO MAIN ROAD THEN PROCEED TO WORDSWORTH ROAD, TURN LEFT INTO MODDERFONTEIN ROAD, LEFT INTO N3, LEFT INTO R103, INTO REEF ROAD, INTO MASAKHANE STREET, INTO KGOTSO STREET, RIGHT INTO NATALSPRUIT TAXI RANK IN KATLEHONG.

RETURN JOURNEY: FROM KATLEHONG WITH THE SAME ROUTE UP TO PAN AFRICA TAXI RANK, LEFT INTO SECOND STREET, RIGHT INTO SELBOURNE STREET, LEFT INTO 12TH AVENUE, RIGHT INTO SELBOURNE NORTH, RIGHT INTO 15TH AVENUE, LEFT INTO SELBOURNE, RIGHT INTO 18TH AVENUE, LEFT INTO ROOSEVELDT VIA FAR EASTBANK, RIGHT INTO FAR EASTBANK DRIVE, LEFT INTO AFRICA STREET, INTO SOUTH AFIRICA CRESCENT INTO TSUTSUMANI VILLAGE AND RETURN TO 15TH AVENUE TAXI RANK.

- 7.1.1.3. ALEXANDRA MAIN TAXI RANK @ 15TH AVENUE (Origin), ALEXANDRA LOCAL OPERATIONS (Destination) -GPCOJATA0327(1001KI1001L900051483)FROM ALEXANDRA MAIN TAXI RANK AT 15TH AVENUE ALEXANDRA VIA THE FOLLOWING ROUTES TO PAN AFRICA: SELBOURNE STREET, INTO JOE NHLANHLA STREET, VASCO DA GAM, MALBORO, ROOSEVELT, EASTBANK, TSUTSUMANI VILLAGE AND LONDON ROAD, AND BACK INTO THE RANK AT 15TH AVENUE RANK, IN REVERSE.
- 7.1.1.4. ALEXANDRA MAIN TAXI RANK @ 15TH AVENUE (Origin), JOHANNESBURG TEMPORARY ALLOCATED TAXI RANK @ CNR ALBERT & DELVERS STREET (Destination) - GPCOJATA0324(1001KI1001L600051484)FROM ALEXANDRA MAIN TAXI RANK AT 15TH AVENUE, RIGHT INTO ROOSEVELDT STREET, RIGHT INTO WATT STREET INTO PAN AFRICA TAXI RANK, LEFT INTO 3RD STREET, RIGHT INTO WATT STREET, LEFT INTO MAIN PRETORIA ROAD, PROCEED TO LOUIS BOTHA AVENUE, PROCEED TO CLARENDON PLACE, PROCEED TO KLEIN STREET, PROCEED INTO VON WILLIEGH STREET, LEFT INTO JOHANNESBURG TEMPOARY ALLOCATED TAXI RANK @ CORNER OF ALBERT AND DELVERS STREET).

RETURN JOURNEY, WITH THE SAME ROUTE UP TO PAN AFRICA TAXI RANK, LEFT INTO 2ND STREET, PROCEED T0 SELBOURNE STREET, LEFT INTO 12TH AVENUE, RIGHT INTO SELBOURNE NORTH, RIGHT INTO 15TH AVENUE, LEFT INTO SELBOURNE, RIGHT INTO 18TH AVENUE, LEFT INTO ROOSEVELDT VIA EASTBANK, FAR EASTBANK, RIGHT INTO FAR EASTBANK DRIVE, LEFT INTO SOUTH AFRICA CRESCENT IN TSUTSUMANI VILLAGE, BACK USING SAME ROUTE TO 15TH AVENUE TAXI RANK. 7.1.1.5. ALEXANDRA MAIN TAXI RANK @ 15TH AVENUE (Origin), DOORNFONEIN BUS AND TAXI TERMINALS (RANK) (Destination) - GPCOJATA0314(1001KI1001KX00051488)FROM ALEXANDRA MAIN TAXI RANK AT 15TH AVENUE, TURN RIGHT INTO ROOSEVELDT, RIGHT INTO WATT STREET, PROCEED TO PAN AFRICA TAXI RANK TURN LEFT INTO 3RD STREET, TURN RIGHT INTO WATT STREET, TURN LEFT INTO MAIN PRETORIA ROAD PROCEED INTO LOUIS BOTHA AVENUE, TURN LEFT INTO JOE SLOVO DRIVE, LEFT INTO ST ANDREWS STREET, TURN RIGHT INTO BUS AND TAXI TERMINALS IN DOORFONTEIN.

RETURN JOURNEY: TURN RIGHT INTO CHARLES STREET, BACK INTO JOE SLOVO, RETURN JOUNEY AS DESCRIBED ABOVE IN REVERSE.

7.1.1.6. JOHANNESBURG JACK MINCER TAXI RANK (Origin), QUEENS (Parktown Estate) (Destination) -GPCOJATA0341(1001YI135KIH00058476)FROM JOHANNESBURG PARK CENTRAL / JACK MINCER TAXI RANK, LOAD, TURN RIGHT INTO TWIST STREET, TURN LEFT INTO CLARENDON PLACE, TURN LEFT INTO BOUNDARY ROAD, TURN LEFT INTO RIDGE ROAD, TURN RIGHT INTO YORK STREET, PROCEED INTO JUBILEE STREET, TURN RIGHT INTO QUEENS STREET, PROCEED TO JOHANNESBURG HOSPITAL TAXI RANK, DROP OFF AND LOAD.

RETURN ROUTE FROM JOHANNEBSURG HOSPITAL TAXI RANK, LOAD, TURN LEFT INTO JUBILEE STREET, PROCEED AND TURN LEFT INTO RIDGE ROAD, TURN RIGHT INTO BOUNDARY ROAD, TURN RIGHT INTO WILLIES ROAD, TURN LEFT INTO CLAIM STREET, TURN RIGHT INTO PLEIN STREET, PROCEED INTO JOHANNESBURG PARK CENTRAL TAXI RANK, DROP OFF AND LOAD.

- 7.1.1.7. JOHANNESBURG PARK CENTRAL TAXI RANK/JACK MINCER (Origin), LIMBRO PARK BUSINESS CENTRE TEMPORARY ALLOCATED TAXI RANK (Destination) - GPCOJATA0313(1001KS1001KW00051462)FROM JOHANNESBURG PARK CENTRAL TAXI RANK, TURN RIGHT INTO TWIST, CLAREDON PLACE, LOUIS BOTHA AVENUE, RIGHT INTO DUNNATOR, HATHORN, LEFT VILJOEN, JOSEPH AVENUE, ATHOL, JOHANESSBURG ROAD. LEFT INTO 2ND STREET, CORLET DRIVE, VAN DER LINDE, CANNING ROAD, MAIN ROAD, SHAKESPEARE ROAD, RIGHT VICTORIA ROAD, LEFT INTO SHERDIDAN ROAD, RIGHT INTO LONDON ROAD, LEFT INTO 1ST ROAD, LEFT INTO 2ND AVENUE, RIGHT INTO 3RD ROAD, LEFT INTO MALBORO ROAD, RIGHT INTO LIMBRO PARK BUSINESS CENTRE TEMPORARY ALLOCATED TAXI RANK AND RETURN WITH THE SAME ROUTE IN REVERSE.
- 7.1.1.8. JOHANNESBURG PARK CENTRAL TAXI RANK/JACK MINCER (Origin), NORWOOD BUS AND TAXI TERMINAL AT ATHOL AND HAMLIN STREET (Destination) - GPCOJATA0321(1001KS1001L300051464)FROM JOHANNESBURG PARK CENTRAL TAXI RANK/ JACK MINCER TAXI RANK, LEFT INTO TWIST STREET, INTO CLAREDON PLACE, LOUIS BOTHA, TURN LEFT INTO OSBORN DRIVE, TURN RIGHT INTO GRANT AVENUE, PROCEED INTO 6TH AVENUE, TURN RIGHT INTO NORWOOD SHOPPING CENTRE, BACK INTO 6TH AVENUE, TURN RIGHT INTO HAMLIN EXTENSION, TURN INTO BUS AND TAXI TERMINAL AT ATHOL ROAD, BACK INTO HAMLIN STREET, TURN RIGHT INTO SCOTTS STREET (OFF-LOAD & PICK UP PASSENGERS), BACK INTO HAMLIN STREET, INTO BUS & TAXI TERMINAL AND RETURN VIA THE SAME ROUTE IN REVERSE.

1) AOGPGP0110722 2) SE SIKHAKHANE 6103085386080 4	3) 1613 ZIMBABWE LOOP, ALEXANDRA, JOHANNESBURG, 2090 ALEXANDRA TAXI ASSOCIATION
4) not available New OL	5) 1 x 14 (Seating)
6)	Gazette Number: GPGWR294(NEW APPL) (30 Jun 2017)

7.1.) Proposed List of Routes

7.1.1.) Minibus taxi-type service

7.1.1.1. JOHANNESBURG PARK CENTRAL TAXI RANK/JACK MINCER (Origin), NORWOOD BUS AND TAXI TERMINAL AT ATHOL AND HAMLIN STREET (Destination) - GPCOJATA0321(1001KS1001L300051464)FROM JOHANNESBURG PARK CENTRAL TAXI RANK/ JACK MINCER TAXI RANK, LEFT INTO TWIST STREET, INTO CLAREDON PLACE, LOUIS BOTHA, TURN LEFT INTO OSBORN DRIVE, TURN RIGHT INTO GRANT AVENUE, PROCEED INTO 6TH AVENUE, TURN RIGHT INTO NORWOOD SHOPPING CENTRE, BACK INTO 6TH AVENUE, TURN RIGHT INTO HAMLIN EXTENSION, TURN INTO BUS AND TAXI TERMINAL AT ATHOL ROAD, BACK INTO HAMLIN STREET, TURN RIGHT INTO SCOTTS STREET (OFF-LOAD & PICK UP PASSENGERS), BACK INTO HAMLIN STREET, INTO BUS & TAXI TERMINAL AND RETURN VIA THE SAME ROUTE IN REVERSE.

- 7.1.1.2. JOHANNESBURG PARK CENTRAL TAXI RANK/JACK MINCER (Origin), LIMBRO PARK BUSINESS CENTRE TEMPORARY ALLOCATED TAXI RANK (Destination) - GPCOJATA0313(1001KS1001KW00051462)FROM JOHANNESBURG PARK CENTRAL TAXI RANK, TURN RIGHT INTO TWIST, CLAREDON PLACE, LOUIS BOTHA AVENUE, RIGHT INTO DUNNATOR, HATHORN, LEFT VILJOEN, JOSEPH AVENUE, ATHOL, JOHANESSBURG ROAD. LEFT INTO 2ND STREET, CORLET DRIVE, VAN DER LINDE, CANNING ROAD, MAIN ROAD, SHAKESPEARE ROAD, RIGHT VICTORIA ROAD, LEFT INTO SHERDIDAN ROAD, RIGHT INTO LONDON ROAD, LEFT INTO 1ST ROAD, LEFT INTO 2ND AVENUE, RIGHT INTO 3RD ROAD, LEFT INTO MALBORO ROAD, RIGHT INTO LIMBRO PARK BUSINESS CENTRE TEMPORARY ALLOCATED TAXI RANK AND RETURN WITH THE SAME ROUTE IN REVERSE.
- 7.1.1.3. ALEXANDRA MAIN TAXI RANK @ 15TH AVENUE (Origin), DOORNFONEIN BUS AND TAXI TERMINALS (RANK) (Destination) - GPCOJATA0314(1001KI1001KX00051488)FROM ALEXANDRA MAIN TAXI RANK AT 15TH AVENUE, TURN RIGHT INTO ROOSEVELDT, RIGHT INTO WATT STREET, PROCEED TO PAN AFRICA TAXI RANK TURN LEFT INTO 3RD STREET, TURN RIGHT INTO WATT STREET, TURN LEFT INTO MAIN PRETORIA ROAD PROCEED INTO LOUIS BOTHA AVENUE, TURN LEFT INTO JOE SLOVO DRIVE, LEFT INTO ST ANDREWS STREET, TURN RIGHT INTO BUS AND TAXI TERMINALS IN DOORFONTEIN.

RETURN JOURNEY: TURN RIGHT INTO CHARLES STREET, BACK INTO JOE SLOVO, RETURN JOUNEY AS DESCRIBED ABOVE IN REVERSE.

7.1.1.4. JOHANNESBURG JACK MINCER TAXI RANK (Origin), QUEENS (Parktown Estate) (Destination) -GPCOJATA0341(1001YI135KIH00058476)FROM JOHANNESBURG PARK CENTRAL / JACK MINCER TAXI RANK, LOAD, TURN RIGHT INTO TWIST STREET, TURN LEFT INTO CLARENDON PLACE, TURN LEFT INTO BOUNDARY ROAD, TURN LEFT INTO RIDGE ROAD, TURN RIGHT INTO YORK STREET, PROCEED INTO JUBILEE STREET, TURN RIGHT INTO QUEENS STREET, PROCEED TO JOHANNESBURG HOSPITAL TAXI RANK, DROP OFF AND LOAD.

RETURN ROUTE

FROM JOHANNEBSURG HOSPITAL TAXI RANK, LOAD, TURN LEFT INTO JUBILEE STREET, PROCEED AND TURN LEFT INTO RIDGE ROAD, TURN RIGHT INTO BOUNDARY ROAD, TURN RIGHT INTO WILLIES ROAD, TURN LEFT INTO CLAIM STREET, TURN RIGHT INTO PLEIN STREET, PROCEED INTO JOHANNESBURG PARK CENTRAL TAXI RANK, DROP OFF AND LOAD.

- 7.1.1.5. ALEXANDRA MAIN TAXI RANK @ 15TH AVENUE (Origin), ALEXANDRA LOCAL OPERATIONS (Destination) -GPCOJATA0327(1001KI1001L900051483)FROM ALEXANDRA MAIN TAXI RANK AT 15TH AVENUE ALEXANDRA VIA THE FOLLOWING ROUTES TO PAN AFRICA: SELBOURNE STREET, INTO JOE NHLANHLA STREET, VASCO DA GAM, MALBORO, ROOSEVELT, EASTBANK, TSUTSUMANI VILLAGE AND LONDON ROAD, AND BACK INTO THE RANK AT 15TH AVENUE RANK, IN REVERSE.
- 7.1.1.6. ALEXANDRA MAIN TAXI RANK @ 15TH AVENUE (Origin), JOHANNESBURG TEMPORARY ALLOCATED TAXI RANK @ CNR ALBERT & DELVERS STREET (Destination) - GPCOJATA0324(1001KI1001L600051484)FROM ALEXANDRA MAIN TAXI RANK AT 15TH AVENUE, RIGHT INTO ROOSEVELDT STREET, RIGHT INTO WATT STREET INTO PAN AFRICA TAXI RANK, LEFT INTO 3RD STREET, RIGHT INTO WATT STREET, LEFT INTO MAIN PRETORIA ROAD, PROCEED TO LOUIS BOTHA AVENUE, PROCEED TO CLARENDON PLACE, PROCEED TO KLEIN STREET, PROCEED INTO VON WILLIEGH STREET, LEFT INTO JOHANNESBURG TEMPOARY ALLOCATED TAXI RANK @ CORNER OF ALBERT AND DELVERS STREET).

RETURN JOURNEY, WITH THE SAME ROUTE UP TO PAN AFRICA TAXI RANK, LEFT INTO 2ND STREET, PROCEED TO SELBOURNE STREET, LEFT INTO 12TH AVENUE, RIGHT INTO SELBOURNE NORTH, RIGHT INTO 15TH AVENUE, LEFT INTO SELBOURNE, RIGHT INTO 18TH AVENUE, LEFT INTO ROOSEVELDT VIA EASTBANK, FAR EASTBANK, RIGHT INTO FAR EASTBANK DRIVE, LEFT INTO SOUTH AFRICA CRESCENT IN TSUTSUMANI VILLAGE, BACK USING SAME ROUTE TO 15TH AVENUE TAXI RANK.

7.1.1.7. ALEXANDRA MAIN TAXI RANK @ 15TH AVENUE (Origin), NATALSPRUIT HOSPITAL TAXI RANK IN KATLEHONG (Destination) - GPCOJATA0323(1001KI1001L510051478)FROM ALEXANDRA MAIN TAXI RANK @ 15TH AVENUE, TURN RIGHT INTO ROOSEVELT, TURN RIGHT INTO WATT STREET, TURN LEFT INTO 2ND STREET, TURN INTO PAN AFRICA TAXI RANK, TURN LEFT INTO LONDON ROAD, TURN RIGHT INTO CANNING ROAD, INTO MAIN ROAD THEN PROCEED TO WORDSWORTH ROAD, TURN LEFT INTO MODDERFONTEIN ROAD, LEFT INTO N3, LEFT INTO R103, INTO REEF ROAD, INTO MASAKHANE STREET, INTO KGOTSO STREET, RIGHT INTO NATALSPRUIT TAXI RANK IN KATLEHONG.

RETURN JOURNEY: FROM KATLEHONG WITH THE SAME ROUTE UP TO PAN AFRICA TAXI RANK, LEFT INTO

SECOND STREET, RIGHT INTO SELBOURNE STREET, LEFT INTO 12TH AVENUE, RIGHT INTO SELBOURNE NORTH, RIGHT INTO 15TH AVENUE, LEFT INTO SELBOURNE, RIGHT INTO 18TH AVENUE, LEFT INTO ROOSEVELDT VIA FAR EASTBANK, RIGHT INTO FAR EASTBANK DRIVE, LEFT INTO AFRICA STREET, INTO SOUTH AFIRICA CRESCENT INTO TSUTSUMANI VILLAGE AND RETURN TO 15TH AVENUE TAXI RANK.

7.1.1.8. ALEXANDRA MAIN TAXI RANK @ 15TH AVENUE (Origin), JOHANNESBURG PARK CENTRAL TAXI RANK/JACK MINCER (Destination) - GPCOJATA0326(1001KI1001KS00051476)FROM ALEXANDRA MAIN TAXI RANK @ 15TH AVENUE, RIGHT INTO ROOSEVELDT, RIGHT INTO WATT STREET INTO PAN AFRICA TAXI RANK, LEFT INTO 3RD STREET, RIGHT INTO WATT STREET, LEFT INTO MAIN PRETORIA ROAD PROCEED INTO LOUIS BOTHA AVENUE VIA BALFOUR SHOPPING CENTRE VIA ORANGE GROVE VIA YEOVILLE PROCEED TO CLAREDON PLACE PROCEED TO KLEIN STREET, LEFT INTO BREE STREET, LEFT INTO TWIST STREET INTO JACK MINCER/PARK CENTRAL TAXI RANK.

RETURN JOURNEY: TURN LEFT INTO TWIST INTO CLAREDON PLACE THEN USE THE SAME ROUTE AS ABOVE.

ALTERNATIVE RETURN JOURNEY:

FROM JACK MINCER, LEFT INTO TWIST, TURN RIGHT INTO CLAREDON PLACE, PROCEED TO LOUIS BOTHA, TURN LEFT INTO HOUGHTON DRIVE, PROCEED TO JOE SLOVO DRIVE, RIGHT INTO N1 SOUTH INTO N1 NORTH, OFF-RAMP INTO GREYSTON DRIVE, TURN RIGHT INTO GREYSTON DRIVE, PROCEED TO RAUTENBACH STREET, LEFT INTO FOX STREET, RIGHT INTO THORA CRESENT, LEFT MAIN PRETORIA ROAD, RIGHT INTO 4TH STREET IN MALBORO, RIGHT INTO 1ST AVENUE, LEFT INTO VASCO DA GAMA, RIGHT INTO 16TH AVENUE, RIGHT INTO SELBOURNE STREET INTO 15 TH AVENUE MAIN TAXI RANK.

1) AOGPGP0110722 2) SE SIKHAKHANE 6103085386080 5	3) 1613 ZIMBABWE LOOP, ALEXANDRA, JOHANNESBURG, 2090 ALEXANDRA TAXI ASSOCIATION
4) not available New OL6)	5) 1 x 14 (Seating) Gazette Number: GPGWR294(NEW APPL) (30 Jun 2017)

- 7.1.) Proposed List of Routes
- 7.1.1.) Minibus taxi-type service
- 7.1.1.1. JOHANNESBURG PARK CENTRAL TAXI RANK/JACK MINCER (Origin), LIMBRO PARK BUSINESS CENTRE TEMPORARY ALLOCATED TAXI RANK (Destination) - GPCOJATA0313(1001KS1001KW00051462)FROM JOHANNESBURG PARK CENTRAL TAXI RANK, TURN RIGHT INTO TWIST, CLAREDON PLACE, LOUIS BOTHA AVENUE, RIGHT INTO DUNNATOR, HATHORN, LEFT VILJOEN, JOSEPH AVENUE, ATHOL, JOHANESSBURG ROAD. LEFT INTO 2ND STREET, CORLET DRIVE, VAN DER LINDE, CANNING ROAD, MAIN ROAD, SHAKESPEARE ROAD, RIGHT VICTORIA ROAD, LEFT INTO SHERDIDAN ROAD, RIGHT INTO LONDON ROAD, LEFT INTO 1ST ROAD, LEFT INTO 2ND AVENUE, RIGHT INTO 3RD ROAD, LEFT INTO MALBORO ROAD, RIGHT INTO LIMBRO PARK BUSINESS CENTRE TEMPORARY ALLOCATED TAXI RANK AND RETURN WITH THE SAME ROUTE IN REVERSE.
- 7.1.1.2. ALEXANDRA MAIN TAXI RANK @ 15TH AVENUE (Origin), NATALSPRUIT HOSPITAL TAXI RANK IN KATLEHONG (Destination) GPCOJATA0323(1001KI1001L510051478)FROM ALEXANDRA MAIN TAXI RANK @ 15TH AVENUE, TURN RIGHT INTO ROOSEVELT, TURN RIGHT INTO WATT STREET, TURN LEFT INTO 2ND STREET, TURN INTO PAN AFRICA TAXI RANK, TURN LEFT INTO LONDON ROAD, TURN RIGHT INTO CANNING ROAD, INTO MAIN ROAD THEN PROCEED TO WORDSWORTH ROAD, TURN LEFT INTO MODDERFONTEIN ROAD, LEFT INTO N3, LEFT INTO R103, INTO REEF ROAD, INTO MASAKHANE STREET, INTO KGOTSO STREET, RIGHT INTO NATALSPRUIT TAXI RANK IN KATLEHONG.

RETURN JOURNEY: FROM KATLEHONG WITH THE SAME ROUTE UP TO PAN AFRICA TAXI RANK, LEFT INTO SECOND STREET, RIGHT INTO SELBOURNE STREET, LEFT INTO 12TH AVENUE, RIGHT INTO SELBOURNE NORTH, RIGHT INTO 15TH AVENUE, LEFT INTO SELBOURNE, RIGHT INTO 18TH AVENUE, LEFT INTO ROOSEVELDT VIA FAR EASTBANK, RIGHT INTO FAR EASTBANK DRIVE, LEFT INTO AFRICA STREET, INTO SOUTH AFIRICA CRESCENT INTO TSUTSUMANI VILLAGE AND RETURN TO 15TH AVENUE TAXI RANK.

7.1.1.3. ALEXANDRA MAIN TAXI RANK @ 15TH AVENUE (Origin), JOHANNESBURG PARK CENTRAL TAXI RANK/JACK MINCER (Destination) - GPCOJATA0326(1001KI1001KS00051476)FROM ALEXANDRA MAIN TAXI RANK @ 15TH AVENUE, RIGHT INTO ROOSEVELDT, RIGHT INTO WATT STREET INTO PAN AFRICA TAXI RANK, LEFT INTO 3RD STREET, RIGHT INTO WATT STREET, LEFT INTO MAIN PRETORIA ROAD PROCEED INTO LOUIS BOTHA AVENUE VIA BALFOUR SHOPPING CENTRE VIA ORANGE GROVE VIA YEOVILLE PROCEED TO CLAREDON PLACE PROCEED TO KLEIN STREET, LEFT INTO BREE STREET, LEFT INTO TWIST STREET INTO JACK MINCER/PARK CENTRAL TAXI RANK.

RETURN JOURNEY: TURN LEFT INTO TWIST INTO CLAREDON PLACE THEN USE THE SAME ROUTE AS ABOVE.

ALTERNATIVE RETURN JOURNEY:

FROM JACK MINCER, LEFT INTO TWIST, TURN RIGHT INTO CLAREDON PLACE, PROCEED TO LOUIS BOTHA, TURN LEFT INTO HOUGHTON DRIVE, PROCEED TO JOE SLOVO DRIVE, RIGHT INTO N1 SOUTH INTO N1 NORTH, OFF-RAMP INTO GREYSTON DRIVE, TURN RIGHT INTO GREYSTON DRIVE, PROCEED TO RAUTENBACH STREET, LEFT INTO FOX STREET, RIGHT INTO THORA CRESENT, LEFT MAIN PRETORIA ROAD, RIGHT INTO 4TH STREET IN MALBORO, RIGHT INTO 1ST AVENUE, LEFT INTO VASCO DA GAMA, RIGHT INTO 16TH AVENUE, RIGHT INTO SELBOURNE STREET INTO 15 TH AVENUE MAIN TAXI RANK.

- 7.1.1.4. JOHANNESBURG PARK CENTRAL TAXI RANK/JACK MINCER (Origin), NORWOOD BUS AND TAXI TERMINAL AT ATHOL AND HAMLIN STREET (Destination) - GPCOJATA0321(1001KS1001L300051464)FROM JOHANNESBURG PARK CENTRAL TAXI RANK/ JACK MINCER TAXI RANK, LEFT INTO TWIST STREET, INTO CLAREDON PLACE, LOUIS BOTHA, TURN LEFT INTO OSBORN DRIVE, TURN RIGHT INTO GRANT AVENUE, PROCEED INTO 6TH AVENUE, TURN RIGHT INTO NORWOOD SHOPPING CENTRE, BACK INTO 6TH AVENUE, TURN RIGHT INTO HAMLIN EXTENSION, TURN INTO BUS AND TAXI TERMINAL AT ATHOL ROAD, BACK INTO HAMLIN STREET, TURN RIGHT INTO SCOTTS STREET (OFF-LOAD & PICK UP PASSENGERS), BACK INTO HAMLIN STREET, INTO BUS & TAXI TERMINAL AND RETURN VIA THE SAME ROUTE IN REVERSE.
- 7.1.1.5. ALEXANDRA MAIN TAXI RANK @ 15TH AVENUE (Origin), ALEXANDRA LOCAL OPERATIONS (Destination) -GPCOJATA0327(1001KI1001L900051483)FROM ALEXANDRA MAIN TAXI RANK AT 15TH AVENUE ALEXANDRA VIA THE FOLLOWING ROUTES TO PAN AFRICA: SELBOURNE STREET, INTO JOE NHLANHLA STREET, VASCO DA GAM, MALBORO, ROOSEVELT, EASTBANK, TSUTSUMANI VILLAGE AND LONDON ROAD, AND BACK INTO THE RANK AT 15TH AVENUE RANK, IN REVERSE.
- 7.1.1.6. ALEXANDRA MAIN TAXI RANK @ 15TH AVENUE (Origin), DOORNFONEIN BUS AND TAXI TERMINALS (RANK) (Destination) - GPCOJATA0314(1001KI1001KX00051488)FROM ALEXANDRA MAIN TAXI RANK AT 15TH AVENUE, TURN RIGHT INTO ROOSEVELDT, RIGHT INTO WATT STREET, PROCEED TO PAN AFRICA TAXI RANK TURN LEFT INTO 3RD STREET, TURN RIGHT INTO WATT STREET, TURN LEFT INTO MAIN PRETORIA ROAD PROCEED INTO LOUIS BOTHA AVENUE, TURN LEFT INTO JOE SLOVO DRIVE, LEFT INTO ST ANDREWS STREET, TURN RIGHT INTO BUS AND TAXI TERMINALS IN DOORFONTEIN.

RETURN JOURNEY: TURN RIGHT INTO CHARLES STREET, BACK INTO JOE SLOVO, RETURN JOUNEY AS DESCRIBED ABOVE IN REVERSE.

7.1.1.7. JOHANNESBURG JACK MINCER TAXI RANK (Origin), QUEENS (Parktown Estate) (Destination) -GPCOJATA0341(1001YI135KIH00058476)FROM JOHANNESBURG PARK CENTRAL / JACK MINCER TAXI RANK, LOAD, TURN RIGHT INTO TWIST STREET, TURN LEFT INTO CLARENDON PLACE, TURN LEFT INTO BOUNDARY ROAD, TURN LEFT INTO RIDGE ROAD, TURN RIGHT INTO YORK STREET, PROCEED INTO JUBILEE STREET, TURN RIGHT INTO QUEENS STREET, PROCEED TO JOHANNESBURG HOSPITAL TAXI RANK, DROP OFF AND LOAD.

RETURN ROUTE FROM JOHANNEBSURG HOSPITAL TAXI RANK, LOAD, TURN LEFT INTO JUBILEE STREET, PROCEED AND TURN LEFT INTO RIDGE ROAD, TURN RIGHT INTO BOUNDARY ROAD, TURN RIGHT INTO WILLIES ROAD, TURN LEFT INTO CLAIM STREET, TURN RIGHT INTO PLEIN STREET, PROCEED INTO JOHANNESBURG PARK CENTRAL TAXI RANK, DROP OFF AND LOAD.

- 1) AOGPGP0110823 2) IS NGCONGO 6607025683083
- 8

4) not available New OL

6)

 3) NO3 TRICADE FLAT, BERIA, JOHANNESBURG, 2090 ALEXANDRA TAXI ASSOCIATION
 5) 1 x 15 (Seating) Gazette Number: GPGWR294(NEW APPL) (30 Jun 2017)

7.1.) Proposed List of Routes

7.1.1.) Minibus taxi-type service

7.1.1.1. JOHANNESBURG PARK CENTRAL TAXI RANK/JACK MINCER (Origin), FOURWAYS SHOPPING CENTRE MAIN TAXI RANK (Destination) - GPCOJATA0338(1001KS1001LE00051466)FROM JOHANNESBURG PARK CENTRAL

TAXI RANK/ JACK MINCER, TURN LEFT INTO TWIST STREET, TURN RIGHT INTO CLAREDON PLACE, PROCEED TO LOUIS BOTHA AVENUE, TURN LEFT INTO HOUGHTON DRIVE, PROCEED TO JOE SLOVO DRIVE, INTO N1 NORTH, PROCEED TO BEN SCHOEMAN INTO ROODEPOORT HIGHWAY, TURN LEFT R511 WILLIAM NICOL DRIVE, TURN SLOWNS SHOPPING CENTER, BACK INTO WILLIAM NICOL, LEFT INTO KING FISCHER STREET, INTO DOUGLASDALE SHOPPING CENTRE, BACK INTO WILLIAM NICOL, TURN RIGHT INTO MONTE CASINO BULARVARD, INTO TAXI RANK AT MONTE CASINO (OFF-LOADING & PICK UP PASSENGERS), TURN LEFT INTO WITTENKOPEN ROAD, RIGHT INTO PINELOPE STREET, INTO FOURWAYS CROSSING SHOPPING CENTRE, LEFT INTO WILLIAM NICOL, INTO GRAIGAVON STREET, INTO FOURWAY SHOPPING CENTRE (OFF-LOADING PASSENGERS), PROCEED TO ROOS STREET, TURN RIGHT INTO URANIUM STREET, RIGHT INTO LONEHILL BULAVARD INTO LONHILLE SHOPPING CENTRE, INTO TAXI LOADING BAY,

RETURN JOURNEY:

TURN RIGHT INTO LONEHILLE BOULEVARD, TURN LEFT INTO MAIN ROAD LEFT INTO ZINNIA ROAD INTO CASTLE KAYALAMI. BACK INTO MAIN ROAD. TURN RIGHT INTO WITKOPPEN ROAD, RIGHT INTO WILLIAM NICOL, AND LEFT INTO GRAIGAVON INTO FOURWAYS TAXI RANK. BACK TO JOHANNESBURG USING THE SAME ROUTE.

- 7.1.1.2. JOHANNESBURG PARK CENTRAL TAXI RANK/JACK MINCER (Origin), SANDTON MAIN TAXI RANK @ 5TH STREET (Destination) - GPCOJATA0328(1001KS1001KU00051467) FROM JOHANNESBURG PARK CENTRAL TAXI RANK/ JACK MINCER, TURN LEFT INTO TWIST, TURN RIGHT INTO CLARENDEN PLACE, PROCEED TO LOUIS BOTHA AVENUE, LEFT INTO HOUGHTON DRIVE INTO JOE SLOVO DRIVE, TURN RIGHT INTO NEWTON ROAD, TURN LEFT WEST STREET, PROCEED STRAIGHT INTO CENTRAL STREET. TURN RIGHT INTO PRETORIA STREET VIA OAKLANDS, LEFT INTO KRUGER STREET, TURN LEFT INTO ATHOL OAKLANDS ROADS VIA BERNAM, TURN LEFT INTO CENTRAL AVENUE, TURN RIGHT INTO RIVONIA ROAD. LEFT INTO SANDTON TAXI RANK, BACK INTO RIVONIA ROAD, TURN LEFT INTO GRAYSTON DRIVE, TURN RIGHT INTO 11TH STREET IN BENMORE. VIA PARKMORE BUS AND TAXI TERMINAL , PROCEED TO PARKMORE GARDERNS, TURN RIGHT INTO OLYMPIA AVENUE, PROCEED INTO COLERAINE DRIVE TURN LEFT INTO BALLYCLARE DRIVE, RIGHT INTO RIVER CLUB SHOPPING CETRE, LFET INTO COLERAINE DRIVE, TURN LEFT INTO SUMMIT DRIVE INTO RIVERSIDE SHOPING CENTRE, BACK INTO BRYNSTON DRIVE, BACK INTO SUMMIT DRIVE VIA MORNING SHOPPING CENTRE, PROCEED TO MORNING SIDE MANOR, BACK INTO RIVONIA ROAD, RIGHT INTO RIVONIA BOULERVARD, LEFT INTO 12TH STREET, PETER VALE BACK INTO RIVONIA ROAD, LEFT INTO WITKOPEN, R564, LEFT INTO CAMBRIDGE BUSINESS PARK, INTO CAMBRIDGE ROAD INTO PETER VALE, TURN RIGHT INTO PAULSHOF PROCEED TO UMHLANGA AVENUE, LEFT INTO WITKOPEN ROAD(R564), LEFT INTO RIVONIA ROAD, PROCEED TO LEEUKOP GOLF COURSE.RETURN TO LEEUKOP ROAD INTO THE SHOPPING CENTER, INTO RIVONIA ROAD, LEFT INTO WITKOPEN, LEFT INTO NANYUKI ROAD INT SUNNINGHILL BUSINNES PARK, BACK INTO NANYUKI ROAD INTO BOLLING AVENUE, INTO GALOR MANOR, RIGHT INTO GALOR MANOR SHOPPING CENTER, BACK INTO BOLLING ROAD, STRAIGHT INTO KRAMER VILLE CBD AREA, PROCEED TO CATHRINE STREET, INTO 5TH STREET TAXI RANK IN SANDTON.
- 7.1.1.3. ALEXANDRA MAIN TAXI RANK @ 15TH AVENUE (Origin), RANDBURG MAIN TAXI RANK @ HOMESTEAD AND HENDRICK VERWOERD DRIVE (Destination) - GPCOJATA0330(1001KI1001LA00051474)FROM 15TH AVENUE TAXI RANK, TURN RIGHT INTO ROOSEVELT, TURN RIGHT WATT STREET, INTO PAN AFRICA TAXI RANK, LEFT INTO 3RD STREET, RIGHT INTO WATT, LEFT INTO MAIN PRETORIA ROAD, TURN RIGHT ARKWRIGHT ROAD, PROCEED INTO KATHRINE STREET, PROCEED TO GRAYSTON DRIVE, TURN RIGHT INTO SANDTON DRIVE, TURN RIGHT INTO WILLIAM NICO, TURN LEFT REPUBLIC ROAD, TURN RIGHT JAN SMUTS AVENUE, LEFT INTO RANDBURG MALL TAXI RANK(OFF-LOAD & PICK- UP), LEFT INTO JAN SMUTS AVENUE, RIGHT INTO HENDRICK VERWOERD DRIVE, LEFT INTO HOMESTEAD TAXI RANK

RETURN: TURN LEFT INTO HENDRIK VERWORED DRIVE, RIGHT INTO PETER PLACE, LEFT INTO THE SHOPPING CENTER, RETURN TO HENDRIK VERWOERD DRIVE, LEFT INTO JAN SMUTS, RIGHT INTO RANBURG MALL TAXI RANK, PICK-UP, TRAVEL BACK WITH THE SAME ROUTE AS ABOVE.

7.1.1.4. RANDBURG MALL TAXI RANK @ JAN SMUTS & HENDRICK VERWOERD DRIVE (Origin), JOHANNESBURG PARK CENTRAL TAXI RANK/JACK MINCER (Destination) - GPCOJATA0340(1001L81001KS00051471)FROM RANDBURG MALL TAXI RANK AT JAN SMUTS AND HENDRICK VERWOERD AVENUES, TURN RIGHT INTO JAN SMUTS AVENUE, LEFT INTO WELLS AVENUE, PROCEED INTO MAIN AVENUE, RIGHT INTO 4TH AVENUE, PROCEED INTO 7TH AVENUE, LEFT INTO NEW TOWN AVENUE, VIA KILLARNEY, RIGHT INTO JOE SLOVO DRIVE, PROCEED INTO HOUGHTON DRIVE, RIGHT INTO LOUIS BOTHA AVENUE, TURN LEFT INTO CLAIM STREET, TURN RIGHT INTO PLEIN STREET INTO JACK MINCER/PARK CENTRAL TAXI RANK.

RETURN JOURNEY: LEFT INTO TWIST STREET, RIGHT INTO CLAREDON PLACE, THEN FOLLOW THE ROUTE AS ABOVE.

7.1.1.5. JOHANNESBURG PARK CENTRAL TAXI RANK/JACK MINCER (Origin), WATERFRONT/AVENTURA GOLF MAIN TAXI RANK (Destination) - GPCOJATA0318(1001KS1001L100051460)FROM JOHANNESBURG PARK CENTRAL TAXI RANK, LEFT INTO TWIST, PROCEED TO CLAREDON PLACE, PROCEED TO EMPIRE ROAD, RIGHT INTO JAN SMUTS, LEFT INTO REPUBLIC ROAD, LEFT INTO WATER FRONT SHOPPING CENTRE (AVENTURA GOLF MAIN TAXI RANK).

RETURN: THE SAME ROUTE IN REVERSE UP TO EMPIRE ROAD, RIGHT INTO CLAREDON PLACE, RIGHT INTO CLAIM STREET, RIGHT INTO PLEIN STREETINTO JACK MINCER TAXI RANK

7.1.1.6. JOHANNESBURG PARK CENTRAL TAXI RANK/JACK MINCER (Origin), BRYANSTON TEMPORARY ALLOCATED TAXI RANK (Destination) - GPCOJATA0317(1001KS1001L000051461)FROM JOHANNESBURG PARK CENTRAL TAXI RANK, TURN LEFT INTO TWIST STREET, INTO EMPIRE ROAD, RIGHT INTO JAN SMUTS AVENUE, RIGHT INTO WILLIAM NICOL HIGHWAY, INTO BRYANSTON SHOPPING CENTRE TEMPORARY ALLOCATED TAXI RANK AT CORNER HOBART ROAD AND WILLIAM NICOL HIGHWAY.

RETURN: INTO WILLIAM NICOL, VIA SILOWNS BACK INT WILLIAM NICOL, INTO JAN SMUTS, LEFT INTO EMPIRE, RIGHT INTO CLAIM STREET, AND RIGHT INTO PLEIN STREET INTO PARK CENTRAL.

- 7.1.1.7. JOHANNESBURG PARK CENTRAL TAXI RANK/JACK MINCER (Origin), RANDBURG MAIN TAXI RANK @ HOMESTEAD ROAD (Destination) - GPCOJATA0325(1001KS1001L700051457)FROM JOHANNESBURG PARK CENTRAL TAXI RANK, LEFT INTO TWIST STREET PROCEED INTO EMPIRE ROAD, RIGHT INTO JAN SMUTS AVENUE, LEFT INTO RANDBURG TAXI RANK (OFF-LOAD), BACK INTO JAN SMUTS, RIGHT INTO HENDRICK VERWOERD DRIVE, LEFT INTO HOMESTEAD TAXI RANK (OFF-LOAD), BACK INTO HENDRICK VERWOERD INTO MAIN ROAD, TURN LEFT INTO WILLIAM NICOL, INTO SLOWNS SHOPPING CENTRE, BACK INTO WILLIAM NICOL, RIGHT INTO PETER PLACE, INTO HOMESTEAD TAXI RANK. RETURN WITH THE SAME ROUTE AS ABOVE
- 7.1.1.8. JOHANNESBURG PARK CENTRAL TAXI RANK/JACK MINCER (Origin), SANDTON MAIN TAXI RANK @ 5TH STREET (Destination) - GPCOJATA0329(1001KS1001KU00051458)FROM JOHANNESBURG PARK CENTRAL TAXI RANK, LEFT INTO TWIST STREET, RIGHT CLARENDON PLACE, PROCEED TO LOUIS BOTHA, LEFT HOUGHTON DRIVE, PROCEED TO JOE SLOVO DRIVE TURN INTO RIGHT 2ND STREET, LEFT INTO WEST STREET, PROCEED INTO CENTRAL STREET, RIGHT INTO KRUGER STREET, LEFT INTO ATHOL OAKLANDS, VIA BERNAM, LEFT INTO CORLETT DRIVE, RIGHT INTO RUDD, VIA ILLOVO, INTO RIVONIA ROAD, LEFT INTO WITKOPPEN, INTO CAMBRIDGE ROAD IN PETERVALE. BACK TO SANDTON MAIN TAXI RANK AT 5TH STREET AND BACK IN THE SAME ROUTE IN REVERSE.
- 7.1.1.9. ALEXANDRA MAIN TAXI RANK @ 15TH AVENUE (Origin), SANDTON MAIN TAXI RANK @ 5TH STREET (Destination) - GPCOJATA0331(1001KI1001KU00051436)FROM ALEXANDRA MAIN TAXI RANK @ 15TH AVENUE, TURN RIGHT INTO ROOSEVELDT, RIGHT INTO WATT STREET, INTO PAN AFRICA TAXI RANK, LEFT INTO 3RD STREET, TURN RIGHT INTO WATT STREET, LEFT INTO MAIN PRETORIA ROAD, TURN RIGHT ARKWRITE ROAD, PROCEED TO GRAYSTON DRIVE, TURN LEFT INTO KATHERINE STREET, TURN RIGHT INTO 5TH STREET TAXI RANK, LEFT INTO RIVONIA ROAD, TURN LEFT INTO WEST STREET, LEFT INTO GRAYSTON DRIVE, TURN RIGHT INTO 11TH AVENUE IN BENMORE, PROCEED INTO PARKMORE BUS TAXI TERMINALS, PROCEED TO PARKMORE GARDEN, TURN RIGHT INTO OLYMPIA AVENUE, PROCEED INTO CALORAIN DRIVE, TURN LEFT INTO BALLYCLARE DRIVE, RIGHT INTO RIVER CLUB SHOPPING CEBTRE, BACK INTO COLORANE DRIVE, LEFT INTO SUMMIT DRIVE, INTO BRYANSTON, TURN RIGHT INTO RIVERSIDE SHOPPING CENTRE, BACK INTO BRYNSTON DRIVE, INTO BRYNSTON SHOPPING CENTRE, BACK INTO BRYSTON DRIVE, INTO SUMMIT DIVE. INTO MORNING SIDE SHOPPING CENTRE, LEFT INTO RIVONIA ROAD VI AMORNING SIDE MANOR, INO RIVONIA BOULEVARD, BACK TO RIVONIA ROAD, LEFT INTO 12TH AVENUE, INTO PETERVALE SHOPPING CETRE, BACK INTO RIVONIA ROAD, LEFT INTO WITKOPEN ROAD, TURN RIGHT INTO PAULSHOF, BACK INTO WITKOPEN ROAD, TURN LEFT IN WILLIAM NICOL INOT MONTECASINO BOULEVARD, BACK IN WILLIAM NICOL DRIVE, VIA SLOWNS SHOPPING CENTER, BACK INTO WILLIAM NICOL, LEFT INTO KING FISHER STREET, PROCEED INTO DOUGLAS SHOPPING CENTRE, BACK INTO WILLIAM NICOL, LEFT INTO FOURWAY SHOPPING CENTRE, BACK INTO WILLIAM NICOL VIA FOURWAYS GARDEN VIA LONEHILL SHOPPING CENTRE. BACK INTO MAIN ROAD. LEFT INTO WITKOPEN, LEFT INTO SUNNINGHILL BUSINESS PARK, TURN BACK WITH NANYUKA STREET INTO BOWLING STREET INTO GALOR MANOR, INTO GALOR MANOR SHOPPING CENTRE, LEFT INTO KELVIN DRIVE, INTO WOODMEAD SHOPPING CENTRE, LEFT INTO MAIN PRETORIA ROAD, INTO GIBSON DRIVE, INTO BARKLEY SHOPPING CENTRE, INTO KELVIN SHOPPING CENTRE, BACK INTO MAIN PRETORIA, INTO WOODLANDS DRIVE, LEFT INTO BOWLING STREET, INTO KRAMERVILLE CBD AREA, INTO CATHRINE STREET, **RIGHT INTO 5TH STREET TAXI RANK**

RETURN WITH THE SAME ROUTE AS ABOVE IN REVERSE

3) NO3 TRICADE FLAT, BERIA, JOHANNESBURG, 2090

GPGWR294(NEW APPL) (30 Jun

ALEXANDRA TAXI ASSOCIATION

2017)

5) 1 x 13 (Seating)

Gazette Number:

1) AOGPGP0110823 2) IS NGCONGO 6607025683083

9

4) not available New OL

6)

- 7.1.) Proposed List of Routes
- 7.1.1.) Minibus taxi-type service
- 7.1.1.1. ALEXANDRA MAIN TAXI RANK @ 15TH AVENUE (Origin), SANDTON MAIN TAXI RANK @ 5TH STREET (Destination) - GPCOJATA0331(1001KI1001KU00051436)FROM ALEXANDRA MAIN TAXI RANK @ 15TH AVENUE, TURN RIGHT INTO ROOSEVELDT, RIGHT INTO WATT STREET, INTO PAN AFRICA TAXI RANK, LEFT INTO 3RD STREET, TURN RIGHT INTO WATT STREET, LEFT INTO MAIN PRETORIA ROAD, TURN RIGHT ARKWRITE ROAD, PROCEED TO GRAYSTON DRIVE, TURN LEFT INTO KATHERINE STREET, TURN RIGHT INTO 5TH STREET TAXI RANK, LEFT INTO RIVONIA ROAD, TURN LEFT INTO WEST STREET, LEFT INTO GRAYSTON DRIVE, TURN RIGHT INTO 11TH AVENUE IN BENMORE, PROCEED INTO PARKMORE BUS TAXI TERMINALS, PROCEED TO PARKMORE GARDEN, TURN RIGHT INTO OLYMPIA AVENUE, PROCEED INTO CALORAIN DRIVE, TURN LEFT INTO BALLYCLARE DRIVE, RIGHT INTO RIVER CLUB SHOPPING CEBTRE, BACK INTO COLORANE DRIVE, LEFT INTO SUMMIT DRIVE, INTO BRYANSTON, TURN RIGHT INTO RIVERSIDE SHOPPING CENTRE, BACK INTO BRYNSTON DRIVE, INTO BRYNSTON SHOPPING CENTRE, BACK INTO BRYSTON DRIVE, INTO SUMMIT DIVE, INTO MORNING SIDE SHOPPING CENTRE, LEFT INTO RIVONIA ROAD VI AMORNING SIDE MANOR, INO RIVONIA BOULEVARD, BACK TO RIVONIA ROAD, LEFT INTO 12TH AVENUE, INTO PETERVALE SHOPPING CETRE, BACK INTO RIVONIA ROAD, LEFT INTO WITKOPEN ROAD, TURN RIGHT INTO PAULSHOF, BACK INTO WITKOPEN ROAD, TURN LEFT IN WILLIAM NICOL INOT MONTECASINO BOULEVARD, BACK IN WILLIAM NICOL DRIVE, VIA SLOWNS SHOPPING CENTER, BACK INTO WILLIAM NICOL, LEFT INTO KING FISHER STREET, PROCEED INTO DOUGLAS SHOPPING CENTRE, BACK INTO WILLIAM NICOL, LEFT INTO FOURWAY SHOPPING CENTRE, BACK INTO WILLIAM NICOL VIA FOURWAYS GARDEN VIA LONEHILL SHOPPING CENTRE, BACK INTO MAIN ROAD. LEFT INTO WITKOPEN, LEFT INTO SUNNINGHILL BUSINESS PARK, TURN BACK WITH NANYUKA STREET INTO BOWLING STREET INTO GALOR MANOR, INTO GALOR MANOR SHOPPING CENTRE, LEFT INTO KELVIN DRIVE, INTO WOODMEAD SHOPPING CENTRE, LEFT INTO MAIN PRETORIA ROAD, INTO GIBSON DRIVE, INTO BARKLEY SHOPPING CENTRE, INTO KELVIN SHOPPING CENTRE, BACK INTO MAIN PRETORIA, INTO WOODLANDS DRIVE, LEFT INTO BOWLING STREET, INTO KRAMERVILLE CBD AREA, INTO CATHRINE STREET, **RIGHT INTO 5TH STREET TAXI RANK**

RETURN WITH THE SAME ROUTE AS ABOVE IN REVERSE

- 7.1.1.2. JOHANNESBURG PARK CENTRAL TAXI RANK/JACK MINCER (Origin), RANDBURG MAIN TAXI RANK @ HOMESTEAD ROAD (Destination) - GPCOJATA0325(1001KS1001L700051457)FROM JOHANNESBURG PARK CENTRAL TAXI RANK, LEFT INTO TWIST STREET PROCEED INTO EMPIRE ROAD, RIGHT INTO JAN SMUTS AVENUE, LEFT INTO RANDBURG TAXI RANK (OFF-LOAD), BACK INTO JAN SMUTS, RIGHT INTO HENDRICK VERWOERD DRIVE, LEFT INTO HOMESTEAD TAXI RANK (OFF-LOAD), BACK INTO HENDRICK VERWOERD INTO MAIN ROAD, TURN LEFT INTO WILLIAM NICOL, INTO SLOWNS SHOPPING CENTRE, BACK INTO WILLIAM NICOL, RIGHT INTO PETER PLACE, INTO HOMESTEAD TAXI RANK. RETURN WITH THE SAME ROUTE AS ABOVE
- 7.1.1.3. JOHANNESBURG PARK CENTRAL TAXI RANK/JACK MINCER (Origin), SANDTON MAIN TAXI RANK @ 5TH STREET (Destination) - GPCOJATA0329(1001KS1001KU00051458)FROM JOHANNESBURG PARK CENTRAL TAXI RANK, LEFT INTO TWIST STREET, RIGHT CLARENDON PLACE, PROCEED TO LOUIS BOTHA, LEFT HOUGHTON DRIVE, PROCEED TO JOE SLOVO DRIVE TURN INTO RIGHT 2ND STREET, LEFT INTO WEST STREET, PROCEED INTO CENTRAL STREET, RIGHT INTO KRUGER STREET, LEFT INTO ATHOL OAKLANDS, VIA BERNAM, LEFT INTO CORLETT DRIVE, RIGHT INTO RUDD, VIA ILLOVO, INTO RIVONIA ROAD, LEFT INTO WITKOPPEN, INTO CAMBRIDGE ROAD IN PETERVALE. BACK TO SANDTON MAIN TAXI RANK AT 5TH STREET AND BACK IN THE SAME ROUTE IN REVERSE.
- 7.1.1.4. JOHANNESBURG PARK CENTRAL TAXI RANK/JACK MINCER (Origin), WATERFRONT/AVENTURA GOLF MAIN TAXI RANK (Destination) - GPCOJATA0318(1001KS1001L100051460)FROM JOHANNESBURG PARK CENTRAL TAXI RANK, LEFT INTO TWIST, PROCEED TO CLAREDON PLACE, PROCEED TO EMPIRE ROAD, RIGHT INTO JAN SMUTS, LEFT INTO REPUBLIC ROAD, LEFT INTO WATER FRONT SHOPPING CENTRE (AVENTURA GOLF MAIN TAXI RANK).

RETURN: THE SAME ROUTE IN REVERSE UP TO EMPIRE ROAD, RIGHT INTO CLAREDON PLACE, RIGHT INTO CLAIM STREET, RIGHT INTO PLEIN STREETINTO JACK MINCER TAXI RANK

7.1.1.5. JOHANNESBURG PARK CENTRAL TAXI RANK/JACK MINCER (Origin), BRYANSTON TEMPORARY ALLOCATED TAXI RANK (Destination) - GPCOJATA0317(1001KS1001L000051461)FROM JOHANNESBURG PARK CENTRAL TAXI RANK, TURN LEFT INTO TWIST STREET, INTO EMPIRE ROAD, RIGHT INTO JAN SMUTS AVENUE, RIGHT INTO WILLIAM NICOL HIGHWAY, INTO BRYANSTON SHOPPING CENTRE TEMPORARY ALLOCATED TAXI RANK AT CORNER HOBART ROAD AND WILLIAM NICOL HIGHWAY.

RETURN: INTO WILLIAM NICOL, VIA SILOWNS BACK INT WILLIAM NICOL, INTO JAN SMUTS, LEFT INTO EMPIRE, RIGHT INTO CLAIM STREET, AND RIGHT INTO PLEIN STREET INTO PARK CENTRAL.

7.1.1.6. JOHANNESBURG PARK CENTRAL TAXI RANK/JACK MINCER (Origin), FOURWAYS SHOPPING CENTRE MAIN TAXI RANK (Destination) - GPCOJATA0338(1001KS1001LE00051466)FROM JOHANNESBURG PARK CENTRAL TAXI RANK/ JACK MINCER, TURN LEFT INTO TWIST STREET, TURN RIGHT INTO CLAREDON PLACE, PROCEED TO LOUIS BOTHA AVENUE, TURN LEFT INTO HOUGHTON DRIVE, PROCEED TO JOE SLOVO DRIVE, INTO N1 NORTH, PROCEED TO BEN SCHOEMAN INTO ROODEPOORT HIGHWAY, TURN LEFT R511 WILLIAM NICOL DRIVE, TURN SLOWNS SHOPPING CENTER, BACK INTO WILLIAM NICOL, LEFT INTO KING FISCHER STREET, INTO DOUGLASDALE SHOPPING CENTRE, BACK INTO WILLIAM NICOL, TURN RIGHT INTO MONTE CASINO BULARVARD, INTO TAXI RANK AT MONTE CASINO (OFF-LOADING & PICK UP PASSENGERS), TURN LEFT INTO WITTENKOPEN ROAD, RIGHT INTO PINELOPE STREET, INTO FOURWAYS CROSSING SHOPPING CENTRE, LEFT INTO WILLIAM NICOL, INTO GRAIGAVON STREET, INTO FOURWAY SHOPPING CENTRE (OFF-LOADING PASSENGERS), PROCEED TO ROOS STREET, TURN RIGHT INTO URANIUM STREET, RIGHT INTO LONEHILL BULAVARD INTO LONHILLE SHOPPING CENTRE, INTO TAXI LOADING BAY,

RETURN JOURNEY:

TURN RIGHT INTO LONEHILLE BOULEVARD, TURN LEFT INTO MAIN ROAD LEFT INTO ZINNIA ROAD INTO CASTLE KAYALAMI. BACK INTO MAIN ROAD. TURN RIGHT INTO WITKOPPEN ROAD, RIGHT INTO WILLIAM NICOL, AND LEFT INTO GRAIGAVON INTO FOURWAYS TAXI RANK. BACK TO JOHANNESBURG USING THE SAME ROUTE.

- 7.1.1.7. JOHANNESBURG PARK CENTRAL TAXI RANK/JACK MINCER (Origin), SANDTON MAIN TAXI RANK @ 5TH STREET (Destination) - GPCOJATA0328(1001KS1001KU00051467)FROM JOHANNESBURG PARK CENTRAL TAXI RANK/ JACK MINCER, TURN LEFT INTO TWIST, TURN RIGHT INTO CLARENDEN PLACE, PROCEED TO LOUIS BOTHA AVENUE, LEFT INTO HOUGHTON DRIVE INTO JOE SLOVO DRIVE, TURN RIGHT INTO NEWTON ROAD, TURN LEFT WEST STREET, PROCEED STRAIGHT INTO CENTRAL STREET. TURN RIGHT INTO PRETORIA STREET VIA OAKLANDS, LEFT INTO KRUGER STREET, TURN LEFT INTO ATHOL OAKLANDS ROADS VIA BERNAM, TURN LEFT INTO CENTRAL AVENUE, TURN RIGHT INTO RIVONIA ROAD. LEFT INTO SANDTON TAXI RANK, BACK INTO RIVONIA ROAD, TURN LEFT INTO GRAYSTON DRIVE, TURN RIGHT INTO 11TH STREET IN BENMORE. VIA PARKMORE BUS AND TAXI TERMINAL, PROCEED TO PARKMORE GARDERNS, TURN RIGHT INTO OLYMPIA AVENUE, PROCEED INTO COLERAINE DRIVE TURN LEFT INTO BALLYCLARE DRIVE, RIGHT INTO RIVER CLUB SHOPPING CETRE, LFET INTO COLERAINE DRIVE, TURN LEFT INTO SUMMIT DRIVE INTO RIVERSIDE SHOPING CENTRE, BACK INTO BRYNSTON DRIVE, BACK INTO SUMMIT DRIVE VIA MORNING SHOPPING CENTRE, PROCEED TO MORNING SIDE MANOR, BACK INTO RIVONIA ROAD, RIGHT INTO RIVONIA BOULERVARD, LEFT INTO 12TH STREET, PETER VALE BACK INTO RIVONIA ROAD, LEFT INTO WITKOPEN, R564, LEFT INTO CAMBRIDGE BUSINESS PARK, INTO CAMBRIDGE ROAD INTO PETER VALE, TURN RIGHT INTO PAULSHOF PROCEED TO UMHLANGA AVENUE, LEFT INTO WITKOPEN ROAD(R564), LEFT INTO RIVONIA ROAD, PROCEED TO LEEUKOP GOLF COURSE.RETURN TO LEEUKOP ROAD INTO THE SHOPPING CENTER, INTO RIVONIA ROAD, LEFT INTO WITKOPEN, LEFT INTO NANYUKI ROAD INT SUNNINGHILL BUSINNES PARK, BACK INTO NANYUKI ROAD INTO BOLLING AVENUE. INTO GALOR MANOR. RIGHT INTO GALOR MANOR SHOPPING CENTER, BACK INTO BOLLING ROAD, STRAIGHT INTO KRAMER VILLE CBD AREA, PROCEED TO CATHRINE STREET, INTO 5TH STREET TAXI RANK IN SANDTON.
- 7.1.1.8. RANDBURG MALL TAXI RANK @ JAN SMUTS & HENDRICK VERWOERD DRIVE (Origin), JOHANNESBURG PARK CENTRAL TAXI RANK/JACK MINCER (Destination) - GPCOJATA0340(1001L81001KS00051471)FROM RANDBURG MALL TAXI RANK AT JAN SMUTS AND HENDRICK VERWOERD AVENUES, TURN RIGHT INTO JAN SMUTS AVENUE, LEFT INTO WELLS AVENUE, PROCEED INTO MAIN AVENUE, RIGHT INTO 4TH AVENUE, PROCEED INTO 7TH AVENUE, LEFT INTO NEW TOWN AVENUE, VIA KILLARNEY, RIGHT INTO JOE SLOVO DRIVE, PROCEED INTO HOUGHTON DRIVE, RIGHT INTO LOUIS BOTHA AVENUE, TURN LEFT INTO CLAIM STREET, TURN RIGHT INTO PLEIN STREET INTO JACK MINCER/PARK CENTRAL TAXI RANK.

RETURN JOURNEY: LEFT INTO TWIST STREET, RIGHT INTO CLAREDON PLACE, THEN FOLLOW THE ROUTE AS ABOVE.

7.1.1.9. ALEXANDRA MAIN TAXI RANK @ 15TH AVENUE (Origin), RANDBURG MAIN TAXI RANK @ HOMESTEAD AND HENDRICK VERWOERD DRIVE (Destination) - GPCOJATA0330(1001KI1001LA00051474)FROM 15TH AVENUE TAXI RANK, TURN RIGHT INTO ROOSEVELT, TURN RIGHT WATT STREET, INTO PAN AFRICA TAXI RANK, LEFT INTO 3RD STREET, RIGHT INTO WATT, LEFT INTO MAIN PRETORIA ROAD, TURN RIGHT ARKWRIGHT ROAD, PROCEED INTO KATHRINE STREET, PROCEED TO GRAYSTON DRIVE, TURN RIGHT INTO SANDTON DRIVE, TURN RIGHT INTO WILLIAM NICO, TURN LEFT REPUBLIC ROAD, TURN RIGHT JAN SMUTS AVENUE, LEFT INTO RANDBURG MALL TAXI RANK(OFF-LOAD & PICK- UP), LEFT INTO JAN SMUTS AVENUE, RIGHT INTO HENDRICK VERWOERD DRIVE, LEFT INTO HOMESTEAD TAXI RANK

RETURN: TURN LEFT INTO HENDRIK VERWORED DRIVE, RIGHT INTO PETER PLACE, LEFT INTO THE SHOPPING CENTER, RETURN TO HENDRIK VERWOERD DRIVE, LEFT INTO JAN SMUTS, RIGHT INTO RANBURG MALL TAXI RANK, PICK-UP, TRAVEL BACK WITH THE SAME ROUTE AS ABOVE.

1) AOGPGP0110911 2) TP SEHLAKO 5012035409085 8	3) 54 CHAMPAGNE CASTLE, 16 JAGER STREET, KILLARNEY, JOHANNESBURG, 2001 ALEXANDRA TAXI ASSOCIATION	
4) not available New OL	5) 1 x 21 (Seating)	
6)	Gazette Number: GPGWR294(NEW APPL) (30 Jun 2017)	

7.1.) Proposed List of Routes

- 7.1.1.) Minibus taxi-type service
- 7.1.1.1. JOHANNESBURG PARK CENTRAL TAXI RANK/JACK MINCER (Origin), LIMBRO PARK BUSINESS CENTRE TEMPORARY ALLOCATED TAXI RANK (Destination) - GPCOJATA0332(1001KS1001KW00051456)FROM JCK MINCER PARK CENTRAL TAXI RANK, TURN LEFT INTO TWIST, TURN RIGHT INTO CLARANDON PLACE, PROCEED INTO LOUI BOTHA AVE, TURN RIGHT INTO HATHON STREET, TURNLEFT INTO JOSEPH STREET, TURN RIGHT INTO ATHOL, TURN LEFT INTO JHB ROAD, TURN LEFT MODDERFONTEIN ROAD, TURN LEFT WORDSWORTH STREET, TURN RIGHT INTO SHAKESPEAR STREET,
- 7.1.1.2. JOHANNESBURG PARK CENTRAL TAXI RANK/JACK MINCER (Origin), LIMBRO PARK BUSINESS CENTRE TEMPORARY ALLOCATED TAXI RANK (Destination) - GPCOJATA0313(1001KS1001KW00051462)FROM JOHANNESBURG PARK CENTRAL TAXI RANK, TURN RIGHT INTO TWIST, CLAREDON PLACE, LOUIS BOTHA AVENUE, RIGHT INTO DUNNATOR, HATHORN, LEFT VILJOEN, JOSEPH AVENUE, ATHOL, JOHANESSBURG ROAD. LEFT INTO 2ND STREET, CORLET DRIVE, VAN DER LINDE, CANNING ROAD, MAIN ROAD, SHAKESPEARE ROAD, RIGHT VICTORIA ROAD, LEFT INTO SHERDIDAN ROAD, RIGHT INTO LONDON ROAD, LEFT INTO 1ST ROAD, LEFT INTO 2ND AVENUE, RIGHT INTO 3RD ROAD, LEFT INTO MALBORO ROAD, RIGHT INTO LIMBRO PARK BUSINESS CENTRE TEMPORARY ALLOCATED TAXI RANK AND RETURN WITH THE SAME ROUTE IN REVERSE.
- 7.1.1.3. JOHANNESBURG PARK CENTRAL TAXI RANK/JACK MINCER (Origin), MODDERFONTEIN BUS AND TAXI TERMINUS (Destination) - GPCOJATA0322(1001KS1001L400051465)FROM JOHANNESBURG PARK CENTRAL TAXI RANK/ JACK MINCER, TURN LEFT INTO TWIST STREET AND TURN RIGHT INTO CLARENDON PLACE JOINING LOUIS BOTHA AVENUE. PROCEEDING TO ORANGE GROVE AND RIGHT INTO DUNNATOR STREET, LEFT INTO HATHORN STREET STRAIGHT INTO GEORGE AVENUE AND RIGHT INTO CLUB STREET, RIGHT INTO 8TH AVENUE, RIGHT INTO 4TH STREET, TURN LEFT INTO VAN RIEBEECK IN EDENVALE AND PROCEED WITH VAN RIEBEECK STREET, TURN RIGHT INTO GREENSTONE SHOPPING CENTRE, BACK INTO EDENVALE ROAD THEN PROCEED LONGMEADOW BUSSINESS PARK (OFF-LOAD AND LOAD PASSENGERS AT EAST CIRCLE), TURN LEFT INTO MODDERFONTEIN ROAD, (R25), CURVE LEFT INTO JOHANNESBURG ROAD, PROCEEDING INTO CANRENARY STREET, LEFT HIGH STREET, LEFT AGAIN INTO BLOEMFONTEIN AVENUE, UP TO MODDERFONTEIN BUS AND TAXI TERMINUS.

RETURN JOURNEY: BACK INTO BLOEFONTEIN AVENUE, INTO GEORGE STREET, RIGHT INTO MODDERFONTEIN ROAD (R25) CIRCLE, INTO FOUNDERS VIEW BUSINESS INDUSTRY, BACK INTO MODDERFONTEIN ROAD (R25) INTO THE SAME ROUTE DESCRIBED ABOVE TO JOHANNESBURG.

7.1.1.4. JOHANNESBURG PARK CENTRAL TAXI RANK/JACK MINCER (Origin), JABULA MAIN TAXI RANK IN EDENVALE (Destination) - GPCOJATA0334(1001KS1001LB10051468)FROM JOHNNESBURG PARK CENTRAL TAXI RANK, TURN LEFT INTO TWIST STREET, TURN RIGHT INTO CLARENDON PLACE, PROCEED TO LOUIS BOTHA, TURN RIGHT INTO 7TH STR, LEFT INTO 9TH, RIGHT INTO 8TH AVENUE, PROCEED TO CLUB STR PROCEED INTO LINKSFIELD ROAD VIA GLENDOWER, INTO 8TH AVENUE, RIGHT INTO 4TH STREET, RIGHT INTO VAN RIEBECK AVENUE (OFF-LOAD AT EDENMALL RANK) BACK INTO VAN RIEBECK STREET (OFF-LOADING AT EASTLEIGH), BACK INTO EDENVALE ROAD, RIGHT INTO GREENSTONE SHOPPING CENTRE, BACK INTO EDENVALE ROAD INTO LONG MEADOW CIRCLE, BACK INTO EDENVALE ROAD, INTO VAN RIEBECK STREET, RIGHT INTO 7TH STREET, PROCEED INTO JABULA TAXI RANK IN EDENVALE.

RETURN: FROM 7TH STREET, TURN RIGHT INTO POTGIETER STREET, USING THE SAME ROUTE AS ABOVE IN REVERSE.

7.1.1.5. ALEXANDRA MAIN TAXI RANK @ 15TH AVENUE (Origin), NATALSPRUIT HOSPITAL TAXI RANK IN KATLEHONG (Destination) - GPCOJATA0323(1001KI1001L510051478)FROM ALEXANDRA MAIN TAXI RANK @ 15TH AVENUE, TURN RIGHT INTO ROOSEVELT, TURN RIGHT INTO WATT STREET, TURN LEFT INTO 2ND STREET, TURN INTO PAN AFRICA TAXI RANK, TURN LEFT INTO LONDON ROAD, TURN RIGHT INTO CANNING ROAD, INTO MAIN ROAD THEN PROCEED TO WORDSWORTH ROAD, TURN LEFT INTO MODDERFONTEIN ROAD, LEFT INTO N3, LEFT INTO R103, INTO REEF ROAD, INTO MASAKHANE STREET, INTO KGOTSO STREET, RIGHT INTO NATALSPRUIT TAXI RANK IN KATLEHONG.

RETURN JOURNEY: FROM KATLEHONG WITH THE SAME ROUTE UP TO PAN AFRICA TAXI RANK, LEFT INTO SECOND STREET, RIGHT INTO SELBOURNE STREET, LEFT INTO 12TH AVENUE, RIGHT INTO SELBOURNE NORTH, RIGHT INTO 15TH AVENUE, LEFT INTO SELBOURNE, RIGHT INTO 18TH AVENUE, LEFT INTO ROOSEVELDT VIA FAR EASTBANK, RIGHT INTO FAR EASTBANK DRIVE, LEFT INTO AFRICA STREET, INTO SOUTH AFIRICA CRESCENT INTO TSUTSUMANI VILLAGE AND RETURN TO 15TH AVENUE TAXI RANK.

7.1.1.6. ALEXANDRA MAIN TAXI RANK @ 15TH AVENUE (Origin), JOHANNESBURG TEMPORARY ALLOCATED TAXI RANK @ CNR ALBERT & DELVERS STREET (Destination) - GPCOJATA0324(1001KI1001L600051484)FROM ALEXANDRA MAIN TAXI RANK AT 15TH AVENUE, RIGHT INTO ROOSEVELDT STREET, RIGHT INTO WATT STREET INTO PAN AFRICA TAXI RANK, LEFT INTO 3RD STREET, RIGHT INTO WATT STREET, LEFT INTO MAIN PRETORIA ROAD, PROCEED TO LOUIS BOTHA AVENUE, PROCEED TO CLARENDON PLACE, PROCEED TO KLEIN STREET, PROCEED INTO VON WILLIEGH STREET, LEFT INTO JOHANNESBURG TEMPOARY ALLOCATED TAXI RANK @ CORNER OF ALBERT AND DELVERS STREET).

RETURN JOURNEY, WITH THE SAME ROUTE UP TO PAN AFRICA TAXI RANK, LEFT INTO 2ND STREET, PROCEED T0 SELBOURNE STREET, LEFT INTO 12TH AVENUE, RIGHT INTO SELBOURNE NORTH, RIGHT INTO 15TH AVENUE, LEFT INTO SELBOURNE, RIGHT INTO 18TH AVENUE, LEFT INTO ROOSEVELDT VIA EASTBANK, FAR EASTBANK, RIGHT INTO FAR EASTBANK DRIVE, LEFT INTO SOUTH AFRICA CRESCENT IN TSUTSUMANI VILLAGE, BACK USING SAME ROUTE TO 15TH AVENUE TAXI RANK.

7.1.1.7. ALEXANDRA MAIN TAXI RANK @ 15TH AVENUE (Origin), DOORNFONEIN BUS AND TAXI TERMINALS (RANK) (Destination) - GPCOJATA0314(1001KI1001KX00051488)FROM ALEXANDRA MAIN TAXI RANK AT 15TH AVENUE, TURN RIGHT INTO ROOSEVELDT, RIGHT INTO WATT STREET, PROCEED TO PAN AFRICA TAXI RANK TURN LEFT INTO 3RD STREET, TURN RIGHT INTO WATT STREET, TURN LEFT INTO MAIN PRETORIA ROAD PROCEED INTO LOUIS BOTHA AVENUE, TURN LEFT INTO JOE SLOVO DRIVE, LEFT INTO ST ANDREWS STREET, TURN RIGHT INTO BUS AND TAXI TERMINALS IN DOORFONTEIN.

RETURN JOURNEY: TURN RIGHT INTO CHARLES STREET, BACK INTO JOE SLOVO, RETURN JOUNEY AS DESCRIBED ABOVE IN REVERSE.

7.1.1.8. ALEXANDRA MAIN TAXI RANK @ 15TH AVENUE (Origin), SANDRINGHAM MAIN TAXI RANK (Destination) -GPCOJATA0312(1001KI1001KV00051489)FROM ALEXANDRA MAIN TAXI RANK AT 15TH AVENUE, TURN RIGHT INTO ROOSEVELDT, RIGHT INTO WATT STREET, TURN RIGHT INTO PAN AFRICA TAXI RANK, TURN RIGHT INTO 2ND STREET,TURN LEFT INTO JOHANNESBURG ROAD, PROCEED TO PRETORIA ROAD, LEFT INTO MODDERFONTEIN ROAD, PROCEED INTO GEORGE AVENUE, LEFT INTO ANNE STREET, INTO THE SANDRINGHAM MAIN TAXI RANK.

RETURN JOURNEY: SAME AS ROUTE VERIFIED BY KHUTHELE! (* TO BE COPIED AND PASTE)

1) AOGPGP0110911 2) TP SEHLAKO 5012035409 9	0085 3) 54 CHAMPAGNE CASTLE, 16 JAGER STREET, KILLARNEY, JOHANNESBURG, 2001 ALEXANDRA TAXI ASSOCIATION
4) not available New OL	5) 1 x 14 (Seating)
6)	Gazette Number: GPGWR294(NEW APPL) (30 Jun 2017)

7.1.) Proposed List of Routes

- 7.1.1.) Minibus taxi-type service
- 7.1.1.1. ALEXANDRA MAIN TAXI RANK @ 15TH AVENUE (Origin), NATALSPRUIT HOSPITAL TAXI RANK IN KATLEHONG (Destination) - GPCOJATA0323(1001KI1001L510051478)FROM ALEXANDRA MAIN TAXI RANK @ 15TH AVENUE, TURN RIGHT INTO ROOSEVELT, TURN RIGHT INTO WATT STREET, TURN LEFT INTO 2ND STREET, TURN INTO PAN AFRICA TAXI RANK, TURN LEFT INTO LONDON ROAD, TURN RIGHT INTO CANNING ROAD, INTO MAIN ROAD THEN PROCEED TO WORDSWORTH ROAD, TURN LEFT INTO MODDERFONTEIN ROAD, LEFT INTO N3, LEFT INTO R103, INTO REEF ROAD, INTO MASAKHANE STREET, INTO KGOTSO STREET, RIGHT INTO NATALSPRUIT TAXI RANK IN KATLEHONG.

RETURN JOURNEY: FROM KATLEHONG WITH THE SAME ROUTE UP TO PAN AFRICA TAXI RANK, LEFT INTO SECOND STREET, RIGHT INTO SELBOURNE STREET, LEFT INTO 12TH AVENUE, RIGHT INTO SELBOURNE NORTH, RIGHT INTO 15TH AVENUE, LEFT INTO SELBOURNE, RIGHT INTO 18TH AVENUE, LEFT INTO ROOSEVELDT VIA FAR EASTBANK, RIGHT INTO FAR EASTBANK DRIVE, LEFT INTO AFRICA STREET, INTO SOUTH AFIRICA CRESCENT INTO TSUTSUMANI VILLAGE AND RETURN TO 15TH AVENUE TAXI RANK.

7.1.1.2. JOHANNESBURG PARK CENTRAL TAXI RANK/JACK MINCER (Origin), JABULA MAIN TAXI RANK IN EDENVALE (Destination) - GPCOJATA0334(1001KS1001LB10051468)FROM JOHNNESBURG PARK CENTRAL TAXI RANK, TURN LEFT INTO TWIST STREET, TURN RIGHT INTO CLARENDON PLACE, PROCEED TO LOUIS BOTHA, TURN RIGHT INTO 7TH STR, LEFT INTO 9TH, RIGHT INTO 8TH AVENUE, PROCEED TO CLUB STR PROCEED INTO LINKSFIELD ROAD VIA GLENDOWER, INTO 8TH AVENUE, RIGHT INTO 4TH STREET, RIGHT INTO VAN RIEBECK AVENUE (OFF-LOAD AT EDENMALL RANK) BACK INTO VAN RIEBECK STREET (OFF-LOADING AT EASTLEIGH), BACK INTO EDENVALE ROAD, RIGHT INTO GREENSTONE SHOPPING CENTRE, BACK INTO EDENVALE ROAD INTO LONG MEADOW CIRCLE, BACK INTO EDENVALE ROAD, INTO VAN RIEBECK STREET, RIGHT INTO 7TH STREET, PROCEED INTO JABULA TAXI RANK IN EDENVALE.

RETURN: FROM 7TH STREET, TURN RIGHT INTO POTGIETER STREET, USING THE SAME ROUTE AS ABOVE IN REVERSE.

7.1.1.3. JOHANNESBURG PARK CENTRAL TAXI RANK/JACK MINCER (Origin), MODDERFONTEIN BUS AND TAXI TERMINUS (Destination) - GPCOJATA0322(1001KS1001L400051465)FROM JOHANNESBURG PARK CENTRAL TAXI RANK/ JACK MINCER, TURN LEFT INTO TWIST STREET AND TURN RIGHT INTO CLARENDON PLACE JOINING LOUIS BOTHA AVENUE. PROCEEDING TO ORANGE GROVE AND RIGHT INTO DUNNATOR STREET, LEFT INTO HATHORN STREET STRAIGHT INTO GEORGE AVENUE AND RIGHT INTO CLUB STREET, RIGHT INTO 8TH AVENUE, RIGHT INTO 4TH STREET, TURN LEFT INTO VAN RIEBEECK IN EDENVALE AND PROCEED WITH VAN RIEBEECK STREET, TURN RIGHT INTO GREENSTONE SHOPPING CENTRE, BACK INTO EDENVALE ROAD THEN PROCEED LONGMEADOW BUSSINESS PARK (OFF-LOAD AND LOAD PASSENGERS AT EAST CIRCLE), TURN LEFT INTO MODDERFONTEIN ROAD, (R25), CURVE LEFT INTO JOHANNESBURG ROAD, PROCEEDING INTO CANRENARY STREET, LEFT HIGH STREET, LEFT AGAIN INTO BLOEMFONTEIN AVENUE, UP TO MODDERFONTEIN BUS AND TAXI TERMINUS.

RETURN JOURNEY: BACK INTO BLOEFONTEIN AVENUE, INTO GEORGE STREET, RIGHT INTO MODDERFONTEIN ROAD (R25) CIRCLE, INTO FOUNDERS VIEW BUSINESS INDUSTRY, BACK INTO MODDERFONTEIN ROAD (R25) INTO THE SAME ROUTE DESCRIBED ABOVE TO JOHANNESBURG.

- 7.1.1.4. JOHANNESBURG PARK CENTRAL TAXI RANK/JACK MINCER (Origin), LIMBRO PARK BUSINESS CENTRE TEMPORARY ALLOCATED TAXI RANK (Destination) - GPCOJATA0332(1001KS1001KW00051456)FROM JCK MINCER PARK CENTRAL TAXI RANK, TURN LEFT INTO TWIST, TURN RIGHT INTO CLARANDON PLACE, PROCEED INTO LOUI BOTHA AVE, TURN RIGHT INTO HATHON STREET, TURNLEFT INTO JOSEPH STREET, TURN RIGHT INTO ATHOL, TURN LEFT INTO JHB ROAD, TURN LEFT MODDERFONTEIN ROAD, TURN LEFT WORDSWORTH STREET, TURN RIGHT INTO SHAKESPEAR STREET,
- 7.1.1.5. JOHANNESBURG PARK CENTRAL TAXI RANK/JACK MINCER (Origin), LIMBRO PARK BUSINESS CENTRE TEMPORARY ALLOCATED TAXI RANK (Destination) - GPCOJATA0313(1001KS1001KW00051462)FROM JOHANNESBURG PARK CENTRAL TAXI RANK, TURN RIGHT INTO TWIST, CLAREDON PLACE, LOUIS BOTHA AVENUE, RIGHT INTO DUNNATOR, HATHORN, LEFT VILJOEN, JOSEPH AVENUE, ATHOL, JOHANESSBURG ROAD. LEFT INTO 2ND STREET, CORLET DRIVE, VAN DER LINDE, CANNING ROAD, MAIN ROAD, SHAKESPEARE ROAD, RIGHT VICTORIA ROAD, LEFT INTO SHERDIDAN ROAD, RIGHT INTO LONDON ROAD, LEFT INTO 1ST ROAD, LEFT INTO 2ND AVENUE, RIGHT INTO 3RD ROAD, LEFT INTO MALBORO ROAD, RIGHT INTO LIMBRO PARK BUSINESS CENTRE TEMPORARY ALLOCATED TAXI RANK AND RETURN WITH THE SAME ROUTE IN REVERSE.

7.1.1.6. ALEXANDRA MAIN TAXI RANK @ 15TH AVENUE (Origin), SANDRINGHAM MAIN TAXI RANK (Destination) -

GPCOJATA0312(1001KI1001KV00051489)FROM ALEXANDRA MAIN TAXI RANK AT 15TH AVENUE, TURN RIGHT INTO ROOSEVELDT, RIGHT INTO WATT STREET, TURN RIGHT INTO PAN AFRICA TAXI RANK, TURN RIGHT INTO 2ND STREET,TURN LEFT INTO JOHANNESBURG ROAD, PROCEED TO PRETORIA ROAD, LEFT INTO MODDERFONTEIN ROAD, PROCEED INTO GEORGE AVENUE, LEFT INTO ANNE STREET, INTO THE SANDRINGHAM MAIN TAXI RANK.

RETURN JOURNEY: SAME AS ROUTE VERIFIED BY KHUTHELE! (* TO BE COPIED AND PASTE)

7.1.1.7. ALEXANDRA MAIN TAXI RANK @ 15TH AVENUE (Origin), JOHANNESBURG TEMPORARY ALLOCATED TAXI RANK @ CNR ALBERT & DELVERS STREET (Destination) - GPCOJATA0324(1001KI1001L600051484)FROM ALEXANDRA MAIN TAXI RANK AT 15TH AVENUE, RIGHT INTO ROOSEVELDT STREET, RIGHT INTO WATT STREET INTO PAN AFRICA TAXI RANK, LEFT INTO 3RD STREET, RIGHT INTO WATT STREET, LEFT INTO MAIN PRETORIA ROAD, PROCEED TO LOUIS BOTHA AVENUE, PROCEED TO CLARENDON PLACE, PROCEED TO KLEIN STREET, PROCEED INTO VON WILLIEGH STREET, LEFT INTO JOHANNESBURG TEMPOARY ALLOCATED TAXI RANK @ CORNER OF ALBERT AND DELVERS STREET).

RETURN JOURNEY, WITH THE SAME ROUTE UP TO PAN AFRICA TAXI RANK, LEFT INTO 2ND STREET, PROCEED TO SELBOURNE STREET, LEFT INTO 12TH AVENUE, RIGHT INTO SELBOURNE NORTH, RIGHT INTO 15TH AVENUE, LEFT INTO SELBOURNE, RIGHT INTO 18TH AVENUE, LEFT INTO ROOSEVELDT VIA EASTBANK, FAR EASTBANK, RIGHT INTO FAR EASTBANK DRIVE, LEFT INTO SOUTH AFRICA CRESCENT IN TSUTSUMANI VILLAGE, BACK USING SAME ROUTE TO 15TH AVENUE TAXI RANK.

7.1.1.8. ALEXANDRA MAIN TAXI RANK @ 15TH AVENUE (Origin), DOORNFONEIN BUS AND TAXI TERMINALS (RANK) (Destination) - GPCOJATA0314(1001KI1001KX00051488)FROM ALEXANDRA MAIN TAXI RANK AT 15TH AVENUE, TURN RIGHT INTO ROOSEVELDT, RIGHT INTO WATT STREET, PROCEED TO PAN AFRICA TAXI RANK TURN LEFT INTO 3RD STREET, TURN RIGHT INTO WATT STREET, TURN LEFT INTO MAIN PRETORIA ROAD PROCEED INTO LOUIS BOTHA AVENUE, TURN LEFT INTO JOE SLOVO DRIVE, LEFT INTO ST ANDREWS STREET, TURN RIGHT INTO BUS AND TAXI TERMINALS IN DOORFONTEIN.

RETURN JOURNEY: TURN RIGHT INTO CHARLES STREET, BACK INTO JOE SLOVO, RETURN JOUNEY AS DESCRIBED ABOVE IN REVERSE.

í 1	,	EET, MALVERN, JOHANNESBURG, DRA TAXI ASSOCIATION
6)	Gazette Number:	GPGWR294(NEW APPL) (30 Jun 2017)

7.1.) Proposed List of Routes

7.1.1.) Minibus taxi-type service

7.1.1.1. ALEXANDRA MAIN TAXI RANK @ 15TH AVENUE (Origin), MIDRAND MAIN TAXI RANK @ HALFWAY HOUSE (Destination) - GPCOJATA0337(1001KI1001KN00051475)FROM ALEXANDRA MAIN TAXI RANK @ 15TH AVENUE, RIGHT INTO ROOSEVELDT STREET, RIGHT INTO WATT STREET, INTO PAN AFRICA TAXI RANK, LEFT INTO 3RD STREET, RIGHT INTO WATT STREET, RIGHT INTO PRETORIA MAIN ROAD, VIA KELVIN, LEFT INTO ALLANDALE ROAD, RIGHT INTO PRETORIA MAIN ROAD, RIGHT INTO MAIN STREET AT MIDRAND MAIN TAXI RANK (OFF-LOAD), BACK TO MAIN STREET, RIGHT INTO OLD PRETORIA ROAD, RIGHT INTO GRAND CENTRAL (OFF-LOAD), BACK TO MAIN STREET, RIGHT INTO OLD PRETORIA ROAD, RIGHT INTO GRAND CENTRAL (OFF-LOAD PASSENGERS), BACK TO PRETORIA MAIN ROAD, LEFT INTO COOPERATE PARK, BACK TO MAIN PRETORIA ROAD, INTO COOPERATE PARK NORTH, RETURN TO MAIN PRETORIA ROAD, RIGHT INTO OLIFANTS ROAD, LEFT INTO LEVER ROAD IN NOORDWYK, LEFT INTO VODA WORLD, LEFT INTO LE ROUX AVENUE, PROCEED TO CRESWALD STREET, PROCEED TO MIDWAY SHOPPING CENTRE, PROCEED VORNA VALLEY, BACK TO LEVER ROAD, INTO LE ROUX TO HALFWAY HOUSE MAIN TAXI RANK IN MIDRAND.

RETURN JOURNEY: AS DESCRIBED ABOVE IN REVERSE.

7.1.1.2. ALEXANDRA MAIN TAXI RANK @ 15TH AVENUE (Origin), DENVER BUS AND TAXI TERMINUS @ MAIN REEF ROAD (Destination) - GPCOJATA0335(1001KI1001LC10051477)FROM ALEXANDRA MAIN TAXI RANK @ 15TH AVENUE, TURN RIGHT INTO ROOSEVELDT STREET, RIGHT INTO WATT STREET, INTO PAN AFRICA TAXI RANK, LEFT INTO 3RD STREET, RIGHT INTO WATT STREET, INTO MAIN PRETORIA ROAD, PROCEED TO LOUIS BOTHA, TURN , LEFT INTO ACORN AVENUE, LEFT INTO ST PETER ROAD, PROCEED TO BEZUIDENHOUT STREET, PROCEED ECKSTEIN STREET, PROCEED INNES STREET, PROCEED INTO OBSERVATORY AVENUE, JOINING THE CURVE, 5TH STREET, INTO KITCHENER AVENUE, PROCEED TO MARATHON STREET, RIGHT INTO JULES STREET, THEN LEFT INTO 1ST STREET, PROCEED INTO MAIN REEF IN DENVER PROCEED THROUGH TO LOWER GERMISTON(OFF-LOAD AND PICK-UP)

RETURN: USE SAME ROAD UNTIL PAN AFRICA TAXI RANK, LEFT INTO 2ND STREET, PROCEED INTO SELBOURNE, LEFT TO 12TH AVENUE, RIGHT INTO SELBOURNE NORTH, RIGHT INTO 15TH AVENUE, LEFT INTO SELBOURNE, RIGHT TO 18TH AVENUE, LEFT TO ROOSEVELDT VIA EASTBANK, VIA FAR EASTBANK, RIGHT INOT FAR EASTBANK DRIVE, LEFT INTO SOUTH AFRICA CRESCENT IN TSUTSUMANI VILLAGE. BACK TO TAXI RANK IN 15TH AVENUE.

7.1.1.3. ALEXANDRA MAIN TAXI RANK @ 15TH AVENUE (Origin), EASTGATE MAIN TAXI RANK @ THE SHOPPING CENTRE (Destination) - GPCOJATA0336(1001KI1001LD10051473)STARTING FROM ALEXANDRA MAIN TAXI RANK AT 15TH AVENUE TAXI RANK, TURN RIGHT INTO ROOSEVELDT, RIGHT INTO WATT STREET, INTO PAN AFRICA TAXI RANK, LEFT INTO 3RD STREET, RIGHT INTO WATT STREET, LEFT INTO MAIN PRETORIA ROAD, PROCEED TO LOUIS BOTHA AVENUE, LEFT INTO ATHOL AVENUE, PROCEED LEFT INTO FREDERICK STREET. PROCEED INTO FRIEDLAND AVENUE, INTO QUEENS STREET, LEFT INTO CUMBERLAND ROAD, PROCEED INTO BRADFORD ROAD, LEFT INTO EASTGATE TAXI RANK. (OFFLOAD AND PICK-UP PASSENGERS). RETURN INTO CUMBERLAND ROAD, LEFT INTO BEDFORDVIEW SHOPPING COMPLEX, BACK INTO CUMBERLAND ROAD, LEFT INTO KITCHENER AVENUE THROUGH TO MARATHON STREET, RIGHT INTO JULES STREET, TURN LEFT INTO 1ST STREET JOIN MAIN REEF ROAD, LEFT INTO LOWER GERMISTON ROAD, BACK TO MAIN REEF ROAD, USING THE SAME ROUTES UP TO EASTGATE TAXI RANK.

RETURN JOURNEY: USING THE SAME ROUTE TO PAN AFRICA TAXI RANK, LEFT INTO 2ND STREET, PROCEED TO SELBOURNE, LEFT INTO 12TH AVENUE, RIGHT INTO SELBOURNE NORTH, RIGHT INTO 15TH AVENUE, LEFT INTO SELBOURNE, RIGHT INTO 18TH AVENUE VIA EASTBANK, VIA FAR EASTBANK, RIGHT INTO FAR EASTBANK DRIVE, LEFT INTO SA AVENUE, PROCEED TO SA CRESCENT INTO TSUTSUMANI VILLAGE, BACK INTO TAXI RANK @ 15TH AVENUE

7.1.1.4. ALEXANDRA MAIN TAXI RANK @ 15TH AVENUE (Origin), SANDRINGHAM MAIN TAXI RANK (Destination) -GPCOJATA0312(1001KI1001KV00051489)FROM ALEXANDRA MAIN TAXI RANK AT 15TH AVENUE, TURN RIGHT INTO ROOSEVELDT, RIGHT INTO WATT STREET, TURN RIGHT INTO PAN AFRICA TAXI RANK, TURN RIGHT INTO 2ND STREET,TURN LEFT INTO JOHANNESBURG ROAD, PROCEED TO PRETORIA ROAD, LEFT INTO MODDERFONTEIN ROAD, PROCEED INTO GEORGE AVENUE, LEFT INTO ANNE STREET, INTO THE SANDRINGHAM MAIN TAXI RANK.

RETURN JOURNEY: SAME AS ROUTE VERIFIED BY KHUTHELE! (* TO BE COPIED AND PASTE)

- 7.1.1.5. ALEXANDRA MAIN TAXI RANK @ 15TH AVENUE (Origin), ALEXANDRA LOCAL OPERATIONS (Destination) -GPCOJATA0327(1001KI1001L900051483)FROM ALEXANDRA MAIN TAXI RANK AT 15TH AVENUE ALEXANDRA VIA THE FOLLOWING ROUTES TO PAN AFRICA: SELBOURNE STREET, INTO JOE NHLANHLA STREET, VASCO DA GAM, MALBORO, ROOSEVELT, EASTBANK, TSUTSUMANI VILLAGE AND LONDON ROAD, AND BACK INTO THE RANK AT 15TH AVENUE RANK, IN REVERSE.
- 7.1.1.6. ALEXANDRA MAIN TAXI RANK @ 15TH AVENUE (Origin), EDEN MALL MAIN TAXI RANK (EDENVALE) (Destination) - GPCOJATA0308(1001KI1001KQ00051490)FROM ALEXANDRA MAIN TAXI RANK AT 15TH AVENUE, TURN RIGHT INTO ROOSEVELDT, RIGHT INTO WATT STREET, VIA PAN AFRICA TAXI RANK. TURN RIGHT INTO 2NDSTREET, TURN LEFT INTO LONDON ROAD, RIGHT INTO CANNING AVENUE, PROCEED INTO MAIN ROAD, PROCEED INTO WORDSWORTH ROAD, LEFT INTO MODDERFONTEIN ROAD, RIGHT INTO M37 EDENVALE ROAD, LEFT INTO TERRACE ROAD, VIA SHAKA TAXI RANK, BACK INTO TERRACE ROAD, RIGHT INTO COLUMBUS STREET, PROCEED INTO FOUNTAIN ROAD, TURN LEFT INTO EDENVALE ROAD, OFF LOAD AND PICK UP AT EASTELEIGH TAXI RANK. PROCEED INTO EDENVALE ROAD, TURN LEFT INTO VOORTREKKER AVENUE, TURN LEFT INTO EDEN MALL TAXI RANK, TURN LEFT INTO THIRD STREET, RIGHT INTO VAN RIEBEECK AVENUE, IN RETURN USING THE SAME ROUTES INDICATED ABOVE.

 AOGPGP0110966 2) BB SHELEMBE 6207045256083 1 4) not available New OL 	 3) 123-3RD ALEXANDRA, ALEXANDRA, JOHANNESBURG, 2090 ALEXANDRA TAXI ASSOCIATION 5) 1 x 13 (Seating) 	
6)	Gazette Number: GPGWR294(NEW APPL) (30 Jun 2017)	
7.1.) Proposed List of Routes		

- 7.1.1.) Minibus taxi-type service
- 7.1.1.1. RANDBURG MALL TAXI RANK @ JAN SMUTS & HENDRICK VERWOERD DRIVE (Origin), JOHANNESBURG PARK CENTRAL TAXI RANK/JACK MINCER (Destination) - GPCOJATA0340(1001L81001KS00051471)FROM RANDBURG MALL TAXI RANK AT JAN SMUTS AND HENDRICK VERWOERD AVENUES, TURN RIGHT INTO JAN SMUTS AVENUE, LEFT INTO WELLS AVENUE, PROCEED INTO MAIN AVENUE, RIGHT INTO 4TH AVENUE, PROCEED INTO 7TH AVENUE, LEFT INTO NEW TOWN AVENUE, VIA KILLARNEY, RIGHT INTO JOE SLOVO DRIVE, PROCEED INTO HOUGHTON DRIVE, RIGHT INTO LOUIS BOTHA AVENUE, TURN LEFT INTO CLAIM STREET, TURN RIGHT INTO PLEIN STREET INTO JACK MINCER/PARK CENTRAL TAXI RANK.

RETURN JOURNEY: LEFT INTO TWIST STREET, RIGHT INTO CLAREDON PLACE, THEN FOLLOW THE ROUTE AS ABOVE.

- 7.1.1.2. JOHANNESBURG PARK CENTRAL TAXI RANK/JACK MINCER (Origin), SANDTON MAIN TAXI RANK @ 5TH STREET (Destination) - GPCOJATA0328(1001KS1001KU00051467)FROM JOHANNESBURG PARK CENTRAL TAXI RANK/ JACK MINCER, TURN LEFT INTO TWIST, TURN RIGHT INTO CLARENDEN PLACE, PROCEED TO LOUIS BOTHA AVENUE, LEFT INTO HOUGHTON DRIVE INTO JOE SLOVO DRIVE, TURN RIGHT INTO NEWTON ROAD, TURN LEFT WEST STREET, PROCEED STRAIGHT INTO CENTRAL STREET. TURN RIGHT INTO PRETORIA STREET VIA OAKLANDS, LEFT INTO KRUGER STREET, TURN LEFT INTO ATHOL OAKLANDS ROADS VIA BERNAM, TURN LEFT INTO CENTRAL AVENUE, TURN RIGHT INTO RIVONIA ROAD. LEFT INTO SANDTON TAXI RANK, BACK INTO RIVONIA ROAD, TURN LEFT INTO GRAYSTON DRIVE, TURN RIGHT INTO 11TH STREET IN BENMORE. VIA PARKMORE BUS AND TAXI TERMINAL, PROCEED TO PARKMORE GARDERNS, TURN RIGHT INTO OLYMPIA AVENUE, PROCEED INTO COLERAINE DRIVE TURN LEFT INTO BALLYCLARE DRIVE, RIGHT INTO RIVER CLUB SHOPPING CETRE, LFET INTO COLERAINE DRIVE, TURN LEFT INTO SUMMIT DRIVE INTO RIVERSIDE SHOPING CENTRE, BACK INTO BRYNSTON DRIVE, BACK INTO SUMMIT DRIVE VIA MORNING SHOPPING CENTRE, PROCEED TO MORNING SIDE MANOR, BACK INTO RIVONIA ROAD, RIGHT INTO RIVONIA BOULERVARD, LEFT INTO 12TH STREET, PETER VALE BACK INTO RIVONIA ROAD, LEFT INTO WITKOPEN, R564, LEFT INTO CAMBRIDGE BUSINESS PARK, INTO CAMBRIDGE ROAD INTO PETER VALE, TURN RIGHT INTO PAULSHOF PROCEED TO UMHLANGA AVENUE, LEFT INTO WITKOPEN ROAD(R564), LEFT INTO RIVONIA ROAD. PROCEED TO LEEUKOP GOLF COURSE.RETURN TO LEEUKOP ROAD INTO THE SHOPPING CENTER, INTO RIVONIA ROAD, LEFT INTO WITKOPEN, LEFT INTO NANYUKI ROAD INT SUNNINGHILL BUSINNES PARK, BACK INTO NANYUKI ROAD INTO BOLLING AVENUE. INTO GALOR MANOR, RIGHT INTO GALOR MANOR SHOPPING CENTER, BACK INTO BOLLING ROAD, STRAIGHT INTO KRAMER VILLE CBD AREA, PROCEED TO CATHRINE STREET, INTO 5TH STREET TAXI RANK IN SANDTON.
- 7.1.1.3. JOHANNESBURG PARK CENTRAL TAXI RANK/JACK MINCER (Origin), FOURWAYS SHOPPING CENTRE MAIN TAXI RANK (Destination) - GPCOJATA0338(1001KS1001LE00051466)FROM JOHANNESBURG PARK CENTRAL TAXI RANK/ JACK MINCER, TURN LEFT INTO TWIST STREET, TURN RIGHT INTO CLAREDON PLACE, PROCEED TO LOUIS BOTHA AVENUE, TURN LEFT INTO HOUGHTON DRIVE, PROCEED TO JOE SLOVO DRIVE, INTO N1 NORTH, PROCEED TO BEN SCHOEMAN INTO ROODEPOORT HIGHWAY, TURN LEFT R511 WILLIAM NICOL DRIVE, TURN SLOWNS SHOPPING CENTER, BACK INTO WILLIAM NICOL, LEFT INTO KING FISCHER STREET, INTO DOUGLASDALE SHOPPING CENTRE, BACK INTO WILLIAM NICOL, TURN RIGHT INTO MONTE CASINO BULARVARD, INTO TAXI RANK AT MONTE CASINO (OFF-LOADING & PICK UP PASSENGERS), TURN LEFT INTO WITTENKOPEN ROAD, RIGHT INTO PINELOPE STREET, INTO FOURWAYS CROSSING SHOPPING CENTRE, LEFT INTO WILLIAM NICOL, INTO GRAIGAVON STREET, INTO FOURWAY SHOPPING CENTRE (OFF-LOADING PASSENGERS), PROCEED TO ROOS STREET, TURN RIGHT INTO URANIUM STREET, RIGHT INTO LONEHILL BULAVARD INTO LONHILLE SHOPPING CENTRE, INTO TAXI LOADING BAY,

RETURN JOURNEY:

TURN RIGHT INTO LONEHILLE BOULEVARD, TURN LEFT INTO MAIN ROAD LEFT INTO ZINNIA ROAD INTO CASTLE KAYALAMI. BACK INTO MAIN ROAD. TURN RIGHT INTO WITKOPPEN ROAD, RIGHT INTO WILLIAM NICOL, AND LEFT INTO GRAIGAVON INTO FOURWAYS TAXI RANK. BACK TO JOHANNESBURG USING THE SAME ROUTE.

7.1.1.4. JOHANNESBURG PARK CENTRAL TAXI RANK/JACK MINCER (Origin), RANDBURG MAIN TAXI RANK @ HOMESTEAD ROAD (Destination) - GPCOJATA0325(1001KS1001L700051457)FROM JOHANNESBURG PARK CENTRAL TAXI RANK, LEFT INTO TWIST STREET PROCEED INTO EMPIRE ROAD, RIGHT INTO JAN SMUTS AVENUE, LEFT INTO RANDBURG TAXI RANK (OFF-LOAD), BACK INTO JAN SMUTS, RIGHT INTO HENDRICK VERWOERD DRIVE, LEFT INTO HOMESTEAD TAXI RANK (OFF-LOAD), BACK INTO HENDRICK VERWOERD INTO MAIN ROAD, TURN LEFT INTO WILLIAM NICOL, INTO SLOWNS SHOPPING CENTRE, BACK INTO WILLIAM NICOL, RIGHT INTO PETER PLACE, INTO HOMESTEAD TAXI RANK. RETURN WITH THE SAME ROUTE AS ABOVE 7.1.1.5. JOHANNESBURG PARK CENTRAL TAXI RANK/JACK MINCER (Origin), BRYANSTON TEMPORARY ALLOCATED TAXI RANK (Destination) - GPCOJATA0317(1001KS1001L000051461)FROM JOHANNESBURG PARK CENTRAL TAXI RANK, TURN LEFT INTO TWIST STREET, INTO EMPIRE ROAD, RIGHT INTO JAN SMUTS AVENUE, RIGHT INTO WILLIAM NICOL HIGHWAY, INTO BRYANSTON SHOPPING CENTRE TEMPORARY ALLOCATED TAXI RANK AT CORNER HOBART ROAD AND WILLIAM NICOL HIGHWAY.

RETURN: INTO WILLIAM NICOL, VIA SILOWNS BACK INT WILLIAM NICOL, INTO JAN SMUTS, LEFT INTO EMPIRE, RIGHT INTO CLAIM STREET, AND RIGHT INTO PLEIN STREET INTO PARK CENTRAL.

7.1.1.6. JOHANNESBURG PARK CENTRAL TAXI RANK/JACK MINCER (Origin), WATERFRONT/AVENTURA GOLF MAIN TAXI RANK (Destination) - GPCOJATA0318(1001KS1001L100051460)FROM JOHANNESBURG PARK CENTRAL TAXI RANK, LEFT INTO TWIST, PROCEED TO CLAREDON PLACE, PROCEED TO EMPIRE ROAD, RIGHT INTO JAN SMUTS, LEFT INTO REPUBLIC ROAD, LEFT INTO WATER FRONT SHOPPING CENTRE (AVENTURA GOLF MAIN TAXI RANK).

RETURN: THE SAME ROUTE IN REVERSE UP TO EMPIRE ROAD, RIGHT INTO CLAREDON PLACE, RIGHT INTO CLAIM STREET, RIGHT INTO PLEIN STREETINTO JACK MINCER TAXI RANK

7.1.1.7. JOHANNESBURG PARK CENTRAL TAXI RANK/JACK MINCER (Origin), SANDTON MAIN TAXI RANK @ 5TH STREET (Destination) - GPCOJATA0329(1001KS1001KU00051458)FROM JOHANNESBURG PARK CENTRAL TAXI RANK, LEFT INTO TWIST STREET, RIGHT CLARENDON PLACE, PROCEED TO LOUIS BOTHA, LEFT HOUGHTON DRIVE, PROCEED TO JOE SLOVO DRIVE TURN INTO RIGHT 2ND STREET, LEFT INTO WEST STREET, PROCEED INTO CENTRAL STREET, RIGHT INTO KRUGER STREET, LEFT INTO ATHOL OAKLANDS, VIA BERNAM, LEFT INTO CORLETT DRIVE, RIGHT INTO RUDD, VIA ILLOVO, INTO RIVONIA ROAD, LEFT INTO WITKOPPEN, INTO CAMBRIDGE ROAD IN PETERVALE. BACK TO SANDTON MAIN TAXI RANK AT 5TH STREET AND BACK IN THE SAME ROUTE IN REVERSE.

1) AOGPGP0111091 2) 7	HN MABASO 5208150675084	,	AVENUE, ALEXANDRA, URG, 2090 ALEXANDRA TAXI N
 not available Ne 	ew OL	5) 1 x 14 (Seating Gazette Number:	g) GPGWR294(NEW APPL) (30 Jun 2017)

- 7.1.) Proposed List of Routes
- 7.1.1.) Minibus taxi-type service
- 7.1.1.1. JOHANNESBURG PARK CENTRAL TAXI RANK/JACK MINCER (Origin), LIMBRO PARK BUSINESS CENTRE TEMPORARY ALLOCATED TAXI RANK (Destination) - GPCOJATA0313(1001KS1001KW00051462)FROM JOHANNESBURG PARK CENTRAL TAXI RANK, TURN RIGHT INTO TWIST, CLAREDON PLACE, LOUIS BOTHA AVENUE, RIGHT INTO DUNNATOR, HATHORN, LEFT VILJOEN, JOSEPH AVENUE, ATHOL, JOHANESBURG ROAD. LEFT INTO 2ND STREET, CORLET DRIVE, VAN DER LINDE, CANNING ROAD, MAIN ROAD, SHAKESPEARE ROAD, RIGHT VICTORIA ROAD, LEFT INTO SHERDIDAN ROAD, RIGHT INTO LONDON ROAD, LEFT INTO 1ST ROAD, LEFT INTO 2ND AVENUE, RIGHT INTO 3RD ROAD, LEFT INTO MALBORO ROAD, RIGHT INTO LIMBRO PARK BUSINESS CENTRE TEMPORARY ALLOCATED TAXI RANK AND RETURN WITH THE SAME ROUTE IN REVERSE.
- 7.1.1.2. JOHANNESBURG PARK CENTRAL TAXI RANK/JACK MINCER (Origin), LIMBRO PARK BUSINESS CENTRE TEMPORARY ALLOCATED TAXI RANK (Destination) - GPCOJATA0332(1001KS1001KW00051456)FROM JCK MINCER PARK CENTRAL TAXI RANK, TURN LEFT INTO TWIST, TURN RIGHT INTO CLARANDON PLACE, PROCEED INTO LOUI BOTHA AVE, TURN RIGHT INTO HATHON STREET, TURNLEFT INTO JOSEPH STREET, TURN RIGHT INTO ATHOL, TURN LEFT INTO JHB ROAD, TURN LEFT MODDERFONTEIN ROAD, TURN LEFT WORDSWORTH STREET, TURN RIGHT INTO SHAKESPEAR STREET,
- 7.1.1.3. ALEXANDRA MAIN TAXI RANK @ 15TH AVENUE (Origin), ALEXANDRA LOCAL OPERATIONS (Destination) -GPCOJATA0327(1001KI1001L900051483)FROM ALEXANDRA MAIN TAXI RANK AT 15TH AVENUE ALEXANDRA VIA THE FOLLOWING ROUTES TO PAN AFRICA: SELBOURNE STREET, INTO JOE NHLANHLA STREET, VASCO DA GAM, MALBORO, ROOSEVELT, EASTBANK, TSUTSUMANI VILLAGE AND LONDON ROAD, AND BACK INTO THE RANK AT 15TH AVENUE RANK, IN REVERSE.

7.1.1.4. ALEXANDRA MAIN TAXI RANK @ 15TH AVENUE (Origin), NATALSPRUIT HOSPITAL TAXI RANK IN KATLEHONG

(Destination) - GPCOJATA0323(1001KI1001L510051478)FROM ALEXANDRA MAIN TAXI RANK @ 15TH AVENUE, TURN RIGHT INTO ROOSEVELT, TURN RIGHT INTO WATT STREET, TURN LEFT INTO 2ND STREET, TURN INTO PAN AFRICA TAXI RANK, TURN LEFT INTO LONDON ROAD, TURN RIGHT INTO CANNING ROAD, INTO MAIN ROAD THEN PROCEED TO WORDSWORTH ROAD, TURN LEFT INTO MODDERFONTEIN ROAD, LEFT INTO N3, LEFT INTO R103, INTO REEF ROAD, INTO MASAKHANE STREET, INTO KGOTSO STREET, RIGHT INTO NATALSPRUIT TAXI RANK IN KATLEHONG.

RETURN JOURNEY: FROM KATLEHONG WITH THE SAME ROUTE UP TO PAN AFRICA TAXI RANK, LEFT INTO SECOND STREET, RIGHT INTO SELBOURNE STREET, LEFT INTO 12TH AVENUE, RIGHT INTO SELBOURNE NORTH, RIGHT INTO 15TH AVENUE, LEFT INTO SELBOURNE, RIGHT INTO 18TH AVENUE, LEFT INTO ROOSEVELDT VIA FAR EASTBANK, RIGHT INTO FAR EASTBANK DRIVE, LEFT INTO AFRICA STREET, INTO SOUTH AFIRICA CRESCENT INTO TSUTSUMANI VILLAGE AND RETURN TO 15TH AVENUE TAXI RANK.

7.1.1.5. ALEXANDRA MAIN TAXI RANK @ 15TH AVENUE (Origin), DOORNFONEIN BUS AND TAXI TERMINALS (RANK) (Destination) - GPCOJATA0314(1001KI1001KX00051488)FROM ALEXANDRA MAIN TAXI RANK AT 15TH AVENUE, TURN RIGHT INTO ROOSEVELDT, RIGHT INTO WATT STREET, PROCEED TO PAN AFRICA TAXI RANK TURN LEFT INTO 3RD STREET, TURN RIGHT INTO WATT STREET, TURN LEFT INTO MAIN PRETORIA ROAD PROCEED INTO LOUIS BOTHA AVENUE, TURN LEFT INTO JOE SLOVO DRIVE, LEFT INTO ST ANDREWS STREET, TURN RIGHT INTO BUS AND TAXI TERMINALS IN DOORFONTEIN.

RETURN JOURNEY: TURN RIGHT INTO CHARLES STREET, BACK INTO JOE SLOVO, RETURN JOUNEY AS DESCRIBED ABOVE IN REVERSE.

7.1.1.6. ALEXANDRA MAIN TAXI RANK @ 15TH AVENUE (Origin), JOHANNESBURG TEMPORARY ALLOCATED TAXI RANK @ CNR ALBERT & DELVERS STREET (Destination) - GPCOJATA0324(1001KI1001L600051484)FROM ALEXANDRA MAIN TAXI RANK AT 15TH AVENUE, RIGHT INTO ROOSEVELDT STREET, RIGHT INTO WATT STREET INTO PAN AFRICA TAXI RANK, LEFT INTO 3RD STREET, RIGHT INTO WATT STREET, LEFT INTO MAIN PRETORIA ROAD, PROCEED TO LOUIS BOTHA AVENUE, PROCEED TO CLARENDON PLACE, PROCEED TO KLEIN STREET, PROCEED INTO VON WILLIEGH STREET, LEFT INTO JOHANNESBURG TEMPOARY ALLOCATED TAXI RANK @ CORNER OF ALBERT AND DELVERS STREET).

RETURN JOURNEY, WITH THE SAME ROUTE UP TO PAN AFRICA TAXI RANK, LEFT INTO 2ND STREET, PROCEED T0 SELBOURNE STREET, LEFT INTO 12TH AVENUE, RIGHT INTO SELBOURNE NORTH, RIGHT INTO 15TH AVENUE, LEFT INTO SELBOURNE, RIGHT INTO 18TH AVENUE, LEFT INTO ROOSEVELDT VIA EASTBANK, FAR EASTBANK, RIGHT INTO FAR EASTBANK DRIVE, LEFT INTO SOUTH AFRICA CRESCENT IN TSUTSUMANI VILLAGE, BACK USING SAME ROUTE TO 15TH AVENUE TAXI RANK.

7.1.1.7. JOHANNESBURG JACK MINCER TAXI RANK (Origin), QUEENS (Parktown Estate) (Destination) -GPCOJATA0341(1001YI135KIH00058476)FROM JOHANNESBURG PARK CENTRAL / JACK MINCER TAXI RANK, LOAD, TURN RIGHT INTO TWIST STREET, TURN LEFT INTO CLARENDON PLACE, TURN LEFT INTO BOUNDARY ROAD, TURN LEFT INTO RIDGE ROAD, TURN RIGHT INTO YORK STREET, PROCEED INTO JUBILEE STREET, TURN RIGHT INTO QUEENS STREET, PROCEED TO JOHANNESBURG HOSPITAL TAXI RANK, DROP OFF AND LOAD.

RETURN ROUTE

FROM JOHANNEBSURG HOSPITAL TAXI RANK, LOAD, TURN LEFT INTO JUBILEE STREET, PROCEED AND TURN LEFT INTO RIDGE ROAD, TURN RIGHT INTO BOUNDARY ROAD, TURN RIGHT INTO WILLIES ROAD, TURN LEFT INTO CLAIM STREET, TURN RIGHT INTO PLEIN STREET, PROCEED INTO JOHANNESBURG PARK CENTRAL TAXI RANK, DROP OFF AND LOAD.

1) AOGPGP0111241 2) SW ZWANE 8408160312085 6	3) NO.4422 FAR EAST BANK, ALEXANDRA, JOHANNESBURG, 2090 ALEXANDRA TAXI ASSOCIATION
4) not available New OL6)	5) 1 x 14 (Seating) Gazette Number: GPGWR294(NEW APPL) (30 Jun 2017)

7.1.) Proposed List of Routes

- 7.1.1.) Minibus taxi-type service
- 7.1.1.1. JOHANNESBURG JACK MINCER TAXI RANK (Origin), Cresta Mall (Beyers Naude Street) (Destination) -GPCOJ(ATA)0348(1001YI1000EL00123462)FROM 15TH AVENUE TAXI RANK, LOAD, PROCEED INTO ROOSEVELT STREET, PROCEED INTO WATT STREET, PROCEED INTO PAN AFRICA TAXI RANK, PROCEED INTO OLD MAIN

PRETORIA ROAD, PROCEED INTO LOUIS BOTHA AVENUE, TURN RIGHT INTO CORLETT DRIVE, TURN LEFT INTO OXFORD ROAD, TURN RIGHT INTO JILICOE DRIVE, TURN LEFT INTO JAN SMUTS AVENUE, TURN RIGHT INTO 7TH AVENUE, PROCEED PASS PARKHURST INTO TANA ROAD, TURN RIGHT INTO LINDEN ROAD, PROCEED INTO 3RD AVENUE, PROCEED AND PASS LINDEN, PROCEED INTO REPUBLIC ROAD, TURN LEFT INTO CRESTA SHOPPING CENTER PARKING AND RETURN

- 7.1.1.2. ALEXANDRA MAIN TAXI RANK @ 15TH AVENUE (Origin), CRADOCK MAIN TAXI RANK IN ROSEBANK (Destination) - GPCOJATA0320(1001KI1001L200051480)FROM ALEXANDRA MAIN TAXI RANK AT 15TH AVENUE, TURN RIGHT INTO ROOSEVELDT, RIGHT INTO WATT STREET, INTO PAN AFRICA TAXI RANK, LEFT INTO 3RD STREET, RIGHT INTO WATT STREET, LEFT INTO MAIN PRETORIA STREET, PROCEED IN LOUIS BOTHA AVENUE, RIGHT INTO CORLETTE DRIVE, LEFT INTO OXFORD ROAD, RIGHT INTO JELLICO STREET, LEFT INTO JAN SMUTS AVENUE, LEFT INTO BOLTON DRIVE, LEFT INTO OXFORD ROAD, TURN LEFT INTO BIERMAN ROAD, RIGHT INTO CRADOCK TAXI RANK IN ROSEBANK AND RETURN SAME ROUTE IN REVERSE.
- 7.1.1.3. ALEXANDRA MAIN TAXI RANK @ 15TH AVENUE (Origin), CRAIGHALL PARK TEMPORARY ALLOCATED TAXI RANK (Destination) - GPCOJATA0316(1001KI1001KZ00051482)FROM ALEXANDRA MAIN TAXI RANK AT 15TH AVENUE, TURN RIGHT ROOSEVELT, RIGHT INTO WATT STREET,INTO PAN AFRICA TAXI RANK, LEFT INT 3RD STREET TURN RIGHT INTO WATT STREET, LEFT INTO PRETORIA MAIN ROAD, PROCEED TO LOUIS BOTHA AVENUE, TURN RIGHT INTO CORLETT DRIVE, TURN LEFT INTO OXFORD, TURN RIGHT INTO JELLICOE, TURN RIGHT INTO JAN SMUTS AVENUE, TURN LEFT INTO CORNRAD DRIVE, TURN LEFT INTO BARKSTON, TURN BACK AT THE PINEGORIE POST OFFICE INTO CORNARD DRIVE, TURN LEFT INTO JAN SMUTS AVENUE, TURN LEFT INTO RANDBURG TAXI MALL.

RETURN JOURNEY: RIGHT INTO JAN SMUTS, LEFT INTO BOMBAS STREET, LEFT INTO OXFORD ROAD, RIGHT INTO CORLETT DRIVE, LEFT INTO LOUIS BOTHA AVENUE, INTO MAIN PRETORIA ROAD, LEFT INTO WATT STREET VIA PAN AFRICA TAXI RANK, LEFT INTO 2ND STREET INTO SELBOURNE, LEFT INTO 12TH AVENUE, RIGHT INTO SELBOURNE NORTH, RIGHT INTO 15TH AVENUE, LEFT INTO SELBOURNE RIGHT INTO 18TH AVENUE, LEFT INTO ROOSEVELDT, VIA EASTBANK, VIA FAR EASTBANK, RIGHT INTO EASTBANK DRIVE, LEFT INTO SOUTH AFRICA, INTO TSUTSUMANI VILLAGE, TRAVEL BACK USING SAME ROUTE TO 15TH AVENUE TAXI RANK

- 7.1.1.4. ALEXANDRA MAIN TAXI RANK @ 15TH AVENUE (Origin), ALEXANDRA LOCAL OPERATIONS (Destination) -GPCOJATA0327(1001KI1001L900051483)FROM ALEXANDRA MAIN TAXI RANK AT 15TH AVENUE ALEXANDRA VIA THE FOLLOWING ROUTES TO PAN AFRICA: SELBOURNE STREET, INTO JOE NHLANHLA STREET, VASCO DA GAM, MALBORO, ROOSEVELT, EASTBANK, TSUTSUMANI VILLAGE AND LONDON ROAD, AND BACK INTO THE RANK AT 15TH AVENUE RANK, IN REVERSE.
- 7.1.1.5. ALEXANDRA MAIN TAXI RANK @ 15TH AVENUE (Origin), RANDBURG MAIN TAXI RANK @ HOMESTEAD AND HENDRICK VERWOERD DRIVE (Destination) - GPCOJATA0330(1001KI1001LA00051474)FROM 15TH AVENUE TAXI RANK, TURN RIGHT INTO ROOSEVELT, TURN RIGHT WATT STREET, INTO PAN AFRICA TAXI RANK, LEFT INTO 3RD STREET, RIGHT INTO WATT, LEFT INTO MAIN PRETORIA ROAD, TURN RIGHT ARKWRIGHT ROAD, PROCEED INTO KATHRINE STREET, PROCEED TO GRAYSTON DRIVE, TURN RIGHT INTO SANDTON DRIVE, TURN RIGHT INTO WILLIAM NICO, TURN LEFT REPUBLIC ROAD, TURN RIGHT JAN SMUTS AVENUE, LEFT INTO RANDBURG MALL TAXI RANK(OFF-LOAD & PICK- UP), LEFT INTO JAN SMUTS AVENUE, RIGHT INTO HENDRICK VERWOERD DRIVE, LEFT INTO HOMESTEAD TAXI RANK

RETURN: TURN LEFT INTO HENDRIK VERWORED DRIVE, RIGHT INTO PETER PLACE, LEFT INTO THE SHOPPING CENTER, RETURN TO HENDRIK VERWOERD DRIVE, LEFT INTO JAN SMUTS, RIGHT INTO RANBURG MALL TAXI RANK, PICK-UP, TRAVEL BACK WITH THE SAME ROUTE AS ABOVE.

7.1.1.6. ALEXANDRA MAIN TAXI RANK @ 15TH AVENUE (Origin), MIDRAND MAIN TAXI RANK @ HALFWAY HOUSE (Destination) - GPCOJATA0337(1001KI1001KN00051475)FROM ALEXANDRA MAIN TAXI RANK @ 15TH AVENUE, RIGHT INTO ROOSEVELDT STREET, RIGHT INTO WATT STREET, INTO PAN AFRICA TAXI RANK, LEFT INTO 3RD STREET, RIGHT INTO WATT STREET, RIGHT INTO PRETORIA MAIN ROAD, VIA KELVIN, LEFT INTO ALLANDALE ROAD, RIGHT INTO PRETORIA MAIN ROAD, RIGHT INTO MAIN STREET AT MIDRAND MAIN TAXI RANK (OFF-LOAD), BACK TO MAIN STREET, RIGHT INTO OLD PRETORIA ROAD, RIGHT INTO GRAND CENTRAL (OFF-LOAD), BACK TO MAIN STREET, RIGHT INTO OLD PRETORIA ROAD, RIGHT INTO GRAND CENTRAL (OFF-LOAD, DASSENGERS), BACK TO PRETORIA MAIN ROAD, LEFT INTO COOPERATE PARK, BACK TO MAIN PRETORIA ROAD, INTO COOPERATE PARK NORTH, RETURN TO MAIN PRETORIA ROAD, RIGHT INTO OLIFANTS ROAD, LEFT INTO LEVER ROAD IN NOORDWYK, LEFT INTO VODA WORLD, LEFT INTO LE ROUX AVENUE, PROCEED TO CRESWALD STREET, PROCEED TO MIDWAY SHOPPING CENTRE, PROCEED VORNA VALLEY, BACK TO LEVER ROAD, INTO LE ROUX TO HALFWAY HOUSE MAIN TAXI RANK IN MIDRAND.

RETURN JOURNEY: AS DESCRIBED ABOVE IN REVERSE.

7.1.1.7. ALEXANDRA MAIN TAXI RANK @ 15TH AVENUE (Origin), SANDTON MAIN TAXI RANK @ 5TH STREET

(Destination) - GPCOJATA0331(1001KI1001KU00051436)FROM ALEXANDRA MAIN TAXI RANK @ 15TH AVENUE. TURN RIGHT INTO ROOSEVELDT, RIGHT INTO WATT STREET, INTO PAN AFRICA TAXI RANK, LEFT INTO 3RD STREET, TURN RIGHT INTO WATT STREET, LEFT INTO MAIN PRETORIA ROAD, TURN RIGHT ARKWRITE ROAD, PROCEED TO GRAYSTON DRIVE, TURN LEFT INTO KATHERINE STREET, TURN RIGHT INTO 5TH STREET TAXI RANK, LEFT INTO RIVONIA ROAD, TURN LEFT INTO WEST STREET, LEFT INTO GRAYSTON DRIVE, TURN RIGHT INTO 11TH AVENUE IN BENMORE, PROCEED INTO PARKMORE BUS TAXI TERMINALS, PROCEED TO PARKMORE GARDEN, TURN RIGHT INTO OLYMPIA AVENUE, PROCEED INTO CALORAIN DRIVE, TURN LEFT INTO BALLYCLARE DRIVE, RIGHT INTO RIVER CLUB SHOPPING CEBTRE, BACK INTO COLORANE DRIVE, LEFT INTO SUMMIT DRIVE, INTO BRYANSTON, TURN RIGHT INTO RIVERSIDE SHOPPING CENTRE, BACK INTO BRYNSTON DRIVE, INTO BRYNSTON SHOPPING CENTRE, BACK INTO BRYSTON DRIVE, INTO SUMMIT DIVE, INTO MORNING SIDE SHOPPING CENTRE, LEFT INTO RIVONIA ROAD VI AMORNING SIDE MANOR, INO RIVONIA BOULEVARD, BACK TO RIVONIA ROAD, LEFT INTO 12TH AVENUE, INTO PETERVALE SHOPPING CETRE, BACK INTO RIVONIA ROAD, LEFT INTO WITKOPEN ROAD, TURN RIGHT INTO PAULSHOF, BACK INTO WITKOPEN ROAD, TURN LEFT IN WILLIAM NICOL INOT MONTECASINO BOULEVARD, BACK IN WILLIAM NICOL DRIVE, VIA SLOWNS SHOPPING CENTER, BACK INTO WILLIAM NICOL, LEFT INTO KING FISHER STREET, PROCEED INTO DOUGLAS SHOPPING CENTRE, BACK INTO WILLIAM NICOL, LEFT INTO FOURWAY SHOPPING CENTRE, BACK INTO WILLIAM NICOL VIA FOURWAYS GARDEN VIA LONEHILL SHOPPING CENTRE, BACK INTO MAIN ROAD, LEFT INTO WITKOPEN, LEFT INTO SUNNINGHILL BUSINESS PARK, TURN BACK WITH NANYUKA STREET INTO BOWLING STREET INTO GALOR MANOR, INTO GALOR MANOR SHOPPING CENTRE, LEFT INTO KELVIN DRIVE, INTO WOODMEAD SHOPPING CENTRE, LEFT INTO MAIN PRETORIA ROAD, INTO GIBSON DRIVE, INTO BARKLEY SHOPPING CENTRE, INTO KELVIN SHOPPING CENTRE, BACK INTO MAIN PRETORIA, INTO WOODLANDS DRIVE, LEFT INTO BOWLING STREET, INTO KRAMERVILLE CBD AREA, INTO CATHRINE STREET, RIGHT INTO 5TH STREET TAXI RANK

RETURN WITH THE SAME ROUTE AS ABOVE IN REVERSE

1) AOGPGP0111241 2) SW ZWANE 8408160312085 8	3) NO.4422 FAR EAST BANK, ALEXANDRA, JOHANNESBURG, 2090 ALEXANDRA TAXI ASSOCIATION
4) not available New OL6)	5) 1 x 14 (Seating) Gazette Number: GPGWR294(NEW APPL) (30 Jun 2017)

- 7.1.) Proposed List of Routes
- 7.1.1.) Minibus taxi-type service
- 7.1.1.1. ALEXANDRA MAIN TAXI RANK @ 15TH AVENUE (Origin), SANDTON MAIN TAXI RANK @ 5TH STREET (Destination) - GPCOJATA0331(1001KI1001KU00051436) FROM ALEXANDRA MAIN TAXI RANK @ 15TH AVENUE, TURN RIGHT INTO ROOSEVELDT, RIGHT INTO WATT STREET, INTO PAN AFRICA TAXI RANK, LEFT INTO 3RD STREET, TURN RIGHT INTO WATT STREET, LEFT INTO MAIN PRETORIA ROAD, TURN RIGHT ARKWRITE ROAD, PROCEED TO GRAYSTON DRIVE, TURN LEFT INTO KATHERINE STREET, TURN RIGHT INTO 5TH STREET TAXI RANK, LEFT INTO RIVONIA ROAD, TURN LEFT INTO WEST STREET, LEFT INTO GRAYSTON DRIVE, TURN RIGHT INTO 11TH AVENUE IN BENMORE, PROCEED INTO PARKMORE BUS TAXI TERMINALS, PROCEED TO PARKMORE GARDEN, TURN RIGHT INTO OLYMPIA AVENUE, PROCEED INTO CALORAIN DRIVE, TURN LEFT INTO BALLYCLARE DRIVE, RIGHT INTO RIVER CLUB SHOPPING CEBTRE, BACK INTO COLORANE DRIVE, LEFT INTO SUMMIT DRIVE, INTO BRYANSTON, TURN RIGHT INTO RIVERSIDE SHOPPING CENTRE, BACK INTO BRYNSTON DRIVE, INTO BRYNSTON SHOPPING CENTRE, BACK INTO BRYSTON DRIVE, INTO SUMMIT DIVE. INTO MORNING SIDE SHOPPING CENTRE, LEFT INTO RIVONIA ROAD VI AMORNING SIDE MANOR, INO RIVONIA BOULEVARD, BACK TO RIVONIA ROAD, LEFT INTO 12TH AVENUE, INTO PETERVALE SHOPPING CETRE, BACK INTO RIVONIA ROAD, LEFT INTO WITKOPEN ROAD, TURN RIGHT INTO PAULSHOF, BACK INTO WITKOPEN ROAD, TURN LEFT IN WILLIAM NICOL INOT MONTECASINO BOULEVARD, BACK IN WILLIAM NICOL DRIVE, VIA SLOWNS SHOPPING CENTER, BACK INTO WILLIAM NICOL, LEFT INTO KING FISHER STREET, PROCEED INTO DOUGLAS SHOPPING CENTRE, BACK INTO WILLIAM NICOL, LEFT INTO FOURWAY SHOPPING CENTRE, BACK INTO WILLIAM NICOL VIA FOURWAYS GARDEN VIA LONEHILL SHOPPING CENTRE, BACK INTO MAIN ROAD, LEFT INTO WITKOPEN, LEFT INTO SUNNINGHILL BUSINESS PARK, TURN BACK WITH NANYUKA STREET INTO BOWLING STREET INTO GALOR MANOR, INTO GALOR MANOR SHOPPING CENTRE, LEFT INTO KELVIN DRIVE, INTO WOODMEAD SHOPPING CENTRE, LEFT INTO MAIN PRETORIA ROAD, INTO GIBSON DRIVE, INTO BARKLEY SHOPPING CENTRE, INTO KELVIN SHOPPING CENTRE, BACK INTO MAIN PRETORIA, INTO WOODLANDS DRIVE, LEFT INTO BOWLING STREET, INTO KRAMERVILLE CBD AREA, INTO CATHRINE STREET, **RIGHT INTO 5TH STREET TAXI RANK**

RETURN WITH THE SAME ROUTE AS ABOVE IN REVERSE

7.1.1.2. JOHANNESBURG JACK MINCER TAXI RANK (Origin), Cresta Mall (Beyers Naude Street) (Destination) -GPCOJ(ATA)0348(1001YI1000EL00123462)FROM 15TH AVENUE TAXI RANK, LOAD, PROCEED INTO ROOSEVELT STREET, PROCEED INTO WATT STREET, PROCEED INTO PAN AFRICA TAXI RANK, PROCEED INTO OLD MAIN PRETORIA ROAD, PROCEED INTO LOUIS BOTHA AVENUE, TURN RIGHT INTO CORLETT DRIVE, TURN LEFT INTO OXFORD ROAD, TURN RIGHT INTO JILICOE DRIVE, TURN LEFT INTO JAN SMUTS AVENUE, TURN RIGHT INTO 7TH AVENUE, PROCEED PASS PARKHURST INTO TANA ROAD, TURN RIGHT INTO LINDEN ROAD, PROCEED INTO 3RD AVENUE, PROCEED AND PASS LINDEN, PROCEED INTO REPUBLIC ROAD, TURN LEFT INTO CRESTA SHOPPING CENTER PARKING AND RETURN

7.1.1.3. ALEXANDRA MAIN TAXI RANK @ 15TH AVENUE (Origin), CRAIGHALL PARK TEMPORARY ALLOCATED TAXI RANK (Destination) - GPCOJATA0316(1001KI1001KZ00051482)FROM ALEXANDRA MAIN TAXI RANK AT 15TH AVENUE, TURN RIGHT ROOSEVELT, RIGHT INTO WATT STREET,INTO PAN AFRICA TAXI RANK, LEFT INT 3RD STREET TURN RIGHT INTO WATT STREET, LEFT INTO PRETORIA MAIN ROAD, PROCEED TO LOUIS BOTHA AVENUE, TURN RIGHT INTO CORLETT DRIVE, TURN LEFT INTO OXFORD, TURN RIGHT INTO JELLICOE, TURN RIGHT INTO JAN SMUTS AVENUE, TURN LEFT INTO CORNRAD DRIVE, TURN LEFT INTO BARKSTON, TURN BACK AT THE PINEGORIE POST OFFICE INTO CORNARD DRIVE, TURN LEFT INTO JAN SMUTS AVENUE, TURN LEFT INTO RANDBURG TAXI MALL.

RETURN JOURNEY: RIGHT INTO JAN SMUTS, LEFT INTO BOMBAS STREET, LEFT INTO OXFORD ROAD, RIGHT INTO CORLETT DRIVE, LEFT INTO LOUIS BOTHA AVENUE, INTO MAIN PRETORIA ROAD, LEFT INTO WATT STREET VIA PAN AFRICA TAXI RANK, LEFT INTO 2ND STREET INTO SELBOURNE, LEFT INTO 12TH AVENUE, RIGHT INTO SELBOURNE NORTH, RIGHT INTO 15TH AVENUE, LEFT INTO SELBOURNE RIGHT INTO 18TH AVENUE, LEFT INTO ROOSEVELDT, VIA EASTBANK, VIA FAR EASTBANK, RIGHT INTO EASTBANK DRIVE, LEFT INTO SOUTH AFRICA, INTO TSUTSUMANI VILLAGE, TRAVEL BACK USING SAME ROUTE TO 15TH AVENUE TAXI RANK

- 7.1.1.4. ALEXANDRA MAIN TAXI RANK @ 15TH AVENUE (Origin), ALEXANDRA LOCAL OPERATIONS (Destination) -GPCOJATA0327(1001KI1001L900051483)FROM ALEXANDRA MAIN TAXI RANK AT 15TH AVENUE ALEXANDRA VIA THE FOLLOWING ROUTES TO PAN AFRICA: SELBOURNE STREET, INTO JOE NHLANHLA STREET, VASCO DA GAM, MALBORO, ROOSEVELT, EASTBANK, TSUTSUMANI VILLAGE AND LONDON ROAD, AND BACK INTO THE RANK AT 15TH AVENUE RANK, IN REVERSE.
- 7.1.1.5. ALEXANDRA MAIN TAXI RANK @ 15TH AVENUE (Origin), CRADOCK MAIN TAXI RANK IN ROSEBANK (Destination) - GPCOJATA0320(1001KI1001L200051480)FROM ALEXANDRA MAIN TAXI RANK AT 15TH AVENUE, TURN RIGHT INTO ROOSEVELDT, RIGHT INTO WATT STREET, INTO PAN AFRICA TAXI RANK, LEFT INTO 3RD STREET, RIGHT INTO WATT STREET, LEFT INTO MAIN PRETORIA STREET, PROCEED IN LOUIS BOTHA AVENUE, RIGHT INTO CORLETTE DRIVE, LEFT INTO OXFORD ROAD, RIGHT INTO JELLICO STREET, LEFT INTO JAN SMUTS AVENUE, LEFT INTO BOLTON DRIVE, LEFT INTO OXFORD ROAD, TURN LEFT INTO BIERMAN ROAD, RIGHT INTO CRADOCK TAXI RANK IN ROSEBANK AND RETURN SAME ROUTE IN REVERSE.
- 7.1.1.6. ALEXANDRA MAIN TAXI RANK @ 15TH AVENUE (Origin), RANDBURG MAIN TAXI RANK @ HOMESTEAD AND HENDRICK VERWOERD DRIVE (Destination) - GPCOJATA0330(1001KI1001LA00051474)FROM 15TH AVENUE TAXI RANK, TURN RIGHT INTO ROOSEVELT, TURN RIGHT WATT STREET, INTO PAN AFRICA TAXI RANK, LEFT INTO 3RD STREET, RIGHT INTO WATT, LEFT INTO MAIN PRETORIA ROAD, TURN RIGHT ARKWRIGHT ROAD, PROCEED INTO KATHRINE STREET, PROCEED TO GRAYSTON DRIVE, TURN RIGHT INTO SANDTON DRIVE, TURN RIGHT INTO WILLIAM NICO, TURN LEFT REPUBLIC ROAD, TURN RIGHT JAN SMUTS AVENUE, LEFT INTO RANDBURG MALL TAXI RANK(OFF-LOAD & PICK- UP), LEFT INTO JAN SMUTS AVENUE, RIGHT INTO HENDRICK VERWOERD DRIVE, LEFT INTO HOMESTEAD TAXI RANK

RETURN: TURN LEFT INTO HENDRIK VERWORED DRIVE, RIGHT INTO PETER PLACE, LEFT INTO THE SHOPPING CENTER, RETURN TO HENDRIK VERWOERD DRIVE, LEFT INTO JAN SMUTS, RIGHT INTO RANBURG MALL TAXI RANK, PICK-UP, TRAVEL BACK WITH THE SAME ROUTE AS ABOVE.

7.1.1.7. ALEXANDRA MAIN TAXI RANK @ 15TH AVENUE (Origin), MIDRAND MAIN TAXI RANK @ HALFWAY HOUSE (Destination) - GPCOJATA0337(1001KI1001KN00051475)FROM ALEXANDRA MAIN TAXI RANK @ 15TH AVENUE, RIGHT INTO ROOSEVELDT STREET, RIGHT INTO WATT STREET, INTO PAN AFRICA TAXI RANK, LEFT INTO 3RD STREET, RIGHT INTO WATT STREET, RIGHT INTO PRETORIA MAIN ROAD, VIA KELVIN, LEFT INTO ALLANDALE ROAD, RIGHT INTO PRETORIA MAIN ROAD, RIGHT INTO MAIN STREET AT MIDRAND MAIN TAXI RANK (OFF-LOAD), BACK TO MAIN STREET, RIGHT INTO OLD PRETORIA ROAD, RIGHT INTO GRAND CENTRAL (OFF-LOAD), BACK TO MAIN STREET, RIGHT INTO OLD PRETORIA ROAD, RIGHT INTO GRAND CENTRAL (OFF-LOAD, DASSENGERS), BACK TO PRETORIA MAIN ROAD, LEFT INTO COOPERATE PARK, BACK TO MAIN PRETORIA ROAD, INTO COOPERATE PARK NORTH, RETURN TO MAIN PRETORIA ROAD, RIGHT INTO OLIFANTS ROAD, LEFT INTO LEVER ROAD IN NOORDWYK, LEFT INTO VODA WORLD, LEFT INTO LE ROUX AVENUE, PROCEED TO CRESWALD STREET, PROCEED TO MIDWAY SHOPPING CENTRE, PROCEED VORNA VALLEY, BACK TO LEVER ROAD, INTO LE ROUX TO HALFWAY HOUSE MAIN TAXI RANK IN MIDRAND.

RETURN JOURNEY: AS DESCRIBED ABOVE IN REVERSE.

5) 1 x 14 (Seating)

Gazette Number:

3) 662A NDLOVU ROAD, ZONE 5, MEADOWLANDS, 1852 ALEXANDRA TAXI ASSOCIATION

2017)

GPGWR294(NEW APPL) (30 Jun

1) AOGPGP0111242 2) D.M NXUMALO 6606225315082

4) not available New OL

6)

7.1.) Proposed List of Routes

- 7.1.1.) Minibus taxi-type service
- 7.1.1.1. JOHANNESBURG PARK CENTRAL TAXI RANK/JACK MINCER (Origin), FOURWAYS SHOPPING CENTRE MAIN TAXI RANK (Destination) - GPCOJATA0338(1001KS1001LE00051466)FROM JOHANNESBURG PARK CENTRAL TAXI RANK/ JACK MINCER, TURN LEFT INTO TWIST STREET, TURN RIGHT INTO CLAREDON PLACE, PROCEED TO LOUIS BOTHA AVENUE, TURN LEFT INTO HOUGHTON DRIVE, PROCEED TO JOE SLOVO DRIVE, INTO N1 NORTH, PROCEED TO BEN SCHOEMAN INTO ROODEPOORT HIGHWAY, TURN LEFT R511 WILLIAM NICOL DRIVE, TURN SLOWNS SHOPPING CENTER, BACK INTO WILLIAM NICOL, LEFT INTO KING FISCHER STREET, INTO DOUGLASDALE SHOPPING CENTRE, BACK INTO WILLIAM NICOL, TURN RIGHT INTO MONTE CASINO BULARVARD, INTO TAXI RANK AT MONTE CASINO (OFF-LOADING & PICK UP PASSENGERS), TURN LEFT INTO WITTENKOPEN ROAD, RIGHT INTO PINELOPE STREET, INTO FOURWAYS CROSSING SHOPPING CENTRE, LEFT INTO WILLIAM NICOL, INTO GRAIGAVON STREET, INTO FOURWAY SHOPPING CENTRE, DASSENGERS), PROCEED TO ROOS STREET, TURN RIGHT INTO URANIUM STREET, RIGHT INTO LONEHILL BULAVARD INTO LONHILLE SHOPPING CENTRE, INTO TAXI LOADING BAY,

RETURN JOURNEY:

TURN RIGHT INTO LONEHILLE BOULEVARD, TURN LEFT INTO MAIN ROAD LEFT INTO ZINNIA ROAD INTO CASTLE KAYALAMI. BACK INTO MAIN ROAD. TURN RIGHT INTO WITKOPPEN ROAD, RIGHT INTO WILLIAM NICOL, AND LEFT INTO GRAIGAVON INTO FOURWAYS TAXI RANK. BACK TO JOHANNESBURG USING THE SAME ROUTE.

7.1.1.2. ALEXANDRA MAIN TAXI RANK @ 15TH AVENUE (Origin), RANDBURG MAIN TAXI RANK @ HOMESTEAD AND HENDRICK VERWOERD DRIVE (Destination) - GPCOJATA0330(1001KI1001LA00051474)FROM 15TH AVENUE TAXI RANK, TURN RIGHT INTO ROOSEVELT, TURN RIGHT WATT STREET, INTO PAN AFRICA TAXI RANK, LEFT INTO 3RD STREET, RIGHT INTO WATT, LEFT INTO MAIN PRETORIA ROAD, TURN RIGHT ARKWRIGHT ROAD, PROCEED INTO KATHRINE STREET, PROCEED TO GRAYSTON DRIVE, TURN RIGHT INTO SANDTON DRIVE, TURN RIGHT INTO WILLIAM NICO, TURN LEFT REPUBLIC ROAD, TURN RIGHT JAN SMUTS AVENUE, LEFT INTO RANDBURG MALL TAXI RANK(OFF-LOAD & PICK- UP), LEFT INTO JAN SMUTS AVENUE, RIGHT INTO HENDRICK VERWOERD DRIVE, LEFT INTO HOMESTEAD TAXI RANK

RETURN: TURN LEFT INTO HENDRIK VERWORED DRIVE, RIGHT INTO PETER PLACE, LEFT INTO THE SHOPPING CENTER, RETURN TO HENDRIK VERWOERD DRIVE, LEFT INTO JAN SMUTS, RIGHT INTO RANBURG MALL TAXI RANK, PICK-UP, TRAVEL BACK WITH THE SAME ROUTE AS ABOVE.

- 7.1.1.3. ALEXANDRA MAIN TAXI RANK @ 15TH AVENUE (Origin), ALEXANDRA LOCAL OPERATIONS (Destination) -GPCOJATA0327(1001KI1001L900051483)FROM ALEXANDRA MAIN TAXI RANK AT 15TH AVENUE ALEXANDRA VIA THE FOLLOWING ROUTES TO PAN AFRICA: SELBOURNE STREET, INTO JOE NHLANHLA STREET, VASCO DA GAM, MALBORO, ROOSEVELT, EASTBANK, TSUTSUMANI VILLAGE AND LONDON ROAD, AND BACK INTO THE RANK AT 15TH AVENUE RANK, IN REVERSE.
- 7.1.1.4. ALEXANDRA MAIN TAXI RANK @ 15TH AVENUE (Origin), SANDTON MAIN TAXI RANK @ 5TH STREET (Destination) - GPCOJATA0331(1001KI1001KU00051436)FROM ALEXANDRA MAIN TAXI RANK @ 15TH AVENUE, TURN RIGHT INTO ROOSEVELDT, RIGHT INTO WATT STREET, INTO PAN AFRICA TAXI RANK, LEFT INTO 3RD STREET, TURN RIGHT INTO WATT STREET, LEFT INTO MAIN PRETORIA ROAD, TURN RIGHT ARKWRITE ROAD, PROCEED TO GRAYSTON DRIVE, TURN LEFT INTO KATHERINE STREET, TURN RIGHT INTO 5TH STREET TAXI RANK, LEFT INTO RIVONIA ROAD, TURN LEFT INTO WEST STREET, LEFT INTO GRAYSTON DRIVE, TURN RIGHT INTO 11TH AVENUE IN BENMORE, PROCEED INTO PARKMORE BUS TAXI TERMINALS, PROCEED TO PARKMORE GARDEN, TURN RIGHT INTO OLYMPIA AVENUE, PROCEED INTO CALORAIN DRIVE, TURN LEFT INTO BALLYCLARE DRIVE, RIGHT INTO RIVER CLUB SHOPPING CEBTRE, BACK INTO COLORANE DRIVE, LEFT INTO SUMMIT DRIVE, INTO BRYANSTON, TURN RIGHT INTO RIVERSIDE SHOPPING CENTRE, BACK INTO BRYNSTON DRIVE, INTO BRYNSTON SHOPPING CENTRE, BACK INTO BRYSTON DRIVE, INTO SUMMIT DIVE, INTO MORNING SIDE SHOPPING CENTRE, LEFT INTO RIVONIA ROAD VI AMORNING SIDE MANOR, INO RIVONIA BOULEVARD, BACK TO RIVONIA ROAD, LEFT INTO 12TH AVENUE, INTO PAULSHOF, BACK INTO WITKOPEN

ROAD, TURN LEFT IN WILLIAM NICOL INOT MONTECASINO BOULEVARD, BACK IN WILLIAM NICOL DRIVE, VIA SLOWNS SHOPPING CENTER, BACK INTO WILLIAM NICOL, LEFT INTO KING FISHER STREET, PROCEED INTO DOUGLAS SHOPPING CENTRE, BACK INTO WILLIAM NICOL, LEFT INTO FOURWAY SHOPPING CENTRE, BACK INTO WILLIAM NICOL VIA FOURWAYS GARDEN VIA LONEHILL SHOPPING CENTRE, BACK INTO MAIN ROAD, LEFT INTO WITKOPEN, LEFT INTO SUNNINGHILL BUSINESS PARK, TURN BACK WITH NANYUKA STREET INTO BOWLING STREET INTO GALOR MANOR, INTO GALOR MANOR SHOPPING CENTRE, LEFT INTO KELVIN DRIVE, INTO WOODMEAD SHOPPING CENTRE, LEFT INTO MAIN PRETORIA ROAD, INTO GINTE, INTO KELVIN SHOPPING CENTRE, BACK INTO MAIN PRETORIA, INTO BARKLEY SHOPPING CENTRE, INTO KELVIN SHOPPING CENTRE, BACK INTO MAIN PRETORIA, INTO WOODLANDS DRIVE, LEFT INTO BOWLING STREET, INTO KELVIN SHOPPING CENTRE, BACK INTO CATHRINE STREET, RIGHT INTO 5TH STREET TAXI RANK

RETURN WITH THE SAME ROUTE AS ABOVE IN REVERSE

- 7.1.1.5. JOHANNESBURG PARK CENTRAL TAXI RANK/JACK MINCER (Origin), RANDBURG MAIN TAXI RANK @ HOMESTEAD ROAD (Destination) - GPCOJATA0325(1001KS1001L700051457)FROM JOHANNESBURG PARK CENTRAL TAXI RANK, LEFT INTO TWIST STREET PROCEED INTO EMPIRE ROAD, RIGHT INTO JAN SMUTS AVENUE, LEFT INTO RANDBURG TAXI RANK (OFF-LOAD), BACK INTO JAN SMUTS, RIGHT INTO HENDRICK VERWOERD DRIVE, LEFT INTO HOMESTEAD TAXI RANK (OFF-LOAD), BACK INTO HENDRICK VERWOERD INTO MAIN ROAD, TURN LEFT INTO WILLIAM NICOL, INTO SLOWNS SHOPPING CENTRE, BACK INTO WILLIAM NICOL, RIGHT INTO PETER PLACE, INTO HOMESTEAD TAXI RANK. RETURN WITH THE SAME ROUTE AS ABOVE
- 7.1.1.6. JOHANNESBURG PARK CENTRAL TAXI RANK/JACK MINCER (Origin), SANDTON MAIN TAXI RANK @ 5TH STREET (Destination) - GPCOJATA0329(1001KS1001KU00051458)FROM JOHANNESBURG PARK CENTRAL TAXI RANK, LEFT INTO TWIST STREET, RIGHT CLARENDON PLACE, PROCEED TO LOUIS BOTHA, LEFT HOUGHTON DRIVE, PROCEED TO JOE SLOVO DRIVE TURN INTO RIGHT 2ND STREET, LEFT INTO WEST STREET, PROCEED INTO CENTRAL STREET, RIGHT INTO KRUGER STREET, LEFT INTO ATHOL OAKLANDS, VIA BERNAM, LEFT INTO CORLETT DRIVE, RIGHT INTO RUDD, VIA ILLOVO, INTO RIVONIA ROAD, LEFT INTO WITKOPPEN, INTO CAMBRIDGE ROAD IN PETERVALE. BACK TO SANDTON MAIN TAXI RANK AT 5TH STREET AND BACK IN THE SAME ROUTE IN REVERSE.
- 7.1.1.7. JOHANNESBURG PARK CENTRAL TAXI RANK/JACK MINCER (Origin), WATERFRONT/AVENTURA GOLF MAIN TAXI RANK (Destination) - GPCOJATA0318(1001KS1001L100051460)FROM JOHANNESBURG PARK CENTRAL TAXI RANK, LEFT INTO TWIST, PROCEED TO CLAREDON PLACE, PROCEED TO EMPIRE ROAD, RIGHT INTO JAN SMUTS, LEFT INTO REPUBLIC ROAD, LEFT INTO WATER FRONT SHOPPING CENTRE (AVENTURA GOLF MAIN TAXI RANK).

RETURN: THE SAME ROUTE IN REVERSE UP TO EMPIRE ROAD, RIGHT INTO CLAREDON PLACE, RIGHT INTO CLAIM STREET, RIGHT INTO PLEIN STREETINTO JACK MINCER TAXI RANK

7.1.1.8. JOHANNESBURG PARK CENTRAL TAXI RANK/JACK MINCER (Origin), BRYANSTON TEMPORARY ALLOCATED TAXI RANK (Destination) - GPCOJATA0317(1001KS1001L000051461)FROM JOHANNESBURG PARK CENTRAL TAXI RANK, TURN LEFT INTO TWIST STREET, INTO EMPIRE ROAD, RIGHT INTO JAN SMUTS AVENUE, RIGHT INTO WILLIAM NICOL HIGHWAY, INTO BRYANSTON SHOPPING CENTRE TEMPORARY ALLOCATED TAXI RANK AT CORNER HOBART ROAD AND WILLIAM NICOL HIGHWAY.

RETURN: INTO WILLIAM NICOL, VIA SILOWNS BACK INT WILLIAM NICOL, INTO JAN SMUTS, LEFT INTO EMPIRE, RIGHT INTO CLAIM STREET, AND RIGHT INTO PLEIN STREET INTO PARK CENTRAL.

7.1.1.9. JOHANNESBURG PARK CENTRAL TAXI RANK/JACK MINCER (Origin), SANDTON MAIN TAXI RANK @ 5TH STREET (Destination) - GPCOJATA0328(1001KS1001KU00051467)FROM JOHANNESBURG PARK CENTRAL TAXI RANK/ JACK MINCER, TURN LEFT INTO TWIST, TURN RIGHT INTO CLARENDEN PLACE, PROCEED TO LOUIS BOTHA AVENUE, LEFT INTO HOUGHTON DRIVE INTO JOE SLOVO DRIVE, TURN RIGHT INTO NEWTON ROAD, TURN LEFT WEST STREET, PROCEED STRAIGHT INTO CENTRAL STREET. TURN RIGHT INTO PRETORIA STREET VIA OAKLANDS, LEFT INTO KRUGER STREET, TURN LEFT INTO ATHOL OAKLANDS ROADS VIA BERNAM, TURN LEFT INTO CENTRAL AVENUE, TURN RIGHT INTO RIVONIA ROAD. LEFT INTO SANDTON TAXI RANK, BACK INTO RIVONIA ROAD, TURN LEFT INTO GRAYSTON DRIVE, TURN RIGHT INTO 11TH STREET IN BENMORE. VIA PARKMORE BUS AND TAXI TERMINAL , PROCEED TO PARKMORE GARDERNS, TURN RIGHT INTO OLYMPIA AVENUE, PROCEED INTO COLERAINE DRIVE TURN LEFT INTO SUMMIT DRIVE, RIGHT INTO RIVER CLUB SHOPPING CETRE, LFET INTO COLERAINE DRIVE, TURN LEFT INTO SUMMIT DRIVE INTO RIVERSIDE SHOPING CENTRE, BACK INTO BRYNSTON DRIVE, BACK INTO SUMMIT DRIVE VIA MORNING SHOPPING CENTRE, PROCEED TO MORNING SIDE MANOR, BACK INTO RIVONIA ROAD, RIGHT INTO RIVONIA BOULERVARD,LEFT INTO 12TH STREET, PETER VALE BACK INTO RIVONIA ROAD, LEFT INTO WITKOPEN,R564,

LEFT INTO CAMBRIDGE BUSINESS PARK, INTO CAMBRIDGE ROAD INTO PETER VALE, TURN RIGHT INTO PAULSHOF PROCEED TO UMHLANGA AVENUE, LEFT INTO WITKOPEN ROAD(R564), LEFT INTO RIVONIA ROAD, PROCEED TO LEEUKOP GOLF COURSE.RETURN TO LEEUKOP ROAD INTO THE SHOPPING CENTER, INTO RIVONIA ROAD,LEFT INTO WITKOPEN, LEFT INTO NANYUKI ROAD INT SUNNINGHILL BUSINNES PARK, BACK INTO NANYUKI ROAD INTO BOLLING AVENUE, INTO GALOR MANOR, RIGHT INTO GALOR MANOR SHOPPING CENTER, BACK INTO BOLLING ROAD, STRAIGHT INTO KRAMER VILLE CBD AREA, PROCEED TO CATHRINE STREET, INTO 5TH STREET TAXI RANK IN SANDTON.

7.1.1.1 RANDBURG MALL TAXI RANK @ JAN SMUTS & HENDRICK VERWOERD DRIVE (Origin), JOHANNESBURG PARK CENTRAL TAXI RANK/JACK MINCER (Destination) - GPCOJATA0340(1001L81001KS00051471)FROM RANDBURG MALL TAXI RANK AT JAN SMUTS AND HENDRICK VERWOERD AVENUES, TURN RIGHT INTO JAN SMUTS AVENUE, LEFT INTO WELLS AVENUE, PROCEED INTO MAIN AVENUE, RIGHT INTO 4TH AVENUE, PROCEED INTO 7TH AVENUE, LEFT INTO NEW TOWN AVENUE, VIA KILLARNEY, RIGHT INTO JOE SLOVO DRIVE, PROCEED INTO HOUGHTON DRIVE, RIGHT INTO LOUIS BOTHA AVENUE, TURN LEFT INTO CLAIM STREET, TURN RIGHT INTO PLEIN STREET INTO JACK MINCER/PARK CENTRAL TAXI RANK.

RETURN JOURNEY: LEFT INTO TWIST STREET, RIGHT INTO CLAREDON PLACE, THEN FOLLOW THE ROUTE AS ABOVE.

1) AOGPGP0111242 2) D.M NXUMALO 6606225315082 2	1852 ALEXANDRA TAXI ASSOCIATION
4) not available New OL	5) 1 x 14 (Seating)
6)	Gazette Number: GPGWR294(NEW APPL) (30 Jun 2017)

7.1.) Proposed List of Routes

7.1.1.) Minibus taxi-type service

- 7.1.1.1. ALEXANDRA MAIN TAXI RANK @ 15TH AVENUE (Origin), ALEXANDRA LOCAL OPERATIONS (Destination) -GPCOJATA0327(1001KI1001L900051483)FROM ALEXANDRA MAIN TAXI RANK AT 15TH AVENUE ALEXANDRA VIA THE FOLLOWING ROUTES TO PAN AFRICA: SELBOURNE STREET, INTO JOE NHLANHLA STREET, VASCO DA GAM, MALBORO, ROOSEVELT, EASTBANK, TSUTSUMANI VILLAGE AND LONDON ROAD, AND BACK INTO THE RANK AT 15TH AVENUE RANK, IN REVERSE.
- 7.1.1.2. ALEXANDRA MAIN TAXI RANK @ 15TH AVENUE (Origin), SANDTON MAIN TAXI RANK @ 5TH STREET (Destination) - GPCOJATA0331(1001KI1001KU00051436)FROM ALEXANDRA MAIN TAXI RANK @ 15TH AVENUE, TURN RIGHT INTO ROOSEVELDT, RIGHT INTO WATT STREET, INTO PAN AFRICA TAXI RANK, LEFT INTO 3RD STREET, TURN RIGHT INTO WATT STREET, LEFT INTO MAIN PRETORIA ROAD, TURN RIGHT ARKWRITE ROAD, PROCEED TO GRAYSTON DRIVE, TURN LEFT INTO KATHERINE STREET, TURN RIGHT INTO 5TH STREET TAXI RANK, LEFT INTO RIVONIA ROAD, TURN LEFT INTO WEST STREET, LEFT INTO GRAYSTON DRIVE, TURN RIGHT INTO 11TH AVENUE IN BENMORE, PROCEED INTO PARKMORE BUS TAXI TERMINALS, PROCEED TO PARKMORE GARDEN, TURN RIGHT INTO OLYMPIA AVENUE, PROCEED INTO CALORAIN DRIVE, TURN LEFT INTO BALLYCLARE DRIVE, RIGHT INTO RIVER CLUB SHOPPING CEBTRE, BACK INTO COLORANE DRIVE, LEFT INTO SUMMIT DRIVE, INTO BRYANSTON, TURN RIGHT INTO RIVERSIDE SHOPPING CENTRE, BACK INTO BRYNSTON DRIVE, INTO BRYNSTON SHOPPING CENTRE, BACK INTO BRYSTON DRIVE, INTO SUMMIT DIVE INTO MORNING SIDE SHOPPING CENTRE, LEFT INTO RIVONIA ROAD VI AMORNING SIDE MANOR, INO RIVONIA BOULEVARD, BACK TO RIVONIA ROAD, LEFT INTO 12TH AVENUE, INTO PETERVALE SHOPPING CETRE, BACK INTO RIVONIA ROAD, LEFT INTO WITKOPEN ROAD, TURN RIGHT INTO PAULSHOF, BACK INTO WITKOPEN ROAD, TURN LEFT IN WILLIAM NICOL INOT MONTECASINO BOULEVARD, BACK IN WILLIAM NICOL DRIVE, VIA SLOWNS SHOPPING CENTER, BACK INTO WILLIAM NICOL, LEFT INTO KING FISHER STREET, PROCEED INTO DOUGLAS SHOPPING CENTRE, BACK INTO WILLIAM NICOL, LEFT INTO FOURWAY SHOPPING CENTRE, BACK INTO WILLIAM NICOL VIA FOURWAYS GARDEN VIA LONEHILL SHOPPING CENTRE, BACK INTO MAIN ROAD, LEFT INTO WITKOPEN, LEFT INTO SUNNINGHILL BUSINESS PARK, TURN BACK WITH NANYUKA STREET INTO BOWLING STREET INTO GALOR MANOR, INTO GALOR MANOR SHOPPING CENTRE, LEFT INTO KELVIN DRIVE. INTO WOODMEAD SHOPPING CENTRE, LEFT INTO MAIN PRETORIA ROAD, INTO GIBSON DRIVE, INTO BARKLEY SHOPPING CENTRE, INTO KELVIN SHOPPING CENTRE, BACK INTO MAIN PRETORIA, INTO WOODLANDS DRIVE, LEFT INTO BOWLING STREET, INTO KRAMERVILLE CBD AREA, INTO CATHRINE STREET, **RIGHT INTO 5TH STREET TAXI RANK**

RETURN WITH THE SAME ROUTE AS ABOVE IN REVERSE

7.1.1.3. JOHANNESBURG PARK CENTRAL TAXI RANK/JACK MINCER (Origin), RANDBURG MAIN TAXI RANK @ HOMESTEAD ROAD (Destination) - GPCOJATA0325(1001KS1001L700051457)FROM JOHANNESBURG PARK CENTRAL TAXI RANK, LEFT INTO TWIST STREET PROCEED INTO EMPIRE ROAD, RIGHT INTO JAN SMUTS

AVENUE, LEFT INTO RANDBURG TAXI RANK (OFF-LOAD), BACK INTO JAN SMUTS, RIGHT INTO HENDRICK VERWOERD DRIVE, LEFT INTO HOMESTEAD TAXI RANK (OFF-LOAD), BACK INTO HENDRICK VERWOERD INTO MAIN ROAD, TURN LEFT INTO WILLIAM NICOL, INTO SLOWNS SHOPPING CENTRE, BACK INTO WILLIAM NICOL, RIGHT INTO PETER PLACE, INTO HOMESTEAD TAXI RANK. RETURN WITH THE SAME ROUTE AS ABOVE

- 7.1.1.4. JOHANNESBURG PARK CENTRAL TAXI RANK/JACK MINCER (Origin), SANDTON MAIN TAXI RANK @ 5TH STREET (Destination) - GPCOJATA0329(1001KS1001KU00051458)FROM JOHANNESBURG PARK CENTRAL TAXI RANK, LEFT INTO TWIST STREET, RIGHT CLARENDON PLACE, PROCEED TO LOUIS BOTHA, LEFT HOUGHTON DRIVE, PROCEED TO JOE SLOVO DRIVE TURN INTO RIGHT 2ND STREET, LEFT INTO WEST STREET, PROCEED INTO CENTRAL STREET, RIGHT INTO KRUGER STREET, LEFT INTO ATHOL OAKLANDS, VIA BERNAM, LEFT INTO CORLETT DRIVE, RIGHT INTO RUDD, VIA ILLOVO, INTO RIVONIA ROAD, LEFT INTO WITKOPPEN, INTO CAMBRIDGE ROAD IN PETERVALE. BACK TO SANDTON MAIN TAXI RANK AT 5TH STREET AND BACK IN THE SAME ROUTE IN REVERSE.
- 7.1.1.5. JOHANNESBURG PARK CENTRAL TAXI RANK/JACK MINCER (Origin), WATERFRONT/AVENTURA GOLF MAIN TAXI RANK (Destination) - GPCOJATA0318(1001KS1001L100051460)FROM JOHANNESBURG PARK CENTRAL TAXI RANK, LEFT INTO TWIST, PROCEED TO CLAREDON PLACE, PROCEED TO EMPIRE ROAD, RIGHT INTO JAN SMUTS, LEFT INTO REPUBLIC ROAD, LEFT INTO WATER FRONT SHOPPING CENTRE (AVENTURA GOLF MAIN TAXI RANK).

RETURN: THE SAME ROUTE IN REVERSE UP TO EMPIRE ROAD, RIGHT INTO CLAREDON PLACE, RIGHT INTO CLAIM STREET, RIGHT INTO PLEIN STREETINTO JACK MINCER TAXI RANK

7.1.1.6. JOHANNESBURG PARK CENTRAL TAXI RANK/JACK MINCER (Origin), BRYANSTON TEMPORARY ALLOCATED TAXI RANK (Destination) - GPCOJATA0317(1001KS1001L000051461)FROM JOHANNESBURG PARK CENTRAL TAXI RANK, TURN LEFT INTO TWIST STREET, INTO EMPIRE ROAD, RIGHT INTO JAN SMUTS AVENUE, RIGHT INTO WILLIAM NICOL HIGHWAY, INTO BRYANSTON SHOPPING CENTRE TEMPORARY ALLOCATED TAXI RANK AT CORNER HOBART ROAD AND WILLIAM NICOL HIGHWAY.

RETURN: INTO WILLIAM NICOL, VIA SILOWNS BACK INT WILLIAM NICOL, INTO JAN SMUTS, LEFT INTO EMPIRE, RIGHT INTO CLAIM STREET, AND RIGHT INTO PLEIN STREET INTO PARK CENTRAL.

7.1.1.7. JOHANNESBURG PARK CENTRAL TAXI RANK/JACK MINCER (Origin), FOURWAYS SHOPPING CENTRE MAIN TAXI RANK (Destination) - GPCOJATA0338(1001KS1001LE00051466)FROM JOHANNESBURG PARK CENTRAL TAXI RANK/ JACK MINCER, TURN LEFT INTO TWIST STREET, TURN RIGHT INTO CLAREDON PLACE, PROCEED TO LOUIS BOTHA AVENUE, TURN LEFT INTO HOUGHTON DRIVE, PROCEED TO JOE SLOVO DRIVE, INTO N1 NORTH , PROCEED TO BEN SCHOEMAN INTO ROODEPOORT HIGHWAY, TURN LEFT R511 WILLIAM NICOL DRIVE, TURN SLOWNS SHOPPING CENTER, BACK INTO WILLIAM NICOL, LEFT INTO KING FISCHER STREET, INTO DOUGLASDALE SHOPPING CENTRE, BACK INTO WILLIAM NICOL, TURN RIGHT INTO MONTE CASINO BULARVARD, INTO TAXI RANK AT MONTE CASINO (OFF-LOADING & PICK UP PASSENGERS), TURN LEFT INTO WITTENKOPEN ROAD, RIGHT INTO PINELOPE STREET, INTO FOURWAYS CROSSING SHOPPING CENTRE, LEFT INTO WILLIAM NICOL, INTO GRAIGAVON STREET, INTO FOURWAY SHOPPING CENTRE, DASSENGERS), PROCEED TO ROOS STREET, TURN RIGHT INTO URANIUM STREET, RIGHT INTO LONEHILL BULAVARD INTO LONHILLE SHOPPING CENTRE, INTO TAXI LOADING BAY,

RETURN JOURNEY:

TURN RIGHT INTO LONEHILLE BOULEVARD, TURN LEFT INTO MAIN ROAD LEFT INTO ZINNIA ROAD INTO CASTLE KAYALAMI. BACK INTO MAIN ROAD. TURN RIGHT INTO WITKOPPEN ROAD, RIGHT INTO WILLIAM NICOL, AND LEFT INTO GRAIGAVON INTO FOURWAYS TAXI RANK. BACK TO JOHANNESBURG USING THE SAME ROUTE.

7.1.1.8. RANDBURG MALL TAXI RANK @ JAN SMUTS & HENDRICK VERWOERD DRIVE (Origin), JOHANNESBURG PARK CENTRAL TAXI RANK/JACK MINCER (Destination) - GPCOJATA0340(1001L81001KS00051471)FROM RANDBURG MALL TAXI RANK AT JAN SMUTS AND HENDRICK VERWOERD AVENUES, TURN RIGHT INTO JAN SMUTS AVENUE, LEFT INTO WELLS AVENUE, PROCEED INTO MAIN AVENUE, RIGHT INTO 4TH AVENUE, PROCEED INTO 7TH AVENUE, LEFT INTO NEW TOWN AVENUE, VIA KILLARNEY, RIGHT INTO JOE SLOVO DRIVE, PROCEED INTO HOUGHTON DRIVE, RIGHT INTO LOUIS BOTHA AVENUE, TURN LEFT INTO CLAIM STREET, TURN RIGHT INTO PLEIN STREET INTO JACK MINCER/PARK CENTRAL TAXI RANK.

RETURN JOURNEY: LEFT INTO TWIST STREET, RIGHT INTO CLAREDON PLACE, THEN FOLLOW THE ROUTE AS ABOVE.

7.1.1.9. ALEXANDRA MAIN TAXI RANK @ 15TH AVENUE (Origin), RANDBURG MAIN TAXI RANK @ HOMESTEAD AND HENDRICK VERWOERD DRIVE (Destination) - GPCOJATA0330(1001KI1001LA00051474)FROM 15TH AVENUE TAXI RANK, TURN RIGHT INTO ROOSEVELT, TURN RIGHT WATT STREET, INTO PAN AFRICA TAXI RANK, LEFT INTO 3RD STREET, RIGHT INTO WATT, LEFT INTO MAIN PRETORIA ROAD, TURN RIGHT ARKWRIGHT ROAD, PROCEED INTO KATHRINE STREET, PROCEED TO GRAYSTON DRIVE, TURN RIGHT INTO SANDTON DRIVE, TURN RIGHT INTO WILLIAM NICO, TURN LEFT REPUBLIC ROAD, TURN RIGHT JAN SMUTS AVENUE, LEFT INTO RANDBURG MALL TAXI RANK(OFF-LOAD & PICK- UP), LEFT INTO JAN SMUTS AVENUE, RIGHT INTO HENDRICK VERWOERD DRIVE, LEFT INTO HOMESTEAD TAXI RANK

RETURN: TURN LEFT INTO HENDRIK VERWORED DRIVE, RIGHT INTO PETER PLACE, LEFT INTO THE SHOPPING CENTER, RETURN TO HENDRIK VERWOERD DRIVE, LEFT INTO JAN SMUTS, RIGHT INTO RANBURG MALL TAXI RANK, PICK-UP, TRAVEL BACK WITH THE SAME ROUTE AS ABOVE.

1) AOGPGP011354 2	1 2) SSS NGCOBO 7106066195080	, , ,	IALBORO STREET, JOHANNESBURG, DRA TAXI ASSOCIATION
 4) not available 6) 	New OL	5) 1 x 15 (Seating) Gazette Number:) GPGWR294(NEW APPL) (30 Jun 2017)

7.1.) Proposed List of Routes

7.1.1.) Minibus taxi-type service

7.1.1.1. ALEXANDRA MAIN TAXI RANK @ 15TH AVENUE (Origin), SANDTON MAIN TAXI RANK @ 5TH STREET (Destination) - GPCOJATA0331(1001KI1001KU00051436)FROM ALEXANDRA MAIN TAXI RANK @ 15TH AVENUE, TURN RIGHT INTO ROOSEVELDT, RIGHT INTO WATT STREET, INTO PAN AFRICA TAXI RANK, LEFT INTO 3RD STREET, TURN RIGHT INTO WATT STREET, LEFT INTO MAIN PRETORIA ROAD, TURN RIGHT ARKWRITE ROAD, PROCEED TO GRAYSTON DRIVE, TURN LEFT INTO KATHERINE STREET, TURN RIGHT INTO 5TH STREET TAXI RANK, LEFT INTO RIVONIA ROAD, TURN LEFT INTO WEST STREET, LEFT INTO GRAYSTON DRIVE, TURN RIGHT INTO 11TH AVENUE IN BENMORE, PROCEED INTO PARKMORE BUS TAXI TERMINALS, PROCEED TO PARKMORE GARDEN, TURN RIGHT INTO OLYMPIA AVENUE, PROCEED INTO CALORAIN DRIVE, TURN LEFT INTO BALLYCLARE DRIVE, RIGHT INTO RIVER CLUB SHOPPING CEBTRE, BACK INTO COLORANE DRIVE, LEFT INTO SUMMIT DRIVE, INTO BRYANSTON, TURN RIGHT INTO RIVERSIDE SHOPPING CENTRE, BACK INTO BRYNSTON DRIVE, INTO BRYNSTON SHOPPING CENTRE, BACK INTO BRYSTON DRIVE, INTO SUMMIT DIVE. INTO MORNING SIDE SHOPPING CENTRE, LEFT INTO RIVONIA ROAD VI AMORNING SIDE MANOR, INO RIVONIA BOULEVARD, BACK TO RIVONIA ROAD, LEFT INTO 12TH AVENUE, INTO PETERVALE SHOPPING CETRE, BACK INTO RIVONIA ROAD, LEFT INTO WITKOPEN ROAD, TURN RIGHT INTO PAULSHOF, BACK INTO WITKOPEN ROAD, TURN LEFT IN WILLIAM NICOL INOT MONTECASINO BOULEVARD, BACK IN WILLIAM NICOL DRIVE, VIA SLOWNS SHOPPING CENTER, BACK INTO WILLIAM NICOL, LEFT INTO KING FISHER STREET, PROCEED INTO DOUGLAS SHOPPING CENTRE, BACK INTO WILLIAM NICOL, LEFT INTO FOURWAY SHOPPING CENTRE, BACK INTO WILLIAM NICOL VIA FOURWAYS GARDEN VIA LONEHILL SHOPPING CENTRE, BACK INTO MAIN ROAD, LEFT INTO WITKOPEN, LEFT INTO SUNNINGHILL BUSINESS PARK, TURN BACK WITH NANYUKA STREET INTO BOWLING STREET INTO GALOR MANOR, INTO GALOR MANOR SHOPPING CENTRE, LEFT INTO KELVIN DRIVE, INTO WOODMEAD SHOPPING CENTRE, LEFT INTO MAIN PRETORIA ROAD, INTO GIBSON DRIVE, INTO BARKLEY SHOPPING CENTRE, INTO KELVIN SHOPPING CENTRE, BACK INTO MAIN PRETORIA, INTO WOODLANDS DRIVE, LEFT INTO BOWLING STREET, INTO KRAMERVILLE CBD AREA, INTO CATHRINE STREET, **RIGHT INTO 5TH STREET TAXI RANK**

RETURN WITH THE SAME ROUTE AS ABOVE IN REVERSE

7.1.1.2. ALEXANDRA MAIN TAXI RANK @ 15TH AVENUE (Origin), RANDBURG MAIN TAXI RANK @ HOMESTEAD AND HENDRICK VERWOERD DRIVE (Destination) - GPCOJATA0330(1001KI1001LA00051474)FROM 15TH AVENUE TAXI RANK, TURN RIGHT INTO ROOSEVELT, TURN RIGHT WATT STREET, INTO PAN AFRICA TAXI RANK, LEFT INTO 3RD STREET, RIGHT INTO WATT, LEFT INTO MAIN PRETORIA ROAD, TURN RIGHT ARKWRIGHT ROAD, PROCEED INTO KATHRINE STREET, PROCEED TO GRAYSTON DRIVE, TURN RIGHT INTO SANDTON DRIVE, TURN RIGHT INTO WILLIAM NICO, TURN LEFT REPUBLIC ROAD, TURN RIGHT JAN SMUTS AVENUE, LEFT INTO RANDBURG MALL TAXI RANK(OFF-LOAD & PICK- UP), LEFT INTO JAN SMUTS AVENUE, RIGHT INTO HENDRICK VERWOERD DRIVE, LEFT INTO HOMESTEAD TAXI RANK

RETURN: TURN LEFT INTO HENDRIK VERWORED DRIVE, RIGHT INTO PETER PLACE, LEFT INTO THE SHOPPING CENTER, RETURN TO HENDRIK VERWOERD DRIVE, LEFT INTO JAN SMUTS, RIGHT INTO RANBURG

MALL TAXI RANK, PICK-UP, TRAVEL BACK WITH THE SAME ROUTE AS ABOVE.

7.1.1.3. ALEXANDRA MAIN TAXI RANK @ 15TH AVENUE (Origin), JOHANNESBURG PARK CENTRAL TAXI RANK/JACK MINCER (Destination) - GPCOJATA0326(1001KI1001KS00051476)FROM ALEXANDRA MAIN TAXI RANK @ 15TH AVENUE, RIGHT INTO ROOSEVELDT, RIGHT INTO WATT STREET INTO PAN AFRICA TAXI RANK, LEFT INTO 3RD STREET, RIGHT INTO WATT STREET, LEFT INTO MAIN PRETORIA ROAD PROCEED INTO LOUIS BOTHA AVENUE VIA BALFOUR SHOPPING CENTRE VIA ORANGE GROVE VIA YEOVILLE PROCEED TO CLAREDON PLACE PROCEED TO KLEIN STREET, LEFT INTO BREE STREET, LEFT INTO TWIST STREET INTO JACK MINCER/PARK CENTRAL TAXI RANK.

RETURN JOURNEY: TURN LEFT INTO TWIST INTO CLAREDON PLACE THEN USE THE SAME ROUTE AS ABOVE.

ALTERNATIVE RETURN JOURNEY:

FROM JACK MINCER, LEFT INTO TWIST, TURN RIGHT INTO CLAREDON PLACE, PROCEED TO LOUIS BOTHA, TURN LEFT INTO HOUGHTON DRIVE, PROCEED TO JOE SLOVO DRIVE, RIGHT INTO N1 SOUTH INTO N1 NORTH, OFF-RAMP INTO GREYSTON DRIVE, TURN RIGHT INTO GREYSTON DRIVE, PROCEED TO RAUTENBACH STREET, LEFT INTO FOX STREET, RIGHT INTO THORA CRESENT, LEFT MAIN PRETORIA ROAD, RIGHT INTO 4TH STREET IN MALBORO, RIGHT INTO 1ST AVENUE, LEFT INTO VASCO DA GAMA, RIGHT INTO 16TH AVENUE, RIGHT INTO SELBOURNE STREET INTO 15 TH AVENUE MAIN TAXI RANK.

7.1.1.4. ALEXANDRA MAIN TAXI RANK @ 15TH AVENUE (Origin), NATALSPRUIT HOSPITAL TAXI RANK IN KATLEHONG (Destination) - GPCOJATA0323(1001KI1001L510051478)FROM ALEXANDRA MAIN TAXI RANK @ 15TH AVENUE, TURN RIGHT INTO ROOSEVELT, TURN RIGHT INTO WATT STREET, TURN LEFT INTO 2ND STREET, TURN INTO PAN AFRICA TAXI RANK, TURN LEFT INTO LONDON ROAD, TURN RIGHT INTO CANNING ROAD, INTO MAIN ROAD THEN PROCEED TO WORDSWORTH ROAD, TURN LEFT INTO MODDERFONTEIN ROAD, LEFT INTO N3, LEFT INTO R103, INTO REEF ROAD, INTO MASAKHANE STREET, INTO KGOTSO STREET, RIGHT INTO NATALSPRUIT TAXI RANK IN KATLEHONG.

RETURN JOURNEY: FROM KATLEHONG WITH THE SAME ROUTE UP TO PAN AFRICA TAXI RANK, LEFT INTO SECOND STREET, RIGHT INTO SELBOURNE STREET, LEFT INTO 12TH AVENUE, RIGHT INTO SELBOURNE NORTH, RIGHT INTO 15TH AVENUE, LEFT INTO SELBOURNE, RIGHT INTO 18TH AVENUE, LEFT INTO ROOSEVELDT VIA FAR EASTBANK, RIGHT INTO FAR EASTBANK DRIVE, LEFT INTO AFRICA STREET, INTO SOUTH AFIRICA CRESCENT INTO TSUTSUMANI VILLAGE AND RETURN TO 15TH AVENUE TAXI RANK.

7.1.1.5. ALEXANDRA MAIN TAXI RANK @ 15TH AVENUE (Origin), JOHANNESBURG TEMPORARY ALLOCATED TAXI RANK @ CNR ALBERT & DELVERS STREET (Destination) - GPCOJATA0324(1001KI1001L600051484)FROM ALEXANDRA MAIN TAXI RANK AT 15TH AVENUE, RIGHT INTO ROOSEVELDT STREET, RIGHT INTO WATT STREET INTO PAN AFRICA TAXI RANK, LEFT INTO 3RD STREET, RIGHT INTO WATT STREET, LEFT INTO MAIN PRETORIA ROAD, PROCEED TO LOUIS BOTHA AVENUE, PROCEED TO CLARENDON PLACE, PROCEED TO KLEIN STREET, PROCEED INTO VON WILLIEGH STREET, LEFT INTO JOHANNESBURG TEMPOARY ALLOCATED TAXI RANK @ CORNER OF ALBERT AND DELVERS STREET).

RETURN JOURNEY, WITH THE SAME ROUTE UP TO PAN AFRICA TAXI RANK, LEFT INTO 2ND STREET, PROCEED T0 SELBOURNE STREET, LEFT INTO 12TH AVENUE, RIGHT INTO SELBOURNE NORTH, RIGHT INTO 15TH AVENUE, LEFT INTO SELBOURNE, RIGHT INTO 18TH AVENUE, LEFT INTO ROOSEVELDT VIA EASTBANK, FAR EASTBANK, RIGHT INTO FAR EASTBANK DRIVE, LEFT INTO SOUTH AFRICA CRESCENT IN TSUTSUMANI VILLAGE, BACK USING SAME ROUTE TO 15TH AVENUE TAXI RANK.

7.1.1.6. ALEXANDRA MAIN TAXI RANK @ 15TH AVENUE (Origin), DOORNFONEIN BUS AND TAXI TERMINALS (RANK) (Destination) - GPCOJATA0314(1001KI1001KX00051488)FROM ALEXANDRA MAIN TAXI RANK AT 15TH AVENUE, TURN RIGHT INTO ROOSEVELDT, RIGHT INTO WATT STREET, PROCEED TO PAN AFRICA TAXI RANK TURN LEFT INTO 3RD STREET, TURN RIGHT INTO WATT STREET, TURN LEFT INTO MAIN PRETORIA ROAD PROCEED INTO LOUIS BOTHA AVENUE, TURN LEFT INTO JOE SLOVO DRIVE, LEFT INTO ST ANDREWS STREET, TURN RIGHT INTO BUS AND TAXI TERMINALS IN DOORFONTEIN.

RETURN JOURNEY: TURN RIGHT INTO CHARLES STREET, BACK INTO JOE SLOVO, RETURN JOUNEY AS DESCRIBED ABOVE IN REVERSE.

- 1) AOGPGP0110412 2) M NSELE 5903215521089
- 0 1) not ov
- 4) not available New OL
- 6)

3) 194 EMNDENI SOUTH, KWA-XUMA, SOWETO, 1868 ALEXANDRA TAXI ASSOCIATION

5) 1 x 13 (Seating)

Gazette Number: GPGWR294(NEW APPL) (30 Jun 2017)

- 7.1.) Proposed List of Routes
- 7.1.1.) Minibus taxi-type service
- 7.1.1.1. JOHANNESBURG PARK CENTRAL TAXI RANK/JACK MINCER (Origin), RANDBURG MAIN TAXI RANK @ HOMESTEAD ROAD (Destination) - GPCOJATA0325(1001KS1001L700051457)FROM JOHANNESBURG PARK CENTRAL TAXI RANK, LEFT INTO TWIST STREET PROCEED INTO EMPIRE ROAD, RIGHT INTO JAN SMUTS AVENUE, LEFT INTO RANDBURG TAXI RANK (OFF-LOAD), BACK INTO JAN SMUTS, RIGHT INTO HENDRICK VERWOERD DRIVE, LEFT INTO HOMESTEAD TAXI RANK (OFF-LOAD), BACK INTO HENDRICK VERWOERD INTO MAIN ROAD, TURN LEFT INTO WILLIAM NICOL, INTO SLOWNS SHOPPING CENTRE, BACK INTO WILLIAM NICOL, RIGHT INTO PETER PLACE, INTO HOMESTEAD TAXI RANK. RETURN WITH THE SAME ROUTE AS ABOVE
- 7.1.1.2. JOHANNESBURG PARK CENTRAL TAXI RANK/JACK MINCER (Origin), SANDTON MAIN TAXI RANK @ 5TH STREET (Destination) - GPCOJATA0329(1001KS1001KU00051458)FROM JOHANNESBURG PARK CENTRAL TAXI RANK, LEFT INTO TWIST STREET, RIGHT CLARENDON PLACE, PROCEED TO LOUIS BOTHA, LEFT HOUGHTON DRIVE, PROCEED TO JOE SLOVO DRIVE TURN INTO RIGHT 2ND STREET, LEFT INTO WEST STREET, PROCEED INTO CENTRAL STREET, RIGHT INTO KRUGER STREET, LEFT INTO ATHOL OAKLANDS, VIA BERNAM, LEFT INTO CORLETT DRIVE, RIGHT INTO RUDD, VIA ILLOVO, INTO RIVONIA ROAD, LEFT INTO WITKOPPEN, INTO CAMBRIDGE ROAD IN PETERVALE. BACK TO SANDTON MAIN TAXI RANK AT 5TH STREET AND BACK IN THE SAME ROUTE IN REVERSE.
- 7.1.1.3. JOHANNESBURG PARK CENTRAL TAXI RANK/JACK MINCER (Origin), CENTURION TAXI RANK (Destination) -GPCOJATA0310(1001KS1001KT10051459)FROM JOHANNESBURG PARK CENTRAL TAXI RANK, LEFT INTO TWIST STREET,TURN RIGHT CLARENDON PLACE, PROCEED INTO LOUIS BOTHA AVENUE, LEFT INTO HOUGHTON DRIVE, PROCEED TO JOE SLOVO DRIVE PROCEED INTO N1 NORTH, RIGHT INTO OLIFANTSFONTEIN OFF RAMP, LEFT INTO OLD PRETORIA ROAD, RIGHT BRAKFONTEIN ROAD, PROCEED INTO HIGHVELD CBD AREA, BACK INTO OLD PRETORIA ROAD, BACK INTO OLD JOHANESSBURG ROAD,RIGHT INTO ROOIHUIS KRAAL AVE INTO THE SHOPPING COMPLEX, BACK INTO OLD JOHANNESBURG ROAD R101, RIGHT INTO SAREL BAAND STREET, M25,PROCEED VICKI DRIVE (CICULAR), SAREL STREET (M25),RIGHT INTO OLD JOHANESSBURG ROAD, (R101), RIGHT INTO LENCHEN AVENUE, NORTH, SUID STREET, TO CENTURION EXISTING TAXI RANK AND RETURN VIA THE SAME ROUTE.
- 7.1.1.4. JOHANNESBURG PARK CENTRAL TAXI RANK/JACK MINCER (Origin), WATERFRONT/AVENTURA GOLF MAIN TAXI RANK (Destination) - GPCOJATA0318(1001KS1001L100051460)FROM JOHANNESBURG PARK CENTRAL TAXI RANK, LEFT INTO TWIST, PROCEED TO CLAREDON PLACE, PROCEED TO EMPIRE ROAD, RIGHT INTO JAN SMUTS, LEFT INTO REPUBLIC ROAD, LEFT INTO WATER FRONT SHOPPING CENTRE (AVENTURA GOLF MAIN TAXI RANK).

RETURN: THE SAME ROUTE IN REVERSE UP TO EMPIRE ROAD, RIGHT INTO CLAREDON PLACE, RIGHT INTO CLAIM STREET, RIGHT INTO PLEIN STREETINTO JACK MINCER TAXI RANK

7.1.1.5. JOHANNESBURG PARK CENTRAL TAXI RANK/JACK MINCER (Origin), BRYANSTON TEMPORARY ALLOCATED TAXI RANK (Destination) - GPCOJATA0317(1001KS1001L000051461)FROM JOHANNESBURG PARK CENTRAL TAXI RANK, TURN LEFT INTO TWIST STREET, INTO EMPIRE ROAD, RIGHT INTO JAN SMUTS AVENUE, RIGHT INTO WILLIAM NICOL HIGHWAY, INTO BRYANSTON SHOPPING CENTRE TEMPORARY ALLOCATED TAXI RANK AT CORNER HOBART ROAD AND WILLIAM NICOL HIGHWAY.

RETURN: INTO WILLIAM NICOL, VIA SILOWNS BACK INT WILLIAM NICOL, INTO JAN SMUTS, LEFT INTO EMPIRE, RIGHT INTO CLAIM STREET, AND RIGHT INTO PLEIN STREET INTO PARK CENTRAL.

7.1.1.6. JOHANNESBURG PARK CENTRAL TAXI RANK/JACK MINCER (Origin), NORWOOD BUS AND TAXI TERMINAL AT ATHOL AND HAMLIN STREET (Destination) - GPCOJATA0321(1001KS1001L300051464)FROM JOHANNESBURG PARK CENTRAL TAXI RANK/ JACK MINCER TAXI RANK, LEFT INTO TWIST STREET, INTO CLAREDON PLACE, LOUIS BOTHA, TURN LEFT INTO OSBORN DRIVE, TURN RIGHT INTO GRANT AVENUE, PROCEED INTO 6TH AVENUE, TURN RIGHT INTO NORWOOD SHOPPING CENTRE, BACK INTO 6TH AVENUE, TURN RIGHT INTO HAMLIN EXTENSION, TURN INTO BUS AND TAXI TERMINAL AT ATHOL ROAD, BACK INTO HAMLIN STREET, TURN RIGHT INTO SCOTTS STREET (OFF-LOAD & PICK UP PASSENGERS), BACK INTO HAMLIN STREET, INTO

BUS & TAXI TERMINAL AND RETURN VIA THE SAME ROUTE IN REVERSE.

7.1.1.7. JOHANNESBURG PARK CENTRAL TAXI RANK/JACK MINCER (Origin), FOURWAYS SHOPPING CENTRE MAIN TAXI RANK (Destination) - GPCOJATA0338(1001KS1001LE00051466)FROM JOHANNESBURG PARK CENTRAL TAXI RANK/ JACK MINCER, TURN LEFT INTO TWIST STREET, TURN RIGHT INTO CLAREDON PLACE, PROCEED TO LOUIS BOTHA AVENUE, TURN LEFT INTO HOUGHTON DRIVE, PROCEED TO JOE SLOVO DRIVE, INTO N1 NORTH, PROCEED TO BEN SCHOEMAN INTO ROODEPOORT HIGHWAY, TURN LEFT R511 WILLIAM NICOL DRIVE, TURN SLOWNS SHOPPING CENTER, BACK INTO WILLIAM NICOL, LEFT INTO KING FISCHER STREET, INTO DOUGLASDALE SHOPPING CENTRE, BACK INTO WILLIAM NICOL, TURN RIGHT INTO MONTE CASINO BULARVARD, INTO TAXI RANK AT MONTE CASINO (OFF-LOADING & PICK UP PASSENGERS), TURN LEFT INTO WITTENKOPEN ROAD, RIGHT INTO PINELOPE STREET, INTO FOURWAYS CROSSING SHOPPING CENTRE, LEFT INTO WILLIAM NICOL, INTO GRAIGAVON STREET, INTO FOURWAY SHOPPING CENTRE (OFF-LOADING PASSENGERS), PROCEED TO ROOS STREET, TURN RIGHT INTO URANIUM STREET, RIGHT INTO LONEHILL BULAVARD INTO LONHILLE SHOPPING CENTRE, INTO TAXI LOADING BAY,

RETURN JOURNEY:

TURN RIGHT INTO LONEHILLE BOULEVARD, TURN LEFT INTO MAIN ROAD LEFT INTO ZINNIA ROAD INTO CASTLE KAYALAMI. BACK INTO MAIN ROAD. TURN RIGHT INTO WITKOPPEN ROAD, RIGHT INTO WILLIAM NICOL, AND LEFT INTO GRAIGAVON INTO FOURWAYS TAXI RANK. BACK TO JOHANNESBURG USING THE SAME ROUTE.

- 7.1.1.8. JOHANNESBURG PARK CENTRAL TAXI RANK/JACK MINCER (Origin), SANDTON MAIN TAXI RANK @ 5TH STREET (Destination) - GPCOJATA0328(1001KS1001KU00051467) FROM JOHANNESBURG PARK CENTRAL TAXI RANK/ JACK MINCER, TURN LEFT INTO TWIST, TURN RIGHT INTO CLARENDEN PLACE, PROCEED TO LOUIS BOTHA AVENUE, LEFT INTO HOUGHTON DRIVE INTO JOE SLOVO DRIVE, TURN RIGHT INTO NEWTON ROAD, TURN LEFT WEST STREET, PROCEED STRAIGHT INTO CENTRAL STREET. TURN RIGHT INTO PRETORIA STREET VIA OAKLANDS, LEFT INTO KRUGER STREET, TURN LEFT INTO ATHOL OAKLANDS ROADS VIA BERNAM, TURN LEFT INTO CENTRAL AVENUE, TURN RIGHT INTO RIVONIA ROAD. LEFT INTO SANDTON TAXI RANK, BACK INTO RIVONIA ROAD, TURN LEFT INTO GRAYSTON DRIVE, TURN RIGHT INTO 11TH STREET IN BENMORE. VIA PARKMORE BUS AND TAXI TERMINAL , PROCEED TO PARKMORE GARDERNS, TURN RIGHT INTO OLYMPIA AVENUE, PROCEED INTO COLERAINE DRIVE TURN LEFT INTO BALLYCLARE DRIVE, RIGHT INTO RIVER CLUB SHOPPING CETRE, LFET INTO COLERAINE DRIVE, TURN LEFT INTO SUMMIT DRIVE INTO RIVERSIDE SHOPING CENTRE, BACK INTO BRYNSTON DRIVE, BACK INTO SUMMIT DRIVE VIA MORNING SHOPPING CENTRE, PROCEED TO MORNING SIDE MANOR, BACK INTO RIVONIA ROAD, RIGHT INTO RIVONIA BOULERVARD, LEFT INTO 12TH STREET, PETER VALE BACK INTO RIVONIA ROAD, LEFT INTO WITKOPEN, R564, LEFT INTO CAMBRIDGE BUSINESS PARK, INTO CAMBRIDGE ROAD INTO PETER VALE, TURN RIGHT INTO PAULSHOF PROCEED TO UMHLANGA AVENUE, LEFT INTO WITKOPEN ROAD(R564), LEFT INTO RIVONIA ROAD, PROCEED TO LEEUKOP GOLF COURSE.RETURN TO LEEUKOP ROAD INTO THE SHOPPING CENTER, INTO RIVONIA ROAD, LEFT INTO WITKOPEN, LEFT INTO NANYUKI ROAD INT SUNNINGHILL BUSINNES PARK, BACK INTO NANYUKI ROAD INTO BOLLING AVENUE, INTO GALOR MANOR, RIGHT INTO GALOR MANOR SHOPPING CENTER, BACK INTO BOLLING ROAD, STRAIGHT INTO KRAMER VILLE CBD AREA, PROCEED TO CATHRINE STREET, INTO 5TH STREET TAXI RANK IN SANDTON.
- 7.1.1.9. JOHANNESBURG JACK MINCER TAXI RANK (Origin), QUEENS (Parktown Estate) (Destination) -GPCOJATA0341(1001YI135KIH00058476)FROM JOHANNESBURG PARK CENTRAL / JACK MINCER TAXI RANK, LOAD, TURN RIGHT INTO TWIST STREET, TURN LEFT INTO CLARENDON PLACE, TURN LEFT INTO BOUNDARY ROAD, TURN LEFT INTO RIDGE ROAD, TURN RIGHT INTO YORK STREET, PROCEED INTO JUBILEE STREET, TURN RIGHT INTO QUEENS STREET, PROCEED TO JOHANNESBURG HOSPITAL TAXI RANK, DROP OFF AND LOAD.

RETURN ROUTE

FROM JOHANNEBSURG HOSPITAL TAXI RANK, LOAD, TURN LEFT INTO JUBILEE STREET, PROCEED AND TURN LEFT INTO RIDGE ROAD, TURN RIGHT INTO BOUNDARY ROAD, TURN RIGHT INTO WILLIES ROAD, TURN LEFT INTO CLAIM STREET, TURN RIGHT INTO PLEIN STREET, PROCEED INTO JOHANNESBURG PARK CENTRAL TAXI RANK, DROP OFF AND LOAD.

1) AOGPGP011044	0 2) M.J MATHEBULA 6107255544089	3) 401 DOUGLAS COURT, KING GEORGE STREET,
3	,	JOHANNESBURG, 2001 ALEXANDRA TAXI
		ASSOCIATION
 not available 	New OL	5) 1 x 18 (Seating)

Gazette Number: GPGWR294(NEW APPL) (30 Jun 2017)

6)

7.1.) Proposed List of Routes

- 7.1.1.) Minibus taxi-type service
- 7.1.1.1. MIDRAND MAIN TAXI RANK @ HALFWAY HOUSE (Origin), CENTURION TAXI RANK (Destination) -GPCOJATA0305(1001KN1001KT10051455)FROM HALFWAY TAXI RANK, RIGHT INTO OLD PRETORIA MAIN ROAD , RIGHT INTO BRAKFONTEIN ROAD, BACK INTO OLD JOHANNESBURG ROAD (R101), RIGHT INTO ROOIHUISKRAAL AVENUE INTO SHOPPING CENTRE , BACK INTO OLD JOHANNESBURG ROAD, RIGHT INTO SAREL BAARD STREET (M25), DROP OFF AND PICK UP AT VICKI DRIVE (CICULAR), BACK INTO SAREL STREET (M25), RIGHT INTO OLD JOHANNESBURG ROAD (R101), RIGHT INTO LENCHEN-AVENUE, PROCCED INTO LENCHEN-AVENUE NORTH, PROCEED INTO SUID STREET, LEFT INTO THE BUS AND TAXI TERMINAL IN CENTURION AND RETURN VIA THE SAME ROUTE IN REVERSE.
- 7.1.1.2. JOHANNESBURG PARK CENTRAL TAXI RANK/JACK MINCER (Origin), LIMBRO PARK BUSINESS CENTRE TEMPORARY ALLOCATED TAXI RANK (Destination) - GPCOJATA0332(1001KS1001KW00051456)FROM JCK MINCER PARK CENTRAL TAXI RANK, TURN LEFT INTO TWIST, TURN RIGHT INTO CLARANDON PLACE, PROCEED INTO LOUI BOTHA AVE, TURN RIGHT INTO HATHON STREET, TURNLEFT INTO JOSEPH STREET, TURN RIGHT INTO ATHOL, TURN LEFT INTO JHB ROAD, TURN LEFT MODDERFONTEIN ROAD, TURN LEFT WORDSWORTH STREET, TURN RIGHT INTO SHAKESPEAR STREET,
- 7.1.1.3. JOHANNESBURG PARK CENTRAL TAXI RANK/JACK MINCER (Origin), CENTURION TAXI RANK (Destination) -GPCOJATA0310(1001KS1001KT10051459)FROM JOHANNESBURG PARK CENTRAL TAXI RANK, LEFT INTO TWIST STREET, TURN RIGHT CLARENDON PLACE, PROCEED INTO LOUIS BOTHA AVENUE, LEFT INTO HOUGHTON DRIVE, PROCEED TO JOE SLOVO DRIVE PROCEED INTO N1 NORTH, RIGHT INTO OLIFANTSFONTEIN OFF RAMP, LEFT INTO OLD PRETORIA ROAD, RIGHT BRAKFONTEIN ROAD, PROCEED INTO HIGHVELD CBD AREA, BACK INTO OLD PRETORIA ROAD, BACK INTO OLD JOHANESSBURG ROAD, RIGHT INTO ROOIHUIS KRAAL AVE INTO THE SHOPPING COMPLEX, BACK INTO OLD JOHANNESBURG ROAD R101, RIGHT INTO SAREL BAAND STREET, M25,PROCEED VICKI DRIVE (CICULAR), SAREL STREET (M25),RIGHT INTO OLD JOHANESSBURG ROAD, (R101), RIGHT INTO LENCHEN AVENUE, NORTH, SUID STREET, TO CENTURION EXISTING TAXI RANK AND RETURN VIA THE SAME ROUTE.
- 7.1.1.4. JOHANNESBURG PARK CENTRAL TAXI RANK/JACK MINCER (Origin), LIMBRO PARK BUSINESS CENTRE TEMPORARY ALLOCATED TAXI RANK (Destination) - GPCOJATA0313(1001KS1001KW00051462)FROM JOHANNESBURG PARK CENTRAL TAXI RANK, TURN RIGHT INTO TWIST, CLAREDON PLACE, LOUIS BOTHA AVENUE, RIGHT INTO DUNNATOR, HATHORN, LEFT VILJOEN, JOSEPH AVENUE, ATHOL, JOHANESSBURG ROAD. LEFT INTO 2ND STREET, CORLET DRIVE, VAN DER LINDE, CANNING ROAD, MAIN ROAD, SHAKESPEARE ROAD, RIGHT VICTORIA ROAD, LEFT INTO SHERDIDAN ROAD, RIGHT INTO LONDON ROAD, LEFT INTO 1ST ROAD, LEFT INTO 2ND AVENUE, RIGHT INTO 3RD ROAD, LEFT INTO MALBORO ROAD, RIGHT INTO LIMBRO PARK BUSINESS CENTRE TEMPORARY ALLOCATED TAXI RANK AND RETURN WITH THE SAME ROUTE IN REVERSE.
- 7.1.1.5. JOHANNESBURG PARK CENTRAL TAXI RANK/JACK MINCER (Origin), NORWOOD BUS AND TAXI TERMINAL AT ATHOL AND HAMLIN STREET (Destination) - GPCOJATA0321(1001KS1001L300051464)FROM JOHANNESBURG PARK CENTRAL TAXI RANK/ JACK MINCER TAXI RANK, LEFT INTO TWIST STREET, INTO CLAREDON PLACE, LOUIS BOTHA, TURN LEFT INTO OSBORN DRIVE, TURN RIGHT INTO GRANT AVENUE, PROCEED INTO 6TH AVENUE, TURN RIGHT INTO NORWOOD SHOPPING CENTRE, BACK INTO 6TH AVENUE, TURN RIGHT INTO HAMLIN EXTENSION, TURN INTO BUS AND TAXI TERMINAL AT ATHOL ROAD, BACK INTO HAMLIN STREET, TURN RIGHT INTO SCOTTS STREET (OFF-LOAD & PICK UP PASSENGERS), BACK INTO HAMLIN STREET, INTO BUS & TAXI TERMINAL AND RETURN VIA THE SAME ROUTE IN REVERSE.
- 7.1.1.6. JOHANNESBURG PARK CENTRAL TAXI RANK/JACK MINCER (Origin), MODDERFONTEIN BUS AND TAXI TERMINUS (Destination) - GPCOJATA0322(1001KS1001L400051465)FROM JOHANNESBURG PARK CENTRAL TAXI RANK/ JACK MINCER, TURN LEFT INTO TWIST STREET AND TURN RIGHT INTO CLARENDON PLACE JOINING LOUIS BOTHA AVENUE. PROCEEDING TO ORANGE GROVE AND RIGHT INTO DUNNATOR STREET, LEFT INTO HATHORN STREET STRAIGHT INTO GEORGE AVENUE AND RIGHT INTO CLUB STREET, RIGHT INTO 8TH AVENUE, RIGHT INTO 4TH STREET, TURN LEFT INTO VAN RIEBEECK IN EDENVALE AND PROCEED WITH VAN RIEBEECK STREET, TURN RIGHT INTO GREENSTONE SHOPPING CENTRE, BACK INTO EDENVALE ROAD THEN PROCEED LONGMEADOW BUSSINESS PARK (OFF-LOAD AND LOAD PASSENGERS AT EAST CIRCLE), TURN LEFT INTO MODDERFONTEIN ROAD, (R25), CURVE LEFT INTO JOHANNESBURG ROAD, PROCEEDING INTO CANRENARY STREET, LEFT HIGH STREET, LEFT AGAIN INTO BLOEMFONTEIN AVENUE, UP TO MODDERFONTEIN BUS AND TAXI TERMINUS.

RETURN JOURNEY: BACK INTO BLOEFONTEIN AVENUE, INTO GEORGE STREET, RIGHT INTO

MODDERFONTEIN ROAD (R25) CIRCLE. INTO FOUNDERS VIEW BUSINESS INDUSTRY, BACK INTO MODDERFONTEIN ROAD (R25) INTO THE SAME ROUTE DESCRIBED ABOVE TO JOHANNESBURG.

7.1.1.7. JOHANNESBURG PARK CENTRAL TAXI RANK/JACK MINCER (Origin), JABULA MAIN TAXI RANK IN EDENVALE (Destination) - GPCOJATA0334(1001KS1001LB10051468)FROM JOHNNESBURG PARK CENTRAL TAXI RANK, TURN LEFT INTO TWIST STREET, TURN RIGHT INTO CLARENDON PLACE, PROCEED TO LOUIS BOTHA, TURN RIGHT INTO 7TH STR, LEFT INTO 9TH, RIGHT INTO 8TH AVENUE, PROCEED TO CLUB STR PROCEED INTO LINKSFIELD ROAD VIA GLENDOWER, INTO 8TH AVENUE, RIGHT INTO 4TH STREET, RIGHT INTO VAN RIEBECK AVENUE (OFF-LOAD AT EDENMALL RANK) BACK INTO VAN RIEBECK STREET (OFF-LOADING AT EASTLEIGH), BACK INTO EDENVALE ROAD, RIGHT INTO GREENSTONE SHOPPING CENTRE, BACK INTO EDENVALE ROAD INTO LONG MEADOW CIRCLE, BACK INTO EDENVALE ROAD, INTO VAN RIEBECK STREET, RIGHT INTO 7TH STREET, PROCEED INTO JABULA TAXI RANK IN EDENVALE.

RETURN: FROM 7TH STREET, TURN RIGHT INTO POTGIETER STREET, USING THE SAME ROUTE AS ABOVE IN REVERSE.

- 1) AOGPGP0110454 2) MO NKOMO 7610065394081 3) 61-19 AVE, ALEXANDRA T-SHIP, JOHANNESBURG, 4) not available New OL
- 6)

2001 ALEXANDRA TAXI ASSOCIATION 5) 1 x 14 (Seating) GPGWR294(NEW APPL) (30 Jun Gazette Number: 2017)

- 7.1.) Proposed List of Routes
- 7.1.1.) Minibus taxi-type service
- 7.1.1.1. ALEXANDRA MAIN TAXI RANK @ 15TH AVENUE (Origin), SANDTON MAIN TAXI RANK @ 5TH STREET (Destination) - GPCOJATA0331(1001KI1001KU00051436)FROM ALEXANDRA MAIN TAXI RANK @ 15TH AVENUE, TURN RIGHT INTO ROOSEVELDT, RIGHT INTO WATT STREET, INTO PAN AFRICA TAXI RANK, LEFT INTO 3RD STREET, TURN RIGHT INTO WATT STREET, LEFT INTO MAIN PRETORIA ROAD, TURN RIGHT ARKWRITE ROAD, PROCEED TO GRAYSTON DRIVE, TURN LEFT INTO KATHERINE STREET, TURN RIGHT INTO 5TH STREET TAXI RANK, LEFT INTO RIVONIA ROAD, TURN LEFT INTO WEST STREET, LEFT INTO GRAYSTON DRIVE, TURN RIGHT INTO 11TH AVENUE IN BENMORE, PROCEED INTO PARKMORE BUS TAXI TERMINALS, PROCEED TO PARKMORE GARDEN, TURN RIGHT INTO OLYMPIA AVENUE, PROCEED INTO CALORAIN DRIVE, TURN LEFT INTO BALLYCLARE DRIVE, RIGHT INTO RIVER CLUB SHOPPING CEBTRE, BACK INTO COLORANE DRIVE, LEFT INTO SUMMIT DRIVE, INTO BRYANSTON, TURN RIGHT INTO RIVERSIDE SHOPPING CENTRE, BACK INTO BRYNSTON DRIVE, INTO BRYNSTON SHOPPING CENTRE, BACK INTO BRYSTON DRIVE, INTO SUMMIT DIVE, INTO MORNING SIDE SHOPPING CENTRE, LEFT INTO RIVONIA ROAD VI AMORNING SIDE MANOR, INO RIVONIA BOULEVARD, BACK TO RIVONIA ROAD, LEFT INTO 12TH AVENUE, INTO PETERVALE SHOPPING CETRE, BACK INTO RIVONIA ROAD, LEFT INTO WITKOPEN ROAD, TURN RIGHT INTO PAULSHOF, BACK INTO WITKOPEN ROAD, TURN LEFT IN WILLIAM NICOL INOT MONTECASINO BOULEVARD, BACK IN WILLIAM NICOL DRIVE, VIA SLOWNS SHOPPING CENTER, BACK INTO WILLIAM NICOL, LEFT INTO KING FISHER STREET, PROCEED INTO DOUGLAS SHOPPING CENTRE, BACK INTO WILLIAM NICOL, LEFT INTO FOURWAY SHOPPING CENTRE, BACK INTO WILLIAM NICOL VIA FOURWAYS GARDEN VIA LONEHILL SHOPPING CENTRE, BACK INTO MAIN ROAD, LEFT INTO WITKOPEN, LEFT INTO SUNNINGHILL BUSINESS PARK, TURN BACK WITH NANYUKA STREET INTO BOWLING STREET INTO GALOR MANOR, INTO GALOR MANOR SHOPPING CENTRE, LEFT INTO KELVIN DRIVE. INTO WOODMEAD SHOPPING CENTRE, LEFT INTO MAIN PRETORIA ROAD, INTO GIBSON DRIVE, INTO BARKLEY SHOPPING CENTRE, INTO KELVIN SHOPPING CENTRE, BACK INTO MAIN PRETORIA, INTO WOODLANDS DRIVE, LEFT INTO BOWLING STREET, INTO KRAMERVILLE CBD AREA, INTO CATHRINE STREET, **RIGHT INTO 5TH STREET TAXI RANK**

RETURN WITH THE SAME ROUTE AS ABOVE IN REVERSE

7.1.1.2. ALEXANDRA MAIN TAXI RANK @ 15TH AVENUE (Origin), KILLARNEY TEMPORARY ALLOCATED TAXI RANK @KILLARNEY AVENUE AND 3RD STREET (Destination) - GPCOJATA0315(1001KI1001KY00051492)FROM ALEXANDRA MAIN TAXI RANK AT 15TH AVENUE, TURN RIGHT INTO ROOSEVELDT, RIGHT INTO WATT STREET, INTO PAN AFRICA TAXI RANK, LEFT INTO 3RD STREET, RIGHT INTO WATT STREET, LEFT INTO MAIN PRETORIA ROAD, PROCEED TO LOUIS BOTHA AVENUE, RIGHT INTO CORLETT DRIVE, LEFT INTO SCOTT STREET, PROCEED TO ATHOL OAKLANDS STREET, RIGHT INTO KRUGER STREEET, RIGHT INTO 17TH STREET, LEFT INTO CENTRE STREET, RIGHT INTO RIVIERA ROAD, LEFT INTO KILLARNEY AVENUE, INTO 3RD STREET AVENUE TAXI RANK

RETURN JOURNEY: INTO 3TH STREET, INTO KILLARNEY AVENUE INTO 5TH STREET, BECOMES THE SAME AS ABOVE UP TO PAN AFRICA TAXI RANK. OFF-LOAD PASSENGERS THEN TURN LEFT IN 2ND STREET, RIGHT INTO SELBOURNE, LEFT INTO 12TH AVENUE, RIGHT INTO SELBOURNE NORTH, RIGHT INTO 15TH AVENUE,

LEFT INTO SELBOURNE, RIGHT INTO 18TH AVENUE, LEFT INTO ROOSEVELDT, RIGHT INTO FAR EASTBANK DRIVE, LEFT INTO SA AVENUE, RIGHT INTO SA CRESCENT INTO TSUTSUNAMI VILLAGE AND RETURN TO 15TH AVENUE TAXI RANK.

7.1.1.3. ALEXANDRA MAIN TAXI RANK @ 15TH AVENUE (Origin), RANDBURG MAIN TAXI RANK @ HOMESTEAD AND HENDRICK VERWOERD DRIVE (Destination) - GPCOJATA0330(1001KI1001LA00051474)FROM 15TH AVENUE TAXI RANK, TURN RIGHT INTO ROOSEVELT, TURN RIGHT WATT STREET, INTO PAN AFRICA TAXI RANK, LEFT INTO 3RD STREET, RIGHT INTO WATT, LEFT INTO MAIN PRETORIA ROAD, TURN RIGHT ARKWRIGHT ROAD, PROCEED INTO KATHRINE STREET, PROCEED TO GRAYSTON DRIVE, TURN RIGHT INTO SANDTON DRIVE, TURN RIGHT INTO WILLIAM NICO, TURN LEFT REPUBLIC ROAD, TURN RIGHT JAN SMUTS AVENUE, LEFT INTO RANDBURG MALL TAXI RANK(OFF-LOAD & PICK- UP), LEFT INTO JAN SMUTS AVENUE, RIGHT INTO HENDRICK VERWOERD DRIVE, LEFT INTO HOMESTEAD TAXI RANK

RETURN: TURN LEFT INTO HENDRIK VERWORED DRIVE, RIGHT INTO PETER PLACE, LEFT INTO THE SHOPPING CENTER, RETURN TO HENDRIK VERWOERD DRIVE, LEFT INTO JAN SMUTS, RIGHT INTO RANBURG MALL TAXI RANK, PICK-UP, TRAVEL BACK WITH THE SAME ROUTE AS ABOVE.

- 7.1.1.4. ALEXANDRA MAIN TAXI RANK @ 15TH AVENUE (Origin), CRADOCK MAIN TAXI RANK IN ROSEBANK (Destination) - GPCOJATA0320(1001KI1001L200051480)FROM ALEXANDRA MAIN TAXI RANK AT 15TH AVENUE, TURN RIGHT INTO ROOSEVELDT, RIGHT INTO WATT STREET, INTO PAN AFRICA TAXI RANK, LEFT INTO 3RD STREET, RIGHT INTO WATT STREET, LEFT INTO MAIN PRETORIA STREET, PROCEED IN LOUIS BOTHA AVENUE, RIGHT INTO CORLETTE DRIVE, LEFT INTO OXFORD ROAD, RIGHT INTO JELLICO STREET, LEFT INTO JAN SMUTS AVENUE, LEFT INTO BOLTON DRIVE, LEFT INTO OXFORD ROAD, TURN LEFT INTO BIERMAN ROAD, RIGHT INTO CRADOCK TAXI RANK IN ROSEBANK AND RETURN SAME ROUTE IN REVERSE.
- 7.1.1.5. ALEXANDRA MAIN TAXI RANK @ 15TH AVENUE (Origin), ALEXANDRA LOCAL OPERATIONS (Destination) -GPCOJATA0327(1001KI1001L900051483)FROM ALEXANDRA MAIN TAXI RANK AT 15TH AVENUE ALEXANDRA VIA THE FOLLOWING ROUTES TO PAN AFRICA: SELBOURNE STREET, INTO JOE NHLANHLA STREET, VASCO DA GAM, MALBORO, ROOSEVELT, EASTBANK, TSUTSUMANI VILLAGE AND LONDON ROAD, AND BACK INTO THE RANK AT 15TH AVENUE RANK, IN REVERSE.
- 7.1.1.6. JOHANNESBURG JACK MINCER TAXI RANK (Origin), Cresta Mall (Beyers Naude Street) (Destination) -GPCOJ(ATA)0348(1001YI1000EL00123462)FROM 15TH AVENUE TAXI RANK, LOAD, PROCEED INTO ROOSEVELT STREET, PROCEED INTO WATT STREET, PROCEED INTO PAN AFRICA TAXI RANK, PROCEED INTO OLD MAIN PRETORIA ROAD, PROCEED INTO LOUIS BOTHA AVENUE, TURN RIGHT INTO CORLETT DRIVE, TURN LEFT INTO OXFORD ROAD, TURN RIGHT INTO JILICOE DRIVE, TURN LEFT INTO JAN SMUTS AVENUE, TURN RIGHT INTO 7TH AVENUE, PROCEED PASS PARKHURST INTO TANA ROAD, TURN RIGHT INTO LINDEN ROAD, PROCEED INTO 3RD AVENUE, PROCEED AND PASS LINDEN, PROCEED INTO REPUBLIC ROAD, TURN LEFT INTO CRESTA SHOPPING CENTER PARKING AND RETURN

1) AOGPGP0110454 2) MO NKOMO 761006539408	1 3) 61-19 AVE, ALEXANDRA T-SHIP, JOHANNESBURG,
4	2001 ALEXANDRA TAXI ASSOCIATION
4) not available New OL6)	5) 1 x 14 (Seating) Gazette Number: GPGWR294(NEW APPL) (30 Jun 2017)

- 7.1.) Proposed List of Routes
- 7.1.1.) Minibus taxi-type service
- 7.1.1.1. SANDTON MAIN TAXI RANK @ 5TH STREET (Origin), BELLE OMBRE BUS AND TAXI TERMINUS (Destination) -GPCOJATA0311(1001KU1001KK10051472)FROM SANDTON MAIN TAXI RANK AT 5TH STREET, INTO KATHRINE STREET TURN RIGHT INTO MARLBORO DRIVE, TURN LEFT INTO N1 NORTH PROCEED INTO POTGIETER STREET, INTO BELLE OMBRE TAXI AND BUS AND TERMINALS.

RETURN JOURNEY : INTO SCHUBART AND INTO N1 NO SOUTH, TURN LEFT INTO ROODEPOORT HIGHWAY, TURN LEFT INTO RIVONIA OFF-RAMP INTO RIVONIA ROAD VIA RIVONIA MORNING SIDE , TURN RIGHT INTO SANDTON TAXI RANK.

7.1.1.2. ALEXANDRA MAIN TAXI RANK @ 15TH AVENUE (Origin), RANDBURG MAIN TAXI RANK @ HOMESTEAD AND HENDRICK VERWOERD DRIVE (Destination) - GPCOJATA0330(1001KI1001LA00051474)FROM 15TH AVENUE TAXI RANK, TURN RIGHT INTO ROOSEVELT, TURN RIGHT WATT STREET, INTO PAN AFRICA TAXI RANK, LEFT INTO 3RD STREET, RIGHT INTO WATT, LEFT INTO MAIN PRETORIA ROAD, TURN RIGHT ARKWRIGHT ROAD,

PROCEED INTO KATHRINE STREET, PROCEED TO GRAYSTON DRIVE, TURN RIGHT INTO SANDTON DRIVE, TURN RIGHT INTO WILLIAM NICO, TURN LEFT REPUBLIC ROAD, TURN RIGHT JAN SMUTS AVENUE, LEFT INTO RANDBURG MALL TAXI RANK(OFF-LOAD & PICK- UP), LEFT INTO JAN SMUTS AVENUE, RIGHT INTO HENDRICK VERWOERD DRIVE, LEFT INTO HOMESTEAD TAXI RANK

RETURN: TURN LEFT INTO HENDRIK VERWORED DRIVE, RIGHT INTO PETER PLACE, LEFT INTO THE SHOPPING CENTER, RETURN TO HENDRIK VERWOERD DRIVE, LEFT INTO JAN SMUTS, RIGHT INTO RANBURG MALL TAXI RANK, PICK-UP, TRAVEL BACK WITH THE SAME ROUTE AS ABOVE.

- 7.1.1.3. ALEXANDRA MAIN TAXI RANK @ 15TH AVENUE (Origin), CRADOCK MAIN TAXI RANK IN ROSEBANK (Destination) - GPCOJATA0320(1001KI1001L200051480)FROM ALEXANDRA MAIN TAXI RANK AT 15TH AVENUE, TURN RIGHT INTO ROOSEVELDT, RIGHT INTO WATT STREET, INTO PAN AFRICA TAXI RANK, LEFT INTO 3RD STREET, RIGHT INTO WATT STREET, LEFT INTO MAIN PRETORIA STREET, PROCEED IN LOUIS BOTHA AVENUE, RIGHT INTO CORLETTE DRIVE, LEFT INTO OXFORD ROAD, RIGHT INTO JELLICO STREET, LEFT INTO JAN SMUTS AVENUE, LEFT INTO BOLTON DRIVE, LEFT INTO OXFORD ROAD, TURN LEFT INTO BIERMAN ROAD, RIGHT INTO CRADOCK TAXI RANK IN ROSEBANK AND RETURN SAME ROUTE IN REVERSE.
- 7.1.1.4. ALEXANDRA MAIN TAXI RANK @ 15TH AVENUE (Origin), ALEXANDRA LOCAL OPERATIONS (Destination) -GPCOJATA0327(1001KI1001L900051483)FROM ALEXANDRA MAIN TAXI RANK AT 15TH AVENUE ALEXANDRA VIA THE FOLLOWING ROUTES TO PAN AFRICA: SELBOURNE STREET, INTO JOE NHLANHLA STREET, VASCO DA GAM, MALBORO, ROOSEVELT, EASTBANK, TSUTSUMANI VILLAGE AND LONDON ROAD, AND BACK INTO THE RANK AT 15TH AVENUE RANK, IN REVERSE.

7.1.1.5. ALEXANDRA MAIN TAXI RANK @ 15TH AVENUE (Origin), KILLARNEY TEMPORARY ALLOCATED TAXI RANK @KILLARNEY AVENUE AND 3RD STREET (Destination) - GPCOJATA0315(1001KI1001KY00051492)FROM ALEXANDRA MAIN TAXI RANK AT 15TH AVENUE, TURN RIGHT INTO ROOSEVELDT, RIGHT INTO WATT STREET, INTO PAN AFRICA TAXI RANK, LEFT INTO 3RD STREET, RIGHT INTO WATT STREET, LEFT INTO MAIN PRETORIA ROAD, PROCEED TO LOUIS BOTHA AVENUE, RIGHT INTO CORLETT DRIVE, LEFT INTO SCOTT STREET, PROCEED TO ATHOL OAKLANDS STREET, RIGHT INTO KRUGER STREEET, RIGHT INTO 17TH STREET, LEFT INTO CENTRE STREET, RIGHT INTO RIVIERA ROAD, LEFT INTO KILLARNEY AVENUE, INTO 3RD STREET AVENUE TAXI RANK.

RETURN JOURNEY: INTO 3TH STREET, INTO KILLARNEY AVENUE INTO 5TH STREET, BECOMES THE SAME AS ABOVE UP TO PAN AFRICA TAXI RANK. OFF-LOAD PASSENGERS THEN TURN LEFT IN 2ND STREET, RIGHT INTO SELBOURNE, LEFT INTO 12TH AVENUE, RIGHT INTO SELBOURNE NORTH, RIGHT INTO 15TH AVENUE, LEFT INTO SELBOURNE, RIGHT INTO 18TH AVENUE, LEFT INTO ROOSEVELDT, RIGHT INTO FAR EASTBANK DRIVE, LEFT INTO SA AVENUE, RIGHT INTO SA CRESCENT INTO TSUTSUNAMI VILLAGE AND RETURN TO 15TH AVENUE TAXI RANK.

7.1.1.6. JOHANNESBURG JACK MINCER TAXI RANK (Origin), Cresta Mall (Beyers Naude Street) (Destination) -GPCOJ(ATA)0348(1001YI1000EL00123462)FROM 15TH AVENUE TAXI RANK, LOAD, PROCEED INTO ROOSEVELT STREET, PROCEED INTO WATT STREET, PROCEED INTO PAN AFRICA TAXI RANK, PROCEED INTO OLD MAIN PRETORIA ROAD, PROCEED INTO LOUIS BOTHA AVENUE, TURN RIGHT INTO CORLETT DRIVE, TURN LEFT INTO OXFORD ROAD, TURN RIGHT INTO JILICOE DRIVE, TURN LEFT INTO JAN SMUTS AVENUE, TURN RIGHT INTO 7TH AVENUE, PROCEED PASS PARKHURST INTO TANA ROAD, TURN RIGHT INTO LINDEN ROAD, PROCEED INTO 3RD AVENUE, PROCEED AND PASS LINDEN, PROCEED INTO REPUBLIC ROAD, TURN LEFT INTO CRESTA SHOPPING CENTER PARKING AND RETURN

1) AOGPGP0110463 2) T BUTHELEZI 5508045360085 2	 16 VARTY STREET, DUNCANVILLE, VEREENIGING, 1939 ALEXANDRA TAXI ASSOCIATION
4) not available New OL	5) 1 x 14 (Seating)
6)	Gazette Number: GPGWR294(NEW APPL) (30 Jun 2017)
7.1.) Proposed List of Routes	

7.1.1.) Minibus taxi-type service

7.1.1.1. ALEXANDRA MAIN TAXI RANK @ 15TH AVENUE (Origin), SANDTON MAIN TAXI RANK @ 5TH STREET (Destination) - GPCOJATA0331(1001KI1001KU00051436)FROM ALEXANDRA MAIN TAXI RANK @ 15TH AVENUE, TURN RIGHT INTO ROOSEVELDT, RIGHT INTO WATT STREET, INTO PAN AFRICA TAXI RANK, LEFT INTO 3RD STREET, TURN RIGHT INTO WATT STREET, LEFT INTO MAIN PRETORIA ROAD, TURN RIGHT ARKWRITE ROAD, PROCEED TO GRAYSTON DRIVE, TURN LEFT INTO KATHERINE STREET, TURN RIGHT INTO 5TH STREET TAXI RANK, LEFT INTO RIVONIA ROAD, TURN LEFT INTO WEST STREET, LEFT INTO GRAYSTON DRIVE, TURN RIGHT INTO 11TH AVENUE IN BENMORE, PROCEED INTO PARKMORE BUS TAXI TERMINALS, PROCEED TO PARKMORE GARDEN, TURN RIGHT INTO OLYMPIA AVENUE, PROCEED INTO CALORAIN DRIVE, TURN LEFT INTO BALLYCLARE DRIVE, RIGHT INTO RIVER CLUB SHOPPING CEBTRE, BACK INTO COLORANE DRIVE, LEFT INTO SUMMIT DRIVE, INTO BRYANSTON, TURN RIGHT INTO RIVERSIDE SHOPPING CENTRE, BACK INTO BRYNSTON DRIVE, INTO BRYNSTON SHOPPING CENTRE, BACK INTO BRYSTON DRIVE, INTO SUMMIT DIVE, INTO MORNING SIDE SHOPPING CENTRE, LEFT INTO RIVONIA ROAD VI AMORNING SIDE MANOR, INO RIVONIA BOULEVARD, BACK TO RIVONIA ROAD, LEFT INTO 12TH AVENUE, INTO PETERVALE SHOPPING CETRE, BACK INTO RIVONIA ROAD, LEFT INTO WITKOPEN ROAD, TURN RIGHT INTO PAULSHOF, BACK INTO WITKOPEN ROAD, TURN LEFT IN WILLIAM NICOL INOT MONTECASINO BOULEVARD, BACK IN WILLIAM NICOL DRIVE, VIA SLOWNS SHOPPING CENTER, BACK INTO WILLIAM NICOL, LEFT INTO KING FISHER STREET, PROCEED INTO DOUGLAS SHOPPING CENTRE, BACK INTO WILLIAM NICOL, LEFT INTO FOURWAY SHOPPING CENTRE, BACK INTO WILLIAM NICOL VIA FOURWAYS GARDEN VIA LONEHILL SHOPPING CENTRE, BACK INTO MAIN ROAD, LEFT INTO WITKOPEN, LEFT INTO SUNNINGHILL BUSINESS PARK, TURN BACK WITH NANYUKA STREET INTO BOWLING STREET INTO GALOR MANOR, INTO GALOR MANOR SHOPPING CENTRE, LEFT INTO KELVIN DRIVE, INTO WOODMEAD SHOPPING CENTRE, LEFT INTO MAIN PRETORIA ROAD, INTO GIBSON DRIVE, INTO BARKLEY SHOPPING CENTRE, INTO KELVIN SHOPPING CENTRE, BACK INTO MAIN PRETORIA, INTO WOODLANDS DRIVE, LEFT INTO BOWLING STREET, INTO KRAMERVILLE CBD AREA, INTO CATHRINE STREET, **RIGHT INTO 5TH STREET TAXI RANK**

RETURN WITH THE SAME ROUTE AS ABOVE IN REVERSE

- 7.1.1.2. JOHANNESBURG PARK CENTRAL TAXI RANK/JACK MINCER (Origin), RANDBURG MAIN TAXI RANK @ HOMESTEAD ROAD (Destination) - GPCOJATA0325(1001KS1001L700051457)FROM JOHANNESBURG PARK CENTRAL TAXI RANK, LEFT INTO TWIST STREET PROCEED INTO EMPIRE ROAD, RIGHT INTO JAN SMUTS AVENUE, LEFT INTO RANDBURG TAXI RANK (OFF-LOAD), BACK INTO JAN SMUTS, RIGHT INTO HENDRICK VERWOERD DRIVE, LEFT INTO HOMESTEAD TAXI RANK (OFF-LOAD), BACK INTO HENDRICK VERWOERD INTO MAIN ROAD, TURN LEFT INTO WILLIAM NICOL, INTO SLOWNS SHOPPING CENTRE, BACK INTO WILLIAM NICOL, RIGHT INTO PETER PLACE, INTO HOMESTEAD TAXI RANK. RETURN WITH THE SAME ROUTE AS ABOVE
- 7.1.1.3. JOHANNESBURG PARK CENTRAL TAXI RANK/JACK MINCER (Origin), SANDTON MAIN TAXI RANK @ 5TH STREET (Destination) - GPCOJATA0329(1001KS1001KU00051458)FROM JOHANNESBURG PARK CENTRAL TAXI RANK, LEFT INTO TWIST STREET, RIGHT CLARENDON PLACE, PROCEED TO LOUIS BOTHA, LEFT HOUGHTON DRIVE, PROCEED TO JOE SLOVO DRIVE TURN INTO RIGHT 2ND STREET, LEFT INTO WEST STREET, PROCEED INTO CENTRAL STREET, RIGHT INTO KRUGER STREET, LEFT INTO ATHOL OAKLANDS, VIA BERNAM, LEFT INTO CORLETT DRIVE, RIGHT INTO RUDD, VIA ILLOVO, INTO RIVONIA ROAD, LEFT INTO WITKOPPEN, INTO CAMBRIDGE ROAD IN PETERVALE. BACK TO SANDTON MAIN TAXI RANK AT 5TH STREET AND BACK IN THE SAME ROUTE IN REVERSE.
- 7.1.1.4. JOHANNESBURG PARK CENTRAL TAXI RANK/JACK MINCER (Origin), WATERFRONT/AVENTURA GOLF MAIN TAXI RANK (Destination) - GPCOJATA0318(1001KS1001L100051460)FROM JOHANNESBURG PARK CENTRAL TAXI RANK, LEFT INTO TWIST, PROCEED TO CLAREDON PLACE, PROCEED TO EMPIRE ROAD, RIGHT INTO JAN SMUTS, LEFT INTO REPUBLIC ROAD, LEFT INTO WATER FRONT SHOPPING CENTRE (AVENTURA GOLF MAIN TAXI RANK).

RETURN: THE SAME ROUTE IN REVERSE UP TO EMPIRE ROAD, RIGHT INTO CLAREDON PLACE, RIGHT INTO CLAIM STREET, RIGHT INTO PLEIN STREETINTO JACK MINCER TAXI RANK

7.1.1.5. JOHANNESBURG PARK CENTRAL TAXI RANK/JACK MINCER (Origin), BRYANSTON TEMPORARY ALLOCATED TAXI RANK (Destination) - GPCOJATA0317(1001KS1001L000051461)FROM JOHANNESBURG PARK CENTRAL TAXI RANK, TURN LEFT INTO TWIST STREET, INTO EMPIRE ROAD, RIGHT INTO JAN SMUTS AVENUE, RIGHT INTO WILLIAM NICOL HIGHWAY, INTO BRYANSTON SHOPPING CENTRE TEMPORARY ALLOCATED TAXI RANK AT CORNER HOBART ROAD AND WILLIAM NICOL HIGHWAY.

RETURN: INTO WILLIAM NICOL, VIA SILOWNS BACK INT WILLIAM NICOL, INTO JAN SMUTS, LEFT INTO EMPIRE, RIGHT INTO CLAIM STREET, AND RIGHT INTO PLEIN STREET INTO PARK CENTRAL.

7.1.1.6. ALEXANDRA MAIN TAXI RANK @ 15TH AVENUE (Origin), RANDBURG MAIN TAXI RANK @ HOMESTEAD AND HENDRICK VERWOERD DRIVE (Destination) - GPCOJATA0330(1001KI1001LA00051474)FROM 15TH AVENUE TAXI RANK, TURN RIGHT INTO ROOSEVELT, TURN RIGHT WATT STREET, INTO PAN AFRICA TAXI RANK, LEFT INTO 3RD STREET, RIGHT INTO WATT, LEFT INTO MAIN PRETORIA ROAD, TURN RIGHT ARKWRIGHT ROAD, PROCEED INTO KATHRINE STREET, PROCEED TO GRAYSTON DRIVE, TURN RIGHT INTO SANDTON DRIVE, TURN RIGHT INTO WILLIAM NICO, TURN LEFT REPUBLIC ROAD, TURN RIGHT JAN SMUTS AVENUE, LEFT INTO RANDBURG MALL TAXI RANK(OFF-LOAD & PICK- UP), LEFT INTO JAN SMUTS AVENUE, RIGHT INTO HENDRICK VERWOERD DRIVE, LEFT INTO HOMESTEAD TAXI RANK

RETURN: TURN LEFT INTO HENDRIK VERWORED DRIVE, RIGHT INTO PETER PLACE, LEFT INTO THE SHOPPING CENTER, RETURN TO HENDRIK VERWOERD DRIVE, LEFT INTO JAN SMUTS, RIGHT INTO RANBURG MALL TAXI RANK, PICK-UP, TRAVEL BACK WITH THE SAME ROUTE AS ABOVE.

7.1.1.7. JOHANNESBURG PARK CENTRAL TAXI RANK/JACK MINCER (Origin), FOURWAYS SHOPPING CENTRE MAIN TAXI RANK (Destination) - GPCOJATA0338(1001KS1001LE00051466)FROM JOHANNESBURG PARK CENTRAL TAXI RANK/ JACK MINCER, TURN LEFT INTO TWIST STREET, TURN RIGHT INTO CLAREDON PLACE, PROCEED TO LOUIS BOTHA AVENUE, TURN LEFT INTO HOUGHTON DRIVE, PROCEED TO JOE SLOVO DRIVE, INTO N1 NORTH , PROCEED TO BEN SCHOEMAN INTO ROODEPOORT HIGHWAY, TURN LEFT R511 WILLIAM NICOL DRIVE, TURN SLOWNS SHOPPING CENTER, BACK INTO WILLIAM NICOL, LEFT INTO KING FISCHER STREET, INTO DOUGLASDALE SHOPPING CENTRE, BACK INTO WILLIAM NICOL, TURN RIGHT INTO MONTE CASINO BULARVARD, INTO TAXI RANK AT MONTE CASINO (OFF-LOADING & PICK UP PASSENGERS), TURN LEFT INTO WITTENKOPEN ROAD, RIGHT INTO PINELOPE STREET, INTO FOURWAYS CROSSING SHOPPING CENTRE, LEFT INTO WILLIAM NICOL, INTO GRAIGAVON STREET, INTO FOURWAY SHOPPING CENTRE (OFF-LOADING PASSENGERS), PROCEED TO ROOS STREET, TURN RIGHT INTO URANIUM STREET, RIGHT INTO LONEHILL BULAVARD INTO LONHILLE SHOPPING CENTRE, INTO TAXI LOADING BAY,

RETURN JOURNEY:

TURN RIGHT INTO LONEHILLE BOULEVARD, TURN LEFT INTO MAIN ROAD LEFT INTO ZINNIA ROAD INTO CASTLE KAYALAMI. BACK INTO MAIN ROAD. TURN RIGHT INTO WITKOPPEN ROAD, RIGHT INTO WILLIAM NICOL, AND LEFT INTO GRAIGAVON INTO FOURWAYS TAXI RANK. BACK TO JOHANNESBURG USING THE SAME ROUTE.

- 7.1.1.8. JOHANNESBURG PARK CENTRAL TAXI RANK/JACK MINCER (Origin), SANDTON MAIN TAXI RANK @ 5TH STREET (Destination) - GPCOJATA0328(1001KS1001KU00051467)FROM JOHANNESBURG PARK CENTRAL TAXI RANK/ JACK MINCER, TURN LEFT INTO TWIST, TURN RIGHT INTO CLARENDEN PLACE, PROCEED TO LOUIS BOTHA AVENUE, LEFT INTO HOUGHTON DRIVE INTO JOE SLOVO DRIVE, TURN RIGHT INTO NEWTON ROAD, TURN LEFT WEST STREET, PROCEED STRAIGHT INTO CENTRAL STREET. TURN RIGHT INTO PRETORIA STREET VIA OAKLANDS, LEFT INTO KRUGER STREET, TURN LEFT INTO ATHOL OAKLANDS ROADS VIA BERNAM, TURN LEFT INTO CENTRAL AVENUE, TURN RIGHT INTO RIVONIA ROAD. LEFT INTO SANDTON TAXI RANK, BACK INTO RIVONIA ROAD, TURN LEFT INTO GRAYSTON DRIVE, TURN RIGHT INTO 11TH STREET IN BENMORE. VIA PARKMORE BUS AND TAXI TERMINAL, PROCEED TO PARKMORE GARDERNS, TURN RIGHT INTO OLYMPIA AVENUE, PROCEED INTO COLERAINE DRIVE TURN LEFT INTO BALLYCLARE DRIVE, RIGHT INTO RIVER CLUB SHOPPING CETRE, LFET INTO COLERAINE DRIVE, TURN LEFT INTO SUMMIT DRIVE INTO RIVERSIDE SHOPING CENTRE, BACK INTO BRYNSTON DRIVE, BACK INTO SUMMIT DRIVE VIA MORNING SHOPPING CENTRE, PROCEED TO MORNING SIDE MANOR, BACK INTO RIVONIA ROAD, RIGHT INTO RIVONIA BOULERVARD, LEFT INTO 12TH STREET, PETER VALE BACK INTO RIVONIA ROAD, LEFT INTO WITKOPEN, R564, LEFT INTO CAMBRIDGE BUSINESS PARK, INTO CAMBRIDGE ROAD INTO PETER VALE, TURN RIGHT INTO PAULSHOF PROCEED TO UMHLANGA AVENUE, LEFT INTO WITKOPEN ROAD(R564), LEFT INTO RIVONIA ROAD, PROCEED TO LEEUKOP GOLF COURSE.RETURN TO LEEUKOP ROAD INTO THE SHOPPING CENTER, INTO RIVONIA ROAD, LEFT INTO WITKOPEN, LEFT INTO NANYUKI ROAD INT SUNNINGHILL BUSINNES PARK, BACK INTO NANYUKI ROAD INTO BOLLING AVENUE, INTO GALOR MANOR, RIGHT INTO GALOR MANOR SHOPPING CENTER, BACK INTO BOLLING ROAD, STRAIGHT INTO KRAMER VILLE CBD AREA, PROCEED TO CATHRINE STREET, INTO 5TH STREET TAXI RANK IN SANDTON.
- 7.1.1.9. RANDBURG MALL TAXI RANK @ JAN SMUTS & HENDRICK VERWOERD DRIVE (Origin), JOHANNESBURG PARK CENTRAL TAXI RANK/JACK MINCER (Destination) - GPCOJATA0340(1001L81001KS00051471)FROM RANDBURG MALL TAXI RANK AT JAN SMUTS AND HENDRICK VERWOERD AVENUES, TURN RIGHT INTO JAN SMUTS AVENUE, LEFT INTO WELLS AVENUE, PROCEED INTO MAIN AVENUE, RIGHT INTO 4TH AVENUE, PROCEED INTO 7TH AVENUE, LEFT INTO NEW TOWN AVENUE, VIA KILLARNEY, RIGHT INTO JOE SLOVO DRIVE, PROCEED INTO HOUGHTON DRIVE, RIGHT INTO LOUIS BOTHA AVENUE, TURN LEFT INTO CLAIM STREET, TURN RIGHT INTO PLEIN STREET INTO JACK MINCER/PARK CENTRAL TAXI RANK.

RETURN JOURNEY: LEFT INTO TWIST STREET, RIGHT INTO CLAREDON PLACE, THEN FOLLOW THE ROUTE AS ABOVE.

- 1) AOGPGP0110463 2) T BUTHELEZI 5508045360085 4
- 4) not available New OL
- 6)

3) 16 VARTY STREET, DUNCANVILLE, VEREENIGING, 1939 ALEXANDRA TAXI ASSOCIATION

5) 1 x 14 (Seating)

Gazette Number: GPGWR294(NEW APPL) (30 Jun 2017)

- 7.1.) Proposed List of Routes
- 7.1.1.) Minibus taxi-type service
- 7.1.1.1. ALEXANDRA MAIN TAXI RANK @ 15TH AVENUE (Origin), SANDTON MAIN TAXI RANK @ 5TH STREET (Destination) - GPCOJATA0331(1001KI1001KU00051436)FROM ALEXANDRA MAIN TAXI RANK @ 15TH AVENUE, TURN RIGHT INTO ROOSEVELDT, RIGHT INTO WATT STREET, INTO PAN AFRICA TAXI RANK, LEFT INTO 3RD STREET, TURN RIGHT INTO WATT STREET, LEFT INTO MAIN PRETORIA ROAD, TURN RIGHT ARKWRITE ROAD, PROCEED TO GRAYSTON DRIVE, TURN LEFT INTO KATHERINE STREET, TURN RIGHT INTO 5TH STREET TAXI RANK, LEFT INTO RIVONIA ROAD, TURN LEFT INTO WEST STREET, LEFT INTO GRAYSTON DRIVE, TURN RIGHT INTO 11TH AVENUE IN BENMORE, PROCEED INTO PARKMORE BUS TAXI TERMINALS, PROCEED TO PARKMORE GARDEN, TURN RIGHT INTO OLYMPIA AVENUE, PROCEED INTO CALORAIN DRIVE, TURN LEFT INTO BALLYCLARE DRIVE, RIGHT INTO RIVER CLUB SHOPPING CEBTRE, BACK INTO COLORANE DRIVE, LEFT INTO SUMMIT DRIVE, INTO BRYANSTON, TURN RIGHT INTO RIVERSIDE SHOPPING CENTRE, BACK INTO BRYNSTON DRIVE, INTO BRYNSTON SHOPPING CENTRE, BACK INTO BRYSTON DRIVE, INTO SUMMIT DIVE, INTO MORNING SIDE SHOPPING CENTRE, LEFT INTO RIVONIA ROAD VI AMORNING SIDE MANOR, INO RIVONIA BOULEVARD, BACK TO RIVONIA ROAD, LEFT INTO 12TH AVENUE, INTO PETERVALE SHOPPING CETRE, BACK INTO RIVONIA ROAD, LEFT INTO WITKOPEN ROAD, TURN RIGHT INTO PAULSHOF, BACK INTO WITKOPEN ROAD, TURN LEFT IN WILLIAM NICOL INOT MONTECASINO BOULEVARD, BACK IN WILLIAM NICOL DRIVE, VIA SLOWNS SHOPPING CENTER, BACK INTO WILLIAM NICOL, LEFT INTO KING FISHER STREET, PROCEED INTO DOUGLAS SHOPPING CENTRE, BACK INTO WILLIAM NICOL, LEFT INTO FOURWAY SHOPPING CENTRE, BACK INTO WILLIAM NICOL VIA FOURWAYS GARDEN VIA LONEHILL SHOPPING CENTRE, BACK INTO MAIN ROAD, LEFT INTO WITKOPEN, LEFT INTO SUNNINGHILL BUSINESS PARK, TURN BACK WITH NANYUKA STREET INTO BOWLING STREET INTO GALOR MANOR, INTO GALOR MANOR SHOPPING CENTRE, LEFT INTO KELVIN DRIVE, INTO WOODMEAD SHOPPING CENTRE, LEFT INTO MAIN PRETORIA ROAD, INTO GIBSON DRIVE, INTO BARKLEY SHOPPING CENTRE, INTO KELVIN SHOPPING CENTRE, BACK INTO MAIN PRETORIA, INTO WOODLANDS DRIVE, LEFT INTO BOWLING STREET, INTO KRAMERVILLE CBD AREA, INTO CATHRINE STREET, RIGHT INTO 5TH STREET TAXI RANK

RETURN WITH THE SAME ROUTE AS ABOVE IN REVERSE

7.1.1.2. JOHANNESBURG PARK CENTRAL TAXI RANK/JACK MINCER (Origin), BRYANSTON TEMPORARY ALLOCATED TAXI RANK (Destination) - GPCOJATA0317(1001KS1001L000051461)FROM JOHANNESBURG PARK CENTRAL TAXI RANK, TURN LEFT INTO TWIST STREET, INTO EMPIRE ROAD, RIGHT INTO JAN SMUTS AVENUE, RIGHT INTO WILLIAM NICOL HIGHWAY, INTO BRYANSTON SHOPPING CENTRE TEMPORARY ALLOCATED TAXI RANK AT CORNER HOBART ROAD AND WILLIAM NICOL HIGHWAY.

RETURN: INTO WILLIAM NICOL, VIA SILOWNS BACK INT WILLIAM NICOL, INTO JAN SMUTS, LEFT INTO EMPIRE, RIGHT INTO CLAIM STREET, AND RIGHT INTO PLEIN STREET INTO PARK CENTRAL.

7.1.1.3. JOHANNESBURG PARK CENTRAL TAXI RANK/JACK MINCER (Origin), WATERFRONT/AVENTURA GOLF MAIN TAXI RANK (Destination) - GPCOJATA0318(1001KS1001L100051460)FROM JOHANNESBURG PARK CENTRAL TAXI RANK, LEFT INTO TWIST, PROCEED TO CLAREDON PLACE, PROCEED TO EMPIRE ROAD, RIGHT INTO JAN SMUTS, LEFT INTO REPUBLIC ROAD, LEFT INTO WATER FRONT SHOPPING CENTRE (AVENTURA GOLF MAIN TAXI RANK).

RETURN: THE SAME ROUTE IN REVERSE UP TO EMPIRE ROAD, RIGHT INTO CLAREDON PLACE, RIGHT INTO CLAIM STREET, RIGHT INTO PLEIN STREETINTO JACK MINCER TAXI RANK

7.1.1.4. JOHANNESBURG PARK CENTRAL TAXI RANK/JACK MINCER (Origin), SANDTON MAIN TAXI RANK @ 5TH STREET (Destination) - GPCOJATA0329(1001KS1001KU00051458)FROM JOHANNESBURG PARK CENTRAL TAXI RANK, LEFT INTO TWIST STREET, RIGHT CLARENDON PLACE, PROCEED TO LOUIS BOTHA, LEFT HOUGHTON DRIVE, PROCEED TO JOE SLOVO DRIVE TURN INTO RIGHT 2ND STREET, LEFT INTO WEST STREET, PROCEED INTO CENTRAL STREET, RIGHT INTO KRUGER STREET, LEFT INTO ATHOL OAKLANDS, VIA BERNAM, LEFT INTO CORLETT DRIVE, RIGHT INTO RUDD, VIA ILLOVO, INTO RIVONIA ROAD, LEFT INTO WITKOPPEN, INTO CAMBRIDGE ROAD IN PETERVALE. BACK TO SANDTON MAIN TAXI RANK AT 5TH STREET AND BACK IN THE SAME ROUTE IN REVERSE.

7.1.1.5. JOHANNESBURG PARK CENTRAL TAXI RANK/JACK MINCER (Origin), RANDBURG MAIN TAXI RANK @

HOMESTEAD ROAD (Destination) - GPCOJATA0325(1001KS1001L700051457)FROM JOHANNESBURG PARK CENTRAL TAXI RANK, LEFT INTO TWIST STREET PROCEED INTO EMPIRE ROAD, RIGHT INTO JAN SMUTS AVENUE, LEFT INTO RANDBURG TAXI RANK (OFF-LOAD), BACK INTO JAN SMUTS, RIGHT INTO HENDRICK VERWOERD DRIVE, LEFT INTO HOMESTEAD TAXI RANK (OFF-LOAD), BACK INTO HENDRICK VERWOERD INTO MAIN ROAD, TURN LEFT INTO WILLIAM NICOL, INTO SLOWNS SHOPPING CENTRE, BACK INTO WILLIAM NICOL, RIGHT INTO PETER PLACE, INTO HOMESTEAD TAXI RANK. RETURN WITH THE SAME ROUTE AS ABOVE

7.1.1.6. ALEXANDRA MAIN TAXI RANK @ 15TH AVENUE (Origin), RANDBURG MAIN TAXI RANK @ HOMESTEAD AND HENDRICK VERWOERD DRIVE (Destination) - GPCOJATA0330(1001KI1001LA00051474)FROM 15TH AVENUE TAXI RANK, TURN RIGHT INTO ROOSEVELT, TURN RIGHT WATT STREET, INTO PAN AFRICA TAXI RANK, LEFT INTO 3RD STREET, RIGHT INTO WATT, LEFT INTO MAIN PRETORIA ROAD, TURN RIGHT ARKWRIGHT ROAD, PROCEED INTO KATHRINE STREET, PROCEED TO GRAYSTON DRIVE, TURN RIGHT INTO SANDTON DRIVE, TURN RIGHT INTO WILLIAM NICO, TURN LEFT REPUBLIC ROAD, TURN RIGHT JAN SMUTS AVENUE, LEFT INTO RANDBURG MALL TAXI RANK(OFF-LOAD & PICK- UP), LEFT INTO JAN SMUTS AVENUE, RIGHT INTO HENDRICK VERWOERD DRIVE, LEFT INTO HOMESTEAD TAXI RANK

RETURN: TURN LEFT INTO HENDRIK VERWORED DRIVE, RIGHT INTO PETER PLACE, LEFT INTO THE SHOPPING CENTER, RETURN TO HENDRIK VERWOERD DRIVE, LEFT INTO JAN SMUTS, RIGHT INTO RANBURG MALL TAXI RANK, PICK-UP, TRAVEL BACK WITH THE SAME ROUTE AS ABOVE.

7.1.1.7. JOHANNESBURG PARK CENTRAL TAXI RANK/JACK MINCER (Origin), FOURWAYS SHOPPING CENTRE MAIN TAXI RANK (Destination) - GPCOJATA0338(1001KS1001LE00051466)FROM JOHANNESBURG PARK CENTRAL TAXI RANK/ JACK MINCER, TURN LEFT INTO TWIST STREET, TURN RIGHT INTO CLAREDON PLACE, PROCEED TO LOUIS BOTHA AVENUE, TURN LEFT INTO HOUGHTON DRIVE, PROCEED TO JOE SLOVO DRIVE, INTO N1 NORTH, PROCEED TO BEN SCHOEMAN INTO ROODEPOORT HIGHWAY, TURN LEFT R511 WILLIAM NICOL DRIVE, TURN SLOWNS SHOPPING CENTER, BACK INTO WILLIAM NICOL, LEFT INTO KING FISCHER STREET, INTO DOUGLASDALE SHOPPING CENTRE, BACK INTO WILLIAM NICOL, TURN RIGHT INTO MONTE CASINO BULARVARD, INTO TAXI RANK AT MONTE CASINO (OFF-LOADING & PICK UP PASSENGERS), TURN LEFT INTO WITTENKOPEN ROAD, RIGHT INTO PINELOPE STREET, INTO FOURWAYS CROSSING SHOPPING CENTRE, LEFT INTO WILLIAM NICOL, INTO GRAIGAVON STREET, INTO FOURWAY SHOPPING CENTRE, OFF-LOADING PASSENGERS), PROCEED TO ROOS STREET, TURN RIGHT INTO URANIUM STREET, RIGHT INTO LONEHILL BULAVARD INTO LONHILLE SHOPPING CENTRE, INTO TAXI LOADING BAY,

RETURN JOURNEY:

TURN RIGHT INTO LONEHILLE BOULEVARD, TURN LEFT INTO MAIN ROAD LEFT INTO ZINNIA ROAD INTO CASTLE KAYALAMI. BACK INTO MAIN ROAD. TURN RIGHT INTO WITKOPPEN ROAD, RIGHT INTO WILLIAM NICOL, AND LEFT INTO GRAIGAVON INTO FOURWAYS TAXI RANK. BACK TO JOHANNESBURG USING THE SAME ROUTE.

7.1.1.8. JOHANNESBURG PARK CENTRAL TAXI RANK/JACK MINCER (Origin), SANDTON MAIN TAXI RANK @ 5TH STREET (Destination) - GPCOJATA0328(1001KS1001KU00051467)FROM JOHANNESBURG PARK CENTRAL TAXI RANK/ JACK MINCER, TURN LEFT INTO TWIST, TURN RIGHT INTO CLARENDEN PLACE, PROCEED TO LOUIS BOTHA AVENUE, LEFT INTO HOUGHTON DRIVE INTO JOE SLOVO DRIVE, TURN RIGHT INTO NEWTON ROAD, TURN LEFT WEST STREET, PROCEED STRAIGHT INTO CENTRAL STREET. TURN RIGHT INTO PRETORIA STREET VIA OAKLANDS, LEFT INTO KRUGER STREET, TURN LEFT INTO ATHOL OAKLANDS ROADS VIA BERNAM, TURN LEFT INTO CENTRAL AVENUE, TURN RIGHT INTO RIVONIA ROAD. LEFT INTO SANDTON TAXI RANK, BACK INTO RIVONIA ROAD, TURN LEFT INTO GRAYSTON DRIVE, TURN RIGHT INTO 11TH STREET IN BENMORE. VIA PARKMORE BUS AND TAXI TERMINAL , PROCEED TO PARKMORE GARDERNS, TURN RIGHT INTO OLYMPIA AVENUE, PROCEED INTO COLERAINE DRIVE TURN LEFT INTO BALLYCLARE DRIVE, RIGHT INTO RIVER CLUB SHOPPING CETRE, LFET INTO COLERAINE DRIVE, TURN LEFT INTO SUMMIT DRIVE INTO RIVERSIDE SHOPING CENTRE, BACK INTO BRYNSTON DRIVE, BACK INTO SUMMIT DRIVE VIA MORNING SHOPPING CENTRE, PROCEED TO MORNING SIDE MANOR, BACK INTO RIVONIA ROAD, RIGHT INTO RIVONIA BOULERVARD, LEFT INTO 12TH STREET, PETER VALE BACK INTO RIVONIA ROAD, LEFT INTO WITKOPEN R564. LEFT INTO CAMBRIDGE BUSINESS PARK, INTO CAMBRIDGE ROAD INTO PETER VALE, TURN RIGHT INTO PAULSHOF PROCEED TO UMHLANGA AVENUE, LEFT INTO WITKOPEN ROAD(R564), LEFT INTO RIVONIA ROAD, PROCEED TO LEEUKOP GOLF COURSE.RETURN TO LEEUKOP ROAD INTO THE SHOPPING CENTER, INTO RIVONIA ROAD, LEFT INTO WITKOPEN, LEFT INTO NANYUKI ROAD INT SUNNINGHILL BUSINNES PARK, BACK INTO NANYUKI ROAD INTO BOLLING AVENUE, INTO GALOR MANOR, RIGHT INTO GALOR MANOR SHOPPING CENTER, BACK INTO BOLLING ROAD, STRAIGHT INTO KRAMER VILLE CBD AREA, PROCEED TO CATHRINE STREET, INTO 5TH STREET TAXI RANK IN SANDTON.

7.1.1.9. RANDBURG MALL TAXI RANK @ JAN SMUTS & HENDRICK VERWOERD DRIVE (Origin), JOHANNESBURG PARK CENTRAL TAXI RANK/JACK MINCER (Destination) - GPCOJATA0340(1001L81001KS00051471)FROM RANDBURG MALL TAXI RANK AT JAN SMUTS AND HENDRICK VERWOERD AVENUES, TURN RIGHT INTO JAN SMUTS AVENUE, LEFT INTO WELLS AVENUE, PROCEED INTO MAIN AVENUE, RIGHT INTO 4TH AVENUE, PROCEED INTO 7TH AVENUE, LEFT INTO NEW TOWN AVENUE, VIA KILLARNEY, RIGHT INTO JOE SLOVO DRIVE, PROCEED INTO HOUGHTON DRIVE, RIGHT INTO LOUIS BOTHA AVENUE, TURN LEFT INTO CLAIM STREET, TURN RIGHT INTO PLEIN STREET INTO JACK MINCER/PARK CENTRAL TAXI RANK.

RETURN JOURNEY: LEFT INTO TWIST STREET, RIGHT INTO CLAREDON PLACE, THEN FOLLOW THE ROUTE AS ABOVE.

1) AOGPGP0110463 2) T BUTHELEZI 55	3) 16 VARTY STREET, DUNCANVILLE, VEREENIGING,
7	1939 ALEXANDRA TAXI ASSOCIATION
 not available New OL New OL 	5) 1 x 14 (Seating) Gazette Number: GPGWR294(NEW APPL) (30 Jun 2017)

7.1.) Proposed List of Routes

- 7.1.1.) Minibus taxi-type service
- 7.1.1.1. RANDBURG MALL TAXI RANK @ JAN SMUTS & HENDRICK VERWOERD DRIVE (Origin), JOHANNESBURG PARK CENTRAL TAXI RANK/JACK MINCER (Destination) - GPCOJATA0340(1001L81001KS00051471)FROM RANDBURG MALL TAXI RANK AT JAN SMUTS AND HENDRICK VERWOERD AVENUES, TURN RIGHT INTO JAN SMUTS AVENUE, LEFT INTO WELLS AVENUE, PROCEED INTO MAIN AVENUE, RIGHT INTO 4TH AVENUE, PROCEED INTO 7TH AVENUE, LEFT INTO NEW TOWN AVENUE, VIA KILLARNEY, RIGHT INTO JOE SLOVO DRIVE, PROCEED INTO HOUGHTON DRIVE, RIGHT INTO LOUIS BOTHA AVENUE, TURN LEFT INTO CLAIM STREET, TURN RIGHT INTO PLEIN STREET INTO JACK MINCER/PARK CENTRAL TAXI RANK.

RETURN JOURNEY: LEFT INTO TWIST STREET, RIGHT INTO CLAREDON PLACE, THEN FOLLOW THE ROUTE AS ABOVE.

- 7.1.1.2. JOHANNESBURG PARK CENTRAL TAXI RANK/JACK MINCER (Origin), SANDTON MAIN TAXI RANK @ 5TH STREET (Destination) - GPCOJATA0328(1001KS1001KU00051467)FROM JOHANNESBURG PARK CENTRAL TAXI RANK/ JACK MINCER, TURN LEFT INTO TWIST, TURN RIGHT INTO CLARENDEN PLACE, PROCEED TO LOUIS BOTHA AVENUE, LEFT INTO HOUGHTON DRIVE INTO JOE SLOVO DRIVE, TURN RIGHT INTO NEWTON ROAD, TURN LEFT WEST STREET, PROCEED STRAIGHT INTO CENTRAL STREET. TURN RIGHT INTO PRETORIA STREET VIA OAKLANDS, LEFT INTO KRUGER STREET, TURN LEFT INTO ATHOL OAKLANDS ROADS VIA BERNAM, TURN LEFT INTO CENTRAL AVENUE, TURN RIGHT INTO RIVONIA ROAD. LEFT INTO SANDTON TAXI RANK, BACK INTO RIVONIA ROAD, TURN LEFT INTO GRAYSTON DRIVE, TURN RIGHT INTO 11TH STREET IN BENMORE. VIA PARKMORE BUS AND TAXI TERMINAL, PROCEED TO PARKMORE GARDERNS, TURN RIGHT INTO OLYMPIA AVENUE, PROCEED INTO COLERAINE DRIVE TURN LEFT INTO BALLYCLARE DRIVE, RIGHT INTO RIVER CLUB SHOPPING CETRE, LFET INTO COLERAINE DRIVE, TURN LEFT INTO SUMMIT DRIVE INTO RIVERSIDE SHOPING CENTRE, BACK INTO BRYNSTON DRIVE, BACK INTO SUMMIT DRIVE VIA MORNING SHOPPING CENTRE, PROCEED TO MORNING SIDE MANOR, BACK INTO RIVONIA ROAD, RIGHT INTO RIVONIA BOULERVARD, LEFT INTO 12TH STREET, PETER VALE BACK INTO RIVONIA ROAD, LEFT INTO WITKOPEN, R564, LEFT INTO CAMBRIDGE BUSINESS PARK, INTO CAMBRIDGE ROAD INTO PETER VALE, TURN RIGHT INTO PAULSHOF PROCEED TO UMHLANGA AVENUE, LEFT INTO WITKOPEN ROAD(R564), LEFT INTO RIVONIA ROAD, PROCEED TO LEEUKOP GOLF COURSE.RETURN TO LEEUKOP ROAD INTO THE SHOPPING CENTER, INTO RIVONIA ROAD, LEFT INTO WITKOPEN, LEFT INTO NANYUKI ROAD INT SUNNINGHILL BUSINNES PARK, BACK INTO NANYUKI ROAD INTO BOLLING AVENUE, INTO GALOR MANOR, RIGHT INTO GALOR MANOR SHOPPING CENTER, BACK INTO BOLLING ROAD, STRAIGHT INTO KRAMER VILLE CBD AREA, PROCEED TO CATHRINE STREET, INTO 5TH STREET TAXI RANK IN SANDTON.
- 7.1.1.3. JOHANNESBURG PARK CENTRAL TAXI RANK/JACK MINCER (Origin), FOURWAYS SHOPPING CENTRE MAIN TAXI RANK (Destination) - GPCOJATA0338(1001KS1001LE00051466)FROM JOHANNESBURG PARK CENTRAL TAXI RANK/ JACK MINCER, TURN LEFT INTO TWIST STREET, TURN RIGHT INTO CLAREDON PLACE, PROCEED TO LOUIS BOTHA AVENUE, TURN LEFT INTO HOUGHTON DRIVE, PROCEED TO JOE SLOVO DRIVE, INTO N1 NORTH, PROCEED TO BEN SCHOEMAN INTO ROODEPOORT HIGHWAY, TURN LEFT R511 WILLIAM NICOL DRIVE, TURN SLOWNS SHOPPING CENTER, BACK INTO WILLIAM NICOL, LEFT INTO KING FISCHER STREET, INTO DOUGLASDALE SHOPPING CENTRE, BACK INTO WILLIAM NICOL, TURN RIGHT INTO MONTE CASINO BULARVARD, INTO TAXI RANK AT MONTE CASINO (OFF-LOADING & PICK UP PASSENGERS), TURN LEFT INTO WITTENKOPEN ROAD, RIGHT INTO PINELOPE STREET, INTO FOURWAYS CROSSING SHOPPING CENTRE, LEFT INTO WILLIAM NICOL, INTO GRAIGAVON STREET, INTO FOURWAY SHOPPING CENTRE (OFF-LOADING PASSENGERS), PROCEED TO ROOS STREET, TURN RIGHT INTO URANIUM STREET, RIGHT INTO LONEHILL BULAVARD INTO LONHILLE SHOPPING CENTRE, INTO TAXI LOADING BAY,

RETURN JOURNEY:

TURN RIGHT INTO LONEHILLE BOULEVARD, TURN LEFT INTO MAIN ROAD LEFT INTO ZINNIA ROAD INTO CASTLE KAYALAMI. BACK INTO MAIN ROAD. TURN RIGHT INTO WITKOPPEN ROAD, RIGHT INTO WILLIAM NICOL, AND LEFT INTO GRAIGAVON INTO FOURWAYS TAXI RANK. BACK TO JOHANNESBURG USING THE SAME ROUTE.

7.1.1.4. ALEXANDRA MAIN TAXI RANK @ 15TH AVENUE (Origin), RANDBURG MAIN TAXI RANK @ HOMESTEAD AND HENDRICK VERWOERD DRIVE (Destination) - GPCOJATA0330(1001KI1001LA00051474)FROM 15TH AVENUE TAXI RANK, TURN RIGHT INTO ROOSEVELT, TURN RIGHT WATT STREET, INTO PAN AFRICA TAXI RANK, LEFT INTO 3RD STREET, RIGHT INTO WATT, LEFT INTO MAIN PRETORIA ROAD, TURN RIGHT ARKWRIGHT ROAD, PROCEED INTO KATHRINE STREET, PROCEED TO GRAYSTON DRIVE, TURN RIGHT INTO SANDTON DRIVE, TURN RIGHT INTO WILLIAM NICO, TURN LEFT REPUBLIC ROAD, TURN RIGHT JAN SMUTS AVENUE, LEFT INTO RANDBURG MALL TAXI RANK(OFF-LOAD & PICK- UP), LEFT INTO JAN SMUTS AVENUE, RIGHT INTO HENDRICK VERWOERD DRIVE, LEFT INTO HOMESTEAD TAXI RANK

RETURN: TURN LEFT INTO HENDRIK VERWORED DRIVE, RIGHT INTO PETER PLACE, LEFT INTO THE SHOPPING CENTER, RETURN TO HENDRIK VERWOERD DRIVE, LEFT INTO JAN SMUTS, RIGHT INTO RANBURG MALL TAXI RANK, PICK-UP, TRAVEL BACK WITH THE SAME ROUTE AS ABOVE.

- 7.1.1.5. JOHANNESBURG PARK CENTRAL TAXI RANK/JACK MINCER (Origin), RANDBURG MAIN TAXI RANK @ HOMESTEAD ROAD (Destination) - GPCOJATA0325(1001KS1001L700051457)FROM JOHANNESBURG PARK CENTRAL TAXI RANK, LEFT INTO TWIST STREET PROCEED INTO EMPIRE ROAD, RIGHT INTO JAN SMUTS AVENUE, LEFT INTO RANDBURG TAXI RANK (OFF-LOAD), BACK INTO JAN SMUTS, RIGHT INTO HENDRICK VERWOERD DRIVE, LEFT INTO HOMESTEAD TAXI RANK (OFF-LOAD), BACK INTO HENDRICK VERWOERD INTO MAIN ROAD, TURN LEFT INTO WILLIAM NICOL, INTO SLOWNS SHOPPING CENTRE, BACK INTO WILLIAM NICOL, RIGHT INTO PETER PLACE, INTO HOMESTEAD TAXI RANK. RETURN WITH THE SAME ROUTE AS ABOVE
- 7.1.1.6. ALEXANDRA MAIN TAXI RANK @ 15TH AVENUE (Origin), SANDTON MAIN TAXI RANK @ 5TH STREET (Destination) - GPCOJATA0331(1001KI1001KU00051436)FROM ALEXANDRA MAIN TAXI RANK @ 15TH AVENUE, TURN RIGHT INTO ROOSEVELDT, RIGHT INTO WATT STREET, INTO PAN AFRICA TAXI RANK, LEFT INTO 3RD STREET, TURN RIGHT INTO WATT STREET, LEFT INTO MAIN PRETORIA ROAD, TURN RIGHT ARKWRITE ROAD, PROCEED TO GRAYSTON DRIVE, TURN LEFT INTO KATHERINE STREET, TURN RIGHT INTO 5TH STREET TAXI RANK, LEFT INTO RIVONIA ROAD, TURN LEFT INTO WEST STREET, LEFT INTO GRAYSTON DRIVE, TURN RIGHT INTO 11TH AVENUE IN BENMORE, PROCEED INTO PARKMORE BUS TAXI TERMINALS, PROCEED TO PARKMORE GARDEN, TURN RIGHT INTO OLYMPIA AVENUE, PROCEED INTO CALORAIN DRIVE, TURN LEFT INTO BALLYCLARE DRIVE, RIGHT INTO RIVER CLUB SHOPPING CEBTRE, BACK INTO COLORANE DRIVE, LEFT INTO SUMMIT DRIVE, INTO BRYANSTON, TURN RIGHT INTO RIVERSIDE SHOPPING CENTRE, BACK INTO BRYNSTON DRIVE, INTO BRYNSTON SHOPPING CENTRE, BACK INTO BRYSTON DRIVE, INTO SUMMIT DIVE, INTO MORNING SIDE SHOPPING CENTRE, LEFT INTO RIVONIA ROAD VI AMORNING SIDE MANOR, INO RIVONIA BOULEVARD, BACK TO RIVONIA ROAD, LEFT INTO 12TH AVENUE, INTO PETERVALE SHOPPING CETRE, BACK INTO RIVONIA ROAD, LEFT INTO WITKOPEN ROAD, TURN RIGHT INTO PAULSHOF, BACK INTO WITKOPEN ROAD, TURN LEFT IN WILLIAM NICOL INOT MONTECASINO BOULEVARD, BACK IN WILLIAM NICOL DRIVE, VIA SLOWNS SHOPPING CENTER, BACK INTO WILLIAM NICOL, LEFT INTO KING FISHER STREET, PROCEED INTO DOUGLAS SHOPPING CENTRE, BACK INTO WILLIAM NICOL, LEFT INTO FOURWAY SHOPPING CENTRE, BACK INTO WILLIAM NICOL VIA FOURWAYS GARDEN VIA LONEHILL SHOPPING CENTRE, BACK INTO MAIN ROAD, LEFT INTO WITKOPEN. LEFT INTO SUNNINGHILL BUSINESS PARK. TURN BACK WITH NANYUKA STREET INTO BOWLING STREET INTO GALOR MANOR, INTO GALOR MANOR SHOPPING CENTRE, LEFT INTO KELVIN DRIVE, INTO WOODMEAD SHOPPING CENTRE, LEFT INTO MAIN PRETORIA ROAD, INTO GIBSON DRIVE, INTO BARKLEY SHOPPING CENTRE, INTO KELVIN SHOPPING CENTRE, BACK INTO MAIN PRETORIA, INTO WOODLANDS DRIVE, LEFT INTO BOWLING STREET, INTO KRAMERVILLE CBD AREA, INTO CATHRINE STREET, **RIGHT INTO 5TH STREET TAXI RANK**

RETURN WITH THE SAME ROUTE AS ABOVE IN REVERSE

7.1.1.7. JOHANNESBURG PARK CENTRAL TAXI RANK/JACK MINCER (Origin), SANDTON MAIN TAXI RANK @ 5TH STREET (Destination) - GPCOJATA0329(1001KS1001KU00051458)FROM JOHANNESBURG PARK CENTRAL TAXI RANK, LEFT INTO TWIST STREET, RIGHT CLARENDON PLACE, PROCEED TO LOUIS BOTHA, LEFT HOUGHTON DRIVE, PROCEED TO JOE SLOVO DRIVE TURN INTO RIGHT 2ND STREET, LEFT INTO WEST STREET, PROCEED INTO CENTRAL STREET, RIGHT INTO KRUGER STREET, LEFT INTO ATHOL OAKLANDS, VIA BERNAM, LEFT

INTO CORLETT DRIVE, RIGHT INTO RUDD, VIA ILLOVO, INTO RIVONIA ROAD, LEFT INTO WITKOPPEN, INTO CAMBRIDGE ROAD IN PETERVALE. BACK TO SANDTON MAIN TAXI RANK AT 5TH STREET AND BACK IN THE SAME ROUTE IN REVERSE.

7.1.1.8. JOHANNESBURG PARK CENTRAL TAXI RANK/JACK MINCER (Origin), WATERFRONT/AVENTURA GOLF MAIN TAXI RANK (Destination) - GPCOJATA0318(1001KS1001L100051460)FROM JOHANNESBURG PARK CENTRAL TAXI RANK, LEFT INTO TWIST, PROCEED TO CLAREDON PLACE, PROCEED TO EMPIRE ROAD, RIGHT INTO JAN SMUTS, LEFT INTO REPUBLIC ROAD, LEFT INTO WATER FRONT SHOPPING CENTRE (AVENTURA GOLF MAIN TAXI RANK).

RETURN: THE SAME ROUTE IN REVERSE UP TO EMPIRE ROAD, RIGHT INTO CLAREDON PLACE, RIGHT INTO CLAIM STREET, RIGHT INTO PLEIN STREETINTO JACK MINCER TAXI RANK

7.1.1.9. JOHANNESBURG PARK CENTRAL TAXI RANK/JACK MINCER (Origin), BRYANSTON TEMPORARY ALLOCATED TAXI RANK (Destination) - GPCOJATA0317(1001KS1001L000051461)FROM JOHANNESBURG PARK CENTRAL TAXI RANK, TURN LEFT INTO TWIST STREET, INTO EMPIRE ROAD, RIGHT INTO JAN SMUTS AVENUE, RIGHT INTO WILLIAM NICOL HIGHWAY, INTO BRYANSTON SHOPPING CENTRE TEMPORARY ALLOCATED TAXI RANK AT CORNER HOBART ROAD AND WILLIAM NICOL HIGHWAY.

RETURN: INTO WILLIAM NICOL, VIA SILOWNS BACK INT WILLIAM NICOL, INTO JAN SMUTS, LEFT INTO EMPIRE, RIGHT INTO CLAIM STREET, AND RIGHT INTO PLEIN STREET INTO PARK CENTRAL.

1) AOGPGP0110463 2) T BUTHELEZI 5508045360085

4) not available New OL

6)

3) 16 VARTY STREET, DUNCANVILLE, VEREENIGING, 1939 ALEXANDRA TAXI ASSOCIATION
5) 1 x 15 (Seating)
Gazette Number: GPGWR294(NEW APPL) (30 Jun 2017)

- 7.1.) Proposed List of Routes
- 7.1.1.) Minibus taxi-type service
- 7.1.1.1. ALEXANDRA MAIN TAXI RANK @ 15TH AVENUE (Origin), RANDBURG MAIN TAXI RANK @ HOMESTEAD AND HENDRICK VERWOERD DRIVE (Destination) - GPCOJATA0330(1001KI1001LA00051474)FROM 15TH AVENUE TAXI RANK, TURN RIGHT INTO ROOSEVELT, TURN RIGHT WATT STREET, INTO PAN AFRICA TAXI RANK, LEFT INTO 3RD STREET, RIGHT INTO WATT, LEFT INTO MAIN PRETORIA ROAD, TURN RIGHT ARKWRIGHT ROAD, PROCEED INTO KATHRINE STREET, PROCEED TO GRAYSTON DRIVE, TURN RIGHT INTO SANDTON DRIVE, TURN RIGHT INTO WILLIAM NICO, TURN LEFT REPUBLIC ROAD, TURN RIGHT JAN SMUTS AVENUE, LEFT INTO RANDBURG MALL TAXI RANK(OFF-LOAD & PICK- UP), LEFT INTO JAN SMUTS AVENUE, RIGHT INTO HENDRICK VERWOERD DRIVE, LEFT INTO HOMESTEAD TAXI RANK

RETURN: TURN LEFT INTO HENDRIK VERWORED DRIVE, RIGHT INTO PETER PLACE, LEFT INTO THE SHOPPING CENTER, RETURN TO HENDRIK VERWOERD DRIVE, LEFT INTO JAN SMUTS, RIGHT INTO RANBURG MALL TAXI RANK, PICK-UP, TRAVEL BACK WITH THE SAME ROUTE AS ABOVE.

7.1.1.2. RANDBURG MALL TAXI RANK @ JAN SMUTS & HENDRICK VERWOERD DRIVE (Origin), JOHANNESBURG PARK CENTRAL TAXI RANK/JACK MINCER (Destination) - GPCOJATA0340(1001L81001KS00051471)FROM RANDBURG MALL TAXI RANK AT JAN SMUTS AND HENDRICK VERWOERD AVENUES, TURN RIGHT INTO JAN SMUTS AVENUE, LEFT INTO WELLS AVENUE, PROCEED INTO MAIN AVENUE, RIGHT INTO 4TH AVENUE, PROCEED INTO 7TH AVENUE, LEFT INTO NEW TOWN AVENUE, VIA KILLARNEY, RIGHT INTO JOE SLOVO DRIVE, PROCEED INTO HOUGHTON DRIVE, RIGHT INTO LOUIS BOTHA AVENUE, TURN LEFT INTO CLAIM STREET, TURN RIGHT INTO PLEIN STREET INTO JACK MINCER/PARK CENTRAL TAXI RANK.

RETURN JOURNEY: LEFT INTO TWIST STREET, RIGHT INTO CLAREDON PLACE, THEN FOLLOW THE ROUTE AS ABOVE.

7.1.1.3. JOHANNESBURG PARK CENTRAL TAXI RANK/JACK MINCER (Origin), FOURWAYS SHOPPING CENTRE MAIN TAXI RANK (Destination) - GPCOJATA0338(1001KS1001LE00051466)FROM JOHANNESBURG PARK CENTRAL TAXI RANK/ JACK MINCER, TURN LEFT INTO TWIST STREET, TURN RIGHT INTO CLAREDON PLACE, PROCEED TO LOUIS BOTHA AVENUE, TURN LEFT INTO HOUGHTON DRIVE, PROCEED TO JOE SLOVO DRIVE, INTO N1 NORTH, PROCEED TO BEN SCHOEMAN INTO ROODEPOORT HIGHWAY, TURN LEFT R511 WILLIAM NICOL

DRIVE, TURN SLOWNS SHOPPING CENTER, BACK INTO WILLIAM NICOL, LEFT INTO KING FISCHER STREET, INTO DOUGLASDALE SHOPPING CENTRE, BACK INTO WILLIAM NICOL, TURN RIGHT INTO MONTE CASINO BULARVARD, INTO TAXI RANK AT MONTE CASINO (OFF-LOADING & PICK UP PASSENGERS), TURN LEFT INTO WITTENKOPEN ROAD, RIGHT INTO PINELOPE STREET, INTO FOURWAYS CROSSING SHOPPING CENTRE, LEFT INTO WILLIAM NICOL, INTO GRAIGAVON STREET, INTO FOURWAY SHOPPING CENTRE (OFF-LOADING PASSENGERS), PROCEED TO ROOS STREET, TURN RIGHT INTO URANIUM STREET, RIGHT INTO LONEHILL BULAVARD INTO LONHILLE SHOPPING CENTRE, INTO TAXI LOADING BAY,

RETURN JOURNEY:

TURN RIGHT INTO LONEHILLE BOULEVARD, TURN LEFT INTO MAIN ROAD LEFT INTO ZINNIA ROAD INTO CASTLE KAYALAMI. BACK INTO MAIN ROAD. TURN RIGHT INTO WITKOPPEN ROAD, RIGHT INTO WILLIAM NICOL, AND LEFT INTO GRAIGAVON INTO FOURWAYS TAXI RANK. BACK TO JOHANNESBURG USING THE SAME ROUTE.

- 7.1.1.4. JOHANNESBURG PARK CENTRAL TAXI RANK/JACK MINCER (Origin), SANDTON MAIN TAXI RANK @ 5TH STREET (Destination) - GPCOJATA0328(1001KS1001KU00051467)FROM JOHANNESBURG PARK CENTRAL TAXI RANK/ JACK MINCER, TURN LEFT INTO TWIST, TURN RIGHT INTO CLARENDEN PLACE, PROCEED TO LOUIS BOTHA AVENUE, LEFT INTO HOUGHTON DRIVE INTO JOE SLOVO DRIVE, TURN RIGHT INTO NEWTON ROAD, TURN LEFT WEST STREET, PROCEED STRAIGHT INTO CENTRAL STREET. TURN RIGHT INTO PRETORIA STREET VIA OAKLANDS, LEFT INTO KRUGER STREET, TURN LEFT INTO ATHOL OAKLANDS ROADS VIA BERNAM, TURN LEFT INTO CENTRAL AVENUE, TURN RIGHT INTO RIVONIA ROAD. LEFT INTO SANDTON TAXI RANK, BACK INTO RIVONIA ROAD, TURN LEFT INTO GRAYSTON DRIVE, TURN RIGHT INTO 11TH STREET IN BENMORE. VIA PARKMORE BUS AND TAXI TERMINAL, PROCEED TO PARKMORE GARDERNS, TURN RIGHT INTO OLYMPIA AVENUE, PROCEED INTO COLERAINE DRIVE TURN LEFT INTO BALLYCLARE DRIVE, RIGHT INTO RIVER CLUB SHOPPING CETRE, LFET INTO COLERAINE DRIVE, TURN LEFT INTO SUMMIT DRIVE INTO RIVERSIDE SHOPING CENTRE, BACK INTO BRYNSTON DRIVE, BACK INTO SUMMIT DRIVE VIA MORNING SHOPPING CENTRE, PROCEED TO MORNING SIDE MANOR, BACK INTO RIVONIA ROAD, RIGHT INTO RIVONIA BOULERVARD, LEFT INTO 12TH STREET, PETER VALE BACK INTO RIVONIA ROAD, LEFT INTO WITKOPEN, R564, LEFT INTO CAMBRIDGE BUSINESS PARK, INTO CAMBRIDGE ROAD INTO PETER VALE, TURN RIGHT INTO PAULSHOF PROCEED TO UMHLANGA AVENUE, LEFT INTO WITKOPEN ROAD(R564), LEFT INTO RIVONIA ROAD. PROCEED TO LEEUKOP GOLF COURSE.RETURN TO LEEUKOP ROAD INTO THE SHOPPING CENTER, INTO RIVONIA ROAD, LEFT INTO WITKOPEN, LEFT INTO NANYUKI ROAD INT SUNNINGHILL BUSINNES PARK, BACK INTO NANYUKI ROAD INTO BOLLING AVENUE, INTO GALOR MANOR, RIGHT INTO GALOR MANOR SHOPPING CENTER, BACK INTO BOLLING ROAD, STRAIGHT INTO KRAMER VILLE CBD AREA, PROCEED TO CATHRINE STREET, INTO 5TH STREET TAXI RANK IN SANDTON.
- 7.1.1.5. JOHANNESBURG PARK CENTRAL TAXI RANK/JACK MINCER (Origin), BRYANSTON TEMPORARY ALLOCATED TAXI RANK (Destination) - GPCOJATA0317(1001KS1001L000051461)FROM JOHANNESBURG PARK CENTRAL TAXI RANK, TURN LEFT INTO TWIST STREET, INTO EMPIRE ROAD, RIGHT INTO JAN SMUTS AVENUE, RIGHT INTO WILLIAM NICOL HIGHWAY, INTO BRYANSTON SHOPPING CENTRE TEMPORARY ALLOCATED TAXI RANK AT CORNER HOBART ROAD AND WILLIAM NICOL HIGHWAY.

RETURN: INTO WILLIAM NICOL, VIA SILOWNS BACK INT WILLIAM NICOL, INTO JAN SMUTS, LEFT INTO EMPIRE, RIGHT INTO CLAIM STREET, AND RIGHT INTO PLEIN STREET INTO PARK CENTRAL.

7.1.1.6. JOHANNESBURG PARK CENTRAL TAXI RANK/JACK MINCER (Origin), WATERFRONT/AVENTURA GOLF MAIN TAXI RANK (Destination) - GPCOJATA0318(1001KS1001L100051460)FROM JOHANNESBURG PARK CENTRAL TAXI RANK, LEFT INTO TWIST, PROCEED TO CLAREDON PLACE, PROCEED TO EMPIRE ROAD, RIGHT INTO JAN SMUTS, LEFT INTO REPUBLIC ROAD, LEFT INTO WATER FRONT SHOPPING CENTRE (AVENTURA GOLF MAIN TAXI RANK).

RETURN: THE SAME ROUTE IN REVERSE UP TO EMPIRE ROAD, RIGHT INTO CLAREDON PLACE, RIGHT INTO CLAIM STREET, RIGHT INTO PLEIN STREETINTO JACK MINCER TAXI RANK

7.1.1.7. JOHANNESBURG PARK CENTRAL TAXI RANK/JACK MINCER (Origin), SANDTON MAIN TAXI RANK @ 5TH STREET (Destination) - GPCOJATA0329(1001KS1001KU00051458)FROM JOHANNESBURG PARK CENTRAL TAXI RANK, LEFT INTO TWIST STREET, RIGHT CLARENDON PLACE, PROCEED TO LOUIS BOTHA, LEFT HOUGHTON DRIVE, PROCEED TO JOE SLOVO DRIVE TURN INTO RIGHT 2ND STREET, LEFT INTO WEST STREET, PROCEED INTO CENTRAL STREET, RIGHT INTO KRUGER STREET, LEFT INTO ATHOL OAKLANDS, VIA BERNAM, LEFT INTO CORLETT DRIVE, RIGHT INTO RUDD, VIA ILLOVO, INTO RIVONIA ROAD, LEFT INTO WITKOPPEN, INTO CAMBRIDGE ROAD IN PETERVALE. BACK TO SANDTON MAIN TAXI RANK AT 5TH STREET AND BACK IN THE SAME ROUTE IN REVERSE.

7.1.1.8. ALEXANDRA MAIN TAXI RANK @ 15TH AVENUE (Origin), SANDTON MAIN TAXI RANK @ 5TH STREET (Destination) - GPCOJATA0331(1001KI1001KU00051436)FROM ALEXANDRA MAIN TAXI RANK @ 15TH AVENUE, TURN RIGHT INTO ROOSEVELDT, RIGHT INTO WATT STREET, INTO PAN AFRICA TAXI RANK, LEFT INTO 3RD STREET, TURN RIGHT INTO WATT STREET, LEFT INTO MAIN PRETORIA ROAD, TURN RIGHT ARKWRITE ROAD, PROCEED TO GRAYSTON DRIVE, TURN LEFT INTO KATHERINE STREET, TURN RIGHT INTO 5TH STREET TAXI RANK, LEFT INTO RIVONIA ROAD, TURN LEFT INTO WEST STREET, LEFT INTO GRAYSTON DRIVE, TURN RIGHT INTO 11TH AVENUE IN BENMORE, PROCEED INTO PARKMORE BUS TAXI TERMINALS, PROCEED TO PARKMORE GARDEN, TURN RIGHT INTO OLYMPIA AVENUE, PROCEED INTO CALORAIN DRIVE, TURN LEFT INTO BALLYCLARE DRIVE, RIGHT INTO RIVER CLUB SHOPPING CEBTRE, BACK INTO COLORANE DRIVE, LEFT INTO SUMMIT DRIVE, INTO BRYANSTON, TURN RIGHT INTO RIVERSIDE SHOPPING CENTRE, BACK INTO BRYNSTON DRIVE, INTO BRYNSTON SHOPPING CENTRE, BACK INTO BRYSTON DRIVE, INTO SUMMIT DIVE, INTO MORNING SIDE SHOPPING CENTRE, LEFT INTO RIVONIA ROAD VI AMORNING SIDE MANOR, INO RIVONIA BOULEVARD, BACK TO RIVONIA ROAD, LEFT INTO 12TH AVENUE, INTO PETERVALE SHOPPING CETRE, BACK INTO RIVONIA ROAD, LEFT INTO WITKOPEN ROAD, TURN RIGHT INTO PAULSHOF, BACK INTO WITKOPEN ROAD, TURN LEFT IN WILLIAM NICOL INOT MONTECASINO BOULEVARD, BACK IN WILLIAM NICOL DRIVE, VIA SLOWNS SHOPPING CENTER, BACK INTO WILLIAM NICOL, LEFT INTO KING FISHER STREET, PROCEED INTO DOUGLAS SHOPPING CENTRE, BACK INTO WILLIAM NICOL, LEFT INTO FOURWAY SHOPPING CENTRE, BACK INTO WILLIAM NICOL VIA FOURWAYS GARDEN VIA LONEHILL SHOPPING CENTRE, BACK INTO MAIN ROAD. LEFT INTO WITKOPEN, LEFT INTO SUNNINGHILL BUSINESS PARK, TURN BACK WITH NANYUKA STREET INTO BOWLING STREET INTO GALOR MANOR, INTO GALOR MANOR SHOPPING CENTRE, LEFT INTO KELVIN DRIVE, INTO WOODMEAD SHOPPING CENTRE, LEFT INTO MAIN PRETORIA ROAD, INTO GIBSON DRIVE, INTO BARKLEY SHOPPING CENTRE, INTO KELVIN SHOPPING CENTRE, BACK INTO MAIN PRETORIA, INTO WOODLANDS DRIVE, LEFT INTO BOWLING STREET, INTO KRAMERVILLE CBD AREA, INTO CATHRINE STREET, RIGHT INTO 5TH STREET TAXI RANK

RETURN WITH THE SAME ROUTE AS ABOVE IN REVERSE

7.1.1.9. JOHANNESBURG PARK CENTRAL TAXI RANK/JACK MINCER (Origin), RANDBURG MAIN TAXI RANK @ HOMESTEAD ROAD (Destination) - GPCOJATA0325(1001KS1001L700051457)FROM JOHANNESBURG PARK CENTRAL TAXI RANK, LEFT INTO TWIST STREET PROCEED INTO EMPIRE ROAD, RIGHT INTO JAN SMUTS AVENUE, LEFT INTO RANDBURG TAXI RANK (OFF-LOAD), BACK INTO JAN SMUTS, RIGHT INTO HENDRICK VERWOERD DRIVE, LEFT INTO HOMESTEAD TAXI RANK (OFF-LOAD), BACK INTO HENDRICK VERWOERD INTO MAIN ROAD, TURN LEFT INTO WILLIAM NICOL, INTO SLOWNS SHOPPING CENTRE, BACK INTO WILLIAM NICOL, RIGHT INTO PETER PLACE, INTO HOMESTEAD TAXI RANK. RETURN WITH THE SAME ROUTE AS ABOVE

1) AOGPGP0110464 2) T BUTHELEZI 5508045360085

4) not available New OL

6)

 16 VARTY STREET, DUNCANVILLE, VEREENIGING, 1939 ALEXANDRA TAXI ASSOCIATION
 1 x 14 (Seating)
 Gazette Number: GPGWR294(NEW APPL) (30 Jun 2017)

7.1.) Proposed List of Routes

- 7.1.1.) Minibus taxi-type service
- 7.1.1.1. ALEXANDRA MAIN TAXI RANK @ 15TH AVENUE (Origin), SANDTON MAIN TAXI RANK @ 5TH STREET (Destination) - GPCOJATA0331(1001KI1001KU00051436)FROM ALEXANDRA MAIN TAXI RANK @ 15TH AVENUE, TURN RIGHT INTO ROOSEVELDT, RIGHT INTO WATT STREET, INTO PAN AFRICA TAXI RANK, LEFT INTO 3RD STREET, TURN RIGHT INTO WATT STREET, LEFT INTO MAIN PRETORIA ROAD, TURN RIGHT ARKWRITE ROAD, PROCEED TO GRAYSTON DRIVE, TURN LEFT INTO KATHERINE STREET, TURN RIGHT INTO 5TH STREET TAXI RANK, LEFT INTO RIVONIA ROAD, TURN LEFT INTO WEST STREET, LEFT INTO GRAYSTON DRIVE, TURN RIGHT INTO 11TH AVENUE IN BENMORE, PROCEED INTO PARKMORE BUS TAXI TERMINALS, PROCEED TO PARKMORE GARDEN, TURN RIGHT INTO OLYMPIA AVENUE, PROCEED INTO CALORAIN DRIVE, TURN LEFT INTO BALLYCLARE DRIVE, RIGHT INTO RIVER CLUB SHOPPING CEBTRE, BACK INTO COLORANE DRIVE, LEFT INTO SUMMIT DRIVE, INTO BRYANSTON, TURN RIGHT INTO RIVERSIDE SHOPPING CENTRE, BACK INTO BRYNSTON DRIVE, INTO BRYNSTON SHOPPING CENTRE, BACK INTO BRYSTON DRIVE, INTO SUMMIT DIVE INTO MORNING SIDE SHOPPING CENTRE, LEFT INTO RIVONIA ROAD VI AMORNING SIDE MANOR, INO RIVONIA BOULEVARD, BACK TO RIVONIA ROAD, LEFT INTO 12TH AVENUE, INTO PETERVALE SHOPPING CETRE, BACK INTO RIVONIA ROAD, LEFT INTO WITKOPEN ROAD, TURN RIGHT INTO PAULSHOF, BACK INTO WITKOPEN ROAD, TURN LEFT IN WILLIAM NICOL INOT MONTECASINO BOULEVARD, BACK IN WILLIAM NICOL DRIVE, VIA SLOWNS SHOPPING CENTER, BACK INTO WILLIAM NICOL, LEFT INTO KING FISHER STREET, PROCEED INTO DOUGLAS SHOPPING CENTRE, BACK INTO WILLIAM NICOL, LEFT INTO FOURWAY SHOPPING CENTRE, BACK

INTO WILLIAM NICOL VIA FOURWAYS GARDEN VIA LONEHILL SHOPPING CENTRE, BACK INTO MAIN ROAD, LEFT INTO WITKOPEN, LEFT INTO SUNNINGHILL BUSINESS PARK, TURN BACK WITH NANYUKA STREET INTO BOWLING STREET INTO GALOR MANOR, INTO GALOR MANOR SHOPPING CENTRE, LEFT INTO KELVIN DRIVE, INTO WOODMEAD SHOPPING CENTRE, LEFT INTO MAIN PRETORIA ROAD, INTO GIBSON DRIVE, INTO BARKLEY SHOPPING CENTRE, INTO KELVIN SHOPPING CENTRE, BACK INTO MAIN PRETORIA, INTO WOODLANDS DRIVE, LEFT INTO BOWLING STREET, INTO KRAMERVILLE CBD AREA, INTO CATHRINE STREET, RIGHT INTO 5TH STREET TAXI RANK

RETURN WITH THE SAME ROUTE AS ABOVE IN REVERSE

- 7.1.1.2. JOHANNESBURG PARK CENTRAL TAXI RANK/JACK MINCER (Origin), SANDTON MAIN TAXI RANK @ 5TH STREET (Destination) - GPCOJATA0329(1001KS1001KU00051458)FROM JOHANNESBURG PARK CENTRAL TAXI RANK, LEFT INTO TWIST STREET, RIGHT CLARENDON PLACE, PROCEED TO LOUIS BOTHA, LEFT HOUGHTON DRIVE, PROCEED TO JOE SLOVO DRIVE TURN INTO RIGHT 2ND STREET, LEFT INTO WEST STREET, PROCEED INTO CENTRAL STREET, RIGHT INTO KRUGER STREET, LEFT INTO ATHOL OAKLANDS, VIA BERNAM, LEFT INTO CORLETT DRIVE, RIGHT INTO RUDD, VIA ILLOVO, INTO RIVONIA ROAD, LEFT INTO WITKOPPEN, INTO CAMBRIDGE ROAD IN PETERVALE. BACK TO SANDTON MAIN TAXI RANK AT 5TH STREET AND BACK IN THE SAME ROUTE IN REVERSE.
- 7.1.1.3. JOHANNESBURG PARK CENTRAL TAXI RANK/JACK MINCER (Origin), RANDBURG MAIN TAXI RANK @ HOMESTEAD ROAD (Destination) - GPCOJATA0325(1001KS1001L700051457)FROM JOHANNESBURG PARK CENTRAL TAXI RANK, LEFT INTO TWIST STREET PROCEED INTO EMPIRE ROAD, RIGHT INTO JAN SMUTS AVENUE, LEFT INTO RANDBURG TAXI RANK (OFF-LOAD), BACK INTO JAN SMUTS, RIGHT INTO HENDRICK VERWOERD DRIVE, LEFT INTO HOMESTEAD TAXI RANK (OFF-LOAD), BACK INTO HENDRICK VERWOERD INTO MAIN ROAD, TURN LEFT INTO WILLIAM NICOL, INTO SLOWNS SHOPPING CENTRE, BACK INTO WILLIAM NICOL, RIGHT INTO PETER PLACE, INTO HOMESTEAD TAXI RANK. RETURN WITH THE SAME ROUTE AS ABOVE
- 7.1.1.4. JOHANNESBURG PARK CENTRAL TAXI RANK/JACK MINCER (Origin), WATERFRONT/AVENTURA GOLF MAIN TAXI RANK (Destination) - GPCOJATA0318(1001KS1001L100051460)FROM JOHANNESBURG PARK CENTRAL TAXI RANK, LEFT INTO TWIST, PROCEED TO CLAREDON PLACE, PROCEED TO EMPIRE ROAD, RIGHT INTO JAN SMUTS, LEFT INTO REPUBLIC ROAD, LEFT INTO WATER FRONT SHOPPING CENTRE (AVENTURA GOLF MAIN TAXI RANK).

RETURN: THE SAME ROUTE IN REVERSE UP TO EMPIRE ROAD, RIGHT INTO CLAREDON PLACE, RIGHT INTO CLAIM STREET, RIGHT INTO PLEIN STREETINTO JACK MINCER TAXI RANK

- 7.1.1.5. JOHANNESBURG PARK CENTRAL TAXI RANK/JACK MINCER (Origin), SANDTON MAIN TAXI RANK @ 5TH STREET (Destination) - GPCOJATA0328(1001KS1001KU00051467) FROM JOHANNESBURG PARK CENTRAL TAXI RANK/ JACK MINCER, TURN LEFT INTO TWIST, TURN RIGHT INTO CLARENDEN PLACE, PROCEED TO LOUIS BOTHA AVENUE, LEFT INTO HOUGHTON DRIVE INTO JOE SLOVO DRIVE, TURN RIGHT INTO NEWTON ROAD, TURN LEFT WEST STREET, PROCEED STRAIGHT INTO CENTRAL STREET. TURN RIGHT INTO PRETORIA STREET VIA OAKLANDS, LEFT INTO KRUGER STREET, TURN LEFT INTO ATHOL OAKLANDS ROADS VIA BERNAM, TURN LEFT INTO CENTRAL AVENUE, TURN RIGHT INTO RIVONIA ROAD. LEFT INTO SANDTON TAXI RANK, BACK INTO RIVONIA ROAD, TURN LEFT INTO GRAYSTON DRIVE, TURN RIGHT INTO 11TH STREET IN BENMORE. VIA PARKMORE BUS AND TAXI TERMINAL, PROCEED TO PARKMORE GARDERNS, TURN RIGHT INTO OLYMPIA AVENUE, PROCEED INTO COLERAINE DRIVE TURN LEFT INTO BALLYCLARE DRIVE, RIGHT INTO RIVER CLUB SHOPPING CETRE, LFET INTO COLERAINE DRIVE, TURN LEFT INTO SUMMIT DRIVE INTO RIVERSIDE SHOPING CENTRE, BACK INTO BRYNSTON DRIVE, BACK INTO SUMMIT DRIVE VIA MORNING SHOPPING CENTRE, PROCEED TO MORNING SIDE MANOR, BACK INTO RIVONIA ROAD, RIGHT INTO RIVONIA BOULERVARD, LEFT INTO 12TH STREET, PETER VALE BACK INTO RIVONIA ROAD, LEFT INTO WITKOPEN, R564, LEFT INTO CAMBRIDGE BUSINESS PARK, INTO CAMBRIDGE ROAD INTO PETER VALE, TURN RIGHT INTO PAULSHOF PROCEED TO UMHLANGA AVENUE, LEFT INTO WITKOPEN ROAD(R564), LEFT INTO RIVONIA ROAD, PROCEED TO LEEUKOP GOLF COURSE.RETURN TO LEEUKOP ROAD INTO THE SHOPPING CENTER, INTO RIVONIA ROAD, LEFT INTO WITKOPEN, LEFT INTO NANYUKI ROAD INT SUNNINGHILL BUSINNES PARK, BACK INTO NANYUKI ROAD INTO BOLLING AVENUE, INTO GALOR MANOR, RIGHT INTO GALOR MANOR SHOPPING CENTER, BACK INTO BOLLING ROAD, STRAIGHT INTO KRAMER VILLE CBD AREA, PROCEED TO CATHRINE STREET, INTO 5TH STREET TAXI RANK IN SANDTON.
- 7.1.1.6. RANDBURG MALL TAXI RANK @ JAN SMUTS & HENDRICK VERWOERD DRIVE (Origin), JOHANNESBURG PARK CENTRAL TAXI RANK/JACK MINCER (Destination) - GPCOJATA0340(1001L81001KS00051471)FROM RANDBURG MALL TAXI RANK AT JAN SMUTS AND HENDRICK VERWOERD AVENUES, TURN RIGHT INTO JAN SMUTS AVENUE, LEFT INTO WELLS AVENUE, PROCEED INTO MAIN AVENUE, RIGHT INTO 4TH AVENUE, PROCEED

INTO 7TH AVENUE, LEFT INTO NEW TOWN AVENUE, VIA KILLARNEY, RIGHT INTO JOE SLOVO DRIVE, PROCEED INTO HOUGHTON DRIVE, RIGHT INTO LOUIS BOTHA AVENUE, TURN LEFT INTO CLAIM STREET, TURN RIGHT INTO PLEIN STREET INTO JACK MINCER/PARK CENTRAL TAXI RANK.

RETURN JOURNEY: LEFT INTO TWIST STREET, RIGHT INTO CLAREDON PLACE, THEN FOLLOW THE ROUTE AS ABOVE.

7.1.1.7. JOHANNESBURG PARK CENTRAL TAXI RANK/JACK MINCER (Origin), FOURWAYS SHOPPING CENTRE MAIN TAXI RANK (Destination) - GPCOJATA0338(1001KS1001LE00051466)FROM JOHANNESBURG PARK CENTRAL TAXI RANK/ JACK MINCER, TURN LEFT INTO TWIST STREET, TURN RIGHT INTO CLAREDON PLACE, PROCEED TO LOUIS BOTHA AVENUE, TURN LEFT INTO HOUGHTON DRIVE, PROCEED TO JOE SLOVO DRIVE, INTO N1 NORTH, PROCEED TO BEN SCHOEMAN INTO ROODEPOORT HIGHWAY, TURN LEFT R511 WILLIAM NICOL DRIVE, TURN SLOWNS SHOPPING CENTER, BACK INTO WILLIAM NICOL, LEFT INTO KING FISCHER STREET, INTO DOUGLASDALE SHOPPING CENTRE, BACK INTO WILLIAM NICOL, TURN RIGHT INTO MONTE CASINO BULARVARD, INTO TAXI RANK AT MONTE CASINO (OFF-LOADING & PICK UP PASSENGERS), TURN LEFT INTO WITTENKOPEN ROAD, RIGHT INTO PINELOPE STREET, INTO FOURWAYS CROSSING SHOPPING CENTRE, LEFT INTO WILLIAM NICOL, INTO GRAIGAVON STREET, INTO FOURWAY SHOPPING CENTRE, DASSENGERS), PROCEED TO ROOS STREET, TURN RIGHT INTO URANIUM STREET, RIGHT INTO LONEHILL BULAVARD INTO LONHILLE SHOPPING CENTRE, INTO TAXI LOADING BAY,

RETURN JOURNEY:

TURN RIGHT INTO LONEHILLE BOULEVARD, TURN LEFT INTO MAIN ROAD LEFT INTO ZINNIA ROAD INTO CASTLE KAYALAMI. BACK INTO MAIN ROAD. TURN RIGHT INTO WITKOPPEN ROAD, RIGHT INTO WILLIAM NICOL, AND LEFT INTO GRAIGAVON INTO FOURWAYS TAXI RANK. BACK TO JOHANNESBURG USING THE SAME ROUTE.

7.1.1.8. JOHANNESBURG PARK CENTRAL TAXI RANK/JACK MINCER (Origin), BRYANSTON TEMPORARY ALLOCATED TAXI RANK (Destination) - GPCOJATA0317(1001KS1001L000051461)FROM JOHANNESBURG PARK CENTRAL TAXI RANK, TURN LEFT INTO TWIST STREET, INTO EMPIRE ROAD, RIGHT INTO JAN SMUTS AVENUE, RIGHT INTO WILLIAM NICOL HIGHWAY, INTO BRYANSTON SHOPPING CENTRE TEMPORARY ALLOCATED TAXI RANK AT CORNER HOBART ROAD AND WILLIAM NICOL HIGHWAY.

RETURN: INTO WILLIAM NICOL, VIA SILOWNS BACK INT WILLIAM NICOL, INTO JAN SMUTS, LEFT INTO EMPIRE, RIGHT INTO CLAIM STREET, AND RIGHT INTO PLEIN STREET INTO PARK CENTRAL.

7.1.1.9. ALEXANDRA MAIN TAXI RANK @ 15TH AVENUE (Origin), RANDBURG MAIN TAXI RANK @ HOMESTEAD AND HENDRICK VERWOERD DRIVE (Destination) - GPCOJATA0330(1001KI1001LA00051474)FROM 15TH AVENUE TAXI RANK, TURN RIGHT INTO ROOSEVELT, TURN RIGHT WATT STREET, INTO PAN AFRICA TAXI RANK, LEFT INTO 3RD STREET, RIGHT INTO WATT, LEFT INTO MAIN PRETORIA ROAD, TURN RIGHT ARKWRIGHT ROAD, PROCEED INTO KATHRINE STREET, PROCEED TO GRAYSTON DRIVE, TURN RIGHT INTO SANDTON DRIVE, TURN RIGHT INTO WILLIAM NICO, TURN LEFT REPUBLIC ROAD, TURN RIGHT JAN SMUTS AVENUE, LEFT INTO RANDBURG MALL TAXI RANK(OFF-LOAD & PICK- UP), LEFT INTO JAN SMUTS AVENUE, RIGHT INTO HENDRICK VERWOERD DRIVE, LEFT INTO HOMESTEAD TAXI RANK

RETURN: TURN LEFT INTO HENDRIK VERWORED DRIVE, RIGHT INTO PETER PLACE, LEFT INTO THE SHOPPING CENTER, RETURN TO HENDRIK VERWOERD DRIVE, LEFT INTO JAN SMUTS, RIGHT INTO RANBURG MALL TAXI RANK, PICK-UP, TRAVEL BACK WITH THE SAME ROUTE AS ABOVE.

1) AOGPGP0110464 2) T BUTHELEZI 5508045360085

2

4) not available New OL

6)

 16 VARTY STREET, DUNCANVILLE, VEREENIGING, 1939 ALEXANDRA TAXI ASSOCIATION
 1 x 14 (Seating)

Gazette Number: GPGWR294(NEW APPL) (30 Jun 2017)

7.1.) Proposed List of Routes

- 7.1.1.) Minibus taxi-type service
- 7.1.1.1. ALEXANDRA MAIN TAXI RANK @ 15TH AVENUE (Origin), RANDBURG MAIN TAXI RANK @ HOMESTEAD AND HENDRICK VERWOERD DRIVE (Destination) GPCOJATA0330(1001KI1001LA00051474)FROM 15TH AVENUE TAXI

RANK, TURN RIGHT INTO ROOSEVELT, TURN RIGHT WATT STREET, INTO PAN AFRICA TAXI RANK, LEFT INTO 3RD STREET, RIGHT INTO WATT, LEFT INTO MAIN PRETORIA ROAD, TURN RIGHT ARKWRIGHT ROAD, PROCEED INTO KATHRINE STREET, PROCEED TO GRAYSTON DRIVE, TURN RIGHT INTO SANDTON DRIVE, TURN RIGHT INTO WILLIAM NICO, TURN LEFT REPUBLIC ROAD, TURN RIGHT JAN SMUTS AVENUE, LEFT INTO RANDBURG MALL TAXI RANK(OFF-LOAD & PICK- UP), LEFT INTO JAN SMUTS AVENUE, RIGHT INTO HENDRICK VERWOERD DRIVE, LEFT INTO HOMESTEAD TAXI RANK

RETURN: TURN LEFT INTO HENDRIK VERWORED DRIVE, RIGHT INTO PETER PLACE, LEFT INTO THE SHOPPING CENTER, RETURN TO HENDRIK VERWOERD DRIVE, LEFT INTO JAN SMUTS, RIGHT INTO RANBURG MALL TAXI RANK, PICK-UP, TRAVEL BACK WITH THE SAME ROUTE AS ABOVE.

7.1.1.2. RANDBURG MALL TAXI RANK @ JAN SMUTS & HENDRICK VERWOERD DRIVE (Origin), JOHANNESBURG PARK CENTRAL TAXI RANK/JACK MINCER (Destination) - GPCOJATA0340(1001L81001KS00051471)FROM RANDBURG MALL TAXI RANK AT JAN SMUTS AND HENDRICK VERWOERD AVENUES, TURN RIGHT INTO JAN SMUTS AVENUE, LEFT INTO WELLS AVENUE, PROCEED INTO MAIN AVENUE, RIGHT INTO 4TH AVENUE, PROCEED INTO 7TH AVENUE, LEFT INTO NEW TOWN AVENUE, VIA KILLARNEY, RIGHT INTO JOE SLOVO DRIVE, PROCEED INTO HOUGHTON DRIVE, RIGHT INTO LOUIS BOTHA AVENUE, TURN LEFT INTO CLAIM STREET, TURN RIGHT INTO PLEIN STREET INTO JACK MINCER/PARK CENTRAL TAXI RANK.

RETURN JOURNEY: LEFT INTO TWIST STREET, RIGHT INTO CLAREDON PLACE, THEN FOLLOW THE ROUTE AS ABOVE.

- 7.1.1.3. JOHANNESBURG PARK CENTRAL TAXI RANK/JACK MINCER (Origin), SANDTON MAIN TAXI RANK @ 5TH STREET (Destination) - GPCOJATA0328(1001KS1001KU00051467)FROM JOHANNESBURG PARK CENTRAL TAXI RANK/ JACK MINCER, TURN LEFT INTO TWIST, TURN RIGHT INTO CLARENDEN PLACE, PROCEED TO LOUIS BOTHA AVENUE. LEFT INTO HOUGHTON DRIVE INTO JOE SLOVO DRIVE. TURN RIGHT INTO NEWTON ROAD. TURN LEFT WEST STREET, PROCEED STRAIGHT INTO CENTRAL STREET. TURN RIGHT INTO PRETORIA STREET VIA OAKLANDS, LEFT INTO KRUGER STREET, TURN LEFT INTO ATHOL OAKLANDS ROADS VIA BERNAM, TURN LEFT INTO CENTRAL AVENUE, TURN RIGHT INTO RIVONIA ROAD. LEFT INTO SANDTON TAXI RANK, BACK INTO RIVONIA ROAD, TURN LEFT INTO GRAYSTON DRIVE, TURN RIGHT INTO 11TH STREET IN BENMORE. VIA PARKMORE BUS AND TAXI TERMINAL , PROCEED TO PARKMORE GARDERNS, TURN RIGHT INTO OLYMPIA AVENUE, PROCEED INTO COLERAINE DRIVE TURN LEFT INTO BALLYCLARE DRIVE, RIGHT INTO RIVER CLUB SHOPPING CETRE, LFET INTO COLERAINE DRIVE, TURN LEFT INTO SUMMIT DRIVE INTO RIVERSIDE SHOPING CENTRE, BACK INTO BRYNSTON DRIVE, BACK INTO SUMMIT DRIVE VIA MORNING SHOPPING CENTRE, PROCEED TO MORNING SIDE MANOR, BACK INTO RIVONIA ROAD, RIGHT INTO RIVONIA BOULERVARD, LEFT INTO 12TH STREET, PETER VALE BACK INTO RIVONIA ROAD, LEFT INTO WITKOPEN, R564, LEFT INTO CAMBRIDGE BUSINESS PARK, INTO CAMBRIDGE ROAD INTO PETER VALE, TURN RIGHT INTO PAULSHOF PROCEED TO UMHLANGA AVENUE, LEFT INTO WITKOPEN ROAD(R564), LEFT INTO RIVONIA ROAD, PROCEED TO LEEUKOP GOLF COURSE RETURN TO LEEUKOP ROAD INTO THE SHOPPING CENTER, INTO RIVONIA ROAD, LEFT INTO WITKOPEN, LEFT INTO NANYUKI ROAD INT SUNNINGHILL BUSINNES PARK, BACK INTO NANYUKI ROAD INTO BOLLING AVENUE, INTO GALOR MANOR, RIGHT INTO GALOR MANOR SHOPPING CENTER, BACK INTO BOLLING ROAD, STRAIGHT INTO KRAMER VILLE CBD AREA, PROCEED TO CATHRINE STREET, INTO 5TH STREET TAXI RANK IN SANDTON.
- 7.1.1.4. ALEXANDRA MAIN TAXI RANK @ 15TH AVENUE (Origin), SANDTON MAIN TAXI RANK @ 5TH STREET (Destination) - GPCOJATA0331(1001KI1001KU00051436)FROM ALEXANDRA MAIN TAXI RANK @ 15TH AVENUE, TURN RIGHT INTO ROOSEVELDT, RIGHT INTO WATT STREET, INTO PAN AFRICA TAXI RANK, LEFT INTO 3RD STREET, TURN RIGHT INTO WATT STREET, LEFT INTO MAIN PRETORIA ROAD, TURN RIGHT ARKWRITE ROAD, PROCEED TO GRAYSTON DRIVE, TURN LEFT INTO KATHERINE STREET, TURN RIGHT INTO 5TH STREET TAXI RANK, LEFT INTO RIVONIA ROAD, TURN LEFT INTO WEST STREET, LEFT INTO GRAYSTON DRIVE, TURN RIGHT INTO 11TH AVENUE IN BENMORE, PROCEED INTO PARKMORE BUS TAXI TERMINALS, PROCEED TO PARKMORE GARDEN. TURN RIGHT INTO OLYMPIA AVENUE. PROCEED INTO CALORAIN DRIVE. TURN LEFT INTO BALLYCLARE DRIVE, RIGHT INTO RIVER CLUB SHOPPING CEBTRE, BACK INTO COLORANE DRIVE, LEFT INTO SUMMIT DRIVE, INTO BRYANSTON, TURN RIGHT INTO RIVERSIDE SHOPPING CENTRE, BACK INTO BRYNSTON DRIVE, INTO BRYNSTON SHOPPING CENTRE, BACK INTO BRYSTON DRIVE, INTO SUMMIT DIVE, INTO MORNING SIDE SHOPPING CENTRE, LEFT INTO RIVONIA ROAD VI AMORNING SIDE MANOR, INO RIVONIA BOULEVARD, BACK TO RIVONIA ROAD, LEFT INTO 12TH AVENUE, INTO PETERVALE SHOPPING CETRE, BACK INTO RIVONIA ROAD, LEFT INTO WITKOPEN ROAD, TURN RIGHT INTO PAULSHOF, BACK INTO WITKOPEN ROAD, TURN LEFT IN WILLIAM NICOL INOT MONTECASINO BOULEVARD, BACK IN WILLIAM NICOL DRIVE, VIA SLOWNS SHOPPING CENTER, BACK INTO WILLIAM NICOL, LEFT INTO KING FISHER STREET, PROCEED INTO DOUGLAS SHOPPING CENTRE, BACK INTO WILLIAM NICOL, LEFT INTO FOURWAY SHOPPING CENTRE, BACK INTO WILLIAM NICOL VIA FOURWAYS GARDEN VIA LONEHILL SHOPPING CENTRE, BACK INTO MAIN ROAD, LEFT INTO WITKOPEN, LEFT INTO SUNNINGHILL BUSINESS PARK, TURN BACK WITH NANYUKA STREET INTO BOWLING STREET INTO GALOR MANOR, INTO GALOR MANOR SHOPPING CENTRE, LEFT INTO KELVIN DRIVE, INTO WOODMEAD SHOPPING CENTRE, LEFT INTO MAIN PRETORIA ROAD, INTO GIBSON DRIVE, INTO BARKLEY SHOPPING CENTRE, INTO KELVIN SHOPPING CENTRE, BACK INTO MAIN PRETORIA, INTO

WOODLANDS DRIVE, LEFT INTO BOWLING STREET, INTO KRAMERVILLE CBD AREA, INTO CATHRINE STREET, RIGHT INTO 5TH STREET TAXI RANK

RETURN WITH THE SAME ROUTE AS ABOVE IN REVERSE

- 7.1.1.5. JOHANNESBURG PARK CENTRAL TAXI RANK/JACK MINCER (Origin), RANDBURG MAIN TAXI RANK @ HOMESTEAD ROAD (Destination) - GPCOJATA0325(1001KS1001L700051457)FROM JOHANNESBURG PARK CENTRAL TAXI RANK, LEFT INTO TWIST STREET PROCEED INTO EMPIRE ROAD, RIGHT INTO JAN SMUTS AVENUE, LEFT INTO RANDBURG TAXI RANK (OFF-LOAD), BACK INTO JAN SMUTS, RIGHT INTO HENDRICK VERWOERD DRIVE, LEFT INTO HOMESTEAD TAXI RANK (OFF-LOAD), BACK INTO HENDRICK VERWOERD INTO MAIN ROAD, TURN LEFT INTO WILLIAM NICOL, INTO SLOWNS SHOPPING CENTRE, BACK INTO WILLIAM NICOL, RIGHT INTO PETER PLACE, INTO HOMESTEAD TAXI RANK. RETURN WITH THE SAME ROUTE AS ABOVE
- 7.1.1.6. JOHANNESBURG PARK CENTRAL TAXI RANK/JACK MINCER (Origin), WATERFRONT/AVENTURA GOLF MAIN TAXI RANK (Destination) - GPCOJATA0318(1001KS1001L100051460)FROM JOHANNESBURG PARK CENTRAL TAXI RANK, LEFT INTO TWIST, PROCEED TO CLAREDON PLACE, PROCEED TO EMPIRE ROAD, RIGHT INTO JAN SMUTS, LEFT INTO REPUBLIC ROAD, LEFT INTO WATER FRONT SHOPPING CENTRE (AVENTURA GOLF MAIN TAXI RANK).

RETURN: THE SAME ROUTE IN REVERSE UP TO EMPIRE ROAD, RIGHT INTO CLAREDON PLACE, RIGHT INTO CLAIM STREET, RIGHT INTO PLEIN STREETINTO JACK MINCER TAXI RANK

7.1.1.7. JOHANNESBURG PARK CENTRAL TAXI RANK/JACK MINCER (Origin), BRYANSTON TEMPORARY ALLOCATED TAXI RANK (Destination) - GPCOJATA0317(1001KS1001L000051461)FROM JOHANNESBURG PARK CENTRAL TAXI RANK, TURN LEFT INTO TWIST STREET, INTO EMPIRE ROAD, RIGHT INTO JAN SMUTS AVENUE, RIGHT INTO WILLIAM NICOL HIGHWAY, INTO BRYANSTON SHOPPING CENTRE TEMPORARY ALLOCATED TAXI RANK AT CORNER HOBART ROAD AND WILLIAM NICOL HIGHWAY.

RETURN: INTO WILLIAM NICOL, VIA SILOWNS BACK INT WILLIAM NICOL, INTO JAN SMUTS, LEFT INTO EMPIRE, RIGHT INTO CLAIM STREET, AND RIGHT INTO PLEIN STREET INTO PARK CENTRAL.

7.1.1.8. JOHANNESBURG PARK CENTRAL TAXI RANK/JACK MINCER (Origin), FOURWAYS SHOPPING CENTRE MAIN TAXI RANK (Destination) - GPCOJATA0338(1001KS1001LE00051466)FROM JOHANNESBURG PARK CENTRAL TAXI RANK/ JACK MINCER, TURN LEFT INTO TWIST STREET, TURN RIGHT INTO CLAREDON PLACE, PROCEED TO LOUIS BOTHA AVENUE, TURN LEFT INTO HOUGHTON DRIVE, PROCEED TO JOE SLOVO DRIVE, INTO N1 NORTH, PROCEED TO BEN SCHOEMAN INTO ROODEPOORT HIGHWAY, TURN LEFT R511 WILLIAM NICOL DRIVE, TURN SLOWNS SHOPPING CENTER, BACK INTO WILLIAM NICOL, LEFT INTO KING FISCHER STREET, INTO DOUGLASDALE SHOPPING CENTRE, BACK INTO WILLIAM NICOL, TURN RIGHT INTO MONTE CASINO BULARVARD, INTO TAXI RANK AT MONTE CASINO (OFF-LOADING & PICK UP PASSENGERS), TURN LEFT INTO WITTENKOPEN ROAD, RIGHT INTO PINELOPE STREET, INTO FOURWAYS CROSSING SHOPPING CENTRE, LEFT INTO WILLIAM NICOL, INTO GRAIGAVON STREET, INTO FOURWAY SHOPPING CENTRE (OFF-LOADING PASSENGERS), PROCEED TO ROOS STREET, TURN RIGHT INTO URANIUM STREET, RIGHT INTO LONEHILL BULAVARD INTO LONHILLE SHOPPING CENTRE, INTO TAXI LOADING BAY,

RETURN JOURNEY:

TURN RIGHT INTO LONEHILLE BOULEVARD, TURN LEFT INTO MAIN ROAD LEFT INTO ZINNIA ROAD INTO CASTLE KAYALAMI. BACK INTO MAIN ROAD. TURN RIGHT INTO WITKOPPEN ROAD, RIGHT INTO WILLIAM NICOL, AND LEFT INTO GRAIGAVON INTO FOURWAYS TAXI RANK. BACK TO JOHANNESBURG USING THE SAME ROUTE.

1) AOGPGP0110464 2) T BUTHELEZI 5508045360085

3

4) not available New OL

7.1.) Proposed List of Routes

6)

3) 16 VARTY STREET, DUNCANVILLE, VEREENIGING, 1939 ALEXANDRA TAXI ASSOCIATION
5) 1 x 14 (Seating) Gazette Number: GPGWR294(NEW APPL) (30 Jun 2017)

- 7.1.1.) Minibus taxi-type service
- 7.1.1.1. JOHANNESBURG PARK CENTRAL TAXI RANK/JACK MINCER (Origin), SANDTON MAIN TAXI RANK @ 5TH STREET (Destination) - GPCOJATA0328(1001KS1001KU00051467)FROM JOHANNESBURG PARK CENTRAL TAXI RANK/ JACK MINCER, TURN LEFT INTO TWIST, TURN RIGHT INTO CLARENDEN PLACE, PROCEED TO LOUIS BOTHA AVENUE, LEFT INTO HOUGHTON DRIVE INTO JOE SLOVO DRIVE, TURN RIGHT INTO NEWTON ROAD, TURN LEFT WEST STREET, PROCEED STRAIGHT INTO CENTRAL STREET. TURN RIGHT INTO PRETORIA STREET VIA OAKLANDS, LEFT INTO KRUGER STREET, TURN LEFT INTO ATHOL OAKLANDS ROADS VIA BERNAM, TURN LEFT INTO CENTRAL AVENUE, TURN RIGHT INTO RIVONIA ROAD. LEFT INTO SANDTON TAXI RANK, BACK INTO RIVONIA ROAD, TURN LEFT INTO GRAYSTON DRIVE, TURN RIGHT INTO 11TH STREET IN BENMORE. VIA PARKMORE BUS AND TAXI TERMINAL, PROCEED TO PARKMORE GARDERNS, TURN RIGHT INTO OLYMPIA AVENUE, PROCEED INTO COLERAINE DRIVE TURN LEFT INTO BALLYCLARE DRIVE, RIGHT INTO RIVER CLUB SHOPPING CETRE, LFET INTO COLERAINE DRIVE, TURN LEFT INTO SUMMIT DRIVE INTO RIVERSIDE SHOPING CENTRE, BACK INTO BRYNSTON DRIVE, BACK INTO SUMMIT DRIVE VIA MORNING SHOPPING CENTRE, PROCEED TO MORNING SIDE MANOR, BACK INTO RIVONIA ROAD, RIGHT INTO RIVONIA BOULERVARD, LEFT INTO 12TH STREET, PETER VALE BACK INTO RIVONIA ROAD, LEFT INTO WITKOPEN, R564, LEFT INTO CAMBRIDGE BUSINESS PARK, INTO CAMBRIDGE ROAD INTO PETER VALE, TURN RIGHT INTO PAULSHOF PROCEED TO UMHLANGA AVENUE, LEFT INTO WITKOPEN ROAD(R564), LEFT INTO RIVONIA ROAD, PROCEED TO LEEUKOP GOLF COURSE.RETURN TO LEEUKOP ROAD INTO THE SHOPPING CENTER, INTO RIVONIA ROAD, LEFT INTO WITKOPEN, LEFT INTO NANYUKI ROAD INT SUNNINGHILL BUSINNES PARK, BACK INTO NANYUKI ROAD INTO BOLLING AVENUE, INTO GALOR MANOR, RIGHT INTO GALOR MANOR SHOPPING CENTER, BACK INTO BOLLING ROAD, STRAIGHT INTO KRAMER VILLE CBD AREA, PROCEED TO CATHRINE STREET, INTO 5TH STREET TAXI RANK IN SANDTON.
- 7.1.1.2. JOHANNESBURG PARK CENTRAL TAXI RANK/JACK MINCER (Origin), BRYANSTON TEMPORARY ALLOCATED TAXI RANK (Destination) - GPCOJATA0317(1001KS1001L000051461)FROM JOHANNESBURG PARK CENTRAL TAXI RANK, TURN LEFT INTO TWIST STREET, INTO EMPIRE ROAD, RIGHT INTO JAN SMUTS AVENUE, RIGHT INTO WILLIAM NICOL HIGHWAY, INTO BRYANSTON SHOPPING CENTRE TEMPORARY ALLOCATED TAXI RANK AT CORNER HOBART ROAD AND WILLIAM NICOL HIGHWAY.

RETURN: INTO WILLIAM NICOL, VIA SILOWNS BACK INT WILLIAM NICOL, INTO JAN SMUTS, LEFT INTO EMPIRE, RIGHT INTO CLAIM STREET, AND RIGHT INTO PLEIN STREET INTO PARK CENTRAL.

7.1.1.3. RANDBURG MALL TAXI RANK @ JAN SMUTS & HENDRICK VERWOERD DRIVE (Origin), JOHANNESBURG PARK CENTRAL TAXI RANK/JACK MINCER (Destination) - GPCOJATA0340(1001L81001KS00051471)FROM RANDBURG MALL TAXI RANK AT JAN SMUTS AND HENDRICK VERWOERD AVENUES, TURN RIGHT INTO JAN SMUTS AVENUE, LEFT INTO WELLS AVENUE, PROCEED INTO MAIN AVENUE, RIGHT INTO 4TH AVENUE, PROCEED INTO 7TH AVENUE, LEFT INTO NEW TOWN AVENUE, VIA KILLARNEY, RIGHT INTO JOE SLOVO DRIVE, PROCEED INTO HOUGHTON DRIVE, RIGHT INTO LOUIS BOTHA AVENUE, TURN LEFT INTO CLAIM STREET, TURN RIGHT INTO PLEIN STREET INTO JACK MINCER/PARK CENTRAL TAXI RANK.

RETURN JOURNEY: LEFT INTO TWIST STREET, RIGHT INTO CLAREDON PLACE, THEN FOLLOW THE ROUTE AS ABOVE.

7.1.1.4. ALEXANDRA MAIN TAXI RANK @ 15TH AVENUE (Origin), RANDBURG MAIN TAXI RANK @ HOMESTEAD AND HENDRICK VERWOERD DRIVE (Destination) - GPCOJATA0330(1001KI1001LA00051474)FROM 15TH AVENUE TAXI RANK, TURN RIGHT INTO ROOSEVELT, TURN RIGHT WATT STREET, INTO PAN AFRICA TAXI RANK, LEFT INTO 3RD STREET, RIGHT INTO WATT, LEFT INTO MAIN PRETORIA ROAD, TURN RIGHT ARKWRIGHT ROAD, PROCEED INTO KATHRINE STREET, PROCEED TO GRAYSTON DRIVE, TURN RIGHT INTO SANDTON DRIVE, TURN RIGHT INTO WILLIAM NICO, TURN LEFT REPUBLIC ROAD, TURN RIGHT JAN SMUTS AVENUE, LEFT INTO RANDBURG MALL TAXI RANK(OFF-LOAD & PICK- UP), LEFT INTO JAN SMUTS AVENUE, RIGHT INTO HENDRICK VERWOERD DRIVE, LEFT INTO HOMESTEAD TAXI RANK

RETURN: TURN LEFT INTO HENDRIK VERWORED DRIVE, RIGHT INTO PETER PLACE, LEFT INTO THE SHOPPING CENTER, RETURN TO HENDRIK VERWOERD DRIVE, LEFT INTO JAN SMUTS, RIGHT INTO RANBURG MALL TAXI RANK, PICK-UP, TRAVEL BACK WITH THE SAME ROUTE AS ABOVE.

7.1.1.5. ALEXANDRA MAIN TAXI RANK @ 15TH AVENUE (Origin), SANDTON MAIN TAXI RANK @ 5TH STREET (Destination) - GPCOJATA0331(1001KI1001KU00051436)FROM ALEXANDRA MAIN TAXI RANK @ 15TH AVENUE, TURN RIGHT INTO ROOSEVELDT, RIGHT INTO WATT STREET, INTO PAN AFRICA TAXI RANK, LEFT INTO 3RD STREET, TURN RIGHT INTO WATT STREET, LEFT INTO MAIN PRETORIA ROAD, TURN RIGHT ARKWRITE ROAD, PROCEED TO GRAYSTON DRIVE, TURN LEFT INTO KATHERINE STREET, TURN RIGHT INTO 5TH STREET TAXI RANK, LEFT INTO RIVONIA ROAD, TURN LEFT INTO WEST STREET, LEFT INTO GRAYSTON DRIVE, TURN RIGHT INTO 11TH AVENUE IN BENMORE, PROCEED INTO PARKMORE BUS TAXI TERMINALS, PROCEED TO PARKMORE GARDEN, TURN RIGHT INTO OLYMPIA AVENUE, PROCEED INTO CALORAIN DRIVE, TURN LEFT

INTO BALLYCLARE DRIVE, RIGHT INTO RIVER CLUB SHOPPING CEBTRE, BACK INTO COLORANE DRIVE, LEFT INTO SUMMIT DRIVE, INTO BRYANSTON, TURN RIGHT INTO RIVERSIDE SHOPPING CENTRE, BACK INTO BRYNSTON DRIVE, INTO BRYNSTON SHOPPING CENTRE, BACK INTO BRYSTON DRIVE, INTO SUMMIT DIVE, INTO MORNING SIDE SHOPPING CENTRE, LEFT INTO RIVONIA ROAD VI AMORNING SIDE MANOR, INO RIVONIA BOULEVARD, BACK TO RIVONIA ROAD, LEFT INTO 12TH AVENUE, INTO PETERVALE SHOPPING CETRE, BACK INTO RIVONIA ROAD, LEFT INTO WITKOPEN ROAD, TURN RIGHT INTO PAULSHOF, BACK INTO WITKOPEN ROAD, TURN LEFT IN WILLIAM NICOL INOT MONTECASINO BOULEVARD, BACK IN WILLIAM NICOL DRIVE, VIA SLOWNS SHOPPING CENTER, BACK INTO WILLIAM NICOL, LEFT INTO KING FISHER STREET, PROCEED INTO DOUGLAS SHOPPING CENTRE, BACK INTO WILLIAM NICOL, LEFT INTO FOURWAY SHOPPING CENTRE, BACK INTO WILLIAM NICOL VIA FOURWAYS GARDEN VIA LONEHILL SHOPPING CENTRE, BACK INTO MAIN ROAD, LEFT INTO WITKOPEN, LEFT INTO SUNNINGHILL BUSINESS PARK, TURN BACK WITH NANYUKA STREET INTO BOWLING STREET INTO GALOR MANOR, INTO GALOR MANOR SHOPPING CENTRE, LEFT INTO KELVIN DRIVE, INTO WOODMEAD SHOPPING CENTRE, LEFT INTO MAIN PRETORIA ROAD, INTO GIBSON DRIVE, INTO BARKLEY SHOPPING CENTRE, INTO KELVIN SHOPPING CENTRE, BACK INTO MAIN PRETORIA, INTO WOODLANDS DRIVE, LEFT INTO BOWLING STREET, INTO KRAMERVILLE CBD AREA, INTO CATHRINE STREET, **RIGHT INTO 5TH STREET TAXI RANK**

RETURN WITH THE SAME ROUTE AS ABOVE IN REVERSE

- 7.1.1.6. JOHANNESBURG PARK CENTRAL TAXI RANK/JACK MINCER (Origin), RANDBURG MAIN TAXI RANK @ HOMESTEAD ROAD (Destination) - GPCOJATA0325(1001KS1001L700051457)FROM JOHANNESBURG PARK CENTRAL TAXI RANK, LEFT INTO TWIST STREET PROCEED INTO EMPIRE ROAD, RIGHT INTO JAN SMUTS AVENUE, LEFT INTO RANDBURG TAXI RANK (OFF-LOAD), BACK INTO JAN SMUTS, RIGHT INTO HENDRICK VERWOERD DRIVE, LEFT INTO HOMESTEAD TAXI RANK (OFF-LOAD), BACK INTO HENDRICK VERWOERD INTO MAIN ROAD, TURN LEFT INTO WILLIAM NICOL, INTO SLOWNS SHOPPING CENTRE, BACK INTO WILLIAM NICOL, RIGHT INTO PETER PLACE, INTO HOMESTEAD TAXI RANK. RETURN WITH THE SAME ROUTE AS ABOVE
- 7.1.1.7. JOHANNESBURG PARK CENTRAL TAXI RANK/JACK MINCER (Origin), SANDTON MAIN TAXI RANK @ 5TH STREET (Destination) - GPCOJATA0329(1001KS1001KU00051458)FROM JOHANNESBURG PARK CENTRAL TAXI RANK, LEFT INTO TWIST STREET, RIGHT CLARENDON PLACE, PROCEED TO LOUIS BOTHA, LEFT HOUGHTON DRIVE, PROCEED TO JOE SLOVO DRIVE TURN INTO RIGHT 2ND STREET, LEFT INTO WEST STREET, PROCEED INTO CENTRAL STREET, RIGHT INTO KRUGER STREET, LEFT INTO ATHOL OAKLANDS, VIA BERNAM, LEFT INTO CORLETT DRIVE, RIGHT INTO RUDD, VIA ILLOVO, INTO RIVONIA ROAD, LEFT INTO WITKOPPEN, INTO CAMBRIDGE ROAD IN PETERVALE. BACK TO SANDTON MAIN TAXI RANK AT 5TH STREET AND BACK IN THE SAME ROUTE IN REVERSE.
- 7.1.1.8. JOHANNESBURG PARK CENTRAL TAXI RANK/JACK MINCER (Origin), WATERFRONT/AVENTURA GOLF MAIN TAXI RANK (Destination) - GPCOJATA0318(1001KS1001L100051460)FROM JOHANNESBURG PARK CENTRAL TAXI RANK, LEFT INTO TWIST, PROCEED TO CLAREDON PLACE, PROCEED TO EMPIRE ROAD, RIGHT INTO JAN SMUTS, LEFT INTO REPUBLIC ROAD, LEFT INTO WATER FRONT SHOPPING CENTRE (AVENTURA GOLF MAIN TAXI RANK).

RETURN: THE SAME ROUTE IN REVERSE UP TO EMPIRE ROAD, RIGHT INTO CLAREDON PLACE, RIGHT INTO CLAIM STREET, RIGHT INTO PLEIN STREETINTO JACK MINCER TAXI RANK

7.1.1.9. JOHANNESBURG PARK CENTRAL TAXI RANK/JACK MINCER (Origin), FOURWAYS SHOPPING CENTRE MAIN TAXI RANK (Destination) - GPCOJATA0338(1001KS1001LE00051466)FROM JOHANNESBURG PARK CENTRAL TAXI RANK/ JACK MINCER, TURN LEFT INTO TWIST STREET, TURN RIGHT INTO CLAREDON PLACE, PROCEED TO LOUIS BOTHA AVENUE, TURN LEFT INTO HOUGHTON DRIVE, PROCEED TO JOE SLOVO DRIVE, INTO N1 NORTH, PROCEED TO BEN SCHOEMAN INTO ROODEPOORT HIGHWAY, TURN LEFT R511 WILLIAM NICOL DRIVE, TURN SLOWNS SHOPPING CENTER, BACK INTO WILLIAM NICOL, LEFT INTO KING FISCHER STREET, INTO DOUGLASDALE SHOPPING CENTRE, BACK INTO WILLIAM NICOL, TURN RIGHT INTO MONTE CASINO BULARVARD, INTO TAXI RANK AT MONTE CASINO (OFF-LOADING & PICK UP PASSENGERS), TURN LEFT INTO WITTENKOPEN ROAD, RIGHT INTO PINELOPE STREET, INTO FOURWAYS CROSSING SHOPPING CENTRE, LEFT INTO WILLIAM NICOL, INTO GRAIGAVON STREET, INTO FOURWAY SHOPPING CENTRE (OFF-LOADING PASSENGERS), PROCEED TO ROOS STREET, TURN RIGHT INTO URANIUM STREET, RIGHT INTO LONEHILL BULAVARD INTO LONHILLE SHOPPING CENTRE, INTO TAXI LOADING BAY,

RETURN JOURNEY:

TURN RIGHT INTO LONEHILLE BOULEVARD, TURN LEFT INTO MAIN ROAD LEFT INTO ZINNIA ROAD INTO CASTLE KAYALAMI. BACK INTO MAIN ROAD. TURN RIGHT INTO WITKOPPEN ROAD, RIGHT INTO WILLIAM NICOL, AND LEFT INTO GRAIGAVON INTO FOURWAYS TAXI RANK. BACK TO JOHANNESBURG USING THE

SAME ROUTE.

7	2) T BUTHELEZI 5508045360085	<i>,</i>	1939 ALEXANDI	EET, DUNCANVILLE, VEREENIGING, RA TAXI ASSOCIATION
not available	New OL	5)	1 x 15 (Seating)	
6)		Gaz	zette Number:	GPGWR294(NEW APPL) (30 Jun 2017)

- 7.1.) Proposed List of Routes
- 7.1.1.) Minibus taxi-type service
- 7.1.1.1. ALEXANDRA MAIN TAXI RANK @ 15TH AVENUE (Origin), SANDTON MAIN TAXI RANK @ 5TH STREET (Destination) - GPCOJATA0331(1001KI1001KU00051436)FROM ALEXANDRA MAIN TAXI RANK @ 15TH AVENUE, TURN RIGHT INTO ROOSEVELDT, RIGHT INTO WATT STREET, INTO PAN AFRICA TAXI RANK, LEFT INTO 3RD STREET, TURN RIGHT INTO WATT STREET, LEFT INTO MAIN PRETORIA ROAD, TURN RIGHT ARKWRITE ROAD, PROCEED TO GRAYSTON DRIVE, TURN LEFT INTO KATHERINE STREET, TURN RIGHT INTO 5TH STREET TAXI RANK, LEFT INTO RIVONIA ROAD, TURN LEFT INTO WEST STREET, LEFT INTO GRAYSTON DRIVE, TURN RIGHT INTO 11TH AVENUE IN BENMORE, PROCEED INTO PARKMORE BUS TAXI TERMINALS, PROCEED TO PARKMORE GARDEN, TURN RIGHT INTO OLYMPIA AVENUE, PROCEED INTO CALORAIN DRIVE, TURN LEFT INTO BALLYCLARE DRIVE, RIGHT INTO RIVER CLUB SHOPPING CEBTRE, BACK INTO COLORANE DRIVE, LEFT INTO SUMMIT DRIVE, INTO BRYANSTON, TURN RIGHT INTO RIVERSIDE SHOPPING CENTRE, BACK INTO BRYNSTON DRIVE, INTO BRYNSTON SHOPPING CENTRE, BACK INTO BRYSTON DRIVE, INTO SUMMIT DIVE. INTO MORNING SIDE SHOPPING CENTRE, LEFT INTO RIVONIA ROAD VI AMORNING SIDE MANOR, INO RIVONIA BOULEVARD, BACK TO RIVONIA ROAD, LEFT INTO 12TH AVENUE, INTO PETERVALE SHOPPING CETRE, BACK INTO RIVONIA ROAD, LEFT INTO WITKOPEN ROAD, TURN RIGHT INTO PAULSHOF, BACK INTO WITKOPEN ROAD, TURN LEFT IN WILLIAM NICOL INOT MONTECASINO BOULEVARD, BACK IN WILLIAM NICOL DRIVE, VIA SLOWNS SHOPPING CENTER, BACK INTO WILLIAM NICOL, LEFT INTO KING FISHER STREET, PROCEED INTO DOUGLAS SHOPPING CENTRE, BACK INTO WILLIAM NICOL, LEFT INTO FOURWAY SHOPPING CENTRE, BACK INTO WILLIAM NICOL VIA FOURWAYS GARDEN VIA LONEHILL SHOPPING CENTRE, BACK INTO MAIN ROAD, LEFT INTO WITKOPEN, LEFT INTO SUNNINGHILL BUSINESS PARK, TURN BACK WITH NANYUKA STREET INTO BOWLING STREET INTO GALOR MANOR, INTO GALOR MANOR SHOPPING CENTRE, LEFT INTO KELVIN DRIVE, INTO WOODMEAD SHOPPING CENTRE, LEFT INTO MAIN PRETORIA ROAD, INTO GIBSON DRIVE, INTO BARKLEY SHOPPING CENTRE, INTO KELVIN SHOPPING CENTRE, BACK INTO MAIN PRETORIA, INTO WOODLANDS DRIVE, LEFT INTO BOWLING STREET, INTO KRAMERVILLE CBD AREA, INTO CATHRINE STREET, **RIGHT INTO 5TH STREET TAXI RANK**

RETURN WITH THE SAME ROUTE AS ABOVE IN REVERSE

7.1.1.2. JOHANNESBURG PARK CENTRAL TAXI RANK/JACK MINCER (Origin), WATERFRONT/AVENTURA GOLF MAIN TAXI RANK (Destination) - GPCOJATA0318(1001KS1001L100051460)FROM JOHANNESBURG PARK CENTRAL TAXI RANK, LEFT INTO TWIST, PROCEED TO CLAREDON PLACE, PROCEED TO EMPIRE ROAD, RIGHT INTO JAN SMUTS, LEFT INTO REPUBLIC ROAD, LEFT INTO WATER FRONT SHOPPING CENTRE (AVENTURA GOLF MAIN TAXI RANK).

RETURN: THE SAME ROUTE IN REVERSE UP TO EMPIRE ROAD, RIGHT INTO CLAREDON PLACE, RIGHT INTO CLAIM STREET, RIGHT INTO PLEIN STREETINTO JACK MINCER TAXI RANK

7.1.1.3. JOHANNESBURG PARK CENTRAL TAXI RANK/JACK MINCER (Origin), BRYANSTON TEMPORARY ALLOCATED TAXI RANK (Destination) - GPCOJATA0317(1001KS1001L000051461)FROM JOHANNESBURG PARK CENTRAL TAXI RANK, TURN LEFT INTO TWIST STREET, INTO EMPIRE ROAD, RIGHT INTO JAN SMUTS AVENUE, RIGHT INTO WILLIAM NICOL HIGHWAY, INTO BRYANSTON SHOPPING CENTRE TEMPORARY ALLOCATED TAXI RANK AT CORNER HOBART ROAD AND WILLIAM NICOL HIGHWAY.

RETURN: INTO WILLIAM NICOL, VIA SILOWNS BACK INT WILLIAM NICOL, INTO JAN SMUTS, LEFT INTO EMPIRE, RIGHT INTO CLAIM STREET, AND RIGHT INTO PLEIN STREET INTO PARK CENTRAL.

7.1.1.4. JOHANNESBURG PARK CENTRAL TAXI RANK/JACK MINCER (Origin), RANDBURG MAIN TAXI RANK @ HOMESTEAD ROAD (Destination) - GPCOJATA0325(1001KS1001L700051457)FROM JOHANNESBURG PARK CENTRAL TAXI RANK, LEFT INTO TWIST STREET PROCEED INTO EMPIRE ROAD, RIGHT INTO JAN SMUTS AVENUE, LEFT INTO RANDBURG TAXI RANK (OFF-LOAD), BACK INTO JAN SMUTS, RIGHT INTO HENDRICK

VERWOERD DRIVE, LEFT INTO HOMESTEAD TAXI RANK (OFF-LOAD), BACK INTO HENDRICK VERWOERD INTO MAIN ROAD, TURN LEFT INTO WILLIAM NICOL, INTO SLOWNS SHOPPING CENTRE, BACK INTO WILLIAM NICOL, RIGHT INTO PETER PLACE, INTO HOMESTEAD TAXI RANK. RETURN WITH THE SAME ROUTE AS ABOVE

- 7.1.1.5. JOHANNESBURG PARK CENTRAL TAXI RANK/JACK MINCER (Origin), SANDTON MAIN TAXI RANK @ 5TH STREET (Destination) - GPCOJATA0329(1001KS1001KU00051458)FROM JOHANNESBURG PARK CENTRAL TAXI RANK, LEFT INTO TWIST STREET, RIGHT CLARENDON PLACE, PROCEED TO LOUIS BOTHA, LEFT HOUGHTON DRIVE, PROCEED TO JOE SLOVO DRIVE TURN INTO RIGHT 2ND STREET, LEFT INTO WEST STREET, PROCEED INTO CENTRAL STREET, RIGHT INTO KRUGER STREET, LEFT INTO ATHOL OAKLANDS, VIA BERNAM, LEFT INTO CORLETT DRIVE, RIGHT INTO RUDD, VIA ILLOVO, INTO RIVONIA ROAD, LEFT INTO WITKOPPEN, INTO CAMBRIDGE ROAD IN PETERVALE. BACK TO SANDTON MAIN TAXI RANK AT 5TH STREET AND BACK IN THE SAME ROUTE IN REVERSE.
- 7.1.1.6. RANDBURG MALL TAXI RANK @ JAN SMUTS & HENDRICK VERWOERD DRIVE (Origin), JOHANNESBURG PARK CENTRAL TAXI RANK/JACK MINCER (Destination) - GPCOJATA0340(1001L81001KS00051471)FROM RANDBURG MALL TAXI RANK AT JAN SMUTS AND HENDRICK VERWOERD AVENUES, TURN RIGHT INTO JAN SMUTS AVENUE, LEFT INTO WELLS AVENUE, PROCEED INTO MAIN AVENUE, RIGHT INTO 4TH AVENUE, PROCEED INTO 7TH AVENUE, LEFT INTO NEW TOWN AVENUE, VIA KILLARNEY, RIGHT INTO JOE SLOVO DRIVE, PROCEED INTO HOUGHTON DRIVE, RIGHT INTO LOUIS BOTHA AVENUE, TURN LEFT INTO CLAIM STREET, TURN RIGHT INTO PLEIN STREET INTO JACK MINCER/PARK CENTRAL TAXI RANK.

RETURN JOURNEY: LEFT INTO TWIST STREET, RIGHT INTO CLAREDON PLACE, THEN FOLLOW THE ROUTE AS ABOVE.

7.1.1.7. ALEXANDRA MAIN TAXI RANK @ 15TH AVENUE (Origin), RANDBURG MAIN TAXI RANK @ HOMESTEAD AND HENDRICK VERWOERD DRIVE (Destination) - GPCOJATA0330(1001KI1001LA00051474)FROM 15TH AVENUE TAXI RANK, TURN RIGHT INTO ROOSEVELT, TURN RIGHT WATT STREET, INTO PAN AFRICA TAXI RANK, LEFT INTO 3RD STREET, RIGHT INTO WATT, LEFT INTO MAIN PRETORIA ROAD, TURN RIGHT ARKWRIGHT ROAD, PROCEED INTO KATHRINE STREET, PROCEED TO GRAYSTON DRIVE, TURN RIGHT INTO SANDTON DRIVE, TURN RIGHT INTO WILLIAM NICO, TURN LEFT REPUBLIC ROAD, TURN RIGHT JAN SMUTS AVENUE, LEFT INTO RANDBURG MALL TAXI RANK(OFF-LOAD & PICK- UP), LEFT INTO JAN SMUTS AVENUE, RIGHT INTO HENDRICK VERWOERD DRIVE, LEFT INTO HOMESTEAD TAXI RANK

RETURN: TURN LEFT INTO HENDRIK VERWORED DRIVE, RIGHT INTO PETER PLACE, LEFT INTO THE SHOPPING CENTER, RETURN TO HENDRIK VERWOERD DRIVE, LEFT INTO JAN SMUTS, RIGHT INTO RANBURG MALL TAXI RANK, PICK-UP, TRAVEL BACK WITH THE SAME ROUTE AS ABOVE.

7.1.1.8. JOHANNESBURG PARK CENTRAL TAXI RANK/JACK MINCER (Origin), FOURWAYS SHOPPING CENTRE MAIN TAXI RANK (Destination) - GPCOJATA0338(1001KS1001LE00051466)FROM JOHANNESBURG PARK CENTRAL TAXI RANK/ JACK MINCER, TURN LEFT INTO TWIST STREET, TURN RIGHT INTO CLAREDON PLACE, PROCEED TO LOUIS BOTHA AVENUE, TURN LEFT INTO HOUGHTON DRIVE, PROCEED TO JOE SLOVO DRIVE, INTO N1 NORTH, PROCEED TO BEN SCHOEMAN INTO ROODEPOORT HIGHWAY, TURN LEFT R511 WILLIAM NICOL DRIVE, TURN SLOWNS SHOPPING CENTER, BACK INTO WILLIAM NICOL, LEFT INTO KING FISCHER STREET, INTO DOUGLASDALE SHOPPING CENTRE, BACK INTO WILLIAM NICOL, TURN RIGHT INTO MONTE CASINO BULARVARD, INTO TAXI RANK AT MONTE CASINO (OFF-LOADING & PICK UP PASSENGERS), TURN LEFT INTO WITTENKOPEN ROAD, RIGHT INTO PINELOPE STREET, INTO FOURWAYS CROSSING SHOPPING CENTRE, LEFT INTO WILLIAM NICOL, INTO GRAIGAVON STREET, INTO FOURWAY SHOPPING CENTRE (OFF-LOADING PASSENGERS), PROCEED TO ROOS STREET, TURN RIGHT INTO URANIUM STREET, RIGHT INTO LONEHILL BULAVARD INTO LONHILLE SHOPPING CENTRE, INTO TAXI LOADING BAY,

RETURN JOURNEY:

TURN RIGHT INTO LONEHILLE BOULEVARD, TURN LEFT INTO MAIN ROAD LEFT INTO ZINNIA ROAD INTO CASTLE KAYALAMI. BACK INTO MAIN ROAD. TURN RIGHT INTO WITKOPPEN ROAD, RIGHT INTO WILLIAM NICOL, AND LEFT INTO GRAIGAVON INTO FOURWAYS TAXI RANK. BACK TO JOHANNESBURG USING THE SAME ROUTE.

7.1.1.9. JOHANNESBURG PARK CENTRAL TAXI RANK/JACK MINCER (Origin), SANDTON MAIN TAXI RANK @ 5TH STREET (Destination) - GPCOJATA0328(1001KS1001KU00051467)FROM JOHANNESBURG PARK CENTRAL TAXI

RANK/ JACK MINCER, TURN LEFT INTO TWIST, TURN RIGHT INTO CLARENDEN PLACE, PROCEED TO LOUIS BOTHA AVENUE, LEFT INTO HOUGHTON DRIVE INTO JOE SLOVO DRIVE, TURN RIGHT INTO NEWTON ROAD, TURN LEFT WEST STREET, PROCEED STRAIGHT INTO CENTRAL STREET. TURN RIGHT INTO PRETORIA STREET VIA OAKLANDS, LEFT INTO KRUGER STREET, TURN LEFT INTO ATHOL OAKLANDS ROADS VIA BERNAM, TURN LEFT INTO CENTRAL AVENUE, TURN RIGHT INTO RIVONIA ROAD. LEFT INTO SANDTON TAXI RANK, BACK INTO RIVONIA ROAD, TURN LEFT INTO GRAYSTON DRIVE, TURN RIGHT INTO 11TH STREET IN BENMORE. VIA PARKMORE BUS AND TAXI TERMINAL, PROCEED TO PARKMORE GARDERNS, TURN RIGHT INTO OLYMPIA AVENUE, PROCEED INTO COLERAINE DRIVE TURN LEFT INTO BALLYCLARE DRIVE, RIGHT INTO RIVER CLUB SHOPPING CETRE, LFET INTO COLERAINE DRIVE, TURN LEFT INTO SUMMIT DRIVE INTO RIVERSIDE SHOPING CENTRE, BACK INTO BRYNSTON DRIVE, BACK INTO SUMMIT DRIVE VIA MORNING SHOPPING CENTRE, PROCEED TO MORNING SIDE MANOR, BACK INTO RIVONIA ROAD, RIGHT INTO RIVONIA BOULERVARD, LEFT INTO 12TH STREET, PETER VALE BACK INTO RIVONIA ROAD, LEFT INTO WITKOPEN, R564, LEFT INTO CAMBRIDGE BUSINESS PARK, INTO CAMBRIDGE ROAD INTO PETER VALE, TURN RIGHT INTO PAULSHOF PROCEED TO UMHLANGA AVENUE, LEFT INTO WITKOPEN ROAD(R564), LEFT INTO RIVONIA ROAD, PROCEED TO LEEUKOP GOLF COURSE.RETURN TO LEEUKOP ROAD INTO THE SHOPPING CENTER, INTO RIVONIA ROAD, LEFT INTO WITKOPEN, LEFT INTO NANYUKI ROAD INT SUNNINGHILL BUSINNES PARK, BACK INTO NANYUKI ROAD INTO BOLLING AVENUE, INTO GALOR MANOR, RIGHT INTO GALOR MANOR SHOPPING CENTER, BACK INTO BOLLING ROAD, STRAIGHT INTO KRAMER VILLE CBD AREA, PROCEED TO CATHRINE STREET, INTO 5TH STREET TAXI RANK IN SANDTON.

1) AOGPGP0110464 2) T BUTHELEZI 5508045360085	 16 VARTY STREET, DUNCANVILLE, VEREENIGING,		
9	1939 ALEXANDRA TAXI ASSOCIATION		
 4) not available New OL 6) 	5) 1 x 14 (Seating) Gazette Number: GPGWR294(NEW APPL) (30 Jun 2017)		

7.1.) Proposed List of Routes

7.1.1.) Minibus taxi-type service

- 7.1.1.1. JOHANNESBURG PARK CENTRAL TAXI RANK/JACK MINCER (Origin), SANDTON MAIN TAXI RANK @ 5TH STREET (Destination) - GPCOJATA0328(1001KS1001KU00051467)FROM JOHANNESBURG PARK CENTRAL TAXI RANK/ JACK MINCER, TURN LEFT INTO TWIST, TURN RIGHT INTO CLARENDEN PLACE, PROCEED TO LOUIS BOTHA AVENUE, LEFT INTO HOUGHTON DRIVE INTO JOE SLOVO DRIVE, TURN RIGHT INTO NEWTON ROAD, TURN LEFT WEST STREET, PROCEED STRAIGHT INTO CENTRAL STREET. TURN RIGHT INTO PRETORIA STREET VIA OAKLANDS, LEFT INTO KRUGER STREET, TURN LEFT INTO ATHOL OAKLANDS ROADS VIA BERNAM, TURN LEFT INTO CENTRAL AVENUE, TURN RIGHT INTO RIVONIA ROAD. LEFT INTO SANDTON TAXI RANK, BACK INTO RIVONIA ROAD, TURN LEFT INTO GRAYSTON DRIVE, TURN RIGHT INTO 11TH STREET IN BENMORE. VIA PARKMORE BUS AND TAXI TERMINAL , PROCEED TO PARKMORE GARDERNS, TURN RIGHT INTO OLYMPIA AVENUE, PROCEED INTO COLERAINE DRIVE TURN LEFT INTO BALLYCLARE DRIVE, RIGHT INTO RIVER CLUB SHOPPING CETRE, LFET INTO COLERAINE DRIVE, TURN LEFT INTO SUMMIT DRIVE INTO RIVERSIDE SHOPING CENTRE, BACK INTO BRYNSTON DRIVE, BACK INTO SUMMIT DRIVE VIA MORNING SHOPPING CENTRE, PROCEED TO MORNING SIDE MANOR, BACK INTO RIVONIA ROAD, RIGHT INTO RIVONIA BOULERVARD, LEFT INTO 12TH STREET, PETER VALE BACK INTO RIVONIA ROAD, LEFT INTO WITKOPEN, R564, LEFT INTO CAMBRIDGE BUSINESS PARK, INTO CAMBRIDGE ROAD INTO PETER VALE, TURN RIGHT INTO PAULSHOF PROCEED TO UMHLANGA AVENUE, LEFT INTO WITKOPEN ROAD(R564), LEFT INTO RIVONIA ROAD, PROCEED TO LEEUKOP GOLF COURSE.RETURN TO LEEUKOP ROAD INTO THE SHOPPING CENTER, INTO RIVONIA ROAD, LEFT INTO WITKOPEN, LEFT INTO NANYUKI ROAD INT SUNNINGHILL BUSINNES PARK, BACK INTO NANYUKI ROAD INTO BOLLING AVENUE, INTO GALOR MANOR, RIGHT INTO GALOR MANOR SHOPPING CENTER, BACK INTO BOLLING ROAD, STRAIGHT INTO KRAMER VILLE CBD AREA, PROCEED TO CATHRINE STREET, INTO 5TH STREET TAXI RANK IN SANDTON.
- 7.1.1.2. JOHANNESBURG PARK CENTRAL TAXI RANK/JACK MINCER (Origin), FOURWAYS SHOPPING CENTRE MAIN TAXI RANK (Destination) - GPCOJATA0338(1001KS1001LE00051466)FROM JOHANNESBURG PARK CENTRAL TAXI RANK/ JACK MINCER, TURN LEFT INTO TWIST STREET, TURN RIGHT INTO CLAREDON PLACE, PROCEED TO LOUIS BOTHA AVENUE, TURN LEFT INTO HOUGHTON DRIVE, PROCEED TO JOE SLOVO DRIVE, INTO N1 NORTH, PROCEED TO BEN SCHOEMAN INTO ROODEPOORT HIGHWAY, TURN LEFT R511 WILLIAM NICOL DRIVE, TURN SLOWNS SHOPPING CENTER, BACK INTO WILLIAM NICOL, LEFT INTO KING FISCHER STREET, INTO DOUGLASDALE SHOPPING CENTRE, BACK INTO WILLIAM NICOL, TURN RIGHT INTO MONTE CASINO BULARVARD, INTO TAXI RANK AT MONTE CASINO (OFF-LOADING & PICK UP PASSENGERS), TURN LEFT INTO WITTENKOPEN ROAD, RIGHT INTO PINELOPE STREET, INTO FOURWAYS CROSSING SHOPPING CENTRE, LEFT INTO WILLIAM NICOL, INTO GRAIGAVON STREET, INTO FOURWAY SHOPPING CENTRE, DASSENGERS), PROCEED TO ROOS STREET, TURN RIGHT INTO URANIUM STREET, RIGHT INTO LONEHILL BULAVARD INTO LONHILLE SHOPPING CENTRE, INTO TAXI LOADING BAY,

RETURN JOURNEY:

TURN RIGHT INTO LONEHILLE BOULEVARD, TURN LEFT INTO MAIN ROAD LEFT INTO ZINNIA ROAD INTO CASTLE KAYALAMI. BACK INTO MAIN ROAD. TURN RIGHT INTO WITKOPPEN ROAD, RIGHT INTO WILLIAM NICOL, AND LEFT INTO GRAIGAVON INTO FOURWAYS TAXI RANK. BACK TO JOHANNESBURG USING THE SAME ROUTE.

7.1.1.3. ALEXANDRA MAIN TAXI RANK @ 15TH AVENUE (Origin), RANDBURG MAIN TAXI RANK @ HOMESTEAD AND HENDRICK VERWOERD DRIVE (Destination) - GPCOJATA0330(1001KI1001LA00051474)FROM 15TH AVENUE TAXI RANK, TURN RIGHT INTO ROOSEVELT, TURN RIGHT WATT STREET, INTO PAN AFRICA TAXI RANK, LEFT INTO 3RD STREET, RIGHT INTO WATT, LEFT INTO MAIN PRETORIA ROAD, TURN RIGHT ARKWRIGHT ROAD, PROCEED INTO KATHRINE STREET, PROCEED TO GRAYSTON DRIVE, TURN RIGHT INTO SANDTON DRIVE, TURN RIGHT INTO WILLIAM NICO, TURN LEFT REPUBLIC ROAD, TURN RIGHT JAN SMUTS AVENUE, LEFT INTO RANDBURG MALL TAXI RANK(OFF-LOAD & PICK- UP), LEFT INTO JAN SMUTS AVENUE, RIGHT INTO HENDRICK VERWOERD DRIVE, LEFT INTO HOMESTEAD TAXI RANK

RETURN: TURN LEFT INTO HENDRIK VERWORED DRIVE, RIGHT INTO PETER PLACE, LEFT INTO THE SHOPPING CENTER, RETURN TO HENDRIK VERWOERD DRIVE, LEFT INTO JAN SMUTS, RIGHT INTO RANBURG MALL TAXI RANK, PICK-UP, TRAVEL BACK WITH THE SAME ROUTE AS ABOVE.

7.1.1.4. RANDBURG MALL TAXI RANK @ JAN SMUTS & HENDRICK VERWOERD DRIVE (Origin), JOHANNESBURG PARK CENTRAL TAXI RANK/JACK MINCER (Destination) - GPCOJATA0340(1001L81001KS00051471)FROM RANDBURG MALL TAXI RANK AT JAN SMUTS AND HENDRICK VERWOERD AVENUES, TURN RIGHT INTO JAN SMUTS AVENUE, LEFT INTO WELLS AVENUE, PROCEED INTO MAIN AVENUE, RIGHT INTO 4TH AVENUE, PROCEED INTO 7TH AVENUE, LEFT INTO NEW TOWN AVENUE, VIA KILLARNEY, RIGHT INTO JOE SLOVO DRIVE, PROCEED INTO HOUGHTON DRIVE, RIGHT INTO LOUIS BOTHA AVENUE, TURN LEFT INTO CLAIM STREET, TURN RIGHT INTO PLEIN STREET INTO JACK MINCER/PARK CENTRAL TAXI RANK.

RETURN JOURNEY: LEFT INTO TWIST STREET, RIGHT INTO CLAREDON PLACE, THEN FOLLOW THE ROUTE AS ABOVE.

- 7.1.1.5. JOHANNESBURG PARK CENTRAL TAXI RANK/JACK MINCER (Origin), SANDTON MAIN TAXI RANK @ 5TH STREET (Destination) - GPCOJATA0329(1001KS1001KU00051458)FROM JOHANNESBURG PARK CENTRAL TAXI RANK, LEFT INTO TWIST STREET, RIGHT CLARENDON PLACE, PROCEED TO LOUIS BOTHA, LEFT HOUGHTON DRIVE, PROCEED TO JOE SLOVO DRIVE TURN INTO RIGHT 2ND STREET, LEFT INTO WEST STREET, PROCEED INTO CENTRAL STREET, RIGHT INTO KRUGER STREET, LEFT INTO ATHOL OAKLANDS, VIA BERNAM, LEFT INTO CORLETT DRIVE, RIGHT INTO RUDD, VIA ILLOVO, INTO RIVONIA ROAD, LEFT INTO WITKOPPEN, INTO CAMBRIDGE ROAD IN PETERVALE. BACK TO SANDTON MAIN TAXI RANK AT 5TH STREET AND BACK IN THE SAME ROUTE IN REVERSE.
- 7.1.1.6. JOHANNESBURG PARK CENTRAL TAXI RANK/JACK MINCER (Origin), BRYANSTON TEMPORARY ALLOCATED TAXI RANK (Destination) - GPCOJATA0317(1001KS1001L000051461)FROM JOHANNESBURG PARK CENTRAL TAXI RANK, TURN LEFT INTO TWIST STREET, INTO EMPIRE ROAD, RIGHT INTO JAN SMUTS AVENUE, RIGHT INTO WILLIAM NICOL HIGHWAY, INTO BRYANSTON SHOPPING CENTRE TEMPORARY ALLOCATED TAXI RANK AT CORNER HOBART ROAD AND WILLIAM NICOL HIGHWAY.

RETURN: INTO WILLIAM NICOL, VIA SILOWNS BACK INT WILLIAM NICOL, INTO JAN SMUTS, LEFT INTO EMPIRE, RIGHT INTO CLAIM STREET, AND RIGHT INTO PLEIN STREET INTO PARK CENTRAL.

7.1.1.7. JOHANNESBURG PARK CENTRAL TAXI RANK/JACK MINCER (Origin), WATERFRONT/AVENTURA GOLF MAIN TAXI RANK (Destination) - GPCOJATA0318(1001KS1001L100051460)FROM JOHANNESBURG PARK CENTRAL TAXI RANK, LEFT INTO TWIST, PROCEED TO CLAREDON PLACE, PROCEED TO EMPIRE ROAD, RIGHT INTO JAN SMUTS, LEFT INTO REPUBLIC ROAD, LEFT INTO WATER FRONT SHOPPING CENTRE (AVENTURA GOLF MAIN TAXI RANK).

RETURN: THE SAME ROUTE IN REVERSE UP TO EMPIRE ROAD, RIGHT INTO CLAREDON PLACE, RIGHT INTO CLAIM STREET, RIGHT INTO PLEIN STREETINTO JACK MINCER TAXI RANK

7.1.1.8. ALEXANDRA MAIN TAXI RANK @ 15TH AVENUE (Origin), SANDTON MAIN TAXI RANK @ 5TH STREET (Destination) - GPCOJATA0331(1001KI1001KU00051436)FROM ALEXANDRA MAIN TAXI RANK @ 15TH AVENUE,

TURN RIGHT INTO ROOSEVELDT, RIGHT INTO WATT STREET, INTO PAN AFRICA TAXI RANK, LEFT INTO 3RD STREET, TURN RIGHT INTO WATT STREET, LEFT INTO MAIN PRETORIA ROAD, TURN RIGHT ARKWRITE ROAD, PROCEED TO GRAYSTON DRIVE, TURN LEFT INTO KATHERINE STREET, TURN RIGHT INTO 5TH STREET TAXI RANK, LEFT INTO RIVONIA ROAD, TURN LEFT INTO WEST STREET, LEFT INTO GRAYSTON DRIVE, TURN RIGHT INTO 11TH AVENUE IN BENMORE, PROCEED INTO PARKMORE BUS TAXI TERMINALS, PROCEED TO PARKMORE GARDEN, TURN RIGHT INTO OLYMPIA AVENUE, PROCEED INTO CALORAIN DRIVE, TURN LEFT INTO BALLYCLARE DRIVE, RIGHT INTO RIVER CLUB SHOPPING CEBTRE, BACK INTO COLORANE DRIVE, LEFT INTO SUMMIT DRIVE, INTO BRYANSTON, TURN RIGHT INTO RIVERSIDE SHOPPING CENTRE, BACK INTO BRYNSTON DRIVE, INTO BRYNSTON SHOPPING CENTRE, BACK INTO BRYSTON DRIVE, INTO SUMMIT DIVE, INTO MORNING SIDE SHOPPING CENTRE, LEFT INTO RIVONIA ROAD VI AMORNING SIDE MANOR, INO RIVONIA BOULEVARD, BACK TO RIVONIA ROAD, LEFT INTO 12TH AVENUE, INTO PETERVALE SHOPPING CETRE, BACK INTO RIVONIA ROAD, LEFT INTO WITKOPEN ROAD, TURN RIGHT INTO PAULSHOF, BACK INTO WITKOPEN ROAD, TURN LEFT IN WILLIAM NICOL INOT MONTECASINO BOULEVARD, BACK IN WILLIAM NICOL DRIVE, VIA SLOWNS SHOPPING CENTER, BACK INTO WILLIAM NICOL, LEFT INTO KING FISHER STREET, PROCEED INTO DOUGLAS SHOPPING CENTRE, BACK INTO WILLIAM NICOL, LEFT INTO FOURWAY SHOPPING CENTRE, BACK INTO WILLIAM NICOL VIA FOURWAYS GARDEN VIA LONEHILL SHOPPING CENTRE, BACK INTO MAIN ROAD, LEFT INTO WITKOPEN, LEFT INTO SUNNINGHILL BUSINESS PARK, TURN BACK WITH NANYUKA STREET INTO BOWLING STREET INTO GALOR MANOR, INTO GALOR MANOR SHOPPING CENTRE, LEFT INTO KELVIN DRIVE, INTO WOODMEAD SHOPPING CENTRE, LEFT INTO MAIN PRETORIA ROAD, INTO GIBSON DRIVE, INTO BARKLEY SHOPPING CENTRE, INTO KELVIN SHOPPING CENTRE, BACK INTO MAIN PRETORIA, INTO WOODLANDS DRIVE, LEFT INTO BOWLING STREET, INTO KRAMERVILLE CBD AREA, INTO CATHRINE STREET, **RIGHT INTO 5TH STREET TAXI RANK**

RETURN WITH THE SAME ROUTE AS ABOVE IN REVERSE

7.1.1.9. JOHANNESBURG PARK CENTRAL TAXI RANK/JACK MINCER (Origin), RANDBURG MAIN TAXI RANK @ HOMESTEAD ROAD (Destination) - GPCOJATA0325(1001KS1001L700051457)FROM JOHANNESBURG PARK CENTRAL TAXI RANK, LEFT INTO TWIST STREET PROCEED INTO EMPIRE ROAD, RIGHT INTO JAN SMUTS AVENUE, LEFT INTO RANDBURG TAXI RANK (OFF-LOAD), BACK INTO JAN SMUTS, RIGHT INTO HENDRICK VERWOERD DRIVE, LEFT INTO HOMESTEAD TAXI RANK (OFF-LOAD), BACK INTO HENDRICK VERWOERD INTO MAIN ROAD, TURN LEFT INTO WILLIAM NICOL, INTO SLOWNS SHOPPING CENTRE, BACK INTO WILLIAM NICOL, RIGHT INTO PETER PLACE, INTO HOMESTEAD TAXI RANK. RETURN WITH THE SAME ROUTE AS ABOVE

1) AOGPGP0110639 2) M SITHOLE 5104225426084	3) PLOT 49, OLIEVENHOUTBSCH, CENTURION, 0157
4	ALEXANDRA TAXI ASSOCIATION
4) not available New OL6)	5) 1 x 14 (Seating) Gazette Number: GPGWR294(NEW APPL) (30 Jun 2017)

7.1.) Proposed List of Routes

7.1.1.) Minibus taxi-type service

- 7.1.1.1. JOHANNESBURG PARK CENTRAL TAXI RANK/JACK MINCER (Origin), LIMBRO PARK BUSINESS CENTRE TEMPORARY ALLOCATED TAXI RANK (Destination) - GPCOJATA0313(1001KS1001KW00051462)FROM JOHANNESBURG PARK CENTRAL TAXI RANK, TURN RIGHT INTO TWIST, CLAREDON PLACE, LOUIS BOTHA AVENUE, RIGHT INTO DUNNATOR, HATHORN, LEFT VILJOEN, JOSEPH AVENUE, ATHOL, JOHANESSBURG ROAD. LEFT INTO 2ND STREET, CORLET DRIVE, VAN DER LINDE, CANNING ROAD, MAIN ROAD, SHAKESPEARE ROAD, RIGHT VICTORIA ROAD, LEFT INTO SHERDIDAN ROAD, RIGHT INTO LONDON ROAD, LEFT INTO 1ST ROAD, LEFT INTO 2ND AVENUE, RIGHT INTO 3RD ROAD, LEFT INTO MALBORO ROAD, RIGHT INTO LIMBRO PARK BUSINESS CENTRE TEMPORARY ALLOCATED TAXI RANK AND RETURN WITH THE SAME ROUTE IN REVERSE.
- 7.1.1.2. JOHANNESBURG PARK CENTRAL TAXI RANK/JACK MINCER (Origin), MIDRAND MAIN TAXI RANK @ HALFWAY HOUSE (Destination) GPCOJATA0339(1001KS1001KN00051463)FROM JOHANNESBURG PARK CENTRAL TAXI RANK/ JACK MINCER IN NOORD STREET INTO TWIST STREET, INTO CLARENDON PLACE, INTO LOUIS BOTHA AVENUE, INTO HOUGHTON DRIVE, INTO N1 NORTH. RIGHT MALBORO DRIVE, LEFT INTO MAIN PRETORIA ROAD VIA KELVIN, RIGHT INTO GIBSON DRIVE, INTO BUCCLEUCH SHOPPING CENTRE, BACK INTO MAIN PRETORIA ROAD, RIGHT INTO WOODMEAD DRIVE, RIGHT INTO WOODMEAD SHOPPING CENTRE (OFF-LOAD & PICK-UP PASSENGERS), BACK INTO WOODMEAD DRIVE, TURN RIGHT INTO R564, WOODMEAD NORTH, TURN LEFT INTO MAIN PRETORIA ROAD, TURN LEFT INTO MAIN PRETORIA ROAD, TURN LEFT INTO ALLANDALE DRIVE, TURN RIGHT INTO BEKKER STREET, INTO WATERFALL PARK (OFF-LOAD & PICK-UP PASSENGERS), PROCEED INTO VORNA VALLEY SHOPPING CENTRE, BACK INTO LEVER ROAD, PROCEED TO HALFWAY SHOPPING CENTRE, BACK INTO LEVER ROAD, PROCEED TO MIDWAY SHOPPING CENTRE, PROCEED INTO VODA

WORLD, THEN PROCEED TO NOORDWYK SHOPPING CENTRE, BACK INTO LEVER ROAD, INTO LE ROUX AVE, VIA CENETARY CENTRE, INTO GRAND CENTRAL (OFF-LOAD & PICK UP PASSENGERS), BACK INTO RICHARDS AVENUE, VIA GALLAGER ESTATE, TURN INTO MAIN PRETORIA ROAD, INTO HALFWAY HOUSE TAXI RANK, TURN RIGHT INTO MAIN PRETORIA ROAD VIA CROWTHRONE, BACK INTO MAIN PRETORIA ROAD, INTO COOPERATE PARK INDUSTRY, BACK TO PRETORIA ROAD INTO COOPERATES PARK NORTH, TURN RIGHT INTO SAMRAND PARK, TURN LEFT INTO OLIEVENHOUTBOSCH VIA KOSMOSDAL INDUSTRY (PICK UP & OFF-LOAD), INTO SAMRAND INDUSTRIAL AREA, BACK WITH THE SAME ROUTE TO JOHANNESBURG IN REVERSE.

- 7.1.1.3. JOHANNESBURG PARK CENTRAL TAXI RANK/JACK MINCER (Origin), LIMBRO PARK BUSINESS CENTRE TEMPORARY ALLOCATED TAXI RANK (Destination) - GPCOJATA0332(1001KS1001KW00051456)FROM JCK MINCER PARK CENTRAL TAXI RANK, TURN LEFT INTO TWIST, TURN RIGHT INTO CLARANDON PLACE, PROCEED INTO LOUI BOTHA AVE, TURN RIGHT INTO HATHON STREET, TURNLEFT INTO JOSEPH STREET, TURN RIGHT INTO ATHOL, TURN LEFT INTO JHB ROAD, TURN LEFT MODDERFONTEIN ROAD, TURN LEFT WORDSWORTH STREET, TURN RIGHT INTO SHAKESPEAR STREET,
- 7.1.1.4. JOHANNESBURG JACK MINCER TAXI RANK (Origin), QUEENS (Parktown Estate) (Destination) -GPCOJATA0341(1001YI135KIH00058476)FROM JOHANNESBURG PARK CENTRAL / JACK MINCER TAXI RANK, LOAD, TURN RIGHT INTO TWIST STREET, TURN LEFT INTO CLARENDON PLACE, TURN LEFT INTO BOUNDARY ROAD, TURN LEFT INTO RIDGE ROAD, TURN RIGHT INTO YORK STREET, PROCEED INTO JUBILEE STREET, TURN RIGHT INTO QUEENS STREET, PROCEED TO JOHANNESBURG HOSPITAL TAXI RANK, DROP OFF AND LOAD.

RETURN ROUTE FROM JOHANNEBSURG HOSPITAL TAXI RANK, LOAD, TURN LEFT INTO JUBILEE STREET, PROCEED AND TURN LEFT INTO RIDGE ROAD, TURN RIGHT INTO BOUNDARY ROAD, TURN RIGHT INTO WILLIES ROAD, TURN LEFT INTO CLAIM STREET, TURN RIGHT INTO PLEIN STREET, PROCEED INTO JOHANNESBURG PARK CENTRAL TAXI RANK, DROP OFF AND LOAD.

- 7.1.1.5. JOHANNESBURG PARK CENTRAL TAXI RANK/JACK MINCER (Origin), NORWOOD BUS AND TAXI TERMINAL AT ATHOL AND HAMLIN STREET (Destination) - GPCOJATA0321(1001KS1001L300051464)FROM JOHANNESBURG PARK CENTRAL TAXI RANK/ JACK MINCER TAXI RANK, LEFT INTO TWIST STREET, INTO CLAREDON PLACE, LOUIS BOTHA, TURN LEFT INTO OSBORN DRIVE, TURN RIGHT INTO GRANT AVENUE, PROCEED INTO 6TH AVENUE, TURN RIGHT INTO NORWOOD SHOPPING CENTRE, BACK INTO 6TH AVENUE, TURN RIGHT INTO HAMLIN EXTENSION, TURN INTO BUS AND TAXI TERMINAL AT ATHOL ROAD, BACK INTO HAMLIN STREET, TURN RIGHT INTO SCOTTS STREET (OFF-LOAD & PICK UP PASSENGERS), BACK INTO HAMLIN STREET, INTO BUS & TAXI TERMINAL AND RETURN VIA THE SAME ROUTE IN REVERSE.
- 7.1.1.6. JOHANNESBURG PARK CENTRAL TAXI RANK/JACK MINCER (Origin), MODDERFONTEIN BUS AND TAXI TERMINUS (Destination) - GPCOJATA0322(1001KS1001L400051465)FROM JOHANNESBURG PARK CENTRAL TAXI RANK/ JACK MINCER, TURN LEFT INTO TWIST STREET AND TURN RIGHT INTO CLARENDON PLACE JOINING LOUIS BOTHA AVENUE. PROCEEDING TO ORANGE GROVE AND RIGHT INTO DUNNATOR STREET, LEFT INTO HATHORN STREET STRAIGHT INTO GEORGE AVENUE AND RIGHT INTO CLUB STREET, RIGHT INTO 8TH AVENUE, RIGHT INTO 4TH STREET, TURN LEFT INTO VAN RIEBEECK IN EDENVALE AND PROCEED WITH VAN RIEBEECK STREET, TURN RIGHT INTO GREENSTONE SHOPPING CENTRE, BACK INTO EDENVALE ROAD THEN PROCEED LONGMEADOW BUSSINESS PARK (OFF-LOAD AND LOAD PASSENGERS AT EAST CIRCLE), TURN LEFT INTO MODDERFONTEIN ROAD, (R25), CURVE LEFT INTO JOHANNESBURG ROAD, PROCEEDING INTO CANRENARY STREET, LEFT HIGH STREET, LEFT AGAIN INTO BLOEMFONTEIN AVENUE, UP TO MODDERFONTEIN BUS AND TAXI TERMINUS.

RETURN JOURNEY: BACK INTO BLOEFONTEIN AVENUE, INTO GEORGE STREET, RIGHT INTO MODDERFONTEIN ROAD (R25) CIRCLE, INTO FOUNDERS VIEW BUSINESS INDUSTRY, BACK INTO MODDERFONTEIN ROAD (R25) INTO THE SAME ROUTE DESCRIBED ABOVE TO JOHANNESBURG.

7.1.1.7. JOHANNESBURG PARK CENTRAL TAXI RANK/JACK MINCER (Origin), JABULA MAIN TAXI RANK IN EDENVALE (Destination) - GPCOJATA0334(1001KS1001LB10051468)FROM JOHNNESBURG PARK CENTRAL TAXI RANK, TURN LEFT INTO TWIST STREET, TURN RIGHT INTO CLARENDON PLACE, PROCEED TO LOUIS BOTHA, TURN RIGHT INTO 7TH STR, LEFT INTO 9TH, RIGHT INTO 8TH AVENUE, PROCEED TO CLUB STR PROCEED INTO LINKSFIELD ROAD VIA GLENDOWER, INTO 8TH AVENUE, RIGHT INTO 4TH STREET, RIGHT INTO VAN RIEBECK AVENUE (OFF-LOAD AT EDENMALL RANK) BACK INTO VAN RIEBECK STREET (OFF-LOADING AT EASTLEIGH), BACK INTO EDENVALE ROAD, RIGHT INTO GREENSTONE SHOPPING CENTRE, BACK INTO EDENVALE ROAD INTO LONG MEADOW CIRCLE, BACK INTO EDENVALE ROAD, INTO VAN RIEBECK STREET, RIGHT INTO 7TH STREET, PROCEED INTO JABULA TAXI RANK IN EDENVALE.

RETURN: FROM 7TH STREET, TURN RIGHT INTO POTGIETER STREET, USING THE SAME ROUTE AS ABOVE IN REVERSE.

7.1.1.8. MIDRAND MAIN TAXI RANK @ HALFWAY HOUSE (Origin), RIET-GAT TAXI RANK (MABOPANE) (Destination) -GPCOJATA0333(1001KN1001KJ10051470)FROM MIDRAND TAXI RANK, LOAD, TURN RIGHT INTO SOUTH STREET, tURN RIGHT INTO OLD PRETORIA MAIN ROAD, PROCEED STRAIGHT INTO VALLALA VOORTREKKER HOOGTER, PROCEED STRAIGHT INTO POTGIETER STREET, TURN LEFT BLOED STREET, TURN RIGHT INTO DF MALAN DRIVE WEST, TURN LEFT INTO R80 (MABOPANE HIGHWAY), PROCEED AND TURN LEFT INTO MABOPANE STATION REITGAT TAXI RANK, DROP OFF AND LOAD

1) AOGPGP0110639 2) M SITHOLE 5104225426084	3) PLOT 49, OLIEVENHOUTBSCH, CENTURION, 0157		
7	ALEXANDRA TAXI ASSOCIATION		
 not available New OL 6) 	5) 1 x 14 (Seating) Gazette Number: GPGWR294(NEW APPL) (30 Jun 2017)		

7.1.) Proposed List of Routes

7.1.1.) Minibus taxi-type service

7.1.1.1. JOHANNESBURG PARK CENTRAL TAXI RANK/JACK MINCER (Origin), JABULA MAIN TAXI RANK IN EDENVALE (Destination) - GPCOJATA0334(1001KS1001LB10051468)FROM JOHNNESBURG PARK CENTRAL TAXI RANK, TURN LEFT INTO TWIST STREET, TURN RIGHT INTO CLARENDON PLACE, PROCEED TO LOUIS BOTHA, TURN RIGHT INTO 7TH STR, LEFT INTO 9TH, RIGHT INTO 8TH AVENUE, PROCEED TO CLUB STR PROCEED INTO LINKSFIELD ROAD VIA GLENDOWER, INTO 8TH AVENUE, RIGHT INTO 4TH STREET, RIGHT INTO VAN RIEBECK AVENUE (OFF-LOAD AT EDENMALL RANK) BACK INTO VAN RIEBECK STREET (OFF-LOADING AT EASTLEIGH), BACK INTO EDENVALE ROAD, RIGHT INTO GREENSTONE SHOPPING CENTRE, BACK INTO EDENVALE ROAD INTO LONG MEADOW CIRCLE, BACK INTO EDENVALE ROAD, INTO VAN RIEBECK STREET, RIGHT INTO 7TH STREET, PROCEED INTO JABULA TAXI RANK IN EDENVALE.

RETURN: FROM 7TH STREET, TURN RIGHT INTO POTGIETER STREET, USING THE SAME ROUTE AS ABOVE IN REVERSE.

- 7.1.1.2. JOHANNESBURG PARK CENTRAL TAXI RANK/JACK MINCER (Origin), NORWOOD BUS AND TAXI TERMINAL AT ATHOL AND HAMLIN STREET (Destination) - GPCOJATA0321(1001KS1001L300051464)FROM JOHANNESBURG PARK CENTRAL TAXI RANK/ JACK MINCER TAXI RANK, LEFT INTO TWIST STREET, INTO CLAREDON PLACE, LOUIS BOTHA, TURN LEFT INTO OSBORN DRIVE, TURN RIGHT INTO GRANT AVENUE, PROCEED INTO 6TH AVENUE, TURN RIGHT INTO NORWOOD SHOPPING CENTRE, BACK INTO 6TH AVENUE, TURN RIGHT INTO HAMLIN EXTENSION, TURN INTO BUS AND TAXI TERMINAL AT ATHOL ROAD, BACK INTO HAMLIN STREET, TURN RIGHT INTO SCOTTS STREET (OFF-LOAD & PICK UP PASSENGERS), BACK INTO HAMLIN STREET, INTO BUS & TAXI TERMINAL AND RETURN VIA THE SAME ROUTE IN REVERSE.
- 7.1.1.3. JOHANNESBURG PARK CENTRAL TAXI RANK/JACK MINCER (Origin), MODDERFONTEIN BUS AND TAXI TERMINUS (Destination) - GPCOJATA0322(1001KS1001L400051465)FROM JOHANNESBURG PARK CENTRAL TAXI RANK/ JACK MINCER, TURN LEFT INTO TWIST STREET AND TURN RIGHT INTO CLARENDON PLACE JOINING LOUIS BOTHA AVENUE. PROCEEDING TO ORANGE GROVE AND RIGHT INTO DUNNATOR STREET, LEFT INTO HATHORN STREET STRAIGHT INTO GEORGE AVENUE AND RIGHT INTO CLUB STREET, RIGHT INTO 8TH AVENUE, RIGHT INTO 4TH STREET, TURN LEFT INTO VAN RIEBEECK IN EDENVALE AND PROCEED WITH VAN RIEBEECK STREET, TURN RIGHT INTO GREENSTONE SHOPPING CENTRE, BACK INTO EDENVALE ROAD THEN PROCEED LONGMEADOW BUSSINESS PARK (OFF-LOAD AND LOAD PASSENGERS AT EAST CIRCLE), TURN LEFT INTO MODDERFONTEIN ROAD, (R25), CURVE LEFT INTO JOHANNESBURG ROAD, PROCEEDING INTO CANRENARY STREET, LEFT HIGH STREET, LEFT AGAIN INTO BLOEMFONTEIN AVENUE, UP TO MODDERFONTEIN BUS AND TAXI TERMINUS.

RETURN JOURNEY: BACK INTO BLOEFONTEIN AVENUE, INTO GEORGE STREET, RIGHT INTO MODDERFONTEIN ROAD (R25) CIRCLE, INTO FOUNDERS VIEW BUSINESS INDUSTRY, BACK INTO MODDERFONTEIN ROAD (R25) INTO THE SAME ROUTE DESCRIBED ABOVE TO JOHANNESBURG.

7.1.1.4. JOHANNESBURG JACK MINCER TAXI RANK (Origin), QUEENS (Parktown Estate) (Destination) -GPCOJATA0341(1001YI135KIH00058476)FROM JOHANNESBURG PARK CENTRAL / JACK MINCER TAXI RANK, LOAD, TURN RIGHT INTO TWIST STREET, TURN LEFT INTO CLARENDON PLACE, TURN LEFT INTO BOUNDARY ROAD, TURN LEFT INTO RIDGE ROAD, TURN RIGHT INTO YORK STREET, PROCEED INTO JUBILEE STREET, TURN RIGHT INTO QUEENS STREET, PROCEED TO JOHANNESBURG HOSPITAL TAXI RANK, DROP OFF AND LOAD.

RETURN ROUTE

FROM JOHANNEBSURG HOSPITAL TAXI RANK, LOAD, TURN LEFT INTO JUBILEE STREET, PROCEED AND TURN LEFT INTO RIDGE ROAD, TURN RIGHT INTO BOUNDARY ROAD, TURN RIGHT INTO WILLIES ROAD, TURN LEFT INTO CLAIM STREET, TURN RIGHT INTO PLEIN STREET, PROCEED INTO JOHANNESBURG PARK CENTRAL TAXI RANK, DROP OFF AND LOAD.

- 7.1.1.5. JOHANNESBURG PARK CENTRAL TAXI RANK/JACK MINCER (Origin), LIMBRO PARK BUSINESS CENTRE TEMPORARY ALLOCATED TAXI RANK (Destination) - GPCOJATA0332(1001KS1001KW00051456)FROM JCK MINCER PARK CENTRAL TAXI RANK, TURN LEFT INTO TWIST, TURN RIGHT INTO CLARANDON PLACE, PROCEED INTO LOUI BOTHA AVE, TURN RIGHT INTO HATHON STREET, TURNLEFT INTO JOSEPH STREET, TURN RIGHT INTO ATHOL, TURN LEFT INTO JHB ROAD, TURN LEFT MODDERFONTEIN ROAD, TURN LEFT WORDSWORTH STREET, TURN RIGHT INTO SHAKESPEAR STREET,
- 7.1.1.6. JOHANNESBURG PARK CENTRAL TAXI RANK/JACK MINCER (Origin), CENTURION TAXI RANK (Destination) -GPCOJATA0310(1001KS1001KT10051459)FROM JOHANNESBURG PARK CENTRAL TAXI RANK, LEFT INTO TWIST STREET, TURN RIGHT CLARENDON PLACE, PROCEED INTO LOUIS BOTHA AVENUE, LEFT INTO HOUGHTON DRIVE, PROCEED TO JOE SLOVO DRIVE PROCEED INTO N1 NORTH, RIGHT INTO OLIFANTSFONTEIN OFF RAMP, LEFT INTO OLD PRETORIA ROAD, RIGHT BRAKFONTEIN ROAD, PROCEED INTO HIGHVELD CBD AREA, BACK INTO OLD PRETORIA ROAD, BACK INTO OLD JOHANESSBURG ROAD,RIGHT INTO ROOIHUIS KRAAL AVE INTO THE SHOPPING COMPLEX, BACK INTO OLD JOHANNESBURG ROAD R101, RIGHT INTO SAREL BAAND STREET, M25,PROCEED VICKI DRIVE (CICULAR), SAREL STREET (M25),RIGHT INTO OLD JOHANESSBURG ROAD, (R101), RIGHT INTO LENCHEN AVENUE, NORTH, SUID STREET, TO CENTURION EXISTING TAXI RANK AND RETURN VIA THE SAME ROUTE.
- 7.1.1.7. JOHANNESBURG PARK CENTRAL TAXI RANK/JACK MINCER (Origin), MIDRAND MAIN TAXI RANK @ HALFWAY HOUSE (Destination) - GPCOJATA0339(1001KS1001KN00051463)FROM JOHANNESBURG PARK CENTRAL TAXI RANK/ JACK MINCER IN NOORD STREET INTO TWIST STREET, INTO CLARENDON PLACE, INTO LOUIS BOTHA AVENUE, INTO HOUGHTON DRIVE, INTO N1 NORTH. RIGHT MALBORO DRIVE, LEFT INTO MAIN PRETORIA ROAD VIA KELVIN, RIGHT INTO GIBSON DRIVE, INTO BUCCLEUCH SHOPPING CENTRE, BACK INTO MAIN PRETORIA ROAD, RIGHT INTO WOODMEAD DRIVE, RIGHT INTO WOODMEAD SHOPPING CENTRE (OFF-LOAD & PICK-UP PASSENGERS), BACK INTO WOODMEAD DRIVE, TURN RIGHT INTO R564, WOODMEAD NORTH, TURN LEFT INTO MAIN PRETORIA ROAD, TURN LEFT INTO ALLANDALE DRIVE, TURN RIGHT INTO BEKKER STREET, INTO WATERFALL PARK (OFF-LOAD & PICK-UP PASSENGERS), PROCEED INTO VORNA VALLEY SHOPPING CENTRE, BACK INTO LEVER ROAD, PROCEED TO HALFWAY SHOPPING CENTRE, BACK TO LEVER ROAD, INTO MIDWAY SHOPPING CENTRE, PROCEED TO SUPER SPAR SHOPPING CENTRE, PROCEED TO CARLSWALD SURBURB, BACK INTO LEVER ROAD, PROCEED TO MIDWAY SHOPPING CENTRE, PROCEED INTO VODA WORLD. THEN PROCEED TO NOORDWYK SHOPPING CENTRE, BACK INTO LEVER ROAD, INTO LE ROUX AVE, VIA CENETARY CENTRE, INTO GRAND CENTRAL (OFF-LOAD & PICK UP PASSENGERS), BACK INTO RICHARDS AVENUE, VIA GALLAGER ESTATE, TURN INTO MAIN PRETORIA ROAD, INTO HALFWAY HOUSE TAXI RANK, TURN RIGHT INTO MAIN PRETORIA ROAD VIA CROWTHRONE, BACK INTO MAIN PRETORIA ROAD, INTO COOPERATE PARK INDUSTRY, BACK TO PRETORIA ROAD INTO COOPERATES PARK NORTH, TURN RIGHT INTO SAMRAND PARK, TURN LEFT INTO OLIEVENHOUTBOSCH VIA KOSMOSDAL INDUSTRY (PICK UP & OFF-LOAD), INTO SAMRAND INDUSTRIAL AREA, BACK WITH THE SAME ROUTE TO JOHANNESBURG IN REVERSE.
- 7.1.1.8. JOHANNESBURG PARK CENTRAL TAXI RANK/JACK MINCER (Origin), LIMBRO PARK BUSINESS CENTRE TEMPORARY ALLOCATED TAXI RANK (Destination) - GPCOJATA0313(1001KS1001KW00051462)FROM JOHANNESBURG PARK CENTRAL TAXI RANK, TURN RIGHT INTO TWIST, CLAREDON PLACE, LOUIS BOTHA AVENUE, RIGHT INTO DUNNATOR, HATHORN, LEFT VILJOEN, JOSEPH AVENUE, ATHOL, JOHANESSBURG ROAD. LEFT INTO 2ND STREET, CORLET DRIVE, VAN DER LINDE, CANNING ROAD, MAIN ROAD, SHAKESPEARE ROAD, RIGHT VICTORIA ROAD, LEFT INTO SHERDIDAN ROAD, RIGHT INTO LONDON ROAD, LEFT INTO 1ST ROAD, LEFT INTO 2ND AVENUE, RIGHT INTO 3RD ROAD, LEFT INTO MALBORO ROAD, RIGHT INTO LIMBRO PARK BUSINESS CENTRE TEMPORARY ALLOCATED TAXI RANK AND RETURN WITH THE SAME ROUTE IN REVERSE.

1) AOGPGP0110639 2) M SITHOLE 5104225426084

8

4) not available New OL

6)

3) PLOT 49, OLIEVENHOUTBSCH, CENTURION, 0157 ALEXANDRA TAXI ASSOCIATION
5) 1 x 14 (Seating)
Gazette Number: GPGWR294(NEW APPL) (30 Jun 2017)

7.1.) Proposed List of Routes

7.1.1.) Minibus taxi-type service

7.1.1.1. JOHANNESBURG PARK CENTRAL TAXI RANK/JACK MINCER (Origin), MIDRAND MAIN TAXI RANK @ HALFWAY HOUSE (Destination) - GPCOJATA0339(1001KS1001KN00051463)FROM JOHANNESBURG PARK CENTRAL TAXI

RANK/ JACK MINCER IN NOORD STREET INTO TWIST STREET. INTO CLARENDON PLACE. INTO LOUIS BOTHA AVENUE, INTO HOUGHTON DRIVE, INTO N1 NORTH. RIGHT MALBORO DRIVE, LEFT INTO MAIN PRETORIA ROAD VIA KELVIN, RIGHT INTO GIBSON DRIVE, INTO BUCCLEUCH SHOPPING CENTRE, BACK INTO MAIN PRETORIA ROAD, RIGHT INTO WOODMEAD DRIVE, RIGHT INTO WOODMEAD SHOPPING CENTRE (OFF-LOAD & PICK-UP PASSENGERS), BACK INTO WOODMEAD DRIVE, TURN RIGHT INTO R564, WOODMEAD NORTH, TURN LEFT INTO MAIN PRETORIA ROAD, TURN LEFT INTO ALLANDALE DRIVE, TURN RIGHT INTO BEKKER STREET, INTO WATERFALL PARK (OFF-LOAD & PICK-UP PASSENGERS), PROCEED INTO VORNA VALLEY SHOPPING CENTRE, BACK INTO LEVER ROAD, PROCEED TO HALFWAY SHOPPING CENTRE, BACK TO LEVER ROAD, INTO MIDWAY SHOPPING CENTRE, PROCEED TO SUPER SPAR SHOPPING CENTRE, PROCEED TO CARLSWALD SURBURB, BACK INTO LEVER ROAD, PROCEED TO MIDWAY SHOPPING CENTRE, PROCEED INTO VODA WORLD, THEN PROCEED TO NOORDWYK SHOPPING CENTRE, BACK INTO LEVER ROAD, INTO LE ROUX AVE, VIA CENETARY CENTRE, INTO GRAND CENTRAL (OFF-LOAD & PICK UP PASSENGERS), BACK INTO RICHARDS AVENUE, VIA GALLAGER ESTATE, TURN INTO MAIN PRETORIA ROAD, INTO HALFWAY HOUSE TAXI RANK. TURN RIGHT INTO MAIN PRETORIA ROAD VIA CROWTHRONE, BACK INTO MAIN PRETORIA ROAD, INTO COOPERATE PARK INDUSTRY, BACK TO PRETORIA ROAD INTO COOPERATES PARK NORTH, TURN RIGHT INTO SAMRAND PARK, TURN LEFT INTO OLIEVENHOUTBOSCH VIA KOSMOSDAL INDUSTRY (PICK UP & OFF-LOAD), INTO SAMRAND INDUSTRIAL AREA, BACK WITH THE SAME ROUTE TO JOHANNESBURG IN REVERSE.

- 7.1.1.2. JOHANNESBURG PARK CENTRAL TAXI RANK/JACK MINCER (Origin), LIMBRO PARK BUSINESS CENTRE TEMPORARY ALLOCATED TAXI RANK (Destination) - GPCOJATA0313(1001KS1001KW00051462)FROM JOHANNESBURG PARK CENTRAL TAXI RANK, TURN RIGHT INTO TWIST, CLAREDON PLACE, LOUIS BOTHA AVENUE, RIGHT INTO DUNNATOR, HATHORN, LEFT VILJOEN, JOSEPH AVENUE, ATHOL, JOHANESSBURG ROAD. LEFT INTO 2ND STREET, CORLET DRIVE, VAN DER LINDE, CANNING ROAD, MAIN ROAD, SHAKESPEARE ROAD, RIGHT VICTORIA ROAD, LEFT INTO SHERDIDAN ROAD, RIGHT INTO LONDON ROAD, LEFT INTO 1ST ROAD, LEFT INTO 2ND AVENUE, RIGHT INTO 3RD ROAD, LEFT INTO MALBORO ROAD, RIGHT INTO LIMBRO PARK BUSINESS CENTRE TEMPORARY ALLOCATED TAXI RANK AND RETURN WITH THE SAME ROUTE IN REVERSE.
- 7.1.1.3. JOHANNESBURG PARK CENTRAL TAXI RANK/JACK MINCER (Origin), CENTURION TAXI RANK (Destination) -GPCOJATA0310(1001KS1001KT10051459)FROM JOHANNESBURG PARK CENTRAL TAXI RANK, LEFT INTO TWIST STREET, TURN RIGHT CLARENDON PLACE, PROCEED INTO LOUIS BOTHA AVENUE, LEFT INTO HOUGHTON DRIVE, PROCEED TO JOE SLOVO DRIVE PROCEED INTO N1 NORTH, RIGHT INTO OLIFANTSFONTEIN OFF RAMP, LEFT INTO OLD PRETORIA ROAD, RIGHT BRAKFONTEIN ROAD, PROCEED INTO HIGHVELD CBD AREA, BACK INTO OLD PRETORIA ROAD, BACK INTO OLD JOHANESSBURG ROAD, RIGHT INTO ROOIHUIS KRAAL AVE INTO THE SHOPPING COMPLEX, BACK INTO OLD JOHANNESBURG ROAD R101, RIGHT INTO SAREL BAAND STREET, M25,PROCEED VICKI DRIVE (CICULAR), SAREL STREET (M25),RIGHT INTO OLD JOHANESSBURG ROAD, (R101), RIGHT INTO LENCHEN AVENUE, NORTH, SUID STREET, TO CENTURION EXISTING TAXI RANK AND RETURN VIA THE SAME ROUTE.
- 7.1.1.4. JOHANNESBURG PARK CENTRAL TAXI RANK/JACK MINCER (Origin), LIMBRO PARK BUSINESS CENTRE TEMPORARY ALLOCATED TAXI RANK (Destination) - GPCOJATA0332(1001KS1001KW00051456)FROM JCK MINCER PARK CENTRAL TAXI RANK, TURN LEFT INTO TWIST, TURN RIGHT INTO CLARANDON PLACE, PROCEED INTO LOUI BOTHA AVE, TURN RIGHT INTO HATHON STREET, TURNLEFT INTO JOSEPH STREET, TURN RIGHT INTO ATHOL, TURN LEFT INTO JHB ROAD, TURN LEFT MODDERFONTEIN ROAD, TURN LEFT WORDSWORTH STREET, TURN RIGHT INTO SHAKESPEAR STREET,
- 7.1.1.5. MIDRAND MAIN TAXI RANK @ HALFWAY HOUSE (Origin), CENTURION TAXI RANK (Destination) -GPCOJATA0305(1001KN1001KT10051455)FROM HALFWAY TAXI RANK, RIGHT INTO OLD PRETORIA MAIN ROAD , RIGHT INTO BRAKFONTEIN ROAD, BACK INTO OLD JOHANNESBURG ROAD (R101), RIGHT INTO ROOIHUISKRAAL AVENUE INTO SHOPPING CENTRE , BACK INTO OLD JOHANNESBURG ROAD, RIGHT INTO SAREL BAARD STREET (M25), DROP OFF AND PICK UP AT VICKI DRIVE (CICULAR), BACK INTO SAREL STREET (M25), RIGHT INTO OLD JOHANNESBURG ROAD (R101), RIGHT INTO LENCHEN-AVENUE, PROCCED INTO LENCHEN-AVENUE NORTH, PROCEED INTO SUID STREET, LEFT INTO THE BUS AND TAXI TERMINAL IN CENTURION AND RETURN VIA THE SAME ROUTE IN REVERSE.
- 7.1.1.6. JOHANNESBURG JACK MINCER TAXI RANK (Origin), QUEENS (Parktown Estate) (Destination) -GPCOJATA0341(1001YI135KIH00058476)FROM JOHANNESBURG PARK CENTRAL / JACK MINCER TAXI RANK, LOAD, TURN RIGHT INTO TWIST STREET, TURN LEFT INTO CLARENDON PLACE, TURN LEFT INTO BOUNDARY ROAD, TURN LEFT INTO RIDGE ROAD, TURN RIGHT INTO YORK STREET, PROCEED INTO JUBILEE STREET, TURN RIGHT INTO QUEENS STREET, PROCEED TO JOHANNESBURG HOSPITAL TAXI RANK, DROP OFF AND LOAD.

RETURN ROUTE

FROM JOHANNEBSURG HOSPITAL TAXI RANK, LOAD, TURN LEFT INTO JUBILEE STREET, PROCEED AND TURN LEFT INTO RIDGE ROAD, TURN RIGHT INTO BOUNDARY ROAD, TURN RIGHT INTO WILLIES ROAD, TURN LEFT INTO CLAIM STREET, TURN RIGHT INTO PLEIN STREET, PROCEED INTO JOHANNESBURG PARK

CENTRAL TAXI RANK, DROP OFF AND LOAD.

- 7.1.1.7. JOHANNESBURG PARK CENTRAL TAXI RANK/JACK MINCER (Origin), NORWOOD BUS AND TAXI TERMINAL AT ATHOL AND HAMLIN STREET (Destination) - GPCOJATA0321(1001KS1001L300051464)FROM JOHANNESBURG PARK CENTRAL TAXI RANK/ JACK MINCER TAXI RANK, LEFT INTO TWIST STREET, INTO CLAREDON PLACE, LOUIS BOTHA, TURN LEFT INTO OSBORN DRIVE, TURN RIGHT INTO GRANT AVENUE, PROCEED INTO 6TH AVENUE, TURN RIGHT INTO NORWOOD SHOPPING CENTRE, BACK INTO 6TH AVENUE, TURN RIGHT INTO HAMLIN EXTENSION, TURN INTO BUS AND TAXI TERMINAL AT ATHOL ROAD, BACK INTO HAMLIN STREET, TURN RIGHT INTO SCOTTS STREET (OFF-LOAD & PICK UP PASSENGERS), BACK INTO HAMLIN STREET, INTO BUS & TAXI TERMINAL AND RETURN VIA THE SAME ROUTE IN REVERSE.
- 7.1.1.8. JOHANNESBURG PARK CENTRAL TAXI RANK/JACK MINCER (Origin), MODDERFONTEIN BUS AND TAXI TERMINUS (Destination) - GPCOJATA0322(1001KS1001L400051465)FROM JOHANNESBURG PARK CENTRAL TAXI RANK/ JACK MINCER, TURN LEFT INTO TWIST STREET AND TURN RIGHT INTO CLARENDON PLACE JOINING LOUIS BOTHA AVENUE. PROCEEDING TO ORANGE GROVE AND RIGHT INTO DUNNATOR STREET, LEFT INTO HATHORN STREET STRAIGHT INTO GEORGE AVENUE AND RIGHT INTO CLUB STREET, RIGHT INTO 8TH AVENUE, RIGHT INTO 4TH STREET, TURN LEFT INTO VAN RIEBEECK IN EDENVALE AND PROCEED WITH VAN RIEBEECK STREET, TURN RIGHT INTO GREENSTONE SHOPPING CENTRE, BACK INTO EDENVALE ROAD THEN PROCEED LONGMEADOW BUSSINESS PARK (OFF-LOAD AND LOAD PASSENGERS AT EAST CIRCLE), TURN LEFT INTO MODDERFONTEIN ROAD, (R25), CURVE LEFT INTO JOHANNESBURG ROAD, PROCEEDING INTO CANRENARY STREET, LEFT HIGH STREET, LEFT AGAIN INTO BLOEMFONTEIN AVENUE, UP TO MODDERFONTEIN BUS AND TAXI TERMINUS.

RETURN JOURNEY: BACK INTO BLOEFONTEIN AVENUE, INTO GEORGE STREET, RIGHT INTO MODDERFONTEIN ROAD (R25) CIRCLE, INTO FOUNDERS VIEW BUSINESS INDUSTRY, BACK INTO MODDERFONTEIN ROAD (R25) INTO THE SAME ROUTE DESCRIBED ABOVE TO JOHANNESBURG.

7.1.1.9. JOHANNESBURG PARK CENTRAL TAXI RANK/JACK MINCER (Origin), JABULA MAIN TAXI RANK IN EDENVALE (Destination) - GPCOJATA0334(1001KS1001LB10051468)FROM JOHNNESBURG PARK CENTRAL TAXI RANK, TURN LEFT INTO TWIST STREET, TURN RIGHT INTO CLARENDON PLACE, PROCEED TO LOUIS BOTHA, TURN RIGHT INTO 7TH STR, LEFT INTO 9TH, RIGHT INTO 8TH AVENUE, PROCEED TO CLUB STR PROCEED INTO LINKSFIELD ROAD VIA GLENDOWER, INTO 8TH AVENUE, RIGHT INTO 4TH STREET, RIGHT INTO VAN RIEBECK AVENUE (OFF-LOAD AT EDENMALL RANK) BACK INTO VAN RIEBECK STREET (OFF-LOADING AT EASTLEIGH), BACK INTO EDENVALE ROAD, RIGHT INTO GREENSTONE SHOPPING CENTRE, BACK INTO EDENVALE ROAD INTO LONG MEADOW CIRCLE, BACK INTO EDENVALE ROAD, INTO VAN RIEBECK STREET, RIGHT INTO 7TH STREET, PROCEED INTO JABULA TAXI RANK IN EDENVALE.

RETURN: FROM 7TH STREET, TURN RIGHT INTO POTGIETER STREET, USING THE SAME ROUTE AS ABOVE IN REVERSE.

1) AOGPGP0110639 2) M SITHOLE 5104225426084 9	3) PLOT 49, OLIEVENHOUTBSCH, CENTURION, 0157 ALEXANDRA TAXI ASSOCIATION
4) not available New OL6)	5) 1 x 14 (Seating) Gazette Number: GPGWR294(NEW APPL) (30 Jun 2017)
7.1.) Proposed List of Routes	

- 7.1.1.) Minibus taxi-type service
- 7.1.1.1. JOHANNESBURG JACK MINCER TAXI RANK (Origin), QUEENS (Parktown Estate) (Destination) -GPCOJATA0341(1001YI135KIH00058476)FROM JOHANNESBURG PARK CENTRAL / JACK MINCER TAXI RANK, LOAD, TURN RIGHT INTO TWIST STREET, TURN LEFT INTO CLARENDON PLACE, TURN LEFT INTO BOUNDARY ROAD, TURN LEFT INTO RIDGE ROAD, TURN RIGHT INTO YORK STREET, PROCEED INTO JUBILEE STREET, TURN RIGHT INTO QUEENS STREET, PROCEED TO JOHANNESBURG HOSPITAL TAXI RANK, DROP OFF AND LOAD.

RETURN ROUTE FROM JOHANNEBSURG HOSPITAL TAXI RANK, LOAD, TURN LEFT INTO JUBILEE STREET, PROCEED AND TURN LEFT INTO RIDGE ROAD, TURN RIGHT INTO BOUNDARY ROAD, TURN RIGHT INTO WILLIES ROAD, TURN LEFT INTO CLAIM STREET, TURN RIGHT INTO PLEIN STREET, PROCEED INTO JOHANNESBURG PARK CENTRAL TAXI RANK, DROP OFF AND LOAD.

7.1.1.2. JOHANNESBURG PARK CENTRAL TAXI RANK/JACK MINCER (Origin), CENTURION TAXI RANK (Destination) -

GPCOJATA0310(1001KS1001KT10051459)FROM JOHANNESBURG PARK CENTRAL TAXI RANK, LEFT INTO TWIST STREET, TURN RIGHT CLARENDON PLACE, PROCEED INTO LOUIS BOTHA AVENUE, LEFT INTO HOUGHTON DRIVE, PROCEED TO JOE SLOVO DRIVE PROCEED INTO N1 NORTH, RIGHT INTO OLIFANTSFONTEIN OFF RAMP, LEFT INTO OLD PRETORIA ROAD, RIGHT BRAKFONTEIN ROAD, PROCEED INTO HIGHVELD CBD AREA, BACK INTO OLD PRETORIA ROAD, BACK INTO OLD JOHANESSBURG ROAD, RIGHT INTO ROOIHUIS KRAAL AVE INTO THE SHOPPING COMPLEX, BACK INTO OLD JOHANNESBURG ROAD R101, RIGHT INTO SAREL BAAND STREET, M25, PROCEED VICKI DRIVE (CICULAR), SAREL STREET (M25), RIGHT INTO OLD JOHANESSBURG ROAD, (R101), RIGHT INTO LENCHEN AVENUE, NORTH, SUID STREET, TO CENTURION EXISTING TAXI RANK AND RETURN VIA THE SAME ROUTE.

- 7.1.1.3. JOHANNESBURG PARK CENTRAL TAXI RANK/JACK MINCER (Origin), LIMBRO PARK BUSINESS CENTRE TEMPORARY ALLOCATED TAXI RANK (Destination) - GPCOJATA0313(1001KS1001KW00051462)FROM JOHANNESBURG PARK CENTRAL TAXI RANK, TURN RIGHT INTO TWIST, CLAREDON PLACE, LOUIS BOTHA AVENUE, RIGHT INTO DUNNATOR, HATHORN, LEFT VILJOEN, JOSEPH AVENUE, ATHOL, JOHANESBURG ROAD. LEFT INTO 2ND STREET, CORLET DRIVE, VAN DER LINDE, CANNING ROAD, MAIN ROAD, SHAKESPEARE ROAD, RIGHT VICTORIA ROAD, LEFT INTO SHERDIDAN ROAD, RIGHT INTO LONDON ROAD, LEFT INTO 1ST ROAD, LEFT INTO 2ND AVENUE, RIGHT INTO 3RD ROAD, LEFT INTO MALBORO ROAD, RIGHT INTO LIMBRO PARK BUSINESS CENTRE TEMPORARY ALLOCATED TAXI RANK AND RETURN WITH THE SAME ROUTE IN REVERSE.
- 7.1.1.4. JOHANNESBURG PARK CENTRAL TAXI RANK/JACK MINCER (Origin), LIMBRO PARK BUSINESS CENTRE TEMPORARY ALLOCATED TAXI RANK (Destination) - GPCOJATA0332(1001KS1001KW00051456)FROM JCK MINCER PARK CENTRAL TAXI RANK, TURN LEFT INTO TWIST, TURN RIGHT INTO CLARANDON PLACE, PROCEED INTO LOUI BOTHA AVE, TURN RIGHT INTO HATHON STREET, TURNLEFT INTO JOSEPH STREET, TURN RIGHT INTO ATHOL, TURN LEFT INTO JHB ROAD, TURN LEFT MODDERFONTEIN ROAD, TURN LEFT WORDSWORTH STREET, TURN RIGHT INTO SHAKESPEAR STREET,
- 7.1.1.5. JOHANNESBURG PARK CENTRAL TAXI RANK/JACK MINCER (Origin), JABULA MAIN TAXI RANK IN EDENVALE (Destination) - GPCOJATA0334(1001KS1001LB10051468)FROM JOHNNESBURG PARK CENTRAL TAXI RANK, TURN LEFT INTO TWIST STREET, TURN RIGHT INTO CLARENDON PLACE, PROCEED TO LOUIS BOTHA, TURN RIGHT INTO 7TH STR, LEFT INTO 9TH, RIGHT INTO 8TH AVENUE, PROCEED TO CLUB STR PROCEED INTO LINKSFIELD ROAD VIA GLENDOWER, INTO 8TH AVENUE, RIGHT INTO 4TH STREET, RIGHT INTO VAN RIEBECK AVENUE (OFF-LOAD AT EDENMALL RANK) BACK INTO VAN RIEBECK STREET (OFF-LOADING AT EASTLEIGH), BACK INTO EDENVALE ROAD, RIGHT INTO GREENSTONE SHOPPING CENTRE, BACK INTO EDENVALE ROAD INTO LONG MEADOW CIRCLE, BACK INTO EDENVALE ROAD, INTO VAN RIEBECK STREET, RIGHT INTO 7TH STREET, PROCEED INTO JABULA TAXI RANK IN EDENVALE.

RETURN: FROM 7TH STREET, TURN RIGHT INTO POTGIETER STREET, USING THE SAME ROUTE AS ABOVE IN REVERSE.

7.1.1.6. SANDTON MAIN TAXI RANK @ 5TH STREET (Origin), BELLE OMBRE BUS AND TAXI TERMINUS (Destination) -GPCOJATA0311(1001KU1001KK10051472)FROM SANDTON MAIN TAXI RANK AT 5TH STREET, INTO KATHRINE STREET TURN RIGHT INTO MARLBORO DRIVE, TURN LEFT INTO N1 NORTH PROCEED INTO POTGIETER STREET, INTO BELLE OMBRE TAXI AND BUS AND TERMINALS.

RETURN JOURNEY : INTO SCHUBART AND INTO N1 NO SOUTH, TURN LEFT INTO ROODEPOORT HIGHWAY, TURN LEFT INTO RIVONIA OFF-RAMP INTO RIVONIA ROAD VIA RIVONIA MORNING SIDE , TURN RIGHT INTO SANDTON TAXI RANK.

7.1.1.7. JOHANNESBURG PARK CENTRAL TAXI RANK/JACK MINCER (Origin), MODDERFONTEIN BUS AND TAXI TERMINUS (Destination) - GPCOJATA0322(1001KS1001L400051465)FROM JOHANNESBURG PARK CENTRAL TAXI RANK/ JACK MINCER, TURN LEFT INTO TWIST STREET AND TURN RIGHT INTO CLARENDON PLACE JOINING LOUIS BOTHA AVENUE. PROCEEDING TO ORANGE GROVE AND RIGHT INTO DUNNATOR STREET, LEFT INTO HATHORN STREET STRAIGHT INTO GEORGE AVENUE AND RIGHT INTO CLUB STREET, RIGHT INTO 8TH AVENUE, RIGHT INTO 4TH STREET, TURN LEFT INTO VAN RIEBEECK IN EDENVALE AND PROCEED WITH VAN RIEBEECK STREET, TURN RIGHT INTO GREENSTONE SHOPPING CENTRE, BACK INTO EDENVALE ROAD THEN PROCEED LONGMEADOW BUSSINESS PARK (OFF-LOAD AND LOAD PASSENGERS AT EAST CIRCLE), TURN LEFT INTO MODDERFONTEIN ROAD, (R25), CURVE LEFT INTO JOHANNESBURG ROAD, PROCEEDING INTO CANRENARY STREET, LEFT HIGH STREET, LEFT AGAIN INTO BLOEMFONTEIN AVENUE, UP TO MODDERFONTEIN BUS AND TAXI TERMINUS.

RETURN JOURNEY: BACK INTO BLOEFONTEIN AVENUE, INTO GEORGE STREET, RIGHT INTO MODDERFONTEIN ROAD (R25) CIRCLE, INTO FOUNDERS VIEW BUSINESS INDUSTRY, BACK INTO MODDERFONTEIN ROAD (R25) INTO THE SAME ROUTE DESCRIBED ABOVE TO JOHANNESBURG.

- 7.1.1.8. JOHANNESBURG PARK CENTRAL TAXI RANK/JACK MINCER (Origin), MIDRAND MAIN TAXI RANK @ HALFWAY HOUSE (Destination) - GPCOJATA0339(1001KS1001KN00051463)FROM JOHANNESBURG PARK CENTRAL TAXI RANK/ JACK MINCER IN NOORD STREET INTO TWIST STREET, INTO CLARENDON PLACE, INTO LOUIS BOTHA AVENUE, INTO HOUGHTON DRIVE, INTO N1 NORTH. RIGHT MALBORO DRIVE, LEFT INTO MAIN PRETORIA ROAD VIA KELVIN, RIGHT INTO GIBSON DRIVE, INTO BUCCLEUCH SHOPPING CENTRE, BACK INTO MAIN PRETORIA ROAD, RIGHT INTO WOODMEAD DRIVE, RIGHT INTO WOODMEAD SHOPPING CENTRE (OFF-LOAD & PICK-UP PASSENGERS), BACK INTO WOODMEAD DRIVE, TURN RIGHT INTO R564, WOODMEAD NORTH, TURN LEFT INTO MAIN PRETORIA ROAD, TURN LEFT INTO ALLANDALE DRIVE, TURN RIGHT INTO BEKKER STREET, INTO WATERFALL PARK (OFF-LOAD & PICK-UP PASSENGERS), PROCEED INTO VORNA VALLEY SHOPPING CENTRE, BACK INTO LEVER ROAD, PROCEED TO HALFWAY SHOPPING CENTRE, BACK TO LEVER ROAD, INTO MIDWAY SHOPPING CENTRE, PROCEED TO SUPER SPAR SHOPPING CENTRE, PROCEED TO CARLSWALD SURBURB, BACK INTO LEVER ROAD, PROCEED TO MIDWAY SHOPPING CENTRE, PROCEED INTO VODA WORLD, THEN PROCEED TO NOORDWYK SHOPPING CENTRE, BACK INTO LEVER ROAD, INTO LE ROUX AVE. VIA CENETARY CENTRE, INTO GRAND CENTRAL (OFF-LOAD & PICK UP PASSENGERS), BACK INTO RICHARDS AVENUE, VIA GALLAGER ESTATE, TURN INTO MAIN PRETORIA ROAD, INTO HALFWAY HOUSE TAXI RANK, TURN RIGHT INTO MAIN PRETORIA ROAD VIA CROWTHRONE, BACK INTO MAIN PRETORIA ROAD, INTO COOPERATE PARK INDUSTRY, BACK TO PRETORIA ROAD INTO COOPERATES PARK NORTH, TURN RIGHT INTO SAMRAND PARK, TURN LEFT INTO OLIEVENHOUTBOSCH VIA KOSMOSDAL INDUSTRY (PICK UP & OFF-LOAD), INTO SAMRAND INDUSTRIAL AREA, BACK WITH THE SAME ROUTE TO JOHANNESBURG IN REVERSE.
- 7.1.1.9. JOHANNESBURG PARK CENTRAL TAXI RANK/JACK MINCER (Origin), NORWOOD BUS AND TAXI TERMINAL AT ATHOL AND HAMLIN STREET (Destination) - GPCOJATA0321(1001KS1001L300051464)FROM JOHANNESBURG PARK CENTRAL TAXI RANK/ JACK MINCER TAXI RANK, LEFT INTO TWIST STREET, INTO CLAREDON PLACE, LOUIS BOTHA, TURN LEFT INTO OSBORN DRIVE, TURN RIGHT INTO GRANT AVENUE, PROCEED INTO 6TH AVENUE, TURN RIGHT INTO NORWOOD SHOPPING CENTRE, BACK INTO 6TH AVENUE, TURN RIGHT INTO HAMLIN EXTENSION, TURN INTO BUS AND TAXI TERMINAL AT ATHOL ROAD, BACK INTO HAMLIN STREET, TURN RIGHT INTO SCOTTS STREET (OFF-LOAD & PICK UP PASSENGERS), BACK INTO HAMLIN STREET, INTO BUS & TAXI TERMINAL AND RETURN VIA THE SAME ROUTE IN REVERSE.

3) PLOT 49, OLIEVENHOUTBSCH, CENTURION, 0157

GPGWR294(NEW APPL) (30 Jun

ALEXANDRA TAXI ASSOCIATION

2017)

5) 1 x 14 (Seating)

Gazette Number:

1) AOGPGP0110640 2) M SITHOLE 5104225426084 2

4) not available New OL

6)

7.1.) Proposed List of Routes

- 7.1.1.) Minibus taxi-type service
- 7.1.1.1. JOHANNESBURG PARK CENTRAL TAXI RANK/JACK MINCER (Origin), LIMBRO PARK BUSINESS CENTRE TEMPORARY ALLOCATED TAXI RANK (Destination) - GPCOJATA0332(1001KS1001KW00051456)FROM JCK MINCER PARK CENTRAL TAXI RANK, TURN LEFT INTO TWIST, TURN RIGHT INTO CLARANDON PLACE, PROCEED INTO LOUI BOTHA AVE, TURN RIGHT INTO HATHON STREET, TURNLEFT INTO JOSEPH STREET, TURN RIGHT INTO ATHOL, TURN LEFT INTO JHB ROAD, TURN LEFT MODDERFONTEIN ROAD, TURN LEFT WORDSWORTH STREET, TURN RIGHT INTO SHAKESPEAR STREET,
- 7.1.1.2. JOHANNESBURG PARK CENTRAL TAXI RANK/JACK MINCER (Origin), LIMBRO PARK BUSINESS CENTRE TEMPORARY ALLOCATED TAXI RANK (Destination) - GPCOJATA0313(1001KS1001KW00051462)FROM JOHANNESBURG PARK CENTRAL TAXI RANK, TURN RIGHT INTO TWIST, CLAREDON PLACE, LOUIS BOTHA AVENUE, RIGHT INTO DUNNATOR, HATHORN, LEFT VILJOEN, JOSEPH AVENUE, ATHOL, JOHANESSBURG ROAD. LEFT INTO 2ND STREET, CORLET DRIVE, VAN DER LINDE, CANNING ROAD, MAIN ROAD, SHAKESPEARE ROAD, RIGHT VICTORIA ROAD, LEFT INTO SHERDIDAN ROAD, RIGHT INTO LONDON ROAD, LEFT INTO 1ST ROAD, LEFT INTO 2ND AVENUE, RIGHT INTO 3RD ROAD, LEFT INTO MALBORO ROAD, RIGHT INTO LIMBRO PARK BUSINESS CENTRE TEMPORARY ALLOCATED TAXI RANK AND RETURN WITH THE SAME ROUTE IN REVERSE.
- 7.1.1.3. MIDRAND MAIN TAXI RANK @ HALFWAY HOUSE (Origin), RIET-GAT TAXI RANK (MABOPANE) (Destination) -GPCOJATA0333(1001KN1001KJ10051470)FROM MIDRAND TAXI RANK, LOAD, TURN RIGHT INTO SOUTH STREET, tURN RIGHT INTO OLD PRETORIA MAIN ROAD, PROCEED STRAIGHT INTO VALLALA VOORTREKKER HOOGTER, PROCEED STRAIGHT INTO POTGIETER STREET, TURN LEFT BLOED STREET, TURN RIGHT INTO DF MALAN DRIVE WEST, TURN LEFT INTO R80 (MABOPANE HIGHWAY), PROCEED AND TURN LEFT INTO MABOPANE STATION REITGAT TAXI RANK, DROP OFF AND LOAD
- 7.1.1.4. SANDTON MAIN TAXI RANK @ 5TH STREET (Origin), BELLE OMBRE BUS AND TAXI TERMINUS (Destination) -

GPCOJATA0311(1001KU1001KK10051472)FROM SANDTON MAIN TAXI RANK AT 5TH STREET, INTO KATHRINE STREET TURN RIGHT INTO MARLBORO DRIVE, TURN LEFT INTO N1 NORTH PROCEED INTO POTGIETER STREET, INTO BELLE OMBRE TAXI AND BUS AND TERMINALS.

RETURN JOURNEY : INTO SCHUBART AND INTO N1 NO SOUTH, TURN LEFT INTO ROODEPOORT HIGHWAY, TURN LEFT INTO RIVONIA OFF-RAMP INTO RIVONIA ROAD VIA RIVONIA MORNING SIDE , TURN RIGHT INTO SANDTON TAXI RANK.

- 7.1.1.5. JOHANNESBURG PARK CENTRAL TAXI RANK/JACK MINCER (Origin), MIDRAND MAIN TAXI RANK @ HALFWAY HOUSE (Destination) - GPCOJATA0339(1001KS1001KN00051463)FROM JOHANNESBURG PARK CENTRAL TAXI RANK/ JACK MINCER IN NOORD STREET INTO TWIST STREET, INTO CLARENDON PLACE, INTO LOUIS BOTHA AVENUE, INTO HOUGHTON DRIVE, INTO N1 NORTH. RIGHT MALBORO DRIVE, LEFT INTO MAIN PRETORIA ROAD VIA KELVIN, RIGHT INTO GIBSON DRIVE, INTO BUCCLEUCH SHOPPING CENTRE, BACK INTO MAIN PRETORIA ROAD, RIGHT INTO WOODMEAD DRIVE, RIGHT INTO WOODMEAD SHOPPING CENTRE (OFF-LOAD & PICK-UP PASSENGERS), BACK INTO WOODMEAD DRIVE, TURN RIGHT INTO R564, WOODMEAD NORTH, TURN LEFT INTO MAIN PRETORIA ROAD, TURN LEFT INTO ALLANDALE DRIVE, TURN RIGHT INTO BEKKER STREET, INTO WATERFALL PARK (OFF-LOAD & PICK-UP PASSENGERS), PROCEED INTO VORNA VALLEY SHOPPING CENTRE, BACK INTO LEVER ROAD, PROCEED TO HALFWAY SHOPPING CENTRE, BACK TO LEVER ROAD, INTO MIDWAY SHOPPING CENTRE, PROCEED TO SUPER SPAR SHOPPING CENTRE, PROCEED TO CARLSWALD SURBURB, BACK INTO LEVER ROAD, PROCEED TO MIDWAY SHOPPING CENTRE, PROCEED INTO VODA WORLD, THEN PROCEED TO NOORDWYK SHOPPING CENTRE, BACK INTO LEVER ROAD, INTO LE ROUX AVE. VIA CENETARY CENTRE, INTO GRAND CENTRAL (OFF-LOAD & PICK UP PASSENGERS), BACK INTO RICHARDS AVENUE, VIA GALLAGER ESTATE, TURN INTO MAIN PRETORIA ROAD, INTO HALFWAY HOUSE TAXI RANK, TURN RIGHT INTO MAIN PRETORIA ROAD VIA CROWTHRONE, BACK INTO MAIN PRETORIA ROAD, INTO COOPERATE PARK INDUSTRY, BACK TO PRETORIA ROAD INTO COOPERATES PARK NORTH, TURN RIGHT INTO SAMRAND PARK, TURN LEFT INTO OLIEVENHOUTBOSCH VIA KOSMOSDAL INDUSTRY (PICK UP & OFF-LOAD), INTO SAMRAND INDUSTRIAL AREA, BACK WITH THE SAME ROUTE TO JOHANNESBURG IN REVERSE.
- 7.1.1.6. JOHANNESBURG PARK CENTRAL TAXI RANK/JACK MINCER (Origin), NORWOOD BUS AND TAXI TERMINAL AT ATHOL AND HAMLIN STREET (Destination) - GPCOJATA0321(1001KS1001L300051464)FROM JOHANNESBURG PARK CENTRAL TAXI RANK/ JACK MINCER TAXI RANK, LEFT INTO TWIST STREET, INTO CLAREDON PLACE, LOUIS BOTHA, TURN LEFT INTO OSBORN DRIVE, TURN RIGHT INTO GRANT AVENUE, PROCEED INTO 6TH AVENUE, TURN RIGHT INTO NORWOOD SHOPPING CENTRE, BACK INTO 6TH AVENUE, TURN RIGHT INTO HAMLIN EXTENSION, TURN INTO BUS AND TAXI TERMINAL AT ATHOL ROAD, BACK INTO HAMLIN STREET, TURN RIGHT INTO SCOTTS STREET (OFF-LOAD & PICK UP PASSENGERS), BACK INTO HAMLIN STREET, INTO BUS & TAXI TERMINAL AND RETURN VIA THE SAME ROUTE IN REVERSE.
- 7.1.1.7. JOHANNESBURG PARK CENTRAL TAXI RANK/JACK MINCER (Origin), MODDERFONTEIN BUS AND TAXI TERMINUS (Destination) - GPCOJATA0322(1001KS1001L400051465)FROM JOHANNESBURG PARK CENTRAL TAXI RANK/ JACK MINCER, TURN LEFT INTO TWIST STREET AND TURN RIGHT INTO CLARENDON PLACE JOINING LOUIS BOTHA AVENUE. PROCEEDING TO ORANGE GROVE AND RIGHT INTO DUNNATOR STREET, LEFT INTO HATHORN STREET STRAIGHT INTO GEORGE AVENUE AND RIGHT INTO CLUB STREET, RIGHT INTO 8TH AVENUE, RIGHT INTO 4TH STREET, TURN LEFT INTO VAN RIEBEECK IN EDENVALE AND PROCEED WITH VAN RIEBEECK STREET, TURN RIGHT INTO GREENSTONE SHOPPING CENTRE, BACK INTO EDENVALE ROAD THEN PROCEED LONGMEADOW BUSSINESS PARK (OFF-LOAD AND LOAD PASSENGERS AT EAST CIRCLE), TURN LEFT INTO MODDERFONTEIN ROAD, (R25), CURVE LEFT INTO JOHANNESBURG ROAD, PROCEEDING INTO CANRENARY STREET, LEFT HIGH STREET, LEFT AGAIN INTO BLOEMFONTEIN AVENUE, UP TO MODDERFONTEIN BUS AND TAXI TERMINUS.

RETURN JOURNEY: BACK INTO BLOEFONTEIN AVENUE, INTO GEORGE STREET, RIGHT INTO MODDERFONTEIN ROAD (R25) CIRCLE, INTO FOUNDERS VIEW BUSINESS INDUSTRY, BACK INTO MODDERFONTEIN ROAD (R25) INTO THE SAME ROUTE DESCRIBED ABOVE TO JOHANNESBURG.

7.1.1.8. JOHANNESBURG JACK MINCER TAXI RANK (Origin), QUEENS (Parktown Estate) (Destination) -GPCOJATA0341(1001YI135KIH00058476)FROM JOHANNESBURG PARK CENTRAL / JACK MINCER TAXI RANK, LOAD, TURN RIGHT INTO TWIST STREET, TURN LEFT INTO CLARENDON PLACE, TURN LEFT INTO BOUNDARY ROAD, TURN LEFT INTO RIDGE ROAD, TURN RIGHT INTO YORK STREET, PROCEED INTO JUBILEE STREET, TURN RIGHT INTO QUEENS STREET, PROCEED TO JOHANNESBURG HOSPITAL TAXI RANK, DROP OFF AND LOAD.

RETURN ROUTE

FROM JOHANNEBSURG HOSPITAL TAXI RANK, LOAD, TURN LEFT INTO JUBILEE STREET, PROCEED AND TURN LEFT INTO RIDGE ROAD, TURN RIGHT INTO BOUNDARY ROAD, TURN RIGHT INTO WILLIES ROAD, TURN LEFT INTO CLAIM STREET, TURN RIGHT INTO PLEIN STREET, PROCEED INTO JOHANNESBURG PARK CENTRAL TAXI RANK, DROP OFF AND LOAD.

1) AOGPGP0110690 2) JL MOABELO 6912165793084

New OL

1
 not available

6)

- 3) 50-14 AVENUE, ALEXANDRA, JOHANNESBURG, 2090 ALEXANDRA TAXI ASSOCIATION
 5) 1 x 15 (Seating)
 Gazette Number: GPGWR294(NEW APPL) (30 Jun 2017)

- 7.1.) Proposed List of Routes
- 7.1.1.) Minibus taxi-type service
- 7.1.1.1. ALEXANDRA MAIN TAXI RANK @ 15TH AVENUE (Origin), DOORNFONEIN BUS AND TAXI TERMINALS (RANK) (Destination) - GPCOJATA0314(1001KI1001KX00051488)FROM ALEXANDRA MAIN TAXI RANK AT 15TH AVENUE, TURN RIGHT INTO ROOSEVELDT, RIGHT INTO WATT STREET, PROCEED TO PAN AFRICA TAXI RANK TURN LEFT INTO 3RD STREET, TURN RIGHT INTO WATT STREET, TURN LEFT INTO MAIN PRETORIA ROAD PROCEED INTO LOUIS BOTHA AVENUE, TURN LEFT INTO JOE SLOVO DRIVE, LEFT INTO ST ANDREWS STREET, TURN RIGHT INTO BUS AND TAXI TERMINALS IN DOORFONTEIN.

RETURN JOURNEY: TURN RIGHT INTO CHARLES STREET, BACK INTO JOE SLOVO, RETURN JOUNEY AS DESCRIBED ABOVE IN REVERSE.

7.1.1.2. ALEXANDRA MAIN TAXI RANK @ 15TH AVENUE (Origin), JOHANNESBURG PARK CENTRAL TAXI RANK/JACK MINCER (Destination) - GPCOJATA0326(1001KI1001KS00051476)FROM ALEXANDRA MAIN TAXI RANK @ 15TH AVENUE, RIGHT INTO ROOSEVELDT, RIGHT INTO WATT STREET INTO PAN AFRICA TAXI RANK, LEFT INTO 3RD STREET, RIGHT INTO WATT STREET, LEFT INTO MAIN PRETORIA ROAD PROCEED INTO LOUIS BOTHA AVENUE VIA BALFOUR SHOPPING CENTRE VIA ORANGE GROVE VIA YEOVILLE PROCEED TO CLAREDON PLACE PROCEED TO KLEIN STREET, LEFT INTO BREE STREET, LEFT INTO TWIST STREET INTO JACK MINCER/PARK CENTRAL TAXI RANK.

RETURN JOURNEY: TURN LEFT INTO TWIST INTO CLAREDON PLACE THEN USE THE SAME ROUTE AS ABOVE.

ALTERNATIVE RETURN JOURNEY:

FROM JACK MINCER, LEFT INTO TWIST, TURN RIGHT INTO CLAREDON PLACE, PROCEED TO LOUIS BOTHA, TURN LEFT INTO HOUGHTON DRIVE, PROCEED TO JOE SLOVO DRIVE, RIGHT INTO N1 SOUTH INTO N1 NORTH, OFF-RAMP INTO GREYSTON DRIVE, TURN RIGHT INTO GREYSTON DRIVE, PROCEED TO RAUTENBACH STREET, LEFT INTO FOX STREET, RIGHT INTO THORA CRESENT, LEFT MAIN PRETORIA ROAD, RIGHT INTO 4TH STREET IN MALBORO, RIGHT INTO 1ST AVENUE, LEFT INTO VASCO DA GAMA, RIGHT INTO 16TH AVENUE, RIGHT INTO SELBOURNE STREET INTO 15 TH AVENUE MAIN TAXI RANK.

7.1.1.3. ALEXANDRA MAIN TAXI RANK @ 15TH AVENUE (Origin), NATALSPRUIT HOSPITAL TAXI RANK IN KATLEHONG (Destination) - GPCOJATA0323(1001KI1001L510051478)FROM ALEXANDRA MAIN TAXI RANK @ 15TH AVENUE, TURN RIGHT INTO ROOSEVELT, TURN RIGHT INTO WATT STREET, TURN LEFT INTO 2ND STREET, TURN INTO PAN AFRICA TAXI RANK, TURN LEFT INTO LONDON ROAD, TURN RIGHT INTO CANNING ROAD, INTO MAIN ROAD THEN PROCEED TO WORDSWORTH ROAD, TURN LEFT INTO MODDERFONTEIN ROAD, LEFT INTO N3, LEFT INTO R103, INTO REEF ROAD, INTO MASAKHANE STREET, INTO KGOTSO STREET, RIGHT INTO NATALSPRUIT TAXI RANK IN KATLEHONG.

RETURN JOURNEY: FROM KATLEHONG WITH THE SAME ROUTE UP TO PAN AFRICA TAXI RANK, LEFT INTO SECOND STREET, RIGHT INTO SELBOURNE STREET, LEFT INTO 12TH AVENUE, RIGHT INTO SELBOURNE NORTH, RIGHT INTO 15TH AVENUE, LEFT INTO SELBOURNE, RIGHT INTO 18TH AVENUE, LEFT INTO ROOSEVELDT VIA FAR EASTBANK, RIGHT INTO FAR EASTBANK DRIVE, LEFT INTO AFRICA STREET, INTO SOUTH AFIRICA CRESCENT INTO TSUTSUMANI VILLAGE AND RETURN TO 15TH AVENUE TAXI RANK.

7.1.1.4. JOHANNESBURG JACK MINCER TAXI RANK (Origin), QUEENS (Parktown Estate) (Destination) -GPCOJATA0341(1001YI135KIH00058476)FROM JOHANNESBURG PARK CENTRAL / JACK MINCER TAXI RANK, LOAD, TURN RIGHT INTO TWIST STREET, TURN LEFT INTO CLARENDON PLACE, TURN LEFT INTO BOUNDARY ROAD, TURN LEFT INTO RIDGE ROAD, TURN RIGHT INTO YORK STREET, PROCEED INTO JUBILEE STREET, TURN RIGHT INTO QUEENS STREET, PROCEED TO JOHANNESBURG HOSPITAL TAXI RANK, DROP OFF AND LOAD.

RETURN ROUTE

FROM JOHANNEBSURG HOSPITAL TAXI RANK, LOAD, TURN LEFT INTO JUBILEE STREET, PROCEED AND TURN LEFT INTO RIDGE ROAD, TURN RIGHT INTO BOUNDARY ROAD, TURN RIGHT INTO WILLIES ROAD, TURN LEFT INTO CLAIM STREET, TURN RIGHT INTO PLEIN STREET, PROCEED INTO JOHANNESBURG PARK

CENTRAL TAXI RANK, DROP OFF AND LOAD.

7.1.1.5. ALEXANDRA MAIN TAXI RANK @ 15TH AVENUE (Origin), JOHANNESBURG TEMPORARY ALLOCATED TAXI RANK @ CNR ALBERT & DELVERS STREET (Destination) - GPCOJATA0324(1001KI1001L600051484)FROM ALEXANDRA MAIN TAXI RANK AT 15TH AVENUE, RIGHT INTO ROOSEVELDT STREET, RIGHT INTO WATT STREET INTO PAN AFRICA TAXI RANK, LEFT INTO 3RD STREET, RIGHT INTO WATT STREET, LEFT INTO MAIN PRETORIA ROAD, PROCEED TO LOUIS BOTHA AVENUE, PROCEED TO CLARENDON PLACE, PROCEED TO KLEIN STREET, PROCEED INTO VON WILLIEGH STREET, LEFT INTO JOHANNESBURG TEMPOARY ALLOCATED TAXI RANK @ CORNER OF ALBERT AND DELVERS STREET).

RETURN JOURNEY, WITH THE SAME ROUTE UP TO PAN AFRICA TAXI RANK, LEFT INTO 2ND STREET, PROCEED TO SELBOURNE STREET, LEFT INTO 12TH AVENUE, RIGHT INTO SELBOURNE NORTH, RIGHT INTO 15TH AVENUE, LEFT INTO SELBOURNE, RIGHT INTO 18TH AVENUE, LEFT INTO ROOSEVELDT VIA EASTBANK, FAR EASTBANK, RIGHT INTO FAR EASTBANK DRIVE, LEFT INTO SOUTH AFRICA CRESCENT IN TSUTSUMANI VILLAGE, BACK USING SAME ROUTE TO 15TH AVENUE TAXI RANK.

- 7.1.1.6. ALEXANDRA MAIN TAXI RANK @ 15TH AVENUE (Origin), ALEXANDRA LOCAL OPERATIONS (Destination) -GPCOJATA0327(1001KI1001L900051483)FROM ALEXANDRA MAIN TAXI RANK AT 15TH AVENUE ALEXANDRA VIA THE FOLLOWING ROUTES TO PAN AFRICA: SELBOURNE STREET, INTO JOE NHLANHLA STREET, VASCO DA GAM, MALBORO, ROOSEVELT, EASTBANK, TSUTSUMANI VILLAGE AND LONDON ROAD, AND BACK INTO THE RANK AT 15TH AVENUE RANK, IN REVERSE.
- 7.1.1.7. JOHANNESBURG PARK CENTRAL TAXI RANK/JACK MINCER (Origin), NORWOOD BUS AND TAXI TERMINAL AT ATHOL AND HAMLIN STREET (Destination) - GPCOJATA0321(1001KS1001L300051464)FROM JOHANNESBURG PARK CENTRAL TAXI RANK/ JACK MINCER TAXI RANK, LEFT INTO TWIST STREET, INTO CLAREDON PLACE, LOUIS BOTHA, TURN LEFT INTO OSBORN DRIVE, TURN RIGHT INTO GRANT AVENUE, PROCEED INTO 6TH AVENUE, TURN RIGHT INTO NORWOOD SHOPPING CENTRE, BACK INTO 6TH AVENUE, TURN RIGHT INTO HAMLIN EXTENSION, TURN INTO BUS AND TAXI TERMINAL AT ATHOL ROAD, BACK INTO HAMLIN STREET, TURN RIGHT INTO SCOTTS STREET (OFF-LOAD & PICK UP PASSENGERS), BACK INTO HAMLIN STREET, INTO BUS & TAXI TERMINAL AND RETURN VIA THE SAME ROUTE IN REVERSE.
- 7.1.1.8. JOHANNESBURG PARK CENTRAL TAXI RANK/JACK MINCER (Origin), LIMBRO PARK BUSINESS CENTRE TEMPORARY ALLOCATED TAXI RANK (Destination) - GPCOJATA0313(1001KS1001KW00051462)FROM JOHANNESBURG PARK CENTRAL TAXI RANK, TURN RIGHT INTO TWIST, CLAREDON PLACE, LOUIS BOTHA AVENUE, RIGHT INTO DUNNATOR, HATHORN, LEFT VILJOEN, JOSEPH AVENUE, ATHOL, JOHANESSBURG ROAD. LEFT INTO 2ND STREET, CORLET DRIVE, VAN DER LINDE, CANNING ROAD, MAIN ROAD, SHAKESPEARE ROAD, RIGHT VICTORIA ROAD, LEFT INTO SHERDIDAN ROAD, RIGHT INTO LONDON ROAD, LEFT INTO 1ST ROAD, LEFT INTO 2ND AVENUE, RIGHT INTO 3RD ROAD, LEFT INTO MALBORO ROAD, RIGHT INTO LIMBRO PARK BUSINESS CENTRE TEMPORARY ALLOCATED TAXI RANK AND RETURN WITH THE SAME ROUTE IN REVERSE.

1) AOGPGP0110690 2) JL MOABELO 6912165793084	3) 50-14 AVENUE, ALEXANDRA, JOHANNESBURG,	
5	2090 ALEXANDRA TAXI ASSOCIATION	
4) not available New OL6)	5) 1 x 15 (Seating) Gazette Number: GPGWR294(NEW APPL) (30 Jun 2017)	

- 7.1.) Proposed List of Routes
- 7.1.1.) Minibus taxi-type service
- 7.1.1.1. JOHANNESBURG PARK CENTRAL TAXI RANK/JACK MINCER (Origin), LIMBRO PARK BUSINESS CENTRE TEMPORARY ALLOCATED TAXI RANK (Destination) - GPCOJATA0332(1001KS1001KW00051456)FROM JCK MINCER PARK CENTRAL TAXI RANK, TURN LEFT INTO TWIST, TURN RIGHT INTO CLARANDON PLACE, PROCEED INTO LOUI BOTHA AVE, TURN RIGHT INTO HATHON STREET, TURNLEFT INTO JOSEPH STREET, TURN RIGHT INTO ATHOL, TURN LEFT INTO JHB ROAD, TURN LEFT MODDERFONTEIN ROAD, TURN LEFT WORDSWORTH STREET, TURN RIGHT INTO SHAKESPEAR STREET,
- 7.1.1.2. JOHANNESBURG PARK CENTRAL TAXI RANK/JACK MINCER (Origin), LIMBRO PARK BUSINESS CENTRE TEMPORARY ALLOCATED TAXI RANK (Destination) - GPCOJATA0313(1001KS1001KW00051462)FROM JOHANNESBURG PARK CENTRAL TAXI RANK, TURN RIGHT INTO TWIST, CLAREDON PLACE, LOUIS BOTHA AVENUE, RIGHT INTO DUNNATOR, HATHORN, LEFT VILJOEN, JOSEPH AVENUE, ATHOL, JOHANESBURG ROAD. LEFT INTO 2ND STREET, CORLET DRIVE, VAN DER LINDE, CANNING ROAD, MAIN ROAD, SHAKESPEARE

ROAD, RIGHT VICTORIA ROAD, LEFT INTO SHERDIDAN ROAD, RIGHT INTO LONDON ROAD, LEFT INTO 1ST ROAD, LEFT INTO 2ND AVENUE, RIGHT INTO 3RD ROAD, LEFT INTO MALBORO ROAD, RIGHT INTO LIMBRO PARK BUSINESS CENTRE TEMPORARY ALLOCATED TAXI RANK AND RETURN WITH THE SAME ROUTE IN REVERSE.

- 7.1.1.3. JOHANNESBURG PARK CENTRAL TAXI RANK/JACK MINCER (Origin), NORWOOD BUS AND TAXI TERMINAL AT ATHOL AND HAMLIN STREET (Destination) - GPCOJATA0321(1001KS1001L300051464)FROM JOHANNESBURG PARK CENTRAL TAXI RANK/ JACK MINCER TAXI RANK, LEFT INTO TWIST STREET, INTO CLAREDON PLACE, LOUIS BOTHA, TURN LEFT INTO OSBORN DRIVE, TURN RIGHT INTO GRANT AVENUE, PROCEED INTO 6TH AVENUE, TURN RIGHT INTO NORWOOD SHOPPING CENTRE, BACK INTO 6TH AVENUE, TURN RIGHT INTO HAMLIN EXTENSION, TURN INTO BUS AND TAXI TERMINAL AT ATHOL ROAD, BACK INTO HAMLIN STREET, TURN RIGHT INTO SCOTTS STREET (OFF-LOAD & PICK UP PASSENGERS), BACK INTO HAMLIN STREET, INTO BUS & TAXI TERMINAL AND RETURN VIA THE SAME ROUTE IN REVERSE.
- 7.1.1.4. JOHANNESBURG JACK MINCER TAXI RANK (Origin), QUEENS (Parktown Estate) (Destination) -GPCOJATA0341(1001YI135KIH00058476)FROM JOHANNESBURG PARK CENTRAL / JACK MINCER TAXI RANK, LOAD, TURN RIGHT INTO TWIST STREET, TURN LEFT INTO CLARENDON PLACE, TURN LEFT INTO BOUNDARY ROAD, TURN LEFT INTO RIDGE ROAD, TURN RIGHT INTO YORK STREET, PROCEED INTO JUBILEE STREET, TURN RIGHT INTO QUEENS STREET, PROCEED TO JOHANNESBURG HOSPITAL TAXI RANK, DROP OFF AND LOAD.

RETURN ROUTE

FROM JOHANNEBSURG HOSPITAL TAXI RANK, LOAD, TURN LEFT INTO JUBILEE STREET, PROCEED AND TURN LEFT INTO RIDGE ROAD, TURN RIGHT INTO BOUNDARY ROAD, TURN RIGHT INTO WILLIES ROAD, TURN LEFT INTO CLAIM STREET, TURN RIGHT INTO PLEIN STREET, PROCEED INTO JOHANNESBURG PARK CENTRAL TAXI RANK, DROP OFF AND LOAD.

- 7.1.1.5. ALEXANDRA MAIN TAXI RANK @ 15TH AVENUE (Origin), ALEXANDRA LOCAL OPERATIONS (Destination) -GPCOJATA0327(1001KI1001L900051483)FROM ALEXANDRA MAIN TAXI RANK AT 15TH AVENUE ALEXANDRA VIA THE FOLLOWING ROUTES TO PAN AFRICA: SELBOURNE STREET, INTO JOE NHLANHLA STREET, VASCO DA GAM, MALBORO, ROOSEVELT, EASTBANK, TSUTSUMANI VILLAGE AND LONDON ROAD, AND BACK INTO THE RANK AT 15TH AVENUE RANK, IN REVERSE.
- 7.1.1.6. ALEXANDRA MAIN TAXI RANK @ 15TH AVENUE (Origin), JOHANNESBURG TEMPORARY ALLOCATED TAXI RANK @ CNR ALBERT & DELVERS STREET (Destination) - GPCOJATA0324(1001KI1001L600051484)FROM ALEXANDRA MAIN TAXI RANK AT 15TH AVENUE, RIGHT INTO ROOSEVELDT STREET, RIGHT INTO WATT STREET INTO PAN AFRICA TAXI RANK, LEFT INTO 3RD STREET, RIGHT INTO WATT STREET, LEFT INTO MAIN PRETORIA ROAD, PROCEED TO LOUIS BOTHA AVENUE, PROCEED TO CLARENDON PLACE, PROCEED TO KLEIN STREET, PROCEED INTO VON WILLIEGH STREET, LEFT INTO JOHANNESBURG TEMPOARY ALLOCATED TAXI RANK @ CORNER OF ALBERT AND DELVERS STREET).

RETURN JOURNEY, WITH THE SAME ROUTE UP TO PAN AFRICA TAXI RANK, LEFT INTO 2ND STREET, PROCEED TO SELBOURNE STREET, LEFT INTO 12TH AVENUE, RIGHT INTO SELBOURNE NORTH, RIGHT INTO 15TH AVENUE, LEFT INTO SELBOURNE, RIGHT INTO 18TH AVENUE, LEFT INTO ROOSEVELDT VIA EASTBANK, FAR EASTBANK, RIGHT INTO FAR EASTBANK DRIVE, LEFT INTO SOUTH AFRICA CRESCENT IN TSUTSUMANI VILLAGE, BACK USING SAME ROUTE TO 15TH AVENUE TAXI RANK.

7.1.1.7. ALEXANDRA MAIN TAXI RANK @ 15TH AVENUE (Origin), DOORNFONEIN BUS AND TAXI TERMINALS (RANK) (Destination) - GPCOJATA0314(1001KI1001KX00051488)FROM ALEXANDRA MAIN TAXI RANK AT 15TH AVENUE, TURN RIGHT INTO ROOSEVELDT, RIGHT INTO WATT STREET, PROCEED TO PAN AFRICA TAXI RANK TURN LEFT INTO 3RD STREET, TURN RIGHT INTO WATT STREET, TURN LEFT INTO MAIN PRETORIA ROAD PROCEED INTO LOUIS BOTHA AVENUE, TURN LEFT INTO JOE SLOVO DRIVE, LEFT INTO ST ANDREWS STREET, TURN RIGHT INTO BUS AND TAXI TERMINALS IN DOORFONTEIN.

RETURN JOURNEY: TURN RIGHT INTO CHARLES STREET, BACK INTO JOE SLOVO, RETURN JOUNEY AS DESCRIBED ABOVE IN REVERSE.

7.1.1.8. ALEXANDRA MAIN TAXI RANK @ 15TH AVENUE (Origin), JOHANNESBURG PARK CENTRAL TAXI RANK/JACK MINCER (Destination) - GPCOJATA0326(1001KI1001KS00051476)FROM ALEXANDRA MAIN TAXI RANK @ 15TH AVENUE, RIGHT INTO ROOSEVELDT, RIGHT INTO WATT STREET INTO PAN AFRICA TAXI RANK, LEFT INTO 3RD STREET, RIGHT INTO WATT STREET, LEFT INTO MAIN PRETORIA ROAD PROCEED INTO LOUIS BOTHA AVENUE VIA BALFOUR SHOPPING CENTRE VIA ORANGE GROVE VIA YEOVILLE PROCEED TO CLAREDON

PLACE PROCEED TO KLEIN STREET, LEFT INTO BREE STREET, LEFT INTO TWIST STREET INTO JACK MINCER/PARK CENTRAL TAXI RANK.

RETURN JOURNEY: TURN LEFT INTO TWIST INTO CLAREDON PLACE THEN USE THE SAME ROUTE AS ABOVE.

ALTERNATIVE RETURN JOURNEY:

FROM JACK MINCER, LEFT INTO TWIST, TURN RIGHT INTO CLAREDON PLACE, PROCEED TO LOUIS BOTHA, TURN LEFT INTO HOUGHTON DRIVE, PROCEED TO JOE SLOVO DRIVE, RIGHT INTO N1 SOUTH INTO N1 NORTH, OFF-RAMP INTO GREYSTON DRIVE, TURN RIGHT INTO GREYSTON DRIVE, PROCEED TO RAUTENBACH STREET, LEFT INTO FOX STREET, RIGHT INTO THORA CRESENT, LEFT MAIN PRETORIA ROAD, RIGHT INTO 4TH STREET IN MALBORO, RIGHT INTO 1ST AVENUE, LEFT INTO VASCO DA GAMA, RIGHT INTO 16TH AVENUE, RIGHT INTO SELBOURNE STREET INTO 15 TH AVENUE MAIN TAXI RANK.

7.1.1.9. ALEXANDRA MAIN TAXI RANK @ 15TH AVENUE (Origin), NATALSPRUIT HOSPITAL TAXI RANK IN KATLEHONG (Destination) - GPCOJATA0323(1001KI1001L510051478)FROM ALEXANDRA MAIN TAXI RANK @ 15TH AVENUE, TURN RIGHT INTO ROOSEVELT, TURN RIGHT INTO WATT STREET, TURN LEFT INTO 2ND STREET, TURN INTO PAN AFRICA TAXI RANK, TURN LEFT INTO LONDON ROAD, TURN RIGHT INTO CANNING ROAD, INTO MAIN ROAD THEN PROCEED TO WORDSWORTH ROAD, TURN LEFT INTO MODDERFONTEIN ROAD, LEFT INTO N3, LEFT INTO R103, INTO REEF ROAD, INTO MASAKHANE STREET, INTO KGOTSO STREET, RIGHT INTO NATALSPRUIT TAXI RANK IN KATLEHONG.

RETURN JOURNEY: FROM KATLEHONG WITH THE SAME ROUTE UP TO PAN AFRICA TAXI RANK, LEFT INTO SECOND STREET, RIGHT INTO SELBOURNE STREET, LEFT INTO 12TH AVENUE, RIGHT INTO SELBOURNE NORTH, RIGHT INTO 15TH AVENUE, LEFT INTO SELBOURNE, RIGHT INTO 18TH AVENUE, LEFT INTO ROOSEVELDT VIA FAR EASTBANK, RIGHT INTO FAR EASTBANK DRIVE, LEFT INTO AFRICA STREET, INTO SOUTH AFIRICA CRESCENT INTO TSUTSUMANI VILLAGE AND RETURN TO 15TH AVENUE TAXI RANK.

1) AOGPGP0110691 2) JL MOABELO 69 0	,	E, ALEXANDRA, JOHANNESBURG, DRA TAXI ASSOCIATION
4) not available New OL6)	5) 1 x 15 (Seating Gazette Number:) GPGWR294(NEW APPL) (30 Jun 2017)

- 7.1.) Proposed List of Routes
- 7.1.1.) Minibus taxi-type service
- 7.1.1.1. JOHANNESBURG PARK CENTRAL TAXI RANK/JACK MINCER (Origin), FOURWAYS SHOPPING CENTRE MAIN TAXI RANK (Destination) - GPCOJATA0338(1001KS1001LE00051466)FROM JOHANNESBURG PARK CENTRAL TAXI RANK/ JACK MINCER, TURN LEFT INTO TWIST STREET, TURN RIGHT INTO CLAREDON PLACE, PROCEED TO LOUIS BOTHA AVENUE, TURN LEFT INTO HOUGHTON DRIVE, PROCEED TO JOE SLOVO DRIVE, INTO N1 NORTH, PROCEED TO BEN SCHOEMAN INTO ROODEPOORT HIGHWAY, TURN LEFT R511 WILLIAM NICOL DRIVE, TURN SLOWNS SHOPPING CENTER, BACK INTO WILLIAM NICOL, LEFT INTO KING FISCHER STREET, INTO DOUGLASDALE SHOPPING CENTRE, BACK INTO WILLIAM NICOL, TURN RIGHT INTO MONTE CASINO BULARVARD, INTO TAXI RANK AT MONTE CASINO (OFF-LOADING & PICK UP PASSENGERS), TURN LEFT INTO WITTENKOPEN ROAD, RIGHT INTO PINELOPE STREET, INTO FOURWAYS CROSSING SHOPPING CENTRE, LEFT INTO WILLIAM NICOL, INTO GRAIGAVON STREET, INTO FOURWAY SHOPPING CENTRE, DASSENGERS), PROCEED TO ROOS STREET, TURN RIGHT INTO URANIUM STREET, RIGHT INTO LONEHILL BULAVARD INTO LONHILLE SHOPPING CENTRE, INTO TAXI LOADING BAY,

RETURN JOURNEY:

TURN RIGHT INTO LONEHILLE BOULEVARD, TURN LEFT INTO MAIN ROAD LEFT INTO ZINNIA ROAD INTO CASTLE KAYALAMI. BACK INTO MAIN ROAD. TURN RIGHT INTO WITKOPPEN ROAD, RIGHT INTO WILLIAM NICOL, AND LEFT INTO GRAIGAVON INTO FOURWAYS TAXI RANK. BACK TO JOHANNESBURG USING THE SAME ROUTE.

7.1.1.2. RANDBURG MALL TAXI RANK @ JAN SMUTS & HENDRICK VERWOERD DRIVE (Origin), JOHANNESBURG PARK CENTRAL TAXI RANK/JACK MINCER (Destination) - GPCOJATA0340(1001L81001KS00051471)FROM RANDBURG MALL TAXI RANK AT JAN SMUTS AND HENDRICK VERWOERD AVENUES, TURN RIGHT INTO JAN SMUTS AVENUE, LEFT INTO WELLS AVENUE, PROCEED INTO MAIN AVENUE, RIGHT INTO 4TH AVENUE, PROCEED INTO 7TH AVENUE, LEFT INTO NEW TOWN AVENUE, VIA KILLARNEY, RIGHT INTO JOE SLOVO DRIVE,

PROCEED INTO HOUGHTON DRIVE, RIGHT INTO LOUIS BOTHA AVENUE, TURN LEFT INTO CLAIM STREET, TURN RIGHT INTO PLEIN STREET INTO JACK MINCER/PARK CENTRAL TAXI RANK.

RETURN JOURNEY: LEFT INTO TWIST STREET, RIGHT INTO CLAREDON PLACE, THEN FOLLOW THE ROUTE AS ABOVE.

- 7.1.1.3. JOHANNESBURG PARK CENTRAL TAXI RANK/JACK MINCER (Origin), SANDTON MAIN TAXI RANK @ 5TH STREET (Destination) - GPCOJATA0328(1001KS1001KU00051467)FROM JOHANNESBURG PARK CENTRAL TAXI RANK/ JACK MINCER, TURN LEFT INTO TWIST, TURN RIGHT INTO CLARENDEN PLACE, PROCEED TO LOUIS BOTHA AVENUE, LEFT INTO HOUGHTON DRIVE INTO JOE SLOVO DRIVE, TURN RIGHT INTO NEWTON ROAD, TURN LEFT WEST STREET, PROCEED STRAIGHT INTO CENTRAL STREET. TURN RIGHT INTO PRETORIA STREET VIA OAKLANDS, LEFT INTO KRUGER STREET, TURN LEFT INTO ATHOL OAKLANDS ROADS VIA BERNAM, TURN LEFT INTO CENTRAL AVENUE, TURN RIGHT INTO RIVONIA ROAD. LEFT INTO SANDTON TAXI RANK, BACK INTO RIVONIA ROAD, TURN LEFT INTO GRAYSTON DRIVE, TURN RIGHT INTO 11TH STREET IN BENMORE. VIA PARKMORE BUS AND TAXI TERMINAL , PROCEED TO PARKMORE GARDERNS, TURN RIGHT INTO OLYMPIA AVENUE, PROCEED INTO COLERAINE DRIVE TURN LEFT INTO BALLYCLARE DRIVE, RIGHT INTO RIVER CLUB SHOPPING CETRE, LFET INTO COLERAINE DRIVE, TURN LEFT INTO SUMMIT DRIVE INTO RIVERSIDE SHOPING CENTRE, BACK INTO BRYNSTON DRIVE, BACK INTO SUMMIT DRIVE VIA MORNING SHOPPING CENTRE, PROCEED TO MORNING SIDE MANOR, BACK INTO RIVONIA ROAD, RIGHT INTO RIVONIA BOULERVARD, LEFT INTO 12TH STREET, PETER VALE BACK INTO RIVONIA ROAD, LEFT INTO WITKOPEN, R564, LEFT INTO CAMBRIDGE BUSINESS PARK. INTO CAMBRIDGE ROAD INTO PETER VALE, TURN RIGHT INTO PAULSHOF PROCEED TO UMHLANGA AVENUE, LEFT INTO WITKOPEN ROAD(R564), LEFT INTO RIVONIA ROAD, PROCEED TO LEEUKOP GOLF COURSE.RETURN TO LEEUKOP ROAD INTO THE SHOPPING CENTER, INTO RIVONIA ROAD, LEFT INTO WITKOPEN, LEFT INTO NANYUKI ROAD INT SUNNINGHILL BUSINNES PARK, BACK INTO NANYUKI ROAD INTO BOLLING AVENUE, INTO GALOR MANOR, RIGHT INTO GALOR MANOR SHOPPING CENTER, BACK INTO BOLLING ROAD, STRAIGHT INTO KRAMER VILLE CBD AREA, PROCEED TO CATHRINE STREET. INTO 5TH STREET TAXI RANK IN SANDTON.
- 7.1.1.4. JOHANNESBURG PARK CENTRAL TAXI RANK/JACK MINCER (Origin), SANDTON MAIN TAXI RANK @ 5TH STREET (Destination) - GPCOJATA0329(1001KS1001KU00051458)FROM JOHANNESBURG PARK CENTRAL TAXI RANK, LEFT INTO TWIST STREET, RIGHT CLARENDON PLACE, PROCEED TO LOUIS BOTHA, LEFT HOUGHTON DRIVE, PROCEED TO JOE SLOVO DRIVE TURN INTO RIGHT 2ND STREET, LEFT INTO WEST STREET, PROCEED INTO CENTRAL STREET, RIGHT INTO KRUGER STREET, LEFT INTO ATHOL OAKLANDS, VIA BERNAM, LEFT INTO CORLETT DRIVE, RIGHT INTO RUDD, VIA ILLOVO, INTO RIVONIA ROAD, LEFT INTO WITKOPPEN, INTO CAMBRIDGE ROAD IN PETERVALE. BACK TO SANDTON MAIN TAXI RANK AT 5TH STREET AND BACK IN THE SAME ROUTE IN REVERSE.
- 7.1.1.5. JOHANNESBURG PARK CENTRAL TAXI RANK/JACK MINCER (Origin), BRYANSTON TEMPORARY ALLOCATED TAXI RANK (Destination) - GPCOJATA0317(1001KS1001L000051461)FROM JOHANNESBURG PARK CENTRAL TAXI RANK, TURN LEFT INTO TWIST STREET, INTO EMPIRE ROAD, RIGHT INTO JAN SMUTS AVENUE, RIGHT INTO WILLIAM NICOL HIGHWAY, INTO BRYANSTON SHOPPING CENTRE TEMPORARY ALLOCATED TAXI RANK AT CORNER HOBART ROAD AND WILLIAM NICOL HIGHWAY.

RETURN: INTO WILLIAM NICOL, VIA SILOWNS BACK INT WILLIAM NICOL, INTO JAN SMUTS, LEFT INTO EMPIRE, RIGHT INTO CLAIM STREET, AND RIGHT INTO PLEIN STREET INTO PARK CENTRAL.

7.1.1.6. JOHANNESBURG PARK CENTRAL TAXI RANK/JACK MINCER (Origin), WATERFRONT/AVENTURA GOLF MAIN TAXI RANK (Destination) - GPCOJATA0318(1001KS1001L100051460)FROM JOHANNESBURG PARK CENTRAL TAXI RANK, LEFT INTO TWIST, PROCEED TO CLAREDON PLACE, PROCEED TO EMPIRE ROAD, RIGHT INTO JAN SMUTS, LEFT INTO REPUBLIC ROAD, LEFT INTO WATER FRONT SHOPPING CENTRE (AVENTURA GOLF MAIN TAXI RANK).

RETURN: THE SAME ROUTE IN REVERSE UP TO EMPIRE ROAD, RIGHT INTO CLAREDON PLACE, RIGHT INTO CLAIM STREET, RIGHT INTO PLEIN STREETINTO JACK MINCER TAXI RANK

7.1.1.7. JOHANNESBURG PARK CENTRAL TAXI RANK/JACK MINCER (Origin), RANDBURG MAIN TAXI RANK @ HOMESTEAD ROAD (Destination) - GPCOJATA0325(1001KS1001L700051457)FROM JOHANNESBURG PARK CENTRAL TAXI RANK, LEFT INTO TWIST STREET PROCEED INTO EMPIRE ROAD, RIGHT INTO JAN SMUTS AVENUE, LEFT INTO RANDBURG TAXI RANK (OFF-LOAD), BACK INTO JAN SMUTS, RIGHT INTO HENDRICK VERWOERD DRIVE, LEFT INTO HOMESTEAD TAXI RANK (OFF-LOAD), BACK INTO HENDRICK VERWOERD INTO MAIN ROAD, TURN LEFT INTO WILLIAM NICOL, INTO SLOWNS SHOPPING CENTRE, BACK INTO WILLIAM NICOL, RIGHT INTO PETER PLACE, INTO HOMESTEAD TAXI RANK. RETURN WITH THE SAME ROUTE AS ABOVE

3) PLOT 49, OLIEVENHOUTBSCH, CENTURION, 0157

GPGWR294(NEW APPL) (30 Jun

ALEXANDRA TAXI ASSOCIATION

2017)

5) 1 x 13 (Seating)

Gazette Number:

1) AOGPGP0110691 2) M SITHOLE 5104225426084

4) not available New OL

6)

- 7.1.) Proposed List of Routes
- 7.1.1.) Minibus taxi-type service
- 7.1.1.1. JOHANNESBURG PARK CENTRAL TAXI RANK/JACK MINCER (Origin), LIMBRO PARK BUSINESS CENTRE TEMPORARY ALLOCATED TAXI RANK (Destination) - GPCOJATA0332(1001KS1001KW00051456)FROM JCK MINCER PARK CENTRAL TAXI RANK, TURN LEFT INTO TWIST, TURN RIGHT INTO CLARANDON PLACE, PROCEED INTO LOUI BOTHA AVE, TURN RIGHT INTO HATHON STREET, TURNLEFT INTO JOSEPH STREET, TURN RIGHT INTO ATHOL, TURN LEFT INTO JHB ROAD, TURN LEFT MODDERFONTEIN ROAD, TURN LEFT WORDSWORTH STREET, TURN RIGHT INTO SHAKESPEAR STREET,
- 7.1.1.2. JOHANNESBURG PARK CENTRAL TAXI RANK/JACK MINCER (Origin), LIMBRO PARK BUSINESS CENTRE TEMPORARY ALLOCATED TAXI RANK (Destination) - GPCOJATA0313(1001KS1001KW00051462)FROM JOHANNESBURG PARK CENTRAL TAXI RANK, TURN RIGHT INTO TWIST, CLAREDON PLACE, LOUIS BOTHA AVENUE, RIGHT INTO DUNNATOR, HATHORN, LEFT VILJOEN, JOSEPH AVENUE, ATHOL, JOHANESBURG ROAD. LEFT INTO 2ND STREET, CORLET DRIVE, VAN DER LINDE, CANNING ROAD, MAIN ROAD, SHAKESPEARE ROAD, RIGHT VICTORIA ROAD, LEFT INTO SHERDIDAN ROAD, RIGHT INTO LONDON ROAD, LEFT INTO 1ST ROAD, LEFT INTO 2ND AVENUE, RIGHT INTO 3RD ROAD, LEFT INTO MALBORO ROAD, RIGHT INTO LIMBRO PARK BUSINESS CENTRE TEMPORARY ALLOCATED TAXI RANK AND RETURN WITH THE SAME ROUTE IN REVERSE.
- 7.1.1.3. JOHANNESBURG PARK CENTRAL TAXI RANK/JACK MINCER (Origin), MIDRAND MAIN TAXI RANK @ HALFWAY HOUSE (Destination) - GPCOJATA0339(1001KS1001KN00051463)FROM JOHANNESBURG PARK CENTRAL TAXI RANK/ JACK MINCER IN NOORD STREET INTO TWIST STREET, INTO CLARENDON PLACE, INTO LOUIS BOTHA AVENUE, INTO HOUGHTON DRIVE, INTO N1 NORTH. RIGHT MALBORO DRIVE, LEFT INTO MAIN PRETORIA ROAD VIA KELVIN, RIGHT INTO GIBSON DRIVE, INTO BUCCLEUCH SHOPPING CENTRE, BACK INTO MAIN PRETORIA ROAD, RIGHT INTO WOODMEAD DRIVE, RIGHT INTO WOODMEAD SHOPPING CENTRE (OFF-LOAD & PICK-UP PASSENGERS), BACK INTO WOODMEAD DRIVE, TURN RIGHT INTO R564, WOODMEAD NORTH, TURN LEFT INTO MAIN PRETORIA ROAD, TURN LEFT INTO ALLANDALE DRIVE, TURN RIGHT INTO BEKKER STREET, INTO WATERFALL PARK (OFF-LOAD & PICK-UP PASSENGERS), PROCEED INTO VORNA VALLEY SHOPPING CENTRE, BACK INTO LEVER ROAD, PROCEED TO HALFWAY SHOPPING CENTRE, BACK TO LEVER ROAD, INTO MIDWAY SHOPPING CENTRE, PROCEED TO SUPER SPAR SHOPPING CENTRE, PROCEED TO CARLSWALD SURBURB, BACK INTO LEVER ROAD, PROCEED TO MIDWAY SHOPPING CENTRE, PROCEED INTO VODA WORLD, THEN PROCEED TO NOORDWYK SHOPPING CENTRE, BACK INTO LEVER ROAD, INTO LE ROUX AVE, VIA CENETARY CENTRE, INTO GRAND CENTRAL (OFF-LOAD & PICK UP PASSENGERS), BACK INTO RICHARDS AVENUE, VIA GALLAGER ESTATE, TURN INTO MAIN PRETORIA ROAD, INTO HALFWAY HOUSE TAXI RANK. TURN RIGHT INTO MAIN PRETORIA ROAD VIA CROWTHRONE, BACK INTO MAIN PRETORIA ROAD, INTO COOPERATE PARK INDUSTRY, BACK TO PRETORIA ROAD INTO COOPERATES PARK NORTH, TURN RIGHT INTO SAMRAND PARK, TURN LEFT INTO OLIEVENHOUTBOSCH VIA KOSMOSDAL INDUSTRY (PICK UP & OFF-LOAD), INTO SAMRAND INDUSTRIAL AREA, BACK WITH THE SAME ROUTE TO JOHANNESBURG IN REVERSE.
- 7.1.1.4. JOHANNESBURG JACK MINCER TAXI RANK (Origin), QUEENS (Parktown Estate) (Destination) -GPCOJATA0341(1001YI135KIH00058476)FROM JOHANNESBURG PARK CENTRAL / JACK MINCER TAXI RANK, LOAD, TURN RIGHT INTO TWIST STREET, TURN LEFT INTO CLARENDON PLACE, TURN LEFT INTO BOUNDARY ROAD, TURN LEFT INTO RIDGE ROAD, TURN RIGHT INTO YORK STREET, PROCEED INTO JUBILEE STREET, TURN RIGHT INTO QUEENS STREET, PROCEED TO JOHANNESBURG HOSPITAL TAXI RANK, DROP OFF AND LOAD.

RETURN ROUTE

FROM JOHANNEBSURG HOSPITAL TAXI RANK, LOAD, TURN LEFT INTO JUBILEE STREET, PROCEED AND TURN LEFT INTO RIDGE ROAD, TURN RIGHT INTO BOUNDARY ROAD, TURN RIGHT INTO WILLIES ROAD, TURN LEFT INTO CLAIM STREET, TURN RIGHT INTO PLEIN STREET, PROCEED INTO JOHANNESBURG PARK CENTRAL TAXI RANK, DROP OFF AND LOAD.

7.1.1.5. JOHANNESBURG PARK CENTRAL TAXI RANK/JACK MINCER (Origin), MODDERFONTEIN BUS AND TAXI TERMINUS (Destination) - GPCOJATA0322(1001KS1001L400051465)FROM JOHANNESBURG PARK CENTRAL TAXI RANK/ JACK MINCER, TURN LEFT INTO TWIST STREET AND TURN RIGHT INTO CLARENDON PLACE JOINING LOUIS BOTHA AVENUE. PROCEEDING TO ORANGE GROVE AND RIGHT INTO DUNNATOR STREET, LEFT INTO HATHORN STREET STRAIGHT INTO GEORGE AVENUE AND RIGHT INTO CLUB STREET, RIGHT INTO 8TH

AVENUE, RIGHT INTO 4TH STREET, TURN LEFT INTO VAN RIEBEECK IN EDENVALE AND PROCEED WITH VAN RIEBEECK STREET, TURN RIGHT INTO GREENSTONE SHOPPING CENTRE, BACK INTO EDENVALE ROAD THEN PROCEED LONGMEADOW BUSSINESS PARK (OFF-LOAD AND LOAD PASSENGERS AT EAST CIRCLE), TURN LEFT INTO MODDERFONTEIN ROAD, (R25), CURVE LEFT INTO JOHANNESBURG ROAD, PROCEEDING INTO CANRENARY STREET, LEFT HIGH STREET, LEFT AGAIN INTO BLOEMFONTEIN AVENUE, UP TO MODDERFONTEIN BUS AND TAXI TERMINUS.

RETURN JOURNEY: BACK INTO BLOEFONTEIN AVENUE, INTO GEORGE STREET, RIGHT INTO MODDERFONTEIN ROAD (R25) CIRCLE, INTO FOUNDERS VIEW BUSINESS INDUSTRY, BACK INTO MODDERFONTEIN ROAD (R25) INTO THE SAME ROUTE DESCRIBED ABOVE TO JOHANNESBURG.

7.1.1.6. JOHANNESBURG PARK CENTRAL TAXI RANK/JACK MINCER (Origin), JABULA MAIN TAXI RANK IN EDENVALE (Destination) - GPCOJATA0334(1001KS1001LB10051468)FROM JOHNNESBURG PARK CENTRAL TAXI RANK, TURN LEFT INTO TWIST STREET, TURN RIGHT INTO CLARENDON PLACE, PROCEED TO LOUIS BOTHA, TURN RIGHT INTO 7TH STR, LEFT INTO 9TH, RIGHT INTO 8TH AVENUE, PROCEED TO CLUB STR PROCEED INTO LINKSFIELD ROAD VIA GLENDOWER, INTO 8TH AVENUE, RIGHT INTO 4TH STREET, RIGHT INTO VAN RIEBECK AVENUE (OFF-LOAD AT EDENMALL RANK) BACK INTO VAN RIEBECK STREET (OFF-LOADING AT EASTLEIGH), BACK INTO EDENVALE ROAD, RIGHT INTO GREENSTONE SHOPPING CENTRE, BACK INTO EDENVALE ROAD INTO LONG MEADOW CIRCLE, BACK INTO EDENVALE ROAD, INTO VAN RIEBECK STREET, RIGHT INTO 7TH STREET, PROCEED INTO JABULA TAXI RANK IN EDENVALE.

RETURN: FROM 7TH STREET, TURN RIGHT INTO POTGIETER STREET, USING THE SAME ROUTE AS ABOVE IN REVERSE.

1) AOGPGP0110707 2) GM GASA 6401165785084

4

4) not available New OL

6)

3) 45- 16th AVENUE, ALEXANDRA, JOHANNESBURG, 2090 ALEXANDRA TAXI ASSOCIATION
5) 1 x 14 (Seating)
Gazette Number: GPGWR294(NEW APPL) (30 Jun 2017)

- 7.1.) Proposed List of Routes
- 7.1.1.) Minibus taxi-type service
- 7.1.1.1. JOHANNESBURG PARK CENTRAL TAXI RANK/JACK MINCER (Origin), SANDTON MAIN TAXI RANK @ 5TH STREET (Destination) - GPCOJATA0329(1001KS1001KU00051458)FROM JOHANNESBURG PARK CENTRAL TAXI RANK, LEFT INTO TWIST STREET, RIGHT CLARENDON PLACE, PROCEED TO LOUIS BOTHA, LEFT HOUGHTON DRIVE, PROCEED TO JOE SLOVO DRIVE TURN INTO RIGHT 2ND STREET, LEFT INTO WEST STREET, PROCEED INTO CENTRAL STREET, RIGHT INTO KRUGER STREET, LEFT INTO ATHOL OAKLANDS, VIA BERNAM, LEFT INTO CORLETT DRIVE, RIGHT INTO RUDD, VIA ILLOVO, INTO RIVONIA ROAD, LEFT INTO WITKOPPEN, INTO CAMBRIDGE ROAD IN PETERVALE. BACK TO SANDTON MAIN TAXI RANK AT 5TH STREET AND BACK IN THE SAME ROUTE IN REVERSE.
- 7.1.1.2. ALEXANDRA MAIN TAXI RANK @ 15TH AVENUE (Origin), MIDRAND MAIN TAXI RANK @ HALFWAY HOUSE (Destination) - GPCOJATA0337(1001KI1001KN00051475)FROM ALEXANDRA MAIN TAXI RANK @ 15TH AVENUE, RIGHT INTO ROOSEVELDT STREET, RIGHT INTO WATT STREET, INTO PAN AFRICA TAXI RANK, LEFT INTO 3RD STREET, RIGHT INTO WATT STREET, RIGHT INTO PRETORIA MAIN ROAD,VIA KELVIN, LEFT INTO ALLANDALE ROAD, RIGHT INTO PRETORIA MAIN ROAD, RIGHT INTO PRETORIA MAIN STREET AT MIDRAND MAIN TAXI RANK (OFF-LOAD), BACK TO MAIN STREET, RIGHT INTO OLD PRETORIA ROAD, RIGHT INTO GRAND CENTRAL (OFF-LOAD), BACK TO MAIN STREET, RIGHT INTO OLD PRETORIA ROAD, RIGHT INTO GRAND CENTRAL (OFF-LOAD PASSENGERS), BACK TO PRETORIA MAIN ROAD, LEFT INTO COOPERATE PARK, BACK TO MAIN PRETORIA ROAD, INTO COOPERATE PARK NORTH, RETURN TO MAIN PRETORIA ROAD, RIGHT INTO OLIFANTS ROAD, LEFT INTO LEVER ROAD IN NOORDWYK, LEFT INTO VODA WORLD, LEFT INTO LE ROUX AVENUE, PROCEED TO CRESWALD STREET, PROCEED TO MIDWAY SHOPPING CENTRE, PROCEED VORNA VALLEY, BACK TO LEVER ROAD, INTO LE ROUX TO HALFWAY HOUSE MAIN TAXI RANK IN MIDRAND.

RETURN JOURNEY: AS DESCRIBED ABOVE IN REVERSE.

7.1.1.3. MIDRAND MAIN TAXI RANK @ HALFWAY HOUSE (Origin), CENTURION TAXI RANK (Destination) -GPCOJATA0305(1001KN1001KT10051455)FROM HALFWAY TAXI RANK, RIGHT INTO OLD PRETORIA MAIN ROAD , RIGHT INTO BRAKFONTEIN ROAD, BACK INTO OLD JOHANNESBURG ROAD (R101), RIGHT INTO ROOIHUISKRAAL AVENUE INTO SHOPPING CENTRE , BACK INTO OLD JOHANNESBURG ROAD, RIGHT INTO SAREL BAARD STREET (M25), DROP OFF AND PICK UP AT VICKI DRIVE (CICULAR), BACK INTO SAREL STREET (M25), RIGHT INTO OLD JOHANNESBURG ROAD (R101), RIGHT INTO LENCHEN-AVENUE, PROCCED INTO LENCHEN-AVENUE NORTH, PROCEED INTO SUID STREET, LEFT INTO THE BUS AND TAXI TERMINAL IN

CENTURION AND RETURN VIA THE SAME ROUTE IN REVERSE.

7.1.1.4. JOHANNESBURG PARK CENTRAL TAXI RANK/JACK MINCER (Origin), WATERFRONT/AVENTURA GOLF MAIN TAXI RANK (Destination) - GPCOJATA0318(1001KS1001L100051460)FROM JOHANNESBURG PARK CENTRAL TAXI RANK, LEFT INTO TWIST, PROCEED TO CLAREDON PLACE, PROCEED TO EMPIRE ROAD, RIGHT INTO JAN SMUTS, LEFT INTO REPUBLIC ROAD, LEFT INTO WATER FRONT SHOPPING CENTRE (AVENTURA GOLF MAIN TAXI RANK).

RETURN: THE SAME ROUTE IN REVERSE UP TO EMPIRE ROAD, RIGHT INTO CLAREDON PLACE, RIGHT INTO CLAIM STREET, RIGHT INTO PLEIN STREETINTO JACK MINCER TAXI RANK

7.1.1.5. JOHANNESBURG PARK CENTRAL TAXI RANK/JACK MINCER (Origin), BRYANSTON TEMPORARY ALLOCATED TAXI RANK (Destination) - GPCOJATA0317(1001KS1001L000051461)FROM JOHANNESBURG PARK CENTRAL TAXI RANK, TURN LEFT INTO TWIST STREET, INTO EMPIRE ROAD, RIGHT INTO JAN SMUTS AVENUE, RIGHT INTO WILLIAM NICOL HIGHWAY, INTO BRYANSTON SHOPPING CENTRE TEMPORARY ALLOCATED TAXI RANK AT CORNER HOBART ROAD AND WILLIAM NICOL HIGHWAY.

RETURN: INTO WILLIAM NICOL, VIA SILOWNS BACK INT WILLIAM NICOL, INTO JAN SMUTS, LEFT INTO EMPIRE, RIGHT INTO CLAIM STREET, AND RIGHT INTO PLEIN STREET INTO PARK CENTRAL.

- 7.1.1.6. JOHANNESBURG PARK CENTRAL TAXI RANK/JACK MINCER (Origin), MIDRAND MAIN TAXI RANK @ HALFWAY HOUSE (Destination) - GPCOJATA0339(1001KS1001KN00051463)FROM JOHANNESBURG PARK CENTRAL TAXI RANK/ JACK MINCER IN NOORD STREET INTO TWIST STREET, INTO CLARENDON PLACE, INTO LOUIS BOTHA AVENUE, INTO HOUGHTON DRIVE, INTO N1 NORTH. RIGHT MALBORO DRIVE, LEFT INTO MAIN PRETORIA ROAD VIA KELVIN, RIGHT INTO GIBSON DRIVE, INTO BUCCLEUCH SHOPPING CENTRE, BACK INTO MAIN PRETORIA ROAD, RIGHT INTO WOODMEAD DRIVE, RIGHT INTO WOODMEAD SHOPPING CENTRE (OFF-LOAD & PICK-UP PASSENGERS), BACK INTO WOODMEAD DRIVE, TURN RIGHT INTO R564, WOODMEAD NORTH, TURN LEFT INTO MAIN PRETORIA ROAD, TURN LEFT INTO ALLANDALE DRIVE, TURN RIGHT INTO BEKKER STREET, INTO WATERFALL PARK (OFF-LOAD & PICK-UP PASSENGERS), PROCEED INTO VORNA VALLEY SHOPPING CENTRE, BACK INTO LEVER ROAD, PROCEED TO HALFWAY SHOPPING CENTRE, BACK TO LEVER ROAD, INTO MIDWAY SHOPPING CENTRE, PROCEED TO SUPER SPAR SHOPPING CENTRE, PROCEED TO CARLSWALD SURBURB, BACK INTO LEVER ROAD, PROCEED TO MIDWAY SHOPPING CENTRE, PROCEED INTO VODA WORLD, THEN PROCEED TO NOORDWYK SHOPPING CENTRE, BACK INTO LEVER ROAD, INTO LE ROUX AVE. VIA CENETARY CENTRE, INTO GRAND CENTRAL (OFF-LOAD & PICK UP PASSENGERS), BACK INTO RICHARDS AVENUE, VIA GALLAGER ESTATE, TURN INTO MAIN PRETORIA ROAD, INTO HALFWAY HOUSE TAXI RANK, TURN RIGHT INTO MAIN PRETORIA ROAD VIA CROWTHRONE, BACK INTO MAIN PRETORIA ROAD, INTO COOPERATE PARK INDUSTRY, BACK TO PRETORIA ROAD INTO COOPERATES PARK NORTH, TURN RIGHT INTO SAMRAND PARK, TURN LEFT INTO OLIEVENHOUTBOSCH VIA KOSMOSDAL INDUSTRY (PICK UP & OFF-LOAD), INTO SAMRAND INDUSTRIAL AREA, BACK WITH THE SAME ROUTE TO JOHANNESBURG IN REVERSE.
- 7.1.1.7. JOHANNESBURG PARK CENTRAL TAXI RANK/JACK MINCER (Origin), NORWOOD BUS AND TAXI TERMINAL AT ATHOL AND HAMLIN STREET (Destination) - GPCOJATA0321(1001KS1001L300051464)FROM JOHANNESBURG PARK CENTRAL TAXI RANK/ JACK MINCER TAXI RANK, LEFT INTO TWIST STREET, INTO CLAREDON PLACE, LOUIS BOTHA, TURN LEFT INTO OSBORN DRIVE, TURN RIGHT INTO GRANT AVENUE, PROCEED INTO 6TH AVENUE, TURN RIGHT INTO NORWOOD SHOPPING CENTRE, BACK INTO 6TH AVENUE, TURN RIGHT INTO HAMLIN EXTENSION, TURN INTO BUS AND TAXI TERMINAL AT ATHOL ROAD, BACK INTO HAMLIN STREET, TURN RIGHT INTO SCOTTS STREET (OFF-LOAD & PICK UP PASSENGERS), BACK INTO HAMLIN STREET, INTO BUS & TAXI TERMINAL AND RETURN VIA THE SAME ROUTE IN REVERSE.
- 7.1.1.8. JOHANNESBURG PARK CENTRAL TAXI RANK/JACK MINCER (Origin), FOURWAYS SHOPPING CENTRE MAIN TAXI RANK (Destination) - GPCOJATA0338(1001KS1001LE00051466)FROM JOHANNESBURG PARK CENTRAL TAXI RANK/ JACK MINCER, TURN LEFT INTO TWIST STREET, TURN RIGHT INTO CLAREDON PLACE, PROCEED TO LOUIS BOTHA AVENUE, TURN LEFT INTO HOUGHTON DRIVE, PROCEED TO JOE SLOVO DRIVE, INTO N1 NORTH , PROCEED TO BEN SCHOEMAN INTO ROODEPOORT HIGHWAY, TURN LEFT R511 WILLIAM NICOL DRIVE, TURN SLOWNS SHOPPING CENTER, BACK INTO WILLIAM NICOL, LEFT INTO KING FISCHER STREET, INTO DOUGLASDALE SHOPPING CENTRE, BACK INTO WILLIAM NICOL, TURN RIGHT INTO MONTE CASINO BULARVARD, INTO TAXI RANK AT MONTE CASINO (OFF-LOADING & PICK UP PASSENGERS), TURN LEFT INTO WITTENKOPEN ROAD, RIGHT INTO PINELOPE STREET, INTO FOURWAYS CROSSING SHOPPING CENTRE, LEFT INTO WILLIAM NICOL, INTO GRAIGAVON STREET, INTO FOURWAY SHOPPING CENTRE, BULAVARD INTO LONHILLE SHOPPING CENTRE, INTO TAXI LOADING BAY,

RETURN JOURNEY:

TURN RIGHT INTO LONEHILLE BOULEVARD, TURN LEFT INTO MAIN ROAD LEFT INTO ZINNIA ROAD INTO CASTLE KAYALAMI. BACK INTO MAIN ROAD. TURN RIGHT INTO WITKOPPEN ROAD, RIGHT INTO WILLIAM NICOL, AND LEFT INTO GRAIGAVON INTO FOURWAYS TAXI RANK. BACK TO JOHANNESBURG USING THE SAME ROUTE.

- 7.1.1.9. JOHANNESBURG PARK CENTRAL TAXI RANK/JACK MINCER (Origin), SANDTON MAIN TAXI RANK @ 5TH STREET (Destination) - GPCOJATA0328(1001KS1001KU00051467)FROM JOHANNESBURG PARK CENTRAL TAXI RANK/ JACK MINCER, TURN LEFT INTO TWIST, TURN RIGHT INTO CLARENDEN PLACE, PROCEED TO LOUIS BOTHA AVENUE, LEFT INTO HOUGHTON DRIVE INTO JOE SLOVO DRIVE, TURN RIGHT INTO NEWTON ROAD, TURN LEFT WEST STREET, PROCEED STRAIGHT INTO CENTRAL STREET. TURN RIGHT INTO PRETORIA STREET VIA OAKLANDS, LEFT INTO KRUGER STREET, TURN LEFT INTO ATHOL OAKLANDS ROADS VIA BERNAM, TURN LEFT INTO CENTRAL AVENUE, TURN RIGHT INTO RIVONIA ROAD. LEFT INTO SANDTON TAXI RANK, BACK INTO RIVONIA ROAD, TURN LEFT INTO GRAYSTON DRIVE, TURN RIGHT INTO 11TH STREET IN BENMORE. VIA PARKMORE BUS AND TAXI TERMINAL, PROCEED TO PARKMORE GARDERNS, TURN RIGHT INTO OLYMPIA AVENUE, PROCEED INTO COLERAINE DRIVE TURN LEFT INTO BALLYCLARE DRIVE, RIGHT INTO RIVER CLUB SHOPPING CETRE, LFET INTO COLERAINE DRIVE, TURN LEFT INTO SUMMIT DRIVE INTO RIVERSIDE SHOPING CENTRE, BACK INTO BRYNSTON DRIVE, BACK INTO SUMMIT DRIVE VIA MORNING SHOPPING CENTRE, PROCEED TO MORNING SIDE MANOR, BACK INTO RIVONIA ROAD, RIGHT INTO RIVONIA BOULERVARD, LEFT INTO 12TH STREET, PETER VALE BACK INTO RIVONIA ROAD, LEFT INTO WITKOPEN, R564, LEFT INTO CAMBRIDGE BUSINESS PARK, INTO CAMBRIDGE ROAD INTO PETER VALE, TURN RIGHT INTO PAULSHOF PROCEED TO UMHLANGA AVENUE, LEFT INTO WITKOPEN ROAD(R564), LEFT INTO RIVONIA ROAD, PROCEED TO LEEUKOP GOLF COURSE.RETURN TO LEEUKOP ROAD INTO THE SHOPPING CENTER, INTO RIVONIA ROAD, LEFT INTO WITKOPEN, LEFT INTO NANYUKI ROAD INT SUNNINGHILL BUSINNES PARK, BACK INTO NANYUKI ROAD INTO BOLLING AVENUE, INTO GALOR MANOR, RIGHT INTO GALOR MANOR SHOPPING CENTER, BACK INTO BOLLING ROAD, STRAIGHT INTO KRAMER VILLE CBD AREA, PROCEED TO CATHRINE STREET, INTO 5TH STREET TAXI RANK IN SANDTON.
- 7.1.1.1 MIDRAND MAIN TAXI RANK @ HALFWAY HOUSE (Origin), BELLE OMBRE BUS AND TAXI TERMINUS (Destination) -GPCOJATA0307(1001KN1001KK10051469)FROM MIDRAND MAIN TAXI RANK, TURN RIGHT INTO MAIN STREET, TURN RIGHT INTO PRETORIA MAIN ROAD, TURN RIGHT INTO BRAKFONTEIN ROAD, PROCEED TO HIGHVELD CBD AREA, BACK INTO OLD JOHANNESBURG ROAD, TURN RIGHT INTO ROOIHUISKRAAL INTO THE SHOPPING COMPLEX, BACK INTO OLD JOHANNESBURG ROAD, VIA VALHALLA, PROCEED TO VOORTREKKER HOOGTE, INTO POTGIETER STREET, INTO BELLE OMBRE TAXI AND BUS TERMINALS. RETURN JOURNEY INTO SCHUBART STREET INTO THE SAME ROUTE DESCRIBED ABOVE.

1) AOGPGP0110707 2) GM GASA 6401165785084 6

4) not available New OL

6)

- /

3) 45- 16th AVENUE, ALEXANDRA, JOHANNESBURG, 2090 ALEXANDRA TAXI ASSOCIATION
5) 1 x 14 (Seating)
Gazette Number: GPGWR294(NEW APPL) (30 Jun 2017)

- 7.1.) Proposed List of Routes
- 7.1.1.) Minibus taxi-type service
- 7.1.1.1. MIDRAND MAIN TAXI RANK @ HALFWAY HOUSE (Origin), CENTURION TAXI RANK (Destination) -GPCOJATA0305(1001KN1001KT10051455)FROM HALFWAY TAXI RANK, RIGHT INTO OLD PRETORIA MAIN ROAD , RIGHT INTO BRAKFONTEIN ROAD, BACK INTO OLD JOHANNESBURG ROAD (R101), RIGHT INTO ROOIHUISKRAAL AVENUE INTO SHOPPING CENTRE , BACK INTO OLD JOHANNESBURG ROAD, RIGHT INTO SAREL BAARD STREET (M25), DROP OFF AND PICK UP AT VICKI DRIVE (CICULAR), BACK INTO SAREL STREET (M25), RIGHT INTO OLD JOHANNESBURG ROAD (R101), RIGHT INTO LENCHEN-AVENUE, PROCCED INTO LENCHEN-AVENUE NORTH, PROCEED INTO SUID STREET, LEFT INTO THE BUS AND TAXI TERMINAL IN CENTURION AND RETURN VIA THE SAME ROUTE IN REVERSE.
- 7.1.1.2. JOHANNESBURG PARK CENTRAL TAXI RANK/JACK MINCER (Origin), WATERFRONT/AVENTURA GOLF MAIN TAXI RANK (Destination) - GPCOJATA0318(1001KS1001L100051460)FROM JOHANNESBURG PARK CENTRAL TAXI RANK, LEFT INTO TWIST, PROCEED TO CLAREDON PLACE, PROCEED TO EMPIRE ROAD, RIGHT INTO JAN SMUTS, LEFT INTO REPUBLIC ROAD, LEFT INTO WATER FRONT SHOPPING CENTRE (AVENTURA GOLF MAIN TAXI RANK).

RETURN: THE SAME ROUTE IN REVERSE UP TO EMPIRE ROAD, RIGHT INTO CLAREDON PLACE, RIGHT INTO CLAIM STREET, RIGHT INTO PLEIN STREETINTO JACK MINCER TAXI RANK

7.1.1.3. JOHANNESBURG PARK CENTRAL TAXI RANK/JACK MINCER (Origin), BRYANSTON TEMPORARY ALLOCATED TAXI RANK (Destination) - GPCOJATA0317(1001KS1001L000051461)FROM JOHANNESBURG PARK CENTRAL TAXI RANK, TURN LEFT INTO TWIST STREET, INTO EMPIRE ROAD, RIGHT INTO JAN SMUTS AVENUE, RIGHT INTO WILLIAM NICOL HIGHWAY, INTO BRYANSTON SHOPPING CENTRE TEMPORARY ALLOCATED TAXI RANK AT CORNER HOBART ROAD AND WILLIAM NICOL HIGHWAY.

RETURN: INTO WILLIAM NICOL, VIA SILOWNS BACK INT WILLIAM NICOL, INTO JAN SMUTS, LEFT INTO EMPIRE, RIGHT INTO CLAIM STREET, AND RIGHT INTO PLEIN STREET INTO PARK CENTRAL.

- 7.1.1.4. JOHANNESBURG PARK CENTRAL TAXI RANK/JACK MINCER (Origin), SANDTON MAIN TAXI RANK @ 5TH STREET (Destination) - GPCOJATA0329(1001KS1001KU00051458)FROM JOHANNESBURG PARK CENTRAL TAXI RANK, LEFT INTO TWIST STREET, RIGHT CLARENDON PLACE, PROCEED TO LOUIS BOTHA, LEFT HOUGHTON DRIVE, PROCEED TO JOE SLOVO DRIVE TURN INTO RIGHT 2ND STREET, LEFT INTO WEST STREET, PROCEED INTO CENTRAL STREET, RIGHT INTO KRUGER STREET, LEFT INTO ATHOL OAKLANDS, VIA BERNAM, LEFT INTO CORLETT DRIVE, RIGHT INTO RUDD, VIA ILLOVO, INTO RIVONIA ROAD, LEFT INTO WITKOPPEN, INTO CAMBRIDGE ROAD IN PETERVALE. BACK TO SANDTON MAIN TAXI RANK AT 5TH STREET AND BACK IN THE SAME ROUTE IN REVERSE.
- 7.1.1.5. JOHANNESBURG PARK CENTRAL TAXI RANK/JACK MINCER (Origin), SANDTON MAIN TAXI RANK @ 5TH STREET (Destination) - GPCOJATA0328(1001KS1001KU00051467)FROM JOHANNESBURG PARK CENTRAL TAXI RANK/ JACK MINCER, TURN LEFT INTO TWIST, TURN RIGHT INTO CLARENDEN PLACE, PROCEED TO LOUIS BOTHA AVENUE, LEFT INTO HOUGHTON DRIVE INTO JOE SLOVO DRIVE, TURN RIGHT INTO NEWTON ROAD, TURN LEFT WEST STREET, PROCEED STRAIGHT INTO CENTRAL STREET. TURN RIGHT INTO PRETORIA STREET VIA OAKLANDS, LEFT INTO KRUGER STREET, TURN LEFT INTO ATHOL OAKLANDS ROADS VIA BERNAM, TURN LEFT INTO CENTRAL AVENUE, TURN RIGHT INTO RIVONIA ROAD. LEFT INTO SANDTON TAXI RANK, BACK INTO RIVONIA ROAD, TURN LEFT INTO GRAYSTON DRIVE, TURN RIGHT INTO 11TH STREET IN BENMORE. VIA PARKMORE BUS AND TAXI TERMINAL, PROCEED TO PARKMORE GARDERNS, TURN RIGHT INTO OLYMPIA AVENUE, PROCEED INTO COLERAINE DRIVE TURN LEFT INTO BALLYCLARE DRIVE, RIGHT INTO RIVER CLUB SHOPPING CETRE, LFET INTO COLERAINE DRIVE, TURN LEFT INTO SUMMIT DRIVE INTO RIVERSIDE SHOPING CENTRE, BACK INTO BRYNSTON DRIVE, BACK INTO SUMMIT DRIVE VIA MORNING SHOPPING CENTRE, PROCEED TO MORNING SIDE MANOR, BACK INTO RIVONIA ROAD, RIGHT INTO RIVONIA BOULERVARD, LEFT INTO 12TH STREET, PETER VALE BACK INTO RIVONIA ROAD, LEFT INTO WITKOPEN, R564, LEFT INTO CAMBRIDGE BUSINESS PARK, INTO CAMBRIDGE ROAD INTO PETER VALE, TURN RIGHT INTO PAULSHOF PROCEED TO UMHLANGA AVENUE, LEFT INTO WITKOPEN ROAD(R564), LEFT INTO RIVONIA ROAD, PROCEED TO LEEUKOP GOLF COURSE.RETURN TO LEEUKOP ROAD INTO THE SHOPPING CENTER, INTO RIVONIA ROAD, LEFT INTO WITKOPEN, LEFT INTO NANYUKI ROAD INT SUNNINGHILL BUSINNES PARK, BACK INTO NANYUKI ROAD INTO BOLLING AVENUE, INTO GALOR MANOR, RIGHT INTO GALOR MANOR SHOPPING CENTER. BACK INTO BOLLING ROAD. STRAIGHT INTO KRAMER VILLE CBD AREA. PROCEED TO CATHRINE STREET, INTO 5TH STREET TAXI RANK IN SANDTON.
- 7.1.1.6. MIDRAND MAIN TAXI RANK @ HALFWAY HOUSE (Origin), BELLE OMBRE BUS AND TAXI TERMINUS (Destination) -GPCOJATA0307(1001KN1001KK10051469)FROM MIDRAND MAIN TAXI RANK, TURN RIGHT INTO MAIN STREET, TURN RIGHT INTO PRETORIA MAIN ROAD, TURN RIGHT INTO BRAKFONTEIN ROAD, PROCEED TO HIGHVELD CBD AREA, BACK INTO OLD JOHANNESBURG ROAD, TURN RIGHT INTO ROOIHUISKRAAL INTO THE SHOPPING COMPLEX, BACK INTO OLD JOHANNESBURG ROAD, VIA VALHALLA, PROCEED TO VOORTREKKER HOOGTE, INTO POTGIETER STREET, INTO BELLE OMBRE TAXI AND BUS TERMINALS. RETURN JOURNEY INTO SCHUBART STREET INTO THE SAME ROUTE DESCRIBED ABOVE.
- 7.1.1.7. JOHANNESBURG PARK CENTRAL TAXI RANK/JACK MINCER (Origin), FOURWAYS SHOPPING CENTRE MAIN TAXI RANK (Destination) - GPCOJATA0338(1001KS1001LE00051466)FROM JOHANNESBURG PARK CENTRAL TAXI RANK/ JACK MINCER, TURN LEFT INTO TWIST STREET, TURN RIGHT INTO CLAREDON PLACE, PROCEED TO LOUIS BOTHA AVENUE, TURN LEFT INTO HOUGHTON DRIVE, PROCEED TO JOE SLOVO DRIVE, INTO N1 NORTH, PROCEED TO BEN SCHOEMAN INTO ROODEPOORT HIGHWAY, TURN LEFT R511 WILLIAM NICOL DRIVE, TURN SLOWNS SHOPPING CENTER, BACK INTO WILLIAM NICOL, LEFT INTO KING FISCHER STREET, INTO DOUGLASDALE SHOPPING CENTRE, BACK INTO WILLIAM NICOL, TURN RIGHT INTO MONTE CASINO BULARVARD, INTO TAXI RANK AT MONTE CASINO (OFF-LOADING & PICK UP PASSENGERS), TURN LEFT INTO WITTENKOPEN ROAD, RIGHT INTO PINELOPE STREET, INTO FOURWAYS CROSSING SHOPPING CENTRE,

LEFT INTO WILLIAM NICOL, INTO GRAIGAVON STREET, INTO FOURWAY SHOPPING CENTRE (OFF-LOADING PASSENGERS), PROCEED TO ROOS STREET, TURN RIGHT INTO URANIUM STREET, RIGHT INTO LONEHILL BULAVARD INTO LONHILLE SHOPPING CENTRE, INTO TAXI LOADING BAY,

RETURN JOURNEY:

TURN RIGHT INTO LONEHILLE BOULEVARD, TURN LEFT INTO MAIN ROAD LEFT INTO ZINNIA ROAD INTO CASTLE KAYALAMI. BACK INTO MAIN ROAD. TURN RIGHT INTO WITKOPPEN ROAD, RIGHT INTO WILLIAM NICOL, AND LEFT INTO GRAIGAVON INTO FOURWAYS TAXI RANK. BACK TO JOHANNESBURG USING THE SAME ROUTE.

- 7.1.1.8. JOHANNESBURG PARK CENTRAL TAXI RANK/JACK MINCER (Origin), NORWOOD BUS AND TAXI TERMINAL AT ATHOL AND HAMLIN STREET (Destination) - GPCOJATA0321(1001KS1001L300051464)FROM JOHANNESBURG PARK CENTRAL TAXI RANK/ JACK MINCER TAXI RANK, LEFT INTO TWIST STREET, INTO CLAREDON PLACE, LOUIS BOTHA, TURN LEFT INTO OSBORN DRIVE, TURN RIGHT INTO GRANT AVENUE, PROCEED INTO 6TH AVENUE, TURN RIGHT INTO NORWOOD SHOPPING CENTRE, BACK INTO 6TH AVENUE, TURN RIGHT INTO HAMLIN EXTENSION, TURN INTO BUS AND TAXI TERMINAL AT ATHOL ROAD, BACK INTO HAMLIN STREET, TURN RIGHT INTO SCOTTS STREET (OFF-LOAD & PICK UP PASSENGERS), BACK INTO HAMLIN STREET, INTO BUS & TAXI TERMINAL AND RETURN VIA THE SAME ROUTE IN REVERSE.
- 7.1.1.9. JOHANNESBURG PARK CENTRAL TAXI RANK/JACK MINCER (Origin), MIDRAND MAIN TAXI RANK @ HALFWAY HOUSE (Destination) - GPCOJATA0339(1001KS1001KN00051463)FROM JOHANNESBURG PARK CENTRAL TAXI RANK/ JACK MINCER IN NOORD STREET INTO TWIST STREET, INTO CLARENDON PLACE, INTO LOUIS BOTHA AVENUE, INTO HOUGHTON DRIVE, INTO N1 NORTH. RIGHT MALBORO DRIVE, LEFT INTO MAIN PRETORIA ROAD VIA KELVIN, RIGHT INTO GIBSON DRIVE, INTO BUCCLEUCH SHOPPING CENTRE, BACK INTO MAIN PRETORIA ROAD, RIGHT INTO WOODMEAD DRIVE, RIGHT INTO WOODMEAD SHOPPING CENTRE (OFF-LOAD & PICK-UP PASSENGERS), BACK INTO WOODMEAD DRIVE, TURN RIGHT INTO R564, WOODMEAD NORTH, TURN LEFT INTO MAIN PRETORIA ROAD, TURN LEFT INTO ALLANDALE DRIVE, TURN RIGHT INTO BEKKER STREET, INTO WATERFALL PARK (OFF-LOAD & PICK-UP PASSENGERS), PROCEED INTO VORNA VALLEY SHOPPING CENTRE, BACK INTO LEVER ROAD, PROCEED TO HALFWAY SHOPPING CENTRE, BACK TO LEVER ROAD, INTO MIDWAY SHOPPING CENTRE, PROCEED TO SUPER SPAR SHOPPING CENTRE, PROCEED TO CARLSWALD SURBURB, BACK INTO LEVER ROAD, PROCEED TO MIDWAY SHOPPING CENTRE, PROCEED INTO VODA WORLD, THEN PROCEED TO NOORDWYK SHOPPING CENTRE, BACK INTO LEVER ROAD, INTO LE ROUX AVE, VIA CENETARY CENTRE, INTO GRAND CENTRAL (OFF-LOAD & PICK UP PASSENGERS), BACK INTO RICHARDS AVENUE. VIA GALLAGER ESTATE. TURN INTO MAIN PRETORIA ROAD. INTO HALFWAY HOUSE TAXI RANK. TURN RIGHT INTO MAIN PRETORIA ROAD VIA CROWTHRONE, BACK INTO MAIN PRETORIA ROAD, INTO COOPERATE PARK INDUSTRY, BACK TO PRETORIA ROAD INTO COOPERATES PARK NORTH, TURN RIGHT INTO SAMRAND PARK, TURN LEFT INTO OLIEVENHOUTBOSCH VIA KOSMOSDAL INDUSTRY (PICK UP & OFF-LOAD), INTO SAMRAND INDUSTRIAL AREA, BACK WITH THE SAME ROUTE TO JOHANNESBURG IN REVERSE.
- 7.1.1.1 ALEXANDRA MAIN TAXI RANK @ 15TH AVENUE (Origin), MIDRAND MAIN TAXI RANK @ HALFWAY HOUSE (Destination) - GPCOJATA0337(1001KI1001KN00051475)FROM ALEXANDRA MAIN TAXI RANK @ 15TH AVENUE, RIGHT INTO ROOSEVELDT STREET, RIGHT INTO WATT STREET, INTO PAN AFRICA TAXI RANK, LEFT INTO 3RD STREET, RIGHT INTO WATT STREET, RIGHT INTO PRETORIA MAIN ROAD,VIA KELVIN, LEFT INTO ALLANDALE ROAD, RIGHT INTO PRETORIA MAIN ROAD, RIGHT INTO PRETORIA MAIN ROAD,VIA KELVIN, LEFT INTO ALLANDALE ROAD, RIGHT INTO PRETORIA MAIN ROAD, RIGHT INTO MAIN STREET AT MIDRAND MAIN TAXI RANK (OFF-LOAD), BACK TO MAIN STREET, RIGHT INTO OLD PRETORIA ROAD, RIGHT INTO GRAND CENTRAL (OFF-LOAD PASSENGERS), BACK TO PRETORIA MAIN ROAD, LEFT INTO COOPERATE PARK, BACK TO MAIN PRETORIA ROAD, INTO COOPERATE PARK NORTH, RETURN TO MAIN PRETORIA ROAD, RIGHT INTO OLIFANTS ROAD, LEFT INTO LEVER ROAD IN NOORDWYK, LEFT INTO VODA WORLD, LEFT INTO LE ROUX AVENUE, PROCEED TO CRESWALD STREET, PROCEED TO MIDWAY SHOPPING CENTRE, PROCEED VORNA VALLEY, BACK TO LEVER ROAD, INTO LE ROUX TO HALFWAY HOUSE MAIN TAXI RANK IN MIDRAND.

RETURN JOURNEY: AS DESCRIBED ABOVE IN REVERSE.

7.1.1.1 ALEXANDRA MAIN TAXI RANK @ 15TH AVENUE (Origin), ALEXANDRA LOCAL OPERATIONS (Destination) -GPCOJATA0327(1001KI1001L900051483)FROM ALEXANDRA MAIN TAXI RANK AT 15TH AVENUE ALEXANDRA VIA THE FOLLOWING ROUTES TO PAN AFRICA: SELBOURNE STREET, INTO JOE NHLANHLA STREET, VASCO DA GAM, MALBORO, ROOSEVELT, EASTBANK, TSUTSUMANI VILLAGE AND LONDON ROAD, AND BACK INTO THE RANK AT 15TH AVENUE RANK, IN REVERSE.

- 1) AOGPGP0110707 2) GM GASA 6401165785084
- 4) not available New OL
- 6)

- 3) 45- 16th AVENUE, ALEXANDRA, JOHANNESBURG, 2090 ALEXANDRA TAXI ASSOCIATION
- 5) 1 x 14 (Seating)
- Gazette Number: GPGWR294(NEW APPL) (30 Jun 2017)

- 7.1.) Proposed List of Routes
- 7.1.1.) Minibus taxi-type service
- 7.1.1.1. MIDRAND MAIN TAXI RANK @ HALFWAY HOUSE (Origin), CENTURION TAXI RANK (Destination) -GPCOJATA0305(1001KN1001KT10051455)FROM HALFWAY TAXI RANK, RIGHT INTO OLD PRETORIA MAIN ROAD , RIGHT INTO BRAKFONTEIN ROAD, BACK INTO OLD JOHANNESBURG ROAD (R101), RIGHT INTO ROOIHUISKRAAL AVENUE INTO SHOPPING CENTRE , BACK INTO OLD JOHANNESBURG ROAD, RIGHT INTO SAREL BAARD STREET (M25), DROP OFF AND PICK UP AT VICKI DRIVE (CICULAR), BACK INTO SAREL STREET (M25), RIGHT INTO OLD JOHANNESBURG ROAD (R101), RIGHT INTO LENCHEN-AVENUE, PROCCED INTO LENCHEN-AVENUE NORTH, PROCEED INTO SUID STREET, LEFT INTO THE BUS AND TAXI TERMINAL IN CENTURION AND RETURN VIA THE SAME ROUTE IN REVERSE.
- 7.1.1.2. JOHANNESBURG PARK CENTRAL TAXI RANK/JACK MINCER (Origin), BRYANSTON TEMPORARY ALLOCATED TAXI RANK (Destination) - GPCOJATA0317(1001KS1001L000051461)FROM JOHANNESBURG PARK CENTRAL TAXI RANK, TURN LEFT INTO TWIST STREET, INTO EMPIRE ROAD, RIGHT INTO JAN SMUTS AVENUE, RIGHT INTO WILLIAM NICOL HIGHWAY, INTO BRYANSTON SHOPPING CENTRE TEMPORARY ALLOCATED TAXI RANK AT CORNER HOBART ROAD AND WILLIAM NICOL HIGHWAY.

RETURN: INTO WILLIAM NICOL, VIA SILOWNS BACK INT WILLIAM NICOL, INTO JAN SMUTS, LEFT INTO EMPIRE, RIGHT INTO CLAIM STREET, AND RIGHT INTO PLEIN STREET INTO PARK CENTRAL.

7.1.1.3. JOHANNESBURG PARK CENTRAL TAXI RANK/JACK MINCER (Origin), WATERFRONT/AVENTURA GOLF MAIN TAXI RANK (Destination) - GPCOJATA0318(1001KS1001L100051460)FROM JOHANNESBURG PARK CENTRAL TAXI RANK, LEFT INTO TWIST, PROCEED TO CLAREDON PLACE, PROCEED TO EMPIRE ROAD, RIGHT INTO JAN SMUTS, LEFT INTO REPUBLIC ROAD, LEFT INTO WATER FRONT SHOPPING CENTRE (AVENTURA GOLF MAIN TAXI RANK).

RETURN: THE SAME ROUTE IN REVERSE UP TO EMPIRE ROAD, RIGHT INTO CLAREDON PLACE, RIGHT INTO CLAIM STREET, RIGHT INTO PLEIN STREETINTO JACK MINCER TAXI RANK

- 7.1.1.4. JOHANNESBURG PARK CENTRAL TAXI RANK/JACK MINCER (Origin), SANDTON MAIN TAXI RANK @ 5TH STREET (Destination) - GPCOJATA0329(1001KS1001KU00051458)FROM JOHANNESBURG PARK CENTRAL TAXI RANK, LEFT INTO TWIST STREET, RIGHT CLARENDON PLACE, PROCEED TO LOUIS BOTHA, LEFT HOUGHTON DRIVE, PROCEED TO JOE SLOVO DRIVE TURN INTO RIGHT 2ND STREET, LEFT INTO WEST STREET, PROCEED INTO CENTRAL STREET, RIGHT INTO KRUGER STREET, LEFT INTO ATHOL OAKLANDS, VIA BERNAM, LEFT INTO CORLETT DRIVE, RIGHT INTO RUDD, VIA ILLOVO, INTO RIVONIA ROAD, LEFT INTO WITKOPPEN, INTO CAMBRIDGE ROAD IN PETERVALE. BACK TO SANDTON MAIN TAXI RANK AT 5TH STREET AND BACK IN THE SAME ROUTE IN REVERSE.
- 7.1.1.5. MIDRAND MAIN TAXI RANK @ HALFWAY HOUSE (Origin), BELLE OMBRE BUS AND TAXI TERMINUS (Destination) -GPCOJATA0307(1001KN1001KK10051469)FROM MIDRAND MAIN TAXI RANK, TURN RIGHT INTO MAIN STREET, TURN RIGHT INTO PRETORIA MAIN ROAD, TURN RIGHT INTO BRAKFONTEIN ROAD, PROCEED TO HIGHVELD CBD AREA, BACK INTO OLD JOHANNESBURG ROAD, TURN RIGHT INTO ROOIHUISKRAAL INTO THE SHOPPING COMPLEX, BACK INTO OLD JOHANNESBURG ROAD, VIA VALHALLA, PROCEED TO VOORTREKKER HOOGTE, INTO POTGIETER STREET, INTO BELLE OMBRE TAXI AND BUS TERMINALS. RETURN JOURNEY INTO SCHUBART STREET INTO THE SAME ROUTE DESCRIBED ABOVE.
- 7.1.1.6. JOHANNESBURG PARK CENTRAL TAXI RANK/JACK MINCER (Origin), SANDTON MAIN TAXI RANK @ 5TH STREET (Destination) - GPCOJATA0328(1001KS1001KU00051467)FROM JOHANNESBURG PARK CENTRAL TAXI RANK/ JACK MINCER, TURN LEFT INTO TWIST, TURN RIGHT INTO CLARENDEN PLACE, PROCEED TO LOUIS BOTHA AVENUE, LEFT INTO HOUGHTON DRIVE INTO JOE SLOVO DRIVE, TURN RIGHT INTO NEWTON ROAD, TURN LEFT WEST STREET, PROCEED STRAIGHT INTO CENTRAL STREET. TURN RIGHT INTO PRETORIA STREET VIA OAKLANDS, LEFT INTO KRUGER STREET, TURN LEFT INTO ATHOL OAKLANDS ROADS VIA BERNAM, TURN LEFT INTO CENTRAL AVENUE, TURN RIGHT INTO RIVONIA ROAD. LEFT INTO SANDTON TAXI RANK, BACK INTO RIVONIA ROAD, TURN LEFT INTO GRAYSTON DRIVE, TURN RIGHT INTO 11TH STREET IN

BENMORE. VIA PARKMORE BUS AND TAXI TERMINAL, PROCEED TO PARKMORE GARDERNS, TURN RIGHT INTO OLYMPIA AVENUE, PROCEED INTO COLERAINE DRIVE TURN LEFT INTO BALLYCLARE DRIVE, RIGHT INTO RIVER CLUB SHOPPING CETRE, LFET INTO COLERAINE DRIVE, TURN LEFT INTO SUMMIT DRIVE INTO RIVERSIDE SHOPING CENTRE, BACK INTO BRYNSTON DRIVE, BACK INTO SUMMIT DRIVE VIA MORNING SHOPPING CENTRE, PROCEED TO MORNING SIDE MANOR, BACK INTO RIVONIA ROAD, RIGHT INTO RIVONIA BOULERVARD, LEFT INTO 12TH STREET, PETER VALE BACK INTO RIVONIA ROAD, LEFT INTO WITKOPEN, R564, LEFT INTO CAMBRIDGE BUSINESS PARK, INTO CAMBRIDGE ROAD INTO PETER VALE, TURN RIGHT INTO PAULSHOF PROCEED TO UMHLANGA AVENUE, LEFT INTO WITKOPEN ROAD(R564), LEFT INTO RIVONIA ROAD, PROCEED TO LEEUKOP GOLF COURSE.RETURN TO LEEUKOP ROAD INTO THE SHOPPING CENTER, INTO RIVONIA ROAD, LEFT INTO WITKOPEN, LEFT INTO NANYUKI ROAD INT SUNNINGHILL BUSINNES PARK, BACK INTO NANYUKI ROAD INTO BOLLING AVENUE, INTO GALOR MANOR, RIGHT INTO GALOR MANOR SHOPPING CENTER, BACK INTO BOLLING ROAD, STRAIGHT INTO KRAMER VILLE CBD AREA, PROCEED TO CATHRINE STREET, INTO 5TH STREET TAXI RANK IN SANDTON.

- 7.1.1.7. JOHANNESBURG PARK CENTRAL TAXI RANK/JACK MINCER (Origin), MIDRAND MAIN TAXI RANK @ HALFWAY HOUSE (Destination) - GPCOJATA0339(1001KS1001KN00051463)FROM JOHANNESBURG PARK CENTRAL TAXI RANK/ JACK MINCER IN NOORD STREET INTO TWIST STREET, INTO CLARENDON PLACE, INTO LOUIS BOTHA AVENUE, INTO HOUGHTON DRIVE, INTO N1 NORTH. RIGHT MALBORO DRIVE, LEFT INTO MAIN PRETORIA ROAD VIA KELVIN, RIGHT INTO GIBSON DRIVE, INTO BUCCLEUCH SHOPPING CENTRE, BACK INTO MAIN PRETORIA ROAD, RIGHT INTO WOODMEAD DRIVE, RIGHT INTO WOODMEAD SHOPPING CENTRE (OFF-LOAD & PICK-UP PASSENGERS), BACK INTO WOODMEAD DRIVE, TURN RIGHT INTO R564, WOODMEAD NORTH, TURN LEFT INTO MAIN PRETORIA ROAD, TURN LEFT INTO ALLANDALE DRIVE, TURN RIGHT INTO BEKKER STREET, INTO WATERFALL PARK (OFF-LOAD & PICK-UP PASSENGERS), PROCEED INTO VORNA VALLEY SHOPPING CENTRE, BACK INTO LEVER ROAD, PROCEED TO HALFWAY SHOPPING CENTRE, BACK TO LEVER ROAD, INTO MIDWAY SHOPPING CENTRE, PROCEED TO SUPER SPAR SHOPPING CENTRE, PROCEED TO CARLSWALD SURBURB, BACK INTO LEVER ROAD, PROCEED TO MIDWAY SHOPPING CENTRE, PROCEED INTO VODA WORLD, THEN PROCEED TO NOORDWYK SHOPPING CENTRE, BACK INTO LEVER ROAD, INTO LE ROUX AVE. VIA CENETARY CENTRE, INTO GRAND CENTRAL (OFF-LOAD & PICK UP PASSENGERS), BACK INTO RICHARDS AVENUE, VIA GALLAGER ESTATE, TURN INTO MAIN PRETORIA ROAD, INTO HALFWAY HOUSE TAXI RANK, TURN RIGHT INTO MAIN PRETORIA ROAD VIA CROWTHRONE, BACK INTO MAIN PRETORIA ROAD, INTO COOPERATE PARK INDUSTRY, BACK TO PRETORIA ROAD INTO COOPERATES PARK NORTH, TURN RIGHT INTO SAMRAND PARK, TURN LEFT INTO OLIEVENHOUTBOSCH VIA KOSMOSDAL INDUSTRY (PICK UP & OFF-LOAD), INTO SAMRAND INDUSTRIAL AREA, BACK WITH THE SAME ROUTE TO JOHANNESBURG IN REVERSE.
- 7.1.1.8. JOHANNESBURG PARK CENTRAL TAXI RANK/JACK MINCER (Origin), NORWOOD BUS AND TAXI TERMINAL AT ATHOL AND HAMLIN STREET (Destination) - GPCOJATA0321(1001KS1001L300051464)FROM JOHANNESBURG PARK CENTRAL TAXI RANK/ JACK MINCER TAXI RANK, LEFT INTO TWIST STREET, INTO CLAREDON PLACE, LOUIS BOTHA, TURN LEFT INTO OSBORN DRIVE, TURN RIGHT INTO GRANT AVENUE, PROCEED INTO 6TH AVENUE, TURN RIGHT INTO NORWOOD SHOPPING CENTRE, BACK INTO 6TH AVENUE, TURN RIGHT INTO HAMLIN EXTENSION, TURN INTO BUS AND TAXI TERMINAL AT ATHOL ROAD, BACK INTO HAMLIN STREET, TURN RIGHT INTO SCOTTS STREET (OFF-LOAD & PICK UP PASSENGERS), BACK INTO HAMLIN STREET, INTO BUS & TAXI TERMINAL AND RETURN VIA THE SAME ROUTE IN REVERSE.
- 7.1.1.9. JOHANNESBURG PARK CENTRAL TAXI RANK/JACK MINCER (Origin), FOURWAYS SHOPPING CENTRE MAIN TAXI RANK (Destination) - GPCOJATA0338(1001KS1001LE00051466)FROM JOHANNESBURG PARK CENTRAL TAXI RANK/ JACK MINCER, TURN LEFT INTO TWIST STREET, TURN RIGHT INTO CLAREDON PLACE, PROCEED TO LOUIS BOTHA AVENUE, TURN LEFT INTO HOUGHTON DRIVE, PROCEED TO JOE SLOVO DRIVE, INTO N1 NORTH, PROCEED TO BEN SCHOEMAN INTO ROODEPOORT HIGHWAY, TURN LEFT R511 WILLIAM NICOL DRIVE, TURN SLOWNS SHOPPING CENTER, BACK INTO WILLIAM NICOL, LEFT INTO KING FISCHER STREET, INTO DOUGLASDALE SHOPPING CENTRE, BACK INTO WILLIAM NICOL, TURN RIGHT INTO MONTE CASINO BULARVARD, INTO TAXI RANK AT MONTE CASINO (OFF-LOADING & PICK UP PASSENGERS), TURN LEFT INTO WITTENKOPEN ROAD, RIGHT INTO PINELOPE STREET, INTO FOURWAYS CROSSING SHOPPING CENTRE, LEFT INTO WILLIAM NICOL, INTO GRAIGAVON STREET, INTO FOURWAY SHOPPING CENTRE (OFF-LOADING PASSENGERS), PROCEED TO ROOS STREET, TURN RIGHT INTO URANIUM STREET, RIGHT INTO LONEHILL BULAVARD INTO LONHILLE SHOPPING CENTRE, INTO TAXI LOADING BAY,

RETURN JOURNEY:

TURN RIGHT INTO LONEHILLE BOULEVARD, TURN LEFT INTO MAIN ROAD LEFT INTO ZINNIA ROAD INTO CASTLE KAYALAMI. BACK INTO MAIN ROAD. TURN RIGHT INTO WITKOPPEN ROAD, RIGHT INTO WILLIAM NICOL, AND LEFT INTO GRAIGAVON INTO FOURWAYS TAXI RANK. BACK TO JOHANNESBURG USING THE SAME ROUTE.

7.1.1.1 ALEXANDRA MAIN TAXI RANK @ 15TH AVENUE (Origin), ALEXANDRA LOCAL OPERATIONS (Destination) -GPCOJATA0327(1001KI1001L900051483)FROM ALEXANDRA MAIN TAXI RANK AT 15TH AVENUE ALEXANDRA VIA THE FOLLOWING ROUTES TO PAN AFRICA: SELBOURNE STREET, INTO JOE NHLANHLA STREET, VASCO DA GAM, MALBORO, ROOSEVELT, EASTBANK, TSUTSUMANI VILLAGE AND LONDON ROAD, AND BACK INTO THE RANK AT 15TH AVENUE RANK, IN REVERSE.

1) AOGPGP0110708 2) GM GASA 6401165785084	 45- 16th AVENUE, ALEXANDRA, JOHANNESBURG,
0	2090 ALEXANDRA TAXI ASSOCIATION
4) not available New OL6)	5) 1 x 14 (Seating) Gazette Number: GPGWR294(NEW APPL) (30 Jun 2017)

- 7.1.) Proposed List of Routes7.1.1.) Minibus taxi-type service
- 7.1.1.1 ALEXANDRA MAIN TAXI RANK @ 15TH AVENUE (Origin), MIDRAND MAIN TAXI RANK @ HALFWAY HOUSE (Destination) - GPCOJATA0337(1001KI1001KN00051475)FROM ALEXANDRA MAIN TAXI RANK @ 15TH AVENUE, RIGHT INTO ROOSEVELDT STREET, RIGHT INTO WATT STREET, INTO PAN AFRICA TAXI RANK, LEFT INTO 3RD STREET, RIGHT INTO WATT STREET, RIGHT INTO PRETORIA MAIN ROAD, VIA KELVIN, LEFT INTO ALLANDALE ROAD, RIGHT INTO PRETORIA MAIN ROAD, RIGHT INTO PRETORIA MAIN ROAD, VIA KELVIN, LEFT INTO ALLANDALE ROAD, RIGHT INTO PRETORIA MAIN ROAD, RIGHT INTO MAIN STREET AT MIDRAND MAIN TAXI RANK (OFF-LOAD), BACK TO MAIN STREET, RIGHT INTO OLD PRETORIA ROAD, RIGHT INTO GRAND CENTRAL (OFF-LOAD PASSENGERS), BACK TO PRETORIA MAIN ROAD, LEFT INTO COOPERATE PARK, BACK TO MAIN PRETORIA ROAD, INTO COOPERATE PARK NORTH, RETURN TO MAIN PRETORIA ROAD, RIGHT INTO OLIFANTS ROAD, LEFT INTO LEVER ROAD IN NOORDWYK, LEFT INTO VODA WORLD, LEFT INTO LE ROUX AVENUE, PROCEED TO CRESWALD STREET, PROCEED TO MIDWAY SHOPPING CENTRE, PROCEED VORNA VALLEY, BACK TO LEVER ROAD, INTO LE ROUX TO HALFWAY HOUSE MAIN TAXI RANK IN MIDRAND.

RETURN JOURNEY: AS DESCRIBED ABOVE IN REVERSE.

- 7.1.1.2. JOHANNESBURG PARK CENTRAL TAXI RANK/JACK MINCER (Origin), MIDRAND MAIN TAXI RANK @ HALFWAY HOUSE (Destination) - GPCOJATA0339(1001KS1001KN00051463)FROM JOHANNESBURG PARK CENTRAL TAXI RANK/ JACK MINCER IN NOORD STREET INTO TWIST STREET, INTO CLARENDON PLACE, INTO LOUIS BOTHA AVENUE, INTO HOUGHTON DRIVE, INTO N1 NORTH. RIGHT MALBORO DRIVE, LEFT INTO MAIN PRETORIA ROAD VIA KELVIN, RIGHT INTO GIBSON DRIVE, INTO BUCCLEUCH SHOPPING CENTRE, BACK INTO MAIN PRETORIA ROAD, RIGHT INTO WOODMEAD DRIVE, RIGHT INTO WOODMEAD SHOPPING CENTRE (OFF-LOAD & PICK-UP PASSENGERS), BACK INTO WOODMEAD DRIVE, TURN RIGHT INTO R564, WOODMEAD NORTH, TURN LEFT INTO MAIN PRETORIA ROAD, TURN LEFT INTO ALLANDALE DRIVE, TURN RIGHT INTO BEKKER STREET, INTO WATERFALL PARK (OFF-LOAD & PICK-UP PASSENGERS), PROCEED INTO VORNA VALLEY SHOPPING CENTRE, BACK INTO LEVER ROAD, PROCEED TO HALFWAY SHOPPING CENTRE, BACK TO LEVER ROAD, INTO MIDWAY SHOPPING CENTRE, PROCEED TO SUPER SPAR SHOPPING CENTRE, PROCEED TO CARLSWALD SURBURB, BACK INTO LEVER ROAD, PROCEED TO MIDWAY SHOPPING CENTRE, PROCEED INTO VODA WORLD, THEN PROCEED TO NOORDWYK SHOPPING CENTRE, BACK INTO LEVER ROAD, INTO LE ROUX AVE, VIA CENETARY CENTRE, INTO GRAND CENTRAL (OFF-LOAD & PICK UP PASSENGERS), BACK INTO RICHARDS AVENUE, VIA GALLAGER ESTATE, TURN INTO MAIN PRETORIA ROAD, INTO HALFWAY HOUSE TAXI RANK, TURN RIGHT INTO MAIN PRETORIA ROAD VIA CROWTHRONE, BACK INTO MAIN PRETORIA ROAD, INTO COOPERATE PARK INDUSTRY, BACK TO PRETORIA ROAD INTO COOPERATES PARK NORTH, TURN RIGHT INTO SAMRAND PARK, TURN LEFT INTO OLIEVENHOUTBOSCH VIA KOSMOSDAL INDUSTRY (PICK UP & OFF-LOAD), INTO SAMRAND INDUSTRIAL AREA, BACK WITH THE SAME ROUTE TO JOHANNESBURG IN REVERSE.
- 7.1.1.3. JOHANNESBURG PARK CENTRAL TAXI RANK/JACK MINCER (Origin), NORWOOD BUS AND TAXI TERMINAL AT ATHOL AND HAMLIN STREET (Destination) - GPCOJATA0321(1001KS1001L300051464)FROM JOHANNESBURG PARK CENTRAL TAXI RANK/ JACK MINCER TAXI RANK, LEFT INTO TWIST STREET, INTO CLAREDON PLACE, LOUIS BOTHA, TURN LEFT INTO OSBORN DRIVE, TURN RIGHT INTO GRANT AVENUE, PROCEED INTO 6TH AVENUE, TURN RIGHT INTO NORWOOD SHOPPING CENTRE, BACK INTO 6TH AVENUE, TURN RIGHT INTO HAMLIN EXTENSION, TURN INTO BUS AND TAXI TERMINAL AT ATHOL ROAD, BACK INTO HAMLIN STREET, TURN RIGHT INTO SCOTTS STREET (OFF-LOAD & PICK UP PASSENGERS), BACK INTO HAMLIN STREET, INTO BUS & TAXI TERMINAL AND RETURN VIA THE SAME ROUTE IN REVERSE.
- 7.1.1.4. JOHANNESBURG PARK CENTRAL TAXI RANK/JACK MINCER (Origin), BRYANSTON TEMPORARY ALLOCATED TAXI RANK (Destination) - GPCOJATA0317(1001KS1001L000051461)FROM JOHANNESBURG PARK CENTRAL TAXI RANK, TURN LEFT INTO TWIST STREET, INTO EMPIRE ROAD, RIGHT INTO JAN SMUTS AVENUE, RIGHT INTO WILLIAM NICOL HIGHWAY, INTO BRYANSTON SHOPPING CENTRE TEMPORARY ALLOCATED TAXI RANK AT CORNER HOBART ROAD AND WILLIAM NICOL HIGHWAY.

RETURN: INTO WILLIAM NICOL, VIA SILOWNS BACK INT WILLIAM NICOL, INTO JAN SMUTS, LEFT INTO EMPIRE, RIGHT INTO CLAIM STREET, AND RIGHT INTO PLEIN STREET INTO PARK CENTRAL.

7.1.1.5. JOHANNESBURG PARK CENTRAL TAXI RANK/JACK MINCER (Origin), FOURWAYS SHOPPING CENTRE MAIN TAXI RANK (Destination) - GPCOJATA0338(1001KS1001LE00051466)FROM JOHANNESBURG PARK CENTRAL TAXI RANK/ JACK MINCER, TURN LEFT INTO TWIST STREET, TURN RIGHT INTO CLAREDON PLACE, PROCEED TO LOUIS BOTHA AVENUE, TURN LEFT INTO HOUGHTON DRIVE, PROCEED TO JOE SLOVO DRIVE, INTO N1 NORTH, PROCEED TO BEN SCHOEMAN INTO ROODEPOORT HIGHWAY, TURN LEFT R511 WILLIAM NICOL DRIVE, TURN SLOWNS SHOPPING CENTER, BACK INTO WILLIAM NICOL, LEFT INTO KING FISCHER STREET, INTO DOUGLASDALE SHOPPING CENTRE, BACK INTO WILLIAM NICOL, TURN RIGHT INTO MONTE CASINO BULARVARD, INTO TAXI RANK AT MONTE CASINO (OFF-LOADING & PICK UP PASSENGERS), TURN LEFT INTO WITTENKOPEN ROAD, RIGHT INTO PINELOPE STREET, INTO FOURWAYS CROSSING SHOPPING CENTRE, LEFT INTO WILLIAM NICOL, INTO GRAIGAVON STREET, INTO FOURWAY SHOPPING CENTRE (OFF-LOADING PASSENGERS), PROCEED TO ROOS STREET, TURN RIGHT INTO URANIUM STREET, RIGHT INTO LONEHILL BULAVARD INTO LONHILLE SHOPPING CENTRE, INTO TAXI LOADING BAY,

RETURN JOURNEY:

TURN RIGHT INTO LONEHILLE BOULEVARD, TURN LEFT INTO MAIN ROAD LEFT INTO ZINNIA ROAD INTO CASTLE KAYALAMI. BACK INTO MAIN ROAD. TURN RIGHT INTO WITKOPPEN ROAD, RIGHT INTO WILLIAM NICOL, AND LEFT INTO GRAIGAVON INTO FOURWAYS TAXI RANK. BACK TO JOHANNESBURG USING THE SAME ROUTE.

- 7.1.1.6. MIDRAND MAIN TAXI RANK @ HALFWAY HOUSE (Origin), BELLE OMBRE BUS AND TAXI TERMINUS (Destination) -GPCOJATA0307(1001KN1001KK10051469)FROM MIDRAND MAIN TAXI RANK, TURN RIGHT INTO MAIN STREET, TURN RIGHT INTO PRETORIA MAIN ROAD, TURN RIGHT INTO BRAKFONTEIN ROAD, PROCEED TO HIGHVELD CBD AREA, BACK INTO OLD JOHANNESBURG ROAD, TURN RIGHT INTO ROOIHUISKRAAL INTO THE SHOPPING COMPLEX, BACK INTO OLD JOHANNESBURG ROAD, VIA VALHALLA, PROCEED TO VOORTREKKER HOOGTE, INTO POTGIETER STREET, INTO BELLE OMBRE TAXI AND BUS TERMINALS. RETURN JOURNEY INTO SCHUBART STREET INTO THE SAME ROUTE DESCRIBED ABOVE.
- 7.1.1.7. JOHANNESBURG PARK CENTRAL TAXI RANK/JACK MINCER (Origin), SANDTON MAIN TAXI RANK @ 5TH STREET (Destination) - GPCOJATA0328(1001KS1001KU00051467)FROM JOHANNESBURG PARK CENTRAL TAXI RANK/ JACK MINCER, TURN LEFT INTO TWIST, TURN RIGHT INTO CLARENDEN PLACE, PROCEED TO LOUIS BOTHA AVENUE, LEFT INTO HOUGHTON DRIVE INTO JOE SLOVO DRIVE, TURN RIGHT INTO NEWTON ROAD, TURN LEFT WEST STREET, PROCEED STRAIGHT INTO CENTRAL STREET. TURN RIGHT INTO PRETORIA STREET VIA OAKLANDS, LEFT INTO KRUGER STREET, TURN LEFT INTO ATHOL OAKLANDS ROADS VIA BERNAM, TURN LEFT INTO CENTRAL AVENUE, TURN RIGHT INTO RIVONIA ROAD. LEFT INTO SANDTON TAXI RANK, BACK INTO RIVONIA ROAD, TURN LEFT INTO GRAYSTON DRIVE, TURN RIGHT INTO 11TH STREET IN BENMORE. VIA PARKMORE BUS AND TAXI TERMINAL, PROCEED TO PARKMORE GARDERNS, TURN RIGHT INTO OLYMPIA AVENUE, PROCEED INTO COLERAINE DRIVE TURN LEFT INTO BALLYCLARE DRIVE, RIGHT INTO RIVER CLUB SHOPPING CETRE, LFET INTO COLERAINE DRIVE, TURN LEFT INTO SUMMIT DRIVE INTO RIVERSIDE SHOPING CENTRE, BACK INTO BRYNSTON DRIVE, BACK INTO SUMMIT DRIVE VIA MORNING SHOPPING CENTRE, PROCEED TO MORNING SIDE MANOR, BACK INTO RIVONIA ROAD, RIGHT INTO RIVONIA BOULERVARD, LEFT INTO 12TH STREET, PETER VALE BACK INTO RIVONIA ROAD, LEFT INTO WITKOPEN, R564, LEFT INTO CAMBRIDGE BUSINESS PARK, INTO CAMBRIDGE ROAD INTO PETER VALE, TURN RIGHT INTO PAULSHOF PROCEED TO UMHLANGA AVENUE, LEFT INTO WITKOPEN ROAD(R564), LEFT INTO RIVONIA ROAD. PROCEED TO LEEUKOP GOLF COURSE.RETURN TO LEEUKOP ROAD INTO THE SHOPPING CENTER, INTO RIVONIA ROAD, LEFT INTO WITKOPEN, LEFT INTO NANYUKI ROAD INT SUNNINGHILL BUSINNES PARK, BACK INTO NANYUKI ROAD INTO BOLLING AVENUE, INTO GALOR MANOR, RIGHT INTO GALOR MANOR SHOPPING CENTER, BACK INTO BOLLING ROAD, STRAIGHT INTO KRAMER VILLE CBD AREA, PROCEED TO CATHRINE STREET, INTO 5TH STREET TAXI RANK IN SANDTON.
- 7.1.1.8. JOHANNESBURG PARK CENTRAL TAXI RANK/JACK MINCER (Origin), SANDTON MAIN TAXI RANK @ 5TH STREET (Destination) - GPCOJATA0329(1001KS1001KU00051458)FROM JOHANNESBURG PARK CENTRAL TAXI RANK, LEFT INTO TWIST STREET, RIGHT CLARENDON PLACE, PROCEED TO LOUIS BOTHA, LEFT HOUGHTON DRIVE, PROCEED TO JOE SLOVO DRIVE TURN INTO RIGHT 2ND STREET, LEFT INTO WEST STREET, PROCEED INTO CENTRAL STREET, RIGHT INTO KRUGER STREET, LEFT INTO ATHOL OAKLANDS, VIA BERNAM, LEFT INTO CORLETT DRIVE, RIGHT INTO RUDD, VIA ILLOVO, INTO RIVONIA ROAD, LEFT INTO WITKOPPEN, INTO CAMBRIDGE ROAD IN PETERVALE. BACK TO SANDTON MAIN TAXI RANK AT 5TH STREET AND BACK IN THE

SAME ROUTE IN REVERSE.

- 7.1.1.9. JOHANNESBURG PARK CENTRAL TAXI RANK/JACK MINCER (Origin), RANDBURG MAIN TAXI RANK @ HOMESTEAD ROAD (Destination) - GPCOJATA0325(1001KS1001L700051457)FROM JOHANNESBURG PARK CENTRAL TAXI RANK, LEFT INTO TWIST STREET PROCEED INTO EMPIRE ROAD, RIGHT INTO JAN SMUTS AVENUE, LEFT INTO RANDBURG TAXI RANK (OFF-LOAD), BACK INTO JAN SMUTS, RIGHT INTO HENDRICK VERWOERD DRIVE, LEFT INTO HOMESTEAD TAXI RANK (OFF-LOAD), BACK INTO HENDRICK VERWOERD INTO MAIN ROAD, TURN LEFT INTO WILLIAM NICOL, INTO SLOWNS SHOPPING CENTRE, BACK INTO WILLIAM NICOL, RIGHT INTO PETER PLACE, INTO HOMESTEAD TAXI RANK. RETURN WITH THE SAME ROUTE AS ABOVE
- 7.1.1.1 JOHANNESBURG PARK CENTRAL TAXI RANK/JACK MINCER (Origin), WATERFRONT/AVENTURA GOLF MAIN TAXI RANK (Destination) - GPCOJATA0318(1001KS1001L100051460)FROM JOHANNESBURG PARK CENTRAL TAXI RANK, LEFT INTO TWIST, PROCEED TO CLAREDON PLACE, PROCEED TO EMPIRE ROAD, RIGHT INTO JAN SMUTS, LEFT INTO REPUBLIC ROAD, LEFT INTO WATER FRONT SHOPPING CENTRE (AVENTURA GOLF MAIN TAXI RANK).

RETURN: THE SAME ROUTE IN REVERSE UP TO EMPIRE ROAD, RIGHT INTO CLAREDON PLACE, RIGHT INTO CLAIM STREET, RIGHT INTO PLEIN STREETINTO JACK MINCER TAXI RANK

7.1.1.1 MIDRAND MAIN TAXI RANK @ HALFWAY HOUSE (Origin), CENTURION TAXI RANK (Destination) -GPCOJATA0305(1001KN1001KT10051455)FROM HALFWAY TAXI RANK, RIGHT INTO OLD PRETORIA MAIN ROAD , RIGHT INTO BRAKFONTEIN ROAD, BACK INTO OLD JOHANNESBURG ROAD (R101), RIGHT INTO ROOIHUISKRAAL AVENUE INTO SHOPPING CENTRE , BACK INTO OLD JOHANNESBURG ROAD, RIGHT INTO SAREL BAARD STREET (M25), DROP OFF AND PICK UP AT VICKI DRIVE (CICULAR), BACK INTO SAREL STREET (M25), RIGHT INTO OLD JOHANNESBURG ROAD (R101), RIGHT INTO LENCHEN-AVENUE, PROCCED INTO LENCHEN-AVENUE NORTH, PROCEED INTO SUID STREET, LEFT INTO THE BUS AND TAXI TERMINAL IN CENTURION AND RETURN VIA THE SAME ROUTE IN REVERSE.

1) AOGPGP0110708 1	3 2) GM GASA 6401165785084	/	JE, ALEXANDRA, JOHANNESBURG, DRA TAXI ASSOCIATION
4) not available 6)	New OL	5) 1 x 14 (Seating) Gazette Number:) GPGWR294(NEW APPL) (30 Jun 2017)

7.1.) Proposed List of Routes

7.1.1.) Minibus taxi-type service

- 7.1.1.1. JOHANNESBURG PARK CENTRAL TAXI RANK/JACK MINCER (Origin), SANDTON MAIN TAXI RANK @ 5TH STREET (Destination) - GPCOJATA0329(1001KS1001KU00051458)FROM JOHANNESBURG PARK CENTRAL TAXI RANK, LEFT INTO TWIST STREET, RIGHT CLARENDON PLACE, PROCEED TO LOUIS BOTHA, LEFT HOUGHTON DRIVE, PROCEED TO JOE SLOVO DRIVE TURN INTO RIGHT 2ND STREET, LEFT INTO WEST STREET, PROCEED INTO CENTRAL STREET, RIGHT INTO KRUGER STREET, LEFT INTO ATHOL OAKLANDS, VIA BERNAM, LEFT INTO CORLETT DRIVE, RIGHT INTO RUDD, VIA ILLOVO, INTO RIVONIA ROAD, LEFT INTO WITKOPPEN, INTO CAMBRIDGE ROAD IN PETERVALE. BACK TO SANDTON MAIN TAXI RANK AT 5TH STREET AND BACK IN THE SAME ROUTE IN REVERSE.
- 7.1.1.2. MIDRAND MAIN TAXI RANK @ HALFWAY HOUSE (Origin), CENTURION TAXI RANK (Destination) -GPCOJATA0305(1001KN1001KT10051455)FROM HALFWAY TAXI RANK, RIGHT INTO OLD PRETORIA MAIN ROAD , RIGHT INTO BRAKFONTEIN ROAD, BACK INTO OLD JOHANNESBURG ROAD (R101), RIGHT INTO ROOIHUISKRAAL AVENUE INTO SHOPPING CENTRE , BACK INTO OLD JOHANNESBURG ROAD, RIGHT INTO SAREL BAARD STREET (M25), DROP OFF AND PICK UP AT VICKI DRIVE (CICULAR), BACK INTO SAREL STREET (M25), RIGHT INTO OLD JOHANNESBURG ROAD (R101), RIGHT INTO LENCHEN-AVENUE, PROCCED INTO LENCHEN-AVENUE NORTH, PROCEED INTO SUID STREET, LEFT INTO THE BUS AND TAXI TERMINAL IN CENTURION AND RETURN VIA THE SAME ROUTE IN REVERSE.
- 7.1.1.3. JOHANNESBURG PARK CENTRAL TAXI RANK/JACK MINCER (Origin), RANDBURG MAIN TAXI RANK @ HOMESTEAD ROAD (Destination) - GPCOJATA0325(1001KS1001L700051457)FROM JOHANNESBURG PARK CENTRAL TAXI RANK, LEFT INTO TWIST STREET PROCEED INTO EMPIRE ROAD, RIGHT INTO JAN SMUTS

AVENUE, LEFT INTO RANDBURG TAXI RANK (OFF-LOAD), BACK INTO JAN SMUTS, RIGHT INTO HENDRICK VERWOERD DRIVE, LEFT INTO HOMESTEAD TAXI RANK (OFF-LOAD), BACK INTO HENDRICK VERWOERD INTO MAIN ROAD, TURN LEFT INTO WILLIAM NICOL, INTO SLOWNS SHOPPING CENTRE, BACK INTO WILLIAM NICOL, RIGHT INTO PETER PLACE, INTO HOMESTEAD TAXI RANK. RETURN WITH THE SAME ROUTE AS ABOVE

7.1.1.4. JOHANNESBURG PARK CENTRAL TAXI RANK/JACK MINCER (Origin), WATERFRONT/AVENTURA GOLF MAIN TAXI RANK (Destination) - GPCOJATA0318(1001KS1001L100051460)FROM JOHANNESBURG PARK CENTRAL TAXI RANK, LEFT INTO TWIST, PROCEED TO CLAREDON PLACE, PROCEED TO EMPIRE ROAD, RIGHT INTO JAN SMUTS, LEFT INTO REPUBLIC ROAD, LEFT INTO WATER FRONT SHOPPING CENTRE (AVENTURA GOLF MAIN TAXI RANK).

RETURN: THE SAME ROUTE IN REVERSE UP TO EMPIRE ROAD, RIGHT INTO CLAREDON PLACE, RIGHT INTO CLAIM STREET, RIGHT INTO PLEIN STREETINTO JACK MINCER TAXI RANK

7.1.1.5. JOHANNESBURG PARK CENTRAL TAXI RANK/JACK MINCER (Origin), BRYANSTON TEMPORARY ALLOCATED TAXI RANK (Destination) - GPCOJATA0317(1001KS1001L000051461)FROM JOHANNESBURG PARK CENTRAL TAXI RANK, TURN LEFT INTO TWIST STREET, INTO EMPIRE ROAD, RIGHT INTO JAN SMUTS AVENUE, RIGHT INTO WILLIAM NICOL HIGHWAY, INTO BRYANSTON SHOPPING CENTRE TEMPORARY ALLOCATED TAXI RANK AT CORNER HOBART ROAD AND WILLIAM NICOL HIGHWAY.

RETURN: INTO WILLIAM NICOL, VIA SILOWNS BACK INT WILLIAM NICOL, INTO JAN SMUTS, LEFT INTO EMPIRE, RIGHT INTO CLAIM STREET, AND RIGHT INTO PLEIN STREET INTO PARK CENTRAL.

- 7.1.1.6. ALEXANDRA MAIN TAXI RANK @ 15TH AVENUE (Origin), KEMPTON PARK STATION TAXI RANK (Destination) -GPCOJATA0309(1001KI1001K610051479)FROM ALEXANDRA MAIN TAXI RANK AT 15TH AVENUE, TURN RIGHT INTO ROOSEVELT ROAD, RIGHT INTO WATT STREET, INTO PAN AFRICA TAXI RANK, RIGHT INTO 2ND STREET, TURN LEFT INTO LONDON ROAD, RIGHT INTO CANNING ROAD, PROCEED INTO MAIN ROAD, PROCEED INTO WORDSWORTH ROAD, TURN LEFT INTO MODDERFONTEIN ROAD, CURVE RIGHT INTO JOHANNESBURG ROAD, PROCEED INTO CENTENARY ROAD, LEFT INTO HIGH STREET, LEFT INTO BLOEMFONTEIN AVENUE, INTO BUS AND TAXI TERMINALS IN MODDERFONTEIN, RETURN BACK INTO BLOEMFONTIEN AVENUE, VIA HIGH STREET, VIA FOUNDERS VIEW (DROP OFF & PICK UP) LEFT INTO (R25) KEMPTON PARK PROCEED TO (M39) KEMPTON PARK, TURN LEFT INTO C.R. SWART STREET, TURN RIGHT INTO PRETORIA ROAD, TURN RIGHT INTO KEMPTON PARK TAXI RANK AND BACK, RETURN THE SAME ROUTE IN REVERSE.
- 7.1.1.7. ALEXANDRA MAIN TAXI RANK @ 15TH AVENUE (Origin), MIDRAND MAIN TAXI RANK @ HALFWAY HOUSE (Destination) - GPCOJATA0337(1001KI1001KN00051475)FROM ALEXANDRA MAIN TAXI RANK @ 15TH AVENUE, RIGHT INTO ROOSEVELDT STREET, RIGHT INTO WATT STREET, INTO PAN AFRICA TAXI RANK, LEFT INTO 3RD STREET, RIGHT INTO WATT STREET, RIGHT INTO PRETORIA MAIN ROAD,VIA KELVIN, LEFT INTO ALLANDALE ROAD, RIGHT INTO PRETORIA MAIN ROAD, RIGHT INTO PRETORIA MAIN STREET AT MIDRAND MAIN TAXI RANK (OFF-LOAD), BACK TO MAIN STREET, RIGHT INTO OLD PRETORIA ROAD, RIGHT INTO GRAND CENTRAL (OFF-LOAD PASSENGERS), BACK TO PRETORIA MAIN ROAD, LEFT INTO COOPERATE PARK, BACK TO MAIN PRETORIA ROAD, INTO COOPERATE PARK NORTH, RETURN TO MAIN PRETORIA ROAD, RIGHT INTO OLIFANTS ROAD, LEFT INTO LEVER ROAD IN NOORDWYK, LEFT INTO VODA WORLD, LEFT INTO LE ROUX AVENUE, PROCEED TO CRESWALD STREET, PROCEED TO MIDWAY SHOPPING CENTRE, PROCEED VORNA VALLEY, BACK TO LEVER ROAD, INTO LE ROUX TO HALFWAY HOUSE MAIN TAXI RANK IN MIDRAND.

RETURN JOURNEY: AS DESCRIBED ABOVE IN REVERSE.

7.1.1.8. JOHANNESBURG PARK CENTRAL TAXI RANK/JACK MINCER (Origin), FOURWAYS SHOPPING CENTRE MAIN TAXI RANK (Destination) - GPCOJATA0338(1001KS1001LE00051466)FROM JOHANNESBURG PARK CENTRAL TAXI RANK/ JACK MINCER, TURN LEFT INTO TWIST STREET, TURN RIGHT INTO CLAREDON PLACE, PROCEED TO LOUIS BOTHA AVENUE, TURN LEFT INTO HOUGHTON DRIVE, PROCEED TO JOE SLOVO DRIVE, INTO N1 NORTH, PROCEED TO BEN SCHOEMAN INTO ROODEPOORT HIGHWAY, TURN LEFT R511 WILLIAM NICOL DRIVE, TURN SLOWNS SHOPPING CENTER, BACK INTO WILLIAM NICOL, LEFT INTO KING FISCHER STREET, INTO DOUGLASDALE SHOPPING CENTRE, BACK INTO WILLIAM NICOL, TURN RIGHT INTO MONTE CASINO BULARVARD, INTO TAXI RANK AT MONTE CASINO (OFF-LOADING & PICK UP PASSENGERS), TURN LEFT INTO WITTENKOPEN ROAD, RIGHT INTO PINELOPE STREET, INTO FOURWAYS CROSSING SHOPPING CENTRE, LEFT INTO WILLIAM NICOL, INTO GRAIGAVON STREET, INTO FOURWAY SHOPPING CENTRE, DASSENGERS), PROCEED TO ROOS STREET, TURN RIGHT INTO URANIUM STREET, RIGHT INTO LONEHILL BULAVARD INTO LONHILLE SHOPPING CENTRE, INTO TAXI LOADING BAY,

RETURN JOURNEY:

TURN RIGHT INTO LONEHILLE BOULEVARD, TURN LEFT INTO MAIN ROAD LEFT INTO ZINNIA ROAD INTO CASTLE KAYALAMI. BACK INTO MAIN ROAD. TURN RIGHT INTO WITKOPPEN ROAD, RIGHT INTO WILLIAM NICOL, AND LEFT INTO GRAIGAVON INTO FOURWAYS TAXI RANK. BACK TO JOHANNESBURG USING THE SAME ROUTE.

- 7.1.1.9. JOHANNESBURG PARK CENTRAL TAXI RANK/JACK MINCER (Origin), NORWOOD BUS AND TAXI TERMINAL AT ATHOL AND HAMLIN STREET (Destination) - GPCOJATA0321(1001KS1001L300051464)FROM JOHANNESBURG PARK CENTRAL TAXI RANK/ JACK MINCER TAXI RANK, LEFT INTO TWIST STREET, INTO CLAREDON PLACE, LOUIS BOTHA, TURN LEFT INTO OSBORN DRIVE, TURN RIGHT INTO GRANT AVENUE, PROCEED INTO 6TH AVENUE, TURN RIGHT INTO NORWOOD SHOPPING CENTRE, BACK INTO 6TH AVENUE, TURN RIGHT INTO HAMLIN EXTENSION, TURN INTO BUS AND TAXI TERMINAL AT ATHOL ROAD, BACK INTO HAMLIN STREET, TURN RIGHT INTO SCOTTS STREET (OFF-LOAD & PICK UP PASSENGERS), BACK INTO HAMLIN STREET, INTO BUS & TAXI TERMINAL AND RETURN VIA THE SAME ROUTE IN REVERSE.
- 7.1.1.1 JOHANNESBURG PARK CENTRAL TAXI RANK/JACK MINCER (Origin), MIDRAND MAIN TAXI RANK @ HALFWAY HOUSE (Destination) - GPCOJATA0339(1001KS1001KN00051463)FROM JOHANNESBURG PARK CENTRAL TAXI RANK/ JACK MINCER IN NOORD STREET INTO TWIST STREET, INTO CLARENDON PLACE, INTO LOUIS BOTHA AVENUE, INTO HOUGHTON DRIVE, INTO N1 NORTH. RIGHT MALBORO DRIVE, LEFT INTO MAIN PRETORIA ROAD VIA KELVIN, RIGHT INTO GIBSON DRIVE, INTO BUCCLEUCH SHOPPING CENTRE, BACK INTO MAIN PRETORIA ROAD, RIGHT INTO WOODMEAD DRIVE, RIGHT INTO WOODMEAD SHOPPING CENTRE (OFF-LOAD & PICK-UP PASSENGERS), BACK INTO WOODMEAD DRIVE, TURN RIGHT INTO R564, WOODMEAD NORTH, TURN LEFT INTO MAIN PRETORIA ROAD, TURN LEFT INTO ALLANDALE DRIVE, TURN RIGHT INTO BEKKER STREET, INTO WATERFALL PARK (OFF-LOAD & PICK-UP PASSENGERS), PROCEED INTO VORNA VALLEY SHOPPING CENTRE, BACK INTO LEVER ROAD, PROCEED TO HALFWAY SHOPPING CENTRE, BACK TO LEVER ROAD, INTO MIDWAY SHOPPING CENTRE, PROCEED TO SUPER SPAR SHOPPING CENTRE, PROCEED TO CARLSWALD SURBURB. BACK INTO LEVER ROAD, PROCEED TO MIDWAY SHOPPING CENTRE, PROCEED INTO VODA WORLD, THEN PROCEED TO NOORDWYK SHOPPING CENTRE, BACK INTO LEVER ROAD, INTO LE ROUX AVE, VIA CENETARY CENTRE, INTO GRAND CENTRAL (OFF-LOAD & PICK UP PASSENGERS), BACK INTO RICHARDS AVENUE, VIA GALLAGER ESTATE, TURN INTO MAIN PRETORIA ROAD, INTO HALFWAY HOUSE TAXI RANK. TURN RIGHT INTO MAIN PRETORIA ROAD VIA CROWTHRONE, BACK INTO MAIN PRETORIA ROAD, INTO COOPERATE PARK INDUSTRY, BACK TO PRETORIA ROAD INTO COOPERATES PARK NORTH, TURN RIGHT INTO SAMRAND PARK, TURN LEFT INTO OLIEVENHOUTBOSCH VIA KOSMOSDAL INDUSTRY (PICK UP & OFF-LOAD), INTO SAMRAND INDUSTRIAL AREA, BACK WITH THE SAME ROUTE TO JOHANNESBURG IN REVERSE.
- 7.1.1.1 JOHANNESBURG PARK CENTRAL TAXI RANK/JACK MINCER (Origin), SANDTON MAIN TAXI RANK @ 5TH STREET (Destination) - GPCOJATA0328(1001KS1001KU00051467)FROM JOHANNESBURG PARK CENTRAL TAXI RANK/ JACK MINCER, TURN LEFT INTO TWIST, TURN RIGHT INTO CLARENDEN PLACE, PROCEED TO LOUIS BOTHA AVENUE, LEFT INTO HOUGHTON DRIVE INTO JOE SLOVO DRIVE, TURN RIGHT INTO NEWTON ROAD, TURN LEFT WEST STREET, PROCEED STRAIGHT INTO CENTRAL STREET. TURN RIGHT INTO PRETORIA STREET VIA OAKLANDS, LEFT INTO KRUGER STREET, TURN LEFT INTO ATHOL OAKLANDS ROADS VIA BERNAM, TURN LEFT INTO CENTRAL AVENUE, TURN RIGHT INTO RIVONIA ROAD. LEFT INTO SANDTON TAXI RANK, BACK INTO RIVONIA ROAD, TURN LEFT INTO GRAYSTON DRIVE, TURN RIGHT INTO 11TH STREET IN BENMORE. VIA PARKMORE BUS AND TAXI TERMINAL , PROCEED TO PARKMORE GARDERNS, TURN RIGHT INTO OLYMPIA AVENUE, PROCEED INTO COLERAINE DRIVE TURN LEFT INTO BALLYCLARE DRIVE, RIGHT INTO RIVER CLUB SHOPPING CETRE, LFET INTO COLERAINE DRIVE, TURN LEFT INTO SUMMIT DRIVE INTO RIVERSIDE SHOPING CENTRE, BACK INTO BRYNSTON DRIVE, BACK INTO SUMMIT DRIVE VIA MORNING SHOPPING CENTRE, PROCEED TO MORNING SIDE MANOR, BACK INTO RIVONIA ROAD, RIGHT INTO RIVONIA BOULERVARD, LEFT INTO 12TH STREET, PETER VALE BACK INTO RIVONIA ROAD, LEFT INTO WITKOPEN, R564, LEFT INTO CAMBRIDGE BUSINESS PARK. INTO CAMBRIDGE ROAD INTO PETER VALE. TURN RIGHT INTO PAULSHOF PROCEED TO UMHLANGA AVENUE, LEFT INTO WITKOPEN ROAD(R564), LEFT INTO RIVONIA ROAD, PROCEED TO LEEUKOP GOLF COURSE.RETURN TO LEEUKOP ROAD INTO THE SHOPPING CENTER, INTO RIVONIA ROAD, LEFT INTO WITKOPEN, LEFT INTO NANYUKI ROAD INT SUNNINGHILL BUSINNES PARK, BACK INTO NANYUKI ROAD INTO BOLLING AVENUE, INTO GALOR MANOR, RIGHT INTO GALOR MANOR SHOPPING CENTER, BACK INTO BOLLING ROAD, STRAIGHT INTO KRAMER VILLE CBD AREA, PROCEED TO CATHRINE STREET, INTO 5TH STREET TAXI RANK IN SANDTON.
- 7.1.1.1 MIDRAND MAIN TAXI RANK @ HALFWAY HOUSE (Origin), BELLE OMBRE BUS AND TAXI TERMINUS (Destination) -GPCOJATA0307(1001KN1001KK10051469)FROM MIDRAND MAIN TAXI RANK, TURN RIGHT INTO MAIN STREET, TURN RIGHT INTO PRETORIA MAIN ROAD, TURN RIGHT INTO BRAKFONTEIN ROAD, PROCEED TO HIGHVELD CBD AREA, BACK INTO OLD JOHANNESBURG ROAD, TURN RIGHT INTO ROOIHUISKRAAL INTO THE SHOPPING COMPLEX, BACK INTO OLD JOHANNESBURG ROAD, VIA VALHALLA, PROCEED TO VOORTREKKER HOOGTE, INTO POTGIETER STREET, INTO BELLE OMBRE TAXI AND BUS TERMINALS. RETURN JOURNEY INTO

SCHUBART STREET INTO THE SAME ROUTE DESCRIBED ABOVE.

1) AOGPGP0110708 2) GM GASA 6401165785084	 45- 16th AVENUE, ALEXANDRA, JOHANNESBURG,
2	2090 ALEXANDRA TAXI ASSOCIATION
4) not available New OL6)	5) 1 x 14 (Seating) Gazette Number: GPGWR294(NEW APPL) (30 Jun 2017)

7.1.) Proposed List of Routes

7.1.1.) Minibus taxi-type service

- 7.1.1.1. MIDRAND MAIN TAXI RANK @ HALFWAY HOUSE (Origin), BELLE OMBRE BUS AND TAXI TERMINUS (Destination) -GPCOJATA0307(1001KN1001KK10051469)FROM MIDRAND MAIN TAXI RANK, TURN RIGHT INTO MAIN STREET, TURN RIGHT INTO PRETORIA MAIN ROAD, TURN RIGHT INTO BRAKFONTEIN ROAD, PROCEED TO HIGHVELD CBD AREA, BACK INTO OLD JOHANNESBURG ROAD, TURN RIGHT INTO ROOIHUISKRAAL INTO THE SHOPPING COMPLEX, BACK INTO OLD JOHANNESBURG ROAD, VIA VALHALLA, PROCEED TO VOORTREKKER HOOGTE, INTO POTGIETER STREET, INTO BELLE OMBRE TAXI AND BUS TERMINALS. RETURN JOURNEY INTO SCHUBART STREET INTO THE SAME ROUTE DESCRIBED ABOVE.
- 7.1.1.2. MIDRAND MAIN TAXI RANK @ HALFWAY HOUSE (Origin), RIET-GAT TAXI RANK (MABOPANE) (Destination) -GPCOJATA0333(1001KN1001KJ10051470)FROM MIDRAND TAXI RANK, LOAD, TURN RIGHT INTO SOUTH STREET, tURN RIGHT INTO OLD PRETORIA MAIN ROAD, PROCEED STRAIGHT INTO VALLALA VOORTREKKER HOOGTER, PROCEED STRAIGHT INTO POTGIETER STREET, TURN LEFT BLOED STREET, TURN RIGHT INTO DF MALAN DRIVE WEST, TURN LEFT INTO R80 (MABOPANE HIGHWAY), PROCEED AND TURN LEFT INTO MABOPANE STATION REITGAT TAXI RANK, DROP OFF AND LOAD
- 7.1.1.3. JOHANNESBURG PARK CENTRAL TAXI RANK/JACK MINCER (Origin), MIDRAND MAIN TAXI RANK @ HALFWAY HOUSE (Destination) - GPCOJATA0339(1001KS1001KN00051463)FROM JOHANNESBURG PARK CENTRAL TAXI RANK/ JACK MINCER IN NOORD STREET INTO TWIST STREET, INTO CLARENDON PLACE, INTO LOUIS BOTHA AVENUE, INTO HOUGHTON DRIVE, INTO N1 NORTH. RIGHT MALBORO DRIVE, LEFT INTO MAIN PRETORIA ROAD VIA KELVIN, RIGHT INTO GIBSON DRIVE, INTO BUCCLEUCH SHOPPING CENTRE, BACK INTO MAIN PRETORIA ROAD, RIGHT INTO WOODMEAD DRIVE, RIGHT INTO WOODMEAD SHOPPING CENTRE (OFF-LOAD & PICK-UP PASSENGERS), BACK INTO WOODMEAD DRIVE, TURN RIGHT INTO R564, WOODMEAD NORTH, TURN LEFT INTO MAIN PRETORIA ROAD, TURN LEFT INTO ALLANDALE DRIVE, TURN RIGHT INTO BEKKER STREET, INTO WATERFALL PARK (OFF-LOAD & PICK-UP PASSENGERS), PROCEED INTO VORNA VALLEY SHOPPING CENTRE, BACK INTO LEVER ROAD, PROCEED TO HALFWAY SHOPPING CENTRE, BACK TO LEVER ROAD, INTO MIDWAY SHOPPING CENTRE, PROCEED TO SUPER SPAR SHOPPING CENTRE, PROCEED TO CARLSWALD SURBURB, BACK INTO LEVER ROAD, PROCEED TO MIDWAY SHOPPING CENTRE, PROCEED INTO VODA WORLD, THEN PROCEED TO NOORDWYK SHOPPING CENTRE, BACK INTO LEVER ROAD, INTO LE ROUX AVE, VIA CENETARY CENTRE, INTO GRAND CENTRAL (OFF-LOAD & PICK UP PASSENGERS), BACK INTO RICHARDS AVENUE, VIA GALLAGER ESTATE, TURN INTO MAIN PRETORIA ROAD, INTO HALFWAY HOUSE TAXI RANK, TURN RIGHT INTO MAIN PRETORIA ROAD VIA CROWTHRONE, BACK INTO MAIN PRETORIA ROAD, INTO COOPERATE PARK INDUSTRY, BACK TO PRETORIA ROAD INTO COOPERATES PARK NORTH, TURN RIGHT INTO SAMRAND PARK, TURN LEFT INTO OLIEVENHOUTBOSCH VIA KOSMOSDAL INDUSTRY (PICK UP & OFF-LOAD), INTO SAMRAND INDUSTRIAL AREA, BACK WITH THE SAME ROUTE TO JOHANNESBURG IN REVERSE.
- 7.1.1.4. JOHANNESBURG PARK CENTRAL TAXI RANK/JACK MINCER (Origin), NORWOOD BUS AND TAXI TERMINAL AT ATHOL AND HAMLIN STREET (Destination) - GPCOJATA0321(1001KS1001L300051464)FROM JOHANNESBURG PARK CENTRAL TAXI RANK/ JACK MINCER TAXI RANK, LEFT INTO TWIST STREET, INTO CLAREDON PLACE, LOUIS BOTHA, TURN LEFT INTO OSBORN DRIVE, TURN RIGHT INTO GRANT AVENUE, PROCEED INTO 6TH AVENUE, TURN RIGHT INTO NORWOOD SHOPPING CENTRE, BACK INTO 6TH AVENUE, TURN RIGHT INTO HAMLIN EXTENSION, TURN INTO BUS AND TAXI TERMINAL AT ATHOL ROAD, BACK INTO HAMLIN STREET, TURN RIGHT INTO SCOTTS STREET (OFF-LOAD & PICK UP PASSENGERS), BACK INTO HAMLIN STREET, INTO BUS & TAXI TERMINAL AND RETURN VIA THE SAME ROUTE IN REVERSE.
- 7.1.1.5. JOHANNESBURG PARK CENTRAL TAXI RANK/JACK MINCER (Origin), FOURWAYS SHOPPING CENTRE MAIN TAXI RANK (Destination) - GPCOJATA0338(1001KS1001LE00051466)FROM JOHANNESBURG PARK CENTRAL TAXI RANK/ JACK MINCER, TURN LEFT INTO TWIST STREET, TURN RIGHT INTO CLAREDON PLACE, PROCEED TO LOUIS BOTHA AVENUE, TURN LEFT INTO HOUGHTON DRIVE, PROCEED TO JOE SLOVO DRIVE, INTO N1

NORTH, PROCEED TO BEN SCHOEMAN INTO ROODEPOORT HIGHWAY, TURN LEFT R511 WILLIAM NICOL DRIVE, TURN SLOWNS SHOPPING CENTER, BACK INTO WILLIAM NICOL, LEFT INTO KING FISCHER STREET, INTO DOUGLASDALE SHOPPING CENTRE, BACK INTO WILLIAM NICOL, TURN RIGHT INTO MONTE CASINO BULARVARD, INTO TAXI RANK AT MONTE CASINO (OFF-LOADING & PICK UP PASSENGERS), TURN LEFT INTO WITTENKOPEN ROAD, RIGHT INTO PINELOPE STREET, INTO FOURWAYS CROSSING SHOPPING CENTRE, LEFT INTO WILLIAM NICOL, INTO GRAIGAVON STREET, INTO FOURWAY SHOPPING CENTRE (OFF-LOADING PASSENGERS), PROCEED TO ROOS STREET, TURN RIGHT INTO URANIUM STREET, RIGHT INTO LONEHILL BULAVARD INTO LONHILLE SHOPPING CENTRE, INTO TAXI LOADING BAY,

RETURN JOURNEY:

TURN RIGHT INTO LONEHILLE BOULEVARD, TURN LEFT INTO MAIN ROAD LEFT INTO ZINNIA ROAD INTO CASTLE KAYALAMI. BACK INTO MAIN ROAD. TURN RIGHT INTO WITKOPPEN ROAD, RIGHT INTO WILLIAM NICOL, AND LEFT INTO GRAIGAVON INTO FOURWAYS TAXI RANK. BACK TO JOHANNESBURG USING THE SAME ROUTE.

7.1.1.6. ALEXANDRA MAIN TAXI RANK @ 15TH AVENUE (Origin), MIDRAND MAIN TAXI RANK @ HALFWAY HOUSE (Destination) - GPCOJATA0337(1001KI1001KN00051475)FROM ALEXANDRA MAIN TAXI RANK @ 15TH AVENUE, RIGHT INTO ROOSEVELDT STREET, RIGHT INTO WATT STREET, INTO PAN AFRICA TAXI RANK, LEFT INTO 3RD STREET, RIGHT INTO WATT STREET, RIGHT INTO PRETORIA MAIN ROAD, VIA KELVIN, LEFT INTO ALLANDALE ROAD, RIGHT INTO PRETORIA MAIN ROAD, RIGHT INTO MAIN STREET AT MIDRAND MAIN TAXI RANK (OFF-LOAD), BACK TO MAIN STREET, RIGHT INTO OLD PRETORIA ROAD, RIGHT INTO GRAND CENTRAL (OFF-LOAD), BACK TO MAIN STREET, RIGHT INTO OLD PRETORIA ROAD, RIGHT INTO GRAND CENTRAL (OFF-LOAD PASSENGERS), BACK TO PRETORIA MAIN ROAD, LEFT INTO COOPERATE PARK, BACK TO MAIN PRETORIA ROAD, INTO COOPERATE PARK NORTH, RETURN TO MAIN PRETORIA ROAD, RIGHT INTO OLIFANTS ROAD, LEFT INTO LEVER ROAD IN NOORDWYK, LEFT INTO VODA WORLD, LEFT INTO LE ROUX AVENUE, PROCEED TO CRESWALD STREET, PROCEED TO MIDWAY SHOPPING CENTRE, PROCEED VORNA VALLEY, BACK TO LEVER ROAD, INTO LE ROUX TO HALFWAY HOUSE MAIN TAXI RANK IN MIDRAND.

RETURN JOURNEY: AS DESCRIBED ABOVE IN REVERSE.

- 7.1.1.7. JOHANNESBURG PARK CENTRAL TAXI RANK/JACK MINCER (Origin), RANDBURG MAIN TAXI RANK @ HOMESTEAD ROAD (Destination) - GPCOJATA0325(1001KS1001L700051457)FROM JOHANNESBURG PARK CENTRAL TAXI RANK, LEFT INTO TWIST STREET PROCEED INTO EMPIRE ROAD, RIGHT INTO JAN SMUTS AVENUE, LEFT INTO RANDBURG TAXI RANK (OFF-LOAD), BACK INTO JAN SMUTS, RIGHT INTO HENDRICK VERWOERD DRIVE, LEFT INTO HOMESTEAD TAXI RANK (OFF-LOAD), BACK INTO HENDRICK VERWOERD INTO MAIN ROAD, TURN LEFT INTO WILLIAM NICOL, INTO SLOWNS SHOPPING CENTRE, BACK INTO WILLIAM NICOL, RIGHT INTO PETER PLACE, INTO HOMESTEAD TAXI RANK. RETURN WITH THE SAME ROUTE AS ABOVE
- 7.1.1.8. MIDRAND MAIN TAXI RANK @ HALFWAY HOUSE (Origin), CENTURION TAXI RANK (Destination) -GPCOJATA0305(1001KN1001KT10051455)FROM HALFWAY TAXI RANK, RIGHT INTO OLD PRETORIA MAIN ROAD , RIGHT INTO BRAKFONTEIN ROAD, BACK INTO OLD JOHANNESBURG ROAD (R101), RIGHT INTO ROOIHUISKRAAL AVENUE INTO SHOPPING CENTRE , BACK INTO OLD JOHANNESBURG ROAD, RIGHT INTO SAREL BAARD STREET (M25), DROP OFF AND PICK UP AT VICKI DRIVE (CICULAR), BACK INTO SAREL STREET (M25), RIGHT INTO OLD JOHANNESBURG ROAD (R101), RIGHT INTO LENCHEN-AVENUE, PROCCED INTO LENCHEN-AVENUE NORTH, PROCEED INTO SUID STREET, LEFT INTO THE BUS AND TAXI TERMINAL IN CENTURION AND RETURN VIA THE SAME ROUTE IN REVERSE.
- 7.1.1.9. JOHANNESBURG PARK CENTRAL TAXI RANK/JACK MINCER (Origin), SANDTON MAIN TAXI RANK @ 5TH STREET (Destination) - GPCOJATA0329(1001KS1001KU00051458)FROM JOHANNESBURG PARK CENTRAL TAXI RANK, LEFT INTO TWIST STREET, RIGHT CLARENDON PLACE, PROCEED TO LOUIS BOTHA, LEFT HOUGHTON DRIVE, PROCEED TO JOE SLOVO DRIVE TURN INTO RIGHT 2ND STREET, LEFT INTO WEST STREET, PROCEED INTO CENTRAL STREET, RIGHT INTO KRUGER STREET, LEFT INTO ATHOL OAKLANDS, VIA BERNAM, LEFT INTO CORLETT DRIVE, RIGHT INTO RUDD, VIA ILLOVO, INTO RIVONIA ROAD, LEFT INTO WITKOPPEN, INTO CAMBRIDGE ROAD IN PETERVALE. BACK TO SANDTON MAIN TAXI RANK AT 5TH STREET AND BACK IN THE SAME ROUTE IN REVERSE.

3) 45- 16th AVENUE, ALEXANDRA, JOHANNESBURG, 2090 ALEXANDRA TAXI ASSOCIATION

5) 1 x 14 (Seating)

¹⁾ AOGPGP0110708 2) GM GASA 6401165785084

⁴⁾ not available New OL

Gazette Number: GPGWR294(NEW APPL) (30 Jun 2017)

6)

7.1.) Proposed List of Routes

- 7.1.1.) Minibus taxi-type service
- 7.1.1.1. MIDRAND MAIN TAXI RANK @ HALFWAY HOUSE (Origin), CENTURION TAXI RANK (Destination) -GPCOJATA0305(1001KN1001KT10051455)FROM HALFWAY TAXI RANK, RIGHT INTO OLD PRETORIA MAIN ROAD , RIGHT INTO BRAKFONTEIN ROAD, BACK INTO OLD JOHANNESBURG ROAD (R101), RIGHT INTO ROOIHUISKRAAL AVENUE INTO SHOPPING CENTRE , BACK INTO OLD JOHANNESBURG ROAD, RIGHT INTO SAREL BAARD STREET (M25), DROP OFF AND PICK UP AT VICKI DRIVE (CICULAR), BACK INTO SAREL STREET (M25), RIGHT INTO OLD JOHANNESBURG ROAD (R101), RIGHT INTO LENCHEN-AVENUE, PROCCED INTO LENCHEN-AVENUE NORTH, PROCEED INTO SUID STREET, LEFT INTO THE BUS AND TAXI TERMINAL IN CENTURION AND RETURN VIA THE SAME ROUTE IN REVERSE.
- 7.1.1.2. JOHANNESBURG PARK CENTRAL TAXI RANK/JACK MINCER (Origin), SANDTON MAIN TAXI RANK @ 5TH STREET (Destination) - GPCOJATA0329(1001KS1001KU00051458)FROM JOHANNESBURG PARK CENTRAL TAXI RANK, LEFT INTO TWIST STREET, RIGHT CLARENDON PLACE, PROCEED TO LOUIS BOTHA, LEFT HOUGHTON DRIVE, PROCEED TO JOE SLOVO DRIVE TURN INTO RIGHT 2ND STREET, LEFT INTO WEST STREET, PROCEED INTO CENTRAL STREET, RIGHT INTO KRUGER STREET, LEFT INTO ATHOL OAKLANDS, VIA BERNAM, LEFT INTO CORLETT DRIVE, RIGHT INTO RUDD, VIA ILLOVO, INTO RIVONIA ROAD, LEFT INTO WITKOPPEN, INTO CAMBRIDGE ROAD IN PETERVALE. BACK TO SANDTON MAIN TAXI RANK AT 5TH STREET AND BACK IN THE SAME ROUTE IN REVERSE.
- 7.1.1.3. JOHANNESBURG PARK CENTRAL TAXI RANK/JACK MINCER (Origin), WATERFRONT/AVENTURA GOLF MAIN TAXI RANK (Destination) - GPCOJATA0318(1001KS1001L100051460)FROM JOHANNESBURG PARK CENTRAL TAXI RANK, LEFT INTO TWIST, PROCEED TO CLAREDON PLACE, PROCEED TO EMPIRE ROAD, RIGHT INTO JAN SMUTS, LEFT INTO REPUBLIC ROAD, LEFT INTO WATER FRONT SHOPPING CENTRE (AVENTURA GOLF MAIN TAXI RANK).

RETURN: THE SAME ROUTE IN REVERSE UP TO EMPIRE ROAD, RIGHT INTO CLAREDON PLACE, RIGHT INTO CLAIM STREET, RIGHT INTO PLEIN STREETINTO JACK MINCER TAXI RANK

7.1.1.4. JOHANNESBURG PARK CENTRAL TAXI RANK/JACK MINCER (Origin), BRYANSTON TEMPORARY ALLOCATED TAXI RANK (Destination) - GPCOJATA0317(1001KS1001L000051461)FROM JOHANNESBURG PARK CENTRAL TAXI RANK, TURN LEFT INTO TWIST STREET, INTO EMPIRE ROAD, RIGHT INTO JAN SMUTS AVENUE, RIGHT INTO WILLIAM NICOL HIGHWAY, INTO BRYANSTON SHOPPING CENTRE TEMPORARY ALLOCATED TAXI RANK AT CORNER HOBART ROAD AND WILLIAM NICOL HIGHWAY.

RETURN: INTO WILLIAM NICOL, VIA SILOWNS BACK INT WILLIAM NICOL, INTO JAN SMUTS, LEFT INTO EMPIRE, RIGHT INTO CLAIM STREET, AND RIGHT INTO PLEIN STREET INTO PARK CENTRAL.

- 7.1.1.5. JOHANNESBURG PARK CENTRAL TAXI RANK/JACK MINCER (Origin), MIDRAND MAIN TAXI RANK @ HALFWAY HOUSE (Destination) - GPCOJATA0339(1001KS1001KN00051463)FROM JOHANNESBURG PARK CENTRAL TAXI RANK/ JACK MINCER IN NOORD STREET INTO TWIST STREET, INTO CLARENDON PLACE, INTO LOUIS BOTHA AVENUE, INTO HOUGHTON DRIVE, INTO N1 NORTH. RIGHT MALBORO DRIVE, LEFT INTO MAIN PRETORIA ROAD VIA KELVIN, RIGHT INTO GIBSON DRIVE, INTO BUCCLEUCH SHOPPING CENTRE, BACK INTO MAIN PRETORIA ROAD, RIGHT INTO WOODMEAD DRIVE, RIGHT INTO WOODMEAD SHOPPING CENTRE (OFF-LOAD & PICK-UP PASSENGERS), BACK INTO WOODMEAD DRIVE, TURN RIGHT INTO R564, WOODMEAD NORTH, TURN LEFT INTO MAIN PRETORIA ROAD, TURN LEFT INTO ALLANDALE DRIVE, TURN RIGHT INTO BEKKER STREET, INTO WATERFALL PARK (OFF-LOAD & PICK-UP PASSENGERS), PROCEED INTO VORNA VALLEY SHOPPING CENTRE, BACK INTO LEVER ROAD, PROCEED TO HALFWAY SHOPPING CENTRE, BACK TO LEVER ROAD, INTO MIDWAY SHOPPING CENTRE, PROCEED TO SUPER SPAR SHOPPING CENTRE, PROCEED TO CARLSWALD SURBURB, BACK INTO LEVER ROAD, PROCEED TO MIDWAY SHOPPING CENTRE, PROCEED INTO VODA WORLD, THEN PROCEED TO NOORDWYK SHOPPING CENTRE, BACK INTO LEVER ROAD, INTO LE ROUX AVE, VIA CENETARY CENTRE, INTO GRAND CENTRAL (OFF-LOAD & PICK UP PASSENGERS), BACK INTO RICHARDS AVENUE, VIA GALLAGER ESTATE, TURN INTO MAIN PRETORIA ROAD, INTO HALFWAY HOUSE TAXI RANK. TURN RIGHT INTO MAIN PRETORIA ROAD VIA CROWTHRONE, BACK INTO MAIN PRETORIA ROAD, INTO COOPERATE PARK INDUSTRY, BACK TO PRETORIA ROAD INTO COOPERATES PARK NORTH, TURN RIGHT INTO SAMRAND PARK, TURN LEFT INTO OLIEVENHOUTBOSCH VIA KOSMOSDAL INDUSTRY (PICK UP & OFF-LOAD), INTO SAMRAND INDUSTRIAL AREA, BACK WITH THE SAME ROUTE TO JOHANNESBURG IN REVERSE.
- 7.1.1.6. JOHANNESBURG PARK CENTRAL TAXI RANK/JACK MINCER (Origin), NORWOOD BUS AND TAXI TERMINAL AT

ATHOL AND HAMLIN STREET (Destination) - GPCOJATA0321(1001KS1001L300051464)FROM JOHANNESBURG PARK CENTRAL TAXI RANK/ JACK MINCER TAXI RANK, LEFT INTO TWIST STREET, INTO CLAREDON PLACE, LOUIS BOTHA, TURN LEFT INTO OSBORN DRIVE, TURN RIGHT INTO GRANT AVENUE, PROCEED INTO 6TH AVENUE, TURN RIGHT INTO NORWOOD SHOPPING CENTRE, BACK INTO 6TH AVENUE, TURN RIGHT INTO HAMLIN EXTENSION, TURN INTO BUS AND TAXI TERMINAL AT ATHOL ROAD, BACK INTO HAMLIN STREET, TURN RIGHT INTO SCOTTS STREET (OFF-LOAD & PICK UP PASSENGERS), BACK INTO HAMLIN STREET, INTO BUS & TAXI TERMINAL AND RETURN VIA THE SAME ROUTE IN REVERSE.

7.1.1.7. JOHANNESBURG PARK CENTRAL TAXI RANK/JACK MINCER (Origin), FOURWAYS SHOPPING CENTRE MAIN TAXI RANK (Destination) - GPCOJATA0338(1001KS1001LE00051466)FROM JOHANNESBURG PARK CENTRAL TAXI RANK/ JACK MINCER, TURN LEFT INTO TWIST STREET, TURN RIGHT INTO CLAREDON PLACE, PROCEED TO LOUIS BOTHA AVENUE, TURN LEFT INTO HOUGHTON DRIVE, PROCEED TO JOE SLOVO DRIVE, INTO N1 NORTH, PROCEED TO BEN SCHOEMAN INTO ROODEPOORT HIGHWAY, TURN LEFT R511 WILLIAM NICOL DRIVE, TURN SLOWNS SHOPPING CENTER, BACK INTO WILLIAM NICOL, LEFT INTO KING FISCHER STREET, INTO DOUGLASDALE SHOPPING CENTRE, BACK INTO WILLIAM NICOL, TURN RIGHT INTO MONTE CASINO BULARVARD, INTO TAXI RANK AT MONTE CASINO (OFF-LOADING & PICK UP PASSENGERS), TURN LEFT INTO WITTENKOPEN ROAD, RIGHT INTO PINELOPE STREET, INTO FOURWAYS CROSSING SHOPPING CENTRE, LEFT INTO WILLIAM NICOL, INTO GRAIGAVON STREET, INTO FOURWAY SHOPPING CENTRE, OFF-LOADING PASSENGERS), PROCEED TO ROOS STREET, TURN RIGHT INTO URANIUM STREET, RIGHT INTO LONEHILL BULAVARD INTO LONHILLE SHOPPING CENTRE, INTO TAXI LOADING BAY,

RETURN JOURNEY:

TURN RIGHT INTO LONEHILLE BOULEVARD, TURN LEFT INTO MAIN ROAD LEFT INTO ZINNIA ROAD INTO CASTLE KAYALAMI. BACK INTO MAIN ROAD. TURN RIGHT INTO WITKOPPEN ROAD, RIGHT INTO WILLIAM NICOL, AND LEFT INTO GRAIGAVON INTO FOURWAYS TAXI RANK. BACK TO JOHANNESBURG USING THE SAME ROUTE.

- 7.1.1.8. JOHANNESBURG PARK CENTRAL TAXI RANK/JACK MINCER (Origin), SANDTON MAIN TAXI RANK @ 5TH STREET (Destination) - GPCOJATA0328(1001KS1001KU00051467)FROM JOHANNESBURG PARK CENTRAL TAXI RANK/ JACK MINCER, TURN LEFT INTO TWIST, TURN RIGHT INTO CLARENDEN PLACE, PROCEED TO LOUIS BOTHA AVENUE, LEFT INTO HOUGHTON DRIVE INTO JOE SLOVO DRIVE, TURN RIGHT INTO NEWTON ROAD, TURN LEFT WEST STREET, PROCEED STRAIGHT INTO CENTRAL STREET. TURN RIGHT INTO PRETORIA STREET VIA OAKLANDS, LEFT INTO KRUGER STREET, TURN LEFT INTO ATHOL OAKLANDS ROADS VIA BERNAM, TURN LEFT INTO CENTRAL AVENUE, TURN RIGHT INTO RIVONIA ROAD. LEFT INTO SANDTON TAXI RANK, BACK INTO RIVONIA ROAD, TURN LEFT INTO GRAYSTON DRIVE, TURN RIGHT INTO 11TH STREET IN BENMORE. VIA PARKMORE BUS AND TAXI TERMINAL, PROCEED TO PARKMORE GARDERNS, TURN RIGHT INTO OLYMPIA AVENUE, PROCEED INTO COLERAINE DRIVE TURN LEFT INTO BALLYCLARE DRIVE, RIGHT INTO RIVER CLUB SHOPPING CETRE, LFET INTO COLERAINE DRIVE, TURN LEFT INTO SUMMIT DRIVE INTO RIVERSIDE SHOPING CENTRE, BACK INTO BRYNSTON DRIVE, BACK INTO SUMMIT DRIVE VIA MORNING SHOPPING CENTRE, PROCEED TO MORNING SIDE MANOR, BACK INTO RIVONIA ROAD, RIGHT INTO RIVONIA BOULERVARD, LEFT INTO 12TH STREET, PETER VALE BACK INTO RIVONIA ROAD, LEFT INTO WITKOPEN, R564, LEFT INTO CAMBRIDGE BUSINESS PARK, INTO CAMBRIDGE ROAD INTO PETER VALE, TURN RIGHT INTO PAULSHOF PROCEED TO UMHLANGA AVENUE, LEFT INTO WITKOPEN ROAD(R564), LEFT INTO RIVONIA ROAD, PROCEED TO LEEUKOP GOLF COURSE.RETURN TO LEEUKOP ROAD INTO THE SHOPPING CENTER, INTO RIVONIA ROAD, LEFT INTO WITKOPEN, LEFT INTO NANYUKI ROAD INT SUNNINGHILL BUSINNES PARK, BACK INTO NANYUKI ROAD INTO BOLLING AVENUE, INTO GALOR MANOR, RIGHT INTO GALOR MANOR SHOPPING CENTER, BACK INTO BOLLING ROAD, STRAIGHT INTO KRAMER VILLE CBD AREA, PROCEED TO CATHRINE STREET, INTO 5TH STREET TAXI RANK IN SANDTON.
- 7.1.1.9. MIDRAND MAIN TAXI RANK @ HALFWAY HOUSE (Origin), BELLE OMBRE BUS AND TAXI TERMINUS (Destination) -GPCOJATA0307(1001KN1001KK10051469)FROM MIDRAND MAIN TAXI RANK, TURN RIGHT INTO MAIN STREET, TURN RIGHT INTO PRETORIA MAIN ROAD, TURN RIGHT INTO BRAKFONTEIN ROAD, PROCEED TO HIGHVELD CBD AREA, BACK INTO OLD JOHANNESBURG ROAD, TURN RIGHT INTO ROOIHUISKRAAL INTO THE SHOPPING COMPLEX, BACK INTO OLD JOHANNESBURG ROAD, VIA VALHALLA, PROCEED TO VOORTREKKER HOOGTE, INTO POTGIETER STREET, INTO BELLE OMBRE TAXI AND BUS TERMINALS. RETURN JOURNEY INTO SCHUBART STREET INTO THE SAME ROUTE DESCRIBED ABOVE.
- 7.1.1.1 ALEXANDRA MAIN TAXI RANK @ 15TH AVENUE (Origin), MIDRAND MAIN TAXI RANK @ HALFWAY HOUSE (Destination) GPCOJATA0337(1001KI1001KN00051475)FROM ALEXANDRA MAIN TAXI RANK @ 15TH AVENUE,

RIGHT INTO ROOSEVELDT STREET, RIGHT INTO WATT STREET, INTO PAN AFRICA TAXI RANK, LEFT INTO 3RD STREET, RIGHT INTO WATT STREET, RIGHT INTO PRETORIA MAIN ROAD, VIA KELVIN, LEFT INTO ALLANDALE ROAD, RIGHT INTO PRETORIA MAIN TAXI RANK (OFF-LOAD), BACK TO MAIN STREET, RIGHT INTO OLD PRETORIA ROAD, RIGHT INTO GRAND CENTRAL (OFF-LOAD PASSENGERS), BACK TO PRETORIA MAIN ROAD, LEFT INTO COOPERATE PARK, BACK TO MAIN PRETORIA ROAD, INTO COOPERATE PARK NORTH, RETURN TO MAIN PRETORIA ROAD, RIGHT INTO LEVER ROAD IN NOORDWYK, LEFT INTO VODA WORLD, LEFT INTO LE ROUX AVENUE, PROCEED TO CRESWALD STREET, PROCEED TO MIDWAY SHOPPING CENTRE, PROCEED VORNA VALLEY, BACK TO LEVER ROAD, INTO LE ROUX TO HALFWAY HOUSE MAIN TAXI RANK IN MIDRAND.

RETURN JOURNEY: AS DESCRIBED ABOVE IN REVERSE.

7.1.1.1 ALEXANDRA MAIN TAXI RANK @ 15TH AVENUE (Origin), ALEXANDRA LOCAL OPERATIONS (Destination) -GPCOJATA0327(1001KI1001L900051483)FROM ALEXANDRA MAIN TAXI RANK AT 15TH AVENUE ALEXANDRA VIA THE FOLLOWING ROUTES TO PAN AFRICA: SELBOURNE STREET, INTO JOE NHLANHLA STREET, VASCO DA GAM, MALBORO, ROOSEVELT, EASTBANK, TSUTSUMANI VILLAGE AND LONDON ROAD, AND BACK INTO THE RANK AT 15TH AVENUE RANK, IN REVERSE.

1) AOGPGP0110709 2) GM GASA 6401165785084	3) 45- 16th AVENUE, ALEXANDRA, JOHANNESBURG,
7	2090 ALEXANDRA TAXI ASSOCIATION
4) not available New OL6)	5) 1 x 14 (Seating) Gazette Number: GPGWR294(NEW APPL) (30 Jun 2017)

- 7.1.) Proposed List of Routes
- 7.1.1.) Minibus taxi-type service
- 7.1.1.1. JOHANNESBURG PARK CENTRAL TAXI RANK/JACK MINCER (Origin), CENTURION TAXI RANK (Destination) -GPCOJATA0310(1001KS1001KT10051459)FROM JOHANNESBURG PARK CENTRAL TAXI RANK, LEFT INTO TWIST STREET, TURN RIGHT CLARENDON PLACE, PROCEED INTO LOUIS BOTHA AVENUE, LEFT INTO HOUGHTON DRIVE, PROCEED TO JOE SLOVO DRIVE PROCEED INTO N1 NORTH, RIGHT INTO OLIFANTSFONTEIN OFF RAMP, LEFT INTO OLD PRETORIA ROAD, RIGHT BRAKFONTEIN ROAD, PROCEED INTO HIGHVELD CBD AREA, BACK INTO OLD PRETORIA ROAD, BACK INTO OLD JOHANNESSBURG ROAD, RIGHT INTO ROOIHUIS KRAAL AVE INTO THE SHOPPING COMPLEX, BACK INTO OLD JOHANNESBURG ROAD R101, RIGHT INTO SAREL BAAND STREET, M25,PROCEED VICKI DRIVE (CICULAR), SAREL STREET (M25),RIGHT INTO OLD JOHANESSBURG ROAD, (R101), RIGHT INTO LENCHEN AVENUE, NORTH, SUID STREET, TO CENTURION EXISTING TAXI RANK AND RETURN VIA THE SAME ROUTE.
- 7.1.1.2. JOHANNESBURG PARK CENTRAL TAXI RANK/JACK MINCER (Origin), RANDBURG MAIN TAXI RANK @ HOMESTEAD ROAD (Destination) - GPCOJATA0325(1001KS1001L700051457)FROM JOHANNESBURG PARK CENTRAL TAXI RANK, LEFT INTO TWIST STREET PROCEED INTO EMPIRE ROAD, RIGHT INTO JAN SMUTS AVENUE, LEFT INTO RANDBURG TAXI RANK (OFF-LOAD), BACK INTO JAN SMUTS, RIGHT INTO HENDRICK VERWOERD DRIVE, LEFT INTO HOMESTEAD TAXI RANK (OFF-LOAD), BACK INTO HENDRICK VERWOERD INTO MAIN ROAD, TURN LEFT INTO WILLIAM NICOL, INTO SLOWNS SHOPPING CENTRE, BACK INTO WILLIAM NICOL, RIGHT INTO PETER PLACE, INTO HOMESTEAD TAXI RANK. RETURN WITH THE SAME ROUTE AS ABOVE
- 7.1.1.3. JOHANNESBURG PARK CENTRAL TAXI RANK/JACK MINCER (Origin), BRYANSTON TEMPORARY ALLOCATED TAXI RANK (Destination) - GPCOJATA0317(1001KS1001L000051461)FROM JOHANNESBURG PARK CENTRAL TAXI RANK, TURN LEFT INTO TWIST STREET, INTO EMPIRE ROAD, RIGHT INTO JAN SMUTS AVENUE, RIGHT INTO WILLIAM NICOL HIGHWAY, INTO BRYANSTON SHOPPING CENTRE TEMPORARY ALLOCATED TAXI RANK AT CORNER HOBART ROAD AND WILLIAM NICOL HIGHWAY.

RETURN: INTO WILLIAM NICOL, VIA SILOWNS BACK INT WILLIAM NICOL, INTO JAN SMUTS, LEFT INTO EMPIRE, RIGHT INTO CLAIM STREET, AND RIGHT INTO PLEIN STREET INTO PARK CENTRAL.

7.1.1.4. JOHANNESBURG PARK CENTRAL TAXI RANK/JACK MINCER (Origin), MIDRAND MAIN TAXI RANK @ HALFWAY HOUSE (Destination) - GPCOJATA0339(1001KS1001KN00051463)FROM JOHANNESBURG PARK CENTRAL TAXI RANK/ JACK MINCER IN NOORD STREET INTO TWIST STREET, INTO CLARENDON PLACE, INTO LOUIS BOTHA AVENUE, INTO HOUGHTON DRIVE, INTO N1 NORTH. RIGHT MALBORO DRIVE, LEFT INTO MAIN PRETORIA ROAD VIA KELVIN, RIGHT INTO GIBSON DRIVE, INTO BUCCLEUCH SHOPPING CENTRE, BACK INTO MAIN PRETORIA ROAD, RIGHT INTO WOODMEAD DRIVE, RIGHT INTO WOODMEAD SHOPPING CENTRE (OFF-LOAD & PICK-UP PASSENGERS), BACK INTO WOODMEAD DRIVE, TURN RIGHT INTO R564, WOODMEAD NORTH, TURN LEFT INTO MAIN PRETORIA ROAD, TURN LEFT INTO ALLANDALE DRIVE, TURN RIGHT INTO BEKKER STREET,

INTO WATERFALL PARK (OFF-LOAD & PICK-UP PASSENGERS), PROCEED INTO VORNA VALLEY SHOPPING CENTRE, BACK INTO LEVER ROAD, PROCEED TO HALFWAY SHOPPING CENTRE, BACK TO LEVER ROAD, INTO MIDWAY SHOPPING CENTRE, PROCEED TO SUPER SPAR SHOPPING CENTRE, PROCEED TO CARLSWALD SURBURB, BACK INTO LEVER ROAD, PROCEED TO MIDWAY SHOPPING CENTRE, PROCEED INTO VODA WORLD, THEN PROCEED TO NOORDWYK SHOPPING CENTRE, BACK INTO LEVER ROAD, INTO LE ROUX AVE, VIA CENETARY CENTRE, INTO GRAND CENTRAL (OFF-LOAD & PICK UP PASSENGERS), BACK INTO RICHARDS AVENUE, VIA GALLAGER ESTATE, TURN INTO MAIN PRETORIA ROAD, INTO HALFWAY HOUSE TAXI RANK, TURN RIGHT INTO MAIN PRETORIA ROAD VIA CROWTHRONE, BACK INTO MAIN PRETORIA ROAD, INTO COOPERATE PARK INDUSTRY, BACK TO PRETORIA ROAD INTO COOPERATES PARK NORTH, TURN RIGHT INTO SAMRAND PARK, TURN LEFT INTO OLIEVENHOUTBOSCH VIA KOSMOSDAL INDUSTRY (PICK UP & OFF-LOAD), INTO SAMRAND INDUSTRIAL AREA, BACK WITH THE SAME ROUTE TO JOHANNESBURG IN REVERSE.

- 7.1.1.5. MIDRAND MAIN TAXI RANK @ HALFWAY HOUSE (Origin), CENTURION TAXI RANK (Destination) -GPCOJATA0305(1001KN1001KT10051455)FROM HALFWAY TAXI RANK, RIGHT INTO OLD PRETORIA MAIN ROAD , RIGHT INTO BRAKFONTEIN ROAD, BACK INTO OLD JOHANNESBURG ROAD (R101), RIGHT INTO ROOIHUISKRAAL AVENUE INTO SHOPPING CENTRE , BACK INTO OLD JOHANNESBURG ROAD, RIGHT INTO SAREL BAARD STREET (M25), DROP OFF AND PICK UP AT VICKI DRIVE (CICULAR), BACK INTO SAREL STREET (M25), RIGHT INTO OLD JOHANNESBURG ROAD (R101), RIGHT INTO LENCHEN-AVENUE, PROCCED INTO LENCHEN-AVENUE NORTH, PROCEED INTO SUID STREET, LEFT INTO THE BUS AND TAXI TERMINAL IN CENTURION AND RETURN VIA THE SAME ROUTE IN REVERSE.
- 7.1.1.6. ALEXANDRA MAIN TAXI RANK @ 15TH AVENUE (Origin), MIDRAND MAIN TAXI RANK @ HALFWAY HOUSE (Destination) - GPCOJATA0337(1001KI1001KN00051475)FROM ALEXANDRA MAIN TAXI RANK @ 15TH AVENUE, RIGHT INTO ROOSEVELDT STREET, RIGHT INTO WATT STREET, INTO PAN AFRICA TAXI RANK, LEFT INTO 3RD STREET, RIGHT INTO WATT STREET, RIGHT INTO PRETORIA MAIN ROAD, VIA KELVIN, LEFT INTO ALLANDALE ROAD, RIGHT INTO PRETORIA MAIN ROAD, RIGHT INTO MAIN STREET AT MIDRAND MAIN TAXI RANK (OFF-LOAD), BACK TO MAIN STREET, RIGHT INTO OLD PRETORIA ROAD, RIGHT INTO GRAND CENTRAL (OFF-LOAD), BACK TO MAIN STREET, RIGHT INTO OLD PRETORIA ROAD, RIGHT INTO GRAND CENTRAL (OFF-LOAD, DASSENGERS), BACK TO PRETORIA MAIN ROAD, LEFT INTO COOPERATE PARK, BACK TO MAIN PRETORIA ROAD, INTO COOPERATE PARK NORTH, RETURN TO MAIN PRETORIA ROAD, RIGHT INTO OLIFANTS ROAD, LEFT INTO LEVER ROAD IN NOORDWYK, LEFT INTO VODA WORLD, LEFT INTO LE ROUX AVENUE, PROCEED TO CRESWALD STREET, PROCEED TO MIDWAY SHOPPING CENTRE, PROCEED VORNA VALLEY, BACK TO LEVER ROAD, INTO LE ROUX TO HALFWAY HOUSE MAIN TAXI RANK IN MIDRAND.

RETURN JOURNEY: AS DESCRIBED ABOVE IN REVERSE.

7.1.1.7. JOHANNESBURG PARK CENTRAL TAXI RANK/JACK MINCER (Origin), FOURWAYS SHOPPING CENTRE MAIN TAXI RANK (Destination) - GPCOJATA0338(1001KS1001LE00051466)FROM JOHANNESBURG PARK CENTRAL TAXI RANK/ JACK MINCER, TURN LEFT INTO TWIST STREET, TURN RIGHT INTO CLAREDON PLACE, PROCEED TO LOUIS BOTHA AVENUE, TURN LEFT INTO HOUGHTON DRIVE, PROCEED TO JOE SLOVO DRIVE, INTO N1 NORTH , PROCEED TO BEN SCHOEMAN INTO ROODEPOORT HIGHWAY, TURN LEFT R511 WILLIAM NICOL DRIVE, TURN SLOWNS SHOPPING CENTER, BACK INTO WILLIAM NICOL, LEFT INTO KING FISCHER STREET, INTO DOUGLASDALE SHOPPING CENTRE, BACK INTO WILLIAM NICOL, TURN RIGHT INTO MONTE CASINO BULARVARD, INTO TAXI RANK AT MONTE CASINO (OFF-LOADING & PICK UP PASSENGERS), TURN LEFT INTO WITTENKOPEN ROAD, RIGHT INTO PINELOPE STREET, INTO FOURWAYS CROSSING SHOPPING CENTRE, LEFT INTO WILLIAM NICOL, INTO GRAIGAVON STREET, INTO FOURWAY SHOPPING CENTRE (OFF-LOADING PASSENGERS), PROCEED TO ROOS STREET, TURN RIGHT INTO URANIUM STREET, RIGHT INTO LONEHILL BULAVARD INTO LONHILLE SHOPPING CENTRE, INTO TAXI LOADING BAY,

RETURN JOURNEY:

TURN RIGHT INTO LONEHILLE BOULEVARD, TURN LEFT INTO MAIN ROAD LEFT INTO ZINNIA ROAD INTO CASTLE KAYALAMI. BACK INTO MAIN ROAD. TURN RIGHT INTO WITKOPPEN ROAD, RIGHT INTO WILLIAM NICOL, AND LEFT INTO GRAIGAVON INTO FOURWAYS TAXI RANK. BACK TO JOHANNESBURG USING THE SAME ROUTE.

7.1.1.8. JOHANNESBURG PARK CENTRAL TAXI RANK/JACK MINCER (Origin), NORWOOD BUS AND TAXI TERMINAL AT ATHOL AND HAMLIN STREET (Destination) - GPCOJATA0321(1001KS1001L300051464)FROM JOHANNESBURG PARK CENTRAL TAXI RANK/ JACK MINCER TAXI RANK, LEFT INTO TWIST STREET, INTO CLAREDON PLACE, LOUIS BOTHA, TURN LEFT INTO OSBORN DRIVE, TURN RIGHT INTO GRANT AVENUE, PROCEED INTO 6TH AVENUE, TURN RIGHT INTO NORWOOD SHOPPING CENTRE, BACK INTO 6TH AVENUE, TURN RIGHT INTO HAMLIN EXTENSION, TURN INTO BUS AND TAXI TERMINAL AT ATHOL ROAD, BACK INTO HAMLIN STREET, TURN RIGHT INTO SCOTTS STREET (OFF-LOAD & PICK UP PASSENGERS), BACK INTO HAMLIN STREET, INTO BUS & TAXI TERMINAL AND RETURN VIA THE SAME ROUTE IN REVERSE.

- 7.1.1.9. MIDRAND MAIN TAXI RANK @ HALFWAY HOUSE (Origin), RIET-GAT TAXI RANK (MABOPANE) (Destination) -GPCOJATA0333(1001KN1001KJ10051470)FROM MIDRAND TAXI RANK, LOAD, TURN RIGHT INTO SOUTH STREET, tURN RIGHT INTO OLD PRETORIA MAIN ROAD, PROCEED STRAIGHT INTO VALLALA VOORTREKKER HOOGTER, PROCEED STRAIGHT INTO POTGIETER STREET, TURN LEFT BLOED STREET, TURN RIGHT INTO DF MALAN DRIVE WEST, TURN LEFT INTO R80 (MABOPANE HIGHWAY), PROCEED AND TURN LEFT INTO MABOPANE STATION REITGAT TAXI RANK, DROP OFF AND LOAD
- 7.1.1.1 MIDRAND MAIN TAXI RANK @ HALFWAY HOUSE (Origin), BELLE OMBRE BUS AND TAXI TERMINUS (Destination) -GPCOJATA0307(1001KN1001KK10051469)FROM MIDRAND MAIN TAXI RANK, TURN RIGHT INTO MAIN STREET, TURN RIGHT INTO PRETORIA MAIN ROAD, TURN RIGHT INTO BRAKFONTEIN ROAD, PROCEED TO HIGHVELD CBD AREA, BACK INTO OLD JOHANNESBURG ROAD, TURN RIGHT INTO ROOIHUISKRAAL INTO THE SHOPPING COMPLEX, BACK INTO OLD JOHANNESBURG ROAD, VIA VALHALLA, PROCEED TO VOORTREKKER HOOGTE, INTO POTGIETER STREET, INTO BELLE OMBRE TAXI AND BUS TERMINALS. RETURN JOURNEY INTO SCHUBART STREET INTO THE SAME ROUTE DESCRIBED ABOVE.

1) AOGPGP0110718 2) TS NKOSI 6812190398083 2	3) 25 KITCHENER AVENUE, BEZUIDENHOUTS VALLEY, GAUTENG, 2091 ALEXANDRA TAXI ASSOCIATION
4) not available New OL6)	5) 1 x 14 (Seating) Gazette Number: GPGWR294(NEW APPL) (30 Jun 2017)

7.1.) Proposed List of Routes

- 7.1.1.) Minibus taxi-type service
- 7.1.1.1. JOHANNESBURG PARK CENTRAL TAXI RANK/JACK MINCER (Origin), WATERFRONT/AVENTURA GOLF MAIN TAXI RANK (Destination) - GPCOJATA0318(1001KS1001L100051460)FROM JOHANNESBURG PARK CENTRAL TAXI RANK, LEFT INTO TWIST, PROCEED TO CLAREDON PLACE, PROCEED TO EMPIRE ROAD, RIGHT INTO JAN SMUTS, LEFT INTO REPUBLIC ROAD, LEFT INTO WATER FRONT SHOPPING CENTRE (AVENTURA GOLF MAIN TAXI RANK).

RETURN: THE SAME ROUTE IN REVERSE UP TO EMPIRE ROAD, RIGHT INTO CLAREDON PLACE, RIGHT INTO CLAIM STREET, RIGHT INTO PLEIN STREETINTO JACK MINCER TAXI RANK

7.1.1.2. JOHANNESBURG PARK CENTRAL TAXI RANK/JACK MINCER (Origin), BRYANSTON TEMPORARY ALLOCATED TAXI RANK (Destination) - GPCOJATA0317(1001KS1001L000051461)FROM JOHANNESBURG PARK CENTRAL TAXI RANK, TURN LEFT INTO TWIST STREET, INTO EMPIRE ROAD, RIGHT INTO JAN SMUTS AVENUE, RIGHT INTO WILLIAM NICOL HIGHWAY, INTO BRYANSTON SHOPPING CENTRE TEMPORARY ALLOCATED TAXI RANK AT CORNER HOBART ROAD AND WILLIAM NICOL HIGHWAY.

RETURN: INTO WILLIAM NICOL, VIA SILOWNS BACK INT WILLIAM NICOL, INTO JAN SMUTS, LEFT INTO EMPIRE, RIGHT INTO CLAIM STREET, AND RIGHT INTO PLEIN STREET INTO PARK CENTRAL.

7.1.1.3. ALEXANDRA MAIN TAXI RANK @ 15TH AVENUE (Origin), SANDTON MAIN TAXI RANK @ 5TH STREET (Destination) - GPCOJATA0331(1001KI1001KU00051436)FROM ALEXANDRA MAIN TAXI RANK @ 15TH AVENUE, TURN RIGHT INTO ROOSEVELDT, RIGHT INTO WATT STREET, INTO PAN AFRICA TAXI RANK, LEFT INTO 3RD STREET, TURN RIGHT INTO WATT STREET, LEFT INTO MAIN PRETORIA ROAD, TURN RIGHT ARKWRITE ROAD, PROCEED TO GRAYSTON DRIVE, TURN LEFT INTO KATHERINE STREET, TURN RIGHT INTO 5TH STREET TAXI RANK, LEFT INTO RIVONIA ROAD, TURN LEFT INTO WEST STREET, LEFT INTO GRAYSTON DRIVE, TURN RIGHT INTO 11TH AVENUE IN BENMORE, PROCEED INTO PARKMORE BUS TAXI TERMINALS, PROCEED TO PARKMORE GARDEN, TURN RIGHT INTO OLYMPIA AVENUE, PROCEED INTO CALORAIN DRIVE, TURN LEFT INTO BALLYCLARE DRIVE, RIGHT INTO RIVER CLUB SHOPPING CEBTRE, BACK INTO COLORANE DRIVE, LEFT INTO SUMMIT DRIVE, INTO BRYANSTON, TURN RIGHT INTO RIVERSIDE SHOPPING CENTRE, BACK INTO BRYNSTON DRIVE, INTO BRYNSTON SHOPPING CENTRE, BACK INTO BRYSTON DRIVE, INTO SUMMIT DIVE INTO MORNING SIDE SHOPPING CENTRE, LEFT INTO RIVONIA ROAD VI AMORNING SIDE MANOR, INO RIVONIA BOULEVARD, BACK TO RIVONIA ROAD, LEFT INTO 12TH AVENUE, INTO PETERVALE SHOPPING CETRE, BACK INTO RIVONIA ROAD, LEFT INTO WITKOPEN ROAD, TURN RIGHT INTO PAULSHOF, BACK INTO WITKOPEN ROAD, TURN LEFT IN WILLIAM NICOL INOT MONTECASINO BOULEVARD, BACK IN WILLIAM NICOL DRIVE, VIA SLOWNS SHOPPING CENTER, BACK INTO WILLIAM NICOL, LEFT INTO KING FISHER STREET, PROCEED INTO DOUGLAS SHOPPING CENTRE, BACK INTO WILLIAM NICOL, LEFT INTO FOURWAY SHOPPING CENTRE, BACK

INTO WILLIAM NICOL VIA FOURWAYS GARDEN VIA LONEHILL SHOPPING CENTRE, BACK INTO MAIN ROAD, LEFT INTO WITKOPEN, LEFT INTO SUNNINGHILL BUSINESS PARK, TURN BACK WITH NANYUKA STREET INTO BOWLING STREET INTO GALOR MANOR, INTO GALOR MANOR SHOPPING CENTRE, LEFT INTO KELVIN DRIVE, INTO WOODMEAD SHOPPING CENTRE, LEFT INTO MAIN PRETORIA ROAD, INTO GIBSON DRIVE, INTO BARKLEY SHOPPING CENTRE, INTO KELVIN SHOPPING CENTRE, BACK INTO MAIN PRETORIA, INTO WOODLANDS DRIVE, LEFT INTO BOWLING STREET, INTO KRAMERVILLE CBD AREA, INTO CATHRINE STREET, RIGHT INTO 5TH STREET TAXI RANK

RETURN WITH THE SAME ROUTE AS ABOVE IN REVERSE

- 7.1.1.4. JOHANNESBURG PARK CENTRAL TAXI RANK/JACK MINCER (Origin), RANDBURG MAIN TAXI RANK @ HOMESTEAD ROAD (Destination) - GPCOJATA0325(1001KS1001L700051457)FROM JOHANNESBURG PARK CENTRAL TAXI RANK, LEFT INTO TWIST STREET PROCEED INTO EMPIRE ROAD, RIGHT INTO JAN SMUTS AVENUE, LEFT INTO RANDBURG TAXI RANK (OFF-LOAD), BACK INTO JAN SMUTS, RIGHT INTO HENDRICK VERWOERD DRIVE, LEFT INTO HOMESTEAD TAXI RANK (OFF-LOAD), BACK INTO HENDRICK VERWOERD INTO MAIN ROAD, TURN LEFT INTO WILLIAM NICOL, INTO SLOWNS SHOPPING CENTRE, BACK INTO WILLIAM NICOL, RIGHT INTO PETER PLACE, INTO HOMESTEAD TAXI RANK. RETURN WITH THE SAME ROUTE AS ABOVE
- 7.1.1.5. JOHANNESBURG PARK CENTRAL TAXI RANK/JACK MINCER (Origin), SANDTON MAIN TAXI RANK @ 5TH STREET (Destination) - GPCOJATA0329(1001KS1001KU00051458)FROM JOHANNESBURG PARK CENTRAL TAXI RANK, LEFT INTO TWIST STREET, RIGHT CLARENDON PLACE, PROCEED TO LOUIS BOTHA, LEFT HOUGHTON DRIVE, PROCEED TO JOE SLOVO DRIVE TURN INTO RIGHT 2ND STREET, LEFT INTO WEST STREET, PROCEED INTO CENTRAL STREET, RIGHT INTO KRUGER STREET, LEFT INTO ATHOL OAKLANDS, VIA BERNAM, LEFT INTO CORLETT DRIVE, RIGHT INTO RUDD, VIA ILLOVO, INTO RIVONIA ROAD, LEFT INTO WITKOPPEN, INTO CAMBRIDGE ROAD IN PETERVALE. BACK TO SANDTON MAIN TAXI RANK AT 5TH STREET AND BACK IN THE SAME ROUTE IN REVERSE.
- 7.1.1.6. JOHANNESBURG PARK CENTRAL TAXI RANK/JACK MINCER (Origin), FOURWAYS SHOPPING CENTRE MAIN TAXI RANK (Destination) - GPCOJATA0338(1001KS1001LE00051466)FROM JOHANNESBURG PARK CENTRAL TAXI RANK/ JACK MINCER, TURN LEFT INTO TWIST STREET, TURN RIGHT INTO CLAREDON PLACE, PROCEED TO LOUIS BOTHA AVENUE, TURN LEFT INTO HOUGHTON DRIVE, PROCEED TO JOE SLOVO DRIVE, INTO N1 NORTH, PROCEED TO BEN SCHOEMAN INTO ROODEPOORT HIGHWAY, TURN LEFT R511 WILLIAM NICOL DRIVE, TURN SLOWNS SHOPPING CENTER, BACK INTO WILLIAM NICOL, LEFT INTO KING FISCHER STREET, INTO DOUGLASDALE SHOPPING CENTRE, BACK INTO WILLIAM NICOL, TURN RIGHT INTO MONTE CASINO BULARVARD, INTO TAXI RANK AT MONTE CASINO (OFF-LOADING & PICK UP PASSENGERS), TURN LEFT INTO WITTENKOPEN ROAD, RIGHT INTO PINELOPE STREET, INTO FOURWAYS CROSSING SHOPPING CENTRE, LEFT INTO WILLIAM NICOL, INTO GRAIGAVON STREET, INTO FOURWAY SHOPPING CENTRE (OFF-LOADING PASSENGERS), PROCEED TO ROOS STREET, TURN RIGHT INTO URANIUM STREET, RIGHT INTO LONEHILL BULAVARD INTO LONHILLE SHOPPING CENTRE, INTO TAXI LOADING BAY,

RETURN JOURNEY:

TURN RIGHT INTO LONEHILLE BOULEVARD, TURN LEFT INTO MAIN ROAD LEFT INTO ZINNIA ROAD INTO CASTLE KAYALAMI. BACK INTO MAIN ROAD. TURN RIGHT INTO WITKOPPEN ROAD, RIGHT INTO WILLIAM NICOL, AND LEFT INTO GRAIGAVON INTO FOURWAYS TAXI RANK. BACK TO JOHANNESBURG USING THE SAME ROUTE.

7.1.1.7. JOHANNESBURG PARK CENTRAL TAXI RANK/JACK MINCER (Origin), SANDTON MAIN TAXI RANK @ 5TH STREET (Destination) - GPCOJATA0328(1001KS1001KU00051467)FROM JOHANNESBURG PARK CENTRAL TAXI RANK/ JACK MINCER, TURN LEFT INTO TWIST, TURN RIGHT INTO CLARENDEN PLACE, PROCEED TO LOUIS BOTHA AVENUE, LEFT INTO HOUGHTON DRIVE INTO JOE SLOVO DRIVE, TURN RIGHT INTO NEWTON ROAD, TURN LEFT WEST STREET, PROCEED STRAIGHT INTO CENTRAL STREET. TURN RIGHT INTO PRETORIA STREET VIA OAKLANDS, LEFT INTO KRUGER STREET, TURN LEFT INTO ATHOL OAKLANDS ROADS VIA BERNAM, TURN LEFT INTO CENTRAL AVENUE, TURN RIGHT INTO RIVONIA ROAD. LEFT INTO SANDTON TAXI RANK, BACK INTO RIVONIA ROAD, TURN LEFT INTO GRAYSTON DRIVE, TURN RIGHT INTO 11TH STREET IN BENMORE. VIA PARKMORE BUS AND TAXI TERMINAL , PROCEED TO PARKMORE GARDERNS, TURN RIGHT INTO OLYMPIA AVENUE, PROCEED INTO COLERAINE DRIVE TURN LEFT INTO BALLYCLARE DRIVE, RIGHT INTO RIVER CLUB SHOPPING CETRE, LFET INTO COLERAINE DRIVE, BACK INTO SUMMIT DRIVE VIA MORNING SHOPPING CENTRE, PROCEED TO MORNING SIDE MANOR, BACK INTO SUMMIT DRIVE VIA MORNING SHOPPING CENTRE, PROCEED TO MORNING SIDE MANOR, BACK INTO RIVONIA ROAD, LEFT INTO RIVONIA BOULERVARD,LEFT INTO 12TH STREET, PETER VALE BACK INTO RIVONIA ROAD, LEFT INTO WITKOPEN,R564,

LEFT INTO CAMBRIDGE BUSINESS PARK, INTO CAMBRIDGE ROAD INTO PETER VALE, TURN RIGHT INTO PAULSHOF PROCEED TO UMHLANGA AVENUE, LEFT INTO WITKOPEN ROAD(R564), LEFT INTO RIVONIA ROAD, PROCEED TO LEEUKOP GOLF COURSE.RETURN TO LEEUKOP ROAD INTO THE SHOPPING CENTER, INTO RIVONIA ROAD,LEFT INTO WITKOPEN, LEFT INTO NANYUKI ROAD INT SUNNINGHILL BUSINNES PARK, BACK INTO NANYUKI ROAD INTO BOLLING AVENUE, INTO GALOR MANOR, RIGHT INTO GALOR MANOR SHOPPING CENTER, BACK INTO BOLLING ROAD, STRAIGHT INTO KRAMER VILLE CBD AREA, PROCEED TO CATHRINE STREET, INTO 5TH STREET TAXI RANK IN SANDTON.

7.1.1.8. RANDBURG MALL TAXI RANK @ JAN SMUTS & HENDRICK VERWOERD DRIVE (Origin), JOHANNESBURG PARK CENTRAL TAXI RANK/JACK MINCER (Destination) - GPCOJATA0340(1001L81001KS00051471)FROM RANDBURG MALL TAXI RANK AT JAN SMUTS AND HENDRICK VERWOERD AVENUES, TURN RIGHT INTO JAN SMUTS AVENUE, LEFT INTO WELLS AVENUE, PROCEED INTO MAIN AVENUE, RIGHT INTO 4TH AVENUE, PROCEED INTO 7TH AVENUE, LEFT INTO NEW TOWN AVENUE, VIA KILLARNEY, RIGHT INTO JOE SLOVO DRIVE, PROCEED INTO HOUGHTON DRIVE, RIGHT INTO LOUIS BOTHA AVENUE, TURN LEFT INTO CLAIM STREET, TURN RIGHT INTO PLEIN STREET INTO JACK MINCER/PARK CENTRAL TAXI RANK.

RETURN JOURNEY: LEFT INTO TWIST STREET, RIGHT INTO CLAREDON PLACE, THEN FOLLOW THE ROUTE AS ABOVE.

7.1.1.9. ALEXANDRA MAIN TAXI RANK @ 15TH AVENUE (Origin), RANDBURG MAIN TAXI RANK @ HOMESTEAD AND HENDRICK VERWOERD DRIVE (Destination) - GPCOJATA0330(1001KI1001LA00051474)FROM 15TH AVENUE TAXI RANK, TURN RIGHT INTO ROOSEVELT, TURN RIGHT WATT STREET, INTO PAN AFRICA TAXI RANK, LEFT INTO 3RD STREET, RIGHT INTO WATT, LEFT INTO MAIN PRETORIA ROAD, TURN RIGHT ARKWRIGHT ROAD, PROCEED INTO KATHRINE STREET, PROCEED TO GRAYSTON DRIVE, TURN RIGHT INTO SANDTON DRIVE, TURN RIGHT INTO WILLIAM NICO, TURN LEFT REPUBLIC ROAD, TURN RIGHT JAN SMUTS AVENUE, LEFT INTO RANDBURG MALL TAXI RANK(OFF-LOAD & PICK- UP), LEFT INTO JAN SMUTS AVENUE, RIGHT INTO HENDRICK VERWOERD DRIVE, LEFT INTO HOMESTEAD TAXI RANK

RETURN: TURN LEFT INTO HENDRIK VERWORED DRIVE, RIGHT INTO PETER PLACE, LEFT INTO THE SHOPPING CENTER, RETURN TO HENDRIK VERWOERD DRIVE, LEFT INTO JAN SMUTS, RIGHT INTO RANBURG MALL TAXI RANK, PICK-UP, TRAVEL BACK WITH THE SAME ROUTE AS ABOVE.

 1) AOGPGP0110807 2) M MAHLABA 5104255290087
 3) 64ESSELEN STR, HILLBROW, JOHANNESBURG, 2001 ALEXANDRA TAXI ASSOCIATION

 4) not available
 New OL
 5) 1 x 14 (Seating)

 6)
 Gazette Number:
 GPGWR294(NEW APPL) (30 Jun 2017)

7.1.) Proposed List of Routes

7.1.1.) Minibus taxi-type service

7.1.1.1. ALEXANDRA MAIN TAXI RANK @ 15TH AVENUE (Origin), JOHANNESBURG PARK CENTRAL TAXI RANK/JACK MINCER (Destination) - GPCOJATA0326(1001KI1001KS00051476)FROM ALEXANDRA MAIN TAXI RANK @ 15TH AVENUE, RIGHT INTO ROOSEVELDT, RIGHT INTO WATT STREET INTO PAN AFRICA TAXI RANK, LEFT INTO 3RD STREET, RIGHT INTO WATT STREET, LEFT INTO MAIN PRETORIA ROAD PROCEED INTO LOUIS BOTHA AVENUE VIA BALFOUR SHOPPING CENTRE VIA ORANGE GROVE VIA YEOVILLE PROCEED TO CLAREDON PLACE PROCEED TO KLEIN STREET, LEFT INTO BREE STREET, LEFT INTO TWIST STREET INTO JACK MINCER/PARK CENTRAL TAXI RANK.

RETURN JOURNEY: TURN LEFT INTO TWIST INTO CLAREDON PLACE THEN USE THE SAME ROUTE AS ABOVE.

ALTERNATIVE RETURN JOURNEY:

FROM JACK MINCER, LEFT INTO TWIST, TURN RIGHT INTO CLAREDON PLACE, PROCEED TO LOUIS BOTHA, TURN LEFT INTO HOUGHTON DRIVE, PROCEED TO JOE SLOVO DRIVE, RIGHT INTO N1 SOUTH INTO N1 NORTH, OFF-RAMP INTO GREYSTON DRIVE, TURN RIGHT INTO GREYSTON DRIVE, PROCEED TO RAUTENBACH STREET, LEFT INTO FOX STREET, RIGHT INTO THORA CRESENT, LEFT MAIN PRETORIA ROAD, RIGHT INTO 4TH STREET IN MALBORO, RIGHT INTO 1ST AVENUE, LEFT INTO VASCO DA GAMA, RIGHT INTO 16TH AVENUE, RIGHT INTO SELBOURNE STREET INTO 15 TH AVENUE MAIN TAXI RANK.

7.1.1.2. ALEXANDRA MAIN TAXI RANK @ 15TH AVENUE (Origin), NATALSPRUIT HOSPITAL TAXI RANK IN KATLEHONG (Destination) - GPCOJATA0323(1001KI1001L510051478)FROM ALEXANDRA MAIN TAXI RANK @ 15TH AVENUE, TURN RIGHT INTO ROOSEVELT, TURN RIGHT INTO WATT STREET, TURN LEFT INTO 2ND STREET, TURN INTO

No. 41034 349

PAN AFRICA TAXI RANK, TURN LEFT INTO LONDON ROAD, TURN RIGHT INTO CANNING ROAD, INTO MAIN ROAD THEN PROCEED TO WORDSWORTH ROAD, TURN LEFT INTO MODDERFONTEIN ROAD, LEFT INTO N3, LEFT INTO R103, INTO REEF ROAD, INTO MASAKHANE STREET, INTO KGOTSO STREET, RIGHT INTO NATALSPRUIT TAXI RANK IN KATLEHONG.

RETURN JOURNEY: FROM KATLEHONG WITH THE SAME ROUTE UP TO PAN AFRICA TAXI RANK, LEFT INTO SECOND STREET, RIGHT INTO SELBOURNE STREET, LEFT INTO 12TH AVENUE, RIGHT INTO SELBOURNE NORTH, RIGHT INTO 15TH AVENUE, LEFT INTO SELBOURNE, RIGHT INTO 18TH AVENUE, LEFT INTO ROOSEVELDT VIA FAR EASTBANK, RIGHT INTO FAR EASTBANK DRIVE, LEFT INTO AFRICA STREET, INTO SOUTH AFIRICA CRESCENT INTO TSUTSUMANI VILLAGE AND RETURN TO 15TH AVENUE TAXI RANK.

7.1.1.3. ALEXANDRA MAIN TAXI RANK @ 15TH AVENUE (Origin), JOHANNESBURG TEMPORARY ALLOCATED TAXI RANK @ CNR ALBERT & DELVERS STREET (Destination) - GPCOJATA0324(1001KI1001L600051484)FROM ALEXANDRA MAIN TAXI RANK AT 15TH AVENUE, RIGHT INTO ROOSEVELDT STREET, RIGHT INTO WATT STREET INTO PAN AFRICA TAXI RANK, LEFT INTO 3RD STREET, RIGHT INTO WATT STREET, LEFT INTO MAIN PRETORIA ROAD, PROCEED TO LOUIS BOTHA AVENUE, PROCEED TO CLARENDON PLACE, PROCEED TO KLEIN STREET, PROCEED INTO VON WILLIEGH STREET, LEFT INTO JOHANNESBURG TEMPOARY ALLOCATED TAXI RANK @ CORNER OF ALBERT AND DELVERS STREET).

RETURN JOURNEY, WITH THE SAME ROUTE UP TO PAN AFRICA TAXI RANK, LEFT INTO 2ND STREET, PROCEED TO SELBOURNE STREET, LEFT INTO 12TH AVENUE, RIGHT INTO SELBOURNE NORTH, RIGHT INTO 15TH AVENUE, LEFT INTO SELBOURNE, RIGHT INTO 18TH AVENUE, LEFT INTO ROOSEVELDT VIA EASTBANK, FAR EASTBANK, RIGHT INTO FAR EASTBANK DRIVE, LEFT INTO SOUTH AFRICA CRESCENT IN TSUTSUMANI VILLAGE, BACK USING SAME ROUTE TO 15TH AVENUE TAXI RANK.

- 7.1.1.4. ALEXANDRA MAIN TAXI RANK @ 15TH AVENUE (Origin), ALEXANDRA LOCAL OPERATIONS (Destination) -GPCOJATA0327(1001KI1001L900051483)FROM ALEXANDRA MAIN TAXI RANK AT 15TH AVENUE ALEXANDRA VIA THE FOLLOWING ROUTES TO PAN AFRICA: SELBOURNE STREET, INTO JOE NHLANHLA STREET, VASCO DA GAM, MALBORO, ROOSEVELT, EASTBANK, TSUTSUMANI VILLAGE AND LONDON ROAD, AND BACK INTO THE RANK AT 15TH AVENUE RANK, IN REVERSE.
- 7.1.1.5. JOHANNESBURG JACK MINCER TAXI RANK (Origin), QUEENS (Parktown Estate) (Destination) -GPCOJATA0341(1001YI135KIH00058476)FROM JOHANNESBURG PARK CENTRAL / JACK MINCER TAXI RANK, LOAD, TURN RIGHT INTO TWIST STREET, TURN LEFT INTO CLARENDON PLACE, TURN LEFT INTO BOUNDARY ROAD, TURN LEFT INTO RIDGE ROAD, TURN RIGHT INTO YORK STREET, PROCEED INTO JUBILEE STREET, TURN RIGHT INTO QUEENS STREET, PROCEED TO JOHANNESBURG HOSPITAL TAXI RANK, DROP OFF AND LOAD.

RETURN ROUTE

FROM JOHANNEBSURG HOSPITAL TAXI RANK, LOAD, TURN LEFT INTO JUBILEE STREET, PROCEED AND TURN LEFT INTO RIDGE ROAD, TURN RIGHT INTO BOUNDARY ROAD, TURN RIGHT INTO WILLIES ROAD, TURN LEFT INTO CLAIM STREET, TURN RIGHT INTO PLEIN STREET, PROCEED INTO JOHANNESBURG PARK CENTRAL TAXI RANK, DROP OFF AND LOAD.

7.1.1.6. ALEXANDRA MAIN TAXI RANK @ 15TH AVENUE (Origin), DOORNFONEIN BUS AND TAXI TERMINALS (RANK) (Destination) - GPCOJATA0314(1001KI1001KX00051488)FROM ALEXANDRA MAIN TAXI RANK AT 15TH AVENUE, TURN RIGHT INTO ROOSEVELDT, RIGHT INTO WATT STREET, PROCEED TO PAN AFRICA TAXI RANK TURN LEFT INTO 3RD STREET, TURN RIGHT INTO WATT STREET, TURN LEFT INTO MAIN PRETORIA ROAD PROCEED INTO LOUIS BOTHA AVENUE, TURN LEFT INTO JOE SLOVO DRIVE, LEFT INTO ST ANDREWS STREET, TURN RIGHT INTO BUS AND TAXI TERMINALS IN DOORFONTEIN.

RETURN JOURNEY: TURN RIGHT INTO CHARLES STREET, BACK INTO JOE SLOVO, RETURN JOUNEY AS DESCRIBED ABOVE IN REVERSE.

AOGPGP0110814 2) SC SITHOLE 6606125715084
 not available New OL

6)

7.1.) Proposed List of Routes

7.1.1.) Minibus taxi-type service

3) 18 SANDERS ROAD, MEADOWLANDS, SOWETO, 1852 ALEXANDRA TAXI ASSOCIATION
5) 1 x 14 (Seating)
Gazette Number: GPGWR294(NEW APPL) (30 Jun 2017) 7.1.1.1. ALEXANDRA MAIN TAXI RANK @ 15TH AVENUE (Origin), RANDBURG MAIN TAXI RANK @ HOMESTEAD AND HENDRICK VERWOERD DRIVE (Destination) - GPCOJATA0330(1001KI1001LA00051474)FROM 15TH AVENUE TAXI RANK, TURN RIGHT INTO ROOSEVELT, TURN RIGHT WATT STREET, INTO PAN AFRICA TAXI RANK, LEFT INTO 3RD STREET, RIGHT INTO WATT, LEFT INTO MAIN PRETORIA ROAD, TURN RIGHT ARKWRIGHT ROAD, PROCEED INTO KATHRINE STREET, PROCEED TO GRAYSTON DRIVE, TURN RIGHT INTO SANDTON DRIVE, TURN RIGHT INTO WILLIAM NICO, TURN LEFT REPUBLIC ROAD, TURN RIGHT JAN SMUTS AVENUE, LEFT INTO RANDBURG MALL TAXI RANK(OFF-LOAD & PICK- UP), LEFT INTO JAN SMUTS AVENUE, RIGHT INTO HENDRICK VERWOERD DRIVE, LEFT INTO HOMESTEAD TAXI RANK

RETURN: TURN LEFT INTO HENDRIK VERWORED DRIVE, RIGHT INTO PETER PLACE, LEFT INTO THE SHOPPING CENTER, RETURN TO HENDRIK VERWOERD DRIVE, LEFT INTO JAN SMUTS, RIGHT INTO RANBURG MALL TAXI RANK, PICK-UP, TRAVEL BACK WITH THE SAME ROUTE AS ABOVE.

- 7.1.1.2. JOHANNESBURG PARK CENTRAL TAXI RANK/JACK MINCER (Origin), SANDTON MAIN TAXI RANK @ 5TH STREET (Destination) - GPCOJATA0328(1001KS1001KU00051467)FROM JOHANNESBURG PARK CENTRAL TAXI RANK/ JACK MINCER, TURN LEFT INTO TWIST, TURN RIGHT INTO CLARENDEN PLACE, PROCEED TO LOUIS BOTHA AVENUE, LEFT INTO HOUGHTON DRIVE INTO JOE SLOVO DRIVE, TURN RIGHT INTO NEWTON ROAD, TURN LEFT WEST STREET, PROCEED STRAIGHT INTO CENTRAL STREET. TURN RIGHT INTO PRETORIA STREET VIA OAKLANDS, LEFT INTO KRUGER STREET, TURN LEFT INTO ATHOL OAKLANDS ROADS VIA BERNAM, TURN LEFT INTO CENTRAL AVENUE, TURN RIGHT INTO RIVONIA ROAD. LEFT INTO SANDTON TAXI RANK, BACK INTO RIVONIA ROAD, TURN LEFT INTO GRAYSTON DRIVE, TURN RIGHT INTO 11TH STREET IN BENMORE. VIA PARKMORE BUS AND TAXI TERMINAL, PROCEED TO PARKMORE GARDERNS, TURN RIGHT INTO OLYMPIA AVENUE, PROCEED INTO COLERAINE DRIVE TURN LEFT INTO BALLYCLARE DRIVE, RIGHT INTO RIVER CLUB SHOPPING CETRE, LFET INTO COLERAINE DRIVE, TURN LEFT INTO SUMMIT DRIVE INTO RIVERSIDE SHOPING CENTRE, BACK INTO BRYNSTON DRIVE, BACK INTO SUMMIT DRIVE VIA MORNING SHOPPING CENTRE, PROCEED TO MORNING SIDE MANOR, BACK INTO RIVONIA ROAD, RIGHT INTO RIVONIA BOULERVARD, LEFT INTO 12TH STREET, PETER VALE BACK INTO RIVONIA ROAD, LEFT INTO WITKOPEN, R564, LEFT INTO CAMBRIDGE BUSINESS PARK, INTO CAMBRIDGE ROAD INTO PETER VALE, TURN RIGHT INTO PAULSHOF PROCEED TO UMHLANGA AVENUE, LEFT INTO WITKOPEN ROAD(R564), LEFT INTO RIVONIA ROAD, PROCEED TO LEEUKOP GOLF COURSE.RETURN TO LEEUKOP ROAD INTO THE SHOPPING CENTER, INTO RIVONIA ROAD, LEFT INTO WITKOPEN, LEFT INTO NANYUKI ROAD INT SUNNINGHILL BUSINNES PARK, BACK INTO NANYUKI ROAD INTO BOLLING AVENUE, INTO GALOR MANOR, RIGHT INTO GALOR MANOR SHOPPING CENTER, BACK INTO BOLLING ROAD, STRAIGHT INTO KRAMER VILLE CBD AREA, PROCEED TO CATHRINE STREET, INTO 5TH STREET TAXI RANK IN SANDTON.
- 7.1.1.3. ALEXANDRA MAIN TAXI RANK @ 15TH AVENUE (Origin), SANDTON MAIN TAXI RANK @ 5TH STREET (Destination) - GPCOJATA0331(1001KI1001KU00051436)FROM ALEXANDRA MAIN TAXI RANK @ 15TH AVENUE, TURN RIGHT INTO ROOSEVELDT, RIGHT INTO WATT STREET, INTO PAN AFRICA TAXI RANK, LEFT INTO 3RD STREET. TURN RIGHT INTO WATT STREET, LEFT INTO MAIN PRETORIA ROAD, TURN RIGHT ARKWRITE ROAD, PROCEED TO GRAYSTON DRIVE, TURN LEFT INTO KATHERINE STREET, TURN RIGHT INTO 5TH STREET TAXI RANK, LEFT INTO RIVONIA ROAD, TURN LEFT INTO WEST STREET, LEFT INTO GRAYSTON DRIVE, TURN RIGHT INTO 11TH AVENUE IN BENMORE, PROCEED INTO PARKMORE BUS TAXI TERMINALS, PROCEED TO PARKMORE GARDEN, TURN RIGHT INTO OLYMPIA AVENUE, PROCEED INTO CALORAIN DRIVE, TURN LEFT INTO BALLYCLARE DRIVE, RIGHT INTO RIVER CLUB SHOPPING CEBTRE, BACK INTO COLORANE DRIVE, LEFT INTO SUMMIT DRIVE, INTO BRYANSTON, TURN RIGHT INTO RIVERSIDE SHOPPING CENTRE, BACK INTO BRYNSTON DRIVE, INTO BRYNSTON SHOPPING CENTRE, BACK INTO BRYSTON DRIVE, INTO SUMMIT DIVE INTO MORNING SIDE SHOPPING CENTRE, LEFT INTO RIVONIA ROAD VI AMORNING SIDE MANOR, INO RIVONIA BOULEVARD, BACK TO RIVONIA ROAD, LEFT INTO 12TH AVENUE, INTO PETERVALE SHOPPING CETRE, BACK INTO RIVONIA ROAD, LEFT INTO WITKOPEN ROAD, TURN RIGHT INTO PAULSHOF, BACK INTO WITKOPEN ROAD, TURN LEFT IN WILLIAM NICOL INOT MONTECASINO BOULEVARD, BACK IN WILLIAM NICOL DRIVE, VIA SLOWNS SHOPPING CENTER, BACK INTO WILLIAM NICOL, LEFT INTO KING FISHER STREET, PROCEED INTO DOUGLAS SHOPPING CENTRE, BACK INTO WILLIAM NICOL, LEFT INTO FOURWAY SHOPPING CENTRE, BACK INTO WILLIAM NICOL VIA FOURWAYS GARDEN VIA LONEHILL SHOPPING CENTRE, BACK INTO MAIN ROAD, LEFT INTO WITKOPEN, LEFT INTO SUNNINGHILL BUSINESS PARK, TURN BACK WITH NANYUKA STREET INTO BOWLING STREET INTO GALOR MANOR, INTO GALOR MANOR SHOPPING CENTRE, LEFT INTO KELVIN DRIVE, INTO WOODMEAD SHOPPING CENTRE, LEFT INTO MAIN PRETORIA ROAD, INTO GIBSON DRIVE, INTO BARKLEY SHOPPING CENTRE, INTO KELVIN SHOPPING CENTRE, BACK INTO MAIN PRETORIA, INTO WOODLANDS DRIVE, LEFT INTO BOWLING STREET, INTO KRAMERVILLE CBD AREA, INTO CATHRINE STREET, **RIGHT INTO 5TH STREET TAXI RANK**

RETURN WITH THE SAME ROUTE AS ABOVE IN REVERSE

7.1.1.4. JOHANNESBURG PARK CENTRAL TAXI RANK/JACK MINCER (Origin), BRYANSTON TEMPORARY ALLOCATED TAXI RANK (Destination) - GPCOJATA0317(1001KS1001L000051461)FROM JOHANNESBURG PARK CENTRAL TAXI RANK, TURN LEFT INTO TWIST STREET, INTO EMPIRE ROAD, RIGHT INTO JAN SMUTS AVENUE, RIGHT INTO WILLIAM NICOL HIGHWAY, INTO BRYANSTON SHOPPING CENTRE TEMPORARY ALLOCATED TAXI RANK AT CORNER HOBART ROAD AND WILLIAM NICOL HIGHWAY.

RETURN: INTO WILLIAM NICOL, VIA SILOWNS BACK INT WILLIAM NICOL, INTO JAN SMUTS, LEFT INTO EMPIRE, RIGHT INTO CLAIM STREET, AND RIGHT INTO PLEIN STREET INTO PARK CENTRAL.

- 7.1.1.5. JOHANNESBURG PARK CENTRAL TAXI RANK/JACK MINCER (Origin), SANDTON MAIN TAXI RANK @ 5TH STREET (Destination) - GPCOJATA0329(1001KS1001KU00051458)FROM JOHANNESBURG PARK CENTRAL TAXI RANK, LEFT INTO TWIST STREET, RIGHT CLARENDON PLACE, PROCEED TO LOUIS BOTHA, LEFT HOUGHTON DRIVE, PROCEED TO JOE SLOVO DRIVE TURN INTO RIGHT 2ND STREET, LEFT INTO WEST STREET, PROCEED INTO CENTRAL STREET, RIGHT INTO KRUGER STREET, LEFT INTO ATHOL OAKLANDS, VIA BERNAM, LEFT INTO CORLETT DRIVE, RIGHT INTO RUDD, VIA ILLOVO, INTO RIVONIA ROAD, LEFT INTO WITKOPPEN, INTO CAMBRIDGE ROAD IN PETERVALE. BACK TO SANDTON MAIN TAXI RANK AT 5TH STREET AND BACK IN THE SAME ROUTE IN REVERSE.
- 7.1.1.6. JOHANNESBURG PARK CENTRAL TAXI RANK/JACK MINCER (Origin), WATERFRONT/AVENTURA GOLF MAIN TAXI RANK (Destination) - GPCOJATA0318(1001KS1001L100051460)FROM JOHANNESBURG PARK CENTRAL TAXI RANK, LEFT INTO TWIST, PROCEED TO CLAREDON PLACE, PROCEED TO EMPIRE ROAD, RIGHT INTO JAN SMUTS, LEFT INTO REPUBLIC ROAD, LEFT INTO WATER FRONT SHOPPING CENTRE (AVENTURA GOLF MAIN TAXI RANK).

RETURN: THE SAME ROUTE IN REVERSE UP TO EMPIRE ROAD, RIGHT INTO CLAREDON PLACE, RIGHT INTO CLAIM STREET, RIGHT INTO PLEIN STREETINTO JACK MINCER TAXI RANK

7.1.1.7. JOHANNESBURG PARK CENTRAL TAXI RANK/JACK MINCER (Origin), RANDBURG MAIN TAXI RANK @ HOMESTEAD ROAD (Destination) - GPCOJATA0325(1001KS1001L700051457)FROM JOHANNESBURG PARK CENTRAL TAXI RANK, LEFT INTO TWIST STREET PROCEED INTO EMPIRE ROAD, RIGHT INTO JAN SMUTS AVENUE, LEFT INTO RANDBURG TAXI RANK (OFF-LOAD), BACK INTO JAN SMUTS, RIGHT INTO HENDRICK VERWOERD DRIVE, LEFT INTO HOMESTEAD TAXI RANK (OFF-LOAD), BACK INTO HENDRICK VERWOERD INTO MAIN ROAD, TURN LEFT INTO WILLIAM NICOL, INTO SLOWNS SHOPPING CENTRE, BACK INTO WILLIAM NICOL, RIGHT INTO PETER PLACE, INTO HOMESTEAD TAXI RANK. RETURN WITH THE SAME ROUTE AS ABOVE

1) AOGPGP0110824 2) IS NGCONGO 660	025683083 3) NO3 TRICADE FLAT, BERIA, JOHANNESBURG, 2090
1	ALEXANDRA TAXI ASSOCIATION
 not available New OL New OL 	5) 1 x 13 (Seating) Gazette Number: GPGWR294(NEW APPL) (30 Jun 2017)

7.1.) Proposed List of Routes

7.1.1.) Minibus taxi-type service

- 7.1.1.1. JOHANNESBURG PARK CENTRAL TAXI RANK/JACK MINCER (Origin), RANDBURG MAIN TAXI RANK @ HOMESTEAD ROAD (Destination) - GPCOJATA0325(1001KS1001L700051457)FROM JOHANNESBURG PARK CENTRAL TAXI RANK, LEFT INTO TWIST STREET PROCEED INTO EMPIRE ROAD, RIGHT INTO JAN SMUTS AVENUE, LEFT INTO RANDBURG TAXI RANK (OFF-LOAD), BACK INTO JAN SMUTS, RIGHT INTO HENDRICK VERWOERD DRIVE, LEFT INTO HOMESTEAD TAXI RANK (OFF-LOAD), BACK INTO HENDRICK VERWOERD INTO MAIN ROAD, TURN LEFT INTO WILLIAM NICOL, INTO SLOWNS SHOPPING CENTRE, BACK INTO WILLIAM NICOL, RIGHT INTO PETER PLACE, INTO HOMESTEAD TAXI RANK. RETURN WITH THE SAME ROUTE AS ABOVE
- 7.1.1.2. JOHANNESBURG PARK CENTRAL TAXI RANK/JACK MINCER (Origin), SANDTON MAIN TAXI RANK @ 5TH STREET (Destination) - GPCOJATA0329(1001KS1001KU00051458)FROM JOHANNESBURG PARK CENTRAL TAXI RANK, LEFT INTO TWIST STREET, RIGHT CLARENDON PLACE, PROCEED TO LOUIS BOTHA, LEFT HOUGHTON DRIVE, PROCEED TO JOE SLOVO DRIVE TURN INTO RIGHT 2ND STREET, LEFT INTO WEST STREET, PROCEED INTO CENTRAL STREET, RIGHT INTO KRUGER STREET, LEFT INTO ATHOL OAKLANDS, VIA BERNAM, LEFT INTO CORLETT DRIVE, RIGHT INTO RUDD, VIA ILLOVO, INTO RIVONIA ROAD, LEFT INTO WITKOPPEN, INTO CAMBRIDGE ROAD IN PETERVALE. BACK TO SANDTON MAIN TAXI RANK AT 5TH STREET AND BACK IN THE SAME ROUTE IN REVERSE.

7.1.1.3. JOHANNESBURG PARK CENTRAL TAXI RANK/JACK MINCER (Origin), WATERFRONT/AVENTURA GOLF MAIN TAXI RANK (Destination) - GPCOJATA0318(1001KS1001L100051460)FROM JOHANNESBURG PARK CENTRAL TAXI RANK, LEFT INTO TWIST, PROCEED TO CLAREDON PLACE, PROCEED TO EMPIRE ROAD, RIGHT INTO JAN SMUTS, LEFT INTO REPUBLIC ROAD, LEFT INTO WATER FRONT SHOPPING CENTRE (AVENTURA GOLF MAIN TAXI RANK).

RETURN: THE SAME ROUTE IN REVERSE UP TO EMPIRE ROAD, RIGHT INTO CLAREDON PLACE, RIGHT INTO CLAIM STREET, RIGHT INTO PLEIN STREETINTO JACK MINCER TAXI RANK

7.1.1.4. JOHANNESBURG PARK CENTRAL TAXI RANK/JACK MINCER (Origin), BRYANSTON TEMPORARY ALLOCATED TAXI RANK (Destination) - GPCOJATA0317(1001KS1001L000051461)FROM JOHANNESBURG PARK CENTRAL TAXI RANK, TURN LEFT INTO TWIST STREET, INTO EMPIRE ROAD, RIGHT INTO JAN SMUTS AVENUE, RIGHT INTO WILLIAM NICOL HIGHWAY, INTO BRYANSTON SHOPPING CENTRE TEMPORARY ALLOCATED TAXI RANK AT CORNER HOBART ROAD AND WILLIAM NICOL HIGHWAY.

RETURN: INTO WILLIAM NICOL, VIA SILOWNS BACK INT WILLIAM NICOL, INTO JAN SMUTS, LEFT INTO EMPIRE, RIGHT INTO CLAIM STREET, AND RIGHT INTO PLEIN STREET INTO PARK CENTRAL.

7.1.1.5. JOHANNESBURG PARK CENTRAL TAXI RANK/JACK MINCER (Origin), FOURWAYS SHOPPING CENTRE MAIN TAXI RANK (Destination) - GPCOJATA0338(1001KS1001LE00051466)FROM JOHANNESBURG PARK CENTRAL TAXI RANK/ JACK MINCER, TURN LEFT INTO TWIST STREET, TURN RIGHT INTO CLAREDON PLACE, PROCEED TO LOUIS BOTHA AVENUE, TURN LEFT INTO HOUGHTON DRIVE, PROCEED TO JOE SLOVO DRIVE, INTO N1 NORTH, PROCEED TO BEN SCHOEMAN INTO ROODEPOORT HIGHWAY, TURN LEFT R511 WILLIAM NICOL DRIVE, TURN SLOWNS SHOPPING CENTER, BACK INTO WILLIAM NICOL, LEFT INTO KING FISCHER STREET, INTO DOUGLASDALE SHOPPING CENTRE, BACK INTO WILLIAM NICOL, TURN RIGHT INTO MONTE CASINO BULARVARD, INTO TAXI RANK AT MONTE CASINO (OFF-LOADING & PICK UP PASSENGERS), TURN LEFT INTO WITTENKOPEN ROAD, RIGHT INTO PINELOPE STREET, INTO FOURWAYS CROSSING SHOPPING CENTRE, LEFT INTO WILLIAM NICOL, INTO GRAIGAVON STREET, INTO FOURWAY SHOPPING CENTRE (OFF-LOADING PASSENGERS), PROCEED TO ROOS STREET, TURN RIGHT INTO URANIUM STREET, RIGHT INTO LONEHILL BULAVARD INTO LONHILLE SHOPPING CENTRE, INTO TAXI LOADING BAY,

RETURN JOURNEY:

TURN RIGHT INTO LONEHILLE BOULEVARD, TURN LEFT INTO MAIN ROAD LEFT INTO ZINNIA ROAD INTO CASTLE KAYALAMI. BACK INTO MAIN ROAD. TURN RIGHT INTO WITKOPPEN ROAD, RIGHT INTO WILLIAM NICOL, AND LEFT INTO GRAIGAVON INTO FOURWAYS TAXI RANK. BACK TO JOHANNESBURG USING THE SAME ROUTE.

7.1.1.6. RANDBURG MALL TAXI RANK @ JAN SMUTS & HENDRICK VERWOERD DRIVE (Origin), JOHANNESBURG PARK CENTRAL TAXI RANK/JACK MINCER (Destination) - GPCOJATA0340(1001L81001KS00051471)FROM RANDBURG MALL TAXI RANK AT JAN SMUTS AND HENDRICK VERWOERD AVENUES, TURN RIGHT INTO JAN SMUTS AVENUE, LEFT INTO WELLS AVENUE, PROCEED INTO MAIN AVENUE, RIGHT INTO 4TH AVENUE, PROCEED INTO 7TH AVENUE, LEFT INTO NEW TOWN AVENUE, VIA KILLARNEY, RIGHT INTO JOE SLOVO DRIVE, PROCEED INTO HOUGHTON DRIVE, RIGHT INTO LOUIS BOTHA AVENUE, TURN LEFT INTO CLAIM STREET, TURN RIGHT INTO PLEIN STREET INTO JACK MINCER/PARK CENTRAL TAXI RANK.

RETURN JOURNEY: LEFT INTO TWIST STREET, RIGHT INTO CLAREDON PLACE, THEN FOLLOW THE ROUTE AS ABOVE.

7.1.1.7. JOHANNESBURG PARK CENTRAL TAXI RANK/JACK MINCER (Origin), SANDTON MAIN TAXI RANK @ 5TH STREET (Destination) - GPCOJATA0328(1001KS1001KU00051467)FROM JOHANNESBURG PARK CENTRAL TAXI RANK/ JACK MINCER, TURN LEFT INTO TWIST, TURN RIGHT INTO CLARENDEN PLACE, PROCEED TO LOUIS BOTHA AVENUE, LEFT INTO HOUGHTON DRIVE INTO JOE SLOVO DRIVE, TURN RIGHT INTO NEWTON ROAD, TURN LEFT WEST STREET, PROCEED STRAIGHT INTO CENTRAL STREET. TURN RIGHT INTO PRETORIA STREET VIA OAKLANDS, LEFT INTO KRUGER STREET, TURN LEFT INTO ATHOL OAKLANDS ROADS VIA BERNAM, TURN LEFT INTO CENTRAL AVENUE, TURN RIGHT INTO RIVONIA ROAD. LEFT INTO SANDTON TAXI RANK, BACK INTO RIVONIA ROAD, TURN LEFT INTO GRAYSTON DRIVE, TURN RIGHT INTO 11TH STREET IN BENMORE. VIA PARKMORE BUS AND TAXI TERMINAL , PROCEED TO PARKMORE GARDERNS, TURN RIGHT INTO OLYMPIA AVENUE, PROCEED INTO COLERAINE DRIVE TURN LEFT INTO BALLYCLARE DRIVE, RIGHT INTO RIVER CLUB SHOPPING CETRE, LFET INTO COLERAINE DRIVE, TURN LEFT INTO SUMMIT DRIVE INTO RIVERSIDE SHOPING CENTRE, BACK INTO BRYNSTON DRIVE, BACK INTO SUMMIT DRIVE VIA MORNING SHOPPING CENTRE, PROCEED TO MORNING SIDE MANOR, BACK INTO RIVONIA ROAD, RIGHT INTO RIVONIA BOULERVARD,LEFT INTO 12TH STREET, PETER VALE BACK INTO RIVONIA ROAD, LEFT INTO WITKOPEN,R564, LEFT INTO CAMBRIDGE BUSINESS PARK, INTO CAMBRIDGE ROAD INTO PETER VALE, TURN RIGHT INTO PAULSHOF PROCEED TO UMHLANGA AVENUE, LEFT INTO WITKOPEN ROAD(R564), LEFT INTO RIVONIA ROAD, PROCEED TO LEEUKOP GOLF COURSE.RETURN TO LEEUKOP ROAD INTO THE SHOPPING CENTER, INTO RIVONIA ROAD,LEFT INTO WITKOPEN, LEFT INTO NANYUKI ROAD INT SUNNINGHILL BUSINNES PARK, BACK INTO NANYUKI ROAD INTO BOLLING AVENUE, INTO GALOR MANOR, RIGHT INTO GALOR MANOR SHOPPING CENTER, BACK INTO BOLLING ROAD, STRAIGHT INTO KRAMER VILLE CBD AREA, PROCEED TO CATHRINE STREET, INTO 5TH STREET TAXI RANK IN SANDTON.

1) AOGPGP0110824 2) IS NGCONGO 6607025683083	3) NO3 TRICADE FLAT, BERIA, JOHANNESBURG, 2090
3	ALEXANDRA TAXI ASSOCIATION
4) not available New OL6)	5) 1 x 15 (Seating) Gazette Number: GPGWR294(NEW APPL) (30 Jun 2017)

- 7.1.) Proposed List of Routes
- 7.1.1.) Minibus taxi-type service
- 7.1.1.1. JOHANNESBURG PARK CENTRAL TAXI RANK/JACK MINCER (Origin), SANDTON MAIN TAXI RANK @ 5TH STREET (Destination) - GPCOJATA0328(1001KS1001KU00051467) FROM JOHANNESBURG PARK CENTRAL TAXI RANK/ JACK MINCER, TURN LEFT INTO TWIST, TURN RIGHT INTO CLARENDEN PLACE, PROCEED TO LOUIS BOTHA AVENUE, LEFT INTO HOUGHTON DRIVE INTO JOE SLOVO DRIVE, TURN RIGHT INTO NEWTON ROAD, TURN LEFT WEST STREET, PROCEED STRAIGHT INTO CENTRAL STREET. TURN RIGHT INTO PRETORIA STREET VIA OAKLANDS, LEFT INTO KRUGER STREET, TURN LEFT INTO ATHOL OAKLANDS ROADS VIA BERNAM, TURN LEFT INTO CENTRAL AVENUE, TURN RIGHT INTO RIVONIA ROAD. LEFT INTO SANDTON TAXI RANK, BACK INTO RIVONIA ROAD, TURN LEFT INTO GRAYSTON DRIVE, TURN RIGHT INTO 11TH STREET IN BENMORE. VIA PARKMORE BUS AND TAXI TERMINAL , PROCEED TO PARKMORE GARDERNS, TURN RIGHT INTO OLYMPIA AVENUE, PROCEED INTO COLERAINE DRIVE TURN LEFT INTO BALLYCLARE DRIVE, RIGHT INTO RIVER CLUB SHOPPING CETRE, LFET INTO COLERAINE DRIVE, TURN LEFT INTO SUMMIT DRIVE INTO RIVERSIDE SHOPING CENTRE, BACK INTO BRYNSTON DRIVE, BACK INTO SUMMIT DRIVE VIA MORNING SHOPPING CENTRE, PROCEED TO MORNING SIDE MANOR, BACK INTO RIVONIA ROAD, RIGHT INTO RIVONIA BOULERVARD, LEFT INTO 12TH STREET, PETER VALE BACK INTO RIVONIA ROAD, LEFT INTO WITKOPEN, R564, LEFT INTO CAMBRIDGE BUSINESS PARK, INTO CAMBRIDGE ROAD INTO PETER VALE, TURN RIGHT INTO PAULSHOF PROCEED TO UMHLANGA AVENUE, LEFT INTO WITKOPEN ROAD(R564), LEFT INTO RIVONIA ROAD, PROCEED TO LEEUKOP GOLF COURSE.RETURN TO LEEUKOP ROAD INTO THE SHOPPING CENTER, INTO RIVONIA ROAD, LEFT INTO WITKOPEN, LEFT INTO NANYUKI ROAD INT SUNNINGHILL BUSINNES PARK, BACK INTO NANYUKI ROAD INTO BOLLING AVENUE, INTO GALOR MANOR, RIGHT INTO GALOR MANOR SHOPPING CENTER, BACK INTO BOLLING ROAD, STRAIGHT INTO KRAMER VILLE CBD AREA, PROCEED TO CATHRINE STREET, INTO 5TH STREET TAXI RANK IN SANDTON.
- 7.1.1.2. RANDBURG MALL TAXI RANK @ JAN SMUTS & HENDRICK VERWOERD DRIVE (Origin), JOHANNESBURG PARK CENTRAL TAXI RANK/JACK MINCER (Destination) - GPCOJATA0340(1001L81001KS00051471)FROM RANDBURG MALL TAXI RANK AT JAN SMUTS AND HENDRICK VERWOERD AVENUES, TURN RIGHT INTO JAN SMUTS AVENUE, LEFT INTO WELLS AVENUE, PROCEED INTO MAIN AVENUE, RIGHT INTO 4TH AVENUE, PROCEED INTO 7TH AVENUE, LEFT INTO NEW TOWN AVENUE, VIA KILLARNEY, RIGHT INTO JOE SLOVO DRIVE, PROCEED INTO HOUGHTON DRIVE, RIGHT INTO LOUIS BOTHA AVENUE, TURN LEFT INTO CLAIM STREET, TURN RIGHT INTO PLEIN STREET INTO JACK MINCER/PARK CENTRAL TAXI RANK.

RETURN JOURNEY: LEFT INTO TWIST STREET, RIGHT INTO CLAREDON PLACE, THEN FOLLOW THE ROUTE AS ABOVE.

7.1.1.3. JOHANNESBURG PARK CENTRAL TAXI RANK/JACK MINCER (Origin), FOURWAYS SHOPPING CENTRE MAIN TAXI RANK (Destination) - GPCOJATA0338(1001KS1001LE00051466)FROM JOHANNESBURG PARK CENTRAL TAXI RANK/ JACK MINCER, TURN LEFT INTO TWIST STREET, TURN RIGHT INTO CLAREDON PLACE, PROCEED TO LOUIS BOTHA AVENUE, TURN LEFT INTO HOUGHTON DRIVE, PROCEED TO JOE SLOVO DRIVE, INTO N1 NORTH , PROCEED TO BEN SCHOEMAN INTO ROODEPOORT HIGHWAY, TURN LEFT R511 WILLIAM NICOL DRIVE, TURN SLOWNS SHOPPING CENTER, BACK INTO WILLIAM NICOL, LEFT INTO KING FISCHER STREET, INTO DOUGLASDALE SHOPPING CENTRE, BACK INTO WILLIAM NICOL, TURN RIGHT INTO MONTE CASINO BULARVARD, INTO TAXI RANK AT MONTE CASINO (OFF-LOADING & PICK UP PASSENGERS), TURN LEFT INTO WITTENKOPEN ROAD, RIGHT INTO PINELOPE STREET, INTO FOURWAYS CROSSING SHOPPING CENTRE, LEFT INTO WILLIAM NICOL, INTO GRAIGAVON STREET, INTO FOURWAY SHOPPING CENTRE (OFF-LOADING PASSENGERS), PROCEED TO ROOS STREET, TURN RIGHT INTO URANIUM STREET, RIGHT INTO LONEHILL BULAVARD INTO LONHILLE SHOPPING CENTRE, INTO TAXI LOADING BAY, **RETURN JOURNEY:**

TURN RIGHT INTO LONEHILLE BOULEVARD, TURN LEFT INTO MAIN ROAD LEFT INTO ZINNIA ROAD INTO CASTLE KAYALAMI. BACK INTO MAIN ROAD. TURN RIGHT INTO WITKOPPEN ROAD, RIGHT INTO WILLIAM NICOL, AND LEFT INTO GRAIGAVON INTO FOURWAYS TAXI RANK. BACK TO JOHANNESBURG USING THE SAME ROUTE.

7.1.1.4. JOHANNESBURG PARK CENTRAL TAXI RANK/JACK MINCER (Origin), BRYANSTON TEMPORARY ALLOCATED TAXI RANK (Destination) - GPCOJATA0317(1001KS1001L000051461)FROM JOHANNESBURG PARK CENTRAL TAXI RANK, TURN LEFT INTO TWIST STREET, INTO EMPIRE ROAD, RIGHT INTO JAN SMUTS AVENUE, RIGHT INTO WILLIAM NICOL HIGHWAY, INTO BRYANSTON SHOPPING CENTRE TEMPORARY ALLOCATED TAXI RANK AT CORNER HOBART ROAD AND WILLIAM NICOL HIGHWAY.

RETURN: INTO WILLIAM NICOL, VIA SILOWNS BACK INT WILLIAM NICOL, INTO JAN SMUTS, LEFT INTO EMPIRE, RIGHT INTO CLAIM STREET, AND RIGHT INTO PLEIN STREET INTO PARK CENTRAL.

7.1.1.5. JOHANNESBURG PARK CENTRAL TAXI RANK/JACK MINCER (Origin), WATERFRONT/AVENTURA GOLF MAIN TAXI RANK (Destination) - GPCOJATA0318(1001KS1001L100051460)FROM JOHANNESBURG PARK CENTRAL TAXI RANK, LEFT INTO TWIST, PROCEED TO CLAREDON PLACE, PROCEED TO EMPIRE ROAD, RIGHT INTO JAN SMUTS, LEFT INTO REPUBLIC ROAD, LEFT INTO WATER FRONT SHOPPING CENTRE (AVENTURA GOLF MAIN TAXI RANK).

RETURN: THE SAME ROUTE IN REVERSE UP TO EMPIRE ROAD, RIGHT INTO CLAREDON PLACE, RIGHT INTO CLAIM STREET, RIGHT INTO PLEIN STREETINTO JACK MINCER TAXI RANK

- 7.1.1.6. JOHANNESBURG PARK CENTRAL TAXI RANK/JACK MINCER (Origin), RANDBURG MAIN TAXI RANK @ HOMESTEAD ROAD (Destination) - GPCOJATA0325(1001KS1001L700051457)FROM JOHANNESBURG PARK CENTRAL TAXI RANK, LEFT INTO TWIST STREET PROCEED INTO EMPIRE ROAD, RIGHT INTO JAN SMUTS AVENUE, LEFT INTO RANDBURG TAXI RANK (OFF-LOAD), BACK INTO JAN SMUTS, RIGHT INTO HENDRICK VERWOERD DRIVE, LEFT INTO HOMESTEAD TAXI RANK (OFF-LOAD), BACK INTO HENDRICK VERWOERD INTO MAIN ROAD, TURN LEFT INTO WILLIAM NICOL, INTO SLOWNS SHOPPING CENTRE, BACK INTO WILLIAM NICOL, RIGHT INTO PETER PLACE, INTO HOMESTEAD TAXI RANK. RETURN WITH THE SAME ROUTE AS ABOVE
- 7.1.1.7. JOHANNESBURG PARK CENTRAL TAXI RANK/JACK MINCER (Origin), SANDTON MAIN TAXI RANK @ 5TH STREET (Destination) - GPCOJATA0329(1001KS1001KU00051458)FROM JOHANNESBURG PARK CENTRAL TAXI RANK, LEFT INTO TWIST STREET, RIGHT CLARENDON PLACE, PROCEED TO LOUIS BOTHA, LEFT HOUGHTON DRIVE, PROCEED TO JOE SLOVO DRIVE TURN INTO RIGHT 2ND STREET, LEFT INTO WEST STREET, PROCEED INTO CENTRAL STREET, RIGHT INTO KRUGER STREET, LEFT INTO ATHOL OAKLANDS, VIA BERNAM, LEFT INTO CORLETT DRIVE, RIGHT INTO RUDD, VIA ILLOVO, INTO RIVONIA ROAD, LEFT INTO WITKOPPEN, INTO CAMBRIDGE ROAD IN PETERVALE. BACK TO SANDTON MAIN TAXI RANK AT 5TH STREET AND BACK IN THE SAME ROUTE IN REVERSE.

1) AOGPGP0110900 2) LJ KHOZA 6408065366089 7	3) 149 DEWALL STREET, BRACKENDOWNS, EKURHULENI, 1448 ALEXANDRA TAXI ASSOCIATION
4) not available New OL6)	5) 1 x 14 (Seating) Gazette Number: GPGWR294(NEW APPL) (30 Jun
7.1.) Proposed List of Routes	2017)

7.1.1.) Minibus taxi-type service

7.1.1.1. ALEXANDRA MAIN TAXI RANK @ 15TH AVENUE (Origin), SANDTON MAIN TAXI RANK @ 5TH STREET (Destination) - GPCOJATA0331(1001KI1001KU00051436)FROM ALEXANDRA MAIN TAXI RANK @ 15TH AVENUE, TURN RIGHT INTO ROOSEVELDT, RIGHT INTO WATT STREET, INTO PAN AFRICA TAXI RANK, LEFT INTO 3RD STREET, TURN RIGHT INTO WATT STREET, LEFT INTO MAIN PRETORIA ROAD, TURN RIGHT ARKWRITE ROAD, PROCEED TO GRAYSTON DRIVE, TURN LEFT INTO KATHERINE STREET, TURN RIGHT INTO 5TH STREET TAXI

RANK, LEFT INTO RIVONIA ROAD, TURN LEFT INTO WEST STREET, LEFT INTO GRAYSTON DRIVE, TURN RIGHT INTO 11TH AVENUE IN BENMORE, PROCEED INTO PARKMORE BUS TAXI TERMINALS, PROCEED TO PARKMORE GARDEN, TURN RIGHT INTO OLYMPIA AVENUE, PROCEED INTO CALORAIN DRIVE, TURN LEFT INTO BALLYCLARE DRIVE, RIGHT INTO RIVER CLUB SHOPPING CEBTRE, BACK INTO COLORANE DRIVE, LEFT INTO SUMMIT DRIVE, INTO BRYANSTON, TURN RIGHT INTO RIVERSIDE SHOPPING CENTRE, BACK INTO BRYNSTON DRIVE, INTO BRYNSTON SHOPPING CENTRE, BACK INTO BRYSTON DRIVE, INTO SUMMIT DIVE, INTO MORNING SIDE SHOPPING CENTRE, LEFT INTO RIVONIA ROAD VI AMORNING SIDE MANOR, INO RIVONIA BOULEVARD, BACK TO RIVONIA ROAD, LEFT INTO 12TH AVENUE, INTO PETERVALE SHOPPING CETRE, BACK INTO RIVONIA ROAD, LEFT INTO WITKOPEN ROAD, TURN RIGHT INTO PAULSHOF, BACK INTO WITKOPEN ROAD, TURN LEFT IN WILLIAM NICOL INOT MONTECASINO BOULEVARD, BACK IN WILLIAM NICOL DRIVE, VIA SLOWNS SHOPPING CENTER, BACK INTO WILLIAM NICOL, LEFT INTO KING FISHER STREET, PROCEED INTO DOUGLAS SHOPPING CENTRE, BACK INTO WILLIAM NICOL, LEFT INTO FOURWAY SHOPPING CENTRE, BACK INTO WILLIAM NICOL VIA FOURWAYS GARDEN VIA LONEHILL SHOPPING CENTRE, BACK INTO MAIN ROAD, LEFT INTO WITKOPEN, LEFT INTO SUNNINGHILL BUSINESS PARK, TURN BACK WITH NANYUKA STREET INTO BOWLING STREET INTO GALOR MANOR, INTO GALOR MANOR SHOPPING CENTRE, LEFT INTO KELVIN DRIVE, INTO WOODMEAD SHOPPING CENTRE, LEFT INTO MAIN PRETORIA ROAD, INTO GIBSON DRIVE, INTO BARKLEY SHOPPING CENTRE, INTO KELVIN SHOPPING CENTRE, BACK INTO MAIN PRETORIA, INTO WOODLANDS DRIVE, LEFT INTO BOWLING STREET, INTO KRAMERVILLE CBD AREA, INTO CATHRINE STREET, **RIGHT INTO 5TH STREET TAXI RANK**

RETURN WITH THE SAME ROUTE AS ABOVE IN REVERSE

7.1.1.2. JOHANNESBURG PARK CENTRAL TAXI RANK/JACK MINCER (Origin), WATERFRONT/AVENTURA GOLF MAIN TAXI RANK (Destination) - GPCOJATA0318(1001KS1001L100051460)FROM JOHANNESBURG PARK CENTRAL TAXI RANK, LEFT INTO TWIST, PROCEED TO CLAREDON PLACE, PROCEED TO EMPIRE ROAD, RIGHT INTO JAN SMUTS, LEFT INTO REPUBLIC ROAD, LEFT INTO WATER FRONT SHOPPING CENTRE (AVENTURA GOLF MAIN TAXI RANK).

RETURN: THE SAME ROUTE IN REVERSE UP TO EMPIRE ROAD, RIGHT INTO CLAREDON PLACE, RIGHT INTO CLAIM STREET, RIGHT INTO PLEIN STREETINTO JACK MINCER TAXI RANK

7.1.1.3. JOHANNESBURG PARK CENTRAL TAXI RANK/JACK MINCER (Origin), BRYANSTON TEMPORARY ALLOCATED TAXI RANK (Destination) - GPCOJATA0317(1001KS1001L000051461)FROM JOHANNESBURG PARK CENTRAL TAXI RANK, TURN LEFT INTO TWIST STREET, INTO EMPIRE ROAD, RIGHT INTO JAN SMUTS AVENUE, RIGHT INTO WILLIAM NICOL HIGHWAY, INTO BRYANSTON SHOPPING CENTRE TEMPORARY ALLOCATED TAXI RANK AT CORNER HOBART ROAD AND WILLIAM NICOL HIGHWAY.

RETURN: INTO WILLIAM NICOL, VIA SILOWNS BACK INT WILLIAM NICOL, INTO JAN SMUTS, LEFT INTO EMPIRE, RIGHT INTO CLAIM STREET, AND RIGHT INTO PLEIN STREET INTO PARK CENTRAL.

- 7.1.1.4. JOHANNESBURG PARK CENTRAL TAXI RANK/JACK MINCER (Origin), RANDBURG MAIN TAXI RANK @ HOMESTEAD ROAD (Destination) - GPCOJATA0325(1001KS1001L700051457)FROM JOHANNESBURG PARK CENTRAL TAXI RANK, LEFT INTO TWIST STREET PROCEED INTO EMPIRE ROAD, RIGHT INTO JAN SMUTS AVENUE, LEFT INTO RANDBURG TAXI RANK (OFF-LOAD), BACK INTO JAN SMUTS, RIGHT INTO HENDRICK VERWOERD DRIVE, LEFT INTO HOMESTEAD TAXI RANK (OFF-LOAD), BACK INTO HENDRICK VERWOERD INTO MAIN ROAD, TURN LEFT INTO WILLIAM NICOL, INTO SLOWNS SHOPPING CENTRE, BACK INTO WILLIAM NICOL, RIGHT INTO PETER PLACE, INTO HOMESTEAD TAXI RANK. RETURN WITH THE SAME ROUTE AS ABOVE
- 7.1.1.5. JOHANNESBURG PARK CENTRAL TAXI RANK/JACK MINCER (Origin), SANDTON MAIN TAXI RANK @ 5TH STREET (Destination) - GPCOJATA0329(1001KS1001KU00051458)FROM JOHANNESBURG PARK CENTRAL TAXI RANK, LEFT INTO TWIST STREET, RIGHT CLARENDON PLACE, PROCEED TO LOUIS BOTHA, LEFT HOUGHTON DRIVE, PROCEED TO JOE SLOVO DRIVE TURN INTO RIGHT 2ND STREET, LEFT INTO WEST STREET, PROCEED INTO CENTRAL STREET, RIGHT INTO KRUGER STREET, LEFT INTO ATHOL OAKLANDS, VIA BERNAM, LEFT INTO CORLETT DRIVE, RIGHT INTO RUDD, VIA ILLOVO, INTO RIVONIA ROAD, LEFT INTO WITKOPPEN, INTO CAMBRIDGE ROAD IN PETERVALE. BACK TO SANDTON MAIN TAXI RANK AT 5TH STREET AND BACK IN THE SAME ROUTE IN REVERSE.
- 7.1.1.6. JOHANNESBURG PARK CENTRAL TAXI RANK/JACK MINCER (Origin), FOURWAYS SHOPPING CENTRE MAIN TAXI RANK (Destination) - GPCOJATA0338(1001KS1001LE00051466)FROM JOHANNESBURG PARK CENTRAL TAXI RANK/ JACK MINCER, TURN LEFT INTO TWIST STREET, TURN RIGHT INTO CLAREDON PLACE, PROCEED TO LOUIS BOTHA AVENUE, TURN LEFT INTO HOUGHTON DRIVE, PROCEED TO JOE SLOVO DRIVE, INTO N1 NORTH , PROCEED TO BEN SCHOEMAN INTO ROODEPOORT HIGHWAY, TURN LEFT R511 WILLIAM NICOL

DRIVE, TURN SLOWNS SHOPPING CENTER, BACK INTO WILLIAM NICOL, LEFT INTO KING FISCHER STREET, INTO DOUGLASDALE SHOPPING CENTRE, BACK INTO WILLIAM NICOL, TURN RIGHT INTO MONTE CASINO BULARVARD, INTO TAXI RANK AT MONTE CASINO (OFF-LOADING & PICK UP PASSENGERS), TURN LEFT INTO WITTENKOPEN ROAD, RIGHT INTO PINELOPE STREET, INTO FOURWAYS CROSSING SHOPPING CENTRE, LEFT INTO WILLIAM NICOL, INTO GRAIGAVON STREET, INTO FOURWAY SHOPPING CENTRE (OFF-LOADING PASSENGERS), PROCEED TO ROOS STREET, TURN RIGHT INTO URANIUM STREET, RIGHT INTO LONEHILL BULAVARD INTO LONHILLE SHOPPING CENTRE, INTO TAXI LOADING BAY,

RETURN JOURNEY:

TURN RIGHT INTO LONEHILLE BOULEVARD, TURN LEFT INTO MAIN ROAD LEFT INTO ZINNIA ROAD INTO CASTLE KAYALAMI. BACK INTO MAIN ROAD. TURN RIGHT INTO WITKOPPEN ROAD, RIGHT INTO WILLIAM NICOL, AND LEFT INTO GRAIGAVON INTO FOURWAYS TAXI RANK. BACK TO JOHANNESBURG USING THE SAME ROUTE.

- 7.1.1.7. JOHANNESBURG PARK CENTRAL TAXI RANK/JACK MINCER (Origin), SANDTON MAIN TAXI RANK @ 5TH STREET (Destination) - GPCOJATA0328(1001KS1001KU00051467)FROM JOHANNESBURG PARK CENTRAL TAXI RANK/ JACK MINCER, TURN LEFT INTO TWIST, TURN RIGHT INTO CLARENDEN PLACE, PROCEED TO LOUIS BOTHA AVENUE, LEFT INTO HOUGHTON DRIVE INTO JOE SLOVO DRIVE, TURN RIGHT INTO NEWTON ROAD, TURN LEFT WEST STREET, PROCEED STRAIGHT INTO CENTRAL STREET. TURN RIGHT INTO PRETORIA STREET VIA OAKLANDS, LEFT INTO KRUGER STREET, TURN LEFT INTO ATHOL OAKLANDS ROADS VIA BERNAM, TURN LEFT INTO CENTRAL AVENUE, TURN RIGHT INTO RIVONIA ROAD. LEFT INTO SANDTON TAXI RANK, BACK INTO RIVONIA ROAD, TURN LEFT INTO GRAYSTON DRIVE, TURN RIGHT INTO 11TH STREET IN BENMORE. VIA PARKMORE BUS AND TAXI TERMINAL, PROCEED TO PARKMORE GARDERNS, TURN RIGHT INTO OLYMPIA AVENUE, PROCEED INTO COLERAINE DRIVE TURN LEFT INTO BALLYCLARE DRIVE, RIGHT INTO RIVER CLUB SHOPPING CETRE, LFET INTO COLERAINE DRIVE, TURN LEFT INTO SUMMIT DRIVE INTO RIVERSIDE SHOPING CENTRE, BACK INTO BRYNSTON DRIVE, BACK INTO SUMMIT DRIVE VIA MORNING SHOPPING CENTRE, PROCEED TO MORNING SIDE MANOR, BACK INTO RIVONIA ROAD, RIGHT INTO RIVONIA BOULERVARD, LEFT INTO 12TH STREET, PETER VALE BACK INTO RIVONIA ROAD, LEFT INTO WITKOPEN, R564, LEFT INTO CAMBRIDGE BUSINESS PARK, INTO CAMBRIDGE ROAD INTO PETER VALE, TURN RIGHT INTO PAULSHOF PROCEED TO UMHLANGA AVENUE, LEFT INTO WITKOPEN ROAD(R564), LEFT INTO RIVONIA ROAD. PROCEED TO LEEUKOP GOLF COURSE.RETURN TO LEEUKOP ROAD INTO THE SHOPPING CENTER, INTO RIVONIA ROAD, LEFT INTO WITKOPEN, LEFT INTO NANYUKI ROAD INT SUNNINGHILL BUSINNES PARK, BACK INTO NANYUKI ROAD INTO BOLLING AVENUE, INTO GALOR MANOR, RIGHT INTO GALOR MANOR SHOPPING CENTER, BACK INTO BOLLING ROAD, STRAIGHT INTO KRAMER VILLE CBD AREA, PROCEED TO CATHRINE STREET, INTO 5TH STREET TAXI RANK IN SANDTON.
- 7.1.1.8. RANDBURG MALL TAXI RANK @ JAN SMUTS & HENDRICK VERWOERD DRIVE (Origin), JOHANNESBURG PARK CENTRAL TAXI RANK/JACK MINCER (Destination) - GPCOJATA0340(1001L81001KS00051471)FROM RANDBURG MALL TAXI RANK AT JAN SMUTS AND HENDRICK VERWOERD AVENUES, TURN RIGHT INTO JAN SMUTS AVENUE, LEFT INTO WELLS AVENUE, PROCEED INTO MAIN AVENUE, RIGHT INTO 4TH AVENUE, PROCEED INTO 7TH AVENUE, LEFT INTO NEW TOWN AVENUE, VIA KILLARNEY, RIGHT INTO JOE SLOVO DRIVE, PROCEED INTO HOUGHTON DRIVE, RIGHT INTO LOUIS BOTHA AVENUE, TURN LEFT INTO CLAIM STREET, TURN RIGHT INTO PLEIN STREET INTO JACK MINCER/PARK CENTRAL TAXI RANK.

RETURN JOURNEY: LEFT INTO TWIST STREET, RIGHT INTO CLAREDON PLACE, THEN FOLLOW THE ROUTE AS ABOVE.

7.1.1.9. ALEXANDRA MAIN TAXI RANK @ 15TH AVENUE (Origin), RANDBURG MAIN TAXI RANK @ HOMESTEAD AND HENDRICK VERWOERD DRIVE (Destination) - GPCOJATA0330(1001KI1001LA00051474)FROM 15TH AVENUE TAXI RANK, TURN RIGHT INTO ROOSEVELT, TURN RIGHT WATT STREET, INTO PAN AFRICA TAXI RANK, LEFT INTO 3RD STREET, RIGHT INTO WATT, LEFT INTO MAIN PRETORIA ROAD, TURN RIGHT ARKWRIGHT ROAD, PROCEED INTO KATHRINE STREET, PROCEED TO GRAYSTON DRIVE, TURN RIGHT INTO SANDTON DRIVE, TURN RIGHT INTO WILLIAM NICO, TURN LEFT REPUBLIC ROAD, TURN RIGHT JAN SMUTS AVENUE, LEFT INTO RANDBURG MALL TAXI RANK(OFF-LOAD & PICK- UP), LEFT INTO JAN SMUTS AVENUE, RIGHT INTO HENDRICK VERWOERD DRIVE, LEFT INTO HOMESTEAD TAXI RANK

RETURN: TURN LEFT INTO HENDRIK VERWORED DRIVE, RIGHT INTO PETER PLACE, LEFT INTO THE SHOPPING CENTER, RETURN TO HENDRIK VERWOERD DRIVE, LEFT INTO JAN SMUTS, RIGHT INTO RANBURG MALL TAXI RANK, PICK-UP, TRAVEL BACK WITH THE SAME ROUTE AS ABOVE.

7.1.1.1 ALEXANDRA MAIN TAXI RANK @ 15TH AVENUE (Origin), ALEXANDRA LOCAL OPERATIONS (Destination) -

GPCOJATA0327(1001KI1001L900051483)FROM ALEXANDRA MAIN TAXI RANK AT 15TH AVENUE ALEXANDRA VIA THE FOLLOWING ROUTES TO PAN AFRICA: SELBOURNE STREET, INTO JOE NHLANHLA STREET, VASCO DA GAM, MALBORO, ROOSEVELT, EASTBANK, TSUTSUMANI VILLAGE AND LONDON ROAD, AND BACK INTO THE RANK AT 15TH AVENUE RANK, IN REVERSE.

1) AOGPGP0110901 2) LJ KHOZA 6408065366089 1	3) 149 DEWALL STREET, BRACKENDOWNS, EKURHULENI, 1448 ALEXANDRA TAXI
4) not available New OL	ASSOCIATION 5) 1 x 14 (Seating)
6)	Gazette Number: GPGWR294(NEW APPL) (30 Jun 2017)

7.1.) Proposed List of Routes

7.1.1.) Minibus taxi-type service

7.1.1.1. ALEXANDRA MAIN TAXI RANK @ 15TH AVENUE (Origin), RANDBURG MAIN TAXI RANK @ HOMESTEAD AND HENDRICK VERWOERD DRIVE (Destination) - GPCOJATA0330(1001KI1001LA00051474)FROM 15TH AVENUE TAXI RANK, TURN RIGHT INTO ROOSEVELT, TURN RIGHT WATT STREET, INTO PAN AFRICA TAXI RANK, LEFT INTO 3RD STREET, RIGHT INTO WATT, LEFT INTO MAIN PRETORIA ROAD, TURN RIGHT ARKWRIGHT ROAD, PROCEED INTO KATHRINE STREET, PROCEED TO GRAYSTON DRIVE, TURN RIGHT INTO SANDTON DRIVE, TURN RIGHT INTO WILLIAM NICO, TURN LEFT REPUBLIC ROAD, TURN RIGHT JAN SMUTS AVENUE, LEFT INTO RANDBURG MALL TAXI RANK(OFF-LOAD & PICK- UP), LEFT INTO JAN SMUTS AVENUE, RIGHT INTO HENDRICK VERWOERD DRIVE, LEFT INTO HOMESTEAD TAXI RANK

RETURN: TURN LEFT INTO HENDRIK VERWORED DRIVE, RIGHT INTO PETER PLACE, LEFT INTO THE SHOPPING CENTER, RETURN TO HENDRIK VERWOERD DRIVE, LEFT INTO JAN SMUTS, RIGHT INTO RANBURG MALL TAXI RANK, PICK-UP, TRAVEL BACK WITH THE SAME ROUTE AS ABOVE.

7.1.1.2. RANDBURG MALL TAXI RANK @ JAN SMUTS & HENDRICK VERWOERD DRIVE (Origin), JOHANNESBURG PARK CENTRAL TAXI RANK/JACK MINCER (Destination) - GPCOJATA0340(1001L81001KS00051471)FROM RANDBURG MALL TAXI RANK AT JAN SMUTS AND HENDRICK VERWOERD AVENUES, TURN RIGHT INTO JAN SMUTS AVENUE, LEFT INTO WELLS AVENUE, PROCEED INTO MAIN AVENUE, RIGHT INTO 4TH AVENUE, PROCEED INTO 7TH AVENUE, LEFT INTO NEW TOWN AVENUE, VIA KILLARNEY, RIGHT INTO JOE SLOVO DRIVE, PROCEED INTO HOUGHTON DRIVE, RIGHT INTO LOUIS BOTHA AVENUE, TURN LEFT INTO CLAIM STREET, TURN RIGHT INTO PLEIN STREET INTO JACK MINCER/PARK CENTRAL TAXI RANK.

RETURN JOURNEY: LEFT INTO TWIST STREET, RIGHT INTO CLAREDON PLACE, THEN FOLLOW THE ROUTE AS ABOVE.

7.1.1.3. JOHANNESBURG PARK CENTRAL TAXI RANK/JACK MINCER (Origin), FOURWAYS SHOPPING CENTRE MAIN TAXI RANK (Destination) - GPCOJATA0338(1001KS1001LE00051466)FROM JOHANNESBURG PARK CENTRAL TAXI RANK/ JACK MINCER, TURN LEFT INTO TWIST STREET, TURN RIGHT INTO CLAREDON PLACE, PROCEED TO LOUIS BOTHA AVENUE, TURN LEFT INTO HOUGHTON DRIVE, PROCEED TO JOE SLOVO DRIVE, INTO N1 NORTH , PROCEED TO BEN SCHOEMAN INTO ROODEPOORT HIGHWAY, TURN LEFT R511 WILLIAM NICOL DRIVE, TURN SLOWNS SHOPPING CENTER, BACK INTO WILLIAM NICOL, LEFT INTO KING FISCHER STREET, INTO DOUGLASDALE SHOPPING CENTRE, BACK INTO WILLIAM NICOL, TURN RIGHT INTO MONTE CASINO BULARVARD, INTO TAXI RANK AT MONTE CASINO (OFF-LOADING & PICK UP PASSENGERS), TURN LEFT INTO WITTENKOPEN ROAD, RIGHT INTO PINELOPE STREET, INTO FOURWAYS CROSSING SHOPPING CENTRE, LEFT INTO WILLIAM NICOL, INTO GRAIGAVON STREET, INTO FOURWAY SHOPPING CENTRE (OFF-LOADING PASSENGERS), PROCEED TO ROOS STREET, TURN RIGHT INTO URANIUM STREET, RIGHT INTO LONEHILL BULAVARD INTO LONHILLE SHOPPING CENTRE, INTO TAXI LOADING BAY,

RETURN JOURNEY:

TURN RIGHT INTO LONEHILLE BOULEVARD, TURN LEFT INTO MAIN ROAD LEFT INTO ZINNIA ROAD INTO CASTLE KAYALAMI. BACK INTO MAIN ROAD. TURN RIGHT INTO WITKOPPEN ROAD, RIGHT INTO WILLIAM NICOL, AND LEFT INTO GRAIGAVON INTO FOURWAYS TAXI RANK. BACK TO JOHANNESBURG USING THE SAME ROUTE.

7.1.1.4. JOHANNESBURG PARK CENTRAL TAXI RANK/JACK MINCER (Origin), SANDTON MAIN TAXI RANK @ 5TH

STREET (Destination) - GPCOJATA0328(1001KS1001KU00051467)FROM JOHANNESBURG PARK CENTRAL TAXI RANK/ JACK MINCER, TURN LEFT INTO TWIST, TURN RIGHT INTO CLARENDEN PLACE, PROCEED TO LOUIS BOTHA AVENUE, LEFT INTO HOUGHTON DRIVE INTO JOE SLOVO DRIVE, TURN RIGHT INTO NEWTON ROAD, TURN LEFT WEST STREET, PROCEED STRAIGHT INTO CENTRAL STREET. TURN RIGHT INTO PRETORIA STREET VIA OAKLANDS, LEFT INTO KRUGER STREET, TURN LEFT INTO ATHOL OAKLANDS ROADS VIA BERNAM, TURN LEFT INTO CENTRAL AVENUE, TURN RIGHT INTO RIVONIA ROAD. LEFT INTO SANDTON TAXI RANK, BACK INTO RIVONIA ROAD, TURN LEFT INTO GRAYSTON DRIVE, TURN RIGHT INTO 11TH STREET IN BENMORE. VIA PARKMORE BUS AND TAXI TERMINAL , PROCEED TO PARKMORE GARDERNS, TURN RIGHT INTO OLYMPIA AVENUE, PROCEED INTO COLERAINE DRIVE TURN LEFT INTO BALLYCLARE DRIVE, RIGHT INTO RIVER CLUB SHOPPING CETRE, LFET INTO COLERAINE DRIVE, TURN LEFT INTO SUMMIT DRIVE INTO RIVERSIDE SHOPING CENTRE, BACK INTO BRYNSTON DRIVE, BACK INTO SUMMIT DRIVE VIA MORNING SHOPPING CENTRE, PROCEED TO MORNING SIDE MANOR, BACK INTO RIVONIA ROAD, RIGHT INTO RIVONIA BOULERVARD, LEFT INTO 12TH STREET, PETER VALE BACK INTO RIVONIA ROAD, LEFT INTO WITKOPEN R564. LEFT INTO CAMBRIDGE BUSINESS PARK, INTO CAMBRIDGE ROAD INTO PETER VALE, TURN RIGHT INTO PAULSHOF PROCEED TO UMHLANGA AVENUE, LEFT INTO WITKOPEN ROAD(R564), LEFT INTO RIVONIA ROAD, PROCEED TO LEEUKOP GOLF COURSE.RETURN TO LEEUKOP ROAD INTO THE SHOPPING CENTER, INTO RIVONIA ROAD, LEFT INTO WITKOPEN, LEFT INTO NANYUKI ROAD INT SUNNINGHILL BUSINNES PARK, BACK INTO NANYUKI ROAD INTO BOLLING AVENUE, INTO GALOR MANOR, RIGHT INTO GALOR MANOR SHOPPING CENTER, BACK INTO BOLLING ROAD, STRAIGHT INTO KRAMER VILLE CBD AREA, PROCEED TO CATHRINE STREET. INTO 5TH STREET TAXI RANK IN SANDTON.

- 7.1.1.5. JOHANNESBURG PARK CENTRAL TAXI RANK/JACK MINCER (Origin), SANDTON MAIN TAXI RANK @ 5TH STREET (Destination) - GPCOJATA0329(1001KS1001KU00051458)FROM JOHANNESBURG PARK CENTRAL TAXI RANK, LEFT INTO TWIST STREET, RIGHT CLARENDON PLACE, PROCEED TO LOUIS BOTHA, LEFT HOUGHTON DRIVE, PROCEED TO JOE SLOVO DRIVE TURN INTO RIGHT 2ND STREET, LEFT INTO WEST STREET, PROCEED INTO CENTRAL STREET, RIGHT INTO KRUGER STREET, LEFT INTO ATHOL OAKLANDS, VIA BERNAM, LEFT INTO CORLETT DRIVE, RIGHT INTO RUDD, VIA ILLOVO, INTO RIVONIA ROAD, LEFT INTO WITKOPPEN, INTO CAMBRIDGE ROAD IN PETERVALE. BACK TO SANDTON MAIN TAXI RANK AT 5TH STREET AND BACK IN THE SAME ROUTE IN REVERSE.
- 7.1.1.6. JOHANNESBURG PARK CENTRAL TAXI RANK/JACK MINCER (Origin), RANDBURG MAIN TAXI RANK @ HOMESTEAD ROAD (Destination) - GPCOJATA0325(1001KS1001L700051457)FROM JOHANNESBURG PARK CENTRAL TAXI RANK, LEFT INTO TWIST STREET PROCEED INTO EMPIRE ROAD, RIGHT INTO JAN SMUTS AVENUE, LEFT INTO RANDBURG TAXI RANK (OFF-LOAD), BACK INTO JAN SMUTS, RIGHT INTO HENDRICK VERWOERD DRIVE, LEFT INTO HOMESTEAD TAXI RANK (OFF-LOAD), BACK INTO HENDRICK VERWOERD INTO MAIN ROAD, TURN LEFT INTO WILLIAM NICOL, INTO SLOWNS SHOPPING CENTRE, BACK INTO WILLIAM NICOL, RIGHT INTO PETER PLACE, INTO HOMESTEAD TAXI RANK. RETURN WITH THE SAME ROUTE AS ABOVE
- 7.1.1.7. JOHANNESBURG PARK CENTRAL TAXI RANK/JACK MINCER (Origin), WATERFRONT/AVENTURA GOLF MAIN TAXI RANK (Destination) - GPCOJATA0318(1001KS1001L100051460)FROM JOHANNESBURG PARK CENTRAL TAXI RANK, LEFT INTO TWIST, PROCEED TO CLAREDON PLACE, PROCEED TO EMPIRE ROAD, RIGHT INTO JAN SMUTS, LEFT INTO REPUBLIC ROAD, LEFT INTO WATER FRONT SHOPPING CENTRE (AVENTURA GOLF MAIN TAXI RANK).

RETURN: THE SAME ROUTE IN REVERSE UP TO EMPIRE ROAD, RIGHT INTO CLAREDON PLACE, RIGHT INTO CLAIM STREET, RIGHT INTO PLEIN STREETINTO JACK MINCER TAXI RANK

7.1.1.8. JOHANNESBURG PARK CENTRAL TAXI RANK/JACK MINCER (Origin), BRYANSTON TEMPORARY ALLOCATED TAXI RANK (Destination) - GPCOJATA0317(1001KS1001L000051461)FROM JOHANNESBURG PARK CENTRAL TAXI RANK, TURN LEFT INTO TWIST STREET, INTO EMPIRE ROAD, RIGHT INTO JAN SMUTS AVENUE, RIGHT INTO WILLIAM NICOL HIGHWAY, INTO BRYANSTON SHOPPING CENTRE TEMPORARY ALLOCATED TAXI RANK AT CORNER HOBART ROAD AND WILLIAM NICOL HIGHWAY.

RETURN: INTO WILLIAM NICOL, VIA SILOWNS BACK INT WILLIAM NICOL, INTO JAN SMUTS, LEFT INTO EMPIRE, RIGHT INTO CLAIM STREET, AND RIGHT INTO PLEIN STREET INTO PARK CENTRAL.

7.1.1.9. ALEXANDRA MAIN TAXI RANK @ 15TH AVENUE (Origin), SANDTON MAIN TAXI RANK @ 5TH STREET (Destination) - GPCOJATA0331(1001KI1001KU00051436)FROM ALEXANDRA MAIN TAXI RANK @ 15TH AVENUE, TURN RIGHT INTO ROOSEVELDT, RIGHT INTO WATT STREET, INTO PAN AFRICA TAXI RANK, LEFT INTO 3RD STREET, TURN RIGHT INTO WATT STREET, LEFT INTO MAIN PRETORIA ROAD, TURN RIGHT ARKWRITE ROAD, PROCEED TO GRAYSTON DRIVE, TURN LEFT INTO KATHERINE STREET, TURN RIGHT INTO 5TH STREET TAXI RANK, LEFT INTO RIVONIA ROAD, TURN LEFT INTO WEST STREET, LEFT INTO GRAYSTON DRIVE, TURN RIGHT

INTO 11TH AVENUE IN BENMORE, PROCEED INTO PARKMORE BUS TAXI TERMINALS, PROCEED TO PARKMORE GARDEN, TURN RIGHT INTO OLYMPIA AVENUE, PROCEED INTO CALORAIN DRIVE, TURN LEFT INTO BALLYCLARE DRIVE, RIGHT INTO RIVER CLUB SHOPPING CEBTRE, BACK INTO COLORANE DRIVE, LEFT INTO SUMMIT DRIVE, INTO BRYANSTON, TURN RIGHT INTO RIVERSIDE SHOPPING CENTRE, BACK INTO BRYNSTON DRIVE, INTO BRYNSTON SHOPPING CENTRE, BACK INTO BRYSTON DRIVE, INTO SUMMIT DIVE. INTO MORNING SIDE SHOPPING CENTRE, LEFT INTO RIVONIA ROAD VI AMORNING SIDE MANOR, INO RIVONIA BOULEVARD, BACK TO RIVONIA ROAD, LEFT INTO 12TH AVENUE, INTO PETERVALE SHOPPING CETRE, BACK INTO RIVONIA ROAD, LEFT INTO WITKOPEN ROAD, TURN RIGHT INTO PAULSHOF, BACK INTO WITKOPEN ROAD, TURN LEFT IN WILLIAM NICOL INOT MONTECASINO BOULEVARD, BACK IN WILLIAM NICOL DRIVE, VIA SLOWNS SHOPPING CENTER, BACK INTO WILLIAM NICOL, LEFT INTO KING FISHER STREET, PROCEED INTO DOUGLAS SHOPPING CENTRE, BACK INTO WILLIAM NICOL, LEFT INTO FOURWAY SHOPPING CENTRE, BACK INTO WILLIAM NICOL VIA FOURWAYS GARDEN VIA LONEHILL SHOPPING CENTRE, BACK INTO MAIN ROAD, LEFT INTO WITKOPEN, LEFT INTO SUNNINGHILL BUSINESS PARK, TURN BACK WITH NANYUKA STREET INTO BOWLING STREET INTO GALOR MANOR, INTO GALOR MANOR SHOPPING CENTRE, LEFT INTO KELVIN DRIVE, INTO WOODMEAD SHOPPING CENTRE, LEFT INTO MAIN PRETORIA ROAD, INTO GIBSON DRIVE, INTO BARKLEY SHOPPING CENTRE, INTO KELVIN SHOPPING CENTRE, BACK INTO MAIN PRETORIA, INTO WOODLANDS DRIVE, LEFT INTO BOWLING STREET, INTO KRAMERVILLE CBD AREA, INTO CATHRINE STREET, **RIGHT INTO 5TH STREET TAXI RANK**

RETURN WITH THE SAME ROUTE AS ABOVE IN REVERSE

1) AOGPGP0110901 2) LJ KHOZA 6408065366089 3	3) 149 DEWALL STREET, BRACKENDOWNS, EKURHULENI, 1448 ALEXANDRA TAXI ASSOCIATION
 not available New OL 6) 	5) 1 x 14 (Seating) Gazette Number: GPGWR294(NEW APPL) (30 Jun 2017)

7.1.) Proposed List of Routes

7.1.1.) Minibus taxi-type service

7.1.1.1. ALEXANDRA MAIN TAXI RANK @ 15TH AVENUE (Origin), SANDTON MAIN TAXI RANK @ 5TH STREET (Destination) - GPCOJATA0331(1001KI1001KU00051436) FROM ALEXANDRA MAIN TAXI RANK @ 15TH AVENUE, TURN RIGHT INTO ROOSEVELDT, RIGHT INTO WATT STREET, INTO PAN AFRICA TAXI RANK, LEFT INTO 3RD STREET, TURN RIGHT INTO WATT STREET, LEFT INTO MAIN PRETORIA ROAD, TURN RIGHT ARKWRITE ROAD. PROCEED TO GRAYSTON DRIVE, TURN LEFT INTO KATHERINE STREET, TURN RIGHT INTO 5TH STREET TAXI RANK, LEFT INTO RIVONIA ROAD, TURN LEFT INTO WEST STREET, LEFT INTO GRAYSTON DRIVE, TURN RIGHT INTO 11TH AVENUE IN BENMORE, PROCEED INTO PARKMORE BUS TAXI TERMINALS, PROCEED TO PARKMORE GARDEN, TURN RIGHT INTO OLYMPIA AVENUE, PROCEED INTO CALORAIN DRIVE, TURN LEFT INTO BALLYCLARE DRIVE, RIGHT INTO RIVER CLUB SHOPPING CEBTRE, BACK INTO COLORANE DRIVE, LEFT INTO SUMMIT DRIVE, INTO BRYANSTON, TURN RIGHT INTO RIVERSIDE SHOPPING CENTRE, BACK INTO BRYNSTON DRIVE, INTO BRYNSTON SHOPPING CENTRE, BACK INTO BRYSTON DRIVE, INTO SUMMIT DIVE. INTO MORNING SIDE SHOPPING CENTRE, LEFT INTO RIVONIA ROAD VI AMORNING SIDE MANOR, INO RIVONIA BOULEVARD, BACK TO RIVONIA ROAD, LEFT INTO 12TH AVENUE, INTO PETERVALE SHOPPING CETRE, BACK INTO RIVONIA ROAD, LEFT INTO WITKOPEN ROAD, TURN RIGHT INTO PAULSHOF, BACK INTO WITKOPEN ROAD, TURN LEFT IN WILLIAM NICOL INOT MONTECASINO BOULEVARD, BACK IN WILLIAM NICOL DRIVE, VIA SLOWNS SHOPPING CENTER, BACK INTO WILLIAM NICOL, LEFT INTO KING FISHER STREET, PROCEED INTO DOUGLAS SHOPPING CENTRE, BACK INTO WILLIAM NICOL, LEFT INTO FOURWAY SHOPPING CENTRE, BACK INTO WILLIAM NICOL VIA FOURWAYS GARDEN VIA LONEHILL SHOPPING CENTRE, BACK INTO MAIN ROAD, LEFT INTO WITKOPEN, LEFT INTO SUNNINGHILL BUSINESS PARK, TURN BACK WITH NANYUKA STREET INTO BOWLING STREET INTO GALOR MANOR, INTO GALOR MANOR SHOPPING CENTRE, LEFT INTO KELVIN DRIVE, INTO WOODMEAD SHOPPING CENTRE, LEFT INTO MAIN PRETORIA ROAD, INTO GIBSON DRIVE, INTO BARKLEY SHOPPING CENTRE, INTO KELVIN SHOPPING CENTRE, BACK INTO MAIN PRETORIA, INTO WOODLANDS DRIVE, LEFT INTO BOWLING STREET, INTO KRAMERVILLE CBD AREA, INTO CATHRINE STREET, **RIGHT INTO 5TH STREET TAXI RANK**

RETURN WITH THE SAME ROUTE AS ABOVE IN REVERSE

7.1.1.2. JOHANNESBURG PARK CENTRAL TAXI RANK/JACK MINCER (Origin), WATERFRONT/AVENTURA GOLF MAIN TAXI RANK (Destination) - GPCOJATA0318(1001KS1001L100051460)FROM JOHANNESBURG PARK CENTRAL TAXI RANK, LEFT INTO TWIST, PROCEED TO CLAREDON PLACE, PROCEED TO EMPIRE ROAD, RIGHT INTO JAN SMUTS, LEFT INTO REPUBLIC ROAD, LEFT INTO WATER FRONT SHOPPING CENTRE (AVENTURA GOLF MAIN TAXI RANK).

RETURN: THE SAME ROUTE IN REVERSE UP TO EMPIRE ROAD, RIGHT INTO CLAREDON PLACE, RIGHT INTO CLAIM STREET, RIGHT INTO PLEIN STREETINTO JACK MINCER TAXI RANK

7.1.1.3. JOHANNESBURG PARK CENTRAL TAXI RANK/JACK MINCER (Origin), BRYANSTON TEMPORARY ALLOCATED TAXI RANK (Destination) - GPCOJATA0317(1001KS1001L000051461)FROM JOHANNESBURG PARK CENTRAL TAXI RANK, TURN LEFT INTO TWIST STREET, INTO EMPIRE ROAD, RIGHT INTO JAN SMUTS AVENUE, RIGHT INTO WILLIAM NICOL HIGHWAY, INTO BRYANSTON SHOPPING CENTRE TEMPORARY ALLOCATED TAXI RANK AT CORNER HOBART ROAD AND WILLIAM NICOL HIGHWAY.

RETURN: INTO WILLIAM NICOL, VIA SILOWNS BACK INT WILLIAM NICOL, INTO JAN SMUTS, LEFT INTO EMPIRE, RIGHT INTO CLAIM STREET, AND RIGHT INTO PLEIN STREET INTO PARK CENTRAL.

- 7.1.1.4. JOHANNESBURG PARK CENTRAL TAXI RANK/JACK MINCER (Origin), RANDBURG MAIN TAXI RANK @ HOMESTEAD ROAD (Destination) - GPCOJATA0325(1001KS1001L700051457)FROM JOHANNESBURG PARK CENTRAL TAXI RANK, LEFT INTO TWIST STREET PROCEED INTO EMPIRE ROAD, RIGHT INTO JAN SMUTS AVENUE, LEFT INTO RANDBURG TAXI RANK (OFF-LOAD), BACK INTO JAN SMUTS, RIGHT INTO HENDRICK VERWOERD DRIVE, LEFT INTO HOMESTEAD TAXI RANK (OFF-LOAD), BACK INTO HENDRICK VERWOERD INTO MAIN ROAD, TURN LEFT INTO WILLIAM NICOL, INTO SLOWNS SHOPPING CENTRE, BACK INTO WILLIAM NICOL, RIGHT INTO PETER PLACE, INTO HOMESTEAD TAXI RANK. RETURN WITH THE SAME ROUTE AS ABOVE
- 7.1.1.5. JOHANNESBURG PARK CENTRAL TAXI RANK/JACK MINCER (Origin), SANDTON MAIN TAXI RANK @ 5TH STREET (Destination) - GPCOJATA0329(1001KS1001KU00051458)FROM JOHANNESBURG PARK CENTRAL TAXI RANK, LEFT INTO TWIST STREET, RIGHT CLARENDON PLACE, PROCEED TO LOUIS BOTHA, LEFT HOUGHTON DRIVE, PROCEED TO JOE SLOVO DRIVE TURN INTO RIGHT 2ND STREET, LEFT INTO WEST STREET, PROCEED INTO CENTRAL STREET, RIGHT INTO KRUGER STREET, LEFT INTO ATHOL OAKLANDS, VIA BERNAM, LEFT INTO CORLETT DRIVE, RIGHT INTO RUDD, VIA ILLOVO, INTO RIVONIA ROAD, LEFT INTO WITKOPPEN, INTO CAMBRIDGE ROAD IN PETERVALE. BACK TO SANDTON MAIN TAXI RANK AT 5TH STREET AND BACK IN THE SAME ROUTE IN REVERSE.
- 7.1.1.6. JOHANNESBURG PARK CENTRAL TAXI RANK/JACK MINCER (Origin), FOURWAYS SHOPPING CENTRE MAIN TAXI RANK (Destination) - GPCOJATA0338(1001KS1001LE00051466)FROM JOHANNESBURG PARK CENTRAL TAXI RANK/ JACK MINCER, TURN LEFT INTO TWIST STREET, TURN RIGHT INTO CLAREDON PLACE, PROCEED TO LOUIS BOTHA AVENUE, TURN LEFT INTO HOUGHTON DRIVE, PROCEED TO JOE SLOVO DRIVE, INTO N1 NORTH, PROCEED TO BEN SCHOEMAN INTO ROODEPOORT HIGHWAY, TURN LEFT R511 WILLIAM NICOL DRIVE, TURN SLOWNS SHOPPING CENTER, BACK INTO WILLIAM NICOL, LEFT INTO KING FISCHER STREET, INTO DOUGLASDALE SHOPPING CENTRE, BACK INTO WILLIAM NICOL, TURN RIGHT INTO MONTE CASINO BULARVARD, INTO TAXI RANK AT MONTE CASINO (OFF-LOADING & PICK UP PASSENGERS), TURN LEFT INTO WITTENKOPEN ROAD, RIGHT INTO PINELOPE STREET, INTO FOURWAYS CROSSING SHOPPING CENTRE, LEFT INTO WILLIAM NICOL, INTO GRAIGAVON STREET, INTO FOURWAY SHOPPING CENTRE (OFF-LOADING PASSENGERS), PROCEED TO ROOS STREET, TURN RIGHT INTO URANIUM STREET, RIGHT INTO LONEHILL BULAVARD INTO LONHILLE SHOPPING CENTRE, INTO TAXI LOADING BAY,

RETURN JOURNEY:

TURN RIGHT INTO LONEHILLE BOULEVARD, TURN LEFT INTO MAIN ROAD LEFT INTO ZINNIA ROAD INTO CASTLE KAYALAMI. BACK INTO MAIN ROAD. TURN RIGHT INTO WITKOPPEN ROAD, RIGHT INTO WILLIAM NICOL, AND LEFT INTO GRAIGAVON INTO FOURWAYS TAXI RANK. BACK TO JOHANNESBURG USING THE SAME ROUTE.

7.1.1.7. RANDBURG MALL TAXI RANK @ JAN SMUTS & HENDRICK VERWOERD DRIVE (Origin), JOHANNESBURG PARK CENTRAL TAXI RANK/JACK MINCER (Destination) - GPCOJATA0340(1001L81001KS00051471)FROM RANDBURG MALL TAXI RANK AT JAN SMUTS AND HENDRICK VERWOERD AVENUES, TURN RIGHT INTO JAN SMUTS AVENUE, LEFT INTO WELLS AVENUE, PROCEED INTO MAIN AVENUE, RIGHT INTO 4TH AVENUE, PROCEED INTO 7TH AVENUE, LEFT INTO NEW TOWN AVENUE, VIA KILLARNEY, RIGHT INTO JOE SLOVO DRIVE, PROCEED INTO HOUGHTON DRIVE, RIGHT INTO LOUIS BOTHA AVENUE, TURN LEFT INTO CLAIM STREET, TURN RIGHT INTO PLEIN STREET INTO JACK MINCER/PARK CENTRAL TAXI RANK.

RETURN JOURNEY: LEFT INTO TWIST STREET, RIGHT INTO CLAREDON PLACE, THEN FOLLOW THE ROUTE AS ABOVE.

- 7.1.1.8. JOHANNESBURG PARK CENTRAL TAXI RANK/JACK MINCER (Origin), SANDTON MAIN TAXI RANK @ 5TH STREET (Destination) - GPCOJATA0328(1001KS1001KU00051467) FROM JOHANNESBURG PARK CENTRAL TAXI RANK/ JACK MINCER, TURN LEFT INTO TWIST, TURN RIGHT INTO CLARENDEN PLACE, PROCEED TO LOUIS BOTHA AVENUE, LEFT INTO HOUGHTON DRIVE INTO JOE SLOVO DRIVE, TURN RIGHT INTO NEWTON ROAD, TURN LEFT WEST STREET, PROCEED STRAIGHT INTO CENTRAL STREET. TURN RIGHT INTO PRETORIA STREET VIA OAKLANDS, LEFT INTO KRUGER STREET, TURN LEFT INTO ATHOL OAKLANDS ROADS VIA BERNAM, TURN LEFT INTO CENTRAL AVENUE, TURN RIGHT INTO RIVONIA ROAD. LEFT INTO SANDTON TAXI RANK, BACK INTO RIVONIA ROAD, TURN LEFT INTO GRAYSTON DRIVE, TURN RIGHT INTO 11TH STREET IN BENMORE. VIA PARKMORE BUS AND TAXI TERMINAL, PROCEED TO PARKMORE GARDERNS, TURN RIGHT INTO OLYMPIA AVENUE, PROCEED INTO COLERAINE DRIVE TURN LEFT INTO BALLYCLARE DRIVE, RIGHT INTO RIVER CLUB SHOPPING CETRE, LFET INTO COLERAINE DRIVE, TURN LEFT INTO SUMMIT DRIVE INTO RIVERSIDE SHOPING CENTRE, BACK INTO BRYNSTON DRIVE, BACK INTO SUMMIT DRIVE VIA MORNING SHOPPING CENTRE, PROCEED TO MORNING SIDE MANOR, BACK INTO RIVONIA ROAD, RIGHT INTO RIVONIA BOULERVARD, LEFT INTO 12TH STREET, PETER VALE BACK INTO RIVONIA ROAD, LEFT INTO WITKOPEN, R564, LEFT INTO CAMBRIDGE BUSINESS PARK, INTO CAMBRIDGE ROAD INTO PETER VALE, TURN RIGHT INTO PAULSHOF PROCEED TO UMHLANGA AVENUE, LEFT INTO WITKOPEN ROAD(R564), LEFT INTO RIVONIA ROAD, PROCEED TO LEEUKOP GOLF COURSE.RETURN TO LEEUKOP ROAD INTO THE SHOPPING CENTER, INTO RIVONIA ROAD, LEFT INTO WITKOPEN, LEFT INTO NANYUKI ROAD INT SUNNINGHILL BUSINNES PARK, BACK INTO NANYUKI ROAD INTO BOLLING AVENUE, INTO GALOR MANOR, RIGHT INTO GALOR MANOR SHOPPING CENTER, BACK INTO BOLLING ROAD, STRAIGHT INTO KRAMER VILLE CBD AREA, PROCEED TO CATHRINE STREET, INTO 5TH STREET TAXI RANK IN SANDTON.
- 7.1.1.9. ALEXANDRA MAIN TAXI RANK @ 15TH AVENUE (Origin), RANDBURG MAIN TAXI RANK @ HOMESTEAD AND HENDRICK VERWOERD DRIVE (Destination) - GPCOJATA0330(1001KI1001LA00051474)FROM 15TH AVENUE TAXI RANK, TURN RIGHT INTO ROOSEVELT, TURN RIGHT WATT STREET, INTO PAN AFRICA TAXI RANK, LEFT INTO 3RD STREET, RIGHT INTO WATT, LEFT INTO MAIN PRETORIA ROAD, TURN RIGHT ARKWRIGHT ROAD, PROCEED INTO KATHRINE STREET, PROCEED TO GRAYSTON DRIVE, TURN RIGHT INTO SANDTON DRIVE, TURN RIGHT INTO WILLIAM NICO, TURN LEFT REPUBLIC ROAD, TURN RIGHT JAN SMUTS AVENUE, LEFT INTO RANDBURG MALL TAXI RANK(OFF-LOAD & PICK- UP), LEFT INTO JAN SMUTS AVENUE, RIGHT INTO HENDRICK VERWOERD DRIVE, LEFT INTO HOMESTEAD TAXI RANK

RETURN: TURN LEFT INTO HENDRIK VERWORED DRIVE, RIGHT INTO PETER PLACE, LEFT INTO THE SHOPPING CENTER, RETURN TO HENDRIK VERWOERD DRIVE, LEFT INTO JAN SMUTS, RIGHT INTO RANBURG MALL TAXI RANK, PICK-UP, TRAVEL BACK WITH THE SAME ROUTE AS ABOVE.

1) AOGPGP0110911 2) LJ KHOZA 6408065366089 1	3) 149 DEWALL STREET, BRACKENDOWNS, EKURHULENI, 1448 ALEXANDRA TAXI ASSOCIATION
4) not available New OL6)	5) 1 x 14 (Seating) Gazette Number: GPGWR294(NEW APPL) (30 Jun 2017)

7.1.) Proposed List of Routes

7.1.1.) Minibus taxi-type service

7.1.1.1. ALEXANDRA MAIN TAXI RANK @ 15TH AVENUE (Origin), RANDBURG MAIN TAXI RANK @ HOMESTEAD AND HENDRICK VERWOERD DRIVE (Destination) - GPCOJATA0330(1001KI1001LA00051474)FROM 15TH AVENUE TAXI RANK, TURN RIGHT INTO ROOSEVELT, TURN RIGHT WATT STREET, INTO PAN AFRICA TAXI RANK, LEFT INTO 3RD STREET, RIGHT INTO WATT, LEFT INTO MAIN PRETORIA ROAD, TURN RIGHT ARKWRIGHT ROAD, PROCEED INTO KATHRINE STREET, PROCEED TO GRAYSTON DRIVE, TURN RIGHT INTO SANDTON DRIVE, TURN RIGHT INTO WILLIAM NICO, TURN LEFT REPUBLIC ROAD, TURN RIGHT JAN SMUTS AVENUE, LEFT INTO RANDBURG MALL TAXI RANK(OFF-LOAD & PICK- UP), LEFT INTO JAN SMUTS AVENUE, RIGHT INTO HENDRICK VERWOERD DRIVE, LEFT INTO HOMESTEAD TAXI RANK

RETURN: TURN LEFT INTO HENDRIK VERWORED DRIVE, RIGHT INTO PETER PLACE, LEFT INTO THE SHOPPING CENTER, RETURN TO HENDRIK VERWOERD DRIVE, LEFT INTO JAN SMUTS, RIGHT INTO RANBURG MALL TAXI RANK, PICK-UP, TRAVEL BACK WITH THE SAME ROUTE AS ABOVE.

7.1.1.2. ALEXANDRA MAIN TAXI RANK @ 15TH AVENUE (Origin), ALEXANDRA LOCAL OPERATIONS (Destination) -GPCOJATA0327(1001KI1001L900051483)FROM ALEXANDRA MAIN TAXI RANK AT 15TH AVENUE ALEXANDRA VIA THE FOLLOWING ROUTES TO PAN AFRICA: SELBOURNE STREET, INTO JOE NHLANHLA STREET, VASCO DA GAM, MALBORO, ROOSEVELT, EASTBANK, TSUTSUMANI VILLAGE AND LONDON ROAD, AND BACK INTO THE RANK AT 15TH AVENUE RANK, IN REVERSE. 7.1.1.3. JOHANNESBURG PARK CENTRAL TAXI RANK/JACK MINCER (Origin), FOURWAYS SHOPPING CENTRE MAIN TAXI RANK (Destination) - GPCOJATA0338(1001KS1001LE00051466)FROM JOHANNESBURG PARK CENTRAL TAXI RANK/ JACK MINCER, TURN LEFT INTO TWIST STREET, TURN RIGHT INTO CLAREDON PLACE, PROCEED TO LOUIS BOTHA AVENUE, TURN LEFT INTO HOUGHTON DRIVE, PROCEED TO JOE SLOVO DRIVE, INTO N1 NORTH, PROCEED TO BEN SCHOEMAN INTO ROODEPOORT HIGHWAY, TURN LEFT R511 WILLIAM NICOL DRIVE, TURN SLOWNS SHOPPING CENTER, BACK INTO WILLIAM NICOL, LEFT INTO KING FISCHER STREET, INTO DOUGLASDALE SHOPPING CENTRE, BACK INTO WILLIAM NICOL, TURN RIGHT INTO MONTE CASINO BULARVARD, INTO TAXI RANK AT MONTE CASINO (OFF-LOADING & PICK UP PASSENGERS), TURN LEFT INTO WITTENKOPEN ROAD, RIGHT INTO PINELOPE STREET, INTO FOURWAYS CROSSING SHOPPING CENTRE, LEFT INTO WILLIAM NICOL, INTO GRAIGAVON STREET, INTO FOURWAY SHOPPING CENTRE, DASSENGERS), PROCEED TO ROOS STREET, TURN RIGHT INTO URANIUM STREET, RIGHT INTO LONEHILL BULAVARD INTO LONHILLE SHOPPING CENTRE, INTO TAXI LOADING BAY,

RETURN JOURNEY:

TURN RIGHT INTO LONEHILLE BOULEVARD, TURN LEFT INTO MAIN ROAD LEFT INTO ZINNIA ROAD INTO CASTLE KAYALAMI. BACK INTO MAIN ROAD. TURN RIGHT INTO WITKOPPEN ROAD, RIGHT INTO WILLIAM NICOL, AND LEFT INTO GRAIGAVON INTO FOURWAYS TAXI RANK. BACK TO JOHANNESBURG USING THE SAME ROUTE.

7.1.1.4. RANDBURG MALL TAXI RANK @ JAN SMUTS & HENDRICK VERWOERD DRIVE (Origin), JOHANNESBURG PARK CENTRAL TAXI RANK/JACK MINCER (Destination) - GPCOJATA0340(1001L81001KS00051471)FROM RANDBURG MALL TAXI RANK AT JAN SMUTS AND HENDRICK VERWOERD AVENUES, TURN RIGHT INTO JAN SMUTS AVENUE, LEFT INTO WELLS AVENUE, PROCEED INTO MAIN AVENUE, RIGHT INTO 4TH AVENUE, PROCEED INTO 7TH AVENUE, LEFT INTO NEW TOWN AVENUE, VIA KILLARNEY, RIGHT INTO JOE SLOVO DRIVE, PROCEED INTO HOUGHTON DRIVE, RIGHT INTO LOUIS BOTHA AVENUE, TURN LEFT INTO CLAIM STREET, TURN RIGHT INTO PLEIN STREET INTO JACK MINCER/PARK CENTRAL TAXI RANK.

RETURN JOURNEY: LEFT INTO TWIST STREET, RIGHT INTO CLAREDON PLACE, THEN FOLLOW THE ROUTE AS ABOVE.

- 7.1.1.5. JOHANNESBURG PARK CENTRAL TAXI RANK/JACK MINCER (Origin), RANDBURG MAIN TAXI RANK @ HOMESTEAD ROAD (Destination) - GPCOJATA0325(1001KS1001L700051457)FROM JOHANNESBURG PARK CENTRAL TAXI RANK, LEFT INTO TWIST STREET PROCEED INTO EMPIRE ROAD, RIGHT INTO JAN SMUTS AVENUE, LEFT INTO RANDBURG TAXI RANK (OFF-LOAD), BACK INTO JAN SMUTS, RIGHT INTO HENDRICK VERWOERD DRIVE, LEFT INTO HOMESTEAD TAXI RANK (OFF-LOAD), BACK INTO HENDRICK VERWOERD INTO MAIN ROAD, TURN LEFT INTO WILLIAM NICOL, INTO SLOWNS SHOPPING CENTRE, BACK INTO WILLIAM NICOL, RIGHT INTO PETER PLACE, INTO HOMESTEAD TAXI RANK. RETURN WITH THE SAME ROUTE AS ABOVE
- 7.1.1.6. JOHANNESBURG PARK CENTRAL TAXI RANK/JACK MINCER (Origin), WATERFRONT/AVENTURA GOLF MAIN TAXI RANK (Destination) - GPCOJATA0318(1001KS1001L100051460)FROM JOHANNESBURG PARK CENTRAL TAXI RANK, LEFT INTO TWIST, PROCEED TO CLAREDON PLACE, PROCEED TO EMPIRE ROAD, RIGHT INTO JAN SMUTS, LEFT INTO REPUBLIC ROAD, LEFT INTO WATER FRONT SHOPPING CENTRE (AVENTURA GOLF MAIN TAXI RANK).

RETURN: THE SAME ROUTE IN REVERSE UP TO EMPIRE ROAD, RIGHT INTO CLAREDON PLACE, RIGHT INTO CLAIM STREET, RIGHT INTO PLEIN STREETINTO JACK MINCER TAXI RANK

7.1.1.7. JOHANNESBURG PARK CENTRAL TAXI RANK/JACK MINCER (Origin), BRYANSTON TEMPORARY ALLOCATED TAXI RANK (Destination) - GPCOJATA0317(1001KS1001L000051461)FROM JOHANNESBURG PARK CENTRAL TAXI RANK, TURN LEFT INTO TWIST STREET, INTO EMPIRE ROAD, RIGHT INTO JAN SMUTS AVENUE, RIGHT INTO WILLIAM NICOL HIGHWAY, INTO BRYANSTON SHOPPING CENTRE TEMPORARY ALLOCATED TAXI RANK AT CORNER HOBART ROAD AND WILLIAM NICOL HIGHWAY.

RETURN: INTO WILLIAM NICOL, VIA SILOWNS BACK INT WILLIAM NICOL, INTO JAN SMUTS, LEFT INTO EMPIRE, RIGHT INTO CLAIM STREET, AND RIGHT INTO PLEIN STREET INTO PARK CENTRAL.

3) 44 WHITNEY GARDENS, BRAMLEYVIEW, JOHANNESBURG, 2090 ALEXANDRA TAXI

2017)

GPGWR294(NEW APPL) (30 Jun

ASSOCIATION 5) 1 x 14 (Seating)

Gazette Number:

- 1) AOGPGP0110959 2) TT LISHI 5910185837080 0
- 4) not available New OL
- 6)
- 7.1.) Proposed List of Routes
- 7.1.1.) Minibus taxi-type service
- 7.1.1.1. ALEXANDRA MAIN TAXI RANK @ 15TH AVENUE (Origin), GATEWAY/CENTURION MAIN TAXI RANK (Destination) -GPCOJATA0304(1001KI1001KM10051481)FROM ALEXANDRA MAIN TAXI RANK AT 15TH AVENUE, TURN RIGHT INTO ROOSEVELDT, TURN LEFT INTO WATT STREET, VIA PAN AFRICA TAXI RANK, TURN RIGHT INTO MAIN PRETORIA ROAD VIA HALFWAY HOUSE TAXI RANK TURN INTO MAIN PRETORIA ROAD, TURN RIGHT INTO BRAKFONTEIN ROAD OFF-LOAD PROCEED INTO HIGHVELD CBD AREA, BACK INTO OLD JOHANESSBURG ROAD, TURN RIGHT INTO ROOIHUISKRAAL AVENUE, TURN INTO SHOPPING COMPLEX IN CENTURION, BACK TO OLD JOHANNESBURG ROAD TURN RIGHT INTO SAREL BAARD STREET (M25), (OFF LOAD AND PICK UP AT VICKI DRIVE CICULAR), BACK TO SAREL BAARD STREET (M25), BACK TO OLD JOHANESSBURG ROAD (101), RIGHT INTO LENCHEN-AVENUE, PROCEED INTO LENCHEN-AVENUE NORTH, INTO SUID STREET, LEFT INTO THE EXISTING TAXI RANK IN CENTURION AND RETURN VIA THE SAME ROUTE IN REVERSE.
- 7.1.1.2. ALEXANDRA MAIN TAXI RANK @ 15TH AVENUE (Origin), ALEXANDRA LOCAL OPERATIONS (Destination) -GPCOJATA0327(1001KI1001L900051483)FROM ALEXANDRA MAIN TAXI RANK AT 15TH AVENUE ALEXANDRA VIA THE FOLLOWING ROUTES TO PAN AFRICA: SELBOURNE STREET, INTO JOE NHLANHLA STREET, VASCO DA GAM, MALBORO, ROOSEVELT, EASTBANK, TSUTSUMANI VILLAGE AND LONDON ROAD, AND BACK INTO THE RANK AT 15TH AVENUE RANK, IN REVERSE.
- 7.1.1.3. ALEXANDRA MAIN TAXI RANK @ 15TH AVENUE (Origin), RIET-GAT TAXI RANK (MABOPANE) (Destination) -GPCOJATA0301(1001KI1001KJ10051486)FROM ALEXANDRA MAIN TAXI RANK AT 15TH AVENUE, RIGHT INTO ROOSEVELT, INTO WATT STREET, VIA PAN AFRICA TAXI RANK, BACK TO INTO MAIN PRETORIA ROAD VIA HALFWAY HOUSE INTO OLD JOHANNESBURG ROAD VIA VALHALLA AND VOORTREKKER HOOGTE INTO POTGIETER STREET. TURN LEFT INTO BLOED STREET, TURN RIGHT INTO D.F MALAN DRIVE WEST, LEFT INTO R80, LEFT CURVE AND PROCEED STRAIGHT INTO R80, TURN RIGHT INTO MABOPANE STATION INTO RIET-GAT TAXI RANK, RETURN VIA THE SAME ROUTE IN REVERSE.
- 7.1.1.4. ALEXANDRA MAIN TAXI RANK @ 15TH AVENUE (Origin), BELLE OMBRE BUS AND TAXI TERMINUS (Destination) -GPCOJATA0302(1001KI1001KK10051487)FROM ALEXANDRA MAIN TAXI RANK AT 15TH AVENUE, TURN RIGHT INTO ROOSEVELDT STREET, INTO WATT STREET, VIA PAN AFRICA TAXI RANK, BACK INTO WATT STREET, TURN LEFT INTO MAIN PRETORIA ROAD VIA HALFWAY HOUSE, INTO OLD JOHANESSBURG ROAD VIA VALHALLA, VIA VOORTREKKER HOOGTE INTO POTGIETER STREET, TURN RIGHT INTO SCHUBART STREET, INTO BELLE OMBRE BUS AND TAXI TERMINUS, RETURN VIA SCHUBART STREET, TURN RIGHT INTO STRUBEN STREET, TURN RIGHT INTO POTGIETER STREET AND RETURN VIA THE SAME ROUTE IN REVERSE.
- 7.1.1.5. SANDTON MAIN TAXI RANK @ 5TH STREET (Origin), BELLE OMBRE BUS AND TAXI TERMINUS (Destination) -GPCOJATA0311(1001KU1001KK10051472)FROM SANDTON MAIN TAXI RANK AT 5TH STREET, INTO KATHRINE STREET TURN RIGHT INTO MARLBORO DRIVE, TURN LEFT INTO N1 NORTH PROCEED INTO POTGIETER STREET, INTO BELLE OMBRE TAXI AND BUS AND TERMINALS.

RETURN JOURNEY : INTO SCHUBART AND INTO N1 NO SOUTH, TURN LEFT INTO ROODEPOORT HIGHWAY, TURN LEFT INTO RIVONIA OFF-RAMP INTO RIVONIA ROAD VIA RIVONIA MORNING SIDE , TURN RIGHT INTO SANDTON TAXI RANK.

7.1.1.6. MIDRAND MAIN TAXI RANK @ HALFWAY HOUSE (Origin), BELLE OMBRE BUS AND TAXI TERMINUS (Destination) -GPCOJATA0307(1001KN1001KK10051469)FROM MIDRAND MAIN TAXI RANK, TURN RIGHT INTO MAIN STREET, TURN RIGHT INTO PRETORIA MAIN ROAD, TURN RIGHT INTO BRAKFONTEIN ROAD, PROCEED TO HIGHVELD CBD AREA, BACK INTO OLD JOHANNESBURG ROAD, TURN RIGHT INTO ROOIHUISKRAAL INTO THE SHOPPING COMPLEX, BACK INTO OLD JOHANNESBURG ROAD, VIA VALHALLA, PROCEED TO VOORTREKKER HOOGTE, INTO POTGIETER STREET, INTO BELLE OMBRE TAXI AND BUS TERMINALS. RETURN JOURNEY INTO SCHUBART STREET INTO THE SAME ROUTE DESCRIBED ABOVE.

7.1.1.7. MIDRAND MAIN TAXI RANK @ HALFWAY HOUSE (Origin), RIET-GAT TAXI RANK (MABOPANE) (Destination) -

GPCOJATA0333(1001KN1001KJ10051470)FROM MIDRAND TAXI RANK, LOAD, TURN RIGHT INTO SOUTH STREET, IURN RIGHT INTO OLD PRETORIA MAIN ROAD, PROCEED STRAIGHT INTO VALLALA VOORTREKKER HOOGTER, PROCEED STRAIGHT INTO POTGIETER STREET, TURN LEFT BLOED STREET, TURN RIGHT INTO DF MALAN DRIVE WEST, TURN LEFT INTO R80 (MABOPANE HIGHWAY), PROCEED AND TURN LEFT INTO MABOPANE STATION REITGAT TAXI RANK, DROP OFF AND LOAD

- 7.1.1.8. ALEXANDRA MAIN TAXI RANK @ 15TH AVENUE (Origin), REEDS SHOPPING CENTRE IN ROOIHUISKRAAL (Destination) - GPCOJATA0303(1001KI1001KL10051454)FROM ALEXANDRA MAIN TAXI RANK AT 15TH AVENUE, TURN RIGHT INTO ROOSEVELT, TURN LEFT INTO WATT STREET VIA PAN AFRICA TAXI RANK, BACK INTO WATT STREET, TURN RIGHT INTO MAIN PRETORIA ROAD, TURN LEFT INTO MALBORO AVENUE, TURN RIGHT INTO N1 NORTH, TURN LEFT INTO ROOI HUISKRAAL OFF RAMP (121) OLD JOHANNESBURG ROAD (R101), TURN LEFT INTO UITSIG AVENUE, TURN LEFT INTO ROOI HUISKRAAL AVENUE, THE REEDS MALL TAXI RANK AND RETURN VIA THE SAME ROUTE IN REVERSE.
- 7.1.1.9. MIDRAND MAIN TAXI RANK @ HALFWAY HOUSE (Origin), CENTURION TAXI RANK (Destination) -GPCOJATA0305(1001KN1001KT10051455)FROM HALFWAY TAXI RANK, RIGHT INTO OLD PRETORIA MAIN ROAD , RIGHT INTO BRAKFONTEIN ROAD, BACK INTO OLD JOHANNESBURG ROAD (R101), RIGHT INTO ROOIHUISKRAAL AVENUE INTO SHOPPING CENTRE , BACK INTO OLD JOHANNESBURG ROAD, RIGHT INTO SAREL BAARD STREET (M25), DROP OFF AND PICK UP AT VICKI DRIVE (CICULAR), BACK INTO SAREL STREET (M25), RIGHT INTO OLD JOHANNESBURG ROAD (R101), RIGHT INTO LENCHEN-AVENUE, PROCCED INTO LENCHEN-AVENUE NORTH, PROCEED INTO SUID STREET, LEFT INTO THE BUS AND TAXI TERMINAL IN CENTURION AND RETURN VIA THE SAME ROUTE IN REVERSE.
- 7.1.1.1 JOHANNESBURG PARK CENTRAL TAXI RANK/JACK MINCER (Origin), CENTURION TAXI RANK (Destination) -GPCOJATA0310(1001KS1001KT10051459)FROM JOHANNESBURG PARK CENTRAL TAXI RANK, LEFT INTO TWIST STREET,TURN RIGHT CLARENDON PLACE, PROCEED INTO LOUIS BOTHA AVENUE, LEFT INTO HOUGHTON DRIVE, PROCEED TO JOE SLOVO DRIVE PROCEED INTO N1 NORTH, RIGHT INTO OLIFANTSFONTEIN OFF RAMP, LEFT INTO OLD PRETORIA ROAD, RIGHT BRAKFONTEIN ROAD, PROCEED INTO HIGHVELD CBD AREA, BACK INTO OLD PRETORIA ROAD, BACK INTO OLD JOHANESSBURG ROAD,RIGHT INTO ROOIHUIS KRAAL AVE INTO THE SHOPPING COMPLEX, BACK INTO OLD JOHANNESBURG ROAD R101, RIGHT INTO SAREL BAAND STREET, M25,PROCEED VICKI DRIVE (CICULAR), SAREL STREET (M25),RIGHT INTO OLD JOHANESSBURG ROAD, (R101), RIGHT INTO LENCHEN AVENUE, NORTH, SUID STREET, TO CENTURION EXISTING TAXI RANK AND RETURN VIA THE SAME ROUTE.

1) AOGPGP0110959 2) TT LISHI 5910185837080 1	3) 44 WHITNEY GARDENS, BRAMLEYVIEW, JOHANNESBURG, 2090 ALEXANDRA TAXI ASSOCIATION
4) not available New OL6)	5) 1 x 14 (Seating) Gazette Number: GPGWR294(NEW APPL) (30 Jun 2017)

- 7.1.) Proposed List of Routes
- 7.1.1.) Minibus taxi-type service
- 7.1.1.1. JOHANNESBURG PARK CENTRAL TAXI RANK/JACK MINCER (Origin), CENTURION TAXI RANK (Destination) -GPCOJATA0310(1001KS1001KT10051459)FROM JOHANNESBURG PARK CENTRAL TAXI RANK, LEFT INTO TWIST STREET, TURN RIGHT CLARENDON PLACE, PROCEED INTO LOUIS BOTHA AVENUE, LEFT INTO HOUGHTON DRIVE, PROCEED TO JOE SLOVO DRIVE PROCEED INTO N1 NORTH, RIGHT INTO OLIFANTSFONTEIN OFF RAMP, LEFT INTO OLD PRETORIA ROAD, RIGHT BRAKFONTEIN ROAD, PROCEED INTO HIGHVELD CBD AREA, BACK INTO OLD PRETORIA ROAD, BACK INTO OLD JOHANESSBURG ROAD, RIGHT INTO ROOIHUIS KRAAL AVE INTO THE SHOPPING COMPLEX, BACK INTO OLD JOHANNESBURG ROAD R101, RIGHT INTO SAREL BAAND STREET, M25,PROCEED VICKI DRIVE (CICULAR), SAREL STREET (M25),RIGHT INTO OLD JOHANESSBURG ROAD, (R101), RIGHT INTO LENCHEN AVENUE, NORTH, SUID STREET, TO CENTURION EXISTING TAXI RANK AND RETURN VIA THE SAME ROUTE.
- 7.1.1.2. ALEXANDRA MAIN TAXI RANK @ 15TH AVENUE (Origin), REEDS SHOPPING CENTRE IN ROOIHUISKRAAL (Destination) - GPCOJATA0303(1001KI1001KL10051454)FROM ALEXANDRA MAIN TAXI RANK AT 15TH AVENUE, TURN RIGHT INTO ROOSEVELT, TURN LEFT INTO WATT STREET VIA PAN AFRICA TAXI RANK, BACK INTO

WATT STREET, TURN RIGHT INTO MAIN PRETORIA ROAD, TURN LEFT INTO MALBORO AVENUE, TURN RIGHT INTO N1 NORTH, TURN LEFT INTO ROOI HUISKRAAL OFF RAMP (121) OLD JOHANNESBURG ROAD (R101), TURN LEFT INTO UITSIG AVENUE, TURN LEFT INTO ROOI HUISKRAAL AVENUE, THE REEDS MALL TAXI RANK AND RETURN VIA THE SAME ROUTE IN REVERSE.

- 7.1.1.3. MIDRAND MAIN TAXI RANK @ HALFWAY HOUSE (Origin), CENTURION TAXI RANK (Destination) -GPCOJATA0305(1001KN1001KT10051455)FROM HALFWAY TAXI RANK, RIGHT INTO OLD PRETORIA MAIN ROAD , RIGHT INTO BRAKFONTEIN ROAD, BACK INTO OLD JOHANNESBURG ROAD (R101), RIGHT INTO ROOIHUISKRAAL AVENUE INTO SHOPPING CENTRE , BACK INTO OLD JOHANNESBURG ROAD, RIGHT INTO SAREL BAARD STREET (M25), DROP OFF AND PICK UP AT VICKI DRIVE (CICULAR), BACK INTO SAREL STREET (M25), RIGHT INTO OLD JOHANNESBURG ROAD (R101), RIGHT INTO LENCHEN-AVENUE, PROCCED INTO LENCHEN-AVENUE NORTH, PROCEED INTO SUID STREET, LEFT INTO THE BUS AND TAXI TERMINAL IN CENTURION AND RETURN VIA THE SAME ROUTE IN REVERSE.
- 7.1.1.4. MIDRAND MAIN TAXI RANK @ HALFWAY HOUSE (Origin), BELLE OMBRE BUS AND TAXI TERMINUS (Destination) -GPCOJATA0307(1001KN1001KK10051469)FROM MIDRAND MAIN TAXI RANK, TURN RIGHT INTO MAIN STREET, TURN RIGHT INTO PRETORIA MAIN ROAD, TURN RIGHT INTO BRAKFONTEIN ROAD, PROCEED TO HIGHVELD CBD AREA, BACK INTO OLD JOHANNESBURG ROAD, TURN RIGHT INTO ROOIHUISKRAAL INTO THE SHOPPING COMPLEX, BACK INTO OLD JOHANNESBURG ROAD, VIA VALHALLA, PROCEED TO VOORTREKKER HOOGTE, INTO POTGIETER STREET, INTO BELLE OMBRE TAXI AND BUS TERMINALS. RETURN JOURNEY INTO SCHUBART STREET INTO THE SAME ROUTE DESCRIBED ABOVE.
- 7.1.1.5. MIDRAND MAIN TAXI RANK @ HALFWAY HOUSE (Origin), RIET-GAT TAXI RANK (MABOPANE) (Destination) -GPCOJATA0333(1001KN1001KJ10051470)FROM MIDRAND TAXI RANK, LOAD, TURN RIGHT INTO SOUTH STREET, tURN RIGHT INTO OLD PRETORIA MAIN ROAD, PROCEED STRAIGHT INTO VALLALA VOORTREKKER HOOGTER, PROCEED STRAIGHT INTO POTGIETER STREET, TURN LEFT BLOED STREET, TURN RIGHT INTO DF MALAN DRIVE WEST, TURN LEFT INTO R80 (MABOPANE HIGHWAY), PROCEED AND TURN LEFT INTO MABOPANE STATION REITGAT TAXI RANK, DROP OFF AND LOAD
- 7.1.1.6. SANDTON MAIN TAXI RANK @ 5TH STREET (Origin), BELLE OMBRE BUS AND TAXI TERMINUS (Destination) -GPCOJATA0311(1001KU1001KK10051472)FROM SANDTON MAIN TAXI RANK AT 5TH STREET, INTO KATHRINE STREET TURN RIGHT INTO MARLBORO DRIVE, TURN LEFT INTO N1 NORTH PROCEED INTO POTGIETER STREET, INTO BELLE OMBRE TAXI AND BUS AND TERMINALS.

RETURN JOURNEY : INTO SCHUBART AND INTO N1 NO SOUTH, TURN LEFT INTO ROODEPOORT HIGHWAY, TURN LEFT INTO RIVONIA OFF-RAMP INTO RIVONIA ROAD VIA RIVONIA MORNING SIDE , TURN RIGHT INTO SANDTON TAXI RANK.

- 7.1.1.7. ALEXANDRA MAIN TAXI RANK @ 15TH AVENUE (Origin), GATEWAY/CENTURION MAIN TAXI RANK (Destination) -GPCOJATA0304(1001KI1001KM10051481)FROM ALEXANDRA MAIN TAXI RANK AT 15TH AVENUE, TURN RIGHT INTO ROOSEVELDT, TURN LEFT INTO WATT STREET, VIA PAN AFRICA TAXI RANK, TURN RIGHT INTO MAIN PRETORIA ROAD VIA HALFWAY HOUSE TAXI RANK TURN INTO MAIN PRETORIA ROAD, TURN RIGHT INTO BRAKFONTEIN ROAD OFF-LOAD PROCEED INTO HIGHVELD CBD AREA, BACK INTO OLD JOHANESSBURG ROAD, TURN RIGHT INTO ROOIHUISKRAAL AVENUE, TURN INTO SHOPPING COMPLEX IN CENTURION, BACK TO OLD JOHANNESBURG ROAD TURN RIGHT INTO AT VICKI DRIVE CICULAR), BACK TO SAREL BAARD STREET (M25), BACK TO OLD JOHANESSBURG ROAD (101), RIGHT INTO LENCHEN-AVENUE, PROCEED INTO LENCHEN-AVENUE NORTH, INTO SUID STREET, LEFT INTO THE EXISTING TAXI RANK IN CENTURION AND RETURN VIA THE SAME ROUTE IN REVERSE.
- 7.1.1.8. ALEXANDRA MAIN TAXI RANK @ 15TH AVENUE (Origin), ALEXANDRA LOCAL OPERATIONS (Destination) -GPCOJATA0327(1001KI1001L900051483)FROM ALEXANDRA MAIN TAXI RANK AT 15TH AVENUE ALEXANDRA VIA THE FOLLOWING ROUTES TO PAN AFRICA: SELBOURNE STREET, INTO JOE NHLANHLA STREET, VASCO DA GAM, MALBORO, ROOSEVELT, EASTBANK, TSUTSUMANI VILLAGE AND LONDON ROAD, AND BACK INTO THE RANK AT 15TH AVENUE RANK, IN REVERSE.
- 7.1.1.9. ALEXANDRA MAIN TAXI RANK @ 15TH AVENUE (Origin), RIET-GAT TAXI RANK (MABOPANE) (Destination) -

GPCOJATA0301(1001KI1001KJ10051486)FROM ALEXANDRA MAIN TAXI RANK AT 15TH AVENUE, RIGHT INTO ROOSEVELT, INTO WATT STREET, VIA PAN AFRICA TAXI RANK, BACK TO INTO MAIN PRETORIA ROAD VIA HALFWAY HOUSE INTO OLD JOHANNESBURG ROAD VIA VALHALLA AND VOORTREKKER HOOGTE INTO POTGIETER STREET. TURN LEFT INTO BLOED STREET, TURN RIGHT INTO D.F MALAN DRIVE WEST, LEFT INTO R80, LEFT CURVE AND PROCEED STRAIGHT INTO R80, TURN RIGHT INTO MABOPANE STATION INTO RIET-GAT TAXI RANK, RETURN VIA THE SAME ROUTE IN REVERSE.

7.1.1.1 ALEXANDRA MAIN TAXI RANK @ 15TH AVENUE (Origin), BELLE OMBRE BUS AND TAXI TERMINUS (Destination) -GPCOJATA0302(1001KI1001KK10051487)FROM ALEXANDRA MAIN TAXI RANK AT 15TH AVENUE, TURN RIGHT INTO ROOSEVELDT STREET, INTO WATT STREET, VIA PAN AFRICA TAXI RANK, BACK INTO WATT STREET, TURN LEFT INTO MAIN PRETORIA ROAD VIA HALFWAY HOUSE, INTO OLD JOHANESSBURG ROAD VIA VALHALLA, VIA VOORTREKKER HOOGTE INTO POTGIETER STREET, TURN RIGHT INTO SCHUBART STREET, INTO BELLE OMBRE BUS AND TAXI TERMINUS, RETURN VIA SCHUBART STREET, TURN RIGHT INTO STRUBEN STREET, TURN RIGHT INTO POTGIETER STREET AND RETURN VIA THE SAME ROUTE IN REVERSE.

1) AOGPGP0110959 2) TT LISHI 5910185837080 2	 44 WHITNEY GARDENS, BRAMLEYVIEW, JOHANNESBURG, 2090 ALEXANDRA TAXI ASSOCIATION
4) not available New OL	5) 1 x 14 (Seating)
6)	Gazette Number: GPGWR294(NEW APPL) (30 Jun 2017)

7.1.) Proposed List of Routes

- 7.1.1.) Minibus taxi-type service
- 7.1.1.1. ALEXANDRA MAIN TAXI RANK @ 15TH AVENUE (Origin), REEDS SHOPPING CENTRE IN ROOIHUISKRAAL (Destination) - GPCOJATA0303(1001KI1001KL10051454)FROM ALEXANDRA MAIN TAXI RANK AT 15TH AVENUE, TURN RIGHT INTO ROOSEVELT, TURN LEFT INTO WATT STREET VIA PAN AFRICA TAXI RANK, BACK INTO WATT STREET, TURN RIGHT INTO MAIN PRETORIA ROAD, TURN LEFT INTO MALBORO AVENUE, TURN RIGHT INTO N1 NORTH, TURN LEFT INTO ROOI HUISKRAAL OFF RAMP (121) OLD JOHANNESBURG ROAD (R101), TURN LEFT INTO UITSIG AVENUE, TURN LEFT INTO ROOI HUISKRAAL AVENUE, THE REEDS MALL TAXI RANK AND RETURN VIA THE SAME ROUTE IN REVERSE.
- 7.1.1.2. MIDRAND MAIN TAXI RANK @ HALFWAY HOUSE (Origin), CENTURION TAXI RANK (Destination) -GPCOJATA0305(1001KN1001KT10051455)FROM HALFWAY TAXI RANK, RIGHT INTO OLD PRETORIA MAIN ROAD , RIGHT INTO BRAKFONTEIN ROAD, BACK INTO OLD JOHANNESBURG ROAD (R101), RIGHT INTO ROOIHUISKRAAL AVENUE INTO SHOPPING CENTRE , BACK INTO OLD JOHANNESBURG ROAD, RIGHT INTO SAREL BAARD STREET (M25), DROP OFF AND PICK UP AT VICKI DRIVE (CICULAR), BACK INTO SAREL STREET (M25), RIGHT INTO OLD JOHANNESBURG ROAD (R101), RIGHT INTO LENCHEN-AVENUE, PROCCED INTO LENCHEN-AVENUE NORTH, PROCEED INTO SUID STREET, LEFT INTO THE BUS AND TAXI TERMINAL IN CENTURION AND RETURN VIA THE SAME ROUTE IN REVERSE.
- 7.1.1.3. JOHANNESBURG PARK CENTRAL TAXI RANK/JACK MINCER (Origin), CENTURION TAXI RANK (Destination) -GPCOJATA0310(1001KS1001KT10051459)FROM JOHANNESBURG PARK CENTRAL TAXI RANK, LEFT INTO TWIST STREET, TURN RIGHT CLARENDON PLACE, PROCEED INTO LOUIS BOTHA AVENUE, LEFT INTO HOUGHTON DRIVE, PROCEED TO JOE SLOVO DRIVE PROCEED INTO N1 NORTH, RIGHT INTO OLIFANTSFONTEIN OFF RAMP, LEFT INTO OLD PRETORIA ROAD, RIGHT BRAKFONTEIN ROAD, PROCEED INTO HIGHVELD CBD AREA, BACK INTO OLD PRETORIA ROAD, BACK INTO OLD JOHANESSBURG ROAD, RIGHT INTO ROOIHUIS KRAAL AVE INTO THE SHOPPING COMPLEX, BACK INTO OLD JOHANNESBURG ROAD R101, RIGHT INTO SAREL BAAND STREET, M25,PROCEED VICKI DRIVE (CICULAR), SAREL STREET (M25),RIGHT INTO OLD JOHANESSBURG ROAD, (R101), RIGHT INTO LENCHEN AVENUE, NORTH, SUID STREET, TO CENTURION EXISTING TAXI RANK AND RETURN VIA THE SAME ROUTE.
- 7.1.1.4. MIDRAND MAIN TAXI RANK @ HALFWAY HOUSE (Origin), BELLE OMBRE BUS AND TAXI TERMINUS (Destination) -GPCOJATA0307(1001KN1001KK10051469)FROM MIDRAND MAIN TAXI RANK, TURN RIGHT INTO MAIN STREET, TURN RIGHT INTO PRETORIA MAIN ROAD, TURN RIGHT INTO BRAKFONTEIN ROAD, PROCEED TO HIGHVELD CBD AREA, BACK INTO OLD JOHANNESBURG ROAD, TURN RIGHT INTO ROOIHUISKRAAL INTO THE SHOPPING

COMPLEX, BACK INTO OLD JOHANNESBURG ROAD, VIA VALHALLA, PROCEED TO VOORTREKKER HOOGTE, INTO POTGIETER STREET, INTO BELLE OMBRE TAXI AND BUS TERMINALS. RETURN JOURNEY INTO SCHUBART STREET INTO THE SAME ROUTE DESCRIBED ABOVE.

- 7.1.1.5. MIDRAND MAIN TAXI RANK @ HALFWAY HOUSE (Origin), RIET-GAT TAXI RANK (MABOPANE) (Destination) -GPCOJATA0333(1001KN1001KJ10051470)FROM MIDRAND TAXI RANK, LOAD, TURN RIGHT INTO SOUTH STREET, tURN RIGHT INTO OLD PRETORIA MAIN ROAD, PROCEED STRAIGHT INTO VALLALA VOORTREKKER HOOGTER, PROCEED STRAIGHT INTO POTGIETER STREET, TURN LEFT BLOED STREET, TURN RIGHT INTO DF MALAN DRIVE WEST, TURN LEFT INTO R80 (MABOPANE HIGHWAY), PROCEED AND TURN LEFT INTO MABOPANE STATION REITGAT TAXI RANK, DROP OFF AND LOAD
- 7.1.1.6. ALEXANDRA MAIN TAXI RANK @ 15TH AVENUE (Origin), RIET-GAT TAXI RANK (MABOPANE) (Destination) -GPCOJATA0301(1001KI1001KJ10051486)FROM ALEXANDRA MAIN TAXI RANK AT 15TH AVENUE, RIGHT INTO ROOSEVELT, INTO WATT STREET, VIA PAN AFRICA TAXI RANK, BACK TO INTO MAIN PRETORIA ROAD VIA HALFWAY HOUSE INTO OLD JOHANNESBURG ROAD VIA VALHALLA AND VOORTREKKER HOOGTE INTO POTGIETER STREET. TURN LEFT INTO BLOED STREET, TURN RIGHT INTO D.F MALAN DRIVE WEST, LEFT INTO R80, LEFT CURVE AND PROCEED STRAIGHT INTO R80, TURN RIGHT INTO MABOPANE STATION INTO RIET-GAT TAXI RANK, RETURN VIA THE SAME ROUTE IN REVERSE.
- 7.1.1.7. ALEXANDRA MAIN TAXI RANK @ 15TH AVENUE (Origin), BELLE OMBRE BUS AND TAXI TERMINUS (Destination) -GPCOJATA0302(1001KI1001KK10051487)FROM ALEXANDRA MAIN TAXI RANK AT 15TH AVENUE, TURN RIGHT INTO ROOSEVELDT STREET, INTO WATT STREET, VIA PAN AFRICA TAXI RANK, BACK INTO WATT STREET, TURN LEFT INTO MAIN PRETORIA ROAD VIA HALFWAY HOUSE, INTO OLD JOHANESSBURG ROAD VIA VALHALLA, VIA VOORTREKKER HOOGTE INTO POTGIETER STREET, TURN RIGHT INTO SCHUBART STREET, INTO BELLE OMBRE BUS AND TAXI TERMINUS, RETURN VIA SCHUBART STREET, TURN RIGHT INTO STRUBEN STREET, TURN RIGHT INTO POTGIETER STREET AND RETURN VIA THE SAME ROUTE IN REVERSE.
- 7.1.1.8. ALEXANDRA MAIN TAXI RANK @ 15TH AVENUE (Origin), GATEWAY/CENTURION MAIN TAXI RANK (Destination) -GPCOJATA0304(1001KI1001KM10051481)FROM ALEXANDRA MAIN TAXI RANK AT 15TH AVENUE, TURN RIGHT INTO ROOSEVELDT, TURN LEFT INTO WATT STREET, VIA PAN AFRICA TAXI RANK, TURN RIGHT INTO MAIN PRETORIA ROAD VIA HALFWAY HOUSE TAXI RANK TURN INTO MAIN PRETORIA ROAD, TURN RIGHT INTO BRAKFONTEIN ROAD OFF-LOAD PROCEED INTO HIGHVELD CBD AREA, BACK INTO OLD JOHANESSBURG ROAD, TURN RIGHT INTO ROOIHUISKRAAL AVENUE, TURN INTO SHOPPING COMPLEX IN CENTURION, BACK TO OLD JOHANNESBURG ROAD TURN RIGHT INTO AT VICKI DRIVE CICULAR), BACK TO SAREL BAARD STREET (M25), BACK TO OLD JOHANESSBURG ROAD (101), RIGHT INTO LENCHEN-AVENUE, PROCEED INTO LENCHEN-AVENUE NORTH, INTO SUID STREET, LEFT INTO THE EXISTING TAXI RANK IN CENTURION AND RETURN VIA THE SAME ROUTE IN REVERSE.
- 7.1.1.9. ALEXANDRA MAIN TAXI RANK @ 15TH AVENUE (Origin), ALEXANDRA LOCAL OPERATIONS (Destination) -GPCOJATA0327(1001KI1001L900051483)FROM ALEXANDRA MAIN TAXI RANK AT 15TH AVENUE ALEXANDRA VIA THE FOLLOWING ROUTES TO PAN AFRICA: SELBOURNE STREET, INTO JOE NHLANHLA STREET, VASCO DA GAM, MALBORO, ROOSEVELT, EASTBANK, TSUTSUMANI VILLAGE AND LONDON ROAD, AND BACK INTO THE RANK AT 15TH AVENUE RANK, IN REVERSE.
- 7.1.1.1 SANDTON MAIN TAXI RANK @ 5TH STREET (Origin), BELLE OMBRE BUS AND TAXI TERMINUS (Destination) -GPCOJATA0311(1001KU1001KK10051472)FROM SANDTON MAIN TAXI RANK AT 5TH STREET, INTO KATHRINE STREET TURN RIGHT INTO MARLBORO DRIVE, TURN LEFT INTO N1 NORTH PROCEED INTO POTGIETER STREET, INTO BELLE OMBRE TAXI AND BUS AND TERMINALS.

RETURN JOURNEY : INTO SCHUBART AND INTO N1 NO SOUTH, TURN LEFT INTO ROODEPOORT HIGHWAY, TURN LEFT INTO RIVONIA OFF-RAMP INTO RIVONIA ROAD VIA RIVONIA MORNING SIDE , TURN RIGHT INTO SANDTON TAXI RANK.

1) AOGPGP011096 9	69 2) SP MPUNGOSE 7703076296088	,	GORCH HOSTEL VICKERS ROAD, HANNESBURG, 2094 ALEXANDRA TION
4) not available	New OL	5) 1 x 14 (Seating))
6)		Gazette Number:	GPGWR294(NEW APPL) (30 Jun 2017)

- 7.1.) Proposed List of Routes
- 7.1.1.) Minibus taxi-type service
- 7.1.1.1. JOHANNESBURG PARK CENTRAL TAXI RANK/JACK MINCER (Origin), SANDTON MAIN TAXI RANK @ 5TH STREET (Destination) - GPCOJATA0329(1001KS1001KU00051458)FROM JOHANNESBURG PARK CENTRAL TAXI RANK, LEFT INTO TWIST STREET, RIGHT CLARENDON PLACE, PROCEED TO LOUIS BOTHA, LEFT HOUGHTON DRIVE, PROCEED TO JOE SLOVO DRIVE TURN INTO RIGHT 2ND STREET, LEFT INTO WEST STREET, PROCEED INTO CENTRAL STREET, RIGHT INTO KRUGER STREET, LEFT INTO ATHOL OAKLANDS, VIA BERNAM, LEFT INTO CORLETT DRIVE, RIGHT INTO RUDD, VIA ILLOVO, INTO RIVONIA ROAD, LEFT INTO WITKOPPEN, INTO CAMBRIDGE ROAD IN PETERVALE. BACK TO SANDTON MAIN TAXI RANK AT 5TH STREET AND BACK IN THE SAME ROUTE IN REVERSE.
- 7.1.1.2. JOHANNESBURG PARK CENTRAL TAXI RANK/JACK MINCER (Origin), RANDBURG MAIN TAXI RANK @ HOMESTEAD ROAD (Destination) - GPCOJATA0325(1001KS1001L700051457)FROM JOHANNESBURG PARK CENTRAL TAXI RANK, LEFT INTO TWIST STREET PROCEED INTO EMPIRE ROAD, RIGHT INTO JAN SMUTS AVENUE, LEFT INTO RANDBURG TAXI RANK (OFF-LOAD), BACK INTO JAN SMUTS, RIGHT INTO HENDRICK VERWOERD DRIVE, LEFT INTO HOMESTEAD TAXI RANK (OFF-LOAD), BACK INTO HENDRICK VERWOERD INTO MAIN ROAD, TURN LEFT INTO WILLIAM NICOL, INTO SLOWNS SHOPPING CENTRE, BACK INTO WILLIAM NICOL, RIGHT INTO PETER PLACE, INTO HOMESTEAD TAXI RANK. RETURN WITH THE SAME ROUTE AS ABOVE
- 7.1.1.3. JOHANNESBURG PARK CENTRAL TAXI RANK/JACK MINCER (Origin), BRYANSTON TEMPORARY ALLOCATED TAXI RANK (Destination) - GPCOJATA0317(1001KS1001L000051461)FROM JOHANNESBURG PARK CENTRAL TAXI RANK, TURN LEFT INTO TWIST STREET, INTO EMPIRE ROAD, RIGHT INTO JAN SMUTS AVENUE, RIGHT INTO WILLIAM NICOL HIGHWAY, INTO BRYANSTON SHOPPING CENTRE TEMPORARY ALLOCATED TAXI RANK AT CORNER HOBART ROAD AND WILLIAM NICOL HIGHWAY.

RETURN: INTO WILLIAM NICOL, VIA SILOWNS BACK INT WILLIAM NICOL, INTO JAN SMUTS, LEFT INTO EMPIRE, RIGHT INTO CLAIM STREET, AND RIGHT INTO PLEIN STREET INTO PARK CENTRAL.

7.1.1.4. JOHANNESBURG PARK CENTRAL TAXI RANK/JACK MINCER (Origin), WATERFRONT/AVENTURA GOLF MAIN TAXI RANK (Destination) - GPCOJATA0318(1001KS1001L100051460)FROM JOHANNESBURG PARK CENTRAL TAXI RANK, LEFT INTO TWIST, PROCEED TO CLAREDON PLACE, PROCEED TO EMPIRE ROAD, RIGHT INTO JAN SMUTS, LEFT INTO REPUBLIC ROAD, LEFT INTO WATER FRONT SHOPPING CENTRE (AVENTURA GOLF MAIN TAXI RANK).

RETURN: THE SAME ROUTE IN REVERSE UP TO EMPIRE ROAD, RIGHT INTO CLAREDON PLACE, RIGHT INTO CLAIM STREET, RIGHT INTO PLEIN STREETINTO JACK MINCER TAXI RANK

- 7.1.1.5. JOHANNESBURG PARK CENTRAL TAXI RANK/JACK MINCER (Origin), SANDTON MAIN TAXI RANK @ 5TH STREET (Destination) - GPCOJATA0328(1001KS1001KU00051467)FROM JOHANNESBURG PARK CENTRAL TAXI RANK/ JACK MINCER, TURN LEFT INTO TWIST, TURN RIGHT INTO CLARENDEN PLACE, PROCEED TO LOUIS BOTHA AVENUE, LEFT INTO HOUGHTON DRIVE INTO JOE SLOVO DRIVE, TURN RIGHT INTO NEWTON ROAD, TURN LEFT WEST STREET, PROCEED STRAIGHT INTO CENTRAL STREET. TURN RIGHT INTO PRETORIA STREET VIA OAKLANDS, LEFT INTO KRUGER STREET, TURN LEFT INTO ATHOL OAKLANDS ROADS VIA BERNAM, TURN LEFT INTO CENTRAL AVENUE, TURN RIGHT INTO RIVONIA ROAD. LEFT INTO SANDTON TAXI RANK, BACK INTO RIVONIA ROAD, TURN LEFT INTO GRAYSTON DRIVE, TURN RIGHT INTO 11TH STREET IN BENMORE. VIA PARKMORE BUS AND TAXI TERMINAL, PROCEED TO PARKMORE GARDERNS, TURN RIGHT INTO OLYMPIA AVENUE, PROCEED INTO COLERAINE DRIVE TURN LEFT INTO BALLYCLARE DRIVE, RIGHT INTO RIVER CLUB SHOPPING CETRE, LFET INTO COLERAINE DRIVE, TURN LEFT INTO SUMMIT DRIVE INTO RIVERSIDE SHOPING CENTRE, BACK INTO BRYNSTON DRIVE, BACK INTO SUMMIT DRIVE VIA MORNING SHOPPING CENTRE, PROCEED TO MORNING SIDE MANOR, BACK INTO RIVONIA ROAD, RIGHT INTO RIVONIA BOULERVARD, LEFT INTO 12TH STREET, PETER VALE BACK INTO RIVONIA ROAD, LEFT INTO WITKOPEN, R564, LEFT INTO CAMBRIDGE BUSINESS PARK, INTO CAMBRIDGE ROAD INTO PETER VALE, TURN RIGHT INTO PAULSHOF PROCEED TO UMHLANGA AVENUE, LEFT INTO WITKOPEN ROAD(R564), LEFT INTO RIVONIA ROAD, PROCEED TO LEEUKOP GOLF COURSE.RETURN TO LEEUKOP ROAD INTO THE SHOPPING CENTER, INTO RIVONIA ROAD, LEFT INTO WITKOPEN, LEFT INTO NANYUKI ROAD INT SUNNINGHILL BUSINNES PARK, BACK INTO NANYUKI ROAD INTO BOLLING AVENUE, INTO GALOR MANOR, RIGHT INTO GALOR MANOR SHOPPING CENTER, BACK INTO BOLLING ROAD, STRAIGHT INTO KRAMER VILLE CBD AREA, PROCEED TO CATHRINE STREET, INTO 5TH STREET TAXI RANK IN SANDTON.
- 7.1.1.6. RANDBURG MALL TAXI RANK @ JAN SMUTS & HENDRICK VERWOERD DRIVE (Origin), JOHANNESBURG PARK CENTRAL TAXI RANK/JACK MINCER (Destination) - GPCOJATA0340(1001L81001KS00051471)FROM RANDBURG

MALL TAXI RANK AT JAN SMUTS AND HENDRICK VERWOERD AVENUES, TURN RIGHT INTO JAN SMUTS AVENUE, LEFT INTO WELLS AVENUE, PROCEED INTO MAIN AVENUE, RIGHT INTO 4TH AVENUE, PROCEED INTO 7TH AVENUE, LEFT INTO NEW TOWN AVENUE, VIA KILLARNEY, RIGHT INTO JOE SLOVO DRIVE, PROCEED INTO HOUGHTON DRIVE, RIGHT INTO LOUIS BOTHA AVENUE, TURN LEFT INTO CLAIM STREET, TURN RIGHT INTO PLEIN STREET INTO JACK MINCER/PARK CENTRAL TAXI RANK.

RETURN JOURNEY: LEFT INTO TWIST STREET, RIGHT INTO CLAREDON PLACE, THEN FOLLOW THE ROUTE AS ABOVE.

7.1.1.7. JOHANNESBURG PARK CENTRAL TAXI RANK/JACK MINCER (Origin), FOURWAYS SHOPPING CENTRE MAIN TAXI RANK (Destination) - GPCOJATA0338(1001KS1001LE00051466)FROM JOHANNESBURG PARK CENTRAL TAXI RANK/ JACK MINCER, TURN LEFT INTO TWIST STREET, TURN RIGHT INTO CLAREDON PLACE, PROCEED TO LOUIS BOTHA AVENUE, TURN LEFT INTO HOUGHTON DRIVE, PROCEED TO JOE SLOVO DRIVE, INTO N1 NORTH, PROCEED TO BEN SCHOEMAN INTO ROODEPOORT HIGHWAY, TURN LEFT R511 WILLIAM NICOL DRIVE, TURN SLOWNS SHOPPING CENTER, BACK INTO WILLIAM NICOL, LEFT INTO KING FISCHER STREET, INTO DOUGLASDALE SHOPPING CENTRE, BACK INTO WILLIAM NICOL, TURN RIGHT INTO MONTE CASINO BULARVARD, INTO TAXI RANK AT MONTE CASINO (OFF-LOADING & PICK UP PASSENGERS), TURN LEFT INTO WITTENKOPEN ROAD, RIGHT INTO PINELOPE STREET, INTO FOURWAYS CROSSING SHOPPING CENTRE, LEFT INTO WILLIAM NICOL, INTO GRAIGAVON STREET, INTO FOURWAY SHOPPING CENTRE (OFF-LOADING PASSENGERS), PROCEED TO ROOS STREET, TURN RIGHT INTO URANIUM STREET, RIGHT INTO LONEHILL BULAVARD INTO LONHILLE SHOPPING CENTRE, INTO TAXI LOADING BAY,

RETURN JOURNEY:

TURN RIGHT INTO LONEHILLE BOULEVARD, TURN LEFT INTO MAIN ROAD LEFT INTO ZINNIA ROAD INTO CASTLE KAYALAMI. BACK INTO MAIN ROAD. TURN RIGHT INTO WITKOPPEN ROAD, RIGHT INTO WILLIAM NICOL, AND LEFT INTO GRAIGAVON INTO FOURWAYS TAXI RANK. BACK TO JOHANNESBURG USING THE SAME ROUTE.

- AOGPGP0110970 2) B NGEMA 6902125275082 7
 not available New OL
- +) 110L ava
- 6)

3) 130-13TH AVENUE, ALEXANDRA, JOHANNESBURG, 2090 ALEXANDRA TAXI ASSOCIATION
5) 1 x 14 (Seating)
Gazette Number: GPGWR294(NEW APPL) (30 Jun 2017)

- 7.1.) Proposed List of Routes
- 7.1.1.) Minibus taxi-type service
- 7.1.1.1. JOHANNESBURG PARK CENTRAL TAXI RANK/JACK MINCER (Origin), FOURWAYS SHOPPING CENTRE MAIN TAXI RANK (Destination) - GPCOJATA0338(1001KS1001LE00051466)FROM JOHANNESBURG PARK CENTRAL TAXI RANK/ JACK MINCER, TURN LEFT INTO TWIST STREET, TURN RIGHT INTO CLAREDON PLACE, PROCEED TO LOUIS BOTHA AVENUE, TURN LEFT INTO HOUGHTON DRIVE, PROCEED TO JOE SLOVO DRIVE, INTO N1 NORTH , PROCEED TO BEN SCHOEMAN INTO ROODEPOORT HIGHWAY, TURN LEFT R511 WILLIAM NICOL DRIVE, TURN SLOWNS SHOPPING CENTER, BACK INTO WILLIAM NICOL, LEFT INTO KING FISCHER STREET, INTO DOUGLASDALE SHOPPING CENTRE, BACK INTO WILLIAM NICOL, TURN RIGHT INTO MONTE CASINO BULARVARD, INTO TAXI RANK AT MONTE CASINO (OFF-LOADING & PICK UP PASSENGERS), TURN LEFT INTO WITTENKOPEN ROAD, RIGHT INTO PINELOPE STREET, INTO FOURWAYS CROSSING SHOPPING CENTRE, LEFT INTO WILLIAM NICOL, INTO GRAIGAVON STREET, INTO FOURWAY SHOPPING CENTRE (OFF-LOADING PASSENGERS), PROCEED TO ROOS STREET, TURN RIGHT INTO URANIUM STREET, RIGHT INTO LONEHILL BULAVARD INTO LONHILLE SHOPPING CENTRE, INTO TAXI LOADING BAY,

RETURN JOURNEY:

TURN RIGHT INTO LONEHILLE BOULEVARD, TURN LEFT INTO MAIN ROAD LEFT INTO ZINNIA ROAD INTO CASTLE KAYALAMI. BACK INTO MAIN ROAD. TURN RIGHT INTO WITKOPPEN ROAD, RIGHT INTO WILLIAM NICOL, AND LEFT INTO GRAIGAVON INTO FOURWAYS TAXI RANK. BACK TO JOHANNESBURG USING THE SAME ROUTE.

7.1.1.2. RANDBURG MALL TAXI RANK @ JAN SMUTS & HENDRICK VERWOERD DRIVE (Origin), JOHANNESBURG PARK

CENTRAL TAXI RANK/JACK MINCER (Destination) - GPCOJATA0340(1001L81001KS00051471)FROM RANDBURG MALL TAXI RANK AT JAN SMUTS AND HENDRICK VERWOERD AVENUES, TURN RIGHT INTO JAN SMUTS AVENUE, LEFT INTO WELLS AVENUE, PROCEED INTO MAIN AVENUE, RIGHT INTO 4TH AVENUE, PROCEED INTO 7TH AVENUE, LEFT INTO NEW TOWN AVENUE, VIA KILLARNEY, RIGHT INTO JOE SLOVO DRIVE, PROCEED INTO HOUGHTON DRIVE, RIGHT INTO LOUIS BOTHA AVENUE, TURN LEFT INTO CLAIM STREET, TURN RIGHT INTO PLEIN STREET INTO JACK MINCER/PARK CENTRAL TAXI RANK.

RETURN JOURNEY: LEFT INTO TWIST STREET, RIGHT INTO CLAREDON PLACE, THEN FOLLOW THE ROUTE AS ABOVE.

- 7.1.1.3. JOHANNESBURG PARK CENTRAL TAXI RANK/JACK MINCER (Origin), SANDTON MAIN TAXI RANK @ 5TH STREET (Destination) - GPCOJATA0328(1001KS1001KU00051467)FROM JOHANNESBURG PARK CENTRAL TAXI RANK/ JACK MINCER, TURN LEFT INTO TWIST, TURN RIGHT INTO CLARENDEN PLACE, PROCEED TO LOUIS BOTHA AVENUE, LEFT INTO HOUGHTON DRIVE INTO JOE SLOVO DRIVE, TURN RIGHT INTO NEWTON ROAD, TURN LEFT WEST STREET, PROCEED STRAIGHT INTO CENTRAL STREET. TURN RIGHT INTO PRETORIA STREET VIA OAKLANDS, LEFT INTO KRUGER STREET, TURN LEFT INTO ATHOL OAKLANDS ROADS VIA BERNAM, TURN LEFT INTO CENTRAL AVENUE, TURN RIGHT INTO RIVONIA ROAD. LEFT INTO SANDTON TAXI RANK, BACK INTO RIVONIA ROAD, TURN LEFT INTO GRAYSTON DRIVE, TURN RIGHT INTO 11TH STREET IN BENMORE. VIA PARKMORE BUS AND TAXI TERMINAL , PROCEED TO PARKMORE GARDERNS, TURN RIGHT INTO OLYMPIA AVENUE, PROCEED INTO COLERAINE DRIVE TURN LEFT INTO BALLYCLARE DRIVE, RIGHT INTO RIVER CLUB SHOPPING CETRE, LFET INTO COLERAINE DRIVE, TURN LEFT INTO SUMMIT DRIVE INTO RIVERSIDE SHOPING CENTRE, BACK INTO BRYNSTON DRIVE, BACK INTO SUMMIT DRIVE VIA MORNING SHOPPING CENTRE, PROCEED TO MORNING SIDE MANOR, BACK INTO RIVONIA ROAD, RIGHT INTO RIVONIA BOULERVARD, LEFT INTO 12TH STREET, PETER VALE BACK INTO RIVONIA ROAD, LEFT INTO WITKOPEN, R564, LEFT INTO CAMBRIDGE BUSINESS PARK, INTO CAMBRIDGE ROAD INTO PETER VALE, TURN RIGHT INTO PAULSHOF PROCEED TO UMHLANGA AVENUE, LEFT INTO WITKOPEN ROAD(R564), LEFT INTO RIVONIA ROAD, PROCEED TO LEEUKOP GOLF COURSE.RETURN TO LEEUKOP ROAD INTO THE SHOPPING CENTER, INTO RIVONIA ROAD, LEFT INTO WITKOPEN, LEFT INTO NANYUKI ROAD INT SUNNINGHILL BUSINNES PARK, BACK INTO NANYUKI ROAD INTO BOLLING AVENUE, INTO GALOR MANOR, RIGHT INTO GALOR MANOR SHOPPING CENTER, BACK INTO BOLLING ROAD, STRAIGHT INTO KRAMER VILLE CBD AREA, PROCEED TO CATHRINE STREET, INTO 5TH STREET TAXI RANK IN SANDTON.
- 7.1.1.4. ALEXANDRA MAIN TAXI RANK @ 15TH AVENUE (Origin), RANDBURG MAIN TAXI RANK @ HOMESTEAD AND HENDRICK VERWOERD DRIVE (Destination) - GPCOJATA0330(1001KI1001LA00051474)FROM 15TH AVENUE TAXI RANK, TURN RIGHT INTO ROOSEVELT, TURN RIGHT WATT STREET, INTO PAN AFRICA TAXI RANK, LEFT INTO 3RD STREET, RIGHT INTO WATT, LEFT INTO MAIN PRETORIA ROAD, TURN RIGHT ARKWRIGHT ROAD, PROCEED INTO KATHRINE STREET, PROCEED TO GRAYSTON DRIVE, TURN RIGHT INTO SANDTON DRIVE, TURN RIGHT INTO WILLIAM NICO, TURN LEFT REPUBLIC ROAD, TURN RIGHT JAN SMUTS AVENUE, LEFT INTO RANDBURG MALL TAXI RANK(OFF-LOAD & PICK- UP), LEFT INTO JAN SMUTS AVENUE, RIGHT INTO HENDRICK VERWOERD DRIVE, LEFT INTO HOMESTEAD TAXI RANK

RETURN: TURN LEFT INTO HENDRIK VERWORED DRIVE, RIGHT INTO PETER PLACE, LEFT INTO THE SHOPPING CENTER, RETURN TO HENDRIK VERWOERD DRIVE, LEFT INTO JAN SMUTS, RIGHT INTO RANBURG MALL TAXI RANK, PICK-UP, TRAVEL BACK WITH THE SAME ROUTE AS ABOVE.

7.1.1.5. JOHANNESBURG PARK CENTRAL TAXI RANK/JACK MINCER (Origin), WATERFRONT/AVENTURA GOLF MAIN TAXI RANK (Destination) - GPCOJATA0318(1001KS1001L100051460)FROM JOHANNESBURG PARK CENTRAL TAXI RANK, LEFT INTO TWIST, PROCEED TO CLAREDON PLACE, PROCEED TO EMPIRE ROAD, RIGHT INTO JAN SMUTS, LEFT INTO REPUBLIC ROAD, LEFT INTO WATER FRONT SHOPPING CENTRE (AVENTURA GOLF MAIN TAXI RANK).

RETURN: THE SAME ROUTE IN REVERSE UP TO EMPIRE ROAD, RIGHT INTO CLAREDON PLACE, RIGHT INTO CLAIM STREET, RIGHT INTO PLEIN STREETINTO JACK MINCER TAXI RANK

7.1.1.6. JOHANNESBURG PARK CENTRAL TAXI RANK/JACK MINCER (Origin), BRYANSTON TEMPORARY ALLOCATED TAXI RANK (Destination) - GPCOJATA0317(1001KS1001L000051461)FROM JOHANNESBURG PARK CENTRAL TAXI RANK, TURN LEFT INTO TWIST STREET, INTO EMPIRE ROAD, RIGHT INTO JAN SMUTS AVENUE, RIGHT INTO WILLIAM NICOL HIGHWAY, INTO BRYANSTON SHOPPING CENTRE TEMPORARY ALLOCATED TAXI RANK AT CORNER HOBART ROAD AND WILLIAM NICOL HIGHWAY.

RETURN: INTO WILLIAM NICOL, VIA SILOWNS BACK INT WILLIAM NICOL, INTO JAN SMUTS, LEFT INTO EMPIRE, RIGHT INTO CLAIM STREET, AND RIGHT INTO PLEIN STREET INTO PARK CENTRAL.

- 7.1.1.7. JOHANNESBURG PARK CENTRAL TAXI RANK/JACK MINCER (Origin), RANDBURG MAIN TAXI RANK @ HOMESTEAD ROAD (Destination) - GPCOJATA0325(1001KS1001L700051457)FROM JOHANNESBURG PARK CENTRAL TAXI RANK, LEFT INTO TWIST STREET PROCEED INTO EMPIRE ROAD, RIGHT INTO JAN SMUTS AVENUE, LEFT INTO RANDBURG TAXI RANK (OFF-LOAD), BACK INTO JAN SMUTS, RIGHT INTO HENDRICK VERWOERD DRIVE, LEFT INTO HOMESTEAD TAXI RANK (OFF-LOAD), BACK INTO HENDRICK VERWOERD INTO MAIN ROAD, TURN LEFT INTO WILLIAM NICOL, INTO SLOWNS SHOPPING CENTRE, BACK INTO WILLIAM NICOL, RIGHT INTO PETER PLACE, INTO HOMESTEAD TAXI RANK. RETURN WITH THE SAME ROUTE AS ABOVE
- 7.1.1.8. JOHANNESBURG PARK CENTRAL TAXI RANK/JACK MINCER (Origin), SANDTON MAIN TAXI RANK @ 5TH STREET (Destination) - GPCOJATA0329(1001KS1001KU00051458)FROM JOHANNESBURG PARK CENTRAL TAXI RANK, LEFT INTO TWIST STREET, RIGHT CLARENDON PLACE, PROCEED TO LOUIS BOTHA, LEFT HOUGHTON DRIVE, PROCEED TO JOE SLOVO DRIVE TURN INTO RIGHT 2ND STREET, LEFT INTO WEST STREET, PROCEED INTO CENTRAL STREET, RIGHT INTO KRUGER STREET, LEFT INTO ATHOL OAKLANDS, VIA BERNAM, LEFT INTO CORLETT DRIVE, RIGHT INTO RUDD, VIA ILLOVO, INTO RIVONIA ROAD, LEFT INTO WITKOPPEN, INTO CAMBRIDGE ROAD IN PETERVALE. BACK TO SANDTON MAIN TAXI RANK AT 5TH STREET AND BACK IN THE SAME ROUTE IN REVERSE.
- 7.1.1.9. ALEXANDRA MAIN TAXI RANK @ 15TH AVENUE (Origin), SANDTON MAIN TAXI RANK @ 5TH STREET (Destination) - GPCOJATA0331(1001KI1001KU00051436)FROM ALEXANDRA MAIN TAXI RANK @ 15TH AVENUE, TURN RIGHT INTO ROOSEVELDT, RIGHT INTO WATT STREET, INTO PAN AFRICA TAXI RANK, LEFT INTO 3RD STREET, TURN RIGHT INTO WATT STREET, LEFT INTO MAIN PRETORIA ROAD, TURN RIGHT ARKWRITE ROAD, PROCEED TO GRAYSTON DRIVE, TURN LEFT INTO KATHERINE STREET, TURN RIGHT INTO 5TH STREET TAXI RANK, LEFT INTO RIVONIA ROAD, TURN LEFT INTO WEST STREET, LEFT INTO GRAYSTON DRIVE, TURN RIGHT INTO 11TH AVENUE IN BENMORE, PROCEED INTO PARKMORE BUS TAXI TERMINALS, PROCEED TO PARKMORE GARDEN, TURN RIGHT INTO OLYMPIA AVENUE, PROCEED INTO CALORAIN DRIVE, TURN LEFT INTO BALLYCLARE DRIVE, RIGHT INTO RIVER CLUB SHOPPING CEBTRE, BACK INTO COLORANE DRIVE, LEFT INTO SUMMIT DRIVE, INTO BRYANSTON, TURN RIGHT INTO RIVERSIDE SHOPPING CENTRE, BACK INTO BRYNSTON DRIVE, INTO BRYNSTON SHOPPING CENTRE, BACK INTO BRYSTON DRIVE, INTO SUMMIT DIVE, INTO MORNING SIDE SHOPPING CENTRE, LEFT INTO RIVONIA ROAD VI AMORNING SIDE MANOR, INO RIVONIA BOULEVARD, BACK TO RIVONIA ROAD, LEFT INTO 12TH AVENUE, INTO PETERVALE SHOPPING CETRE, BACK INTO RIVONIA ROAD, LEFT INTO WITKOPEN ROAD, TURN RIGHT INTO PAULSHOF, BACK INTO WITKOPEN ROAD, TURN LEFT IN WILLIAM NICOL INOT MONTECASINO BOULEVARD, BACK IN WILLIAM NICOL DRIVE, VIA SLOWNS SHOPPING CENTER, BACK INTO WILLIAM NICOL, LEFT INTO KING FISHER STREET, PROCEED INTO DOUGLAS SHOPPING CENTRE, BACK INTO WILLIAM NICOL, LEFT INTO FOURWAY SHOPPING CENTRE, BACK INTO WILLIAM NICOL VIA FOURWAYS GARDEN VIA LONEHILL SHOPPING CENTRE, BACK INTO MAIN ROAD, LEFT INTO WITKOPEN, LEFT INTO SUNNINGHILL BUSINESS PARK, TURN BACK WITH NANYUKA STREET INTO BOWLING STREET INTO GALOR MANOR, INTO GALOR MANOR SHOPPING CENTRE, LEFT INTO KELVIN DRIVE. INTO WOODMEAD SHOPPING CENTRE, LEFT INTO MAIN PRETORIA ROAD, INTO GIBSON DRIVE, INTO BARKLEY SHOPPING CENTRE, INTO KELVIN SHOPPING CENTRE, BACK INTO MAIN PRETORIA, INTO WOODLANDS DRIVE, LEFT INTO BOWLING STREET, INTO KRAMERVILLE CBD AREA, INTO CATHRINE STREET, **RIGHT INTO 5TH STREET TAXI RANK**

RETURN WITH THE SAME ROUTE AS ABOVE IN REVERSE

1) AOGPGP0110971 2) B NGEMA 6902125275082 5 New OL

4) not available

6)

2090 ALEXANDRA TAXI ASSOCIATION 5) 1 x 14 (Seating) Gazette Number: GPGWR294(NEW APPL) (30 Jun 2017)

3) 130-13TH AVENUE, ALEXANDRA, JOHANNESBURG.

- 7.1.) Proposed List of Routes
- 7.1.1.) Minibus taxi-type service
- 7.1.1.1. ALEXANDRA MAIN TAXI RANK @ 15TH AVENUE (Origin), RANDBURG MAIN TAXI RANK @ HOMESTEAD AND HENDRICK VERWOERD DRIVE (Destination) - GPCOJATA0330(1001KI1001LA00051474)FROM 15TH AVENUE TAXI RANK, TURN RIGHT INTO ROOSEVELT, TURN RIGHT WATT STREET, INTO PAN AFRICA TAXI RANK, LEFT INTO 3RD STREET, RIGHT INTO WATT, LEFT INTO MAIN PRETORIA ROAD, TURN RIGHT ARKWRIGHT ROAD, PROCEED INTO KATHRINE STREET, PROCEED TO GRAYSTON DRIVE, TURN RIGHT INTO SANDTON DRIVE. TURN RIGHT INTO WILLIAM NICO, TURN LEFT REPUBLIC ROAD, TURN RIGHT JAN SMUTS AVENUE, LEFT INTO RANDBURG MALL TAXI RANK(OFF-LOAD & PICK- UP), LEFT INTO JAN SMUTS AVENUE, RIGHT INTO HENDRICK VERWOERD DRIVE, LEFT INTO HOMESTEAD TAXI RANK

RETURN: TURN LEFT INTO HENDRIK VERWORED DRIVE, RIGHT INTO PETER PLACE, LEFT INTO THE

SHOPPING CENTER, RETURN TO HENDRIK VERWOERD DRIVE, LEFT INTO JAN SMUTS, RIGHT INTO RANBURG MALL TAXI RANK, PICK-UP, TRAVEL BACK WITH THE SAME ROUTE AS ABOVE.

7.1.1.2. RANDBURG MALL TAXI RANK @ JAN SMUTS & HENDRICK VERWOERD DRIVE (Origin), JOHANNESBURG PARK CENTRAL TAXI RANK/JACK MINCER (Destination) - GPCOJATA0340(1001L81001KS00051471)FROM RANDBURG MALL TAXI RANK AT JAN SMUTS AND HENDRICK VERWOERD AVENUES, TURN RIGHT INTO JAN SMUTS AVENUE, LEFT INTO WELLS AVENUE, PROCEED INTO MAIN AVENUE, RIGHT INTO 4TH AVENUE, PROCEED INTO 7TH AVENUE, LEFT INTO NEW TOWN AVENUE, VIA KILLARNEY, RIGHT INTO JOE SLOVO DRIVE, PROCEED INTO HOUGHTON DRIVE, RIGHT INTO LOUIS BOTHA AVENUE, TURN LEFT INTO CLAIM STREET, TURN RIGHT INTO PLEIN STREET INTO JACK MINCER/PARK CENTRAL TAXI RANK.

RETURN JOURNEY: LEFT INTO TWIST STREET, RIGHT INTO CLAREDON PLACE, THEN FOLLOW THE ROUTE AS ABOVE.

- 7.1.1.3. JOHANNESBURG PARK CENTRAL TAXI RANK/JACK MINCER (Origin), SANDTON MAIN TAXI RANK @ 5TH STREET (Destination) - GPCOJATA0328(1001KS1001KU00051467)FROM JOHANNESBURG PARK CENTRAL TAXI RANK/ JACK MINCER, TURN LEFT INTO TWIST, TURN RIGHT INTO CLARENDEN PLACE, PROCEED TO LOUIS BOTHA AVENUE, LEFT INTO HOUGHTON DRIVE INTO JOE SLOVO DRIVE, TURN RIGHT INTO NEWTON ROAD, TURN LEFT WEST STREET. PROCEED STRAIGHT INTO CENTRAL STREET. TURN RIGHT INTO PRETORIA STREET VIA OAKLANDS, LEFT INTO KRUGER STREET, TURN LEFT INTO ATHOL OAKLANDS ROADS VIA BERNAM, TURN LEFT INTO CENTRAL AVENUE, TURN RIGHT INTO RIVONIA ROAD. LEFT INTO SANDTON TAXI RANK, BACK INTO RIVONIA ROAD, TURN LEFT INTO GRAYSTON DRIVE, TURN RIGHT INTO 11TH STREET IN BENMORE. VIA PARKMORE BUS AND TAXI TERMINAL , PROCEED TO PARKMORE GARDERNS, TURN RIGHT INTO OLYMPIA AVENUE, PROCEED INTO COLERAINE DRIVE TURN LEFT INTO BALLYCLARE DRIVE, RIGHT INTO RIVER CLUB SHOPPING CETRE, LFET INTO COLERAINE DRIVE, TURN LEFT INTO SUMMIT DRIVE INTO RIVERSIDE SHOPING CENTRE, BACK INTO BRYNSTON DRIVE, BACK INTO SUMMIT DRIVE VIA MORNING SHOPPING CENTRE, PROCEED TO MORNING SIDE MANOR, BACK INTO RIVONIA ROAD, RIGHT INTO RIVONIA BOULERVARD, LEFT INTO 12TH STREET, PETER VALE BACK INTO RIVONIA ROAD, LEFT INTO WITKOPEN, R564, LEFT INTO CAMBRIDGE BUSINESS PARK, INTO CAMBRIDGE ROAD INTO PETER VALE, TURN RIGHT INTO PAULSHOF PROCEED TO UMHLANGA AVENUE, LEFT INTO WITKOPEN ROAD(R564), LEFT INTO RIVONIA ROAD, PROCEED TO LEEUKOP GOLF COURSE.RETURN TO LEEUKOP ROAD INTO THE SHOPPING CENTER, INTO RIVONIA ROAD, LEFT INTO WITKOPEN, LEFT INTO NANYUKI ROAD INT SUNNINGHILL BUSINNES PARK, BACK INTO NANYUKI ROAD INTO BOLLING AVENUE, INTO GALOR MANOR, RIGHT INTO GALOR MANOR SHOPPING CENTER, BACK INTO BOLLING ROAD, STRAIGHT INTO KRAMER VILLE CBD AREA, PROCEED TO CATHRINE STREET, INTO 5TH STREET TAXI RANK IN SANDTON.
- 7.1.1.4. JOHANNESBURG PARK CENTRAL TAXI RANK/JACK MINCER (Origin), FOURWAYS SHOPPING CENTRE MAIN TAXI RANK (Destination) - GPCOJATA0338(1001KS1001LE00051466)FROM JOHANNESBURG PARK CENTRAL TAXI RANK/ JACK MINCER, TURN LEFT INTO TWIST STREET, TURN RIGHT INTO CLAREDON PLACE, PROCEED TO LOUIS BOTHA AVENUE, TURN LEFT INTO HOUGHTON DRIVE, PROCEED TO JOE SLOVO DRIVE, INTO N1 NORTH, PROCEED TO BEN SCHOEMAN INTO ROODEPOORT HIGHWAY, TURN LEFT R511 WILLIAM NICOL DRIVE, TURN SLOWNS SHOPPING CENTRE, BACK INTO WILLIAM NICOL, LEFT INTO KING FISCHER STREET, INTO DOUGLASDALE SHOPPING CENTRE, BACK INTO WILLIAM NICOL, TURN RIGHT INTO MONTE CASINO BULARVARD, INTO TAXI RANK AT MONTE CASINO (OFF-LOADING & PICK UP PASSENGERS), TURN LEFT INTO WITTENKOPEN ROAD, RIGHT INTO PINELOPE STREET, INTO FOURWAYS CROSSING SHOPPING CENTRE, LEFT INTO WILLIAM NICOL, INTO GRAIGAVON STREET, INTO FOURWAY SHOPPING CENTRE (OFF-LOADING PASSENGERS), PROCEED TO ROOS STREET, TURN RIGHT INTO URANIUM STREET, RIGHT INTO LONEHILL BULAVARD INTO LONHILLE SHOPPING CENTRE, INTO TAXI LOADING BAY,

RETURN JOURNEY:

TURN RIGHT INTO LONEHILLE BOULEVARD, TURN LEFT INTO MAIN ROAD LEFT INTO ZINNIA ROAD INTO CASTLE KAYALAMI. BACK INTO MAIN ROAD. TURN RIGHT INTO WITKOPPEN ROAD, RIGHT INTO WILLIAM NICOL, AND LEFT INTO GRAIGAVON INTO FOURWAYS TAXI RANK. BACK TO JOHANNESBURG USING THE SAME ROUTE.

7.1.1.5. JOHANNESBURG PARK CENTRAL TAXI RANK/JACK MINCER (Origin), SANDTON MAIN TAXI RANK @ 5TH STREET (Destination) - GPCOJATA0329(1001KS1001KU00051458)FROM JOHANNESBURG PARK CENTRAL TAXI RANK, LEFT INTO TWIST STREET, RIGHT CLARENDON PLACE, PROCEED TO LOUIS BOTHA, LEFT HOUGHTON DRIVE, PROCEED TO JOE SLOVO DRIVE TURN INTO RIGHT 2ND STREET, LEFT INTO WEST STREET, PROCEED INTO CENTRAL STREET, RIGHT INTO KRUGER STREET, LEFT INTO ATHOL OAKLANDS, VIA BERNAM, LEFT INTO CORLETT DRIVE, RIGHT INTO RUDD, VIA ILLOVO, INTO RIVONIA ROAD, LEFT INTO WITKOPPEN, INTO

CAMBRIDGE ROAD IN PETERVALE. BACK TO SANDTON MAIN TAXI RANK AT 5TH STREET AND BACK IN THE SAME ROUTE IN REVERSE.

- 7.1.1.6. JOHANNESBURG PARK CENTRAL TAXI RANK/JACK MINCER (Origin), RANDBURG MAIN TAXI RANK @ HOMESTEAD ROAD (Destination) - GPCOJATA0325(1001KS1001L700051457)FROM JOHANNESBURG PARK CENTRAL TAXI RANK, LEFT INTO TWIST STREET PROCEED INTO EMPIRE ROAD, RIGHT INTO JAN SMUTS AVENUE, LEFT INTO RANDBURG TAXI RANK (OFF-LOAD), BACK INTO JAN SMUTS, RIGHT INTO HENDRICK VERWOERD DRIVE, LEFT INTO HOMESTEAD TAXI RANK (OFF-LOAD), BACK INTO HENDRICK VERWOERD INTO MAIN ROAD, TURN LEFT INTO WILLIAM NICOL, INTO SLOWNS SHOPPING CENTRE, BACK INTO WILLIAM NICOL, RIGHT INTO PETER PLACE, INTO HOMESTEAD TAXI RANK. RETURN WITH THE SAME ROUTE AS ABOVE
- 7.1.1.7. JOHANNESBURG PARK CENTRAL TAXI RANK/JACK MINCER (Origin), BRYANSTON TEMPORARY ALLOCATED TAXI RANK (Destination) - GPCOJATA0317(1001KS1001L000051461)FROM JOHANNESBURG PARK CENTRAL TAXI RANK, TURN LEFT INTO TWIST STREET, INTO EMPIRE ROAD, RIGHT INTO JAN SMUTS AVENUE, RIGHT INTO WILLIAM NICOL HIGHWAY, INTO BRYANSTON SHOPPING CENTRE TEMPORARY ALLOCATED TAXI RANK AT CORNER HOBART ROAD AND WILLIAM NICOL HIGHWAY.

RETURN: INTO WILLIAM NICOL, VIA SILOWNS BACK INT WILLIAM NICOL, INTO JAN SMUTS, LEFT INTO EMPIRE, RIGHT INTO CLAIM STREET, AND RIGHT INTO PLEIN STREET INTO PARK CENTRAL.

7.1.1.8. JOHANNESBURG PARK CENTRAL TAXI RANK/JACK MINCER (Origin), WATERFRONT/AVENTURA GOLF MAIN TAXI RANK (Destination) - GPCOJATA0318(1001KS1001L100051460)FROM JOHANNESBURG PARK CENTRAL TAXI RANK, LEFT INTO TWIST, PROCEED TO CLAREDON PLACE, PROCEED TO EMPIRE ROAD, RIGHT INTO JAN SMUTS, LEFT INTO REPUBLIC ROAD, LEFT INTO WATER FRONT SHOPPING CENTRE (AVENTURA GOLF MAIN TAXI RANK).

RETURN: THE SAME ROUTE IN REVERSE UP TO EMPIRE ROAD, RIGHT INTO CLAREDON PLACE, RIGHT INTO CLAIM STREET, RIGHT INTO PLEIN STREETINTO JACK MINCER TAXI RANK

7.1.1.9. ALEXANDRA MAIN TAXI RANK @ 15TH AVENUE (Origin), SANDTON MAIN TAXI RANK @ 5TH STREET (Destination) - GPCOJATA0331(1001KI1001KU00051436)FROM ALEXANDRA MAIN TAXI RANK @ 15TH AVENUE, TURN RIGHT INTO ROOSEVELDT, RIGHT INTO WATT STREET, INTO PAN AFRICA TAXI RANK, LEFT INTO 3RD STREET, TURN RIGHT INTO WATT STREET, LEFT INTO MAIN PRETORIA ROAD, TURN RIGHT ARKWRITE ROAD, PROCEED TO GRAYSTON DRIVE, TURN LEFT INTO KATHERINE STREET, TURN RIGHT INTO 5TH STREET TAXI RANK, LEFT INTO RIVONIA ROAD, TURN LEFT INTO WEST STREET, LEFT INTO GRAYSTON DRIVE, TURN RIGHT INTO 11TH AVENUE IN BENMORE, PROCEED INTO PARKMORE BUS TAXI TERMINALS, PROCEED TO PARKMORE GARDEN, TURN RIGHT INTO OLYMPIA AVENUE, PROCEED INTO CALORAIN DRIVE, TURN LEFT INTO BALLYCLARE DRIVE, RIGHT INTO RIVER CLUB SHOPPING CEBTRE, BACK INTO COLORANE DRIVE, LEFT INTO SUMMIT DRIVE, INTO BRYANSTON, TURN RIGHT INTO RIVERSIDE SHOPPING CENTRE, BACK INTO BRYNSTON DRIVE, INTO BRYNSTON SHOPPING CENTRE, BACK INTO BRYSTON DRIVE, INTO SUMMIT DIVE, INTO MORNING SIDE SHOPPING CENTRE, LEFT INTO RIVONIA ROAD VI AMORNING SIDE MANOR, INO RIVONIA BOULEVARD, BACK TO RIVONIA ROAD, LEFT INTO 12TH AVENUE, INTO PETERVALE SHOPPING CETRE, BACK INTO RIVONIA ROAD, LEFT INTO WITKOPEN ROAD, TURN RIGHT INTO PAULSHOF, BACK INTO WITKOPEN ROAD, TURN LEFT IN WILLIAM NICOL INOT MONTECASINO BOULEVARD, BACK IN WILLIAM NICOL DRIVE, VIA SLOWNS SHOPPING CENTER, BACK INTO WILLIAM NICOL, LEFT INTO KING FISHER STREET, PROCEED INTO DOUGLAS SHOPPING CENTRE, BACK INTO WILLIAM NICOL, LEFT INTO FOURWAY SHOPPING CENTRE, BACK INTO WILLIAM NICOL VIA FOURWAYS GARDEN VIA LONEHILL SHOPPING CENTRE, BACK INTO MAIN ROAD, LEFT INTO WITKOPEN, LEFT INTO SUNNINGHILL BUSINESS PARK, TURN BACK WITH NANYUKA STREET INTO BOWLING STREET INTO GALOR MANOR, INTO GALOR MANOR SHOPPING CENTRE, LEFT INTO KELVIN DRIVE, INTO WOODMEAD SHOPPING CENTRE, LEFT INTO MAIN PRETORIA ROAD, INTO GIBSON DRIVE, INTO BARKLEY SHOPPING CENTRE, INTO KELVIN SHOPPING CENTRE, BACK INTO MAIN PRETORIA, INTO WOODLANDS DRIVE, LEFT INTO BOWLING STREET, INTO KRAMERVILLE CBD AREA, INTO CATHRINE STREET, **RIGHT INTO 5TH STREET TAXI RANK**

RETURN WITH THE SAME ROUTE AS ABOVE IN REVERSE

1) AOGPGP0110997 2) SL HLATSHWAYO 7410285452086 2

4) not available New OL

6)

 2-7TH AVENUE, ALEXANDRA, JOHANNESBURG, 2792 ALEXANDRA TAXI ASSOCIATION
 1 x 14 (Seating)
 Gazette Number: GPGWR294(NEW APPL) (30 Jun

~,

2017

2017)

7.1.) Proposed List of Routes

7.1.1.) Minibus taxi-type service

7.1.1.1. ALEXANDRA MAIN TAXI RANK @ 15TH AVENUE (Origin), DENVER BUS AND TAXI TERMINUS @ MAIN REEF ROAD (Destination) - GPCOJATA0335(1001KI1001LC10051477)FROM ALEXANDRA MAIN TAXI RANK @ 15TH AVENUE, TURN RIGHT INTO ROOSEVELDT STREET, RIGHT INTO WATT STREET, INTO PAN AFRICA TAXI RANK, LEFT INTO 3RD STREET, RIGHT INTO WATT STREET, INTO MAIN PRETORIA ROAD, PROCEED TO LOUIS BOTHA, TURN , LEFT INTO ACORN AVENUE, LEFT INTO ST PETER ROAD, PROCEED TO BEZUIDENHOUT STREET, PROCEED ECKSTEIN STREET, PROCEED INNES STREET, PROCEED INTO OBSERVATORY AVENUE, JOINING THE CURVE, 5TH STREET, INTO KITCHENER AVENUE, PROCEED TO MARATHON STREET, RIGHT INTO JULES STREET, THEN LEFT INTO 1ST STREET, PROCEED INTO MAIN REEF IN DENVER PROCEED THROUGH TO LOWER GERMISTON(OFF-LOAD AND PICK-UP)

RETURN: USE SAME ROAD UNTIL PAN AFRICA TAXI RANK, LEFT INTO 2ND STREET, PROCEED INTO SELBOURNE, LEFT TO 12TH AVENUE, RIGHT INTO SELBOURNE NORTH, RIGHT INTO 15TH AVENUE, LEFT INTO SELBOURNE, RIGHT TO 18TH AVENUE, LEFT TO ROOSEVELDT VIA EASTBANK, VIA FAR EASTBANK, RIGHT INOT FAR EASTBANK DRIVE, LEFT INTO SOUTH AFRICA CRESCENT IN TSUTSUMANI VILLAGE. BACK TO TAXI RANK IN 15TH AVENUE.

- 7.1.1.2. ALEXANDRA MAIN TAXI RANK @ 15TH AVENUE (Origin), KEMPTON PARK STATION TAXI RANK (Destination) -GPCOJATA0309(1001KI1001K610051479)FROM ALEXANDRA MAIN TAXI RANK AT 15TH AVENUE, TURN RIGHT INTO ROOSEVELT ROAD, RIGHT INTO WATT STREET, INTO PAN AFRICA TAXI RANK, RIGHT INTO 2ND STREET, TURN LEFT INTO LONDON ROAD, RIGHT INTO CANNING ROAD, PROCEED INTO MAIN ROAD, PROCEED INTO WORDSWORTH ROAD, TURN LEFT INTO MODDERFONTEIN ROAD, CURVE RIGHT INTO JOHANNESBURG ROAD, PROCEED INTO CENTENARY ROAD, LEFT INTO HIGH STREET, LEFT INTO BLOEMFONTEIN AVENUE, INTO BUS AND TAXI TERMINALS IN MODDERFONTEIN, RETURN BACK INTO BLOEMFONTIEN AVENUE, VIA HIGH STREET, VIA FOUNDERS VIEW (DROP OFF & PICK UP) LEFT INTO (R25) KEMPTON PARK PROCEED TO (M39) KEMPTON PARK, TURN LEFT INTO C.R. SWART STREET, TURN RIGHT INTO PRETORIA ROAD, TURN RIGHT INTO KEMPTON PARK TAXI RANK AND BACK, RETURN THE SAME ROUTE IN REVERSE.
- 7.1.1.3. ALEXANDRA MAIN TAXI RANK @ 15TH AVENUE (Origin), ALEXANDRA LOCAL OPERATIONS (Destination) -GPCOJATA0327(1001KI1001L900051483)FROM ALEXANDRA MAIN TAXI RANK AT 15TH AVENUE ALEXANDRA VIA THE FOLLOWING ROUTES TO PAN AFRICA: SELBOURNE STREET, INTO JOE NHLANHLA STREET, VASCO DA GAM, MALBORO, ROOSEVELT, EASTBANK, TSUTSUMANI VILLAGE AND LONDON ROAD, AND BACK INTO THE RANK AT 15TH AVENUE RANK, IN REVERSE.
- 7.1.1.4. ALEXANDRA MAIN TAXI RANK @ 15TH AVENUE (Origin), SANDRINGHAM MAIN TAXI RANK (Destination) -GPCOJATA0312(1001KI1001KV00051489)FROM ALEXANDRA MAIN TAXI RANK AT 15TH AVENUE, TURN RIGHT INTO ROOSEVELDT, RIGHT INTO WATT STREET, TURN RIGHT INTO PAN AFRICA TAXI RANK, TURN RIGHT INTO 2ND STREET,TURN LEFT INTO JOHANNESBURG ROAD, PROCEED TO PRETORIA ROAD, LEFT INTO MODDERFONTEIN ROAD, PROCEED INTO GEORGE AVENUE, LEFT INTO ANNE STREET, INTO THE SANDRINGHAM MAIN TAXI RANK.

RETURN JOURNEY: SAME AS ROUTE VERIFIED BY KHUTHELE! (* TO BE COPIED AND PASTE)

- 7.1.1.5. ALEXANDRA MAIN TAXI RANK @ 15TH AVENUE (Origin), EDEN MALL MAIN TAXI RANK (EDENVALE) (Destination) - GPCOJATA0308(1001KI1001KQ00051490)FROM ALEXANDRA MAIN TAXI RANK AT 15TH AVENUE, TURN RIGHT INTO ROOSEVELDT, RIGHT INTO WATT STREET, VIA PAN AFRICA TAXI RANK. TURN RIGHT INTO 2NDSTREET, TURN LEFT INTO LONDON ROAD, RIGHT INTO CANNING AVENUE, PROCEED INTO MAIN ROAD, PROCEED INTO WORDSWORTH ROAD, LEFT INTO MODDERFONTEIN ROAD, RIGHT INTO M37 EDENVALE ROAD, LEFT INTO TERRACE ROAD, VIA SHAKA TAXI RANK, BACK INTO TERRACE ROAD, RIGHT INTO COLUMBUS STREET, PROCEED INTO FOUNTAIN ROAD, TURN LEFT INTO EDENVALE ROAD, OFF LOAD AND PICK UP AT EASTELEIGH TAXI RANK. PROCEED INTO EDENVALE ROAD, TURN LEFT INTO VOORTREKKER AVENUE, TURN LEFT INTO EDEN MALL TAXI RANK, TURN LEFT INTO THIRD STREET, RIGHT INTO VAN RIEBEECK AVENUE, IN RETURN USING THE SAME ROUTES INDICATED ABOVE.
- 7.1.1.6. ALEXANDRA MAIN TAXI RANK @ 15TH AVENUE (Origin), EASTGATE MAIN TAXI RANK @ THE SHOPPING CENTRE (Destination) - GPCOJATA0336(1001KI1001LD10051473)STARTING FROM ALEXANDRA MAIN TAXI RANK AT 15TH AVENUE TAXI RANK, TURN RIGHT INTO ROOSEVELDT, RIGHT INTO WATT STREET, INTO PAN AFRICA

TAXI RANK, LEFT INTO 3RD STREET, RIGHT INTO WATT STREET, LEFT INTO MAIN PRETORIA ROAD, PROCEED TO LOUIS BOTHA AVENUE, LEFT INTO ATHOL AVENUE, PROCEED LEFT INTO FREDERICK STREET. PROCEED INTO FRIEDLAND AVENUE, INTO QUEENS STREET, LEFT INTO CUMBERLAND ROAD, PROCEED INTO BRADFORD ROAD, LEFT INTO EASTGATE TAXI RANK. (OFFLOAD AND PICK-UP PASSENGERS). RETURN INTO CUMBERLAND ROAD, LEFT INTO BEDFORDVIEW SHOPPING COMPLEX, BACK INTO CUMBERLAND ROAD, LEFT INTO KITCHENER AVENUE THROUGH TO MARATHON STREET, RIGHT INTO JULES STREET, TURN LEFT INTO 1ST STREET JOIN MAIN REEF ROAD, LEFT INTO LOWER GERMISTON ROAD, BACK TO MAIN REEF ROAD, USING THE SAME ROUTES UP TO EASTGATE TAXI RANK.

RETURN JOURNEY: USING THE SAME ROUTE TO PAN AFRICA TAXI RANK, LEFT INTO 2ND STREET, PROCEED TO SELBOURNE, LEFT INTO 12TH AVENUE, RIGHT INTO SELBOURNE NORTH, RIGHT INTO 15TH AVENUE, LEFT INTO SELBOURNE, RIGHT INTO 18TH AVENUE VIA EASTBANK, VIA FAR EASTBANK, RIGHT INTO FAR EASTBANK DRIVE, LEFT INTO SA AVENUE, PROCEED TO SA CRESCENT INTO TSUTSUMANI VILLAGE, BACK INTO TAXI RANK @ 15TH AVENUE

1) AOGPGP0111027 2) MS MODILA 7103036070089 3	3) NO 168 MORKEL ROAD, LYNDHURST, JOHANNESBURG, 2190 ALEXANDRA TAXI ASSOCIATION
 not available New OL 6) 	5) 1 x 14 (Seating) Gazette Number: GPGWR294(NEW APPL) (30 Jun 2017)

- 7.1.) Proposed List of Routes
- 7.1.1.) Minibus taxi-type service
- 7.1.1.1. JOHANNESBURG PARK CENTRAL TAXI RANK/JACK MINCER (Origin), NORWOOD BUS AND TAXI TERMINAL AT ATHOL AND HAMLIN STREET (Destination) - GPCOJATA0321(1001KS1001L300051464)FROM JOHANNESBURG PARK CENTRAL TAXI RANK/ JACK MINCER TAXI RANK, LEFT INTO TWIST STREET, INTO CLAREDON PLACE, LOUIS BOTHA, TURN LEFT INTO OSBORN DRIVE, TURN RIGHT INTO GRANT AVENUE, PROCEED INTO 6TH AVENUE, TURN RIGHT INTO NORWOOD SHOPPING CENTRE, BACK INTO 6TH AVENUE, TURN RIGHT INTO HAMLIN EXTENSION, TURN INTO BUS AND TAXI TERMINAL AT ATHOL ROAD, BACK INTO HAMLIN STREET, TURN RIGHT INTO SCOTTS STREET (OFF-LOAD & PICK UP PASSENGERS), BACK INTO HAMLIN STREET, INTO BUS & TAXI TERMINAL AND RETURN VIA THE SAME ROUTE IN REVERSE.
- 7.1.1.2. ALEXANDRA MAIN TAXI RANK @ 15TH AVENUE (Origin), DOORNFONEIN BUS AND TAXI TERMINALS (RANK) (Destination) - GPCOJATA0314(1001KI1001KX00051488)FROM ALEXANDRA MAIN TAXI RANK AT 15TH AVENUE, TURN RIGHT INTO ROOSEVELDT, RIGHT INTO WATT STREET, PROCEED TO PAN AFRICA TAXI RANK TURN LEFT INTO 3RD STREET, TURN RIGHT INTO WATT STREET, TURN LEFT INTO MAIN PRETORIA ROAD PROCEED INTO LOUIS BOTHA AVENUE, TURN LEFT INTO JOE SLOVO DRIVE, LEFT INTO ST ANDREWS STREET, TURN RIGHT INTO BUS AND TAXI TERMINALS IN DOORFONTEIN.

RETURN JOURNEY: TURN RIGHT INTO CHARLES STREET, BACK INTO JOE SLOVO, RETURN JOUNEY AS DESCRIBED ABOVE IN REVERSE.

7.1.1.3. JOHANNESBURG JACK MINCER TAXI RANK (Origin), QUEENS (Parktown Estate) (Destination) -GPCOJATA0341(1001YI135KIH00058476)FROM JOHANNESBURG PARK CENTRAL / JACK MINCER TAXI RANK, LOAD, TURN RIGHT INTO TWIST STREET, TURN LEFT INTO CLARENDON PLACE, TURN LEFT INTO BOUNDARY ROAD, TURN LEFT INTO RIDGE ROAD, TURN RIGHT INTO YORK STREET, PROCEED INTO JUBILEE STREET, TURN RIGHT INTO QUEENS STREET, PROCEED TO JOHANNESBURG HOSPITAL TAXI RANK, DROP OFF AND LOAD.

RETURN ROUTE

FROM JOHANNEBSURG HOSPITAL TAXI RANK, LOAD, TURN LEFT INTO JUBILEE STREET, PROCEED AND TURN LEFT INTO RIDGE ROAD, TURN RIGHT INTO BOUNDARY ROAD, TURN RIGHT INTO WILLIES ROAD, TURN LEFT INTO CLAIM STREET, TURN RIGHT INTO PLEIN STREET, PROCEED INTO JOHANNESBURG PARK CENTRAL TAXI RANK, DROP OFF AND LOAD.

7.1.1.4. ALEXANDRA MAIN TAXI RANK @ 15TH AVENUE (Origin), NATALSPRUIT HOSPITAL TAXI RANK IN KATLEHONG (Destination) - GPCOJATA0323(1001KI1001L510051478)FROM ALEXANDRA MAIN TAXI RANK @ 15TH AVENUE, TURN RIGHT INTO ROOSEVELT, TURN RIGHT INTO WATT STREET, TURN LEFT INTO 2ND STREET, TURN INTO PAN AFRICA TAXI RANK, TURN LEFT INTO LONDON ROAD, TURN RIGHT INTO CANNING ROAD, INTO MAIN ROAD THEN PROCEED TO WORDSWORTH ROAD, TURN LEFT INTO MODDERFONTEIN ROAD, LEFT INTO N3, LEFT INTO R103, INTO REEF ROAD, INTO MASAKHANE STREET, INTO KGOTSO STREET, RIGHT INTO NATALSPRUIT TAXI RANK IN KATLEHONG.

RETURN JOURNEY: FROM KATLEHONG WITH THE SAME ROUTE UP TO PAN AFRICA TAXI RANK, LEFT INTO SECOND STREET, RIGHT INTO SELBOURNE STREET, LEFT INTO 12TH AVENUE, RIGHT INTO SELBOURNE NORTH, RIGHT INTO 15TH AVENUE, LEFT INTO SELBOURNE, RIGHT INTO 18TH AVENUE, LEFT INTO ROOSEVELDT VIA FAR EASTBANK, RIGHT INTO FAR EASTBANK DRIVE, LEFT INTO AFRICA STREET, INTO SOUTH AFIRICA CRESCENT INTO TSUTSUMANI VILLAGE AND RETURN TO 15TH AVENUE TAXI RANK.

7.1.1.5. ALEXANDRA MAIN TAXI RANK @ 15TH AVENUE (Origin), JOHANNESBURG TEMPORARY ALLOCATED TAXI RANK @ CNR ALBERT & DELVERS STREET (Destination) - GPCOJATA0324(1001KI1001L600051484)FROM ALEXANDRA MAIN TAXI RANK AT 15TH AVENUE, RIGHT INTO ROOSEVELDT STREET, RIGHT INTO WATT STREET INTO PAN AFRICA TAXI RANK, LEFT INTO 3RD STREET, RIGHT INTO WATT STREET, LEFT INTO MAIN PRETORIA ROAD, PROCEED TO LOUIS BOTHA AVENUE, PROCEED TO CLARENDON PLACE, PROCEED TO KLEIN STREET, PROCEED INTO VON WILLIEGH STREET, LEFT INTO JOHANNESBURG TEMPOARY ALLOCATED TAXI RANK @ CORNER OF ALBERT AND DELVERS STREET).

RETURN JOURNEY, WITH THE SAME ROUTE UP TO PAN AFRICA TAXI RANK, LEFT INTO 2ND STREET, PROCEED TO SELBOURNE STREET, LEFT INTO 12TH AVENUE, RIGHT INTO SELBOURNE NORTH, RIGHT INTO 15TH AVENUE, LEFT INTO SELBOURNE, RIGHT INTO 18TH AVENUE, LEFT INTO ROOSEVELDT VIA EASTBANK, FAR EASTBANK, RIGHT INTO FAR EASTBANK DRIVE, LEFT INTO SOUTH AFRICA CRESCENT IN TSUTSUMANI VILLAGE, BACK USING SAME ROUTE TO 15TH AVENUE TAXI RANK.

- 7.1.1.6. ALEXANDRA MAIN TAXI RANK @ 15TH AVENUE (Origin), ALEXANDRA LOCAL OPERATIONS (Destination) -GPCOJATA0327(1001KI1001L900051483)FROM ALEXANDRA MAIN TAXI RANK AT 15TH AVENUE ALEXANDRA VIA THE FOLLOWING ROUTES TO PAN AFRICA: SELBOURNE STREET, INTO JOE NHLANHLA STREET, VASCO DA GAM, MALBORO, ROOSEVELT, EASTBANK, TSUTSUMANI VILLAGE AND LONDON ROAD, AND BACK INTO THE RANK AT 15TH AVENUE RANK, IN REVERSE.
- 7.1.1.7. ALEXANDRA MAIN TAXI RANK @ 15TH AVENUE (Origin), JOHANNESBURG PARK CENTRAL TAXI RANK/JACK MINCER (Destination) - GPCOJATA0326(1001KI1001KS00051476)FROM ALEXANDRA MAIN TAXI RANK @ 15TH AVENUE, RIGHT INTO ROOSEVELDT, RIGHT INTO WATT STREET INTO PAN AFRICA TAXI RANK, LEFT INTO 3RD STREET, RIGHT INTO WATT STREET, LEFT INTO MAIN PRETORIA ROAD PROCEED INTO LOUIS BOTHA AVENUE VIA BALFOUR SHOPPING CENTRE VIA ORANGE GROVE VIA YEOVILLE PROCEED TO CLAREDON PLACE PROCEED TO KLEIN STREET, LEFT INTO BREE STREET, LEFT INTO TWIST STREET INTO JACK MINCER/PARK CENTRAL TAXI RANK.

RETURN JOURNEY: TURN LEFT INTO TWIST INTO CLAREDON PLACE THEN USE THE SAME ROUTE AS ABOVE.

ALTERNATIVE RETURN JOURNEY:

FROM JACK MINCER, LEFT INTO TWIST, TURN RIGHT INTO CLAREDON PLACE, PROCEED TO LOUIS BOTHA, TURN LEFT INTO HOUGHTON DRIVE, PROCEED TO JOE SLOVO DRIVE, RIGHT INTO N1 SOUTH INTO N1 NORTH, OFF-RAMP INTO GREYSTON DRIVE, TURN RIGHT INTO GREYSTON DRIVE, PROCEED TO RAUTENBACH STREET, LEFT INTO FOX STREET, RIGHT INTO THORA CRESENT, LEFT MAIN PRETORIA ROAD, RIGHT INTO 4TH STREET IN MALBORO, RIGHT INTO 1ST AVENUE, LEFT INTO VASCO DA GAMA, RIGHT INTO 16TH AVENUE, RIGHT INTO SELBOURNE STREET INTO 15 TH AVENUE MAIN TAXI RANK.

1) AOGPGP011108 3	5 2) MJ NGIDI 5410315283081	,	REET, DOORNFONTEIN, RG, 2094 ALEXANDRA TAXI
 4) not available 6) 	New OL	5) 1 x 14 (Seating) Gazette Number:) GPGWR294(NEW APPL) (30 Jun 2017)

7.1.) Proposed List of Routes

7.1.1.) Minibus taxi-type service

7.1.1.1. ALEXANDRA MAIN TAXI RANK @ 15TH AVENUE (Origin), JOHANNESBURG TEMPORARY ALLOCATED TAXI RANK @ CNR ALBERT & DELVERS STREET (Destination) - GPCOJATA0324(1001KI1001L600051484)FROM ALEXANDRA MAIN TAXI RANK AT 15TH AVENUE, RIGHT INTO ROOSEVELDT STREET, RIGHT INTO WATT STREET INTO PAN AFRICA TAXI RANK, LEFT INTO 3RD STREET, RIGHT INTO WATT STREET, LEFT INTO MAIN PRETORIA ROAD, PROCEED TO LOUIS BOTHA AVENUE, PROCEED TO CLARENDON PLACE, PROCEED TO KLEIN STREET, PROCEED INTO VON WILLIEGH STREET, LEFT INTO JOHANNESBURG TEMPOARY ALLOCATED TAXI RANK @ CORNER OF ALBERT AND DELVERS STREET).

RETURN JOURNEY, WITH THE SAME ROUTE UP TO PAN AFRICA TAXI RANK, LEFT INTO 2ND STREET, PROCEED T0 SELBOURNE STREET, LEFT INTO 12TH AVENUE, RIGHT INTO SELBOURNE NORTH, RIGHT INTO 15TH AVENUE, LEFT INTO SELBOURNE, RIGHT INTO 18TH AVENUE, LEFT INTO ROOSEVELDT VIA EASTBANK, FAR EASTBANK, RIGHT INTO FAR EASTBANK DRIVE, LEFT INTO SOUTH AFRICA CRESCENT IN TSUTSUMANI VILLAGE, BACK USING SAME ROUTE TO 15TH AVENUE TAXI RANK.

7.1.1.2. ALEXANDRA MAIN TAXI RANK @ 15TH AVENUE (Origin), DOORNFONEIN BUS AND TAXI TERMINALS (RANK) (Destination) - GPCOJATA0314(1001KI1001KX00051488)FROM ALEXANDRA MAIN TAXI RANK AT 15TH AVENUE, TURN RIGHT INTO ROOSEVELDT, RIGHT INTO WATT STREET, PROCEED TO PAN AFRICA TAXI RANK TURN LEFT INTO 3RD STREET, TURN RIGHT INTO WATT STREET, TURN LEFT INTO MAIN PRETORIA ROAD PROCEED INTO LOUIS BOTHA AVENUE, TURN LEFT INTO JOE SLOVO DRIVE, LEFT INTO ST ANDREWS STREET, TURN RIGHT INTO BUS AND TAXI TERMINALS IN DOORFONTEIN.

RETURN JOURNEY: TURN RIGHT INTO CHARLES STREET, BACK INTO JOE SLOVO, RETURN JOUNEY AS DESCRIBED ABOVE IN REVERSE.

7.1.1.3. ALEXANDRA MAIN TAXI RANK @ 15TH AVENUE (Origin), NATALSPRUIT HOSPITAL TAXI RANK IN KATLEHONG (Destination) - GPCOJATA0323(1001KI1001L510051478)FROM ALEXANDRA MAIN TAXI RANK @ 15TH AVENUE, TURN RIGHT INTO ROOSEVELT, TURN RIGHT INTO WATT STREET, TURN LEFT INTO 2ND STREET, TURN INTO PAN AFRICA TAXI RANK, TURN LEFT INTO LONDON ROAD, TURN RIGHT INTO CANNING ROAD, INTO MAIN ROAD THEN PROCEED TO WORDSWORTH ROAD, TURN LEFT INTO MODDERFONTEIN ROAD, LEFT INTO N3, LEFT INTO R103, INTO REEF ROAD, INTO MASAKHANE STREET, INTO KGOTSO STREET, RIGHT INTO NATALSPRUIT TAXI RANK IN KATLEHONG.

RETURN JOURNEY: FROM KATLEHONG WITH THE SAME ROUTE UP TO PAN AFRICA TAXI RANK, LEFT INTO SECOND STREET, RIGHT INTO SELBOURNE STREET, LEFT INTO 12TH AVENUE, RIGHT INTO SELBOURNE NORTH, RIGHT INTO 15TH AVENUE, LEFT INTO SELBOURNE, RIGHT INTO 18TH AVENUE, LEFT INTO ROOSEVELDT VIA FAR EASTBANK, RIGHT INTO FAR EASTBANK DRIVE, LEFT INTO AFRICA STREET, INTO SOUTH AFIRICA CRESCENT INTO TSUTSUMANI VILLAGE AND RETURN TO 15TH AVENUE TAXI RANK.

- 7.1.1.4. JOHANNESBURG PARK CENTRAL TAXI RANK/JACK MINCER (Origin), NORWOOD BUS AND TAXI TERMINAL AT ATHOL AND HAMLIN STREET (Destination) - GPCOJATA0321(1001KS1001L300051464)FROM JOHANNESBURG PARK CENTRAL TAXI RANK/ JACK MINCER TAXI RANK, LEFT INTO TWIST STREET, INTO CLAREDON PLACE, LOUIS BOTHA, TURN LEFT INTO OSBORN DRIVE, TURN RIGHT INTO GRANT AVENUE, PROCEED INTO 6TH AVENUE, TURN RIGHT INTO NORWOOD SHOPPING CENTRE, BACK INTO 6TH AVENUE, TURN RIGHT INTO HAMLIN EXTENSION, TURN INTO BUS AND TAXI TERMINAL AT ATHOL ROAD, BACK INTO HAMLIN STREET, TURN RIGHT INTO SCOTTS STREET (OFF-LOAD & PICK UP PASSENGERS), BACK INTO HAMLIN STREET, INTO BUS & TAXI TERMINAL AND RETURN VIA THE SAME ROUTE IN REVERSE.
- 7.1.1.5. JOHANNESBURG PARK CENTRAL TAXI RANK/JACK MINCER (Origin), SANDTON MAIN TAXI RANK @ 5TH STREET (Destination) - GPCOJATA0328(1001KS1001KU00051467)FROM JOHANNESBURG PARK CENTRAL TAXI RANK/ JACK MINCER, TURN LEFT INTO TWIST, TURN RIGHT INTO CLARENDEN PLACE, PROCEED TO LOUIS BOTHA AVENUE, LEFT INTO HOUGHTON DRIVE INTO JOE SLOVO DRIVE, TURN RIGHT INTO NEWTON ROAD, TURN LEFT WEST STREET, PROCEED STRAIGHT INTO CENTRAL STREET. TURN RIGHT INTO PRETORIA STREET VIA OAKLANDS, LEFT INTO KRUGER STREET, TURN LEFT INTO ATHOL OAKLANDS ROADS VIA BERNAM, TURN LEFT INTO CENTRAL AVENUE, TURN RIGHT INTO RIVONIA ROAD. LEFT INTO SANDTON TAXI RANK, BACK INTO RIVONIA ROAD, TURN LEFT INTO GRAYSTON DRIVE, TURN RIGHT INTO 11TH STREET IN BENMORE. VIA PARKMORE BUS AND TAXI TERMINAL , PROCEED TO PARKMORE GARDERNS, TURN RIGHT INTO OLYMPIA AVENUE, PROCEED INTO COLERAINE DRIVE TURN LEFT INTO BALLYCLARE DRIVE, RIGHT INTO RIVER CLUB SHOPPING CETRE, LFET INTO COLERAINE DRIVE, TURN LEFT INTO SUMMIT DRIVE INTO RIVERSIDE SHOPING CENTRE, BACK INTO BRYNSTON DRIVE, BACK INTO SUMMIT DRIVE VIA MORNING SHOPPING CENTRE, PROCEED TO MORNING SIDE MANOR, BACK INTO RIVONIA ROAD, RIGHT INTO RIVONIA BOULERVARD, LEFT INTO 12TH STREET, PETER VALE BACK INTO RIVONIA ROAD, LEFT INTO WITKOPEN, R564, LEFT INTO CAMBRIDGE BUSINESS PARK, INTO CAMBRIDGE ROAD INTO PETER VALE, TURN RIGHT INTO PAULSHOF PROCEED TO UMHLANGA AVENUE, LEFT INTO WITKOPEN ROAD(R564), LEFT INTO RIVONIA ROAD, PROCEED TO LEEUKOP GOLF COURSE.RETURN TO LEEUKOP ROAD INTO THE SHOPPING CENTER, INTO RIVONIA ROAD, LEFT INTO WITKOPEN, LEFT INTO NANYUKI ROAD INT SUNNINGHILL BUSINNES PARK, BACK INTO NANYUKI ROAD INTO BOLLING AVENUE, INTO GALOR MANOR, RIGHT INTO GALOR MANOR SHOPPING CENTER, BACK INTO BOLLING ROAD, STRAIGHT INTO KRAMER VILLE CBD AREA, PROCEED TO CATHRINE STREET, INTO 5TH STREET TAXI RANK IN SANDTON.

7.1.1.6. JOHANNESBURG PARK CENTRAL TAXI RANK/JACK MINCER (Origin), FOURWAYS SHOPPING CENTRE MAIN TAXI RANK (Destination) - GPCOJATA0338(1001KS1001LE00051466)FROM JOHANNESBURG PARK CENTRAL TAXI RANK/ JACK MINCER, TURN LEFT INTO TWIST STREET, TURN RIGHT INTO CLAREDON PLACE, PROCEED TO LOUIS BOTHA AVENUE, TURN LEFT INTO HOUGHTON DRIVE, PROCEED TO JOE SLOVO DRIVE, INTO N1 NORTH, PROCEED TO BEN SCHOEMAN INTO ROODEPOORT HIGHWAY, TURN LEFT R511 WILLIAM NICOL DRIVE, TURN SLOWNS SHOPPING CENTER, BACK INTO WILLIAM NICOL, LEFT INTO KING FISCHER STREET, INTO DOUGLASDALE SHOPPING CENTRE, BACK INTO WILLIAM NICOL, TURN RIGHT INTO MONTE CASINO BULARVARD, INTO TAXI RANK AT MONTE CASINO (OFF-LOADING & PICK UP PASSENGERS), TURN LEFT INTO WITTENKOPEN ROAD, RIGHT INTO PINELOPE STREET, INTO FOURWAYS CROSSING SHOPPING CENTRE, LEFT INTO WILLIAM NICOL, INTO GRAIGAVON STREET, INTO FOURWAY SHOPPING CENTRE, DASSENGERS), PROCEED TO ROOS STREET, TURN RIGHT INTO URANIUM STREET, RIGHT INTO LONEHILL BULAVARD INTO LONHILLE SHOPPING CENTRE, INTO TAXI LOADING BAY,

RETURN JOURNEY:

TURN RIGHT INTO LONEHILLE BOULEVARD, TURN LEFT INTO MAIN ROAD LEFT INTO ZINNIA ROAD INTO CASTLE KAYALAMI. BACK INTO MAIN ROAD. TURN RIGHT INTO WITKOPPEN ROAD, RIGHT INTO WILLIAM NICOL, AND LEFT INTO GRAIGAVON INTO FOURWAYS TAXI RANK. BACK TO JOHANNESBURG USING THE SAME ROUTE.

7.1.1.7. RANDBURG MALL TAXI RANK @ JAN SMUTS & HENDRICK VERWOERD DRIVE (Origin), JOHANNESBURG PARK CENTRAL TAXI RANK/JACK MINCER (Destination) - GPCOJATA0340(1001L81001KS00051471)FROM RANDBURG MALL TAXI RANK AT JAN SMUTS AND HENDRICK VERWOERD AVENUES, TURN RIGHT INTO JAN SMUTS AVENUE, LEFT INTO WELLS AVENUE, PROCEED INTO MAIN AVENUE, RIGHT INTO 4TH AVENUE, PROCEED INTO 7TH AVENUE, LEFT INTO NEW TOWN AVENUE, VIA KILLARNEY, RIGHT INTO JOE SLOVO DRIVE, PROCEED INTO HOUGHTON DRIVE, RIGHT INTO LOUIS BOTHA AVENUE, TURN LEFT INTO CLAIM STREET, TURN RIGHT INTO PLEIN STREET INTO JACK MINCER/PARK CENTRAL TAXI RANK.

RETURN JOURNEY: LEFT INTO TWIST STREET, RIGHT INTO CLAREDON PLACE, THEN FOLLOW THE ROUTE AS ABOVE.

7.1.1.8. JOHANNESBURG PARK CENTRAL TAXI RANK/JACK MINCER (Origin), SANDTON MAIN TAXI RANK @ 5TH STREET (Destination) - GPCOJATA0329(1001KS1001KU00051458)FROM JOHANNESBURG PARK CENTRAL TAXI RANK, LEFT INTO TWIST STREET, RIGHT CLARENDON PLACE, PROCEED TO LOUIS BOTHA, LEFT HOUGHTON DRIVE, PROCEED TO JOE SLOVO DRIVE TURN INTO RIGHT 2ND STREET, LEFT INTO WEST STREET, PROCEED INTO CENTRAL STREET, RIGHT INTO KRUGER STREET, LEFT INTO ATHOL OAKLANDS, VIA BERNAM, LEFT INTO CORLETT DRIVE, RIGHT INTO RUDD, VIA ILLOVO, INTO RIVONIA ROAD, LEFT INTO WITKOPPEN, INTO CAMBRIDGE ROAD IN PETERVALE. BACK TO SANDTON MAIN TAXI RANK AT 5TH STREET AND BACK IN THE SAME ROUTE IN REVERSE.

1) AOGPGP0112568 2) ZV MAYABA 6304215563081 6	3) P O BOX 478, BRAMLEY, JOHANNESBURG, 2018 ALEXANDRA TAXI ASSOCIATION
4) not available New OL	5) 1 x 15 (Seating)
6)	Gazette Number: GPGWR294(NEW APPL) (30 Jun 2017)

- 7.1.) Proposed List of Routes
- 7.1.1.) Minibus taxi-type service
- 7.1.1.1. ALEXANDRA MAIN TAXI RANK @ 15TH AVENUE (Origin), DOORNFONEIN BUS AND TAXI TERMINALS (RANK) (Destination) - GPCOJATA0314(1001KI1001KX00051488)FROM ALEXANDRA MAIN TAXI RANK AT 15TH AVENUE, TURN RIGHT INTO ROOSEVELDT, RIGHT INTO WATT STREET, PROCEED TO PAN AFRICA TAXI RANK TURN LEFT INTO 3RD STREET, TURN RIGHT INTO WATT STREET, TURN LEFT INTO MAIN PRETORIA ROAD PROCEED INTO LOUIS BOTHA AVENUE, TURN LEFT INTO JOE SLOVO DRIVE, LEFT INTO ST ANDREWS STREET, TURN RIGHT INTO BUS AND TAXI TERMINALS IN DOORFONTEIN.

RETURN JOURNEY: TURN RIGHT INTO CHARLES STREET, BACK INTO JOE SLOVO, RETURN JOUNEY AS DESCRIBED ABOVE IN REVERSE.

7.1.1.2. JOHANNESBURG JACK MINCER TAXI RANK (Origin), QUEENS (Parktown Estate) (Destination) -GPCOJATA0341(1001YI135KIH00058476)FROM JOHANNESBURG PARK CENTRAL / JACK MINCER TAXI RANK, LOAD, TURN RIGHT INTO TWIST STREET, TURN LEFT INTO CLARENDON PLACE, TURN LEFT INTO BOUNDARY ROAD, TURN LEFT INTO RIDGE ROAD, TURN RIGHT INTO YORK STREET, PROCEED INTO JUBILEE STREET, TURN RIGHT INTO QUEENS STREET, PROCEED TO JOHANNESBURG HOSPITAL TAXI RANK, DROP OFF AND LOAD.

RETURN ROUTE

FROM JOHANNEBSURG HOSPITAL TAXI RANK, LOAD, TURN LEFT INTO JUBILEE STREET, PROCEED AND TURN LEFT INTO RIDGE ROAD, TURN RIGHT INTO BOUNDARY ROAD, TURN RIGHT INTO WILLIES ROAD, TURN LEFT INTO CLAIM STREET, TURN RIGHT INTO PLEIN STREET, PROCEED INTO JOHANNESBURG PARK CENTRAL TAXI RANK, DROP OFF AND LOAD.

- 7.1.1.3. ALEXANDRA MAIN TAXI RANK @ 15TH AVENUE (Origin), ALEXANDRA LOCAL OPERATIONS (Destination) -GPCOJATA0327(1001KI1001L900051483)FROM ALEXANDRA MAIN TAXI RANK AT 15TH AVENUE ALEXANDRA VIA THE FOLLOWING ROUTES TO PAN AFRICA: SELBOURNE STREET, INTO JOE NHLANHLA STREET, VASCO DA GAM, MALBORO, ROOSEVELT, EASTBANK, TSUTSUMANI VILLAGE AND LONDON ROAD, AND BACK INTO THE RANK AT 15TH AVENUE RANK, IN REVERSE.
- 7.1.1.4. ALEXANDRA MAIN TAXI RANK @ 15TH AVENUE (Origin), JOHANNESBURG TEMPORARY ALLOCATED TAXI RANK @ CNR ALBERT & DELVERS STREET (Destination) - GPCOJATA0324(1001KI1001L600051484)FROM ALEXANDRA MAIN TAXI RANK AT 15TH AVENUE, RIGHT INTO ROOSEVELDT STREET, RIGHT INTO WATT STREET INTO PAN AFRICA TAXI RANK, LEFT INTO 3RD STREET, RIGHT INTO WATT STREET, LEFT INTO MAIN PRETORIA ROAD, PROCEED TO LOUIS BOTHA AVENUE, PROCEED TO CLARENDON PLACE, PROCEED TO KLEIN STREET, PROCEED INTO VON WILLIEGH STREET, LEFT INTO JOHANNESBURG TEMPOARY ALLOCATED TAXI RANK @ CORNER OF ALBERT AND DELVERS STREET).

RETURN JOURNEY, WITH THE SAME ROUTE UP TO PAN AFRICA TAXI RANK, LEFT INTO 2ND STREET, PROCEED T0 SELBOURNE STREET, LEFT INTO 12TH AVENUE, RIGHT INTO SELBOURNE NORTH, RIGHT INTO 15TH AVENUE, LEFT INTO SELBOURNE, RIGHT INTO 18TH AVENUE, LEFT INTO ROOSEVELDT VIA EASTBANK, FAR EASTBANK, RIGHT INTO FAR EASTBANK DRIVE, LEFT INTO SOUTH AFRICA CRESCENT IN TSUTSUMANI VILLAGE, BACK USING SAME ROUTE TO 15TH AVENUE TAXI RANK.

7.1.1.5. ALEXANDRA MAIN TAXI RANK @ 15TH AVENUE (Origin), NATALSPRUIT HOSPITAL TAXI RANK IN KATLEHONG (Destination) - GPCOJATA0323(1001KI1001L510051478)FROM ALEXANDRA MAIN TAXI RANK @ 15TH AVENUE, TURN RIGHT INTO ROOSEVELT, TURN RIGHT INTO WATT STREET, TURN LEFT INTO 2ND STREET, TURN INTO PAN AFRICA TAXI RANK, TURN LEFT INTO LONDON ROAD, TURN RIGHT INTO CANNING ROAD, INTO MAIN ROAD THEN PROCEED TO WORDSWORTH ROAD, TURN LEFT INTO MODDERFONTEIN ROAD, LEFT INTO N3, LEFT INTO R103, INTO REEF ROAD, INTO MASAKHANE STREET, INTO KGOTSO STREET, RIGHT INTO NATALSPRUIT TAXI RANK IN KATLEHONG.

RETURN JOURNEY: FROM KATLEHONG WITH THE SAME ROUTE UP TO PAN AFRICA TAXI RANK, LEFT INTO SECOND STREET, RIGHT INTO SELBOURNE STREET, LEFT INTO 12TH AVENUE, RIGHT INTO SELBOURNE NORTH, RIGHT INTO 15TH AVENUE, LEFT INTO SELBOURNE, RIGHT INTO 18TH AVENUE, LEFT INTO ROOSEVELDT VIA FAR EASTBANK, RIGHT INTO FAR EASTBANK DRIVE, LEFT INTO AFRICA STREET, INTO SOUTH AFIRICA CRESCENT INTO TSUTSUMANI VILLAGE AND RETURN TO 15TH AVENUE TAXI RANK.

7.1.1.6. ALEXANDRA MAIN TAXI RANK @ 15TH AVENUE (Origin), JOHANNESBURG PARK CENTRAL TAXI RANK/JACK MINCER (Destination) - GPCOJATA0326(1001KI1001KS00051476)FROM ALEXANDRA MAIN TAXI RANK @ 15TH AVENUE, RIGHT INTO ROOSEVELDT, RIGHT INTO WATT STREET INTO PAN AFRICA TAXI RANK, LEFT INTO 3RD STREET, RIGHT INTO WATT STREET, LEFT INTO MAIN PRETORIA ROAD PROCEED INTO LOUIS BOTHA AVENUE VIA BALFOUR SHOPPING CENTRE VIA ORANGE GROVE VIA YEOVILLE PROCEED TO CLAREDON PLACE PROCEED TO KLEIN STREET, LEFT INTO BREE STREET, LEFT INTO TWIST STREET INTO JACK MINCER/PARK CENTRAL TAXI RANK.

RETURN JOURNEY: TURN LEFT INTO TWIST INTO CLAREDON PLACE THEN USE THE SAME ROUTE AS ABOVE.

ALTERNATIVE RETURN JOURNEY:

FROM JACK MINCER, LEFT INTO TWIST, TURN RIGHT INTO CLAREDON PLACE, PROCEED TO LOUIS BOTHA, TURN LEFT INTO HOUGHTON DRIVE, PROCEED TO JOE SLOVO DRIVE, RIGHT INTO N1 SOUTH INTO N1 NORTH, OFF-RAMP INTO GREYSTON DRIVE, TURN RIGHT INTO GREYSTON DRIVE, PROCEED TO RAUTENBACH STREET, LEFT INTO FOX STREET, RIGHT INTO THORA CRESENT, LEFT MAIN PRETORIA ROAD, RIGHT INTO 4TH STREET IN MALBORO, RIGHT INTO 1ST AVENUE, LEFT INTO VASCO DA GAMA, RIGHT INTO 16TH AVENUE, RIGHT INTO SELBOURNE STREET INTO 15 TH AVENUE MAIN TAXI RANK.

- 7.1.1.7. JOHANNESBURG PARK CENTRAL TAXI RANK/JACK MINCER (Origin), LIMBRO PARK BUSINESS CENTRE TEMPORARY ALLOCATED TAXI RANK (Destination) - GPCOJATA0313(1001KS1001KW00051462)FROM JOHANNESBURG PARK CENTRAL TAXI RANK, TURN RIGHT INTO TWIST, CLAREDON PLACE, LOUIS BOTHA AVENUE, RIGHT INTO DUNNATOR, HATHORN, LEFT VILJOEN, JOSEPH AVENUE, ATHOL, JOHANESSBURG ROAD. LEFT INTO 2ND STREET, CORLET DRIVE, VAN DER LINDE, CANNING ROAD, MAIN ROAD, SHAKESPEARE ROAD, RIGHT VICTORIA ROAD, LEFT INTO SHERDIDAN ROAD, RIGHT INTO LONDON ROAD, LEFT INTO 1ST ROAD, LEFT INTO 2ND AVENUE, RIGHT INTO 3RD ROAD, LEFT INTO MALBORO ROAD, RIGHT INTO LIMBRO PARK BUSINESS CENTRE TEMPORARY ALLOCATED TAXI RANK AND RETURN WITH THE SAME ROUTE IN REVERSE.
- 7.1.1.8. JOHANNESBURG PARK CENTRAL TAXI RANK/JACK MINCER (Origin), LIMBRO PARK BUSINESS CENTRE TEMPORARY ALLOCATED TAXI RANK (Destination) - GPCOJATA0332(1001KS1001KW00051456)FROM JCK MINCER PARK CENTRAL TAXI RANK, TURN LEFT INTO TWIST, TURN RIGHT INTO CLARANDON PLACE, PROCEED INTO LOUI BOTHA AVE, TURN RIGHT INTO HATHON STREET, TURNLEFT INTO JOSEPH STREET, TURN RIGHT INTO ATHOL, TURN LEFT INTO JHB ROAD, TURN LEFT MODDERFONTEIN ROAD, TURN LEFT WORDSWORTH STREET, TURN RIGHT INTO SHAKESPEAR STREET,
- 7.1.1.9. JOHANNESBURG PARK CENTRAL TAXI RANK/JACK MINCER (Origin), NORWOOD BUS AND TAXI TERMINAL AT ATHOL AND HAMLIN STREET (Destination) - GPCOJATA0321(1001KS1001L300051464)FROM JOHANNESBURG PARK CENTRAL TAXI RANK/ JACK MINCER TAXI RANK, LEFT INTO TWIST STREET, INTO CLAREDON PLACE, LOUIS BOTHA, TURN LEFT INTO OSBORN DRIVE, TURN RIGHT INTO GRANT AVENUE, PROCEED INTO 6TH AVENUE, TURN RIGHT INTO NORWOOD SHOPPING CENTRE, BACK INTO 6TH AVENUE, TURN RIGHT INTO HAMLIN EXTENSION, TURN INTO BUS AND TAXI TERMINAL AT ATHOL ROAD, BACK INTO HAMLIN STREET, TURN RIGHT INTO SCOTTS STREET (OFF-LOAD & PICK UP PASSENGERS), BACK INTO HAMLIN STREET, INTO BUS & TAXI TERMINAL AND RETURN VIA THE SAME ROUTE IN REVERSE.
- 7.1.1.1 JOHANNESBURG PARK CENTRAL TAXI RANK/JACK MINCER (Origin), MODDERFONTEIN BUS AND TAXI TERMINUS (Destination) - GPCOJATA0322(1001KS1001L400051465)FROM JOHANNESBURG PARK CENTRAL TAXI RANK/ JACK MINCER, TURN LEFT INTO TWIST STREET AND TURN RIGHT INTO CLARENDON PLACE JOINING LOUIS BOTHA AVENUE. PROCEEDING TO ORANGE GROVE AND RIGHT INTO DUNNATOR STREET, LEFT INTO HATHORN STREET STRAIGHT INTO GEORGE AVENUE AND RIGHT INTO CLUB STREET, RIGHT INTO 8TH AVENUE, RIGHT INTO 4TH STREET, TURN LEFT INTO VAN RIEBEECK IN EDENVALE AND PROCEED WITH VAN RIEBEECK STREET, TURN RIGHT INTO GREENSTONE SHOPPING CENTRE, BACK INTO EDENVALE ROAD THEN PROCEED LONGMEADOW BUSSINESS PARK (OFF-LOAD AND LOAD PASSENGERS AT EAST CIRCLE), TURN LEFT INTO MODDERFONTEIN ROAD, (R25), CURVE LEFT INTO JOHANNESBURG ROAD, PROCEEDING INTO CANRENARY STREET, LEFT HIGH STREET, LEFT AGAIN INTO BLOEMFONTEIN AVENUE, UP TO MODDERFONTEIN BUS AND TAXI TERMINUS.

RETURN JOURNEY: BACK INTO BLOEFONTEIN AVENUE, INTO GEORGE STREET, RIGHT INTO MODDERFONTEIN ROAD (R25) CIRCLE, INTO FOUNDERS VIEW BUSINESS INDUSTRY, BACK INTO MODDERFONTEIN ROAD (R25) INTO THE SAME ROUTE DESCRIBED ABOVE TO JOHANNESBURG.

1) AOGPGP0112568 2) ZV MAYABA 6304215563081	3) P O BOX 478, BRAMLEY, JOHANNESBURG, 2018
7	ALEXANDRA TAXI ASSOCIATION
4) not available New OL6)	5) 1 x 14 (Seating) Gazette Number: GPGWR294(NEW APPL) (30 Jun 2017)

- 7.1.) Proposed List of Routes
- 7.1.1.) Minibus taxi-type service
- 7.1.1.1. JOHANNESBURG PARK CENTRAL TAXI RANK/JACK MINCER (Origin), LIMBRO PARK BUSINESS CENTRE TEMPORARY ALLOCATED TAXI RANK (Destination) - GPCOJATA0313(1001KS1001KW00051462)FROM JOHANNESBURG PARK CENTRAL TAXI RANK, TURN RIGHT INTO TWIST, CLAREDON PLACE, LOUIS BOTHA AVENUE, RIGHT INTO DUNNATOR, HATHORN, LEFT VILJOEN, JOSEPH AVENUE, ATHOL, JOHANESSBURG ROAD. LEFT INTO 2ND STREET, CORLET DRIVE, VAN DER LINDE, CANNING ROAD, MAIN ROAD, SHAKESPEARE ROAD, RIGHT VICTORIA ROAD, LEFT INTO SHERDIDAN ROAD, RIGHT INTO LONDON ROAD, LEFT INTO 1ST ROAD, LEFT INTO 2ND AVENUE, RIGHT INTO 3RD ROAD, LEFT INTO MALBORO ROAD, RIGHT INTO LIMBRO PARK BUSINESS CENTRE TEMPORARY ALLOCATED TAXI RANK AND RETURN WITH THE SAME ROUTE IN REVERSE.

7.1.1.2. MIDRAND MAIN TAXI RANK @ HALFWAY HOUSE (Origin), RIET-GAT TAXI RANK (MABOPANE) (Destination) -

GPCOJATA0333(1001KN1001KJ10051470)FROM MIDRAND TAXI RANK, LOAD, TURN RIGHT INTO SOUTH STREET, tURN RIGHT INTO OLD PRETORIA MAIN ROAD, PROCEED STRAIGHT INTO VALLALA VOORTREKKER HOOGTER, PROCEED STRAIGHT INTO POTGIETER STREET, TURN LEFT BLOED STREET, TURN RIGHT INTO DF MALAN DRIVE WEST, TURN LEFT INTO R80 (MABOPANE HIGHWAY), PROCEED AND TURN LEFT INTO MABOPANE STATION REITGAT TAXI RANK, DROP OFF AND LOAD

- 7.1.1.3. JOHANNESBURG PARK CENTRAL TAXI RANK/JACK MINCER (Origin), NORWOOD BUS AND TAXI TERMINAL AT ATHOL AND HAMLIN STREET (Destination) - GPCOJATA0321(1001KS1001L300051464)FROM JOHANNESBURG PARK CENTRAL TAXI RANK/ JACK MINCER TAXI RANK, LEFT INTO TWIST STREET, INTO CLAREDON PLACE, LOUIS BOTHA, TURN LEFT INTO OSBORN DRIVE, TURN RIGHT INTO GRANT AVENUE, PROCEED INTO 6TH AVENUE, TURN RIGHT INTO NORWOOD SHOPPING CENTRE, BACK INTO 6TH AVENUE, TURN RIGHT INTO HAMLIN EXTENSION, TURN INTO BUS AND TAXI TERMINAL AT ATHOL ROAD, BACK INTO HAMLIN STREET, TURN RIGHT INTO SCOTTS STREET (OFF-LOAD & PICK UP PASSENGERS), BACK INTO HAMLIN STREET, INTO BUS & TAXI TERMINAL AND RETURN VIA THE SAME ROUTE IN REVERSE.
- 7.1.1.4. JOHANNESBURG PARK CENTRAL TAXI RANK/JACK MINCER (Origin), MODDERFONTEIN BUS AND TAXI TERMINUS (Destination) - GPCOJATA0322(1001KS1001L400051465)FROM JOHANNESBURG PARK CENTRAL TAXI RANK/ JACK MINCER, TURN LEFT INTO TWIST STREET AND TURN RIGHT INTO CLARENDON PLACE JOINING LOUIS BOTHA AVENUE. PROCEEDING TO ORANGE GROVE AND RIGHT INTO DUNNATOR STREET, LEFT INTO HATHORN STREET STRAIGHT INTO GEORGE AVENUE AND RIGHT INTO CLUB STREET, RIGHT INTO 8TH AVENUE, RIGHT INTO 4TH STREET, TURN LEFT INTO VAN RIEBEECK IN EDENVALE AND PROCEED WITH VAN RIEBEECK STREET, TURN RIGHT INTO GREENSTONE SHOPPING CENTRE, BACK INTO EDENVALE ROAD THEN PROCEED LONGMEADOW BUSSINESS PARK (OFF-LOAD AND LOAD PASSENGERS AT EAST CIRCLE), TURN LEFT INTO MODDERFONTEIN ROAD, (R25), CURVE LEFT INTO JOHANNESBURG ROAD, PROCEEDING INTO CANRENARY STREET, LEFT HIGH STREET, LEFT AGAIN INTO BLOEMFONTEIN AVENUE, UP TO MODDERFONTEIN BUS AND TAXI TERMINUS.

RETURN JOURNEY: BACK INTO BLOEFONTEIN AVENUE, INTO GEORGE STREET, RIGHT INTO MODDERFONTEIN ROAD (R25) CIRCLE, INTO FOUNDERS VIEW BUSINESS INDUSTRY, BACK INTO MODDERFONTEIN ROAD (R25) INTO THE SAME ROUTE DESCRIBED ABOVE TO JOHANNESBURG.

- 7.1.1.5. ALEXANDRA MAIN TAXI RANK @ 15TH AVENUE (Origin), ALEXANDRA LOCAL OPERATIONS (Destination) -GPCOJATA0327(1001KI1001L900051483)FROM ALEXANDRA MAIN TAXI RANK AT 15TH AVENUE ALEXANDRA VIA THE FOLLOWING ROUTES TO PAN AFRICA: SELBOURNE STREET, INTO JOE NHLANHLA STREET, VASCO DA GAM, MALBORO, ROOSEVELT, EASTBANK, TSUTSUMANI VILLAGE AND LONDON ROAD, AND BACK INTO THE RANK AT 15TH AVENUE RANK, IN REVERSE.
- 7.1.1.6. ALEXANDRA MAIN TAXI RANK @ 15TH AVENUE (Origin), DOORNFONEIN BUS AND TAXI TERMINALS (RANK) (Destination) - GPCOJATA0314(1001KI1001KX00051488)FROM ALEXANDRA MAIN TAXI RANK AT 15TH AVENUE, TURN RIGHT INTO ROOSEVELDT, RIGHT INTO WATT STREET, PROCEED TO PAN AFRICA TAXI RANK TURN LEFT INTO 3RD STREET, TURN RIGHT INTO WATT STREET, TURN LEFT INTO MAIN PRETORIA ROAD PROCEED INTO LOUIS BOTHA AVENUE, TURN LEFT INTO JOE SLOVO DRIVE, LEFT INTO ST ANDREWS STREET, TURN RIGHT INTO BUS AND TAXI TERMINALS IN DOORFONTEIN.

RETURN JOURNEY: TURN RIGHT INTO CHARLES STREET, BACK INTO JOE SLOVO, RETURN JOUNEY AS DESCRIBED ABOVE IN REVERSE.

7.1.1.7. ALEXANDRA MAIN TAXI RANK @ 15TH AVENUE (Origin), JOHANNESBURG TEMPORARY ALLOCATED TAXI RANK @ CNR ALBERT & DELVERS STREET (Destination) - GPCOJATA0324(1001KI1001L600051484)FROM ALEXANDRA MAIN TAXI RANK AT 15TH AVENUE, RIGHT INTO ROOSEVELDT STREET, RIGHT INTO WATT STREET INTO PAN AFRICA TAXI RANK, LEFT INTO 3RD STREET, RIGHT INTO WATT STREET, LEFT INTO MAIN PRETORIA ROAD, PROCEED TO LOUIS BOTHA AVENUE, PROCEED TO CLARENDON PLACE, PROCEED TO KLEIN STREET, PROCEED INTO VON WILLIEGH STREET, LEFT INTO JOHANNESBURG TEMPOARY ALLOCATED TAXI RANK @ CORNER OF ALBERT AND DELVERS STREET).

RETURN JOURNEY, WITH THE SAME ROUTE UP TO PAN AFRICA TAXI RANK, LEFT INTO 2ND STREET, PROCEED TO SELBOURNE STREET, LEFT INTO 12TH AVENUE, RIGHT INTO SELBOURNE NORTH, RIGHT INTO 15TH AVENUE, LEFT INTO SELBOURNE, RIGHT INTO 18TH AVENUE, LEFT INTO ROOSEVELDT VIA EASTBANK, FAR EASTBANK, RIGHT INTO FAR EASTBANK DRIVE, LEFT INTO SOUTH AFRICA CRESCENT IN TSUTSUMANI VILLAGE, BACK USING SAME ROUTE TO 15TH AVENUE TAXI RANK.

7.1.1.8. ALEXANDRA MAIN TAXI RANK @ 15TH AVENUE (Origin), JOHANNESBURG PARK CENTRAL TAXI RANK/JACK

MINCER (Destination) - GPCOJATA0326(1001KI1001KS00051476)FROM ALEXANDRA MAIN TAXI RANK @ 15TH AVENUE, RIGHT INTO ROOSEVELDT, RIGHT INTO WATT STREET INTO PAN AFRICA TAXI RANK, LEFT INTO 3RD STREET, RIGHT INTO WATT STREET, LEFT INTO MAIN PRETORIA ROAD PROCEED INTO LOUIS BOTHA AVENUE VIA BALFOUR SHOPPING CENTRE VIA ORANGE GROVE VIA YEOVILLE PROCEED TO CLAREDON PLACE PROCEED TO KLEIN STREET, LEFT INTO BREE STREET, LEFT INTO TWIST STREET INTO JACK MINCER/PARK CENTRAL TAXI RANK.

RETURN JOURNEY: TURN LEFT INTO TWIST INTO CLAREDON PLACE THEN USE THE SAME ROUTE AS ABOVE.

ALTERNATIVE RETURN JOURNEY:

FROM JACK MINCER, LEFT INTO TWIST, TURN RIGHT INTO CLAREDON PLACE, PROCEED TO LOUIS BOTHA, TURN LEFT INTO HOUGHTON DRIVE, PROCEED TO JOE SLOVO DRIVE, RIGHT INTO N1 SOUTH INTO N1 NORTH, OFF-RAMP INTO GREYSTON DRIVE, TURN RIGHT INTO GREYSTON DRIVE, PROCEED TO RAUTENBACH STREET, LEFT INTO FOX STREET, RIGHT INTO THORA CRESENT, LEFT MAIN PRETORIA ROAD, RIGHT INTO 4TH STREET IN MALBORO, RIGHT INTO 1ST AVENUE, LEFT INTO VASCO DA GAMA, RIGHT INTO 16TH AVENUE, RIGHT INTO SELBOURNE STREET INTO 15 TH AVENUE MAIN TAXI RANK.

7.1.1.9. ALEXANDRA MAIN TAXI RANK @ 15TH AVENUE (Origin), NATALSPRUIT HOSPITAL TAXI RANK IN KATLEHONG (Destination) - GPCOJATA0323(1001KI1001L510051478)FROM ALEXANDRA MAIN TAXI RANK @ 15TH AVENUE, TURN RIGHT INTO ROOSEVELT, TURN RIGHT INTO WATT STREET, TURN LEFT INTO 2ND STREET, TURN INTO PAN AFRICA TAXI RANK, TURN LEFT INTO LONDON ROAD, TURN RIGHT INTO CANNING ROAD, INTO MAIN ROAD THEN PROCEED TO WORDSWORTH ROAD, TURN LEFT INTO MODDERFONTEIN ROAD, LEFT INTO N3, LEFT INTO R103, INTO REEF ROAD, INTO MASAKHANE STREET, INTO KGOTSO STREET, RIGHT INTO NATALSPRUIT TAXI RANK IN KATLEHONG.

RETURN JOURNEY: FROM KATLEHONG WITH THE SAME ROUTE UP TO PAN AFRICA TAXI RANK, LEFT INTO SECOND STREET, RIGHT INTO SELBOURNE STREET, LEFT INTO 12TH AVENUE, RIGHT INTO SELBOURNE NORTH, RIGHT INTO 15TH AVENUE, LEFT INTO SELBOURNE, RIGHT INTO 18TH AVENUE, LEFT INTO ROOSEVELDT VIA FAR EASTBANK, RIGHT INTO FAR EASTBANK DRIVE, LEFT INTO AFRICA STREET, INTO SOUTH AFIRICA CRESCENT INTO TSUTSUMANI VILLAGE AND RETURN TO 15TH AVENUE TAXI RANK.

7.1.1.1 JOHANNESBURG JACK MINCER TAXI RANK (Origin), QUEENS (Parktown Estate) (Destination) -GPCOJATA0341(1001YI135KIH00058476)FROM JOHANNESBURG PARK CENTRAL / JACK MINCER TAXI RANK, LOAD, TURN RIGHT INTO TWIST STREET, TURN LEFT INTO CLARENDON PLACE, TURN LEFT INTO BOUNDARY ROAD, TURN LEFT INTO RIDGE ROAD, TURN RIGHT INTO YORK STREET, PROCEED INTO JUBILEE STREET, TURN RIGHT INTO QUEENS STREET, PROCEED TO JOHANNESBURG HOSPITAL TAXI RANK, DROP OFF AND LOAD.

RETURN ROUTE

FROM JOHANNEBSURG HOSPITAL TAXI RANK, LOAD, TURN LEFT INTO JUBILEE STREET, PROCEED AND TURN LEFT INTO RIDGE ROAD, TURN RIGHT INTO BOUNDARY ROAD, TURN RIGHT INTO WILLIES ROAD, TURN LEFT INTO CLAIM STREET, TURN RIGHT INTO PLEIN STREET, PROCEED INTO JOHANNESBURG PARK CENTRAL TAXI RANK, DROP OFF AND LOAD.

5) 1 x 14 (Seating)

Gazette Number:

3) 1665, KANANA EXT 4, RABIE RIDGE, 1689 ALEXANDRA TAXI ASSOCIATION

2017)

GPGWR294(NEW APPL) (30 Jun

- 1) AOGPGP0110318 2) BT KHOSA 4810115345082
- 7
- 4) not available New OL
- 6)
- 7.1.) Proposed List of Routes
- 7.1.1.) Minibus taxi-type service
- 7.1.1.1. ALEXANDRA MAIN TAXI RANK @ 15TH AVENUE (Origin), SANDTON MAIN TAXI RANK @ 5TH STREET (Destination) - GPCOJATA0331(1001KI1001KU00051436)FROM ALEXANDRA MAIN TAXI RANK @ 15TH AVENUE. TURN RIGHT INTO ROOSEVELDT, RIGHT INTO WATT STREET, INTO PAN AFRICA TAXI RANK, LEFT INTO 3RD STREET, TURN RIGHT INTO WATT STREET, LEFT INTO MAIN PRETORIA ROAD, TURN RIGHT ARKWRITE ROAD, PROCEED TO GRAYSTON DRIVE, TURN LEFT INTO KATHERINE STREET, TURN RIGHT INTO 5TH STREET TAXI RANK, LEFT INTO RIVONIA ROAD, TURN LEFT INTO WEST STREET, LEFT INTO GRAYSTON DRIVE, TURN RIGHT INTO 11TH AVENUE IN BENMORE, PROCEED INTO PARKMORE BUS TAXI TERMINALS, PROCEED TO PARKMORE GARDEN, TURN RIGHT INTO OLYMPIA AVENUE, PROCEED INTO CALORAIN DRIVE, TURN LEFT INTO BALLYCLARE DRIVE, RIGHT INTO RIVER CLUB SHOPPING CEBTRE, BACK INTO COLORANE DRIVE, LEFT INTO SUMMIT DRIVE, INTO BRYANSTON, TURN RIGHT INTO RIVERSIDE SHOPPING CENTRE, BACK INTO BRYNSTON DRIVE, INTO BRYNSTON SHOPPING CENTRE, BACK INTO BRYSTON DRIVE, INTO SUMMIT DIVE. INTO MORNING SIDE SHOPPING CENTRE, LEFT INTO RIVONIA ROAD VI AMORNING SIDE MANOR, INO RIVONIA BOULEVARD, BACK TO RIVONIA ROAD, LEFT INTO 12TH AVENUE, INTO PETERVALE SHOPPING CETRE, BACK INTO RIVONIA ROAD, LEFT INTO WITKOPEN ROAD, TURN RIGHT INTO PAULSHOF, BACK INTO WITKOPEN ROAD, TURN LEFT IN WILLIAM NICOL INOT MONTECASINO BOULEVARD, BACK IN WILLIAM NICOL DRIVE, VIA SLOWNS SHOPPING CENTER, BACK INTO WILLIAM NICOL, LEFT INTO KING FISHER STREET, PROCEED INTO DOUGLAS SHOPPING CENTRE, BACK INTO WILLIAM NICOL, LEFT INTO FOURWAY SHOPPING CENTRE, BACK INTO WILLIAM NICOL VIA FOURWAYS GARDEN VIA LONEHILL SHOPPING CENTRE, BACK INTO MAIN ROAD, LEFT INTO WITKOPEN, LEFT INTO SUNNINGHILL BUSINESS PARK, TURN BACK WITH NANYUKA STREET INTO BOWLING STREET INTO GALOR MANOR, INTO GALOR MANOR SHOPPING CENTRE, LEFT INTO KELVIN DRIVE, INTO WOODMEAD SHOPPING CENTRE, LEFT INTO MAIN PRETORIA ROAD, INTO GIBSON DRIVE, INTO BARKLEY SHOPPING CENTRE, INTO KELVIN SHOPPING CENTRE, BACK INTO MAIN PRETORIA, INTO WOODLANDS DRIVE, LEFT INTO BOWLING STREET, INTO KRAMERVILLE CBD AREA, INTO CATHRINE STREET, **RIGHT INTO 5TH STREET TAXI RANK**

RETURN WITH THE SAME ROUTE AS ABOVE IN REVERSE

7.1.1.2. ALEXANDRA MAIN TAXI RANK @ 15TH AVENUE (Origin), RANDBURG MAIN TAXI RANK @ HOMESTEAD AND HENDRICK VERWOERD DRIVE (Destination) - GPCOJATA0330(1001KI1001LA00051474)FROM 15TH AVENUE TAXI RANK, TURN RIGHT INTO ROOSEVELT, TURN RIGHT WATT STREET, INTO PAN AFRICA TAXI RANK, LEFT INTO 3RD STREET, RIGHT INTO WATT, LEFT INTO MAIN PRETORIA ROAD, TURN RIGHT ARKWRIGHT ROAD, PROCEED INTO KATHRINE STREET, PROCEED TO GRAYSTON DRIVE, TURN RIGHT INTO SANDTON DRIVE, TURN RIGHT INTO WILLIAM NICO, TURN LEFT REPUBLIC ROAD, TURN RIGHT JAN SMUTS AVENUE, LEFT INTO RANDBURG MALL TAXI RANK(OFF-LOAD & PICK- UP), LEFT INTO JAN SMUTS AVENUE, RIGHT INTO HENDRICK VERWOERD DRIVE, LEFT INTO HOMESTEAD TAXI RANK

RETURN: TURN LEFT INTO HENDRIK VERWORED DRIVE, RIGHT INTO PETER PLACE, LEFT INTO THE SHOPPING CENTER, RETURN TO HENDRIK VERWOERD DRIVE, LEFT INTO JAN SMUTS, RIGHT INTO RANBURG MALL TAXI RANK, PICK-UP, TRAVEL BACK WITH THE SAME ROUTE AS ABOVE.


7.1.1.3. ALEXANDRA MAIN TAXI RANK @ 15TH AVENUE (Origin), MIDRAND MAIN TAXI RANK @ HALFWAY HOUSE (Destination) - GPCOJATA0337(1001KI1001KN00051475)FROM ALEXANDRA MAIN TAXI RANK @ 15TH AVENUE, RIGHT INTO ROOSEVELDT STREET, RIGHT INTO WATT STREET, INTO PAN AFRICA TAXI RANK, LEFT INTO 3RD STREET, RIGHT INTO WATT STREET, RIGHT INTO PRETORIA MAIN ROAD, VIA KELVIN, LEFT INTO ALLANDALE ROAD, RIGHT INTO PRETORIA MAIN ROAD, RIGHT INTO MAIN STREET AT MIDRAND MAIN TAXI RANK (OFF-LOAD), BACK TO MAIN STREET, RIGHT INTO OLD PRETORIA ROAD, RIGHT INTO GRAND CENTRAL (OFF-LOAD), BACK TO MAIN STREET, RIGHT INTO OLD PRETORIA ROAD, RIGHT INTO GRAND CENTRAL (OFF-LOAD, DASSENGERS), BACK TO PRETORIA MAIN ROAD, LEFT INTO COOPERATE PARK, BACK TO MAIN PRETORIA ROAD, INTO COOPERATE PARK NORTH, RETURN TO MAIN PRETORIA ROAD, RIGHT INTO OLIFANTS ROAD, LEFT INTO LEVER ROAD IN NOORDWYK, LEFT INTO VODA WORLD, LEFT INTO LE ROUX AVENUE, PROCEED TO CRESWALD STREET, PROCEED TO MIDWAY SHOPPING CENTRE, PROCEED VORNA VALLEY, BACK TO LEVER ROAD, INTO LE ROUX TO HALFWAY HOUSE MAIN TAXI RANK IN MIDRAND.

RETURN JOURNEY: AS DESCRIBED ABOVE IN REVERSE.

7.1.1.4. ALEXANDRA MAIN TAXI RANK @ 15TH AVENUE (Origin), CRADOCK MAIN TAXI RANK IN ROSEBANK (Destination) - GPCOJATA0320(1001KI1001L200051480)FROM ALEXANDRA MAIN TAXI RANK AT 15TH AVENUE, TURN RIGHT INTO ROOSEVELDT, RIGHT INTO WATT STREET, INTO PAN AFRICA TAXI RANK, LEFT INTO 3RD STREET, RIGHT INTO WATT STREET, LEFT INTO MAIN PRETORIA STREET, PROCEED IN LOUIS BOTHA AVENUE, RIGHT

CONTINUES ON PAGE 386 - PART 4

This gazette is also available free online at www.gpwonline.co.za



INTO CORLETTE DRIVE, LEFT INTO OXFORD ROAD, RIGHT INTO JELLICO STREET, LEFT INTO JAN SMUTS AVENUE, LEFT INTO BOLTON DRIVE, LEFT INTO OXFORD ROAD, TURN LEFT INTO BIERMAN ROAD, RIGHT INTO CRADOCK TAXI RANK IN ROSEBANK AND RETURN SAME ROUTE IN REVERSE.

7.1.1.5. ALEXANDRA MAIN TAXI RANK @ 15TH AVENUE (Origin), CRAIGHALL PARK TEMPORARY ALLOCATED TAXI RANK (Destination) - GPCOJATA0316(1001KI1001KZ00051482)FROM ALEXANDRA MAIN TAXI RANK AT 15TH AVENUE, TURN RIGHT ROOSEVELT, RIGHT INTO WATT STREET,INTO PAN AFRICA TAXI RANK, LEFT INT 3RD STREET TURN RIGHT INTO WATT STREET, LEFT INTO PRETORIA MAIN ROAD, PROCEED TO LOUIS BOTHA AVENUE, TURN RIGHT INTO CORLETT DRIVE, TURN LEFT INTO OXFORD, TURN RIGHT INTO JELLICOE, TURN RIGHT INTO JAN SMUTS AVENUE, TURN LEFT INTO CORNRAD DRIVE, TURN LEFT INTO BARKSTON, TURN BACK AT THE PINEGORIE POST OFFICE INTO CORNARD DRIVE, TURN LEFT INTO JAN SMUTS AVENUE, TURN LEFT INTO RANDBURG TAXI MALL.

RETURN JOURNEY: RIGHT INTO JAN SMUTS, LEFT INTO BOMBAS STREET, LEFT INTO OXFORD ROAD, RIGHT INTO CORLETT DRIVE, LEFT INTO LOUIS BOTHA AVENUE, INTO MAIN PRETORIA ROAD, LEFT INTO WATT STREET VIA PAN AFRICA TAXI RANK, LEFT INTO 2ND STREET INTO SELBOURNE, LEFT INTO 12TH AVENUE, RIGHT INTO SELBOURNE NORTH, RIGHT INTO 15TH AVENUE, LEFT INTO SELBOURNE RIGHT INTO 18TH AVENUE, LEFT INTO ROOSEVELDT, VIA EASTBANK, VIA FAR EASTBANK, RIGHT INTO EASTBANK DRIVE, LEFT INTO SOUTH AFRICA, INTO TSUTSUMANI VILLAGE, TRAVEL BACK USING SAME ROUTE TO 15TH AVENUE TAXI RANK

- 7.1.1.6. ALEXANDRA MAIN TAXI RANK @ 15TH AVENUE (Origin), ALEXANDRA LOCAL OPERATIONS (Destination) -GPCOJATA0327(1001KI1001L900051483)FROM ALEXANDRA MAIN TAXI RANK AT 15TH AVENUE ALEXANDRA VIA THE FOLLOWING ROUTES TO PAN AFRICA: SELBOURNE STREET, INTO JOE NHLANHLA STREET, VASCO DA GAM, MALBORO, ROOSEVELT, EASTBANK, TSUTSUMANI VILLAGE AND LONDON ROAD, AND BACK INTO THE RANK AT 15TH AVENUE RANK, IN REVERSE.
- 7.1.1.7. ALEXANDRA MAIN TAXI RANK @ 15TH AVENUE (Origin), KILLARNEY TEMPORARY ALLOCATED TAXI RANK @KILLARNEY AVENUE AND 3RD STREET (Destination) - GPCOJATA0315(1001KI1001KY00051492)FROM ALEXANDRA MAIN TAXI RANK AT 15TH AVENUE, TURN RIGHT INTO ROOSEVELDT, RIGHT INTO WATT STREET, INTO PAN AFRICA TAXI RANK, LEFT INTO 3RD STREET, RIGHT INTO WATT STREET, LEFT INTO MAIN PRETORIA ROAD, PROCEED TO LOUIS BOTHA AVENUE, RIGHT INTO CORLETT DRIVE, LEFT INTO SCOTT STREET, PROCEED TO ATHOL OAKLANDS STREET, RIGHT INTO KRUGER STREEET, RIGHT INTO 17TH STREET, LEFT INTO CENTRE STREET, RIGHT INTO RIVIERA ROAD, LEFT INTO KILLARNEY AVENUE, INTO 3RD STREET AVENUE TAXI RANK.

RETURN JOURNEY: INTO 3TH STREET, INTO KILLARNEY AVENUE INTO 5TH STREET, BECOMES THE SAME AS ABOVE UP TO PAN AFRICA TAXI RANK. OFF-LOAD PASSENGERS THEN TURN LEFT IN 2ND STREET, RIGHT INTO SELBOURNE, LEFT INTO 12TH AVENUE, RIGHT INTO SELBOURNE NORTH, RIGHT INTO 15TH AVENUE, LEFT INTO SELBOURNE, RIGHT INTO 18TH AVENUE, LEFT INTO ROOSEVELDT, RIGHT INTO FAR EASTBANK DRIVE, LEFT INTO SA AVENUE, RIGHT INTO SA CRESCENT INTO TSUTSUNAMI VILLAGE AND RETURN TO 15TH AVENUE TAXI RANK.

7.1.1.8. JOHANNESBURG JACK MINCER TAXI RANK (Origin), Cresta Mall (Beyers Naude Street) (Destination) -GPCOJ(ATA)0348(1001YI1000EL00123462)FROM 15TH AVENUE TAXI RANK, LOAD, PROCEED INTO ROOSEVELT STREET, PROCEED INTO WATT STREET, PROCEED INTO PAN AFRICA TAXI RANK, PROCEED INTO OLD MAIN PRETORIA ROAD, PROCEED INTO LOUIS BOTHA AVENUE, TURN RIGHT INTO CORLETT DRIVE, TURN LEFT INTO OXFORD ROAD, TURN RIGHT INTO JILICOE DRIVE, TURN LEFT INTO JAN SMUTS AVENUE, TURN RIGHT INTO 7TH AVENUE, PROCEED PASS PARKHURST INTO TANA ROAD, TURN RIGHT INTO LINDEN ROAD, PROCEED INTO 3RD AVENUE, PROCEED AND PASS LINDEN, PROCEED INTO REPUBLIC ROAD, TURN LEFT INTO CRESTA SHOPPING CENTER PARKING AND RETURN

 AOGPGP0110441 2) M.J MATHEBULA 6107255544089 9 4) not available New OL 6) 	 3) 401 DOUGLAS COURT, KING GEORGE STREET, JOHANNESBURG, 2001 ALEXANDRA TAXI ASSOCIATION 5) 1 x 21 (Seating) Gazette Number: GPGWR294(NEW APPL) (30 Jun
7.1.) Proposed List of Routes	2017)

7.1.1.) Minibus taxi-type service

7.1.1.1. MIDRAND MAIN TAXI RANK @ HALFWAY HOUSE (Origin), CENTURION TAXI RANK (Destination) -GPCOJATA0305(1001KN1001KT10051455)FROM HALFWAY TAXI RANK, RIGHT INTO OLD PRETORIA MAIN ROAD , RIGHT INTO BRAKFONTEIN ROAD, BACK INTO OLD JOHANNESBURG ROAD (R101), RIGHT INTO ROOIHUISKRAAL AVENUE INTO SHOPPING CENTRE , BACK INTO OLD JOHANNESBURG ROAD, RIGHT INTO SAREL BAARD STREET (M25), DROP OFF AND PICK UP AT VICKI DRIVE (CICULAR), BACK INTO SAREL STREET (M25), RIGHT INTO OLD JOHANNESBURG ROAD (R101), RIGHT INTO LENCHEN-AVENUE, PROCCED INTO LENCHEN-AVENUE NORTH, PROCEED INTO SUID STREET, LEFT INTO THE BUS AND TAXI TERMINAL IN CENTURION AND RETURN VIA THE SAME ROUTE IN REVERSE.

- 7.1.1.2. JOHANNESBURG PARK CENTRAL TAXI RANK/JACK MINCER (Origin), LIMBRO PARK BUSINESS CENTRE TEMPORARY ALLOCATED TAXI RANK (Destination) - GPCOJATA0332(1001KS1001KW00051456)FROM JCK MINCER PARK CENTRAL TAXI RANK, TURN LEFT INTO TWIST, TURN RIGHT INTO CLARANDON PLACE, PROCEED INTO LOUI BOTHA AVE, TURN RIGHT INTO HATHON STREET, TURNLEFT INTO JOSEPH STREET, TURN RIGHT INTO ATHOL, TURN LEFT INTO JHB ROAD, TURN LEFT MODDERFONTEIN ROAD, TURN LEFT WORDSWORTH STREET, TURN RIGHT INTO SHAKESPEAR STREET,
- 7.1.1.3. JOHANNESBURG PARK CENTRAL TAXI RANK/JACK MINCER (Origin), RANDBURG MAIN TAXI RANK @ HOMESTEAD ROAD (Destination) - GPCOJATA0325(1001KS1001L700051457)FROM JOHANNESBURG PARK CENTRAL TAXI RANK, LEFT INTO TWIST STREET PROCEED INTO EMPIRE ROAD, RIGHT INTO JAN SMUTS AVENUE, LEFT INTO RANDBURG TAXI RANK (OFF-LOAD), BACK INTO JAN SMUTS, RIGHT INTO HENDRICK VERWOERD DRIVE, LEFT INTO HOMESTEAD TAXI RANK (OFF-LOAD), BACK INTO HENDRICK VERWOERD INTO MAIN ROAD, TURN LEFT INTO WILLIAM NICOL, INTO SLOWNS SHOPPING CENTRE, BACK INTO WILLIAM NICOL, RIGHT INTO PETER PLACE, INTO HOMESTEAD TAXI RANK. RETURN WITH THE SAME ROUTE AS ABOVE
- 7.1.1.4. JOHANNESBURG PARK CENTRAL TAXI RANK/JACK MINCER (Origin), CENTURION TAXI RANK (Destination) -GPCOJATA0310(1001KS1001KT10051459)FROM JOHANNESBURG PARK CENTRAL TAXI RANK, LEFT INTO TWIST STREET, TURN RIGHT CLARENDON PLACE, PROCEED INTO LOUIS BOTHA AVENUE, LEFT INTO HOUGHTON DRIVE, PROCEED TO JOE SLOVO DRIVE PROCEED INTO N1 NORTH, RIGHT INTO OLIFANTSFONTEIN OFF RAMP, LEFT INTO OLD PRETORIA ROAD, RIGHT BRAKFONTEIN ROAD, PROCEED INTO HIGHVELD CBD AREA, BACK INTO OLD PRETORIA ROAD, BACK INTO OLD JOHANESSBURG ROAD, RIGHT INTO ROOIHUIS KRAAL AVE INTO THE SHOPPING COMPLEX, BACK INTO OLD JOHANESBURG ROAD R101, RIGHT INTO SAREL BAAND STREET, M25,PROCEED VICKI DRIVE (CICULAR), SAREL STREET (M25),RIGHT INTO OLD JOHANESSBURG ROAD, (R101), RIGHT INTO LENCHEN AVENUE, NORTH, SUID STREET, TO CENTURION EXISTING TAXI RANK AND RETURN VIA THE SAME ROUTE.
- 7.1.1.5. JOHANNESBURG PARK CENTRAL TAXI RANK/JACK MINCER (Origin), BRYANSTON TEMPORARY ALLOCATED TAXI RANK (Destination) - GPCOJATA0317(1001KS1001L000051461)FROM JOHANNESBURG PARK CENTRAL TAXI RANK, TURN LEFT INTO TWIST STREET, INTO EMPIRE ROAD, RIGHT INTO JAN SMUTS AVENUE, RIGHT INTO WILLIAM NICOL HIGHWAY, INTO BRYANSTON SHOPPING CENTRE TEMPORARY ALLOCATED TAXI RANK AT CORNER HOBART ROAD AND WILLIAM NICOL HIGHWAY.

RETURN: INTO WILLIAM NICOL, VIA SILOWNS BACK INT WILLIAM NICOL, INTO JAN SMUTS, LEFT INTO EMPIRE, RIGHT INTO CLAIM STREET, AND RIGHT INTO PLEIN STREET INTO PARK CENTRAL.

- 7.1.1.6. JOHANNESBURG PARK CENTRAL TAXI RANK/JACK MINCER (Origin), NORWOOD BUS AND TAXI TERMINAL AT ATHOL AND HAMLIN STREET (Destination) - GPCOJATA0321(1001KS1001L300051464)FROM JOHANNESBURG PARK CENTRAL TAXI RANK/ JACK MINCER TAXI RANK, LEFT INTO TWIST STREET, INTO CLAREDON PLACE, LOUIS BOTHA, TURN LEFT INTO OSBORN DRIVE, TURN RIGHT INTO GRANT AVENUE, PROCEED INTO 6TH AVENUE, TURN RIGHT INTO NORWOOD SHOPPING CENTRE, BACK INTO 6TH AVENUE, TURN RIGHT INTO HAMLIN EXTENSION, TURN INTO BUS AND TAXI TERMINAL AT ATHOL ROAD, BACK INTO HAMLIN STREET, TURN RIGHT INTO SCOTTS STREET (OFF-LOAD & PICK UP PASSENGERS), BACK INTO HAMLIN STREET, INTO BUS & TAXI TERMINAL AND RETURN VIA THE SAME ROUTE IN REVERSE.
- 7.1.1.7. JOHANNESBURG PARK CENTRAL TAXI RANK/JACK MINCER (Origin), MODDERFONTEIN BUS AND TAXI TERMINUS (Destination) - GPCOJATA0322(1001KS1001L400051465)FROM JOHANNESBURG PARK CENTRAL TAXI RANK/ JACK MINCER, TURN LEFT INTO TWIST STREET AND TURN RIGHT INTO CLARENDON PLACE JOINING LOUIS BOTHA AVENUE. PROCEEDING TO ORANGE GROVE AND RIGHT INTO DUNNATOR STREET, LEFT INTO HATHORN STREET STRAIGHT INTO GEORGE AVENUE AND RIGHT INTO CLUB STREET, RIGHT INTO 8TH AVENUE, RIGHT INTO 4TH STREET, TURN LEFT INTO VAN RIEBEECK IN EDENVALE AND PROCEED WITH VAN RIEBEECK STREET, TURN RIGHT INTO GREENSTONE SHOPPING CENTRE, BACK INTO EDENVALE ROAD THEN PROCEED LONGMEADOW BUSSINESS PARK (OFF-LOAD AND LOAD PASSENGERS AT EAST CIRCLE), TURN LEFT INTO MODDERFONTEIN ROAD, (R25), CURVE LEFT INTO JOHANNESBURG ROAD, PROCEEDING INTO CANRENARY STREET, LEFT HIGH STREET, LEFT AGAIN INTO BLOEMFONTEIN AVENUE, UP TO MODDERFONTEIN BUS AND TAXI TERMINUS.

RETURN JOURNEY: BACK INTO BLOEFONTEIN AVENUE, INTO GEORGE STREET, RIGHT INTO MODDERFONTEIN ROAD (R25) CIRCLE, INTO FOUNDERS VIEW BUSINESS INDUSTRY, BACK INTO MODDERFONTEIN ROAD (R25) INTO THE SAME ROUTE DESCRIBED ABOVE TO JOHANNESBURG.

7.1.1.8. JOHANNESBURG PARK CENTRAL TAXI RANK/JACK MINCER (Origin), JABULA MAIN TAXI RANK IN EDENVALE (Destination) - GPCOJATA0334(1001KS1001LB10051468)FROM JOHNNESBURG PARK CENTRAL TAXI RANK, TURN LEFT INTO TWIST STREET, TURN RIGHT INTO CLARENDON PLACE, PROCEED TO LOUIS BOTHA, TURN RIGHT INTO 7TH STR, LEFT INTO 9TH, RIGHT INTO 8TH AVENUE, PROCEED TO CLUB STR PROCEED INTO LINKSFIELD ROAD VIA GLENDOWER, INTO 8TH AVENUE, RIGHT INTO 4TH STREET, RIGHT INTO VAN RIEBECK AVENUE (OFF-LOAD AT EDENMALL RANK) BACK INTO VAN RIEBECK STREET (OFF-LOADING AT EASTLEIGH), BACK INTO EDENVALE ROAD, RIGHT INTO GREENSTONE SHOPPING CENTRE, BACK INTO EDENVALE ROAD INTO LONG MEADOW CIRCLE, BACK INTO EDENVALE ROAD, INTO VAN RIEBECK STREET, RIGHT INTO 7TH STREET, PROCEED INTO JABULA TAXI RANK IN EDENVALE.

RETURN: FROM 7TH STREET, TURN RIGHT INTO POTGIETER STREET, USING THE SAME ROUTE AS ABOVE IN REVERSE.

1) AOGPGP0110460 2) A MULAUZI 7004066397089	3) 860-9TH STR, ALEXANDRA, JOHANNESBURG, 2090
9	ALEXANDRA TAXI ASSOCIATION
4) not available New OL6)	5) 1 x 14 (Seating) Gazette Number: GPGWR294(NEW APPL) (30 Jun 2017)

7.1.) Proposed List of Routes

7.1.1.) Minibus taxi-type service

7.1.1.1. ALEXANDRA MAIN TAXI RANK @ 15TH AVENUE (Origin), SANDTON MAIN TAXI RANK @ 5TH STREET (Destination) - GPCOJATA0331(1001KI1001KU00051436)FROM ALEXANDRA MAIN TAXI RANK @ 15TH AVENUE, TURN RIGHT INTO ROOSEVELDT, RIGHT INTO WATT STREET, INTO PAN AFRICA TAXI RANK, LEFT INTO 3RD STREET, TURN RIGHT INTO WATT STREET, LEFT INTO MAIN PRETORIA ROAD, TURN RIGHT ARKWRITE ROAD, PROCEED TO GRAYSTON DRIVE, TURN LEFT INTO KATHERINE STREET, TURN RIGHT INTO 5TH STREET TAXI RANK, LEFT INTO RIVONIA ROAD, TURN LEFT INTO WEST STREET, LEFT INTO GRAYSTON DRIVE, TURN RIGHT INTO 11TH AVENUE IN BENMORE, PROCEED INTO PARKMORE BUS TAXI TERMINALS, PROCEED TO PARKMORE GARDEN, TURN RIGHT INTO OLYMPIA AVENUE, PROCEED INTO CALORAIN DRIVE, TURN LEFT INTO BALLYCLARE DRIVE, RIGHT INTO RIVER CLUB SHOPPING CEBTRE, BACK INTO COLORANE DRIVE, LEFT INTO SUMMIT DRIVE, INTO BRYANSTON, TURN RIGHT INTO RIVERSIDE SHOPPING CENTRE, BACK INTO BRYNSTON DRIVE, INTO BRYNSTON SHOPPING CENTRE, BACK INTO BRYSTON DRIVE, INTO SUMMIT DIVE. INTO MORNING SIDE SHOPPING CENTRE, LEFT INTO RIVONIA ROAD VI AMORNING SIDE MANOR, INO RIVONIA BOULEVARD, BACK TO RIVONIA ROAD, LEFT INTO 12TH AVENUE, INTO PETERVALE SHOPPING CETRE, BACK INTO RIVONIA ROAD, LEFT INTO WITKOPEN ROAD, TURN RIGHT INTO PAULSHOF, BACK INTO WITKOPEN ROAD, TURN LEFT IN WILLIAM NICOL INOT MONTECASINO BOULEVARD, BACK IN WILLIAM NICOL DRIVE, VIA SLOWNS SHOPPING CENTER, BACK INTO WILLIAM NICOL, LEFT INTO KING FISHER STREET, PROCEED INTO DOUGLAS SHOPPING CENTRE, BACK INTO WILLIAM NICOL, LEFT INTO FOURWAY SHOPPING CENTRE, BACK INTO WILLIAM NICOL VIA FOURWAYS GARDEN VIA LONEHILL SHOPPING CENTRE, BACK INTO MAIN ROAD, LEFT INTO WITKOPEN, LEFT INTO SUNNINGHILL BUSINESS PARK, TURN BACK WITH NANYUKA STREET INTO BOWLING STREET INTO GALOR MANOR, INTO GALOR MANOR SHOPPING CENTRE, LEFT INTO KELVIN DRIVE, INTO WOODMEAD SHOPPING CENTRE, LEFT INTO MAIN PRETORIA ROAD, INTO GIBSON DRIVE, INTO BARKLEY SHOPPING CENTRE, INTO KELVIN SHOPPING CENTRE, BACK INTO MAIN PRETORIA, INTO WOODLANDS DRIVE, LEFT INTO BOWLING STREET, INTO KRAMERVILLE CBD AREA, INTO CATHRINE STREET, **RIGHT INTO 5TH STREET TAXI RANK**

RETURN WITH THE SAME ROUTE AS ABOVE IN REVERSE

7.1.1.2. ALEXANDRA MAIN TAXI RANK @ 15TH AVENUE (Origin), RANDBURG MAIN TAXI RANK @ HOMESTEAD AND HENDRICK VERWOERD DRIVE (Destination) - GPCOJATA0330(1001KI1001LA00051474)FROM 15TH AVENUE TAXI RANK, TURN RIGHT INTO ROOSEVELT, TURN RIGHT WATT STREET, INTO PAN AFRICA TAXI RANK, LEFT INTO 3RD STREET, RIGHT INTO WATT, LEFT INTO MAIN PRETORIA ROAD, TURN RIGHT ARKWRIGHT ROAD, PROCEED INTO KATHRINE STREET, PROCEED TO GRAYSTON DRIVE, TURN RIGHT INTO SANDTON DRIVE, TURN RIGHT INTO WILLIAM NICO, TURN LEFT REPUBLIC ROAD, TURN RIGHT JAN SMUTS AVENUE, LEFT INTO RANDBURG MALL TAXI RANK(OFF-LOAD & PICK- UP), LEFT INTO JAN SMUTS AVENUE, RIGHT INTO HENDRICK VERWOERD DRIVE, LEFT INTO HOMESTEAD TAXI RANK

RETURN: TURN LEFT INTO HENDRIK VERWORED DRIVE, RIGHT INTO PETER PLACE, LEFT INTO THE SHOPPING CENTER, RETURN TO HENDRIK VERWOERD DRIVE, LEFT INTO JAN SMUTS, RIGHT INTO RANBURG

MALL TAXI RANK, PICK-UP, TRAVEL BACK WITH THE SAME ROUTE AS ABOVE.

- 7.1.1.3. ALEXANDRA MAIN TAXI RANK @ 15TH AVENUE (Origin), CRADOCK MAIN TAXI RANK IN ROSEBANK (Destination) - GPCOJATA0320(1001KI1001L200051480)FROM ALEXANDRA MAIN TAXI RANK AT 15TH AVENUE, TURN RIGHT INTO ROOSEVELDT, RIGHT INTO WATT STREET, INTO PAN AFRICA TAXI RANK, LEFT INTO 3RD STREET, RIGHT INTO WATT STREET, LEFT INTO MAIN PRETORIA STREET, PROCEED IN LOUIS BOTHA AVENUE, RIGHT INTO CORLETTE DRIVE, LEFT INTO OXFORD ROAD, RIGHT INTO JELLICO STREET, LEFT INTO JAN SMUTS AVENUE, LEFT INTO BOLTON DRIVE, LEFT INTO OXFORD ROAD, TURN LEFT INTO BIERMAN ROAD, RIGHT INTO CRADOCK TAXI RANK IN ROSEBANK AND RETURN SAME ROUTE IN REVERSE.
- 7.1.1.4. ALEXANDRA MAIN TAXI RANK @ 15TH AVENUE (Origin), CRAIGHALL PARK TEMPORARY ALLOCATED TAXI RANK (Destination) - GPCOJATA0316(1001KI1001KZ00051482)FROM ALEXANDRA MAIN TAXI RANK AT 15TH AVENUE, TURN RIGHT ROOSEVELT, RIGHT INTO WATT STREET,INTO PAN AFRICA TAXI RANK, LEFT INT 3RD STREET TURN RIGHT INTO WATT STREET, LEFT INTO PRETORIA MAIN ROAD, PROCEED TO LOUIS BOTHA AVENUE, TURN RIGHT INTO CORLETT DRIVE, TURN LEFT INTO OXFORD, TURN RIGHT INTO JELLICOE, TURN RIGHT INTO JAN SMUTS AVENUE, TURN LEFT INTO CORNRAD DRIVE, TURN LEFT INTO BARKSTON, TURN BACK AT THE PINEGORIE POST OFFICE INTO CORNARD DRIVE, TURN LEFT INTO JAN SMUTS AVENUE, TURN LEFT INTO RANDBURG TAXI MALL.

RETURN JOURNEY: RIGHT INTO JAN SMUTS, LEFT INTO BOMBAS STREET, LEFT INTO OXFORD ROAD, RIGHT INTO CORLETT DRIVE, LEFT INTO LOUIS BOTHA AVENUE, INTO MAIN PRETORIA ROAD, LEFT INTO WATT STREET VIA PAN AFRICA TAXI RANK, LEFT INTO 2ND STREET INTO SELBOURNE, LEFT INTO 12TH AVENUE, RIGHT INTO SELBOURNE NORTH, RIGHT INTO 15TH AVENUE, LEFT INTO SELBOURNE RIGHT INTO 18TH AVENUE, LEFT INTO ROOSEVELDT, VIA EASTBANK, VIA FAR EASTBANK, RIGHT INTO EASTBANK DRIVE, LEFT INTO SOUTH AFRICA, INTO TSUTSUMANI VILLAGE, TRAVEL BACK USING SAME ROUTE TO 15TH AVENUE TAXI RANK

- 7.1.1.5. ALEXANDRA MAIN TAXI RANK @ 15TH AVENUE (Origin), ALEXANDRA LOCAL OPERATIONS (Destination) -GPCOJATA0327(1001KI1001L900051483)FROM ALEXANDRA MAIN TAXI RANK AT 15TH AVENUE ALEXANDRA VIA THE FOLLOWING ROUTES TO PAN AFRICA: SELBOURNE STREET, INTO JOE NHLANHLA STREET, VASCO DA GAM, MALBORO, ROOSEVELT, EASTBANK, TSUTSUMANI VILLAGE AND LONDON ROAD, AND BACK INTO THE RANK AT 15TH AVENUE RANK, IN REVERSE.
- 7.1.1.6. JOHANNESBURG JACK MINCER TAXI RANK (Origin), Cresta Mall (Beyers Naude Street) (Destination) -GPCOJ(ATA)0348(1001YI1000EL00123462)FROM 15TH AVENUE TAXI RANK, LOAD, PROCEED INTO ROOSEVELT STREET, PROCEED INTO WATT STREET, PROCEED INTO PAN AFRICA TAXI RANK, PROCEED INTO OLD MAIN PRETORIA ROAD, PROCEED INTO LOUIS BOTHA AVENUE, TURN RIGHT INTO CORLETT DRIVE, TURN LEFT INTO OXFORD ROAD, TURN RIGHT INTO JILICOE DRIVE, TURN LEFT INTO JAN SMUTS AVENUE, TURN RIGHT INTO 7TH AVENUE, PROCEED PASS PARKHURST INTO TANA ROAD, TURN RIGHT INTO LINDEN ROAD, PROCEED INTO 3RD AVENUE, PROCEED AND PASS LINDEN, PROCEED INTO REPUBLIC ROAD, TURN LEFT INTO CRESTA SHOPPING CENTER PARKING AND RETURN

 AOGPGP0110463 2) T BUTHELEZ 6 	,	REET, DUNCANVILLE, VEREENIGING, DRA TAXI ASSOCIATION
4) not available New OL6)	5) 1 x 15 (Seating Gazette Number:) GPGWR294(NEW APPL) (30 Jun 2017)

- 7.1.) Proposed List of Routes
- 7.1.1.) Minibus taxi-type service
- 7.1.1.1. ALEXANDRA MAIN TAXI RANK @ 15TH AVENUE (Origin), SANDTON MAIN TAXI RANK @ 5TH STREET (Destination) - GPCOJATA0331(1001KI1001KU00051436)FROM ALEXANDRA MAIN TAXI RANK @ 15TH AVENUE, TURN RIGHT INTO ROOSEVELDT, RIGHT INTO WATT STREET, INTO PAN AFRICA TAXI RANK, LEFT INTO 3RD STREET, TURN RIGHT INTO WATT STREET, LEFT INTO MAIN PRETORIA ROAD, TURN RIGHT ARKWRITE ROAD, PROCEED TO GRAYSTON DRIVE, TURN LEFT INTO KATHERINE STREET, TURN RIGHT INTO 5TH STREET TAXI RANK, LEFT INTO RIVONIA ROAD, TURN LEFT INTO WEST STREET, LEFT INTO GRAYSTON DRIVE, TURN RIGHT INTO 11TH AVENUE IN BENMORE, PROCEED INTO PARKMORE BUS TAXI TERMINALS, PROCEED TO PARKMORE GARDEN, TURN RIGHT INTO OLYMPIA AVENUE, PROCEED INTO CALORAIN DRIVE, TURN LEFT INTO BALLYCLARE DRIVE, RIGHT INTO RIVER CLUB SHOPPING CEBTRE, BACK INTO COLORANE DRIVE, LEFT INTO SUMMIT DRIVE, INTO BRYANSTON, TURN RIGHT INTO RIVERSIDE SHOPPING CENTRE, BACK INTO BRYNSTON DRIVE, INTO BRYNSTON SHOPPING CENTRE, BACK INTO BRYSTON DRIVE, INTO SUMMIT DIVE, INTO MORNING SIDE SHOPPING CENTRE, LEFT INTO RIVONIA ROAD VI AMORNING SIDE MANOR, INO RIVONIA

BOULEVARD, BACK TO RIVONIA ROAD, LEFT INTO 12TH AVENUE, INTO PETERVALE SHOPPING CETRE, BACK INTO RIVONIA ROAD, LEFT INTO WITKOPEN ROAD, TURN RIGHT INTO PAULSHOF, BACK INTO WITKOPEN ROAD, TURN LEFT IN WILLIAM NICOL INOT MONTECASINO BOULEVARD, BACK IN WILLIAM NICOL DRIVE, VIA SLOWNS SHOPPING CENTER, BACK INTO WILLIAM NICOL, LEFT INTO KING FISHER STREET, PROCEED INTO DOUGLAS SHOPPING CENTRE, BACK INTO WILLIAM NICOL, LEFT INTO FOURWAY SHOPPING CENTRE, BACK INTO WILLIAM NICOL, LEFT INTO FOURWAY SHOPPING CENTRE, BACK INTO WILLIAM NICOL, LEFT INTO FOURWAY SHOPPING CENTRE, BACK INTO WILLIAM NICOL, LEFT INTO FOURWAY SHOPPING CENTRE, BACK INTO WILLIAM NICOL VIA FOURWAYS GARDEN VIA LONEHILL SHOPPING CENTRE, BACK INTO MAIN ROAD, LEFT INTO WITKOPEN, LEFT INTO SUNNINGHILL BUSINESS PARK, TURN BACK WITH NANYUKA STREET INTO BOWLING STREET INTO GALOR MANOR, INTO GALOR MANOR SHOPPING CENTRE, LEFT INTO KELVIN DRIVE, INTO WOODMEAD SHOPPING CENTRE, LEFT INTO MAIN PRETORIA ROAD, INTO GIBSON DRIVE, INTO BARKLEY SHOPPING CENTRE, INTO KELVIN SHOPPING CENTRE, BACK INTO MAIN PRETORIA, INTO WOODLANDS DRIVE, LEFT INTO BOWLING STREET, INTO KRAMERVILLE CBD AREA, INTO CATHRINE STREET, RIGHT INTO 5TH STREET TAXI RANK

RETURN WITH THE SAME ROUTE AS ABOVE IN REVERSE

- 7.1.1.2. JOHANNESBURG PARK CENTRAL TAXI RANK/JACK MINCER (Origin), SANDTON MAIN TAXI RANK @ 5TH STREET (Destination) - GPCOJATA0328(1001KS1001KU00051467)FROM JOHANNESBURG PARK CENTRAL TAXI RANK/ JACK MINCER, TURN LEFT INTO TWIST, TURN RIGHT INTO CLARENDEN PLACE, PROCEED TO LOUIS BOTHA AVENUE, LEFT INTO HOUGHTON DRIVE INTO JOE SLOVO DRIVE, TURN RIGHT INTO NEWTON ROAD, TURN LEFT WEST STREET, PROCEED STRAIGHT INTO CENTRAL STREET. TURN RIGHT INTO PRETORIA STREET VIA OAKLANDS, LEFT INTO KRUGER STREET, TURN LEFT INTO ATHOL OAKLANDS ROADS VIA BERNAM, TURN LEFT INTO CENTRAL AVENUE, TURN RIGHT INTO RIVONIA ROAD. LEFT INTO SANDTON TAXI RANK, BACK INTO RIVONIA ROAD, TURN LEFT INTO GRAYSTON DRIVE, TURN RIGHT INTO 11TH STREET IN BENMORE. VIA PARKMORE BUS AND TAXI TERMINAL, PROCEED TO PARKMORE GARDERNS, TURN RIGHT INTO OLYMPIA AVENUE, PROCEED INTO COLERAINE DRIVE TURN LEFT INTO BALLYCLARE DRIVE, RIGHT INTO RIVER CLUB SHOPPING CETRE, LFET INTO COLERAINE DRIVE, TURN LEFT INTO SUMMIT DRIVE INTO RIVERSIDE SHOPING CENTRE, BACK INTO BRYNSTON DRIVE, BACK INTO SUMMIT DRIVE VIA MORNING SHOPPING CENTRE, PROCEED TO MORNING SIDE MANOR, BACK INTO RIVONIA ROAD, RIGHT INTO RIVONIA BOULERVARD, LEFT INTO 12TH STREET, PETER VALE BACK INTO RIVONIA ROAD, LEFT INTO WITKOPEN, R564, LEFT INTO CAMBRIDGE BUSINESS PARK, INTO CAMBRIDGE ROAD INTO PETER VALE, TURN RIGHT INTO PAULSHOF PROCEED TO UMHLANGA AVENUE, LEFT INTO WITKOPEN ROAD(R564), LEFT INTO RIVONIA ROAD, PROCEED TO LEEUKOP GOLF COURSE.RETURN TO LEEUKOP ROAD INTO THE SHOPPING CENTER, INTO RIVONIA ROAD, LEFT INTO WITKOPEN, LEFT INTO NANYUKI ROAD INT SUNNINGHILL BUSINNES PARK, BACK INTO NANYUKI ROAD INTO BOLLING AVENUE, INTO GALOR MANOR, RIGHT INTO GALOR MANOR SHOPPING CENTER, BACK INTO BOLLING ROAD, STRAIGHT INTO KRAMER VILLE CBD AREA, PROCEED TO CATHRINE STREET, INTO 5TH STREET TAXI RANK IN SANDTON.
- 7.1.1.3. ALEXANDRA MAIN TAXI RANK @ 15TH AVENUE (Origin), RANDBURG MAIN TAXI RANK @ HOMESTEAD AND HENDRICK VERWOERD DRIVE (Destination) - GPCOJATA0330(1001KI1001LA00051474)FROM 15TH AVENUE TAXI RANK, TURN RIGHT INTO ROOSEVELT, TURN RIGHT WATT STREET, INTO PAN AFRICA TAXI RANK, LEFT INTO 3RD STREET, RIGHT INTO WATT, LEFT INTO MAIN PRETORIA ROAD, TURN RIGHT ARKWRIGHT ROAD, PROCEED INTO KATHRINE STREET, PROCEED TO GRAYSTON DRIVE, TURN RIGHT INTO SANDTON DRIVE, TURN RIGHT INTO WILLIAM NICO, TURN LEFT REPUBLIC ROAD, TURN RIGHT JAN SMUTS AVENUE, LEFT INTO RANDBURG MALL TAXI RANK(OFF-LOAD & PICK- UP), LEFT INTO JAN SMUTS AVENUE, RIGHT INTO HENDRICK VERWOERD DRIVE, LEFT INTO HOMESTEAD TAXI RANK

RETURN: TURN LEFT INTO HENDRIK VERWORED DRIVE, RIGHT INTO PETER PLACE, LEFT INTO THE SHOPPING CENTER, RETURN TO HENDRIK VERWOERD DRIVE, LEFT INTO JAN SMUTS, RIGHT INTO RANBURG MALL TAXI RANK, PICK-UP, TRAVEL BACK WITH THE SAME ROUTE AS ABOVE.

- 7.1.1.4. JOHANNESBURG PARK CENTRAL TAXI RANK/JACK MINCER (Origin), RANDBURG MAIN TAXI RANK @ HOMESTEAD ROAD (Destination) - GPCOJATA0325(1001KS1001L700051457)FROM JOHANNESBURG PARK CENTRAL TAXI RANK, LEFT INTO TWIST STREET PROCEED INTO EMPIRE ROAD, RIGHT INTO JAN SMUTS AVENUE, LEFT INTO RANDBURG TAXI RANK (OFF-LOAD), BACK INTO JAN SMUTS, RIGHT INTO HENDRICK VERWOERD DRIVE, LEFT INTO HOMESTEAD TAXI RANK (OFF-LOAD), BACK INTO HENDRICK VERWOERD INTO MAIN ROAD, TURN LEFT INTO WILLIAM NICOL, INTO SLOWNS SHOPPING CENTRE, BACK INTO WILLIAM NICOL, RIGHT INTO PETER PLACE, INTO HOMESTEAD TAXI RANK. RETURN WITH THE SAME ROUTE AS ABOVE
- 7.1.1.5. JOHANNESBURG PARK CENTRAL TAXI RANK/JACK MINCER (Origin), SANDTON MAIN TAXI RANK @ 5TH STREET (Destination) - GPCOJATA0329(1001KS1001KU00051458)FROM JOHANNESBURG PARK CENTRAL TAXI RANK, LEFT INTO TWIST STREET, RIGHT CLARENDON PLACE, PROCEED TO LOUIS BOTHA, LEFT HOUGHTON DRIVE, PROCEED TO JOE SLOVO DRIVE TURN INTO RIGHT 2ND STREET, LEFT INTO WEST STREET, PROCEED INTO CENTRAL STREET, RIGHT INTO KRUGER STREET, LEFT INTO ATHOL OAKLANDS, VIA BERNAM, LEFT INTO CORLETT DRIVE, RIGHT INTO RUDD, VIA ILLOVO, INTO RIVONIA ROAD, LEFT INTO WITKOPPEN, INTO

CAMBRIDGE ROAD IN PETERVALE. BACK TO SANDTON MAIN TAXI RANK AT 5TH STREET AND BACK IN THE SAME ROUTE IN REVERSE.

7.1.1.6. JOHANNESBURG PARK CENTRAL TAXI RANK/JACK MINCER (Origin), WATERFRONT/AVENTURA GOLF MAIN TAXI RANK (Destination) - GPCOJATA0318(1001KS1001L100051460)FROM JOHANNESBURG PARK CENTRAL TAXI RANK, LEFT INTO TWIST, PROCEED TO CLAREDON PLACE, PROCEED TO EMPIRE ROAD, RIGHT INTO JAN SMUTS, LEFT INTO REPUBLIC ROAD, LEFT INTO WATER FRONT SHOPPING CENTRE (AVENTURA GOLF MAIN TAXI RANK).

RETURN: THE SAME ROUTE IN REVERSE UP TO EMPIRE ROAD, RIGHT INTO CLAREDON PLACE, RIGHT INTO CLAIM STREET, RIGHT INTO PLEIN STREETINTO JACK MINCER TAXI RANK

7.1.1.7. RANDBURG MALL TAXI RANK @ JAN SMUTS & HENDRICK VERWOERD DRIVE (Origin), JOHANNESBURG PARK CENTRAL TAXI RANK/JACK MINCER (Destination) - GPCOJATA0340(1001L81001KS00051471)FROM RANDBURG MALL TAXI RANK AT JAN SMUTS AND HENDRICK VERWOERD AVENUES, TURN RIGHT INTO JAN SMUTS AVENUE, LEFT INTO WELLS AVENUE, PROCEED INTO MAIN AVENUE, RIGHT INTO 4TH AVENUE, PROCEED INTO 7TH AVENUE, LEFT INTO NEW TOWN AVENUE, VIA KILLARNEY, RIGHT INTO JOE SLOVO DRIVE, PROCEED INTO HOUGHTON DRIVE, RIGHT INTO LOUIS BOTHA AVENUE, TURN LEFT INTO CLAIM STREET, TURN RIGHT INTO PLEIN STREET INTO JACK MINCER/PARK CENTRAL TAXI RANK.

RETURN JOURNEY: LEFT INTO TWIST STREET, RIGHT INTO CLAREDON PLACE, THEN FOLLOW THE ROUTE AS ABOVE.

7.1.1.8. JOHANNESBURG PARK CENTRAL TAXI RANK/JACK MINCER (Origin), BRYANSTON TEMPORARY ALLOCATED TAXI RANK (Destination) - GPCOJATA0317(1001KS1001L000051461)FROM JOHANNESBURG PARK CENTRAL TAXI RANK, TURN LEFT INTO TWIST STREET, INTO EMPIRE ROAD, RIGHT INTO JAN SMUTS AVENUE, RIGHT INTO WILLIAM NICOL HIGHWAY, INTO BRYANSTON SHOPPING CENTRE TEMPORARY ALLOCATED TAXI RANK AT CORNER HOBART ROAD AND WILLIAM NICOL HIGHWAY.

RETURN: INTO WILLIAM NICOL, VIA SILOWNS BACK INT WILLIAM NICOL, INTO JAN SMUTS, LEFT INTO EMPIRE, RIGHT INTO CLAIM STREET, AND RIGHT INTO PLEIN STREET INTO PARK CENTRAL.

7.1.1.9. JOHANNESBURG PARK CENTRAL TAXI RANK/JACK MINCER (Origin), FOURWAYS SHOPPING CENTRE MAIN TAXI RANK (Destination) - GPCOJATA0338(1001KS1001LE00051466)FROM JOHANNESBURG PARK CENTRAL TAXI RANK/ JACK MINCER, TURN LEFT INTO TWIST STREET, TURN RIGHT INTO CLAREDON PLACE, PROCEED TO LOUIS BOTHA AVENUE, TURN LEFT INTO HOUGHTON DRIVE, PROCEED TO JOE SLOVO DRIVE, INTO N1 NORTH , PROCEED TO BEN SCHOEMAN INTO ROODEPOORT HIGHWAY, TURN LEFT R511 WILLIAM NICOL DRIVE, TURN SLOWNS SHOPPING CENTER, BACK INTO WILLIAM NICOL, LEFT INTO KING FISCHER STREET, INTO DOUGLASDALE SHOPPING CENTRE, BACK INTO WILLIAM NICOL, TURN RIGHT INTO MONTE CASINO BULARVARD, INTO TAXI RANK AT MONTE CASINO (OFF-LOADING & PICK UP PASSENGERS), TURN LEFT INTO WITTENKOPEN ROAD, RIGHT INTO PINELOPE STREET, INTO FOURWAYS CROSSING SHOPPING CENTRE, LEFT INTO WILLIAM NICOL, INTO GRAIGAVON STREET, INTO FOURWAY SHOPPING CENTRE (OFF-LOADING PASSENGERS), PROCEED TO ROOS STREET, TURN RIGHT INTO URANIUM STREET, RIGHT INTO LONEHILL BULAVARD INTO LONHILLE SHOPPING CENTRE, INTO TAXI LOADING BAY,

RETURN JOURNEY:

TURN RIGHT INTO LONEHILLE BOULEVARD, TURN LEFT INTO MAIN ROAD LEFT INTO ZINNIA ROAD INTO CASTLE KAYALAMI. BACK INTO MAIN ROAD. TURN RIGHT INTO WITKOPPEN ROAD, RIGHT INTO WILLIAM NICOL, AND LEFT INTO GRAIGAVON INTO FOURWAYS TAXI RANK. BACK TO JOHANNESBURG USING THE SAME ROUTE.

1) AOGPGP0110463 2) T BUTHELEZI 5508045360085 8

4) not available New OL

6)

 16 VARTY STREET, DUNCANVILLE, VEREENIGING, 1939 ALEXANDRA TAXI ASSOCIATION
 1 x 14 (Seating)
 Gazette Number: GPGWR294(NEW APPL) (30 Jun 2017)

- 7.1.) Proposed List of Routes
- 7.1.1.) Minibus taxi-type service
- 7.1.1.1. JOHANNESBURG PARK CENTRAL TAXI RANK/JACK MINCER (Origin), FOURWAYS SHOPPING CENTRE MAIN TAXI RANK (Destination) - GPCOJATA0338(1001KS1001LE00051466)FROM JOHANNESBURG PARK CENTRAL TAXI RANK/ JACK MINCER, TURN LEFT INTO TWIST STREET, TURN RIGHT INTO CLAREDON PLACE, PROCEED TO LOUIS BOTHA AVENUE, TURN LEFT INTO HOUGHTON DRIVE, PROCEED TO JOE SLOVO DRIVE, INTO N1 NORTH, PROCEED TO BEN SCHOEMAN INTO ROODEPOORT HIGHWAY, TURN LEFT R511 WILLIAM NICOL DRIVE, TURN SLOWNS SHOPPING CENTER, BACK INTO WILLIAM NICOL, LEFT INTO KING FISCHER STREET, INTO DOUGLASDALE SHOPPING CENTRE, BACK INTO WILLIAM NICOL, TURN RIGHT INTO MONTE CASINO BULARVARD, INTO TAXI RANK AT MONTE CASINO (OFF-LOADING & PICK UP PASSENGERS), TURN LEFT INTO WITTENKOPEN ROAD, RIGHT INTO PINELOPE STREET, INTO FOURWAYS CROSSING SHOPPING CENTRE, LEFT INTO WILLIAM NICOL, INTO GRAIGAVON STREET, INTO FOURWAY SHOPPING CENTRE, OFF-LOADING PASSENGERS), PROCEED TO ROOS STREET, TURN RIGHT INTO URANIUM STREET, RIGHT INTO LONEHILL BULAVARD INTO LONHILLE SHOPPING CENTRE, INTO TAXI LOADING BAY,

RETURN JOURNEY:

TURN RIGHT INTO LONEHILLE BOULEVARD, TURN LEFT INTO MAIN ROAD LEFT INTO ZINNIA ROAD INTO CASTLE KAYALAMI. BACK INTO MAIN ROAD. TURN RIGHT INTO WITKOPPEN ROAD, RIGHT INTO WILLIAM NICOL, AND LEFT INTO GRAIGAVON INTO FOURWAYS TAXI RANK. BACK TO JOHANNESBURG USING THE SAME ROUTE.

- 7.1.1.2. JOHANNESBURG PARK CENTRAL TAXI RANK/JACK MINCER (Origin), SANDTON MAIN TAXI RANK @ 5TH STREET (Destination) - GPCOJATA0328(1001KS1001KU00051467)FROM JOHANNESBURG PARK CENTRAL TAXI RANK/ JACK MINCER, TURN LEFT INTO TWIST, TURN RIGHT INTO CLARENDEN PLACE, PROCEED TO LOUIS BOTHA AVENUE, LEFT INTO HOUGHTON DRIVE INTO JOE SLOVO DRIVE, TURN RIGHT INTO NEWTON ROAD, TURN LEFT WEST STREET, PROCEED STRAIGHT INTO CENTRAL STREET. TURN RIGHT INTO PRETORIA STREET VIA OAKLANDS, LEFT INTO KRUGER STREET, TURN LEFT INTO ATHOL OAKLANDS ROADS VIA BERNAM, TURN LEFT INTO CENTRAL AVENUE, TURN RIGHT INTO RIVONIA ROAD. LEFT INTO SANDTON TAXI RANK, BACK INTO RIVONIA ROAD, TURN LEFT INTO GRAYSTON DRIVE, TURN RIGHT INTO 11TH STREET IN BENMORE. VIA PARKMORE BUS AND TAXI TERMINAL , PROCEED TO PARKMORE GARDERNS, TURN RIGHT INTO OLYMPIA AVENUE, PROCEED INTO COLERAINE DRIVE TURN LEFT INTO BALLYCLARE DRIVE, RIGHT INTO RIVER CLUB SHOPPING CETRE, LFET INTO COLERAINE DRIVE, TURN LEFT INTO SUMMIT DRIVE INTO RIVERSIDE SHOPING CENTRE, BACK INTO BRYNSTON DRIVE, BACK INTO SUMMIT DRIVE VIA MORNING SHOPPING CENTRE, PROCEED TO MORNING SIDE MANOR, BACK INTO RIVONIA ROAD, RIGHT INTO RIVONIA BOULERVARD, LEFT INTO 12TH STREET, PETER VALE BACK INTO RIVONIA ROAD, LEFT INTO WITKOPEN, R564, LEFT INTO CAMBRIDGE BUSINESS PARK, INTO CAMBRIDGE ROAD INTO PETER VALE, TURN RIGHT INTO PAULSHOF PROCEED TO UMHLANGA AVENUE, LEFT INTO WITKOPEN ROAD(R564), LEFT INTO RIVONIA ROAD, PROCEED TO LEEUKOP GOLF COURSE.RETURN TO LEEUKOP ROAD INTO THE SHOPPING CENTER, INTO RIVONIA ROAD, LEFT INTO WITKOPEN, LEFT INTO NANYUKI ROAD INT SUNNINGHILL BUSINNES PARK, BACK INTO NANYUKI ROAD INTO BOLLING AVENUE. INTO GALOR MANOR, RIGHT INTO GALOR MANOR SHOPPING CENTER, BACK INTO BOLLING ROAD, STRAIGHT INTO KRAMER VILLE CBD AREA, PROCEED TO CATHRINE STREET, INTO 5TH STREET TAXI RANK IN SANDTON.
- 7.1.1.3. RANDBURG MALL TAXI RANK @ JAN SMUTS & HENDRICK VERWOERD DRIVE (Origin), JOHANNESBURG PARK CENTRAL TAXI RANK/JACK MINCER (Destination) - GPCOJATA0340(1001L81001KS00051471)FROM RANDBURG MALL TAXI RANK AT JAN SMUTS AND HENDRICK VERWOERD AVENUES, TURN RIGHT INTO JAN SMUTS AVENUE, LEFT INTO WELLS AVENUE, PROCEED INTO MAIN AVENUE, RIGHT INTO 4TH AVENUE, PROCEED INTO 7TH AVENUE, LEFT INTO NEW TOWN AVENUE, VIA KILLARNEY, RIGHT INTO JOE SLOVO DRIVE, PROCEED INTO HOUGHTON DRIVE, RIGHT INTO LOUIS BOTHA AVENUE, TURN LEFT INTO CLAIM STREET, TURN RIGHT INTO PLEIN STREET INTO JACK MINCER/PARK CENTRAL TAXI RANK.

RETURN JOURNEY: LEFT INTO TWIST STREET, RIGHT INTO CLAREDON PLACE, THEN FOLLOW THE ROUTE AS ABOVE.

7.1.1.4. ALEXANDRA MAIN TAXI RANK @ 15TH AVENUE (Origin), RANDBURG MAIN TAXI RANK @ HOMESTEAD AND HENDRICK VERWOERD DRIVE (Destination) - GPCOJATA0330(1001KI1001LA00051474)FROM 15TH AVENUE TAXI RANK, TURN RIGHT INTO ROOSEVELT, TURN RIGHT WATT STREET, INTO PAN AFRICA TAXI RANK, LEFT INTO 3RD STREET, RIGHT INTO WATT, LEFT INTO MAIN PRETORIA ROAD, TURN RIGHT ARKWRIGHT ROAD, PROCEED INTO KATHRINE STREET, PROCEED TO GRAYSTON DRIVE, TURN RIGHT INTO SANDTON DRIVE, TURN RIGHT INTO WILLIAM NICO, TURN LEFT REPUBLIC ROAD, TURN RIGHT JAN SMUTS AVENUE, LEFT INTO RANDBURG MALL TAXI RANK(OFF-LOAD & PICK- UP), LEFT INTO JAN SMUTS AVENUE, RIGHT INTO HENDRICK VERWOERD DRIVE, LEFT INTO HOMESTEAD TAXI RANK

RETURN: TURN LEFT INTO HENDRIK VERWORED DRIVE, RIGHT INTO PETER PLACE, LEFT INTO THE SHOPPING CENTER, RETURN TO HENDRIK VERWOERD DRIVE, LEFT INTO JAN SMUTS, RIGHT INTO RANBURG MALL TAXI RANK, PICK-UP, TRAVEL BACK WITH THE SAME ROUTE AS ABOVE.

7.1.1.5. JOHANNESBURG PARK CENTRAL TAXI RANK/JACK MINCER (Origin), WATERFRONT/AVENTURA GOLF MAIN TAXI RANK (Destination) - GPCOJATA0318(1001KS1001L100051460)FROM JOHANNESBURG PARK CENTRAL TAXI RANK, LEFT INTO TWIST, PROCEED TO CLAREDON PLACE, PROCEED TO EMPIRE ROAD, RIGHT INTO JAN SMUTS, LEFT INTO REPUBLIC ROAD, LEFT INTO WATER FRONT SHOPPING CENTRE (AVENTURA GOLF MAIN TAXI RANK).

RETURN: THE SAME ROUTE IN REVERSE UP TO EMPIRE ROAD, RIGHT INTO CLAREDON PLACE, RIGHT INTO CLAIM STREET, RIGHT INTO PLEIN STREETINTO JACK MINCER TAXI RANK

7.1.1.6. JOHANNESBURG PARK CENTRAL TAXI RANK/JACK MINCER (Origin), BRYANSTON TEMPORARY ALLOCATED TAXI RANK (Destination) - GPCOJATA0317(1001KS1001L000051461)FROM JOHANNESBURG PARK CENTRAL TAXI RANK, TURN LEFT INTO TWIST STREET, INTO EMPIRE ROAD, RIGHT INTO JAN SMUTS AVENUE, RIGHT INTO WILLIAM NICOL HIGHWAY, INTO BRYANSTON SHOPPING CENTRE TEMPORARY ALLOCATED TAXI RANK AT CORNER HOBART ROAD AND WILLIAM NICOL HIGHWAY.

RETURN: INTO WILLIAM NICOL, VIA SILOWNS BACK INT WILLIAM NICOL, INTO JAN SMUTS, LEFT INTO EMPIRE, RIGHT INTO CLAIM STREET, AND RIGHT INTO PLEIN STREET INTO PARK CENTRAL.

- 7.1.1.7. JOHANNESBURG PARK CENTRAL TAXI RANK/JACK MINCER (Origin), RANDBURG MAIN TAXI RANK @ HOMESTEAD ROAD (Destination) - GPCOJATA0325(1001KS1001L700051457)FROM JOHANNESBURG PARK CENTRAL TAXI RANK, LEFT INTO TWIST STREET PROCEED INTO EMPIRE ROAD, RIGHT INTO JAN SMUTS AVENUE, LEFT INTO RANDBURG TAXI RANK (OFF-LOAD), BACK INTO JAN SMUTS, RIGHT INTO HENDRICK VERWOERD DRIVE, LEFT INTO HOMESTEAD TAXI RANK (OFF-LOAD), BACK INTO HENDRICK VERWOERD INTO MAIN ROAD, TURN LEFT INTO WILLIAM NICOL, INTO SLOWNS SHOPPING CENTRE, BACK INTO WILLIAM NICOL, RIGHT INTO PETER PLACE, INTO HOMESTEAD TAXI RANK. RETURN WITH THE SAME ROUTE AS ABOVE
- 7.1.1.8. JOHANNESBURG PARK CENTRAL TAXI RANK/JACK MINCER (Origin), SANDTON MAIN TAXI RANK @ 5TH STREET (Destination) - GPCOJATA0329(1001KS1001KU00051458)FROM JOHANNESBURG PARK CENTRAL TAXI RANK, LEFT INTO TWIST STREET, RIGHT CLARENDON PLACE, PROCEED TO LOUIS BOTHA, LEFT HOUGHTON DRIVE, PROCEED TO JOE SLOVO DRIVE TURN INTO RIGHT 2ND STREET, LEFT INTO WEST STREET, PROCEED INTO CENTRAL STREET, RIGHT INTO KRUGER STREET, LEFT INTO ATHOL OAKLANDS, VIA BERNAM, LEFT INTO CORLETT DRIVE, RIGHT INTO RUDD, VIA ILLOVO, INTO RIVONIA ROAD, LEFT INTO WITKOPPEN, INTO CAMBRIDGE ROAD IN PETERVALE. BACK TO SANDTON MAIN TAXI RANK AT 5TH STREET AND BACK IN THE SAME ROUTE IN REVERSE.
- 7.1.1.9. ALEXANDRA MAIN TAXI RANK @ 15TH AVENUE (Origin), SANDTON MAIN TAXI RANK @ 5TH STREET (Destination) - GPCOJATA0331(1001KI1001KU00051436)FROM ALEXANDRA MAIN TAXI RANK @ 15TH AVENUE, TURN RIGHT INTO ROOSEVELDT, RIGHT INTO WATT STREET, INTO PAN AFRICA TAXI RANK, LEFT INTO 3RD STREET, TURN RIGHT INTO WATT STREET, LEFT INTO MAIN PRETORIA ROAD, TURN RIGHT ARKWRITE ROAD, PROCEED TO GRAYSTON DRIVE, TURN LEFT INTO KATHERINE STREET, TURN RIGHT INTO 5TH STREET TAXI RANK, LEFT INTO RIVONIA ROAD, TURN LEFT INTO WEST STREET, LEFT INTO GRAYSTON DRIVE, TURN RIGHT INTO 11TH AVENUE IN BENMORE, PROCEED INTO PARKMORE BUS TAXI TERMINALS, PROCEED TO PARKMORE GARDEN, TURN RIGHT INTO OLYMPIA AVENUE, PROCEED INTO CALORAIN DRIVE, TURN LEFT INTO BALLYCLARE DRIVE, RIGHT INTO RIVER CLUB SHOPPING CEBTRE, BACK INTO COLORANE DRIVE, LEFT INTO SUMMIT DRIVE, INTO BRYANSTON, TURN RIGHT INTO RIVERSIDE SHOPPING CENTRE, BACK INTO BRYNSTON DRIVE, INTO BRYNSTON SHOPPING CENTRE, BACK INTO BRYSTON DRIVE, INTO SUMMIT DIVE, INTO MORNING SIDE SHOPPING CENTRE, LEFT INTO RIVONIA ROAD VI AMORNING SIDE MANOR, INO RIVONIA BOULEVARD, BACK TO RIVONIA ROAD, LEFT INTO 12TH AVENUE, INTO PETERVALE SHOPPING CETRE, BACK INTO RIVONIA ROAD, LEFT INTO WITKOPEN ROAD, TURN RIGHT INTO PAULSHOF, BACK INTO WITKOPEN ROAD, TURN LEFT IN WILLIAM NICOL INOT MONTECASINO BOULEVARD, BACK IN WILLIAM NICOL DRIVE, VIA SLOWNS SHOPPING CENTER, BACK INTO WILLIAM NICOL, LEFT INTO KING FISHER STREET, PROCEED INTO DOUGLAS SHOPPING CENTRE, BACK INTO WILLIAM NICOL, LEFT INTO FOURWAY SHOPPING CENTRE, BACK INTO WILLIAM NICOL VIA FOURWAYS GARDEN VIA LONEHILL SHOPPING CENTRE, BACK INTO MAIN ROAD, LEFT INTO WITKOPEN, LEFT INTO SUNNINGHILL BUSINESS PARK, TURN BACK WITH NANYUKA STREET INTO BOWLING STREET INTO GALOR MANOR, INTO GALOR MANOR SHOPPING CENTRE, LEFT INTO KELVIN DRIVE, INTO WOODMEAD SHOPPING CENTRE, LEFT INTO MAIN PRETORIA ROAD, INTO GIBSON DRIVE, INTO

BARKLEY SHOPPING CENTRE, INTO KELVIN SHOPPING CENTRE, BACK INTO MAIN PRETORIA, INTO WOODLANDS DRIVE, LEFT INTO BOWLING STREET, INTO KRAMERVILLE CBD AREA, INTO CATHRINE STREET, RIGHT INTO 5TH STREET TAXI RANK

RETURN WITH THE SAME ROUTE AS ABOVE IN REVERSE

1) AOGPGP0110723 2) MA MZILA 7001265445081 2	3) 507 PARK AVE, 20 KOCK STR JOUBERTPARK, JOHANNESBURG, 2001 ALEXANDRA TAXI ASSOCIATION
4) not available New OL6)	5) 1 x 15 (Seating) Gazette Number: GPGWR294(NEW APPL) (30 Jun 2017)

7.1.) Proposed List of Routes

7.1.1.) Minibus taxi-type service

- 7.1.1.1. JOHANNESBURG PARK CENTRAL TAXI RANK/JACK MINCER (Origin), NORWOOD BUS AND TAXI TERMINAL AT ATHOL AND HAMLIN STREET (Destination) - GPCOJATA0321(1001KS1001L300051464)FROM JOHANNESBURG PARK CENTRAL TAXI RANK/ JACK MINCER TAXI RANK, LEFT INTO TWIST STREET, INTO CLAREDON PLACE, LOUIS BOTHA, TURN LEFT INTO OSBORN DRIVE, TURN RIGHT INTO GRANT AVENUE, PROCEED INTO 6TH AVENUE, TURN RIGHT INTO NORWOOD SHOPPING CENTRE, BACK INTO 6TH AVENUE, TURN RIGHT INTO HAMLIN EXTENSION, TURN INTO BUS AND TAXI TERMINAL AT ATHOL ROAD, BACK INTO HAMLIN STREET, TURN RIGHT INTO SCOTTS STREET (OFF-LOAD & PICK UP PASSENGERS), BACK INTO HAMLIN STREET, INTO BUS & TAXI TERMINAL AND RETURN VIA THE SAME ROUTE IN REVERSE.
- 7.1.1.2. ALEXANDRA MAIN TAXI RANK @ 15TH AVENUE (Origin), JOHANNESBURG PARK CENTRAL TAXI RANK/JACK MINCER (Destination) - GPCOJATA0326(1001KI1001KS00051476)FROM ALEXANDRA MAIN TAXI RANK @ 15TH AVENUE, RIGHT INTO ROOSEVELDT, RIGHT INTO WATT STREET INTO PAN AFRICA TAXI RANK, LEFT INTO 3RD STREET, RIGHT INTO WATT STREET, LEFT INTO MAIN PRETORIA ROAD PROCEED INTO LOUIS BOTHA AVENUE VIA BALFOUR SHOPPING CENTRE VIA ORANGE GROVE VIA YEOVILLE PROCEED TO CLAREDON PLACE PROCEED TO KLEIN STREET, LEFT INTO BREE STREET, LEFT INTO TWIST STREET INTO JACK MINCER/PARK CENTRAL TAXI RANK.

RETURN JOURNEY: TURN LEFT INTO TWIST INTO CLAREDON PLACE THEN USE THE SAME ROUTE AS ABOVE.

ALTERNATIVE RETURN JOURNEY:

FROM JACK MINCER, LEFT INTO TWIST, TURN RIGHT INTO CLAREDON PLACE, PROCEED TO LOUIS BOTHA, TURN LEFT INTO HOUGHTON DRIVE, PROCEED TO JOE SLOVO DRIVE, RIGHT INTO N1 SOUTH INTO N1 NORTH, OFF-RAMP INTO GREYSTON DRIVE, TURN RIGHT INTO GREYSTON DRIVE, PROCEED TO RAUTENBACH STREET, LEFT INTO FOX STREET, RIGHT INTO THORA CRESENT, LEFT MAIN PRETORIA ROAD, RIGHT INTO 4TH STREET IN MALBORO, RIGHT INTO 1ST AVENUE, LEFT INTO VASCO DA GAMA, RIGHT INTO 16TH AVENUE, RIGHT INTO SELBOURNE STREET INTO 15 TH AVENUE MAIN TAXI RANK.

7.1.1.3. ALEXANDRA MAIN TAXI RANK @ 15TH AVENUE (Origin), NATALSPRUIT HOSPITAL TAXI RANK IN KATLEHONG (Destination) - GPCOJATA0323(1001KI1001L510051478)FROM ALEXANDRA MAIN TAXI RANK @ 15TH AVENUE, TURN RIGHT INTO ROOSEVELT, TURN RIGHT INTO WATT STREET, TURN LEFT INTO 2ND STREET, TURN INTO PAN AFRICA TAXI RANK, TURN LEFT INTO LONDON ROAD, TURN RIGHT INTO CANNING ROAD, INTO MAIN ROAD THEN PROCEED TO WORDSWORTH ROAD, TURN LEFT INTO MODDERFONTEIN ROAD, LEFT INTO N3, LEFT INTO R103, INTO REEF ROAD, INTO MASAKHANE STREET, INTO KGOTSO STREET, RIGHT INTO NATALSPRUIT TAXI RANK IN KATLEHONG.

RETURN JOURNEY: FROM KATLEHONG WITH THE SAME ROUTE UP TO PAN AFRICA TAXI RANK, LEFT INTO SECOND STREET, RIGHT INTO SELBOURNE STREET, LEFT INTO 12TH AVENUE, RIGHT INTO SELBOURNE NORTH, RIGHT INTO 15TH AVENUE, LEFT INTO SELBOURNE, RIGHT INTO 18TH AVENUE, LEFT INTO ROOSEVELDT VIA FAR EASTBANK, RIGHT INTO FAR EASTBANK DRIVE, LEFT INTO AFRICA STREET, INTO SOUTH AFIRICA CRESCENT INTO TSUTSUMANI VILLAGE AND RETURN TO 15TH AVENUE TAXI RANK.

7.1.1.4. ALEXANDRA MAIN TAXI RANK @ 15TH AVENUE (Origin), ALEXANDRA LOCAL OPERATIONS (Destination) -GPCOJATA0327(1001KI1001L900051483)FROM ALEXANDRA MAIN TAXI RANK AT 15TH AVENUE ALEXANDRA VIA THE FOLLOWING ROUTES TO PAN AFRICA: SELBOURNE STREET, INTO JOE NHLANHLA STREET, VASCO DA GAM, MALBORO, ROOSEVELT, EASTBANK, TSUTSUMANI VILLAGE AND LONDON ROAD, AND BACK INTO THE RANK AT 15TH AVENUE RANK, IN REVERSE. 7.1.1.5. ALEXANDRA MAIN TAXI RANK @ 15TH AVENUE (Origin), JOHANNESBURG TEMPORARY ALLOCATED TAXI RANK @ CNR ALBERT & DELVERS STREET (Destination) - GPCOJATA0324(1001KI1001L600051484)FROM ALEXANDRA MAIN TAXI RANK AT 15TH AVENUE, RIGHT INTO ROOSEVELDT STREET, RIGHT INTO WATT STREET INTO PAN AFRICA TAXI RANK, LEFT INTO 3RD STREET, RIGHT INTO WATT STREET, LEFT INTO MAIN PRETORIA ROAD, PROCEED TO LOUIS BOTHA AVENUE, PROCEED TO CLARENDON PLACE, PROCEED TO KLEIN STREET, PROCEED INTO VON WILLIEGH STREET, LEFT INTO JOHANNESBURG TEMPOARY ALLOCATED TAXI RANK @ CORNER OF ALBERT AND DELVERS STREET).

RETURN JOURNEY, WITH THE SAME ROUTE UP TO PAN AFRICA TAXI RANK, LEFT INTO 2ND STREET, PROCEED TO SELBOURNE STREET, LEFT INTO 12TH AVENUE, RIGHT INTO SELBOURNE NORTH, RIGHT INTO 15TH AVENUE, LEFT INTO SELBOURNE, RIGHT INTO 18TH AVENUE, LEFT INTO ROOSEVELDT VIA EASTBANK, FAR EASTBANK, RIGHT INTO FAR EASTBANK DRIVE, LEFT INTO SOUTH AFRICA CRESCENT IN TSUTSUMANI VILLAGE, BACK USING SAME ROUTE TO 15TH AVENUE TAXI RANK.

7.1.1.6. ALEXANDRA MAIN TAXI RANK @ 15TH AVENUE (Origin), DOORNFONEIN BUS AND TAXI TERMINALS (RANK) (Destination) - GPCOJATA0314(1001KI1001KX00051488)FROM ALEXANDRA MAIN TAXI RANK AT 15TH AVENUE, TURN RIGHT INTO ROOSEVELDT, RIGHT INTO WATT STREET, PROCEED TO PAN AFRICA TAXI RANK TURN LEFT INTO 3RD STREET, TURN RIGHT INTO WATT STREET, TURN LEFT INTO MAIN PRETORIA ROAD PROCEED INTO LOUIS BOTHA AVENUE, TURN LEFT INTO JOE SLOVO DRIVE, LEFT INTO ST ANDREWS STREET, TURN RIGHT INTO BUS AND TAXI TERMINALS IN DOORFONTEIN.

RETURN JOURNEY: TURN RIGHT INTO CHARLES STREET, BACK INTO JOE SLOVO, RETURN JOUNEY AS DESCRIBED ABOVE IN REVERSE.

7.1.1.7. JOHANNESBURG JACK MINCER TAXI RANK (Origin), QUEENS (Parktown Estate) (Destination) -GPCOJATA0341(1001YI135KIH00058476)FROM JOHANNESBURG PARK CENTRAL / JACK MINCER TAXI RANK, LOAD, TURN RIGHT INTO TWIST STREET, TURN LEFT INTO CLARENDON PLACE, TURN LEFT INTO BOUNDARY ROAD, TURN LEFT INTO RIDGE ROAD, TURN RIGHT INTO YORK STREET, PROCEED INTO JUBILEE STREET, TURN RIGHT INTO QUEENS STREET, PROCEED TO JOHANNESBURG HOSPITAL TAXI RANK, DROP OFF AND LOAD.

RETURN ROUTE

FROM JOHANNEBSURG HOSPITAL TAXI RANK, LOAD, TURN LEFT INTO JUBILEE STREET, PROCEED AND TURN LEFT INTO RIDGE ROAD, TURN RIGHT INTO BOUNDARY ROAD, TURN RIGHT INTO WILLIES ROAD, TURN LEFT INTO CLAIM STREET, TURN RIGHT INTO PLEIN STREET, PROCEED INTO JOHANNESBURG PARK CENTRAL TAXI RANK, DROP OFF AND LOAD.

1) AOGPGP0110723 2) MA MZILA 7001265445081 5	3) 507 PARK AVE, 20 KOCK STR JOUBERTPARK, JOHANNESBURG, 2001 ALEXANDRA TAXI ASSOCIATION
4) not available New OL	5) 1 x 14 (Seating)
6)	Gazette Number: GPGWR294(NEW APPL) (30 Jun 2017)

7.1.) Proposed List of Routes

- 7.1.1.) Minibus taxi-type service
- 7.1.1.1. JOHANNESBURG JACK MINCER TAXI RANK (Origin), QUEENS (Parktown Estate) (Destination) -GPCOJATA0341(1001YI135KIH00058476)FROM JOHANNESBURG PARK CENTRAL / JACK MINCER TAXI RANK, LOAD, TURN RIGHT INTO TWIST STREET, TURN LEFT INTO CLARENDON PLACE, TURN LEFT INTO BOUNDARY ROAD, TURN LEFT INTO RIDGE ROAD, TURN RIGHT INTO YORK STREET, PROCEED INTO JUBILEE STREET, TURN RIGHT INTO QUEENS STREET, PROCEED TO JOHANNESBURG HOSPITAL TAXI RANK, DROP OFF AND LOAD.

RETURN ROUTE FROM JOHANNEBSURG HOSPITAL TAXI RANK, LOAD, TURN LEFT INTO JUBILEE STREET, PROCEED AND TURN LEFT INTO RIDGE ROAD, TURN RIGHT INTO BOUNDARY ROAD, TURN RIGHT INTO WILLIES ROAD, TURN LEFT INTO CLAIM STREET, TURN RIGHT INTO PLEIN STREET, PROCEED INTO JOHANNESBURG PARK CENTRAL TAXI RANK, DROP OFF AND LOAD.

7.1.1.2. ALEXANDRA MAIN TAXI RANK @ 15TH AVENUE (Origin), JOHANNESBURG PARK CENTRAL TAXI RANK/JACK MINCER (Destination) - GPCOJATA0326(1001KI1001KS00051476)FROM ALEXANDRA MAIN TAXI RANK @ 15TH AVENUE, RIGHT INTO ROOSEVELDT, RIGHT INTO WATT STREET INTO PAN AFRICA TAXI RANK, LEFT INTO 3RD STREET, RIGHT INTO WATT STREET, LEFT INTO MAIN PRETORIA ROAD PROCEED INTO LOUIS BOTHA AVENUE VIA BALFOUR SHOPPING CENTRE VIA ORANGE GROVE VIA YEOVILLE PROCEED TO CLAREDON PLACE PROCEED TO KLEIN STREET, LEFT INTO BREE STREET, LEFT INTO TWIST STREET INTO JACK MINCER/PARK CENTRAL TAXI RANK.

RETURN JOURNEY: TURN LEFT INTO TWIST INTO CLAREDON PLACE THEN USE THE SAME ROUTE AS ABOVE.

ALTERNATIVE RETURN JOURNEY:

FROM JACK MINCER, LEFT INTO TWIST, TURN RIGHT INTO CLAREDON PLACE, PROCEED TO LOUIS BOTHA, TURN LEFT INTO HOUGHTON DRIVE, PROCEED TO JOE SLOVO DRIVE, RIGHT INTO N1 SOUTH INTO N1 NORTH, OFF-RAMP INTO GREYSTON DRIVE, TURN RIGHT INTO GREYSTON DRIVE, PROCEED TO RAUTENBACH STREET, LEFT INTO FOX STREET, RIGHT INTO THORA CRESENT, LEFT MAIN PRETORIA ROAD, RIGHT INTO 4TH STREET IN MALBORO, RIGHT INTO 1ST AVENUE, LEFT INTO VASCO DA GAMA, RIGHT INTO 16TH AVENUE, RIGHT INTO SELBOURNE STREET INTO 15 TH AVENUE MAIN TAXI RANK.

7.1.1.3. ALEXANDRA MAIN TAXI RANK @ 15TH AVENUE (Origin), NATALSPRUIT HOSPITAL TAXI RANK IN KATLEHONG (Destination) - GPCOJATA0323(1001KI1001L510051478)FROM ALEXANDRA MAIN TAXI RANK @ 15TH AVENUE, TURN RIGHT INTO ROOSEVELT, TURN RIGHT INTO WATT STREET, TURN LEFT INTO 2ND STREET, TURN INTO PAN AFRICA TAXI RANK, TURN LEFT INTO LONDON ROAD, TURN RIGHT INTO CANNING ROAD, INTO MAIN ROAD THEN PROCEED TO WORDSWORTH ROAD, TURN LEFT INTO MODDERFONTEIN ROAD, LEFT INTO N3, LEFT INTO R103, INTO REEF ROAD, INTO MASAKHANE STREET, INTO KGOTSO STREET, RIGHT INTO NATALSPRUIT TAXI RANK IN KATLEHONG.

RETURN JOURNEY: FROM KATLEHONG WITH THE SAME ROUTE UP TO PAN AFRICA TAXI RANK, LEFT INTO SECOND STREET, RIGHT INTO SELBOURNE STREET, LEFT INTO 12TH AVENUE, RIGHT INTO SELBOURNE NORTH, RIGHT INTO 15TH AVENUE, LEFT INTO SELBOURNE, RIGHT INTO 18TH AVENUE, LEFT INTO ROOSEVELDT VIA FAR EASTBANK, RIGHT INTO FAR EASTBANK DRIVE, LEFT INTO AFRICA STREET, INTO SOUTH AFIRICA CRESCENT INTO TSUTSUMANI VILLAGE AND RETURN TO 15TH AVENUE TAXI RANK.

- 7.1.1.4. ALEXANDRA MAIN TAXI RANK @ 15TH AVENUE (Origin), ALEXANDRA LOCAL OPERATIONS (Destination) -GPCOJATA0327(1001KI1001L900051483)FROM ALEXANDRA MAIN TAXI RANK AT 15TH AVENUE ALEXANDRA VIA THE FOLLOWING ROUTES TO PAN AFRICA: SELBOURNE STREET, INTO JOE NHLANHLA STREET, VASCO DA GAM, MALBORO, ROOSEVELT, EASTBANK, TSUTSUMANI VILLAGE AND LONDON ROAD, AND BACK INTO THE RANK AT 15TH AVENUE RANK, IN REVERSE.
- 7.1.1.5. JOHANNESBURG PARK CENTRAL TAXI RANK/JACK MINCER (Origin), LIMBRO PARK BUSINESS CENTRE TEMPORARY ALLOCATED TAXI RANK (Destination) - GPCOJATA0313(1001KS1001KW00051462)FROM JOHANNESBURG PARK CENTRAL TAXI RANK, TURN RIGHT INTO TWIST, CLAREDON PLACE, LOUIS BOTHA AVENUE, RIGHT INTO DUNNATOR, HATHORN, LEFT VILJOEN, JOSEPH AVENUE, ATHOL, JOHANESSBURG ROAD. LEFT INTO 2ND STREET, CORLET DRIVE, VAN DER LINDE, CANNING ROAD, MAIN ROAD, SHAKESPEARE ROAD, RIGHT VICTORIA ROAD, LEFT INTO SHERDIDAN ROAD, RIGHT INTO LONDON ROAD, LEFT INTO 1ST ROAD, LEFT INTO 2ND AVENUE, RIGHT INTO 3RD ROAD, LEFT INTO MALBORO ROAD, RIGHT INTO LIMBRO PARK BUSINESS CENTRE TEMPORARY ALLOCATED TAXI RANK AND RETURN WITH THE SAME ROUTE IN REVERSE.
- 7.1.1.6. JOHANNESBURG PARK CENTRAL TAXI RANK/JACK MINCER (Origin), NORWOOD BUS AND TAXI TERMINAL AT ATHOL AND HAMLIN STREET (Destination) - GPCOJATA0321(1001KS1001L300051464)FROM JOHANNESBURG PARK CENTRAL TAXI RANK/ JACK MINCER TAXI RANK, LEFT INTO TWIST STREET, INTO CLAREDON PLACE, LOUIS BOTHA, TURN LEFT INTO OSBORN DRIVE, TURN RIGHT INTO GRANT AVENUE, PROCEED INTO 6TH AVENUE, TURN RIGHT INTO NORWOOD SHOPPING CENTRE, BACK INTO 6TH AVENUE, TURN RIGHT INTO HAMLIN EXTENSION, TURN INTO BUS AND TAXI TERMINAL AT ATHOL ROAD, BACK INTO HAMLIN STREET, TURN RIGHT INTO SCOTTS STREET (OFF-LOAD & PICK UP PASSENGERS), BACK INTO HAMLIN STREET, INTO BUS & TAXI TERMINAL AND RETURN VIA THE SAME ROUTE IN REVERSE.
- 7.1.1.7. ALEXANDRA MAIN TAXI RANK @ 15TH AVENUE (Origin), JOHANNESBURG TEMPORARY ALLOCATED TAXI RANK @ CNR ALBERT & DELVERS STREET (Destination) - GPCOJATA0324(1001KI1001L600051484)FROM ALEXANDRA MAIN TAXI RANK AT 15TH AVENUE, RIGHT INTO ROOSEVELDT STREET, RIGHT INTO WATT STREET INTO PAN AFRICA TAXI RANK, LEFT INTO 3RD STREET, RIGHT INTO WATT STREET, LEFT INTO MAIN PRETORIA ROAD, PROCEED TO LOUIS BOTHA AVENUE, PROCEED TO CLARENDON PLACE, PROCEED TO KLEIN STREET, PROCEED INTO VON WILLIEGH STREET, LEFT INTO JOHANNESBURG TEMPOARY ALLOCATED TAXI RANK @ CORNER OF ALBERT AND DELVERS STREET).

RETURN JOURNEY, WITH THE SAME ROUTE UP TO PAN AFRICA TAXI RANK, LEFT INTO 2ND STREET, PROCEED TO SELBOURNE STREET, LEFT INTO 12TH AVENUE, RIGHT INTO SELBOURNE NORTH, RIGHT INTO 15TH AVENUE, LEFT INTO SELBOURNE, RIGHT INTO 18TH AVENUE, LEFT INTO ROOSEVELDT VIA EASTBANK, FAR EASTBANK, RIGHT INTO FAR EASTBANK DRIVE, LEFT INTO SOUTH AFRICA CRESCENT IN TSUTSUMANI VILLAGE, BACK USING SAME ROUTE TO 15TH AVENUE TAXI RANK.

7.1.1.8. ALEXANDRA MAIN TAXI RANK @ 15TH AVENUE (Origin), DOORNFONEIN BUS AND TAXI TERMINALS (RANK) (Destination) - GPCOJATA0314(1001KI1001KX00051488)FROM ALEXANDRA MAIN TAXI RANK AT 15TH AVENUE, TURN RIGHT INTO ROOSEVELDT, RIGHT INTO WATT STREET, PROCEED TO PAN AFRICA TAXI RANK TURN LEFT INTO 3RD STREET, TURN RIGHT INTO WATT STREET, TURN LEFT INTO MAIN PRETORIA ROAD PROCEED INTO LOUIS BOTHA AVENUE, TURN LEFT INTO JOE SLOVO DRIVE, LEFT INTO ST ANDREWS STREET, TURN RIGHT INTO BUS AND TAXI TERMINALS IN DOORFONTEIN.

RETURN JOURNEY: TURN RIGHT INTO CHARLES STREET, BACK INTO JOE SLOVO, RETURN JOUNEY AS DESCRIBED ABOVE IN REVERSE.

 AOGPGP0110814 2) SC SITHOLE 6606125715084 6 4) not available New OL 	 3) 18 SANDERS ROAD, MEADOWLANDS, SOWETO, 1852 ALEXANDRA TAXI ASSOCIATION 5) 1 x 14 (Seating) 		
6)	Gazette Number: GPGWR294(NEW APPL) (30 Jun 2017)		

7.1.) Proposed List of Routes

7.1.1.) Minibus taxi-type service

7.1.1.1. JOHANNESBURG PARK CENTRAL TAXI RANK/JACK MINCER (Origin), FOURWAYS SHOPPING CENTRE MAIN TAXI RANK (Destination) - GPCOJATA0338(1001KS1001LE00051466)FROM JOHANNESBURG PARK CENTRAL TAXI RANK/ JACK MINCER, TURN LEFT INTO TWIST STREET, TURN RIGHT INTO CLAREDON PLACE, PROCEED TO LOUIS BOTHA AVENUE, TURN LEFT INTO HOUGHTON DRIVE, PROCEED TO JOE SLOVO DRIVE, INTO N1 NORTH, PROCEED TO BEN SCHOEMAN INTO ROODEPOORT HIGHWAY, TURN LEFT R511 WILLIAM NICOL DRIVE, TURN SLOWNS SHOPPING CENTER, BACK INTO WILLIAM NICOL, LEFT INTO KING FISCHER STREET, INTO DOUGLASDALE SHOPPING CENTRE, BACK INTO WILLIAM NICOL, TURN RIGHT INTO MONTE CASINO BULARVARD, INTO TAXI RANK AT MONTE CASINO (OFF-LOADING & PICK UP PASSENGERS), TURN LEFT INTO WITTENKOPEN ROAD, RIGHT INTO PINELOPE STREET, INTO FOURWAYS CROSSING SHOPPING CENTRE, LEFT INTO WILLIAM NICOL, INTO GRAIGAVON STREET, INTO FOURWAY SHOPPING CENTRE (OFF-LOADING PASSENGERS), PROCEED TO ROOS STREET, TURN RIGHT INTO URANIUM STREET, RIGHT INTO LONEHILL BULAVARD INTO LONHILLE SHOPPING CENTRE, INTO TAXI LOADING BAY,

RETURN JOURNEY:

TURN RIGHT INTO LONEHILLE BOULEVARD, TURN LEFT INTO MAIN ROAD LEFT INTO ZINNIA ROAD INTO CASTLE KAYALAMI. BACK INTO MAIN ROAD. TURN RIGHT INTO WITKOPPEN ROAD, RIGHT INTO WILLIAM NICOL, AND LEFT INTO GRAIGAVON INTO FOURWAYS TAXI RANK. BACK TO JOHANNESBURG USING THE SAME ROUTE.

7.1.1.2. JOHANNESBURG PARK CENTRAL TAXI RANK/JACK MINCER (Origin), BRYANSTON TEMPORARY ALLOCATED TAXI RANK (Destination) - GPCOJATA0317(1001KS1001L000051461)FROM JOHANNESBURG PARK CENTRAL TAXI RANK, TURN LEFT INTO TWIST STREET, INTO EMPIRE ROAD, RIGHT INTO JAN SMUTS AVENUE, RIGHT INTO WILLIAM NICOL HIGHWAY, INTO BRYANSTON SHOPPING CENTRE TEMPORARY ALLOCATED TAXI RANK AT CORNER HOBART ROAD AND WILLIAM NICOL HIGHWAY.

RETURN: INTO WILLIAM NICOL, VIA SILOWNS BACK INT WILLIAM NICOL, INTO JAN SMUTS, LEFT INTO EMPIRE, RIGHT INTO CLAIM STREET, AND RIGHT INTO PLEIN STREET INTO PARK CENTRAL.

7.1.1.3. JOHANNESBURG PARK CENTRAL TAXI RANK/JACK MINCER (Origin), SANDTON MAIN TAXI RANK @ 5TH STREET (Destination) - GPCOJATA0328(1001KS1001KU00051467)FROM JOHANNESBURG PARK CENTRAL TAXI RANK/ JACK MINCER, TURN LEFT INTO TWIST, TURN RIGHT INTO CLARENDEN PLACE, PROCEED TO LOUIS BOTHA AVENUE, LEFT INTO HOUGHTON DRIVE INTO JOE SLOVO DRIVE, TURN RIGHT INTO NEWTON ROAD, TURN LEFT WEST STREET, PROCEED STRAIGHT INTO CENTRAL STREET. TURN RIGHT INTO PRETORIA

STREET VIA OAKLANDS, LEFT INTO KRUGER STREET, TURN LEFT INTO ATHOL OAKLANDS ROADS VIA BERNAM, TURN LEFT INTO CENTRAL AVENUE, TURN RIGHT INTO RIVONIA ROAD. LEFT INTO SANDTON TAXI RANK, BACK INTO RIVONIA ROAD, TURN LEFT INTO GRAYSTON DRIVE, TURN RIGHT INTO 11TH STREET IN BENMORE. VIA PARKMORE BUS AND TAXI TERMINAL , PROCEED TO PARKMORE GARDERNS, TURN RIGHT INTO OLYMPIA AVENUE, PROCEED INTO COLERAINE DRIVE TURN LEFT INTO BALLYCLARE DRIVE, RIGHT INTO RIVER CLUB SHOPPING CETRE, LFET INTO COLERAINE DRIVE, TURN LEFT INTO SUMMIT DRIVE INTO RIVERSIDE SHOPING CENTRE, BACK INTO BRYNSTON DRIVE, BACK INTO SUMMIT DRIVE VIA MORNING SHOPPING CENTRE, PROCEED TO MORNING SIDE MANOR, BACK INTO RIVONIA ROAD, RIGHT INTO RIVONIA BOULERVARD, LEFT INTO 12TH STREET, PETER VALE BACK INTO RIVONIA ROAD, LEFT INTO WITKOPEN, R564, LEFT INTO CAMBRIDGE BUSINESS PARK, INTO CAMBRIDGE ROAD INTO PETER VALE, TURN RIGHT INTO PAULSHOF PROCEED TO UMHLANGA AVENUE, LEFT INTO WITKOPEN ROAD(R564), LEFT INTO RIVONIA ROAD, PROCEED TO LEEUKOP GOLF COURSE.RETURN TO LEEUKOP ROAD INTO THE SHOPPING CENTER, INTO RIVONIA ROAD.LEFT INTO WITKOPEN, LEFT INTO NANYUKI ROAD INT SUNNINGHILL BUSINNES PARK, BACK INTO NANYUKI ROAD INTO BOLLING AVENUE, INTO GALOR MANOR, RIGHT INTO GALOR MANOR SHOPPING CENTER, BACK INTO BOLLING ROAD, STRAIGHT INTO KRAMER VILLE CBD AREA, PROCEED TO CATHRINE STREET, INTO 5TH STREET TAXI RANK IN SANDTON.

7.1.1.4. RANDBURG MALL TAXI RANK @ JAN SMUTS & HENDRICK VERWOERD DRIVE (Origin), JOHANNESBURG PARK CENTRAL TAXI RANK/JACK MINCER (Destination) - GPCOJATA0340(1001L81001KS00051471)FROM RANDBURG MALL TAXI RANK AT JAN SMUTS AND HENDRICK VERWOERD AVENUES, TURN RIGHT INTO JAN SMUTS AVENUE, LEFT INTO WELLS AVENUE, PROCEED INTO MAIN AVENUE, RIGHT INTO 4TH AVENUE, PROCEED INTO 7TH AVENUE, LEFT INTO NEW TOWN AVENUE, VIA KILLARNEY, RIGHT INTO JOE SLOVO DRIVE, PROCEED INTO HOUGHTON DRIVE, RIGHT INTO LOUIS BOTHA AVENUE, TURN LEFT INTO CLAIM STREET, TURN RIGHT INTO PLEIN STREET INTO JACK MINCER/PARK CENTRAL TAXI RANK.

RETURN JOURNEY: LEFT INTO TWIST STREET, RIGHT INTO CLAREDON PLACE, THEN FOLLOW THE ROUTE AS ABOVE.

7.1.1.5. ALEXANDRA MAIN TAXI RANK @ 15TH AVENUE (Origin), RANDBURG MAIN TAXI RANK @ HOMESTEAD AND HENDRICK VERWOERD DRIVE (Destination) - GPCOJATA0330(1001KI1001LA00051474)FROM 15TH AVENUE TAXI RANK, TURN RIGHT INTO ROOSEVELT, TURN RIGHT WATT STREET, INTO PAN AFRICA TAXI RANK, LEFT INTO 3RD STREET, RIGHT INTO WATT, LEFT INTO MAIN PRETORIA ROAD, TURN RIGHT ARKWRIGHT ROAD, PROCEED INTO KATHRINE STREET, PROCEED TO GRAYSTON DRIVE, TURN RIGHT INTO SANDTON DRIVE, TURN RIGHT INTO WILLIAM NICO, TURN LEFT REPUBLIC ROAD, TURN RIGHT JAN SMUTS AVENUE, LEFT INTO RANDBURG MALL TAXI RANK(OFF-LOAD & PICK- UP), LEFT INTO JAN SMUTS AVENUE, RIGHT INTO HENDRICK VERWOERD DRIVE, LEFT INTO HOMESTEAD TAXI RANK

RETURN: TURN LEFT INTO HENDRIK VERWORED DRIVE, RIGHT INTO PETER PLACE, LEFT INTO THE SHOPPING CENTER, RETURN TO HENDRIK VERWOERD DRIVE, LEFT INTO JAN SMUTS, RIGHT INTO RANBURG MALL TAXI RANK, PICK-UP, TRAVEL BACK WITH THE SAME ROUTE AS ABOVE.

7.1.1.6. ALEXANDRA MAIN TAXI RANK @ 15TH AVENUE (Origin), SANDTON MAIN TAXI RANK @ 5TH STREET (Destination) - GPCOJATA0331(1001KI1001KU00051436)FROM ALEXANDRA MAIN TAXI RANK @ 15TH AVENUE, TURN RIGHT INTO ROOSEVELDT, RIGHT INTO WATT STREET, INTO PAN AFRICA TAXI RANK, LEFT INTO 3RD STREET, TURN RIGHT INTO WATT STREET, LEFT INTO MAIN PRETORIA ROAD, TURN RIGHT ARKWRITE ROAD, PROCEED TO GRAYSTON DRIVE, TURN LEFT INTO KATHERINE STREET, TURN RIGHT INTO 5TH STREET TAXI RANK, LEFT INTO RIVONIA ROAD, TURN LEFT INTO WEST STREET, LEFT INTO GRAYSTON DRIVE, TURN RIGHT INTO 11TH AVENUE IN BENMORE, PROCEED INTO PARKMORE BUS TAXI TERMINALS, PROCEED TO PARKMORE GARDEN, TURN RIGHT INTO OLYMPIA AVENUE, PROCEED INTO CALORAIN DRIVE, TURN LEFT INTO BALLYCLARE DRIVE, RIGHT INTO RIVER CLUB SHOPPING CEBTRE, BACK INTO COLORANE DRIVE, LEFT INTO SUMMIT DRIVE, INTO BRYANSTON, TURN RIGHT INTO RIVERSIDE SHOPPING CENTRE, BACK INTO BRYNSTON DRIVE, INTO BRYNSTON SHOPPING CENTRE, BACK INTO BRYSTON DRIVE, INTO SUMMIT DIVE. INTO MORNING SIDE SHOPPING CENTRE, LEFT INTO RIVONIA ROAD VI AMORNING SIDE MANOR, INO RIVONIA BOULEVARD, BACK TO RIVONIA ROAD, LEFT INTO 12TH AVENUE, INTO PETERVALE SHOPPING CETRE, BACK INTO RIVONIA ROAD, LEFT INTO WITKOPEN ROAD, TURN RIGHT INTO PAULSHOF, BACK INTO WITKOPEN ROAD, TURN LEFT IN WILLIAM NICOL INOT MONTECASINO BOULEVARD, BACK IN WILLIAM NICOL DRIVE, VIA SLOWNS SHOPPING CENTER, BACK INTO WILLIAM NICOL, LEFT INTO KING FISHER STREET, PROCEED INTO DOUGLAS SHOPPING CENTRE, BACK INTO WILLIAM NICOL, LEFT INTO FOURWAY SHOPPING CENTRE, BACK INTO WILLIAM NICOL VIA FOURWAYS GARDEN VIA LONEHILL SHOPPING CENTRE. BACK INTO MAIN ROAD. LEFT INTO WITKOPEN, LEFT INTO SUNNINGHILL BUSINESS PARK, TURN BACK WITH NANYUKA STREET INTO BOWLING STREET INTO GALOR MANOR, INTO GALOR MANOR SHOPPING CENTRE, LEFT INTO KELVIN DRIVE, INTO WOODMEAD SHOPPING CENTRE, LEFT INTO MAIN PRETORIA ROAD, INTO GIBSON DRIVE, INTO BARKLEY SHOPPING CENTRE, INTO KELVIN SHOPPING CENTRE, BACK INTO MAIN PRETORIA, INTO WOODLANDS DRIVE, LEFT INTO BOWLING STREET, INTO KRAMERVILLE CBD AREA, INTO CATHRINE STREET, **RIGHT INTO 5TH STREET TAXI RANK**

RETURN WITH THE SAME ROUTE AS ABOVE IN REVERSE

- 7.1.1.7. JOHANNESBURG PARK CENTRAL TAXI RANK/JACK MINCER (Origin), RANDBURG MAIN TAXI RANK @ HOMESTEAD ROAD (Destination) - GPCOJATA0325(1001KS1001L700051457)FROM JOHANNESBURG PARK CENTRAL TAXI RANK, LEFT INTO TWIST STREET PROCEED INTO EMPIRE ROAD, RIGHT INTO JAN SMUTS AVENUE, LEFT INTO RANDBURG TAXI RANK (OFF-LOAD), BACK INTO JAN SMUTS, RIGHT INTO HENDRICK VERWOERD DRIVE, LEFT INTO HOMESTEAD TAXI RANK (OFF-LOAD), BACK INTO HENDRICK VERWOERD INTO MAIN ROAD, TURN LEFT INTO WILLIAM NICOL, INTO SLOWNS SHOPPING CENTRE, BACK INTO WILLIAM NICOL, RIGHT INTO PETER PLACE, INTO HOMESTEAD TAXI RANK. RETURN WITH THE SAME ROUTE AS ABOVE
- 7.1.1.8. JOHANNESBURG PARK CENTRAL TAXI RANK/JACK MINCER (Origin), SANDTON MAIN TAXI RANK @ 5TH STREET (Destination) - GPCOJATA0329(1001KS1001KU00051458)FROM JOHANNESBURG PARK CENTRAL TAXI RANK, LEFT INTO TWIST STREET, RIGHT CLARENDON PLACE, PROCEED TO LOUIS BOTHA, LEFT HOUGHTON DRIVE, PROCEED TO JOE SLOVO DRIVE TURN INTO RIGHT 2ND STREET, LEFT INTO WEST STREET, PROCEED INTO CENTRAL STREET, RIGHT INTO KRUGER STREET, LEFT INTO ATHOL OAKLANDS, VIA BERNAM, LEFT INTO CORLETT DRIVE, RIGHT INTO RUDD, VIA ILLOVO, INTO RIVONIA ROAD, LEFT INTO WITKOPPEN, INTO CAMBRIDGE ROAD IN PETERVALE. BACK TO SANDTON MAIN TAXI RANK AT 5TH STREET AND BACK IN THE SAME ROUTE IN REVERSE.
- 7.1.1.9. JOHANNESBURG PARK CENTRAL TAXI RANK/JACK MINCER (Origin), WATERFRONT/AVENTURA GOLF MAIN TAXI RANK (Destination) - GPCOJATA0318(1001KS1001L100051460)FROM JOHANNESBURG PARK CENTRAL TAXI RANK, LEFT INTO TWIST, PROCEED TO CLAREDON PLACE, PROCEED TO EMPIRE ROAD, RIGHT INTO JAN SMUTS, LEFT INTO REPUBLIC ROAD, LEFT INTO WATER FRONT SHOPPING CENTRE (AVENTURA GOLF MAIN TAXI RANK).

RETURN: THE SAME ROUTE IN REVERSE UP TO EMPIRE ROAD, RIGHT INTO CLAREDON PLACE, RIGHT INTO CLAIM STREET, RIGHT INTO PLEIN STREETINTO JACK MINCER TAXI RANK

1) AOGPGP0110814 2) SC SITHOLE 6606125715084 7	3) 18 SANDERS ROAD, MEADOWLANDS, SOWETO, 1852 ALEXANDRA TAXI ASSOCIATION
4) not available New OL6)	5) 1 x 11 (Seating) Gazette Number: GPGWR294(NEW APPL) (30 Jun 2017)

7.1.) Proposed List of Routes

7.1.1.) Minibus taxi-type service

- 7.1.1.1. JOHANNESBURG PARK CENTRAL TAXI RANK/JACK MINCER (Origin), RANDBURG MAIN TAXI RANK @ HOMESTEAD ROAD (Destination) - GPCOJATA0325(1001KS1001L700051457)FROM JOHANNESBURG PARK CENTRAL TAXI RANK, LEFT INTO TWIST STREET PROCEED INTO EMPIRE ROAD, RIGHT INTO JAN SMUTS AVENUE, LEFT INTO RANDBURG TAXI RANK (OFF-LOAD), BACK INTO JAN SMUTS, RIGHT INTO HENDRICK VERWOERD DRIVE, LEFT INTO HOMESTEAD TAXI RANK (OFF-LOAD), BACK INTO HENDRICK VERWOERD INTO MAIN ROAD, TURN LEFT INTO WILLIAM NICOL, INTO SLOWNS SHOPPING CENTRE, BACK INTO WILLIAM NICOL, RIGHT INTO PETER PLACE, INTO HOMESTEAD TAXI RANK. RETURN WITH THE SAME ROUTE AS ABOVE
- 7.1.1.2. JOHANNESBURG PARK CENTRAL TAXI RANK/JACK MINCER (Origin), WATERFRONT/AVENTURA GOLF MAIN TAXI RANK (Destination) - GPCOJATA0318(1001KS1001L100051460)FROM JOHANNESBURG PARK CENTRAL TAXI RANK, LEFT INTO TWIST, PROCEED TO CLAREDON PLACE, PROCEED TO EMPIRE ROAD, RIGHT INTO JAN SMUTS, LEFT INTO REPUBLIC ROAD, LEFT INTO WATER FRONT SHOPPING CENTRE (AVENTURA GOLF MAIN TAXI RANK).

RETURN: THE SAME ROUTE IN REVERSE UP TO EMPIRE ROAD, RIGHT INTO CLAREDON PLACE, RIGHT INTO CLAIM STREET, RIGHT INTO PLEIN STREETINTO JACK MINCER TAXI RANK

7.1.1.3. JOHANNESBURG PARK CENTRAL TAXI RANK/JACK MINCER (Origin), SANDTON MAIN TAXI RANK @ 5TH STREET (Destination) - GPCOJATA0329(1001KS1001KU00051458)FROM JOHANNESBURG PARK CENTRAL TAXI RANK, LEFT INTO TWIST STREET, RIGHT CLARENDON PLACE, PROCEED TO LOUIS BOTHA, LEFT HOUGHTON

DRIVE, PROCEED TO JOE SLOVO DRIVE TURN INTO RIGHT 2ND STREET, LEFT INTO WEST STREET, PROCEED INTO CENTRAL STREET, RIGHT INTO KRUGER STREET, LEFT INTO ATHOL OAKLANDS, VIA BERNAM, LEFT INTO CORLETT DRIVE, RIGHT INTO RUDD, VIA ILLOVO, INTO RIVONIA ROAD, LEFT INTO WITKOPPEN, INTO CAMBRIDGE ROAD IN PETERVALE. BACK TO SANDTON MAIN TAXI RANK AT 5TH STREET AND BACK IN THE SAME ROUTE IN REVERSE.

7.1.1.4. ALEXANDRA MAIN TAXI RANK @ 15TH AVENUE (Origin), SANDTON MAIN TAXI RANK @ 5TH STREET (Destination) - GPCOJATA0331(1001KI1001KU00051436)FROM ALEXANDRA MAIN TAXI RANK @ 15TH AVENUE, TURN RIGHT INTO ROOSEVELDT, RIGHT INTO WATT STREET, INTO PAN AFRICA TAXI RANK, LEFT INTO 3RD STREET, TURN RIGHT INTO WATT STREET, LEFT INTO MAIN PRETORIA ROAD, TURN RIGHT ARKWRITE ROAD, PROCEED TO GRAYSTON DRIVE, TURN LEFT INTO KATHERINE STREET, TURN RIGHT INTO 5TH STREET TAXI RANK, LEFT INTO RIVONIA ROAD, TURN LEFT INTO WEST STREET, LEFT INTO GRAYSTON DRIVE, TURN RIGHT INTO 11TH AVENUE IN BENMORE, PROCEED INTO PARKMORE BUS TAXI TERMINALS, PROCEED TO PARKMORE GARDEN, TURN RIGHT INTO OLYMPIA AVENUE, PROCEED INTO CALORAIN DRIVE, TURN LEFT INTO BALLYCLARE DRIVE, RIGHT INTO RIVER CLUB SHOPPING CEBTRE, BACK INTO COLORANE DRIVE, LEFT INTO SUMMIT DRIVE, INTO BRYANSTON, TURN RIGHT INTO RIVERSIDE SHOPPING CENTRE, BACK INTO BRYNSTON DRIVE, INTO BRYNSTON SHOPPING CENTRE, BACK INTO BRYSTON DRIVE, INTO SUMMIT DIVE, INTO MORNING SIDE SHOPPING CENTRE, LEFT INTO RIVONIA ROAD VI AMORNING SIDE MANOR, INO RIVONIA BOULEVARD, BACK TO RIVONIA ROAD, LEFT INTO 12TH AVENUE, INTO PETERVALE SHOPPING CETRE, BACK INTO RIVONIA ROAD, LEFT INTO WITKOPEN ROAD, TURN RIGHT INTO PAULSHOF, BACK INTO WITKOPEN ROAD, TURN LEFT IN WILLIAM NICOL INOT MONTECASINO BOULEVARD, BACK IN WILLIAM NICOL DRIVE, VIA SLOWNS SHOPPING CENTER, BACK INTO WILLIAM NICOL, LEFT INTO KING FISHER STREET, PROCEED INTO DOUGLAS SHOPPING CENTRE, BACK INTO WILLIAM NICOL, LEFT INTO FOURWAY SHOPPING CENTRE, BACK INTO WILLIAM NICOL VIA FOURWAYS GARDEN VIA LONEHILL SHOPPING CENTRE, BACK INTO MAIN ROAD, LEFT INTO WITKOPEN, LEFT INTO SUNNINGHILL BUSINESS PARK, TURN BACK WITH NANYUKA STREET INTO BOWLING STREET INTO GALOR MANOR, INTO GALOR MANOR SHOPPING CENTRE, LEFT INTO KELVIN DRIVE, INTO WOODMEAD SHOPPING CENTRE, LEFT INTO MAIN PRETORIA ROAD, INTO GIBSON DRIVE, INTO BARKLEY SHOPPING CENTRE, INTO KELVIN SHOPPING CENTRE, BACK INTO MAIN PRETORIA, INTO WOODLANDS DRIVE, LEFT INTO BOWLING STREET, INTO KRAMERVILLE CBD AREA, INTO CATHRINE STREET, **RIGHT INTO 5TH STREET TAXI RANK**

RETURN WITH THE SAME ROUTE AS ABOVE IN REVERSE

7.1.1.5. RANDBURG MALL TAXI RANK @ JAN SMUTS & HENDRICK VERWOERD DRIVE (Origin), JOHANNESBURG PARK CENTRAL TAXI RANK/JACK MINCER (Destination) - GPCOJATA0340(1001L81001KS00051471)FROM RANDBURG MALL TAXI RANK AT JAN SMUTS AND HENDRICK VERWOERD AVENUES, TURN RIGHT INTO JAN SMUTS AVENUE, LEFT INTO WELLS AVENUE, PROCEED INTO MAIN AVENUE, RIGHT INTO 4TH AVENUE, PROCEED INTO 7TH AVENUE, LEFT INTO NEW TOWN AVENUE, VIA KILLARNEY, RIGHT INTO JOE SLOVO DRIVE, PROCEED INTO HOUGHTON DRIVE, RIGHT INTO LOUIS BOTHA AVENUE, TURN LEFT INTO CLAIM STREET, TURN RIGHT INTO PLEIN STREET INTO JACK MINCER/PARK CENTRAL TAXI RANK.

RETURN JOURNEY: LEFT INTO TWIST STREET, RIGHT INTO CLAREDON PLACE, THEN FOLLOW THE ROUTE AS ABOVE.

7.1.1.6. ALEXANDRA MAIN TAXI RANK @ 15TH AVENUE (Origin), RANDBURG MAIN TAXI RANK @ HOMESTEAD AND HENDRICK VERWOERD DRIVE (Destination) - GPCOJATA0330(1001KI1001LA00051474)FROM 15TH AVENUE TAXI RANK, TURN RIGHT INTO ROOSEVELT, TURN RIGHT WATT STREET, INTO PAN AFRICA TAXI RANK, LEFT INTO 3RD STREET, RIGHT INTO WATT, LEFT INTO MAIN PRETORIA ROAD, TURN RIGHT ARKWRIGHT ROAD, PROCEED INTO KATHRINE STREET, PROCEED TO GRAYSTON DRIVE, TURN RIGHT INTO SANDTON DRIVE, TURN RIGHT INTO WILLIAM NICO, TURN LEFT REPUBLIC ROAD, TURN RIGHT JAN SMUTS AVENUE, LEFT INTO RANDBURG MALL TAXI RANK(OFF-LOAD & PICK- UP), LEFT INTO JAN SMUTS AVENUE, RIGHT INTO HENDRICK VERWOERD DRIVE, LEFT INTO HOMESTEAD TAXI RANK

RETURN: TURN LEFT INTO HENDRIK VERWORED DRIVE, RIGHT INTO PETER PLACE, LEFT INTO THE SHOPPING CENTER, RETURN TO HENDRIK VERWOERD DRIVE, LEFT INTO JAN SMUTS, RIGHT INTO RANBURG MALL TAXI RANK, PICK-UP, TRAVEL BACK WITH THE SAME ROUTE AS ABOVE.

7.1.1.7. JOHANNESBURG PARK CENTRAL TAXI RANK/JACK MINCER (Origin), BRYANSTON TEMPORARY ALLOCATED TAXI RANK (Destination) - GPCOJATA0317(1001KS1001L000051461)FROM JOHANNESBURG PARK CENTRAL TAXI RANK, TURN LEFT INTO TWIST STREET, INTO EMPIRE ROAD, RIGHT INTO JAN SMUTS AVENUE, RIGHT INTO WILLIAM NICOL HIGHWAY, INTO BRYANSTON SHOPPING CENTRE TEMPORARY ALLOCATED TAXI RANK AT CORNER HOBART ROAD AND WILLIAM NICOL HIGHWAY.

RETURN: INTO WILLIAM NICOL, VIA SILOWNS BACK INT WILLIAM NICOL, INTO JAN SMUTS, LEFT INTO EMPIRE,

RIGHT INTO CLAIM STREET, AND RIGHT INTO PLEIN STREET INTO PARK CENTRAL.

7.1.1.8. JOHANNESBURG PARK CENTRAL TAXI RANK/JACK MINCER (Origin), FOURWAYS SHOPPING CENTRE MAIN TAXI RANK (Destination) - GPCOJATA0338(1001KS1001LE00051466)FROM JOHANNESBURG PARK CENTRAL TAXI RANK/ JACK MINCER, TURN LEFT INTO TWIST STREET, TURN RIGHT INTO CLAREDON PLACE, PROCEED TO LOUIS BOTHA AVENUE, TURN LEFT INTO HOUGHTON DRIVE, PROCEED TO JOE SLOVO DRIVE, INTO N1 NORTH, PROCEED TO BEN SCHOEMAN INTO ROODEPOORT HIGHWAY, TURN LEFT R511 WILLIAM NICOL DRIVE, TURN SLOWNS SHOPPING CENTER, BACK INTO WILLIAM NICOL, LEFT INTO KING FISCHER STREET, INTO DOUGLASDALE SHOPPING CENTRE, BACK INTO WILLIAM NICOL, TURN RIGHT INTO MONTE CASINO BULARVARD, INTO TAXI RANK AT MONTE CASINO (OFF-LOADING & PICK UP PASSENGERS), TURN LEFT INTO WITTENKOPEN ROAD, RIGHT INTO PINELOPE STREET, INTO FOURWAYS CROSSING SHOPPING CENTRE, LEFT INTO WILLIAM NICOL, INTO GRAIGAVON STREET, INTO FOURWAY SHOPPING CENTRE (OFF-LOADING PASSENGERS), PROCEED TO ROOS STREET, TURN RIGHT INTO URANIUM STREET, RIGHT INTO LONEHILL BULAVARD INTO LONHILLE SHOPPING CENTRE, INTO TAXI LOADING BAY,

RETURN JOURNEY:

TURN RIGHT INTO LONEHILLE BOULEVARD, TURN LEFT INTO MAIN ROAD LEFT INTO ZINNIA ROAD INTO CASTLE KAYALAMI. BACK INTO MAIN ROAD. TURN RIGHT INTO WITKOPPEN ROAD, RIGHT INTO WILLIAM NICOL, AND LEFT INTO GRAIGAVON INTO FOURWAYS TAXI RANK. BACK TO JOHANNESBURG USING THE SAME ROUTE.

7.1.1.9. JOHANNESBURG PARK CENTRAL TAXI RANK/JACK MINCER (Origin), SANDTON MAIN TAXI RANK @ 5TH STREET (Destination) - GPCOJATA0328(1001KS1001KU00051467)FROM JOHANNESBURG PARK CENTRAL TAXI RANK/ JACK MINCER, TURN LEFT INTO TWIST, TURN RIGHT INTO CLARENDEN PLACE, PROCEED TO LOUIS BOTHA AVENUE, LEFT INTO HOUGHTON DRIVE INTO JOE SLOVO DRIVE, TURN RIGHT INTO NEWTON ROAD, TURN LEFT WEST STREET, PROCEED STRAIGHT INTO CENTRAL STREET. TURN RIGHT INTO PRETORIA STREET VIA OAKLANDS, LEFT INTO KRUGER STREET, TURN LEFT INTO ATHOL OAKLANDS ROADS VIA BERNAM, TURN LEFT INTO CENTRAL AVENUE, TURN RIGHT INTO RIVONIA ROAD. LEFT INTO SANDTON TAXI RANK, BACK INTO RIVONIA ROAD, TURN LEFT INTO GRAYSTON DRIVE, TURN RIGHT INTO 11TH STREET IN BENMORE. VIA PARKMORE BUS AND TAXI TERMINAL, PROCEED TO PARKMORE GARDERNS, TURN RIGHT INTO OLYMPIA AVENUE, PROCEED INTO COLERAINE DRIVE TURN LEFT INTO BALLYCLARE DRIVE, RIGHT INTO RIVER CLUB SHOPPING CETRE, LFET INTO COLERAINE DRIVE, TURN LEFT INTO SUMMIT DRIVE INTO RIVERSIDE SHOPING CENTRE, BACK INTO BRYNSTON DRIVE, BACK INTO SUMMIT DRIVE VIA MORNING SHOPPING CENTRE, PROCEED TO MORNING SIDE MANOR, BACK INTO RIVONIA ROAD, RIGHT INTO RIVONIA BOULERVARD, LEFT INTO 12TH STREET, PETER VALE BACK INTO RIVONIA ROAD, LEFT INTO WITKOPEN, R564, LEFT INTO CAMBRIDGE BUSINESS PARK, INTO CAMBRIDGE ROAD INTO PETER VALE, TURN RIGHT INTO PAULSHOF PROCEED TO UMHLANGA AVENUE, LEFT INTO WITKOPEN ROAD(R564), LEFT INTO RIVONIA ROAD, PROCEED TO LEEUKOP GOLF COURSE.RETURN TO LEEUKOP ROAD INTO THE SHOPPING CENTER, INTO RIVONIA ROAD, LEFT INTO WITKOPEN, LEFT INTO NANYUKI ROAD INT SUNNINGHILL BUSINNES PARK, BACK INTO NANYUKI ROAD INTO BOLLING AVENUE, INTO GALOR MANOR, RIGHT INTO GALOR MANOR SHOPPING CENTER, BACK INTO BOLLING ROAD, STRAIGHT INTO KRAMER VILLE CBD AREA, PROCEED TO CATHRINE STREET, INTO 5TH STREET TAXI RANK IN SANDTON.

1) AOGPGP0110823 2) IS NGCONGO 6607025683083	3) NO3 TRICADE FLAT, BERIA, JOHANNESBURG, 2090	
3	ALEXANDRA TAXI ASSOCIATION	
 not available New OL 6) 	5) 1 x 13 (Seating) Gazette Number: GPGWR294(NEW APPL) (30 Jun 2017)	

7.1.) Proposed List of Routes

7.1.1.) Minibus taxi-type service

7.1.1.1. JOHANNESBURG PARK CENTRAL TAXI RANK/JACK MINCER (Origin), FOURWAYS SHOPPING CENTRE MAIN TAXI RANK (Destination) - GPCOJATA0338(1001KS1001LE00051466)FROM JOHANNESBURG PARK CENTRAL TAXI RANK/ JACK MINCER, TURN LEFT INTO TWIST STREET, TURN RIGHT INTO CLAREDON PLACE, PROCEED TO LOUIS BOTHA AVENUE, TURN LEFT INTO HOUGHTON DRIVE, PROCEED TO JOE SLOVO DRIVE, INTO N1 NORTH, PROCEED TO BEN SCHOEMAN INTO ROODEPOORT HIGHWAY, TURN LEFT R511 WILLIAM NICOL DRIVE, TURN SLOWNS SHOPPING CENTER, BACK INTO WILLIAM NICOL, LEFT INTO KING FISCHER STREET, INTO DOUGLASDALE SHOPPING CENTRE, BACK INTO WILLIAM NICOL, TURN RIGHT INTO MONTE CASINO BULARVARD, INTO TAXI RANK AT MONTE CASINO (OFF-LOADING & PICK UP PASSENGERS), TURN LEFT INTO WITTENKOPEN ROAD, RIGHT INTO PINELOPE STREET, INTO FOURWAYS CROSSING SHOPPING CENTRE, LEFT INTO WILLIAM NICOL, INTO GRAIGAVON STREET, INTO FOURWAY SHOPPING CENTRE (OFF-LOADING PASSENGERS), PROCEED TO ROOS STREET, TURN RIGHT INTO URANIUM STREET, RIGHT INTO LONEHILL BULAVARD INTO LONHILLE SHOPPING CENTRE, INTO TAXI LOADING BAY,

RETURN JOURNEY:

TURN RIGHT INTO LONEHILLE BOULEVARD, TURN LEFT INTO MAIN ROAD LEFT INTO ZINNIA ROAD INTO CASTLE KAYALAMI. BACK INTO MAIN ROAD. TURN RIGHT INTO WITKOPPEN ROAD, RIGHT INTO WILLIAM NICOL, AND LEFT INTO GRAIGAVON INTO FOURWAYS TAXI RANK. BACK TO JOHANNESBURG USING THE SAME ROUTE.

7.1.1.2. RANDBURG MALL TAXI RANK @ JAN SMUTS & HENDRICK VERWOERD DRIVE (Origin), JOHANNESBURG PARK CENTRAL TAXI RANK/JACK MINCER (Destination) - GPCOJATA0340(1001L81001KS00051471)FROM RANDBURG MALL TAXI RANK AT JAN SMUTS AND HENDRICK VERWOERD AVENUES, TURN RIGHT INTO JAN SMUTS AVENUE, LEFT INTO WELLS AVENUE, PROCEED INTO MAIN AVENUE, RIGHT INTO 4TH AVENUE, PROCEED INTO 7TH AVENUE, LEFT INTO NEW TOWN AVENUE, VIA KILLARNEY, RIGHT INTO JOE SLOVO DRIVE, PROCEED INTO HOUGHTON DRIVE, RIGHT INTO LOUIS BOTHA AVENUE, TURN LEFT INTO CLAIM STREET, TURN RIGHT INTO PLEIN STREET INTO JACK MINCER/PARK CENTRAL TAXI RANK.

RETURN JOURNEY: LEFT INTO TWIST STREET, RIGHT INTO CLAREDON PLACE, THEN FOLLOW THE ROUTE AS ABOVE.

- 7.1.1.3. JOHANNESBURG PARK CENTRAL TAXI RANK/JACK MINCER (Origin), SANDTON MAIN TAXI RANK @ 5TH STREET (Destination) - GPCOJATA0328(1001KS1001KU00051467)FROM JOHANNESBURG PARK CENTRAL TAXI RANK/ JACK MINCER, TURN LEFT INTO TWIST, TURN RIGHT INTO CLARENDEN PLACE, PROCEED TO LOUIS BOTHA AVENUE, LEFT INTO HOUGHTON DRIVE INTO JOE SLOVO DRIVE, TURN RIGHT INTO NEWTON ROAD, TURN LEFT WEST STREET, PROCEED STRAIGHT INTO CENTRAL STREET. TURN RIGHT INTO PRETORIA STREET VIA OAKLANDS, LEFT INTO KRUGER STREET, TURN LEFT INTO ATHOL OAKLANDS ROADS VIA BERNAM, TURN LEFT INTO CENTRAL AVENUE, TURN RIGHT INTO RIVONIA ROAD. LEFT INTO SANDTON TAXI RANK. BACK INTO RIVONIA ROAD, TURN LEFT INTO GRAYSTON DRIVE, TURN RIGHT INTO 11TH STREET IN BENMORE. VIA PARKMORE BUS AND TAXI TERMINAL, PROCEED TO PARKMORE GARDERNS, TURN RIGHT INTO OLYMPIA AVENUE, PROCEED INTO COLERAINE DRIVE TURN LEFT INTO BALLYCLARE DRIVE, RIGHT INTO RIVER CLUB SHOPPING CETRE, LFET INTO COLERAINE DRIVE, TURN LEFT INTO SUMMIT DRIVE INTO RIVERSIDE SHOPING CENTRE, BACK INTO BRYNSTON DRIVE, BACK INTO SUMMIT DRIVE VIA MORNING SHOPPING CENTRE, PROCEED TO MORNING SIDE MANOR, BACK INTO RIVONIA ROAD, RIGHT INTO RIVONIA BOULERVARD, LEFT INTO 12TH STREET, PETER VALE BACK INTO RIVONIA ROAD, LEFT INTO WITKOPEN, R564, LEFT INTO CAMBRIDGE BUSINESS PARK, INTO CAMBRIDGE ROAD INTO PETER VALE, TURN RIGHT INTO PAULSHOF PROCEED TO UMHLANGA AVENUE, LEFT INTO WITKOPEN ROAD(R564), LEFT INTO RIVONIA ROAD, PROCEED TO LEEUKOP GOLF COURSE.RETURN TO LEEUKOP ROAD INTO THE SHOPPING CENTER, INTO RIVONIA ROAD, LEFT INTO WITKOPEN, LEFT INTO NANYUKI ROAD INT SUNNINGHILL BUSINNES PARK, BACK INTO NANYUKI ROAD INTO BOLLING AVENUE, INTO GALOR MANOR, RIGHT INTO GALOR MANOR SHOPPING CENTER, BACK INTO BOLLING ROAD, STRAIGHT INTO KRAMER VILLE CBD AREA, PROCEED TO CATHRINE STREET, INTO 5TH STREET TAXI RANK IN SANDTON.
- 7.1.1.4. JOHANNESBURG PARK CENTRAL TAXI RANK/JACK MINCER (Origin), RANDBURG MAIN TAXI RANK @ HOMESTEAD ROAD (Destination) - GPCOJATA0325(1001KS1001L700051457)FROM JOHANNESBURG PARK CENTRAL TAXI RANK, LEFT INTO TWIST STREET PROCEED INTO EMPIRE ROAD, RIGHT INTO JAN SMUTS AVENUE, LEFT INTO RANDBURG TAXI RANK (OFF-LOAD), BACK INTO JAN SMUTS, RIGHT INTO HENDRICK VERWOERD DRIVE, LEFT INTO HOMESTEAD TAXI RANK (OFF-LOAD), BACK INTO HENDRICK VERWOERD INTO MAIN ROAD, TURN LEFT INTO WILLIAM NICOL, INTO SLOWNS SHOPPING CENTRE, BACK INTO WILLIAM NICOL, RIGHT INTO PETER PLACE, INTO HOMESTEAD TAXI RANK. RETURN WITH THE SAME ROUTE AS ABOVE
- 7.1.1.5. JOHANNESBURG PARK CENTRAL TAXI RANK/JACK MINCER (Origin), SANDTON MAIN TAXI RANK @ 5TH STREET (Destination) - GPCOJATA0329(1001KS1001KU00051458)FROM JOHANNESBURG PARK CENTRAL TAXI RANK, LEFT INTO TWIST STREET, RIGHT CLARENDON PLACE, PROCEED TO LOUIS BOTHA, LEFT HOUGHTON DRIVE, PROCEED TO JOE SLOVO DRIVE TURN INTO RIGHT 2ND STREET, LEFT INTO WEST STREET, PROCEED INTO CENTRAL STREET, RIGHT INTO KRUGER STREET, LEFT INTO ATHOL OAKLANDS, VIA BERNAM, LEFT INTO CORLETT DRIVE, RIGHT INTO RUDD, VIA ILLOVO, INTO RIVONIA ROAD, LEFT INTO WITKOPPEN, INTO CAMBRIDGE ROAD IN PETERVALE. BACK TO SANDTON MAIN TAXI RANK AT 5TH STREET AND BACK IN THE SAME ROUTE IN REVERSE.

7.1.1.6. JOHANNESBURG PARK CENTRAL TAXI RANK/JACK MINCER (Origin), BRYANSTON TEMPORARY ALLOCATED TAXI RANK (Destination) - GPCOJATA0317(1001KS1001L000051461)FROM JOHANNESBURG PARK CENTRAL TAXI RANK, TURN LEFT INTO TWIST STREET, INTO EMPIRE ROAD, RIGHT INTO JAN SMUTS AVENUE, RIGHT INTO WILLIAM NICOL HIGHWAY, INTO BRYANSTON SHOPPING CENTRE TEMPORARY ALLOCATED TAXI RANK AT CORNER HOBART ROAD AND WILLIAM NICOL HIGHWAY.

RETURN: INTO WILLIAM NICOL, VIA SILOWNS BACK INT WILLIAM NICOL, INTO JAN SMUTS, LEFT INTO EMPIRE, RIGHT INTO CLAIM STREET, AND RIGHT INTO PLEIN STREET INTO PARK CENTRAL.

7.1.1.7. JOHANNESBURG PARK CENTRAL TAXI RANK/JACK MINCER (Origin), WATERFRONT/AVENTURA GOLF MAIN TAXI RANK (Destination) - GPCOJATA0318(1001KS1001L100051460)FROM JOHANNESBURG PARK CENTRAL TAXI RANK, LEFT INTO TWIST, PROCEED TO CLAREDON PLACE, PROCEED TO EMPIRE ROAD, RIGHT INTO JAN SMUTS, LEFT INTO REPUBLIC ROAD, LEFT INTO WATER FRONT SHOPPING CENTRE (AVENTURA GOLF MAIN TAXI RANK).

RETURN: THE SAME ROUTE IN REVERSE UP TO EMPIRE ROAD, RIGHT INTO CLAREDON PLACE, RIGHT INTO CLAIM STREET, RIGHT INTO PLEIN STREETINTO JACK MINCER TAXI RANK

1) AOGPGP0110824 2) IS NGCONGO 6607025683083 2		3) NO3 TRICADE FLAT, BERIA, JOHANNESBURG, 2090 ALEXANDRA TAXI ASSOCIATION	
 4) not available 6) 	New OL	5) 1 x 15 (Seating) Gazette Number:) GPGWR294(NEW APPL) (30 Jun 2017)
			2011)

7.1.) Proposed List of Routes

- 7.1.1.) Minibus taxi-type service
- 7.1.1.1. JOHANNESBURG PARK CENTRAL TAXI RANK/JACK MINCER (Origin), WATERFRONT/AVENTURA GOLF MAIN TAXI RANK (Destination) - GPCOJATA0318(1001KS1001L100051460)FROM JOHANNESBURG PARK CENTRAL TAXI RANK, LEFT INTO TWIST, PROCEED TO CLAREDON PLACE, PROCEED TO EMPIRE ROAD, RIGHT INTO JAN SMUTS, LEFT INTO REPUBLIC ROAD, LEFT INTO WATER FRONT SHOPPING CENTRE (AVENTURA GOLF MAIN TAXI RANK).

RETURN: THE SAME ROUTE IN REVERSE UP TO EMPIRE ROAD, RIGHT INTO CLAREDON PLACE, RIGHT INTO CLAIM STREET, RIGHT INTO PLEIN STREETINTO JACK MINCER TAXI RANK

- 7.1.1.2. JOHANNESBURG PARK CENTRAL TAXI RANK/JACK MINCER (Origin), RANDBURG MAIN TAXI RANK @ HOMESTEAD ROAD (Destination) - GPCOJATA0325(1001KS1001L700051457)FROM JOHANNESBURG PARK CENTRAL TAXI RANK, LEFT INTO TWIST STREET PROCEED INTO EMPIRE ROAD, RIGHT INTO JAN SMUTS AVENUE, LEFT INTO RANDBURG TAXI RANK (OFF-LOAD), BACK INTO JAN SMUTS, RIGHT INTO HENDRICK VERWOERD DRIVE, LEFT INTO HOMESTEAD TAXI RANK (OFF-LOAD), BACK INTO HENDRICK VERWOERD INTO MAIN ROAD, TURN LEFT INTO WILLIAM NICOL, INTO SLOWNS SHOPPING CENTRE, BACK INTO WILLIAM NICOL, RIGHT INTO PETER PLACE, INTO HOMESTEAD TAXI RANK. RETURN WITH THE SAME ROUTE AS ABOVE
- 7.1.1.3. JOHANNESBURG PARK CENTRAL TAXI RANK/JACK MINCER (Origin), SANDTON MAIN TAXI RANK @ 5TH STREET (Destination) - GPCOJATA0329(1001KS1001KU00051458)FROM JOHANNESBURG PARK CENTRAL TAXI RANK, LEFT INTO TWIST STREET, RIGHT CLARENDON PLACE, PROCEED TO LOUIS BOTHA, LEFT HOUGHTON DRIVE, PROCEED TO JOE SLOVO DRIVE TURN INTO RIGHT 2ND STREET, LEFT INTO WEST STREET, PROCEED INTO CENTRAL STREET, RIGHT INTO KRUGER STREET, LEFT INTO ATHOL OAKLANDS, VIA BERNAM, LEFT INTO CORLETT DRIVE, RIGHT INTO RUDD, VIA ILLOVO, INTO RIVONIA ROAD, LEFT INTO WITKOPPEN, INTO CAMBRIDGE ROAD IN PETERVALE. BACK TO SANDTON MAIN TAXI RANK AT 5TH STREET AND BACK IN THE SAME ROUTE IN REVERSE.
- 7.1.1.4. JOHANNESBURG PARK CENTRAL TAXI RANK/JACK MINCER (Origin), BRYANSTON TEMPORARY ALLOCATED TAXI RANK (Destination) - GPCOJATA0317(1001KS1001L000051461)FROM JOHANNESBURG PARK CENTRAL TAXI RANK, TURN LEFT INTO TWIST STREET, INTO EMPIRE ROAD, RIGHT INTO JAN SMUTS AVENUE, RIGHT INTO WILLIAM NICOL HIGHWAY, INTO BRYANSTON SHOPPING CENTRE TEMPORARY ALLOCATED TAXI RANK AT CORNER HOBART ROAD AND WILLIAM NICOL HIGHWAY.

RETURN: INTO WILLIAM NICOL, VIA SILOWNS BACK INT WILLIAM NICOL, INTO JAN SMUTS, LEFT INTO EMPIRE, RIGHT INTO CLAIM STREET, AND RIGHT INTO PLEIN STREET INTO PARK CENTRAL.

7.1.1.5. JOHANNESBURG PARK CENTRAL TAXI RANK/JACK MINCER (Origin), FOURWAYS SHOPPING CENTRE MAIN TAXI RANK (Destination) - GPCOJATA0338(1001KS1001LE00051466)FROM JOHANNESBURG PARK CENTRAL TAXI RANK/ JACK MINCER, TURN LEFT INTO TWIST STREET, TURN RIGHT INTO CLAREDON PLACE, PROCEED TO LOUIS BOTHA AVENUE, TURN LEFT INTO HOUGHTON DRIVE, PROCEED TO JOE SLOVO DRIVE, INTO N1 NORTH, PROCEED TO BEN SCHOEMAN INTO ROODEPOORT HIGHWAY, TURN LEFT R511 WILLIAM NICOL DRIVE, TURN SLOWNS SHOPPING CENTER, BACK INTO WILLIAM NICOL, LEFT INTO KING FISCHER STREET, INTO DOUGLASDALE SHOPPING CENTRE, BACK INTO WILLIAM NICOL, TURN RIGHT INTO MONTE CASINO BULARVARD, INTO TAXI RANK AT MONTE CASINO (OFF-LOADING & PICK UP PASSENGERS), TURN LEFT INTO WITTENKOPEN ROAD, RIGHT INTO PINELOPE STREET, INTO FOURWAYS CROSSING SHOPPING CENTRE, LEFT INTO WILLIAM NICOL, INTO GRAIGAVON STREET, INTO FOURWAY SHOPPING CENTRE (OFF-LOADING PASSENGERS), PROCEED TO ROOS STREET, TURN RIGHT INTO URANIUM STREET, RIGHT INTO LONEHILL BULAVARD INTO LONHILLE SHOPPING CENTRE, INTO TAXI LOADING BAY,

RETURN JOURNEY:

TURN RIGHT INTO LONEHILLE BOULEVARD, TURN LEFT INTO MAIN ROAD LEFT INTO ZINNIA ROAD INTO CASTLE KAYALAMI. BACK INTO MAIN ROAD. TURN RIGHT INTO WITKOPPEN ROAD, RIGHT INTO WILLIAM NICOL, AND LEFT INTO GRAIGAVON INTO FOURWAYS TAXI RANK. BACK TO JOHANNESBURG USING THE SAME ROUTE.

- 7.1.1.6. JOHANNESBURG PARK CENTRAL TAXI RANK/JACK MINCER (Origin), SANDTON MAIN TAXI RANK @ 5TH STREET (Destination) - GPCOJATA0328(1001KS1001KU00051467)FROM JOHANNESBURG PARK CENTRAL TAXI RANK/ JACK MINCER, TURN LEFT INTO TWIST, TURN RIGHT INTO CLARENDEN PLACE, PROCEED TO LOUIS BOTHA AVENUE, LEFT INTO HOUGHTON DRIVE INTO JOE SLOVO DRIVE, TURN RIGHT INTO NEWTON ROAD, TURN LEFT WEST STREET, PROCEED STRAIGHT INTO CENTRAL STREET. TURN RIGHT INTO PRETORIA STREET VIA OAKLANDS, LEFT INTO KRUGER STREET, TURN LEFT INTO ATHOL OAKLANDS ROADS VIA BERNAM, TURN LEFT INTO CENTRAL AVENUE, TURN RIGHT INTO RIVONIA ROAD. LEFT INTO SANDTON TAXI RANK, BACK INTO RIVONIA ROAD, TURN LEFT INTO GRAYSTON DRIVE, TURN RIGHT INTO 11TH STREET IN BENMORE. VIA PARKMORE BUS AND TAXI TERMINAL , PROCEED TO PARKMORE GARDERNS, TURN RIGHT INTO OLYMPIA AVENUE, PROCEED INTO COLERAINE DRIVE TURN LEFT INTO BALLYCLARE DRIVE, RIGHT INTO RIVER CLUB SHOPPING CETRE, LFET INTO COLERAINE DRIVE, TURN LEFT INTO SUMMIT DRIVE INTO RIVERSIDE SHOPING CENTRE, BACK INTO BRYNSTON DRIVE, BACK INTO SUMMIT DRIVE VIA MORNING SHOPPING CENTRE, PROCEED TO MORNING SIDE MANOR, BACK INTO RIVONIA ROAD, RIGHT INTO RIVONIA BOULERVARD, LEFT INTO 12TH STREET, PETER VALE BACK INTO RIVONIA ROAD, LEFT INTO WITKOPEN, R564, LEFT INTO CAMBRIDGE BUSINESS PARK, INTO CAMBRIDGE ROAD INTO PETER VALE, TURN RIGHT INTO PAULSHOF PROCEED TO UMHLANGA AVENUE, LEFT INTO WITKOPEN ROAD(R564), LEFT INTO RIVONIA ROAD, PROCEED TO LEEUKOP GOLF COURSE.RETURN TO LEEUKOP ROAD INTO THE SHOPPING CENTER, INTO RIVONIA ROAD, LEFT INTO WITKOPEN, LEFT INTO NANYUKI ROAD INT SUNNINGHILL BUSINNES PARK, BACK INTO NANYUKI ROAD INTO BOLLING AVENUE, INTO GALOR MANOR, RIGHT INTO GALOR MANOR SHOPPING CENTER, BACK INTO BOLLING ROAD, STRAIGHT INTO KRAMER VILLE CBD AREA, PROCEED TO CATHRINE STREET, INTO 5TH STREET TAXI RANK IN SANDTON.
- 7.1.1.7. RANDBURG MALL TAXI RANK @ JAN SMUTS & HENDRICK VERWOERD DRIVE (Origin), JOHANNESBURG PARK CENTRAL TAXI RANK/JACK MINCER (Destination) - GPCOJATA0340(1001L81001KS00051471)FROM RANDBURG MALL TAXI RANK AT JAN SMUTS AND HENDRICK VERWOERD AVENUES, TURN RIGHT INTO JAN SMUTS AVENUE, LEFT INTO WELLS AVENUE, PROCEED INTO MAIN AVENUE, RIGHT INTO 4TH AVENUE, PROCEED INTO 7TH AVENUE, LEFT INTO NEW TOWN AVENUE, VIA KILLARNEY, RIGHT INTO JOE SLOVO DRIVE PROCEED INTO HOUGHTON DRIVE, RIGHT INTO LOUIS BOTHA AVENUE, TURN LEFT INTO CLAIM STREET, TURN RIGHT INTO PLEIN STREET INTO JACK MINCER/PARK CENTRAL TAXI RANK.

RETURN JOURNEY: LEFT INTO TWIST STREET, RIGHT INTO CLAREDON PLACE, THEN FOLLOW THE ROUTE AS ABOVE.

1) AOGPGP0110851 2) K MOELASE 7312315362089

3) 105 HESSELDOR BUILDING, BEREA, JOHANNESBURG, 2198 ALEXANDRA TAXI ASSOCIATION

4) not available New OL 6)

Gazette Number: GPGWR294(NEW APPL) (30 Jun 2017)

7.1.) Proposed List of Routes

- 7.1.1.) Minibus taxi-type service
- 7.1.1.1. JOHANNESBURG PARK CENTRAL TAXI RANK/JACK MINCER (Origin), FOURWAYS SHOPPING CENTRE MAIN TAXI RANK (Destination) - GPCOJATA0338(1001KS1001LE00051466)FROM JOHANNESBURG PARK CENTRAL TAXI RANK/ JACK MINCER, TURN LEFT INTO TWIST STREET, TURN RIGHT INTO CLAREDON PLACE, PROCEED TO LOUIS BOTHA AVENUE, TURN LEFT INTO HOUGHTON DRIVE, PROCEED TO JOE SLOVO DRIVE, INTO N1 NORTH , PROCEED TO BEN SCHOEMAN INTO ROODEPOORT HIGHWAY, TURN LEFT R511 WILLIAM NICOL DRIVE, TURN SLOWNS SHOPPING CENTRE, BACK INTO WILLIAM NICOL, LEFT INTO KING FISCHER STREET, INTO DOUGLASDALE SHOPPING CENTRE, BACK INTO WILLIAM NICOL, TURN RIGHT INTO MONTE CASINO BULARVARD, INTO TAXI RANK AT MONTE CASINO (OFF-LOADING & PICK UP PASSENGERS), TURN LEFT INTO WITTENKOPEN ROAD, RIGHT INTO PINELOPE STREET, INTO FOURWAYS CROSSING SHOPPING CENTRE, LEFT INTO WILLIAM NICOL, INTO GRAIGAVON STREET, INTO FOURWAY SHOPPING CENTRE (OFF-LOADING PASSENGERS), PROCEED TO ROOS STREET, TURN RIGHT INTO URANIUM STREET, RIGHT INTO LONEHILL BULAVARD INTO LONHILLE SHOPPING CENTRE, INTO TAXI LOADING BAY,

RETURN JOURNEY:

TURN RIGHT INTO LONEHILLE BOULEVARD, TURN LEFT INTO MAIN ROAD LEFT INTO ZINNIA ROAD INTO CASTLE KAYALAMI. BACK INTO MAIN ROAD. TURN RIGHT INTO WITKOPPEN ROAD, RIGHT INTO WILLIAM NICOL, AND LEFT INTO GRAIGAVON INTO FOURWAYS TAXI RANK. BACK TO JOHANNESBURG USING THE SAME ROUTE.

- 7.1.1.2. JOHANNESBURG PARK CENTRAL TAXI RANK/JACK MINCER (Origin), SANDTON MAIN TAXI RANK @ 5TH STREET (Destination) - GPCOJATA0328(1001KS1001KU00051467) FROM JOHANNESBURG PARK CENTRAL TAXI RANK/ JACK MINCER. TURN LEFT INTO TWIST. TURN RIGHT INTO CLARENDEN PLACE. PROCEED TO LOUIS BOTHA AVENUE, LEFT INTO HOUGHTON DRIVE INTO JOE SLOVO DRIVE, TURN RIGHT INTO NEWTON ROAD, TURN LEFT WEST STREET, PROCEED STRAIGHT INTO CENTRAL STREET. TURN RIGHT INTO PRETORIA STREET VIA OAKLANDS, LEFT INTO KRUGER STREET, TURN LEFT INTO ATHOL OAKLANDS ROADS VIA BERNAM, TURN LEFT INTO CENTRAL AVENUE, TURN RIGHT INTO RIVONIA ROAD. LEFT INTO SANDTON TAXI RANK, BACK INTO RIVONIA ROAD, TURN LEFT INTO GRAYSTON DRIVE, TURN RIGHT INTO 11TH STREET IN BENMORE. VIA PARKMORE BUS AND TAXI TERMINAL , PROCEED TO PARKMORE GARDERNS, TURN RIGHT INTO OLYMPIA AVENUE, PROCEED INTO COLERAINE DRIVE TURN LEFT INTO BALLYCLARE DRIVE, RIGHT INTO RIVER CLUB SHOPPING CETRE, LFET INTO COLERAINE DRIVE, TURN LEFT INTO SUMMIT DRIVE INTO RIVERSIDE SHOPING CENTRE, BACK INTO BRYNSTON DRIVE, BACK INTO SUMMIT DRIVE VIA MORNING SHOPPING CENTRE, PROCEED TO MORNING SIDE MANOR, BACK INTO RIVONIA ROAD, RIGHT INTO RIVONIA BOULERVARD, LEFT INTO 12TH STREET, PETER VALE BACK INTO RIVONIA ROAD, LEFT INTO WITKOPEN, R564, LEFT INTO CAMBRIDGE BUSINESS PARK, INTO CAMBRIDGE ROAD INTO PETER VALE, TURN RIGHT INTO PAULSHOF PROCEED TO UMHLANGA AVENUE, LEFT INTO WITKOPEN ROAD(R564), LEFT INTO RIVONIA ROAD, PROCEED TO LEEUKOP GOLF COURSE.RETURN TO LEEUKOP ROAD INTO THE SHOPPING CENTER, INTO RIVONIA ROAD, LEFT INTO WITKOPEN, LEFT INTO NANYUKI ROAD INT SUNNINGHILL BUSINNES PARK, BACK INTO NANYUKI ROAD INTO BOLLING AVENUE, INTO GALOR MANOR, RIGHT INTO GALOR MANOR SHOPPING CENTER, BACK INTO BOLLING ROAD, STRAIGHT INTO KRAMER VILLE CBD AREA, PROCEED TO CATHRINE STREET, INTO 5TH STREET TAXI RANK IN SANDTON.
- 7.1.1.3. RANDBURG MALL TAXI RANK @ JAN SMUTS & HENDRICK VERWOERD DRIVE (Origin), JOHANNESBURG PARK CENTRAL TAXI RANK/JACK MINCER (Destination) - GPCOJATA0340(1001L81001KS00051471)FROM RANDBURG MALL TAXI RANK AT JAN SMUTS AND HENDRICK VERWOERD AVENUES, TURN RIGHT INTO JAN SMUTS AVENUE, LEFT INTO WELLS AVENUE, PROCEED INTO MAIN AVENUE, RIGHT INTO 4TH AVENUE, PROCEED INTO 7TH AVENUE, LEFT INTO NEW TOWN AVENUE, VIA KILLARNEY, RIGHT INTO JOE SLOVO DRIVE, PROCEED INTO HOUGHTON DRIVE, RIGHT INTO LOUIS BOTHA AVENUE, TURN LEFT INTO CLAIM STREET, TURN RIGHT INTO PLEIN STREET INTO JACK MINCER/PARK CENTRAL TAXI RANK.

RETURN JOURNEY: LEFT INTO TWIST STREET, RIGHT INTO CLAREDON PLACE, THEN FOLLOW THE ROUTE AS ABOVE.

7.1.1.4. ALEXANDRA MAIN TAXI RANK @ 15TH AVENUE (Origin), RANDBURG MAIN TAXI RANK @ HOMESTEAD AND HENDRICK VERWOERD DRIVE (Destination) - GPCOJATA0330(1001KI1001LA00051474)FROM 15TH AVENUE TAXI RANK, TURN RIGHT INTO ROOSEVELT, TURN RIGHT WATT STREET, INTO PAN AFRICA TAXI RANK, LEFT INTO 3RD STREET, RIGHT INTO WATT, LEFT INTO MAIN PRETORIA ROAD, TURN RIGHT ARKWRIGHT ROAD, PROCEED INTO KATHRINE STREET, PROCEED TO GRAYSTON DRIVE, TURN RIGHT INTO SANDTON DRIVE, TURN RIGHT INTO WILLIAM NICO, TURN LEFT REPUBLIC ROAD, TURN RIGHT JAN SMUTS AVENUE, LEFT INTO RANDBURG MALL TAXI RANK(OFF-LOAD & PICK- UP), LEFT INTO JAN SMUTS AVENUE, RIGHT INTO HENDRICK VERWOERD DRIVE, LEFT INTO HOMESTEAD TAXI RANK

RETURN: TURN LEFT INTO HENDRIK VERWORED DRIVE, RIGHT INTO PETER PLACE, LEFT INTO THE SHOPPING CENTER, RETURN TO HENDRIK VERWOERD DRIVE, LEFT INTO JAN SMUTS, RIGHT INTO RANBURG MALL TAXI RANK, PICK-UP, TRAVEL BACK WITH THE SAME ROUTE AS ABOVE.

7.1.1.5. JOHANNESBURG PARK CENTRAL TAXI RANK/JACK MINCER (Origin), WATERFRONT/AVENTURA GOLF MAIN TAXI RANK (Destination) - GPCOJATA0318(1001KS1001L100051460)FROM JOHANNESBURG PARK CENTRAL TAXI RANK, LEFT INTO TWIST, PROCEED TO CLAREDON PLACE, PROCEED TO EMPIRE ROAD, RIGHT INTO JAN SMUTS, LEFT INTO REPUBLIC ROAD, LEFT INTO WATER FRONT SHOPPING CENTRE (AVENTURA GOLF MAIN TAXI RANK).

RETURN: THE SAME ROUTE IN REVERSE UP TO EMPIRE ROAD, RIGHT INTO CLAREDON PLACE, RIGHT INTO CLAIM STREET, RIGHT INTO PLEIN STREETINTO JACK MINCER TAXI RANK

7.1.1.6. JOHANNESBURG PARK CENTRAL TAXI RANK/JACK MINCER (Origin), BRYANSTON TEMPORARY ALLOCATED TAXI RANK (Destination) - GPCOJATA0317(1001KS1001L000051461)FROM JOHANNESBURG PARK CENTRAL TAXI RANK, TURN LEFT INTO TWIST STREET, INTO EMPIRE ROAD, RIGHT INTO JAN SMUTS AVENUE, RIGHT INTO WILLIAM NICOL HIGHWAY, INTO BRYANSTON SHOPPING CENTRE TEMPORARY ALLOCATED TAXI RANK AT CORNER HOBART ROAD AND WILLIAM NICOL HIGHWAY.

RETURN: INTO WILLIAM NICOL, VIA SILOWNS BACK INT WILLIAM NICOL, INTO JAN SMUTS, LEFT INTO EMPIRE, RIGHT INTO CLAIM STREET, AND RIGHT INTO PLEIN STREET INTO PARK CENTRAL.

- 7.1.1.7. JOHANNESBURG PARK CENTRAL TAXI RANK/JACK MINCER (Origin), RANDBURG MAIN TAXI RANK @ HOMESTEAD ROAD (Destination) - GPCOJATA0325(1001KS1001L700051457)FROM JOHANNESBURG PARK CENTRAL TAXI RANK, LEFT INTO TWIST STREET PROCEED INTO EMPIRE ROAD, RIGHT INTO JAN SMUTS AVENUE, LEFT INTO RANDBURG TAXI RANK (OFF-LOAD), BACK INTO JAN SMUTS, RIGHT INTO HENDRICK VERWOERD DRIVE, LEFT INTO HOMESTEAD TAXI RANK (OFF-LOAD), BACK INTO HENDRICK VERWOERD INTO MAIN ROAD, TURN LEFT INTO WILLIAM NICOL, INTO SLOWNS SHOPPING CENTRE, BACK INTO WILLIAM NICOL, RIGHT INTO PETER PLACE, INTO HOMESTEAD TAXI RANK. RETURN WITH THE SAME ROUTE AS ABOVE
- 7.1.1.8. JOHANNESBURG PARK CENTRAL TAXI RANK/JACK MINCER (Origin), SANDTON MAIN TAXI RANK @ 5TH STREET (Destination) - GPCOJATA0329(1001KS1001KU00051458)FROM JOHANNESBURG PARK CENTRAL TAXI RANK, LEFT INTO TWIST STREET, RIGHT CLARENDON PLACE, PROCEED TO LOUIS BOTHA, LEFT HOUGHTON DRIVE, PROCEED TO JOE SLOVO DRIVE TURN INTO RIGHT 2ND STREET, LEFT INTO WEST STREET, PROCEED INTO CENTRAL STREET, RIGHT INTO KRUGER STREET, LEFT INTO ATHOL OAKLANDS, VIA BERNAM, LEFT INTO CORLETT DRIVE, RIGHT INTO RUDD, VIA ILLOVO, INTO RIVONIA ROAD, LEFT INTO WITKOPPEN, INTO CAMBRIDGE ROAD IN PETERVALE. BACK TO SANDTON MAIN TAXI RANK AT 5TH STREET AND BACK IN THE SAME ROUTE IN REVERSE.
- 7.1.1.9. ALEXANDRA MAIN TAXI RANK @ 15TH AVENUE (Origin), SANDTON MAIN TAXI RANK @ 5TH STREET (Destination) - GPCOJATA0331(1001KI1001KU00051436)FROM ALEXANDRA MAIN TAXI RANK @ 15TH AVENUE, TURN RIGHT INTO ROOSEVELDT, RIGHT INTO WATT STREET, INTO PAN AFRICA TAXI RANK, LEFT INTO 3RD STREET, TURN RIGHT INTO WATT STREET, LEFT INTO MAIN PRETORIA ROAD, TURN RIGHT ARKWRITE ROAD, PROCEED TO GRAYSTON DRIVE, TURN LEFT INTO KATHERINE STREET, TURN RIGHT INTO 5TH STREET TAXI RANK, LEFT INTO RIVONIA ROAD, TURN LEFT INTO WEST STREET, LEFT INTO GRAYSTON DRIVE, TURN RIGHT INTO 11TH AVENUE IN BENMORE, PROCEED INTO PARKMORE BUS TAXI TERMINALS, PROCEED TO PARKMORE GARDEN, TURN RIGHT INTO OLYMPIA AVENUE, PROCEED INTO CALORAIN DRIVE, TURN LEFT INTO BALLYCLARE DRIVE, RIGHT INTO RIVER CLUB SHOPPING CEBTRE, BACK INTO COLORANE DRIVE, LEFT INTO SUMMIT DRIVE, INTO BRYANSTON, TURN RIGHT INTO RIVERSIDE SHOPPING CENTRE, BACK INTO BRYNSTON DRIVE, INTO BRYNSTON SHOPPING CENTRE, BACK INTO BRYSTON DRIVE, INTO SUMMIT DIVE, INTO MORNING SIDE SHOPPING CENTRE, LEFT INTO RIVONIA ROAD VI AMORNING SIDE MANOR, INO RIVONIA BOULEVARD, BACK TO RIVONIA ROAD, LEFT INTO 12TH AVENUE, INTO PETERVALE SHOPPING CETRE, BACK INTO RIVONIA ROAD, LEFT INTO WITKOPEN ROAD, TURN RIGHT INTO PAULSHOF, BACK INTO WITKOPEN ROAD, TURN LEFT IN WILLIAM NICOL INOT MONTECASINO BOULEVARD, BACK IN WILLIAM NICOL DRIVE, VIA SLOWNS SHOPPING CENTER, BACK INTO WILLIAM NICOL, LEFT INTO KING FISHER STREET, PROCEED INTO DOUGLAS SHOPPING CENTRE, BACK INTO WILLIAM NICOL, LEFT INTO FOURWAY SHOPPING CENTRE, BACK INTO WILLIAM NICOL VIA FOURWAYS GARDEN VIA LONEHILL SHOPPING CENTRE, BACK INTO MAIN ROAD,

LEFT INTO WITKOPEN, LEFT INTO SUNNINGHILL BUSINESS PARK, TURN BACK WITH NANYUKA STREET INTO BOWLING STREET INTO GALOR MANOR, INTO GALOR MANOR SHOPPING CENTRE, LEFT INTO KELVIN DRIVE, INTO WOODMEAD SHOPPING CENTRE, LEFT INTO MAIN PRETORIA ROAD, INTO GIBSON DRIVE, INTO BARKLEY SHOPPING CENTRE, INTO KELVIN SHOPPING CENTRE, BACK INTO MAIN PRETORIA, INTO WOODLANDS DRIVE, LEFT INTO BOWLING STREET, INTO KRAMERVILLE CBD AREA, INTO CATHRINE STREET, RIGHT INTO 5TH STREET TAXI RANK

RETURN WITH THE SAME ROUTE AS ABOVE IN REVERSE

1) AOGPGP0110896 7	2) FJ Ndlovu 5307065183182	, 0	Terrance, Cnr. Huting Nerva Street, andton, 2000 ALEXANDRA TAXI
4) not available	New OL	5) 1 x 14 (Seating)	
6)		Gazette Number:	GPGWR294(NEW APPL) (30 Jun 2017)

7.1.) Proposed List of Routes

- 7.1.1.) Minibus taxi-type service
- 7.1.1.1. ALEXANDRA MAIN TAXI RANK @ 15TH AVENUE (Origin), SANDTON MAIN TAXI RANK @ 5TH STREET (Destination) - GPCOJATA0331(1001KI1001KU00051436)FROM ALEXANDRA MAIN TAXI RANK @ 15TH AVENUE, TURN RIGHT INTO ROOSEVELDT. RIGHT INTO WATT STREET, INTO PAN AFRICA TAXI RANK, LEFT INTO 3RD STREET, TURN RIGHT INTO WATT STREET, LEFT INTO MAIN PRETORIA ROAD, TURN RIGHT ARKWRITE ROAD, PROCEED TO GRAYSTON DRIVE, TURN LEFT INTO KATHERINE STREET, TURN RIGHT INTO 5TH STREET TAXI RANK, LEFT INTO RIVONIA ROAD, TURN LEFT INTO WEST STREET, LEFT INTO GRAYSTON DRIVE, TURN RIGHT INTO 11TH AVENUE IN BENMORE, PROCEED INTO PARKMORE BUS TAXI TERMINALS, PROCEED TO PARKMORE GARDEN, TURN RIGHT INTO OLYMPIA AVENUE, PROCEED INTO CALORAIN DRIVE, TURN LEFT INTO BALLYCLARE DRIVE, RIGHT INTO RIVER CLUB SHOPPING CEBTRE, BACK INTO COLORANE DRIVE, LEFT INTO SUMMIT DRIVE, INTO BRYANSTON, TURN RIGHT INTO RIVERSIDE SHOPPING CENTRE, BACK INTO BRYNSTON DRIVE, INTO BRYNSTON SHOPPING CENTRE, BACK INTO BRYSTON DRIVE, INTO SUMMIT DIVE, INTO MORNING SIDE SHOPPING CENTRE, LEFT INTO RIVONIA ROAD VI AMORNING SIDE MANOR, INO RIVONIA BOULEVARD, BACK TO RIVONIA ROAD, LEFT INTO 12TH AVENUE, INTO PETERVALE SHOPPING CETRE, BACK INTO RIVONIA ROAD, LEFT INTO WITKOPEN ROAD, TURN RIGHT INTO PAULSHOF, BACK INTO WITKOPEN ROAD, TURN LEFT IN WILLIAM NICOL INOT MONTECASINO BOULEVARD, BACK IN WILLIAM NICOL DRIVE, VIA SLOWNS SHOPPING CENTER, BACK INTO WILLIAM NICOL, LEFT INTO KING FISHER STREET, PROCEED INTO DOUGLAS SHOPPING CENTRE, BACK INTO WILLIAM NICOL, LEFT INTO FOURWAY SHOPPING CENTRE, BACK INTO WILLIAM NICOL VIA FOURWAYS GARDEN VIA LONEHILL SHOPPING CENTRE, BACK INTO MAIN ROAD, LEFT INTO WITKOPEN, LEFT INTO SUNNINGHILL BUSINESS PARK, TURN BACK WITH NANYUKA STREET INTO BOWLING STREET INTO GALOR MANOR, INTO GALOR MANOR SHOPPING CENTRE, LEFT INTO KELVIN DRIVE, INTO WOODMEAD SHOPPING CENTRE, LEFT INTO MAIN PRETORIA ROAD, INTO GIBSON DRIVE, INTO BARKLEY SHOPPING CENTRE, INTO KELVIN SHOPPING CENTRE, BACK INTO MAIN PRETORIA, INTO WOODLANDS DRIVE, LEFT INTO BOWLING STREET, INTO KRAMERVILLE CBD AREA, INTO CATHRINE STREET, **RIGHT INTO 5TH STREET TAXI RANK**

RETURN WITH THE SAME ROUTE AS ABOVE IN REVERSE

- 7.1.1.2. JOHANNESBURG PARK CENTRAL TAXI RANK/JACK MINCER (Origin), SANDTON MAIN TAXI RANK @ 5TH STREET (Destination) - GPCOJATA0329(1001KS1001KU00051458)FROM JOHANNESBURG PARK CENTRAL TAXI RANK, LEFT INTO TWIST STREET, RIGHT CLARENDON PLACE, PROCEED TO LOUIS BOTHA, LEFT HOUGHTON DRIVE, PROCEED TO JOE SLOVO DRIVE TURN INTO RIGHT 2ND STREET, LEFT INTO WEST STREET, PROCEED INTO CENTRAL STREET, RIGHT INTO KRUGER STREET, LEFT INTO ATHOL OAKLANDS, VIA BERNAM, LEFT INTO CORLETT DRIVE, RIGHT INTO RUDD, VIA ILLOVO, INTO RIVONIA ROAD, LEFT INTO WITKOPPEN, INTO CAMBRIDGE ROAD IN PETERVALE. BACK TO SANDTON MAIN TAXI RANK AT 5TH STREET AND BACK IN THE SAME ROUTE IN REVERSE.
- 7.1.1.3. JOHANNESBURG PARK CENTRAL TAXI RANK/JACK MINCER (Origin), SANDTON MAIN TAXI RANK @ 5TH STREET (Destination) - GPCOJATA0328(1001KS1001KU00051467)FROM JOHANNESBURG PARK CENTRAL TAXI RANK/ JACK MINCER, TURN LEFT INTO TWIST, TURN RIGHT INTO CLARENDEN PLACE, PROCEED TO LOUIS BOTHA AVENUE, LEFT INTO HOUGHTON DRIVE INTO JOE SLOVO DRIVE, TURN RIGHT INTO NEWTON ROAD, TURN LEFT WEST STREET, PROCEED STRAIGHT INTO CENTRAL STREET. TURN RIGHT INTO PRETORIA STREET VIA OAKLANDS, LEFT INTO KRUGER STREET, TURN LEFT INTO ANHOL OAKLANDS ROADS VIA BERNAM, TURN LEFT INTO CENTRAL AVENUE, TURN RIGHT INTO RIVONIA ROAD. LEFT INTO SANDTON TAXI RANK, BACK INTO RIVONIA ROAD, TURN LEFT INTO GRAYSTON DRIVE, TURN RIGHT INTO 11TH STREET IN BENMORE. VIA PARKMORE BUS AND TAXI TERMINAL, PROCEED TO PARKMORE GARDERNS, TURN RIGHT

INTO OLYMPIA AVENUE, PROCEED INTO COLERAINE DRIVE TURN LEFT INTO BALLYCLARE DRIVE, RIGHT INTO RIVER CLUB SHOPPING CETRE, LFET INTO COLERAINE DRIVE, TURN LEFT INTO SUMMIT DRIVE INTO RIVERSIDE SHOPING CENTRE, BACK INTO BRYNSTON DRIVE, BACK INTO SUMMIT DRIVE VIA MORNING SHOPPING CENTRE, PROCEED TO MORNING SIDE MANOR, BACK INTO RIVONIA ROAD, RIGHT INTO RIVONIA BOULERVARD,LEFT INTO 12TH STREET, PETER VALE BACK INTO RIVONIA ROAD, LEFT INTO WITKOPEN,R564, LEFT INTO CAMBRIDGE BUSINESS PARK, INTO CAMBRIDGE ROAD INTO PETER VALE, TURN RIGHT INTO PAULSHOF PROCEED TO UMHLANGA AVENUE, LEFT INTO WITKOPEN ROAD(R564), LEFT INTO RIVONIA ROAD, PROCEED TO LEEUKOP GOLF COURSE.RETURN TO LEEUKOP ROAD INTO THE SHOPPING CENTER, INTO RIVONIA ROAD,LEFT INTO WITKOPEN, LEFT INTO NANYUKI ROAD INT SUNNINGHILL BUSINNES PARK, BACK INTO NANYUKI ROAD INTO BOLLING AVENUE, INTO GALOR MANOR, RIGHT INTO GALOR MANOR SHOPPING CENTER, BACK INTO BOLLING ROAD, STRAIGHT INTO KRAMER VILLE CBD AREA, PROCEED TO CATHRINE STREET, INTO 5TH STREET TAXI RANK IN SANDTON.

7.1.1.4. ALEXANDRA MAIN TAXI RANK @ 15TH AVENUE (Origin), RANDBURG MAIN TAXI RANK @ HOMESTEAD AND HENDRICK VERWOERD DRIVE (Destination) - GPCOJATA0330(1001KI1001LA00051474)FROM 15TH AVENUE TAXI RANK, TURN RIGHT INTO ROOSEVELT, TURN RIGHT WATT STREET, INTO PAN AFRICA TAXI RANK, LEFT INTO 3RD STREET, RIGHT INTO WATT, LEFT INTO MAIN PRETORIA ROAD, TURN RIGHT ARKWRIGHT ROAD, PROCEED INTO KATHRINE STREET, PROCEED TO GRAYSTON DRIVE, TURN RIGHT INTO SANDTON DRIVE, TURN RIGHT INTO WILLIAM NICO, TURN LEFT REPUBLIC ROAD, TURN RIGHT JAN SMUTS AVENUE, LEFT INTO RANDBURG MALL TAXI RANK(OFF-LOAD & PICK- UP), LEFT INTO JAN SMUTS AVENUE, RIGHT INTO HENDRICK VERWOERD DRIVE, LEFT INTO HOMESTEAD TAXI RANK

RETURN: TURN LEFT INTO HENDRIK VERWORED DRIVE, RIGHT INTO PETER PLACE, LEFT INTO THE SHOPPING CENTER, RETURN TO HENDRIK VERWOERD DRIVE, LEFT INTO JAN SMUTS, RIGHT INTO RANBURG MALL TAXI RANK, PICK-UP, TRAVEL BACK WITH THE SAME ROUTE AS ABOVE.

7.1.1.5. ALEXANDRA MAIN TAXI RANK @ 15TH AVENUE (Origin), MIDRAND MAIN TAXI RANK @ HALFWAY HOUSE (Destination) - GPCOJATA0337(1001KI1001KN00051475)FROM ALEXANDRA MAIN TAXI RANK @ 15TH AVENUE, RIGHT INTO ROOSEVELDT STREET, RIGHT INTO WATT STREET, INTO PAN AFRICA TAXI RANK, LEFT INTO 3RD STREET, RIGHT INTO WATT STREET, RIGHT INTO PRETORIA MAIN ROAD, VIA KELVIN, LEFT INTO ALLANDALE ROAD, RIGHT INTO PRETORIA MAIN ROAD, RIGHT INTO PRETORIA MAIN STREET AT MIDRAND MAIN TAXI RANK (OFF-LOAD), BACK TO MAIN STREET, RIGHT INTO OLD PRETORIA ROAD, RIGHT INTO GRAND CENTRAL (OFF-LOAD PASSENGERS), BACK TO PRETORIA MAIN ROAD, LEFT INTO COOPERATE PARK, BACK TO MAIN PRETORIA ROAD, INTO COOPERATE PARK NORTH, RETURN TO MAIN PRETORIA ROAD, RIGHT INTO OLIFANTS ROAD, LEFT INTO LEVER ROAD IN NOORDWYK, LEFT INTO VODA WORLD, LEFT INTO LE ROUX AVENUE, PROCEED TO CRESWALD STREET, PROCEED TO MIDWAY SHOPPING CENTRE, PROCEED VORNA VALLEY, BACK TO LEVER ROAD, INTO LE ROUX TO HALFWAY HOUSE MAIN TAXI RANK IN MIDRAND.

RETURN JOURNEY: AS DESCRIBED ABOVE IN REVERSE.

7.1.1.6. ALEXANDRA MAIN TAXI RANK @ 15TH AVENUE (Origin), ALEXANDRA LOCAL OPERATIONS (Destination) -GPCOJATA0327(1001KI1001L900051483)FROM ALEXANDRA MAIN TAXI RANK AT 15TH AVENUE ALEXANDRA VIA THE FOLLOWING ROUTES TO PAN AFRICA: SELBOURNE STREET, INTO JOE NHLANHLA STREET, VASCO DA GAM, MALBORO, ROOSEVELT, EASTBANK, TSUTSUMANI VILLAGE AND LONDON ROAD, AND BACK INTO THE RANK AT 15TH AVENUE RANK, IN REVERSE.

1) AOGPGP0110896 2) FJ Ndlovu 5307065183182 9	 116 Huntington Terrance, Cnr. Huting Nerva Street, Morningside, Sandton, 2000 ALEXANDRA TAXI ASSOCIATION
4) not available New OL6)	5) 1 x 14 (Seating) Gazette Number: GPGWR294(NEW APPL) (30 Jun 2017)

7.1.) Proposed List of Routes

7.1.1.) Minibus taxi-type service

7.1.1.1. ALEXANDRA MAIN TAXI RANK @ 15TH AVENUE (Origin), RANDBURG MAIN TAXI RANK @ HOMESTEAD AND HENDRICK VERWOERD DRIVE (Destination) - GPCOJATA0330(1001KI1001LA00051474)FROM 15TH AVENUE TAXI RANK, TURN RIGHT INTO ROOSEVELT, TURN RIGHT WATT STREET, INTO PAN AFRICA TAXI RANK, LEFT INTO 3RD STREET, RIGHT INTO WATT, LEFT INTO MAIN PRETORIA ROAD, TURN RIGHT ARKWRIGHT ROAD, PROCEED INTO KATHRINE STREET, PROCEED TO GRAYSTON DRIVE, TURN RIGHT INTO SANDTON DRIVE, TURN RIGHT INTO WILLIAM NICO, TURN LEFT REPUBLIC ROAD, TURN RIGHT JAN SMUTS AVENUE, LEFT INTO RANDBURG MALL TAXI RANK(OFF-LOAD & PICK- UP), LEFT INTO JAN SMUTS AVENUE, RIGHT INTO HENDRICK VERWOERD DRIVE, LEFT INTO HOMESTEAD TAXI RANK

No. 41034 409

RETURN: TURN LEFT INTO HENDRIK VERWORED DRIVE, RIGHT INTO PETER PLACE, LEFT INTO THE SHOPPING CENTER, RETURN TO HENDRIK VERWOERD DRIVE, LEFT INTO JAN SMUTS, RIGHT INTO RANBURG MALL TAXI RANK, PICK-UP, TRAVEL BACK WITH THE SAME ROUTE AS ABOVE.

- 7.1.1.2. JOHANNESBURG PARK CENTRAL TAXI RANK/JACK MINCER (Origin), SANDTON MAIN TAXI RANK @ 5TH STREET (Destination) - GPCOJATA0328(1001KS1001KU00051467)FROM JOHANNESBURG PARK CENTRAL TAXI RANK/ JACK MINCER, TURN LEFT INTO TWIST, TURN RIGHT INTO CLARENDEN PLACE, PROCEED TO LOUIS BOTHA AVENUE, LEFT INTO HOUGHTON DRIVE INTO JOE SLOVO DRIVE, TURN RIGHT INTO NEWTON ROAD, TURN LEFT WEST STREET, PROCEED STRAIGHT INTO CENTRAL STREET. TURN RIGHT INTO PRETORIA STREET VIA OAKLANDS, LEFT INTO KRUGER STREET, TURN LEFT INTO ATHOL OAKLANDS ROADS VIA BERNAM, TURN LEFT INTO CENTRAL AVENUE, TURN RIGHT INTO RIVONIA ROAD. LEFT INTO SANDTON TAXI RANK, BACK INTO RIVONIA ROAD, TURN LEFT INTO GRAYSTON DRIVE, TURN RIGHT INTO 11TH STREET IN BENMORE. VIA PARKMORE BUS AND TAXI TERMINAL , PROCEED TO PARKMORE GARDERNS, TURN RIGHT INTO OLYMPIA AVENUE, PROCEED INTO COLERAINE DRIVE TURN LEFT INTO BALLYCLARE DRIVE, RIGHT INTO RIVER CLUB SHOPPING CETRE, LFET INTO COLERAINE DRIVE, TURN LEFT INTO SUMMIT DRIVE INTO RIVERSIDE SHOPING CENTRE, BACK INTO BRYNSTON DRIVE, BACK INTO SUMMIT DRIVE VIA MORNING SHOPPING CENTRE, PROCEED TO MORNING SIDE MANOR, BACK INTO RIVONIA ROAD, RIGHT INTO RIVONIA BOULERVARD, LEFT INTO 12TH STREET, PETER VALE BACK INTO RIVONIA ROAD, LEFT INTO WITKOPEN, R564, LEFT INTO CAMBRIDGE BUSINESS PARK. INTO CAMBRIDGE ROAD INTO PETER VALE, TURN RIGHT INTO PAULSHOF PROCEED TO UMHLANGA AVENUE, LEFT INTO WITKOPEN ROAD(R564), LEFT INTO RIVONIA ROAD, PROCEED TO LEEUKOP GOLF COURSE.RETURN TO LEEUKOP ROAD INTO THE SHOPPING CENTER, INTO RIVONIA ROAD, LEFT INTO WITKOPEN, LEFT INTO NANYUKI ROAD INT SUNNINGHILL BUSINNES PARK, BACK INTO NANYUKI ROAD INTO BOLLING AVENUE, INTO GALOR MANOR, RIGHT INTO GALOR MANOR SHOPPING CENTER, BACK INTO BOLLING ROAD, STRAIGHT INTO KRAMER VILLE CBD AREA, PROCEED TO CATHRINE STREET, INTO 5TH STREET TAXI RANK IN SANDTON.
- 7.1.1.3. ALEXANDRA MAIN TAXI RANK @ 15TH AVENUE (Origin), MIDRAND MAIN TAXI RANK @ HALFWAY HOUSE (Destination) - GPCOJATA0337(1001KI1001KN00051475)FROM ALEXANDRA MAIN TAXI RANK @ 15TH AVENUE, RIGHT INTO ROOSEVELDT STREET, RIGHT INTO WATT STREET, INTO PAN AFRICA TAXI RANK, LEFT INTO 3RD STREET, RIGHT INTO WATT STREET, RIGHT INTO PRETORIA MAIN ROAD, VIA KELVIN, LEFT INTO ALLANDALE ROAD, RIGHT INTO PRETORIA MAIN ROAD, RIGHT INTO PRETORIA MAIN STREET AT MIDRAND MAIN TAXI RANK (OFF-LOAD), BACK TO MAIN STREET, RIGHT INTO OLD PRETORIA ROAD, RIGHT INTO GRAND CENTRAL (OFF-LOAD PASSENGERS), BACK TO PRETORIA MAIN ROAD, LEFT INTO COOPERATE PARK, BACK TO MAIN PRETORIA ROAD, INTO COOPERATE PARK NORTH, RETURN TO MAIN PRETORIA ROAD, RIGHT INTO OLIFANTS ROAD, LEFT INTO LEVER ROAD IN NOORDWYK, LEFT INTO VODA WORLD, LEFT INTO LE ROUX AVENUE, PROCEED TO CRESWALD STREET, PROCEED TO MIDWAY SHOPPING CENTRE, PROCEED VORNA VALLEY, BACK TO LEVER ROAD, INTO LE ROUX TO HALFWAY HOUSE MAIN TAXI RANK IN MIDRAND.

RETURN JOURNEY: AS DESCRIBED ABOVE IN REVERSE.

- 7.1.1.4. ALEXANDRA MAIN TAXI RANK @ 15TH AVENUE (Origin), ALEXANDRA LOCAL OPERATIONS (Destination) -GPCOJATA0327(1001KI1001L900051483)FROM ALEXANDRA MAIN TAXI RANK AT 15TH AVENUE ALEXANDRA VIA THE FOLLOWING ROUTES TO PAN AFRICA: SELBOURNE STREET, INTO JOE NHLANHLA STREET, VASCO DA GAM, MALBORO, ROOSEVELT, EASTBANK, TSUTSUMANI VILLAGE AND LONDON ROAD, AND BACK INTO THE RANK AT 15TH AVENUE RANK, IN REVERSE.
- 7.1.1.5. JOHANNESBURG PARK CENTRAL TAXI RANK/JACK MINCER (Origin), SANDTON MAIN TAXI RANK @ 5TH STREET (Destination) - GPCOJATA0329(1001KS1001KU00051458)FROM JOHANNESBURG PARK CENTRAL TAXI RANK, LEFT INTO TWIST STREET, RIGHT CLARENDON PLACE, PROCEED TO LOUIS BOTHA, LEFT HOUGHTON DRIVE, PROCEED TO JOE SLOVO DRIVE TURN INTO RIGHT 2ND STREET, LEFT INTO WEST STREET, PROCEED INTO CENTRAL STREET, RIGHT INTO KRUGER STREET, LEFT INTO ATHOL OAKLANDS, VIA BERNAM, LEFT INTO CORLETT DRIVE, RIGHT INTO RUDD, VIA ILLOVO, INTO RIVONIA ROAD, LEFT INTO WITKOPPEN, INTO CAMBRIDGE ROAD IN PETERVALE. BACK TO SANDTON MAIN TAXI RANK AT 5TH STREET AND BACK IN THE SAME ROUTE IN REVERSE.
- 7.1.1.6. ALEXANDRA MAIN TAXI RANK @ 15TH AVENUE (Origin), SANDTON MAIN TAXI RANK @ 5TH STREET (Destination) - GPCOJATA0331(1001KI1001KU00051436)FROM ALEXANDRA MAIN TAXI RANK @ 15TH AVENUE, TURN RIGHT INTO ROOSEVELDT, RIGHT INTO WATT STREET, INTO PAN AFRICA TAXI RANK, LEFT INTO 3RD STREET, TURN RIGHT INTO WATT STREET, LEFT INTO MAIN PRETORIA ROAD, TURN RIGHT ARKWRITE ROAD, PROCEED TO GRAYSTON DRIVE, TURN LEFT INTO KATHERINE STREET, TURN RIGHT INTO 5TH STREET TAXI RANK, LEFT INTO RIVONIA ROAD, TURN LEFT INTO WEST STREET, LEFT INTO GRAYSTON DRIVE, TURN RIGHT INTO 11TH AVENUE IN BENMORE, PROCEED INTO PARKMORE BUS TAXI TERMINALS, PROCEED TO PARKMORE GARDEN, TURN RIGHT INTO OLYMPIA AVENUE, PROCEED INTO CALORAIN DRIVE, TURN LEFT

INTO BALLYCLARE DRIVE. RIGHT INTO RIVER CLUB SHOPPING CEBTRE. BACK INTO COLORANE DRIVE. LEFT INTO SUMMIT DRIVE, INTO BRYANSTON, TURN RIGHT INTO RIVERSIDE SHOPPING CENTRE, BACK INTO BRYNSTON DRIVE, INTO BRYNSTON SHOPPING CENTRE, BACK INTO BRYSTON DRIVE, INTO SUMMIT DIVE, INTO MORNING SIDE SHOPPING CENTRE, LEFT INTO RIVONIA ROAD VI AMORNING SIDE MANOR, INO RIVONIA BOULEVARD, BACK TO RIVONIA ROAD, LEFT INTO 12TH AVENUE, INTO PETERVALE SHOPPING CETRE, BACK INTO RIVONIA ROAD, LEFT INTO WITKOPEN ROAD, TURN RIGHT INTO PAULSHOF, BACK INTO WITKOPEN ROAD, TURN LEFT IN WILLIAM NICOL INOT MONTECASINO BOULEVARD, BACK IN WILLIAM NICOL DRIVE, VIA SLOWNS SHOPPING CENTER, BACK INTO WILLIAM NICOL, LEFT INTO KING FISHER STREET, PROCEED INTO DOUGLAS SHOPPING CENTRE, BACK INTO WILLIAM NICOL, LEFT INTO FOURWAY SHOPPING CENTRE, BACK INTO WILLIAM NICOL VIA FOURWAYS GARDEN VIA LONEHILL SHOPPING CENTRE, BACK INTO MAIN ROAD, LEFT INTO WITKOPEN, LEFT INTO SUNNINGHILL BUSINESS PARK, TURN BACK WITH NANYUKA STREET INTO BOWLING STREET INTO GALOR MANOR, INTO GALOR MANOR SHOPPING CENTRE, LEFT INTO KELVIN DRIVE, INTO WOODMEAD SHOPPING CENTRE, LEFT INTO MAIN PRETORIA ROAD, INTO GIBSON DRIVE, INTO BARKLEY SHOPPING CENTRE, INTO KELVIN SHOPPING CENTRE, BACK INTO MAIN PRETORIA, INTO WOODLANDS DRIVE, LEFT INTO BOWLING STREET, INTO KRAMERVILLE CBD AREA, INTO CATHRINE STREET, **RIGHT INTO 5TH STREET TAXI RANK**

RETURN WITH THE SAME ROUTE AS ABOVE IN REVERSE

1) AOGPGP0110901 2) LJ KHOZA 6408065366089 5	3) 149 DEWALL STREET, BRACKENDOWNS, EKURHULENI, 1448 ALEXANDRA TAXI ASSOCIATION	
4) not available New OL6)	5) 1 x 14 (Seating) Gazette Number: GPGWR294(NEW APPL) (30 Jun 2017)	

7.1.) Proposed List of Routes

7.1.1.) Minibus taxi-type service

7.1.1.1. ALEXANDRA MAIN TAXI RANK @ 15TH AVENUE (Origin), SANDTON MAIN TAXI RANK @ 5TH STREET (Destination) - GPCOJATA0331(1001KI1001KU00051436)FROM ALEXANDRA MAIN TAXI RANK @ 15TH AVENUE, TURN RIGHT INTO ROOSEVELDT, RIGHT INTO WATT STREET, INTO PAN AFRICA TAXI RANK, LEFT INTO 3RD STREET, TURN RIGHT INTO WATT STREET, LEFT INTO MAIN PRETORIA ROAD, TURN RIGHT ARKWRITE ROAD, PROCEED TO GRAYSTON DRIVE, TURN LEFT INTO KATHERINE STREET, TURN RIGHT INTO 5TH STREET TAXI RANK, LEFT INTO RIVONIA ROAD, TURN LEFT INTO WEST STREET, LEFT INTO GRAYSTON DRIVE, TURN RIGHT INTO 11TH AVENUE IN BENMORE, PROCEED INTO PARKMORE BUS TAXI TERMINALS, PROCEED TO PARKMORE GARDEN, TURN RIGHT INTO OLYMPIA AVENUE, PROCEED INTO CALORAIN DRIVE, TURN LEFT INTO BALLYCLARE DRIVE, RIGHT INTO RIVER CLUB SHOPPING CEBTRE, BACK INTO COLORANE DRIVE, LEFT INTO SUMMIT DRIVE, INTO BRYANSTON, TURN RIGHT INTO RIVERSIDE SHOPPING CENTRE, BACK INTO BRYNSTON DRIVE, INTO BRYNSTON SHOPPING CENTRE, BACK INTO BRYSTON DRIVE, INTO SUMMIT DIVE INTO MORNING SIDE SHOPPING CENTRE, LEFT INTO RIVONIA ROAD VI AMORNING SIDE MANOR, INO RIVONIA BOULEVARD, BACK TO RIVONIA ROAD, LEFT INTO 12TH AVENUE, INTO PETERVALE SHOPPING CETRE, BACK INTO RIVONIA ROAD, LEFT INTO WITKOPEN ROAD, TURN RIGHT INTO PAULSHOF, BACK INTO WITKOPEN ROAD, TURN LEFT IN WILLIAM NICOL INOT MONTECASINO BOULEVARD, BACK IN WILLIAM NICOL DRIVE, VIA SLOWNS SHOPPING CENTER, BACK INTO WILLIAM NICOL, LEFT INTO KING FISHER STREET, PROCEED INTO DOUGLAS SHOPPING CENTRE, BACK INTO WILLIAM NICOL, LEFT INTO FOURWAY SHOPPING CENTRE, BACK INTO WILLIAM NICOL VIA FOURWAYS GARDEN VIA LONEHILL SHOPPING CENTRE, BACK INTO MAIN ROAD, LEFT INTO WITKOPEN, LEFT INTO SUNNINGHILL BUSINESS PARK, TURN BACK WITH NANYUKA STREET INTO BOWLING STREET INTO GALOR MANOR, INTO GALOR MANOR SHOPPING CENTRE, LEFT INTO KELVIN DRIVE, INTO WOODMEAD SHOPPING CENTRE, LEFT INTO MAIN PRETORIA ROAD, INTO GIBSON DRIVE, INTO BARKLEY SHOPPING CENTRE, INTO KELVIN SHOPPING CENTRE, BACK INTO MAIN PRETORIA, INTO WOODLANDS DRIVE, LEFT INTO BOWLING STREET, INTO KRAMERVILLE CBD AREA, INTO CATHRINE STREET, **RIGHT INTO 5TH STREET TAXI RANK**

RETURN WITH THE SAME ROUTE AS ABOVE IN REVERSE

7.1.1.2. JOHANNESBURG PARK CENTRAL TAXI RANK/JACK MINCER (Origin), RANDBURG MAIN TAXI RANK @ HOMESTEAD ROAD (Destination) - GPCOJATA0325(1001KS1001L700051457)FROM JOHANNESBURG PARK CENTRAL TAXI RANK, LEFT INTO TWIST STREET PROCEED INTO EMPIRE ROAD, RIGHT INTO JAN SMUTS AVENUE, LEFT INTO RANDBURG TAXI RANK (OFF-LOAD), BACK INTO JAN SMUTS, RIGHT INTO HENDRICK VERWOERD DRIVE, LEFT INTO HOMESTEAD TAXI RANK (OFF-LOAD), BACK INTO HENDRICK VERWOERD INTO MAIN ROAD, TURN LEFT INTO WILLIAM NICOL, INTO SLOWNS SHOPPING CENTRE, BACK INTO WILLIAM NICOL, RIGHT INTO PETER PLACE, INTO HOMESTEAD TAXI RANK. RETURN WITH THE SAME ROUTE AS ABOVE

- 7.1.1.3. JOHANNESBURG PARK CENTRAL TAXI RANK/JACK MINCER (Origin), SANDTON MAIN TAXI RANK @ 5TH STREET (Destination) - GPCOJATA0329(1001KS1001KU00051458)FROM JOHANNESBURG PARK CENTRAL TAXI RANK, LEFT INTO TWIST STREET, RIGHT CLARENDON PLACE, PROCEED TO LOUIS BOTHA, LEFT HOUGHTON DRIVE, PROCEED TO JOE SLOVO DRIVE TURN INTO RIGHT 2ND STREET, LEFT INTO WEST STREET, PROCEED INTO CENTRAL STREET, RIGHT INTO KRUGER STREET, LEFT INTO ATHOL OAKLANDS, VIA BERNAM, LEFT INTO CORLETT DRIVE, RIGHT INTO RUDD, VIA ILLOVO, INTO RIVONIA ROAD, LEFT INTO WITKOPPEN, INTO CAMBRIDGE ROAD IN PETERVALE. BACK TO SANDTON MAIN TAXI RANK AT 5TH STREET AND BACK IN THE SAME ROUTE IN REVERSE.
- 7.1.1.4. ALEXANDRA MAIN TAXI RANK @ 15TH AVENUE (Origin), RANDBURG MAIN TAXI RANK @ HOMESTEAD AND HENDRICK VERWOERD DRIVE (Destination) - GPCOJATA0330(1001KI1001LA00051474)FROM 15TH AVENUE TAXI RANK, TURN RIGHT INTO ROOSEVELT, TURN RIGHT WATT STREET, INTO PAN AFRICA TAXI RANK, LEFT INTO 3RD STREET, RIGHT INTO WATT, LEFT INTO MAIN PRETORIA ROAD, TURN RIGHT ARKWRIGHT ROAD, PROCEED INTO KATHRINE STREET, PROCEED TO GRAYSTON DRIVE, TURN RIGHT INTO SANDTON DRIVE, TURN RIGHT INTO WILLIAM NICO, TURN LEFT REPUBLIC ROAD, TURN RIGHT JAN SMUTS AVENUE, LEFT INTO RANDBURG MALL TAXI RANK(OFF-LOAD & PICK- UP), LEFT INTO JAN SMUTS AVENUE, RIGHT INTO HENDRICK VERWOERD DRIVE, LEFT INTO HOMESTEAD TAXI RANK

RETURN: TURN LEFT INTO HENDRIK VERWORED DRIVE, RIGHT INTO PETER PLACE, LEFT INTO THE SHOPPING CENTER, RETURN TO HENDRIK VERWOERD DRIVE, LEFT INTO JAN SMUTS, RIGHT INTO RANBURG MALL TAXI RANK, PICK-UP, TRAVEL BACK WITH THE SAME ROUTE AS ABOVE.

7.1.1.5. RANDBURG MALL TAXI RANK @ JAN SMUTS & HENDRICK VERWOERD DRIVE (Origin), JOHANNESBURG PARK CENTRAL TAXI RANK/JACK MINCER (Destination) - GPCOJATA0340(1001L81001KS00051471)FROM RANDBURG MALL TAXI RANK AT JAN SMUTS AND HENDRICK VERWOERD AVENUES, TURN RIGHT INTO JAN SMUTS AVENUE, LEFT INTO WELLS AVENUE, PROCEED INTO MAIN AVENUE, RIGHT INTO 4TH AVENUE, PROCEED INTO 7TH AVENUE, LEFT INTO NEW TOWN AVENUE, VIA KILLARNEY, RIGHT INTO JOE SLOVO DRIVE, PROCEED INTO HOUGHTON DRIVE, RIGHT INTO LOUIS BOTHA AVENUE, TURN LEFT INTO CLAIM STREET, TURN RIGHT INTO PLEIN STREET INTO JACK MINCER/PARK CENTRAL TAXI RANK.

RETURN JOURNEY: LEFT INTO TWIST STREET, RIGHT INTO CLAREDON PLACE, THEN FOLLOW THE ROUTE AS ABOVE.

7.1.1.6. JOHANNESBURG PARK CENTRAL TAXI RANK/JACK MINCER (Origin), WATERFRONT/AVENTURA GOLF MAIN TAXI RANK (Destination) - GPCOJATA0318(1001KS1001L100051460)FROM JOHANNESBURG PARK CENTRAL TAXI RANK, LEFT INTO TWIST, PROCEED TO CLAREDON PLACE, PROCEED TO EMPIRE ROAD, RIGHT INTO JAN SMUTS, LEFT INTO REPUBLIC ROAD, LEFT INTO WATER FRONT SHOPPING CENTRE (AVENTURA GOLF MAIN TAXI RANK).

RETURN: THE SAME ROUTE IN REVERSE UP TO EMPIRE ROAD, RIGHT INTO CLAREDON PLACE, RIGHT INTO CLAIM STREET, RIGHT INTO PLEIN STREETINTO JACK MINCER TAXI RANK

7.1.1.7. JOHANNESBURG PARK CENTRAL TAXI RANK/JACK MINCER (Origin), BRYANSTON TEMPORARY ALLOCATED TAXI RANK (Destination) - GPCOJATA0317(1001KS1001L000051461)FROM JOHANNESBURG PARK CENTRAL TAXI RANK, TURN LEFT INTO TWIST STREET, INTO EMPIRE ROAD, RIGHT INTO JAN SMUTS AVENUE, RIGHT INTO WILLIAM NICOL HIGHWAY, INTO BRYANSTON SHOPPING CENTRE TEMPORARY ALLOCATED TAXI RANK AT CORNER HOBART ROAD AND WILLIAM NICOL HIGHWAY.

RETURN: INTO WILLIAM NICOL, VIA SILOWNS BACK INT WILLIAM NICOL, INTO JAN SMUTS, LEFT INTO EMPIRE, RIGHT INTO CLAIM STREET, AND RIGHT INTO PLEIN STREET INTO PARK CENTRAL.

7.1.1.8. JOHANNESBURG PARK CENTRAL TAXI RANK/JACK MINCER (Origin), FOURWAYS SHOPPING CENTRE MAIN TAXI RANK (Destination) - GPCOJATA0338(1001KS1001LE00051466)FROM JOHANNESBURG PARK CENTRAL TAXI RANK/ JACK MINCER, TURN LEFT INTO TWIST STREET, TURN RIGHT INTO CLAREDON PLACE, PROCEED TO LOUIS BOTHA AVENUE, TURN LEFT INTO HOUGHTON DRIVE, PROCEED TO JOE SLOVO DRIVE, INTO N1 NORTH , PROCEED TO BEN SCHOEMAN INTO ROODEPOORT HIGHWAY, TURN LEFT R511 WILLIAM NICOL DRIVE, TURN SLOWNS SHOPPING CENTER, BACK INTO WILLIAM NICOL, LEFT INTO KING FISCHER STREET, INTO DOUGLASDALE SHOPPING CENTRE, BACK INTO WILLIAM NICOL, TURN RIGHT INTO MONTE CASINO BULARVARD, INTO TAXI RANK AT MONTE CASINO (OFF-LOADING & PICK UP PASSENGERS), TURN LEFT INTO WITTENKOPEN ROAD, RIGHT INTO PINELOPE STREET, INTO FOURWAYS CROSSING SHOPPING CENTRE, LEFT INTO WILLIAM NICOL, INTO GRAIGAVON STREET, INTO FOURWAY SHOPPING CENTRE (OFF-LOADING PASSENGERS), PROCEED TO ROOS STREET, TURN RIGHT INTO URANIUM STREET, RIGHT INTO LONEHILL

BULAVARD INTO LONHILLE SHOPPING CENTRE, INTO TAXI LOADING BAY,

RETURN JOURNEY:

TURN RIGHT INTO LONEHILLE BOULEVARD, TURN LEFT INTO MAIN ROAD LEFT INTO ZINNIA ROAD INTO CASTLE KAYALAMI. BACK INTO MAIN ROAD. TURN RIGHT INTO WITKOPPEN ROAD, RIGHT INTO WILLIAM NICOL, AND LEFT INTO GRAIGAVON INTO FOURWAYS TAXI RANK. BACK TO JOHANNESBURG USING THE SAME ROUTE.

- 7.1.1.9. JOHANNESBURG PARK CENTRAL TAXI RANK/JACK MINCER (Origin), SANDTON MAIN TAXI RANK @ 5TH STREET (Destination) - GPCOJATA0328(1001KS1001KU00051467)FROM JOHANNESBURG PARK CENTRAL TAXI RANK/ JACK MINCER, TURN LEFT INTO TWIST, TURN RIGHT INTO CLARENDEN PLACE, PROCEED TO LOUIS BOTHA AVENUE, LEFT INTO HOUGHTON DRIVE INTO JOE SLOVO DRIVE, TURN RIGHT INTO NEWTON ROAD, TURN LEFT WEST STREET, PROCEED STRAIGHT INTO CENTRAL STREET. TURN RIGHT INTO PRETORIA STREET VIA OAKLANDS, LEFT INTO KRUGER STREET, TURN LEFT INTO ATHOL OAKLANDS ROADS VIA BERNAM, TURN LEFT INTO CENTRAL AVENUE, TURN RIGHT INTO RIVONIA ROAD. LEFT INTO SANDTON TAXI RANK, BACK INTO RIVONIA ROAD, TURN LEFT INTO GRAYSTON DRIVE, TURN RIGHT INTO 11TH STREET IN BENMORE. VIA PARKMORE BUS AND TAXI TERMINAL , PROCEED TO PARKMORE GARDERNS, TURN RIGHT INTO OLYMPIA AVENUE, PROCEED INTO COLERAINE DRIVE TURN LEFT INTO BALLYCLARE DRIVE, RIGHT INTO RIVER CLUB SHOPPING CETRE, LFET INTO COLERAINE DRIVE, TURN LEFT INTO SUMMIT DRIVE INTO RIVERSIDE SHOPING CENTRE, BACK INTO BRYNSTON DRIVE, BACK INTO SUMMIT DRIVE VIA MORNING SHOPPING CENTRE, PROCEED TO MORNING SIDE MANOR, BACK INTO RIVONIA ROAD, RIGHT INTO RIVONIA BOULERVARD, LEFT INTO 12TH STREET, PETER VALE BACK INTO RIVONIA ROAD, LEFT INTO WITKOPEN, R564, LEFT INTO CAMBRIDGE BUSINESS PARK, INTO CAMBRIDGE ROAD INTO PETER VALE, TURN RIGHT INTO PAULSHOF PROCEED TO UMHLANGA AVENUE, LEFT INTO WITKOPEN ROAD(R564), LEFT INTO RIVONIA ROAD. PROCEED TO LEEUKOP GOLF COURSE.RETURN TO LEEUKOP ROAD INTO THE SHOPPING CENTER, INTO RIVONIA ROAD, LEFT INTO WITKOPEN, LEFT INTO NANYUKI ROAD INT SUNNINGHILL BUSINNES PARK, BACK INTO NANYUKI ROAD INTO BOLLING AVENUE, INTO GALOR MANOR, RIGHT INTO GALOR MANOR SHOPPING CENTER, BACK INTO BOLLING ROAD, STRAIGHT INTO KRAMER VILLE CBD AREA, PROCEED TO CATHRINE STREET, INTO 5TH STREET TAXI RANK IN SANDTON.
- 7.1.1.1 ALEXANDRA MAIN TAXI RANK @ 15TH AVENUE (Origin), ALEXANDRA LOCAL OPERATIONS (Destination) -GPCOJATA0327(1001KI1001L900051483)FROM ALEXANDRA MAIN TAXI RANK AT 15TH AVENUE ALEXANDRA VIA THE FOLLOWING ROUTES TO PAN AFRICA: SELBOURNE STREET, INTO JOE NHLANHLA STREET, VASCO DA GAM, MALBORO, ROOSEVELT, EASTBANK, TSUTSUMANI VILLAGE AND LONDON ROAD, AND BACK INTO THE RANK AT 15TH AVENUE RANK, IN REVERSE.

1) AOGPGP0110911 2) LJ KHOZA 6408065366089 0	3) 149 DEWALL STREET, BRACKENDOWNS, EKURHULENI, 1448 ALEXANDRA TAXI ASSOCIATION		
4) not available New OL	5) 1 x 14 (Seating)		
6)	Gazette Number: GPGWR294(NEW APPL) (30 Jun 2017)		

7.1.) Proposed List of Routes

- 7.1.1.) Minibus taxi-type service
- 7.1.1.1. ALEXANDRA MAIN TAXI RANK @ 15TH AVENUE (Origin), ALEXANDRA LOCAL OPERATIONS (Destination) -GPCOJATA0327(1001KI1001L900051483)FROM ALEXANDRA MAIN TAXI RANK AT 15TH AVENUE ALEXANDRA VIA THE FOLLOWING ROUTES TO PAN AFRICA: SELBOURNE STREET, INTO JOE NHLANHLA STREET, VASCO DA GAM, MALBORO, ROOSEVELT, EASTBANK, TSUTSUMANI VILLAGE AND LONDON ROAD, AND BACK INTO THE RANK AT 15TH AVENUE RANK, IN REVERSE.
- 7.1.1.2. JOHANNESBURG PARK CENTRAL TAXI RANK/JACK MINCER (Origin), SANDTON MAIN TAXI RANK @ 5TH STREET (Destination) - GPCOJATA0328(1001KS1001KU00051467)FROM JOHANNESBURG PARK CENTRAL TAXI RANK/ JACK MINCER, TURN LEFT INTO TWIST, TURN RIGHT INTO CLARENDEN PLACE, PROCEED TO LOUIS BOTHA AVENUE, LEFT INTO HOUGHTON DRIVE INTO JOE SLOVO DRIVE, TURN RIGHT INTO NEWTON ROAD, TURN LEFT WEST STREET, PROCEED STRAIGHT INTO CENTRAL STREET. TURN RIGHT INTO PRETORIA STREET VIA OAKLANDS, LEFT INTO KRUGER STREET, TURN LEFT INTO ATHOL OAKLANDS ROADS VIA BERNAM, TURN LEFT INTO CENTRAL AVENUE, TURN RIGHT INTO RIVONIA ROAD. LEFT INTO SANDTON TAXI RANK, BACK INTO RIVONIA ROAD, TURN LEFT INTO GRAYSTON DRIVE, TURN RIGHT INTO 11TH STREET IN

BENMORE. VIA PARKMORE BUS AND TAXI TERMINAL, PROCEED TO PARKMORE GARDERNS, TURN RIGHT INTO OLYMPIA AVENUE, PROCEED INTO COLERAINE DRIVE TURN LEFT INTO BALLYCLARE DRIVE, RIGHT INTO RIVER CLUB SHOPPING CETRE, LFET INTO COLERAINE DRIVE, TURN LEFT INTO SUMMIT DRIVE INTO RIVERSIDE SHOPING CENTRE, BACK INTO BRYNSTON DRIVE, BACK INTO SUMMIT DRIVE VIA MORNING SHOPPING CENTRE, PROCEED TO MORNING SIDE MANOR, BACK INTO RIVONIA ROAD, RIGHT INTO RIVONIA BOULERVARD, LEFT INTO 12TH STREET, PETER VALE BACK INTO RIVONIA ROAD, LEFT INTO WITKOPEN, R564, LEFT INTO CAMBRIDGE BUSINESS PARK, INTO CAMBRIDGE ROAD INTO PETER VALE, TURN RIGHT INTO PAULSHOF PROCEED TO UMHLANGA AVENUE, LEFT INTO WITKOPEN ROAD(R564), LEFT INTO RIVONIA ROAD, PROCEED TO LEEUKOP GOLF COURSE.RETURN TO LEEUKOP ROAD INTO THE SHOPPING CENTER, INTO RIVONIA ROAD, LEFT INTO WITKOPEN, LEFT INTO MANYUKI ROAD INTO THE SHOPPING CENTER, INTO RIVONIA ROAD, LEFT INTO BOLLING AVENUE, INTO GALOR MANOR, RIGHT INTO GALOR MANOR SHOPPING CENTER, BACK INTO BOLLING ROAD, STRAIGHT INTO KRAMER VILLE CBD AREA, PROCEED TO CATHRINE STREET, INTO 5TH STREET TAXI RANK IN SANDTON.

7.1.1.3. JOHANNESBURG PARK CENTRAL TAXI RANK/JACK MINCER (Origin), FOURWAYS SHOPPING CENTRE MAIN TAXI RANK (Destination) - GPCOJATA0338(1001KS1001LE00051466)FROM JOHANNESBURG PARK CENTRAL TAXI RANK/ JACK MINCER, TURN LEFT INTO TWIST STREET, TURN RIGHT INTO CLAREDON PLACE, PROCEED TO LOUIS BOTHA AVENUE, TURN LEFT INTO HOUGHTON DRIVE, PROCEED TO JOE SLOVO DRIVE, INTO N1 NORTH , PROCEED TO BEN SCHOEMAN INTO ROODEPOORT HIGHWAY, TURN LEFT R511 WILLIAM NICOL DRIVE, TURN SLOWNS SHOPPING CENTER, BACK INTO WILLIAM NICOL, LEFT INTO KING FISCHER STREET, INTO DOUGLASDALE SHOPPING CENTRE, BACK INTO WILLIAM NICOL, TURN RIGHT INTO MONTE CASINO BULARVARD, INTO TAXI RANK AT MONTE CASINO (OFF-LOADING & PICK UP PASSENGERS), TURN LEFT INTO WITTENKOPEN ROAD, RIGHT INTO PINELOPE STREET, INTO FOURWAYS CROSSING SHOPPING CENTRE, LEFT INTO WILLIAM NICOL, INTO GRAIGAVON STREET, INTO FOURWAY SHOPPING CENTRE, DASSENGERS), PROCEED TO ROOS STREET, TURN RIGHT INTO URANIUM STREET, RIGHT INTO LONEHILL BULAVARD INTO LONHILLE SHOPPING CENTRE, INTO TAXI LOADING BAY,

RETURN JOURNEY:

TURN RIGHT INTO LONEHILLE BOULEVARD, TURN LEFT INTO MAIN ROAD LEFT INTO ZINNIA ROAD INTO CASTLE KAYALAMI. BACK INTO MAIN ROAD. TURN RIGHT INTO WITKOPPEN ROAD, RIGHT INTO WILLIAM NICOL, AND LEFT INTO GRAIGAVON INTO FOURWAYS TAXI RANK. BACK TO JOHANNESBURG USING THE SAME ROUTE.

7.1.1.4. JOHANNESBURG PARK CENTRAL TAXI RANK/JACK MINCER (Origin), BRYANSTON TEMPORARY ALLOCATED TAXI RANK (Destination) - GPCOJATA0317(1001KS1001L000051461)FROM JOHANNESBURG PARK CENTRAL TAXI RANK, TURN LEFT INTO TWIST STREET, INTO EMPIRE ROAD, RIGHT INTO JAN SMUTS AVENUE, RIGHT INTO WILLIAM NICOL HIGHWAY, INTO BRYANSTON SHOPPING CENTRE TEMPORARY ALLOCATED TAXI RANK AT CORNER HOBART ROAD AND WILLIAM NICOL HIGHWAY.

RETURN: INTO WILLIAM NICOL, VIA SILOWNS BACK INT WILLIAM NICOL, INTO JAN SMUTS, LEFT INTO EMPIRE, RIGHT INTO CLAIM STREET, AND RIGHT INTO PLEIN STREET INTO PARK CENTRAL.

7.1.1.5. JOHANNESBURG PARK CENTRAL TAXI RANK/JACK MINCER (Origin), WATERFRONT/AVENTURA GOLF MAIN TAXI RANK (Destination) - GPCOJATA0318(1001KS1001L100051460)FROM JOHANNESBURG PARK CENTRAL TAXI RANK, LEFT INTO TWIST, PROCEED TO CLAREDON PLACE, PROCEED TO EMPIRE ROAD, RIGHT INTO JAN SMUTS, LEFT INTO REPUBLIC ROAD, LEFT INTO WATER FRONT SHOPPING CENTRE (AVENTURA GOLF MAIN TAXI RANK).

RETURN: THE SAME ROUTE IN REVERSE UP TO EMPIRE ROAD, RIGHT INTO CLAREDON PLACE, RIGHT INTO CLAIM STREET, RIGHT INTO PLEIN STREETINTO JACK MINCER TAXI RANK

7.1.1.6. RANDBURG MALL TAXI RANK @ JAN SMUTS & HENDRICK VERWOERD DRIVE (Origin), JOHANNESBURG PARK CENTRAL TAXI RANK/JACK MINCER (Destination) - GPCOJATA0340(1001L81001KS00051471)FROM RANDBURG MALL TAXI RANK AT JAN SMUTS AND HENDRICK VERWOERD AVENUES, TURN RIGHT INTO JAN SMUTS AVENUE, LEFT INTO WELLS AVENUE, PROCEED INTO MAIN AVENUE, RIGHT INTO 4TH AVENUE, PROCEED INTO 7TH AVENUE, LEFT INTO NEW TOWN AVENUE, VIA KILLARNEY, RIGHT INTO JOE SLOVO DRIVE, PROCEED INTO HOUGHTON DRIVE, RIGHT INTO LOUIS BOTHA AVENUE, TURN LEFT INTO CLAIM STREET, TURN RIGHT INTO PLEIN STREET INTO JACK MINCER/PARK CENTRAL TAXI RANK.

RETURN JOURNEY: LEFT INTO TWIST STREET, RIGHT INTO CLAREDON PLACE, THEN FOLLOW THE ROUTE AS ABOVE.

7.1.1.7. ALEXANDRA MAIN TAXI RANK @ 15TH AVENUE (Origin), RANDBURG MAIN TAXI RANK @ HOMESTEAD AND HENDRICK VERWOERD DRIVE (Destination) - GPCOJATA0330(1001KI1001LA00051474)FROM 15TH AVENUE TAXI RANK, TURN RIGHT INTO ROOSEVELT, TURN RIGHT WATT STREET, INTO PAN AFRICA TAXI RANK, LEFT INTO 3RD STREET, RIGHT INTO WATT, LEFT INTO MAIN PRETORIA ROAD, TURN RIGHT ARKWRIGHT ROAD, PROCEED INTO KATHRINE STREET, PROCEED TO GRAYSTON DRIVE, TURN RIGHT INTO SANDTON DRIVE, TURN RIGHT INTO WILLIAM NICO, TURN LEFT REPUBLIC ROAD, TURN RIGHT JAN SMUTS AVENUE, LEFT INTO RANDBURG MALL TAXI RANK(OFF-LOAD & PICK- UP), LEFT INTO JAN SMUTS AVENUE, RIGHT INTO HENDRICK VERWOERD DRIVE, LEFT INTO HOMESTEAD TAXI RANK

RETURN: TURN LEFT INTO HENDRIK VERWORED DRIVE, RIGHT INTO PETER PLACE, LEFT INTO THE SHOPPING CENTER, RETURN TO HENDRIK VERWOERD DRIVE, LEFT INTO JAN SMUTS, RIGHT INTO RANBURG MALL TAXI RANK, PICK-UP, TRAVEL BACK WITH THE SAME ROUTE AS ABOVE.

- 7.1.1.8. JOHANNESBURG PARK CENTRAL TAXI RANK/JACK MINCER (Origin), RANDBURG MAIN TAXI RANK @ HOMESTEAD ROAD (Destination) - GPCOJATA0325(1001KS1001L700051457)FROM JOHANNESBURG PARK CENTRAL TAXI RANK, LEFT INTO TWIST STREET PROCEED INTO EMPIRE ROAD, RIGHT INTO JAN SMUTS AVENUE, LEFT INTO RANDBURG TAXI RANK (OFF-LOAD), BACK INTO JAN SMUTS, RIGHT INTO HENDRICK VERWOERD DRIVE, LEFT INTO HOMESTEAD TAXI RANK (OFF-LOAD), BACK INTO HENDRICK VERWOERD INTO MAIN ROAD, TURN LEFT INTO WILLIAM NICOL, INTO SLOWNS SHOPPING CENTRE, BACK INTO WILLIAM NICOL, RIGHT INTO PETER PLACE, INTO HOMESTEAD TAXI RANK. RETURN WITH THE SAME ROUTE AS ABOVE
- 7.1.1.9. JOHANNESBURG PARK CENTRAL TAXI RANK/JACK MINCER (Origin), SANDTON MAIN TAXI RANK @ 5TH STREET (Destination) - GPCOJATA0329(1001KS1001KU00051458)FROM JOHANNESBURG PARK CENTRAL TAXI RANK, LEFT INTO TWIST STREET, RIGHT CLARENDON PLACE, PROCEED TO LOUIS BOTHA, LEFT HOUGHTON DRIVE, PROCEED TO JOE SLOVO DRIVE TURN INTO RIGHT 2ND STREET, LEFT INTO WEST STREET, PROCEED INTO CENTRAL STREET, RIGHT INTO KRUGER STREET, LEFT INTO ATHOL OAKLANDS, VIA BERNAM, LEFT INTO CORLETT DRIVE, RIGHT INTO RUDD, VIA ILLOVO, INTO RIVONIA ROAD, LEFT INTO WITKOPPEN, INTO CAMBRIDGE ROAD IN PETERVALE. BACK TO SANDTON MAIN TAXI RANK AT 5TH STREET AND BACK IN THE SAME ROUTE IN REVERSE.
- 7.1.1.1 ALEXANDRA MAIN TAXI RANK @ 15TH AVENUE (Origin), SANDTON MAIN TAXI RANK @ 5TH STREET (Destination) - GPCOJATA0331(1001KI1001KU00051436)FROM ALEXANDRA MAIN TAXI RANK @ 15TH AVENUE, TURN RIGHT INTO ROOSEVELDT, RIGHT INTO WATT STREET, INTO PAN AFRICA TAXI RANK, LEFT INTO 3RD STREET, TURN RIGHT INTO WATT STREET, LEFT INTO MAIN PRETORIA ROAD, TURN RIGHT ARKWRITE ROAD, PROCEED TO GRAYSTON DRIVE, TURN LEFT INTO KATHERINE STREET, TURN RIGHT INTO 5TH STREET TAXI RANK, LEFT INTO RIVONIA ROAD, TURN LEFT INTO WEST STREET, LEFT INTO GRAYSTON DRIVE, TURN RIGHT INTO 11TH AVENUE IN BENMORE, PROCEED INTO PARKMORE BUS TAXI TERMINALS, PROCEED TO PARKMORE GARDEN, TURN RIGHT INTO OLYMPIA AVENUE, PROCEED INTO CALORAIN DRIVE, TURN LEFT INTO BALLYCLARE DRIVE, RIGHT INTO RIVER CLUB SHOPPING CEBTRE, BACK INTO COLORANE DRIVE, LEFT INTO SUMMIT DRIVE, INTO BRYANSTON, TURN RIGHT INTO RIVERSIDE SHOPPING CENTRE, BACK INTO BRYNSTON DRIVE, INTO BRYNSTON SHOPPING CENTRE, BACK INTO BRYSTON DRIVE, INTO SUMMIT DIVE INTO MORNING SIDE SHOPPING CENTRE, LEFT INTO RIVONIA ROAD VI AMORNING SIDE MANOR, INO RIVONIA BOULEVARD, BACK TO RIVONIA ROAD, LEFT INTO 12TH AVENUE, INTO PETERVALE SHOPPING CETRE, BACK INTO RIVONIA ROAD, LEFT INTO WITKOPEN ROAD, TURN RIGHT INTO PAULSHOF, BACK INTO WITKOPEN ROAD, TURN LEFT IN WILLIAM NICOL INOT MONTECASINO BOULEVARD, BACK IN WILLIAM NICOL DRIVE, VIA SLOWNS SHOPPING CENTER, BACK INTO WILLIAM NICOL, LEFT INTO KING FISHER STREET, PROCEED INTO DOUGLAS SHOPPING CENTRE, BACK INTO WILLIAM NICOL, LEFT INTO FOURWAY SHOPPING CENTRE, BACK INTO WILLIAM NICOL VIA FOURWAYS GARDEN VIA LONEHILL SHOPPING CENTRE, BACK INTO MAIN ROAD, LEFT INTO WITKOPEN, LEFT INTO SUNNINGHILL BUSINESS PARK, TURN BACK WITH NANYUKA STREET INTO BOWLING STREET INTO GALOR MANOR, INTO GALOR MANOR SHOPPING CENTRE, LEFT INTO KELVIN DRIVE, INTO WOODMEAD SHOPPING CENTRE, LEFT INTO MAIN PRETORIA ROAD, INTO GIBSON DRIVE, INTO BARKLEY SHOPPING CENTRE, INTO KELVIN SHOPPING CENTRE, BACK INTO MAIN PRETORIA, INTO WOODLANDS DRIVE, LEFT INTO BOWLING STREET, INTO KRAMERVILLE CBD AREA, INTO CATHRINE STREET, **RIGHT INTO 5TH STREET TAXI RANK**

RETURN WITH THE SAME ROUTE AS ABOVE IN REVERSE

1) AOGPGP0110970 2) DF MANNDE 6110050366088 0 3) 69-17TH AVENUE, ALEXANDRA TOWNSHIP, GAUTENG, 2090 ALEXANDRA TAXI ASSOCIATION

4) not available New OL

6)

5) 1 x 14 (Seating) Gazette Number: GPGWR294(NEW APPL) (30 Jun 2017)

- 7.1.) Proposed List of Routes
- 7.1.1.) Minibus taxi-type service
- 7.1.1.1. ALEXANDRA MAIN TAXI RANK @ 15TH AVENUE (Origin), SANDTON MAIN TAXI RANK @ 5TH STREET (Destination) - GPCOJATA0331(1001KI1001KU00051436)FROM ALEXANDRA MAIN TAXI RANK @ 15TH AVENUE, TURN RIGHT INTO ROOSEVELDT, RIGHT INTO WATT STREET, INTO PAN AFRICA TAXI RANK, LEFT INTO 3RD STREET, TURN RIGHT INTO WATT STREET, LEFT INTO MAIN PRETORIA ROAD, TURN RIGHT ARKWRITE ROAD, PROCEED TO GRAYSTON DRIVE, TURN LEFT INTO KATHERINE STREET, TURN RIGHT INTO 5TH STREET TAXI RANK, LEFT INTO RIVONIA ROAD, TURN LEFT INTO WEST STREET, LEFT INTO GRAYSTON DRIVE, TURN RIGHT INTO 11TH AVENUE IN BENMORE, PROCEED INTO PARKMORE BUS TAXI TERMINALS, PROCEED TO PARKMORE GARDEN, TURN RIGHT INTO OLYMPIA AVENUE, PROCEED INTO CALORAIN DRIVE, TURN LEFT INTO BALLYCLARE DRIVE, RIGHT INTO RIVER CLUB SHOPPING CEBTRE, BACK INTO COLORANE DRIVE, LEFT INTO SUMMIT DRIVE, INTO BRYANSTON, TURN RIGHT INTO RIVERSIDE SHOPPING CENTRE, BACK INTO BRYNSTON DRIVE, INTO BRYNSTON SHOPPING CENTRE, BACK INTO BRYSTON DRIVE, INTO SUMMIT DIVE. INTO MORNING SIDE SHOPPING CENTRE, LEFT INTO RIVONIA ROAD VI AMORNING SIDE MANOR, INO RIVONIA BOULEVARD, BACK TO RIVONIA ROAD, LEFT INTO 12TH AVENUE, INTO PETERVALE SHOPPING CETRE, BACK INTO RIVONIA ROAD, LEFT INTO WITKOPEN ROAD, TURN RIGHT INTO PAULSHOF, BACK INTO WITKOPEN ROAD, TURN LEFT IN WILLIAM NICOL INOT MONTECASINO BOULEVARD, BACK IN WILLIAM NICOL DRIVE, VIA SLOWNS SHOPPING CENTER, BACK INTO WILLIAM NICOL, LEFT INTO KING FISHER STREET, PROCEED INTO DOUGLAS SHOPPING CENTRE, BACK INTO WILLIAM NICOL, LEFT INTO FOURWAY SHOPPING CENTRE, BACK INTO WILLIAM NICOL VIA FOURWAYS GARDEN VIA LONEHILL SHOPPING CENTRE, BACK INTO MAIN ROAD, LEFT INTO WITKOPEN, LEFT INTO SUNNINGHILL BUSINESS PARK, TURN BACK WITH NANYUKA STREET INTO BOWLING STREET INTO GALOR MANOR, INTO GALOR MANOR SHOPPING CENTRE, LEFT INTO KELVIN DRIVE, INTO WOODMEAD SHOPPING CENTRE, LEFT INTO MAIN PRETORIA ROAD, INTO GIBSON DRIVE, INTO BARKLEY SHOPPING CENTRE, INTO KELVIN SHOPPING CENTRE, BACK INTO MAIN PRETORIA, INTO WOODLANDS DRIVE, LEFT INTO BOWLING STREET, INTO KRAMERVILLE CBD AREA, INTO CATHRINE STREET, RIGHT INTO 5TH STREET TAXI RANK

RETURN WITH THE SAME ROUTE AS ABOVE IN REVERSE

- 7.1.1.2. ALEXANDRA MAIN TAXI RANK @ 15TH AVENUE (Origin), CRADOCK MAIN TAXI RANK IN ROSEBANK (Destination) - GPCOJATA0320(1001KI1001L200051480)FROM ALEXANDRA MAIN TAXI RANK AT 15TH AVENUE, TURN RIGHT INTO ROOSEVELDT, RIGHT INTO WATT STREET, INTO PAN AFRICA TAXI RANK, LEFT INTO 3RD STREET, RIGHT INTO WATT STREET, LEFT INTO MAIN PRETORIA STREET, PROCEED IN LOUIS BOTHA AVENUE, RIGHT INTO CORLETTE DRIVE, LEFT INTO OXFORD ROAD, RIGHT INTO JELLICO STREET, LEFT INTO JAN SMUTS AVENUE, LEFT INTO BOLTON DRIVE, LEFT INTO OXFORD ROAD, TURN LEFT INTO BIERMAN ROAD, RIGHT INTO CRADOCK TAXI RANK IN ROSEBANK AND RETURN SAME ROUTE IN REVERSE.
- 7.1.1.3. ALEXANDRA MAIN TAXI RANK @ 15TH AVENUE (Origin), CRAIGHALL PARK TEMPORARY ALLOCATED TAXI RANK (Destination) - GPCOJATA0316(1001KI1001KZ00051482)FROM ALEXANDRA MAIN TAXI RANK AT 15TH AVENUE, TURN RIGHT ROOSEVELT, RIGHT INTO WATT STREET,INTO PAN AFRICA TAXI RANK, LEFT INT 3RD STREET TURN RIGHT INTO WATT STREET, LEFT INTO PRETORIA MAIN ROAD, PROCEED TO LOUIS BOTHA AVENUE, TURN RIGHT INTO CORLETT DRIVE, TURN LEFT INTO OXFORD, TURN RIGHT INTO JELLICOE, TURN RIGHT INTO JAN SMUTS AVENUE, TURN LEFT INTO CORNRAD DRIVE, TURN LEFT INTO BARKSTON, TURN BACK AT THE PINEGORIE POST OFFICE INTO CORNARD DRIVE, TURN LEFT INTO JAN SMUTS AVENUE, TURN LEFT INTO RANDBURG TAXI MALL.

RETURN JOURNEY: RIGHT INTO JAN SMUTS, LEFT INTO BOMBAS STREET, LEFT INTO OXFORD ROAD, RIGHT INTO CORLETT DRIVE, LEFT INTO LOUIS BOTHA AVENUE, INTO MAIN PRETORIA ROAD, LEFT INTO WATT STREET VIA PAN AFRICA TAXI RANK, LEFT INTO 2ND STREET INTO SELBOURNE, LEFT INTO 12TH AVENUE, RIGHT INTO SELBOURNE NORTH, RIGHT INTO 15TH AVENUE, LEFT INTO SELBOURNE RIGHT INTO 18TH AVENUE, LEFT INTO ROOSEVELDT, VIA EASTBANK, VIA FAR EASTBANK, RIGHT INTO EASTBANK DRIVE, LEFT INTO SOUTH AFRICA, INTO TSUTSUMANI VILLAGE, TRAVEL BACK USING SAME ROUTE TO 15TH AVENUE TAXI RANK

- 7.1.1.4. ALEXANDRA MAIN TAXI RANK @ 15TH AVENUE (Origin), ALEXANDRA LOCAL OPERATIONS (Destination) -GPCOJATA0327(1001KI1001L900051483)FROM ALEXANDRA MAIN TAXI RANK AT 15TH AVENUE ALEXANDRA VIA THE FOLLOWING ROUTES TO PAN AFRICA: SELBOURNE STREET, INTO JOE NHLANHLA STREET, VASCO DA GAM, MALBORO, ROOSEVELT, EASTBANK, TSUTSUMANI VILLAGE AND LONDON ROAD, AND BACK INTO THE RANK AT 15TH AVENUE RANK, IN REVERSE.
- 7.1.1.5. ALEXANDRA MAIN TAXI RANK @ 15TH AVENUE (Origin), RANDBURG MAIN TAXI RANK @ HOMESTEAD AND

HENDRICK VERWOERD DRIVE (Destination) - GPCOJATA0330(1001KI1001LA00051474)FROM 15TH AVENUE TAXI RANK, TURN RIGHT INTO ROOSEVELT, TURN RIGHT WATT STREET, INTO PAN AFRICA TAXI RANK, LEFT INTO 3RD STREET, RIGHT INTO WATT, LEFT INTO MAIN PRETORIA ROAD, TURN RIGHT ARKWRIGHT ROAD, PROCEED INTO KATHRINE STREET, PROCEED TO GRAYSTON DRIVE, TURN RIGHT INTO SANDTON DRIVE, TURN RIGHT INTO WILLIAM NICO, TURN LEFT REPUBLIC ROAD, TURN RIGHT JAN SMUTS AVENUE, LEFT INTO RANDBURG MALL TAXI RANK(OFF-LOAD & PICK- UP), LEFT INTO JAN SMUTS AVENUE, RIGHT INTO HENDRICK VERWOERD DRIVE, LEFT INTO HOMESTEAD TAXI RANK

RETURN: TURN LEFT INTO HENDRIK VERWORED DRIVE, RIGHT INTO PETER PLACE, LEFT INTO THE SHOPPING CENTER, RETURN TO HENDRIK VERWOERD DRIVE, LEFT INTO JAN SMUTS, RIGHT INTO RANBURG MALL TAXI RANK, PICK-UP, TRAVEL BACK WITH THE SAME ROUTE AS ABOVE.

 AOGPGP0110970 2) DF MANNDE 6110050366088 5 4) not available New OL 	 3) 69-17TH AVENUE, ALEXANDRA TOWNSHIP, GAUTENG, 2090 ALEXANDRA TAXI ASSOCIATION 5) 1 x 14 (Seating)
6)	Gazette Number: GPGWR294(NEW APPL) (30 Jun 2017)

- 7.1.) Proposed List of Routes
- 7.1.1.) Minibus taxi-type service
- 7.1.1.1. ALEXANDRA MAIN TAXI RANK @ 15TH AVENUE (Origin), RANDBURG MAIN TAXI RANK @ HOMESTEAD AND HENDRICK VERWOERD DRIVE (Destination) - GPCOJATA0330(1001KI1001LA00051474)FROM 15TH AVENUE TAXI RANK, TURN RIGHT INTO ROOSEVELT, TURN RIGHT WATT STREET, INTO PAN AFRICA TAXI RANK, LEFT INTO 3RD STREET, RIGHT INTO WATT, LEFT INTO MAIN PRETORIA ROAD, TURN RIGHT ARKWRIGHT ROAD, PROCEED INTO KATHRINE STREET, PROCEED TO GRAYSTON DRIVE, TURN RIGHT INTO SANDTON DRIVE, TURN RIGHT INTO WILLIAM NICO, TURN LEFT REPUBLIC ROAD, TURN RIGHT JAN SMUTS AVENUE, LEFT INTO RANDBURG MALL TAXI RANK(OFF-LOAD & PICK- UP), LEFT INTO JAN SMUTS AVENUE, RIGHT INTO HENDRICK VERWOERD DRIVE, LEFT INTO HOMESTEAD TAXI RANK

RETURN: TURN LEFT INTO HENDRIK VERWORED DRIVE, RIGHT INTO PETER PLACE, LEFT INTO THE SHOPPING CENTER, RETURN TO HENDRIK VERWOERD DRIVE, LEFT INTO JAN SMUTS, RIGHT INTO RANBURG MALL TAXI RANK, PICK-UP, TRAVEL BACK WITH THE SAME ROUTE AS ABOVE.

- 7.1.1.2. ALEXANDRA MAIN TAXI RANK @ 15TH AVENUE (Origin), ALEXANDRA LOCAL OPERATIONS (Destination) -GPCOJATA0327(1001KI1001L900051483)FROM ALEXANDRA MAIN TAXI RANK AT 15TH AVENUE ALEXANDRA VIA THE FOLLOWING ROUTES TO PAN AFRICA: SELBOURNE STREET, INTO JOE NHLANHLA STREET, VASCO DA GAM, MALBORO, ROOSEVELT, EASTBANK, TSUTSUMANI VILLAGE AND LONDON ROAD, AND BACK INTO THE RANK AT 15TH AVENUE RANK, IN REVERSE.
- 7.1.1.3. ALEXANDRA MAIN TAXI RANK @ 15TH AVENUE (Origin), KILLARNEY TEMPORARY ALLOCATED TAXI RANK @KILLARNEY AVENUE AND 3RD STREET (Destination) - GPCOJATA0315(1001KI1001KY00051492)FROM ALEXANDRA MAIN TAXI RANK AT 15TH AVENUE, TURN RIGHT INTO ROOSEVELDT, RIGHT INTO WATT STREET, INTO PAN AFRICA TAXI RANK, LEFT INTO 3RD STREET, RIGHT INTO WATT STREET, LEFT INTO MAIN PRETORIA ROAD, PROCEED TO LOUIS BOTHA AVENUE, RIGHT INTO CORLETT DRIVE, LEFT INTO SCOTT STREET, PROCEED TO ATHOL OAKLANDS STREET, RIGHT INTO KRUGER STREEET, RIGHT INTO 17TH STREET, LEFT INTO CENTRE STREET, RIGHT INTO RIVIERA ROAD, LEFT INTO KILLARNEY AVENUE, INTO 3RD STREET AVENUE TAXI RANK.

RETURN JOURNEY: INTO 3TH STREET, INTO KILLARNEY AVENUE INTO 5TH STREET, BECOMES THE SAME AS ABOVE UP TO PAN AFRICA TAXI RANK. OFF-LOAD PASSENGERS THEN TURN LEFT IN 2ND STREET, RIGHT INTO SELBOURNE, LEFT INTO 12TH AVENUE, RIGHT INTO SELBOURNE NORTH, RIGHT INTO 15TH AVENUE, LEFT INTO SELBOURNE, RIGHT INTO 18TH AVENUE, LEFT INTO ROOSEVELDT, RIGHT INTO FAR EASTBANK DRIVE, LEFT INTO SA AVENUE, RIGHT INTO SA CRESCENT INTO TSUTSUNAMI VILLAGE AND RETURN TO 15TH AVENUE TAXI RANK.

7.1.1.4. JOHANNESBURG JACK MINCER TAXI RANK (Origin), Cresta Mall (Beyers Naude Street) (Destination) -GPCOJ(ATA)0348(1001YI1000EL00123462)FROM 15TH AVENUE TAXI RANK, LOAD, PROCEED INTO ROOSEVELT STREET, PROCEED INTO WATT STREET, PROCEED INTO PAN AFRICA TAXI RANK, PROCEED INTO OLD MAIN PRETORIA ROAD, PROCEED INTO LOUIS BOTHA AVENUE, TURN RIGHT INTO CORLETT DRIVE, TURN LEFT INTO OXFORD ROAD, TURN RIGHT INTO JILICOE DRIVE, TURN LEFT INTO JAN SMUTS AVENUE, TURN RIGHT INTO 7TH AVENUE, PROCEED PASS PARKHURST INTO TANA ROAD, TURN RIGHT INTO LINDEN ROAD,

PROCEED INTO 3RD AVENUE, PROCEED AND PASS LINDEN, PROCEED INTO REPUBLIC ROAD, TURN LEFT INTO CRESTA SHOPPING CENTER PARKING AND RETURN

- 7.1.1.5. ALEXANDRA MAIN TAXI RANK @ 15TH AVENUE (Origin), CRADOCK MAIN TAXI RANK IN ROSEBANK (Destination) - GPCOJATA0320(1001KI1001L200051480)FROM ALEXANDRA MAIN TAXI RANK AT 15TH AVENUE, TURN RIGHT INTO ROOSEVELDT, RIGHT INTO WATT STREET, INTO PAN AFRICA TAXI RANK, LEFT INTO 3RD STREET, RIGHT INTO WATT STREET, LEFT INTO MAIN PRETORIA STREET, PROCEED IN LOUIS BOTHA AVENUE, RIGHT INTO CORLETTE DRIVE, LEFT INTO OXFORD ROAD, RIGHT INTO JELLICO STREET, LEFT INTO JAN SMUTS AVENUE, LEFT INTO BOLTON DRIVE, LEFT INTO OXFORD ROAD, TURN LEFT INTO BIERMAN ROAD, RIGHT INTO CRADOCK TAXI RANK IN ROSEBANK AND RETURN SAME ROUTE IN REVERSE.
- 7.1.1.6. ALEXANDRA MAIN TAXI RANK @ 15TH AVENUE (Origin), SANDTON MAIN TAXI RANK @ 5TH STREET (Destination) - GPCOJATA0331(1001KI1001KU00051436)FROM ALEXANDRA MAIN TAXI RANK @ 15TH AVENUE, TURN RIGHT INTO ROOSEVELDT, RIGHT INTO WATT STREET, INTO PAN AFRICA TAXI RANK, LEFT INTO 3RD STREET, TURN RIGHT INTO WATT STREET, LEFT INTO MAIN PRETORIA ROAD, TURN RIGHT ARKWRITE ROAD, PROCEED TO GRAYSTON DRIVE, TURN LEFT INTO KATHERINE STREET, TURN RIGHT INTO 5TH STREET TAXI RANK, LEFT INTO RIVONIA ROAD, TURN LEFT INTO WEST STREET, LEFT INTO GRAYSTON DRIVE, TURN RIGHT INTO 11TH AVENUE IN BENMORE, PROCEED INTO PARKMORE BUS TAXI TERMINALS, PROCEED TO PARKMORE GARDEN, TURN RIGHT INTO OLYMPIA AVENUE, PROCEED INTO CALORAIN DRIVE, TURN LEFT INTO BALLYCLARE DRIVE, RIGHT INTO RIVER CLUB SHOPPING CEBTRE, BACK INTO COLORANE DRIVE, LEFT INTO SUMMIT DRIVE, INTO BRYANSTON, TURN RIGHT INTO RIVERSIDE SHOPPING CENTRE, BACK INTO BRYNSTON DRIVE, INTO BRYNSTON SHOPPING CENTRE, BACK INTO BRYSTON DRIVE, INTO SUMMIT DIVE, INTO MORNING SIDE SHOPPING CENTRE, LEFT INTO RIVONIA ROAD VI AMORNING SIDE MANOR, INO RIVONIA BOULEVARD, BACK TO RIVONIA ROAD, LEFT INTO 12TH AVENUE, INTO PETERVALE SHOPPING CETRE, BACK INTO RIVONIA ROAD, LEFT INTO WITKOPEN ROAD, TURN RIGHT INTO PAULSHOF, BACK INTO WITKOPEN ROAD, TURN LEFT IN WILLIAM NICOL INOT MONTECASINO BOULEVARD, BACK IN WILLIAM NICOL DRIVE, VIA SLOWNS SHOPPING CENTER, BACK INTO WILLIAM NICOL, LEFT INTO KING FISHER STREET, PROCEED INTO DOUGLAS SHOPPING CENTRE, BACK INTO WILLIAM NICOL, LEFT INTO FOURWAY SHOPPING CENTRE, BACK INTO WILLIAM NICOL VIA FOURWAYS GARDEN VIA LONEHILL SHOPPING CENTRE, BACK INTO MAIN ROAD, LEFT INTO WITKOPEN, LEFT INTO SUNNINGHILL BUSINESS PARK, TURN BACK WITH NANYUKA STREET INTO BOWLING STREET INTO GALOR MANOR, INTO GALOR MANOR SHOPPING CENTRE, LEFT INTO KELVIN DRIVE, INTO WOODMEAD SHOPPING CENTRE, LEFT INTO MAIN PRETORIA ROAD, INTO GIBSON DRIVE, INTO BARKLEY SHOPPING CENTRE, INTO KELVIN SHOPPING CENTRE, BACK INTO MAIN PRETORIA, INTO WOODLANDS DRIVE, LEFT INTO BOWLING STREET, INTO KRAMERVILLE CBD AREA, INTO CATHRINE STREET, **RIGHT INTO 5TH STREET TAXI RANK**

RETURN WITH THE SAME ROUTE AS ABOVE IN REVERSE

1) AOGPGP0110970 9	2) B NGEMA 6902125275082	/	NUE, ALEXANDRA, JOHANNESBURG, DRA TAXI ASSOCIATION
4) not available 6)	New OL	5) 1 x 14 (Seating Gazette Number:) GPGWR294(NEW APPL) (30 Jun 2017)

7.1.) Proposed List of Routes

7.1.1.) Minibus taxi-type service

7.1.1.1. ALEXANDRA MAIN TAXI RANK @ 15TH AVENUE (Origin), SANDTON MAIN TAXI RANK @ 5TH STREET (Destination) - GPCOJATA0331(1001KI1001KU00051436)FROM ALEXANDRA MAIN TAXI RANK @ 15TH AVENUE. TURN RIGHT INTO ROOSEVELDT, RIGHT INTO WATT STREET, INTO PAN AFRICA TAXI RANK, LEFT INTO 3RD STREET, TURN RIGHT INTO WATT STREET, LEFT INTO MAIN PRETORIA ROAD, TURN RIGHT ARKWRITE ROAD, PROCEED TO GRAYSTON DRIVE, TURN LEFT INTO KATHERINE STREET, TURN RIGHT INTO 5TH STREET TAXI RANK, LEFT INTO RIVONIA ROAD, TURN LEFT INTO WEST STREET, LEFT INTO GRAYSTON DRIVE, TURN RIGHT INTO 11TH AVENUE IN BENMORE, PROCEED INTO PARKMORE BUS TAXI TERMINALS, PROCEED TO PARKMORE GARDEN, TURN RIGHT INTO OLYMPIA AVENUE, PROCEED INTO CALORAIN DRIVE, TURN LEFT INTO BALLYCLARE DRIVE, RIGHT INTO RIVER CLUB SHOPPING CEBTRE, BACK INTO COLORANE DRIVE, LEFT INTO SUMMIT DRIVE, INTO BRYANSTON, TURN RIGHT INTO RIVERSIDE SHOPPING CENTRE, BACK INTO BRYNSTON DRIVE, INTO BRYNSTON SHOPPING CENTRE, BACK INTO BRYSTON DRIVE, INTO SUMMIT DIVE, INTO MORNING SIDE SHOPPING CENTRE, LEFT INTO RIVONIA ROAD VI AMORNING SIDE MANOR, INO RIVONIA BOULEVARD, BACK TO RIVONIA ROAD, LEFT INTO 12TH AVENUE, INTO PETERVALE SHOPPING CETRE, BACK INTO RIVONIA ROAD, LEFT INTO WITKOPEN ROAD, TURN RIGHT INTO PAULSHOF, BACK INTO WITKOPEN ROAD, TURN LEFT IN WILLIAM NICOL INOT MONTECASINO BOULEVARD, BACK IN WILLIAM NICOL DRIVE, VIA SLOWNS SHOPPING CENTER, BACK INTO WILLIAM NICOL, LEFT INTO KING FISHER STREET, PROCEED INTO DOUGLAS SHOPPING CENTRE, BACK INTO WILLIAM NICOL, LEFT INTO FOURWAY SHOPPING CENTRE, BACK INTO WILLIAM NICOL VIA FOURWAYS GARDEN VIA LONEHILL SHOPPING CENTRE, BACK INTO MAIN ROAD, LEFT INTO WITKOPEN, LEFT INTO SUNNINGHILL BUSINESS PARK, TURN BACK WITH NANYUKA STREET INTO

BOWLING STREET INTO GALOR MANOR, INTO GALOR MANOR SHOPPING CENTRE, LEFT INTO KELVIN DRIVE, INTO WOODMEAD SHOPPING CENTRE, LEFT INTO MAIN PRETORIA ROAD, INTO GIBSON DRIVE, INTO BARKLEY SHOPPING CENTRE, INTO KELVIN SHOPPING CENTRE, BACK INTO MAIN PRETORIA, INTO WOODLANDS DRIVE, LEFT INTO BOWLING STREET, INTO KRAMERVILLE CBD AREA, INTO CATHRINE STREET, RIGHT INTO 5TH STREET TAXI RANK

RETURN WITH THE SAME ROUTE AS ABOVE IN REVERSE

- 7.1.1.2. JOHANNESBURG PARK CENTRAL TAXI RANK/JACK MINCER (Origin), RANDBURG MAIN TAXI RANK @ HOMESTEAD ROAD (Destination) - GPCOJATA0325(1001KS1001L700051457)FROM JOHANNESBURG PARK CENTRAL TAXI RANK, LEFT INTO TWIST STREET PROCEED INTO EMPIRE ROAD, RIGHT INTO JAN SMUTS AVENUE, LEFT INTO RANDBURG TAXI RANK (OFF-LOAD), BACK INTO JAN SMUTS, RIGHT INTO HENDRICK VERWOERD DRIVE, LEFT INTO HOMESTEAD TAXI RANK (OFF-LOAD), BACK INTO HENDRICK VERWOERD INTO MAIN ROAD, TURN LEFT INTO WILLIAM NICOL, INTO SLOWNS SHOPPING CENTRE, BACK INTO WILLIAM NICOL, RIGHT INTO PETER PLACE, INTO HOMESTEAD TAXI RANK. RETURN WITH THE SAME ROUTE AS ABOVE
- 7.1.1.3. JOHANNESBURG PARK CENTRAL TAXI RANK/JACK MINCER (Origin), SANDTON MAIN TAXI RANK @ 5TH STREET (Destination) - GPCOJATA0329(1001KS1001KU00051458)FROM JOHANNESBURG PARK CENTRAL TAXI RANK, LEFT INTO TWIST STREET, RIGHT CLARENDON PLACE, PROCEED TO LOUIS BOTHA, LEFT HOUGHTON DRIVE, PROCEED TO JOE SLOVO DRIVE TURN INTO RIGHT 2ND STREET, LEFT INTO WEST STREET, PROCEED INTO CENTRAL STREET, RIGHT INTO KRUGER STREET, LEFT INTO ATHOL OAKLANDS, VIA BERNAM, LEFT INTO CORLETT DRIVE, RIGHT INTO RUDD, VIA ILLOVO, INTO RIVONIA ROAD, LEFT INTO WITKOPPEN, INTO CAMBRIDGE ROAD IN PETERVALE. BACK TO SANDTON MAIN TAXI RANK AT 5TH STREET AND BACK IN THE SAME ROUTE IN REVERSE.
- 7.1.1.4. RANDBURG MALL TAXI RANK @ JAN SMUTS & HENDRICK VERWOERD DRIVE (Origin), JOHANNESBURG PARK CENTRAL TAXI RANK/JACK MINCER (Destination) - GPCOJATA0340(1001L81001KS00051471)FROM RANDBURG MALL TAXI RANK AT JAN SMUTS AND HENDRICK VERWOERD AVENUES, TURN RIGHT INTO JAN SMUTS AVENUE, LEFT INTO WELLS AVENUE, PROCEED INTO MAIN AVENUE, RIGHT INTO 4TH AVENUE, PROCEED INTO 7TH AVENUE, LEFT INTO NEW TOWN AVENUE, VIA KILLARNEY, RIGHT INTO JOE SLOVO DRIVE, PROCEED INTO HOUGHTON DRIVE, RIGHT INTO LOUIS BOTHA AVENUE, TURN LEFT INTO CLAIM STREET, TURN RIGHT INTO PLEIN STREET INTO JACK MINCER/PARK CENTRAL TAXI RANK.

RETURN JOURNEY: LEFT INTO TWIST STREET, RIGHT INTO CLAREDON PLACE, THEN FOLLOW THE ROUTE AS ABOVE.

7.1.1.5. ALEXANDRA MAIN TAXI RANK @ 15TH AVENUE (Origin), RANDBURG MAIN TAXI RANK @ HOMESTEAD AND HENDRICK VERWOERD DRIVE (Destination) - GPCOJATA0330(1001KI1001LA00051474)FROM 15TH AVENUE TAXI RANK, TURN RIGHT INTO ROOSEVELT, TURN RIGHT WATT STREET, INTO PAN AFRICA TAXI RANK, LEFT INTO 3RD STREET, RIGHT INTO WATT, LEFT INTO MAIN PRETORIA ROAD, TURN RIGHT ARKWRIGHT ROAD, PROCEED INTO KATHRINE STREET, PROCEED TO GRAYSTON DRIVE, TURN RIGHT INTO SANDTON DRIVE, TURN RIGHT INTO WILLIAM NICO, TURN LEFT REPUBLIC ROAD, TURN RIGHT JAN SMUTS AVENUE, LEFT INTO RANDBURG MALL TAXI RANK(OFF-LOAD & PICK- UP), LEFT INTO JAN SMUTS AVENUE, RIGHT INTO HENDRICK VERWOERD DRIVE, LEFT INTO HOMESTEAD TAXI RANK

RETURN: TURN LEFT INTO HENDRIK VERWORED DRIVE, RIGHT INTO PETER PLACE, LEFT INTO THE SHOPPING CENTER, RETURN TO HENDRIK VERWOERD DRIVE, LEFT INTO JAN SMUTS, RIGHT INTO RANBURG MALL TAXI RANK, PICK-UP, TRAVEL BACK WITH THE SAME ROUTE AS ABOVE.

7.1.1.6. JOHANNESBURG PARK CENTRAL TAXI RANK/JACK MINCER (Origin), WATERFRONT/AVENTURA GOLF MAIN TAXI RANK (Destination) - GPCOJATA0318(1001KS1001L100051460)FROM JOHANNESBURG PARK CENTRAL TAXI RANK, LEFT INTO TWIST, PROCEED TO CLAREDON PLACE, PROCEED TO EMPIRE ROAD, RIGHT INTO JAN SMUTS, LEFT INTO REPUBLIC ROAD, LEFT INTO WATER FRONT SHOPPING CENTRE (AVENTURA GOLF MAIN TAXI RANK).

RETURN: THE SAME ROUTE IN REVERSE UP TO EMPIRE ROAD, RIGHT INTO CLAREDON PLACE, RIGHT INTO CLAIM STREET, RIGHT INTO PLEIN STREETINTO JACK MINCER TAXI RANK

7.1.1.7. JOHANNESBURG PARK CENTRAL TAXI RANK/JACK MINCER (Origin), BRYANSTON TEMPORARY ALLOCATED TAXI RANK (Destination) - GPCOJATA0317(1001KS1001L000051461)FROM JOHANNESBURG PARK CENTRAL TAXI

RANK, TURN LEFT INTO TWIST STREET, INTO EMPIRE ROAD, RIGHT INTO JAN SMUTS AVENUE, RIGHT INTO WILLIAM NICOL HIGHWAY, INTO BRYANSTON SHOPPING CENTRE TEMPORARY ALLOCATED TAXI RANK AT CORNER HOBART ROAD AND WILLIAM NICOL HIGHWAY.

RETURN: INTO WILLIAM NICOL, VIA SILOWNS BACK INT WILLIAM NICOL, INTO JAN SMUTS, LEFT INTO EMPIRE, RIGHT INTO CLAIM STREET, AND RIGHT INTO PLEIN STREET INTO PARK CENTRAL.

7.1.1.8. JOHANNESBURG PARK CENTRAL TAXI RANK/JACK MINCER (Origin), FOURWAYS SHOPPING CENTRE MAIN TAXI RANK (Destination) - GPCOJATA0338(1001KS1001LE00051466)FROM JOHANNESBURG PARK CENTRAL TAXI RANK/ JACK MINCER, TURN LEFT INTO TWIST STREET, TURN RIGHT INTO CLAREDON PLACE, PROCEED TO LOUIS BOTHA AVENUE, TURN LEFT INTO HOUGHTON DRIVE, PROCEED TO JOE SLOVO DRIVE, INTO N1 NORTH , PROCEED TO BEN SCHOEMAN INTO ROODEPOORT HIGHWAY, TURN LEFT R511 WILLIAM NICOL DRIVE, TURN SLOWNS SHOPPING CENTER, BACK INTO WILLIAM NICOL, LEFT INTO KING FISCHER STREET, INTO DOUGLASDALE SHOPPING CENTRE, BACK INTO WILLIAM NICOL, TURN RIGHT INTO MONTE CASINO BULARVARD, INTO TAXI RANK AT MONTE CASINO (OFF-LOADING & PICK UP PASSENGERS), TURN LEFT INTO WITTENKOPEN ROAD, RIGHT INTO PINELOPE STREET, INTO FOURWAYS CROSSING SHOPPING CENTRE, LEFT INTO WILLIAM NICOL, INTO GRAIGAVON STREET, INTO FOURWAY SHOPPING CENTRE, BULAVARD INTO LONHILLE SHOPPING CENTRE, INTO TAXI LOADING BAY,

RETURN JOURNEY:

TURN RIGHT INTO LONEHILLE BOULEVARD, TURN LEFT INTO MAIN ROAD LEFT INTO ZINNIA ROAD INTO CASTLE KAYALAMI. BACK INTO MAIN ROAD. TURN RIGHT INTO WITKOPPEN ROAD, RIGHT INTO WILLIAM NICOL, AND LEFT INTO GRAIGAVON INTO FOURWAYS TAXI RANK. BACK TO JOHANNESBURG USING THE SAME ROUTE.

7.1.1.9. JOHANNESBURG PARK CENTRAL TAXI RANK/JACK MINCER (Origin), SANDTON MAIN TAXI RANK @ 5TH STREET (Destination) - GPCOJATA0328(1001KS1001KU00051467)FROM JOHANNESBURG PARK CENTRAL TAXI RANK/ JACK MINCER, TURN LEFT INTO TWIST, TURN RIGHT INTO CLARENDEN PLACE, PROCEED TO LOUIS BOTHA AVENUE, LEFT INTO HOUGHTON DRIVE INTO JOE SLOVO DRIVE, TURN RIGHT INTO NEWTON ROAD, TURN LEFT WEST STREET, PROCEED STRAIGHT INTO CENTRAL STREET. TURN RIGHT INTO PRETORIA STREET VIA OAKLANDS, LEFT INTO KRUGER STREET, TURN LEFT INTO ATHOL OAKLANDS ROADS VIA BERNAM, TURN LEFT INTO CENTRAL AVENUE, TURN RIGHT INTO RIVONIA ROAD. LEFT INTO SANDTON TAXI RANK, BACK INTO RIVONIA ROAD, TURN LEFT INTO GRAYSTON DRIVE, TURN RIGHT INTO 11TH STREET IN BENMORE. VIA PARKMORE BUS AND TAXI TERMINAL, PROCEED TO PARKMORE GARDERNS, TURN RIGHT INTO OLYMPIA AVENUE, PROCEED INTO COLERAINE DRIVE TURN LEFT INTO BALLYCLARE DRIVE, RIGHT INTO RIVER CLUB SHOPPING CETRE, LFET INTO COLERAINE DRIVE, TURN LEFT INTO SUMMIT DRIVE INTO RIVERSIDE SHOPING CENTRE, BACK INTO BRYNSTON DRIVE, BACK INTO SUMMIT DRIVE VIA MORNING SHOPPING CENTRE, PROCEED TO MORNING SIDE MANOR, BACK INTO RIVONIA ROAD, RIGHT INTO RIVONIA BOULERVARD, LEFT INTO 12TH STREET, PETER VALE BACK INTO RIVONIA ROAD, LEFT INTO WITKOPEN, R564, LEFT INTO CAMBRIDGE BUSINESS PARK, INTO CAMBRIDGE ROAD INTO PETER VALE, TURN RIGHT INTO PAULSHOF PROCEED TO UMHLANGA AVENUE, LEFT INTO WITKOPEN ROAD(R564), LEFT INTO RIVONIA ROAD, PROCEED TO LEEUKOP GOLF COURSE.RETURN TO LEEUKOP ROAD INTO THE SHOPPING CENTER, INTO RIVONIA ROAD, LEFT INTO WITKOPEN, LEFT INTO NANYUKI ROAD INT SUNNINGHILL BUSINNES PARK, BACK INTO NANYUKI ROAD INTO BOLLING AVENUE, INTO GALOR MANOR, RIGHT INTO GALOR MANOR SHOPPING CENTER, BACK INTO BOLLING ROAD, STRAIGHT INTO KRAMER VILLE CBD AREA, PROCEED TO CATHRINE STREET, INTO 5TH STREET TAXI RANK IN SANDTON.

1) AOGPGP0110971 2) B NGEMA 6902125275082

4) not available New OL

6)

7.1.) Proposed List of Routes

7.1.1.) Minibus taxi-type service

7.1.1.1. JOHANNESBURG PARK CENTRAL TAXI RANK/JACK MINCER (Origin), FOURWAYS SHOPPING CENTRE MAIN TAXI RANK (Destination) - GPCOJATA0338(1001KS1001LE00051466)FROM JOHANNESBURG PARK CENTRAL TAXI RANK/ JACK MINCER, TURN LEFT INTO TWIST STREET, TURN RIGHT INTO CLAREDON PLACE, PROCEED TO LOUIS BOTHA AVENUE, TURN LEFT INTO HOUGHTON DRIVE, PROCEED TO JOE SLOVO DRIVE, INTO N1

35

3) 130-13TH AVENUE, ALEXANDRA, JOHANNESBURG,

GPGWR294(NEW APPL) (30 Jun

2090 ALEXANDRA TAXI ASSOCIATION

2017)

5) 1 x 14 (Seating)

Gazette Number:

NORTH, PROCEED TO BEN SCHOEMAN INTO ROODEPOORT HIGHWAY, TURN LEFT R511 WILLIAM NICOL DRIVE, TURN SLOWNS SHOPPING CENTER, BACK INTO WILLIAM NICOL, LEFT INTO KING FISCHER STREET, INTO DOUGLASDALE SHOPPING CENTRE, BACK INTO WILLIAM NICOL, TURN RIGHT INTO MONTE CASINO BULARVARD, INTO TAXI RANK AT MONTE CASINO (OFF-LOADING & PICK UP PASSENGERS), TURN LEFT INTO WITTENKOPEN ROAD, RIGHT INTO PINELOPE STREET, INTO FOURWAYS CROSSING SHOPPING CENTRE, LEFT INTO WILLIAM NICOL, INTO GRAIGAVON STREET, INTO FOURWAY SHOPPING CENTRE (OFF-LOADING PASSENGERS), PROCEED TO ROOS STREET, TURN RIGHT INTO URANIUM STREET, RIGHT INTO LONEHILL BULAVARD INTO LONHILLE SHOPPING CENTRE, INTO TAXI LOADING BAY,

RETURN JOURNEY:

TURN RIGHT INTO LONEHILLE BOULEVARD, TURN LEFT INTO MAIN ROAD LEFT INTO ZINNIA ROAD INTO CASTLE KAYALAMI. BACK INTO MAIN ROAD. TURN RIGHT INTO WITKOPPEN ROAD, RIGHT INTO WILLIAM NICOL, AND LEFT INTO GRAIGAVON INTO FOURWAYS TAXI RANK. BACK TO JOHANNESBURG USING THE SAME ROUTE.

7.1.1.2. JOHANNESBURG PARK CENTRAL TAXI RANK/JACK MINCER (Origin), WATERFRONT/AVENTURA GOLF MAIN TAXI RANK (Destination) - GPCOJATA0318(1001KS1001L100051460)FROM JOHANNESBURG PARK CENTRAL TAXI RANK, LEFT INTO TWIST, PROCEED TO CLAREDON PLACE, PROCEED TO EMPIRE ROAD, RIGHT INTO JAN SMUTS, LEFT INTO REPUBLIC ROAD, LEFT INTO WATER FRONT SHOPPING CENTRE (AVENTURA GOLF MAIN TAXI RANK).

RETURN: THE SAME ROUTE IN REVERSE UP TO EMPIRE ROAD, RIGHT INTO CLAREDON PLACE, RIGHT INTO CLAIM STREET, RIGHT INTO PLEIN STREETINTO JACK MINCER TAXI RANK

7.1.1.3. JOHANNESBURG PARK CENTRAL TAXI RANK/JACK MINCER (Origin), BRYANSTON TEMPORARY ALLOCATED TAXI RANK (Destination) - GPCOJATA0317(1001KS1001L000051461)FROM JOHANNESBURG PARK CENTRAL TAXI RANK, TURN LEFT INTO TWIST STREET, INTO EMPIRE ROAD, RIGHT INTO JAN SMUTS AVENUE, RIGHT INTO WILLIAM NICOL HIGHWAY, INTO BRYANSTON SHOPPING CENTRE TEMPORARY ALLOCATED TAXI RANK AT CORNER HOBART ROAD AND WILLIAM NICOL HIGHWAY.

RETURN: INTO WILLIAM NICOL, VIA SILOWNS BACK INT WILLIAM NICOL, INTO JAN SMUTS, LEFT INTO EMPIRE, RIGHT INTO CLAIM STREET, AND RIGHT INTO PLEIN STREET INTO PARK CENTRAL.

7.1.1.4. ALEXANDRA MAIN TAXI RANK @ 15TH AVENUE (Origin), RANDBURG MAIN TAXI RANK @ HOMESTEAD AND HENDRICK VERWOERD DRIVE (Destination) - GPCOJATA0330(1001KI1001LA00051474)FROM 15TH AVENUE TAXI RANK, TURN RIGHT INTO ROOSEVELT, TURN RIGHT WATT STREET, INTO PAN AFRICA TAXI RANK, LEFT INTO 3RD STREET, RIGHT INTO WATT, LEFT INTO MAIN PRETORIA ROAD, TURN RIGHT ARKWRIGHT ROAD, PROCEED INTO KATHRINE STREET, PROCEED TO GRAYSTON DRIVE, TURN RIGHT INTO SANDTON DRIVE, TURN RIGHT INTO WILLIAM NICO, TURN LEFT REPUBLIC ROAD, TURN RIGHT JAN SMUTS AVENUE, LEFT INTO RANDBURG MALL TAXI RANK(OFF-LOAD & PICK- UP), LEFT INTO JAN SMUTS AVENUE, RIGHT INTO HENDRICK VERWOERD DRIVE, LEFT INTO HOMESTEAD TAXI RANK

RETURN: TURN LEFT INTO HENDRIK VERWORED DRIVE, RIGHT INTO PETER PLACE, LEFT INTO THE SHOPPING CENTER, RETURN TO HENDRIK VERWOERD DRIVE, LEFT INTO JAN SMUTS, RIGHT INTO RANBURG MALL TAXI RANK, PICK-UP, TRAVEL BACK WITH THE SAME ROUTE AS ABOVE.

7.1.1.5. JOHANNESBURG PARK CENTRAL TAXI RANK/JACK MINCER (Origin), SANDTON MAIN TAXI RANK @ 5TH STREET (Destination) - GPCOJATA0328(1001KS1001KU00051467)FROM JOHANNESBURG PARK CENTRAL TAXI RANK/ JACK MINCER, TURN LEFT INTO TWIST, TURN RIGHT INTO CLARENDEN PLACE, PROCEED TO LOUIS BOTHA AVENUE, LEFT INTO HOUGHTON DRIVE INTO JOE SLOVO DRIVE, TURN RIGHT INTO NEWTON ROAD, TURN LEFT WEST STREET, PROCEED STRAIGHT INTO CENTRAL STREET. TURN RIGHT INTO PRETORIA STREET VIA OAKLANDS, LEFT INTO KRUGER STREET, TURN LEFT INTO ATHOL OAKLANDS ROADS VIA BERNAM, TURN LEFT INTO CENTRAL AVENUE, TURN RIGHT INTO RIVONIA ROAD. LEFT INTO SANDTON TAXI RANK, BACK INTO RIVONIA ROAD, TURN LEFT INTO GRAYSTON DRIVE, TURN RIGHT INTO 11TH STREET IN BENMORE. VIA PARKMORE BUS AND TAXI TERMINAL , PROCEED TO PARKMORE GARDERNS, TURN RIGHT INTO OLYMPIA AVENUE, PROCEED INTO COLERAINE DRIVE TURN LEFT INTO SUMMIT DRIVE, RIGHT INTO RIVER CLUB SHOPPING CETRE, LFET INTO COLERAINE DRIVE, TURN LEFT INTO SUMMIT DRIVE, RIGHT INTO RIVER CLUB SHOPPING CETRE, BACK INTO BRYNSTON DRIVE, BACK INTO SUMMIT DRIVE VIA MORNING SHOPPING CENTRE, PROCEED TO MORNING SIDE MANOR, BACK INTO RIVONIA ROAD, RIGHT INTO RIVONIA BOULERVARD,LEFT INTO 12TH STREET, PETER VALE BACK INTO RIVONIA ROAD, LEFT INTO WITKOPEN,R564,

LEFT INTO CAMBRIDGE BUSINESS PARK, INTO CAMBRIDGE ROAD INTO PETER VALE, TURN RIGHT INTO PAULSHOF PROCEED TO UMHLANGA AVENUE, LEFT INTO WITKOPEN ROAD(R564), LEFT INTO RIVONIA ROAD, PROCEED TO LEEUKOP GOLF COURSE.RETURN TO LEEUKOP ROAD INTO THE SHOPPING CENTER, INTO RIVONIA ROAD,LEFT INTO WITKOPEN, LEFT INTO NANYUKI ROAD INT SUNNINGHILL BUSINNES PARK, BACK INTO NANYUKI ROAD INTO BOLLING AVENUE, INTO GALOR MANOR, RIGHT INTO GALOR MANOR SHOPPING CENTER, BACK INTO BOLLING ROAD, STRAIGHT INTO KRAMER VILLE CBD AREA, PROCEED TO CATHRINE STREET, INTO 5TH STREET TAXI RANK IN SANDTON.

7.1.1.6. RANDBURG MALL TAXI RANK @ JAN SMUTS & HENDRICK VERWOERD DRIVE (Origin), JOHANNESBURG PARK CENTRAL TAXI RANK/JACK MINCER (Destination) - GPCOJATA0340(1001L81001KS00051471)FROM RANDBURG MALL TAXI RANK AT JAN SMUTS AND HENDRICK VERWOERD AVENUES, TURN RIGHT INTO JAN SMUTS AVENUE, LEFT INTO WELLS AVENUE, PROCEED INTO MAIN AVENUE, RIGHT INTO 4TH AVENUE, PROCEED INTO 7TH AVENUE, LEFT INTO NEW TOWN AVENUE, VIA KILLARNEY, RIGHT INTO JOE SLOVO DRIVE, PROCEED INTO HOUGHTON DRIVE, RIGHT INTO LOUIS BOTHA AVENUE, TURN LEFT INTO CLAIM STREET, TURN RIGHT INTO PLEIN STREET INTO JACK MINCER/PARK CENTRAL TAXI RANK.

RETURN JOURNEY: LEFT INTO TWIST STREET, RIGHT INTO CLAREDON PLACE, THEN FOLLOW THE ROUTE AS ABOVE.

- 7.1.1.7. JOHANNESBURG PARK CENTRAL TAXI RANK/JACK MINCER (Origin), RANDBURG MAIN TAXI RANK @ HOMESTEAD ROAD (Destination) - GPCOJATA0325(1001KS1001L700051457)FROM JOHANNESBURG PARK CENTRAL TAXI RANK, LEFT INTO TWIST STREET PROCEED INTO EMPIRE ROAD, RIGHT INTO JAN SMUTS AVENUE, LEFT INTO RANDBURG TAXI RANK (OFF-LOAD), BACK INTO JAN SMUTS, RIGHT INTO HENDRICK VERWOERD DRIVE, LEFT INTO HOMESTEAD TAXI RANK (OFF-LOAD), BACK INTO HENDRICK VERWOERD INTO MAIN ROAD, TURN LEFT INTO WILLIAM NICOL, INTO SLOWNS SHOPPING CENTRE, BACK INTO WILLIAM NICOL, RIGHT INTO PETER PLACE, INTO HOMESTEAD TAXI RANK. RETURN WITH THE SAME ROUTE AS ABOVE
- 7.1.1.8. JOHANNESBURG PARK CENTRAL TAXI RANK/JACK MINCER (Origin), SANDTON MAIN TAXI RANK @ 5TH STREET (Destination) - GPCOJATA0329(1001KS1001KU00051458)FROM JOHANNESBURG PARK CENTRAL TAXI RANK, LEFT INTO TWIST STREET, RIGHT CLARENDON PLACE, PROCEED TO LOUIS BOTHA, LEFT HOUGHTON DRIVE, PROCEED TO JOE SLOVO DRIVE TURN INTO RIGHT 2ND STREET, LEFT INTO WEST STREET, PROCEED INTO CENTRAL STREET, RIGHT INTO KRUGER STREET, LEFT INTO ATHOL OAKLANDS, VIA BERNAM, LEFT INTO CORLETT DRIVE, RIGHT INTO RUDD, VIA ILLOVO, INTO RIVONIA ROAD, LEFT INTO WITKOPPEN, INTO CAMBRIDGE ROAD IN PETERVALE. BACK TO SANDTON MAIN TAXI RANK AT 5TH STREET AND BACK IN THE SAME ROUTE IN REVERSE.
- 7.1.1.9. ALEXANDRA MAIN TAXI RANK @ 15TH AVENUE (Origin), SANDTON MAIN TAXI RANK @ 5TH STREET (Destination) - GPCOJATA0331(1001KI1001KU00051436)FROM ALEXANDRA MAIN TAXI RANK @ 15TH AVENUE, TURN RIGHT INTO ROOSEVELDT, RIGHT INTO WATT STREET, INTO PAN AFRICA TAXI RANK, LEFT INTO 3RD STREET, TURN RIGHT INTO WATT STREET, LEFT INTO MAIN PRETORIA ROAD, TURN RIGHT ARKWRITE ROAD, PROCEED TO GRAYSTON DRIVE, TURN LEFT INTO KATHERINE STREET, TURN RIGHT INTO 5TH STREET TAXI RANK, LEFT INTO RIVONIA ROAD, TURN LEFT INTO WEST STREET, LEFT INTO GRAYSTON DRIVE, TURN RIGHT INTO 11TH AVENUE IN BENMORE, PROCEED INTO PARKMORE BUS TAXI TERMINALS, PROCEED TO PARKMORE GARDEN, TURN RIGHT INTO OLYMPIA AVENUE, PROCEED INTO CALORAIN DRIVE, TURN LEFT INTO BALLYCLARE DRIVE, RIGHT INTO RIVER CLUB SHOPPING CEBTRE, BACK INTO COLORANE DRIVE, LEFT INTO SUMMIT DRIVE, INTO BRYANSTON, TURN RIGHT INTO RIVERSIDE SHOPPING CENTRE, BACK INTO BRYNSTON DRIVE, INTO BRYNSTON SHOPPING CENTRE, BACK INTO BRYSTON DRIVE, INTO SUMMIT DIVE, INTO MORNING SIDE SHOPPING CENTRE, LEFT INTO RIVONIA ROAD VI AMORNING SIDE MANOR, INO RIVONIA BOULEVARD, BACK TO RIVONIA ROAD, LEFT INTO 12TH AVENUE, INTO PETERVALE SHOPPING CETRE, BACK INTO RIVONIA ROAD, LEFT INTO WITKOPEN ROAD, TURN RIGHT INTO PAULSHOF, BACK INTO WITKOPEN ROAD, TURN LEFT IN WILLIAM NICOL INOT MONTECASINO BOULEVARD, BACK IN WILLIAM NICOL DRIVE, VIA SLOWNS SHOPPING CENTER, BACK INTO WILLIAM NICOL, LEFT INTO KING FISHER STREET, PROCEED INTO DOUGLAS SHOPPING CENTRE, BACK INTO WILLIAM NICOL, LEFT INTO FOURWAY SHOPPING CENTRE, BACK INTO WILLIAM NICOL VIA FOURWAYS GARDEN VIA LONEHILL SHOPPING CENTRE, BACK INTO MAIN ROAD, LEFT INTO WITKOPEN, LEFT INTO SUNNINGHILL BUSINESS PARK, TURN BACK WITH NANYUKA STREET INTO BOWLING STREET INTO GALOR MANOR. INTO GALOR MANOR SHOPPING CENTRE, LEFT INTO KELVIN DRIVE. INTO WOODMEAD SHOPPING CENTRE, LEFT INTO MAIN PRETORIA ROAD, INTO GIBSON DRIVE, INTO BARKLEY SHOPPING CENTRE, INTO KELVIN SHOPPING CENTRE, BACK INTO MAIN PRETORIA, INTO WOODLANDS DRIVE, LEFT INTO BOWLING STREET, INTO KRAMERVILLE CBD AREA, INTO CATHRINE STREET, **RIGHT INTO 5TH STREET TAXI RANK**

RETURN WITH THE SAME ROUTE AS ABOVE IN REVERSE

- 1) AOGPGP0110971 2) B NGEMA 6902125275082
 3) 130-13TH AVENUE, ALEXANDRA, JOHANNESBURG, 2090 ALEXANDRA TAXI ASSOCIATION

 4) not available
 New OL
 5) 1 x 14 (Seating)

 6)
 Gazette Number:
 GPGWR294(NEW APPL) (30 Jun 2017)

 7.1.) Proposed List of Routes
 Gazette Number:
 GPGWR294(NEW APPL) (30 Jun 2017)
- 7.1.1.) Minibus taxi-type service
- 7.1.1.1. JOHANNESBURG PARK CENTRAL TAXI RANK/JACK MINCER (Origin), SANDTON MAIN TAXI RANK @ 5TH STREET (Destination) - GPCOJATA0329(1001KS1001KU00051458)FROM JOHANNESBURG PARK CENTRAL TAXI RANK, LEFT INTO TWIST STREET, RIGHT CLARENDON PLACE, PROCEED TO LOUIS BOTHA, LEFT HOUGHTON DRIVE, PROCEED TO JOE SLOVO DRIVE TURN INTO RIGHT 2ND STREET, LEFT INTO WEST STREET, PROCEED INTO CENTRAL STREET, RIGHT INTO KRUGER STREET, LEFT INTO ATHOL OAKLANDS, VIA BERNAM, LEFT INTO CORLETT DRIVE, RIGHT INTO RUDD, VIA ILLOVO, INTO RIVONIA ROAD, LEFT INTO WITKOPPEN, INTO CAMBRIDGE ROAD IN PETERVALE. BACK TO SANDTON MAIN TAXI RANK AT 5TH STREET AND BACK IN THE SAME ROUTE IN REVERSE.
- 7.1.1.2. JOHANNESBURG PARK CENTRAL TAXI RANK/JACK MINCER (Origin), RANDBURG MAIN TAXI RANK @ HOMESTEAD ROAD (Destination) - GPCOJATA0325(1001KS1001L700051457)FROM JOHANNESBURG PARK CENTRAL TAXI RANK, LEFT INTO TWIST STREET PROCEED INTO EMPIRE ROAD, RIGHT INTO JAN SMUTS AVENUE, LEFT INTO RANDBURG TAXI RANK (OFF-LOAD), BACK INTO JAN SMUTS, RIGHT INTO HENDRICK VERWOERD DRIVE, LEFT INTO HOMESTEAD TAXI RANK (OFF-LOAD), BACK INTO HENDRICK VERWOERD INTO MAIN ROAD, TURN LEFT INTO WILLIAM NICOL, INTO SLOWNS SHOPPING CENTRE, BACK INTO WILLIAM NICOL, RIGHT INTO PETER PLACE, INTO HOMESTEAD TAXI RANK. RETURN WITH THE SAME ROUTE AS ABOVE
- 7.1.1.3. ALEXANDRA MAIN TAXI RANK @ 15TH AVENUE (Origin), SANDTON MAIN TAXI RANK @ 5TH STREET (Destination) - GPCOJATA0331(1001KI1001KU00051436)FROM ALEXANDRA MAIN TAXI RANK @ 15TH AVENUE, TURN RIGHT INTO ROOSEVELDT, RIGHT INTO WATT STREET, INTO PAN AFRICA TAXI RANK, LEFT INTO 3RD STREET, TURN RIGHT INTO WATT STREET, LEFT INTO MAIN PRETORIA ROAD, TURN RIGHT ARKWRITE ROAD, PROCEED TO GRAYSTON DRIVE, TURN LEFT INTO KATHERINE STREET, TURN RIGHT INTO 5TH STREET TAXI RANK, LEFT INTO RIVONIA ROAD, TURN LEFT INTO WEST STREET, LEFT INTO GRAYSTON DRIVE, TURN RIGHT INTO 11TH AVENUE IN BENMORE, PROCEED INTO PARKMORE BUS TAXI TERMINALS, PROCEED TO PARKMORE GARDEN, TURN RIGHT INTO OLYMPIA AVENUE, PROCEED INTO CALORAIN DRIVE, TURN LEFT INTO BALLYCLARE DRIVE, RIGHT INTO RIVER CLUB SHOPPING CEBTRE, BACK INTO COLORANE DRIVE, LEFT INTO SUMMIT DRIVE, INTO BRYANSTON, TURN RIGHT INTO RIVERSIDE SHOPPING CENTRE, BACK INTO BRYNSTON DRIVE, INTO BRYNSTON SHOPPING CENTRE, BACK INTO BRYSTON DRIVE, INTO SUMMIT DIVE INTO MORNING SIDE SHOPPING CENTRE, LEFT INTO RIVONIA ROAD VI AMORNING SIDE MANOR, INO RIVONIA BOULEVARD, BACK TO RIVONIA ROAD, LEFT INTO 12TH AVENUE, INTO PETERVALE SHOPPING CETRE, BACK INTO RIVONIA ROAD, LEFT INTO WITKOPEN ROAD, TURN RIGHT INTO PAULSHOF, BACK INTO WITKOPEN ROAD, TURN LEFT IN WILLIAM NICOL INOT MONTECASINO BOULEVARD, BACK IN WILLIAM NICOL DRIVE, VIA SLOWNS SHOPPING CENTER, BACK INTO WILLIAM NICOL, LEFT INTO KING FISHER STREET, PROCEED INTO DOUGLAS SHOPPING CENTRE, BACK INTO WILLIAM NICOL, LEFT INTO FOURWAY SHOPPING CENTRE, BACK INTO WILLIAM NICOL VIA FOURWAYS GARDEN VIA LONEHILL SHOPPING CENTRE, BACK INTO MAIN ROAD, LEFT INTO WITKOPEN, LEFT INTO SUNNINGHILL BUSINESS PARK, TURN BACK WITH NANYUKA STREET INTO BOWLING STREET INTO GALOR MANOR, INTO GALOR MANOR SHOPPING CENTRE, LEFT INTO KELVIN DRIVE, INTO WOODMEAD SHOPPING CENTRE, LEFT INTO MAIN PRETORIA ROAD, INTO GIBSON DRIVE, INTO BARKLEY SHOPPING CENTRE, INTO KELVIN SHOPPING CENTRE, BACK INTO MAIN PRETORIA, INTO WOODLANDS DRIVE, LEFT INTO BOWLING STREET, INTO KRAMERVILLE CBD AREA, INTO CATHRINE STREET, **RIGHT INTO 5TH STREET TAXI RANK**

RETURN WITH THE SAME ROUTE AS ABOVE IN REVERSE

7.1.1.4. RANDBURG MALL TAXI RANK @ JAN SMUTS & HENDRICK VERWOERD DRIVE (Origin), JOHANNESBURG PARK CENTRAL TAXI RANK/JACK MINCER (Destination) - GPCOJATA0340(1001L81001KS00051471)FROM RANDBURG MALL TAXI RANK AT JAN SMUTS AND HENDRICK VERWOERD AVENUES, TURN RIGHT INTO JAN SMUTS AVENUE, LEFT INTO WELLS AVENUE, PROCEED INTO MAIN AVENUE, RIGHT INTO 4TH AVENUE, PROCEED INTO 7TH AVENUE, LEFT INTO NEW TOWN AVENUE, VIA KILLARNEY, RIGHT INTO JOE SLOVO DRIVE, PROCEED INTO HOUGHTON DRIVE, RIGHT INTO LOUIS BOTHA AVENUE, TURN LEFT INTO CLAIM STREET, TURN RIGHT INTO PLEIN STREET INTO JACK MINCER/PARK CENTRAL TAXI RANK.

RETURN JOURNEY: LEFT INTO TWIST STREET, RIGHT INTO CLAREDON PLACE, THEN FOLLOW THE ROUTE AS ABOVE.

7.1.1.5. ALEXANDRA MAIN TAXI RANK @ 15TH AVENUE (Origin), RANDBURG MAIN TAXI RANK @ HOMESTEAD AND HENDRICK VERWOERD DRIVE (Destination) - GPCOJATA0330(1001KI1001LA00051474)FROM 15TH AVENUE TAXI RANK, TURN RIGHT INTO ROOSEVELT, TURN RIGHT WATT STREET, INTO PAN AFRICA TAXI RANK, LEFT INTO 3RD STREET, RIGHT INTO WATT, LEFT INTO MAIN PRETORIA ROAD, TURN RIGHT ARKWRIGHT ROAD, PROCEED INTO KATHRINE STREET, PROCEED TO GRAYSTON DRIVE, TURN RIGHT INTO SANDTON DRIVE, TURN RIGHT INTO WILLIAM NICO, TURN LEFT REPUBLIC ROAD, TURN RIGHT JAN SMUTS AVENUE, LEFT INTO RANDBURG MALL TAXI RANK(OFF-LOAD & PICK- UP), LEFT INTO JAN SMUTS AVENUE, RIGHT INTO HENDRICK VERWOERD DRIVE, LEFT INTO HOMESTEAD TAXI RANK

RETURN: TURN LEFT INTO HENDRIK VERWORED DRIVE, RIGHT INTO PETER PLACE, LEFT INTO THE SHOPPING CENTER, RETURN TO HENDRIK VERWOERD DRIVE, LEFT INTO JAN SMUTS, RIGHT INTO RANBURG MALL TAXI RANK, PICK-UP, TRAVEL BACK WITH THE SAME ROUTE AS ABOVE.

7.1.1.6. JOHANNESBURG PARK CENTRAL TAXI RANK/JACK MINCER (Origin), WATERFRONT/AVENTURA GOLF MAIN TAXI RANK (Destination) - GPCOJATA0318(1001KS1001L100051460)FROM JOHANNESBURG PARK CENTRAL TAXI RANK, LEFT INTO TWIST, PROCEED TO CLAREDON PLACE, PROCEED TO EMPIRE ROAD, RIGHT INTO JAN SMUTS, LEFT INTO REPUBLIC ROAD, LEFT INTO WATER FRONT SHOPPING CENTRE (AVENTURA GOLF MAIN TAXI RANK).

RETURN: THE SAME ROUTE IN REVERSE UP TO EMPIRE ROAD, RIGHT INTO CLAREDON PLACE, RIGHT INTO CLAIM STREET, RIGHT INTO PLEIN STREETINTO JACK MINCER TAXI RANK

7.1.1.7. JOHANNESBURG PARK CENTRAL TAXI RANK/JACK MINCER (Origin), BRYANSTON TEMPORARY ALLOCATED TAXI RANK (Destination) - GPCOJATA0317(1001KS1001L000051461)FROM JOHANNESBURG PARK CENTRAL TAXI RANK, TURN LEFT INTO TWIST STREET, INTO EMPIRE ROAD, RIGHT INTO JAN SMUTS AVENUE, RIGHT INTO WILLIAM NICOL HIGHWAY, INTO BRYANSTON SHOPPING CENTRE TEMPORARY ALLOCATED TAXI RANK AT CORNER HOBART ROAD AND WILLIAM NICOL HIGHWAY.

RETURN: INTO WILLIAM NICOL, VIA SILOWNS BACK INT WILLIAM NICOL, INTO JAN SMUTS, LEFT INTO EMPIRE, RIGHT INTO CLAIM STREET, AND RIGHT INTO PLEIN STREET INTO PARK CENTRAL.

7.1.1.8. JOHANNESBURG PARK CENTRAL TAXI RANK/JACK MINCER (Origin), FOURWAYS SHOPPING CENTRE MAIN TAXI RANK (Destination) - GPCOJATA0338(1001KS1001LE00051466)FROM JOHANNESBURG PARK CENTRAL TAXI RANK/ JACK MINCER, TURN LEFT INTO TWIST STREET, TURN RIGHT INTO CLAREDON PLACE, PROCEED TO LOUIS BOTHA AVENUE, TURN LEFT INTO HOUGHTON DRIVE, PROCEED TO JOE SLOVO DRIVE, INTO N1 NORTH , PROCEED TO BEN SCHOEMAN INTO ROODEPOORT HIGHWAY, TURN LEFT R511 WILLIAM NICOL DRIVE, TURN SLOWNS SHOPPING CENTER, BACK INTO WILLIAM NICOL, LEFT INTO KING FISCHER STREET, INTO DOUGLASDALE SHOPPING CENTRE, BACK INTO WILLIAM NICOL, TURN RIGHT INTO MONTE CASINO BULARVARD, INTO TAXI RANK AT MONTE CASINO (OFF-LOADING & PICK UP PASSENGERS), TURN LEFT INTO WITTENKOPEN ROAD, RIGHT INTO PINELOPE STREET, INTO FOURWAYS CROSSING SHOPPING CENTRE, LEFT INTO WILLIAM NICOL, INTO GRAIGAVON STREET, INTO FOURWAY SHOPPING CENTRE (OFF-LOADING PASSENGERS), PROCEED TO ROOS STREET, TURN RIGHT INTO URANIUM STREET, RIGHT INTO LONEHILL BULAVARD INTO LONHILLE SHOPPING CENTRE, INTO TAXI LOADING BAY,

RETURN JOURNEY:

TURN RIGHT INTO LONEHILLE BOULEVARD, TURN LEFT INTO MAIN ROAD LEFT INTO ZINNIA ROAD INTO CASTLE KAYALAMI. BACK INTO MAIN ROAD. TURN RIGHT INTO WITKOPPEN ROAD, RIGHT INTO WILLIAM NICOL, AND LEFT INTO GRAIGAVON INTO FOURWAYS TAXI RANK. BACK TO JOHANNESBURG USING THE SAME ROUTE.

1) AOGPGP0110971 2) B NGEMA 6902125275082

6

4) not available New OL

6)

 3) 130-13TH AVENUE, ALEXANDRA, JOHANNESBURG, 2090 ALEXANDRA TAXI ASSOCIATION
 5) 1 x 14 (Seating)
 Gazette Number: GPGWR294(NEW APPL) (30 Jun 2017)

- 7.1.) Proposed List of Routes
- 7.1.1.) Minibus taxi-type service
- 7.1.1.1. JOHANNESBURG PARK CENTRAL TAXI RANK/JACK MINCER (Origin), FOURWAYS SHOPPING CENTRE MAIN TAXI RANK (Destination) - GPCOJATA0338(1001KS1001LE00051466)FROM JOHANNESBURG PARK CENTRAL TAXI RANK/ JACK MINCER, TURN LEFT INTO TWIST STREET, TURN RIGHT INTO CLAREDON PLACE, PROCEED TO LOUIS BOTHA AVENUE, TURN LEFT INTO HOUGHTON DRIVE, PROCEED TO JOE SLOVO DRIVE, INTO N1 NORTH, PROCEED TO BEN SCHOEMAN INTO ROODEPOORT HIGHWAY, TURN LEFT R511 WILLIAM NICOL DRIVE, TURN SLOWNS SHOPPING CENTER, BACK INTO WILLIAM NICOL, LEFT INTO KING FISCHER STREET, INTO DOUGLASDALE SHOPPING CENTRE, BACK INTO WILLIAM NICOL, TURN RIGHT INTO MONTE CASINO BULARVARD, INTO TAXI RANK AT MONTE CASINO (OFF-LOADING & PICK UP PASSENGERS), TURN LEFT INTO WITTENKOPEN ROAD, RIGHT INTO PINELOPE STREET, INTO FOURWAYS CROSSING SHOPPING CENTRE, LEFT INTO WILLIAM NICOL, INTO GRAIGAVON STREET, INTO FOURWAY SHOPPING CENTRE, OFF-LOADING PASSENGERS), PROCEED TO ROOS STREET, TURN RIGHT INTO URANIUM STREET, RIGHT INTO LONEHILL BULAVARD INTO LONHILLE SHOPPING CENTRE, INTO TAXI LOADING BAY,

RETURN JOURNEY:

TURN RIGHT INTO LONEHILLE BOULEVARD, TURN LEFT INTO MAIN ROAD LEFT INTO ZINNIA ROAD INTO CASTLE KAYALAMI. BACK INTO MAIN ROAD. TURN RIGHT INTO WITKOPPEN ROAD, RIGHT INTO WILLIAM NICOL, AND LEFT INTO GRAIGAVON INTO FOURWAYS TAXI RANK. BACK TO JOHANNESBURG USING THE SAME ROUTE.

- 7.1.1.2. JOHANNESBURG PARK CENTRAL TAXI RANK/JACK MINCER (Origin), SANDTON MAIN TAXI RANK @ 5TH STREET (Destination) - GPCOJATA0328(1001KS1001KU00051467)FROM JOHANNESBURG PARK CENTRAL TAXI RANK/ JACK MINCER, TURN LEFT INTO TWIST, TURN RIGHT INTO CLARENDEN PLACE, PROCEED TO LOUIS BOTHA AVENUE, LEFT INTO HOUGHTON DRIVE INTO JOE SLOVO DRIVE, TURN RIGHT INTO NEWTON ROAD, TURN LEFT WEST STREET, PROCEED STRAIGHT INTO CENTRAL STREET. TURN RIGHT INTO PRETORIA STREET VIA OAKLANDS, LEFT INTO KRUGER STREET, TURN LEFT INTO ATHOL OAKLANDS ROADS VIA BERNAM, TURN LEFT INTO CENTRAL AVENUE, TURN RIGHT INTO RIVONIA ROAD. LEFT INTO SANDTON TAXI RANK, BACK INTO RIVONIA ROAD, TURN LEFT INTO GRAYSTON DRIVE, TURN RIGHT INTO 11TH STREET IN BENMORE. VIA PARKMORE BUS AND TAXI TERMINAL , PROCEED TO PARKMORE GARDERNS, TURN RIGHT INTO OLYMPIA AVENUE, PROCEED INTO COLERAINE DRIVE TURN LEFT INTO BALLYCLARE DRIVE, RIGHT INTO RIVER CLUB SHOPPING CETRE, LFET INTO COLERAINE DRIVE, TURN LEFT INTO SUMMIT DRIVE INTO RIVERSIDE SHOPING CENTRE, BACK INTO BRYNSTON DRIVE, BACK INTO SUMMIT DRIVE VIA MORNING SHOPPING CENTRE, PROCEED TO MORNING SIDE MANOR, BACK INTO RIVONIA ROAD, RIGHT INTO RIVONIA BOULERVARD, LEFT INTO 12TH STREET, PETER VALE BACK INTO RIVONIA ROAD, LEFT INTO WITKOPEN, R564, LEFT INTO CAMBRIDGE BUSINESS PARK, INTO CAMBRIDGE ROAD INTO PETER VALE, TURN RIGHT INTO PAULSHOF PROCEED TO UMHLANGA AVENUE, LEFT INTO WITKOPEN ROAD(R564), LEFT INTO RIVONIA ROAD, PROCEED TO LEEUKOP GOLF COURSE.RETURN TO LEEUKOP ROAD INTO THE SHOPPING CENTER, INTO RIVONIA ROAD, LEFT INTO WITKOPEN, LEFT INTO NANYUKI ROAD INT SUNNINGHILL BUSINNES PARK, BACK INTO NANYUKI ROAD INTO BOLLING AVENUE. INTO GALOR MANOR, RIGHT INTO GALOR MANOR SHOPPING CENTER, BACK INTO BOLLING ROAD, STRAIGHT INTO KRAMER VILLE CBD AREA, PROCEED TO CATHRINE STREET, INTO 5TH STREET TAXI RANK IN SANDTON.
- 7.1.1.3. JOHANNESBURG PARK CENTRAL TAXI RANK/JACK MINCER (Origin), BRYANSTON TEMPORARY ALLOCATED TAXI RANK (Destination) - GPCOJATA0317(1001KS1001L000051461)FROM JOHANNESBURG PARK CENTRAL TAXI RANK, TURN LEFT INTO TWIST STREET, INTO EMPIRE ROAD, RIGHT INTO JAN SMUTS AVENUE, RIGHT INTO WILLIAM NICOL HIGHWAY, INTO BRYANSTON SHOPPING CENTRE TEMPORARY ALLOCATED TAXI RANK AT CORNER HOBART ROAD AND WILLIAM NICOL HIGHWAY.

RETURN: INTO WILLIAM NICOL, VIA SILOWNS BACK INT WILLIAM NICOL, INTO JAN SMUTS, LEFT INTO EMPIRE, RIGHT INTO CLAIM STREET, AND RIGHT INTO PLEIN STREET INTO PARK CENTRAL.

7.1.1.4. JOHANNESBURG PARK CENTRAL TAXI RANK/JACK MINCER (Origin), WATERFRONT/AVENTURA GOLF MAIN TAXI RANK (Destination) - GPCOJATA0318(1001KS1001L100051460)FROM JOHANNESBURG PARK CENTRAL TAXI RANK, LEFT INTO TWIST, PROCEED TO CLAREDON PLACE, PROCEED TO EMPIRE ROAD, RIGHT INTO JAN SMUTS, LEFT INTO REPUBLIC ROAD, LEFT INTO WATER FRONT SHOPPING CENTRE (AVENTURA GOLF MAIN TAXI RANK).

RETURN: THE SAME ROUTE IN REVERSE UP TO EMPIRE ROAD, RIGHT INTO CLAREDON PLACE, RIGHT INTO CLAIM STREET, RIGHT INTO PLEIN STREETINTO JACK MINCER TAXI RANK

7.1.1.5. RANDBURG MALL TAXI RANK @ JAN SMUTS & HENDRICK VERWOERD DRIVE (Origin), JOHANNESBURG PARK CENTRAL TAXI RANK/JACK MINCER (Destination) - GPCOJATA0340(1001L81001KS00051471)FROM RANDBURG MALL TAXI RANK AT JAN SMUTS AND HENDRICK VERWOERD AVENUES, TURN RIGHT INTO JAN SMUTS AVENUE, LEFT INTO WELLS AVENUE, PROCEED INTO MAIN AVENUE, RIGHT INTO 4TH AVENUE, PROCEED INTO 7TH AVENUE, LEFT INTO NEW TOWN AVENUE, VIA KILLARNEY, RIGHT INTO JOE SLOVO DRIVE, PROCEED INTO HOUGHTON DRIVE, RIGHT INTO LOUIS BOTHA AVENUE, TURN LEFT INTO CLAIM STREET, TURN RIGHT INTO PLEIN STREET INTO JACK MINCER/PARK CENTRAL TAXI RANK.

RETURN JOURNEY: LEFT INTO TWIST STREET, RIGHT INTO CLAREDON PLACE, THEN FOLLOW THE ROUTE AS ABOVE.

7.1.1.6. ALEXANDRA MAIN TAXI RANK @ 15TH AVENUE (Origin), RANDBURG MAIN TAXI RANK @ HOMESTEAD AND HENDRICK VERWOERD DRIVE (Destination) - GPCOJATA0330(1001KI1001LA00051474)FROM 15TH AVENUE TAXI RANK, TURN RIGHT INTO ROOSEVELT, TURN RIGHT WATT STREET, INTO PAN AFRICA TAXI RANK, LEFT INTO 3RD STREET, RIGHT INTO WATT, LEFT INTO MAIN PRETORIA ROAD, TURN RIGHT ARKWRIGHT ROAD, PROCEED INTO KATHRINE STREET, PROCEED TO GRAYSTON DRIVE, TURN RIGHT INTO SANDTON DRIVE, TURN RIGHT INTO WILLIAM NICO, TURN LEFT REPUBLIC ROAD, TURN RIGHT JAN SMUTS AVENUE, LEFT INTO RANDBURG MALL TAXI RANK(OFF-LOAD & PICK- UP), LEFT INTO JAN SMUTS AVENUE, RIGHT INTO HENDRICK VERWOERD DRIVE, LEFT INTO HOMESTEAD TAXI RANK

RETURN: TURN LEFT INTO HENDRIK VERWORED DRIVE, RIGHT INTO PETER PLACE, LEFT INTO THE SHOPPING CENTER, RETURN TO HENDRIK VERWOERD DRIVE, LEFT INTO JAN SMUTS, RIGHT INTO RANBURG MALL TAXI RANK, PICK-UP, TRAVEL BACK WITH THE SAME ROUTE AS ABOVE.

7.1.1.7. ALEXANDRA MAIN TAXI RANK @ 15TH AVENUE (Origin), SANDTON MAIN TAXI RANK @ 5TH STREET (Destination) - GPCOJATA0331(1001KI1001KU00051436)FROM ALEXANDRA MAIN TAXI RANK @ 15TH AVENUE, TURN RIGHT INTO ROOSEVELDT, RIGHT INTO WATT STREET, INTO PAN AFRICA TAXI RANK, LEFT INTO 3RD STREET, TURN RIGHT INTO WATT STREET, LEFT INTO MAIN PRETORIA ROAD, TURN RIGHT ARKWRITE ROAD, PROCEED TO GRAYSTON DRIVE, TURN LEFT INTO KATHERINE STREET, TURN RIGHT INTO 5TH STREET TAXI RANK, LEFT INTO RIVONIA ROAD, TURN LEFT INTO WEST STREET, LEFT INTO GRAYSTON DRIVE, TURN RIGHT INTO 11TH AVENUE IN BENMORE, PROCEED INTO PARKMORE BUS TAXI TERMINALS, PROCEED TO PARKMORE GARDEN, TURN RIGHT INTO OLYMPIA AVENUE, PROCEED INTO CALORAIN DRIVE, TURN LEFT INTO BALLYCLARE DRIVE, RIGHT INTO RIVER CLUB SHOPPING CEBTRE, BACK INTO COLORANE DRIVE, LEFT INTO SUMMIT DRIVE, INTO BRYANSTON, TURN RIGHT INTO RIVERSIDE SHOPPING CENTRE, BACK INTO BRYNSTON DRIVE, INTO BRYNSTON SHOPPING CENTRE, BACK INTO BRYSTON DRIVE, INTO SUMMIT DIVE INTO MORNING SIDE SHOPPING CENTRE, LEFT INTO RIVONIA ROAD VI AMORNING SIDE MANOR, INO RIVONIA BOULEVARD, BACK TO RIVONIA ROAD, LEFT INTO 12TH AVENUE, INTO PETERVALE SHOPPING CETRE, BACK INTO RIVONIA ROAD, LEFT INTO WITKOPEN ROAD, TURN RIGHT INTO PAULSHOF, BACK INTO WITKOPEN ROAD, TURN LEFT IN WILLIAM NICOL INOT MONTECASINO BOULEVARD, BACK IN WILLIAM NICOL DRIVE, VIA SLOWNS SHOPPING CENTER, BACK INTO WILLIAM NICOL, LEFT INTO KING FISHER STREET, PROCEED INTO DOUGLAS SHOPPING CENTRE. BACK INTO WILLIAM NICOL, LEFT INTO FOURWAY SHOPPING CENTRE. BACK INTO WILLIAM NICOL VIA FOURWAYS GARDEN VIA LONEHILL SHOPPING CENTRE, BACK INTO MAIN ROAD, LEFT INTO WITKOPEN, LEFT INTO SUNNINGHILL BUSINESS PARK, TURN BACK WITH NANYUKA STREET INTO BOWLING STREET INTO GALOR MANOR, INTO GALOR MANOR SHOPPING CENTRE, LEFT INTO KELVIN DRIVE, INTO WOODMEAD SHOPPING CENTRE, LEFT INTO MAIN PRETORIA ROAD, INTO GIBSON DRIVE, INTO BARKLEY SHOPPING CENTRE, INTO KELVIN SHOPPING CENTRE, BACK INTO MAIN PRETORIA, INTO WOODLANDS DRIVE, LEFT INTO BOWLING STREET, INTO KRAMERVILLE CBD AREA, INTO CATHRINE STREET, **RIGHT INTO 5TH STREET TAXI RANK**

RETURN WITH THE SAME ROUTE AS ABOVE IN REVERSE

- 7.1.1.8. JOHANNESBURG PARK CENTRAL TAXI RANK/JACK MINCER (Origin), SANDTON MAIN TAXI RANK @ 5TH STREET (Destination) - GPCOJATA0329(1001KS1001KU00051458)FROM JOHANNESBURG PARK CENTRAL TAXI RANK, LEFT INTO TWIST STREET, RIGHT CLARENDON PLACE, PROCEED TO LOUIS BOTHA, LEFT HOUGHTON DRIVE, PROCEED TO JOE SLOVO DRIVE TURN INTO RIGHT 2ND STREET, LEFT INTO WEST STREET, PROCEED INTO CENTRAL STREET, RIGHT INTO KRUGER STREET, LEFT INTO ATHOL OAKLANDS, VIA BERNAM, LEFT INTO CORLETT DRIVE, RIGHT INTO RUDD, VIA ILLOVO, INTO RIVONIA ROAD, LEFT INTO WITKOPPEN, INTO CAMBRIDGE ROAD IN PETERVALE. BACK TO SANDTON MAIN TAXI RANK AT 5TH STREET AND BACK IN THE SAME ROUTE IN REVERSE.
- 7.1.1.9. JOHANNESBURG PARK CENTRAL TAXI RANK/JACK MINCER (Origin), RANDBURG MAIN TAXI RANK @ HOMESTEAD ROAD (Destination) - GPCOJATA0325(1001KS1001L700051457)FROM JOHANNESBURG PARK CENTRAL TAXI RANK, LEFT INTO TWIST STREET PROCEED INTO EMPIRE ROAD, RIGHT INTO JAN SMUTS

AVENUE, LEFT INTO RANDBURG TAXI RANK (OFF-LOAD), BACK INTO JAN SMUTS, RIGHT INTO HENDRICK VERWOERD DRIVE, LEFT INTO HOMESTEAD TAXI RANK (OFF-LOAD), BACK INTO HENDRICK VERWOERD INTO MAIN ROAD, TURN LEFT INTO WILLIAM NICOL, INTO SLOWNS SHOPPING CENTRE, BACK INTO WILLIAM NICOL, RIGHT INTO PETER PLACE, INTO HOMESTEAD TAXI RANK. RETURN WITH THE SAME ROUTE AS ABOVE

1) AOGPGP011097 7	1 2) B NGEMA 6902125275082	3) 130-13TH AVENUE, ALEXANDRA, JOHANNESBURG, 2090 ALEXANDRA TAXI ASSOCIATION	
4) not available	New OL	5) 1 x 14 (Seating)	
6)		Gazette Number: GPGWR294(NEW APPL) (30 Jun 2017)	

7.1.) Proposed List of Routes

7.1.1.) Minibus taxi-type service

- 7.1.1.1. JOHANNESBURG PARK CENTRAL TAXI RANK/JACK MINCER (Origin), RANDBURG MAIN TAXI RANK @ HOMESTEAD ROAD (Destination) - GPCOJATA0325(1001KS1001L700051457)FROM JOHANNESBURG PARK CENTRAL TAXI RANK, LEFT INTO TWIST STREET PROCEED INTO EMPIRE ROAD, RIGHT INTO JAN SMUTS AVENUE, LEFT INTO RANDBURG TAXI RANK (OFF-LOAD), BACK INTO JAN SMUTS, RIGHT INTO HENDRICK VERWOERD DRIVE, LEFT INTO HOMESTEAD TAXI RANK (OFF-LOAD), BACK INTO HENDRICK VERWOERD INTO MAIN ROAD, TURN LEFT INTO WILLIAM NICOL, INTO SLOWNS SHOPPING CENTRE, BACK INTO WILLIAM NICOL, RIGHT INTO PETER PLACE, INTO HOMESTEAD TAXI RANK. RETURN WITH THE SAME ROUTE AS ABOVE
- 7.1.1.2. JOHANNESBURG PARK CENTRAL TAXI RANK/JACK MINCER (Origin), SANDTON MAIN TAXI RANK @ 5TH STREET (Destination) - GPCOJATA0329(1001KS1001KU00051458)FROM JOHANNESBURG PARK CENTRAL TAXI RANK, LEFT INTO TWIST STREET, RIGHT CLARENDON PLACE, PROCEED TO LOUIS BOTHA, LEFT HOUGHTON DRIVE, PROCEED TO JOE SLOVO DRIVE TURN INTO RIGHT 2ND STREET, LEFT INTO WEST STREET, PROCEED INTO CENTRAL STREET, RIGHT INTO KRUGER STREET, LEFT INTO ATHOL OAKLANDS, VIA BERNAM, LEFT INTO CORLETT DRIVE, RIGHT INTO RUDD, VIA ILLOVO, INTO RIVONIA ROAD, LEFT INTO WITKOPPEN, INTO CAMBRIDGE ROAD IN PETERVALE. BACK TO SANDTON MAIN TAXI RANK AT 5TH STREET AND BACK IN THE SAME ROUTE IN REVERSE.
- 7.1.1.3. ALEXANDRA MAIN TAXI RANK @ 15TH AVENUE (Origin), SANDTON MAIN TAXI RANK @ 5TH STREET (Destination) - GPCOJATA0331(1001KI1001KU00051436)FROM ALEXANDRA MAIN TAXI RANK @ 15TH AVENUE, TURN RIGHT INTO ROOSEVELDT, RIGHT INTO WATT STREET, INTO PAN AFRICA TAXI RANK, LEFT INTO 3RD STREET, TURN RIGHT INTO WATT STREET, LEFT INTO MAIN PRETORIA ROAD, TURN RIGHT ARKWRITE ROAD, PROCEED TO GRAYSTON DRIVE, TURN LEFT INTO KATHERINE STREET, TURN RIGHT INTO 5TH STREET TAXI RANK, LEFT INTO RIVONIA ROAD, TURN LEFT INTO WEST STREET, LEFT INTO GRAYSTON DRIVE, TURN RIGHT INTO 11TH AVENUE IN BENMORE, PROCEED INTO PARKMORE BUS TAXI TERMINALS, PROCEED TO PARKMORE GARDEN, TURN RIGHT INTO OLYMPIA AVENUE, PROCEED INTO CALORAIN DRIVE, TURN LEFT INTO BALLYCLARE DRIVE, RIGHT INTO RIVER CLUB SHOPPING CEBTRE, BACK INTO COLORANE DRIVE, LEFT INTO SUMMIT DRIVE, INTO BRYANSTON, TURN RIGHT INTO RIVERSIDE SHOPPING CENTRE, BACK INTO BRYNSTON DRIVE, INTO BRYNSTON SHOPPING CENTRE, BACK INTO BRYSTON DRIVE, INTO SUMMIT DIVE INTO MORNING SIDE SHOPPING CENTRE, LEFT INTO RIVONIA ROAD VI AMORNING SIDE MANOR, INO RIVONIA BOULEVARD, BACK TO RIVONIA ROAD, LEFT INTO 12TH AVENUE, INTO PETERVALE SHOPPING CETRE, BACK INTO RIVONIA ROAD, LEFT INTO WITKOPEN ROAD, TURN RIGHT INTO PAULSHOF, BACK INTO WITKOPEN ROAD, TURN LEFT IN WILLIAM NICOL INOT MONTECASINO BOULEVARD, BACK IN WILLIAM NICOL DRIVE, VIA SLOWNS SHOPPING CENTER, BACK INTO WILLIAM NICOL, LEFT INTO KING FISHER STREET, PROCEED INTO DOUGLAS SHOPPING CENTRE, BACK INTO WILLIAM NICOL, LEFT INTO FOURWAY SHOPPING CENTRE, BACK INTO WILLIAM NICOL VIA FOURWAYS GARDEN VIA LONEHILL SHOPPING CENTRE, BACK INTO MAIN ROAD, LEFT INTO WITKOPEN, LEFT INTO SUNNINGHILL BUSINESS PARK, TURN BACK WITH NANYUKA STREET INTO BOWLING STREET INTO GALOR MANOR. INTO GALOR MANOR SHOPPING CENTRE, LEFT INTO KELVIN DRIVE. INTO WOODMEAD SHOPPING CENTRE, LEFT INTO MAIN PRETORIA ROAD, INTO GIBSON DRIVE, INTO BARKLEY SHOPPING CENTRE, INTO KELVIN SHOPPING CENTRE, BACK INTO MAIN PRETORIA, INTO WOODLANDS DRIVE, LEFT INTO BOWLING STREET, INTO KRAMERVILLE CBD AREA, INTO CATHRINE STREET, **RIGHT INTO 5TH STREET TAXI RANK**

RETURN WITH THE SAME ROUTE AS ABOVE IN REVERSE

7.1.1.4. RANDBURG MALL TAXI RANK @ JAN SMUTS & HENDRICK VERWOERD DRIVE (Origin), JOHANNESBURG PARK CENTRAL TAXI RANK/JACK MINCER (Destination) - GPCOJATA0340(1001L81001KS00051471)FROM RANDBURG MALL TAXI RANK AT JAN SMUTS AND HENDRICK VERWOERD AVENUES, TURN RIGHT INTO JAN SMUTS

AVENUE, LEFT INTO WELLS AVENUE, PROCEED INTO MAIN AVENUE, RIGHT INTO 4TH AVENUE, PROCEED INTO 7TH AVENUE, LEFT INTO NEW TOWN AVENUE, VIA KILLARNEY, RIGHT INTO JOE SLOVO DRIVE, PROCEED INTO HOUGHTON DRIVE, RIGHT INTO LOUIS BOTHA AVENUE, TURN LEFT INTO CLAIM STREET, TURN RIGHT INTO PLEIN STREET INTO JACK MINCER/PARK CENTRAL TAXI RANK.

RETURN JOURNEY: LEFT INTO TWIST STREET, RIGHT INTO CLAREDON PLACE, THEN FOLLOW THE ROUTE AS ABOVE.

7.1.1.5. ALEXANDRA MAIN TAXI RANK @ 15TH AVENUE (Origin), RANDBURG MAIN TAXI RANK @ HOMESTEAD AND HENDRICK VERWOERD DRIVE (Destination) - GPCOJATA0330(1001KI1001LA00051474)FROM 15TH AVENUE TAXI RANK, TURN RIGHT INTO ROOSEVELT, TURN RIGHT WATT STREET, INTO PAN AFRICA TAXI RANK, LEFT INTO 3RD STREET, RIGHT INTO WATT, LEFT INTO MAIN PRETORIA ROAD, TURN RIGHT ARKWRIGHT ROAD, PROCEED INTO KATHRINE STREET, PROCEED TO GRAYSTON DRIVE, TURN RIGHT INTO SANDTON DRIVE, TURN RIGHT INTO WILLIAM NICO, TURN LEFT REPUBLIC ROAD, TURN RIGHT JAN SMUTS AVENUE, LEFT INTO RANDBURG MALL TAXI RANK(OFF-LOAD & PICK- UP), LEFT INTO JAN SMUTS AVENUE, RIGHT INTO HENDRICK VERWOERD DRIVE, LEFT INTO HOMESTEAD TAXI RANK

RETURN: TURN LEFT INTO HENDRIK VERWORED DRIVE, RIGHT INTO PETER PLACE, LEFT INTO THE SHOPPING CENTER, RETURN TO HENDRIK VERWOERD DRIVE, LEFT INTO JAN SMUTS, RIGHT INTO RANBURG MALL TAXI RANK, PICK-UP, TRAVEL BACK WITH THE SAME ROUTE AS ABOVE.

7.1.1.6. JOHANNESBURG PARK CENTRAL TAXI RANK/JACK MINCER (Origin), BRYANSTON TEMPORARY ALLOCATED TAXI RANK (Destination) - GPCOJATA0317(1001KS1001L000051461)FROM JOHANNESBURG PARK CENTRAL TAXI RANK, TURN LEFT INTO TWIST STREET, INTO EMPIRE ROAD, RIGHT INTO JAN SMUTS AVENUE, RIGHT INTO WILLIAM NICOL HIGHWAY, INTO BRYANSTON SHOPPING CENTRE TEMPORARY ALLOCATED TAXI RANK AT CORNER HOBART ROAD AND WILLIAM NICOL HIGHWAY.

RETURN: INTO WILLIAM NICOL, VIA SILOWNS BACK INT WILLIAM NICOL, INTO JAN SMUTS, LEFT INTO EMPIRE, RIGHT INTO CLAIM STREET, AND RIGHT INTO PLEIN STREET INTO PARK CENTRAL.

- 7.1.1.7. JOHANNESBURG PARK CENTRAL TAXI RANK/JACK MINCER (Origin), SANDTON MAIN TAXI RANK @ 5TH STREET (Destination) - GPCOJATA0328(1001KS1001KU00051467) FROM JOHANNESBURG PARK CENTRAL TAXI RANK/ JACK MINCER, TURN LEFT INTO TWIST, TURN RIGHT INTO CLARENDEN PLACE, PROCEED TO LOUIS BOTHA AVENUE, LEFT INTO HOUGHTON DRIVE INTO JOE SLOVO DRIVE, TURN RIGHT INTO NEWTON ROAD, TURN LEFT WEST STREET, PROCEED STRAIGHT INTO CENTRAL STREET. TURN RIGHT INTO PRETORIA STREET VIA OAKLANDS, LEFT INTO KRUGER STREET, TURN LEFT INTO ATHOL OAKLANDS ROADS VIA BERNAM, TURN LEFT INTO CENTRAL AVENUE, TURN RIGHT INTO RIVONIA ROAD. LEFT INTO SANDTON TAXI RANK, BACK INTO RIVONIA ROAD, TURN LEFT INTO GRAYSTON DRIVE, TURN RIGHT INTO 11TH STREET IN BENMORE. VIA PARKMORE BUS AND TAXI TERMINAL , PROCEED TO PARKMORE GARDERNS, TURN RIGHT INTO OLYMPIA AVENUE, PROCEED INTO COLERAINE DRIVE TURN LEFT INTO BALLYCLARE DRIVE, RIGHT INTO RIVER CLUB SHOPPING CETRE, LFET INTO COLERAINE DRIVE, TURN LEFT INTO SUMMIT DRIVE INTO RIVERSIDE SHOPING CENTRE, BACK INTO BRYNSTON DRIVE, BACK INTO SUMMIT DRIVE VIA MORNING SHOPPING CENTRE, PROCEED TO MORNING SIDE MANOR, BACK INTO RIVONIA ROAD, RIGHT INTO RIVONIA BOULERVARD, LEFT INTO 12TH STREET, PETER VALE BACK INTO RIVONIA ROAD, LEFT INTO WITKOPEN, R564, LEFT INTO CAMBRIDGE BUSINESS PARK, INTO CAMBRIDGE ROAD INTO PETER VALE, TURN RIGHT INTO PAULSHOF PROCEED TO UMHLANGA AVENUE, LEFT INTO WITKOPEN ROAD(R564), LEFT INTO RIVONIA ROAD, PROCEED TO LEEUKOP GOLF COURSE.RETURN TO LEEUKOP ROAD INTO THE SHOPPING CENTER, INTO RIVONIA ROAD, LEFT INTO WITKOPEN, LEFT INTO NANYUKI ROAD INT SUNNINGHILL BUSINNES PARK, BACK INTO NANYUKI ROAD INTO BOLLING AVENUE, INTO GALOR MANOR, RIGHT INTO GALOR MANOR SHOPPING CENTER, BACK INTO BOLLING ROAD, STRAIGHT INTO KRAMER VILLE CBD AREA, PROCEED TO CATHRINE STREET, INTO 5TH STREET TAXI RANK IN SANDTON.
- 7.1.1.8. JOHANNESBURG PARK CENTRAL TAXI RANK/JACK MINCER (Origin), WATERFRONT/AVENTURA GOLF MAIN TAXI RANK (Destination) - GPCOJATA0318(1001KS1001L100051460)FROM JOHANNESBURG PARK CENTRAL TAXI RANK, LEFT INTO TWIST, PROCEED TO CLAREDON PLACE, PROCEED TO EMPIRE ROAD, RIGHT INTO JAN SMUTS, LEFT INTO REPUBLIC ROAD, LEFT INTO WATER FRONT SHOPPING CENTRE (AVENTURA GOLF MAIN TAXI RANK).

RETURN: THE SAME ROUTE IN REVERSE UP TO EMPIRE ROAD, RIGHT INTO CLAREDON PLACE, RIGHT INTO CLAIM STREET, RIGHT INTO PLEIN STREETINTO JACK MINCER TAXI RANK

7.1.1.9. JOHANNESBURG PARK CENTRAL TAXI RANK/JACK MINCER (Origin), FOURWAYS SHOPPING CENTRE MAIN TAXI RANK (Destination) - GPCOJATA0338(1001KS1001LE00051466)FROM JOHANNESBURG PARK CENTRAL

TAXI RANK/ JACK MINCER, TURN LEFT INTO TWIST STREET, TURN RIGHT INTO CLAREDON PLACE, PROCEED TO LOUIS BOTHA AVENUE, TURN LEFT INTO HOUGHTON DRIVE, PROCEED TO JOE SLOVO DRIVE, INTO N1 NORTH, PROCEED TO BEN SCHOEMAN INTO ROODEPOORT HIGHWAY, TURN LEFT R511 WILLIAM NICOL DRIVE, TURN SLOWNS SHOPPING CENTER, BACK INTO WILLIAM NICOL, LEFT INTO KING FISCHER STREET, INTO DOUGLASDALE SHOPPING CENTRE, BACK INTO WILLIAM NICOL, TURN RIGHT INTO MONTE CASINO BULARVARD, INTO TAXI RANK AT MONTE CASINO (OFF-LOADING & PICK UP PASSENGERS), TURN LEFT INTO WITTENKOPEN ROAD, RIGHT INTO PINELOPE STREET, INTO FOURWAYS CROSSING SHOPPING CENTRE, LEFT INTO WILLIAM NICOL, INTO GRAIGAVON STREET, INTO FOURWAY SHOPPING CENTRE (OFF-LOADING PASSENGERS), PROCEED TO ROOS STREET, TURN RIGHT INTO URANIUM STREET, RIGHT INTO LONEHILL BULAVARD INTO LONHILLE SHOPPING CENTRE, INTO TAXI LOADING BAY,

RETURN JOURNEY:

TURN RIGHT INTO LONEHILLE BOULEVARD, TURN LEFT INTO MAIN ROAD LEFT INTO ZINNIA ROAD INTO CASTLE KAYALAMI. BACK INTO MAIN ROAD. TURN RIGHT INTO WITKOPPEN ROAD, RIGHT INTO WILLIAM NICOL, AND LEFT INTO GRAIGAVON INTO FOURWAYS TAXI RANK. BACK TO JOHANNESBURG USING THE SAME ROUTE.

1) AOGPGP0110971 2) B NGEMA 6902125275082 8		2) B NGEMA 6902125275082	 130-13TH AVENUE, ALEXANDRA, JOHANNESBURG, 2090 ALEXANDRA TAXI ASSOCIATION 	
	not available	New OL	5) 1 x 14 (Seating)	
	6)		Gazette Number:	GPGWR294(NEW APPL) (30 Jun 2017)

7.1.) Proposed List of Routes

7.1.1.) Minibus taxi-type service

- 7.1.1.1. JOHANNESBURG PARK CENTRAL TAXI RANK/JACK MINCER (Origin), SANDTON MAIN TAXI RANK @ 5TH STREET (Destination) - GPCOJATA0328(1001KS1001KU00051467)FROM JOHANNESBURG PARK CENTRAL TAXI RANK/ JACK MINCER, TURN LEFT INTO TWIST, TURN RIGHT INTO CLARENDEN PLACE, PROCEED TO LOUIS BOTHA AVENUE, LEFT INTO HOUGHTON DRIVE INTO JOE SLOVO DRIVE, TURN RIGHT INTO NEWTON ROAD, TURN LEFT WEST STREET, PROCEED STRAIGHT INTO CENTRAL STREET. TURN RIGHT INTO PRETORIA STREET VIA OAKLANDS, LEFT INTO KRUGER STREET, TURN LEFT INTO ATHOL OAKLANDS ROADS VIA BERNAM, TURN LEFT INTO CENTRAL AVENUE, TURN RIGHT INTO RIVONIA ROAD. LEFT INTO SANDTON TAXI RANK, BACK INTO RIVONIA ROAD, TURN LEFT INTO GRAYSTON DRIVE, TURN RIGHT INTO 11TH STREET IN BENMORE. VIA PARKMORE BUS AND TAXI TERMINAL, PROCEED TO PARKMORE GARDERNS, TURN RIGHT INTO OLYMPIA AVENUE, PROCEED INTO COLERAINE DRIVE TURN LEFT INTO BALLYCLARE DRIVE, RIGHT INTO RIVER CLUB SHOPPING CETRE, LFET INTO COLERAINE DRIVE, TURN LEFT INTO SUMMIT DRIVE INTO RIVERSIDE SHOPING CENTRE, BACK INTO BRYNSTON DRIVE, BACK INTO SUMMIT DRIVE VIA MORNING SHOPPING CENTRE, PROCEED TO MORNING SIDE MANOR, BACK INTO RIVONIA ROAD, RIGHT INTO RIVONIA BOULERVARD, LEFT INTO 12TH STREET, PETER VALE BACK INTO RIVONIA ROAD, LEFT INTO WITKOPEN, R564, LEFT INTO CAMBRIDGE BUSINESS PARK, INTO CAMBRIDGE ROAD INTO PETER VALE, TURN RIGHT INTO PAULSHOF PROCEED TO UMHLANGA AVENUE, LEFT INTO WITKOPEN ROAD(R564), LEFT INTO RIVONIA ROAD, PROCEED TO LEEUKOP GOLF COURSE.RETURN TO LEEUKOP ROAD INTO THE SHOPPING CENTER, INTO RIVONIA ROAD, LEFT INTO WITKOPEN, LEFT INTO NANYUKI ROAD INT SUNNINGHILL BUSINNES PARK, BACK INTO NANYUKI ROAD INTO BOLLING AVENUE, INTO GALOR MANOR, RIGHT INTO GALOR MANOR SHOPPING CENTER, BACK INTO BOLLING ROAD, STRAIGHT INTO KRAMER VILLE CBD AREA, PROCEED TO CATHRINE STREET, INTO 5TH STREET TAXI RANK IN SANDTON.
- 7.1.1.2. JOHANNESBURG PARK CENTRAL TAXI RANK/JACK MINCER (Origin), BRYANSTON TEMPORARY ALLOCATED TAXI RANK (Destination) - GPCOJATA0317(1001KS1001L000051461)FROM JOHANNESBURG PARK CENTRAL TAXI RANK, TURN LEFT INTO TWIST STREET, INTO EMPIRE ROAD, RIGHT INTO JAN SMUTS AVENUE, RIGHT INTO WILLIAM NICOL HIGHWAY, INTO BRYANSTON SHOPPING CENTRE TEMPORARY ALLOCATED TAXI RANK AT CORNER HOBART ROAD AND WILLIAM NICOL HIGHWAY.

RETURN: INTO WILLIAM NICOL, VIA SILOWNS BACK INT WILLIAM NICOL, INTO JAN SMUTS, LEFT INTO EMPIRE, RIGHT INTO CLAIM STREET, AND RIGHT INTO PLEIN STREET INTO PARK CENTRAL.

7.1.1.3. JOHANNESBURG PARK CENTRAL TAXI RANK/JACK MINCER (Origin), WATERFRONT/AVENTURA GOLF MAIN TAXI RANK (Destination) - GPCOJATA0318(1001KS1001L100051460)FROM JOHANNESBURG PARK CENTRAL TAXI RANK, LEFT INTO TWIST, PROCEED TO CLAREDON PLACE, PROCEED TO EMPIRE ROAD, RIGHT INTO JAN SMUTS, LEFT INTO REPUBLIC ROAD, LEFT INTO WATER FRONT SHOPPING CENTRE (AVENTURA GOLF MAIN

TAXI RANK).

RETURN: THE SAME ROUTE IN REVERSE UP TO EMPIRE ROAD, RIGHT INTO CLAREDON PLACE, RIGHT INTO CLAIM STREET, RIGHT INTO PLEIN STREETINTO JACK MINCER TAXI RANK

7.1.1.4. RANDBURG MALL TAXI RANK @ JAN SMUTS & HENDRICK VERWOERD DRIVE (Origin), JOHANNESBURG PARK CENTRAL TAXI RANK/JACK MINCER (Destination) - GPCOJATA0340(1001L81001KS00051471)FROM RANDBURG MALL TAXI RANK AT JAN SMUTS AND HENDRICK VERWOERD AVENUES, TURN RIGHT INTO JAN SMUTS AVENUE, LEFT INTO WELLS AVENUE, PROCEED INTO MAIN AVENUE, RIGHT INTO 4TH AVENUE, PROCEED INTO 7TH AVENUE, LEFT INTO NEW TOWN AVENUE, VIA KILLARNEY, RIGHT INTO JOE SLOVO DRIVE, PROCEED INTO HOUGHTON DRIVE, RIGHT INTO LOUIS BOTHA AVENUE, TURN LEFT INTO CLAIM STREET, TURN RIGHT INTO PLEIN STREET INTO JACK MINCER/PARK CENTRAL TAXI RANK.

RETURN JOURNEY: LEFT INTO TWIST STREET, RIGHT INTO CLAREDON PLACE, THEN FOLLOW THE ROUTE AS ABOVE.

- 7.1.1.5. JOHANNESBURG PARK CENTRAL TAXI RANK/JACK MINCER (Origin), SANDTON MAIN TAXI RANK @ 5TH STREET (Destination) - GPCOJATA0329(1001KS1001KU00051458)FROM JOHANNESBURG PARK CENTRAL TAXI RANK, LEFT INTO TWIST STREET, RIGHT CLARENDON PLACE, PROCEED TO LOUIS BOTHA, LEFT HOUGHTON DRIVE, PROCEED TO JOE SLOVO DRIVE TURN INTO RIGHT 2ND STREET, LEFT INTO WEST STREET, PROCEED INTO CENTRAL STREET, RIGHT INTO KRUGER STREET, LEFT INTO ATHOL OAKLANDS, VIA BERNAM, LEFT INTO CORLETT DRIVE, RIGHT INTO RUDD, VIA ILLOVO, INTO RIVONIA ROAD, LEFT INTO WITKOPPEN, INTO CAMBRIDGE ROAD IN PETERVALE. BACK TO SANDTON MAIN TAXI RANK AT 5TH STREET AND BACK IN THE SAME ROUTE IN REVERSE.
- 7.1.1.6. JOHANNESBURG PARK CENTRAL TAXI RANK/JACK MINCER (Origin), RANDBURG MAIN TAXI RANK @ HOMESTEAD ROAD (Destination) - GPCOJATA0325(1001KS1001L700051457)FROM JOHANNESBURG PARK CENTRAL TAXI RANK, LEFT INTO TWIST STREET PROCEED INTO EMPIRE ROAD, RIGHT INTO JAN SMUTS AVENUE, LEFT INTO RANDBURG TAXI RANK (OFF-LOAD), BACK INTO JAN SMUTS, RIGHT INTO HENDRICK VERWOERD DRIVE, LEFT INTO HOMESTEAD TAXI RANK (OFF-LOAD), BACK INTO HENDRICK VERWOERD INTO MAIN ROAD, TURN LEFT INTO WILLIAM NICOL, INTO SLOWNS SHOPPING CENTRE, BACK INTO WILLIAM NICOL, RIGHT INTO PETER PLACE, INTO HOMESTEAD TAXI RANK. RETURN WITH THE SAME ROUTE AS ABOVE

AOGPGP0110971 2) B NGEMA 6902125275082
 9
 4) not available New OL

4) not ava6)

 3) 130-13TH AVENUE, ALEXANDRA, JOHANNESBURG, 2090 ALEXANDRA TAXI ASSOCIATION
 5) 1 x 14 (Seating) Gazette Number: GPGWR294(NEW APPL) (30 Jun 2017)

7.1.) Proposed List of Routes

7.1.1.) Minibus taxi-type service

- 7.1.1.1. JOHANNESBURG PARK CENTRAL TAXI RANK/JACK MINCER (Origin), SANDTON MAIN TAXI RANK @ 5TH STREET (Destination) - GPCOJATA0329(1001KS1001KU00051458)FROM JOHANNESBURG PARK CENTRAL TAXI RANK, LEFT INTO TWIST STREET, RIGHT CLARENDON PLACE, PROCEED TO LOUIS BOTHA, LEFT HOUGHTON DRIVE, PROCEED TO JOE SLOVO DRIVE TURN INTO RIGHT 2ND STREET, LEFT INTO WEST STREET, PROCEED INTO CENTRAL STREET, RIGHT INTO KRUGER STREET, LEFT INTO ATHOL OAKLANDS, VIA BERNAM, LEFT INTO CORLETT DRIVE, RIGHT INTO RUDD, VIA ILLOVO, INTO RIVONIA ROAD, LEFT INTO WITKOPPEN, INTO CAMBRIDGE ROAD IN PETERVALE. BACK TO SANDTON MAIN TAXI RANK AT 5TH STREET AND BACK IN THE SAME ROUTE IN REVERSE.
- 7.1.1.2. ALEXANDRA MAIN TAXI RANK @ 15TH AVENUE (Origin), SANDTON MAIN TAXI RANK @ 5TH STREET (Destination) - GPCOJATA0331(1001KI1001KU00051436)FROM ALEXANDRA MAIN TAXI RANK @ 15TH AVENUE, TURN RIGHT INTO ROOSEVELDT, RIGHT INTO WATT STREET, INTO PAN AFRICA TAXI RANK, LEFT INTO 3RD STREET, TURN RIGHT INTO WATT STREET, LEFT INTO MAIN PRETORIA ROAD, TURN RIGHT ARKWRITE ROAD, PROCEED TO GRAYSTON DRIVE, TURN LEFT INTO KATHERINE STREET, TURN RIGHT INTO 5TH STREET TAXI RANK, LEFT INTO RIVONIA ROAD, TURN LEFT INTO WEST STREET, LEFT INTO GRAYSTON DRIVE, TURN RIGHT INTO 11TH AVENUE IN BENMORE, PROCEED INTO PARKMORE BUS TAXI TERMINALS, PROCEED TO PARKMORE GARDEN, TURN RIGHT INTO OLYMPIA AVENUE, PROCEED INTO CALORAIN DRIVE, TURN LEFT

INTO BALLYCLARE DRIVE, RIGHT INTO RIVER CLUB SHOPPING CEBTRE, BACK INTO COLORANE DRIVE, LEFT INTO SUMMIT DRIVE, INTO BRYANSTON, TURN RIGHT INTO RIVERSIDE SHOPPING CENTRE, BACK INTO BRYNSTON DRIVE, INTO BRYNSTON SHOPPING CENTRE, BACK INTO BRYSTON DRIVE, INTO SUMMIT DIVE, INTO MORNING SIDE SHOPPING CENTRE, LEFT INTO RIVONIA ROAD VI AMORNING SIDE MANOR, INO RIVONIA BOULEVARD, BACK TO RIVONIA ROAD, LEFT INTO 12TH AVENUE, INTO PETERVALE SHOPPING CETRE, BACK INTO RIVONIA ROAD, LEFT INTO WITKOPEN ROAD, TURN RIGHT INTO PAULSHOF, BACK INTO WITKOPEN ROAD, TURN LEFT IN WILLIAM NICOL INOT MONTECASINO BOULEVARD, BACK IN WILLIAM NICOL DRIVE, VIA SLOWNS SHOPPING CENTER, BACK INTO WILLIAM NICOL, LEFT INTO KING FISHER STREET, PROCEED INTO DOUGLAS SHOPPING CENTRE, BACK INTO WILLIAM NICOL, LEFT INTO FOURWAY SHOPPING CENTRE, BACK INTO WILLIAM NICOL VIA FOURWAYS GARDEN VIA LONEHILL SHOPPING CENTRE, BACK INTO MAIN ROAD, LEFT INTO WITKOPEN, LEFT INTO SUNNINGHILL BUSINESS PARK, TURN BACK WITH NANYUKA STREET INTO BOWLING STREET INTO GALOR MANOR, INTO GALOR MANOR SHOPPING CENTRE, LEFT INTO KELVIN DRIVE, INTO WOODMEAD SHOPPING CENTRE, LEFT INTO MAIN PRETORIA ROAD, INTO GIBSON DRIVE, INTO BARKLEY SHOPPING CENTRE, INTO KELVIN SHOPPING CENTRE, BACK INTO MAIN PRETORIA, INTO WOODLANDS DRIVE, LEFT INTO BOWLING STREET, INTO KRAMERVILLE CBD AREA, INTO CATHRINE STREET, **RIGHT INTO 5TH STREET TAXI RANK**

RETURN WITH THE SAME ROUTE AS ABOVE IN REVERSE

- 7.1.1.3. JOHANNESBURG PARK CENTRAL TAXI RANK/JACK MINCER (Origin), RANDBURG MAIN TAXI RANK @ HOMESTEAD ROAD (Destination) - GPCOJATA0325(1001KS1001L700051457)FROM JOHANNESBURG PARK CENTRAL TAXI RANK, LEFT INTO TWIST STREET PROCEED INTO EMPIRE ROAD, RIGHT INTO JAN SMUTS AVENUE, LEFT INTO RANDBURG TAXI RANK (OFF-LOAD), BACK INTO JAN SMUTS, RIGHT INTO HENDRICK VERWOERD DRIVE, LEFT INTO HOMESTEAD TAXI RANK (OFF-LOAD), BACK INTO HENDRICK VERWOERD INTO MAIN ROAD, TURN LEFT INTO WILLIAM NICOL, INTO SLOWNS SHOPPING CENTRE, BACK INTO WILLIAM NICOL, RIGHT INTO PETER PLACE, INTO HOMESTEAD TAXI RANK. RETURN WITH THE SAME ROUTE AS ABOVE
- 7.1.1.4. RANDBURG MALL TAXI RANK @ JAN SMUTS & HENDRICK VERWOERD DRIVE (Origin), JOHANNESBURG PARK CENTRAL TAXI RANK/JACK MINCER (Destination) - GPCOJATA0340(1001L81001KS00051471)FROM RANDBURG MALL TAXI RANK AT JAN SMUTS AND HENDRICK VERWOERD AVENUES, TURN RIGHT INTO JAN SMUTS AVENUE, LEFT INTO WELLS AVENUE, PROCEED INTO MAIN AVENUE, RIGHT INTO 4TH AVENUE, PROCEED INTO 7TH AVENUE, LEFT INTO NEW TOWN AVENUE, VIA KILLARNEY, RIGHT INTO JOE SLOVO DRIVE, PROCEED INTO HOUGHTON DRIVE, RIGHT INTO LOUIS BOTHA AVENUE, TURN LEFT INTO CLAIM STREET, TURN RIGHT INTO PLEIN STREET INTO JACK MINCER/PARK CENTRAL TAXI RANK.

RETURN JOURNEY: LEFT INTO TWIST STREET, RIGHT INTO CLAREDON PLACE, THEN FOLLOW THE ROUTE AS ABOVE.

7.1.1.5. ALEXANDRA MAIN TAXI RANK @ 15TH AVENUE (Origin), RANDBURG MAIN TAXI RANK @ HOMESTEAD AND HENDRICK VERWOERD DRIVE (Destination) - GPCOJATA0330(1001KI1001LA00051474)FROM 15TH AVENUE TAXI RANK, TURN RIGHT INTO ROOSEVELT, TURN RIGHT WATT STREET, INTO PAN AFRICA TAXI RANK, LEFT INTO 3RD STREET, RIGHT INTO WATT, LEFT INTO MAIN PRETORIA ROAD, TURN RIGHT ARKWRIGHT ROAD, PROCEED INTO KATHRINE STREET, PROCEED TO GRAYSTON DRIVE, TURN RIGHT INTO SANDTON DRIVE, TURN RIGHT INTO WILLIAM NICO, TURN LEFT REPUBLIC ROAD, TURN RIGHT JAN SMUTS AVENUE, LEFT INTO RANDBURG MALL TAXI RANK(OFF-LOAD & PICK- UP), LEFT INTO JAN SMUTS AVENUE, RIGHT INTO HENDRICK VERWOERD DRIVE, LEFT INTO HOMESTEAD TAXI RANK

RETURN: TURN LEFT INTO HENDRIK VERWORED DRIVE, RIGHT INTO PETER PLACE, LEFT INTO THE SHOPPING CENTER, RETURN TO HENDRIK VERWOERD DRIVE, LEFT INTO JAN SMUTS, RIGHT INTO RANBURG MALL TAXI RANK, PICK-UP, TRAVEL BACK WITH THE SAME ROUTE AS ABOVE.

7.1.1.6. JOHANNESBURG PARK CENTRAL TAXI RANK/JACK MINCER (Origin), WATERFRONT/AVENTURA GOLF MAIN TAXI RANK (Destination) - GPCOJATA0318(1001KS1001L100051460)FROM JOHANNESBURG PARK CENTRAL TAXI RANK, LEFT INTO TWIST, PROCEED TO CLAREDON PLACE, PROCEED TO EMPIRE ROAD, RIGHT INTO JAN SMUTS, LEFT INTO REPUBLIC ROAD, LEFT INTO WATER FRONT SHOPPING CENTRE (AVENTURA GOLF MAIN TAXI RANK).

RETURN: THE SAME ROUTE IN REVERSE UP TO EMPIRE ROAD, RIGHT INTO CLAREDON PLACE, RIGHT INTO CLAIM STREET, RIGHT INTO PLEIN STREETINTO JACK MINCER TAXI RANK

7.1.1.7. JOHANNESBURG PARK CENTRAL TAXI RANK/JACK MINCER (Origin), BRYANSTON TEMPORARY ALLOCATED TAXI RANK (Destination) - GPCOJATA0317(1001KS1001L000051461)FROM JOHANNESBURG PARK CENTRAL TAXI

RANK, TURN LEFT INTO TWIST STREET, INTO EMPIRE ROAD, RIGHT INTO JAN SMUTS AVENUE, RIGHT INTO WILLIAM NICOL HIGHWAY, INTO BRYANSTON SHOPPING CENTRE TEMPORARY ALLOCATED TAXI RANK AT CORNER HOBART ROAD AND WILLIAM NICOL HIGHWAY.

RETURN: INTO WILLIAM NICOL, VIA SILOWNS BACK INT WILLIAM NICOL, INTO JAN SMUTS, LEFT INTO EMPIRE, RIGHT INTO CLAIM STREET, AND RIGHT INTO PLEIN STREET INTO PARK CENTRAL.

- 7.1.1.8. JOHANNESBURG PARK CENTRAL TAXI RANK/JACK MINCER (Origin), SANDTON MAIN TAXI RANK @ 5TH STREET (Destination) - GPCOJATA0328(1001KS1001KU00051467)FROM JOHANNESBURG PARK CENTRAL TAXI RANK/ JACK MINCER, TURN LEFT INTO TWIST, TURN RIGHT INTO CLARENDEN PLACE, PROCEED TO LOUIS BOTHA AVENUE, LEFT INTO HOUGHTON DRIVE INTO JOE SLOVO DRIVE, TURN RIGHT INTO NEWTON ROAD, TURN LEFT WEST STREET, PROCEED STRAIGHT INTO CENTRAL STREET. TURN RIGHT INTO PRETORIA STREET VIA OAKLANDS, LEFT INTO KRUGER STREET, TURN LEFT INTO ATHOL OAKLANDS ROADS VIA BERNAM, TURN LEFT INTO CENTRAL AVENUE, TURN RIGHT INTO RIVONIA ROAD. LEFT INTO SANDTON TAXI RANK, BACK INTO RIVONIA ROAD, TURN LEFT INTO GRAYSTON DRIVE, TURN RIGHT INTO 11TH STREET IN BENMORE. VIA PARKMORE BUS AND TAXI TERMINAL , PROCEED TO PARKMORE GARDERNS, TURN RIGHT INTO OLYMPIA AVENUE, PROCEED INTO COLERAINE DRIVE TURN LEFT INTO BALLYCLARE DRIVE, RIGHT INTO RIVER CLUB SHOPPING CETRE, LFET INTO COLERAINE DRIVE, TURN LEFT INTO SUMMIT DRIVE INTO RIVERSIDE SHOPING CENTRE, BACK INTO BRYNSTON DRIVE, BACK INTO SUMMIT DRIVE VIA MORNING SHOPPING CENTRE, PROCEED TO MORNING SIDE MANOR, BACK INTO RIVONIA ROAD, RIGHT INTO RIVONIA BOULERVARD, LEFT INTO 12TH STREET, PETER VALE BACK INTO RIVONIA ROAD, LEFT INTO WITKOPEN, R564, LEFT INTO CAMBRIDGE BUSINESS PARK, INTO CAMBRIDGE ROAD INTO PETER VALE, TURN RIGHT INTO PAULSHOF PROCEED TO UMHLANGA AVENUE, LEFT INTO WITKOPEN ROAD(R564), LEFT INTO RIVONIA ROAD, PROCEED TO LEEUKOP GOLF COURSE.RETURN TO LEEUKOP ROAD INTO THE SHOPPING CENTER, INTO RIVONIA ROAD, LEFT INTO WITKOPEN, LEFT INTO NANYUKI ROAD INT SUNNINGHILL BUSINNES PARK, BACK INTO NANYUKI ROAD INTO BOLLING AVENUE, INTO GALOR MANOR, RIGHT INTO GALOR MANOR SHOPPING CENTER, BACK INTO BOLLING ROAD, STRAIGHT INTO KRAMER VILLE CBD AREA, PROCEED TO CATHRINE STREET, INTO 5TH STREET TAXI RANK IN SANDTON.
- 7.1.1.9. JOHANNESBURG PARK CENTRAL TAXI RANK/JACK MINCER (Origin), FOURWAYS SHOPPING CENTRE MAIN TAXI RANK (Destination) - GPCOJATA0338(1001KS1001LE00051466)FROM JOHANNESBURG PARK CENTRAL TAXI RANK/ JACK MINCER, TURN LEFT INTO TWIST STREET, TURN RIGHT INTO CLAREDON PLACE, PROCEED TO LOUIS BOTHA AVENUE, TURN LEFT INTO HOUGHTON DRIVE, PROCEED TO JOE SLOVO DRIVE, INTO N1 NORTH , PROCEED TO BEN SCHOEMAN INTO ROODEPOORT HIGHWAY, TURN LEFT R511 WILLIAM NICOL DRIVE, TURN SLOWNS SHOPPING CENTER, BACK INTO WILLIAM NICOL, LEFT INTO KING FISCHER STREET, INTO DOUGLASDALE SHOPPING CENTRE, BACK INTO WILLIAM NICOL, TURN RIGHT INTO MONTE CASINO BULARVARD, INTO TAXI RANK AT MONTE CASINO (OFF-LOADING & PICK UP PASSENGERS), TURN LEFT INTO WITTENKOPEN ROAD, RIGHT INTO PINELOPE STREET, INTO FOURWAYS CROSSING SHOPPING CENTRE, LEFT INTO WILLIAM NICOL, INTO GRAIGAVON STREET, INTO FOURWAY SHOPPING CENTRE (OFF-LOADING PASSENGERS), PROCEED TO ROOS STREET, TURN RIGHT INTO URANIUM STREET, RIGHT INTO LONEHILL BULAVARD INTO LONHILLE SHOPPING CENTRE, INTO TAXI LOADING BAY,

RETURN JOURNEY:

TURN RIGHT INTO LONEHILLE BOULEVARD, TURN LEFT INTO MAIN ROAD LEFT INTO ZINNIA ROAD INTO CASTLE KAYALAMI. BACK INTO MAIN ROAD. TURN RIGHT INTO WITKOPPEN ROAD, RIGHT INTO WILLIAM NICOL, AND LEFT INTO GRAIGAVON INTO FOURWAYS TAXI RANK. BACK TO JOHANNESBURG USING THE SAME ROUTE.

1) AOGPGP0111026 2)	T SHEZI 6006305014087
6	

4) not available New OL6)

3) 437 ORCHATD STREET, BRAMLY, JOHANNESBURG, 2090 ALEXANDRA TAXI ASSOCIATION
5) 1 x 14 (Seating)
Gazette Number: GPGWR294(NEW APPL) (30 Jun 2017)

7.1.) Proposed List of Routes

7.1.1.) Minibus taxi-type service

7.1.1.1. JOHANNESBURG PARK CENTRAL TAXI RANK/JACK MINCER (Origin), SANDTON MAIN TAXI RANK @ 5TH STREET (Destination) - GPCOJATA0328(1001KS1001KU00051467)FROM JOHANNESBURG PARK CENTRAL TAXI RANK/ JACK MINCER, TURN LEFT INTO TWIST, TURN RIGHT INTO CLARENDEN PLACE, PROCEED TO LOUIS

BOTHA AVENUE, LEFT INTO HOUGHTON DRIVE INTO JOE SLOVO DRIVE, TURN RIGHT INTO NEWTON ROAD, TURN LEFT WEST STREET, PROCEED STRAIGHT INTO CENTRAL STREET. TURN RIGHT INTO PRETORIA STREET VIA OAKLANDS, LEFT INTO KRUGER STREET, TURN LEFT INTO ATHOL OAKLANDS ROADS VIA BERNAM, TURN LEFT INTO CENTRAL AVENUE, TURN RIGHT INTO RIVONIA ROAD. LEFT INTO SANDTON TAXI RANK, BACK INTO RIVONIA ROAD, TURN LEFT INTO GRAYSTON DRIVE, TURN RIGHT INTO 11TH STREET IN BENMORE. VIA PARKMORE BUS AND TAXI TERMINAL, PROCEED TO PARKMORE GARDERNS, TURN RIGHT INTO OLYMPIA AVENUE, PROCEED INTO COLERAINE DRIVE TURN LEFT INTO BALLYCLARE DRIVE, RIGHT INTO RIVER CLUB SHOPPING CETRE, LFET INTO COLERAINE DRIVE, TURN LEFT INTO SUMMIT DRIVE INTO RIVERSIDE SHOPING CENTRE, BACK INTO BRYNSTON DRIVE, BACK INTO SUMMIT DRIVE VIA MORNING SHOPPING CENTRE, PROCEED TO MORNING SIDE MANOR, BACK INTO RIVONIA ROAD, RIGHT INTO RIVONIA BOULERVARD, LEFT INTO 12TH STREET, PETER VALE BACK INTO RIVONIA ROAD, LEFT INTO WITKOPEN, R564, LEFT INTO CAMBRIDGE BUSINESS PARK, INTO CAMBRIDGE ROAD INTO PETER VALE, TURN RIGHT INTO PAULSHOF PROCEED TO UMHLANGA AVENUE, LEFT INTO WITKOPEN ROAD(R564), LEFT INTO RIVONIA ROAD. PROCEED TO LEEUKOP GOLF COURSE.RETURN TO LEEUKOP ROAD INTO THE SHOPPING CENTER, INTO RIVONIA ROAD, LEFT INTO WITKOPEN, LEFT INTO NANYUKI ROAD INT SUNNINGHILL BUSINNES PARK, BACK INTO NANYUKI ROAD INTO BOLLING AVENUE, INTO GALOR MANOR, RIGHT INTO GALOR MANOR SHOPPING CENTER, BACK INTO BOLLING ROAD, STRAIGHT INTO KRAMER VILLE CBD AREA, PROCEED TO CATHRINE STREET, INTO 5TH STREET TAXI RANK IN SANDTON.

7.1.1.2. ALEXANDRA MAIN TAXI RANK @ 15TH AVENUE (Origin), RANDBURG MAIN TAXI RANK @ HOMESTEAD AND HENDRICK VERWOERD DRIVE (Destination) - GPCOJATA0330(1001KI1001LA00051474)FROM 15TH AVENUE TAXI RANK, TURN RIGHT INTO ROOSEVELT, TURN RIGHT WATT STREET, INTO PAN AFRICA TAXI RANK, LEFT INTO 3RD STREET, RIGHT INTO WATT, LEFT INTO MAIN PRETORIA ROAD, TURN RIGHT ARKWRIGHT ROAD, PROCEED INTO KATHRINE STREET, PROCEED TO GRAYSTON DRIVE, TURN RIGHT INTO SANDTON DRIVE, TURN RIGHT INTO WILLIAM NICO, TURN LEFT REPUBLIC ROAD, TURN RIGHT JAN SMUTS AVENUE, LEFT INTO RANDBURG MALL TAXI RANK(OFF-LOAD & PICK- UP), LEFT INTO JAN SMUTS AVENUE, RIGHT INTO HENDRICK VERWOERD DRIVE, LEFT INTO HOMESTEAD TAXI RANK

RETURN: TURN LEFT INTO HENDRIK VERWORED DRIVE, RIGHT INTO PETER PLACE, LEFT INTO THE SHOPPING CENTER, RETURN TO HENDRIK VERWOERD DRIVE, LEFT INTO JAN SMUTS, RIGHT INTO RANBURG MALL TAXI RANK, PICK-UP, TRAVEL BACK WITH THE SAME ROUTE AS ABOVE.

- 7.1.1.3. ALEXANDRA MAIN TAXI RANK @ 15TH AVENUE (Origin), ALEXANDRA LOCAL OPERATIONS (Destination) -GPCOJATA0327(1001KI1001L900051483)FROM ALEXANDRA MAIN TAXI RANK AT 15TH AVENUE ALEXANDRA VIA THE FOLLOWING ROUTES TO PAN AFRICA: SELBOURNE STREET, INTO JOE NHLANHLA STREET, VASCO DA GAM, MALBORO, ROOSEVELT, EASTBANK, TSUTSUMANI VILLAGE AND LONDON ROAD, AND BACK INTO THE RANK AT 15TH AVENUE RANK, IN REVERSE.
- 7.1.1.4. JOHANNESBURG PARK CENTRAL TAXI RANK/JACK MINCER (Origin), SANDTON MAIN TAXI RANK @ 5TH STREET (Destination) - GPCOJATA0329(1001KS1001KU00051458)FROM JOHANNESBURG PARK CENTRAL TAXI RANK, LEFT INTO TWIST STREET, RIGHT CLARENDON PLACE, PROCEED TO LOUIS BOTHA, LEFT HOUGHTON DRIVE, PROCEED TO JOE SLOVO DRIVE TURN INTO RIGHT 2ND STREET, LEFT INTO WEST STREET, PROCEED INTO CENTRAL STREET, RIGHT INTO KRUGER STREET, LEFT INTO ATHOL OAKLANDS, VIA BERNAM, LEFT INTO CORLETT DRIVE, RIGHT INTO RUDD, VIA ILLOVO, INTO RIVONIA ROAD, LEFT INTO WITKOPPEN, INTO CAMBRIDGE ROAD IN PETERVALE. BACK TO SANDTON MAIN TAXI RANK AT 5TH STREET AND BACK IN THE SAME ROUTE IN REVERSE.
- 7.1.1.5. ALEXANDRA MAIN TAXI RANK @ 15TH AVENUE (Origin), SANDTON MAIN TAXI RANK @ 5TH STREET (Destination) - GPCOJATA0331(1001KI1001KU00051436)FROM ALEXANDRA MAIN TAXI RANK @ 15TH AVENUE, TURN RIGHT INTO ROOSEVELDT, RIGHT INTO WATT STREET, INTO PAN AFRICA TAXI RANK, LEFT INTO 3RD STREET, TURN RIGHT INTO WATT STREET, LEFT INTO MAIN PRETORIA ROAD, TURN RIGHT ARKWRITE ROAD, PROCEED TO GRAYSTON DRIVE, TURN LEFT INTO KATHERINE STREET, TURN RIGHT INTO 5TH STREET TAXI RANK, LEFT INTO RIVONIA ROAD, TURN LEFT INTO WEST STREET, LEFT INTO GRAYSTON DRIVE, TURN RIGHT INTO 11TH AVENUE IN BENMORE, PROCEED INTO PARKMORE BUS TAXI TERMINALS, PROCEED TO PARKMORE GARDEN, TURN RIGHT INTO OLYMPIA AVENUE, PROCEED INTO CALORAIN DRIVE, TURN LEFT INTO BALLYCLARE DRIVE, RIGHT INTO RIVER CLUB SHOPPING CEBTRE, BACK INTO COLORANE DRIVE, LEFT INTO SUMMIT DRIVE, INTO BRYANSTON, TURN RIGHT INTO RIVERSIDE SHOPPING CENTRE, BACK INTO BRYNSTON DRIVE, INTO BRYNSTON SHOPPING CENTRE, BACK INTO BRYSTON DRIVE, INTO SUMMIT DIVE INTO MORNING SIDE SHOPPING CENTRE, LEFT INTO RIVONIA ROAD VI AMORNING SIDE MANOR, INO RIVONIA BOULEVARD, BACK TO RIVONIA ROAD, LEFT INTO 12TH AVENUE, INTO PETERVALE SHOPPING CETRE, BACK INTO RIVONIA ROAD, LEFT INTO WITKOPEN ROAD, TURN RIGHT INTO PAULSHOF, BACK INTO WITKOPEN ROAD, TURN LEFT IN WILLIAM NICOL INOT MONTECASINO BOULEVARD, BACK IN WILLIAM NICOL DRIVE, VIA SLOWNS SHOPPING CENTER, BACK INTO WILLIAM NICOL, LEFT INTO KING FISHER STREET, PROCEED INTO DOUGLAS SHOPPING CENTRE, BACK INTO WILLIAM NICOL, LEFT INTO FOURWAY SHOPPING CENTRE, BACK

INTO WILLIAM NICOL VIA FOURWAYS GARDEN VIA LONEHILL SHOPPING CENTRE, BACK INTO MAIN ROAD, LEFT INTO WITKOPEN, LEFT INTO SUNNINGHILL BUSINESS PARK, TURN BACK WITH NANYUKA STREET INTO BOWLING STREET INTO GALOR MANOR, INTO GALOR MANOR SHOPPING CENTRE, LEFT INTO KELVIN DRIVE, INTO WOODMEAD SHOPPING CENTRE, LEFT INTO MAIN PRETORIA ROAD, INTO GIBSON DRIVE, INTO BARKLEY SHOPPING CENTRE, INTO KELVIN SHOPPING CENTRE, BACK INTO MAIN PRETORIA, INTO WOODLANDS DRIVE, LEFT INTO BOWLING STREET, INTO KRAMERVILLE CBD AREA, INTO CATHRINE STREET, RIGHT INTO 5TH STREET TAXI RANK

RETURN WITH THE SAME ROUTE AS ABOVE IN REVERSE

1) AOGPGP0111026 2) T SHEZI 6006305014087 9	3) 437 ORCHATD STREET, BRAMLY, JOHANNESBURG, 2090 ALEXANDRA TAXI ASSOCIATION
4) not available New OL	5) 1 x 14 (Seating)
6)	Gazette Number: GPGWR294(NEW APPL) (30 Jun 2017)
7.1.) Proposed List of Routes	

- 7.1.1.) Minibus taxi-type service
- 7.1.1.1. JOHANNESBURG PARK CENTRAL TAXI RANK/JACK MINCER (Origin), SANDTON MAIN TAXI RANK @ 5TH STREET (Destination) - GPCOJATA0329(1001KS1001KU00051458)FROM JOHANNESBURG PARK CENTRAL TAXI RANK, LEFT INTO TWIST STREET, RIGHT CLARENDON PLACE, PROCEED TO LOUIS BOTHA, LEFT HOUGHTON DRIVE, PROCEED TO JOE SLOVO DRIVE TURN INTO RIGHT 2ND STREET, LEFT INTO WEST STREET, PROCEED INTO CENTRAL STREET, RIGHT INTO KRUGER STREET, LEFT INTO ATHOL OAKLANDS, VIA BERNAM, LEFT INTO CORLETT DRIVE, RIGHT INTO RUDD, VIA ILLOVO, INTO RIVONIA ROAD, LEFT INTO WITKOPPEN, INTO CAMBRIDGE ROAD IN PETERVALE. BACK TO SANDTON MAIN TAXI RANK AT 5TH STREET AND BACK IN THE SAME ROUTE IN REVERSE.
- 7.1.1.2. ALEXANDRA MAIN TAXI RANK @ 15TH AVENUE (Origin), SANDTON MAIN TAXI RANK @ 5TH STREET (Destination) - GPCOJATA0331(1001KI1001KU00051436)FROM ALEXANDRA MAIN TAXI RANK @ 15TH AVENUE, TURN RIGHT INTO ROOSEVELDT, RIGHT INTO WATT STREET, INTO PAN AFRICA TAXI RANK, LEFT INTO 3RD STREET, TURN RIGHT INTO WATT STREET, LEFT INTO MAIN PRETORIA ROAD, TURN RIGHT ARKWRITE ROAD, PROCEED TO GRAYSTON DRIVE, TURN LEFT INTO KATHERINE STREET, TURN RIGHT INTO 5TH STREET TAXI RANK, LEFT INTO RIVONIA ROAD, TURN LEFT INTO WEST STREET, LEFT INTO GRAYSTON DRIVE, TURN RIGHT INTO 11TH AVENUE IN BENMORE, PROCEED INTO PARKMORE BUS TAXI TERMINALS, PROCEED TO PARKMORE GARDEN, TURN RIGHT INTO OLYMPIA AVENUE, PROCEED INTO CALORAIN DRIVE, TURN LEFT INTO BALLYCLARE DRIVE, RIGHT INTO RIVER CLUB SHOPPING CEBTRE, BACK INTO COLORANE DRIVE, LEFT INTO SUMMIT DRIVE, INTO BRYANSTON, TURN RIGHT INTO RIVERSIDE SHOPPING CENTRE, BACK INTO BRYNSTON DRIVE, INTO BRYNSTON SHOPPING CENTRE, BACK INTO BRYSTON DRIVE, INTO SUMMIT DIVE, INTO MORNING SIDE SHOPPING CENTRE, LEFT INTO RIVONIA ROAD VI AMORNING SIDE MANOR, INO RIVONIA BOULEVARD, BACK TO RIVONIA ROAD, LEFT INTO 12TH AVENUE, INTO PETERVALE SHOPPING CETRE, BACK INTO RIVONIA ROAD, LEFT INTO WITKOPEN ROAD, TURN RIGHT INTO PAULSHOF, BACK INTO WITKOPEN ROAD, TURN LEFT IN WILLIAM NICOL INOT MONTECASINO BOULEVARD, BACK IN WILLIAM NICOL DRIVE, VIA SLOWNS SHOPPING CENTER, BACK INTO WILLIAM NICOL, LEFT INTO KING FISHER STREET, PROCEED INTO DOUGLAS SHOPPING CENTRE, BACK INTO WILLIAM NICOL, LEFT INTO FOURWAY SHOPPING CENTRE, BACK INTO WILLIAM NICOL VIA FOURWAYS GARDEN VIA LONEHILL SHOPPING CENTRE, BACK INTO MAIN ROAD, LEFT INTO WITKOPEN, LEFT INTO SUNNINGHILL BUSINESS PARK, TURN BACK WITH NANYUKA STREET INTO BOWLING STREET INTO GALOR MANOR, INTO GALOR MANOR SHOPPING CENTRE, LEFT INTO KELVIN DRIVE, INTO WOODMEAD SHOPPING CENTRE, LEFT INTO MAIN PRETORIA ROAD, INTO GIBSON DRIVE, INTO BARKLEY SHOPPING CENTRE, INTO KELVIN SHOPPING CENTRE, BACK INTO MAIN PRETORIA, INTO WOODLANDS DRIVE, LEFT INTO BOWLING STREET, INTO KRAMERVILLE CBD AREA, INTO CATHRINE STREET, **RIGHT INTO 5TH STREET TAXI RANK**

RETURN WITH THE SAME ROUTE AS ABOVE IN REVERSE

7.1.1.3. JOHANNESBURG PARK CENTRAL TAXI RANK/JACK MINCER (Origin), SANDTON MAIN TAXI RANK @ 5TH STREET (Destination) - GPCOJATA0328(1001KS1001KU00051467)FROM JOHANNESBURG PARK CENTRAL TAXI RANK/ JACK MINCER, TURN LEFT INTO TWIST, TURN RIGHT INTO CLARENDEN PLACE, PROCEED TO LOUIS BOTHA AVENUE, LEFT INTO HOUGHTON DRIVE INTO JOE SLOVO DRIVE, TURN RIGHT INTO NEWTON ROAD, TURN LEFT WEST STREET, PROCEED STRAIGHT INTO CENTRAL STREET. TURN RIGHT INTO PRETORIA STREET VIA OAKLANDS, LEFT INTO KRUGER STREET, TURN LEFT INTO ATHOL OAKLANDS ROADS VIA BERNAM, TURN LEFT INTO CENTRAL AVENUE, TURN RIGHT INTO RIVONIA ROAD. LEFT INTO SANDTON TAXI RANK, BACK INTO RIVONIA ROAD, TURN LEFT INTO GRAYSTON DRIVE, TURN RIGHT INTO 11TH STREET IN BENMORE. VIA PARKMORE BUS AND TAXI TERMINAL, PROCEED TO PARKMORE GARDERNS, TURN RIGHT INTO OLYMPIA AVENUE, PROCEED INTO COLERAINE DRIVE TURN LEFT INTO BALLYCLARE DRIVE, RIGHT INTO RIVER CLUB SHOPPING CETRE, LFET INTO COLERAINE DRIVE, TURN LEFT INTO SUMMIT DRIVE INTO RIVERSIDE SHOPING CENTRE, BACK INTO BRYNSTON DRIVE, BACK INTO SUMMIT DRIVE VIA MORNING SHOPPING CENTRE, PROCEED TO MORNING SIDE MANOR, BACK INTO RIVONIA ROAD, RIGHT INTO RIVONIA BOULERVARD, LEFT INTO 12TH STREET, PETER VALE BACK INTO RIVONIA ROAD, LEFT INTO WITKOPEN, R564, LEFT INTO CAMBRIDGE BUSINESS PARK, INTO CAMBRIDGE ROAD INTO PETER VALE, TURN RIGHT INTO PAULSHOF PROCEED TO UMHLANGA AVENUE, LEFT INTO WITKOPEN ROAD(R564), LEFT INTO RIVONIA ROAD, PROCEED TO LEEUKOP GOLF COURSE.RETURN TO LEEUKOP ROAD INTO THE SHOPPING CENTER, INTO RIVONIA ROAD, LEFT INTO WITKOPEN, LEFT INTO NANYUKI ROAD INT SUNNINGHILL BUSINNES PARK, BACK INTO NANYUKI ROAD INTO BOLLING AVENUE, INTO GALOR MANOR, RIGHT INTO GALOR MANOR SHOPPING CENTER, BACK INTO BOLLING ROAD, STRAIGHT INTO KRAMER VILLE CBD AREA, PROCEED TO CATHRINE STREET, INTO 5TH STREET TAXI RANK IN SANDTON.

7.1.1.4. ALEXANDRA MAIN TAXI RANK @ 15TH AVENUE (Origin), RANDBURG MAIN TAXI RANK @ HOMESTEAD AND HENDRICK VERWOERD DRIVE (Destination) - GPCOJATA0330(1001KI1001LA00051474)FROM 15TH AVENUE TAXI RANK, TURN RIGHT INTO ROOSEVELT, TURN RIGHT WATT STREET, INTO PAN AFRICA TAXI RANK, LEFT INTO 3RD STREET, RIGHT INTO WATT, LEFT INTO MAIN PRETORIA ROAD, TURN RIGHT ARKWRIGHT ROAD, PROCEED INTO KATHRINE STREET, PROCEED TO GRAYSTON DRIVE, TURN RIGHT INTO SANDTON DRIVE, TURN RIGHT INTO WILLIAM NICO, TURN LEFT REPUBLIC ROAD, TURN RIGHT JAN SMUTS AVENUE, LEFT INTO RANDBURG MALL TAXI RANK(OFF-LOAD & PICK- UP), LEFT INTO JAN SMUTS AVENUE, RIGHT INTO HENDRICK VERWOERD DRIVE, LEFT INTO HOMESTEAD TAXI RANK

RETURN: TURN LEFT INTO HENDRIK VERWORED DRIVE, RIGHT INTO PETER PLACE, LEFT INTO THE SHOPPING CENTER, RETURN TO HENDRIK VERWOERD DRIVE, LEFT INTO JAN SMUTS, RIGHT INTO RANBURG MALL TAXI RANK, PICK-UP, TRAVEL BACK WITH THE SAME ROUTE AS ABOVE.

7.1.1.5. ALEXANDRA MAIN TAXI RANK @ 15TH AVENUE (Origin), ALEXANDRA LOCAL OPERATIONS (Destination) -GPCOJATA0327(1001KI1001L900051483)FROM ALEXANDRA MAIN TAXI RANK AT 15TH AVENUE ALEXANDRA VIA THE FOLLOWING ROUTES TO PAN AFRICA: SELBOURNE STREET, INTO JOE NHLANHLA STREET, VASCO DA GAM, MALBORO, ROOSEVELT, EASTBANK, TSUTSUMANI VILLAGE AND LONDON ROAD, AND BACK INTO THE RANK AT 15TH AVENUE RANK, IN REVERSE.

1) AOGPGP011102 1	7 2) T SHEZI 6006305014087	,	STREET, BRAMLY, RG, 2090 ALEXANDRA TAXI
 4) not available 6) 	New OL	5) 1 x 14 (Seating) Gazette Number:) GPGWR294(NEW APPL) (30 Jun 2017)

7.1.) Proposed List of Routes

7.1.1.) Minibus taxi-type service

- 7.1.1.1. ALEXANDRA MAIN TAXI RANK @ 15TH AVENUE (Origin), ALEXANDRA LOCAL OPERATIONS (Destination) -GPCOJATA0327(1001KI1001L900051483)FROM ALEXANDRA MAIN TAXI RANK AT 15TH AVENUE ALEXANDRA VIA THE FOLLOWING ROUTES TO PAN AFRICA: SELBOURNE STREET, INTO JOE NHLANHLA STREET, VASCO DA GAM, MALBORO, ROOSEVELT, EASTBANK, TSUTSUMANI VILLAGE AND LONDON ROAD, AND BACK INTO THE RANK AT 15TH AVENUE RANK, IN REVERSE.
- 7.1.1.2. ALEXANDRA MAIN TAXI RANK @ 15TH AVENUE (Origin), MIDRAND MAIN TAXI RANK @ HALFWAY HOUSE (Destination) - GPCOJATA0337(1001KI1001KN00051475)FROM ALEXANDRA MAIN TAXI RANK @ 15TH AVENUE, RIGHT INTO ROOSEVELDT STREET, RIGHT INTO WATT STREET, INTO PAN AFRICA TAXI RANK, LEFT INTO 3RD STREET, RIGHT INTO WATT STREET, RIGHT INTO PRETORIA MAIN ROAD, VIA KELVIN, LEFT INTO ALLANDALE ROAD, RIGHT INTO PRETORIA MAIN ROAD, RIGHT INTO MAIN STREET AT MIDRAND MAIN TAXI RANK (OFF-LOAD), BACK TO MAIN STREET, RIGHT INTO OLD PRETORIA ROAD, RIGHT INTO GRAND CENTRAL (OFF-LOAD PASSENGERS), BACK TO PRETORIA MAIN ROAD, LEFT INTO COOPERATE PARK, BACK TO MAIN PRETORIA ROAD, INTO COOPERATE PARK NORTH, RETURN TO MAIN PRETORIA ROAD, RIGHT INTO OLIFANTS ROAD, LEFT INTO LEVER ROAD IN NOORDWYK, LEFT INTO VODA WORLD, LEFT INTO LE ROUX AVENUE, PROCEED TO CRESWALD STREET, PROCEED TO MIDWAY SHOPPING CENTRE, PROCEED VORNA VALLEY, BACK TO LEVER ROAD, INTO LE ROUX TO HALFWAY HOUSE MAIN TAXI RANK IN MIDRAND.

RETURN JOURNEY: AS DESCRIBED ABOVE IN REVERSE.

7.1.1.3. ALEXANDRA MAIN TAXI RANK @ 15TH AVENUE (Origin), RANDBURG MAIN TAXI RANK @ HOMESTEAD AND HENDRICK VERWOERD DRIVE (Destination) - GPCOJATA0330(1001KI1001LA00051474)FROM 15TH AVENUE TAXI RANK, TURN RIGHT INTO ROOSEVELT, TURN RIGHT WATT STREET, INTO PAN AFRICA TAXI RANK, LEFT INTO 3RD STREET, RIGHT INTO WATT, LEFT INTO MAIN PRETORIA ROAD, TURN RIGHT ARKWRIGHT ROAD, PROCEED INTO KATHRINE STREET, PROCEED TO GRAYSTON DRIVE, TURN RIGHT INTO SANDTON DRIVE, TURN RIGHT INTO WILLIAM NICO, TURN LEFT REPUBLIC ROAD, TURN RIGHT JAN SMUTS AVENUE, LEFT INTO RANDBURG MALL TAXI RANK(OFF-LOAD & PICK- UP), LEFT INTO JAN SMUTS AVENUE, RIGHT INTO HENDRICK VERWOERD DRIVE, LEFT INTO HOMESTEAD TAXI RANK

RETURN: TURN LEFT INTO HENDRIK VERWORED DRIVE, RIGHT INTO PETER PLACE, LEFT INTO THE SHOPPING CENTER, RETURN TO HENDRIK VERWOERD DRIVE, LEFT INTO JAN SMUTS, RIGHT INTO RANBURG MALL TAXI RANK, PICK-UP, TRAVEL BACK WITH THE SAME ROUTE AS ABOVE.

- 7.1.1.4. JOHANNESBURG PARK CENTRAL TAXI RANK/JACK MINCER (Origin), SANDTON MAIN TAXI RANK @ 5TH STREET (Destination) - GPCOJATA0328(1001KS1001KU00051467)FROM JOHANNESBURG PARK CENTRAL TAXI RANK/ JACK MINCER, TURN LEFT INTO TWIST, TURN RIGHT INTO CLARENDEN PLACE, PROCEED TO LOUIS BOTHA AVENUE, LEFT INTO HOUGHTON DRIVE INTO JOE SLOVO DRIVE, TURN RIGHT INTO NEWTON ROAD, TURN LEFT WEST STREET, PROCEED STRAIGHT INTO CENTRAL STREET. TURN RIGHT INTO PRETORIA STREET VIA OAKLANDS, LEFT INTO KRUGER STREET, TURN LEFT INTO ATHOL OAKLANDS ROADS VIA BERNAM, TURN LEFT INTO CENTRAL AVENUE, TURN RIGHT INTO RIVONIA ROAD. LEFT INTO SANDTON TAXI RANK, BACK INTO RIVONIA ROAD, TURN LEFT INTO GRAYSTON DRIVE, TURN RIGHT INTO 11TH STREET IN BENMORE. VIA PARKMORE BUS AND TAXI TERMINAL, PROCEED TO PARKMORE GARDERNS, TURN RIGHT INTO OLYMPIA AVENUE, PROCEED INTO COLERAINE DRIVE TURN LEFT INTO BALLYCLARE DRIVE, RIGHT INTO RIVER CLUB SHOPPING CETRE, LFET INTO COLERAINE DRIVE, TURN LEFT INTO SUMMIT DRIVE INTO RIVERSIDE SHOPING CENTRE, BACK INTO BRYNSTON DRIVE, BACK INTO SUMMIT DRIVE VIA MORNING SHOPPING CENTRE, PROCEED TO MORNING SIDE MANOR, BACK INTO RIVONIA ROAD, RIGHT INTO RIVONIA BOULERVARD, LEFT INTO 12TH STREET, PETER VALE BACK INTO RIVONIA ROAD, LEFT INTO WITKOPEN, R564, LEFT INTO CAMBRIDGE BUSINESS PARK, INTO CAMBRIDGE ROAD INTO PETER VALE, TURN RIGHT INTO PAULSHOF PROCEED TO UMHLANGA AVENUE, LEFT INTO WITKOPEN ROAD(R564), LEFT INTO RIVONIA ROAD, PROCEED TO LEEUKOP GOLF COURSE.RETURN TO LEEUKOP ROAD INTO THE SHOPPING CENTER, INTO RIVONIA ROAD, LEFT INTO WITKOPEN, LEFT INTO NANYUKI ROAD INT SUNNINGHILL BUSINNES PARK, BACK INTO NANYUKI ROAD INTO BOLLING AVENUE, INTO GALOR MANOR, RIGHT INTO GALOR MANOR SHOPPING CENTER. BACK INTO BOLLING ROAD. STRAIGHT INTO KRAMER VILLE CBD AREA. PROCEED TO CATHRINE STREET, INTO 5TH STREET TAXI RANK IN SANDTON.
- 7.1.1.5. ALEXANDRA MAIN TAXI RANK @ 15TH AVENUE (Origin), SANDTON MAIN TAXI RANK @ 5TH STREET (Destination) - GPCOJATA0331(1001KI1001KU00051436)FROM ALEXANDRA MAIN TAXI RANK @ 15TH AVENUE, TURN RIGHT INTO ROOSEVELDT, RIGHT INTO WATT STREET, INTO PAN AFRICA TAXI RANK, LEFT INTO 3RD STREET, TURN RIGHT INTO WATT STREET, LEFT INTO MAIN PRETORIA ROAD, TURN RIGHT ARKWRITE ROAD, PROCEED TO GRAYSTON DRIVE, TURN LEFT INTO KATHERINE STREET, TURN RIGHT INTO 5TH STREET TAXI RANK, LEFT INTO RIVONIA ROAD, TURN LEFT INTO WEST STREET, LEFT INTO GRAYSTON DRIVE, TURN RIGHT INTO 11TH AVENUE IN BENMORE, PROCEED INTO PARKMORE BUS TAXI TERMINALS, PROCEED TO PARKMORE GARDEN, TURN RIGHT INTO OLYMPIA AVENUE, PROCEED INTO CALORAIN DRIVE, TURN LEFT INTO BALLYCLARE DRIVE, RIGHT INTO RIVER CLUB SHOPPING CEBTRE, BACK INTO COLORANE DRIVE, LEFT INTO SUMMIT DRIVE, INTO BRYANSTON, TURN RIGHT INTO RIVERSIDE SHOPPING CENTRE, BACK INTO BRYNSTON DRIVE, INTO BRYNSTON SHOPPING CENTRE, BACK INTO BRYSTON DRIVE, INTO SUMMIT DIVE, INTO MORNING SIDE SHOPPING CENTRE, LEFT INTO RIVONIA ROAD VI AMORNING SIDE MANOR, INO RIVONIA BOULEVARD, BACK TO RIVONIA ROAD, LEFT INTO 12TH AVENUE, INTO PETERVALE SHOPPING CETRE, BACK INTO RIVONIA ROAD, LEFT INTO WITKOPEN ROAD, TURN RIGHT INTO PAULSHOF, BACK INTO WITKOPEN ROAD, TURN LEFT IN WILLIAM NICOL INOT MONTECASINO BOULEVARD, BACK IN WILLIAM NICOL DRIVE, VIA SLOWNS SHOPPING CENTER, BACK INTO WILLIAM NICOL, LEFT INTO KING FISHER STREET, PROCEED INTO DOUGLAS SHOPPING CENTRE, BACK INTO WILLIAM NICOL, LEFT INTO FOURWAY SHOPPING CENTRE, BACK INTO WILLIAM NICOL VIA FOURWAYS GARDEN VIA LONEHILL SHOPPING CENTRE, BACK INTO MAIN ROAD, LEFT INTO WITKOPEN, LEFT INTO SUNNINGHILL BUSINESS PARK, TURN BACK WITH NANYUKA STREET INTO BOWLING STREET INTO GALOR MANOR, INTO GALOR MANOR SHOPPING CENTRE, LEFT INTO KELVIN DRIVE, INTO WOODMEAD SHOPPING CENTRE, LEFT INTO MAIN PRETORIA ROAD, INTO GIBSON DRIVE, INTO BARKLEY SHOPPING CENTRE, INTO KELVIN SHOPPING CENTRE, BACK INTO MAIN PRETORIA, INTO WOODLANDS DRIVE, LEFT INTO BOWLING STREET, INTO KRAMERVILLE CBD AREA, INTO CATHRINE STREET, **RIGHT INTO 5TH STREET TAXI RANK**

RETURN WITH THE SAME ROUTE AS ABOVE IN REVERSE

7.1.1.6. JOHANNESBURG PARK CENTRAL TAXI RANK/JACK MINCER (Origin), SANDTON MAIN TAXI RANK @ 5TH STREET (Destination) - GPCOJATA0329(1001KS1001KU00051458)FROM JOHANNESBURG PARK CENTRAL TAXI RANK, LEFT INTO TWIST STREET, RIGHT CLARENDON PLACE, PROCEED TO LOUIS BOTHA, LEFT HOUGHTON DRIVE, PROCEED TO JOE SLOVO DRIVE TURN INTO RIGHT 2ND STREET, LEFT INTO WEST STREET, PROCEED

INTO CENTRAL STREET, RIGHT INTO KRUGER STREET, LEFT INTO ATHOL OAKLANDS, VIA BERNAM, LEFT INTO CORLETT DRIVE, RIGHT INTO RUDD, VIA ILLOVO, INTO RIVONIA ROAD, LEFT INTO WITKOPPEN, INTO CAMBRIDGE ROAD IN PETERVALE. BACK TO SANDTON MAIN TAXI RANK AT 5TH STREET AND BACK IN THE SAME ROUTE IN REVERSE.

1) AOGPGP0111027 2) MS MODILA 7103036070089 2	3) NO 168 MORKEL ROAD, LYNDHURST, JOHANNESBURG, 2190 ALEXANDRA TAXI ASSOCIATION
4) not available New OL6)	5) 1 x 14 (Seating) Gazette Number: GPGWR294(NEW APPL) (30 Jun 2017)

7.1.) Proposed List of Routes

7.1.1.) Minibus taxi-type service

- 7.1.1.1. JOHANNESBURG PARK CENTRAL TAXI RANK/JACK MINCER (Origin), NORWOOD BUS AND TAXI TERMINAL AT ATHOL AND HAMLIN STREET (Destination) - GPCOJATA0321(1001KS1001L300051464)FROM JOHANNESBURG PARK CENTRAL TAXI RANK/ JACK MINCER TAXI RANK, LEFT INTO TWIST STREET, INTO CLAREDON PLACE, LOUIS BOTHA, TURN LEFT INTO OSBORN DRIVE, TURN RIGHT INTO GRANT AVENUE, PROCEED INTO 6TH AVENUE, TURN RIGHT INTO NORWOOD SHOPPING CENTRE, BACK INTO 6TH AVENUE, TURN RIGHT INTO HAMLIN EXTENSION, TURN INTO BUS AND TAXI TERMINAL AT ATHOL ROAD, BACK INTO HAMLIN STREET, TURN RIGHT INTO SCOTTS STREET (OFF-LOAD & PICK UP PASSENGERS), BACK INTO HAMLIN STREET, INTO BUS & TAXI TERMINAL AND RETURN VIA THE SAME ROUTE IN REVERSE.
- 7.1.1.2. ALEXANDRA MAIN TAXI RANK @ 15TH AVENUE (Origin), JOHANNESBURG PARK CENTRAL TAXI RANK/JACK MINCER (Destination) - GPCOJATA0326(1001KI1001KS00051476)FROM ALEXANDRA MAIN TAXI RANK @ 15TH AVENUE, RIGHT INTO ROOSEVELDT, RIGHT INTO WATT STREET INTO PAN AFRICA TAXI RANK, LEFT INTO 3RD STREET, RIGHT INTO WATT STREET, LEFT INTO MAIN PRETORIA ROAD PROCEED INTO LOUIS BOTHA AVENUE VIA BALFOUR SHOPPING CENTRE VIA ORANGE GROVE VIA YEOVILLE PROCEED TO CLAREDON PLACE PROCEED TO KLEIN STREET, LEFT INTO BREE STREET, LEFT INTO TWIST STREET INTO JACK MINCER/PARK CENTRAL TAXI RANK.

RETURN JOURNEY: TURN LEFT INTO TWIST INTO CLAREDON PLACE THEN USE THE SAME ROUTE AS ABOVE.

ALTERNATIVE RETURN JOURNEY:

FROM JACK MINCER, LEFT INTO TWIST, TURN RIGHT INTO CLAREDON PLACE, PROCEED TO LOUIS BOTHA, TURN LEFT INTO HOUGHTON DRIVE, PROCEED TO JOE SLOVO DRIVE, RIGHT INTO N1 SOUTH INTO N1 NORTH, OFF-RAMP INTO GREYSTON DRIVE, TURN RIGHT INTO GREYSTON DRIVE, PROCEED TO RAUTENBACH STREET, LEFT INTO FOX STREET, RIGHT INTO THORA CRESENT, LEFT MAIN PRETORIA ROAD, RIGHT INTO 4TH STREET IN MALBORO, RIGHT INTO 1ST AVENUE, LEFT INTO VASCO DA GAMA, RIGHT INTO 16TH AVENUE, RIGHT INTO SELBOURNE STREET INTO 15 TH AVENUE MAIN TAXI RANK.

7.1.1.3. ALEXANDRA MAIN TAXI RANK @ 15TH AVENUE (Origin), NATALSPRUIT HOSPITAL TAXI RANK IN KATLEHONG (Destination) - GPCOJATA0323(1001KI1001L510051478)FROM ALEXANDRA MAIN TAXI RANK @ 15TH AVENUE, TURN RIGHT INTO ROOSEVELT, TURN RIGHT INTO WATT STREET, TURN LEFT INTO 2ND STREET, TURN INTO PAN AFRICA TAXI RANK, TURN LEFT INTO LONDON ROAD, TURN RIGHT INTO CANNING ROAD, INTO MAIN ROAD THEN PROCEED TO WORDSWORTH ROAD, TURN LEFT INTO MODDERFONTEIN ROAD, LEFT INTO N3, LEFT INTO R103, INTO REEF ROAD, INTO MASAKHANE STREET, INTO KGOTSO STREET, RIGHT INTO NATALSPRUIT TAXI RANK IN KATLEHONG.

RETURN JOURNEY: FROM KATLEHONG WITH THE SAME ROUTE UP TO PAN AFRICA TAXI RANK, LEFT INTO SECOND STREET, RIGHT INTO SELBOURNE STREET, LEFT INTO 12TH AVENUE, RIGHT INTO SELBOURNE NORTH, RIGHT INTO 15TH AVENUE, LEFT INTO SELBOURNE, RIGHT INTO 18TH AVENUE, LEFT INTO ROOSEVELDT VIA FAR EASTBANK, RIGHT INTO FAR EASTBANK DRIVE, LEFT INTO AFRICA STREET, INTO SOUTH AFIRICA CRESCENT INTO TSUTSUMANI VILLAGE AND RETURN TO 15TH AVENUE TAXI RANK.

7.1.1.4. JOHANNESBURG JACK MINCER TAXI RANK (Origin), QUEENS (Parktown Estate) (Destination) -GPCOJATA0341(1001YI135KIH00058476)FROM JOHANNESBURG PARK CENTRAL / JACK MINCER TAXI RANK, LOAD, TURN RIGHT INTO TWIST STREET, TURN LEFT INTO CLARENDON PLACE, TURN LEFT INTO BOUNDARY ROAD, TURN LEFT INTO RIDGE ROAD, TURN RIGHT INTO YORK STREET, PROCEED INTO JUBILEE STREET, TURN RIGHT INTO QUEENS STREET, PROCEED TO JOHANNESBURG HOSPITAL TAXI RANK, DROP OFF AND

LOAD.

RETURN ROUTE

FROM JOHANNEBSURG HOSPITAL TAXI RANK, LOAD, TURN LEFT INTO JUBILEE STREET, PROCEED AND TURN LEFT INTO RIDGE ROAD, TURN RIGHT INTO BOUNDARY ROAD, TURN RIGHT INTO WILLIES ROAD, TURN LEFT INTO CLAIM STREET, TURN RIGHT INTO PLEIN STREET, PROCEED INTO JOHANNESBURG PARK CENTRAL TAXI RANK, DROP OFF AND LOAD.

- 7.1.1.5. ALEXANDRA MAIN TAXI RANK @ 15TH AVENUE (Origin), ALEXANDRA LOCAL OPERATIONS (Destination) -GPCOJATA0327(1001KI1001L900051483)FROM ALEXANDRA MAIN TAXI RANK AT 15TH AVENUE ALEXANDRA VIA THE FOLLOWING ROUTES TO PAN AFRICA: SELBOURNE STREET, INTO JOE NHLANHLA STREET, VASCO DA GAM, MALBORO, ROOSEVELT, EASTBANK, TSUTSUMANI VILLAGE AND LONDON ROAD, AND BACK INTO THE RANK AT 15TH AVENUE RANK, IN REVERSE.
- 7.1.1.6. ALEXANDRA MAIN TAXI RANK @ 15TH AVENUE (Origin), JOHANNESBURG TEMPORARY ALLOCATED TAXI RANK @ CNR ALBERT & DELVERS STREET (Destination) - GPCOJATA0324(1001KI1001L600051484)FROM ALEXANDRA MAIN TAXI RANK AT 15TH AVENUE, RIGHT INTO ROOSEVELDT STREET, RIGHT INTO WATT STREET INTO PAN AFRICA TAXI RANK, LEFT INTO 3RD STREET, RIGHT INTO WATT STREET, LEFT INTO MAIN PRETORIA ROAD, PROCEED TO LOUIS BOTHA AVENUE, PROCEED TO CLARENDON PLACE, PROCEED TO KLEIN STREET, PROCEED INTO VON WILLIEGH STREET, LEFT INTO JOHANNESBURG TEMPOARY ALLOCATED TAXI RANK @ CORNER OF ALBERT AND DELVERS STREET).

RETURN JOURNEY, WITH THE SAME ROUTE UP TO PAN AFRICA TAXI RANK, LEFT INTO 2ND STREET, PROCEED TO SELBOURNE STREET, LEFT INTO 12TH AVENUE, RIGHT INTO SELBOURNE NORTH, RIGHT INTO 15TH AVENUE, LEFT INTO SELBOURNE, RIGHT INTO 18TH AVENUE, LEFT INTO ROOSEVELDT VIA EASTBANK, FAR EASTBANK, RIGHT INTO FAR EASTBANK DRIVE, LEFT INTO SOUTH AFRICA CRESCENT IN TSUTSUMANI VILLAGE, BACK USING SAME ROUTE TO 15TH AVENUE TAXI RANK.

7.1.1.7. ALEXANDRA MAIN TAXI RANK @ 15TH AVENUE (Origin), DOORNFONEIN BUS AND TAXI TERMINALS (RANK) (Destination) - GPCOJATA0314(1001KI1001KX00051488)FROM ALEXANDRA MAIN TAXI RANK AT 15TH AVENUE, TURN RIGHT INTO ROOSEVELDT, RIGHT INTO WATT STREET, PROCEED TO PAN AFRICA TAXI RANK TURN LEFT INTO 3RD STREET, TURN RIGHT INTO WATT STREET, TURN LEFT INTO MAIN PRETORIA ROAD PROCEED INTO LOUIS BOTHA AVENUE, TURN LEFT INTO JOE SLOVO DRIVE, LEFT INTO ST ANDREWS STREET, TURN RIGHT INTO BUS AND TAXI TERMINALS IN DOORFONTEIN.

RETURN JOURNEY: TURN RIGHT INTO CHARLES STREET, BACK INTO JOE SLOVO, RETURN JOUNEY AS DESCRIBED ABOVE IN REVERSE.

 AOGPGP011 9 not available 	1078 2) SS SIKHAKHANE 6511265675082 New OL	,	JE, ALEXANDRA, JOHANNESBURG, DRA TAXI ASSOCIATION)
6)		Gazette Number:	GPGWR294(NEW APPL) (30 Jun 2017)

7.1.) Proposed List of Routes

7.1.1.) Minibus taxi-type service

7.1.1.1. ALEXANDRA MAIN TAXI RANK @ 15TH AVENUE (Origin), DOORNFONEIN BUS AND TAXI TERMINALS (RANK) (Destination) - GPCOJATA0314(1001KI1001KX00051488)FROM ALEXANDRA MAIN TAXI RANK AT 15TH AVENUE, TURN RIGHT INTO ROOSEVELDT, RIGHT INTO WATT STREET, PROCEED TO PAN AFRICA TAXI RANK TURN LEFT INTO 3RD STREET, TURN RIGHT INTO WATT STREET, TURN LEFT INTO MAIN PRETORIA ROAD PROCEED INTO LOUIS BOTHA AVENUE, TURN LEFT INTO JOE SLOVO DRIVE, LEFT INTO ST ANDREWS STREET, TURN RIGHT INTO BUS AND TAXI TERMINALS IN DOORFONTEIN.

RETURN JOURNEY: TURN RIGHT INTO CHARLES STREET, BACK INTO JOE SLOVO, RETURN JOUNEY AS DESCRIBED ABOVE IN REVERSE.

7.1.1.2. ALEXANDRA MAIN TAXI RANK @ 15TH AVENUE (Origin), JOHANNESBURG TEMPORARY ALLOCATED TAXI RANK @ CNR ALBERT & DELVERS STREET (Destination) - GPCOJATA0324(1001KI1001L600051484)FROM ALEXANDRA MAIN TAXI RANK AT 15TH AVENUE, RIGHT INTO ROOSEVELDT STREET, RIGHT INTO WATT STREET INTO PAN AFRICA TAXI RANK, LEFT INTO 3RD STREET, RIGHT INTO WATT STREET, LEFT INTO MAIN PRETORIA ROAD, PROCEED TO LOUIS BOTHA AVENUE, PROCEED TO CLARENDON PLACE, PROCEED TO KLEIN STREET, PROCEED INTO VON WILLIEGH STREET, LEFT INTO JOHANNESBURG TEMPOARY ALLOCATED TAXI RANK @ CORNER OF ALBERT AND DELVERS STREET).

RETURN JOURNEY, WITH THE SAME ROUTE UP TO PAN AFRICA TAXI RANK, LEFT INTO 2ND STREET, PROCEED TO SELBOURNE STREET, LEFT INTO 12TH AVENUE, RIGHT INTO SELBOURNE NORTH, RIGHT INTO 15TH AVENUE, LEFT INTO SELBOURNE, RIGHT INTO 18TH AVENUE, LEFT INTO ROOSEVELDT VIA EASTBANK, FAR EASTBANK, RIGHT INTO FAR EASTBANK DRIVE, LEFT INTO SOUTH AFRICA CRESCENT IN TSUTSUMANI VILLAGE, BACK USING SAME ROUTE TO 15TH AVENUE TAXI RANK.

- 7.1.1.3. ALEXANDRA MAIN TAXI RANK @ 15TH AVENUE (Origin), ALEXANDRA LOCAL OPERATIONS (Destination) -GPCOJATA0327(1001KI1001L900051483)FROM ALEXANDRA MAIN TAXI RANK AT 15TH AVENUE ALEXANDRA VIA THE FOLLOWING ROUTES TO PAN AFRICA: SELBOURNE STREET, INTO JOE NHLANHLA STREET, VASCO DA GAM, MALBORO, ROOSEVELT, EASTBANK, TSUTSUMANI VILLAGE AND LONDON ROAD, AND BACK INTO THE RANK AT 15TH AVENUE RANK, IN REVERSE.
- 7.1.1.4. ALEXANDRA MAIN TAXI RANK @ 15TH AVENUE (Origin), JOHANNESBURG PARK CENTRAL TAXI RANK/JACK MINCER (Destination) - GPCOJATA0326(1001KI1001KS00051476)FROM ALEXANDRA MAIN TAXI RANK @ 15TH AVENUE, RIGHT INTO ROOSEVELDT, RIGHT INTO WATT STREET INTO PAN AFRICA TAXI RANK, LEFT INTO 3RD STREET, RIGHT INTO WATT STREET, LEFT INTO MAIN PRETORIA ROAD PROCEED INTO LOUIS BOTHA AVENUE VIA BALFOUR SHOPPING CENTRE VIA ORANGE GROVE VIA YEOVILLE PROCEED TO CLAREDON PLACE PROCEED TO KLEIN STREET, LEFT INTO BREE STREET, LEFT INTO TWIST STREET INTO JACK MINCER/PARK CENTRAL TAXI RANK.

RETURN JOURNEY: TURN LEFT INTO TWIST INTO CLAREDON PLACE THEN USE THE SAME ROUTE AS ABOVE.

ALTERNATIVE RETURN JOURNEY:

FROM JACK MINCER, LEFT INTO TWIST, TURN RIGHT INTO CLAREDON PLACE, PROCEED TO LOUIS BOTHA, TURN LEFT INTO HOUGHTON DRIVE, PROCEED TO JOE SLOVO DRIVE, RIGHT INTO N1 SOUTH INTO N1 NORTH, OFF-RAMP INTO GREYSTON DRIVE, TURN RIGHT INTO GREYSTON DRIVE, PROCEED TO RAUTENBACH STREET, LEFT INTO FOX STREET, RIGHT INTO THORA CRESENT, LEFT MAIN PRETORIA ROAD, RIGHT INTO 4TH STREET IN MALBORO, RIGHT INTO 1ST AVENUE, LEFT INTO VASCO DA GAMA, RIGHT INTO 16TH AVENUE, RIGHT INTO SELBOURNE STREET INTO 15 TH AVENUE MAIN TAXI RANK.

7.1.1.5. ALEXANDRA MAIN TAXI RANK @ 15TH AVENUE (Origin), RANDBURG MAIN TAXI RANK @ HOMESTEAD AND HENDRICK VERWOERD DRIVE (Destination) - GPCOJATA0330(1001KI1001LA00051474)FROM 15TH AVENUE TAXI RANK, TURN RIGHT INTO ROOSEVELT, TURN RIGHT WATT STREET, INTO PAN AFRICA TAXI RANK, LEFT INTO 3RD STREET, RIGHT INTO WATT, LEFT INTO MAIN PRETORIA ROAD, TURN RIGHT ARKWRIGHT ROAD, PROCEED INTO KATHRINE STREET, PROCEED TO GRAYSTON DRIVE, TURN RIGHT INTO SANDTON DRIVE, TURN RIGHT INTO WILLIAM NICO, TURN LEFT REPUBLIC ROAD, TURN RIGHT JAN SMUTS AVENUE, LEFT INTO RANDBURG MALL TAXI RANK(OFF-LOAD & PICK- UP), LEFT INTO JAN SMUTS AVENUE, RIGHT INTO HENDRICK VERWOERD DRIVE, LEFT INTO HOMESTEAD TAXI RANK

RETURN: TURN LEFT INTO HENDRIK VERWORED DRIVE, RIGHT INTO PETER PLACE, LEFT INTO THE SHOPPING CENTER, RETURN TO HENDRIK VERWOERD DRIVE, LEFT INTO JAN SMUTS, RIGHT INTO RANBURG MALL TAXI RANK, PICK-UP, TRAVEL BACK WITH THE SAME ROUTE AS ABOVE.

7.1.1.6. ALEXANDRA MAIN TAXI RANK @ 15TH AVENUE (Origin), MIDRAND MAIN TAXI RANK @ HALFWAY HOUSE (Destination) - GPCOJATA0337(1001KI1001KN00051475)FROM ALEXANDRA MAIN TAXI RANK @ 15TH AVENUE, RIGHT INTO ROOSEVELDT STREET, RIGHT INTO WATT STREET, INTO PAN AFRICA TAXI RANK, LEFT INTO 3RD STREET, RIGHT INTO WATT STREET, RIGHT INTO PRETORIA MAIN ROAD, VIA KELVIN, LEFT INTO ALLANDALE ROAD, RIGHT INTO PRETORIA MAIN ROAD, RIGHT INTO PRETORIA MAIN STREET AT MIDRAND MAIN TAXI RANK (OFF-LOAD), BACK TO MAIN STREET, RIGHT INTO OLD PRETORIA ROAD, RIGHT INTO GRAND CENTRAL (OFF-LOAD), BACK TO MAIN STREET, RIGHT INTO OLD PRETORIA ROAD, RIGHT INTO GRAND CENTRAL (OFF-LOAD, INTO COPERATE PARK NORTH, RETURN TO MAIN PRETORIA ROAD, RIGHT INTO PRETORIA ROAD, INTO COPERATE PARK NORTH, RETURN TO MAIN PRETORIA ROAD, RIGHT INTO OLIFANTS ROAD, LEFT INTO LEVER ROAD IN NOORDWYK, LEFT INTO VODA WORLD, LEFT INTO LE ROUX AVENUE, PROCEED TO CRESWALD STREET, PROCEED TO MIDWAY SHOPPING CENTRE, PROCEED VORNA VALLEY, BACK TO LEVER ROAD, INTO LE ROUX TO HALFWAY HOUSE MAIN TAXI RANK IN MIDRAND.

RETURN JOURNEY: AS DESCRIBED ABOVE IN REVERSE.

7.1.1.7. ALEXANDRA MAIN TAXI RANK @ 15TH AVENUE (Origin), SANDTON MAIN TAXI RANK @ 5TH STREET (Destination) - GPCOJATA0331(1001KI1001KU00051436)FROM ALEXANDRA MAIN TAXI RANK @ 15TH AVENUE,

TURN RIGHT INTO ROOSEVELDT, RIGHT INTO WATT STREET, INTO PAN AFRICA TAXI RANK, LEFT INTO 3RD STREET, TURN RIGHT INTO WATT STREET, LEFT INTO MAIN PRETORIA ROAD, TURN RIGHT ARKWRITE ROAD, PROCEED TO GRAYSTON DRIVE, TURN LEFT INTO KATHERINE STREET, TURN RIGHT INTO 5TH STREET TAXI RANK, LEFT INTO RIVONIA ROAD, TURN LEFT INTO WEST STREET, LEFT INTO GRAYSTON DRIVE, TURN RIGHT INTO 11TH AVENUE IN BENMORE, PROCEED INTO PARKMORE BUS TAXI TERMINALS, PROCEED TO PARKMORE GARDEN, TURN RIGHT INTO OLYMPIA AVENUE, PROCEED INTO CALORAIN DRIVE, TURN LEFT INTO BALLYCLARE DRIVE, RIGHT INTO RIVER CLUB SHOPPING CEBTRE, BACK INTO COLORANE DRIVE, LEFT INTO SUMMIT DRIVE, INTO BRYANSTON, TURN RIGHT INTO RIVERSIDE SHOPPING CENTRE, BACK INTO BRYNSTON DRIVE, INTO BRYNSTON SHOPPING CENTRE, BACK INTO BRYSTON DRIVE, INTO SUMMIT DIVE, INTO MORNING SIDE SHOPPING CENTRE, LEFT INTO RIVONIA ROAD VI AMORNING SIDE MANOR, INO RIVONIA BOULEVARD, BACK TO RIVONIA ROAD, LEFT INTO 12TH AVENUE, INTO PETERVALE SHOPPING CETRE, BACK INTO RIVONIA ROAD, LEFT INTO WITKOPEN ROAD, TURN RIGHT INTO PAULSHOF, BACK INTO WITKOPEN ROAD, TURN LEFT IN WILLIAM NICOL INOT MONTECASINO BOULEVARD, BACK IN WILLIAM NICOL DRIVE, VIA SLOWNS SHOPPING CENTER, BACK INTO WILLIAM NICOL, LEFT INTO KING FISHER STREET, PROCEED INTO DOUGLAS SHOPPING CENTRE, BACK INTO WILLIAM NICOL, LEFT INTO FOURWAY SHOPPING CENTRE, BACK INTO WILLIAM NICOL VIA FOURWAYS GARDEN VIA LONEHILL SHOPPING CENTRE, BACK INTO MAIN ROAD, LEFT INTO WITKOPEN, LEFT INTO SUNNINGHILL BUSINESS PARK, TURN BACK WITH NANYUKA STREET INTO BOWLING STREET INTO GALOR MANOR, INTO GALOR MANOR SHOPPING CENTRE, LEFT INTO KELVIN DRIVE, INTO WOODMEAD SHOPPING CENTRE, LEFT INTO MAIN PRETORIA ROAD, INTO GIBSON DRIVE, INTO BARKLEY SHOPPING CENTRE, INTO KELVIN SHOPPING CENTRE, BACK INTO MAIN PRETORIA, INTO WOODLANDS DRIVE, LEFT INTO BOWLING STREET, INTO KRAMERVILLE CBD AREA, INTO CATHRINE STREET, **RIGHT INTO 5TH STREET TAXI RANK**

RETURN WITH THE SAME ROUTE AS ABOVE IN REVERSE

1)	AOGPGP0111079 0	2) SS SIKHAKHANE 6511265675082	,		E, ALEXANDRA, JOHANNESBURG, RA TAXI ASSOCIATION
	not available	New OL	5) 1 x 14	(Seating)	
6)			Gazette N	umber:	GPGWR294(NEW APPL) (30 Jun 2017)

7.1.) Proposed List of Routes

- 7.1.1.) Minibus taxi-type service
- 7.1.1.1. ALEXANDRA MAIN TAXI RANK @ 15TH AVENUE (Origin), SANDTON MAIN TAXI RANK @ 5TH STREET (Destination) - GPCOJATA0331(1001KI1001KU00051436)FROM ALEXANDRA MAIN TAXI RANK @ 15TH AVENUE, TURN RIGHT INTO ROOSEVELDT, RIGHT INTO WATT STREET, INTO PAN AFRICA TAXI RANK, LEFT INTO 3RD STREET, TURN RIGHT INTO WATT STREET, LEFT INTO MAIN PRETORIA ROAD, TURN RIGHT ARKWRITE ROAD, PROCEED TO GRAYSTON DRIVE, TURN LEFT INTO KATHERINE STREET, TURN RIGHT INTO 5TH STREET TAXI RANK, LEFT INTO RIVONIA ROAD, TURN LEFT INTO WEST STREET, LEFT INTO GRAYSTON DRIVE, TURN RIGHT INTO 11TH AVENUE IN BENMORE, PROCEED INTO PARKMORE BUS TAXI TERMINALS, PROCEED TO PARKMORE GARDEN, TURN RIGHT INTO OLYMPIA AVENUE, PROCEED INTO CALORAIN DRIVE, TURN LEFT INTO BALLYCLARE DRIVE, RIGHT INTO RIVER CLUB SHOPPING CEBTRE, BACK INTO COLORANE DRIVE, LEFT INTO SUMMIT DRIVE, INTO BRYANSTON, TURN RIGHT INTO RIVERSIDE SHOPPING CENTRE, BACK INTO BRYNSTON DRIVE, INTO BRYNSTON SHOPPING CENTRE, BACK INTO BRYSTON DRIVE, INTO SUMMIT DIVE INTO MORNING SIDE SHOPPING CENTRE, LEFT INTO RIVONIA ROAD VI AMORNING SIDE MANOR, INO RIVONIA BOULEVARD, BACK TO RIVONIA ROAD, LEFT INTO 12TH AVENUE, INTO PETERVALE SHOPPING CETRE, BACK INTO RIVONIA ROAD, LEFT INTO WITKOPEN ROAD, TURN RIGHT INTO PAULSHOF, BACK INTO WITKOPEN ROAD, TURN LEFT IN WILLIAM NICOL INOT MONTECASINO BOULEVARD, BACK IN WILLIAM NICOL DRIVE, VIA SLOWNS SHOPPING CENTER, BACK INTO WILLIAM NICOL, LEFT INTO KING FISHER STREET, PROCEED INTO DOUGLAS SHOPPING CENTRE, BACK INTO WILLIAM NICOL, LEFT INTO FOURWAY SHOPPING CENTRE, BACK INTO WILLIAM NICOL VIA FOURWAYS GARDEN VIA LONEHILL SHOPPING CENTRE, BACK INTO MAIN ROAD, LEFT INTO WITKOPEN, LEFT INTO SUNNINGHILL BUSINESS PARK, TURN BACK WITH NANYUKA STREET INTO BOWLING STREET INTO GALOR MANOR, INTO GALOR MANOR SHOPPING CENTRE, LEFT INTO KELVIN DRIVE, INTO WOODMEAD SHOPPING CENTRE, LEFT INTO MAIN PRETORIA ROAD, INTO GIBSON DRIVE, INTO BARKLEY SHOPPING CENTRE, INTO KELVIN SHOPPING CENTRE, BACK INTO MAIN PRETORIA, INTO WOODLANDS DRIVE, LEFT INTO BOWLING STREET, INTO KRAMERVILLE CBD AREA, INTO CATHRINE STREET, **RIGHT INTO 5TH STREET TAXI RANK**

RETURN WITH THE SAME ROUTE AS ABOVE IN REVERSE

7.1.1.2. ALEXANDRA MAIN TAXI RANK @ 15TH AVENUE (Origin), JOHANNESBURG TEMPORARY ALLOCATED TAXI RANK @ CNR ALBERT & DELVERS STREET (Destination) - GPCOJATA0324(1001KI1001L600051484)FROM ALEXANDRA MAIN TAXI RANK AT 15TH AVENUE, RIGHT INTO ROOSEVELDT STREET, RIGHT INTO WATT STREET INTO PAN AFRICA TAXI RANK, LEFT INTO 3RD STREET, RIGHT INTO WATT STREET, LEFT INTO MAIN PRETORIA ROAD, PROCEED TO LOUIS BOTHA AVENUE, PROCEED TO CLARENDON PLACE, PROCEED TO KLEIN STREET, PROCEED INTO VON WILLIEGH STREET, LEFT INTO JOHANNESBURG TEMPOARY ALLOCATED TAXI RANK @ CORNER OF ALBERT AND DELVERS STREET).

RETURN JOURNEY, WITH THE SAME ROUTE UP TO PAN AFRICA TAXI RANK, LEFT INTO 2ND STREET, PROCEED TO SELBOURNE STREET, LEFT INTO 12TH AVENUE, RIGHT INTO SELBOURNE NORTH, RIGHT INTO 15TH AVENUE, LEFT INTO SELBOURNE, RIGHT INTO 18TH AVENUE, LEFT INTO ROOSEVELDT VIA EASTBANK, FAR EASTBANK, RIGHT INTO FAR EASTBANK DRIVE, LEFT INTO SOUTH AFRICA CRESCENT IN TSUTSUMANI VILLAGE, BACK USING SAME ROUTE TO 15TH AVENUE TAXI RANK.

- 7.1.1.3. ALEXANDRA MAIN TAXI RANK @ 15TH AVENUE (Origin), ALEXANDRA LOCAL OPERATIONS (Destination) -GPCOJATA0327(1001KI1001L900051483)FROM ALEXANDRA MAIN TAXI RANK AT 15TH AVENUE ALEXANDRA VIA THE FOLLOWING ROUTES TO PAN AFRICA: SELBOURNE STREET, INTO JOE NHLANHLA STREET, VASCO DA GAM, MALBORO, ROOSEVELT, EASTBANK, TSUTSUMANI VILLAGE AND LONDON ROAD, AND BACK INTO THE RANK AT 15TH AVENUE RANK, IN REVERSE.
- 7.1.1.4. ALEXANDRA MAIN TAXI RANK @ 15TH AVENUE (Origin), RANDBURG MAIN TAXI RANK @ HOMESTEAD AND HENDRICK VERWOERD DRIVE (Destination) - GPCOJATA0330(1001KI1001LA00051474)FROM 15TH AVENUE TAXI RANK, TURN RIGHT INTO ROOSEVELT, TURN RIGHT WATT STREET, INTO PAN AFRICA TAXI RANK, LEFT INTO 3RD STREET, RIGHT INTO WATT, LEFT INTO MAIN PRETORIA ROAD, TURN RIGHT ARKWRIGHT ROAD, PROCEED INTO KATHRINE STREET, PROCEED TO GRAYSTON DRIVE, TURN RIGHT INTO SANDTON DRIVE, TURN RIGHT INTO WILLIAM NICO, TURN LEFT REPUBLIC ROAD, TURN RIGHT JAN SMUTS AVENUE, LEFT INTO RANDBURG MALL TAXI RANK(OFF-LOAD & PICK- UP), LEFT INTO JAN SMUTS AVENUE, RIGHT INTO HENDRICK VERWOERD DRIVE, LEFT INTO HOMESTEAD TAXI RANK

RETURN: TURN LEFT INTO HENDRIK VERWORED DRIVE, RIGHT INTO PETER PLACE, LEFT INTO THE SHOPPING CENTER, RETURN TO HENDRIK VERWOERD DRIVE, LEFT INTO JAN SMUTS, RIGHT INTO RANBURG MALL TAXI RANK, PICK-UP, TRAVEL BACK WITH THE SAME ROUTE AS ABOVE.

7.1.1.5. ALEXANDRA MAIN TAXI RANK @ 15TH AVENUE (Origin), MIDRAND MAIN TAXI RANK @ HALFWAY HOUSE (Destination) - GPCOJATA0337(1001KI1001KN00051475)FROM ALEXANDRA MAIN TAXI RANK @ 15TH AVENUE, RIGHT INTO ROOSEVELDT STREET, RIGHT INTO WATT STREET, INTO PAN AFRICA TAXI RANK, LEFT INTO 3RD STREET, RIGHT INTO WATT STREET, RIGHT INTO PRETORIA MAIN ROAD, VIA KELVIN, LEFT INTO ALLANDALE ROAD, RIGHT INTO PRETORIA MAIN ROAD, RIGHT INTO PRETORIA MAIN STREET AT MIDRAND MAIN TAXI RANK (OFF-LOAD), BACK TO MAIN STREET, RIGHT INTO OLD PRETORIA ROAD, RIGHT INTO GRAND CENTRAL (OFF-LOAD PASSENGERS), BACK TO PRETORIA MAIN ROAD, LEFT INTO COOPERATE PARK, BACK TO MAIN PRETORIA ROAD, INTO COOPERATE PARK NORTH, RETURN TO MAIN PRETORIA ROAD, RIGHT INTO OLIFANTS ROAD, LEFT INTO LEVER ROAD IN NOORDWYK, LEFT INTO VODA WORLD, LEFT INTO LE ROUX AVENUE, PROCEED TO CRESWALD STREET, PROCEED TO MIDWAY SHOPPING CENTRE, PROCEED VORNA VALLEY, BACK TO LEVER ROAD, INTO LE ROUX TO HALFWAY HOUSE MAIN TAXI RANK IN MIDRAND.

RETURN JOURNEY: AS DESCRIBED ABOVE IN REVERSE.

7.1.1.6. ALEXANDRA MAIN TAXI RANK @ 15TH AVENUE (Origin), JOHANNESBURG PARK CENTRAL TAXI RANK/JACK MINCER (Destination) - GPCOJATA0326(1001KI1001KS00051476)FROM ALEXANDRA MAIN TAXI RANK @ 15TH AVENUE, RIGHT INTO ROOSEVELDT, RIGHT INTO WATT STREET INTO PAN AFRICA TAXI RANK, LEFT INTO 3RD STREET, RIGHT INTO WATT STREET, LEFT INTO MAIN PRETORIA ROAD PROCEED INTO LOUIS BOTHA AVENUE VIA BALFOUR SHOPPING CENTRE VIA ORANGE GROVE VIA YEOVILLE PROCEED TO CLAREDON PLACE PROCEED TO KLEIN STREET, LEFT INTO BREE STREET, LEFT INTO TWIST STREET INTO JACK MINCER/PARK CENTRAL TAXI RANK.

RETURN JOURNEY: TURN LEFT INTO TWIST INTO CLAREDON PLACE THEN USE THE SAME ROUTE AS ABOVE.

ALTERNATIVE RETURN JOURNEY:

FROM JACK MINCER, LEFT INTO TWIST, TURN RIGHT INTO CLAREDON PLACE, PROCEED TO LOUIS BOTHA, TURN LEFT INTO HOUGHTON DRIVE, PROCEED TO JOE SLOVO DRIVE, RIGHT INTO N1 SOUTH INTO N1 NORTH, OFF-RAMP INTO GREYSTON DRIVE, TURN RIGHT INTO GREYSTON DRIVE, PROCEED TO RAUTENBACH STREET, LEFT INTO FOX STREET, RIGHT INTO THORA CRESENT, LEFT MAIN PRETORIA ROAD, RIGHT INTO 4TH STREET IN MALBORO, RIGHT INTO 1ST AVENUE, LEFT INTO VASCO DA GAMA, RIGHT INTO 16TH AVENUE, RIGHT INTO SELBOURNE STREET INTO 15 TH AVENUE MAIN TAXI RANK.

7.1.1.7. ALEXANDRA MAIN TAXI RANK @ 15TH AVENUE (Origin), DOORNFONEIN BUS AND TAXI TERMINALS (RANK) (Destination) - GPCOJATA0314(1001KI1001KX00051488)FROM ALEXANDRA MAIN TAXI RANK AT 15TH AVENUE, TURN RIGHT INTO ROOSEVELDT, RIGHT INTO WATT STREET, PROCEED TO PAN AFRICA TAXI RANK TURN

LEFT INTO 3RD STREET, TURN RIGHT INTO WATT STREET, TURN LEFT INTO MAIN PRETORIA ROAD PROCEED INTO LOUIS BOTHA AVENUE, TURN LEFT INTO JOE SLOVO DRIVE, LEFT INTO ST ANDREWS STREET, TURN RIGHT INTO BUS AND TAXI TERMINALS IN DOORFONTEIN.

RETURN JOURNEY: TURN RIGHT INTO CHARLES STREET, BACK INTO JOE SLOVO, RETURN JOUNEY AS DESCRIBED ABOVE IN REVERSE.

1) AOGPGP0111079 2) SS SIKHAKHANE 6511265675	082 3) 29-9TH AVENUE, ALEXANDRA, JOHANNESBURG,
1	2090 ALEXANDRA TAXI ASSOCIATION
4) not available New OL6)	5) 1 x 14 (Seating) Gazette Number: GPGWR294(NEW APPL) (30 Jun 2017)

7.1.) Proposed List of Routes

- 7.1.1.) Minibus taxi-type service
- 7.1.1.1. ALEXANDRA MAIN TAXI RANK @ 15TH AVENUE (Origin), DOORNFONEIN BUS AND TAXI TERMINALS (RANK) (Destination) - GPCOJATA0314(1001KI1001KX00051488)FROM ALEXANDRA MAIN TAXI RANK AT 15TH AVENUE, TURN RIGHT INTO ROOSEVELDT, RIGHT INTO WATT STREET, PROCEED TO PAN AFRICA TAXI RANK TURN LEFT INTO 3RD STREET, TURN RIGHT INTO WATT STREET, TURN LEFT INTO MAIN PRETORIA ROAD PROCEED INTO LOUIS BOTHA AVENUE, TURN LEFT INTO JOE SLOVO DRIVE, LEFT INTO ST ANDREWS STREET, TURN RIGHT INTO BUS AND TAXI TERMINALS IN DOORFONTEIN.

RETURN JOURNEY: TURN RIGHT INTO CHARLES STREET, BACK INTO JOE SLOVO, RETURN JOUNEY AS DESCRIBED ABOVE IN REVERSE.

7.1.1.2. ALEXANDRA MAIN TAXI RANK @ 15TH AVENUE (Origin), JOHANNESBURG PARK CENTRAL TAXI RANK/JACK MINCER (Destination) - GPCOJATA0326(1001KI1001KS00051476)FROM ALEXANDRA MAIN TAXI RANK @ 15TH AVENUE, RIGHT INTO ROOSEVELDT, RIGHT INTO WATT STREET INTO PAN AFRICA TAXI RANK, LEFT INTO 3RD STREET, RIGHT INTO WATT STREET, LEFT INTO MAIN PRETORIA ROAD PROCEED INTO LOUIS BOTHA AVENUE VIA BALFOUR SHOPPING CENTRE VIA ORANGE GROVE VIA YEOVILLE PROCEED TO CLAREDON PLACE PROCEED TO KLEIN STREET, LEFT INTO BREE STREET, LEFT INTO TWIST STREET INTO JACK MINCER/PARK CENTRAL TAXI RANK.

RETURN JOURNEY: TURN LEFT INTO TWIST INTO CLAREDON PLACE THEN USE THE SAME ROUTE AS ABOVE.

ALTERNATIVE RETURN JOURNEY:

FROM JACK MINCER, LEFT INTO TWIST, TURN RIGHT INTO CLAREDON PLACE, PROCEED TO LOUIS BOTHA, TURN LEFT INTO HOUGHTON DRIVE, PROCEED TO JOE SLOVO DRIVE, RIGHT INTO N1 SOUTH INTO N1 NORTH, OFF-RAMP INTO GREYSTON DRIVE, TURN RIGHT INTO GREYSTON DRIVE, PROCEED TO RAUTENBACH STREET, LEFT INTO FOX STREET, RIGHT INTO THORA CRESENT, LEFT MAIN PRETORIA ROAD, RIGHT INTO 4TH STREET IN MALBORO, RIGHT INTO 1ST AVENUE, LEFT INTO VASCO DA GAMA, RIGHT INTO 16TH AVENUE, RIGHT INTO SELBOURNE STREET INTO 15 TH AVENUE MAIN TAXI RANK.

7.1.1.3. ALEXANDRA MAIN TAXI RANK @ 15TH AVENUE (Origin), RANDBURG MAIN TAXI RANK @ HOMESTEAD AND HENDRICK VERWOERD DRIVE (Destination) - GPCOJATA0330(1001KI1001LA00051474)FROM 15TH AVENUE TAXI RANK, TURN RIGHT INTO ROOSEVELT, TURN RIGHT WATT STREET, INTO PAN AFRICA TAXI RANK, LEFT INTO 3RD STREET, RIGHT INTO WATT, LEFT INTO MAIN PRETORIA ROAD, TURN RIGHT ARKWRIGHT ROAD, PROCEED INTO KATHRINE STREET, PROCEED TO GRAYSTON DRIVE, TURN RIGHT INTO SANDTON DRIVE, TURN RIGHT INTO WILLIAM NICO, TURN LEFT REPUBLIC ROAD, TURN RIGHT JAN SMUTS AVENUE, LEFT INTO RANDBURG MALL TAXI RANK(OFF-LOAD & PICK- UP), LEFT INTO JAN SMUTS AVENUE, RIGHT INTO HENDRICK VERWOERD DRIVE, LEFT INTO HOMESTEAD TAXI RANK

RETURN: TURN LEFT INTO HENDRIK VERWORED DRIVE, RIGHT INTO PETER PLACE, LEFT INTO THE SHOPPING CENTER, RETURN TO HENDRIK VERWOERD DRIVE, LEFT INTO JAN SMUTS, RIGHT INTO RANBURG MALL TAXI RANK, PICK-UP, TRAVEL BACK WITH THE SAME ROUTE AS ABOVE.

7.1.1.4. ALEXANDRA MAIN TAXI RANK @ 15TH AVENUE (Origin), MIDRAND MAIN TAXI RANK @ HALFWAY HOUSE (Destination) - GPCOJATA0337(1001KI1001KN00051475)FROM ALEXANDRA MAIN TAXI RANK @ 15TH AVENUE, RIGHT INTO ROOSEVELDT STREET, RIGHT INTO WATT STREET, INTO PAN AFRICA TAXI RANK, LEFT INTO 3RD STREET, RIGHT INTO WATT STREET, RIGHT INTO PRETORIA MAIN ROAD, VIA KELVIN, LEFT INTO ALLANDALE ROAD, RIGHT INTO PRETORIA MAIN ROAD, RIGHT INTO MAIN STREET AT MIDRAND MAIN TAXI RANK (OFF-LOAD), BACK TO MAIN STREET, RIGHT INTO OLD PRETORIA ROAD, RIGHT INTO GRAND CENTRAL (OFF-LOAD PASSENGERS), BACK TO PRETORIA MAIN ROAD, LEFT INTO COOPERATE PARK, BACK TO MAIN PRETORIA ROAD, INTO COOPERATE PARK NORTH, RETURN TO MAIN PRETORIA ROAD, RIGHT INTO OLIFANTS ROAD, LEFT INTO LEVER ROAD IN NOORDWYK, LEFT INTO VODA WORLD, LEFT INTO LE ROUX AVENUE, PROCEED TO CRESWALD STREET, PROCEED TO MIDWAY SHOPPING CENTRE, PROCEED VORNA VALLEY, BACK TO LEVER ROAD, INTO LE ROUX TO HALFWAY HOUSE MAIN TAXI RANK IN MIDRAND.

RETURN JOURNEY: AS DESCRIBED ABOVE IN REVERSE.

7.1.1.5. ALEXANDRA MAIN TAXI RANK @ 15TH AVENUE (Origin), JOHANNESBURG TEMPORARY ALLOCATED TAXI RANK @ CNR ALBERT & DELVERS STREET (Destination) - GPCOJATA0324(1001KI1001L600051484)FROM ALEXANDRA MAIN TAXI RANK AT 15TH AVENUE, RIGHT INTO ROOSEVELDT STREET, RIGHT INTO WATT STREET INTO PAN AFRICA TAXI RANK, LEFT INTO 3RD STREET, RIGHT INTO WATT STREET, LEFT INTO MAIN PRETORIA ROAD, PROCEED TO LOUIS BOTHA AVENUE, PROCEED TO CLARENDON PLACE, PROCEED TO KLEIN STREET, PROCEED INTO VON WILLIEGH STREET, LEFT INTO JOHANNESBURG TEMPOARY ALLOCATED TAXI RANK @ CORNER OF ALBERT AND DELVERS STREET).

RETURN JOURNEY, WITH THE SAME ROUTE UP TO PAN AFRICA TAXI RANK, LEFT INTO 2ND STREET, PROCEED TO SELBOURNE STREET, LEFT INTO 12TH AVENUE, RIGHT INTO SELBOURNE NORTH, RIGHT INTO 15TH AVENUE, LEFT INTO SELBOURNE, RIGHT INTO 18TH AVENUE, LEFT INTO ROOSEVELDT VIA EASTBANK, FAR EASTBANK, RIGHT INTO FAR EASTBANK DRIVE, LEFT INTO SOUTH AFRICA CRESCENT IN TSUTSUMANI VILLAGE, BACK USING SAME ROUTE TO 15TH AVENUE TAXI RANK.

- 7.1.1.6. ALEXANDRA MAIN TAXI RANK @ 15TH AVENUE (Origin), ALEXANDRA LOCAL OPERATIONS (Destination) -GPCOJATA0327(1001KI1001L900051483)FROM ALEXANDRA MAIN TAXI RANK AT 15TH AVENUE ALEXANDRA VIA THE FOLLOWING ROUTES TO PAN AFRICA: SELBOURNE STREET, INTO JOE NHLANHLA STREET, VASCO DA GAM, MALBORO, ROOSEVELT, EASTBANK, TSUTSUMANI VILLAGE AND LONDON ROAD, AND BACK INTO THE RANK AT 15TH AVENUE RANK, IN REVERSE.
- 7.1.1.7. ALEXANDRA MAIN TAXI RANK @ 15TH AVENUE (Origin), SANDTON MAIN TAXI RANK @ 5TH STREET (Destination) - GPCOJATA0331(1001KI1001KU00051436)FROM ALEXANDRA MAIN TAXI RANK @ 15TH AVENUE, TURN RIGHT INTO ROOSEVELDT, RIGHT INTO WATT STREET, INTO PAN AFRICA TAXI RANK, LEFT INTO 3RD STREET, TURN RIGHT INTO WATT STREET, LEFT INTO MAIN PRETORIA ROAD, TURN RIGHT ARKWRITE ROAD, PROCEED TO GRAYSTON DRIVE, TURN LEFT INTO KATHERINE STREET, TURN RIGHT INTO 5TH STREET TAXI RANK, LEFT INTO RIVONIA ROAD, TURN LEFT INTO WEST STREET, LEFT INTO GRAYSTON DRIVE, TURN RIGHT INTO 11TH AVENUE IN BENMORE, PROCEED INTO PARKMORE BUS TAXI TERMINALS, PROCEED TO PARKMORE GARDEN, TURN RIGHT INTO OLYMPIA AVENUE, PROCEED INTO CALORAIN DRIVE, TURN LEFT INTO BALLYCLARE DRIVE, RIGHT INTO RIVER CLUB SHOPPING CEBTRE, BACK INTO COLORANE DRIVE, LEFT INTO SUMMIT DRIVE, INTO BRYANSTON, TURN RIGHT INTO RIVERSIDE SHOPPING CENTRE, BACK INTO BRYNSTON DRIVE, INTO BRYNSTON SHOPPING CENTRE, BACK INTO BRYSTON DRIVE, INTO SUMMIT DIVE, INTO MORNING SIDE SHOPPING CENTRE, LEFT INTO RIVONIA ROAD VI AMORNING SIDE MANOR, INO RIVONIA BOULEVARD, BACK TO RIVONIA ROAD, LEFT INTO 12TH AVENUE, INTO PETERVALE SHOPPING CETRE, BACK INTO RIVONIA ROAD, LEFT INTO WITKOPEN ROAD, TURN RIGHT INTO PAULSHOF, BACK INTO WITKOPEN ROAD, TURN LEFT IN WILLIAM NICOL INOT MONTECASINO BOULEVARD, BACK IN WILLIAM NICOL DRIVE, VIA SLOWNS SHOPPING CENTER, BACK INTO WILLIAM NICOL, LEFT INTO KING FISHER STREET, PROCEED INTO DOUGLAS SHOPPING CENTRE, BACK INTO WILLIAM NICOL, LEFT INTO FOURWAY SHOPPING CENTRE, BACK INTO WILLIAM NICOL VIA FOURWAYS GARDEN VIA LONEHILL SHOPPING CENTRE, BACK INTO MAIN ROAD, LEFT INTO WITKOPEN, LEFT INTO SUNNINGHILL BUSINESS PARK, TURN BACK WITH NANYUKA STREET INTO BOWLING STREET INTO GALOR MANOR, INTO GALOR MANOR SHOPPING CENTRE, LEFT INTO KELVIN DRIVE, INTO WOODMEAD SHOPPING CENTRE, LEFT INTO MAIN PRETORIA ROAD, INTO GIBSON DRIVE, INTO BARKLEY SHOPPING CENTRE. INTO KELVIN SHOPPING CENTRE. BACK INTO MAIN PRETORIA. INTO WOODLANDS DRIVE, LEFT INTO BOWLING STREET, INTO KRAMERVILLE CBD AREA, INTO CATHRINE STREET, **RIGHT INTO 5TH STREET TAXI RANK**

RETURN WITH THE SAME ROUTE AS ABOVE IN REVERSE

1) AOGPGP0111079 2) SS S 2	IKHAKHANE 6511265675082	,	JE, ALEXANDRA, JOHANNESBURG, DRA TAXI ASSOCIATION
 4) not available New OL 6) 		5) 1 x 14 (Seating Gazette Number:) GPGWR294(NEW APPL) (30 Jun 2017)

- 7.1.) Proposed List of Routes
- 7.1.1.) Minibus taxi-type service
- 7.1.1.1. ALEXANDRA MAIN TAXI RANK @ 15TH AVENUE (Origin), SANDTON MAIN TAXI RANK @ 5TH STREET (Destination) - GPCOJATA0331(1001KI1001KU00051436)FROM ALEXANDRA MAIN TAXI RANK @ 15TH AVENUE, TURN RIGHT INTO ROOSEVELDT, RIGHT INTO WATT STREET, INTO PAN AFRICA TAXI RANK, LEFT INTO 3RD STREET, TURN RIGHT INTO WATT STREET, LEFT INTO MAIN PRETORIA ROAD, TURN RIGHT ARKWRITE ROAD, PROCEED TO GRAYSTON DRIVE, TURN LEFT INTO KATHERINE STREET, TURN RIGHT INTO 5TH STREET TAXI RANK, LEFT INTO RIVONIA ROAD, TURN LEFT INTO WEST STREET, LEFT INTO GRAYSTON DRIVE, TURN RIGHT INTO 11TH AVENUE IN BENMORE, PROCEED INTO PARKMORE BUS TAXI TERMINALS, PROCEED TO PARKMORE GARDEN, TURN RIGHT INTO OLYMPIA AVENUE, PROCEED INTO CALORAIN DRIVE, TURN LEFT INTO BALLYCLARE DRIVE, RIGHT INTO RIVER CLUB SHOPPING CEBTRE, BACK INTO COLORANE DRIVE, LEFT INTO SUMMIT DRIVE, INTO BRYANSTON, TURN RIGHT INTO RIVERSIDE SHOPPING CENTRE, BACK INTO BRYNSTON DRIVE, INTO BRYNSTON SHOPPING CENTRE, BACK INTO BRYSTON DRIVE, INTO SUMMIT DIVE, INTO MORNING SIDE SHOPPING CENTRE, LEFT INTO RIVONIA ROAD VI AMORNING SIDE MANOR, INO RIVONIA BOULEVARD, BACK TO RIVONIA ROAD, LEFT INTO 12TH AVENUE, INTO PETERVALE SHOPPING CETRE, BACK INTO RIVONIA ROAD, LEFT INTO WITKOPEN ROAD, TURN RIGHT INTO PAULSHOF, BACK INTO WITKOPEN ROAD, TURN LEFT IN WILLIAM NICOL INOT MONTECASINO BOULEVARD, BACK IN WILLIAM NICOL DRIVE, VIA SLOWNS SHOPPING CENTER, BACK INTO WILLIAM NICOL, LEFT INTO KING FISHER STREET, PROCEED INTO DOUGLAS SHOPPING CENTRE, BACK INTO WILLIAM NICOL, LEFT INTO FOURWAY SHOPPING CENTRE, BACK INTO WILLIAM NICOL VIA FOURWAYS GARDEN VIA LONEHILL SHOPPING CENTRE, BACK INTO MAIN ROAD, LEFT INTO WITKOPEN, LEFT INTO SUNNINGHILL BUSINESS PARK, TURN BACK WITH NANYUKA STREET INTO BOWLING STREET INTO GALOR MANOR, INTO GALOR MANOR SHOPPING CENTRE, LEFT INTO KELVIN DRIVE, INTO WOODMEAD SHOPPING CENTRE, LEFT INTO MAIN PRETORIA ROAD, INTO GIBSON DRIVE, INTO BARKLEY SHOPPING CENTRE, INTO KELVIN SHOPPING CENTRE, BACK INTO MAIN PRETORIA, INTO WOODLANDS DRIVE, LEFT INTO BOWLING STREET, INTO KRAMERVILLE CBD AREA, INTO CATHRINE STREET, **RIGHT INTO 5TH STREET TAXI RANK**

RETURN WITH THE SAME ROUTE AS ABOVE IN REVERSE

7.1.1.2. ALEXANDRA MAIN TAXI RANK @ 15TH AVENUE (Origin), JOHANNESBURG TEMPORARY ALLOCATED TAXI RANK @ CNR ALBERT & DELVERS STREET (Destination) - GPCOJATA0324(1001KI1001L600051484)FROM ALEXANDRA MAIN TAXI RANK AT 15TH AVENUE, RIGHT INTO ROOSEVELDT STREET, RIGHT INTO WATT STREET INTO PAN AFRICA TAXI RANK, LEFT INTO 3RD STREET, RIGHT INTO WATT STREET, LEFT INTO MAIN PRETORIA ROAD, PROCEED TO LOUIS BOTHA AVENUE, PROCEED TO CLARENDON PLACE, PROCEED TO KLEIN STREET, PROCEED INTO VON WILLIEGH STREET, LEFT INTO JOHANNESBURG TEMPOARY ALLOCATED TAXI RANK @ CORNER OF ALBERT AND DELVERS STREET).

RETURN JOURNEY, WITH THE SAME ROUTE UP TO PAN AFRICA TAXI RANK, LEFT INTO 2ND STREET, PROCEED T0 SELBOURNE STREET, LEFT INTO 12TH AVENUE, RIGHT INTO SELBOURNE NORTH, RIGHT INTO 15TH AVENUE, LEFT INTO SELBOURNE, RIGHT INTO 18TH AVENUE, LEFT INTO ROOSEVELDT VIA EASTBANK, FAR EASTBANK, RIGHT INTO FAR EASTBANK DRIVE, LEFT INTO SOUTH AFRICA CRESCENT IN TSUTSUMANI VILLAGE, BACK USING SAME ROUTE TO 15TH AVENUE TAXI RANK.

- 7.1.1.3. ALEXANDRA MAIN TAXI RANK @ 15TH AVENUE (Origin), ALEXANDRA LOCAL OPERATIONS (Destination) -GPCOJATA0327(1001KI1001L900051483)FROM ALEXANDRA MAIN TAXI RANK AT 15TH AVENUE ALEXANDRA VIA THE FOLLOWING ROUTES TO PAN AFRICA: SELBOURNE STREET, INTO JOE NHLANHLA STREET, VASCO DA GAM, MALBORO, ROOSEVELT, EASTBANK, TSUTSUMANI VILLAGE AND LONDON ROAD, AND BACK INTO THE RANK AT 15TH AVENUE RANK, IN REVERSE.
- 7.1.1.4. ALEXANDRA MAIN TAXI RANK @ 15TH AVENUE (Origin), RANDBURG MAIN TAXI RANK @ HOMESTEAD AND HENDRICK VERWOERD DRIVE (Destination) - GPCOJATA0330(1001KI1001LA00051474)FROM 15TH AVENUE TAXI RANK, TURN RIGHT INTO ROOSEVELT, TURN RIGHT WATT STREET, INTO PAN AFRICA TAXI RANK, LEFT INTO 3RD STREET, RIGHT INTO WATT, LEFT INTO MAIN PRETORIA ROAD, TURN RIGHT ARKWRIGHT ROAD, PROCEED INTO KATHRINE STREET, PROCEED TO GRAYSTON DRIVE, TURN RIGHT INTO SANDTON DRIVE, TURN RIGHT INTO WILLIAM NICO, TURN LEFT REPUBLIC ROAD, TURN RIGHT JAN SMUTS AVENUE, LEFT INTO RANDBURG MALL TAXI RANK(OFF-LOAD & PICK- UP), LEFT INTO JAN SMUTS AVENUE, RIGHT INTO HENDRICK VERWOERD DRIVE, LEFT INTO HOMESTEAD TAXI RANK

RETURN: TURN LEFT INTO HENDRIK VERWORED DRIVE, RIGHT INTO PETER PLACE, LEFT INTO THE SHOPPING CENTER, RETURN TO HENDRIK VERWOERD DRIVE, LEFT INTO JAN SMUTS, RIGHT INTO RANBURG MALL TAXI RANK, PICK-UP, TRAVEL BACK WITH THE SAME ROUTE AS ABOVE.

7.1.1.5. ALEXANDRA MAIN TAXI RANK @ 15TH AVENUE (Origin), MIDRAND MAIN TAXI RANK @ HALFWAY HOUSE

(Destination) - GPCOJATA0337(1001KI1001KN00051475)FROM ALEXANDRA MAIN TAXI RANK @ 15TH AVENUE, RIGHT INTO ROOSEVELDT STREET, RIGHT INTO WATT STREET, INTO PAN AFRICA TAXI RANK, LEFT INTO 3RD STREET, RIGHT INTO WATT STREET, RIGHT INTO PRETORIA MAIN ROAD, VIA KELVIN, LEFT INTO ALLANDALE ROAD, RIGHT INTO PRETORIA MAIN ROAD, RIGHT INTO MAIN STREET AT MIDRAND MAIN TAXI RANK (OFF-LOAD), BACK TO MAIN STREET, RIGHT INTO OLD PRETORIA ROAD, RIGHT INTO GRAND CENTRAL (OFF-LOAD), BACK TO MAIN STREET, RIGHT INTO OLD PRETORIA ROAD, RIGHT INTO GRAND CENTRAL (OFF-LOAD PASSENGERS), BACK TO PRETORIA MAIN ROAD, LEFT INTO COOPERATE PARK, BACK TO MAIN PRETORIA ROAD, INTO COOPERATE PARK NORTH, RETURN TO MAIN PRETORIA ROAD, RIGHT INTO LE OLIFANTS ROAD, LEFT INTO LEVER ROAD IN NOORDWYK, LEFT INTO VODA WORLD, LEFT INTO LE ROUX AVENUE, PROCEED TO CRESWALD STREET, PROCEED TO MIDWAY SHOPPING CENTRE, PROCEED VORNA VALLEY, BACK TO LEVER ROAD, INTO LE ROUX TO HALFWAY HOUSE MAIN TAXI RANK IN MIDRAND.

RETURN JOURNEY: AS DESCRIBED ABOVE IN REVERSE.

7.1.1.6. ALEXANDRA MAIN TAXI RANK @ 15TH AVENUE (Origin), JOHANNESBURG PARK CENTRAL TAXI RANK/JACK MINCER (Destination) - GPCOJATA0326(1001K11001KS00051476)FROM ALEXANDRA MAIN TAXI RANK @ 15TH AVENUE, RIGHT INTO ROOSEVELDT, RIGHT INTO WATT STREET INTO PAN AFRICA TAXI RANK, LEFT INTO 3RD STREET, RIGHT INTO WATT STREET, LEFT INTO MAIN PRETORIA ROAD PROCEED INTO LOUIS BOTHA AVENUE VIA BALFOUR SHOPPING CENTRE VIA ORANGE GROVE VIA YEOVILLE PROCEED TO CLAREDON PLACE PROCEED TO KLEIN STREET, LEFT INTO BREE STREET, LEFT INTO TWIST STREET INTO JACK MINCER/PARK CENTRAL TAXI RANK.

RETURN JOURNEY: TURN LEFT INTO TWIST INTO CLAREDON PLACE THEN USE THE SAME ROUTE AS ABOVE.

ALTERNATIVE RETURN JOURNEY:

FROM JACK MINCER, LEFT INTO TWIST, TURN RIGHT INTO CLAREDON PLACE, PROCEED TO LOUIS BOTHA, TURN LEFT INTO HOUGHTON DRIVE, PROCEED TO JOE SLOVO DRIVE, RIGHT INTO N1 SOUTH INTO N1 NORTH, OFF-RAMP INTO GREYSTON DRIVE, TURN RIGHT INTO GREYSTON DRIVE, PROCEED TO RAUTENBACH STREET, LEFT INTO FOX STREET, RIGHT INTO THORA CRESENT, LEFT MAIN PRETORIA ROAD, RIGHT INTO 4TH STREET IN MALBORO, RIGHT INTO 1ST AVENUE, LEFT INTO VASCO DA GAMA, RIGHT INTO 16TH AVENUE, RIGHT INTO SELBOURNE STREET INTO 15 TH AVENUE MAIN TAXI RANK.

7.1.1.7. ALEXANDRA MAIN TAXI RANK @ 15TH AVENUE (Origin), DOORNFONEIN BUS AND TAXI TERMINALS (RANK) (Destination) - GPCOJATA0314(1001KI1001KX00051488)FROM ALEXANDRA MAIN TAXI RANK AT 15TH AVENUE, TURN RIGHT INTO ROOSEVELDT, RIGHT INTO WATT STREET, PROCEED TO PAN AFRICA TAXI RANK TURN LEFT INTO 3RD STREET, TURN RIGHT INTO WATT STREET, TURN LEFT INTO MAIN PRETORIA ROAD PROCEED INTO LOUIS BOTHA AVENUE, TURN LEFT INTO JOE SLOVO DRIVE, LEFT INTO ST ANDREWS STREET, TURN RIGHT INTO BUS AND TAXI TERMINALS IN DOORFONTEIN.

RETURN JOURNEY: TURN RIGHT INTO CHARLES STREET, BACK INTO JOE SLOVO, RETURN JOUNEY AS DESCRIBED ABOVE IN REVERSE.

1) AOGPGP0111242 0	2 2) D.M NXUMALO 6606225315082	,	ROAD, ZONE 5, MEADOWLANDS, DRA TAXI ASSOCIATION
 4) not available 6) 	New OL	5) 1 x 14 (Seating Gazette Number:) GPGWR294(NEW APPL) (30 Jun 2017)

- 7.1.) Proposed List of Routes
- 7.1.1.) Minibus taxi-type service
- 7.1.1.1. ALEXANDRA MAIN TAXI RANK @ 15TH AVENUE (Origin), ALEXANDRA LOCAL OPERATIONS (Destination) -GPCOJATA0327(1001KI1001L900051483)FROM ALEXANDRA MAIN TAXI RANK AT 15TH AVENUE ALEXANDRA VIA THE FOLLOWING ROUTES TO PAN AFRICA: SELBOURNE STREET, INTO JOE NHLANHLA STREET, VASCO DA GAM, MALBORO, ROOSEVELT, EASTBANK, TSUTSUMANI VILLAGE AND LONDON ROAD, AND BACK INTO THE RANK AT 15TH AVENUE RANK, IN REVERSE.
- 7.1.1.2. ALEXANDRA MAIN TAXI RANK @ 15TH AVENUE (Origin), SANDTON MAIN TAXI RANK @ 5TH STREET (Destination) - GPCOJATA0331(1001KI1001KU00051436)FROM ALEXANDRA MAIN TAXI RANK @ 15TH AVENUE, TURN RIGHT INTO ROOSEVELDT, RIGHT INTO WATT STREET, INTO PAN AFRICA TAXI RANK, LEFT INTO 3RD STREET, TURN RIGHT INTO WATT STREET, LEFT INTO MAIN PRETORIA ROAD, TURN RIGHT ARKWRITE ROAD, PROCEED TO GRAYSTON DRIVE, TURN LEFT INTO KATHERINE STREET, TURN RIGHT INTO 5TH STREET TAXI RANK, LEFT INTO RIVONIA ROAD, TURN LEFT INTO WEST STREET, LEFT INTO GRAYSTON DRIVE, TURN RIGHT INTO 11TH AVENUE IN BENMORE, PROCEED INTO PARKMORE BUS TAXI TERMINALS, PROCEED TO

PARKMORE GARDEN, TURN RIGHT INTO OLYMPIA AVENUE, PROCEED INTO CALORAIN DRIVE, TURN LEFT INTO BALLYCLARE DRIVE, RIGHT INTO RIVER CLUB SHOPPING CEBTRE, BACK INTO COLORANE DRIVE, LEFT INTO SUMMIT DRIVE, INTO BRYANSTON, TURN RIGHT INTO RIVERSIDE SHOPPING CENTRE, BACK INTO BRYNSTON DRIVE, INTO BRYNSTON SHOPPING CENTRE, BACK INTO BRYSTON DRIVE, INTO SUMMIT DIVE, INTO MORNING SIDE SHOPPING CENTRE, LEFT INTO RIVONIA ROAD VI AMORNING SIDE MANOR, INO RIVONIA BOULEVARD, BACK TO RIVONIA ROAD, LEFT INTO 12TH AVENUE, INTO PETERVALE SHOPPING CETRE, BACK INTO RIVONIA ROAD, LEFT INTO WITKOPEN ROAD, TURN RIGHT INTO PAULSHOF, BACK INTO WITKOPEN ROAD, TURN LEFT IN WILLIAM NICOL INOT MONTECASINO BOULEVARD, BACK IN WILLIAM NICOL DRIVE, VIA SLOWNS SHOPPING CENTER, BACK INTO WILLIAM NICOL, LEFT INTO KING FISHER STREET, PROCEED INTO DOUGLAS SHOPPING CENTRE, BACK INTO WILLIAM NICOL, LEFT INTO FOURWAY SHOPPING CENTRE, BACK INTO WILLIAM NICOL VIA FOURWAYS GARDEN VIA LONEHILL SHOPPING CENTRE, BACK INTO MAIN ROAD, LEFT INTO WITKOPEN, LEFT INTO SUNNINGHILL BUSINESS PARK, TURN BACK WITH NANYUKA STREET INTO BOWLING STREET INTO GALOR MANOR, INTO GALOR MANOR SHOPPING CENTRE, LEFT INTO KELVIN DRIVE, INTO WOODMEAD SHOPPING CENTRE, LEFT INTO MAIN PRETORIA ROAD, INTO GIBSON DRIVE, INTO BARKLEY SHOPPING CENTRE, INTO KELVIN SHOPPING CENTRE, BACK INTO MAIN PRETORIA, INTO WOODLANDS DRIVE, LEFT INTO BOWLING STREET, INTO KRAMERVILLE CBD AREA, INTO CATHRINE STREET, **RIGHT INTO 5TH STREET TAXI RANK**

RETURN WITH THE SAME ROUTE AS ABOVE IN REVERSE

7.1.1.3. ALEXANDRA MAIN TAXI RANK @ 15TH AVENUE (Origin), RANDBURG MAIN TAXI RANK @ HOMESTEAD AND HENDRICK VERWOERD DRIVE (Destination) - GPCOJATA0330(1001KI1001LA00051474)FROM 15TH AVENUE TAXI RANK, TURN RIGHT INTO ROOSEVELT, TURN RIGHT WATT STREET, INTO PAN AFRICA TAXI RANK, LEFT INTO 3RD STREET, RIGHT INTO WATT, LEFT INTO MAIN PRETORIA ROAD, TURN RIGHT ARKWRIGHT ROAD, PROCEED INTO KATHRINE STREET, PROCEED TO GRAYSTON DRIVE, TURN RIGHT INTO SANDTON DRIVE, TURN RIGHT INTO WILLIAM NICO, TURN LEFT REPUBLIC ROAD, TURN RIGHT JAN SMUTS AVENUE, LEFT INTO RANDBURG MALL TAXI RANK(OFF-LOAD & PICK- UP), LEFT INTO JAN SMUTS AVENUE, RIGHT INTO HENDRICK VERWOERD DRIVE, LEFT INTO HOMESTEAD TAXI RANK

RETURN: TURN LEFT INTO HENDRIK VERWORED DRIVE, RIGHT INTO PETER PLACE, LEFT INTO THE SHOPPING CENTER, RETURN TO HENDRIK VERWOERD DRIVE, LEFT INTO JAN SMUTS, RIGHT INTO RANBURG MALL TAXI RANK, PICK-UP, TRAVEL BACK WITH THE SAME ROUTE AS ABOVE.

7.1.1.4. RANDBURG MALL TAXI RANK @ JAN SMUTS & HENDRICK VERWOERD DRIVE (Origin), JOHANNESBURG PARK CENTRAL TAXI RANK/JACK MINCER (Destination) - GPCOJATA0340(1001L81001KS00051471)FROM RANDBURG MALL TAXI RANK AT JAN SMUTS AND HENDRICK VERWOERD AVENUES, TURN RIGHT INTO JAN SMUTS AVENUE, LEFT INTO WELLS AVENUE, PROCEED INTO MAIN AVENUE, RIGHT INTO 4TH AVENUE, PROCEED INTO 7TH AVENUE, LEFT INTO NEW TOWN AVENUE, VIA KILLARNEY, RIGHT INTO JOE SLOVO DRIVE, PROCEED INTO HOUGHTON DRIVE, RIGHT INTO LOUIS BOTHA AVENUE, TURN LEFT INTO CLAIM STREET, TURN RIGHT INTO PLEIN STREET INTO JACK MINCER/PARK CENTRAL TAXI RANK.

RETURN JOURNEY: LEFT INTO TWIST STREET, RIGHT INTO CLAREDON PLACE, THEN FOLLOW THE ROUTE AS ABOVE.

- 7.1.1.5. JOHANNESBURG PARK CENTRAL TAXI RANK/JACK MINCER (Origin), RANDBURG MAIN TAXI RANK @ HOMESTEAD ROAD (Destination) - GPCOJATA0325(1001KS1001L700051457)FROM JOHANNESBURG PARK CENTRAL TAXI RANK, LEFT INTO TWIST STREET PROCEED INTO EMPIRE ROAD, RIGHT INTO JAN SMUTS AVENUE, LEFT INTO RANDBURG TAXI RANK (OFF-LOAD), BACK INTO JAN SMUTS, RIGHT INTO HENDRICK VERWOERD DRIVE, LEFT INTO HOMESTEAD TAXI RANK (OFF-LOAD), BACK INTO HENDRICK VERWOERD INTO MAIN ROAD, TURN LEFT INTO WILLIAM NICOL, INTO SLOWNS SHOPPING CENTRE, BACK INTO WILLIAM NICOL, RIGHT INTO PETER PLACE, INTO HOMESTEAD TAXI RANK. RETURN WITH THE SAME ROUTE AS ABOVE
- 7.1.1.6. JOHANNESBURG PARK CENTRAL TAXI RANK/JACK MINCER (Origin), SANDTON MAIN TAXI RANK @ 5TH STREET (Destination) - GPCOJATA0329(1001KS1001KU00051458)FROM JOHANNESBURG PARK CENTRAL TAXI RANK, LEFT INTO TWIST STREET, RIGHT CLARENDON PLACE, PROCEED TO LOUIS BOTHA, LEFT HOUGHTON DRIVE, PROCEED TO JOE SLOVO DRIVE TURN INTO RIGHT 2ND STREET, LEFT INTO WEST STREET, PROCEED INTO CENTRAL STREET, RIGHT INTO KRUGER STREET, LEFT INTO ATHOL OAKLANDS, VIA BERNAM, LEFT INTO CORLETT DRIVE, RIGHT INTO RUDD, VIA ILLOVO, INTO RIVONIA ROAD, LEFT INTO WITKOPPEN, INTO CAMBRIDGE ROAD IN PETERVALE. BACK TO SANDTON MAIN TAXI RANK AT 5TH STREET AND BACK IN THE SAME ROUTE IN REVERSE.

7.1.1.7. JOHANNESBURG PARK CENTRAL TAXI RANK/JACK MINCER (Origin), WATERFRONT/AVENTURA GOLF MAIN

TAXI RANK (Destination) - GPCOJATA0318(1001KS1001L100051460)FROM JOHANNESBURG PARK CENTRAL TAXI RANK, LEFT INTO TWIST, PROCEED TO CLAREDON PLACE, PROCEED TO EMPIRE ROAD, RIGHT INTO JAN SMUTS, LEFT INTO REPUBLIC ROAD, LEFT INTO WATER FRONT SHOPPING CENTRE (AVENTURA GOLF MAIN TAXI RANK).

RETURN: THE SAME ROUTE IN REVERSE UP TO EMPIRE ROAD, RIGHT INTO CLAREDON PLACE, RIGHT INTO CLAIM STREET, RIGHT INTO PLEIN STREETINTO JACK MINCER TAXI RANK

7.1.1.8. JOHANNESBURG PARK CENTRAL TAXI RANK/JACK MINCER (Origin), BRYANSTON TEMPORARY ALLOCATED TAXI RANK (Destination) - GPCOJATA0317(1001KS1001L000051461)FROM JOHANNESBURG PARK CENTRAL TAXI RANK, TURN LEFT INTO TWIST STREET, INTO EMPIRE ROAD, RIGHT INTO JAN SMUTS AVENUE, RIGHT INTO WILLIAM NICOL HIGHWAY, INTO BRYANSTON SHOPPING CENTRE TEMPORARY ALLOCATED TAXI RANK AT CORNER HOBART ROAD AND WILLIAM NICOL HIGHWAY.

RETURN: INTO WILLIAM NICOL, VIA SILOWNS BACK INT WILLIAM NICOL, INTO JAN SMUTS, LEFT INTO EMPIRE, RIGHT INTO CLAIM STREET, AND RIGHT INTO PLEIN STREET INTO PARK CENTRAL.

7.1.1.9. JOHANNESBURG PARK CENTRAL TAXI RANK/JACK MINCER (Origin), FOURWAYS SHOPPING CENTRE MAIN TAXI RANK (Destination) - GPCOJATA0338(1001KS1001LE00051466)FROM JOHANNESBURG PARK CENTRAL TAXI RANK/ JACK MINCER, TURN LEFT INTO TWIST STREET, TURN RIGHT INTO CLAREDON PLACE, PROCEED TO LOUIS BOTHA AVENUE, TURN LEFT INTO HOUGHTON DRIVE, PROCEED TO JOE SLOVO DRIVE, INTO N1 NORTH, PROCEED TO BEN SCHOEMAN INTO ROODEPOORT HIGHWAY, TURN LEFT R511 WILLIAM NICOL DRIVE, TURN SLOWNS SHOPPING CENTER, BACK INTO WILLIAM NICOL, LEFT INTO KING FISCHER STREET, INTO DOUGLASDALE SHOPPING CENTRE, BACK INTO WILLIAM NICOL, TURN RIGHT INTO MONTE CASINO BULARVARD, INTO TAXI RANK AT MONTE CASINO (OFF-LOADING & PICK UP PASSENGERS), TURN LEFT INTO WITTENKOPEN ROAD, RIGHT INTO PINELOPE STREET, INTO FOURWAYS CROSSING SHOPPING CENTRE, LEFT INTO WILLIAM NICOL, INTO GRAIGAVON STREET, INTO FOURWAY SHOPPING CENTRE, OFF-LOADING PASSENGERS), PROCEED TO ROOS STREET, TURN RIGHT INTO URANIUM STREET, RIGHT INTO LONEHILL BULAVARD INTO LONHILLE SHOPPING CENTRE, INTO TAXI LOADING BAY,

RETURN JOURNEY:

TURN RIGHT INTO LONEHILLE BOULEVARD, TURN LEFT INTO MAIN ROAD LEFT INTO ZINNIA ROAD INTO CASTLE KAYALAMI. BACK INTO MAIN ROAD. TURN RIGHT INTO WITKOPPEN ROAD, RIGHT INTO WILLIAM NICOL, AND LEFT INTO GRAIGAVON INTO FOURWAYS TAXI RANK. BACK TO JOHANNESBURG USING THE SAME ROUTE.

7.1.1.1 JOHANNESBURG PARK CENTRAL TAXI RANK/JACK MINCER (Origin), SANDTON MAIN TAXI RANK @ 5TH STREET (Destination) - GPCOJATA0328(1001KS1001KU00051467)FROM JOHANNESBURG PARK CENTRAL TAXI RANK/ JACK MINCER, TURN LEFT INTO TWIST, TURN RIGHT INTO CLARENDEN PLACE, PROCEED TO LOUIS BOTHA AVENUE, LEFT INTO HOUGHTON DRIVE INTO JOE SLOVO DRIVE, TURN RIGHT INTO NEWTON ROAD, TURN LEFT WEST STREET, PROCEED STRAIGHT INTO CENTRAL STREET. TURN RIGHT INTO PRETORIA STREET VIA OAKLANDS, LEFT INTO KRUGER STREET, TURN LEFT INTO ATHOL OAKLANDS ROADS VIA BERNAM, TURN LEFT INTO CENTRAL AVENUE, TURN RIGHT INTO RIVONIA ROAD. LEFT INTO SANDTON TAXI RANK, BACK INTO RIVONIA ROAD, TURN LEFT INTO GRAYSTON DRIVE, TURN RIGHT INTO 11TH STREET IN BENMORE. VIA PARKMORE BUS AND TAXI TERMINAL, PROCEED TO PARKMORE GARDERNS, TURN RIGHT INTO OLYMPIA AVENUE, PROCEED INTO COLERAINE DRIVE TURN LEFT INTO BALLYCLARE DRIVE, RIGHT INTO RIVER CLUB SHOPPING CETRE, LFET INTO COLERAINE DRIVE, TURN LEFT INTO SUMMIT DRIVE INTO RIVERSIDE SHOPING CENTRE, BACK INTO BRYNSTON DRIVE, BACK INTO SUMMIT DRIVE VIA MORNING SHOPPING CENTRE, PROCEED TO MORNING SIDE MANOR, BACK INTO RIVONIA ROAD, RIGHT INTO RIVONIA BOULERVARD, LEFT INTO 12TH STREET, PETER VALE BACK INTO RIVONIA ROAD, LEFT INTO WITKOPEN, R564, LEFT INTO CAMBRIDGE BUSINESS PARK, INTO CAMBRIDGE ROAD INTO PETER VALE, TURN RIGHT INTO PAULSHOF PROCEED TO UMHLANGA AVENUE, LEFT INTO WITKOPEN ROAD(R564), LEFT INTO RIVONIA ROAD, PROCEED TO LEEUKOP GOLF COURSE.RETURN TO LEEUKOP ROAD INTO THE SHOPPING CENTER, INTO RIVONIA ROAD, LEFT INTO WITKOPEN, LEFT INTO NANYUKI ROAD INT SUNNINGHILL BUSINNES PARK, BACK INTO NANYUKI ROAD INTO BOLLING AVENUE, INTO GALOR MANOR, RIGHT INTO GALOR MANOR SHOPPING CENTER, BACK INTO BOLLING ROAD, STRAIGHT INTO KRAMER VILLE CBD AREA, PROCEED TO CATHRINE STREET, INTO 5TH STREET TAXI RANK IN SANDTON.

1) AOGPGP0111310 2) LM NDABA 7912265286087

3) BANKERT DEVILLIONS, ROOM 424,

ASSOCIATION

5) 1 x 14 (Seating)

Gazette Number:

JOHANNESBURG, 2090 ALEXANDRA TAXI

2017)

GPGWR294(NEW APPL) (30 Jun

4) not available New OL

6)

5

- 7.1.) Proposed List of Routes7.1.1.) Minibus taxi-type service
- 7.1.1.1. JOHANNESBURG PARK CENTRAL TAXI RANK/JACK MINCER (Origin), SANDTON MAIN TAXI RANK @ 5TH STREET (Destination) - GPCOJATA0328(1001KS1001KU00051467)FROM JOHANNESBURG PARK CENTRAL TAXI RANK/ JACK MINCER, TURN LEFT INTO TWIST, TURN RIGHT INTO CLARENDEN PLACE, PROCEED TO LOUIS BOTHA AVENUE, LEFT INTO HOUGHTON DRIVE INTO JOE SLOVO DRIVE, TURN RIGHT INTO NEWTON ROAD, TURN LEFT WEST STREET, PROCEED STRAIGHT INTO CENTRAL STREET. TURN RIGHT INTO PRETORIA STREET VIA OAKLANDS, LEFT INTO KRUGER STREET, TURN LEFT INTO ATHOL OAKLANDS ROADS VIA BERNAM, TURN LEFT INTO CENTRAL AVENUE, TURN RIGHT INTO RIVONIA ROAD. LEFT INTO SANDTON TAXI RANK, BACK INTO RIVONIA ROAD, TURN LEFT INTO GRAYSTON DRIVE, TURN RIGHT INTO 11TH STREET IN BENMORE. VIA PARKMORE BUS AND TAXI TERMINAL , PROCEED TO PARKMORE GARDERNS, TURN RIGHT INTO OLYMPIA AVENUE, PROCEED INTO COLERAINE DRIVE TURN LEFT INTO BALLYCLARE DRIVE, RIGHT INTO RIVER CLUB SHOPPING CETRE, LFET INTO COLERAINE DRIVE, TURN LEFT INTO SUMMIT DRIVE INTO RIVERSIDE SHOPING CENTRE, BACK INTO BRYNSTON DRIVE, BACK INTO SUMMIT DRIVE VIA MORNING SHOPPING CENTRE, PROCEED TO MORNING SIDE MANOR, BACK INTO RIVONIA ROAD, RIGHT INTO RIVONIA BOULERVARD, LEFT INTO 12TH STREET, PETER VALE BACK INTO RIVONIA ROAD, LEFT INTO WITKOPEN, R564, LEFT INTO CAMBRIDGE BUSINESS PARK, INTO CAMBRIDGE ROAD INTO PETER VALE, TURN RIGHT INTO PAULSHOF PROCEED TO UMHLANGA AVENUE, LEFT INTO WITKOPEN ROAD(R564), LEFT INTO RIVONIA ROAD, PROCEED TO LEEUKOP GOLF COURSE.RETURN TO LEEUKOP ROAD INTO THE SHOPPING CENTER, INTO RIVONIA ROAD, LEFT INTO WITKOPEN, LEFT INTO NANYUKI ROAD INT SUNNINGHILL BUSINNES PARK, BACK INTO NANYUKI ROAD INTO BOLLING AVENUE, INTO GALOR MANOR, RIGHT INTO GALOR MANOR SHOPPING CENTER, BACK INTO BOLLING ROAD, STRAIGHT INTO KRAMER VILLE CBD AREA, PROCEED TO CATHRINE STREET, INTO 5TH STREET TAXI RANK IN SANDTON.
- 7.1.1.2. JOHANNESBURG PARK CENTRAL TAXI RANK/JACK MINCER (Origin), SANDTON MAIN TAXI RANK @ 5TH STREET (Destination) - GPCOJATA0329(1001KS1001KU00051458)FROM JOHANNESBURG PARK CENTRAL TAXI RANK, LEFT INTO TWIST STREET, RIGHT CLARENDON PLACE, PROCEED TO LOUIS BOTHA, LEFT HOUGHTON DRIVE, PROCEED TO JOE SLOVO DRIVE TURN INTO RIGHT 2ND STREET, LEFT INTO WEST STREET, PROCEED INTO CENTRAL STREET, RIGHT INTO KRUGER STREET, LEFT INTO ATHOL OAKLANDS, VIA BERNAM, LEFT INTO CORLETT DRIVE, RIGHT INTO RUDD, VIA ILLOVO, INTO RIVONIA ROAD, LEFT INTO WITKOPPEN, INTO CAMBRIDGE ROAD IN PETERVALE. BACK TO SANDTON MAIN TAXI RANK AT 5TH STREET AND BACK IN THE SAME ROUTE IN REVERSE.
- 7.1.1.3. ALEXANDRA MAIN TAXI RANK @ 15TH AVENUE (Origin), SANDTON MAIN TAXI RANK @ 5TH STREET (Destination) - GPCOJATA0331(1001KI1001KU00051436)FROM ALEXANDRA MAIN TAXI RANK @ 15TH AVENUE. TURN RIGHT INTO ROOSEVELDT, RIGHT INTO WATT STREET, INTO PAN AFRICA TAXI RANK, LEFT INTO 3RD STREET, TURN RIGHT INTO WATT STREET, LEFT INTO MAIN PRETORIA ROAD, TURN RIGHT ARKWRITE ROAD, PROCEED TO GRAYSTON DRIVE, TURN LEFT INTO KATHERINE STREET, TURN RIGHT INTO 5TH STREET TAXI RANK, LEFT INTO RIVONIA ROAD, TURN LEFT INTO WEST STREET, LEFT INTO GRAYSTON DRIVE, TURN RIGHT INTO 11TH AVENUE IN BENMORE, PROCEED INTO PARKMORE BUS TAXI TERMINALS, PROCEED TO PARKMORE GARDEN, TURN RIGHT INTO OLYMPIA AVENUE, PROCEED INTO CALORAIN DRIVE, TURN LEFT INTO BALLYCLARE DRIVE, RIGHT INTO RIVER CLUB SHOPPING CEBTRE, BACK INTO COLORANE DRIVE, LEFT INTO SUMMIT DRIVE, INTO BRYANSTON, TURN RIGHT INTO RIVERSIDE SHOPPING CENTRE, BACK INTO BRYNSTON DRIVE, INTO BRYNSTON SHOPPING CENTRE, BACK INTO BRYSTON DRIVE, INTO SUMMIT DIVE, INTO MORNING SIDE SHOPPING CENTRE, LEFT INTO RIVONIA ROAD VI AMORNING SIDE MANOR, INO RIVONIA BOULEVARD, BACK TO RIVONIA ROAD, LEFT INTO 12TH AVENUE, INTO PETERVALE SHOPPING CETRE, BACK INTO RIVONIA ROAD, LEFT INTO WITKOPEN ROAD, TURN RIGHT INTO PAULSHOF, BACK INTO WITKOPEN ROAD, TURN LEFT IN WILLIAM NICOL INOT MONTECASINO BOULEVARD, BACK IN WILLIAM NICOL DRIVE, VIA SLOWNS SHOPPING CENTER, BACK INTO WILLIAM NICOL, LEFT INTO KING FISHER STREET, PROCEED INTO DOUGLAS SHOPPING CENTRE, BACK INTO WILLIAM NICOL, LEFT INTO FOURWAY SHOPPING CENTRE, BACK INTO WILLIAM NICOL VIA FOURWAYS GARDEN VIA LONEHILL SHOPPING CENTRE, BACK INTO MAIN ROAD, LEFT INTO WITKOPEN, LEFT INTO SUNNINGHILL BUSINESS PARK, TURN BACK WITH NANYUKA STREET INTO BOWLING STREET INTO GALOR MANOR, INTO GALOR MANOR SHOPPING CENTRE, LEFT INTO KELVIN DRIVE, INTO WOODMEAD SHOPPING CENTRE, LEFT INTO MAIN PRETORIA ROAD, INTO GIBSON DRIVE, INTO BARKLEY SHOPPING CENTRE, INTO KELVIN SHOPPING CENTRE, BACK INTO MAIN PRETORIA, INTO WOODLANDS DRIVE, LEFT INTO BOWLING STREET, INTO KRAMERVILLE CBD AREA, INTO CATHRINE STREET, **RIGHT INTO 5TH STREET TAXI RANK**

RETURN WITH THE SAME ROUTE AS ABOVE IN REVERSE

- 7.1.1.4. ALEXANDRA MAIN TAXI RANK @ 15TH AVENUE (Origin), ALEXANDRA LOCAL OPERATIONS (Destination) -GPCOJATA0327(1001KI1001L900051483)FROM ALEXANDRA MAIN TAXI RANK AT 15TH AVENUE ALEXANDRA VIA THE FOLLOWING ROUTES TO PAN AFRICA: SELBOURNE STREET, INTO JOE NHLANHLA STREET, VASCO DA GAM, MALBORO, ROOSEVELT, EASTBANK, TSUTSUMANI VILLAGE AND LONDON ROAD, AND BACK INTO THE RANK AT 15TH AVENUE RANK, IN REVERSE.
- 7.1.1.5. ALEXANDRA MAIN TAXI RANK @ 15TH AVENUE (Origin), RANDBURG MAIN TAXI RANK @ HOMESTEAD AND HENDRICK VERWOERD DRIVE (Destination) - GPCOJATA0330(1001KI1001LA00051474)FROM 15TH AVENUE TAXI RANK, TURN RIGHT INTO ROOSEVELT, TURN RIGHT WATT STREET, INTO PAN AFRICA TAXI RANK, LEFT INTO 3RD STREET, RIGHT INTO WATT, LEFT INTO MAIN PRETORIA ROAD, TURN RIGHT ARKWRIGHT ROAD, PROCEED INTO KATHRINE STREET, PROCEED TO GRAYSTON DRIVE, TURN RIGHT INTO SANDTON DRIVE, TURN RIGHT INTO WILLIAM NICO, TURN LEFT REPUBLIC ROAD, TURN RIGHT JAN SMUTS AVENUE, LEFT INTO RANDBURG MALL TAXI RANK(OFF-LOAD & PICK- UP), LEFT INTO JAN SMUTS AVENUE, RIGHT INTO HENDRICK VERWOERD DRIVE, LEFT INTO HOMESTEAD TAXI RANK

RETURN: TURN LEFT INTO HENDRIK VERWORED DRIVE, RIGHT INTO PETER PLACE, LEFT INTO THE SHOPPING CENTER, RETURN TO HENDRIK VERWOERD DRIVE, LEFT INTO JAN SMUTS, RIGHT INTO RANBURG MALL TAXI RANK, PICK-UP, TRAVEL BACK WITH THE SAME ROUTE AS ABOVE.

7.1.1.6. ALEXANDRA MAIN TAXI RANK @ 15TH AVENUE (Origin), MIDRAND MAIN TAXI RANK @ HALFWAY HOUSE (Destination) - GPCOJATA0337(1001KI1001KN00051475)FROM ALEXANDRA MAIN TAXI RANK @ 15TH AVENUE, RIGHT INTO ROOSEVELDT STREET, RIGHT INTO WATT STREET, INTO PAN AFRICA TAXI RANK, LEFT INTO 3RD STREET, RIGHT INTO WATT STREET, RIGHT INTO PRETORIA MAIN ROAD, VIA KELVIN, LEFT INTO ALLANDALE ROAD, RIGHT INTO PRETORIA MAIN ROAD, RIGHT INTO MAIN STREET AT MIDRAND MAIN TAXI RANK (OFF-LOAD), BACK TO MAIN STREET, RIGHT INTO OLD PRETORIA ROAD, RIGHT INTO GRAND CENTRAL (OFF-LOAD PASSENGERS), BACK TO PRETORIA MAIN ROAD, LEFT INTO COOPERATE PARK, BACK TO MAIN PRETORIA ROAD, INTO COOPERATE PARK NORTH, RETURN TO MAIN PRETORIA ROAD, RIGHT INTO OLIFANTS ROAD, LEFT INTO LEVER ROAD IN NOORDWYK, LEFT INTO VODA WORLD, LEFT INTO LE ROUX AVENUE, PROCEED TO CRESWALD STREET, PROCEED TO MIDWAY SHOPPING CENTRE, PROCEED VORNA VALLEY, BACK TO LEVER ROAD, INTO LE ROUX TO HALFWAY HOUSE MAIN TAXI RANK IN MIDRAND.

RETURN JOURNEY: AS DESCRIBED ABOVE IN REVERSE.

1) AOGPGP0112363 2) MC LEDWABA 5109265254080 5	3) 130-20TH AVENUE, ALEXANDRA TOWNSHIP, JOHANNESBURG, 2090 ALEXANDRA TAXI ASSOCIATION
4) not available New OL6)	5) 1 x 11 (Seating) Gazette Number: GPGWR294(NEW APPL) (30 Jun 2017)

7.1.) Proposed List of Routes

7.1.1.) Minibus taxi-type service

7.1.1.1. ALEXANDRA MAIN TAXI RANK @ 15TH AVENUE (Origin), DENVER BUS AND TAXI TERMINUS @ MAIN REEF ROAD (Destination) - GPCOJATA0335(1001KI1001LC10051477)FROM ALEXANDRA MAIN TAXI RANK @ 15TH AVENUE, TURN RIGHT INTO ROOSEVELDT STREET, RIGHT INTO WATT STREET, INTO PAN AFRICA TAXI RANK, LEFT INTO 3RD STREET, RIGHT INTO WATT STREET, INTO MAIN PRETORIA ROAD, PROCEED TO LOUIS BOTHA, TURN , LEFT INTO ACORN AVENUE, LEFT INTO ST PETER ROAD, PROCEED TO BEZUIDENHOUT STREET, PROCEED ECKSTEIN STREET, PROCEED INNES STREET, PROCEED INTO OBSERVATORY AVENUE, JOINING THE CURVE, 5TH STREET, INTO KITCHENER AVENUE, PROCEED TO MARATHON STREET, RIGHT INTO JULES STREET, THEN LEFT INTO 1ST STREET, PROCEED INTO MAIN REEF IN DENVER PROCEED THROUGH TO LOWER GERMISTON(OFF-LOAD AND PICK-UP)

RETURN: USE SAME ROAD UNTIL PAN AFRICA TAXI RANK, LEFT INTO 2ND STREET, PROCEED INTO SELBOURNE, LEFT TO 12TH AVENUE, RIGHT INTO SELBOURNE NORTH, RIGHT INTO 15TH AVENUE, LEFT INTO SELBOURNE, RIGHT TO 18TH AVENUE, LEFT TO ROOSEVELDT VIA EASTBANK, VIA FAR EASTBANK, RIGHT INOT FAR EASTBANK DRIVE,LEFT INTO SOUTH AFRICA CRESCENT IN TSUTSUMANI VILLAGE. BACK TO TAXI RANK IN 15TH AVENUE.

7.1.1.2. ALEXANDRA MAIN TAXI RANK @ 15TH AVENUE (Origin), KEMPTON PARK STATION TAXI RANK (Destination) -GPCOJATA0309(1001KI1001K610051479)FROM ALEXANDRA MAIN TAXI RANK AT 15TH AVENUE, TURN RIGHT

INTO ROOSEVELT ROAD, RIGHT INTO WATT STREET, INTO PAN AFRICA TAXI RANK, RIGHT INTO 2ND STREET, TURN LEFT INTO LONDON ROAD, RIGHT INTO CANNING ROAD, PROCEED INTO MAIN ROAD, PROCEED INTO WORDSWORTH ROAD, TURN LEFT INTO MODDERFONTEIN ROAD, CURVE RIGHT INTO JOHANNESBURG ROAD, PROCEED INTO CENTENARY ROAD, LEFT INTO HIGH STREET, LEFT INTO BLOEMFONTEIN AVENUE, INTO BUS AND TAXI TERMINALS IN MODDERFONTEIN, RETURN BACK INTO BLOEMFONTIEN AVENUE, VIA HIGH STREET, VIA FOUNDERS VIEW (DROP OFF & PICK UP) LEFT INTO (R25) KEMPTON PARK PROCEED TO (M39) KEMPTON PARK, TURN LEFT INTO C.R. SWART STREET, TURN RIGHT INTO PRETORIA ROAD, TURN RIGHT INTO KEMPTON PARK TAXI RANK AND BACK, RETURN THE SAME ROUTE IN REVERSE.

- 7.1.1.3. ALEXANDRA MAIN TAXI RANK @ 15TH AVENUE (Origin), ALEXANDRA LOCAL OPERATIONS (Destination) -GPCOJATA0327(1001KI1001L900051483)FROM ALEXANDRA MAIN TAXI RANK AT 15TH AVENUE ALEXANDRA VIA THE FOLLOWING ROUTES TO PAN AFRICA: SELBOURNE STREET, INTO JOE NHLANHLA STREET, VASCO DA GAM, MALBORO, ROOSEVELT, EASTBANK, TSUTSUMANI VILLAGE AND LONDON ROAD, AND BACK INTO THE RANK AT 15TH AVENUE RANK, IN REVERSE.
- 7.1.1.4. JOHANNESBURG PARK CENTRAL TAXI RANK/JACK MINCER (Origin), JABULA MAIN TAXI RANK IN EDENVALE (Destination) - GPCOJATA0334(1001KS1001LB10051468)FROM JOHNNESBURG PARK CENTRAL TAXI RANK, TURN LEFT INTO TWIST STREET, TURN RIGHT INTO CLARENDON PLACE, PROCEED TO LOUIS BOTHA, TURN RIGHT INTO 7TH STR, LEFT INTO 9TH, RIGHT INTO 8TH AVENUE, PROCEED TO CLUB STR PROCEED INTO LINKSFIELD ROAD VIA GLENDOWER, INTO 8TH AVENUE, RIGHT INTO 4TH STREET, RIGHT INTO VAN RIEBECK AVENUE (OFF-LOAD AT EDENMALL RANK) BACK INTO VAN RIEBECK STREET (OFF-LOADING AT EASTLEIGH), BACK INTO EDENVALE ROAD, RIGHT INTO GREENSTONE SHOPPING CENTRE, BACK INTO EDENVALE ROAD INTO LONG MEADOW CIRCLE, BACK INTO EDENVALE ROAD, INTO VAN RIEBECK STREET, RIGHT INTO 7TH STREET, PROCEED INTO JABULA TAXI RANK IN EDENVALE.

RETURN: FROM 7TH STREET, TURN RIGHT INTO POTGIETER STREET, USING THE SAME ROUTE AS ABOVE IN REVERSE.

7.1.1.5. ALEXANDRA MAIN TAXI RANK @ 15TH AVENUE (Origin), EASTGATE MAIN TAXI RANK @ THE SHOPPING CENTRE (Destination) - GPCOJATA0336(1001KI1001LD10051473)STARTING FROM ALEXANDRA MAIN TAXI RANK AT 15TH AVENUE TAXI RANK, TURN RIGHT INTO ROOSEVELDT, RIGHT INTO WATT STREET, INTO PAN AFRICA TAXI RANK, LEFT INTO 3RD STREET, RIGHT INTO WATT STREET, LEFT INTO MAIN PRETORIA ROAD, PROCEED TO LOUIS BOTHA AVENUE, LEFT INTO ATHOL AVENUE, PROCEED LEFT INTO FREDERICK STREET. PROCEED INTO FRIEDLAND AVENUE, INTO QUEENS STREET, LEFT INTO CUMBERLAND ROAD, PROCEED INTO BRADFORD ROAD, LEFT INTO EASTGATE TAXI RANK. (OFFLOAD AND PICK-UP PASSENGERS). RETURN INTO CUMBERLAND ROAD, LEFT INTO BEDFORDVIEW SHOPPING COMPLEX, BACK INTO CUMBERLAND ROAD, LEFT INTO KITCHENER AVENUE THROUGH TO MARATHON STREET, RIGHT INTO JULES STREET, TURN LEFT INTO 1ST STREET JOIN MAIN REEF ROAD, LEFT INTO LOWER GERMISTON ROAD, BACK TO MAIN REEF ROAD, USING THE SAME ROUTES UP TO EASTGATE TAXI RANK.

RETURN JOURNEY: USING THE SAME ROUTE TO PAN AFRICA TAXI RANK, LEFT INTO 2ND STREET, PROCEED TO SELBOURNE, LEFT INTO 12TH AVENUE, RIGHT INTO SELBOURNE NORTH, RIGHT INTO 15TH AVENUE, LEFT INTO SELBOURNE, RIGHT INTO 18TH AVENUE VIA EASTBANK, VIA FAR EASTBANK, RIGHT INTO FAR EASTBANK DRIVE, LEFT INTO SA AVENUE, PROCEED TO SA CRESCENT INTO TSUTSUMANI VILLAGE, BACK INTO TAXI RANK @ 15TH AVENUE

- 7.1.1.6. ALEXANDRA MAIN TAXI RANK @ 15TH AVENUE (Origin), EDEN MALL MAIN TAXI RANK (EDENVALE) (Destination) - GPCOJATA0308(1001KI1001KQ00051490)FROM ALEXANDRA MAIN TAXI RANK AT 15TH AVENUE, TURN RIGHT INTO ROOSEVELDT, RIGHT INTO WATT STREET, VIA PAN AFRICA TAXI RANK. TURN RIGHT INTO 2NDSTREET, TURN LEFT INTO LONDON ROAD, RIGHT INTO CANNING AVENUE, PROCEED INTO MAIN ROAD, PROCEED INTO WORDSWORTH ROAD, LEFT INTO MODDERFONTEIN ROAD, RIGHT INTO M37 EDENVALE ROAD, LEFT INTO TERRACE ROAD, VIA SHAKA TAXI RANK, BACK INTO TERRACE ROAD, RIGHT INTO COLUMBUS STREET, PROCEED INTO FOUNTAIN ROAD, TURN LEFT INTO EDENVALE ROAD, OFF LOAD AND PICK UP AT EASTELEIGH TAXI RANK. PROCEED INTO EDENVALE ROAD, TURN LEFT INTO VOORTREKKER AVENUE, TURN LEFT INTO EDEN MALL TAXI RANK, TURN LEFT INTO THIRD STREET, RIGHT INTO VAN RIEBEECK AVENUE, IN RETURN USING THE SAME ROUTES INDICATED ABOVE.
- 7.1.1.7. ALEXANDRA MAIN TAXI RANK @ 15TH AVENUE (Origin), DOORNFONEIN BUS AND TAXI TERMINALS (RANK) (Destination) - GPCOJATA0314(1001KI1001KX00051488)FROM ALEXANDRA MAIN TAXI RANK AT 15TH AVENUE, TURN RIGHT INTO ROOSEVELDT, RIGHT INTO WATT STREET, PROCEED TO PAN AFRICA TAXI RANK TURN LEFT INTO 3RD STREET, TURN RIGHT INTO WATT STREET, TURN LEFT INTO MAIN PRETORIA ROAD PROCEED INTO LOUIS BOTHA AVENUE, TURN LEFT INTO JOE SLOVO DRIVE, LEFT INTO ST ANDREWS STREET, TURN RIGHT INTO BUS AND TAXI TERMINALS IN DOORFONTEIN.

RETURN JOURNEY: TURN RIGHT INTO CHARLES STREET, BACK INTO JOE SLOVO, RETURN JOUNEY AS DESCRIBED ABOVE IN REVERSE.

7.1.1.8. ALEXANDRA MAIN TAXI RANK @ 15TH AVENUE (Origin), SANDRINGHAM MAIN TAXI RANK (Destination) -GPCOJATA0312(1001KI1001KV00051489)FROM ALEXANDRA MAIN TAXI RANK AT 15TH AVENUE, TURN RIGHT INTO ROOSEVELDT, RIGHT INTO WATT STREET, TURN RIGHT INTO PAN AFRICA TAXI RANK, TURN RIGHT INTO 2ND STREET,TURN LEFT INTO JOHANNESBURG ROAD, PROCEED TO PRETORIA ROAD, LEFT INTO MODDERFONTEIN ROAD, PROCEED INTO GEORGE AVENUE, LEFT INTO ANNE STREET, INTO THE SANDRINGHAM MAIN TAXI RANK.

RETURN JOURNEY: SAME AS ROUTE VERIFIED BY KHUTHELE! (* TO BE COPIED AND PASTE)

1) AOGPGP0112801 2) PG NKWANYANA 7112125733085

4) not available New OL 5) 6) Ga

 10 CLEVEDEN WAY, MALVERN, JOHANNESBURG, 2094 ALEXANDRA TAXI ASSOCIATION
 1 x 15 (Seating)
 Gazette Number: GPGWR294(NEW APPL) (30 Jun 2017)

- 7.1.) Proposed List of Routes
- 7.1.1.) Minibus taxi-type service
- 7.1.1.1. ALEXANDRA MAIN TAXI RANK @ 15TH AVENUE (Origin), SANDRINGHAM MAIN TAXI RANK (Destination) -GPCOJATA0312(1001KI1001KV00051489)FROM ALEXANDRA MAIN TAXI RANK AT 15TH AVENUE, TURN RIGHT INTO ROOSEVELDT, RIGHT INTO WATT STREET, TURN RIGHT INTO PAN AFRICA TAXI RANK, TURN RIGHT INTO 2ND STREET,TURN LEFT INTO JOHANNESBURG ROAD, PROCEED TO PRETORIA ROAD, LEFT INTO MODDERFONTEIN ROAD, PROCEED INTO GEORGE AVENUE, LEFT INTO ANNE STREET, INTO THE SANDRINGHAM MAIN TAXI RANK.

RETURN JOURNEY: SAME AS ROUTE VERIFIED BY KHUTHELE! (* TO BE COPIED AND PASTE)

- 7.1.1.2. JOHANNESBURG JACK MINCER TAXI RANK (Origin), Cresta Mall (Beyers Naude Street) (Destination) -GPCOJ(ATA)0348(1001YI1000EL00123462)FROM 15TH AVENUE TAXI RANK, LOAD, PROCEED INTO ROOSEVELT STREET, PROCEED INTO WATT STREET, PROCEED INTO PAN AFRICA TAXI RANK, PROCEED INTO OLD MAIN PRETORIA ROAD, PROCEED INTO LOUIS BOTHA AVENUE, TURN RIGHT INTO CORLETT DRIVE, TURN LEFT INTO OXFORD ROAD, TURN RIGHT INTO JILICOE DRIVE, TURN LEFT INTO JAN SMUTS AVENUE, TURN RIGHT INTO 7TH AVENUE, PROCEED PASS PARKHURST INTO TANA ROAD, TURN RIGHT INTO LINDEN ROAD, PROCEED INTO 3RD AVENUE, PROCEED AND PASS LINDEN, PROCEED INTO REPUBLIC ROAD, TURN LEFT INTO CRESTA SHOPPING CENTER PARKING AND RETURN
- 7.1.1.3. ALEXANDRA MAIN TAXI RANK @ 15TH AVENUE (Origin), RANDBURG MAIN TAXI RANK @ HOMESTEAD AND HENDRICK VERWOERD DRIVE (Destination) - GPCOJATA0330(1001KI1001LA00051474)FROM 15TH AVENUE TAXI RANK, TURN RIGHT INTO ROOSEVELT, TURN RIGHT WATT STREET, INTO PAN AFRICA TAXI RANK, LEFT INTO 3RD STREET, RIGHT INTO WATT, LEFT INTO MAIN PRETORIA ROAD, TURN RIGHT ARKWRIGHT ROAD, PROCEED INTO KATHRINE STREET, PROCEED TO GRAYSTON DRIVE, TURN RIGHT INTO SANDTON DRIVE, TURN RIGHT INTO WILLIAM NICO, TURN LEFT REPUBLIC ROAD, TURN RIGHT JAN SMUTS AVENUE, LEFT INTO RANDBURG MALL TAXI RANK(OFF-LOAD & PICK- UP), LEFT INTO JAN SMUTS AVENUE, RIGHT INTO HENDRICK VERWOERD DRIVE, LEFT INTO HOMESTEAD TAXI RANK

RETURN: TURN LEFT INTO HENDRIK VERWORED DRIVE, RIGHT INTO PETER PLACE, LEFT INTO THE SHOPPING CENTER, RETURN TO HENDRIK VERWOERD DRIVE, LEFT INTO JAN SMUTS, RIGHT INTO RANBURG MALL TAXI RANK, PICK-UP, TRAVEL BACK WITH THE SAME ROUTE AS ABOVE.

7.1.1.4. ALEXANDRA MAIN TAXI RANK @ 15TH AVENUE (Origin), SANDTON MAIN TAXI RANK @ 5TH STREET (Destination) - GPCOJATA0331(1001KI1001KU00051436)FROM ALEXANDRA MAIN TAXI RANK @ 15TH AVENUE, TURN RIGHT INTO ROOSEVELDT, RIGHT INTO WATT STREET, INTO PAN AFRICA TAXI RANK, LEFT INTO 3RD STREET, TURN RIGHT INTO WATT STREET, LEFT INTO MAIN PRETORIA ROAD, TURN RIGHT ARKWRITE ROAD, PROCEED TO GRAYSTON DRIVE, TURN LEFT INTO KATHERINE STREET, TURN RIGHT INTO 5TH STREET TAXI RANK, LEFT INTO RIVONIA ROAD, TURN LEFT INTO WEST STREET, LEFT INTO GRAYSTON DRIVE, TURN RIGHT INTO 11TH AVENUE IN BENMORE, PROCEED INTO PARKMORE BUS TAXI TERMINALS, PROCEED TO PARKMORE GARDEN, TURN RIGHT INTO OLYMPIA AVENUE, PROCEED INTO CALORAIN DRIVE, TURN LEFT INTO BALLYCLARE DRIVE, RIGHT INTO RIVER CLUB SHOPPING CEBTRE, BACK INTO COLORANE DRIVE, LEFT

INTO SUMMIT DRIVE, INTO BRYANSTON, TURN RIGHT INTO RIVERSIDE SHOPPING CENTRE, BACK INTO BRYNSTON DRIVE, INTO BRYNSTON SHOPPING CENTRE, BACK INTO BRYSTON DRIVE, INTO SUMMIT DIVE, INTO MORNING SIDE SHOPPING CENTRE, LEFT INTO RIVONIA ROAD VI AMORNING SIDE MANOR, INO RIVONIA BOULEVARD, BACK TO RIVONIA ROAD, LEFT INTO 12TH AVENUE, INTO PETERVALE SHOPPING CETRE, BACK INTO RIVONIA ROAD, LEFT INTO WITKOPEN ROAD, TURN RIGHT INTO PAULSHOF, BACK INTO WITKOPEN ROAD, TURN LEFT IN WILLIAM NICOL INOT MONTECASINO BOULEVARD, BACK IN WILLIAM NICOL DRIVE, VIA SLOWNS SHOPPING CENTRE, BACK INTO WILLIAM NICOL, LEFT INTO KING FISHER STREET, PROCEED INTO DOUGLAS SHOPPING CENTRE, BACK INTO WILLIAM NICOL, LEFT INTO FOURWAY SHOPPING CENTRE, BACK INTO WILLIAM NICOL VIA FOURWAYS GARDEN VIA LONEHILL SHOPPING CENTRE, BACK INTO MAIN ROAD, LEFT INTO WITKOPEN, LEFT INTO SUNNINGHILL BUSINESS PARK, TURN BACK WITH NANYUKA STREET INTO BOWLING STREET INTO GALOR MANOR, INTO GALOR MANOR SHOPPING CENTRE, LEFT INTO KELVIN DRIVE, INTO WOODMEAD SHOPPING CENTRE, LEFT INTO MAIN PRETORIA ROAD, INTO GIBSON DRIVE, INTO BARKLEY SHOPPING CENTRE, INTO KELVIN SHOPPING CENTRE, BACK INTO MAIN PRETORIA, ROAD WOODLANDS DRIVE, LEFT INTO BOWLING STREET, INTO KRAMERVILLE CBD AREA, INTO CATHRINE STREET, RIGHT INTO 5TH STREET TAXI RANK

RETURN WITH THE SAME ROUTE AS ABOVE IN REVERSE

- 7.1.1.5. ALEXANDRA MAIN TAXI RANK @ 15TH AVENUE (Origin), ALEXANDRA LOCAL OPERATIONS (Destination) -GPCOJATA0327(1001KI1001L900051483)FROM ALEXANDRA MAIN TAXI RANK AT 15TH AVENUE ALEXANDRA VIA THE FOLLOWING ROUTES TO PAN AFRICA: SELBOURNE STREET, INTO JOE NHLANHLA STREET, VASCO DA GAM, MALBORO, ROOSEVELT, EASTBANK, TSUTSUMANI VILLAGE AND LONDON ROAD, AND BACK INTO THE RANK AT 15TH AVENUE RANK, IN REVERSE.
- 7.1.1.6. ALEXANDRA MAIN TAXI RANK @ 15TH AVENUE (Origin), DENVER BUS AND TAXI TERMINUS @ MAIN REEF ROAD (Destination) - GPCOJATA0335(1001KI1001LC10051477)FROM ALEXANDRA MAIN TAXI RANK @ 15TH AVENUE, TURN RIGHT INTO ROOSEVELDT STREET, RIGHT INTO WATT STREET, INTO PAN AFRICA TAXI RANK, LEFT INTO 3RD STREET, RIGHT INTO WATT STREET, INTO MAIN PRETORIA ROAD, PROCEED TO LOUIS BOTHA, TURN , LEFT INTO ACORN AVENUE, LEFT INTO ST PETER ROAD, PROCEED TO BEZUIDENHOUT STREET, PROCEED ECKSTEIN STREET, PROCEED INNES STREET, PROCEED INTO OBSERVATORY AVENUE, JOINING THE CURVE, 5TH STREET, INTO KITCHENER AVENUE, PROCEED TO MARATHON STREET, RIGHT INTO JULES STREET, THEN LEFT INTO 1ST STREET, PROCEED INTO MAIN REEF IN DENVER PROCEED THROUGH TO LOWER GERMISTON(OFF-LOAD AND PICK-UP)

RETURN: USE SAME ROAD UNTIL PAN AFRICA TAXI RANK, LEFT INTO 2ND STREET, PROCEED INTO SELBOURNE, LEFT TO 12TH AVENUE, RIGHT INTO SELBOURNE NORTH, RIGHT INTO 15TH AVENUE, LEFT INTO SELBOURNE, RIGHT TO 18TH AVENUE, LEFT TO ROOSEVELDT VIA EASTBANK, VIA FAR EASTBANK, RIGHT INOT FAR EASTBANK DRIVE,LEFT INTO SOUTH AFRICA CRESCENT IN TSUTSUMANI VILLAGE. BACK TO TAXI RANK IN 15TH AVENUE.

7.1.1.7. ALEXANDRA MAIN TAXI RANK @ 15TH AVENUE (Origin), MIDRAND MAIN TAXI RANK @ HALFWAY HOUSE (Destination) - GPCOJATA0337(1001KI1001KN00051475)FROM ALEXANDRA MAIN TAXI RANK @ 15TH AVENUE, RIGHT INTO ROOSEVELDT STREET, RIGHT INTO WATT STREET, INTO PAN AFRICA TAXI RANK, LEFT INTO 3RD STREET, RIGHT INTO WATT STREET, RIGHT INTO PRETORIA MAIN ROAD, VIA KELVIN, LEFT INTO ALLANDALE ROAD, RIGHT INTO PRETORIA MAIN ROAD, RIGHT INTO MAIN STREET AT MIDRAND MAIN TAXI RANK (OFF-LOAD), BACK TO MAIN STREET, RIGHT INTO OLD PRETORIA ROAD, RIGHT INTO GRAND CENTRAL (OFF-LOAD) PASSENGERS), BACK TO PRETORIA MAIN ROAD, LEFT INTO COOPERATE PARK, BACK TO MAIN PRETORIA ROAD, INTO COOPERATE PARK NORTH, RETURN TO MAIN PRETORIA ROAD, RIGHT INTO OLIFANTS ROAD, LEFT INTO LEVER ROAD IN NOORDWYK, LEFT INTO VODA WORLD, LEFT INTO LE ROUX AVENUE, PROCEED TO CRESWALD STREET, PROCEED TO MIDWAY SHOPPING CENTRE, PROCEED VORNA VALLEY, BACK TO LEVER ROAD, INTO LE ROUX TO HALFWAY HOUSE MAIN TAXI RANK IN MIDRAND.

RETURN JOURNEY: AS DESCRIBED ABOVE IN REVERSE.

 AOGPGP011280 2 not available 	1 2) PG NKWANYANA 7112125733085 New OL		WAY, MALVERN, JOHANNESBURG, DRA TAXI ASSOCIATION)
,		, (0	,
6)		Gazelle Number.	GPGWR294(NEW APPL) (30 Jun 2017)
7.1.) Proposed List	of Routes		
7.1.1.) Minibus taxi-	type service		

7.1.1.1. ALEXANDRA MAIN TAXI RANK @ 15TH AVENUE (Origin), DENVER BUS AND TAXI TERMINUS @ MAIN REEF ROAD (Destination) - GPCOJATA0335(1001KI1001LC10051477)FROM ALEXANDRA MAIN TAXI RANK @ 15TH AVENUE, TURN RIGHT INTO ROOSEVELDT STREET, RIGHT INTO WATT STREET, INTO PAN AFRICA TAXI RANK, LEFT INTO 3RD STREET, RIGHT INTO WATT STREET, INTO MAIN PRETORIA ROAD, PROCEED TO LOUIS BOTHA, TURN , LEFT INTO ACORN AVENUE, LEFT INTO ST PETER ROAD, PROCEED TO BEZUIDENHOUT STREET, PROCEED ECKSTEIN STREET, PROCEED INNES STREET, PROCEED INTO OBSERVATORY AVENUE, JOINING THE CURVE, 5TH STREET, INTO KITCHENER AVENUE, PROCEED TO MARATHON STREET, RIGHT INTO JULES STREET, THEN LEFT INTO 1ST STREET, PROCEED INTO MAIN REEF IN DENVER PROCEED THROUGH TO LOWER GERMISTON(OFF-LOAD AND PICK-UP)

RETURN: USE SAME ROAD UNTIL PAN AFRICA TAXI RANK, LEFT INTO 2ND STREET, PROCEED INTO SELBOURNE, LEFT TO 12TH AVENUE, RIGHT INTO SELBOURNE NORTH, RIGHT INTO 15TH AVENUE, LEFT INTO SELBOURNE, RIGHT TO 18TH AVENUE, LEFT TO ROOSEVELDT VIA EASTBANK, VIA FAR EASTBANK, RIGHT INOT FAR EASTBANK DRIVE,LEFT INTO SOUTH AFRICA CRESCENT IN TSUTSUMANI VILLAGE. BACK TO TAXI RANK IN 15TH AVENUE.

- 7.1.1.2. ALEXANDRA MAIN TAXI RANK @ 15TH AVENUE (Origin), ALEXANDRA LOCAL OPERATIONS (Destination) -GPCOJATA0327(1001KI1001L900051483)FROM ALEXANDRA MAIN TAXI RANK AT 15TH AVENUE ALEXANDRA VIA THE FOLLOWING ROUTES TO PAN AFRICA: SELBOURNE STREET, INTO JOE NHLANHLA STREET, VASCO DA GAM, MALBORO, ROOSEVELT, EASTBANK, TSUTSUMANI VILLAGE AND LONDON ROAD, AND BACK INTO THE RANK AT 15TH AVENUE RANK, IN REVERSE.
- 7.1.1.3. ALEXANDRA MAIN TAXI RANK @ 15TH AVENUE (Origin), EASTGATE MAIN TAXI RANK @ THE SHOPPING CENTRE (Destination) - GPCOJATA0336(1001KI1001LD10051473)STARTING FROM ALEXANDRA MAIN TAXI RANK AT 15TH AVENUE TAXI RANK, TURN RIGHT INTO ROOSEVELDT, RIGHT INTO WATT STREET, INTO PAN AFRICA TAXI RANK, LEFT INTO 3RD STREET, RIGHT INTO WATT STREET, LEFT INTO MAIN PRETORIA ROAD, PROCEED TO LOUIS BOTHA AVENUE, LEFT INTO ATHOL AVENUE, PROCEED LEFT INTO FREDERICK STREET. PROCEED INTO FRIEDLAND AVENUE, INTO QUEENS STREET, LEFT INTO CUMBERLAND ROAD, PROCEED INTO BRADFORD ROAD, LEFT INTO EASTGATE TAXI RANK. (OFFLOAD AND PICK-UP PASSENGERS). RETURN INTO CUMBERLAND ROAD, LEFT INTO BEDFORDVIEW SHOPPING COMPLEX, BACK INTO CUMBERLAND ROAD, LEFT INTO KITCHENER AVENUE THROUGH TO MARATHON STREET, RIGHT INTO JULES STREET, TURN LEFT INTO ST STREET JOIN MAIN REEF ROAD, LEFT INTO LOWER GERMISTON ROAD, BACK TO MAIN REEF ROAD, USING THE SAME ROUTES UP TO EASTGATE TAXI RANK.

RETURN JOURNEY: USING THE SAME ROUTE TO PAN AFRICA TAXI RANK, LEFT INTO 2ND STREET, PROCEED TO SELBOURNE, LEFT INTO 12TH AVENUE, RIGHT INTO SELBOURNE NORTH, RIGHT INTO 15TH AVENUE, LEFT INTO SELBOURNE, RIGHT INTO 18TH AVENUE VIA EASTBANK, VIA FAR EASTBANK, RIGHT INTO FAR EASTBANK DRIVE, LEFT INTO SA AVENUE, PROCEED TO SA CRESCENT INTO TSUTSUMANI VILLAGE, BACK INTO TAXI RANK @ 15TH AVENUE

7.1.1.4. ALEXANDRA MAIN TAXI RANK @ 15TH AVENUE (Origin), SANDRINGHAM MAIN TAXI RANK (Destination) -GPCOJATA0312(1001KI1001KV00051489)FROM ALEXANDRA MAIN TAXI RANK AT 15TH AVENUE, TURN RIGHT INTO ROOSEVELDT, RIGHT INTO WATT STREET, TURN RIGHT INTO PAN AFRICA TAXI RANK, TURN RIGHT INTO 2ND STREET,TURN LEFT INTO JOHANNESBURG ROAD, PROCEED TO PRETORIA ROAD, LEFT INTO MODDERFONTEIN ROAD, PROCEED INTO GEORGE AVENUE, LEFT INTO ANNE STREET, INTO THE SANDRINGHAM MAIN TAXI RANK.

RETURN JOURNEY: SAME AS ROUTE VERIFIED BY KHUTHELE! (* TO BE COPIED AND PASTE)

1) AOGPGP011280 3	1 2) PG NKWANYANA 7112125733085		WAY, MALVERN, JOHANNESBURG, DRA TAXI ASSOCIATION
not available	New OL	5) 1 x 15 (Seating))
6)		Gazette Number:	GPGWR294(NEW APPL) (30 Jun 2017)

7.1.) Proposed List of Routes

7.1.1.) Minibus taxi-type service

7.1.1.1. ALEXANDRA MAIN TAXI RANK @ 15TH AVENUE (Origin), SANDRINGHAM MAIN TAXI RANK (Destination) -GPCOJATA0312(1001KI1001KV00051489)FROM ALEXANDRA MAIN TAXI RANK AT 15TH AVENUE, TURN RIGHT INTO ROOSEVELDT, RIGHT INTO WATT STREET, TURN RIGHT INTO PAN AFRICA TAXI RANK, TURN RIGHT INTO

2ND STREET, TURN LEFT INTO JOHANNESBURG ROAD, PROCEED TO PRETORIA ROAD, LEFT INTO MODDERFONTEIN ROAD, PROCEED INTO GEORGE AVENUE, LEFT INTO ANNE STREET, INTO THE SANDRINGHAM MAIN TAXI RANK.

RETURN JOURNEY: SAME AS ROUTE VERIFIED BY KHUTHELE! (* TO BE COPIED AND PASTE)

7.1.1.2. ALEXANDRA MAIN TAXI RANK @ 15TH AVENUE (Origin), EASTGATE MAIN TAXI RANK @ THE SHOPPING CENTRE (Destination) - GPCOJATA0336(1001KI1001LD10051473)STARTING FROM ALEXANDRA MAIN TAXI RANK AT 15TH AVENUE TAXI RANK, TURN RIGHT INTO ROOSEVELDT, RIGHT INTO WATT STREET, INTO PAN AFRICA TAXI RANK, LEFT INTO 3RD STREET, RIGHT INTO WATT STREET, LEFT INTO MAIN PRETORIA ROAD, PROCEED TO LOUIS BOTHA AVENUE, LEFT INTO ATHOL AVENUE, PROCEED LEFT INTO FREDERICK STREET. PROCEED INTO FRIEDLAND AVENUE, INTO QUEENS STREET, LEFT INTO CUMBERLAND ROAD, PROCEED INTO BRADFORD ROAD, LEFT INTO BEASTGATE TAXI RANK. (OFFLOAD AND PICK-UP PASSENGERS). RETURN INTO CUMBERLAND ROAD, LEFT INTO BEDFORDVIEW SHOPPING COMPLEX, BACK INTO CUMBERLAND ROAD, LEFT INTO BEDFORDVIEW SHOPPING COMPLEX, BACK INTO CUMBERLAND ROAD, LEFT INTO INTO KITCHENER AVENUE THROUGH TO MARATHON STREET, RIGHT INTO JULES STREET, TURN LEFT INTO 1ST STREET JOIN MAIN REEF ROAD, LEFT INTO LOWER GERMISTON ROAD, BACK TO MAIN REEF ROAD, USING THE SAME ROUTES UP TO EASTGATE TAXI RANK.

RETURN JOURNEY: USING THE SAME ROUTE TO PAN AFRICA TAXI RANK, LEFT INTO 2ND STREET, PROCEED TO SELBOURNE, LEFT INTO 12TH AVENUE, RIGHT INTO SELBOURNE NORTH, RIGHT INTO 15TH AVENUE, LEFT INTO SELBOURNE, RIGHT INTO 18TH AVENUE VIA EASTBANK, VIA FAR EASTBANK, RIGHT INTO FAR EASTBANK DRIVE, LEFT INTO SA AVENUE, PROCEED TO SA CRESCENT INTO TSUTSUMANI VILLAGE, BACK INTO TAXI RANK @ 15TH AVENUE

- 7.1.1.3. ALEXANDRA MAIN TAXI RANK @ 15TH AVENUE (Origin), ALEXANDRA LOCAL OPERATIONS (Destination) -GPCOJATA0327(1001KI1001L900051483)FROM ALEXANDRA MAIN TAXI RANK AT 15TH AVENUE ALEXANDRA VIA THE FOLLOWING ROUTES TO PAN AFRICA: SELBOURNE STREET, INTO JOE NHLANHLA STREET, VASCO DA GAM, MALBORO, ROOSEVELT, EASTBANK, TSUTSUMANI VILLAGE AND LONDON ROAD, AND BACK INTO THE RANK AT 15TH AVENUE RANK, IN REVERSE.
- 7.1.1.4. ALEXANDRA MAIN TAXI RANK @ 15TH AVENUE (Origin), DENVER BUS AND TAXI TERMINUS @ MAIN REEF ROAD (Destination) - GPCOJATA0335(1001KI1001LC10051477)FROM ALEXANDRA MAIN TAXI RANK @ 15TH AVENUE, TURN RIGHT INTO ROOSEVELDT STREET, RIGHT INTO WATT STREET, INTO PAN AFRICA TAXI RANK, LEFT INTO 3RD STREET, RIGHT INTO WATT STREET, INTO MAIN PRETORIA ROAD, PROCEED TO LOUIS BOTHA, TURN , LEFT INTO ACORN AVENUE, LEFT INTO ST PETER ROAD, PROCEED TO BEZUIDENHOUT STREET, PROCEED ECKSTEIN STREET, PROCEED INNES STREET, PROCEED INTO OBSERVATORY AVENUE, JOINING THE CURVE, 5TH STREET, INTO KITCHENER AVENUE, PROCEED TO MARATHON STREET, RIGHT INTO JULES STREET, THEN LEFT INTO 1ST STREET, PROCEED INTO MAIN REEF IN DENVER PROCEED THROUGH TO LOWER GERMISTON(OFF-LOAD AND PICK-UP)

RETURN: USE SAME ROAD UNTIL PAN AFRICA TAXI RANK, LEFT INTO 2ND STREET, PROCEED INTO SELBOURNE, LEFT TO 12TH AVENUE, RIGHT INTO SELBOURNE NORTH, RIGHT INTO 15TH AVENUE, LEFT INTO SELBOURNE, RIGHT TO 18TH AVENUE, LEFT TO ROOSEVELDT VIA EASTBANK, VIA FAR EASTBANK, RIGHT INOT FAR EASTBANK DRIVE,LEFT INTO SOUTH AFRICA CRESCENT IN TSUTSUMANI VILLAGE. BACK TO TAXI RANK IN 15TH AVENUE.

 1) AOGPGP0113754 2) RS RAMOKONOPI 8406175798082 9	3) 126 17TH AVENUE, ALEXANDRA, JOHANNESBURG, 2090 ALEXANDRA TAXI ASSOCIATION
4) not available New OL	5) 1 x 15 (Seating)
6)	Gazette Number: GPGWR294(NEW APPL) (30 Jun 2017)
7.1.) Proposed List of Routes	
7.1.1.) Minibus taxi-type service	
	rigin), NATALSPRUIT HOSPITAL TAXI RANK IN KATLEHONG 178)FROM ALEXANDRA MAIN TAXI RANK @ 15TH AVENUE, D WATT STREET, TURN LEFT INTO 2ND STREET, TURN INTO

PAN AFRICA TAXI RANK, TURN LEFT INTO LONDON ROAD, TURN RIGHT INTO CANNING ROAD, INTO MAIN

ROAD THEN PROCEED TO WORDSWORTH ROAD, TURN LEFT INTO MODDERFONTEIN ROAD, LEFT INTO N3, LEFT INTO R103, INTO REEF ROAD, INTO MASAKHANE STREET, INTO KGOTSO STREET, RIGHT INTO

NATALSPRUIT TAXI RANK IN KATLEHONG.

RETURN JOURNEY: FROM KATLEHONG WITH THE SAME ROUTE UP TO PAN AFRICA TAXI RANK, LEFT INTO SECOND STREET, RIGHT INTO SELBOURNE STREET, LEFT INTO 12TH AVENUE, RIGHT INTO SELBOURNE NORTH, RIGHT INTO 15TH AVENUE, LEFT INTO SELBOURNE, RIGHT INTO 18TH AVENUE, LEFT INTO ROOSEVELDT VIA FAR EASTBANK, RIGHT INTO FAR EASTBANK DRIVE, LEFT INTO AFRICA STREET, INTO SOUTH AFIRICA CRESCENT INTO TSUTSUMANI VILLAGE AND RETURN TO 15TH AVENUE TAXI RANK.

7.1.1.2. ALEXANDRA MAIN TAXI RANK @ 15TH AVENUE (Origin), JOHANNESBURG PARK CENTRAL TAXI RANK/JACK MINCER (Destination) - GPCOJATA0326(1001KI1001KS00051476)FROM ALEXANDRA MAIN TAXI RANK @ 15TH AVENUE, RIGHT INTO ROOSEVELDT, RIGHT INTO WATT STREET INTO PAN AFRICA TAXI RANK, LEFT INTO 3RD STREET, RIGHT INTO WATT STREET, LEFT INTO MAIN PRETORIA ROAD PROCEED INTO LOUIS BOTHA AVENUE VIA BALFOUR SHOPPING CENTRE VIA ORANGE GROVE VIA YEOVILLE PROCEED TO CLAREDON PLACE PROCEED TO KLEIN STREET, LEFT INTO BREE STREET, LEFT INTO TWIST STREET INTO JACK MINCER/PARK CENTRAL TAXI RANK.

RETURN JOURNEY: TURN LEFT INTO TWIST INTO CLAREDON PLACE THEN USE THE SAME ROUTE AS ABOVE.

ALTERNATIVE RETURN JOURNEY:

FROM JACK MINCER, LEFT INTO TWIST, TURN RIGHT INTO CLAREDON PLACE, PROCEED TO LOUIS BOTHA, TURN LEFT INTO HOUGHTON DRIVE, PROCEED TO JOE SLOVO DRIVE, RIGHT INTO N1 SOUTH INTO N1 NORTH, OFF-RAMP INTO GREYSTON DRIVE, TURN RIGHT INTO GREYSTON DRIVE, PROCEED TO RAUTENBACH STREET, LEFT INTO FOX STREET, RIGHT INTO THORA CRESENT, LEFT MAIN PRETORIA ROAD, RIGHT INTO 4TH STREET IN MALBORO, RIGHT INTO 1ST AVENUE, LEFT INTO VASCO DA GAMA, RIGHT INTO 16TH AVENUE, RIGHT INTO SELBOURNE STREET INTO 15 TH AVENUE MAIN TAXI RANK.

7.1.1.3. ALEXANDRA MAIN TAXI RANK @ 15TH AVENUE (Origin), RANDBURG MAIN TAXI RANK @ HOMESTEAD AND HENDRICK VERWOERD DRIVE (Destination) - GPCOJATA0330(1001KI1001LA00051474)FROM 15TH AVENUE TAXI RANK, TURN RIGHT INTO ROOSEVELT, TURN RIGHT WATT STREET, INTO PAN AFRICA TAXI RANK, LEFT INTO 3RD STREET, RIGHT INTO WATT, LEFT INTO MAIN PRETORIA ROAD, TURN RIGHT ARKWRIGHT ROAD, PROCEED INTO KATHRINE STREET, PROCEED TO GRAYSTON DRIVE, TURN RIGHT INTO SANDTON DRIVE, TURN RIGHT INTO WILLIAM NICO, TURN LEFT REPUBLIC ROAD, TURN RIGHT JAN SMUTS AVENUE, LEFT INTO RANDBURG MALL TAXI RANK(OFF-LOAD & PICK- UP), LEFT INTO JAN SMUTS AVENUE, RIGHT INTO HENDRICK VERWOERD DRIVE, LEFT INTO HOMESTEAD TAXI RANK

RETURN: TURN LEFT INTO HENDRIK VERWORED DRIVE, RIGHT INTO PETER PLACE, LEFT INTO THE SHOPPING CENTER, RETURN TO HENDRIK VERWOERD DRIVE, LEFT INTO JAN SMUTS, RIGHT INTO RANBURG MALL TAXI RANK, PICK-UP, TRAVEL BACK WITH THE SAME ROUTE AS ABOVE.

7.1.1.4. ALEXANDRA MAIN TAXI RANK @ 15TH AVENUE (Origin), JOHANNESBURG TEMPORARY ALLOCATED TAXI RANK @ CNR ALBERT & DELVERS STREET (Destination) - GPCOJATA0324(1001KI1001L600051484)FROM ALEXANDRA MAIN TAXI RANK AT 15TH AVENUE, RIGHT INTO ROOSEVELDT STREET, RIGHT INTO WATT STREET INTO PAN AFRICA TAXI RANK, LEFT INTO 3RD STREET, RIGHT INTO WATT STREET, LEFT INTO MAIN PRETORIA ROAD, PROCEED TO LOUIS BOTHA AVENUE, PROCEED TO CLARENDON PLACE, PROCEED TO KLEIN STREET, PROCEED INTO VON WILLIEGH STREET, LEFT INTO JOHANNESBURG TEMPOARY ALLOCATED TAXI RANK @ CORNER OF ALBERT AND DELVERS STREET).

RETURN JOURNEY, WITH THE SAME ROUTE UP TO PAN AFRICA TAXI RANK, LEFT INTO 2ND STREET, PROCEED TO SELBOURNE STREET, LEFT INTO 12TH AVENUE, RIGHT INTO SELBOURNE NORTH, RIGHT INTO 15TH AVENUE, LEFT INTO SELBOURNE, RIGHT INTO 18TH AVENUE, LEFT INTO ROOSEVELDT VIA EASTBANK, FAR EASTBANK, RIGHT INTO FAR EASTBANK DRIVE, LEFT INTO SOUTH AFRICA CRESCENT IN TSUTSUMANI VILLAGE, BACK USING SAME ROUTE TO 15TH AVENUE TAXI RANK.

7.1.1.5. ALEXANDRA MAIN TAXI RANK @ 15TH AVENUE (Origin), DOORNFONEIN BUS AND TAXI TERMINALS (RANK) (Destination) - GPCOJATA0314(1001KI1001KX00051488)FROM ALEXANDRA MAIN TAXI RANK AT 15TH AVENUE, TURN RIGHT INTO ROOSEVELDT, RIGHT INTO WATT STREET, PROCEED TO PAN AFRICA TAXI RANK TURN LEFT INTO 3RD STREET, TURN RIGHT INTO WATT STREET, TURN LEFT INTO MAIN PRETORIA ROAD PROCEED INTO LOUIS BOTHA AVENUE, TURN LEFT INTO JOE SLOVO DRIVE, LEFT INTO ST ANDREWS STREET, TURN RIGHT INTO BUS AND TAXI TERMINALS IN DOORFONTEIN.

RETURN JOURNEY: TURN RIGHT INTO CHARLES STREET, BACK INTO JOE SLOVO, RETURN JOUNEY AS DESCRIBED ABOVE IN REVERSE.

- 7.1.1.6. ALEXANDRA MAIN TAXI RANK @ 15TH AVENUE (Origin), ALEXANDRA LOCAL OPERATIONS (Destination) -GPCOJATA0327(1001KI1001L900051483)FROM ALEXANDRA MAIN TAXI RANK AT 15TH AVENUE ALEXANDRA VIA THE FOLLOWING ROUTES TO PAN AFRICA: SELBOURNE STREET, INTO JOE NHLANHLA STREET, VASCO DA GAM, MALBORO, ROOSEVELT, EASTBANK, TSUTSUMANI VILLAGE AND LONDON ROAD, AND BACK INTO THE RANK AT 15TH AVENUE RANK, IN REVERSE.
- 7.1.1.7. ALEXANDRA MAIN TAXI RANK @ 15TH AVENUE (Origin), SANDTON MAIN TAXI RANK @ 5TH STREET (Destination) - GPCOJATA0331(1001KI1001KU00051436)FROM ALEXANDRA MAIN TAXI RANK @ 15TH AVENUE, TURN RIGHT INTO ROOSEVELDT, RIGHT INTO WATT STREET, INTO PAN AFRICA TAXI RANK, LEFT INTO 3RD STREET, TURN RIGHT INTO WATT STREET, LEFT INTO MAIN PRETORIA ROAD, TURN RIGHT ARKWRITE ROAD, PROCEED TO GRAYSTON DRIVE, TURN LEFT INTO KATHERINE STREET, TURN RIGHT INTO 5TH STREET TAXI RANK, LEFT INTO RIVONIA ROAD, TURN LEFT INTO WEST STREET, LEFT INTO GRAYSTON DRIVE, TURN RIGHT INTO 11TH AVENUE IN BENMORE, PROCEED INTO PARKMORE BUS TAXI TERMINALS, PROCEED TO PARKMORE GARDEN, TURN RIGHT INTO OLYMPIA AVENUE, PROCEED INTO CALORAIN DRIVE, TURN LEFT INTO BALLYCLARE DRIVE, RIGHT INTO RIVER CLUB SHOPPING CEBTRE, BACK INTO COLORANE DRIVE, LEFT INTO SUMMIT DRIVE, INTO BRYANSTON, TURN RIGHT INTO RIVERSIDE SHOPPING CENTRE, BACK INTO BRYNSTON DRIVE, INTO BRYNSTON SHOPPING CENTRE, BACK INTO BRYSTON DRIVE, INTO SUMMIT DIVE, INTO MORNING SIDE SHOPPING CENTRE, LEFT INTO RIVONIA ROAD VI AMORNING SIDE MANOR, INO RIVONIA BOULEVARD, BACK TO RIVONIA ROAD, LEFT INTO 12TH AVENUE, INTO PETERVALE SHOPPING CETRE, BACK INTO RIVONIA ROAD, LEFT INTO WITKOPEN ROAD, TURN RIGHT INTO PAULSHOF, BACK INTO WITKOPEN ROAD, TURN LEFT IN WILLIAM NICOL INOT MONTECASINO BOULEVARD, BACK IN WILLIAM NICOL DRIVE, VIA SLOWNS SHOPPING CENTER, BACK INTO WILLIAM NICOL, LEFT INTO KING FISHER STREET, PROCEED INTO DOUGLAS SHOPPING CENTRE, BACK INTO WILLIAM NICOL, LEFT INTO FOURWAY SHOPPING CENTRE, BACK INTO WILLIAM NICOL VIA FOURWAYS GARDEN VIA LONEHILL SHOPPING CENTRE, BACK INTO MAIN ROAD, LEFT INTO WITKOPEN, LEFT INTO SUNNINGHILL BUSINESS PARK, TURN BACK WITH NANYUKA STREET INTO BOWLING STREET INTO GALOR MANOR, INTO GALOR MANOR SHOPPING CENTRE, LEFT INTO KELVIN DRIVE. INTO WOODMEAD SHOPPING CENTRE, LEFT INTO MAIN PRETORIA ROAD, INTO GIBSON DRIVE, INTO BARKLEY SHOPPING CENTRE, INTO KELVIN SHOPPING CENTRE, BACK INTO MAIN PRETORIA, INTO WOODLANDS DRIVE, LEFT INTO BOWLING STREET, INTO KRAMERVILLE CBD AREA, INTO CATHRINE STREET, **RIGHT INTO 5TH STREET TAXI RANK**

RETURN WITH THE SAME ROUTE AS ABOVE IN REVERSE

- 1) AOGPGP0110394 2) SD MYAKA 6601245482087 2
- 4) not available New OL
- 6)

3) 27 LINA COURT, KEMPTON PARK, JOHANNESBURG, 1619 ALEXANDRA TAXI ASSOCIATION
5) 1 x 14 (Seating)

Gazette Number: GPGWR294(NEW APPL) (30 Jun 2017)

- 7.1.) Proposed List of Routes
- 7.1.1.) Minibus taxi-type service
- 7.1.1.1. MIDRAND MAIN TAXI RANK @ HALFWAY HOUSE (Origin), CENTURION TAXI RANK (Destination) -GPCOJATA0305(1001KN1001KT10051455)FROM HALFWAY TAXI RANK, RIGHT INTO OLD PRETORIA MAIN ROAD , RIGHT INTO BRAKFONTEIN ROAD, BACK INTO OLD JOHANNESBURG ROAD (R101), RIGHT INTO ROOIHUISKRAAL AVENUE INTO SHOPPING CENTRE , BACK INTO OLD JOHANNESBURG ROAD, RIGHT INTO SAREL BAARD STREET (M25), DROP OFF AND PICK UP AT VICKI DRIVE (CICULAR), BACK INTO SAREL STREET (M25), RIGHT INTO OLD JOHANNESBURG ROAD (R101), RIGHT INTO LENCHEN-AVENUE, PROCCED INTO LENCHEN-AVENUE NORTH, PROCEED INTO SUID STREET, LEFT INTO THE BUS AND TAXI TERMINAL IN CENTURION AND RETURN VIA THE SAME ROUTE IN REVERSE.
- 7.1.1.2. JOHANNESBURG PARK CENTRAL TAXI RANK/JACK MINCER (Origin), SANDTON MAIN TAXI RANK @ 5TH STREET (Destination) - GPCOJATA0329(1001KS1001KU00051458)FROM JOHANNESBURG PARK CENTRAL TAXI RANK, LEFT INTO TWIST STREET, RIGHT CLARENDON PLACE, PROCEED TO LOUIS BOTHA, LEFT HOUGHTON DRIVE, PROCEED TO JOE SLOVO DRIVE TURN INTO RIGHT 2ND STREET, LEFT INTO WEST STREET, PROCEED INTO CENTRAL STREET, RIGHT INTO KRUGER STREET, LEFT INTO ATHOL OAKLANDS, VIA BERNAM, LEFT INTO CORLETT DRIVE, RIGHT INTO RUDD, VIA ILLOVO, INTO RIVONIA ROAD, LEFT INTO WITKOPPEN, INTO CAMBRIDGE ROAD IN PETERVALE. BACK TO SANDTON MAIN TAXI RANK AT 5TH STREET AND BACK IN THE SAME ROUTE IN REVERSE.
- 7.1.1.3. JOHANNESBURG PARK CENTRAL TAXI RANK/JACK MINCER (Origin), WATERFRONT/AVENTURA GOLF MAIN TAXI RANK (Destination) - GPCOJATA0318(1001KS1001L100051460)FROM JOHANNESBURG PARK CENTRAL TAXI RANK, LEFT INTO TWIST, PROCEED TO CLAREDON PLACE, PROCEED TO EMPIRE ROAD, RIGHT INTO JAN SMUTS, LEFT INTO REPUBLIC ROAD, LEFT INTO WATER FRONT SHOPPING CENTRE (AVENTURA GOLF MAIN TAXI RANK).

RETURN: THE SAME ROUTE IN REVERSE UP TO EMPIRE ROAD, RIGHT INTO CLAREDON PLACE, RIGHT INTO CLAIM STREET, RIGHT INTO PLEIN STREETINTO JACK MINCER TAXI RANK

7.1.1.4. JOHANNESBURG PARK CENTRAL TAXI RANK/JACK MINCER (Origin), BRYANSTON TEMPORARY ALLOCATED TAXI RANK (Destination) - GPCOJATA0317(1001KS1001L000051461)FROM JOHANNESBURG PARK CENTRAL TAXI RANK, TURN LEFT INTO TWIST STREET, INTO EMPIRE ROAD, RIGHT INTO JAN SMUTS AVENUE, RIGHT INTO WILLIAM NICOL HIGHWAY, INTO BRYANSTON SHOPPING CENTRE TEMPORARY ALLOCATED TAXI RANK AT CORNER HOBART ROAD AND WILLIAM NICOL HIGHWAY.

RETURN: INTO WILLIAM NICOL, VIA SILOWNS BACK INT WILLIAM NICOL, INTO JAN SMUTS, LEFT INTO EMPIRE, RIGHT INTO CLAIM STREET, AND RIGHT INTO PLEIN STREET INTO PARK CENTRAL.

7.1.1.5. JOHANNESBURG PARK CENTRAL TAXI RANK/JACK MINCER (Origin), MIDRAND MAIN TAXI RANK @ HALFWAY HOUSE (Destination) - GPCOJATA0339(1001KS1001KN00051463)FROM JOHANNESBURG PARK CENTRAL TAXI RANK/ JACK MINCER IN NOORD STREET INTO TWIST STREET, INTO CLARENDON PLACE, INTO LOUIS BOTHA AVENUE, INTO HOUGHTON DRIVE, INTO N1 NORTH. RIGHT MALBORO DRIVE, LEFT INTO MAIN PRETORIA ROAD VIA KELVIN, RIGHT INTO GIBSON DRIVE, INTO BUCCLEUCH SHOPPING CENTRE, BACK INTO MAIN PRETORIA ROAD, RIGHT INTO WOODMEAD DRIVE, RIGHT INTO WOODMEAD SHOPPING CENTRE (OFF-LOAD & PICK-UP PASSENGERS), BACK INTO WOODMEAD DRIVE, TURN RIGHT INTO R564, WOODMEAD NORTH, TURN LEFT INTO MAIN PRETORIA ROAD, TURN LEFT INTO ALLANDALE DRIVE, TURN RIGHT INTO BEKKER STREET, INTO WATERFALL PARK (OFF-LOAD & PICK-UP PASSENGERS), PROCEED INTO VORNA VALLEY SHOPPING CENTRE, BACK INTO LEVER ROAD, PROCEED TO HALFWAY SHOPPING CENTRE, BACK TO LEVER ROAD, INTO MIDWAY SHOPPING CENTRE, PROCEED TO SUPER SPAR SHOPPING CENTRE, PROCEED TO CARLSWALD SURBURB, BACK INTO LEVER ROAD, PROCEED TO MIDWAY SHOPPING CENTRE, PROCEED INTO VODA WORLD, THEN PROCEED TO NOORDWYK SHOPPING CENTRE, BACK INTO LEVER ROAD, INTO LE ROUX AVE, VIA CENETARY CENTRE, INTO GRAND CENTRAL (OFF-LOAD & PICK UP PASSENGERS), BACK INTO RICHARDS AVENUE, VIA GALLAGER ESTATE, TURN INTO MAIN PRETORIA ROAD, INTO HALFWAY HOUSE TAXI RANK. TURN RIGHT INTO MAIN PRETORIA ROAD VIA CROWTHRONE, BACK INTO MAIN PRETORIA ROAD, INTO COOPERATE PARK INDUSTRY, BACK TO PRETORIA ROAD INTO COOPERATES PARK NORTH, TURN RIGHT INTO SAMRAND PARK, TURN LEFT INTO OLIEVENHOUTBOSCH VIA KOSMOSDAL INDUSTRY (PICK UP &

OFF-LOAD), INTO SAMRAND INDUSTRIAL AREA, BACK WITH THE SAME ROUTE TO JOHANNESBURG IN REVERSE.

7.1.1.6. JOHANNESBURG PARK CENTRAL TAXI RANK/JACK MINCER (Origin), FOURWAYS SHOPPING CENTRE MAIN TAXI RANK (Destination) - GPCOJATA0338(1001KS1001LE00051466)FROM JOHANNESBURG PARK CENTRAL TAXI RANK/ JACK MINCER, TURN LEFT INTO TWIST STREET, TURN RIGHT INTO CLAREDON PLACE, PROCEED TO LOUIS BOTHA AVENUE, TURN LEFT INTO HOUGHTON DRIVE, PROCEED TO JOE SLOVO DRIVE, INTO N1 NORTH , PROCEED TO BEN SCHOEMAN INTO ROODEPOORT HIGHWAY, TURN LEFT R511 WILLIAM NICOL DRIVE, TURN SLOWNS SHOPPING CENTER, BACK INTO WILLIAM NICOL, LEFT INTO KING FISCHER STREET, INTO DOUGLASDALE SHOPPING CENTRE, BACK INTO WILLIAM NICOL, TURN RIGHT INTO MONTE CASINO BULARVARD, INTO TAXI RANK AT MONTE CASINO (OFF-LOADING & PICK UP PASSENGERS), TURN LEFT INTO WITTENKOPEN ROAD, RIGHT INTO PINELOPE STREET, INTO FOURWAYS CROSSING SHOPPING CENTRE, LEFT INTO WILLIAM NICOL, INTO GRAIGAVON STREET, INTO FOURWAY SHOPPING CENTRE (OFF-LOADING PASSENGERS), PROCEED TO ROOS STREET, TURN RIGHT INTO URANIUM STREET, RIGHT INTO LONEHILL BULAVARD INTO LONHILLE SHOPPING CENTRE, INTO TAXI LOADING BAY,

RETURN JOURNEY:

TURN RIGHT INTO LONEHILLE BOULEVARD, TURN LEFT INTO MAIN ROAD LEFT INTO ZINNIA ROAD INTO CASTLE KAYALAMI. BACK INTO MAIN ROAD. TURN RIGHT INTO WITKOPPEN ROAD, RIGHT INTO WILLIAM NICOL, AND LEFT INTO GRAIGAVON INTO FOURWAYS TAXI RANK. BACK TO JOHANNESBURG USING THE SAME ROUTE.

- 7.1.1.7. JOHANNESBURG PARK CENTRAL TAXI RANK/JACK MINCER (Origin), SANDTON MAIN TAXI RANK @ 5TH STREET (Destination) - GPCOJATA0328(1001KS1001KU00051467)FROM JOHANNESBURG PARK CENTRAL TAXI RANK/ JACK MINCER, TURN LEFT INTO TWIST, TURN RIGHT INTO CLARENDEN PLACE, PROCEED TO LOUIS BOTHA AVENUE, LEFT INTO HOUGHTON DRIVE INTO JOE SLOVO DRIVE, TURN RIGHT INTO NEWTON ROAD, TURN LEFT WEST STREET, PROCEED STRAIGHT INTO CENTRAL STREET. TURN RIGHT INTO PRETORIA STREET VIA OAKLANDS, LEFT INTO KRUGER STREET, TURN LEFT INTO ATHOL OAKLANDS ROADS VIA BERNAM, TURN LEFT INTO CENTRAL AVENUE, TURN RIGHT INTO RIVONIA ROAD. LEFT INTO SANDTON TAXI RANK, BACK INTO RIVONIA ROAD, TURN LEFT INTO GRAYSTON DRIVE, TURN RIGHT INTO 11TH STREET IN BENMORE. VIA PARKMORE BUS AND TAXI TERMINAL , PROCEED TO PARKMORE GARDERNS, TURN RIGHT INTO OLYMPIA AVENUE, PROCEED INTO COLERAINE DRIVE TURN LEFT INTO BALLYCLARE DRIVE, RIGHT INTO RIVER CLUB SHOPPING CETRE, LFET INTO COLERAINE DRIVE, TURN LEFT INTO SUMMIT DRIVE INTO RIVERSIDE SHOPING CENTRE, BACK INTO BRYNSTON DRIVE, BACK INTO SUMMIT DRIVE VIA MORNING SHOPPING CENTRE, PROCEED TO MORNING SIDE MANOR, BACK INTO RIVONIA ROAD, RIGHT INTO RIVONIA BOULERVARD, LEFT INTO 12TH STREET, PETER VALE BACK INTO RIVONIA ROAD, LEFT INTO WITKOPEN, R564, LEFT INTO CAMBRIDGE BUSINESS PARK, INTO CAMBRIDGE ROAD INTO PETER VALE, TURN RIGHT INTO PAULSHOF PROCEED TO UMHLANGA AVENUE, LEFT INTO WITKOPEN ROAD(R564), LEFT INTO RIVONIA ROAD, PROCEED TO LEEUKOP GOLF COURSE.RETURN TO LEEUKOP ROAD INTO THE SHOPPING CENTER, INTO RIVONIA ROAD, LEFT INTO WITKOPEN, LEFT INTO NANYUKI ROAD INT SUNNINGHILL BUSINNES PARK, BACK INTO NANYUKI ROAD INTO BOLLING AVENUE, INTO GALOR MANOR, RIGHT INTO GALOR MANOR SHOPPING CENTER, BACK INTO BOLLING ROAD, STRAIGHT INTO KRAMER VILLE CBD AREA, PROCEED TO CATHRINE STREET, INTO 5TH STREET TAXI RANK IN SANDTON.
- 7.1.1.8. JOHANNESBURG JACK MINCER TAXI RANK (Origin), QUEENS (Parktown Estate) (Destination) -GPCOJATA0341(1001YI135KIH00058476)FROM JOHANNESBURG PARK CENTRAL / JACK MINCER TAXI RANK, LOAD, TURN RIGHT INTO TWIST STREET, TURN LEFT INTO CLARENDON PLACE, TURN LEFT INTO BOUNDARY ROAD, TURN LEFT INTO RIDGE ROAD, TURN RIGHT INTO YORK STREET, PROCEED INTO JUBILEE STREET, TURN RIGHT INTO QUEENS STREET, PROCEED TO JOHANNESBURG HOSPITAL TAXI RANK, DROP OFF AND LOAD.

RETURN ROUTE FROM JOHANNEBSURG HOSPITAL TAXI RANK, LOAD, TURN LEFT INTO JUBILEE STREET, PROCEED AND TURN LEFT INTO RIDGE ROAD, TURN RIGHT INTO BOUNDARY ROAD, TURN RIGHT INTO WILLIES ROAD, TURN LEFT INTO CLAIM STREET, TURN RIGHT INTO PLEIN STREET, PROCEED INTO JOHANNESBURG PARK CENTRAL TAXI RANK, DROP OFF AND LOAD.

1) AOGPGP0110394 2) SD MYAKA 6601245482087		3) 27 LINA COURT, KEMPTON PARK,		
3		JOHANNESBURG, 1619 ALEXANDRA TAXI		
		ASSOCIATION		
4) not available	New OL	5) 1 x 14 (Seating)		
6)		Gazette Number: GPGWR294(NEW APPL) (3	30 Jun	

~,

2017)

7.1.) Proposed List of Routes

- 7.1.1.) Minibus taxi-type service
- 7.1.1.1. JOHANNESBURG PARK CENTRAL TAXI RANK/JACK MINCER (Origin), SANDTON MAIN TAXI RANK @ 5TH STREET (Destination) - GPCOJATA0328(1001KS1001KU00051467) FROM JOHANNESBURG PARK CENTRAL TAXI RANK/ JACK MINCER, TURN LEFT INTO TWIST, TURN RIGHT INTO CLARENDEN PLACE, PROCEED TO LOUIS BOTHA AVENUE, LEFT INTO HOUGHTON DRIVE INTO JOE SLOVO DRIVE, TURN RIGHT INTO NEWTON ROAD, TURN LEFT WEST STREET, PROCEED STRAIGHT INTO CENTRAL STREET. TURN RIGHT INTO PRETORIA STREET VIA OAKLANDS, LEFT INTO KRUGER STREET, TURN LEFT INTO ATHOL OAKLANDS ROADS VIA BERNAM, TURN LEFT INTO CENTRAL AVENUE, TURN RIGHT INTO RIVONIA ROAD. LEFT INTO SANDTON TAXI RANK, BACK INTO RIVONIA ROAD, TURN LEFT INTO GRAYSTON DRIVE, TURN RIGHT INTO 11TH STREET IN BENMORE. VIA PARKMORE BUS AND TAXI TERMINAL , PROCEED TO PARKMORE GARDERNS, TURN RIGHT INTO OLYMPIA AVENUE, PROCEED INTO COLERAINE DRIVE TURN LEFT INTO BALLYCLARE DRIVE, RIGHT INTO RIVER CLUB SHOPPING CETRE, LFET INTO COLERAINE DRIVE, TURN LEFT INTO SUMMIT DRIVE INTO RIVERSIDE SHOPING CENTRE, BACK INTO BRYNSTON DRIVE, BACK INTO SUMMIT DRIVE VIA MORNING SHOPPING CENTRE, PROCEED TO MORNING SIDE MANOR, BACK INTO RIVONIA ROAD, RIGHT INTO RIVONIA BOULERVARD, LEFT INTO 12TH STREET, PETER VALE BACK INTO RIVONIA ROAD, LEFT INTO WITKOPEN, R564, LEFT INTO CAMBRIDGE BUSINESS PARK, INTO CAMBRIDGE ROAD INTO PETER VALE, TURN RIGHT INTO PAULSHOF PROCEED TO UMHLANGA AVENUE, LEFT INTO WITKOPEN ROAD(R564), LEFT INTO RIVONIA ROAD, PROCEED TO LEEUKOP GOLF COURSE.RETURN TO LEEUKOP ROAD INTO THE SHOPPING CENTER, INTO RIVONIA ROAD, LEFT INTO WITKOPEN, LEFT INTO NANYUKI ROAD INT SUNNINGHILL BUSINNES PARK, BACK INTO NANYUKI ROAD INTO BOLLING AVENUE, INTO GALOR MANOR, RIGHT INTO GALOR MANOR SHOPPING CENTER, BACK INTO BOLLING ROAD, STRAIGHT INTO KRAMER VILLE CBD AREA, PROCEED TO CATHRINE STREET, INTO 5TH STREET TAXI RANK IN SANDTON.
- 7.1.1.2. RANDBURG MALL TAXI RANK @ JAN SMUTS & HENDRICK VERWOERD DRIVE (Origin), JOHANNESBURG PARK CENTRAL TAXI RANK/JACK MINCER (Destination) - GPCOJATA0340(1001L81001KS00051471)FROM RANDBURG MALL TAXI RANK AT JAN SMUTS AND HENDRICK VERWOERD AVENUES, TURN RIGHT INTO JAN SMUTS AVENUE, LEFT INTO WELLS AVENUE, PROCEED INTO MAIN AVENUE, RIGHT INTO 4TH AVENUE, PROCEED INTO 7TH AVENUE, LEFT INTO NEW TOWN AVENUE, VIA KILLARNEY, RIGHT INTO JOE SLOVO DRIVE, PROCEED INTO HOUGHTON DRIVE, RIGHT INTO LOUIS BOTHA AVENUE, TURN LEFT INTO CLAIM STREET, TURN RIGHT INTO PLEIN STREET INTO JACK MINCER/PARK CENTRAL TAXI RANK.

RETURN JOURNEY: LEFT INTO TWIST STREET, RIGHT INTO CLAREDON PLACE, THEN FOLLOW THE ROUTE AS ABOVE.

7.1.1.3. JOHANNESBURG PARK CENTRAL TAXI RANK/JACK MINCER (Origin), FOURWAYS SHOPPING CENTRE MAIN TAXI RANK (Destination) - GPCOJATA0338(1001KS1001LE00051466)FROM JOHANNESBURG PARK CENTRAL TAXI RANK/ JACK MINCER, TURN LEFT INTO TWIST STREET, TURN RIGHT INTO CLAREDON PLACE, PROCEED TO LOUIS BOTHA AVENUE, TURN LEFT INTO HOUGHTON DRIVE, PROCEED TO JOE SLOVO DRIVE, INTO N1 NORTH, PROCEED TO BEN SCHOEMAN INTO ROODEPOORT HIGHWAY, TURN LEFT R511 WILLIAM NICOL DRIVE, TURN SLOWNS SHOPPING CENTER, BACK INTO WILLIAM NICOL, LEFT INTO KING FISCHER STREET, INTO DOUGLASDALE SHOPPING CENTRE, BACK INTO WILLIAM NICOL, TURN RIGHT INTO MONTE CASINO BULARVARD, INTO TAXI RANK AT MONTE CASINO (OFF-LOADING & PICK UP PASSENGERS), TURN LEFT INTO WITTENKOPEN ROAD, RIGHT INTO PINELOPE STREET, INTO FOURWAYS CROSSING SHOPPING CENTRE, LEFT INTO WILLIAM NICOL, INTO GRAIGAVON STREET, INTO FOURWAY SHOPPING CENTRE (OFF-LOADING PASSENGERS), PROCEED TO ROOS STREET, TURN RIGHT INTO URANIUM STREET, RIGHT INTO LONEHILL BULAVARD INTO LONHILLE SHOPPING CENTRE, INTO TAXI LOADING BAY,

RETURN JOURNEY:

TURN RIGHT INTO LONEHILLE BOULEVARD, TURN LEFT INTO MAIN ROAD LEFT INTO ZINNIA ROAD INTO CASTLE KAYALAMI. BACK INTO MAIN ROAD. TURN RIGHT INTO WITKOPPEN ROAD, RIGHT INTO WILLIAM NICOL, AND LEFT INTO GRAIGAVON INTO FOURWAYS TAXI RANK. BACK TO JOHANNESBURG USING THE SAME ROUTE.

7.1.1.4. JOHANNESBURG PARK CENTRAL TAXI RANK/JACK MINCER (Origin), NORWOOD BUS AND TAXI TERMINAL AT ATHOL AND HAMLIN STREET (Destination) - GPCOJATA0321(1001KS1001L300051464)FROM JOHANNESBURG PARK CENTRAL TAXI RANK/ JACK MINCER TAXI RANK, LEFT INTO TWIST STREET, INTO CLAREDON PLACE, LOUIS BOTHA, TURN LEFT INTO OSBORN DRIVE, TURN RIGHT INTO GRANT AVENUE, PROCEED INTO 6TH AVENUE, TURN RIGHT INTO NORWOOD SHOPPING CENTRE, BACK INTO 6TH AVENUE, TURN RIGHT INTO HAMLIN EXTENSION, TURN INTO BUS AND TAXI TERMINAL AT ATHOL ROAD, BACK INTO HAMLIN STREET,

TURN RIGHT INTO SCOTTS STREET (OFF-LOAD & PICK UP PASSENGERS), BACK INTO HAMLIN STREET, INTO BUS & TAXI TERMINAL AND RETURN VIA THE SAME ROUTE IN REVERSE.

- 7.1.1.5. JOHANNESBURG PARK CENTRAL TAXI RANK/JACK MINCER (Origin), MIDRAND MAIN TAXI RANK @ HALFWAY HOUSE (Destination) - GPCOJATA0339(1001KS1001KN00051463)FROM JOHANNESBURG PARK CENTRAL TAXI RANK/ JACK MINCER IN NOORD STREET INTO TWIST STREET, INTO CLARENDON PLACE, INTO LOUIS BOTHA AVENUE, INTO HOUGHTON DRIVE, INTO N1 NORTH. RIGHT MALBORO DRIVE, LEFT INTO MAIN PRETORIA ROAD VIA KELVIN, RIGHT INTO GIBSON DRIVE, INTO BUCCLEUCH SHOPPING CENTRE, BACK INTO MAIN PRETORIA ROAD, RIGHT INTO WOODMEAD DRIVE, RIGHT INTO WOODMEAD SHOPPING CENTRE (OFF-LOAD & PICK-UP PASSENGERS), BACK INTO WOODMEAD DRIVE, TURN RIGHT INTO R564, WOODMEAD NORTH, TURN LEFT INTO MAIN PRETORIA ROAD, TURN LEFT INTO ALLANDALE DRIVE, TURN RIGHT INTO BEKKER STREET, INTO WATERFALL PARK (OFF-LOAD & PICK-UP PASSENGERS), PROCEED INTO VORNA VALLEY SHOPPING CENTRE, BACK INTO LEVER ROAD, PROCEED TO HALFWAY SHOPPING CENTRE, BACK TO LEVER ROAD, INTO MIDWAY SHOPPING CENTRE, PROCEED TO SUPER SPAR SHOPPING CENTRE, PROCEED TO CARLSWALD SURBURB, BACK INTO LEVER ROAD, PROCEED TO MIDWAY SHOPPING CENTRE, PROCEED INTO VODA WORLD, THEN PROCEED TO NOORDWYK SHOPPING CENTRE, BACK INTO LEVER ROAD, INTO LE ROUX AVE, VIA CENETARY CENTRE, INTO GRAND CENTRAL (OFF-LOAD & PICK UP PASSENGERS), BACK INTO RICHARDS AVENUE, VIA GALLAGER ESTATE, TURN INTO MAIN PRETORIA ROAD, INTO HALFWAY HOUSE TAXI RANK. TURN RIGHT INTO MAIN PRETORIA ROAD VIA CROWTHRONE, BACK INTO MAIN PRETORIA ROAD, INTO COOPERATE PARK INDUSTRY, BACK TO PRETORIA ROAD INTO COOPERATES PARK NORTH, TURN RIGHT INTO SAMRAND PARK, TURN LEFT INTO OLIEVENHOUTBOSCH VIA KOSMOSDAL INDUSTRY (PICK UP & OFF-LOAD), INTO SAMRAND INDUSTRIAL AREA, BACK WITH THE SAME ROUTE TO JOHANNESBURG IN REVERSE
- 7.1.1.6. JOHANNESBURG PARK CENTRAL TAXI RANK/JACK MINCER (Origin), BRYANSTON TEMPORARY ALLOCATED TAXI RANK (Destination) - GPCOJATA0317(1001KS1001L000051461)FROM JOHANNESBURG PARK CENTRAL TAXI RANK, TURN LEFT INTO TWIST STREET, INTO EMPIRE ROAD, RIGHT INTO JAN SMUTS AVENUE, RIGHT INTO WILLIAM NICOL HIGHWAY, INTO BRYANSTON SHOPPING CENTRE TEMPORARY ALLOCATED TAXI RANK AT CORNER HOBART ROAD AND WILLIAM NICOL HIGHWAY.

RETURN: INTO WILLIAM NICOL, VIA SILOWNS BACK INT WILLIAM NICOL, INTO JAN SMUTS, LEFT INTO EMPIRE, RIGHT INTO CLAIM STREET, AND RIGHT INTO PLEIN STREET INTO PARK CENTRAL.

- 7.1.1.7. JOHANNESBURG PARK CENTRAL TAXI RANK/JACK MINCER (Origin), SANDTON MAIN TAXI RANK @ 5TH STREET (Destination) - GPCOJATA0329(1001KS1001KU00051458)FROM JOHANNESBURG PARK CENTRAL TAXI RANK, LEFT INTO TWIST STREET, RIGHT CLARENDON PLACE, PROCEED TO LOUIS BOTHA, LEFT HOUGHTON DRIVE, PROCEED TO JOE SLOVO DRIVE TURN INTO RIGHT 2ND STREET, LEFT INTO WEST STREET, PROCEED INTO CENTRAL STREET, RIGHT INTO KRUGER STREET, LEFT INTO ATHOL OAKLANDS, VIA BERNAM, LEFT INTO CORLETT DRIVE, RIGHT INTO RUDD, VIA ILLOVO, INTO RIVONIA ROAD, LEFT INTO WITKOPPEN, INTO CAMBRIDGE ROAD IN PETERVALE. BACK TO SANDTON MAIN TAXI RANK AT 5TH STREET AND BACK IN THE SAME ROUTE IN REVERSE.
- 7.1.1.8. JOHANNESBURG PARK CENTRAL TAXI RANK/JACK MINCER (Origin), RANDBURG MAIN TAXI RANK @ HOMESTEAD ROAD (Destination) - GPCOJATA0325(1001KS1001L700051457)FROM JOHANNESBURG PARK CENTRAL TAXI RANK, LEFT INTO TWIST STREET PROCEED INTO EMPIRE ROAD, RIGHT INTO JAN SMUTS AVENUE, LEFT INTO RANDBURG TAXI RANK (OFF-LOAD), BACK INTO JAN SMUTS, RIGHT INTO HENDRICK VERWOERD DRIVE, LEFT INTO HOMESTEAD TAXI RANK (OFF-LOAD), BACK INTO HENDRICK VERWOERD INTO MAIN ROAD, TURN LEFT INTO WILLIAM NICOL, INTO SLOWNS SHOPPING CENTRE, BACK INTO WILLIAM NICOL, RIGHT INTO PETER PLACE, INTO HOMESTEAD TAXI RANK. RETURN WITH THE SAME ROUTE AS ABOVE
- 7.1.1.9. JOHANNESBURG JACK MINCER TAXI RANK (Origin), QUEENS (Parktown Estate) (Destination) -GPCOJATA0341(1001YI135KIH00058476)FROM JOHANNESBURG PARK CENTRAL / JACK MINCER TAXI RANK, LOAD, TURN RIGHT INTO TWIST STREET, TURN LEFT INTO CLARENDON PLACE, TURN LEFT INTO BOUNDARY ROAD, TURN LEFT INTO RIDGE ROAD, TURN RIGHT INTO YORK STREET, PROCEED INTO JUBILEE STREET, TURN RIGHT INTO QUEENS STREET, PROCEED TO JOHANNESBURG HOSPITAL TAXI RANK, DROP OFF AND LOAD.

RETURN ROUTE

FROM JOHANNEBSURG HOSPITAL TAXI RANK, LOAD, TURN LEFT INTO JUBILEE STREET, PROCEED AND TURN LEFT INTO RIDGE ROAD, TURN RIGHT INTO BOUNDARY ROAD, TURN RIGHT INTO WILLIES ROAD, TURN LEFT INTO CLAIM STREET, TURN RIGHT INTO PLEIN STREET, PROCEED INTO JOHANNESBURG PARK CENTRAL TAXI RANK, DROP OFF AND LOAD.

3) 27 LINA COURT, KEMPTON PARK,

ASSOCIATION 5) 1 x 14 (Seating)

Gazette Number:

JOHANNESBURG, 1619 ALEXANDRA TAXI

2017)

GPGWR294(NEW APPL) (30 Jun

1) AOGPGP0110394 2) SD MYAKA 6601245482087

4) not available New Ol

6)

7.1.) Proposed List of Routes

7.1.1.) Minibus taxi-type service

- 7.1.1.1. JOHANNESBURG PARK CENTRAL TAXI RANK/JACK MINCER (Origin), RANDBURG MAIN TAXI RANK @ HOMESTEAD ROAD (Destination) - GPCOJATA0325(1001KS1001L700051457)FROM JOHANNESBURG PARK CENTRAL TAXI RANK, LEFT INTO TWIST STREET PROCEED INTO EMPIRE ROAD, RIGHT INTO JAN SMUTS AVENUE, LEFT INTO RANDBURG TAXI RANK (OFF-LOAD), BACK INTO JAN SMUTS, RIGHT INTO HENDRICK VERWOERD DRIVE, LEFT INTO HOMESTEAD TAXI RANK (OFF-LOAD), BACK INTO HENDRICK VERWOERD INTO MAIN ROAD, TURN LEFT INTO WILLIAM NICOL, INTO SLOWNS SHOPPING CENTRE, BACK INTO WILLIAM NICOL, RIGHT INTO PETER PLACE, INTO HOMESTEAD TAXI RANK. RETURN WITH THE SAME ROUTE AS ABOVE
- 7.1.1.2. JOHANNESBURG PARK CENTRAL TAXI RANK/JACK MINCER (Origin), SANDTON MAIN TAXI RANK @ 5TH STREET (Destination) - GPCOJATA0329(1001KS1001KU00051458)FROM JOHANNESBURG PARK CENTRAL TAXI RANK, LEFT INTO TWIST STREET, RIGHT CLARENDON PLACE, PROCEED TO LOUIS BOTHA, LEFT HOUGHTON DRIVE, PROCEED TO JOE SLOVO DRIVE TURN INTO RIGHT 2ND STREET, LEFT INTO WEST STREET, PROCEED INTO CENTRAL STREET, RIGHT INTO KRUGER STREET, LEFT INTO ATHOL OAKLANDS, VIA BERNAM, LEFT INTO CORLETT DRIVE, RIGHT INTO RUDD, VIA ILLOVO, INTO RIVONIA ROAD, LEFT INTO WITKOPPEN, INTO CAMBRIDGE ROAD IN PETERVALE. BACK TO SANDTON MAIN TAXI RANK AT 5TH STREET AND BACK IN THE SAME ROUTE IN REVERSE.
- 7.1.1.3. JOHANNESBURG PARK CENTRAL TAXI RANK/JACK MINCER (Origin), BRYANSTON TEMPORARY ALLOCATED TAXI RANK (Destination) - GPCOJATA0317(1001KS1001L000051461)FROM JOHANNESBURG PARK CENTRAL TAXI RANK, TURN LEFT INTO TWIST STREET, INTO EMPIRE ROAD, RIGHT INTO JAN SMUTS AVENUE, RIGHT INTO WILLIAM NICOL HIGHWAY, INTO BRYANSTON SHOPPING CENTRE TEMPORARY ALLOCATED TAXI RANK AT CORNER HOBART ROAD AND WILLIAM NICOL HIGHWAY.

RETURN: INTO WILLIAM NICOL, VIA SILOWNS BACK INT WILLIAM NICOL, INTO JAN SMUTS, LEFT INTO EMPIRE, RIGHT INTO CLAIM STREET, AND RIGHT INTO PLEIN STREET INTO PARK CENTRAL.

7.1.1.4. JOHANNESBURG PARK CENTRAL TAXI RANK/JACK MINCER (Origin), WATERFRONT/AVENTURA GOLF MAIN TAXI RANK (Destination) - GPCOJATA0318(1001KS1001L100051460)FROM JOHANNESBURG PARK CENTRAL TAXI RANK, LEFT INTO TWIST, PROCEED TO CLAREDON PLACE, PROCEED TO EMPIRE ROAD, RIGHT INTO JAN SMUTS, LEFT INTO REPUBLIC ROAD, LEFT INTO WATER FRONT SHOPPING CENTRE (AVENTURA GOLF MAIN TAXI RANK).

RETURN: THE SAME ROUTE IN REVERSE UP TO EMPIRE ROAD, RIGHT INTO CLAREDON PLACE, RIGHT INTO CLAIM STREET, RIGHT INTO PLEIN STREETINTO JACK MINCER TAXI RANK

- 7.1.1.5. JOHANNESBURG PARK CENTRAL TAXI RANK/JACK MINCER (Origin), NORWOOD BUS AND TAXI TERMINAL AT ATHOL AND HAMLIN STREET (Destination) - GPCOJATA0321(1001KS1001L300051464)FROM JOHANNESBURG PARK CENTRAL TAXI RANK/ JACK MINCER TAXI RANK, LEFT INTO TWIST STREET, INTO CLAREDON PLACE, LOUIS BOTHA, TURN LEFT INTO OSBORN DRIVE, TURN RIGHT INTO GRANT AVENUE, PROCEED INTO 6TH AVENUE, TURN RIGHT INTO NORWOOD SHOPPING CENTRE, BACK INTO 6TH AVENUE, TURN RIGHT INTO HAMLIN EXTENSION, TURN INTO BUS AND TAXI TERMINAL AT ATHOL ROAD, BACK INTO HAMLIN STREET, TURN RIGHT INTO SCOTTS STREET (OFF-LOAD & PICK UP PASSENGERS), BACK INTO HAMLIN STREET, INTO BUS & TAXI TERMINAL AND RETURN VIA THE SAME ROUTE IN REVERSE.
- 7.1.1.6. JOHANNESBURG PARK CENTRAL TAXI RANK/JACK MINCER (Origin), FOURWAYS SHOPPING CENTRE MAIN TAXI RANK (Destination) - GPCOJATA0338(1001KS1001LE00051466)FROM JOHANNESBURG PARK CENTRAL TAXI RANK/ JACK MINCER, TURN LEFT INTO TWIST STREET, TURN RIGHT INTO CLAREDON PLACE, PROCEED TO LOUIS BOTHA AVENUE, TURN LEFT INTO HOUGHTON DRIVE, PROCEED TO JOE SLOVO DRIVE, INTO N1 NORTH, PROCEED TO BEN SCHOEMAN INTO ROODEPOORT HIGHWAY, TURN LEFT R511 WILLIAM NICOL

DRIVE, TURN SLOWNS SHOPPING CENTER, BACK INTO WILLIAM NICOL, LEFT INTO KING FISCHER STREET, INTO DOUGLASDALE SHOPPING CENTRE, BACK INTO WILLIAM NICOL, TURN RIGHT INTO MONTE CASINO BULARVARD, INTO TAXI RANK AT MONTE CASINO (OFF-LOADING & PICK UP PASSENGERS), TURN LEFT INTO WITTENKOPEN ROAD, RIGHT INTO PINELOPE STREET, INTO FOURWAYS CROSSING SHOPPING CENTRE, LEFT INTO WILLIAM NICOL, INTO GRAIGAVON STREET, INTO FOURWAY SHOPPING CENTRE (OFF-LOADING PASSENGERS), PROCEED TO ROOS STREET, TURN RIGHT INTO URANIUM STREET, RIGHT INTO LONEHILL BULAVARD INTO LONHILLE SHOPPING CENTRE, INTO TAXI LOADING BAY,

RETURN JOURNEY:

TURN RIGHT INTO LONEHILLE BOULEVARD, TURN LEFT INTO MAIN ROAD LEFT INTO ZINNIA ROAD INTO CASTLE KAYALAMI. BACK INTO MAIN ROAD. TURN RIGHT INTO WITKOPPEN ROAD, RIGHT INTO WILLIAM NICOL, AND LEFT INTO GRAIGAVON INTO FOURWAYS TAXI RANK. BACK TO JOHANNESBURG USING THE SAME ROUTE.

7.1.1.7. RANDBURG MALL TAXI RANK @ JAN SMUTS & HENDRICK VERWOERD DRIVE (Origin), JOHANNESBURG PARK CENTRAL TAXI RANK/JACK MINCER (Destination) - GPCOJATA0340(1001L81001KS00051471)FROM RANDBURG MALL TAXI RANK AT JAN SMUTS AND HENDRICK VERWOERD AVENUES, TURN RIGHT INTO JAN SMUTS AVENUE, LEFT INTO WELLS AVENUE, PROCEED INTO MAIN AVENUE, RIGHT INTO 4TH AVENUE, PROCEED INTO 7TH AVENUE, LEFT INTO NEW TOWN AVENUE, VIA KILLARNEY, RIGHT INTO JOE SLOVO DRIVE, PROCEED INTO HOUGHTON DRIVE, RIGHT INTO LOUIS BOTHA AVENUE, TURN LEFT INTO CLAIM STREET, TURN RIGHT INTO PLEIN STREET INTO JACK MINCER/PARK CENTRAL TAXI RANK.

RETURN JOURNEY: LEFT INTO TWIST STREET, RIGHT INTO CLAREDON PLACE, THEN FOLLOW THE ROUTE AS ABOVE.

- 7.1.1.8. JOHANNESBURG PARK CENTRAL TAXI RANK/JACK MINCER (Origin), SANDTON MAIN TAXI RANK @ 5TH STREET (Destination) - GPCOJATA0328(1001KS1001KU00051467)FROM JOHANNESBURG PARK CENTRAL TAXI RANK/ JACK MINCER, TURN LEFT INTO TWIST, TURN RIGHT INTO CLARENDEN PLACE, PROCEED TO LOUIS BOTHA AVENUE, LEFT INTO HOUGHTON DRIVE INTO JOE SLOVO DRIVE, TURN RIGHT INTO NEWTON ROAD, TURN LEFT WEST STREET, PROCEED STRAIGHT INTO CENTRAL STREET. TURN RIGHT INTO PRETORIA STREET VIA OAKLANDS, LEFT INTO KRUGER STREET, TURN LEFT INTO ATHOL OAKLANDS ROADS VIA BERNAM, TURN LEFT INTO CENTRAL AVENUE, TURN RIGHT INTO RIVONIA ROAD. LEFT INTO SANDTON TAXI RANK, BACK INTO RIVONIA ROAD, TURN LEFT INTO GRAYSTON DRIVE, TURN RIGHT INTO 11TH STREET IN BENMORE. VIA PARKMORE BUS AND TAXI TERMINAL, PROCEED TO PARKMORE GARDERNS, TURN RIGHT INTO OLYMPIA AVENUE, PROCEED INTO COLERAINE DRIVE TURN LEFT INTO BALLYCLARE DRIVE, RIGHT INTO RIVER CLUB SHOPPING CETRE, LFET INTO COLERAINE DRIVE, TURN LEFT INTO SUMMIT DRIVE INTO RIVERSIDE SHOPING CENTRE, BACK INTO BRYNSTON DRIVE, BACK INTO SUMMIT DRIVE VIA MORNING SHOPPING CENTRE, PROCEED TO MORNING SIDE MANOR, BACK INTO RIVONIA ROAD, RIGHT INTO RIVONIA BOULERVARD, LEFT INTO 12TH STREET, PETER VALE BACK INTO RIVONIA ROAD, LEFT INTO WITKOPEN, R564, LEFT INTO CAMBRIDGE BUSINESS PARK, INTO CAMBRIDGE ROAD INTO PETER VALE, TURN RIGHT INTO PAULSHOF PROCEED TO UMHLANGA AVENUE, LEFT INTO WITKOPEN ROAD(R564), LEFT INTO RIVONIA ROAD, PROCEED TO LEEUKOP GOLF COURSE.RETURN TO LEEUKOP ROAD INTO THE SHOPPING CENTER, INTO RIVONIA ROAD, LEFT INTO WITKOPEN, LEFT INTO NANYUKI ROAD INT SUNNINGHILL BUSINNES PARK, BACK INTO NANYUKI ROAD INTO BOLLING AVENUE, INTO GALOR MANOR, RIGHT INTO GALOR MANOR SHOPPING CENTER, BACK INTO BOLLING ROAD, STRAIGHT INTO KRAMER VILLE CBD AREA, PROCEED TO CATHRINE STREET, INTO 5TH STREET TAXI RANK IN SANDTON.
- 7.1.1.9. JOHANNESBURG JACK MINCER TAXI RANK (Origin), QUEENS (Parktown Estate) (Destination) -GPCOJATA0341(1001YI135KIH00058476)FROM JOHANNESBURG PARK CENTRAL / JACK MINCER TAXI RANK, LOAD, TURN RIGHT INTO TWIST STREET, TURN LEFT INTO CLARENDON PLACE, TURN LEFT INTO BOUNDARY ROAD, TURN LEFT INTO RIDGE ROAD, TURN RIGHT INTO YORK STREET, PROCEED INTO JUBILEE STREET, TURN RIGHT INTO QUEENS STREET, PROCEED TO JOHANNESBURG HOSPITAL TAXI RANK, DROP OFF AND LOAD.

RETURN ROUTE

FROM JOHANNEBSURG HOSPITAL TAXI RANK, LOAD, TURN LEFT INTO JUBILEE STREET, PROCEED AND TURN LEFT INTO RIDGE ROAD, TURN RIGHT INTO BOUNDARY ROAD, TURN RIGHT INTO WILLIES ROAD, TURN LEFT INTO CLAIM STREET, TURN RIGHT INTO PLEIN STREET, PROCEED INTO JOHANNESBURG PARK CENTRAL TAXI RANK, DROP OFF AND LOAD.

1) AOGPGP0110394 2) SD MYAKA 6601245482087

3) 27 LINA COURT, KEMPTON PARK,

5

4) not available New OL6)

JOHANNESBURG, 1619 ALEXANDRA TAXI ASSOCIATION 5) 1 x 13 (Seating) Gazette Number: GPGWR294(NEW APPL) (30 Jun 2017)

7.1.) Proposed List of Routes

- 7.1.1.) Minibus taxi-type service
- 7.1.1.1. JOHANNESBURG PARK CENTRAL TAXI RANK/JACK MINCER (Origin), RANDBURG MAIN TAXI RANK @ HOMESTEAD ROAD (Destination) - GPCOJATA0325(1001KS1001L700051457)FROM JOHANNESBURG PARK CENTRAL TAXI RANK, LEFT INTO TWIST STREET PROCEED INTO EMPIRE ROAD, RIGHT INTO JAN SMUTS AVENUE, LEFT INTO RANDBURG TAXI RANK (OFF-LOAD), BACK INTO JAN SMUTS, RIGHT INTO HENDRICK VERWOERD DRIVE, LEFT INTO HOMESTEAD TAXI RANK (OFF-LOAD), BACK INTO HENDRICK VERWOERD INTO MAIN ROAD, TURN LEFT INTO WILLIAM NICOL, INTO SLOWNS SHOPPING CENTRE, BACK INTO WILLIAM NICOL, RIGHT INTO PETER PLACE, INTO HOMESTEAD TAXI RANK. RETURN WITH THE SAME ROUTE AS ABOVE
- 7.1.1.2. JOHANNESBURG PARK CENTRAL TAXI RANK/JACK MINCER (Origin), SANDTON MAIN TAXI RANK @ 5TH STREET (Destination) - GPCOJATA0329(1001KS1001KU00051458)FROM JOHANNESBURG PARK CENTRAL TAXI RANK, LEFT INTO TWIST STREET, RIGHT CLARENDON PLACE, PROCEED TO LOUIS BOTHA, LEFT HOUGHTON DRIVE, PROCEED TO JOE SLOVO DRIVE TURN INTO RIGHT 2ND STREET, LEFT INTO WEST STREET, PROCEED INTO CENTRAL STREET, RIGHT INTO KRUGER STREET, LEFT INTO ATHOL OAKLANDS, VIA BERNAM, LEFT INTO CORLETT DRIVE, RIGHT INTO RUDD, VIA ILLOVO, INTO RIVONIA ROAD, LEFT INTO WITKOPPEN, INTO CAMBRIDGE ROAD IN PETERVALE. BACK TO SANDTON MAIN TAXI RANK AT 5TH STREET AND BACK IN THE SAME ROUTE IN REVERSE.
- 7.1.1.3. JOHANNESBURG PARK CENTRAL TAXI RANK/JACK MINCER (Origin), WATERFRONT/AVENTURA GOLF MAIN TAXI RANK (Destination) - GPCOJATA0318(1001KS1001L100051460)FROM JOHANNESBURG PARK CENTRAL TAXI RANK, LEFT INTO TWIST, PROCEED TO CLAREDON PLACE, PROCEED TO EMPIRE ROAD, RIGHT INTO JAN SMUTS, LEFT INTO REPUBLIC ROAD, LEFT INTO WATER FRONT SHOPPING CENTRE (AVENTURA GOLF MAIN TAXI RANK).

RETURN: THE SAME ROUTE IN REVERSE UP TO EMPIRE ROAD, RIGHT INTO CLAREDON PLACE, RIGHT INTO CLAIM STREET, RIGHT INTO PLEIN STREETINTO JACK MINCER TAXI RANK

- 7.1.1.4. JOHANNESBURG PARK CENTRAL TAXI RANK/JACK MINCER (Origin), NORWOOD BUS AND TAXI TERMINAL AT ATHOL AND HAMLIN STREET (Destination) - GPCOJATA0321(1001KS1001L300051464)FROM JOHANNESBURG PARK CENTRAL TAXI RANK/ JACK MINCER TAXI RANK, LEFT INTO TWIST STREET, INTO CLAREDON PLACE, LOUIS BOTHA, TURN LEFT INTO OSBORN DRIVE, TURN RIGHT INTO GRANT AVENUE, PROCEED INTO 6TH AVENUE, TURN RIGHT INTO NORWOOD SHOPPING CENTRE, BACK INTO 6TH AVENUE, TURN RIGHT INTO HAMLIN EXTENSION, TURN INTO BUS AND TAXI TERMINAL AT ATHOL ROAD, BACK INTO HAMLIN STREET, TURN RIGHT INTO SCOTTS STREET (OFF-LOAD & PICK UP PASSENGERS), BACK INTO HAMLIN STREET, INTO BUS & TAXI TERMINAL AND RETURN VIA THE SAME ROUTE IN REVERSE.
- 7.1.1.5. JOHANNESBURG PARK CENTRAL TAXI RANK/JACK MINCER (Origin), FOURWAYS SHOPPING CENTRE MAIN TAXI RANK (Destination) - GPCOJATA0338(1001KS1001LE00051466)FROM JOHANNESBURG PARK CENTRAL TAXI RANK/ JACK MINCER, TURN LEFT INTO TWIST STREET, TURN RIGHT INTO CLAREDON PLACE, PROCEED TO LOUIS BOTHA AVENUE, TURN LEFT INTO HOUGHTON DRIVE, PROCEED TO JOE SLOVO DRIVE, INTO N1 NORTH, PROCEED TO BEN SCHOEMAN INTO ROODEPOORT HIGHWAY, TURN LEFT R511 WILLIAM NICOL DRIVE, TURN SLOWNS SHOPPING CENTER, BACK INTO WILLIAM NICOL, LEFT INTO KING FISCHER STREET, INTO DOUGLASDALE SHOPPING CENTRE, BACK INTO WILLIAM NICOL, TURN RIGHT INTO MONTE CASINO BULARVARD, INTO TAXI RANK AT MONTE CASINO (OFF-LOADING & PICK UP PASSENGERS), TURN LEFT INTO WITTENKOPEN ROAD, RIGHT INTO PINELOPE STREET, INTO FOURWAYS CROSSING SHOPPING CENTRE, LEFT INTO WILLIAM NICOL, INTO GRAIGAVON STREET, INTO FOURWAY SHOPPING CENTRE, OFF-LOADING PASSENGERS), PROCEED TO ROOS STREET, TURN RIGHT INTO URANIUM STREET, RIGHT INTO LONEHILL BULAVARD INTO LONHILLE SHOPPING CENTRE, INTO TAXI LOADING BAY,

RETURN JOURNEY:

TURN RIGHT INTO LONEHILLE BOULEVARD, TURN LEFT INTO MAIN ROAD LEFT INTO ZINNIA ROAD INTO CASTLE KAYALAMI. BACK INTO MAIN ROAD. TURN RIGHT INTO WITKOPPEN ROAD, RIGHT INTO WILLIAM NICOL, AND LEFT INTO GRAIGAVON INTO FOURWAYS TAXI RANK. BACK TO JOHANNESBURG USING THE

SAME ROUTE.

- 7.1.1.6. JOHANNESBURG PARK CENTRAL TAXI RANK/JACK MINCER (Origin), SANDTON MAIN TAXI RANK @ 5TH STREET (Destination) - GPCOJATA0328(1001KS1001KU00051467) FROM JOHANNESBURG PARK CENTRAL TAXI RANK/ JACK MINCER, TURN LEFT INTO TWIST, TURN RIGHT INTO CLARENDEN PLACE, PROCEED TO LOUIS BOTHA AVENUE, LEFT INTO HOUGHTON DRIVE INTO JOE SLOVO DRIVE, TURN RIGHT INTO NEWTON ROAD, TURN LEFT WEST STREET, PROCEED STRAIGHT INTO CENTRAL STREET. TURN RIGHT INTO PRETORIA STREET VIA OAKLANDS, LEFT INTO KRUGER STREET, TURN LEFT INTO ATHOL OAKLANDS ROADS VIA BERNAM, TURN LEFT INTO CENTRAL AVENUE, TURN RIGHT INTO RIVONIA ROAD. LEFT INTO SANDTON TAXI RANK, BACK INTO RIVONIA ROAD, TURN LEFT INTO GRAYSTON DRIVE, TURN RIGHT INTO 11TH STREET IN BENMORE. VIA PARKMORE BUS AND TAXI TERMINAL, PROCEED TO PARKMORE GARDERNS, TURN RIGHT INTO OLYMPIA AVENUE, PROCEED INTO COLERAINE DRIVE TURN LEFT INTO BALLYCLARE DRIVE, RIGHT INTO RIVER CLUB SHOPPING CETRE, LFET INTO COLERAINE DRIVE, TURN LEFT INTO SUMMIT DRIVE INTO RIVERSIDE SHOPING CENTRE, BACK INTO BRYNSTON DRIVE, BACK INTO SUMMIT DRIVE VIA MORNING SHOPPING CENTRE, PROCEED TO MORNING SIDE MANOR, BACK INTO RIVONIA ROAD, RIGHT INTO RIVONIA BOULERVARD, LEFT INTO 12TH STREET, PETER VALE BACK INTO RIVONIA ROAD, LEFT INTO WITKOPEN, R564, LEFT INTO CAMBRIDGE BUSINESS PARK, INTO CAMBRIDGE ROAD INTO PETER VALE, TURN RIGHT INTO PAULSHOF PROCEED TO UMHLANGA AVENUE, LEFT INTO WITKOPEN ROAD(R564), LEFT INTO RIVONIA ROAD, PROCEED TO LEEUKOP GOLF COURSE.RETURN TO LEEUKOP ROAD INTO THE SHOPPING CENTER, INTO RIVONIA ROAD, LEFT INTO WITKOPEN, LEFT INTO NANYUKI ROAD INT SUNNINGHILL BUSINNES PARK, BACK INTO NANYUKI ROAD INTO BOLLING AVENUE, INTO GALOR MANOR, RIGHT INTO GALOR MANOR SHOPPING CENTER, BACK INTO BOLLING ROAD, STRAIGHT INTO KRAMER VILLE CBD AREA, PROCEED TO CATHRINE STREET, INTO 5TH STREET TAXI RANK IN SANDTON.
- 7.1.1.7. MIDRAND MAIN TAXI RANK @ HALFWAY HOUSE (Origin), BELLE OMBRE BUS AND TAXI TERMINUS (Destination) -GPCOJATA0307(1001KN1001KK10051469)FROM MIDRAND MAIN TAXI RANK, TURN RIGHT INTO MAIN STREET, TURN RIGHT INTO PRETORIA MAIN ROAD, TURN RIGHT INTO BRAKFONTEIN ROAD, PROCEED TO HIGHVELD CBD AREA, BACK INTO OLD JOHANNESBURG ROAD, TURN RIGHT INTO ROOIHUISKRAAL INTO THE SHOPPING COMPLEX, BACK INTO OLD JOHANNESBURG ROAD, VIA VALHALLA, PROCEED TO VOORTREKKER HOOGTE, INTO POTGIETER STREET, INTO BELLE OMBRE TAXI AND BUS TERMINALS. RETURN JOURNEY INTO SCHUBART STREET INTO THE SAME ROUTE DESCRIBED ABOVE.
- 7.1.1.8. RANDBURG MALL TAXI RANK @ JAN SMUTS & HENDRICK VERWOERD DRIVE (Origin), JOHANNESBURG PARK CENTRAL TAXI RANK/JACK MINCER (Destination) - GPCOJATA0340(1001L81001KS00051471)FROM RANDBURG MALL TAXI RANK AT JAN SMUTS AND HENDRICK VERWOERD AVENUES, TURN RIGHT INTO JAN SMUTS AVENUE, LEFT INTO WELLS AVENUE, PROCEED INTO MAIN AVENUE, RIGHT INTO 4TH AVENUE, PROCEED INTO 7TH AVENUE, LEFT INTO NEW TOWN AVENUE, VIA KILLARNEY, RIGHT INTO JOE SLOVO DRIVE, PROCEED INTO HOUGHTON DRIVE, RIGHT INTO LOUIS BOTHA AVENUE, TURN LEFT INTO CLAIM STREET, TURN RIGHT INTO PLEIN STREET INTO JACK MINCER/PARK CENTRAL TAXI RANK.

RETURN JOURNEY: LEFT INTO TWIST STREET, RIGHT INTO CLAREDON PLACE, THEN FOLLOW THE ROUTE AS ABOVE.

7.1.1.9. SANDTON MAIN TAXI RANK @ 5TH STREET (Origin), BELLE OMBRE BUS AND TAXI TERMINUS (Destination) -GPCOJATA0311(1001KU1001KK10051472)FROM SANDTON MAIN TAXI RANK AT 5TH STREET, INTO KATHRINE STREET TURN RIGHT INTO MARLBORO DRIVE, TURN LEFT INTO N1 NORTH PROCEED INTO POTGIETER STREET, INTO BELLE OMBRE TAXI AND BUS AND TERMINALS.

RETURN JOURNEY : INTO SCHUBART AND INTO N1 NO SOUTH, TURN LEFT INTO ROODEPOORT HIGHWAY, TURN LEFT INTO RIVONIA OFF-RAMP INTO RIVONIA ROAD VIA RIVONIA MORNING SIDE , TURN RIGHT INTO SANDTON TAXI RANK.

7.1.1.1 JOHANNESBURG JACK MINCER TAXI RANK (Origin), QUEENS (Parktown Estate) (Destination) -GPCOJATA0341(1001YI135KIH00058476)FROM JOHANNESBURG PARK CENTRAL / JACK MINCER TAXI RANK, LOAD, TURN RIGHT INTO TWIST STREET, TURN LEFT INTO CLARENDON PLACE, TURN LEFT INTO BOUNDARY ROAD, TURN LEFT INTO RIDGE ROAD, TURN RIGHT INTO YORK STREET, PROCEED INTO JUBILEE STREET, TURN RIGHT INTO QUEENS STREET, PROCEED TO JOHANNESBURG HOSPITAL TAXI RANK, DROP OFF AND LOAD.

RETURN ROUTE

FROM JOHANNEBSURG HOSPITAL TAXI RANK, LOAD, TURN LEFT INTO JUBILEE STREET, PROCEED AND TURN LEFT INTO RIDGE ROAD, TURN RIGHT INTO BOUNDARY ROAD, TURN RIGHT INTO WILLIES ROAD, TURN LEFT INTO CLAIM STREET, TURN RIGHT INTO PLEIN STREET, PROCEED INTO JOHANNESBURG PARK CENTRAL TAXI RANK, DROP OFF AND LOAD.

1) AOGPGP0110401 2) N.J RAKWATLA 5111105335087 3		3) P.O.BOX 755, BRAMLEY, JOHANNESBURG, 2018 ALEXANDRA TAXI ASSOCIATION	
not available	New OL	5) 1 x 14 (Seating))
6)		Gazette Number:	GPGWR294(NEW APPL) (30 Jun 2017)

7.1.) Proposed List of Routes

7.1.1.) Minibus taxi-type service

7.1.1.1. JOHANNESBURG PARK CENTRAL TAXI RANK/JACK MINCER (Origin), BRYANSTON TEMPORARY ALLOCATED TAXI RANK (Destination) - GPCOJATA0317(1001KS1001L000051461)FROM JOHANNESBURG PARK CENTRAL TAXI RANK, TURN LEFT INTO TWIST STREET, INTO EMPIRE ROAD, RIGHT INTO JAN SMUTS AVENUE, RIGHT INTO WILLIAM NICOL HIGHWAY, INTO BRYANSTON SHOPPING CENTRE TEMPORARY ALLOCATED TAXI RANK AT CORNER HOBART ROAD AND WILLIAM NICOL HIGHWAY.

RETURN: INTO WILLIAM NICOL, VIA SILOWNS BACK INT WILLIAM NICOL, INTO JAN SMUTS, LEFT INTO EMPIRE, RIGHT INTO CLAIM STREET, AND RIGHT INTO PLEIN STREET INTO PARK CENTRAL.

7.1.1.2. JOHANNESBURG PARK CENTRAL TAXI RANK/JACK MINCER (Origin), WATERFRONT/AVENTURA GOLF MAIN TAXI RANK (Destination) - GPCOJATA0318(1001KS1001L100051460)FROM JOHANNESBURG PARK CENTRAL TAXI RANK, LEFT INTO TWIST, PROCEED TO CLAREDON PLACE, PROCEED TO EMPIRE ROAD, RIGHT INTO JAN SMUTS, LEFT INTO REPUBLIC ROAD, LEFT INTO WATER FRONT SHOPPING CENTRE (AVENTURA GOLF MAIN TAXI RANK).

RETURN: THE SAME ROUTE IN REVERSE UP TO EMPIRE ROAD, RIGHT INTO CLAREDON PLACE, RIGHT INTO CLAIM STREET, RIGHT INTO PLEIN STREETINTO JACK MINCER TAXI RANK

- 7.1.1.3. JOHANNESBURG PARK CENTRAL TAXI RANK/JACK MINCER (Origin), SANDTON MAIN TAXI RANK @ 5TH STREET (Destination) - GPCOJATA0329(1001KS1001KU00051458)FROM JOHANNESBURG PARK CENTRAL TAXI RANK, LEFT INTO TWIST STREET, RIGHT CLARENDON PLACE, PROCEED TO LOUIS BOTHA, LEFT HOUGHTON DRIVE, PROCEED TO JOE SLOVO DRIVE TURN INTO RIGHT 2ND STREET, LEFT INTO WEST STREET, PROCEED INTO CENTRAL STREET, RIGHT INTO KRUGER STREET, LEFT INTO ATHOL OAKLANDS, VIA BERNAM, LEFT INTO CORLETT DRIVE, RIGHT INTO RUDD, VIA ILLOVO, INTO RIVONIA ROAD, LEFT INTO WITKOPPEN, INTO CAMBRIDGE ROAD IN PETERVALE. BACK TO SANDTON MAIN TAXI RANK AT 5TH STREET AND BACK IN THE SAME ROUTE IN REVERSE.
- 7.1.1.4. JOHANNESBURG PARK CENTRAL TAXI RANK/JACK MINCER (Origin), RANDBURG MAIN TAXI RANK @ HOMESTEAD ROAD (Destination) - GPCOJATA0325(1001KS1001L700051457)FROM JOHANNESBURG PARK CENTRAL TAXI RANK, LEFT INTO TWIST STREET PROCEED INTO EMPIRE ROAD, RIGHT INTO JAN SMUTS AVENUE, LEFT INTO RANDBURG TAXI RANK (OFF-LOAD), BACK INTO JAN SMUTS, RIGHT INTO HENDRICK VERWOERD DRIVE, LEFT INTO HOMESTEAD TAXI RANK (OFF-LOAD), BACK INTO HENDRICK VERWOERD INTO MAIN ROAD, TURN LEFT INTO WILLIAM NICOL, INTO SLOWNS SHOPPING CENTRE, BACK INTO WILLIAM NICOL, RIGHT INTO PETER PLACE, INTO HOMESTEAD TAXI RANK. RETURN WITH THE SAME ROUTE AS ABOVE
- 7.1.1.5. JOHANNESBURG PARK CENTRAL TAXI RANK/JACK MINCER (Origin), SANDTON MAIN TAXI RANK @ 5TH STREET (Destination) - GPCOJATA0328(1001KS1001KU00051467)FROM JOHANNESBURG PARK CENTRAL TAXI RANK/ JACK MINCER, TURN LEFT INTO TWIST, TURN RIGHT INTO CLARENDEN PLACE, PROCEED TO LOUIS BOTHA AVENUE, LEFT INTO HOUGHTON DRIVE INTO JOE SLOVO DRIVE, TURN RIGHT INTO NEWTON ROAD, TURN LEFT WEST STREET, PROCEED STRAIGHT INTO CENTRAL STREET. TURN RIGHT INTO PRETORIA STREET VIA OAKLANDS, LEFT INTO KRUGER STREET, TURN LEFT INTO ATHOL OAKLANDS ROADS VIA BERNAM, TURN LEFT INTO CENTRAL AVENUE, TURN RIGHT INTO RIVONIA ROAD. LEFT INTO SANDTON TAXI RANK, BACK INTO RIVONIA ROAD, TURN LEFT INTO GRAYSTON DRIVE, TURN RIGHT INTO 11TH STREET IN BENMORE. VIA PARKMORE BUS AND TAXI TERMINAL , PROCEED TO PARKMORE GARDERNS, TURN RIGHT INTO OLYMPIA AVENUE, PROCEED INTO COLERAINE DRIVE TURN LEFT INTO BALLYCLARE DRIVE, RIGHT INTO RIVER CLUB SHOPPING CETRE, LFET INTO COLERAINE DRIVE, TURN LEFT INTO SUMMIT DRIVE VIA MORNING

SHOPPING CENTRE, PROCEED TO MORNING SIDE MANOR, BACK INTO RIVONIA ROAD, RIGHT INTO RIVONIA BOULERVARD,LEFT INTO 12TH STREET, PETER VALE BACK INTO RIVONIA ROAD, LEFT INTO WITKOPEN,R564, LEFT INTO CAMBRIDGE BUSINESS PARK, INTO CAMBRIDGE ROAD INTO PETER VALE, TURN RIGHT INTO PAULSHOF PROCEED TO UMHLANGA AVENUE, LEFT INTO WITKOPEN ROAD(R564), LEFT INTO RIVONIA ROAD, PROCEED TO LEEUKOP GOLF COURSE.RETURN TO LEEUKOP ROAD INTO THE SHOPPING CENTER, INTO RIVONIA ROAD,LEFT INTO WITKOPEN, LEFT INTO NANYUKI ROAD INT SUNNINGHILL BUSINNES PARK, BACK INTO NANYUKI ROAD INTO BOLLING AVENUE, INTO GALOR MANOR, RIGHT INTO GALOR MANOR SHOPPING CENTER, BACK INTO BOLLING ROAD, STRAIGHT INTO KRAMER VILLE CBD AREA, PROCEED TO CATHRINE STREET, INTO 5TH STREET TAXI RANK IN SANDTON.

7.1.1.6. RANDBURG MALL TAXI RANK @ JAN SMUTS & HENDRICK VERWOERD DRIVE (Origin), JOHANNESBURG PARK CENTRAL TAXI RANK/JACK MINCER (Destination) - GPCOJATA0340(1001L81001KS00051471)FROM RANDBURG MALL TAXI RANK AT JAN SMUTS AND HENDRICK VERWOERD AVENUES, TURN RIGHT INTO JAN SMUTS AVENUE, LEFT INTO WELLS AVENUE, PROCEED INTO MAIN AVENUE, RIGHT INTO 4TH AVENUE, PROCEED INTO 7TH AVENUE, LEFT INTO NEW TOWN AVENUE, VIA KILLARNEY, RIGHT INTO JOE SLOVO DRIVE, PROCEED INTO HOUGHTON DRIVE, RIGHT INTO LOUIS BOTHA AVENUE, TURN LEFT INTO CLAIM STREET, TURN RIGHT INTO PLEIN STREET INTO JACK MINCER/PARK CENTRAL TAXI RANK.

RETURN JOURNEY: LEFT INTO TWIST STREET, RIGHT INTO CLAREDON PLACE, THEN FOLLOW THE ROUTE AS ABOVE.

7.1.1.7. JOHANNESBURG PARK CENTRAL TAXI RANK/JACK MINCER (Origin), FOURWAYS SHOPPING CENTRE MAIN TAXI RANK (Destination) - GPCOJATA0338(1001KS1001LE00051466)FROM JOHANNESBURG PARK CENTRAL TAXI RANK/ JACK MINCER, TURN LEFT INTO TWIST STREET, TURN RIGHT INTO CLAREDON PLACE, PROCEED TO LOUIS BOTHA AVENUE, TURN LEFT INTO HOUGHTON DRIVE, PROCEED TO JOE SLOVO DRIVE, INTO N1 NORTH, PROCEED TO BEN SCHOEMAN INTO ROODEPOORT HIGHWAY, TURN LEFT R511 WILLIAM NICOL DRIVE, TURN SLOWNS SHOPPING CENTER, BACK INTO WILLIAM NICOL, LEFT INTO KING FISCHER STREET, INTO DOUGLASDALE SHOPPING CENTRE, BACK INTO WILLIAM NICOL, TURN RIGHT INTO MONTE CASINO BULARVARD, INTO TAXI RANK AT MONTE CASINO (OFF-LOADING & PICK UP PASSENGERS), TURN LEFT INTO WITTENKOPEN ROAD, RIGHT INTO PINELOPE STREET, INTO FOURWAYS CROSSING SHOPPING CENTRE, LEFT INTO WILLIAM NICOL, INTO GRAIGAVON STREET, INTO FOURWAY SHOPPING CENTRE (OFF-LOADING PASSENGERS), PROCEED TO ROOS STREET, TURN RIGHT INTO URANIUM STREET, RIGHT INTO LONEHILL BULAVARD INTO LONHILLE SHOPPING CENTRE, INTO TAXI LOADING BAY,

RETURN JOURNEY:

TURN RIGHT INTO LONEHILLE BOULEVARD, TURN LEFT INTO MAIN ROAD LEFT INTO ZINNIA ROAD INTO CASTLE KAYALAMI. BACK INTO MAIN ROAD. TURN RIGHT INTO WITKOPPEN ROAD, RIGHT INTO WILLIAM NICOL, AND LEFT INTO GRAIGAVON INTO FOURWAYS TAXI RANK. BACK TO JOHANNESBURG USING THE SAME ROUTE.

- 7.1.1.8. JOHANNESBURG PARK CENTRAL TAXI RANK/JACK MINCER (Origin), NORWOOD BUS AND TAXI TERMINAL AT ATHOL AND HAMLIN STREET (Destination) - GPCOJATA0321(1001KS1001L300051464)FROM JOHANNESBURG PARK CENTRAL TAXI RANK/ JACK MINCER TAXI RANK, LEFT INTO TWIST STREET, INTO CLAREDON PLACE, LOUIS BOTHA, TURN LEFT INTO OSBORN DRIVE, TURN RIGHT INTO GRANT AVENUE, PROCEED INTO 6TH AVENUE, TURN RIGHT INTO NORWOOD SHOPPING CENTRE, BACK INTO 6TH AVENUE, TURN RIGHT INTO HAMLIN EXTENSION, TURN INTO BUS AND TAXI TERMINAL AT ATHOL ROAD, BACK INTO HAMLIN STREET, TURN RIGHT INTO SCOTTS STREET (OFF-LOAD & PICK UP PASSENGERS), BACK INTO HAMLIN STREET, INTO BUS & TAXI TERMINAL AND RETURN VIA THE SAME ROUTE IN REVERSE.
- 7.1.1.9. SANDTON MAIN TAXI RANK @ 5TH STREET (Origin), BELLE OMBRE BUS AND TAXI TERMINUS (Destination) -GPCOJATA0311(1001KU1001KK10051472)FROM SANDTON MAIN TAXI RANK AT 5TH STREET, INTO KATHRINE STREET TURN RIGHT INTO MARLBORO DRIVE, TURN LEFT INTO N1 NORTH PROCEED INTO POTGIETER STREET, INTO BELLE OMBRE TAXI AND BUS AND TERMINALS.

RETURN JOURNEY : INTO SCHUBART AND INTO N1 NO SOUTH, TURN LEFT INTO ROODEPOORT HIGHWAY, TURN LEFT INTO RIVONIA OFF-RAMP INTO RIVONIA ROAD VIA RIVONIA MORNING SIDE , TURN RIGHT INTO SANDTON TAXI RANK.

7.1.1.1 JOHANNESBURG JACK MINCER TAXI RANK (Origin), QUEENS (Parktown Estate) (Destination) -GPCOJATA0341(1001YI135KIH00058476)FROM JOHANNESBURG PARK CENTRAL / JACK MINCER TAXI RANK,

LOAD, TURN RIGHT INTO TWIST STREET, TURN LEFT INTO CLARENDON PLACE, TURN LEFT INTO BOUNDARY ROAD, TURN LEFT INTO RIDGE ROAD, TURN RIGHT INTO YORK STREET, PROCEED INTO JUBILEE STREET, TURN RIGHT INTO QUEENS STREET, PROCEED TO JOHANNESBURG HOSPITAL TAXI RANK, DROP OFF AND LOAD.

RETURN ROUTE

FROM JOHANNEBSURG HOSPITAL TAXI RANK, LOAD, TURN LEFT INTO JUBILEE STREET, PROCEED AND TURN LEFT INTO RIDGE ROAD, TURN RIGHT INTO BOUNDARY ROAD, TURN RIGHT INTO WILLIES ROAD, TURN LEFT INTO CLAIM STREET, TURN RIGHT INTO PLEIN STREET, PROCEED INTO JOHANNESBURG PARK CENTRAL TAXI RANK, DROP OFF AND LOAD.

1) AOGPGP0110421 2) MDENI MHLABUTHINI MZAMA 3 7012165474089	3) 15 NORTH ROAD, DUNKELD WEST, JOHANNESBURG, 2196 ALEXANDRA TAXI ASSOCIATION			
4) not available New OL	5) 1 x 14 (Seating)			
6)	Gazette Number: GPGWR294(NEW APPL) (30 Jun 2017)			

- 7.1.) Proposed List of Routes7.1.1.) Minibus taxi-type service
- 7.1.1.1. ALEXANDRA MAIN TAXI RANK @ 15TH AVENUE (Origin), EASTGATE MAIN TAXI RANK @ THE SHOPPING CENTRE (Destination) - GPCOJATA0336(1001KI1001LD10051473)STARTING FROM ALEXANDRA MAIN TAXI RANK AT 15TH AVENUE TAXI RANK, TURN RIGHT INTO ROOSEVELDT, RIGHT INTO WATT STREET, INTO PAN AFRICA TAXI RANK, LEFT INTO 3RD STREET, RIGHT INTO WATT STREET, LEFT INTO MAIN PRETORIA ROAD, PROCEED TO LOUIS BOTHA AVENUE, LEFT INTO ATHOL AVENUE, PROCEED LEFT INTO FREDERICK STREET. PROCEED INTO FRIEDLAND AVENUE, INTO QUEENS STREET, LEFT INTO CUMBERLAND ROAD, PROCEED INTO BRADFORD ROAD, LEFT INTO EASTGATE TAXI RANK. (OFFLOAD AND PICK-UP PASSENGERS). RETURN INTO CUMBERLAND ROAD, LEFT INTO BEDFORDVIEW SHOPPING COMPLEX, BACK INTO CUMBERLAND ROAD, LEFT INTO KITCHENER AVENUE THROUGH TO MARATHON STREET, RIGHT INTO JULES STREET, TURN LEFT INTO 1ST STREET JOIN MAIN REEF ROAD, LEFT INTO LOWER GERMISTON ROAD, BACK TO MAIN REEF ROAD, USING THE SAME ROUTES UP TO EASTGATE TAXI RANK.

RETURN JOURNEY: USING THE SAME ROUTE TO PAN AFRICA TAXI RANK, LEFT INTO 2ND STREET, PROCEED TO SELBOURNE, LEFT INTO 12TH AVENUE, RIGHT INTO SELBOURNE NORTH, RIGHT INTO 15TH AVENUE, LEFT INTO SELBOURNE, RIGHT INTO 18TH AVENUE VIA EASTBANK, VIA FAR EASTBANK, RIGHT INTO FAR EASTBANK DRIVE, LEFT INTO SA AVENUE, PROCEED TO SA CRESCENT INTO TSUTSUMANI VILLAGE, BACK INTO TAXI RANK @ 15TH AVENUE

7.1.1.2. ALEXANDRA MAIN TAXI RANK @ 15TH AVENUE (Origin), MIDRAND MAIN TAXI RANK @ HALFWAY HOUSE (Destination) - GPCOJATA0337(1001KI1001KN00051475)FROM ALEXANDRA MAIN TAXI RANK @ 15TH AVENUE, RIGHT INTO ROOSEVELDT STREET, RIGHT INTO WATT STREET, INTO PAN AFRICA TAXI RANK, LEFT INTO 3RD STREET, RIGHT INTO WATT STREET, RIGHT INTO PRETORIA MAIN ROAD, VIA KELVIN, LEFT INTO ALLANDALE ROAD, RIGHT INTO PRETORIA MAIN ROAD, RIGHT INTO PRETORIA MAIN STREET AT MIDRAND MAIN TAXI RANK (OFF-LOAD), BACK TO MAIN STREET, RIGHT INTO OLD PRETORIA ROAD, RIGHT INTO GRAND CENTRAL (OFF-LOAD), BACK TO MAIN STREET, RIGHT INTO OLD PRETORIA ROAD, RIGHT INTO GRAND CENTRAL (OFF-LOAD PASSENGERS), BACK TO PRETORIA MAIN ROAD, LEFT INTO COOPERATE PARK, BACK TO MAIN PRETORIA ROAD, INTO COOPERATE PARK NORTH, RETURN TO MAIN PRETORIA ROAD, RIGHT INTO OLIFANTS ROAD, LEFT INTO LEVER ROAD IN NOORDWYK, LEFT INTO VODA WORLD, LEFT INTO LE ROUX AVENUE, PROCEED TO CRESWALD STREET, PROCEED TO MIDWAY SHOPPING CENTRE, PROCEED VORNA VALLEY, BACK TO LEVER ROAD, INTO LE ROUX TO HALFWAY HOUSE MAIN TAXI RANK IN MIDRAND.

RETURN JOURNEY: AS DESCRIBED ABOVE IN REVERSE.

7.1.1.3. ALEXANDRA MAIN TAXI RANK @ 15TH AVENUE (Origin), JOHANNESBURG PARK CENTRAL TAXI RANK/JACK MINCER (Destination) - GPCOJATA0326(1001KI1001KS00051476)FROM ALEXANDRA MAIN TAXI RANK @ 15TH AVENUE, RIGHT INTO ROOSEVELDT, RIGHT INTO WATT STREET INTO PAN AFRICA TAXI RANK, LEFT INTO 3RD STREET, RIGHT INTO WATT STREET, LEFT INTO MAIN PRETORIA ROAD PROCEED INTO LOUIS BOTHA AVENUE VIA BALFOUR SHOPPING CENTRE VIA ORANGE GROVE VIA YEOVILLE PROCEED TO CLAREDON PLACE PROCEED TO KLEIN STREET, LEFT INTO BREE STREET, LEFT INTO TWIST STREET INTO JACK MINCER/PARK CENTRAL TAXI RANK.

RETURN JOURNEY: TURN LEFT INTO TWIST INTO CLAREDON PLACE THEN USE THE SAME ROUTE AS ABOVE.

ALTERNATIVE RETURN JOURNEY:

FROM JACK MINCER, LEFT INTO TWIST, TURN RIGHT INTO CLAREDON PLACE, PROCEED TO LOUIS BOTHA, TURN LEFT INTO HOUGHTON DRIVE, PROCEED TO JOE SLOVO DRIVE, RIGHT INTO N1 SOUTH INTO N1

NORTH, OFF-RAMP INTO GREYSTON DRIVE, TURN RIGHT INTO GREYSTON DRIVE, PROCEED TO RAUTENBACH STREET, LEFT INTO FOX STREET, RIGHT INTO THORA CRESENT, LEFT MAIN PRETORIA ROAD, RIGHT INTO 4TH STREET IN MALBORO, RIGHT INTO 1ST AVENUE, LEFT INTO VASCO DA GAMA, RIGHT INTO 16TH AVENUE, RIGHT INTO SELBOURNE STREET INTO 15 TH AVENUE MAIN TAXI RANK.

7.1.1.4. ALEXANDRA MAIN TAXI RANK @ 15TH AVENUE (Origin), JOHANNESBURG TEMPORARY ALLOCATED TAXI RANK @ CNR ALBERT & DELVERS STREET (Destination) - GPCOJATA0324(1001KI1001L600051484)FROM ALEXANDRA MAIN TAXI RANK AT 15TH AVENUE, RIGHT INTO ROOSEVELDT STREET, RIGHT INTO WATT STREET INTO PAN AFRICA TAXI RANK, LEFT INTO 3RD STREET, RIGHT INTO WATT STREET, LEFT INTO MAIN PRETORIA ROAD, PROCEED TO LOUIS BOTHA AVENUE, PROCEED TO CLARENDON PLACE, PROCEED TO KLEIN STREET, PROCEED INTO VON WILLIEGH STREET, LEFT INTO JOHANNESBURG TEMPOARY ALLOCATED TAXI RANK @ CORNER OF ALBERT AND DELVERS STREET).

RETURN JOURNEY, WITH THE SAME ROUTE UP TO PAN AFRICA TAXI RANK, LEFT INTO 2ND STREET, PROCEED T0 SELBOURNE STREET, LEFT INTO 12TH AVENUE, RIGHT INTO SELBOURNE NORTH, RIGHT INTO 15TH AVENUE, LEFT INTO SELBOURNE, RIGHT INTO 18TH AVENUE, LEFT INTO ROOSEVELDT VIA EASTBANK, FAR EASTBANK, RIGHT INTO FAR EASTBANK DRIVE, LEFT INTO SOUTH AFRICA CRESCENT IN TSUTSUMANI VILLAGE, BACK USING SAME ROUTE TO 15TH AVENUE TAXI RANK.

7.1.1.5. ALEXANDRA MAIN TAXI RANK @ 15TH AVENUE (Origin), SANDTON MAIN TAXI RANK @ 5TH STREET (Destination) - GPCOJATA0331(1001KI1001KU00051436)FROM ALEXANDRA MAIN TAXI RANK @ 15TH AVENUE, TURN RIGHT INTO ROOSEVELDT, RIGHT INTO WATT STREET, INTO PAN AFRICA TAXI RANK, LEFT INTO 3RD STREET, TURN RIGHT INTO WATT STREET, LEFT INTO MAIN PRETORIA ROAD, TURN RIGHT ARKWRITE ROAD, PROCEED TO GRAYSTON DRIVE, TURN LEFT INTO KATHERINE STREET, TURN RIGHT INTO 5TH STREET TAXI RANK, LEFT INTO RIVONIA ROAD, TURN LEFT INTO WEST STREET, LEFT INTO GRAYSTON DRIVE, TURN RIGHT INTO 11TH AVENUE IN BENMORE, PROCEED INTO PARKMORE BUS TAXI TERMINALS, PROCEED TO PARKMORE GARDEN, TURN RIGHT INTO OLYMPIA AVENUE, PROCEED INTO CALORAIN DRIVE, TURN LEFT INTO BALLYCLARE DRIVE, RIGHT INTO RIVER CLUB SHOPPING CEBTRE, BACK INTO COLORANE DRIVE, LEFT INTO SUMMIT DRIVE, INTO BRYANSTON, TURN RIGHT INTO RIVERSIDE SHOPPING CENTRE, BACK INTO BRYNSTON DRIVE, INTO BRYNSTON SHOPPING CENTRE, BACK INTO BRYSTON DRIVE, INTO SUMMIT DIVE, INTO MORNING SIDE SHOPPING CENTRE, LEFT INTO RIVONIA ROAD VI AMORNING SIDE MANOR, INO RIVONIA BOULEVARD, BACK TO RIVONIA ROAD, LEFT INTO 12TH AVENUE, INTO PETERVALE SHOPPING CETRE, BACK INTO RIVONIA ROAD, LEFT INTO WITKOPEN ROAD, TURN RIGHT INTO PAULSHOF, BACK INTO WITKOPEN ROAD, TURN LEFT IN WILLIAM NICOL INOT MONTECASINO BOULEVARD, BACK IN WILLIAM NICOL DRIVE, VIA SLOWNS SHOPPING CENTER, BACK INTO WILLIAM NICOL, LEFT INTO KING FISHER STREET, PROCEED INTO DOUGLAS SHOPPING CENTRE, BACK INTO WILLIAM NICOL, LEFT INTO FOURWAY SHOPPING CENTRE, BACK INTO WILLIAM NICOL VIA FOURWAYS GARDEN VIA LONEHILL SHOPPING CENTRE, BACK INTO MAIN ROAD, LEFT INTO WITKOPEN, LEFT INTO SUNNINGHILL BUSINESS PARK, TURN BACK WITH NANYUKA STREET INTO BOWLING STREET INTO GALOR MANOR, INTO GALOR MANOR SHOPPING CENTRE, LEFT INTO KELVIN DRIVE, INTO WOODMEAD SHOPPING CENTRE, LEFT INTO MAIN PRETORIA ROAD, INTO GIBSON DRIVE, INTO BARKLEY SHOPPING CENTRE, INTO KELVIN SHOPPING CENTRE, BACK INTO MAIN PRETORIA, INTO WOODLANDS DRIVE, LEFT INTO BOWLING STREET, INTO KRAMERVILLE CBD AREA, INTO CATHRINE STREET, **RIGHT INTO 5TH STREET TAXI RANK**

RETURN WITH THE SAME ROUTE AS ABOVE IN REVERSE

- 7.1.1.6. JOHANNESBURG JACK MINCER TAXI RANK (Origin), Cresta Mall (Beyers Naude Street) (Destination) -GPCOJ(ATA)0348(1001YI1000EL00123462)FROM 15TH AVENUE TAXI RANK, LOAD, PROCEED INTO ROOSEVELT STREET, PROCEED INTO WATT STREET, PROCEED INTO PAN AFRICA TAXI RANK, PROCEED INTO OLD MAIN PRETORIA ROAD, PROCEED INTO LOUIS BOTHA AVENUE, TURN RIGHT INTO CORLETT DRIVE, TURN LEFT INTO OXFORD ROAD, TURN RIGHT INTO JILICOE DRIVE, TURN LEFT INTO JAN SMUTS AVENUE, TURN RIGHT INTO 7TH AVENUE, PROCEED PASS PARKHURST INTO TANA ROAD, TURN RIGHT INTO LINDEN ROAD, PROCEED INTO 3RD AVENUE, PROCEED AND PASS LINDEN, PROCEED INTO REPUBLIC ROAD, TURN LEFT INTO CRESTA SHOPPING CENTER PARKING AND RETURN
- 7.1.1.7. ALEXANDRA MAIN TAXI RANK @ 15TH AVENUE (Origin), DOORNFONEIN BUS AND TAXI TERMINALS (RANK) (Destination) - GPCOJATA0314(1001KI1001KX00051488)FROM ALEXANDRA MAIN TAXI RANK AT 15TH AVENUE, TURN RIGHT INTO ROOSEVELDT, RIGHT INTO WATT STREET, PROCEED TO PAN AFRICA TAXI RANK TURN LEFT INTO 3RD STREET, TURN RIGHT INTO WATT STREET, TURN LEFT INTO MAIN PRETORIA ROAD PROCEED INTO LOUIS BOTHA AVENUE, TURN LEFT INTO JOE SLOVO DRIVE, LEFT INTO ST ANDREWS STREET, TURN RIGHT INTO BUS AND TAXI TERMINALS IN DOORFONTEIN.

RETURN JOURNEY: TURN RIGHT INTO CHARLES STREET, BACK INTO JOE SLOVO, RETURN JOUNEY AS DESCRIBED ABOVE IN REVERSE.

7.1.1.8. ALEXANDRA MAIN TAXI RANK @ 15TH AVENUE (Origin), SANDRINGHAM MAIN TAXI RANK (Destination) -GPCOJATA0312(1001KI1001KV00051489)FROM ALEXANDRA MAIN TAXI RANK AT 15TH AVENUE, TURN RIGHT INTO ROOSEVELDT, RIGHT INTO WATT STREET, TURN RIGHT INTO PAN AFRICA TAXI RANK, TURN RIGHT INTO 2ND STREET,TURN LEFT INTO JOHANNESBURG ROAD, PROCEED TO PRETORIA ROAD, LEFT INTO MODDERFONTEIN ROAD, PROCEED INTO GEORGE AVENUE, LEFT INTO ANNE STREET, INTO THE SANDRINGHAM MAIN TAXI RANK.

RETURN JOURNEY: SAME AS ROUTE VERIFIED BY KHUTHELE! (* TO BE COPIED AND PASTE)

7.1.1.9. ALEXANDRA MAIN TAXI RANK @ 15TH AVENUE (Origin), KILLARNEY TEMPORARY ALLOCATED TAXI RANK @KILLARNEY AVENUE AND 3RD STREET (Destination) - GPCOJATA0315(1001KI1001KY00051492)FROM ALEXANDRA MAIN TAXI RANK AT 15TH AVENUE, TURN RIGHT INTO ROOSEVELDT, RIGHT INTO WATT STREET, INTO PAN AFRICA TAXI RANK, LEFT INTO 3RD STREET, RIGHT INTO WATT STREET, LEFT INTO MAIN PRETORIA ROAD, PROCEED TO LOUIS BOTHA AVENUE, RIGHT INTO CORLETT DRIVE, LEFT INTO SCOTT STREET, PROCEED TO ATHOL OAKLANDS STREET, RIGHT INTO KRUGER STREEET, RIGHT INTO 17TH STREET, LEFT INTO CENTRE STREET, RIGHT INTO RIVIERA ROAD, LEFT INTO KILLARNEY AVENUE, INTO 3RD STREET AVENUE TAXI RANK.

RETURN JOURNEY: INTO 3TH STREET, INTO KILLARNEY AVENUE INTO 5TH STREET, BECOMES THE SAME AS ABOVE UP TO PAN AFRICA TAXI RANK. OFF-LOAD PASSENGERS THEN TURN LEFT IN 2ND STREET, RIGHT INTO SELBOURNE, LEFT INTO 12TH AVENUE, RIGHT INTO SELBOURNE NORTH, RIGHT INTO 15TH AVENUE, LEFT INTO SELBOURNE, RIGHT INTO 18TH AVENUE, LEFT INTO ROOSEVELDT, RIGHT INTO FAR EASTBANK DRIVE, LEFT INTO SA AVENUE, RIGHT INTO SA CRESCENT INTO TSUTSUNAMI VILLAGE AND RETURN TO 15TH AVENUE TAXI RANK.

AOGPGP0110454 2) MO NKOMO 7610065394081
 3
 4) not available New OL

4) 1106)

 61-19 AVE, ALEXANDRA T-SHIP, JOHANNESBURG, 2001 ALEXANDRA TAXI ASSOCIATION
 1 x 14 (Seating)
 Gazette Number: GPGWR294(NEW APPL) (30 Jun 2017)

7.1.) Proposed List of Routes

- 7.1.1.) Minibus taxi-type service
- 7.1.1.1. JOHANNESBURG JACK MINCER TAXI RANK (Origin), Cresta Mall (Beyers Naude Street) (Destination) -GPCOJ(ATA)0348(1001YI1000EL00123462)FROM 15TH AVENUE TAXI RANK, LOAD, PROCEED INTO ROOSEVELT STREET, PROCEED INTO WATT STREET, PROCEED INTO PAN AFRICA TAXI RANK, PROCEED INTO OLD MAIN PRETORIA ROAD, PROCEED INTO LOUIS BOTHA AVENUE, TURN RIGHT INTO CORLETT DRIVE, TURN LEFT INTO OXFORD ROAD, TURN RIGHT INTO JILICOE DRIVE, TURN LEFT INTO JAN SMUTS AVENUE, TURN RIGHT INTO 7TH AVENUE, PROCEED PASS PARKHURST INTO TANA ROAD, TURN RIGHT INTO LINDEN ROAD, PROCEED INTO 3RD AVENUE, PROCEED AND PASS LINDEN, PROCEED INTO REPUBLIC ROAD, TURN LEFT INTO CRESTA SHOPPING CENTER PARKING AND RETURN
- 7.1.1.2. ALEXANDRA MAIN TAXI RANK @ 15TH AVENUE (Origin), KILLARNEY TEMPORARY ALLOCATED TAXI RANK @KILLARNEY AVENUE AND 3RD STREET (Destination) - GPCOJATA0315(1001KI1001KY00051492)FROM ALEXANDRA MAIN TAXI RANK AT 15TH AVENUE, TURN RIGHT INTO ROOSEVELDT, RIGHT INTO WATT STREET, INTO PAN AFRICA TAXI RANK, LEFT INTO 3RD STREET, RIGHT INTO WATT STREET, LEFT INTO MAIN PRETORIA ROAD, PROCEED TO LOUIS BOTHA AVENUE, RIGHT INTO CORLETT DRIVE, LEFT INTO SCOTT STREET, PROCEED TO ATHOL OAKLANDS STREET, RIGHT INTO KRUGER STREEET, RIGHT INTO 17TH STREET, LEFT INTO CENTRE STREET, RIGHT INTO RIVIERA ROAD, LEFT INTO KILLARNEY AVENUE, INTO 3RD STREET AVENUE TAXI RANK.

RETURN JOURNEY: INTO 3TH STREET, INTO KILLARNEY AVENUE INTO 5TH STREET, BECOMES THE SAME AS ABOVE UP TO PAN AFRICA TAXI RANK. OFF-LOAD PASSENGERS THEN TURN LEFT IN 2ND STREET, RIGHT INTO SELBOURNE, LEFT INTO 12TH AVENUE, RIGHT INTO SELBOURNE NORTH, RIGHT INTO 15TH AVENUE, LEFT INTO SELBOURNE, RIGHT INTO 18TH AVENUE, LEFT INTO ROOSEVELDT, RIGHT INTO FAR EASTBANK DRIVE, LEFT INTO SA AVENUE, RIGHT INTO SA CRESCENT INTO TSUTSUNAMI VILLAGE AND RETURN TO 15TH AVENUE TAXI RANK.

7.1.1.3. ALEXANDRA MAIN TAXI RANK @ 15TH AVENUE (Origin), ALEXANDRA LOCAL OPERATIONS (Destination) -GPCOJATA0327(1001KI1001L900051483)FROM ALEXANDRA MAIN TAXI RANK AT 15TH AVENUE ALEXANDRA VIA THE FOLLOWING ROUTES TO PAN AFRICA: SELBOURNE STREET, INTO JOE NHLANHLA STREET, VASCO DA GAM, MALBORO, ROOSEVELT, EASTBANK, TSUTSUMANI VILLAGE AND LONDON ROAD, AND BACK INTO THE RANK AT 15TH AVENUE RANK, IN REVERSE. 7.1.1.4. ALEXANDRA MAIN TAXI RANK @ 15TH AVENUE (Origin), RANDBURG MAIN TAXI RANK @ HOMESTEAD AND HENDRICK VERWOERD DRIVE (Destination) - GPCOJATA0330(1001KI1001LA00051474)FROM 15TH AVENUE TAXI RANK, TURN RIGHT INTO ROOSEVELT, TURN RIGHT WATT STREET, INTO PAN AFRICA TAXI RANK, LEFT INTO 3RD STREET, RIGHT INTO WATT, LEFT INTO MAIN PRETORIA ROAD, TURN RIGHT ARKWRIGHT ROAD, PROCEED INTO KATHRINE STREET, PROCEED TO GRAYSTON DRIVE, TURN RIGHT INTO SANDTON DRIVE, TURN RIGHT INTO WILLIAM NICO, TURN LEFT REPUBLIC ROAD, TURN RIGHT JAN SMUTS AVENUE, LEFT INTO RANDBURG MALL TAXI RANK(OFF-LOAD & PICK- UP), LEFT INTO JAN SMUTS AVENUE, RIGHT INTO HENDRICK VERWOERD DRIVE, LEFT INTO HOMESTEAD TAXI RANK

RETURN: TURN LEFT INTO HENDRIK VERWORED DRIVE, RIGHT INTO PETER PLACE, LEFT INTO THE SHOPPING CENTER, RETURN TO HENDRIK VERWOERD DRIVE, LEFT INTO JAN SMUTS, RIGHT INTO RANBURG MALL TAXI RANK, PICK-UP, TRAVEL BACK WITH THE SAME ROUTE AS ABOVE.

7.1.1.5. ALEXANDRA MAIN TAXI RANK @ 15TH AVENUE (Origin), MIDRAND MAIN TAXI RANK @ HALFWAY HOUSE (Destination) - GPCOJATA0337(1001KI1001KN00051475)FROM ALEXANDRA MAIN TAXI RANK @ 15TH AVENUE, RIGHT INTO ROOSEVELDT STREET, RIGHT INTO WATT STREET, INTO PAN AFRICA TAXI RANK, LEFT INTO 3RD STREET, RIGHT INTO WATT STREET, RIGHT INTO PRETORIA MAIN ROAD, VIA KELVIN, LEFT INTO ALLANDALE ROAD, RIGHT INTO PRETORIA MAIN ROAD, RIGHT INTO PRETORIA MAIN STREET AT MIDRAND MAIN TAXI RANK (OFF-LOAD), BACK TO MAIN STREET, RIGHT INTO OLD PRETORIA ROAD, RIGHT INTO GRAND CENTRAL (OFF-LOAD), BACK TO MAIN STREET, RIGHT INTO OLD PRETORIA ROAD, RIGHT INTO GRAND CENTRAL (OFF-LOAD, INTO COOPERATE, RIGHT INTO OLD PRETORIA ROAD, RIGHT INTO GRAND CENTRAL OFF-LOAD, INTO COOPERATE PARK NORTH, RETURN TO MAIN PRETORIA ROAD, RIGHT INTO OLIFANTS ROAD, LEFT INTO LEVER ROAD IN NOORDWYK, LEFT INTO VODA WORLD, LEFT INTO LE ROUX AVENUE, PROCEED TO CRESWALD STREET, PROCEED TO MIDWAY SHOPPING CENTRE, PROCEED VORNA VALLEY, BACK TO LEVER ROAD, INTO LE ROUX TO HALFWAY HOUSE MAIN TAXI RANK IN MIDRAND.

RETURN JOURNEY: AS DESCRIBED ABOVE IN REVERSE.

- 7.1.1.6. ALEXANDRA MAIN TAXI RANK @ 15TH AVENUE (Origin), CRADOCK MAIN TAXI RANK IN ROSEBANK (Destination) - GPCOJATA0320(1001KI1001L200051480)FROM ALEXANDRA MAIN TAXI RANK AT 15TH AVENUE, TURN RIGHT INTO ROOSEVELDT, RIGHT INTO WATT STREET, INTO PAN AFRICA TAXI RANK, LEFT INTO 3RD STREET, RIGHT INTO WATT STREET, LEFT INTO MAIN PRETORIA STREET, PROCEED IN LOUIS BOTHA AVENUE, RIGHT INTO CORLETTE DRIVE, LEFT INTO OXFORD ROAD, RIGHT INTO JELLICO STREET, LEFT INTO JAN SMUTS AVENUE, LEFT INTO BOLTON DRIVE, LEFT INTO OXFORD ROAD, TURN LEFT INTO BIERMAN ROAD, RIGHT INTO CRADOCK TAXI RANK IN ROSEBANK AND RETURN SAME ROUTE IN REVERSE.
- 7.1.1.7. ALEXANDRA MAIN TAXI RANK @ 15TH AVENUE (Origin), SANDTON MAIN TAXI RANK @ 5TH STREET (Destination) - GPCOJATA0331(1001KI1001KU00051436)FROM ALEXANDRA MAIN TAXI RANK @ 15TH AVENUE, TURN RIGHT INTO ROOSEVELDT, RIGHT INTO WATT STREET, INTO PAN AFRICA TAXI RANK, LEFT INTO 3RD STREET, TURN RIGHT INTO WATT STREET, LEFT INTO MAIN PRETORIA ROAD, TURN RIGHT ARKWRITE ROAD, PROCEED TO GRAYSTON DRIVE, TURN LEFT INTO KATHERINE STREET, TURN RIGHT INTO 5TH STREET TAXI RANK, LEFT INTO RIVONIA ROAD, TURN LEFT INTO WEST STREET, LEFT INTO GRAYSTON DRIVE, TURN RIGHT INTO 11TH AVENUE IN BENMORE, PROCEED INTO PARKMORE BUS TAXI TERMINALS, PROCEED TO PARKMORE GARDEN, TURN RIGHT INTO OLYMPIA AVENUE, PROCEED INTO CALORAIN DRIVE, TURN LEFT INTO BALLYCLARE DRIVE, RIGHT INTO RIVER CLUB SHOPPING CEBTRE, BACK INTO COLORANE DRIVE, LEFT INTO SUMMIT DRIVE, INTO BRYANSTON, TURN RIGHT INTO RIVERSIDE SHOPPING CENTRE, BACK INTO BRYNSTON DRIVE, INTO BRYNSTON SHOPPING CENTRE, BACK INTO BRYSTON DRIVE, INTO SUMMIT DIVE, INTO MORNING SIDE SHOPPING CENTRE, LEFT INTO RIVONIA ROAD VI AMORNING SIDE MANOR, INO RIVONIA BOULEVARD, BACK TO RIVONIA ROAD, LEFT INTO 12TH AVENUE, INTO PETERVALE SHOPPING CETRE, BACK INTO RIVONIA ROAD, LEFT INTO WITKOPEN ROAD, TURN RIGHT INTO PAULSHOF, BACK INTO WITKOPEN ROAD, TURN LEFT IN WILLIAM NICOL INOT MONTECASINO BOULEVARD, BACK IN WILLIAM NICOL DRIVE, VIA SLOWNS SHOPPING CENTER, BACK INTO WILLIAM NICOL, LEFT INTO KING FISHER STREET, PROCEED INTO DOUGLAS SHOPPING CENTRE, BACK INTO WILLIAM NICOL, LEFT INTO FOURWAY SHOPPING CENTRE, BACK INTO WILLIAM NICOL VIA FOURWAYS GARDEN VIA LONEHILL SHOPPING CENTRE, BACK INTO MAIN ROAD, LEFT INTO WITKOPEN, LEFT INTO SUNNINGHILL BUSINESS PARK, TURN BACK WITH NANYUKA STREET INTO BOWLING STREET INTO GALOR MANOR, INTO GALOR MANOR SHOPPING CENTRE, LEFT INTO KELVIN DRIVE, INTO WOODMEAD SHOPPING CENTRE, LEFT INTO MAIN PRETORIA ROAD, INTO GIBSON DRIVE, INTO BARKLEY SHOPPING CENTRE, INTO KELVIN SHOPPING CENTRE, BACK INTO MAIN PRETORIA, INTO WOODLANDS DRIVE, LEFT INTO BOWLING STREET, INTO KRAMERVILLE CBD AREA, INTO CATHRINE STREET, **RIGHT INTO 5TH STREET TAXI RANK**

RETURN WITH THE SAME ROUTE AS ABOVE IN REVERSE

- 1) AOGPGP0110459 2) NW MUNYADZIWA 5307095668087 2
- 4) not available New OL
- 6)

JOHANNESBURG, 2090 ALEXANDRA TAXI ASSOCIATION

3) 24 PARKWOOD STR. GRESS WOLD.

5) 1 x 13 (Seating)

Gazette Number: GPGWR294(NEW APPL) (30 Jun 2017)

- 7.1.) Proposed List of Routes
- 7.1.1.) Minibus taxi-type service
- 7.1.1.1. JOHANNESBURG PARK CENTRAL TAXI RANK/JACK MINCER (Origin), LIMBRO PARK BUSINESS CENTRE TEMPORARY ALLOCATED TAXI RANK (Destination) - GPCOJATA0332(1001KS1001KW00051456)FROM JCK MINCER PARK CENTRAL TAXI RANK, TURN LEFT INTO TWIST, TURN RIGHT INTO CLARANDON PLACE, PROCEED INTO LOUI BOTHA AVE, TURN RIGHT INTO HATHON STREET, TURNLEFT INTO JOSEPH STREET, TURN RIGHT INTO ATHOL, TURN LEFT INTO JHB ROAD, TURN LEFT MODDERFONTEIN ROAD, TURN LEFT WORDSWORTH STREET, TURN RIGHT INTO SHAKESPEAR STREET,
- 7.1.1.2. JOHANNESBURG PARK CENTRAL TAXI RANK/JACK MINCER (Origin), LIMBRO PARK BUSINESS CENTRE TEMPORARY ALLOCATED TAXI RANK (Destination) - GPCOJATA0313(1001KS1001KW00051462)FROM JOHANNESBURG PARK CENTRAL TAXI RANK, TURN RIGHT INTO TWIST, CLAREDON PLACE, LOUIS BOTHA AVENUE, RIGHT INTO DUNNATOR, HATHORN, LEFT VILJOEN, JOSEPH AVENUE, ATHOL, JOHANESSBURG ROAD. LEFT INTO 2ND STREET, CORLET DRIVE, VAN DER LINDE, CANNING ROAD, MAIN ROAD, SHAKESPEARE ROAD, RIGHT VICTORIA ROAD, LEFT INTO SHERDIDAN ROAD, RIGHT INTO LONDON ROAD, LEFT INTO 1ST ROAD, LEFT INTO 2ND AVENUE, RIGHT INTO 3RD ROAD, LEFT INTO MALBORO ROAD, RIGHT INTO LIMBRO PARK BUSINESS CENTRE TEMPORARY ALLOCATED TAXI RANK AND RETURN WITH THE SAME ROUTE IN REVERSE.
- 7.1.1.3. JOHANNESBURG PARK CENTRAL TAXI RANK/JACK MINCER (Origin), NORWOOD BUS AND TAXI TERMINAL AT ATHOL AND HAMLIN STREET (Destination) - GPCOJATA0321(1001KS1001L300051464)FROM JOHANNESBURG PARK CENTRAL TAXI RANK/ JACK MINCER TAXI RANK, LEFT INTO TWIST STREET, INTO CLAREDON PLACE, LOUIS BOTHA, TURN LEFT INTO OSBORN DRIVE, TURN RIGHT INTO GRANT AVENUE, PROCEED INTO 6TH AVENUE, TURN RIGHT INTO NORWOOD SHOPPING CENTRE, BACK INTO 6TH AVENUE, TURN RIGHT INTO HAMLIN EXTENSION, TURN INTO BUS AND TAXI TERMINAL AT ATHOL ROAD, BACK INTO HAMLIN STREET, TURN RIGHT INTO SCOTTS STREET (OFF-LOAD & PICK UP PASSENGERS), BACK INTO HAMLIN STREET, INTO BUS & TAXI TERMINAL AND RETURN VIA THE SAME ROUTE IN REVERSE.
- 7.1.1.4. ALEXANDRA MAIN TAXI RANK @ 15TH AVENUE (Origin), NATALSPRUIT HOSPITAL TAXI RANK IN KATLEHONG (Destination) - GPCOJATA0323(1001KI1001L510051478)FROM ALEXANDRA MAIN TAXI RANK @ 15TH AVENUE, TURN RIGHT INTO ROOSEVELT, TURN RIGHT INTO WATT STREET, TURN LEFT INTO 2ND STREET, TURN INTO PAN AFRICA TAXI RANK, TURN LEFT INTO LONDON ROAD, TURN RIGHT INTO CANNING ROAD, INTO MAIN ROAD THEN PROCEED TO WORDSWORTH ROAD, TURN LEFT INTO MODDERFONTEIN ROAD, LEFT INTO N3, LEFT INTO R103, INTO REEF ROAD, INTO MASAKHANE STREET, INTO KGOTSO STREET, RIGHT INTO NATALSPRUIT TAXI RANK IN KATLEHONG.

RETURN JOURNEY: FROM KATLEHONG WITH THE SAME ROUTE UP TO PAN AFRICA TAXI RANK, LEFT INTO SECOND STREET, RIGHT INTO SELBOURNE STREET, LEFT INTO 12TH AVENUE, RIGHT INTO SELBOURNE NORTH, RIGHT INTO 15TH AVENUE, LEFT INTO SELBOURNE, RIGHT INTO 18TH AVENUE, LEFT INTO ROOSEVELDT VIA FAR EASTBANK, RIGHT INTO FAR EASTBANK DRIVE, LEFT INTO AFRICA STREET, INTO SOUTH AFIRICA CRESCENT INTO TSUTSUMANI VILLAGE AND RETURN TO 15TH AVENUE TAXI RANK.

7.1.1.5. ALEXANDRA MAIN TAXI RANK @ 15TH AVENUE (Origin), JOHANNESBURG PARK CENTRAL TAXI RANK/JACK MINCER (Destination) - GPCOJATA0326(1001KI1001KS00051476)FROM ALEXANDRA MAIN TAXI RANK @ 15TH AVENUE, RIGHT INTO ROOSEVELDT, RIGHT INTO WATT STREET INTO PAN AFRICA TAXI RANK, LEFT INTO 3RD STREET, RIGHT INTO WATT STREET, LEFT INTO MAIN PRETORIA ROAD PROCEED INTO LOUIS BOTHA AVENUE VIA BALFOUR SHOPPING CENTRE VIA ORANGE GROVE VIA YEOVILLE PROCEED TO CLAREDON PLACE PROCEED TO KLEIN STREET, LEFT INTO BREE STREET, LEFT INTO TWIST STREET INTO JACK MINCER/PARK CENTRAL TAXI RANK.

RETURN JOURNEY: TURN LEFT INTO TWIST INTO CLAREDON PLACE THEN USE THE SAME ROUTE AS ABOVE.

ALTERNATIVE RETURN JOURNEY:

FROM JACK MINCER, LEFT INTO TWIST, TURN RIGHT INTO CLAREDON PLACE, PROCEED TO LOUIS BOTHA, TURN LEFT INTO HOUGHTON DRIVE, PROCEED TO JOE SLOVO DRIVE, RIGHT INTO N1 SOUTH INTO N1 NORTH, OFF-RAMP INTO GREYSTON DRIVE, TURN RIGHT INTO GREYSTON DRIVE, PROCEED TO RAUTENBACH STREET, LEFT INTO FOX STREET, RIGHT INTO THORA CRESENT, LEFT MAIN PRETORIA ROAD,

RIGHT INTO 4TH STREET IN MALBORO, RIGHT INTO 1ST AVENUE, LEFT INTO VASCO DA GAMA, RIGHT INTO 16TH AVENUE, RIGHT INTO SELBOURNE STREET INTO 15 TH AVENUE MAIN TAXI RANK.

- 7.1.1.6. ALEXANDRA MAIN TAXI RANK @ 15TH AVENUE (Origin), ALEXANDRA LOCAL OPERATIONS (Destination) -GPCOJATA0327(1001KI1001L900051483)FROM ALEXANDRA MAIN TAXI RANK AT 15TH AVENUE ALEXANDRA VIA THE FOLLOWING ROUTES TO PAN AFRICA: SELBOURNE STREET, INTO JOE NHLANHLA STREET, VASCO DA GAM, MALBORO, ROOSEVELT, EASTBANK, TSUTSUMANI VILLAGE AND LONDON ROAD, AND BACK INTO THE RANK AT 15TH AVENUE RANK, IN REVERSE.
- 7.1.1.7. ALEXANDRA MAIN TAXI RANK @ 15TH AVENUE (Origin), JOHANNESBURG TEMPORARY ALLOCATED TAXI RANK @ CNR ALBERT & DELVERS STREET (Destination) - GPCOJATA0324(1001KI1001L600051484)FROM ALEXANDRA MAIN TAXI RANK AT 15TH AVENUE, RIGHT INTO ROOSEVELDT STREET, RIGHT INTO WATT STREET INTO PAN AFRICA TAXI RANK, LEFT INTO 3RD STREET, RIGHT INTO WATT STREET, LEFT INTO MAIN PRETORIA ROAD, PROCEED TO LOUIS BOTHA AVENUE, PROCEED TO CLARENDON PLACE, PROCEED TO KLEIN STREET, PROCEED INTO VON WILLIEGH STREET, LEFT INTO JOHANNESBURG TEMPOARY ALLOCATED TAXI RANK @ CORNER OF ALBERT AND DELVERS STREET).

RETURN JOURNEY, WITH THE SAME ROUTE UP TO PAN AFRICA TAXI RANK, LEFT INTO 2ND STREET, PROCEED T0 SELBOURNE STREET, LEFT INTO 12TH AVENUE, RIGHT INTO SELBOURNE NORTH, RIGHT INTO 15TH AVENUE, LEFT INTO SELBOURNE, RIGHT INTO 18TH AVENUE, LEFT INTO ROOSEVELDT VIA EASTBANK, FAR EASTBANK, RIGHT INTO FAR EASTBANK DRIVE, LEFT INTO SOUTH AFRICA CRESCENT IN TSUTSUMANI VILLAGE, BACK USING SAME ROUTE TO 15TH AVENUE TAXI RANK.

7.1.1.8. ALEXANDRA MAIN TAXI RANK @ 15TH AVENUE (Origin), DOORNFONEIN BUS AND TAXI TERMINALS (RANK) (Destination) - GPCOJATA0314(1001KI1001KX00051488)FROM ALEXANDRA MAIN TAXI RANK AT 15TH AVENUE, TURN RIGHT INTO ROOSEVELDT, RIGHT INTO WATT STREET, PROCEED TO PAN AFRICA TAXI RANK TURN LEFT INTO 3RD STREET, TURN RIGHT INTO WATT STREET, TURN LEFT INTO MAIN PRETORIA ROAD PROCEED INTO LOUIS BOTHA AVENUE, TURN LEFT INTO JOE SLOVO DRIVE, LEFT INTO ST ANDREWS STREET, TURN RIGHT INTO BUS AND TAXI TERMINALS IN DOORFONTEIN.

RETURN JOURNEY: TURN RIGHT INTO CHARLES STREET, BACK INTO JOE SLOVO, RETURN JOUNEY AS DESCRIBED ABOVE IN REVERSE.

7.1.1.9. JOHANNESBURG JACK MINCER TAXI RANK (Origin), QUEENS (Parktown Estate) (Destination) -GPCOJATA0341(1001YI135KIH00058476)FROM JOHANNESBURG PARK CENTRAL / JACK MINCER TAXI RANK, LOAD, TURN RIGHT INTO TWIST STREET, TURN LEFT INTO CLARENDON PLACE, TURN LEFT INTO BOUNDARY ROAD, TURN LEFT INTO RIDGE ROAD, TURN RIGHT INTO YORK STREET, PROCEED INTO JUBILEE STREET, TURN RIGHT INTO QUEENS STREET, PROCEED TO JOHANNESBURG HOSPITAL TAXI RANK, DROP OFF AND LOAD.

RETURN ROUTE

FROM JOHANNEBSURG HOSPITAL TAXI RANK, LOAD, TURN LEFT INTO JUBILEE STREET, PROCEED AND TURN LEFT INTO RIDGE ROAD, TURN RIGHT INTO BOUNDARY ROAD, TURN RIGHT INTO WILLIES ROAD, TURN LEFT INTO CLAIM STREET, TURN RIGHT INTO PLEIN STREET, PROCEED INTO JOHANNESBURG PARK CENTRAL TAXI RANK, DROP OFF AND LOAD.

1) AOGPGP0110460 2) NW MUNYADZIWA 5307095668087 1	3) 24 PARKWOOD STR, GRESS WOLD, JOHANNESBURG, 2090 ALEXANDRA TAXI ASSOCIATION
4) not available New OL6)	5) 1 x 14 (Seating) Gazette Number: GPGWR294(NEW APPL) (30 Jun 2017)

7.1.) Proposed List of Routes

7.1.1.) Minibus taxi-type service

7.1.1.1. JOHANNESBURG JACK MINCER TAXI RANK (Origin), Cresta Mall (Beyers Naude Street) (Destination) -GPCOJ(ATA)0348(1001YI1000EL00123462)FROM 15TH AVENUE TAXI RANK, LOAD, PROCEED INTO ROOSEVELT STREET, PROCEED INTO WATT STREET, PROCEED INTO PAN AFRICA TAXI RANK, PROCEED INTO OLD MAIN PRETORIA ROAD, PROCEED INTO LOUIS BOTHA AVENUE, TURN RIGHT INTO CORLETT DRIVE, TURN LEFT INTO OXFORD ROAD, TURN RIGHT INTO JILICOE DRIVE, TURN LEFT INTO JAN SMUTS AVENUE, TURN RIGHT INTO 7TH AVENUE, PROCEED PASS PARKHURST INTO TANA ROAD, TURN RIGHT INTO LINDEN ROAD, PROCEED INTO 3RD AVENUE, PROCEED AND PASS LINDEN, PROCEED INTO REPUBLIC ROAD, TURN LEFT INTO CRESTA SHOPPING CENTER PARKING AND RETURN

7.1.1.2. ALEXANDRA MAIN TAXI RANK @ 15TH AVENUE (Origin), KILLARNEY TEMPORARY ALLOCATED TAXI RANK @KILLARNEY AVENUE AND 3RD STREET (Destination) - GPCOJATA0315(1001KI1001KY00051492)FROM ALEXANDRA MAIN TAXI RANK AT 15TH AVENUE, TURN RIGHT INTO ROOSEVELDT, RIGHT INTO WATT STREET, INTO PAN AFRICA TAXI RANK, LEFT INTO 3RD STREET, RIGHT INTO WATT STREET, LEFT INTO MAIN PRETORIA ROAD, PROCEED TO LOUIS BOTHA AVENUE, RIGHT INTO CORLETT DRIVE, LEFT INTO SCOTT STREET, PROCEED TO ATHOL OAKLANDS STREET, RIGHT INTO KRUGER STREEET, RIGHT INTO 17TH STREET, LEFT INTO CENTRE STREET, RIGHT INTO RIVIERA ROAD, LEFT INTO KILLARNEY AVENUE, INTO 3RD STREET AVENUE TAXI RANK.

RETURN JOURNEY: INTO 3TH STREET, INTO KILLARNEY AVENUE INTO 5TH STREET, BECOMES THE SAME AS ABOVE UP TO PAN AFRICA TAXI RANK. OFF-LOAD PASSENGERS THEN TURN LEFT IN 2ND STREET, RIGHT INTO SELBOURNE, LEFT INTO 12TH AVENUE, RIGHT INTO SELBOURNE NORTH, RIGHT INTO 15TH AVENUE, LEFT INTO SELBOURNE, RIGHT INTO 18TH AVENUE, LEFT INTO ROOSEVELDT, RIGHT INTO FAR EASTBANK DRIVE, LEFT INTO SA AVENUE, RIGHT INTO SA CRESCENT INTO TSUTSUNAMI VILLAGE AND RETURN TO 15TH AVENUE TAXI RANK.

7.1.1.3. ALEXANDRA MAIN TAXI RANK @ 15TH AVENUE (Origin), DOORNFONEIN BUS AND TAXI TERMINALS (RANK) (Destination) - GPCOJATA0314(1001KI1001KX00051488)FROM ALEXANDRA MAIN TAXI RANK AT 15TH AVENUE, TURN RIGHT INTO ROOSEVELDT, RIGHT INTO WATT STREET, PROCEED TO PAN AFRICA TAXI RANK TURN LEFT INTO 3RD STREET, TURN RIGHT INTO WATT STREET, TURN LEFT INTO MAIN PRETORIA ROAD PROCEED INTO LOUIS BOTHA AVENUE, TURN LEFT INTO JOE SLOVO DRIVE, LEFT INTO ST ANDREWS STREET, TURN RIGHT INTO BUS AND TAXI TERMINALS IN DOORFONTEIN.

RETURN JOURNEY: TURN RIGHT INTO CHARLES STREET, BACK INTO JOE SLOVO, RETURN JOUNEY AS DESCRIBED ABOVE IN REVERSE.

7.1.1.4. ALEXANDRA MAIN TAXI RANK @ 15TH AVENUE (Origin), JOHANNESBURG TEMPORARY ALLOCATED TAXI RANK @ CNR ALBERT & DELVERS STREET (Destination) - GPCOJATA0324(1001KI1001L600051484)FROM ALEXANDRA MAIN TAXI RANK AT 15TH AVENUE, RIGHT INTO ROOSEVELDT STREET, RIGHT INTO WATT STREET INTO PAN AFRICA TAXI RANK, LEFT INTO 3RD STREET, RIGHT INTO WATT STREET, LEFT INTO MAIN PRETORIA ROAD, PROCEED TO LOUIS BOTHA AVENUE, PROCEED TO CLARENDON PLACE, PROCEED TO KLEIN STREET, PROCEED INTO VON WILLIEGH STREET, LEFT INTO JOHANNESBURG TEMPOARY ALLOCATED TAXI RANK @ CORNER OF ALBERT AND DELVERS STREET).

RETURN JOURNEY, WITH THE SAME ROUTE UP TO PAN AFRICA TAXI RANK, LEFT INTO 2ND STREET, PROCEED T0 SELBOURNE STREET, LEFT INTO 12TH AVENUE, RIGHT INTO SELBOURNE NORTH, RIGHT INTO 15TH AVENUE, LEFT INTO SELBOURNE, RIGHT INTO 18TH AVENUE, LEFT INTO ROOSEVELDT VIA EASTBANK, FAR EASTBANK, RIGHT INTO FAR EASTBANK DRIVE, LEFT INTO SOUTH AFRICA CRESCENT IN TSUTSUMANI VILLAGE, BACK USING SAME ROUTE TO 15TH AVENUE TAXI RANK.

- 7.1.1.5. ALEXANDRA MAIN TAXI RANK @ 15TH AVENUE (Origin), ALEXANDRA LOCAL OPERATIONS (Destination) -GPCOJATA0327(1001KI1001L900051483)FROM ALEXANDRA MAIN TAXI RANK AT 15TH AVENUE ALEXANDRA VIA THE FOLLOWING ROUTES TO PAN AFRICA: SELBOURNE STREET, INTO JOE NHLANHLA STREET, VASCO DA GAM, MALBORO, ROOSEVELT, EASTBANK, TSUTSUMANI VILLAGE AND LONDON ROAD, AND BACK INTO THE RANK AT 15TH AVENUE RANK, IN REVERSE.
- 7.1.1.6. ALEXANDRA MAIN TAXI RANK @ 15TH AVENUE (Origin), MIDRAND MAIN TAXI RANK @ HALFWAY HOUSE (Destination) - GPCOJATA0337(1001KI1001KN00051475)FROM ALEXANDRA MAIN TAXI RANK @ 15TH AVENUE, RIGHT INTO ROOSEVELDT STREET, RIGHT INTO WATT STREET, INTO PAN AFRICA TAXI RANK, LEFT INTO 3RD STREET, RIGHT INTO WATT STREET, RIGHT INTO PRETORIA MAIN ROAD, VIA KELVIN, LEFT INTO ALLANDALE ROAD, RIGHT INTO PRETORIA MAIN ROAD, RIGHT INTO MAIN STREET AT MIDRAND MAIN TAXI RANK (OFF-LOAD), BACK TO MAIN STREET, RIGHT INTO OLD PRETORIA ROAD, RIGHT INTO GRAND CENTRAL (OFF-LOAD), BACK TO MAIN STREET, RIGHT INTO OLD PRETORIA ROAD, RIGHT INTO GRAND CENTRAL (OFF-LOAD PASSENGERS), BACK TO PRETORIA MAIN ROAD, LEFT INTO COOPERATE PARK, BACK TO MAIN PRETORIA ROAD, INTO COOPERATE PARK NORTH, RETURN TO MAIN PRETORIA ROAD, RIGHT INTO OLIFANTS ROAD, LEFT INTO LEVER ROAD IN NOORDWYK, LEFT INTO VODA WORLD, LEFT INTO LE ROUX AVENUE, PROCEED TO CRESWALD STREET, PROCEED TO MIDWAY SHOPPING CENTRE, PROCEED VORNA VALLEY, BACK TO LEVER ROAD, INTO LE ROUX TO HALFWAY HOUSE MAIN TAXI RANK IN MIDRAND.

RETURN JOURNEY: AS DESCRIBED ABOVE IN REVERSE.

7.1.1.7. ALEXANDRA MAIN TAXI RANK @ 15TH AVENUE (Origin), JOHANNESBURG PARK CENTRAL TAXI RANK/JACK

MINCER (Destination) - GPCOJATA0326(1001KI1001KS00051476)FROM ALEXANDRA MAIN TAXI RANK @ 15TH AVENUE, RIGHT INTO ROOSEVELDT, RIGHT INTO WATT STREET INTO PAN AFRICA TAXI RANK, LEFT INTO 3RD STREET, RIGHT INTO WATT STREET, LEFT INTO MAIN PRETORIA ROAD PROCEED INTO LOUIS BOTHA AVENUE VIA BALFOUR SHOPPING CENTRE VIA ORANGE GROVE VIA YEOVILLE PROCEED TO CLAREDON PLACE PROCEED TO KLEIN STREET, LEFT INTO BREE STREET, LEFT INTO TWIST STREET INTO JACK MINCER/PARK CENTRAL TAXI RANK.

RETURN JOURNEY: TURN LEFT INTO TWIST INTO CLAREDON PLACE THEN USE THE SAME ROUTE AS ABOVE.

ALTERNATIVE RETURN JOURNEY:

FROM JACK MINCER, LEFT INTO TWIST, TURN RIGHT INTO CLAREDON PLACE, PROCEED TO LOUIS BOTHA, TURN LEFT INTO HOUGHTON DRIVE, PROCEED TO JOE SLOVO DRIVE, RIGHT INTO N1 SOUTH INTO N1 NORTH, OFF-RAMP INTO GREYSTON DRIVE, TURN RIGHT INTO GREYSTON DRIVE, PROCEED TO RAUTENBACH STREET, LEFT INTO FOX STREET, RIGHT INTO THORA CRESENT, LEFT MAIN PRETORIA ROAD, RIGHT INTO 4TH STREET IN MALBORO, RIGHT INTO 1ST AVENUE, LEFT INTO VASCO DA GAMA, RIGHT INTO 16TH AVENUE, RIGHT INTO SELBOURNE STREET INTO 15 TH AVENUE MAIN TAXI RANK.

- 1) AOGPGP0110465 2) MP MTSHALI 6907095466082
 3) ROOM 109, GEORGEGOCH, JOHANNESBURG, 2001 ALEXANDRA TAXI ASSOCIATION

 4) not available
 New OL
 5) 1 x 15 (Seating)

 6)
 Gazette Number:
 GPGWR294(NEW APPL) (30 Jun 2017)
- 7.1.) Proposed List of Routes
- 7.1.1.) Minibus taxi-type service
- 7.1.1.1. ALEXANDRA MAIN TAXI RANK @ 15TH AVENUE (Origin), SANDTON MAIN TAXI RANK @ 5TH STREET (Destination) - GPCOJATA0331(1001KI1001KU00051436)FROM ALEXANDRA MAIN TAXI RANK @ 15TH AVENUE, TURN RIGHT INTO ROOSEVELDT, RIGHT INTO WATT STREET, INTO PAN AFRICA TAXI RANK, LEFT INTO 3RD STREET, TURN RIGHT INTO WATT STREET, LEFT INTO MAIN PRETORIA ROAD, TURN RIGHT ARKWRITE ROAD, PROCEED TO GRAYSTON DRIVE, TURN LEFT INTO KATHERINE STREET, TURN RIGHT INTO 5TH STREET TAXI RANK, LEFT INTO RIVONIA ROAD, TURN LEFT INTO WEST STREET, LEFT INTO GRAYSTON DRIVE, TURN RIGHT INTO 11TH AVENUE IN BENMORE, PROCEED INTO PARKMORE BUS TAXI TERMINALS, PROCEED TO PARKMORE GARDEN, TURN RIGHT INTO OLYMPIA AVENUE, PROCEED INTO CALORAIN DRIVE, TURN LEFT INTO BALLYCLARE DRIVE, RIGHT INTO RIVER CLUB SHOPPING CEBTRE, BACK INTO COLORANE DRIVE, LEFT INTO SUMMIT DRIVE, INTO BRYANSTON, TURN RIGHT INTO RIVERSIDE SHOPPING CENTRE, BACK INTO BRYNSTON DRIVE, INTO BRYNSTON SHOPPING CENTRE, BACK INTO BRYSTON DRIVE, INTO SUMMIT DIVE, INTO MORNING SIDE SHOPPING CENTRE, LEFT INTO RIVONIA ROAD VI AMORNING SIDE MANOR, INO RIVONIA BOULEVARD, BACK TO RIVONIA ROAD, LEFT INTO 12TH AVENUE, INTO PETERVALE SHOPPING CETRE, BACK INTO RIVONIA ROAD, LEFT INTO WITKOPEN ROAD, TURN RIGHT INTO PAULSHOF, BACK INTO WITKOPEN ROAD, TURN LEFT IN WILLIAM NICOL INOT MONTECASINO BOULEVARD, BACK IN WILLIAM NICOL DRIVE, VIA SLOWNS SHOPPING CENTER, BACK INTO WILLIAM NICOL, LEFT INTO KING FISHER STREET, PROCEED INTO DOUGLAS SHOPPING CENTRE, BACK INTO WILLIAM NICOL, LEFT INTO FOURWAY SHOPPING CENTRE, BACK INTO WILLIAM NICOL VIA FOURWAYS GARDEN VIA LONEHILL SHOPPING CENTRE, BACK INTO MAIN ROAD, LEFT INTO WITKOPEN, LEFT INTO SUNNINGHILL BUSINESS PARK, TURN BACK WITH NANYUKA STREET INTO BOWLING STREET INTO GALOR MANOR, INTO GALOR MANOR SHOPPING CENTRE, LEFT INTO KELVIN DRIVE, INTO WOODMEAD SHOPPING CENTRE, LEFT INTO MAIN PRETORIA ROAD, INTO GIBSON DRIVE, INTO BARKLEY SHOPPING CENTRE, INTO KELVIN SHOPPING CENTRE, BACK INTO MAIN PRETORIA, INTO WOODLANDS DRIVE, LEFT INTO BOWLING STREET, INTO KRAMERVILLE CBD AREA, INTO CATHRINE STREET, **RIGHT INTO 5TH STREET TAXI RANK**

RETURN WITH THE SAME ROUTE AS ABOVE IN REVERSE

- 7.1.1.2. JOHANNESBURG PARK CENTRAL TAXI RANK/JACK MINCER (Origin), RANDBURG MAIN TAXI RANK @ HOMESTEAD ROAD (Destination) - GPCOJATA0325(1001KS1001L700051457)FROM JOHANNESBURG PARK CENTRAL TAXI RANK, LEFT INTO TWIST STREET PROCEED INTO EMPIRE ROAD, RIGHT INTO JAN SMUTS AVENUE, LEFT INTO RANDBURG TAXI RANK (OFF-LOAD), BACK INTO JAN SMUTS, RIGHT INTO HENDRICK VERWOERD DRIVE, LEFT INTO HOMESTEAD TAXI RANK (OFF-LOAD), BACK INTO HENDRICK VERWOERD INTO MAIN ROAD, TURN LEFT INTO WILLIAM NICOL, INTO SLOWNS SHOPPING CENTRE, BACK INTO WILLIAM NICOL, RIGHT INTO PETER PLACE, INTO HOMESTEAD TAXI RANK. RETURN WITH THE SAME ROUTE AS ABOVE
- 7.1.1.3. JOHANNESBURG PARK CENTRAL TAXI RANK/JACK MINCER (Origin), SANDTON MAIN TAXI RANK @ 5TH STREET (Destination) - GPCOJATA0329(1001KS1001KU00051458)FROM JOHANNESBURG PARK CENTRAL TAXI

RANK, LEFT INTO TWIST STREET, RIGHT CLARENDON PLACE, PROCEED TO LOUIS BOTHA, LEFT HOUGHTON DRIVE, PROCEED TO JOE SLOVO DRIVE TURN INTO RIGHT 2ND STREET, LEFT INTO WEST STREET, PROCEED INTO CENTRAL STREET, RIGHT INTO KRUGER STREET, LEFT INTO ATHOL OAKLANDS, VIA BERNAM, LEFT INTO CORLETT DRIVE, RIGHT INTO RUDD, VIA ILLOVO, INTO RIVONIA ROAD, LEFT INTO WITKOPPEN, INTO CAMBRIDGE ROAD IN PETERVALE. BACK TO SANDTON MAIN TAXI RANK AT 5TH STREET AND BACK IN THE SAME ROUTE IN REVERSE.

7.1.1.4. JOHANNESBURG PARK CENTRAL TAXI RANK/JACK MINCER (Origin), WATERFRONT/AVENTURA GOLF MAIN TAXI RANK (Destination) - GPCOJATA0318(1001KS1001L100051460)FROM JOHANNESBURG PARK CENTRAL TAXI RANK, LEFT INTO TWIST, PROCEED TO CLAREDON PLACE, PROCEED TO EMPIRE ROAD, RIGHT INTO JAN SMUTS, LEFT INTO REPUBLIC ROAD, LEFT INTO WATER FRONT SHOPPING CENTRE (AVENTURA GOLF MAIN TAXI RANK).

RETURN: THE SAME ROUTE IN REVERSE UP TO EMPIRE ROAD, RIGHT INTO CLAREDON PLACE, RIGHT INTO CLAIM STREET, RIGHT INTO PLEIN STREETINTO JACK MINCER TAXI RANK

7.1.1.5. JOHANNESBURG PARK CENTRAL TAXI RANK/JACK MINCER (Origin), BRYANSTON TEMPORARY ALLOCATED TAXI RANK (Destination) - GPCOJATA0317(1001KS1001L000051461)FROM JOHANNESBURG PARK CENTRAL TAXI RANK, TURN LEFT INTO TWIST STREET, INTO EMPIRE ROAD, RIGHT INTO JAN SMUTS AVENUE, RIGHT INTO WILLIAM NICOL HIGHWAY, INTO BRYANSTON SHOPPING CENTRE TEMPORARY ALLOCATED TAXI RANK AT CORNER HOBART ROAD AND WILLIAM NICOL HIGHWAY.

RETURN: INTO WILLIAM NICOL, VIA SILOWNS BACK INT WILLIAM NICOL, INTO JAN SMUTS, LEFT INTO EMPIRE, RIGHT INTO CLAIM STREET, AND RIGHT INTO PLEIN STREET INTO PARK CENTRAL.

7.1.1.6. JOHANNESBURG PARK CENTRAL TAXI RANK/JACK MINCER (Origin), FOURWAYS SHOPPING CENTRE MAIN TAXI RANK (Destination) - GPCOJATA0338(1001KS1001LE00051466)FROM JOHANNESBURG PARK CENTRAL TAXI RANK/ JACK MINCER, TURN LEFT INTO TWIST STREET, TURN RIGHT INTO CLAREDON PLACE, PROCEED TO LOUIS BOTHA AVENUE, TURN LEFT INTO HOUGHTON DRIVE, PROCEED TO JOE SLOVO DRIVE, INTO N1 NORTH, PROCEED TO BEN SCHOEMAN INTO ROODEPOORT HIGHWAY, TURN LEFT R511 WILLIAM NICOL DRIVE, TURN SLOWNS SHOPPING CENTER, BACK INTO WILLIAM NICOL, LEFT INTO KING FISCHER STREET, INTO DOUGLASDALE SHOPPING CENTRE, BACK INTO WILLIAM NICOL, TURN RIGHT INTO MONTE CASINO BULARVARD, INTO TAXI RANK AT MONTE CASINO (OFF-LOADING & PICK UP PASSENGERS), TURN LEFT INTO WITTENKOPEN ROAD, RIGHT INTO PINELOPE STREET, INTO FOURWAYS CROSSING SHOPPING CENTRE, LEFT INTO WILLIAM NICOL, INTO GRAIGAVON STREET, INTO FOURWAY SHOPPING CENTRE (OFF-LOADING PASSENGERS), PROCEED TO ROOS STREET, TURN RIGHT INTO URANIUM STREET, RIGHT INTO LONEHILL BULAVARD INTO LONHILLE SHOPPING CENTRE, INTO TAXI LOADING BAY,

RETURN JOURNEY:

TURN RIGHT INTO LONEHILLE BOULEVARD, TURN LEFT INTO MAIN ROAD LEFT INTO ZINNIA ROAD INTO CASTLE KAYALAMI. BACK INTO MAIN ROAD. TURN RIGHT INTO WITKOPPEN ROAD, RIGHT INTO WILLIAM NICOL, AND LEFT INTO GRAIGAVON INTO FOURWAYS TAXI RANK. BACK TO JOHANNESBURG USING THE SAME ROUTE.

7.1.1.7. JOHANNESBURG PARK CENTRAL TAXI RANK/JACK MINCER (Origin), SANDTON MAIN TAXI RANK @ 5TH STREET (Destination) - GPCOJATA0328(1001KS1001KU00051467)FROM JOHANNESBURG PARK CENTRAL TAXI RANK/ JACK MINCER, TURN LEFT INTO TWIST, TURN RIGHT INTO CLARENDEN PLACE, PROCEED TO LOUIS BOTHA AVENUE, LEFT INTO HOUGHTON DRIVE INTO JOE SLOVO DRIVE, TURN RIGHT INTO NEWTON ROAD, TURN LEFT WEST STREET, PROCEED STRAIGHT INTO CENTRAL STREET. TURN RIGHT INTO PRETORIA STREET VIA OAKLANDS, LEFT INTO KRUGER STREET, TURN LEFT INTO ATHOL OAKLANDS ROADS VIA BERNAM, TURN LEFT INTO CENTRAL AVENUE, TURN RIGHT INTO RIVONIA ROAD. LEFT INTO SANDTON TAXI RANK, BACK INTO RIVONIA ROAD, TURN LEFT INTO GRAYSTON DRIVE, TURN RIGHT INTO 11TH STREET IN BENMORE. VIA PARKMORE BUS AND TAXI TERMINAL , PROCEED TO PARKMORE GARDERNS, TURN RIGHT INTO OLYMPIA AVENUE, PROCEED INTO COLERAINE DRIVE TURN LEFT INTO BALLYCLARE DRIVE, RIGHT INTO RIVER CLUB SHOPPING CETRE, LFET INTO COLERAINE DRIVE, TURN LEFT INTO SUMMIT DRIVE INTO RIVERSIDE SHOPING CENTRE, BACK INTO BRYNSTON DRIVE, BACK INTO SUMMIT DRIVE VIA MORNING SHOPPING CENTRE, PROCEED TO MORNING SIDE MANOR, BACK INTO RIVONIA ROAD, RIGHT INTO RIVONIA BOULERVARD, LEFT INTO 12TH STREET, PETER VALE BACK INTO RIVONIA ROAD, LEFT INTO WITKOPEN R564. LEFT INTO CAMBRIDGE BUSINESS PARK, INTO CAMBRIDGE ROAD INTO PETER VALE, TURN RIGHT INTO PAULSHOF PROCEED TO UMHLANGA AVENUE, LEFT INTO WITKOPEN ROAD(R564), LEFT INTO RIVONIA ROAD,

PROCEED TO LEEUKOP GOLF COURSE.RETURN TO LEEUKOP ROAD INTO THE SHOPPING CENTER, INTO RIVONIA ROAD,LEFT INTO WITKOPEN, LEFT INTO NANYUKI ROAD INT SUNNINGHILL BUSINNES PARK, BACK INTO NANYUKI ROAD INTO BOLLING AVENUE, INTO GALOR MANOR, RIGHT INTO GALOR MANOR SHOPPING CENTER, BACK INTO BOLLING ROAD, STRAIGHT INTO KRAMER VILLE CBD AREA, PROCEED TO CATHRINE STREET, INTO 5TH STREET TAXI RANK IN SANDTON.

7.1.1.8. RANDBURG MALL TAXI RANK @ JAN SMUTS & HENDRICK VERWOERD DRIVE (Origin), JOHANNESBURG PARK CENTRAL TAXI RANK/JACK MINCER (Destination) - GPCOJATA0340(1001L81001KS00051471)FROM RANDBURG MALL TAXI RANK AT JAN SMUTS AND HENDRICK VERWOERD AVENUES, TURN RIGHT INTO JAN SMUTS AVENUE, LEFT INTO WELLS AVENUE, PROCEED INTO MAIN AVENUE, RIGHT INTO 4TH AVENUE, PROCEED INTO 7TH AVENUE, LEFT INTO NEW TOWN AVENUE, VIA KILLARNEY, RIGHT INTO JOE SLOVO DRIVE, PROCEED INTO HOUGHTON DRIVE, RIGHT INTO LOUIS BOTHA AVENUE, TURN LEFT INTO CLAIM STREET, TURN RIGHT INTO PLEIN STREET INTO JACK MINCER/PARK CENTRAL TAXI RANK.

RETURN JOURNEY: LEFT INTO TWIST STREET, RIGHT INTO CLAREDON PLACE, THEN FOLLOW THE ROUTE AS ABOVE.

7.1.1.9. ALEXANDRA MAIN TAXI RANK @ 15TH AVENUE (Origin), RANDBURG MAIN TAXI RANK @ HOMESTEAD AND HENDRICK VERWOERD DRIVE (Destination) - GPCOJATA0330(1001KI1001LA00051474)FROM 15TH AVENUE TAXI RANK, TURN RIGHT INTO ROOSEVELT, TURN RIGHT WATT STREET, INTO PAN AFRICA TAXI RANK, LEFT INTO 3RD STREET, RIGHT INTO WATT, LEFT INTO MAIN PRETORIA ROAD, TURN RIGHT ARKWRIGHT ROAD, PROCEED INTO KATHRINE STREET, PROCEED TO GRAYSTON DRIVE, TURN RIGHT INTO SANDTON DRIVE, TURN RIGHT INTO WILLIAM NICO, TURN LEFT REPUBLIC ROAD, TURN RIGHT JAN SMUTS AVENUE, LEFT INTO RANDBURG MALL TAXI RANK(OFF-LOAD & PICK- UP), LEFT INTO JAN SMUTS AVENUE, RIGHT INTO HENDRICK VERWOERD DRIVE, LEFT INTO HOMESTEAD TAXI RANK

RETURN: TURN LEFT INTO HENDRIK VERWORED DRIVE, RIGHT INTO PETER PLACE, LEFT INTO THE SHOPPING CENTER, RETURN TO HENDRIK VERWOERD DRIVE, LEFT INTO JAN SMUTS, RIGHT INTO RANBURG MALL TAXI RANK, PICK-UP, TRAVEL BACK WITH THE SAME ROUTE AS ABOVE.

- 1) AOGPGP0110466 2) MP MTSHALI 6907095466082
 3) ROOM 109, GEORGEGOCH, JOHANNESBURG, 2001 ALEXANDRA TAXI ASSOCIATION

 4) not available
 New OL
 5) 1 x 15 (Seating)

 6)
 GPGWR294(NEW APPL) (30 Jun 2017)
- 7.1.) Proposed List of Routes
- 7.1.1.) Minibus taxi-type service
- 7.1.1.1. JOHANNESBURG PARK CENTRAL TAXI RANK/JACK MINCER (Origin), RANDBURG MAIN TAXI RANK @ HOMESTEAD ROAD (Destination) - GPCOJATA0325(1001KS1001L700051457)FROM JOHANNESBURG PARK CENTRAL TAXI RANK, LEFT INTO TWIST STREET PROCEED INTO EMPIRE ROAD, RIGHT INTO JAN SMUTS AVENUE, LEFT INTO RANDBURG TAXI RANK (OFF-LOAD), BACK INTO JAN SMUTS, RIGHT INTO HENDRICK VERWOERD DRIVE, LEFT INTO HOMESTEAD TAXI RANK (OFF-LOAD), BACK INTO HENDRICK VERWOERD INTO MAIN ROAD, TURN LEFT INTO WILLIAM NICOL, INTO SLOWNS SHOPPING CENTRE, BACK INTO WILLIAM NICOL, RIGHT INTO PETER PLACE, INTO HOMESTEAD TAXI RANK. RETURN WITH THE SAME ROUTE AS ABOVE
- 7.1.1.2. JOHANNESBURG PARK CENTRAL TAXI RANK/JACK MINCER (Origin), SANDTON MAIN TAXI RANK @ 5TH STREET (Destination) - GPCOJATA0329(1001KS1001KU00051458)FROM JOHANNESBURG PARK CENTRAL TAXI RANK, LEFT INTO TWIST STREET, RIGHT CLARENDON PLACE, PROCEED TO LOUIS BOTHA, LEFT HOUGHTON DRIVE, PROCEED TO JOE SLOVO DRIVE TURN INTO RIGHT 2ND STREET, LEFT INTO WEST STREET, PROCEED INTO CENTRAL STREET, RIGHT INTO KRUGER STREET, LEFT INTO ATHOL OAKLANDS, VIA BERNAM, LEFT INTO CORLETT DRIVE, RIGHT INTO RUDD, VIA ILLOVO, INTO RIVONIA ROAD, LEFT INTO WITKOPPEN, INTO CAMBRIDGE ROAD IN PETERVALE. BACK TO SANDTON MAIN TAXI RANK AT 5TH STREET AND BACK IN THE SAME ROUTE IN REVERSE.
- 7.1.1.3. ALEXANDRA MAIN TAXI RANK @ 15TH AVENUE (Origin), SANDTON MAIN TAXI RANK @ 5TH STREET (Destination) - GPCOJATA0331(1001KI1001KU00051436)FROM ALEXANDRA MAIN TAXI RANK @ 15TH AVENUE, TURN RIGHT INTO ROOSEVELDT, RIGHT INTO WATT STREET, INTO PAN AFRICA TAXI RANK, LEFT INTO 3RD STREET, TURN RIGHT INTO WATT STREET, LEFT INTO MAIN PRETORIA ROAD, TURN RIGHT ARKWRITE ROAD,

PROCEED TO GRAYSTON DRIVE, TURN LEFT INTO KATHERINE STREET, TURN RIGHT INTO 5TH STREET TAXI RANK, LEFT INTO RIVONIA ROAD, TURN LEFT INTO WEST STREET, LEFT INTO GRAYSTON DRIVE, TURN RIGHT INTO 11TH AVENUE IN BENMORE, PROCEED INTO PARKMORE BUS TAXI TERMINALS, PROCEED TO PARKMORE GARDEN, TURN RIGHT INTO OLYMPIA AVENUE, PROCEED INTO CALORAIN DRIVE, TURN LEFT INTO BALLYCLARE DRIVE, RIGHT INTO RIVER CLUB SHOPPING CEBTRE, BACK INTO COLORANE DRIVE, LEFT INTO SUMMIT DRIVE, INTO BRYANSTON, TURN RIGHT INTO RIVERSIDE SHOPPING CENTRE, BACK INTO BRYNSTON DRIVE, INTO BRYNSTON SHOPPING CENTRE, BACK INTO BRYSTON DRIVE, INTO SUMMIT DIVE. INTO MORNING SIDE SHOPPING CENTRE, LEFT INTO RIVONIA ROAD VI AMORNING SIDE MANOR, INO RIVONIA BOULEVARD, BACK TO RIVONIA ROAD, LEFT INTO 12TH AVENUE, INTO PETERVALE SHOPPING CETRE, BACK INTO RIVONIA ROAD, LEFT INTO WITKOPEN ROAD, TURN RIGHT INTO PAULSHOF, BACK INTO WITKOPEN ROAD, TURN LEFT IN WILLIAM NICOL INOT MONTECASINO BOULEVARD, BACK IN WILLIAM NICOL DRIVE, VIA SLOWNS SHOPPING CENTER, BACK INTO WILLIAM NICOL, LEFT INTO KING FISHER STREET, PROCEED INTO DOUGLAS SHOPPING CENTRE, BACK INTO WILLIAM NICOL, LEFT INTO FOURWAY SHOPPING CENTRE, BACK INTO WILLIAM NICOL VIA FOURWAYS GARDEN VIA LONEHILL SHOPPING CENTRE, BACK INTO MAIN ROAD, LEFT INTO WITKOPEN, LEFT INTO SUNNINGHILL BUSINESS PARK, TURN BACK WITH NANYUKA STREET INTO BOWLING STREET INTO GALOR MANOR, INTO GALOR MANOR SHOPPING CENTRE, LEFT INTO KELVIN DRIVE, INTO WOODMEAD SHOPPING CENTRE, LEFT INTO MAIN PRETORIA ROAD, INTO GIBSON DRIVE, INTO BARKLEY SHOPPING CENTRE, INTO KELVIN SHOPPING CENTRE, BACK INTO MAIN PRETORIA, INTO WOODLANDS DRIVE, LEFT INTO BOWLING STREET, INTO KRAMERVILLE CBD AREA, INTO CATHRINE STREET, **RIGHT INTO 5TH STREET TAXI RANK**

RETURN WITH THE SAME ROUTE AS ABOVE IN REVERSE

7.1.1.4. JOHANNESBURG PARK CENTRAL TAXI RANK/JACK MINCER (Origin), WATERFRONT/AVENTURA GOLF MAIN TAXI RANK (Destination) - GPCOJATA0318(1001KS1001L100051460)FROM JOHANNESBURG PARK CENTRAL TAXI RANK, LEFT INTO TWIST, PROCEED TO CLAREDON PLACE, PROCEED TO EMPIRE ROAD, RIGHT INTO JAN SMUTS, LEFT INTO REPUBLIC ROAD, LEFT INTO WATER FRONT SHOPPING CENTRE (AVENTURA GOLF MAIN TAXI RANK).

RETURN: THE SAME ROUTE IN REVERSE UP TO EMPIRE ROAD, RIGHT INTO CLAREDON PLACE, RIGHT INTO CLAIM STREET, RIGHT INTO PLEIN STREETINTO JACK MINCER TAXI RANK

7.1.1.5. JOHANNESBURG PARK CENTRAL TAXI RANK/JACK MINCER (Origin), BRYANSTON TEMPORARY ALLOCATED TAXI RANK (Destination) - GPCOJATA0317(1001KS1001L000051461)FROM JOHANNESBURG PARK CENTRAL TAXI RANK, TURN LEFT INTO TWIST STREET, INTO EMPIRE ROAD, RIGHT INTO JAN SMUTS AVENUE, RIGHT INTO WILLIAM NICOL HIGHWAY, INTO BRYANSTON SHOPPING CENTRE TEMPORARY ALLOCATED TAXI RANK AT CORNER HOBART ROAD AND WILLIAM NICOL HIGHWAY.

RETURN: INTO WILLIAM NICOL, VIA SILOWNS BACK INT WILLIAM NICOL, INTO JAN SMUTS, LEFT INTO EMPIRE, RIGHT INTO CLAIM STREET, AND RIGHT INTO PLEIN STREET INTO PARK CENTRAL.

7.1.1.6. ALEXANDRA MAIN TAXI RANK @ 15TH AVENUE (Origin), DOORNFONEIN BUS AND TAXI TERMINALS (RANK) (Destination) - GPCOJATA0314(1001KI1001KX00051488)FROM ALEXANDRA MAIN TAXI RANK AT 15TH AVENUE, TURN RIGHT INTO ROOSEVELDT, RIGHT INTO WATT STREET, PROCEED TO PAN AFRICA TAXI RANK TURN LEFT INTO 3RD STREET, TURN RIGHT INTO WATT STREET, TURN LEFT INTO MAIN PRETORIA ROAD PROCEED INTO LOUIS BOTHA AVENUE, TURN LEFT INTO JOE SLOVO DRIVE, LEFT INTO ST ANDREWS STREET, TURN RIGHT INTO BUS AND TAXI TERMINALS IN DOORFONTEIN.

RETURN JOURNEY: TURN RIGHT INTO CHARLES STREET, BACK INTO JOE SLOVO, RETURN JOUNEY AS DESCRIBED ABOVE IN REVERSE.

7.1.1.7. ALEXANDRA MAIN TAXI RANK @ 15TH AVENUE (Origin), RANDBURG MAIN TAXI RANK @ HOMESTEAD AND HENDRICK VERWOERD DRIVE (Destination) - GPCOJATA0330(1001KI1001LA00051474)FROM 15TH AVENUE TAXI RANK, TURN RIGHT INTO ROOSEVELT, TURN RIGHT WATT STREET, INTO PAN AFRICA TAXI RANK, LEFT INTO 3RD STREET, RIGHT INTO WATT, LEFT INTO MAIN PRETORIA ROAD, TURN RIGHT ARKWRIGHT ROAD, PROCEED INTO KATHRINE STREET, PROCEED TO GRAYSTON DRIVE, TURN RIGHT INTO SANDTON DRIVE, TURN RIGHT INTO WILLIAM NICO, TURN LEFT REPUBLIC ROAD, TURN RIGHT JAN SMUTS AVENUE, LEFT INTO RANDBURG MALL TAXI RANK(OFF-LOAD & PICK- UP), LEFT INTO JAN SMUTS AVENUE, RIGHT INTO HENDRICK VERWOERD DRIVE, LEFT INTO HOMESTEAD TAXI RANK

RETURN: TURN LEFT INTO HENDRIK VERWORED DRIVE, RIGHT INTO PETER PLACE, LEFT INTO THE SHOPPING CENTER, RETURN TO HENDRIK VERWOERD DRIVE, LEFT INTO JAN SMUTS, RIGHT INTO RANBURG MALL TAXI RANK, PICK-UP, TRAVEL BACK WITH THE SAME ROUTE AS ABOVE.

7.1.1.8. RANDBURG MALL TAXI RANK @ JAN SMUTS & HENDRICK VERWOERD DRIVE (Origin), JOHANNESBURG PARK CENTRAL TAXI RANK/JACK MINCER (Destination) - GPCOJATA0340(1001L81001KS00051471)FROM RANDBURG MALL TAXI RANK AT JAN SMUTS AND HENDRICK VERWOERD AVENUES, TURN RIGHT INTO JAN SMUTS AVENUE, LEFT INTO WELLS AVENUE, PROCEED INTO MAIN AVENUE, RIGHT INTO 4TH AVENUE, PROCEED INTO 7TH AVENUE, LEFT INTO NEW TOWN AVENUE, VIA KILLARNEY, RIGHT INTO JOE SLOVO DRIVE, PROCEED INTO HOUGHTON DRIVE, RIGHT INTO LOUIS BOTHA AVENUE, TURN LEFT INTO CLAIM STREET, TURN RIGHT INTO PLEIN STREET INTO JACK MINCER/PARK CENTRAL TAXI RANK.

RETURN JOURNEY: LEFT INTO TWIST STREET, RIGHT INTO CLAREDON PLACE, THEN FOLLOW THE ROUTE AS ABOVE.

7.1.1.9. JOHANNESBURG PARK CENTRAL TAXI RANK/JACK MINCER (Origin), FOURWAYS SHOPPING CENTRE MAIN TAXI RANK (Destination) - GPCOJATA0338(1001KS1001LE00051466)FROM JOHANNESBURG PARK CENTRAL TAXI RANK/ JACK MINCER, TURN LEFT INTO TWIST STREET, TURN RIGHT INTO CLAREDON PLACE, PROCEED TO LOUIS BOTHA AVENUE, TURN LEFT INTO HOUGHTON DRIVE, PROCEED TO JOE SLOVO DRIVE, INTO N1 NORTH, PROCEED TO BEN SCHOEMAN INTO ROODEPOORT HIGHWAY, TURN LEFT R511 WILLIAM NICOL DRIVE, TURN SLOWNS SHOPPING CENTER, BACK INTO WILLIAM NICOL, LEFT INTO KING FISCHER STREET, INTO DOUGLASDALE SHOPPING CENTRE, BACK INTO WILLIAM NICOL, TURN RIGHT INTO MONTE CASINO BULARVARD, INTO TAXI RANK AT MONTE CASINO (OFF-LOADING & PICK UP PASSENGERS), TURN LEFT INTO WITTENKOPEN ROAD, RIGHT INTO PINELOPE STREET, INTO FOURWAYS CROSSING SHOPPING CENTRE, LEFT INTO WILLIAM NICOL, INTO GRAIGAVON STREET, INTO FOURWAY SHOPPING CENTRE, DASSENGERS), PROCEED TO ROOS STREET, TURN RIGHT INTO URANIUM STREET, RIGHT INTO LONEHILL BULAVARD INTO LONHILLE SHOPPING CENTRE, INTO TAXI LOADING BAY,

RETURN JOURNEY:

TURN RIGHT INTO LONEHILLE BOULEVARD, TURN LEFT INTO MAIN ROAD LEFT INTO ZINNIA ROAD INTO CASTLE KAYALAMI. BACK INTO MAIN ROAD. TURN RIGHT INTO WITKOPPEN ROAD, RIGHT INTO WILLIAM NICOL, AND LEFT INTO GRAIGAVON INTO FOURWAYS TAXI RANK. BACK TO JOHANNESBURG USING THE SAME ROUTE.

7.1.1.1 JOHANNESBURG PARK CENTRAL TAXI RANK/JACK MINCER (Origin), SANDTON MAIN TAXI RANK @ 5TH STREET (Destination) - GPCOJATA0328(1001KS1001KU00051467)FROM JOHANNESBURG PARK CENTRAL TAXI RANK/ JACK MINCER, TURN LEFT INTO TWIST, TURN RIGHT INTO CLARENDEN PLACE, PROCEED TO LOUIS BOTHA AVENUE, LEFT INTO HOUGHTON DRIVE INTO JOE SLOVO DRIVE, TURN RIGHT INTO NEWTON ROAD, TURN LEFT WEST STREET, PROCEED STRAIGHT INTO CENTRAL STREET, TURN RIGHT INTO PRETORIA STREET VIA OAKLANDS, LEFT INTO KRUGER STREET, TURN LEFT INTO ATHOL OAKLANDS ROADS VIA BERNAM, TURN LEFT INTO CENTRAL AVENUE, TURN RIGHT INTO RIVONIA ROAD. LEFT INTO SANDTON TAXI RANK, BACK INTO RIVONIA ROAD, TURN LEFT INTO GRAYSTON DRIVE, TURN RIGHT INTO 11TH STREET IN BENMORE. VIA PARKMORE BUS AND TAXI TERMINAL, PROCEED TO PARKMORE GARDERNS, TURN RIGHT INTO OLYMPIA AVENUE, PROCEED INTO COLERAINE DRIVE TURN LEFT INTO BALLYCLARE DRIVE, RIGHT INTO RIVER CLUB SHOPPING CETRE, LFET INTO COLERAINE DRIVE, TURN LEFT INTO SUMMIT DRIVE INTO RIVERSIDE SHOPING CENTRE, BACK INTO BRYNSTON DRIVE, BACK INTO SUMMIT DRIVE VIA MORNING SHOPPING CENTRE, PROCEED TO MORNING SIDE MANOR, BACK INTO RIVONIA ROAD, RIGHT INTO RIVONIA BOULERVARD, LEFT INTO 12TH STREET, PETER VALE BACK INTO RIVONIA ROAD, LEFT INTO WITKOPEN, R564, LEFT INTO CAMBRIDGE BUSINESS PARK, INTO CAMBRIDGE ROAD INTO PETER VALE, TURN RIGHT INTO PAULSHOF PROCEED TO UMHLANGA AVENUE, LEFT INTO WITKOPEN ROAD(R564), LEFT INTO RIVONIA ROAD, PROCEED TO LEEUKOP GOLF COURSE.RETURN TO LEEUKOP ROAD INTO THE SHOPPING CENTER, INTO RIVONIA ROAD LEFT INTO WITKOPEN. LEFT INTO NANYUKI ROAD INT SUNNINGHILL BUSINNES PARK. BACK. INTO NANYUKI ROAD INTO BOLLING AVENUE, INTO GALOR MANOR, RIGHT INTO GALOR MANOR SHOPPING CENTER, BACK INTO BOLLING ROAD, STRAIGHT INTO KRAMER VILLE CBD AREA, PROCEED TO CATHRINE STREET, INTO 5TH STREET TAXI RANK IN SANDTON.

1) AOGPGP0110466 2) MP MTSHALI 6907095466082

2

4) not available New OL

6)

3) ROOM 109, GEORGEGOCH, JOHANNESBURG, 2001 ALEXANDRA TAXI ASSOCIATION
5) 1 x 15 (Seating) Gazette Number: GPGWR294(NEW APPL) (30 Jun 2017)

7.1.) Proposed List of Routes

- 7.1.1.) Minibus taxi-type service
- 7.1.1.1. RANDBURG MALL TAXI RANK @ JAN SMUTS & HENDRICK VERWOERD DRIVE (Origin), JOHANNESBURG PARK CENTRAL TAXI RANK/JACK MINCER (Destination) - GPCOJATA0340(1001L81001KS00051471)FROM RANDBURG MALL TAXI RANK AT JAN SMUTS AND HENDRICK VERWOERD AVENUES, TURN RIGHT INTO JAN SMUTS AVENUE, LEFT INTO WELLS AVENUE, PROCEED INTO MAIN AVENUE, RIGHT INTO 4TH AVENUE, PROCEED INTO 7TH AVENUE, LEFT INTO NEW TOWN AVENUE, VIA KILLARNEY, RIGHT INTO JOE SLOVO DRIVE, PROCEED INTO HOUGHTON DRIVE, RIGHT INTO LOUIS BOTHA AVENUE, TURN LEFT INTO CLAIM STREET, TURN RIGHT INTO PLEIN STREET INTO JACK MINCER/PARK CENTRAL TAXI RANK.

RETURN JOURNEY: LEFT INTO TWIST STREET, RIGHT INTO CLAREDON PLACE, THEN FOLLOW THE ROUTE AS ABOVE.

7.1.1.2. ALEXANDRA MAIN TAXI RANK @ 15TH AVENUE (Origin), RANDBURG MAIN TAXI RANK @ HOMESTEAD AND HENDRICK VERWOERD DRIVE (Destination) - GPCOJATA0330(1001KI1001LA00051474)FROM 15TH AVENUE TAXI RANK, TURN RIGHT INTO ROOSEVELT, TURN RIGHT WATT STREET, INTO PAN AFRICA TAXI RANK, LEFT INTO 3RD STREET, RIGHT INTO WATT, LEFT INTO MAIN PRETORIA ROAD, TURN RIGHT ARKWRIGHT ROAD, PROCEED INTO KATHRINE STREET, PROCEED TO GRAYSTON DRIVE, TURN RIGHT INTO SANDTON DRIVE, TURN RIGHT INTO WILLIAM NICO, TURN LEFT REPUBLIC ROAD, TURN RIGHT JAN SMUTS AVENUE, LEFT INTO RANDBURG MALL TAXI RANK(OFF-LOAD & PICK- UP), LEFT INTO JAN SMUTS AVENUE, RIGHT INTO HENDRICK VERWOERD DRIVE, LEFT INTO HOMESTEAD TAXI RANK

RETURN: TURN LEFT INTO HENDRIK VERWORED DRIVE, RIGHT INTO PETER PLACE, LEFT INTO THE SHOPPING CENTER, RETURN TO HENDRIK VERWOERD DRIVE, LEFT INTO JAN SMUTS, RIGHT INTO RANBURG MALL TAXI RANK, PICK-UP, TRAVEL BACK WITH THE SAME ROUTE AS ABOVE.

7.1.1.3. JOHANNESBURG PARK CENTRAL TAXI RANK/JACK MINCER (Origin), FOURWAYS SHOPPING CENTRE MAIN TAXI RANK (Destination) - GPCOJATA0338(1001KS1001LE00051466)FROM JOHANNESBURG PARK CENTRAL TAXI RANK/ JACK MINCER, TURN LEFT INTO TWIST STREET, TURN RIGHT INTO CLAREDON PLACE, PROCEED TO LOUIS BOTHA AVENUE, TURN LEFT INTO HOUGHTON DRIVE, PROCEED TO JOE SLOVO DRIVE, INTO N1 NORTH, PROCEED TO BEN SCHOEMAN INTO ROODEPOORT HIGHWAY, TURN LEFT R511 WILLIAM NICOL DRIVE, TURN SLOWNS SHOPPING CENTER, BACK INTO WILLIAM NICOL, LEFT INTO KING FISCHER STREET, INTO DOUGLASDALE SHOPPING CENTRE, BACK INTO WILLIAM NICOL, TURN RIGHT INTO MONTE CASINO BULARVARD, INTO TAXI RANK AT MONTE CASINO (OFF-LOADING & PICK UP PASSENGERS), TURN LEFT INTO WITTENKOPEN ROAD, RIGHT INTO PINELOPE STREET, INTO FOURWAYS CROSSING SHOPPING CENTRE, LEFT INTO WILLIAM NICOL, INTO GRAIGAVON STREET, INTO FOURWAY SHOPPING CENTRE, BULAVARD INTO LONHILLE SHOPPING CENTRE, INTO TAXI LOADING BAY,

RETURN JOURNEY:

TURN RIGHT INTO LONEHILLE BOULEVARD, TURN LEFT INTO MAIN ROAD LEFT INTO ZINNIA ROAD INTO CASTLE KAYALAMI. BACK INTO MAIN ROAD. TURN RIGHT INTO WITKOPPEN ROAD, RIGHT INTO WILLIAM NICOL, AND LEFT INTO GRAIGAVON INTO FOURWAYS TAXI RANK. BACK TO JOHANNESBURG USING THE SAME ROUTE.

7.1.1.4. JOHANNESBURG PARK CENTRAL TAXI RANK/JACK MINCER (Origin), SANDTON MAIN TAXI RANK @ 5TH STREET (Destination) - GPCOJATA0328(1001KS1001KU00051467)FROM JOHANNESBURG PARK CENTRAL TAXI RANK/ JACK MINCER, TURN LEFT INTO TWIST, TURN RIGHT INTO CLARENDEN PLACE, PROCEED TO LOUIS BOTHA AVENUE, LEFT INTO HOUGHTON DRIVE INTO JOE SLOVO DRIVE, TURN RIGHT INTO NEWTON ROAD, TURN LEFT WEST STREET, PROCEED STRAIGHT INTO CENTRAL STREET. TURN RIGHT INTO PRETORIA STREET VIA OAKLANDS, LEFT INTO KRUGER STREET, TURN LEFT INTO ATHOL OAKLANDS ROADS VIA BERNAM, TURN LEFT INTO CENTRAL AVENUE, TURN RIGHT INTO RIVONIA ROAD. LEFT INTO SANDTON TAXI RANK, BACK INTO RIVONIA ROAD, TURN LEFT INTO GRAYSTON DRIVE, TURN RIGHT INTO 11TH STREET IN BENMORE. VIA PARKMORE BUS AND TAXI TERMINAL, PROCEED TO PARKMORE GARDERNS, TURN RIGHT INTO OLYMPIA AVENUE, PROCEED INTO COLERAINE DRIVE TURN LEFT INTO BALLYCLARE DRIVE, RIGHT INTO RIVER CLUB SHOPPING CETRE, LFET INTO CLERAINE DRIVE, TURN LEFT INTO SUMMIT DRIVE INTO RIVERSIDE SHOPING CENTRE, BACK INTO BRYNSTON DRIVE, BACK INTO SUMMIT DRIVE VIA MORNING SHOPPING CENTRE, PROCEED TO MORNING SIDE MANOR, BACK INTO RIVONIA ROAD, RIGHT INTO RIVONIA BOULERVARD,LEFT INTO 12TH STREET, PETER VALE BACK INTO RIVONIA ROAD, RIGHT INTO RIVONIA BOULERVARD,LEFT INTO 12TH STREET, PETER VALE BACK INTO RIVONIA ROAD, LEFT INTO WITKOPEN,R564, LEFT INTO CAMBRIDGE BUSINESS PARK, INTO CAMBRIDGE ROAD INTO PETER VALE, TURN RIGHT INTO PAULSHOF PROCEED TO UMHLANGA AVENUE, LEFT INTO WITKOPEN ROAD(R564), LEFT INTO RIVONIA ROAD, PROCEED TO LEEUKOP GOLF COURSE.RETURN TO LEEUKOP ROAD INTO THE SHOPPING CENTER, INTO RIVONIA ROAD,LEFT INTO WITKOPEN, LEFT INTO NANYUKI ROAD INT SUNNINGHILL BUSINNES PARK, BACK INTO NANYUKI ROAD INTO BOLLING AVENUE, INTO GALOR MANOR, RIGHT INTO GALOR MANOR SHOPPING CENTER, BACK INTO BOLLING ROAD, STRAIGHT INTO KRAMER VILLE CBD AREA, PROCEED TO CATHRINE STREET, INTO 5TH STREET TAXI RANK IN SANDTON.

7.1.1.5. JOHANNESBURG PARK CENTRAL TAXI RANK/JACK MINCER (Origin), WATERFRONT/AVENTURA GOLF MAIN TAXI RANK (Destination) - GPCOJATA0318(1001KS1001L100051460)FROM JOHANNESBURG PARK CENTRAL TAXI RANK, LEFT INTO TWIST, PROCEED TO CLAREDON PLACE, PROCEED TO EMPIRE ROAD, RIGHT INTO JAN SMUTS, LEFT INTO REPUBLIC ROAD, LEFT INTO WATER FRONT SHOPPING CENTRE (AVENTURA GOLF MAIN TAXI RANK).

RETURN: THE SAME ROUTE IN REVERSE UP TO EMPIRE ROAD, RIGHT INTO CLAREDON PLACE, RIGHT INTO CLAIM STREET, RIGHT INTO PLEIN STREETINTO JACK MINCER TAXI RANK

- 7.1.1.6. JOHANNESBURG PARK CENTRAL TAXI RANK/JACK MINCER (Origin), SANDTON MAIN TAXI RANK @ 5TH STREET (Destination) - GPCOJATA0329(1001KS1001KU00051458)FROM JOHANNESBURG PARK CENTRAL TAXI RANK, LEFT INTO TWIST STREET, RIGHT CLARENDON PLACE, PROCEED TO LOUIS BOTHA, LEFT HOUGHTON DRIVE, PROCEED TO JOE SLOVO DRIVE TURN INTO RIGHT 2ND STREET, LEFT INTO WEST STREET, PROCEED INTO CENTRAL STREET, RIGHT INTO KRUGER STREET, LEFT INTO ATHOL OAKLANDS, VIA BERNAM, LEFT INTO CORLETT DRIVE, RIGHT INTO RUDD, VIA ILLOVO, INTO RIVONIA ROAD, LEFT INTO WITKOPPEN, INTO CAMBRIDGE ROAD IN PETERVALE. BACK TO SANDTON MAIN TAXI RANK AT 5TH STREET AND BACK IN THE SAME ROUTE IN REVERSE.
- 7.1.1.7. JOHANNESBURG PARK CENTRAL TAXI RANK/JACK MINCER (Origin), BRYANSTON TEMPORARY ALLOCATED TAXI RANK (Destination) - GPCOJATA0317(1001KS1001L000051461)FROM JOHANNESBURG PARK CENTRAL TAXI RANK, TURN LEFT INTO TWIST STREET, INTO EMPIRE ROAD, RIGHT INTO JAN SMUTS AVENUE, RIGHT INTO WILLIAM NICOL HIGHWAY, INTO BRYANSTON SHOPPING CENTRE TEMPORARY ALLOCATED TAXI RANK AT CORNER HOBART ROAD AND WILLIAM NICOL HIGHWAY.

RETURN: INTO WILLIAM NICOL, VIA SILOWNS BACK INT WILLIAM NICOL, INTO JAN SMUTS, LEFT INTO EMPIRE, RIGHT INTO CLAIM STREET, AND RIGHT INTO PLEIN STREET INTO PARK CENTRAL.

7.1.1.8. ALEXANDRA MAIN TAXI RANK @ 15TH AVENUE (Origin), SANDTON MAIN TAXI RANK @ 5TH STREET (Destination) - GPCOJATA0331(1001KI1001KU00051436)FROM ALEXANDRA MAIN TAXI RANK @ 15TH AVENUE, TURN RIGHT INTO ROOSEVELDT, RIGHT INTO WATT STREET, INTO PAN AFRICA TAXI RANK, LEFT INTO 3RD STREET, TURN RIGHT INTO WATT STREET, LEFT INTO MAIN PRETORIA ROAD, TURN RIGHT ARKWRITE ROAD, PROCEED TO GRAYSTON DRIVE, TURN LEFT INTO KATHERINE STREET, TURN RIGHT INTO 5TH STREET TAXI RANK, LEFT INTO RIVONIA ROAD, TURN LEFT INTO WEST STREET, LEFT INTO GRAYSTON DRIVE, TURN RIGHT INTO 11TH AVENUE IN BENMORE, PROCEED INTO PARKMORE BUS TAXI TERMINALS, PROCEED TO PARKMORE GARDEN, TURN RIGHT INTO OLYMPIA AVENUE, PROCEED INTO CALORAIN DRIVE, TURN LEFT INTO BALLYCLARE DRIVE, RIGHT INTO RIVER CLUB SHOPPING CEBTRE, BACK INTO COLORANE DRIVE, LEFT INTO SUMMIT DRIVE, INTO BRYANSTON, TURN RIGHT INTO RIVERSIDE SHOPPING CENTRE, BACK INTO BRYNSTON DRIVE, INTO BRYNSTON SHOPPING CENTRE, BACK INTO BRYSTON DRIVE, INTO SUMMIT DIVE. INTO MORNING SIDE SHOPPING CENTRE, LEFT INTO RIVONIA ROAD VI AMORNING SIDE MANOR, INO RIVONIA BOULEVARD, BACK TO RIVONIA ROAD, LEFT INTO 12TH AVENUE, INTO PETERVALE SHOPPING CETRE, BACK INTO RIVONIA ROAD, LEFT INTO WITKOPEN ROAD, TURN RIGHT INTO PAULSHOF, BACK INTO WITKOPEN ROAD, TURN LEFT IN WILLIAM NICOL INOT MONTECASINO BOULEVARD, BACK IN WILLIAM NICOL DRIVE, VIA SLOWNS SHOPPING CENTER, BACK INTO WILLIAM NICOL, LEFT INTO KING FISHER STREET, PROCEED INTO DOUGLAS SHOPPING CENTRE, BACK INTO WILLIAM NICOL, LEFT INTO FOURWAY SHOPPING CENTRE, BACK INTO WILLIAM NICOL VIA FOURWAYS GARDEN VIA LONEHILL SHOPPING CENTRE. BACK INTO MAIN ROAD. LEFT INTO WITKOPEN, LEFT INTO SUNNINGHILL BUSINESS PARK, TURN BACK WITH NANYUKA STREET INTO BOWLING STREET INTO GALOR MANOR, INTO GALOR MANOR SHOPPING CENTRE, LEFT INTO KELVIN DRIVE, INTO WOODMEAD SHOPPING CENTRE, LEFT INTO MAIN PRETORIA ROAD, INTO GIBSON DRIVE, INTO BARKLEY SHOPPING CENTRE, INTO KELVIN SHOPPING CENTRE, BACK INTO MAIN PRETORIA, INTO WOODLANDS DRIVE, LEFT INTO BOWLING STREET, INTO KRAMERVILLE CBD AREA, INTO CATHRINE STREET, **RIGHT INTO 5TH STREET TAXI RANK**

RETURN WITH THE SAME ROUTE AS ABOVE IN REVERSE

7.1.1.9. JOHANNESBURG PARK CENTRAL TAXI RANK/JACK MINCER (Origin), RANDBURG MAIN TAXI RANK @ HOMESTEAD ROAD (Destination) - GPCOJATA0325(1001KS1001L700051457)FROM JOHANNESBURG PARK CENTRAL TAXI RANK, LEFT INTO TWIST STREET PROCEED INTO EMPIRE ROAD, RIGHT INTO JAN SMUTS AVENUE, LEFT INTO RANDBURG TAXI RANK (OFF-LOAD), BACK INTO JAN SMUTS, RIGHT INTO HENDRICK VERWOERD DRIVE, LEFT INTO HOMESTEAD TAXI RANK (OFF-LOAD), BACK INTO HENDRICK VERWOERD INTO MAIN ROAD, TURN LEFT INTO WILLIAM NICOL, INTO SLOWNS SHOPPING CENTRE, BACK INTO WILLIAM NICOL, RIGHT INTO PETER PLACE, INTO HOMESTEAD TAXI RANK. RETURN WITH THE SAME ROUTE AS ABOVE

1) AOGPGP011051 4	1 2) MP MDUNGE 7401125343080	,	PLACE, ORMONDO, GAUTENG, 2091 AXI ASSOCIATION
not available	New OL	5) 1 x 15 (Seating))
6)		Gazette Number:	GPGWR294(NEW APPL) (30 Jun 2017)

- 7.1.) Proposed List of Routes
- 7.1.1.) Minibus taxi-type service
- 7.1.1.1. RANDBURG MALL TAXI RANK @ JAN SMUTS & HENDRICK VERWOERD DRIVE (Origin), JOHANNESBURG PARK CENTRAL TAXI RANK/JACK MINCER (Destination) - GPCOJATA0340(1001L81001KS00051471)FROM RANDBURG MALL TAXI RANK AT JAN SMUTS AND HENDRICK VERWOERD AVENUES, TURN RIGHT INTO JAN SMUTS AVENUE, LEFT INTO WELLS AVENUE, PROCEED INTO MAIN AVENUE, RIGHT INTO 4TH AVENUE, PROCEED INTO 7TH AVENUE, LEFT INTO NEW TOWN AVENUE, VIA KILLARNEY, RIGHT INTO JOE SLOVO DRIVE, PROCEED INTO HOUGHTON DRIVE, RIGHT INTO LOUIS BOTHA AVENUE, TURN LEFT INTO CLAIM STREET, TURN RIGHT INTO PLEIN STREET INTO JACK MINCER/PARK CENTRAL TAXI RANK.

RETURN JOURNEY: LEFT INTO TWIST STREET, RIGHT INTO CLAREDON PLACE, THEN FOLLOW THE ROUTE AS ABOVE.

- 7.1.1.2. JOHANNESBURG PARK CENTRAL TAXI RANK/JACK MINCER (Origin), NORWOOD BUS AND TAXI TERMINAL AT ATHOL AND HAMLIN STREET (Destination) - GPCOJATA0321(1001KS1001L300051464)FROM JOHANNESBURG PARK CENTRAL TAXI RANK/ JACK MINCER TAXI RANK, LEFT INTO TWIST STREET, INTO CLAREDON PLACE, LOUIS BOTHA, TURN LEFT INTO OSBORN DRIVE, TURN RIGHT INTO GRANT AVENUE, PROCEED INTO 6TH AVENUE, TURN RIGHT INTO NORWOOD SHOPPING CENTRE, BACK INTO 6TH AVENUE, TURN RIGHT INTO HAMLIN EXTENSION, TURN INTO BUS AND TAXI TERMINAL AT ATHOL ROAD, BACK INTO HAMLIN STREET, TURN RIGHT INTO SCOTTS STREET (OFF-LOAD & PICK UP PASSENGERS), BACK INTO HAMLIN STREET, INTO BUS & TAXI TERMINAL AND RETURN VIA THE SAME ROUTE IN REVERSE.
- 7.1.1.3. JOHANNESBURG PARK CENTRAL TAXI RANK/JACK MINCER (Origin), SANDTON MAIN TAXI RANK @ 5TH STREET (Destination) - GPCOJATA0329(1001KS1001KU00051458)FROM JOHANNESBURG PARK CENTRAL TAXI RANK, LEFT INTO TWIST STREET, RIGHT CLARENDON PLACE, PROCEED TO LOUIS BOTHA, LEFT HOUGHTON DRIVE, PROCEED TO JOE SLOVO DRIVE TURN INTO RIGHT 2ND STREET, LEFT INTO WEST STREET, PROCEED INTO CENTRAL STREET, RIGHT INTO KRUGER STREET, LEFT INTO ATHOL OAKLANDS, VIA BERNAM, LEFT INTO CORLETT DRIVE, RIGHT INTO RUDD, VIA ILLOVO, INTO RIVONIA ROAD, LEFT INTO WITKOPPEN, INTO CAMBRIDGE ROAD IN PETERVALE. BACK TO SANDTON MAIN TAXI RANK AT 5TH STREET AND BACK IN THE SAME ROUTE IN REVERSE.
- 7.1.1.4. JOHANNESBURG PARK CENTRAL TAXI RANK/JACK MINCER (Origin), BRYANSTON TEMPORARY ALLOCATED TAXI RANK (Destination) - GPCOJATA0317(1001KS1001L000051461)FROM JOHANNESBURG PARK CENTRAL TAXI RANK, TURN LEFT INTO TWIST STREET, INTO EMPIRE ROAD, RIGHT INTO JAN SMUTS AVENUE, RIGHT INTO WILLIAM NICOL HIGHWAY, INTO BRYANSTON SHOPPING CENTRE TEMPORARY ALLOCATED TAXI RANK AT CORNER HOBART ROAD AND WILLIAM NICOL HIGHWAY.

RETURN: INTO WILLIAM NICOL, VIA SILOWNS BACK INT WILLIAM NICOL, INTO JAN SMUTS, LEFT INTO EMPIRE, RIGHT INTO CLAIM STREET, AND RIGHT INTO PLEIN STREET INTO PARK CENTRAL.

7.1.1.5. JOHANNESBURG PARK CENTRAL TAXI RANK/JACK MINCER (Origin), FOURWAYS SHOPPING CENTRE MAIN TAXI RANK (Destination) - GPCOJATA0338(1001KS1001LE00051466)FROM JOHANNESBURG PARK CENTRAL TAXI RANK/ JACK MINCER, TURN LEFT INTO TWIST STREET, TURN RIGHT INTO CLAREDON PLACE, PROCEED TO LOUIS BOTHA AVENUE, TURN LEFT INTO HOUGHTON DRIVE, PROCEED TO JOE SLOVO DRIVE, INTO N1 NORTH, PROCEED TO BEN SCHOEMAN INTO ROODEPOORT HIGHWAY, TURN LEFT R511 WILLIAM NICOL DRIVE, TURN SLOWNS SHOPPING CENTER, BACK INTO WILLIAM NICOL, LEFT INTO KING FISCHER STREET, INTO DOUGLASDALE SHOPPING CENTRE, BACK INTO WILLIAM NICOL, TURN RIGHT INTO MONTE CASINO BULARVARD, INTO TAXI RANK AT MONTE CASINO (OFF-LOADING & PICK UP PASSENGERS), TURN LEFT INTO WITTENKOPEN ROAD, RIGHT INTO PINELOPE STREET, INTO FOURWAYS CROSSING SHOPPING CENTRE,

LEFT INTO WILLIAM NICOL, INTO GRAIGAVON STREET, INTO FOURWAY SHOPPING CENTRE (OFF-LOADING PASSENGERS), PROCEED TO ROOS STREET, TURN RIGHT INTO URANIUM STREET, RIGHT INTO LONEHILL BULAVARD INTO LONHILLE SHOPPING CENTRE, INTO TAXI LOADING BAY,

RETURN JOURNEY:

TURN RIGHT INTO LONEHILLE BOULEVARD, TURN LEFT INTO MAIN ROAD LEFT INTO ZINNIA ROAD INTO CASTLE KAYALAMI. BACK INTO MAIN ROAD. TURN RIGHT INTO WITKOPPEN ROAD, RIGHT INTO WILLIAM NICOL, AND LEFT INTO GRAIGAVON INTO FOURWAYS TAXI RANK. BACK TO JOHANNESBURG USING THE SAME ROUTE.

- 7.1.1.6. JOHANNESBURG PARK CENTRAL TAXI RANK/JACK MINCER (Origin), SANDTON MAIN TAXI RANK @ 5TH STREET (Destination) - GPCOJATA0328(1001KS1001KU00051467)FROM JOHANNESBURG PARK CENTRAL TAXI RANK/ JACK MINCER, TURN LEFT INTO TWIST, TURN RIGHT INTO CLARENDEN PLACE, PROCEED TO LOUIS BOTHA AVENUE, LEFT INTO HOUGHTON DRIVE INTO JOE SLOVO DRIVE, TURN RIGHT INTO NEWTON ROAD, TURN LEFT WEST STREET, PROCEED STRAIGHT INTO CENTRAL STREET. TURN RIGHT INTO PRETORIA STREET VIA OAKLANDS, LEFT INTO KRUGER STREET, TURN LEFT INTO ATHOL OAKLANDS ROADS VIA BERNAM, TURN LEFT INTO CENTRAL AVENUE, TURN RIGHT INTO RIVONIA ROAD. LEFT INTO SANDTON TAXI RANK, BACK INTO RIVONIA ROAD, TURN LEFT INTO GRAYSTON DRIVE, TURN RIGHT INTO 11TH STREET IN BENMORE. VIA PARKMORE BUS AND TAXI TERMINAL , PROCEED TO PARKMORE GARDERNS, TURN RIGHT INTO OLYMPIA AVENUE, PROCEED INTO COLERAINE DRIVE TURN LEFT INTO BALLYCLARE DRIVE, RIGHT INTO RIVER CLUB SHOPPING CETRE, LFET INTO COLERAINE DRIVE, TURN LEFT INTO SUMMIT DRIVE INTO RIVERSIDE SHOPING CENTRE, BACK INTO BRYNSTON DRIVE, BACK INTO SUMMIT DRIVE VIA MORNING SHOPPING CENTRE, PROCEED TO MORNING SIDE MANOR, BACK INTO RIVONIA ROAD, RIGHT INTO RIVONIA BOULERVARD, LEFT INTO 12TH STREET, PETER VALE BACK INTO RIVONIA ROAD, LEFT INTO WITKOPEN, R564, LEFT INTO CAMBRIDGE BUSINESS PARK, INTO CAMBRIDGE ROAD INTO PETER VALE, TURN RIGHT INTO PAULSHOF PROCEED TO UMHLANGA AVENUE, LEFT INTO WITKOPEN ROAD(R564), LEFT INTO RIVONIA ROAD, PROCEED TO LEEUKOP GOLF COURSE.RETURN TO LEEUKOP ROAD INTO THE SHOPPING CENTER, INTO RIVONIA ROAD, LEFT INTO WITKOPEN, LEFT INTO NANYUKI ROAD INT SUNNINGHILL BUSINNES PARK, BACK INTO NANYUKI ROAD INTO BOLLING AVENUE, INTO GALOR MANOR, RIGHT INTO GALOR MANOR SHOPPING CENTER. BACK INTO BOLLING ROAD. STRAIGHT INTO KRAMER VILLE CBD AREA. PROCEED TO CATHRINE STREET, INTO 5TH STREET TAXI RANK IN SANDTON.
- 7.1.1.7. JOHANNESBURG PARK CENTRAL TAXI RANK/JACK MINCER (Origin), RANDBURG MAIN TAXI RANK @ HOMESTEAD ROAD (Destination) - GPCOJATA0325(1001KS1001L700051457)FROM JOHANNESBURG PARK CENTRAL TAXI RANK, LEFT INTO TWIST STREET PROCEED INTO EMPIRE ROAD, RIGHT INTO JAN SMUTS AVENUE, LEFT INTO RANDBURG TAXI RANK (OFF-LOAD), BACK INTO JAN SMUTS, RIGHT INTO HENDRICK VERWOERD DRIVE, LEFT INTO HOMESTEAD TAXI RANK (OFF-LOAD), BACK INTO HENDRICK VERWOERD INTO MAIN ROAD, TURN LEFT INTO WILLIAM NICOL, INTO SLOWNS SHOPPING CENTRE, BACK INTO WILLIAM NICOL, RIGHT INTO PETER PLACE, INTO HOMESTEAD TAXI RANK. RETURN WITH THE SAME ROUTE AS ABOVE

1) AOGPGP0110511 2) MP MDUNGE 7401125343080 5	3) 24 RICHMONT PLACE, ORMONDO, GAUTENG, 2091 ALEXANDRA TAXI ASSOCIATION
4) not available New OL	5) 1 x 15 (Seating)
6)	Gazette Number: GPGWR294(NEW APPL) (30 Jun

- 7.1.) Proposed List of Routes
- 7.1.1.) Minibus taxi-type service
- 7.1.1.1. JOHANNESBURG PARK CENTRAL TAXI RANK/JACK MINCER (Origin), RANDBURG MAIN TAXI RANK @ HOMESTEAD ROAD (Destination) - GPCOJATA0325(1001KS1001L700051457)FROM JOHANNESBURG PARK CENTRAL TAXI RANK, LEFT INTO TWIST STREET PROCEED INTO EMPIRE ROAD, RIGHT INTO JAN SMUTS AVENUE, LEFT INTO RANDBURG TAXI RANK (OFF-LOAD), BACK INTO JAN SMUTS, RIGHT INTO HENDRICK VERWOERD DRIVE, LEFT INTO HOMESTEAD TAXI RANK (OFF-LOAD), BACK INTO HENDRICK VERWOERD INTO MAIN ROAD, TURN LEFT INTO WILLIAM NICOL, INTO SLOWNS SHOPPING CENTRE, BACK INTO WILLIAM NICOL, RIGHT INTO PETER PLACE, INTO HOMESTEAD TAXI RANK. RETURN WITH THE SAME ROUTE AS ABOVE

2017)

7.1.1.2. JOHANNESBURG PARK CENTRAL TAXI RANK/JACK MINCER (Origin), BRYANSTON TEMPORARY ALLOCATED

TAXI RANK (Destination) - GPCOJATA0317(1001KS1001L000051461)FROM JOHANNESBURG PARK CENTRAL TAXI RANK, TURN LEFT INTO TWIST STREET, INTO EMPIRE ROAD, RIGHT INTO JAN SMUTS AVENUE, RIGHT INTO WILLIAM NICOL HIGHWAY, INTO BRYANSTON SHOPPING CENTRE TEMPORARY ALLOCATED TAXI RANK AT CORNER HOBART ROAD AND WILLIAM NICOL HIGHWAY.

RETURN: INTO WILLIAM NICOL, VIA SILOWNS BACK INT WILLIAM NICOL, INTO JAN SMUTS, LEFT INTO EMPIRE, RIGHT INTO CLAIM STREET, AND RIGHT INTO PLEIN STREET INTO PARK CENTRAL.

- 7.1.1.3. JOHANNESBURG PARK CENTRAL TAXI RANK/JACK MINCER (Origin), NORWOOD BUS AND TAXI TERMINAL AT ATHOL AND HAMLIN STREET (Destination) - GPCOJATA0321(1001KS1001L300051464)FROM JOHANNESBURG PARK CENTRAL TAXI RANK/ JACK MINCER TAXI RANK, LEFT INTO TWIST STREET, INTO CLAREDON PLACE, LOUIS BOTHA, TURN LEFT INTO OSBORN DRIVE, TURN RIGHT INTO GRANT AVENUE, PROCEED INTO 6TH AVENUE, TURN RIGHT INTO NORWOOD SHOPPING CENTRE, BACK INTO 6TH AVENUE, TURN RIGHT INTO HAMLIN EXTENSION, TURN INTO BUS AND TAXI TERMINAL AT ATHOL ROAD, BACK INTO HAMLIN STREET, TURN RIGHT INTO SCOTTS STREET (OFF-LOAD & PICK UP PASSENGERS), BACK INTO HAMLIN STREET, INTO BUS & TAXI TERMINAL AND RETURN VIA THE SAME ROUTE IN REVERSE.
- 7.1.1.4. JOHANNESBURG PARK CENTRAL TAXI RANK/JACK MINCER (Origin), SANDTON MAIN TAXI RANK @ 5TH STREET (Destination) - GPCOJATA0328(1001KS1001KU00051467)FROM JOHANNESBURG PARK CENTRAL TAXI RANK/ JACK MINCER, TURN LEFT INTO TWIST, TURN RIGHT INTO CLARENDEN PLACE, PROCEED TO LOUIS BOTHA AVENUE, LEFT INTO HOUGHTON DRIVE INTO JOE SLOVO DRIVE, TURN RIGHT INTO NEWTON ROAD, TURN LEFT WEST STREET, PROCEED STRAIGHT INTO CENTRAL STREET. TURN RIGHT INTO PRETORIA STREET VIA OAKLANDS, LEFT INTO KRUGER STREET, TURN LEFT INTO ATHOL OAKLANDS ROADS VIA BERNAM, TURN LEFT INTO CENTRAL AVENUE, TURN RIGHT INTO RIVONIA ROAD. LEFT INTO SANDTON TAXI RANK, BACK INTO RIVONIA ROAD, TURN LEFT INTO GRAYSTON DRIVE, TURN RIGHT INTO 11TH STREET IN BENMORE. VIA PARKMORE BUS AND TAXI TERMINAL , PROCEED TO PARKMORE GARDERNS, TURN RIGHT INTO OLYMPIA AVENUE, PROCEED INTO COLERAINE DRIVE TURN LEFT INTO BALLYCLARE DRIVE, RIGHT INTO RIVER CLUB SHOPPING CETRE, LFET INTO COLERAINE DRIVE, TURN LEFT INTO SUMMIT DRIVE INTO RIVERSIDE SHOPING CENTRE, BACK INTO BRYNSTON DRIVE, BACK INTO SUMMIT DRIVE VIA MORNING SHOPPING CENTRE, PROCEED TO MORNING SIDE MANOR, BACK INTO RIVONIA ROAD, RIGHT INTO RIVONIA BOULERVARD, LEFT INTO 12TH STREET, PETER VALE BACK INTO RIVONIA ROAD, LEFT INTO WITKOPEN, R564, LEFT INTO CAMBRIDGE BUSINESS PARK. INTO CAMBRIDGE ROAD INTO PETER VALE, TURN RIGHT INTO PAULSHOF PROCEED TO UMHLANGA AVENUE, LEFT INTO WITKOPEN ROAD(R564), LEFT INTO RIVONIA ROAD, PROCEED TO LEEUKOP GOLF COURSE.RETURN TO LEEUKOP ROAD INTO THE SHOPPING CENTER, INTO RIVONIA ROAD, LEFT INTO WITKOPEN, LEFT INTO NANYUKI ROAD INT SUNNINGHILL BUSINNES PARK, BACK INTO NANYUKI ROAD INTO BOLLING AVENUE, INTO GALOR MANOR, RIGHT INTO GALOR MANOR SHOPPING CENTER, BACK INTO BOLLING ROAD, STRAIGHT INTO KRAMER VILLE CBD AREA, PROCEED TO CATHRINE STREET. INTO 5TH STREET TAXI RANK IN SANDTON.
- 7.1.1.5. JOHANNESBURG PARK CENTRAL TAXI RANK/JACK MINCER (Origin), FOURWAYS SHOPPING CENTRE MAIN TAXI RANK (Destination) - GPCOJATA0338(1001KS1001LE00051466)FROM JOHANNESBURG PARK CENTRAL TAXI RANK/ JACK MINCER, TURN LEFT INTO TWIST STREET, TURN RIGHT INTO CLAREDON PLACE, PROCEED TO LOUIS BOTHA AVENUE, TURN LEFT INTO HOUGHTON DRIVE, PROCEED TO JOE SLOVO DRIVE, INTO N1 NORTH, PROCEED TO BEN SCHOEMAN INTO ROODEPOORT HIGHWAY, TURN LEFT R511 WILLIAM NICOL DRIVE, TURN SLOWNS SHOPPING CENTER, BACK INTO WILLIAM NICOL, LEFT INTO KING FISCHER STREET, INTO DOUGLASDALE SHOPPING CENTRE, BACK INTO WILLIAM NICOL, TURN RIGHT INTO MONTE CASINO BULARVARD, INTO TAXI RANK AT MONTE CASINO (OFF-LOADING & PICK UP PASSENGERS), TURN LEFT INTO WITTENKOPEN ROAD, RIGHT INTO PINELOPE STREET, INTO FOURWAYS CROSSING SHOPPING CENTRE, LEFT INTO WILLIAM NICOL, INTO GRAIGAVON STREET, INTO FOURWAY SHOPPING CENTRE, DASSENGERS), PROCEED TO ROOS STREET, TURN RIGHT INTO URANIUM STREET, RIGHT INTO LONEHILL BULAVARD INTO LONHILLE SHOPPING CENTRE, INTO TAXI LOADING BAY,

RETURN JOURNEY:

TURN RIGHT INTO LONEHILLE BOULEVARD, TURN LEFT INTO MAIN ROAD LEFT INTO ZINNIA ROAD INTO CASTLE KAYALAMI. BACK INTO MAIN ROAD. TURN RIGHT INTO WITKOPPEN ROAD, RIGHT INTO WILLIAM NICOL, AND LEFT INTO GRAIGAVON INTO FOURWAYS TAXI RANK. BACK TO JOHANNESBURG USING THE SAME ROUTE.

7.1.1.6. JOHANNESBURG PARK CENTRAL TAXI RANK/JACK MINCER (Origin), SANDTON MAIN TAXI RANK @ 5TH STREET (Destination) - GPCOJATA0329(1001KS1001KU00051458)FROM JOHANNESBURG PARK CENTRAL TAXI RANK, LEFT INTO TWIST STREET, RIGHT CLARENDON PLACE, PROCEED TO LOUIS BOTHA, LEFT HOUGHTON

DRIVE, PROCEED TO JOE SLOVO DRIVE TURN INTO RIGHT 2ND STREET, LEFT INTO WEST STREET, PROCEED INTO CENTRAL STREET, RIGHT INTO KRUGER STREET, LEFT INTO ATHOL OAKLANDS, VIA BERNAM, LEFT INTO CORLETT DRIVE, RIGHT INTO RUDD, VIA ILLOVO, INTO RIVONIA ROAD, LEFT INTO WITKOPPEN, INTO CAMBRIDGE ROAD IN PETERVALE. BACK TO SANDTON MAIN TAXI RANK AT 5TH STREET AND BACK IN THE SAME ROUTE IN REVERSE.

7.1.1.7. RANDBURG MALL TAXI RANK @ JAN SMUTS & HENDRICK VERWOERD DRIVE (Origin), JOHANNESBURG PARK CENTRAL TAXI RANK/JACK MINCER (Destination) - GPCOJATA0340(1001L81001KS00051471)FROM RANDBURG MALL TAXI RANK AT JAN SMUTS AND HENDRICK VERWOERD AVENUES, TURN RIGHT INTO JAN SMUTS AVENUE, LEFT INTO WELLS AVENUE, PROCEED INTO MAIN AVENUE, RIGHT INTO 4TH AVENUE, PROCEED INTO 7TH AVENUE, LEFT INTO NEW TOWN AVENUE, VIA KILLARNEY, RIGHT INTO JOE SLOVO DRIVE, PROCEED INTO HOUGHTON DRIVE, RIGHT INTO LOUIS BOTHA AVENUE, TURN LEFT INTO CLAIM STREET, TURN RIGHT INTO PLEIN STREET INTO JACK MINCER/PARK CENTRAL TAXI RANK.

RETURN JOURNEY: LEFT INTO TWIST STREET, RIGHT INTO CLAREDON PLACE, THEN FOLLOW THE ROUTE AS ABOVE.

7.1.1.8. JOHANNESBURG JACK MINCER TAXI RANK (Origin), QUEENS (Parktown Estate) (Destination) -GPCOJATA0341(1001YI135KIH00058476)FROM JOHANNESBURG PARK CENTRAL / JACK MINCER TAXI RANK, LOAD, TURN RIGHT INTO TWIST STREET, TURN LEFT INTO CLARENDON PLACE, TURN LEFT INTO BOUNDARY ROAD, TURN LEFT INTO RIDGE ROAD, TURN RIGHT INTO YORK STREET, PROCEED INTO JUBILEE STREET, TURN RIGHT INTO QUEENS STREET, PROCEED TO JOHANNESBURG HOSPITAL TAXI RANK, DROP OFF AND LOAD.

RETURN ROUTE FROM JOHANNEBSURG HOSPITAL TAXI RANK, LOAD, TURN LEFT INTO JUBILEE STREET, PROCEED AND TURN LEFT INTO RIDGE ROAD, TURN RIGHT INTO BOUNDARY ROAD, TURN RIGHT INTO WILLIES ROAD, TURN LEFT INTO CLAIM STREET, TURN RIGHT INTO PLEIN STREET, PROCEED INTO JOHANNESBURG PARK CENTRAL TAXI RANK, DROP OFF AND LOAD.

1) AOGPGP0110532 2) FK MCHUNU 6604045385088 0	3) 337 SKOSANA SECTION, KATLEHONG, EKURHULENI, 1431 ALEXANDRA TAXI ASSOCIATION
4) not available New OL	5) 1 x 14 (Seating)
6)	Gazette Number: GPGWR294(NEW APPL) (30 Jun 2017)

7.1.) Proposed List of Routes

7.1.1.) Minibus taxi-type service

7.1.1.1. JOHANNESBURG PARK CENTRAL TAXI RANK/JACK MINCER (Origin), BRYANSTON TEMPORARY ALLOCATED TAXI RANK (Destination) - GPCOJATA0317(1001KS1001L000051461)FROM JOHANNESBURG PARK CENTRAL TAXI RANK, TURN LEFT INTO TWIST STREET, INTO EMPIRE ROAD, RIGHT INTO JAN SMUTS AVENUE, RIGHT INTO WILLIAM NICOL HIGHWAY, INTO BRYANSTON SHOPPING CENTRE TEMPORARY ALLOCATED TAXI RANK AT CORNER HOBART ROAD AND WILLIAM NICOL HIGHWAY.

RETURN: INTO WILLIAM NICOL, VIA SILOWNS BACK INT WILLIAM NICOL, INTO JAN SMUTS, LEFT INTO EMPIRE, RIGHT INTO CLAIM STREET, AND RIGHT INTO PLEIN STREET INTO PARK CENTRAL.

- 7.1.1.2. JOHANNESBURG PARK CENTRAL TAXI RANK/JACK MINCER (Origin), RANDBURG MAIN TAXI RANK @ HOMESTEAD ROAD (Destination) - GPCOJATA0325(1001KS1001L700051457)FROM JOHANNESBURG PARK CENTRAL TAXI RANK, LEFT INTO TWIST STREET PROCEED INTO EMPIRE ROAD, RIGHT INTO JAN SMUTS AVENUE, LEFT INTO RANDBURG TAXI RANK (OFF-LOAD), BACK INTO JAN SMUTS, RIGHT INTO HENDRICK VERWOERD DRIVE, LEFT INTO HOMESTEAD TAXI RANK (OFF-LOAD), BACK INTO HENDRICK VERWOERD INTO MAIN ROAD, TURN LEFT INTO WILLIAM NICOL, INTO SLOWNS SHOPPING CENTRE, BACK INTO WILLIAM NICOL, RIGHT INTO PETER PLACE, INTO HOMESTEAD TAXI RANK. RETURN WITH THE SAME ROUTE AS ABOVE
- 7.1.1.3. JOHANNESBURG PARK CENTRAL TAXI RANK/JACK MINCER (Origin), FOURWAYS SHOPPING CENTRE MAIN TAXI RANK (Destination) - GPCOJATA0338(1001KS1001LE00051466)FROM JOHANNESBURG PARK CENTRAL TAXI RANK/ JACK MINCER, TURN LEFT INTO TWIST STREET, TURN RIGHT INTO CLAREDON PLACE, PROCEED TO LOUIS BOTHA AVENUE, TURN LEFT INTO HOUGHTON DRIVE, PROCEED TO JOE SLOVO DRIVE, INTO N1 NORTH, PROCEED TO BEN SCHOEMAN INTO ROODEPOORT HIGHWAY, TURN LEFT R511 WILLIAM NICOL

DRIVE, TURN SLOWNS SHOPPING CENTER, BACK INTO WILLIAM NICOL, LEFT INTO KING FISCHER STREET, INTO DOUGLASDALE SHOPPING CENTRE, BACK INTO WILLIAM NICOL, TURN RIGHT INTO MONTE CASINO BULARVARD, INTO TAXI RANK AT MONTE CASINO (OFF-LOADING & PICK UP PASSENGERS), TURN LEFT INTO WITTENKOPEN ROAD, RIGHT INTO PINELOPE STREET, INTO FOURWAYS CROSSING SHOPPING CENTRE, LEFT INTO WILLIAM NICOL, INTO GRAIGAVON STREET, INTO FOURWAY SHOPPING CENTRE (OFF-LOADING PASSENGERS), PROCEED TO ROOS STREET, TURN RIGHT INTO URANIUM STREET, RIGHT INTO LONEHILL BULAVARD INTO LONHILLE SHOPPING CENTRE, INTO TAXI LOADING BAY,

RETURN JOURNEY:

TURN RIGHT INTO LONEHILLE BOULEVARD, TURN LEFT INTO MAIN ROAD LEFT INTO ZINNIA ROAD INTO CASTLE KAYALAMI. BACK INTO MAIN ROAD. TURN RIGHT INTO WITKOPPEN ROAD, RIGHT INTO WILLIAM NICOL, AND LEFT INTO GRAIGAVON INTO FOURWAYS TAXI RANK. BACK TO JOHANNESBURG USING THE SAME ROUTE.

7.1.1.4. RANDBURG MALL TAXI RANK @ JAN SMUTS & HENDRICK VERWOERD DRIVE (Origin), JOHANNESBURG PARK CENTRAL TAXI RANK/JACK MINCER (Destination) - GPCOJATA0340(1001L81001KS00051471)FROM RANDBURG MALL TAXI RANK AT JAN SMUTS AND HENDRICK VERWOERD AVENUES, TURN RIGHT INTO JAN SMUTS AVENUE, LEFT INTO WELLS AVENUE, PROCEED INTO MAIN AVENUE, RIGHT INTO 4TH AVENUE, PROCEED INTO 7TH AVENUE, LEFT INTO NEW TOWN AVENUE, VIA KILLARNEY, RIGHT INTO JOE SLOVO DRIVE, PROCEED INTO HOUGHTON DRIVE, RIGHT INTO LOUIS BOTHA AVENUE, TURN LEFT INTO CLAIM STREET, TURN RIGHT INTO PLEIN STREET INTO JACK MINCER/PARK CENTRAL TAXI RANK.

RETURN JOURNEY: LEFT INTO TWIST STREET, RIGHT INTO CLAREDON PLACE, THEN FOLLOW THE ROUTE AS ABOVE.

- 7.1.1.5. JOHANNESBURG PARK CENTRAL TAXI RANK/JACK MINCER (Origin), NORWOOD BUS AND TAXI TERMINAL AT ATHOL AND HAMLIN STREET (Destination) - GPCOJATA0321(1001KS1001L300051464)FROM JOHANNESBURG PARK CENTRAL TAXI RANK/ JACK MINCER TAXI RANK, LEFT INTO TWIST STREET, INTO CLAREDON PLACE, LOUIS BOTHA, TURN LEFT INTO OSBORN DRIVE, TURN RIGHT INTO GRANT AVENUE, PROCEED INTO 6TH AVENUE, TURN RIGHT INTO NORWOOD SHOPPING CENTRE, BACK INTO 6TH AVENUE, TURN RIGHT INTO HAMLIN EXTENSION, TURN INTO BUS AND TAXI TERMINAL AT ATHOL ROAD, BACK INTO HAMLIN STREET, TURN RIGHT INTO SCOTTS STREET (OFF-LOAD & PICK UP PASSENGERS), BACK INTO HAMLIN STREET, INTO BUS & TAXI TERMINAL AND RETURN VIA THE SAME ROUTE IN REVERSE.
- 7.1.1.6. JOHANNESBURG PARK CENTRAL TAXI RANK/JACK MINCER (Origin), MIDRAND MAIN TAXI RANK @ HALFWAY HOUSE (Destination) - GPCOJATA0339(1001KS1001KN00051463)FROM JOHANNESBURG PARK CENTRAL TAXI RANK/ JACK MINCER IN NOORD STREET INTO TWIST STREET, INTO CLARENDON PLACE, INTO LOUIS BOTHA AVENUE, INTO HOUGHTON DRIVE, INTO N1 NORTH. RIGHT MALBORO DRIVE, LEFT INTO MAIN PRETORIA ROAD VIA KELVIN, RIGHT INTO GIBSON DRIVE, INTO BUCCLEUCH SHOPPING CENTRE, BACK INTO MAIN PRETORIA ROAD, RIGHT INTO WOODMEAD DRIVE, RIGHT INTO WOODMEAD SHOPPING CENTRE (OFF-LOAD & PICK-UP PASSENGERS), BACK INTO WOODMEAD DRIVE, TURN RIGHT INTO R564, WOODMEAD NORTH, TURN LEFT INTO MAIN PRETORIA ROAD, TURN LEFT INTO ALLANDALE DRIVE, TURN RIGHT INTO BEKKER STREET, INTO WATERFALL PARK (OFF-LOAD & PICK-UP PASSENGERS), PROCEED INTO VORNA VALLEY SHOPPING CENTRE, BACK INTO LEVER ROAD, PROCEED TO HALFWAY SHOPPING CENTRE, BACK TO LEVER ROAD, INTO MIDWAY SHOPPING CENTRE, PROCEED TO SUPER SPAR SHOPPING CENTRE, PROCEED TO CARLSWALD SURBURB, BACK INTO LEVER ROAD, PROCEED TO MIDWAY SHOPPING CENTRE, PROCEED INTO VODA WORLD, THEN PROCEED TO NOORDWYK SHOPPING CENTRE, BACK INTO LEVER ROAD, INTO LE ROUX AVE, VIA CENETARY CENTRE, INTO GRAND CENTRAL (OFF-LOAD & PICK UP PASSENGERS), BACK INTO RICHARDS AVENUE, VIA GALLAGER ESTATE, TURN INTO MAIN PRETORIA ROAD, INTO HALFWAY HOUSE TAXI RANK, TURN RIGHT INTO MAIN PRETORIA ROAD VIA CROWTHRONE, BACK INTO MAIN PRETORIA ROAD, INTO COOPERATE PARK INDUSTRY, BACK TO PRETORIA ROAD INTO COOPERATES PARK NORTH, TURN RIGHT INTO SAMRAND PARK, TURN LEFT INTO OLIEVENHOUTBOSCH VIA KOSMOSDAL INDUSTRY (PICK UP & OFF-LOAD), INTO SAMRAND INDUSTRIAL AREA, BACK WITH THE SAME ROUTE TO JOHANNESBURG IN REVERSE.

1) AOGPGP0110532 2) DP MTSHALI 6201235672084 6

4) not available New OL

6)

3) PO BOX 73, BERGVLEI, BERGVLEI, 2012 ALEXANDRA TAXI ASSOCIATION
5) 1 x 14 (Seating)
Gazette Number: GPGWR294(NEW APPL) (30 Jun 2017)

7.1.) Proposed List of Routes

7.1.1.) Minibus taxi-type service

- 7.1.1.1. JOHANNESBURG PARK CENTRAL TAXI RANK/JACK MINCER (Origin), SANDTON MAIN TAXI RANK @ 5TH STREET (Destination) - GPCOJATA0329(1001KS1001KU00051458)FROM JOHANNESBURG PARK CENTRAL TAXI RANK, LEFT INTO TWIST STREET, RIGHT CLARENDON PLACE, PROCEED TO LOUIS BOTHA, LEFT HOUGHTON DRIVE, PROCEED TO JOE SLOVO DRIVE TURN INTO RIGHT 2ND STREET, LEFT INTO WEST STREET, PROCEED INTO CENTRAL STREET, RIGHT INTO KRUGER STREET, LEFT INTO ATHOL OAKLANDS, VIA BERNAM, LEFT INTO CORLETT DRIVE, RIGHT INTO RUDD, VIA ILLOVO, INTO RIVONIA ROAD, LEFT INTO WITKOPPEN, INTO CAMBRIDGE ROAD IN PETERVALE. BACK TO SANDTON MAIN TAXI RANK AT 5TH STREET AND BACK IN THE SAME ROUTE IN REVERSE.
- 7.1.1.2. JOHANNESBURG PARK CENTRAL TAXI RANK/JACK MINCER (Origin), NORWOOD BUS AND TAXI TERMINAL AT ATHOL AND HAMLIN STREET (Destination) - GPCOJATA0321(1001KS1001L300051464)FROM JOHANNESBURG PARK CENTRAL TAXI RANK/ JACK MINCER TAXI RANK, LEFT INTO TWIST STREET, INTO CLAREDON PLACE, LOUIS BOTHA, TURN LEFT INTO OSBORN DRIVE, TURN RIGHT INTO GRANT AVENUE, PROCEED INTO 6TH AVENUE, TURN RIGHT INTO NORWOOD SHOPPING CENTRE, BACK INTO 6TH AVENUE, TURN RIGHT INTO HAMLIN EXTENSION, TURN INTO BUS AND TAXI TERMINAL AT ATHOL ROAD, BACK INTO HAMLIN STREET, TURN RIGHT INTO SCOTTS STREET (OFF-LOAD & PICK UP PASSENGERS), BACK INTO HAMLIN STREET, INTO BUS & TAXI TERMINAL AND RETURN VIA THE SAME ROUTE IN REVERSE.
- 7.1.1.3. JOHANNESBURG PARK CENTRAL TAXI RANK/JACK MINCER (Origin), FOURWAYS SHOPPING CENTRE MAIN TAXI RANK (Destination) - GPCOJATA0338(1001KS1001LE00051466)FROM JOHANNESBURG PARK CENTRAL TAXI RANK/ JACK MINCER, TURN LEFT INTO TWIST STREET, TURN RIGHT INTO CLAREDON PLACE, PROCEED TO LOUIS BOTHA AVENUE, TURN LEFT INTO HOUGHTON DRIVE, PROCEED TO JOE SLOVO DRIVE, INTO N1 NORTH, PROCEED TO BEN SCHOEMAN INTO ROODEPOORT HIGHWAY, TURN LEFT R511 WILLIAM NICOL DRIVE, TURN SLOWNS SHOPPING CENTER, BACK INTO WILLIAM NICOL, LEFT INTO KING FISCHER STREET, INTO DOUGLASDALE SHOPPING CENTRE, BACK INTO WILLIAM NICOL, TURN RIGHT INTO MONTE CASINO BULARVARD, INTO TAXI RANK AT MONTE CASINO (OFF-LOADING & PICK UP PASSENGERS), TURN LEFT INTO WITTENKOPEN ROAD, RIGHT INTO PINELOPE STREET, INTO FOURWAYS CROSSING SHOPPING CENTRE, LEFT INTO WILLIAM NICOL, INTO GRAIGAVON STREET, INTO FOURWAY SHOPPING CENTRE, DASSENGERS), PROCEED TO ROOS STREET, TURN RIGHT INTO URANIUM STREET, RIGHT INTO LONEHILL BULAVARD INTO LONHILLE SHOPPING CENTRE, INTO TAXI LOADING BAY,

RETURN JOURNEY:

TURN RIGHT INTO LONEHILLE BOULEVARD, TURN LEFT INTO MAIN ROAD LEFT INTO ZINNIA ROAD INTO CASTLE KAYALAMI. BACK INTO MAIN ROAD. TURN RIGHT INTO WITKOPPEN ROAD, RIGHT INTO WILLIAM NICOL, AND LEFT INTO GRAIGAVON INTO FOURWAYS TAXI RANK. BACK TO JOHANNESBURG USING THE SAME ROUTE.

7.1.1.4. JOHANNESBURG PARK CENTRAL TAXI RANK/JACK MINCER (Origin), SANDTON MAIN TAXI RANK @ 5TH STREET (Destination) - GPCOJATA0328(1001KS1001KU00051467) FROM JOHANNESBURG PARK CENTRAL TAXI RANK/ JACK MINCER, TURN LEFT INTO TWIST, TURN RIGHT INTO CLARENDEN PLACE, PROCEED TO LOUIS BOTHA AVENUE, LEFT INTO HOUGHTON DRIVE INTO JOE SLOVO DRIVE, TURN RIGHT INTO NEWTON ROAD. TURN LEFT WEST STREET, PROCEED STRAIGHT INTO CENTRAL STREET. TURN RIGHT INTO PRETORIA STREET VIA OAKLANDS, LEFT INTO KRUGER STREET, TURN LEFT INTO ATHOL OAKLANDS ROADS VIA BERNAM, TURN LEFT INTO CENTRAL AVENUE, TURN RIGHT INTO RIVONIA ROAD. LEFT INTO SANDTON TAXI RANK, BACK INTO RIVONIA ROAD, TURN LEFT INTO GRAYSTON DRIVE, TURN RIGHT INTO 11TH STREET IN BENMORE. VIA PARKMORE BUS AND TAXI TERMINAL, PROCEED TO PARKMORE GARDERNS, TURN RIGHT INTO OLYMPIA AVENUE, PROCEED INTO COLERAINE DRIVE TURN LEFT INTO BALLYCLARE DRIVE, RIGHT INTO RIVER CLUB SHOPPING CETRE, LFET INTO COLERAINE DRIVE, TURN LEFT INTO SUMMIT DRIVE INTO RIVERSIDE SHOPING CENTRE, BACK INTO BRYNSTON DRIVE, BACK INTO SUMMIT DRIVE VIA MORNING SHOPPING CENTRE, PROCEED TO MORNING SIDE MANOR, BACK INTO RIVONIA ROAD, RIGHT INTO RIVONIA BOULERVARD, LEFT INTO 12TH STREET, PETER VALE BACK INTO RIVONIA ROAD, LEFT INTO WITKOPEN, R564, LEFT INTO CAMBRIDGE BUSINESS PARK, INTO CAMBRIDGE ROAD INTO PETER VALE, TURN RIGHT INTO PAULSHOF PROCEED TO UMHLANGA AVENUE, LEFT INTO WITKOPEN ROAD(R564), LEFT INTO RIVONIA ROAD, PROCEED TO LEEUKOP GOLF COURSE.RETURN TO LEEUKOP ROAD INTO THE SHOPPING CENTER, INTO RIVONIA ROAD, LEFT INTO WITKOPEN, LEFT INTO NANYUKI ROAD INT SUNNINGHILL BUSINNES PARK, BACK INTO NANYUKI ROAD INTO BOLLING AVENUE, INTO GALOR MANOR, RIGHT INTO GALOR MANOR SHOPPING CENTER, BACK INTO BOLLING ROAD, STRAIGHT INTO KRAMER VILLE CBD AREA, PROCEED TO CATHRINE

STREET, INTO 5TH STREET TAXI RANK IN SANDTON.

7.1.1.5. RANDBURG MALL TAXI RANK @ JAN SMUTS & HENDRICK VERWOERD DRIVE (Origin), JOHANNESBURG PARK CENTRAL TAXI RANK/JACK MINCER (Destination) - GPCOJATA0340(1001L81001KS00051471)FROM RANDBURG MALL TAXI RANK AT JAN SMUTS AND HENDRICK VERWOERD AVENUES, TURN RIGHT INTO JAN SMUTS AVENUE, LEFT INTO WELLS AVENUE, PROCEED INTO MAIN AVENUE, RIGHT INTO 4TH AVENUE, PROCEED INTO 7TH AVENUE, LEFT INTO NEW TOWN AVENUE, VIA KILLARNEY, RIGHT INTO JOE SLOVO DRIVE, PROCEED INTO HOUGHTON DRIVE, RIGHT INTO LOUIS BOTHA AVENUE, TURN LEFT INTO CLAIM STREET, TURN RIGHT INTO PLEIN STREET INTO JACK MINCER/PARK CENTRAL TAXI RANK.

RETURN JOURNEY: LEFT INTO TWIST STREET, RIGHT INTO CLAREDON PLACE, THEN FOLLOW THE ROUTE AS ABOVE.

7.1.1.6. SANDTON MAIN TAXI RANK @ 5TH STREET (Origin), BELLE OMBRE BUS AND TAXI TERMINUS (Destination) -GPCOJATA0311(1001KU1001KK10051472)FROM SANDTON MAIN TAXI RANK AT 5TH STREET, INTO KATHRINE STREET TURN RIGHT INTO MARLBORO DRIVE, TURN LEFT INTO N1 NORTH PROCEED INTO POTGIETER STREET, INTO BELLE OMBRE TAXI AND BUS AND TERMINALS.

RETURN JOURNEY : INTO SCHUBART AND INTO N1 NO SOUTH, TURN LEFT INTO ROODEPOORT HIGHWAY, TURN LEFT INTO RIVONIA OFF-RAMP INTO RIVONIA ROAD VIA RIVONIA MORNING SIDE , TURN RIGHT INTO SANDTON TAXI RANK.

7.1.1.7. JOHANNESBURG JACK MINCER TAXI RANK (Origin), QUEENS (Parktown Estate) (Destination) -GPCOJATA0341(1001YI135KIH00058476)FROM JOHANNESBURG PARK CENTRAL / JACK MINCER TAXI RANK, LOAD, TURN RIGHT INTO TWIST STREET, TURN LEFT INTO CLARENDON PLACE, TURN LEFT INTO BOUNDARY ROAD, TURN LEFT INTO RIDGE ROAD, TURN RIGHT INTO YORK STREET, PROCEED INTO JUBILEE STREET, TURN RIGHT INTO QUEENS STREET, PROCEED TO JOHANNESBURG HOSPITAL TAXI RANK, DROP OFF AND LOAD.

RETURN ROUTE FROM JOHANNEBSURG HOSPITAL TAXI RANK, LOAD, TURN LEFT INTO JUBILEE STREET, PROCEED AND TURN LEFT INTO RIDGE ROAD, TURN RIGHT INTO BOUNDARY ROAD, TURN RIGHT INTO WILLIES ROAD, TURN LEFT INTO CLAIM STREET, TURN RIGHT INTO PLEIN STREET, PROCEED INTO JOHANNESBURG PARK CENTRAL TAXI RANK, DROP OFF AND LOAD.

1) AOGPGP0110540 2) NW MUNYADZIWA 5307095668087 0	3) 24 PARKWOOD STR, GRESS WOLD, JOHANNESBURG, 2090 ALEXANDRA TAXI ASSOCIATION
4) not available New OL6)	5) 1 x 15 (Seating) Gazette Number: GPGWR294(NEW APPL) (30 Jun 2017)

7.1.) Proposed List of Routes

7.1.1.) Minibus taxi-type service

- 7.1.1.1. JOHANNESBURG PARK CENTRAL TAXI RANK/JACK MINCER (Origin), NORWOOD BUS AND TAXI TERMINAL AT ATHOL AND HAMLIN STREET (Destination) - GPCOJATA0321(1001KS1001L300051464)FROM JOHANNESBURG PARK CENTRAL TAXI RANK/ JACK MINCER TAXI RANK, LEFT INTO TWIST STREET, INTO CLAREDON PLACE, LOUIS BOTHA, TURN LEFT INTO OSBORN DRIVE, TURN RIGHT INTO GRANT AVENUE, PROCEED INTO 6TH AVENUE, TURN RIGHT INTO NORWOOD SHOPPING CENTRE, BACK INTO 6TH AVENUE, TURN RIGHT INTO HAMLIN EXTENSION, TURN INTO BUS AND TAXI TERMINAL AT ATHOL ROAD, BACK INTO HAMLIN STREET, TURN RIGHT INTO SCOTTS STREET (OFF-LOAD & PICK UP PASSENGERS), BACK INTO HAMLIN STREET, INTO BUS & TAXI TERMINAL AND RETURN VIA THE SAME ROUTE IN REVERSE.
- 7.1.1.2. ALEXANDRA MAIN TAXI RANK @ 15TH AVENUE (Origin), JOHANNESBURG PARK CENTRAL TAXI RANK/JACK MINCER (Destination) - GPCOJATA0326(1001KI1001KS00051476)FROM ALEXANDRA MAIN TAXI RANK @ 15TH AVENUE, RIGHT INTO ROOSEVELDT, RIGHT INTO WATT STREET INTO PAN AFRICA TAXI RANK, LEFT INTO 3RD STREET, RIGHT INTO WATT STREET, LEFT INTO MAIN PRETORIA ROAD PROCEED INTO LOUIS BOTHA AVENUE VIA BALFOUR SHOPPING CENTRE VIA ORANGE GROVE VIA YEOVILLE PROCEED TO CLAREDON PLACE PROCEED TO KLEIN STREET, LEFT INTO BREE STREET, LEFT INTO TWIST STREET INTO JACK MINCER/PARK CENTRAL TAXI RANK.

RETURN JOURNEY: TURN LEFT INTO TWIST INTO CLAREDON PLACE THEN USE THE SAME ROUTE AS ABOVE.

ALTERNATIVE RETURN JOURNEY:

FROM JACK MINCER, LEFT INTO TWIST, TURN RIGHT INTO CLAREDON PLACE, PROCEED TO LOUIS BOTHA, TURN LEFT INTO HOUGHTON DRIVE, PROCEED TO JOE SLOVO DRIVE, RIGHT INTO N1 SOUTH INTO N1 NORTH, OFF-RAMP INTO GREYSTON DRIVE, TURN RIGHT INTO GREYSTON DRIVE, PROCEED TO RAUTENBACH STREET, LEFT INTO FOX STREET, RIGHT INTO THORA CRESENT, LEFT MAIN PRETORIA ROAD, RIGHT INTO 4TH STREET IN MALBORO, RIGHT INTO 1ST AVENUE, LEFT INTO VASCO DA GAMA, RIGHT INTO 16TH AVENUE, RIGHT INTO SELBOURNE STREET INTO 15 TH AVENUE MAIN TAXI RANK.

- 7.1.1.3. ALEXANDRA MAIN TAXI RANK @ 15TH AVENUE (Origin), ALEXANDRA LOCAL OPERATIONS (Destination) -GPCOJATA0327(1001KI1001L900051483)FROM ALEXANDRA MAIN TAXI RANK AT 15TH AVENUE ALEXANDRA VIA THE FOLLOWING ROUTES TO PAN AFRICA: SELBOURNE STREET, INTO JOE NHLANHLA STREET, VASCO DA GAM, MALBORO, ROOSEVELT, EASTBANK, TSUTSUMANI VILLAGE AND LONDON ROAD, AND BACK INTO THE RANK AT 15TH AVENUE RANK, IN REVERSE.
- 7.1.1.4. ALEXANDRA MAIN TAXI RANK @ 15TH AVENUE (Origin), JOHANNESBURG TEMPORARY ALLOCATED TAXI RANK @ CNR ALBERT & DELVERS STREET (Destination) - GPCOJATA0324(1001KI1001L600051484)FROM ALEXANDRA MAIN TAXI RANK AT 15TH AVENUE, RIGHT INTO ROOSEVELDT STREET, RIGHT INTO WATT STREET INTO PAN AFRICA TAXI RANK, LEFT INTO 3RD STREET, RIGHT INTO WATT STREET, LEFT INTO MAIN PRETORIA ROAD, PROCEED TO LOUIS BOTHA AVENUE, PROCEED TO CLARENDON PLACE, PROCEED TO KLEIN STREET, PROCEED INTO VON WILLIEGH STREET, LEFT INTO JOHANNESBURG TEMPOARY ALLOCATED TAXI RANK @ CORNER OF ALBERT AND DELVERS STREET).

RETURN JOURNEY, WITH THE SAME ROUTE UP TO PAN AFRICA TAXI RANK, LEFT INTO 2ND STREET, PROCEED TO SELBOURNE STREET, LEFT INTO 12TH AVENUE, RIGHT INTO SELBOURNE NORTH, RIGHT INTO 15TH AVENUE, LEFT INTO SELBOURNE, RIGHT INTO 18TH AVENUE, LEFT INTO ROOSEVELDT VIA EASTBANK, FAR EASTBANK, RIGHT INTO FAR EASTBANK DRIVE, LEFT INTO SOUTH AFRICA CRESCENT IN TSUTSUMANI VILLAGE, BACK USING SAME ROUTE TO 15TH AVENUE TAXI RANK.

7.1.1.5. ALEXANDRA MAIN TAXI RANK @ 15TH AVENUE (Origin), DOORNFONEIN BUS AND TAXI TERMINALS (RANK) (Destination) - GPCOJATA0314(1001KI1001KX00051488)FROM ALEXANDRA MAIN TAXI RANK AT 15TH AVENUE, TURN RIGHT INTO ROOSEVELDT, RIGHT INTO WATT STREET, PROCEED TO PAN AFRICA TAXI RANK TURN LEFT INTO 3RD STREET, TURN RIGHT INTO WATT STREET, TURN LEFT INTO MAIN PRETORIA ROAD PROCEED INTO LOUIS BOTHA AVENUE, TURN LEFT INTO JOE SLOVO DRIVE, LEFT INTO ST ANDREWS STREET, TURN RIGHT INTO BUS AND TAXI TERMINALS IN DOORFONTEIN.

RETURN JOURNEY: TURN RIGHT INTO CHARLES STREET, BACK INTO JOE SLOVO, RETURN JOUNEY AS DESCRIBED ABOVE IN REVERSE.

- 7.1.1.6. JOHANNESBURG JACK MINCER TAXI RANK (Origin), Cresta Mall (Beyers Naude Street) (Destination) -GPCOJ(ATA)0348(1001YI1000EL00123462)FROM 15TH AVENUE TAXI RANK, LOAD, PROCEED INTO ROOSEVELT STREET, PROCEED INTO WATT STREET, PROCEED INTO PAN AFRICA TAXI RANK, PROCEED INTO OLD MAIN PRETORIA ROAD, PROCEED INTO LOUIS BOTHA AVENUE, TURN RIGHT INTO CORLETT DRIVE, TURN LEFT INTO OXFORD ROAD, TURN RIGHT INTO JILICOE DRIVE, TURN LEFT INTO JAN SMUTS AVENUE, TURN RIGHT INTO 7TH AVENUE, PROCEED PASS PARKHURST INTO TANA ROAD, TURN RIGHT INTO LINDEN ROAD, PROCEED INTO 3RD AVENUE, PROCEED AND PASS LINDEN, PROCEED INTO REPUBLIC ROAD, TURN LEFT INTO CRESTA SHOPPING CENTER PARKING AND RETURN
- 7.1.1.7. ALEXANDRA MAIN TAXI RANK @ 15TH AVENUE (Origin), KILLARNEY TEMPORARY ALLOCATED TAXI RANK @KILLARNEY AVENUE AND 3RD STREET (Destination) - GPCOJATA0315(1001KI1001KY00051492)FROM ALEXANDRA MAIN TAXI RANK AT 15TH AVENUE, TURN RIGHT INTO ROOSEVELDT, RIGHT INTO WATT STREET, INTO PAN AFRICA TAXI RANK, LEFT INTO 3RD STREET, RIGHT INTO WATT STREET, LEFT INTO MAIN PRETORIA ROAD, PROCEED TO LOUIS BOTHA AVENUE, RIGHT INTO CORLETT DRIVE, LEFT INTO SCOTT STREET, PROCEED TO ATHOL OAKLANDS STREET, RIGHT INTO KRUGER STREEET, RIGHT INTO 17TH STREET, LEFT INTO CENTRE STREET, RIGHT INTO RIVIERA ROAD, LEFT INTO KILLARNEY AVENUE, INTO 3RD STREET AVENUE TAXI RANK.

RETURN JOURNEY: INTO 3TH STREET, INTO KILLARNEY AVENUE INTO 5TH STREET, BECOMES THE SAME AS ABOVE UP TO PAN AFRICA TAXI RANK. OFF-LOAD PASSENGERS THEN TURN LEFT IN 2ND STREET, RIGHT INTO SELBOURNE, LEFT INTO 12TH AVENUE, RIGHT INTO SELBOURNE NORTH, RIGHT INTO 15TH AVENUE, LEFT INTO SELBOURNE, RIGHT INTO 18TH AVENUE, LEFT INTO ROOSEVELDT, RIGHT INTO FAR EASTBANK DRIVE, LEFT INTO SA AVENUE, RIGHT INTO SA CRESCENT INTO TSUTSUNAMI VILLAGE AND RETURN TO 15TH AVENUE TAXI RANK.

3) 24 PARKWOOD STR, GRESS WOLD, JOHANNESBURG, 2090 ALEXANDRA TAXI

2017)

GPGWR294(NEW APPL) (30 Jun

ASSOCIATION 5) 1 x 14 (Seating)

Gazette Number:

1) AOGPGP0110540 2) NW MUNYADZIWA 5307095668087

4) not available New OL

6)

7.1.) Proposed List of Routes

7.1.1.) Minibus taxi-type service

7.1.1.1. ALEXANDRA MAIN TAXI RANK @ 15TH AVENUE (Origin), MIDRAND MAIN TAXI RANK @ HALFWAY HOUSE (Destination) - GPCOJATA0337(1001KI1001KN00051475)FROM ALEXANDRA MAIN TAXI RANK @ 15TH AVENUE, RIGHT INTO ROOSEVELDT STREET, RIGHT INTO WATT STREET, INTO PAN AFRICA TAXI RANK, LEFT INTO 3RD STREET, RIGHT INTO WATT STREET, RIGHT INTO PRETORIA MAIN ROAD, VIA KELVIN, LEFT INTO ALLANDALE ROAD, RIGHT INTO PRETORIA MAIN ROAD, RIGHT INTO PRETORIA MAIN STREET AT MIDRAND MAIN TAXI RANK (OFF-LOAD), BACK TO MAIN STREET, RIGHT INTO OLD PRETORIA ROAD, RIGHT INTO GRAND CENTRAL (OFF-LOAD), BACK TO MAIN STREET, RIGHT INTO OLD PRETORIA ROAD, RIGHT INTO GRAND CENTRAL (OFF-LOAD PASSENGERS), BACK TO PRETORIA MAIN ROAD, LEFT INTO COOPERATE PARK, BACK TO MAIN PRETORIA ROAD, INTO COOPERATE PARK NORTH, RETURN TO MAIN PRETORIA ROAD, RIGHT INTO OLIFANTS ROAD, LEFT INTO LEVER ROAD IN NOORDWYK, LEFT INTO VODA WORLD, LEFT INTO LE ROUX AVENUE, PROCEED TO CRESWALD STREET, PROCEED TO MIDWAY SHOPPING CENTRE, PROCEED VORNA VALLEY, BACK TO LEVER ROAD, INTO LE ROUX TO HALFWAY HOUSE MAIN TAXI RANK IN MIDRAND.

RETURN JOURNEY: AS DESCRIBED ABOVE IN REVERSE.

7.1.1.2. ALEXANDRA MAIN TAXI RANK @ 15TH AVENUE (Origin), JOHANNESBURG PARK CENTRAL TAXI RANK/JACK MINCER (Destination) - GPCOJATA0326(1001KI1001KS00051476)FROM ALEXANDRA MAIN TAXI RANK @ 15TH AVENUE, RIGHT INTO ROOSEVELDT, RIGHT INTO WATT STREET INTO PAN AFRICA TAXI RANK, LEFT INTO 3RD STREET, RIGHT INTO WATT STREET, LEFT INTO MAIN PRETORIA ROAD PROCEED INTO LOUIS BOTHA AVENUE VIA BALFOUR SHOPPING CENTRE VIA ORANGE GROVE VIA YEOVILLE PROCEED TO CLAREDON PLACE PROCEED TO KLEIN STREET, LEFT INTO BREE STREET, LEFT INTO TWIST STREET INTO JACK MINCER/PARK CENTRAL TAXI RANK.

RETURN JOURNEY: TURN LEFT INTO TWIST INTO CLAREDON PLACE THEN USE THE SAME ROUTE AS ABOVE.

ALTERNATIVE RETURN JOURNEY:

FROM JACK MINCER, LEFT INTO TWIST, TURN RIGHT INTO CLAREDON PLACE, PROCEED TO LOUIS BOTHA, TURN LEFT INTO HOUGHTON DRIVE, PROCEED TO JOE SLOVO DRIVE, RIGHT INTO N1 SOUTH INTO N1 NORTH, OFF-RAMP INTO GREYSTON DRIVE, TURN RIGHT INTO GREYSTON DRIVE, PROCEED TO RAUTENBACH STREET, LEFT INTO FOX STREET, RIGHT INTO THORA CRESENT, LEFT MAIN PRETORIA ROAD, RIGHT INTO 4TH STREET IN MALBORO, RIGHT INTO 1ST AVENUE, LEFT INTO VASCO DA GAMA, RIGHT INTO 16TH AVENUE, RIGHT INTO SELBOURNE STREET INTO 15 TH AVENUE MAIN TAXI RANK.

- 7.1.1.3. ALEXANDRA MAIN TAXI RANK @ 15TH AVENUE (Origin), ALEXANDRA LOCAL OPERATIONS (Destination) -GPCOJATA0327(1001KI1001L900051483)FROM ALEXANDRA MAIN TAXI RANK AT 15TH AVENUE ALEXANDRA VIA THE FOLLOWING ROUTES TO PAN AFRICA: SELBOURNE STREET, INTO JOE NHLANHLA STREET, VASCO DA GAM, MALBORO, ROOSEVELT, EASTBANK, TSUTSUMANI VILLAGE AND LONDON ROAD, AND BACK INTO THE RANK AT 15TH AVENUE RANK, IN REVERSE.
- 7.1.1.4. ALEXANDRA MAIN TAXI RANK @ 15TH AVENUE (Origin), JOHANNESBURG TEMPORARY ALLOCATED TAXI RANK @ CNR ALBERT & DELVERS STREET (Destination) - GPCOJATA0324(1001KI1001L600051484)FROM ALEXANDRA MAIN TAXI RANK AT 15TH AVENUE, RIGHT INTO ROOSEVELDT STREET, RIGHT INTO WATT STREET INTO PAN AFRICA TAXI RANK, LEFT INTO 3RD STREET, RIGHT INTO WATT STREET, LEFT INTO MAIN PRETORIA ROAD, PROCEED TO LOUIS BOTHA AVENUE, PROCEED TO CLARENDON PLACE, PROCEED TO KLEIN STREET, PROCEED INTO VON WILLIEGH STREET, LEFT INTO JOHANNESBURG TEMPOARY ALLOCATED TAXI RANK @ CORNER OF ALBERT AND DELVERS STREET).

RETURN JOURNEY, WITH THE SAME ROUTE UP TO PAN AFRICA TAXI RANK, LEFT INTO 2ND STREET, PROCEED TO SELBOURNE STREET, LEFT INTO 12TH AVENUE, RIGHT INTO SELBOURNE NORTH, RIGHT INTO 15TH AVENUE, LEFT INTO SELBOURNE, RIGHT INTO 18TH AVENUE, LEFT INTO ROOSEVELDT VIA EASTBANK, FAR EASTBANK, RIGHT INTO FAR EASTBANK DRIVE, LEFT INTO SOUTH AFRICA CRESCENT IN TSUTSUMANI VILLAGE, BACK USING SAME ROUTE TO 15TH AVENUE TAXI RANK. 7.1.1.5. ALEXANDRA MAIN TAXI RANK @ 15TH AVENUE (Origin), DOORNFONEIN BUS AND TAXI TERMINALS (RANK) (Destination) - GPCOJATA0314(1001KI1001KX00051488)FROM ALEXANDRA MAIN TAXI RANK AT 15TH AVENUE, TURN RIGHT INTO ROOSEVELDT, RIGHT INTO WATT STREET, PROCEED TO PAN AFRICA TAXI RANK TURN LEFT INTO 3RD STREET, TURN RIGHT INTO WATT STREET, TURN LEFT INTO MAIN PRETORIA ROAD PROCEED INTO LOUIS BOTHA AVENUE, TURN LEFT INTO JOE SLOVO DRIVE, LEFT INTO ST ANDREWS STREET, TURN RIGHT INTO BUS AND TAXI TERMINALS IN DOORFONTEIN.

RETURN JOURNEY: TURN RIGHT INTO CHARLES STREET, BACK INTO JOE SLOVO, RETURN JOUNEY AS DESCRIBED ABOVE IN REVERSE.

7.1.1.6. ALEXANDRA MAIN TAXI RANK @ 15TH AVENUE (Origin), KILLARNEY TEMPORARY ALLOCATED TAXI RANK @KILLARNEY AVENUE AND 3RD STREET (Destination) - GPCOJATA0315(1001KI1001KY00051492)FROM ALEXANDRA MAIN TAXI RANK AT 15TH AVENUE, TURN RIGHT INTO ROOSEVELDT, RIGHT INTO WATT STREET, INTO PAN AFRICA TAXI RANK, LEFT INTO 3RD STREET, RIGHT INTO WATT STREET, LEFT INTO MAIN PRETORIA ROAD, PROCEED TO LOUIS BOTHA AVENUE, RIGHT INTO CORLETT DRIVE, LEFT INTO SCOTT STREET, PROCEED TO ATHOL OAKLANDS STREET, RIGHT INTO KRUGER STREET, RIGHT INTO 17TH STREET, LEFT INTO CENTRE STREET, RIGHT INTO RIVIERA ROAD, LEFT INTO KILLARNEY AVENUE, INTO 3RD STREET AVENUE TAXI RANK.

RETURN JOURNEY: INTO 3TH STREET, INTO KILLARNEY AVENUE INTO 5TH STREET, BECOMES THE SAME AS ABOVE UP TO PAN AFRICA TAXI RANK. OFF-LOAD PASSENGERS THEN TURN LEFT IN 2ND STREET, RIGHT INTO SELBOURNE, LEFT INTO 12TH AVENUE, RIGHT INTO SELBOURNE NORTH, RIGHT INTO 15TH AVENUE, LEFT INTO SELBOURNE, RIGHT INTO 18TH AVENUE, LEFT INTO ROOSEVELDT, RIGHT INTO FAR EASTBANK DRIVE, LEFT INTO SA AVENUE, RIGHT INTO SA CRESCENT INTO TSUTSUNAMI VILLAGE AND RETURN TO 15TH AVENUE TAXI RANK.

7.1.1.7. JOHANNESBURG JACK MINCER TAXI RANK (Origin), Cresta Mall (Beyers Naude Street) (Destination) -GPCOJ(ATA)0348(1001YI1000EL00123462)FROM 15TH AVENUE TAXI RANK, LOAD, PROCEED INTO ROOSEVELT STREET, PROCEED INTO WATT STREET, PROCEED INTO PAN AFRICA TAXI RANK, PROCEED INTO OLD MAIN PRETORIA ROAD, PROCEED INTO LOUIS BOTHA AVENUE, TURN RIGHT INTO CORLETT DRIVE, TURN LEFT INTO OXFORD ROAD, TURN RIGHT INTO JILICOE DRIVE, TURN LEFT INTO JAN SMUTS AVENUE, TURN RIGHT INTO 7TH AVENUE, PROCEED PASS PARKHURST INTO TANA ROAD, TURN RIGHT INTO LINDEN ROAD, PROCEED INTO 3RD AVENUE, PROCEED AND PASS LINDEN, PROCEED INTO REPUBLIC ROAD, TURN LEFT INTO CRESTA SHOPPING CENTER PARKING AND RETURN

 AOGPGP0110540 2) D MANYELO 6605045405081 2 4) not available New OL 	 3) 343 DON CRESENT, LOMBARDY, GAUTENG, 2090 ALEXANDRA TAXI ASSOCIATION 5) 1 x 14 (Seating)
6)	Gazette Number: GPGWR294(NEW APPL) (30 Jun 2017)

7.1.) Proposed List of Routes

- 7.1.1.1. JOHANNESBURG JACK MINCER TAXI RANK (Origin), Cresta Mall (Beyers Naude Street) (Destination) -GPCOJ(ATA)0348(1001YI1000EL00123462)FROM 15TH AVENUE TAXI RANK, LOAD, PROCEED INTO ROOSEVELT STREET, PROCEED INTO WATT STREET, PROCEED INTO PAN AFRICA TAXI RANK, PROCEED INTO OLD MAIN PRETORIA ROAD, PROCEED INTO LOUIS BOTHA AVENUE, TURN RIGHT INTO CORLETT DRIVE, TURN LEFT INTO OXFORD ROAD, TURN RIGHT INTO JILICOE DRIVE, TURN LEFT INTO JAN SMUTS AVENUE, TURN RIGHT INTO 7TH AVENUE, PROCEED PASS PARKHURST INTO TANA ROAD, TURN RIGHT INTO LINDEN ROAD, PROCEED INTO 3RD AVENUE, PROCEED AND PASS LINDEN, PROCEED INTO REPUBLIC ROAD, TURN LEFT INTO CRESTA SHOPPING CENTER PARKING AND RETURN
- 7.1.1.2. ALEXANDRA MAIN TAXI RANK @ 15TH AVENUE (Origin), RANDBURG MAIN TAXI RANK @ HOMESTEAD AND HENDRICK VERWOERD DRIVE (Destination) - GPCOJATA0330(1001KI1001LA00051474)FROM 15TH AVENUE TAXI RANK, TURN RIGHT INTO ROOSEVELT, TURN RIGHT WATT STREET, INTO PAN AFRICA TAXI RANK, LEFT INTO 3RD STREET, RIGHT INTO WATT, LEFT INTO MAIN PRETORIA ROAD, TURN RIGHT ARKWRIGHT ROAD, PROCEED INTO KATHRINE STREET, PROCEED TO GRAYSTON DRIVE, TURN RIGHT INTO SANDTON DRIVE, TURN RIGHT INTO WILLIAM NICO, TURN LEFT REPUBLIC ROAD, TURN RIGHT JAN SMUTS AVENUE, LEFT INTO RANDBURG MALL TAXI RANK(OFF-LOAD & PICK- UP), LEFT INTO JAN SMUTS AVENUE, RIGHT INTO HENDRICK VERWOERD DRIVE, LEFT INTO HOMESTEAD TAXI RANK

RETURN: TURN LEFT INTO HENDRIK VERWORED DRIVE, RIGHT INTO PETER PLACE, LEFT INTO THE SHOPPING CENTER, RETURN TO HENDRIK VERWOERD DRIVE, LEFT INTO JAN SMUTS, RIGHT INTO RANBURG MALL TAXI RANK, PICK-UP, TRAVEL BACK WITH THE SAME ROUTE AS ABOVE.

^{7.1.1.)} Minibus taxi-type service

7.1.1.3. ALEXANDRA MAIN TAXI RANK @ 15TH AVENUE (Origin), MIDRAND MAIN TAXI RANK @ HALFWAY HOUSE (Destination) - GPCOJATA0337(1001KI1001KN00051475)FROM ALEXANDRA MAIN TAXI RANK @ 15TH AVENUE, RIGHT INTO ROOSEVELDT STREET, RIGHT INTO WATT STREET, INTO PAN AFRICA TAXI RANK, LEFT INTO 3RD STREET, RIGHT INTO WATT STREET, RIGHT INTO PRETORIA MAIN ROAD, VIA KELVIN, LEFT INTO ALLANDALE ROAD, RIGHT INTO PRETORIA MAIN ROAD, RIGHT INTO MAIN STREET AT MIDRAND MAIN TAXI RANK (OFF-LOAD), BACK TO MAIN STREET, RIGHT INTO OLD PRETORIA ROAD, RIGHT INTO GRAND CENTRAL (OFF-LOAD), BACK TO MAIN STREET, RIGHT INTO OLD PRETORIA ROAD, RIGHT INTO GRAND CENTRAL (OFF-LOAD, NITO COPERATE, RIGHT INTO OLD PRETORIA ROAD, RIGHT INTO GRAND CENTRAL OFF-LOAD, INTO COPERATE PARK NORTH, RETURN TO MAIN PRETORIA ROAD, RIGHT INTO OLIFANTS ROAD, LEFT INTO LEVER ROAD IN NOORDWYK, LEFT INTO VODA WORLD, LEFT INTO LE ROUX AVENUE, PROCEED TO CRESWALD STREET, PROCEED TO MIDWAY SHOPPING CENTRE, PROCEED VORNA VALLEY, BACK TO LEVER ROAD, INTO LE ROUX TO HALFWAY HOUSE MAIN TAXI RANK IN MIDRAND.

RETURN JOURNEY: AS DESCRIBED ABOVE IN REVERSE.

7.1.1.4. ALEXANDRA MAIN TAXI RANK @ 15TH AVENUE (Origin), JOHANNESBURG PARK CENTRAL TAXI RANK/JACK MINCER (Destination) - GPCOJATA0326(1001KI1001KS00051476)FROM ALEXANDRA MAIN TAXI RANK @ 15TH AVENUE, RIGHT INTO ROOSEVELDT, RIGHT INTO WATT STREET INTO PAN AFRICA TAXI RANK, LEFT INTO 3RD STREET, RIGHT INTO WATT STREET, LEFT INTO MAIN PRETORIA ROAD PROCEED INTO LOUIS BOTHA AVENUE VIA BALFOUR SHOPPING CENTRE VIA ORANGE GROVE VIA YEOVILLE PROCEED TO CLAREDON PLACE PROCEED TO KLEIN STREET, LEFT INTO BREE STREET, LEFT INTO TWIST STREET INTO JACK MINCER/PARK CENTRAL TAXI RANK.

RETURN JOURNEY: TURN LEFT INTO TWIST INTO CLAREDON PLACE THEN USE THE SAME ROUTE AS ABOVE.

ALTERNATIVE RETURN JOURNEY:

FROM JACK MINCER, LEFT INTO TWIST, TURN RIGHT INTO CLAREDON PLACE, PROCEED TO LOUIS BOTHA, TURN LEFT INTO HOUGHTON DRIVE, PROCEED TO JOE SLOVO DRIVE, RIGHT INTO N1 SOUTH INTO N1 NORTH, OFF-RAMP INTO GREYSTON DRIVE, TURN RIGHT INTO GREYSTON DRIVE, PROCEED TO RAUTENBACH STREET, LEFT INTO FOX STREET, RIGHT INTO THORA CRESENT, LEFT MAIN PRETORIA ROAD, RIGHT INTO 4TH STREET IN MALBORO, RIGHT INTO 1ST AVENUE, LEFT INTO VASCO DA GAMA, RIGHT INTO 16TH AVENUE, RIGHT INTO SELBOURNE STREET INTO 15 TH AVENUE MAIN TAXI RANK.

- 7.1.1.5. ALEXANDRA MAIN TAXI RANK @ 15TH AVENUE (Origin), ALEXANDRA LOCAL OPERATIONS (Destination) -GPCOJATA0327(1001KI1001L900051483)FROM ALEXANDRA MAIN TAXI RANK AT 15TH AVENUE ALEXANDRA VIA THE FOLLOWING ROUTES TO PAN AFRICA: SELBOURNE STREET, INTO JOE NHLANHLA STREET, VASCO DA GAM, MALBORO, ROOSEVELT, EASTBANK, TSUTSUMANI VILLAGE AND LONDON ROAD, AND BACK INTO THE RANK AT 15TH AVENUE RANK, IN REVERSE.
- 7.1.1.6. ALEXANDRA MAIN TAXI RANK @ 15TH AVENUE (Origin), JOHANNESBURG TEMPORARY ALLOCATED TAXI RANK @ CNR ALBERT & DELVERS STREET (Destination) - GPCOJATA0324(1001KI1001L600051484)FROM ALEXANDRA MAIN TAXI RANK AT 15TH AVENUE, RIGHT INTO ROOSEVELDT STREET, RIGHT INTO WATT STREET INTO PAN AFRICA TAXI RANK, LEFT INTO 3RD STREET, RIGHT INTO WATT STREET, LEFT INTO MAIN PRETORIA ROAD, PROCEED TO LOUIS BOTHA AVENUE, PROCEED TO CLARENDON PLACE, PROCEED TO KLEIN STREET, PROCEED INTO VON WILLIEGH STREET, LEFT INTO JOHANNESBURG TEMPOARY ALLOCATED TAXI RANK @ CORNER OF ALBERT AND DELVERS STREET).

RETURN JOURNEY, WITH THE SAME ROUTE UP TO PAN AFRICA TAXI RANK, LEFT INTO 2ND STREET, PROCEED T0 SELBOURNE STREET, LEFT INTO 12TH AVENUE, RIGHT INTO SELBOURNE NORTH, RIGHT INTO 15TH AVENUE, LEFT INTO SELBOURNE, RIGHT INTO 18TH AVENUE, LEFT INTO ROOSEVELDT VIA EASTBANK, FAR EASTBANK, RIGHT INTO FAR EASTBANK DRIVE, LEFT INTO SOUTH AFRICA CRESCENT IN TSUTSUMANI VILLAGE, BACK USING SAME ROUTE TO 15TH AVENUE TAXI RANK.

7.1.1.7. ALEXANDRA MAIN TAXI RANK @ 15TH AVENUE (Origin), DOORNFONEIN BUS AND TAXI TERMINALS (RANK) (Destination) - GPCOJATA0314(1001KI1001KX00051488)FROM ALEXANDRA MAIN TAXI RANK AT 15TH AVENUE, TURN RIGHT INTO ROOSEVELDT, RIGHT INTO WATT STREET, PROCEED TO PAN AFRICA TAXI RANK TURN LEFT INTO 3RD STREET, TURN RIGHT INTO WATT STREET, TURN LEFT INTO MAIN PRETORIA ROAD PROCEED INTO LOUIS BOTHA AVENUE, TURN LEFT INTO JOE SLOVO DRIVE, LEFT INTO ST ANDREWS STREET, TURN RIGHT INTO BUS AND TAXI TERMINALS IN DOORFONTEIN.

RETURN JOURNEY: TURN RIGHT INTO CHARLES STREET, BACK INTO JOE SLOVO, RETURN JOUNEY AS DESCRIBED ABOVE IN REVERSE.

7.1.1.8. ALEXANDRA MAIN TAXI RANK @ 15TH AVENUE (Origin), KILLARNEY TEMPORARY ALLOCATED TAXI RANK @KILLARNEY AVENUE AND 3RD STREET (Destination) - GPCOJATA0315(1001KI1001KY00051492)FROM ALEXANDRA MAIN TAXI RANK AT 15TH AVENUE, TURN RIGHT INTO ROOSEVELDT, RIGHT INTO WATT STREET, INTO PAN AFRICA TAXI RANK, LEFT INTO 3RD STREET, RIGHT INTO WATT STREET, LEFT INTO MAIN PRETORIA ROAD, PROCEED TO LOUIS BOTHA AVENUE, RIGHT INTO CORLETT DRIVE, LEFT INTO SCOTT STREET, PROCEED TO ATHOL OAKLANDS STREET, RIGHT INTO KRUGER STREEET, RIGHT INTO 17TH STREET, LEFT INTO CENTRE STREET, RIGHT INTO RIVIERA ROAD, LEFT INTO KILLARNEY AVENUE, INTO 3RD STREET AVENUE TAXI RANK.

RETURN JOURNEY: INTO 3TH STREET, INTO KILLARNEY AVENUE INTO 5TH STREET, BECOMES THE SAME AS ABOVE UP TO PAN AFRICA TAXI RANK. OFF-LOAD PASSENGERS THEN TURN LEFT IN 2ND STREET, RIGHT INTO SELBOURNE, LEFT INTO 12TH AVENUE, RIGHT INTO SELBOURNE NORTH, RIGHT INTO 15TH AVENUE, LEFT INTO SELBOURNE, RIGHT INTO 18TH AVENUE, LEFT INTO ROOSEVELDT, RIGHT INTO FAR EASTBANK DRIVE, LEFT INTO SA AVENUE, RIGHT INTO SA CRESCENT INTO TSUTSUNAMI VILLAGE AND RETURN TO 15TH AVENUE TAXI RANK.

7.1.1.9. JOHANNESBURG PARK CENTRAL TAXI RANK/JACK MINCER (Origin), NORWOOD BUS AND TAXI TERMINAL AT ATHOL AND HAMLIN STREET (Destination) - GPCOJATA0321(1001KS1001L300051464)FROM JOHANNESBURG PARK CENTRAL TAXI RANK/ JACK MINCER TAXI RANK, LEFT INTO TWIST STREET, INTO CLAREDON PLACE, LOUIS BOTHA, TURN LEFT INTO OSBORN DRIVE, TURN RIGHT INTO GRANT AVENUE, PROCEED INTO 6TH AVENUE, TURN RIGHT INTO NORWOOD SHOPPING CENTRE, BACK INTO 6TH AVENUE, TURN RIGHT INTO HAMLIN EXTENSION, TURN INTO BUS AND TAXI TERMINAL AT ATHOL ROAD, BACK INTO HAMLIN STREET, TURN RIGHT INTO SCOTTS STREET (OFF-LOAD & PICK UP PASSENGERS), BACK INTO HAMLIN STREET, INTO BUS & TAXI TERMINAL AND RETURN VIA THE SAME ROUTE IN REVERSE.

 AOGPGP0110548 2) NF NDLOVU 7204175559088 A) not available New OL B) New OL C) Signature of the second se
--

- 7.1.) Proposed List of Routes
- 7.1.1.) Minibus taxi-type service
- 7.1.1.1. ALEXANDRA MAIN TAXI RANK @ 15TH AVENUE (Origin), SANDTON MAIN TAXI RANK @ 5TH STREET (Destination) - GPCOJATA0331(1001KI1001KU00051436)FROM ALEXANDRA MAIN TAXI RANK @ 15TH AVENUE, TURN RIGHT INTO ROOSEVELDT, RIGHT INTO WATT STREET, INTO PAN AFRICA TAXI RANK, LEFT INTO 3RD STREET, TURN RIGHT INTO WATT STREET, LEFT INTO MAIN PRETORIA ROAD, TURN RIGHT ARKWRITE ROAD, PROCEED TO GRAYSTON DRIVE, TURN LEFT INTO KATHERINE STREET, TURN RIGHT INTO 5TH STREET TAXI RANK, LEFT INTO RIVONIA ROAD, TURN LEFT INTO WEST STREET, LEFT INTO GRAYSTON DRIVE, TURN RIGHT INTO 11TH AVENUE IN BENMORE, PROCEED INTO PARKMORE BUS TAXI TERMINALS, PROCEED TO PARKMORE GARDEN, TURN RIGHT INTO OLYMPIA AVENUE, PROCEED INTO CALORAIN DRIVE, TURN LEFT INTO BALLYCLARE DRIVE, RIGHT INTO RIVER CLUB SHOPPING CEBTRE, BACK INTO COLORANE DRIVE, LEFT INTO SUMMIT DRIVE, INTO BRYANSTON, TURN RIGHT INTO RIVERSIDE SHOPPING CENTRE, BACK INTO BRYNSTON DRIVE, INTO BRYNSTON SHOPPING CENTRE, BACK INTO BRYSTON DRIVE, INTO SUMMIT DIVE. INTO MORNING SIDE SHOPPING CENTRE, LEFT INTO RIVONIA ROAD VI AMORNING SIDE MANOR, INO RIVONIA BOULEVARD, BACK TO RIVONIA ROAD, LEFT INTO 12TH AVENUE, INTO PETERVALE SHOPPING CETRE, BACK INTO RIVONIA ROAD, LEFT INTO WITKOPEN ROAD, TURN RIGHT INTO PAULSHOF, BACK INTO WITKOPEN ROAD, TURN LEFT IN WILLIAM NICOL INOT MONTECASINO BOULEVARD, BACK IN WILLIAM NICOL DRIVE, VIA SLOWNS SHOPPING CENTER, BACK INTO WILLIAM NICOL, LEFT INTO KING FISHER STREET, PROCEED INTO DOUGLAS SHOPPING CENTRE, BACK INTO WILLIAM NICOL, LEFT INTO FOURWAY SHOPPING CENTRE, BACK INTO WILLIAM NICOL VIA FOURWAYS GARDEN VIA LONEHILL SHOPPING CENTRE. BACK INTO MAIN ROAD. LEFT INTO WITKOPEN, LEFT INTO SUNNINGHILL BUSINESS PARK, TURN BACK WITH NANYUKA STREET INTO BOWLING STREET INTO GALOR MANOR, INTO GALOR MANOR SHOPPING CENTRE, LEFT INTO KELVIN DRIVE, INTO WOODMEAD SHOPPING CENTRE, LEFT INTO MAIN PRETORIA ROAD, INTO GIBSON DRIVE, INTO BARKLEY SHOPPING CENTRE, INTO KELVIN SHOPPING CENTRE, BACK INTO MAIN PRETORIA, INTO WOODLANDS DRIVE, LEFT INTO BOWLING STREET, INTO KRAMERVILLE CBD AREA, INTO CATHRINE STREET, **RIGHT INTO 5TH STREET TAXI RANK**

RETURN WITH THE SAME ROUTE AS ABOVE IN REVERSE

7.1.1.2. ALEXANDRA MAIN TAXI RANK @ 15TH AVENUE (Origin), KEMPTON PARK STATION TAXI RANK (Destination) -

GPCOJATA0309(1001KI1001K610051479)FROM ALEXANDRA MAIN TAXI RANK AT 15TH AVENUE, TURN RIGHT INTO ROOSEVELT ROAD, RIGHT INTO WATT STREET, INTO PAN AFRICA TAXI RANK, RIGHT INTO 2ND STREET, TURN LEFT INTO LONDON ROAD, RIGHT INTO CANNING ROAD, PROCEED INTO MAIN ROAD, PROCEED INTO WORDSWORTH ROAD, TURN LEFT INTO MODDERFONTEIN ROAD, CURVE RIGHT INTO JOHANNESBURG ROAD, PROCEED INTO CENTENARY ROAD, LEFT INTO HIGH STREET, LEFT INTO BLOEMFONTEIN AVENUE, INTO BUS AND TAXI TERMINALS IN MODDERFONTEIN, RETURN BACK INTO BLOEMFONTIEN AVENUE, VIA HIGH STREET, VIA FOUNDERS VIEW (DROP OFF & PICK UP) LEFT INTO (R25) KEMPTON PARK PROCEED TO (M39) KEMPTON PARK, TURN LEFT INTO C.R. SWART STREET, TURN RIGHT INTO PRETORIA ROAD, TURN RIGHT INTO KEMPTON PARK TAXI RANK AND BACK, RETURN THE SAME ROUTE IN REVERSE.

- 7.1.1.3. ALEXANDRA MAIN TAXI RANK @ 15TH AVENUE (Origin), ALEXANDRA LOCAL OPERATIONS (Destination) -GPCOJATA0327(1001KI1001L900051483)FROM ALEXANDRA MAIN TAXI RANK AT 15TH AVENUE ALEXANDRA VIA THE FOLLOWING ROUTES TO PAN AFRICA: SELBOURNE STREET, INTO JOE NHLANHLA STREET, VASCO DA GAM, MALBORO, ROOSEVELT, EASTBANK, TSUTSUMANI VILLAGE AND LONDON ROAD, AND BACK INTO THE RANK AT 15TH AVENUE RANK, IN REVERSE.
- 7.1.1.4. ALEXANDRA MAIN TAXI RANK @ 15TH AVENUE (Origin), JOHANNESBURG TEMPORARY ALLOCATED TAXI RANK @ CNR ALBERT & DELVERS STREET (Destination) - GPCOJATA0324(1001KI1001L600051484)FROM ALEXANDRA MAIN TAXI RANK AT 15TH AVENUE, RIGHT INTO ROOSEVELDT STREET, RIGHT INTO WATT STREET INTO PAN AFRICA TAXI RANK, LEFT INTO 3RD STREET, RIGHT INTO WATT STREET, LEFT INTO MAIN PRETORIA ROAD, PROCEED TO LOUIS BOTHA AVENUE, PROCEED TO CLARENDON PLACE, PROCEED TO KLEIN STREET, PROCEED INTO VON WILLIEGH STREET, LEFT INTO JOHANNESBURG TEMPOARY ALLOCATED TAXI RANK @ CORNER OF ALBERT AND DELVERS STREET).

RETURN JOURNEY, WITH THE SAME ROUTE UP TO PAN AFRICA TAXI RANK, LEFT INTO 2ND STREET, PROCEED TO SELBOURNE STREET, LEFT INTO 12TH AVENUE, RIGHT INTO SELBOURNE NORTH, RIGHT INTO 15TH AVENUE, LEFT INTO SELBOURNE, RIGHT INTO 18TH AVENUE, LEFT INTO ROOSEVELDT VIA EASTBANK, FAR EASTBANK, RIGHT INTO FAR EASTBANK DRIVE, LEFT INTO SOUTH AFRICA CRESCENT IN TSUTSUMANI VILLAGE, BACK USING SAME ROUTE TO 15TH AVENUE TAXI RANK.

7.1.1.5. ALEXANDRA MAIN TAXI RANK @ 15TH AVENUE (Origin), DOORNFONEIN BUS AND TAXI TERMINALS (RANK) (Destination) - GPCOJATA0314(1001KI1001KX00051488)FROM ALEXANDRA MAIN TAXI RANK AT 15TH AVENUE, TURN RIGHT INTO ROOSEVELDT, RIGHT INTO WATT STREET, PROCEED TO PAN AFRICA TAXI RANK TURN LEFT INTO 3RD STREET, TURN RIGHT INTO WATT STREET, TURN LEFT INTO MAIN PRETORIA ROAD PROCEED INTO LOUIS BOTHA AVENUE, TURN LEFT INTO JOE SLOVO DRIVE, LEFT INTO ST ANDREWS STREET, TURN RIGHT INTO BUS AND TAXI TERMINALS IN DOORFONTEIN.

RETURN JOURNEY: TURN RIGHT INTO CHARLES STREET, BACK INTO JOE SLOVO, RETURN JOUNEY AS DESCRIBED ABOVE IN REVERSE.

7.1.1.6. ALEXANDRA MAIN TAXI RANK @ 15TH AVENUE (Origin), SANDRINGHAM MAIN TAXI RANK (Destination) -GPCOJATA0312(1001KI1001KV00051489)FROM ALEXANDRA MAIN TAXI RANK AT 15TH AVENUE, TURN RIGHT INTO ROOSEVELDT, RIGHT INTO WATT STREET, TURN RIGHT INTO PAN AFRICA TAXI RANK, TURN RIGHT INTO 2ND STREET,TURN LEFT INTO JOHANNESBURG ROAD, PROCEED TO PRETORIA ROAD, LEFT INTO MODDERFONTEIN ROAD, PROCEED INTO GEORGE AVENUE, LEFT INTO ANNE STREET, INTO THE SANDRINGHAM MAIN TAXI RANK.

RETURN JOURNEY: SAME AS ROUTE VERIFIED BY KHUTHELE! (* TO BE COPIED AND PASTE)

7.1.1.7. ALEXANDRA MAIN TAXI RANK @ 15TH AVENUE (Origin), EDEN MALL MAIN TAXI RANK (EDENVALE) (Destination) - GPCOJATA0308(1001KI1001KQ00051490)FROM ALEXANDRA MAIN TAXI RANK AT 15TH AVENUE, TURN RIGHT INTO ROOSEVELDT, RIGHT INTO WATT STREET, VIA PAN AFRICA TAXI RANK. TURN RIGHT INTO 2NDSTREET, TURN LEFT INTO LONDON ROAD, RIGHT INTO CANNING AVENUE, PROCEED INTO MAIN ROAD, PROCEED INTO WORDSWORTH ROAD, LEFT INTO MODDERFONTEIN ROAD, RIGHT INTO M37 EDENVALE ROAD, LEFT INTO TERRACE ROAD, VIA SHAKA TAXI RANK, BACK INTO TERRACE ROAD, RIGHT INTO COLUMBUS STREET, PROCEED INTO FOUNTAIN ROAD, TURN LEFT INTO EDENVALE ROAD, OFF LOAD AND PICK UP AT EASTELEIGH TAXI RANK. PROCEED INTO EDENVALE ROAD, TURN LEFT INTO VOORTREKKER AVENUE, TURN LEFT INTO EDEN MALL TAXI RANK, TURN LEFT INTO THIRD STREET, RIGHT INTO VAN RIEBEECK AVENUE, IN RETURN USING THE SAME ROUTES INDICATED ABOVE.

7.1.1.8. ALEXANDRA MAIN TAXI RANK @ 15TH AVENUE (Origin), KILLARNEY TEMPORARY ALLOCATED TAXI RANK

@KILLARNEY AVENUE AND 3RD STREET (Destination) - GPCOJATA0315(1001KI1001KY00051492)FROM ALEXANDRA MAIN TAXI RANK AT 15TH AVENUE, TURN RIGHT INTO ROOSEVELDT, RIGHT INTO WATT STREET, INTO PAN AFRICA TAXI RANK, LEFT INTO 3RD STREET, RIGHT INTO WATT STREET, LEFT INTO MAIN PRETORIA ROAD, PROCEED TO LOUIS BOTHA AVENUE, RIGHT INTO CORLETT DRIVE, LEFT INTO SCOTT STREET, PROCEED TO ATHOL OAKLANDS STREET, RIGHT INTO KRUGER STREEET, RIGHT INTO 17TH STREET, LEFT INTO CENTRE STREET, RIGHT INTO RIVIERA ROAD, LEFT INTO KILLARNEY AVENUE, INTO 3RD STREET AVENUE TAXI RANK.

RETURN JOURNEY: INTO 3TH STREET, INTO KILLARNEY AVENUE INTO 5TH STREET, BECOMES THE SAME AS ABOVE UP TO PAN AFRICA TAXI RANK. OFF-LOAD PASSENGERS THEN TURN LEFT IN 2ND STREET, RIGHT INTO SELBOURNE, LEFT INTO 12TH AVENUE, RIGHT INTO SELBOURNE NORTH, RIGHT INTO 15TH AVENUE, LEFT INTO SELBOURNE, RIGHT INTO 18TH AVENUE, LEFT INTO ROOSEVELDT, RIGHT INTO FAR EASTBANK DRIVE, LEFT INTO SA AVENUE, RIGHT INTO SA CRESCENT INTO TSUTSUNAMI VILLAGE AND RETURN TO 15TH AVENUE TAXI RANK.

7.1.1.9. JOHANNESBURG JACK MINCER TAXI RANK (Origin), Cresta Mall (Beyers Naude Street) (Destination) -GPCOJ(ATA)0348(1001YI1000EL00123462)FROM 15TH AVENUE TAXI RANK, LOAD, PROCEED INTO ROOSEVELT STREET, PROCEED INTO WATT STREET, PROCEED INTO PAN AFRICA TAXI RANK, PROCEED INTO OLD MAIN PRETORIA ROAD, PROCEED INTO LOUIS BOTHA AVENUE, TURN RIGHT INTO CORLETT DRIVE, TURN LEFT INTO OXFORD ROAD, TURN RIGHT INTO JILICOE DRIVE, TURN LEFT INTO JAN SMUTS AVENUE, TURN RIGHT INTO 7TH AVENUE, PROCEED PASS PARKHURST INTO TANA ROAD, TURN RIGHT INTO LINDEN ROAD, PROCEED INTO 3RD AVENUE, PROCEED AND PASS LINDEN, PROCEED INTO REPUBLIC ROAD, TURN LEFT INTO CRESTA SHOPPING CENTER PARKING AND RETURN

1) AOGPGP0110548 2) NF NDLOVU 7204175559088	3) PO BOX 21073, DAWN PARK, BOKSBURG, 1474 ALEXANDRA TAXI ASSOCIATION
4) not available New OL	5) 1 x 14 (Seating)
6)	Gazette Number: GPGWR294(NEW APPL) (30 Jun 2017)

7.1.) Proposed List of Routes

7.1.1.) Minibus taxi-type service

7.1.1.1. ALEXANDRA MAIN TAXI RANK @ 15TH AVENUE (Origin), SANDTON MAIN TAXI RANK @ 5TH STREET (Destination) - GPCOJATA0331(1001KI1001KU00051436)FROM ALEXANDRA MAIN TAXI RANK @ 15TH AVENUE, TURN RIGHT INTO ROOSEVELDT, RIGHT INTO WATT STREET, INTO PAN AFRICA TAXI RANK, LEFT INTO 3RD STREET, TURN RIGHT INTO WATT STREET, LEFT INTO MAIN PRETORIA ROAD, TURN RIGHT ARKWRITE ROAD, PROCEED TO GRAYSTON DRIVE, TURN LEFT INTO KATHERINE STREET, TURN RIGHT INTO 5TH STREET TAXI RANK, LEFT INTO RIVONIA ROAD, TURN LEFT INTO WEST STREET, LEFT INTO GRAYSTON DRIVE, TURN RIGHT INTO 11TH AVENUE IN BENMORE, PROCEED INTO PARKMORE BUS TAXI TERMINALS, PROCEED TO PARKMORE GARDEN, TURN RIGHT INTO OLYMPIA AVENUE, PROCEED INTO CALORAIN DRIVE, TURN LEFT INTO BALLYCLARE DRIVE, RIGHT INTO RIVER CLUB SHOPPING CEBTRE, BACK INTO COLORANE DRIVE, LEFT INTO SUMMIT DRIVE, INTO BRYANSTON, TURN RIGHT INTO RIVERSIDE SHOPPING CENTRE, BACK INTO BRYNSTON DRIVE, INTO BRYNSTON SHOPPING CENTRE, BACK INTO BRYSTON DRIVE, INTO SUMMIT DIVE, INTO MORNING SIDE SHOPPING CENTRE, LEFT INTO RIVONIA ROAD VI AMORNING SIDE MANOR, INO RIVONIA BOULEVARD, BACK TO RIVONIA ROAD, LEFT INTO 12TH AVENUE, INTO PETERVALE SHOPPING CETRE, BACK INTO RIVONIA ROAD, LEFT INTO WITKOPEN ROAD, TURN RIGHT INTO PAULSHOF, BACK INTO WITKOPEN ROAD, TURN LEFT IN WILLIAM NICOL INOT MONTECASINO BOULEVARD, BACK IN WILLIAM NICOL DRIVE, VIA SLOWNS SHOPPING CENTER, BACK INTO WILLIAM NICOL, LEFT INTO KING FISHER STREET, PROCEED INTO DOUGLAS SHOPPING CENTRE, BACK INTO WILLIAM NICOL, LEFT INTO FOURWAY SHOPPING CENTRE, BACK INTO WILLIAM NICOL VIA FOURWAYS GARDEN VIA LONEHILL SHOPPING CENTRE, BACK INTO MAIN ROAD, LEFT INTO WITKOPEN, LEFT INTO SUNNINGHILL BUSINESS PARK, TURN BACK WITH NANYUKA STREET INTO BOWLING STREET INTO GALOR MANOR, INTO GALOR MANOR SHOPPING CENTRE, LEFT INTO KELVIN DRIVE, INTO WOODMEAD SHOPPING CENTRE, LEFT INTO MAIN PRETORIA ROAD, INTO GIBSON DRIVE, INTO BARKLEY SHOPPING CENTRE, INTO KELVIN SHOPPING CENTRE, BACK INTO MAIN PRETORIA, INTO WOODLANDS DRIVE, LEFT INTO BOWLING STREET, INTO KRAMERVILLE CBD AREA, INTO CATHRINE STREET, **RIGHT INTO 5TH STREET TAXI RANK**

RETURN WITH THE SAME ROUTE AS ABOVE IN REVERSE

7.1.1.2. ALEXANDRA MAIN TAXI RANK @ 15TH AVENUE (Origin), REEDS SHOPPING CENTRE IN ROOIHUISKRAAL (Destination) - GPCOJATA0303(1001KI1001KL10051454)FROM ALEXANDRA MAIN TAXI RANK AT 15TH AVENUE, TURN RIGHT INTO ROOSEVELT, TURN LEFT INTO WATT STREET VIA PAN AFRICA TAXI RANK, BACK INTO WATT STREET, TURN RIGHT INTO MAIN PRETORIA ROAD, TURN LEFT INTO MALBORO AVENUE, TURN RIGHT INTO N1 NORTH, TURN LEFT INTO ROOI HUISKRAAL OFF RAMP (121) OLD JOHANNESBURG ROAD (R101), TURN LEFT INTO UITSIG AVENUE, TURN LEFT INTO ROOI HUISKRAAL AVENUE, THE REEDS MALL TAXI RANK AND RETURN VIA THE SAME ROUTE IN REVERSE.

7.1.1.3. ALEXANDRA MAIN TAXI RANK @ 15TH AVENUE (Origin), MIDRAND MAIN TAXI RANK @ HALFWAY HOUSE (Destination) - GPCOJATA0337(1001KI1001KN00051475)FROM ALEXANDRA MAIN TAXI RANK @ 15TH AVENUE, RIGHT INTO ROOSEVELDT STREET, RIGHT INTO WATT STREET, INTO PAN AFRICA TAXI RANK, LEFT INTO 3RD STREET, RIGHT INTO WATT STREET, RIGHT INTO PRETORIA MAIN ROAD, VIA KELVIN, LEFT INTO ALLANDALE ROAD, RIGHT INTO PRETORIA MAIN ROAD, RIGHT INTO MAIN STREET AT MIDRAND MAIN TAXI RANK (OFF-LOAD), BACK TO MAIN STREET, RIGHT INTO OLD PRETORIA ROAD, RIGHT INTO GRAND CENTRAL (OFF-LOAD), BACK TO MAIN STREET, RIGHT INTO OLD PRETORIA ROAD, RIGHT INTO GRAND CENTRAL (OFF-LOAD, DASSENGERS), BACK TO PRETORIA MAIN ROAD, LEFT INTO COOPERATE PARK, BACK TO MAIN PRETORIA ROAD, INTO COOPERATE PARK NORTH, RETURN TO MAIN PRETORIA ROAD, RIGHT INTO OLIFANTS ROAD, LEFT INTO LEVER ROAD IN NOORDWYK, LEFT INTO VODA WORLD, LEFT INTO LE ROUX AVENUE, PROCEED TO CRESWALD STREET, PROCEED TO MIDWAY SHOPPING CENTRE, PROCEED VORNA VALLEY, BACK TO LEVER ROAD, INTO LE ROUX TO HALFWAY HOUSE MAIN TAXI RANK IN MIDRAND.

RETURN JOURNEY: AS DESCRIBED ABOVE IN REVERSE.

- 7.1.1.4. JOHANNESBURG PARK CENTRAL TAXI RANK/JACK MINCER (Origin), NORWOOD BUS AND TAXI TERMINAL AT ATHOL AND HAMLIN STREET (Destination) - GPCOJATA0321(1001KS1001L300051464)FROM JOHANNESBURG PARK CENTRAL TAXI RANK/ JACK MINCER TAXI RANK, LEFT INTO TWIST STREET, INTO CLAREDON PLACE, LOUIS BOTHA, TURN LEFT INTO OSBORN DRIVE, TURN RIGHT INTO GRANT AVENUE, PROCEED INTO 6TH AVENUE, TURN RIGHT INTO NORWOOD SHOPPING CENTRE, BACK INTO 6TH AVENUE, TURN RIGHT INTO HAMLIN EXTENSION, TURN INTO BUS AND TAXI TERMINAL AT ATHOL ROAD, BACK INTO HAMLIN STREET, TURN RIGHT INTO SCOTTS STREET (OFF-LOAD & PICK UP PASSENGERS), BACK INTO HAMLIN STREET, INTO BUS & TAXI TERMINAL AND RETURN VIA THE SAME ROUTE IN REVERSE.
- 7.1.1.5. JOHANNESBURG JACK MINCER TAXI RANK (Origin), Cresta Mall (Beyers Naude Street) (Destination) -GPCOJ(ATA)0348(1001YI1000EL00123462)FROM 15TH AVENUE TAXI RANK, LOAD, PROCEED INTO ROOSEVELT STREET, PROCEED INTO WATT STREET, PROCEED INTO PAN AFRICA TAXI RANK, PROCEED INTO OLD MAIN PRETORIA ROAD, PROCEED INTO LOUIS BOTHA AVENUE, TURN RIGHT INTO CORLETT DRIVE, TURN LEFT INTO OXFORD ROAD, TURN RIGHT INTO JILICOE DRIVE, TURN LEFT INTO JAN SMUTS AVENUE, TURN RIGHT INTO 7TH AVENUE, PROCEED PASS PARKHURST INTO TANA ROAD, TURN RIGHT INTO LINDEN ROAD, PROCEED INTO 3RD AVENUE, PROCEED AND PASS LINDEN, PROCEED INTO REPUBLIC ROAD, TURN LEFT INTO CRESTA SHOPPING CENTER PARKING AND RETURN
- 7.1.1.6. ALEXANDRA MAIN TAXI RANK @ 15TH AVENUE (Origin), GATEWAY/CENTURION MAIN TAXI RANK (Destination) -GPCOJATA0304(1001KI1001KM10051481)FROM ALEXANDRA MAIN TAXI RANK AT 15TH AVENUE, TURN RIGHT INTO ROOSEVELDT, TURN LEFT INTO WATT STREET, VIA PAN AFRICA TAXI RANK, TURN RIGHT INTO MAIN PRETORIA ROAD VIA HALFWAY HOUSE TAXI RANK TURN INTO MAIN PRETORIA ROAD, TURN RIGHT INTO BRAKFONTEIN ROAD OFF-LOAD PROCEED INTO HIGHVELD CBD AREA, BACK INTO OLD JOHANESSBURG ROAD, TURN RIGHT INTO ROOIHUISKRAAL AVENUE, TURN INTO SHOPPING COMPLEX IN CENTURION, BACK TO OLD JOHANNESBURG ROAD TURN RIGHT INTO AT VICKI DRIVE CICULAR), BACK TO SAREL BAARD STREET (M25), BACK TO OLD JOHANESSBURG ROAD (101), RIGHT INTO LENCHEN-AVENUE, PROCEED INTO LENCHEN-AVENUE NORTH, INTO SUID STREET, LEFT INTO THE EXISTING TAXI RANK IN CENTURION AND RETURN VIA THE SAME ROUTE IN REVERSE.
- 7.1.1.7. ALEXANDRA MAIN TAXI RANK @ 15TH AVENUE (Origin), ALEXANDRA LOCAL OPERATIONS (Destination) -GPCOJATA0327(1001KI1001L900051483)FROM ALEXANDRA MAIN TAXI RANK AT 15TH AVENUE ALEXANDRA VIA THE FOLLOWING ROUTES TO PAN AFRICA: SELBOURNE STREET, INTO JOE NHLANHLA STREET, VASCO DA GAM, MALBORO, ROOSEVELT, EASTBANK, TSUTSUMANI VILLAGE AND LONDON ROAD, AND BACK INTO THE RANK AT 15TH AVENUE RANK, IN REVERSE.
- 7.1.1.8. ALEXANDRA MAIN TAXI RANK @ 15TH AVENUE (Origin), JOHANNESBURG TEMPORARY ALLOCATED TAXI RANK @ CNR ALBERT & DELVERS STREET (Destination) - GPCOJATA0324(1001KI1001L600051484)FROM ALEXANDRA MAIN TAXI RANK AT 15TH AVENUE, RIGHT INTO ROOSEVELDT STREET, RIGHT INTO WATT STREET INTO PAN AFRICA TAXI RANK, LEFT INTO 3RD STREET, RIGHT INTO WATT STREET, LEFT INTO MAIN PRETORIA ROAD, PROCEED TO LOUIS BOTHA AVENUE, PROCEED TO CLARENDON PLACE, PROCEED TO KLEIN STREET, PROCEED INTO VON WILLIEGH STREET, LEFT INTO JOHANNESBURG TEMPOARY ALLOCATED TAXI RANK @ CORNER OF ALBERT AND DELVERS STREET).

RETURN JOURNEY, WITH THE SAME ROUTE UP TO PAN AFRICA TAXI RANK, LEFT INTO 2ND STREET, PROCEED T0 SELBOURNE STREET, LEFT INTO 12TH AVENUE, RIGHT INTO SELBOURNE NORTH, RIGHT INTO 15TH AVENUE, LEFT INTO SELBOURNE, RIGHT INTO 18TH AVENUE, LEFT INTO ROOSEVELDT VIA EASTBANK, FAR EASTBANK, RIGHT INTO FAR EASTBANK DRIVE, LEFT INTO SOUTH AFRICA CRESCENT IN TSUTSUMANI VILLAGE, BACK USING SAME ROUTE TO 15TH AVENUE TAXI RANK.

- 7.1.1.9. ALEXANDRA MAIN TAXI RANK @ 15TH AVENUE (Origin), RIET-GAT TAXI RANK (MABOPANE) (Destination) -GPCOJATA0301(1001KI1001KJ10051486)FROM ALEXANDRA MAIN TAXI RANK AT 15TH AVENUE, RIGHT INTO ROOSEVELT, INTO WATT STREET, VIA PAN AFRICA TAXI RANK, BACK TO INTO MAIN PRETORIA ROAD VIA HALFWAY HOUSE INTO OLD JOHANNESBURG ROAD VIA VALHALLA AND VOORTREKKER HOOGTE INTO POTGIETER STREET. TURN LEFT INTO BLOED STREET, TURN RIGHT INTO D.F MALAN DRIVE WEST, LEFT INTO R80, LEFT CURVE AND PROCEED STRAIGHT INTO R80, TURN RIGHT INTO MABOPANE STATION INTO RIET-GAT TAXI RANK, RETURN VIA THE SAME ROUTE IN REVERSE.
- 7.1.1.1 ALEXANDRA MAIN TAXI RANK @ 15TH AVENUE (Origin), BELLE OMBRE BUS AND TAXI TERMINUS (Destination) -GPCOJATA0302(1001KI1001KK10051487)FROM ALEXANDRA MAIN TAXI RANK AT 15TH AVENUE, TURN RIGHT INTO ROOSEVELDT STREET, INTO WATT STREET, VIA PAN AFRICA TAXI RANK, BACK INTO WATT STREET, TURN LEFT INTO MAIN PRETORIA ROAD VIA HALFWAY HOUSE, INTO OLD JOHANESSBURG ROAD VIA VALHALLA, VIA VOORTREKKER HOOGTE INTO POTGIETER STREET, TURN RIGHT INTO SCHUBART STREET, INTO BELLE OMBRE BUS AND TAXI TERMINUS, RETURN VIA SCHUBART STREET, TURN RIGHT INTO STRUBEN STREET, TURN RIGHT INTO POTGIETER STREET AND RETURN VIA THE SAME ROUTE IN REVERSE.
- 7.1.1.1 ALEXANDRA MAIN TAXI RANK @ 15TH AVENUE (Origin), DOORNFONEIN BUS AND TAXI TERMINALS (RANK) (Destination) - GPCOJATA0314(1001KI1001KX00051488)FROM ALEXANDRA MAIN TAXI RANK AT 15TH AVENUE, TURN RIGHT INTO ROOSEVELDT, RIGHT INTO WATT STREET, PROCEED TO PAN AFRICA TAXI RANK TURN LEFT INTO 3RD STREET, TURN RIGHT INTO WATT STREET, TURN LEFT INTO MAIN PRETORIA ROAD PROCEED INTO LOUIS BOTHA AVENUE, TURN LEFT INTO JOE SLOVO DRIVE, LEFT INTO ST ANDREWS STREET, TURN RIGHT INTO BUS AND TAXI TERMINALS IN DOORFONTEIN.

RETURN JOURNEY: TURN RIGHT INTO CHARLES STREET, BACK INTO JOE SLOVO, RETURN JOUNEY AS DESCRIBED ABOVE IN REVERSE.

- 7.1.1.1 ALEXANDRA MAIN TAXI RANK @ 15TH AVENUE (Origin), EDEN MALL MAIN TAXI RANK (EDENVALE) (Destination) - GPCOJATA0308(1001KI1001KQ00051490)FROM ALEXANDRA MAIN TAXI RANK AT 15TH AVENUE, TURN RIGHT INTO ROOSEVELDT, RIGHT INTO WATT STREET, VIA PAN AFRICA TAXI RANK AT 15TH AVENUE, TURN RIGHT INTO LONDON ROAD, RIGHT INTO CANNING AVENUE, PROCEED INTO MAIN ROAD, PROCEED INTO WORDSWORTH ROAD, LEFT INTO MODDERFONTEIN ROAD, RIGHT INTO M37 EDENVALE ROAD, LEFT INTO TERRACE ROAD, VIA SHAKA TAXI RANK, BACK INTO TERRACE ROAD, RIGHT INTO COLUMBUS STREET, PROCEED INTO FOUNTAIN ROAD, TURN LEFT INTO EDENVALE ROAD, OFF LOAD AND PICK UP AT EASTELEIGH TAXI RANK. PROCEED INTO EDENVALE ROAD, TURN LEFT INTO VOORTREKKER AVENUE, TURN LEFT INTO EDEN MALL TAXI RANK, TURN LEFT INTO THIRD STREET, RIGHT INTO VAN RIEBEECK AVENUE, IN RETURN USING THE SAME ROUTES INDICATED ABOVE.
- 7.1.1.1 ALEXANDRA MAIN TAXI RANK @ 15TH AVENUE (Origin), KILLARNEY TEMPORARY ALLOCATED TAXI RANK @KILLARNEY AVENUE AND 3RD STREET (Destination) - GPCOJATA0315(1001KI1001KY00051492)FROM ALEXANDRA MAIN TAXI RANK AT 15TH AVENUE, TURN RIGHT INTO ROOSEVELDT, RIGHT INTO WATT STREET, INTO PAN AFRICA TAXI RANK, LEFT INTO 3RD STREET, RIGHT INTO WATT STREET, LEFT INTO MAIN PRETORIA ROAD, PROCEED TO LOUIS BOTHA AVENUE, RIGHT INTO CORLETT DRIVE, LEFT INTO SCOTT STREET, PROCEED TO ATHOL OAKLANDS STREET, RIGHT INTO KRUGER STREEET, RIGHT INTO 17TH STREET, LEFT INTO CENTRE STREET, RIGHT INTO RIVIERA ROAD, LEFT INTO KILLARNEY AVENUE, INTO 3RD STREET AVENUE TAXI RANK.

RETURN JOURNEY: INTO 3TH STREET, INTO KILLARNEY AVENUE INTO 5TH STREET, BECOMES THE SAME AS ABOVE UP TO PAN AFRICA TAXI RANK. OFF-LOAD PASSENGERS THEN TURN LEFT IN 2ND STREET, RIGHT INTO SELBOURNE, LEFT INTO 12TH AVENUE, RIGHT INTO SELBOURNE NORTH, RIGHT INTO 15TH AVENUE, LEFT INTO SELBOURNE, RIGHT INTO 18TH AVENUE, LEFT INTO ROOSEVELDT, RIGHT INTO FAR EASTBANK DRIVE, LEFT INTO SA AVENUE, RIGHT INTO SA CRESCENT INTO TSUTSUNAMI VILLAGE AND RETURN TO 15TH AVENUE TAXI RANK.

1) AOGPGP0110549 2) MS MAGUBANE 7708275664085

6 4) not available

New OL

6)

ALEXANDRA, 2090 ALEXANDRA TAXI ASSOCIATION 5) 1 x 15 (Seating) Gazette Number: GPGWR294(NEW APPL) (30 Jun 2017)

- 7.1.) Proposed List of Routes
- 7.1.1.) Minibus taxi-type service
- 7.1.1.1. ALEXANDRA MAIN TAXI RANK @ 15TH AVENUE (Origin), SANDTON MAIN TAXI RANK @ 5TH STREET (Destination) - GPCOJATA0331(1001KI1001KU00051436)FROM ALEXANDRA MAIN TAXI RANK @ 15TH AVENUE, TURN RIGHT INTO ROOSEVELDT, RIGHT INTO WATT STREET, INTO PAN AFRICA TAXI RANK, LEFT INTO 3RD STREET, TURN RIGHT INTO WATT STREET, LEFT INTO MAIN PRETORIA ROAD, TURN RIGHT ARKWRITE ROAD, PROCEED TO GRAYSTON DRIVE, TURN LEFT INTO KATHERINE STREET, TURN RIGHT INTO 5TH STREET TAXI RANK, LEFT INTO RIVONIA ROAD, TURN LEFT INTO WEST STREET, LEFT INTO GRAYSTON DRIVE, TURN RIGHT INTO 11TH AVENUE IN BENMORE, PROCEED INTO PARKMORE BUS TAXI TERMINALS, PROCEED TO PARKMORE GARDEN, TURN RIGHT INTO OLYMPIA AVENUE, PROCEED INTO CALORAIN DRIVE, TURN LEFT INTO BALLYCLARE DRIVE, RIGHT INTO RIVER CLUB SHOPPING CEBTRE, BACK INTO COLORANE DRIVE, LEFT INTO SUMMIT DRIVE, INTO BRYANSTON, TURN RIGHT INTO RIVERSIDE SHOPPING CENTRE, BACK INTO BRYNSTON DRIVE, INTO BRYNSTON SHOPPING CENTRE, BACK INTO BRYSTON DRIVE, INTO SUMMIT DIVE, INTO MORNING SIDE SHOPPING CENTRE, LEFT INTO RIVONIA ROAD VI AMORNING SIDE MANOR, INO RIVONIA BOULEVARD, BACK TO RIVONIA ROAD, LEFT INTO 12TH AVENUE, INTO PETERVALE SHOPPING CETRE, BACK INTO RIVONIA ROAD, LEFT INTO WITKOPEN ROAD, TURN RIGHT INTO PAULSHOF, BACK INTO WITKOPEN ROAD, TURN LEFT IN WILLIAM NICOL INOT MONTECASINO BOULEVARD, BACK IN WILLIAM NICOL DRIVE, VIA SLOWNS SHOPPING CENTER, BACK INTO WILLIAM NICOL, LEFT INTO KING FISHER STREET, PROCEED INTO DOUGLAS SHOPPING CENTRE, BACK INTO WILLIAM NICOL, LEFT INTO FOURWAY SHOPPING CENTRE, BACK INTO WILLIAM NICOL VIA FOURWAYS GARDEN VIA LONEHILL SHOPPING CENTRE, BACK INTO MAIN ROAD, LEFT INTO WITKOPEN, LEFT INTO SUNNINGHILL BUSINESS PARK, TURN BACK WITH NANYUKA STREET INTO BOWLING STREET INTO GALOR MANOR, INTO GALOR MANOR SHOPPING CENTRE, LEFT INTO KELVIN DRIVE, INTO WOODMEAD SHOPPING CENTRE, LEFT INTO MAIN PRETORIA ROAD, INTO GIBSON DRIVE, INTO BARKLEY SHOPPING CENTRE, INTO KELVIN SHOPPING CENTRE, BACK INTO MAIN PRETORIA, INTO WOODLANDS DRIVE, LEFT INTO BOWLING STREET, INTO KRAMERVILLE CBD AREA, INTO CATHRINE STREET, **RIGHT INTO 5TH STREET TAXI RANK**

RETURN WITH THE SAME ROUTE AS ABOVE IN REVERSE

7.1.1.2. SANDTON MAIN TAXI RANK @ 5TH STREET (Origin), BELLE OMBRE BUS AND TAXI TERMINUS (Destination) -GPCOJATA0311(1001KU1001KK10051472)FROM SANDTON MAIN TAXI RANK AT 5TH STREET, INTO KATHRINE STREET TURN RIGHT INTO MARLBORO DRIVE. TURN LEFT INTO N1 NORTH PROCEED INTO POTGIETER. STREET, INTO BELLE OMBRE TAXI AND BUS AND TERMINALS.

RETURN JOURNEY : INTO SCHUBART AND INTO N1 NO SOUTH, TURN LEFT INTO ROODEPOORT HIGHWAY, TURN LEFT INTO RIVONIA OFF-RAMP INTO RIVONIA ROAD VIA RIVONIA MORNING SIDE , TURN RIGHT INTO SANDTON TAXI RANK.

7.1.1.3. ALEXANDRA MAIN TAXI RANK @ 15TH AVENUE (Origin), MIDRAND MAIN TAXI RANK @ HALFWAY HOUSE (Destination) - GPCOJATA0337(1001KI1001KN00051475)FROM ALEXANDRA MAIN TAXI RANK @ 15TH AVENUE, RIGHT INTO ROOSEVELDT STREET, RIGHT INTO WATT STREET, INTO PAN AFRICA TAXI RAÑK, LEFT INTO 3RD STREET, RIGHT INTO WATT STREET, RIGHT INTO PRETORIA MAIN ROAD, VIA KELVIN, LEFT INTO ALLANDALE ROAD, RIGHT INTO PRETORIA MAIN ROAD, RIGHT INTO MAIN STREET AT MIDRAND MAIN TAXI RANK (OFF-LOAD), BACK TO MAIN STREET, RIGHT INTO OLD PRETORIA ROAD, RIGHT INTO GRAND CENTRAL (OFF-LOAD PASSENGERS), BACK TO PRETORIA MAIN ROAD, LEFT INTO COOPERATE PARK, BACK TO MAIN PRETORIA ROAD, INTO COOPERATE PARK NORTH, RETURN TO MAIN PRETORIA ROAD, RIGHT INTO OLIFANTS ROAD, LEFT INTO LEVER ROAD IN NOORDWYK, LEFT INTO VODA WORLD, LEFT INTO LE ROUX AVENUE, PROCEED TO CRESWALD STREET, PROCEED TO MIDWAY SHOPPING CENTRE, PROCEED VORNA VALLEY, BACK TO LEVER ROAD, INTO LE ROUX TO HALFWAY HOUSE MAIN TAXI RANK IN MIDRAND.

RETURN JOURNEY: AS DESCRIBED ABOVE IN REVERSE.

7.1.1.4. ALEXANDRA MAIN TAXI RANK @ 15TH AVENUE (Origin), RANDBURG MAIN TAXI RANK @ HOMESTEAD AND HENDRICK VERWOERD DRIVE (Destination) - GPCOJATA0330(1001KI1001LA00051474)FROM 15TH AVENUE TAXI RANK, TURN RIGHT INTO ROOSEVELT, TURN RIGHT WATT STREET, INTO PAN AFRICA TAXI RANK, LEFT INTO 3RD STREET, RIGHT INTO WATT, LEFT INTO MAIN PRETORIA ROAD, TURN RIGHT ARKWRIGHT ROAD PROCEED INTO KATHRINE STREET, PROCEED TO GRAYSTON DRIVE, TURN RIGHT INTO SANDTON DRIVE TURN RIGHT INTO WILLIAM NICO, TURN LEFT REPUBLIC ROAD, TURN RIGHT JAN SMUTS AVENUE, LEFT INTO RANDBURG MALL TAXI RANK(OFF-LOAD & PICK- UP), LEFT INTO JAN SMUTS AVENUE, RIGHT INTO HENDRICK VERWOERD DRIVE, LEFT INTO HOMESTEAD TAXI RANK

RETURN: TURN LEFT INTO HENDRIK VERWORED DRIVE, RIGHT INTO PETER PLACE, LEFT INTO THE

SHOPPING CENTER, RETURN TO HENDRIK VERWOERD DRIVE, LEFT INTO JAN SMUTS, RIGHT INTO RANBURG MALL TAXI RANK, PICK-UP, TRAVEL BACK WITH THE SAME ROUTE AS ABOVE.

- 7.1.1.5. ALEXANDRA MAIN TAXI RANK @ 15TH AVENUE (Origin), CRADOCK MAIN TAXI RANK IN ROSEBANK (Destination) - GPCOJATA0320(1001KI1001L200051480)FROM ALEXANDRA MAIN TAXI RANK AT 15TH AVENUE, TURN RIGHT INTO ROOSEVELDT, RIGHT INTO WATT STREET, INTO PAN AFRICA TAXI RANK, LEFT INTO 3RD STREET, RIGHT INTO WATT STREET, LEFT INTO MAIN PRETORIA STREET, PROCEED IN LOUIS BOTHA AVENUE, RIGHT INTO CORLETTE DRIVE, LEFT INTO OXFORD ROAD, RIGHT INTO JELLICO STREET, LEFT INTO JAN SMUTS AVENUE, LEFT INTO BOLTON DRIVE, LEFT INTO OXFORD ROAD, TURN LEFT INTO BIERMAN ROAD, RIGHT INTO CRADOCK TAXI RANK IN ROSEBANK AND RETURN SAME ROUTE IN REVERSE.
- 7.1.1.6. ALEXANDRA MAIN TAXI RANK @ 15TH AVENUE (Origin), JOHANNESBURG TEMPORARY ALLOCATED TAXI RANK @ CNR ALBERT & DELVERS STREET (Destination) - GPCOJATA0324(1001KI1001L600051484)FROM ALEXANDRA MAIN TAXI RANK AT 15TH AVENUE, RIGHT INTO ROOSEVELDT STREET, RIGHT INTO WATT STREET INTO PAN AFRICA TAXI RANK, LEFT INTO 3RD STREET, RIGHT INTO WATT STREET, LEFT INTO MAIN PRETORIA ROAD, PROCEED TO LOUIS BOTHA AVENUE, PROCEED TO CLARENDON PLACE, PROCEED TO KLEIN STREET, PROCEED INTO VON WILLIEGH STREET, LEFT INTO JOHANNESBURG TEMPOARY ALLOCATED TAXI RANK @ CORNER OF ALBERT AND DELVERS STREET).

RETURN JOURNEY, WITH THE SAME ROUTE UP TO PAN AFRICA TAXI RANK, LEFT INTO 2ND STREET, PROCEED TO SELBOURNE STREET, LEFT INTO 12TH AVENUE, RIGHT INTO SELBOURNE NORTH, RIGHT INTO 15TH AVENUE, LEFT INTO SELBOURNE, RIGHT INTO 18TH AVENUE, LEFT INTO ROOSEVELDT VIA EASTBANK, FAR EASTBANK, RIGHT INTO FAR EASTBANK DRIVE, LEFT INTO SOUTH AFRICA CRESCENT IN TSUTSUMANI VILLAGE, BACK USING SAME ROUTE TO 15TH AVENUE TAXI RANK.

7.1.1.7. ALEXANDRA MAIN TAXI RANK @ 15TH AVENUE (Origin), CRAIGHALL PARK TEMPORARY ALLOCATED TAXI RANK (Destination) - GPCOJATA0316(1001KI1001KZ00051482)FROM ALEXANDRA MAIN TAXI RANK AT 15TH AVENUE, TURN RIGHT ROOSEVELT, RIGHT INTO WATT STREET,INTO PAN AFRICA TAXI RANK, LEFT INT 3RD STREET TURN RIGHT INTO WATT STREET, LEFT INTO PRETORIA MAIN ROAD, PROCEED TO LOUIS BOTHA AVENUE, TURN RIGHT INTO CORLETT DRIVE, TURN LEFT INTO OXFORD, TURN RIGHT INTO JELLICOE, TURN RIGHT INTO JAN SMUTS AVENUE, TURN LEFT INTO CORNRAD DRIVE, TURN LEFT INTO BARKSTON, TURN BACK AT THE PINEGORIE POST OFFICE INTO CORNARD DRIVE, TURN LEFT INTO JAN SMUTS AVENUE, TURN LEFT INTO RANDBURG TAXI MALL.

RETURN JOURNEY: RIGHT INTO JAN SMUTS, LEFT INTO BOMBAS STREET, LEFT INTO OXFORD ROAD, RIGHT INTO CORLETT DRIVE, LEFT INTO LOUIS BOTHA AVENUE, INTO MAIN PRETORIA ROAD, LEFT INTO WATT STREET VIA PAN AFRICA TAXI RANK, LEFT INTO 2ND STREET INTO SELBOURNE, LEFT INTO 12TH AVENUE, RIGHT INTO SELBOURNE NORTH, RIGHT INTO 15TH AVENUE, LEFT INTO SELBOURNE RIGHT INTO 18TH AVENUE, LEFT INTO ROOSEVELDT, VIA EASTBANK, VIA FAR EASTBANK, RIGHT INTO EASTBANK DRIVE, LEFT INTO SOUTH AFRICA, INTO TSUTSUMANI VILLAGE, TRAVEL BACK USING SAME ROUTE TO 15TH AVENUE TAXI RANK

- 7.1.1.8. ALEXANDRA MAIN TAXI RANK @ 15TH AVENUE (Origin), ALEXANDRA LOCAL OPERATIONS (Destination) -GPCOJATA0327(1001KI1001L900051483)FROM ALEXANDRA MAIN TAXI RANK AT 15TH AVENUE ALEXANDRA VIA THE FOLLOWING ROUTES TO PAN AFRICA: SELBOURNE STREET, INTO JOE NHLANHLA STREET, VASCO DA GAM, MALBORO, ROOSEVELT, EASTBANK, TSUTSUMANI VILLAGE AND LONDON ROAD, AND BACK INTO THE RANK AT 15TH AVENUE RANK, IN REVERSE.
- 7.1.1.9. JOHANNESBURG JACK MINCER TAXI RANK (Origin), Cresta Mall (Beyers Naude Street) (Destination) -GPCOJ(ATA)0348(1001YI1000EL00123462)FROM 15TH AVENUE TAXI RANK, LOAD, PROCEED INTO ROOSEVELT STREET, PROCEED INTO WATT STREET, PROCEED INTO PAN AFRICA TAXI RANK, PROCEED INTO OLD MAIN PRETORIA ROAD, PROCEED INTO LOUIS BOTHA AVENUE, TURN RIGHT INTO CORLETT DRIVE, TURN LEFT INTO OXFORD ROAD, TURN RIGHT INTO JILICOE DRIVE, TURN LEFT INTO JAN SMUTS AVENUE, TURN RIGHT INTO 7TH AVENUE, PROCEED PASS PARKHURST INTO TANA ROAD, TURN RIGHT INTO LINDEN ROAD, PROCEED INTO 3RD AVENUE, PROCEED AND PASS LINDEN, PROCEED INTO REPUBLIC ROAD, TURN LEFT INTO CRESTA SHOPPING CENTER PARKING AND RETURN

New OI

8

6)

4) not available

¹⁾ AOGPGP0110549 2) MS MAGUBANE 7708275664085

^{3) 424} SPRINGBOK CRESCENT, EASTBANK, ALEXANDRA, 2090 ALEXANDRA TAXI ASSOCIATION
5) 1 x 15 (Seating) Gazette Number: GPGWR294(NEW APPL) (30 Jun

~,

2017)

17)

7.1.) Proposed List of Routes

- 7.1.1.) Minibus taxi-type service
- 7.1.1.1. ALEXANDRA MAIN TAXI RANK @ 15TH AVENUE (Origin), ALEXANDRA LOCAL OPERATIONS (Destination) -GPCOJATA0327(1001KI1001L900051483)FROM ALEXANDRA MAIN TAXI RANK AT 15TH AVENUE ALEXANDRA VIA THE FOLLOWING ROUTES TO PAN AFRICA: SELBOURNE STREET, INTO JOE NHLANHLA STREET, VASCO DA GAM, MALBORO, ROOSEVELT, EASTBANK, TSUTSUMANI VILLAGE AND LONDON ROAD, AND BACK INTO THE RANK AT 15TH AVENUE RANK, IN REVERSE.
- 7.1.1.2. ALEXANDRA MAIN TAXI RANK @ 15TH AVENUE (Origin), DOORNFONEIN BUS AND TAXI TERMINALS (RANK) (Destination) - GPCOJATA0314(1001KI1001KX00051488)FROM ALEXANDRA MAIN TAXI RANK AT 15TH AVENUE, TURN RIGHT INTO ROOSEVELDT, RIGHT INTO WATT STREET, PROCEED TO PAN AFRICA TAXI RANK TURN LEFT INTO 3RD STREET, TURN RIGHT INTO WATT STREET, TURN LEFT INTO MAIN PRETORIA ROAD PROCEED INTO LOUIS BOTHA AVENUE, TURN LEFT INTO JOE SLOVO DRIVE, LEFT INTO ST ANDREWS STREET, TURN RIGHT INTO BUS AND TAXI TERMINALS IN DOORFONTEIN.

RETURN JOURNEY: TURN RIGHT INTO CHARLES STREET, BACK INTO JOE SLOVO, RETURN JOUNEY AS DESCRIBED ABOVE IN REVERSE.

- 7.1.1.3. ALEXANDRA MAIN TAXI RANK @ 15TH AVENUE (Origin), CRADOCK MAIN TAXI RANK IN ROSEBANK (Destination) - GPCOJATA0320(1001KI1001L200051480)FROM ALEXANDRA MAIN TAXI RANK AT 15TH AVENUE, TURN RIGHT INTO ROOSEVELDT, RIGHT INTO WATT STREET, INTO PAN AFRICA TAXI RANK, LEFT INTO 3RD STREET, RIGHT INTO WATT STREET, LEFT INTO MAIN PRETORIA STREET, PROCEED IN LOUIS BOTHA AVENUE, RIGHT INTO CORLETTE DRIVE, LEFT INTO OXFORD ROAD, RIGHT INTO JELLICO STREET, LEFT INTO JAN SMUTS AVENUE, LEFT INTO BOLTON DRIVE, LEFT INTO OXFORD ROAD, TURN LEFT INTO BIERMAN ROAD, RIGHT INTO CRADOCK TAXI RANK IN ROSEBANK AND RETURN SAME ROUTE IN REVERSE.
- 7.1.1.4. ALEXANDRA MAIN TAXI RANK @ 15TH AVENUE (Origin), CRAIGHALL PARK TEMPORARY ALLOCATED TAXI RANK (Destination) - GPCOJATA0316(1001KI1001KZ00051482)FROM ALEXANDRA MAIN TAXI RANK AT 15TH AVENUE, TURN RIGHT ROOSEVELT, RIGHT INTO WATT STREET,INTO PAN AFRICA TAXI RANK, LEFT INT 3RD STREET TURN RIGHT INTO WATT STREET, LEFT INTO PRETORIA MAIN ROAD, PROCEED TO LOUIS BOTHA AVENUE, TURN RIGHT INTO CORLETT DRIVE, TURN LEFT INTO OXFORD, TURN RIGHT INTO JELLICOE, TURN RIGHT INTO JAN SMUTS AVENUE, TURN LEFT INTO CORNRAD DRIVE, TURN LEFT INTO BARKSTON, TURN BACK AT THE PINEGORIE POST OFFICE INTO CORNARD DRIVE, TURN LEFT INTO JAN SMUTS AVENUE, TURN LEFT INTO RANDBURG TAXI MALL.

RETURN JOURNEY: RIGHT INTO JAN SMUTS, LEFT INTO BOMBAS STREET, LEFT INTO OXFORD ROAD, RIGHT INTO CORLETT DRIVE, LEFT INTO LOUIS BOTHA AVENUE, INTO MAIN PRETORIA ROAD, LEFT INTO WATT STREET VIA PAN AFRICA TAXI RANK, LEFT INTO 2ND STREET INTO SELBOURNE, LEFT INTO 12TH AVENUE, RIGHT INTO SELBOURNE NORTH, RIGHT INTO 15TH AVENUE, LEFT INTO SELBOURNE RIGHT INTO 18TH AVENUE, LEFT INTO ROOSEVELDT, VIA EASTBANK, VIA FAR EASTBANK, RIGHT INTO EASTBANK DRIVE, LEFT INTO SOUTH AFRICA, INTO TSUTSUMANI VILLAGE, TRAVEL BACK USING SAME ROUTE TO 15TH AVENUE TAXI RANK

7.1.1.5. ALEXANDRA MAIN TAXI RANK @ 15TH AVENUE (Origin), RANDBURG MAIN TAXI RANK @ HOMESTEAD AND HENDRICK VERWOERD DRIVE (Destination) - GPCOJATA0330(1001KI1001LA00051474)FROM 15TH AVENUE TAXI RANK, TURN RIGHT INTO ROOSEVELT, TURN RIGHT WATT STREET, INTO PAN AFRICA TAXI RANK, LEFT INTO 3RD STREET, RIGHT INTO WATT, LEFT INTO MAIN PRETORIA ROAD, TURN RIGHT ARKWRIGHT ROAD, PROCEED INTO KATHRINE STREET, PROCEED TO GRAYSTON DRIVE, TURN RIGHT INTO SANDTON DRIVE, TURN RIGHT INTO WILLIAM NICO, TURN LEFT REPUBLIC ROAD, TURN RIGHT JAN SMUTS AVENUE, LEFT INTO RANDBURG MALL TAXI RANK(OFF-LOAD & PICK- UP), LEFT INTO JAN SMUTS AVENUE, RIGHT INTO HENDRICK VERWOERD DRIVE, LEFT INTO HOMESTEAD TAXI RANK

RETURN: TURN LEFT INTO HENDRIK VERWORED DRIVE, RIGHT INTO PETER PLACE, LEFT INTO THE SHOPPING CENTER, RETURN TO HENDRIK VERWOERD DRIVE, LEFT INTO JAN SMUTS, RIGHT INTO RANBURG MALL TAXI RANK, PICK-UP, TRAVEL BACK WITH THE SAME ROUTE AS ABOVE.

7.1.1.6. ALEXANDRA MAIN TAXI RANK @ 15TH AVENUE (Origin), MIDRAND MAIN TAXI RANK @ HALFWAY HOUSE (Destination) - GPCOJATA0337(1001KI1001KN00051475)FROM ALEXANDRA MAIN TAXI RANK @ 15TH AVENUE, RIGHT INTO ROOSEVELDT STREET, RIGHT INTO WATT STREET, INTO PAN AFRICA TAXI RANK, LEFT INTO 3RD STREET, RIGHT INTO WATT STREET, RIGHT INTO PRETORIA MAIN ROAD,VIA KELVIN, LEFT INTO ALLANDALE

ROAD, RIGHT INTO PRETORIA MAIN ROAD, RIGHT INTO MAIN STREET AT MIDRAND MAIN TAXI RANK (OFF-LOAD), BACK TO MAIN STREET, RIGHT INTO OLD PRETORIA ROAD, RIGHT INTO GRAND CENTRAL (OFF-LOAD PASSENGERS), BACK TO PRETORIA MAIN ROAD, LEFT INTO COOPERATE PARK, BACK TO MAIN PRETORIA ROAD, INTO COOPERATE PARK NORTH, RETURN TO MAIN PRETORIA ROAD, RIGHT INTO OLIFANTS ROAD, LEFT INTO LEVER ROAD IN NOORDWYK, LEFT INTO VODA WORLD, LEFT INTO LE ROUX AVENUE, PROCEED TO CRESWALD STREET, PROCEED TO MIDWAY SHOPPING CENTRE, PROCEED VORNA VALLEY, BACK TO LEVER ROAD, INTO LE ROUX TO HALFWAY HOUSE MAIN TAXI RANK IN MIDRAND.

RETURN JOURNEY: AS DESCRIBED ABOVE IN REVERSE.

7.1.1.7. ALEXANDRA MAIN TAXI RANK @ 15TH AVENUE (Origin), SANDTON MAIN TAXI RANK @ 5TH STREET (Destination) - GPCOJATA0331(1001KI1001KU00051436)FROM ALEXANDRA MAIN TAXI RANK @ 15TH AVENUE, TURN RIGHT INTO ROOSEVELDT, RIGHT INTO WATT STREET, INTO PAN AFRICA TAXI RANK, LEFT INTO 3RD STREET, TURN RIGHT INTO WATT STREET, LEFT INTO MAIN PRETORIA ROAD, TURN RIGHT ARKWRITE ROAD, PROCEED TO GRAYSTON DRIVE, TURN LEFT INTO KATHERINE STREET, TURN RIGHT INTO 5TH STREET TAXI RANK, LEFT INTO RIVONIA ROAD, TURN LEFT INTO WEST STREET, LEFT INTO GRAYSTON DRIVE, TURN RIGHT INTO 11TH AVENUE IN BENMORE, PROCEED INTO PARKMORE BUS TAXI TERMINALS, PROCEED TO PARKMORE GARDEN, TURN RIGHT INTO OLYMPIA AVENUE, PROCEED INTO CALORAIN DRIVE, TURN LEFT INTO BALLYCLARE DRIVE, RIGHT INTO RIVER CLUB SHOPPING CEBTRE, BACK INTO COLORANE DRIVE, LEFT INTO SUMMIT DRIVE, INTO BRYANSTON, TURN RIGHT INTO RIVERSIDE SHOPPING CENTRE, BACK INTO BRYNSTON DRIVE, INTO BRYNSTON SHOPPING CENTRE, BACK INTO BRYSTON DRIVE, INTO SUMMIT DIVE, INTO MORNING SIDE SHOPPING CENTRE, LEFT INTO RIVONIA ROAD VI AMORNING SIDE MANOR, INO RIVONIA BOULEVARD, BACK TO RIVONIA ROAD, LEFT INTO 12TH AVENUE, INTO PETERVALE SHOPPING CETRE, BACK INTO RIVONIA ROAD, LEFT INTO WITKOPEN ROAD, TURN RIGHT INTO PAULSHOF, BACK INTO WITKOPEN ROAD, TURN LEFT IN WILLIAM NICOL INOT MONTECASINO BOULEVARD, BACK IN WILLIAM NICOL DRIVE, VIA SLOWNS SHOPPING CENTER, BACK INTO WILLIAM NICOL, LEFT INTO KING FISHER STREET, PROCEED INTO DOUGLAS SHOPPING CENTRE, BACK INTO WILLIAM NICOL, LEFT INTO FOURWAY SHOPPING CENTRE, BACK INTO WILLIAM NICOL VIA FOURWAYS GARDEN VIA LONEHILL SHOPPING CENTRE, BACK INTO MAIN ROAD, LEFT INTO WITKOPEN, LEFT INTO SUNNINGHILL BUSINESS PARK, TURN BACK WITH NANYUKA STREET INTO BOWLING STREET INTO GALOR MANOR, INTO GALOR MANOR SHOPPING CENTRE, LEFT INTO KELVIN DRIVE, INTO WOODMEAD SHOPPING CENTRE, LEFT INTO MAIN PRETORIA ROAD, INTO GIBSON DRIVE, INTO BARKLEY SHOPPING CENTRE, INTO KELVIN SHOPPING CENTRE, BACK INTO MAIN PRETORIA, INTO WOODLANDS DRIVE, LEFT INTO BOWLING STREET, INTO KRAMERVILLE CBD AREA, INTO CATHRINE STREET, **RIGHT INTO 5TH STREET TAXI RANK**

RETURN WITH THE SAME ROUTE AS ABOVE IN REVERSE

- 7.1.1.8. JOHANNESBURG JACK MINCER TAXI RANK (Origin), Cresta Mall (Beyers Naude Street) (Destination) -GPCOJ(ATA)0348(1001YI1000EL00123462)FROM 15TH AVENUE TAXI RANK, LOAD, PROCEED INTO ROOSEVELT STREET, PROCEED INTO WATT STREET, PROCEED INTO PAN AFRICA TAXI RANK, PROCEED INTO OLD MAIN PRETORIA ROAD, PROCEED INTO LOUIS BOTHA AVENUE, TURN RIGHT INTO CORLETT DRIVE, TURN LEFT INTO OXFORD ROAD, TURN RIGHT INTO JILICOE DRIVE, TURN LEFT INTO JAN SMUTS AVENUE, TURN RIGHT INTO 7TH AVENUE, PROCEED PASS PARKHURST INTO TANA ROAD, TURN RIGHT INTO LINDEN ROAD, PROCEED INTO 3RD AVENUE, PROCEED AND PASS LINDEN, PROCEED INTO REPUBLIC ROAD, TURN LEFT INTO CRESTA SHOPPING CENTER PARKING AND RETURN
- 7.1.1.9. ALEXANDRA MAIN TAXI RANK @ 15TH AVENUE (Origin), KILLARNEY TEMPORARY ALLOCATED TAXI RANK @KILLARNEY AVENUE AND 3RD STREET (Destination) - GPCOJATA0315(1001KI1001KY00051492)FROM ALEXANDRA MAIN TAXI RANK AT 15TH AVENUE, TURN RIGHT INTO ROOSEVELDT, RIGHT INTO WATT STREET, INTO PAN AFRICA TAXI RANK, LEFT INTO 3RD STREET, RIGHT INTO WATT STREET, LEFT INTO MAIN PRETORIA ROAD, PROCEED TO LOUIS BOTHA AVENUE, RIGHT INTO CORLETT DRIVE, LEFT INTO SCOTT STREET, PROCEED TO ATHOL OAKLANDS STREET, RIGHT INTO KRUGER STREEET, RIGHT INTO 17TH STREET, LEFT INTO CENTRE STREET, RIGHT INTO RIVIERA ROAD, LEFT INTO KILLARNEY AVENUE, INTO 3RD STREET AVENUE TAXI RANK.

RETURN JOURNEY: INTO 3TH STREET, INTO KILLARNEY AVENUE INTO 5TH STREET, BECOMES THE SAME AS ABOVE UP TO PAN AFRICA TAXI RANK. OFF-LOAD PASSENGERS THEN TURN LEFT IN 2ND STREET, RIGHT INTO SELBOURNE, LEFT INTO 12TH AVENUE, RIGHT INTO SELBOURNE NORTH, RIGHT INTO 15TH AVENUE, LEFT INTO SELBOURNE, RIGHT INTO 18TH AVENUE, LEFT INTO ROOSEVELDT, RIGHT INTO FAR EASTBANK DRIVE, LEFT INTO SA AVENUE, RIGHT INTO SA CRESCENT INTO TSUTSUNAMI VILLAGE AND RETURN TO 15TH AVENUE TAXI RANK.

6)

ALEXANDRA, 2090 ALEXANDRA TAXI ASSOCIATION 5) 1 x 15 (Seating)

Gazette Number: GPGWR294(NEW APPL) (30 Jun

¹⁾ AOGPGP0110550 2) MS MAGUBANE 7708275664085

⁴⁾ not available New OL

^{3) 424} SPRINGBOK CRESCENT, EASTBANK,

~,

2017)

7.1.) Proposed List of Routes

7.1.1.) Minibus taxi-type service

- 7.1.1.1. JOHANNESBURG JACK MINCER TAXI RANK (Origin), Cresta Mall (Beyers Naude Street) (Destination) -GPCOJ(ATA)0348(1001YI1000EL00123462)FROM 15TH AVENUE TAXI RANK, LOAD, PROCEED INTO ROOSEVELT STREET, PROCEED INTO WATT STREET, PROCEED INTO PAN AFRICA TAXI RANK, PROCEED INTO OLD MAIN PRETORIA ROAD, PROCEED INTO LOUIS BOTHA AVENUE, TURN RIGHT INTO CORLETT DRIVE, TURN LEFT INTO OXFORD ROAD, TURN RIGHT INTO JILICOE DRIVE, TURN LEFT INTO JAN SMUTS AVENUE, TURN RIGHT INTO 7TH AVENUE, PROCEED PASS PARKHURST INTO TANA ROAD, TURN RIGHT INTO LINDEN ROAD, PROCEED INTO 3RD AVENUE, PROCEED AND PASS LINDEN, PROCEED INTO REPUBLIC ROAD, TURN LEFT INTO CRESTA SHOPPING CENTER PARKING AND RETURN
- 7.1.1.2. ALEXANDRA MAIN TAXI RANK @ 15TH AVENUE (Origin), KILLARNEY TEMPORARY ALLOCATED TAXI RANK @KILLARNEY AVENUE AND 3RD STREET (Destination) - GPCOJATA0315(1001KI1001KY00051492)FROM ALEXANDRA MAIN TAXI RANK AT 15TH AVENUE, TURN RIGHT INTO ROOSEVELDT, RIGHT INTO WATT STREET, INTO PAN AFRICA TAXI RANK, LEFT INTO 3RD STREET, RIGHT INTO WATT STREET, LEFT INTO MAIN PRETORIA ROAD, PROCEED TO LOUIS BOTHA AVENUE, RIGHT INTO CORLETT DRIVE, LEFT INTO SCOTT STREET, PROCEED TO ATHOL OAKLANDS STREET, RIGHT INTO KRUGER STREEET, RIGHT INTO 17TH STREET, LEFT INTO CENTRE STREET, RIGHT INTO RIVIERA ROAD, LEFT INTO KILLARNEY AVENUE, INTO 3RD STREET AVENUE TAXI RANK.

RETURN JOURNEY: INTO 3TH STREET, INTO KILLARNEY AVENUE INTO 5TH STREET, BECOMES THE SAME AS ABOVE UP TO PAN AFRICA TAXI RANK. OFF-LOAD PASSENGERS THEN TURN LEFT IN 2ND STREET, RIGHT INTO SELBOURNE, LEFT INTO 12TH AVENUE, RIGHT INTO SELBOURNE NORTH, RIGHT INTO 15TH AVENUE, LEFT INTO SELBOURNE, RIGHT INTO 18TH AVENUE, LEFT INTO ROOSEVELDT, RIGHT INTO FAR EASTBANK DRIVE, LEFT INTO SA AVENUE, RIGHT INTO SA CRESCENT INTO TSUTSUNAMI VILLAGE AND RETURN TO 15TH AVENUE TAXI RANK.

7.1.1.3. ALEXANDRA MAIN TAXI RANK @ 15TH AVENUE (Origin), DOORNFONEIN BUS AND TAXI TERMINALS (RANK) (Destination) - GPCOJATA0314(1001KI1001KX00051488)FROM ALEXANDRA MAIN TAXI RANK AT 15TH AVENUE, TURN RIGHT INTO ROOSEVELDT, RIGHT INTO WATT STREET, PROCEED TO PAN AFRICA TAXI RANK TURN LEFT INTO 3RD STREET, TURN RIGHT INTO WATT STREET, TURN LEFT INTO MAIN PRETORIA ROAD PROCEED INTO LOUIS BOTHA AVENUE, TURN LEFT INTO JOE SLOVO DRIVE, LEFT INTO ST ANDREWS STREET, TURN RIGHT INTO BUS AND TAXI TERMINALS IN DOORFONTEIN.

RETURN JOURNEY: TURN RIGHT INTO CHARLES STREET, BACK INTO JOE SLOVO, RETURN JOUNEY AS DESCRIBED ABOVE IN REVERSE.

7.1.1.4. ALEXANDRA MAIN TAXI RANK @ 15TH AVENUE (Origin), JOHANNESBURG TEMPORARY ALLOCATED TAXI RANK @ CNR ALBERT & DELVERS STREET (Destination) - GPCOJATA0324(1001KI1001L600051484)FROM ALEXANDRA MAIN TAXI RANK AT 15TH AVENUE, RIGHT INTO ROOSEVELDT STREET, RIGHT INTO WATT STREET INTO PAN AFRICA TAXI RANK, LEFT INTO 3RD STREET, RIGHT INTO WATT STREET, LEFT INTO MAIN PRETORIA ROAD, PROCEED TO LOUIS BOTHA AVENUE, PROCEED TO CLARENDON PLACE, PROCEED TO KLEIN STREET, PROCEED INTO VON WILLIEGH STREET, LEFT INTO JOHANNESBURG TEMPOARY ALLOCATED TAXI RANK @ CORNER OF ALBERT AND DELVERS STREET).

RETURN JOURNEY, WITH THE SAME ROUTE UP TO PAN AFRICA TAXI RANK, LEFT INTO 2ND STREET, PROCEED TO SELBOURNE STREET, LEFT INTO 12TH AVENUE, RIGHT INTO SELBOURNE NORTH, RIGHT INTO 15TH AVENUE, LEFT INTO SELBOURNE, RIGHT INTO 18TH AVENUE, LEFT INTO ROOSEVELDT VIA EASTBANK, FAR EASTBANK, RIGHT INTO FAR EASTBANK DRIVE, LEFT INTO SOUTH AFRICA CRESCENT IN TSUTSUMANI VILLAGE, BACK USING SAME ROUTE TO 15TH AVENUE TAXI RANK.

7.1.1.5. ALEXANDRA MAIN TAXI RANK @ 15TH AVENUE (Origin), CRAIGHALL PARK TEMPORARY ALLOCATED TAXI RANK (Destination) - GPCOJATA0316(1001KI1001KZ00051482)FROM ALEXANDRA MAIN TAXI RANK AT 15TH AVENUE, TURN RIGHT ROOSEVELT, RIGHT INTO WATT STREET,INTO PAN AFRICA TAXI RANK, LEFT INT 3RD STREET TURN RIGHT INTO WATT STREET, LEFT INTO PRETORIA MAIN ROAD, PROCEED TO LOUIS BOTHA AVENUE, TURN RIGHT INTO CORLETT DRIVE, TURN LEFT INTO OXFORD, TURN RIGHT INTO JELLICOE, TURN RIGHT INTO JAN SMUTS AVENUE, TURN LEFT INTO CORNRAD DRIVE, TURN LEFT INTO BARKSTON, TURN BACK AT THE PINEGORIE POST OFFICE INTO CORNARD DRIVE, TURN LEFT INTO JAN SMUTS AVENUE, TURN LEFT INTO RANDBURG TAXI MALL.

RETURN JOURNEY: RIGHT INTO JAN SMUTS, LEFT INTO BOMBAS STREET, LEFT INTO OXFORD ROAD, RIGHT INTO CORLETT DRIVE, LEFT INTO LOUIS BOTHA AVENUE, INTO MAIN PRETORIA ROAD, LEFT INTO WATT

STREET VIA PAN AFRICA TAXI RANK, LEFT INTO 2ND STREET INTO SELBOURNE, LEFT INTO 12TH AVENUE, RIGHT INTO SELBOURNE NORTH, RIGHT INTO 15TH AVENUE, LEFT INTO SELBOURNE RIGHT INTO 18TH AVENUE, LEFT INTO ROOSEVELDT, VIA EASTBANK, VIA FAR EASTBANK, RIGHT INTO EASTBANK DRIVE, LEFT INTO SOUTH AFRICA, INTO TSUTSUMANI VILLAGE, TRAVEL BACK USING SAME ROUTE TO 15TH AVENUE TAXI RANK

- 7.1.1.6. ALEXANDRA MAIN TAXI RANK @ 15TH AVENUE (Origin), CRADOCK MAIN TAXI RANK IN ROSEBANK (Destination) - GPCOJATA0320(1001KI1001L200051480)FROM ALEXANDRA MAIN TAXI RANK AT 15TH AVENUE, TURN RIGHT INTO ROOSEVELDT, RIGHT INTO WATT STREET, INTO PAN AFRICA TAXI RANK, LEFT INTO 3RD STREET, RIGHT INTO WATT STREET, LEFT INTO MAIN PRETORIA STREET, PROCEED IN LOUIS BOTHA AVENUE, RIGHT INTO CORLETTE DRIVE, LEFT INTO OXFORD ROAD, RIGHT INTO JELLICO STREET, LEFT INTO JAN SMUTS AVENUE, LEFT INTO BOLTON DRIVE, LEFT INTO OXFORD ROAD, TURN LEFT INTO BIERMAN ROAD, RIGHT INTO CRADOCK TAXI RANK IN ROSEBANK AND RETURN SAME ROUTE IN REVERSE.
- 7.1.1.7. ALEXANDRA MAIN TAXI RANK @ 15TH AVENUE (Origin), RANDBURG MAIN TAXI RANK @ HOMESTEAD AND HENDRICK VERWOERD DRIVE (Destination) - GPCOJATA0330(1001KI1001LA00051474)FROM 15TH AVENUE TAXI RANK, TURN RIGHT INTO ROOSEVELT, TURN RIGHT WATT STREET, INTO PAN AFRICA TAXI RANK, LEFT INTO 3RD STREET, RIGHT INTO WATT, LEFT INTO MAIN PRETORIA ROAD, TURN RIGHT ARKWRIGHT ROAD, PROCEED INTO KATHRINE STREET, PROCEED TO GRAYSTON DRIVE, TURN RIGHT INTO SANDTON DRIVE, TURN RIGHT INTO WILLIAM NICO, TURN LEFT REPUBLIC ROAD, TURN RIGHT JAN SMUTS AVENUE, LEFT INTO RANDBURG MALL TAXI RANK(OFF-LOAD & PICK- UP), LEFT INTO JAN SMUTS AVENUE, RIGHT INTO HENDRICK VERWOERD DRIVE, LEFT INTO HOMESTEAD TAXI RANK

RETURN: TURN LEFT INTO HENDRIK VERWORED DRIVE, RIGHT INTO PETER PLACE, LEFT INTO THE SHOPPING CENTER, RETURN TO HENDRIK VERWOERD DRIVE, LEFT INTO JAN SMUTS, RIGHT INTO RANBURG MALL TAXI RANK, PICK-UP, TRAVEL BACK WITH THE SAME ROUTE AS ABOVE.

7.1.1.8. ALEXANDRA MAIN TAXI RANK @ 15TH AVENUE (Origin), MIDRAND MAIN TAXI RANK @ HALFWAY HOUSE (Destination) - GPCOJATA0337(1001KI1001KN00051475)FROM ALEXANDRA MAIN TAXI RANK @ 15TH AVENUE, RIGHT INTO ROOSEVELDT STREET, RIGHT INTO WATT STREET, INTO PAN AFRICA TAXI RANK, LEFT INTO 3RD STREET, RIGHT INTO WATT STREET, RIGHT INTO PRETORIA MAIN ROAD, VIA KELVIN, LEFT INTO ALLANDALE ROAD, RIGHT INTO PRETORIA MAIN ROAD, RIGHT INTO PRETORIA MAIN STREET AT MIDRAND MAIN TAXI RANK (OFF-LOAD), BACK TO MAIN STREET, RIGHT INTO OLD PRETORIA ROAD, RIGHT INTO GRAND CENTRAL (OFF-LOAD), BACK TO MAIN STREET, RIGHT INTO OLD PRETORIA ROAD, RIGHT INTO GRAND CENTRAL (OFF-LOAD, INTO COOPERATE PARK NORTH, RETURN TO MAIN PRETORIA ROAD, RIGHT INTO PRETORIA ROAD, INTO COOPERATE PARK NORTH, RETURN TO MAIN PRETORIA ROAD, RIGHT INTO OLIFANTS ROAD, LEFT INTO LEVER ROAD IN NOORDWYK, LEFT INTO VODA WORLD, LEFT INTO LE ROUX AVENUE, PROCEED TO CRESWALD STREET, PROCEED TO MIDWAY SHOPPING CENTRE, PROCEED VORNA VALLEY, BACK TO LEVER ROAD, INTO LE ROUX TO HALFWAY HOUSE MAIN TAXI RANK IN MIDRAND.

RETURN JOURNEY: AS DESCRIBED ABOVE IN REVERSE.

7.1.1.9. ALEXANDRA MAIN TAXI RANK @ 15TH AVENUE (Origin), SANDTON MAIN TAXI RANK @ 5TH STREET (Destination) - GPCOJATA0331(1001KI1001KU00051436)FROM ALEXANDRA MAIN TAXI RANK @ 15TH AVENUE, TURN RIGHT INTO ROOSEVELDT, RIGHT INTO WATT STREET, INTO PAN AFRICA TAXI RANK, LEFT INTO 3RD STREET, TURN RIGHT INTO WATT STREET, LEFT INTO MAIN PRETORIA ROAD, TURN RIGHT ARKWRITE ROAD, PROCEED TO GRAYSTON DRIVE, TURN LEFT INTO KATHERINE STREET, TURN RIGHT INTO 5TH STREET TAXI RANK, LEFT INTO RIVONIA ROAD, TURN LEFT INTO WEST STREET, LEFT INTO GRAYSTON DRIVE, TURN RIGHT INTO 11TH AVENUE IN BENMORE, PROCEED INTO PARKMORE BUS TAXI TERMINALS, PROCEED TO PARKMORE GARDEN, TURN RIGHT INTO OLYMPIA AVENUE, PROCEED INTO CALORAIN DRIVE, TURN LEFT INTO BALLYCLARE DRIVE, RIGHT INTO RIVER CLUB SHOPPING CEBTRE, BACK INTO COLORANE DRIVE, LEFT INTO SUMMIT DRIVE, INTO BRYANSTON, TURN RIGHT INTO RIVERSIDE SHOPPING CENTRE, BACK INTO BRYNSTON DRIVE, INTO BRYNSTON SHOPPING CENTRE, BACK INTO BRYSTON DRIVE, INTO SUMMIT DIVE. INTO MORNING SIDE SHOPPING CENTRE, LEFT INTO RIVONIA ROAD VI AMORNING SIDE MANOR, INO RIVONIA BOULEVARD, BACK TO RIVONIA ROAD, LEFT INTO 12TH AVENUE, INTO PETERVALE SHOPPING CETRE, BACK INTO RIVONIA ROAD, LEFT INTO WITKOPEN ROAD, TURN RIGHT INTO PAULSHOF, BACK INTO WITKOPEN ROAD, TURN LEFT IN WILLIAM NICOL INOT MONTECASINO BOULEVARD, BACK IN WILLIAM NICOL DRIVE, VIA SLOWNS SHOPPING CENTER, BACK INTO WILLIAM NICOL, LEFT INTO KING FISHER STREET, PROCEED INTO DOUGLAS SHOPPING CENTRE, BACK INTO WILLIAM NICOL, LEFT INTO FOURWAY SHOPPING CENTRE, BACK INTO WILLIAM NICOL VIA FOURWAYS GARDEN VIA LONEHILL SHOPPING CENTRE, BACK INTO MAIN ROAD, LEFT INTO WITKOPEN, LEFT INTO SUNNINGHILL BUSINESS PARK, TURN BACK WITH NANYUKA STREET INTO BOWLING STREET INTO GALOR MANOR, INTO GALOR MANOR SHOPPING CENTRE, LEFT INTO KELVIN DRIVE, INTO WOODMEAD SHOPPING CENTRE, LEFT INTO MAIN PRETORIA ROAD, INTO GIBSON DRIVE, INTO BARKLEY SHOPPING CENTRE, INTO KELVIN SHOPPING CENTRE, BACK INTO MAIN PRETORIA, INTO WOODLANDS DRIVE, LEFT INTO BOWLING STREET, INTO KRAMERVILLE CBD AREA, INTO CATHRINE STREET, **RIGHT INTO 5TH STREET TAXI RANK**

3) 16 VARTY STREET, DUNCANVILLE, VEREENIGING.

GPGWR294(NEW APPL) (30 Jun

1939 ALEXANDRA TAXI ASSOCIATION

2017)

5) 1 x 15 (Seating)

Gazette Number:

RETURN WITH THE SAME ROUTE AS ABOVE IN REVERSE

1) AOGPGP0110550 2) D MCHUNU 6109065376082

4) not available New OL

6)

8

- 7.1.) Proposed List of Routes
- 7.1.1.) Minibus taxi-type service
- 7.1.1.1. JOHANNESBURG PARK CENTRAL TAXI RANK/JACK MINCER (Origin), RANDBURG MAIN TAXI RANK @ HOMESTEAD ROAD (Destination) - GPCOJATA0325(1001KS1001L700051457)FROM JOHANNESBURG PARK CENTRAL TAXI RANK, LEFT INTO TWIST STREET PROCEED INTO EMPIRE ROAD, RIGHT INTO JAN SMUTS AVENUE, LEFT INTO RANDBURG TAXI RANK (OFF-LOAD), BACK INTO JAN SMUTS, RIGHT INTO HENDRICK VERWOERD DRIVE, LEFT INTO HOMESTEAD TAXI RANK (OFF-LOAD), BACK INTO HENDRICK VERWOERD INTO MAIN ROAD, TURN LEFT INTO WILLIAM NICOL, INTO SLOWNS SHOPPING CENTRE, BACK INTO WILLIAM NICOL, RIGHT INTO PETER PLACE, INTO HOMESTEAD TAXI RANK. RETURN WITH THE SAME ROUTE AS ABOVE
- 7.1.1.2. JOHANNESBURG PARK CENTRAL TAXI RANK/JACK MINCER (Origin), SANDTON MAIN TAXI RANK @ 5TH STREET (Destination) - GPCOJATA0329(1001KS1001KU00051458)FROM JOHANNESBURG PARK CENTRAL TAXI RANK, LEFT INTO TWIST STREET, RIGHT CLARENDON PLACE, PROCEED TO LOUIS BOTHA, LEFT HOUGHTON DRIVE, PROCEED TO JOE SLOVO DRIVE TURN INTO RIGHT 2ND STREET, LEFT INTO WEST STREET, PROCEED INTO CENTRAL STREET, RIGHT INTO KRUGER STREET, LEFT INTO ATHOL OAKLANDS, VIA BERNAM, LEFT INTO CORLETT DRIVE, RIGHT INTO RUDD, VIA ILLOVO, INTO RIVONIA ROAD, LEFT INTO WITKOPPEN, INTO CAMBRIDGE ROAD IN PETERVALE. BACK TO SANDTON MAIN TAXI RANK AT 5TH STREET AND BACK IN THE SAME ROUTE IN REVERSE.
- 7.1.1.3. JOHANNESBURG PARK CENTRAL TAXI RANK/JACK MINCER (Origin), BRYANSTON TEMPORARY ALLOCATED TAXI RANK (Destination) - GPCOJATA0317(1001KS1001L000051461)FROM JOHANNESBURG PARK CENTRAL TAXI RANK, TURN LEFT INTO TWIST STREET, INTO EMPIRE ROAD, RIGHT INTO JAN SMUTS AVENUE, RIGHT INTO WILLIAM NICOL HIGHWAY, INTO BRYANSTON SHOPPING CENTRE TEMPORARY ALLOCATED TAXI RANK AT CORNER HOBART ROAD AND WILLIAM NICOL HIGHWAY.

RETURN: INTO WILLIAM NICOL, VIA SILOWNS BACK INT WILLIAM NICOL, INTO JAN SMUTS, LEFT INTO EMPIRE, RIGHT INTO CLAIM STREET, AND RIGHT INTO PLEIN STREET INTO PARK CENTRAL.

7.1.1.4. JOHANNESBURG PARK CENTRAL TAXI RANK/JACK MINCER (Origin), WATERFRONT/AVENTURA GOLF MAIN TAXI RANK (Destination) - GPCOJATA0318(1001KS1001L100051460)FROM JOHANNESBURG PARK CENTRAL TAXI RANK, LEFT INTO TWIST, PROCEED TO CLAREDON PLACE, PROCEED TO EMPIRE ROAD, RIGHT INTO JAN SMUTS, LEFT INTO REPUBLIC ROAD, LEFT INTO WATER FRONT SHOPPING CENTRE (AVENTURA GOLF MAIN TAXI RANK).

RETURN: THE SAME ROUTE IN REVERSE UP TO EMPIRE ROAD, RIGHT INTO CLAREDON PLACE, RIGHT INTO CLAIM STREET, RIGHT INTO PLEIN STREETINTO JACK MINCER TAXI RANK

7.1.1.5. RANDBURG MALL TAXI RANK @ JAN SMUTS & HENDRICK VERWOERD DRIVE (Origin), JOHANNESBURG PARK CENTRAL TAXI RANK/JACK MINCER (Destination) - GPCOJATA0340(1001L81001KS00051471)FROM RANDBURG MALL TAXI RANK AT JAN SMUTS AND HENDRICK VERWOERD AVENUES, TURN RIGHT INTO JAN SMUTS AVENUE, LEFT INTO WELLS AVENUE, PROCEED INTO MAIN AVENUE, RIGHT INTO 4TH AVENUE, PROCEED INTO 7TH AVENUE, LEFT INTO NEW TOWN AVENUE, VIA KILLARNEY, RIGHT INTO JOE SLOVO DRIVE, PROCEED INTO HOUGHTON DRIVE, RIGHT INTO LOUIS BOTHA AVENUE, TURN LEFT INTO CLAIM STREET, TURN RIGHT INTO PLEIN STREET INTO JACK MINCER/PARK CENTRAL TAXI RANK.

RETURN JOURNEY: LEFT INTO TWIST STREET, RIGHT INTO CLAREDON PLACE, THEN FOLLOW THE ROUTE AS ABOVE.

7.1.1.6. JOHANNESBURG PARK CENTRAL TAXI RANK/JACK MINCER (Origin), SANDTON MAIN TAXI RANK @ 5TH STREET (Destination) - GPCOJATA0328(1001KS1001KU00051467)FROM JOHANNESBURG PARK CENTRAL TAXI

RANK/ JACK MINCER, TURN LEFT INTO TWIST, TURN RIGHT INTO CLARENDEN PLACE, PROCEED TO LOUIS BOTHA AVENUE, LEFT INTO HOUGHTON DRIVE INTO JOE SLOVO DRIVE, TURN RIGHT INTO NEWTON ROAD, TURN LEFT WEST STREET, PROCEED STRAIGHT INTO CENTRAL STREET. TURN RIGHT INTO PRETORIA STREET VIA OAKLANDS, LEFT INTO KRUGER STREET, TURN LEFT INTO ATHOL OAKLANDS ROADS VIA BERNAM, TURN LEFT INTO CENTRAL AVENUE, TURN RIGHT INTO RIVONIA ROAD. LEFT INTO SANDTON TAXI RANK, BACK INTO RIVONIA ROAD, TURN LEFT INTO GRAYSTON DRIVE, TURN RIGHT INTO 11TH STREET IN BENMORE. VIA PARKMORE BUS AND TAXI TERMINAL, PROCEED TO PARKMORE GARDERNS, TURN RIGHT INTO OLYMPIA AVENUE, PROCEED INTO COLERAINE DRIVE TURN LEFT INTO BALLYCLARE DRIVE, RIGHT INTO RIVER CLUB SHOPPING CETRE, LFET INTO COLERAINE DRIVE, TURN LEFT INTO SUMMIT DRIVE INTO RIVERSIDE SHOPING CENTRE, BACK INTO BRYNSTON DRIVE, BACK INTO SUMMIT DRIVE VIA MORNING SHOPPING CENTRE, PROCEED TO MORNING SIDE MANOR, BACK INTO RIVONIA ROAD, RIGHT INTO RIVONIA BOULERVARD, LEFT INTO 12TH STREET, PETER VALE BACK INTO RIVONIA ROAD, LEFT INTO WITKOPEN, R564, LEFT INTO CAMBRIDGE BUSINESS PARK, INTO CAMBRIDGE ROAD INTO PETER VALE, TURN RIGHT INTO PAULSHOF PROCEED TO UMHLANGA AVENUE, LEFT INTO WITKOPEN ROAD(R564), LEFT INTO RIVONIA ROAD, PROCEED TO LEEUKOP GOLF COURSE.RETURN TO LEEUKOP ROAD INTO THE SHOPPING CENTER, INTO RIVONIA ROAD, LEFT INTO WITKOPEN, LEFT INTO NANYUKI ROAD INT SUNNINGHILL BUSINNES PARK, BACK INTO NANYUKI ROAD INTO BOLLING AVENUE, INTO GALOR MANOR, RIGHT INTO GALOR MANOR SHOPPING CENTER, BACK INTO BOLLING ROAD, STRAIGHT INTO KRAMER VILLE CBD AREA, PROCEED TO CATHRINE STREET, INTO 5TH STREET TAXI RANK IN SANDTON.

- 7.1.1.7. JOHANNESBURG PARK CENTRAL TAXI RANK/JACK MINCER (Origin), NORWOOD BUS AND TAXI TERMINAL AT ATHOL AND HAMLIN STREET (Destination) - GPCOJATA0321(1001KS1001L300051464)FROM JOHANNESBURG PARK CENTRAL TAXI RANK/ JACK MINCER TAXI RANK, LEFT INTO TWIST STREET, INTO CLAREDON PLACE, LOUIS BOTHA, TURN LEFT INTO OSBORN DRIVE, TURN RIGHT INTO GRANT AVENUE, PROCEED INTO 6TH AVENUE, TURN RIGHT INTO NORWOOD SHOPPING CENTRE, BACK INTO 6TH AVENUE, TURN RIGHT INTO HAMLIN EXTENSION, TURN INTO BUS AND TAXI TERMINAL AT ATHOL ROAD, BACK INTO HAMLIN STREET, TURN RIGHT INTO SCOTTS STREET (OFF-LOAD & PICK UP PASSENGERS), BACK INTO HAMLIN STREET, INTO BUS & TAXI TERMINAL AND RETURN VIA THE SAME ROUTE IN REVERSE.
- 7.1.1.8. JOHANNESBURG PARK CENTRAL TAXI RANK/JACK MINCER (Origin), MIDRAND MAIN TAXI RANK @ HALFWAY HOUSE (Destination) - GPCOJATA0339(1001KS1001KN00051463)FROM JOHANNESBURG PARK CENTRAL TAXI RANK/ JACK MINCER IN NOORD STREET INTO TWIST STREET, INTO CLARENDON PLACE, INTO LOUIS BOTHA AVENUE, INTO HOUGHTON DRIVE, INTO N1 NORTH. RIGHT MALBORO DRIVE, LEFT INTO MAIN PRETORIA ROAD VIA KELVIN, RIGHT INTO GIBSON DRIVE, INTO BUCCLEUCH SHOPPING CENTRE, BACK INTO MAIN PRETORIA ROAD, RIGHT INTO WOODMEAD DRIVE, RIGHT INTO WOODMEAD SHOPPING CENTRE (OFF-LOAD & PICK-UP PASSENGERS), BACK INTO WOODMEAD DRIVE, TURN RIGHT INTO R564, WOODMEAD NORTH, TURN LEFT INTO MAIN PRETORIA ROAD, TURN LEFT INTO ALLANDALE DRIVE, TURN RIGHT INTO BEKKER STREET, INTO WATERFALL PARK (OFF-LOAD & PICK-UP PASSENGERS), PROCEED INTO VORNA VALLEY SHOPPING CENTRE, BACK INTO LEVER ROAD, PROCEED TO HALFWAY SHOPPING CENTRE, BACK TO LEVER ROAD, INTO MIDWAY SHOPPING CENTRE, PROCEED TO SUPER SPAR SHOPPING CENTRE, PROCEED TO CARLSWALD SURBURB, BACK INTO LEVER ROAD, PROCEED TO MIDWAY SHOPPING CENTRE, PROCEED INTO VODA WORLD, THEN PROCEED TO NOORDWYK SHOPPING CENTRE, BACK INTO LEVER ROAD, INTO LE ROUX AVE VIA CENETARY CENTRE, INTO GRAND CENTRAL (OFF-LOAD & PICK UP PASSENGERS), BACK INTO RICHARDS AVENUE, VIA GALLAGER ESTATE, TURN INTO MAIN PRETORIA ROAD, INTO HALFWAY HOUSE TAXI RANK. TURN RIGHT INTO MAIN PRETORIA ROAD VIA CROWTHRONE, BACK INTO MAIN PRETORIA ROAD, INTO COOPERATE PARK INDUSTRY, BACK TO PRETORIA ROAD INTO COOPERATES PARK NORTH, TURN RIGHT INTO SAMRAND PARK, TURN LEFT INTO OLIEVENHOUTBOSCH VIA KOSMOSDAL INDUSTRY (PICK UP & OFF-LOAD), INTO SAMRAND INDUSTRIAL AREA, BACK WITH THE SAME ROUTE TO JOHANNESBURG IN REVERSE.
- 7.1.1.9. JOHANNESBURG JACK MINCER TAXI RANK (Origin), QUEENS (Parktown Estate) (Destination) -GPCOJATA0341(1001YI135KIH00058476)FROM JOHANNESBURG PARK CENTRAL / JACK MINCER TAXI RANK, LOAD, TURN RIGHT INTO TWIST STREET, TURN LEFT INTO CLARENDON PLACE, TURN LEFT INTO BOUNDARY ROAD, TURN LEFT INTO RIDGE ROAD, TURN RIGHT INTO YORK STREET, PROCEED INTO JUBILEE STREET, TURN RIGHT INTO QUEENS STREET, PROCEED TO JOHANNESBURG HOSPITAL TAXI RANK, DROP OFF AND LOAD.

RETURN ROUTE

FROM JOHANNEBSURG HOSPITAL TAXI RANK, LOAD, TURN LEFT INTO JUBILEE STREET, PROCEED AND TURN LEFT INTO RIDGE ROAD, TURN RIGHT INTO BOUNDARY ROAD, TURN RIGHT INTO WILLIES ROAD, TURN LEFT INTO CLAIM STREET, TURN RIGHT INTO PLEIN STREET, PROCEED INTO JOHANNESBURG PARK CENTRAL TAXI RANK, DROP OFF AND LOAD.

1) AOGPGP0110551 2) D MCHUNU 6109065376082

3) 16 VARTY STREET, DUNCANVILLE, VEREENIGING, 1939 ALEXANDRA TAXI ASSOCIATION 4) not available New OL6)

5) 1 x 15 (Seating) Gazette Number: GPGWR294(NEW APPL) (30 Jun 2017)

7.1.) Proposed List of Routes

- 7.1.1.) Minibus taxi-type service
- 7.1.1.1. JOHANNESBURG PARK CENTRAL TAXI RANK/JACK MINCER (Origin), NORWOOD BUS AND TAXI TERMINAL AT ATHOL AND HAMLIN STREET (Destination) - GPCOJATA0321(1001KS1001L300051464)FROM JOHANNESBURG PARK CENTRAL TAXI RANK/ JACK MINCER TAXI RANK, LEFT INTO TWIST STREET, INTO CLAREDON PLACE, LOUIS BOTHA, TURN LEFT INTO OSBORN DRIVE, TURN RIGHT INTO GRANT AVENUE, PROCEED INTO 6TH AVENUE, TURN RIGHT INTO NORWOOD SHOPPING CENTRE, BACK INTO 6TH AVENUE, TURN RIGHT INTO HAMLIN EXTENSION, TURN INTO BUS AND TAXI TERMINAL AT ATHOL ROAD, BACK INTO HAMLIN STREET, TURN RIGHT INTO SCOTTS STREET (OFF-LOAD & PICK UP PASSENGERS), BACK INTO HAMLIN STREET, INTO BUS & TAXI TERMINAL AND RETURN VIA THE SAME ROUTE IN REVERSE.
- 7.1.1.2. JOHANNESBURG PARK CENTRAL TAXI RANK/JACK MINCER (Origin), MIDRAND MAIN TAXI RANK @ HALFWAY HOUSE (Destination) - GPCOJATA0339(1001KS1001KN00051463)FROM JOHANNESBURG PARK CENTRAL TAXI RANK/ JACK MINCER IN NOORD STREET INTO TWIST STREET, INTO CLARENDON PLACE, INTO LOUIS BOTHA AVENUE, INTO HOUGHTON DRIVE, INTO N1 NORTH. RIGHT MALBORO DRIVE, LEFT INTO MAIN PRETORIA ROAD VIA KELVIN, RIGHT INTO GIBSON DRIVE, INTO BUCCLEUCH SHOPPING CENTRE, BACK INTO MAIN PRETORIA ROAD, RIGHT INTO WOODMEAD DRIVE, RIGHT INTO WOODMEAD SHOPPING CENTRE (OFF-LOAD & PICK-UP PASSENGERS), BACK INTO WOODMEAD DRIVE, TURN RIGHT INTO R564, WOODMEAD NORTH, TURN LEFT INTO MAIN PRETORIA ROAD, TURN LEFT INTO ALLANDALE DRIVE, TURN RIGHT INTO BEKKER STREET. INTO WATERFALL PARK (OFF-LOAD & PICK-UP PASSENGERS), PROCEED INTO VORNA VALLEY SHOPPING CENTRE, BACK INTO LEVER ROAD, PROCEED TO HALFWAY SHOPPING CENTRE, BACK TO LEVER ROAD, INTO MIDWAY SHOPPING CENTRE, PROCEED TO SUPER SPAR SHOPPING CENTRE, PROCEED TO CARLSWALD SURBURB, BACK INTO LEVER ROAD, PROCEED TO MIDWAY SHOPPING CENTRE, PROCEED INTO VODA WORLD, THEN PROCEED TO NOORDWYK SHOPPING CENTRE, BACK INTO LEVER ROAD, INTO LE ROUX AVE, VIA CENETARY CENTRE, INTO GRAND CENTRAL (OFF-LOAD & PICK UP PASSENGERS), BACK INTO RICHARDS AVENUE, VIA GALLAGER ESTATE, TURN INTO MAIN PRETORIA ROAD, INTO HALFWAY HOUSE TAXI RANK. TURN RIGHT INTO MAIN PRETORIA ROAD VIA CROWTHRONE, BACK INTO MAIN PRETORIA ROAD, INTO COOPERATE PARK INDUSTRY, BACK TO PRETORIA ROAD INTO COOPERATES PARK NORTH, TURN RIGHT INTO SAMRAND PARK, TURN LEFT INTO OLIEVENHOUTBOSCH VIA KOSMOSDAL INDUSTRY (PICK UP & OFF-LOAD), INTO SAMRAND INDUSTRIAL AREA, BACK WITH THE SAME ROUTE TO JOHANNESBURG IN REVERSE.
- 7.1.1.3. JOHANNESBURG PARK CENTRAL TAXI RANK/JACK MINCER (Origin), FOURWAYS SHOPPING CENTRE MAIN TAXI RANK (Destination) - GPCOJATA0338(1001KS1001LE00051466)FROM JOHANNESBURG PARK CENTRAL TAXI RANK/ JACK MINCER, TURN LEFT INTO TWIST STREET, TURN RIGHT INTO CLAREDON PLACE, PROCEED TO LOUIS BOTHA AVENUE, TURN LEFT INTO HOUGHTON DRIVE, PROCEED TO JOE SLOVO DRIVE, INTO N1 NORTH, PROCEED TO BEN SCHOEMAN INTO ROODEPOORT HIGHWAY, TURN LEFT R511 WILLIAM NICOL DRIVE, TURN SLOWNS SHOPPING CENTER, BACK INTO WILLIAM NICOL, LEFT INTO KING FISCHER STREET, INTO DOUGLASDALE SHOPPING CENTRE, BACK INTO WILLIAM NICOL, TURN RIGHT INTO MONTE CASINO BULARVARD, INTO TAXI RANK AT MONTE CASINO (OFF-LOADING & PICK UP PASSENGERS), TURN LEFT INTO WITTENKOPEN ROAD, RIGHT INTO PINELOPE STREET, INTO FOURWAYS CROSSING SHOPPING CENTRE, LEFT INTO WILLIAM NICOL, INTO GRAIGAVON STREET, INTO FOURWAY SHOPPING CENTRE (OFF-LOADING PASSENGERS), PROCEED TO ROOS STREET, TURN RIGHT INTO URANIUM STREET, RIGHT INTO LONEHILL BULAVARD INTO LONHILLE SHOPPING CENTRE, INTO TAXI LOADING BAY,

RETURN JOURNEY:

TURN RIGHT INTO LONEHILLE BOULEVARD, TURN LEFT INTO MAIN ROAD LEFT INTO ZINNIA ROAD INTO CASTLE KAYALAMI. BACK INTO MAIN ROAD. TURN RIGHT INTO WITKOPPEN ROAD, RIGHT INTO WILLIAM NICOL, AND LEFT INTO GRAIGAVON INTO FOURWAYS TAXI RANK. BACK TO JOHANNESBURG USING THE SAME ROUTE.

7.1.1.4. RANDBURG MALL TAXI RANK @ JAN SMUTS & HENDRICK VERWOERD DRIVE (Origin), JOHANNESBURG PARK CENTRAL TAXI RANK/JACK MINCER (Destination) - GPCOJATA0340(1001L81001KS00051471)FROM RANDBURG MALL TAXI RANK AT JAN SMUTS AND HENDRICK VERWOERD AVENUES, TURN RIGHT INTO JAN SMUTS AVENUE, LEFT INTO WELLS AVENUE, PROCEED INTO MAIN AVENUE, RIGHT INTO 4TH AVENUE, PROCEED INTO 7TH AVENUE, LEFT INTO NEW TOWN AVENUE, VIA KILLARNEY, RIGHT INTO JOE SLOVO DRIVE, PROCEED INTO HOUGHTON DRIVE, RIGHT INTO LOUIS BOTHA AVENUE, TURN LEFT INTO CLAIM STREET, TURN RIGHT INTO PLEIN STREET INTO JACK MINCER/PARK CENTRAL TAXI RANK. RETURN JOURNEY: LEFT INTO TWIST STREET, RIGHT INTO CLAREDON PLACE, THEN FOLLOW THE ROUTE AS ABOVE.

- 7.1.1.5. JOHANNESBURG PARK CENTRAL TAXI RANK/JACK MINCER (Origin), SANDTON MAIN TAXI RANK @ 5TH STREET (Destination) - GPCOJATA0328(1001KS1001KU00051467)FROM JOHANNESBURG PARK CENTRAL TAXI RANK/ JACK MINCER, TURN LEFT INTO TWIST, TURN RIGHT INTO CLARENDEN PLACE, PROCEED TO LOUIS BOTHA AVENUE, LEFT INTO HOUGHTON DRIVE INTO JOE SLOVO DRIVE, TURN RIGHT INTO NEWTON ROAD, TURN LEFT WEST STREET, PROCEED STRAIGHT INTO CENTRAL STREET. TURN RIGHT INTO PRETORIA STREET VIA OAKLANDS, LEFT INTO KRUGER STREET, TURN LEFT INTO ATHOL OAKLANDS ROADS VIA BERNAM, TURN LEFT INTO CENTRAL AVENUE, TURN RIGHT INTO RIVONIA ROAD. LEFT INTO SANDTON TAXI RANK, BACK INTO RIVONIA ROAD, TURN LEFT INTO GRAYSTON DRIVE, TURN RIGHT INTO 11TH STREET IN BENMORE. VIA PARKMORE BUS AND TAXI TERMINAL , PROCEED TO PARKMORE GARDERNS, TURN RIGHT INTO OLYMPIA AVENUE, PROCEED INTO COLERAINE DRIVE TURN LEFT INTO BALLYCLARE DRIVE, RIGHT INTO RIVER CLUB SHOPPING CETRE, LFET INTO COLERAINE DRIVE, TURN LEFT INTO SUMMIT DRIVE INTO RIVERSIDE SHOPING CENTRE, BACK INTO BRYNSTON DRIVE, BACK INTO SUMMIT DRIVE VIA MORNING SHOPPING CENTRE, PROCEED TO MORNING SIDE MANOR, BACK INTO RIVONIA ROAD, RIGHT INTO RIVONIA BOULERVARD, LEFT INTO 12TH STREET, PETER VALE BACK INTO RIVONIA ROAD, LEFT INTO WITKOPEN, R564, LEFT INTO CAMBRIDGE BUSINESS PARK, INTO CAMBRIDGE ROAD INTO PETER VALE, TURN RIGHT INTO PAULSHOF PROCEED TO UMHLANGA AVENUE, LEFT INTO WITKOPEN ROAD(R564), LEFT INTO RIVONIA ROAD, PROCEED TO LEEUKOP GOLF COURSE.RETURN TO LEEUKOP ROAD INTO THE SHOPPING CENTER, INTO RIVONIA ROAD, LEFT INTO WITKOPEN, LEFT INTO NANYUKI ROAD INT SUNNINGHILL BUSINNES PARK, BACK INTO NANYUKI ROAD INTO BOLLING AVENUE, INTO GALOR MANOR, RIGHT INTO GALOR MANOR SHOPPING CENTER, BACK INTO BOLLING ROAD, STRAIGHT INTO KRAMER VILLE CBD AREA, PROCEED TO CATHRINE STREET, INTO 5TH STREET TAXI RANK IN SANDTON.
- 7.1.1.6. JOHANNESBURG PARK CENTRAL TAXI RANK/JACK MINCER (Origin), CENTURION TAXI RANK (Destination) -GPCOJATA0310(1001KS1001KT10051459)FROM JOHANNESBURG PARK CENTRAL TAXI RANK, LEFT INTO TWIST STREET, TURN RIGHT CLARENDON PLACE, PROCEED INTO LOUIS BOTHA AVENUE, LEFT INTO HOUGHTON DRIVE, PROCEED TO JOE SLOVO DRIVE PROCEED INTO N1 NORTH, RIGHT INTO OLIFANTSFONTEIN OFF RAMP, LEFT INTO OLD PRETORIA ROAD, RIGHT BRAKFONTEIN ROAD, PROCEED INTO HIGHVELD CBD AREA, BACK INTO OLD PRETORIA ROAD, BACK INTO OLD JOHANNESSBURG ROAD, RIGHT INTO ROOIHUIS KRAAL AVE INTO THE SHOPPING COMPLEX, BACK INTO OLD JOHANNESBURG ROAD R101, RIGHT INTO SAREL BAAND STREET, M25,PROCEED VICKI DRIVE (CICULAR), SAREL STREET (M25),RIGHT INTO OLD JOHANESSBURG ROAD, (R101), RIGHT INTO LENCHEN AVENUE, NORTH, SUID STREET, TO CENTURION EXISTING TAXI RANK AND RETURN VIA THE SAME ROUTE.
- 7.1.1.7. JOHANNESBURG PARK CENTRAL TAXI RANK/JACK MINCER (Origin), BRYANSTON TEMPORARY ALLOCATED TAXI RANK (Destination) - GPCOJATA0317(1001KS1001L000051461)FROM JOHANNESBURG PARK CENTRAL TAXI RANK, TURN LEFT INTO TWIST STREET, INTO EMPIRE ROAD, RIGHT INTO JAN SMUTS AVENUE, RIGHT INTO WILLIAM NICOL HIGHWAY, INTO BRYANSTON SHOPPING CENTRE TEMPORARY ALLOCATED TAXI RANK AT CORNER HOBART ROAD AND WILLIAM NICOL HIGHWAY.

RETURN: INTO WILLIAM NICOL, VIA SILOWNS BACK INT WILLIAM NICOL, INTO JAN SMUTS, LEFT INTO EMPIRE, RIGHT INTO CLAIM STREET, AND RIGHT INTO PLEIN STREET INTO PARK CENTRAL.

- 7.1.1.8. JOHANNESBURG PARK CENTRAL TAXI RANK/JACK MINCER (Origin), SANDTON MAIN TAXI RANK @ 5TH STREET (Destination) - GPCOJATA0329(1001KS1001KU00051458)FROM JOHANNESBURG PARK CENTRAL TAXI RANK, LEFT INTO TWIST STREET, RIGHT CLARENDON PLACE, PROCEED TO LOUIS BOTHA, LEFT HOUGHTON DRIVE, PROCEED TO JOE SLOVO DRIVE TURN INTO RIGHT 2ND STREET, LEFT INTO WEST STREET, PROCEED INTO CENTRAL STREET, RIGHT INTO KRUGER STREET, LEFT INTO ATHOL OAKLANDS, VIA BERNAM, LEFT INTO CORLETT DRIVE, RIGHT INTO RUDD, VIA ILLOVO, INTO RIVONIA ROAD, LEFT INTO WITKOPPEN, INTO CAMBRIDGE ROAD IN PETERVALE. BACK TO SANDTON MAIN TAXI RANK AT 5TH STREET AND BACK IN THE SAME ROUTE IN REVERSE.
- 7.1.1.9. JOHANNESBURG PARK CENTRAL TAXI RANK/JACK MINCER (Origin), RANDBURG MAIN TAXI RANK @ HOMESTEAD ROAD (Destination) - GPCOJATA0325(1001KS1001L700051457)FROM JOHANNESBURG PARK CENTRAL TAXI RANK, LEFT INTO TWIST STREET PROCEED INTO EMPIRE ROAD, RIGHT INTO JAN SMUTS AVENUE, LEFT INTO RANDBURG TAXI RANK (OFF-LOAD), BACK INTO JAN SMUTS, RIGHT INTO HENDRICK VERWOERD DRIVE, LEFT INTO HOMESTEAD TAXI RANK (OFF-LOAD), BACK INTO HENDRICK VERWOERD INTO MAIN ROAD, TURN LEFT INTO WILLIAM NICOL, INTO SLOWNS SHOPPING CENTRE, BACK INTO WILLIAM NICOL, RIGHT INTO PETER PLACE, INTO HOMESTEAD TAXI RANK. RETURN WITH THE SAME ROUTE AS ABOVE

7.1.1.1 JOHANNESBURG JACK MINCER TAXI RANK (Origin), QUEENS (Parktown Estate) (Destination) -GPCOJATA0341(1001YI135KIH00058476)FROM JOHANNESBURG PARK CENTRAL / JACK MINCER TAXI RANK, LOAD, TURN RIGHT INTO TWIST STREET, TURN LEFT INTO CLARENDON PLACE, TURN LEFT INTO BOUNDARY ROAD, TURN LEFT INTO RIDGE ROAD, TURN RIGHT INTO YORK STREET, PROCEED INTO JUBILEE STREET, TURN RIGHT INTO QUEENS STREET, PROCEED TO JOHANNESBURG HOSPITAL TAXI RANK, DROP OFF AND LOAD.

RETURN ROUTE

FROM JOHANNEBSURG HOSPITAL TAXI RANK, LOAD, TURN LEFT INTO JUBILEE STREET, PROCEED AND TURN LEFT INTO RIDGE ROAD, TURN RIGHT INTO BOUNDARY ROAD, TURN RIGHT INTO WILLIES ROAD, TURN LEFT INTO CLAIM STREET, TURN RIGHT INTO PLEIN STREET, PROCEED INTO JOHANNESBURG PARK CENTRAL TAXI RANK, DROP OFF AND LOAD.

1) AOGPGP0110551 2) D MCHUNU 6109065376082 5	 16 VARTY STREET, DUNCANVILLE, VEREENIGING, 1939 ALEXANDRA TAXI ASSOCIATION
4) not available New OL	5) 1 x 15 (Seating)
6)	Gazette Number: GPGWR294(NEW APPL) (30 Jun 2017)

- 7.1.) Proposed List of Routes
- 7.1.1.) Minibus taxi-type service
- 7.1.1.1. JOHANNESBURG PARK CENTRAL TAXI RANK/JACK MINCER (Origin), SANDTON MAIN TAXI RANK @ 5TH STREET (Destination) - GPCOJATA0329(1001KS1001KU00051458)FROM JOHANNESBURG PARK CENTRAL TAXI RANK, LEFT INTO TWIST STREET, RIGHT CLARENDON PLACE, PROCEED TO LOUIS BOTHA, LEFT HOUGHTON DRIVE, PROCEED TO JOE SLOVO DRIVE TURN INTO RIGHT 2ND STREET, LEFT INTO WEST STREET, PROCEED INTO CENTRAL STREET, RIGHT INTO KRUGER STREET, LEFT INTO ATHOL OAKLANDS, VIA BERNAM, LEFT INTO CORLETT DRIVE, RIGHT INTO RUDD, VIA ILLOVO, INTO RIVONIA ROAD, LEFT INTO WITKOPPEN, INTO CAMBRIDGE ROAD IN PETERVALE. BACK TO SANDTON MAIN TAXI RANK AT 5TH STREET AND BACK IN THE SAME ROUTE IN REVERSE.
- 7.1.1.2. JOHANNESBURG PARK CENTRAL TAXI RANK/JACK MINCER (Origin), RANDBURG MAIN TAXI RANK @ HOMESTEAD ROAD (Destination) - GPCOJATA0325(1001KS1001L700051457)FROM JOHANNESBURG PARK CENTRAL TAXI RANK, LEFT INTO TWIST STREET PROCEED INTO EMPIRE ROAD, RIGHT INTO JAN SMUTS AVENUE, LEFT INTO RANDBURG TAXI RANK (OFF-LOAD), BACK INTO JAN SMUTS, RIGHT INTO HENDRICK VERWOERD DRIVE, LEFT INTO HOMESTEAD TAXI RANK (OFF-LOAD), BACK INTO HENDRICK VERWOERD INTO MAIN ROAD, TURN LEFT INTO WILLIAM NICOL, INTO SLOWNS SHOPPING CENTRE, BACK INTO WILLIAM NICOL, RIGHT INTO PETER PLACE, INTO HOMESTEAD TAXI RANK. RETURN WITH THE SAME ROUTE AS ABOVE
- 7.1.1.3. JOHANNESBURG PARK CENTRAL TAXI RANK/JACK MINCER (Origin), BRYANSTON TEMPORARY ALLOCATED TAXI RANK (Destination) - GPCOJATA0317(1001KS1001L000051461)FROM JOHANNESBURG PARK CENTRAL TAXI RANK, TURN LEFT INTO TWIST STREET, INTO EMPIRE ROAD, RIGHT INTO JAN SMUTS AVENUE, RIGHT INTO WILLIAM NICOL HIGHWAY, INTO BRYANSTON SHOPPING CENTRE TEMPORARY ALLOCATED TAXI RANK AT CORNER HOBART ROAD AND WILLIAM NICOL HIGHWAY.

RETURN: INTO WILLIAM NICOL, VIA SILOWNS BACK INT WILLIAM NICOL, INTO JAN SMUTS, LEFT INTO EMPIRE, RIGHT INTO CLAIM STREET, AND RIGHT INTO PLEIN STREET INTO PARK CENTRAL.

- 7.1.1.4. JOHANNESBURG PARK CENTRAL TAXI RANK/JACK MINCER (Origin), CENTURION TAXI RANK (Destination) -GPCOJATA0310(1001KS1001KT10051459)FROM JOHANNESBURG PARK CENTRAL TAXI RANK, LEFT INTO TWIST STREET,TURN RIGHT CLARENDON PLACE, PROCEED INTO LOUIS BOTHA AVENUE, LEFT INTO HOUGHTON DRIVE, PROCEED TO JOE SLOVO DRIVE PROCEED INTO N1 NORTH, RIGHT INTO OLIFANTSFONTEIN OFF RAMP, LEFT INTO OLD PRETORIA ROAD, RIGHT BRAKFONTEIN ROAD, PROCEED INTO HIGHVELD CBD AREA, BACK INTO OLD PRETORIA ROAD, BACK INTO OLD JOHANESSBURG ROAD,RIGHT INTO ROOIHUIS KRAAL AVE INTO THE SHOPPING COMPLEX, BACK INTO OLD JOHANNESBURG ROAD R101, RIGHT INTO SAREL BAAND STREET, M25,PROCEED VICKI DRIVE (CICULAR), SAREL STREET (M25),RIGHT INTO OLD JOHANESSBURG ROAD, (R101), RIGHT INTO LENCHEN AVENUE, NORTH, SUID STREET, TO CENTURION EXISTING TAXI RANK AND RETURN VIA THE SAME ROUTE.
- 7.1.1.5. JOHANNESBURG PARK CENTRAL TAXI RANK/JACK MINCER (Origin), WATERFRONT/AVENTURA GOLF MAIN TAXI RANK (Destination) - GPCOJATA0318(1001KS1001L100051460)FROM JOHANNESBURG PARK CENTRAL TAXI

RANK, LEFT INTO TWIST, PROCEED TO CLAREDON PLACE, PROCEED TO EMPIRE ROAD, RIGHT INTO JAN SMUTS, LEFT INTO REPUBLIC ROAD, LEFT INTO WATER FRONT SHOPPING CENTRE (AVENTURA GOLF MAIN TAXI RANK).

RETURN: THE SAME ROUTE IN REVERSE UP TO EMPIRE ROAD, RIGHT INTO CLAREDON PLACE, RIGHT INTO CLAIM STREET, RIGHT INTO PLEIN STREETINTO JACK MINCER TAXI RANK

7.1.1.6. JOHANNESBURG PARK CENTRAL TAXI RANK/JACK MINCER (Origin), FOURWAYS SHOPPING CENTRE MAIN TAXI RANK (Destination) - GPCOJATA0338(1001KS1001LE00051466)FROM JOHANNESBURG PARK CENTRAL TAXI RANK/ JACK MINCER, TURN LEFT INTO TWIST STREET, TURN RIGHT INTO CLAREDON PLACE, PROCEED TO LOUIS BOTHA AVENUE, TURN LEFT INTO HOUGHTON DRIVE, PROCEED TO JOE SLOVO DRIVE, INTO N1 NORTH , PROCEED TO BEN SCHOEMAN INTO ROODEPOORT HIGHWAY, TURN LEFT R511 WILLIAM NICOL DRIVE, TURN SLOWNS SHOPPING CENTER, BACK INTO WILLIAM NICOL, LEFT INTO KING FISCHER STREET, INTO DOUGLASDALE SHOPPING CENTRE, BACK INTO WILLIAM NICOL, TURN RIGHT INTO MONTE CASINO BULARVARD, INTO TAXI RANK AT MONTE CASINO (OFF-LOADING & PICK UP PASSENGERS), TURN LEFT INTO WITTENKOPEN ROAD, RIGHT INTO PINELOPE STREET, INTO FOURWAYS CROSSING SHOPPING CENTRE, LEFT INTO WILLIAM NICOL, INTO GRAIGAVON STREET, INTO FOURWAY SHOPPING CENTRE (OFF-LOADING PASSENGERS), PROCEED TO ROOS STREET, TURN RIGHT INTO URANIUM STREET, RIGHT INTO LONEHILL BULAVARD INTO LONHILLE SHOPPING CENTRE, INTO TAXI LOADING BAY,

RETURN JOURNEY:

TURN RIGHT INTO LONEHILLE BOULEVARD, TURN LEFT INTO MAIN ROAD LEFT INTO ZINNIA ROAD INTO CASTLE KAYALAMI. BACK INTO MAIN ROAD. TURN RIGHT INTO WITKOPPEN ROAD, RIGHT INTO WILLIAM NICOL, AND LEFT INTO GRAIGAVON INTO FOURWAYS TAXI RANK. BACK TO JOHANNESBURG USING THE SAME ROUTE.

- 7.1.1.7. JOHANNESBURG PARK CENTRAL TAXI RANK/JACK MINCER (Origin), SANDTON MAIN TAXI RANK @ 5TH STREET (Destination) - GPCOJATA0328(1001KS1001KU00051467)FROM JOHANNESBURG PARK CENTRAL TAXI RANK/ JACK MINCER, TURN LEFT INTO TWIST, TURN RIGHT INTO CLARENDEN PLACE, PROCEED TO LOUIS BOTHA AVENUE, LEFT INTO HOUGHTON DRIVE INTO JOE SLOVO DRIVE, TURN RIGHT INTO NEWTON ROAD, TURN LEFT WEST STREET, PROCEED STRAIGHT INTO CENTRAL STREET. TURN RIGHT INTO PRETORIA STREET VIA OAKLANDS, LEFT INTO KRUGER STREET, TURN LEFT INTO ATHOL OAKLANDS ROADS VIA BERNAM, TURN LEFT INTO CENTRAL AVENUE, TURN RIGHT INTO RIVONIA ROAD. LEFT INTO SANDTON TAXI RANK, BACK INTO RIVONIA ROAD, TURN LEFT INTO GRAYSTON DRIVE, TURN RIGHT INTO 11TH STREET IN BENMORE. VIA PARKMORE BUS AND TAXI TERMINAL, PROCEED TO PARKMORE GARDERNS, TURN RIGHT INTO OLYMPIA AVENUE, PROCEED INTO COLERAINE DRIVE TURN LEFT INTO BALLYCLARE DRIVE, RIGHT INTO RIVER CLUB SHOPPING CETRE, LFET INTO COLERAINE DRIVE, TURN LEFT INTO SUMMIT DRIVE INTO RIVERSIDE SHOPING CENTRE, BACK INTO BRYNSTON DRIVE, BACK INTO SUMMIT DRIVE VIA MORNING SHOPPING CENTRE, PROCEED TO MORNING SIDE MANOR, BACK INTO RIVONIA ROAD, RIGHT INTO RIVONIA BOULERVARD, LEFT INTO 12TH STREET, PETER VALE BACK INTO RIVONIA ROAD, LEFT INTO WITKOPEN, R564, LEFT INTO CAMBRIDGE BUSINESS PARK, INTO CAMBRIDGE ROAD INTO PETER VALE, TURN RIGHT INTO PAULSHOF PROCEED TO UMHLANGA AVENUE, LEFT INTO WITKOPEN ROAD(R564), LEFT INTO RIVONIA ROAD, PROCEED TO LEEUKOP GOLF COURSE.RETURN TO LEEUKOP ROAD INTO THE SHOPPING CENTER, INTO RIVONIA ROAD, LEFT INTO WITKOPEN, LEFT INTO NANYUKI ROAD INT SUNNINGHILL BUSINNES PARK, BACK INTO NANYUKI ROAD INTO BOLLING AVENUE, INTO GALOR MANOR, RIGHT INTO GALOR MANOR SHOPPING CENTER, BACK INTO BOLLING ROAD, STRAIGHT INTO KRAMER VILLE CBD AREA, PROCEED TO CATHRINE STREET, INTO 5TH STREET TAXI RANK IN SANDTON.
- 7.1.1.8. RANDBURG MALL TAXI RANK @ JAN SMUTS & HENDRICK VERWOERD DRIVE (Origin), JOHANNESBURG PARK CENTRAL TAXI RANK/JACK MINCER (Destination) - GPCOJATA0340(1001L81001KS00051471)FROM RANDBURG MALL TAXI RANK AT JAN SMUTS AND HENDRICK VERWOERD AVENUES, TURN RIGHT INTO JAN SMUTS AVENUE, LEFT INTO WELLS AVENUE, PROCEED INTO MAIN AVENUE, RIGHT INTO 4TH AVENUE, PROCEED INTO 7TH AVENUE, LEFT INTO NEW TOWN AVENUE, VIA KILLARNEY, RIGHT INTO JOE SLOVO DRIVE, PROCEED INTO HOUGHTON DRIVE, RIGHT INTO LOUIS BOTHA AVENUE, TURN LEFT INTO CLAIM STREET, TURN RIGHT INTO PLEIN STREET INTO JACK MINCER/PARK CENTRAL TAXI RANK.

RETURN JOURNEY: LEFT INTO TWIST STREET, RIGHT INTO CLAREDON PLACE, THEN FOLLOW THE ROUTE AS ABOVE.

- 1) AOGPGP0110551 2) D MCHUNU 6109065376082 6
- 4) not available New OL

7.1.) Proposed List of Routes

6)

3) 16 VARTY STREET, DUNCANVILLE, VEREENIGING, 1939 ALEXANDRA TAXI ASSOCIATION

5) 1 x 15 (Seating)

- Gazette Number: GPGWR294(NEW APPL) (30 Jun 2017)
- 7.1.1.) Minibus taxi-type service7.1.1.1. JOHANNESBURG PARK CENTRAL TAXI RANK/JACK MINCER (Origin), RANDBURG MAIN TAXI RANK @
 - HOMESTEAD ROAD (Destination) GPCOJATA0325(1001KS1001L700051457)FROM JOHANNESBURG PARK CENTRAL TAXI RANK, LEFT INTO TWIST STREET PROCEED INTO EMPIRE ROAD, RIGHT INTO JAN SMUTS AVENUE, LEFT INTO RANDBURG TAXI RANK (OFF-LOAD), BACK INTO JAN SMUTS, RIGHT INTO HENDRICK VERWOERD DRIVE, LEFT INTO HOMESTEAD TAXI RANK (OFF-LOAD), BACK INTO HENDRICK VERWOERD INTO MAIN ROAD, TURN LEFT INTO WILLIAM NICOL, INTO SLOWNS SHOPPING CENTRE, BACK INTO WILLIAM NICOL, RIGHT INTO PETER PLACE, INTO HOMESTEAD TAXI RANK. RETURN WITH THE SAME ROUTE AS ABOVE
- 7.1.1.2. JOHANNESBURG PARK CENTRAL TAXI RANK/JACK MINCER (Origin), FOURWAYS SHOPPING CENTRE MAIN TAXI RANK (Destination) - GPCOJATA0338(1001KS1001LE00051466)FROM JOHANNESBURG PARK CENTRAL TAXI RANK/ JACK MINCER, TURN LEFT INTO TWIST STREET, TURN RIGHT INTO CLAREDON PLACE, PROCEED TO LOUIS BOTHA AVENUE, TURN LEFT INTO HOUGHTON DRIVE, PROCEED TO JOE SLOVO DRIVE, INTO N1 NORTH, PROCEED TO BEN SCHOEMAN INTO ROODEPOORT HIGHWAY, TURN LEFT R511 WILLIAM NICOL DRIVE, TURN SLOWNS SHOPPING CENTER, BACK INTO WILLIAM NICOL, LEFT INTO KING FISCHER STREET, INTO DOUGLASDALE SHOPPING CENTRE, BACK INTO WILLIAM NICOL, TURN RIGHT INTO MONTE CASINO BULARVARD, INTO TAXI RANK AT MONTE CASINO (OFF-LOADING & PICK UP PASSENGERS), TURN LEFT INTO WITTENKOPEN ROAD, RIGHT INTO PINELOPE STREET, INTO FOURWAYS CROSSING SHOPPING CENTRE, LEFT INTO WILLIAM NICOL, INTO GRAIGAVON STREET, INTO FOURWAY SHOPPING CENTRE, OFF-LOADING PASSENGERS), PROCEED TO ROOS STREET, TURN RIGHT INTO URANIUM STREET, RIGHT INTO LONEHILL BULAVARD INTO LONHILLE SHOPPING CENTRE, INTO TAXI LOADING BAY,

RETURN JOURNEY:

TURN RIGHT INTO LONEHILLE BOULEVARD, TURN LEFT INTO MAIN ROAD LEFT INTO ZINNIA ROAD INTO CASTLE KAYALAMI. BACK INTO MAIN ROAD. TURN RIGHT INTO WITKOPPEN ROAD, RIGHT INTO WILLIAM NICOL, AND LEFT INTO GRAIGAVON INTO FOURWAYS TAXI RANK. BACK TO JOHANNESBURG USING THE SAME ROUTE.

- 7.1.1.3. JOHANNESBURG PARK CENTRAL TAXI RANK/JACK MINCER (Origin), NORWOOD BUS AND TAXI TERMINAL AT ATHOL AND HAMLIN STREET (Destination) - GPCOJATA0321(1001KS1001L300051464)FROM JOHANNESBURG PARK CENTRAL TAXI RANK/ JACK MINCER TAXI RANK, LEFT INTO TWIST STREET, INTO CLAREDON PLACE, LOUIS BOTHA, TURN LEFT INTO OSBORN DRIVE, TURN RIGHT INTO GRANT AVENUE, PROCEED INTO 6TH AVENUE, TURN RIGHT INTO NORWOOD SHOPPING CENTRE, BACK INTO 6TH AVENUE, TURN RIGHT INTO HAMLIN EXTENSION, TURN INTO BUS AND TAXI TERMINAL AT ATHOL ROAD, BACK INTO HAMLIN STREET, TURN RIGHT INTO SCOTTS STREET (OFF-LOAD & PICK UP PASSENGERS), BACK INTO HAMLIN STREET, INTO BUS & TAXI TERMINAL AND RETURN VIA THE SAME ROUTE IN REVERSE.
- 7.1.1.4. JOHANNESBURG PARK CENTRAL TAXI RANK/JACK MINCER (Origin), BRYANSTON TEMPORARY ALLOCATED TAXI RANK (Destination) - GPCOJATA0317(1001KS1001L000051461)FROM JOHANNESBURG PARK CENTRAL TAXI RANK, TURN LEFT INTO TWIST STREET, INTO EMPIRE ROAD, RIGHT INTO JAN SMUTS AVENUE, RIGHT INTO WILLIAM NICOL HIGHWAY, INTO BRYANSTON SHOPPING CENTRE TEMPORARY ALLOCATED TAXI RANK AT CORNER HOBART ROAD AND WILLIAM NICOL HIGHWAY.

RETURN: INTO WILLIAM NICOL, VIA SILOWNS BACK INT WILLIAM NICOL, INTO JAN SMUTS, LEFT INTO EMPIRE, RIGHT INTO CLAIM STREET, AND RIGHT INTO PLEIN STREET INTO PARK CENTRAL.

7.1.1.5. JOHANNESBURG PARK CENTRAL TAXI RANK/JACK MINCER (Origin), CENTURION TAXI RANK (Destination) -GPCOJATA0310(1001KS1001KT10051459)FROM JOHANNESBURG PARK CENTRAL TAXI RANK, LEFT INTO TWIST STREET, TURN RIGHT CLARENDON PLACE, PROCEED INTO LOUIS BOTHA AVENUE, LEFT INTO HOUGHTON DRIVE, PROCEED TO JOE SLOVO DRIVE PROCEED INTO N1 NORTH, RIGHT INTO OLIFANTSFONTEIN OFF RAMP, LEFT INTO OLD PRETORIA ROAD, RIGHT BRAKFONTEIN ROAD, PROCEED INTO HIGHVELD CBD AREA, BACK INTO OLD PRETORIA ROAD, BACK INTO OLD JOHANESSBURG ROAD, RIGHT INTO ROOIHUIS KRAAL AVE INTO THE SHOPPING COMPLEX, BACK INTO OLD JOHANNESBURG ROAD R101, RIGHT INTO SAREL BAAND STREET, M25, PROCEED VICKI DRIVE (CICULAR), SAREL STREET (M25), RIGHT INTO OLD JOHANESSBURG ROAD, (R101), RIGHT INTO LENCHEN AVENUE, NORTH, SUID STREET, TO CENTURION EXISTING TAXI RANK AND RETURN VIA THE SAME ROUTE.

7.1.1.6. RANDBURG MALL TAXI RANK @ JAN SMUTS & HENDRICK VERWOERD DRIVE (Origin), JOHANNESBURG PARK CENTRAL TAXI RANK/JACK MINCER (Destination) - GPCOJATA0340(1001L81001KS00051471)FROM RANDBURG MALL TAXI RANK AT JAN SMUTS AND HENDRICK VERWOERD AVENUES, TURN RIGHT INTO JAN SMUTS AVENUE, LEFT INTO WELLS AVENUE, PROCEED INTO MAIN AVENUE, RIGHT INTO 4TH AVENUE, PROCEED INTO 7TH AVENUE, LEFT INTO NEW TOWN AVENUE, VIA KILLARNEY, RIGHT INTO JOE SLOVO DRIVE, PROCEED INTO HOUGHTON DRIVE, RIGHT INTO LOUIS BOTHA AVENUE, TURN LEFT INTO CLAIM STREET, TURN RIGHT INTO PLEIN STREET INTO JACK MINCER/PARK CENTRAL TAXI RANK.

RETURN JOURNEY: LEFT INTO TWIST STREET, RIGHT INTO CLAREDON PLACE, THEN FOLLOW THE ROUTE AS ABOVE.

7.1.1.7. JOHANNESBURG JACK MINCER TAXI RANK (Origin), QUEENS (Parktown Estate) (Destination) -GPCOJATA0341(1001YI135KIH00058476)FROM JOHANNESBURG PARK CENTRAL / JACK MINCER TAXI RANK, LOAD, TURN RIGHT INTO TWIST STREET, TURN LEFT INTO CLARENDON PLACE, TURN LEFT INTO BOUNDARY ROAD, TURN LEFT INTO RIDGE ROAD, TURN RIGHT INTO YORK STREET, PROCEED INTO JUBILEE STREET, TURN RIGHT INTO QUEENS STREET, PROCEED TO JOHANNESBURG HOSPITAL TAXI RANK, DROP OFF AND LOAD.

RETURN ROUTE FROM JOHANNEBSURG HOSPITAL TAXI RANK, LOAD, TURN LEFT INTO JUBILEE STREET, PROCEED AND TURN LEFT INTO RIDGE ROAD, TURN RIGHT INTO BOUNDARY ROAD, TURN RIGHT INTO WILLIES ROAD, TURN LEFT INTO CLAIM STREET, TURN RIGHT INTO PLEIN STREET, PROCEED INTO JOHANNESBURG PARK CENTRAL TAXI RANK, DROP OFF AND LOAD.

 AOGPGP011055 8 not available 	1 2) D MCHUNU 6109065376082	,	EET, DUNCANVILLE, VEREENIGING,)RA TAXI ASSOCIATION
6)		, (),	GPGWR294(NEW APPL) (30 Jun 2017)

- 7.1.) Proposed List of Routes
- 7.1.1.) Minibus taxi-type service
- 7.1.1.1. JOHANNESBURG PARK CENTRAL TAXI RANK/JACK MINCER (Origin), FOURWAYS SHOPPING CENTRE MAIN TAXI RANK (Destination) - GPCOJATA0338(1001KS1001LE00051466)FROM JOHANNESBURG PARK CENTRAL TAXI RANK/ JACK MINCER, TURN LEFT INTO TWIST STREET, TURN RIGHT INTO CLAREDON PLACE, PROCEED TO LOUIS BOTHA AVENUE, TURN LEFT INTO HOUGHTON DRIVE, PROCEED TO JOE SLOVO DRIVE, INTO N1 NORTH , PROCEED TO BEN SCHOEMAN INTO ROODEPOORT HIGHWAY, TURN LEFT R511 WILLIAM NICOL DRIVE, TURN SLOWNS SHOPPING CENTER, BACK INTO WILLIAM NICOL, LEFT INTO KING FISCHER STREET, INTO DOUGLASDALE SHOPPING CENTRE, BACK INTO WILLIAM NICOL, TURN RIGHT INTO MONTE CASINO BULARVARD, INTO TAXI RANK AT MONTE CASINO (OFF-LOADING & PICK UP PASSENGERS), TURN LEFT INTO WITTENKOPEN ROAD, RIGHT INTO PINELOPE STREET, INTO FOURWAYS CROSSING SHOPPING CENTRE, LEFT INTO WILLIAM NICOL, INTO GRAIGAVON STREET, INTO FOURWAY SHOPPING CENTRE (OFF-LOADING PASSENGERS), PROCEED TO ROOS STREET, TURN RIGHT INTO URANIUM STREET, RIGHT INTO LONEHILL BULAVARD INTO LONHILLE SHOPPING CENTRE, INTO TAXI LOADING BAY,

RETURN JOURNEY:

TURN RIGHT INTO LONEHILLE BOULEVARD, TURN LEFT INTO MAIN ROAD LEFT INTO ZINNIA ROAD INTO CASTLE KAYALAMI. BACK INTO MAIN ROAD. TURN RIGHT INTO WITKOPPEN ROAD, RIGHT INTO WILLIAM NICOL, AND LEFT INTO GRAIGAVON INTO FOURWAYS TAXI RANK. BACK TO JOHANNESBURG USING THE SAME ROUTE.

7.1.1.2. JOHANNESBURG PARK CENTRAL TAXI RANK/JACK MINCER (Origin), SANDTON MAIN TAXI RANK @ 5TH STREET (Destination) - GPCOJATA0328(1001KS1001KU00051467)FROM JOHANNESBURG PARK CENTRAL TAXI RANK/ JACK MINCER, TURN LEFT INTO TWIST, TURN RIGHT INTO CLARENDEN PLACE, PROCEED TO LOUIS BOTHA AVENUE, LEFT INTO HOUGHTON DRIVE INTO JOE SLOVO DRIVE, TURN RIGHT INTO NEWTON ROAD,

TURN LEFT WEST STREET. PROCEED STRAIGHT INTO CENTRAL STREET, TURN RIGHT INTO PRETORIA STREET VIA OAKLANDS, LEFT INTO KRUGER STREET, TURN LEFT INTO ATHOL OAKLANDS ROADS VIA BERNAM, TURN LEFT INTO CENTRAL AVENUE, TURN RIGHT INTO RIVONIA ROAD. LEFT INTO SANDTON TAXI RANK, BACK INTO RIVONIA ROAD, TURN LEFT INTO GRAYSTON DRIVE, TURN RIGHT INTO 11TH STREET IN BENMORE. VIA PARKMORE BUS AND TAXI TERMINAL, PROCEED TO PARKMORE GARDERNS, TURN RIGHT INTO OLYMPIA AVENUE, PROCEED INTO COLERAINE DRIVE TURN LEFT INTO BALLYCLARE DRIVE, RIGHT INTO RIVER CLUB SHOPPING CETRE, LFET INTO COLERAINE DRIVE, TURN LEFT INTO SUMMIT DRIVE INTO RIVERSIDE SHOPING CENTRE, BACK INTO BRYNSTON DRIVE, BACK INTO SUMMIT DRIVE VIA MORNING SHOPPING CENTRE, PROCEED TO MORNING SIDE MANOR, BACK INTO RIVONIA ROAD, RIGHT INTO RIVONIA BOULERVARD, LEFT INTO 12TH STREET, PETER VALE BACK INTO RIVONIA ROAD, LEFT INTO WITKOPEN, R564, LEFT INTO CAMBRIDGE BUSINESS PARK, INTO CAMBRIDGE ROAD INTO PETER VALE, TURN RIGHT INTO PAULSHOF PROCEED TO UMHLANGA AVENUE, LEFT INTO WITKOPEN ROAD(R564), LEFT INTO RIVONIA ROAD, PROCEED TO LEEUKOP GOLF COURSE.RETURN TO LEEUKOP ROAD INTO THE SHOPPING CENTER, INTO RIVONIA ROAD, LEFT INTO WITKOPEN, LEFT INTO NANYUKI ROAD INT SUNNINGHILL BUSINNES PARK, BACK INTO NANYUKI ROAD INTO BOLLING AVENUE, INTO GALOR MANOR, RIGHT INTO GALOR MANOR SHOPPING CENTER, BACK INTO BOLLING ROAD, STRAIGHT INTO KRAMER VILLE CBD AREA, PROCEED TO CATHRINE STREET, INTO 5TH STREET TAXI RANK IN SANDTON.

7.1.1.3. JOHANNESBURG PARK CENTRAL TAXI RANK/JACK MINCER (Origin), WATERFRONT/AVENTURA GOLF MAIN TAXI RANK (Destination) - GPCOJATA0318(1001KS1001L100051460)FROM JOHANNESBURG PARK CENTRAL TAXI RANK, LEFT INTO TWIST, PROCEED TO CLAREDON PLACE, PROCEED TO EMPIRE ROAD, RIGHT INTO JAN SMUTS, LEFT INTO REPUBLIC ROAD, LEFT INTO WATER FRONT SHOPPING CENTRE (AVENTURA GOLF MAIN TAXI RANK).

RETURN: THE SAME ROUTE IN REVERSE UP TO EMPIRE ROAD, RIGHT INTO CLAREDON PLACE, RIGHT INTO CLAIM STREET, RIGHT INTO PLEIN STREETINTO JACK MINCER TAXI RANK

7.1.1.4. JOHANNESBURG PARK CENTRAL TAXI RANK/JACK MINCER (Origin), BRYANSTON TEMPORARY ALLOCATED TAXI RANK (Destination) - GPCOJATA0317(1001KS1001L000051461)FROM JOHANNESBURG PARK CENTRAL TAXI RANK, TURN LEFT INTO TWIST STREET, INTO EMPIRE ROAD, RIGHT INTO JAN SMUTS AVENUE, RIGHT INTO WILLIAM NICOL HIGHWAY, INTO BRYANSTON SHOPPING CENTRE TEMPORARY ALLOCATED TAXI RANK AT CORNER HOBART ROAD AND WILLIAM NICOL HIGHWAY.

RETURN: INTO WILLIAM NICOL, VIA SILOWNS BACK INT WILLIAM NICOL, INTO JAN SMUTS, LEFT INTO EMPIRE, RIGHT INTO CLAIM STREET, AND RIGHT INTO PLEIN STREET INTO PARK CENTRAL.

- 7.1.1.5. JOHANNESBURG PARK CENTRAL TAXI RANK/JACK MINCER (Origin), SANDTON MAIN TAXI RANK @ 5TH STREET (Destination) - GPCOJATA0329(1001KS1001KU00051458)FROM JOHANNESBURG PARK CENTRAL TAXI RANK, LEFT INTO TWIST STREET, RIGHT CLARENDON PLACE, PROCEED TO LOUIS BOTHA, LEFT HOUGHTON DRIVE, PROCEED TO JOE SLOVO DRIVE TURN INTO RIGHT 2ND STREET, LEFT INTO WEST STREET, PROCEED INTO CENTRAL STREET, RIGHT INTO KRUGER STREET, LEFT INTO ATHOL OAKLANDS, VIA BERNAM, LEFT INTO CORLETT DRIVE, RIGHT INTO RUDD, VIA ILLOVO, INTO RIVONIA ROAD, LEFT INTO WITKOPPEN, INTO CAMBRIDGE ROAD IN PETERVALE. BACK TO SANDTON MAIN TAXI RANK AT 5TH STREET AND BACK IN THE SAME ROUTE IN REVERSE.
- 7.1.1.6. JOHANNESBURG PARK CENTRAL TAXI RANK/JACK MINCER (Origin), RANDBURG MAIN TAXI RANK @ HOMESTEAD ROAD (Destination) - GPCOJATA0325(1001KS1001L700051457)FROM JOHANNESBURG PARK CENTRAL TAXI RANK, LEFT INTO TWIST STREET PROCEED INTO EMPIRE ROAD, RIGHT INTO JAN SMUTS AVENUE, LEFT INTO RANDBURG TAXI RANK (OFF-LOAD), BACK INTO JAN SMUTS, RIGHT INTO HENDRICK VERWOERD DRIVE, LEFT INTO HOMESTEAD TAXI RANK (OFF-LOAD), BACK INTO HENDRICK VERWOERD INTO MAIN ROAD, TURN LEFT INTO WILLIAM NICOL, INTO SLOWNS SHOPPING CENTRE, BACK INTO WILLIAM NICOL, RIGHT INTO PETER PLACE, INTO HOMESTEAD TAXI RANK. RETURN WITH THE SAME ROUTE AS ABOVE
- 7.1.1.7. JOHANNESBURG JACK MINCER TAXI RANK (Origin), QUEENS (Parktown Estate) (Destination) -GPCOJATA0341(1001YI135KIH00058476)FROM JOHANNESBURG PARK CENTRAL / JACK MINCER TAXI RANK, LOAD, TURN RIGHT INTO TWIST STREET, TURN LEFT INTO CLARENDON PLACE, TURN LEFT INTO BOUNDARY ROAD, TURN LEFT INTO RIDGE ROAD, TURN RIGHT INTO YORK STREET, PROCEED INTO JUBILEE STREET, TURN RIGHT INTO QUEENS STREET, PROCEED TO JOHANNESBURG HOSPITAL TAXI RANK, DROP OFF AND LOAD.

RETURN ROUTE FROM JOHANNEBSURG HOSPITAL TAXI RANK, LOAD, TURN LEFT INTO JUBILEE STREET, PROCEED AND

TURN LEFT INTO RIDGE ROAD, TURN RIGHT INTO BOUNDARY ROAD, TURN RIGHT INTO WILLIES ROAD, TURN LEFT INTO CLAIM STREET, TURN RIGHT INTO PLEIN STREET, PROCEED INTO JOHANNESBURG PARK CENTRAL TAXI RANK, DROP OFF AND LOAD.

1) AOGPGP0110574 2) MR MTSHALI 5807255886080 2

New OL

4) not available

6)

3) 25 PINE STREET, DUNDEE, DUNDEE, 3000 ALEXANDRA TAXI ASSOCIATION
5) 1 x 15 (Seating)
Gazette Number: GPGWR294(NEW APPL) (30 Jun 2017)

- 7.1.) Proposed List of Routes
- 7.1.1.) Minibus taxi-type service
- 7.1.1.1. RANDBURG MALL TAXI RANK @ JAN SMUTS & HENDRICK VERWOERD DRIVE (Origin), JOHANNESBURG PARK CENTRAL TAXI RANK/JACK MINCER (Destination) - GPCOJATA0340(1001L81001KS00051471)FROM RANDBURG MALL TAXI RANK AT JAN SMUTS AND HENDRICK VERWOERD AVENUES, TURN RIGHT INTO JAN SMUTS AVENUE, LEFT INTO WELLS AVENUE, PROCEED INTO MAIN AVENUE, RIGHT INTO 4TH AVENUE, PROCEED INTO 7TH AVENUE, LEFT INTO NEW TOWN AVENUE, VIA KILLARNEY, RIGHT INTO JOE SLOVO DRIVE, PROCEED INTO HOUGHTON DRIVE, RIGHT INTO LOUIS BOTHA AVENUE, TURN LEFT INTO CLAIM STREET, TURN RIGHT INTO PLEIN STREET INTO JACK MINCER/PARK CENTRAL TAXI RANK.

RETURN JOURNEY: LEFT INTO TWIST STREET, RIGHT INTO CLAREDON PLACE, THEN FOLLOW THE ROUTE AS ABOVE.


7.1.1.2. JOHANNESBURG JACK MINCER TAXI RANK (Origin), QUEENS (Parktown Estate) (Destination) -GPCOJATA0341(1001YI135KIH00058476)FROM JOHANNESBURG PARK CENTRAL / JACK MINCER TAXI RANK, LOAD, TURN RIGHT INTO TWIST STREET, TURN LEFT INTO CLARENDON PLACE, TURN LEFT INTO BOUNDARY ROAD, TURN LEFT INTO RIDGE ROAD, TURN RIGHT INTO YORK STREET, PROCEED INTO JUBILEE STREET, TURN RIGHT INTO QUEENS STREET, PROCEED TO JOHANNESBURG HOSPITAL TAXI RANK, DROP OFF AND LOAD.

RETURN ROUTE FROM JOHANNEBSURG HOSPITAL TAXI RANK, LOAD, TURN LEFT INTO JUBILEE STREET, PROCEED AND TURN LEFT INTO RIDGE ROAD, TURN RIGHT INTO BOUNDARY ROAD, TURN RIGHT INTO WILLIES ROAD, TURN LEFT INTO CLAIM STREET, TURN RIGHT INTO PLEIN STREET, PROCEED INTO JOHANNESBURG PARK CENTRAL TAXI RANK, DROP OFF AND LOAD.

- 7.1.1.3. JOHANNESBURG PARK CENTRAL TAXI RANK/JACK MINCER (Origin), RANDBURG MAIN TAXI RANK @ HOMESTEAD ROAD (Destination) - GPCOJATA0325(1001KS1001L700051457)FROM JOHANNESBURG PARK CENTRAL TAXI RANK, LEFT INTO TWIST STREET PROCEED INTO EMPIRE ROAD, RIGHT INTO JAN SMUTS AVENUE, LEFT INTO RANDBURG TAXI RANK (OFF-LOAD), BACK INTO JAN SMUTS, RIGHT INTO HENDRICK VERWOERD DRIVE, LEFT INTO HOMESTEAD TAXI RANK (OFF-LOAD), BACK INTO HENDRICK VERWOERD INTO MAIN ROAD, TURN LEFT INTO WILLIAM NICOL, INTO SLOWNS SHOPPING CENTRE, BACK INTO WILLIAM NICOL, RIGHT INTO PETER PLACE, INTO HOMESTEAD TAXI RANK. RETURN WITH THE SAME ROUTE AS ABOVE
- 7.1.1.4. JOHANNESBURG PARK CENTRAL TAXI RANK/JACK MINCER (Origin), MIDRAND MAIN TAXI RANK @ HALFWAY HOUSE (Destination) - GPCOJATA0339(1001KS1001KN00051463)FROM JOHANNESBURG PARK CENTRAL TAXI RANK/ JACK MINCER IN NOORD STREET INTO TWIST STREET, INTO CLARENDON PLACE, INTO LOUIS BOTHA AVENUE, INTO HOUGHTON DRIVE, INTO N1 NORTH. RIGHT MALBORO DRIVE, LEFT INTO MAIN PRETORIA ROAD VIA KELVIN, RIGHT INTO GIBSON DRIVE, INTO BUCCLEUCH SHOPPING CENTRE, BACK INTO MAIN PRETORIA ROAD, RIGHT INTO WOODMEAD DRIVE, RIGHT INTO WOODMEAD SHOPPING CENTRE (OFF-LOAD & PICK-UP PASSENGERS), BACK INTO WOODMEAD DRIVE, TURN RIGHT INTO R564, WOODMEAD NORTH, TURN LEFT INTO MAIN PRETORIA ROAD, TURN LEFT INTO ALLANDALE DRIVE, TURN RIGHT INTO BEKKER STREET, INTO WATERFALL PARK (OFF-LOAD & PICK-UP PASSENGERS), PROCEED INTO VORNA VALLEY SHOPPING CENTRE, BACK INTO LEVER ROAD, PROCEED TO HALFWAY SHOPPING CENTRE, BACK TO LEVER ROAD, INTO MIDWAY SHOPPING CENTRE, PROCEED TO SUPER SPAR SHOPPING CENTRE, PROCEED TO CARLSWALD SURBURB, BACK INTO LEVER ROAD, PROCEED TO MIDWAY SHOPPING CENTRE, PROCEED INTO VODA WORLD, THEN PROCEED TO NOORDWYK SHOPPING CENTRE, BACK INTO LEVER ROAD, INTO LE ROUX AVE, VIA CENETARY CENTRE, INTO GRAND CENTRAL (OFF-LOAD & PICK UP PASSENGERS), BACK INTO RICHARDS AVENUE, VIA GALLAGER ESTATE, TURN INTO MAIN PRETORIA ROAD, INTO HALFWAY HOUSE TAXI RANK, TURN RIGHT INTO MAIN PRETORIA ROAD VIA CROWTHRONE, BACK INTO MAIN PRETORIA ROAD, INTO COOPERATE PARK INDUSTRY, BACK TO PRETORIA ROAD INTO COOPERATES PARK NORTH, TURN RIGHT INTO SAMRAND PARK, TURN LEFT INTO OLIEVENHOUTBOSCH VIA KOSMOSDAL INDUSTRY (PICK UP & OFF-LOAD), INTO SAMRAND INDUSTRIAL AREA, BACK WITH THE SAME ROUTE TO JOHANNESBURG IN REVERSE.

CONTINUES ON PAGE 514 - PART 5

This gazette is also available free online at www.gpwonline.co.za



- 7.1.1.5. JOHANNESBURG PARK CENTRAL TAXI RANK/JACK MINCER (Origin), NORWOOD BUS AND TAXI TERMINAL AT ATHOL AND HAMLIN STREET (Destination) - GPCOJATA0321(1001KS1001L300051464)FROM JOHANNESBURG PARK CENTRAL TAXI RANK/ JACK MINCER TAXI RANK, LEFT INTO TWIST STREET, INTO CLAREDON PLACE, LOUIS BOTHA, TURN LEFT INTO OSBORN DRIVE, TURN RIGHT INTO GRANT AVENUE, PROCEED INTO 6TH AVENUE, TURN RIGHT INTO NORWOOD SHOPPING CENTRE, BACK INTO 6TH AVENUE, TURN RIGHT INTO HAMLIN EXTENSION, TURN INTO BUS AND TAXI TERMINAL AT ATHOL ROAD, BACK INTO HAMLIN STREET, TURN RIGHT INTO SCOTTS STREET (OFF-LOAD & PICK UP PASSENGERS), BACK INTO HAMLIN STREET, INTO BUS & TAXI TERMINAL AND RETURN VIA THE SAME ROUTE IN REVERSE.
- 7.1.1.6. JOHANNESBURG PARK CENTRAL TAXI RANK/JACK MINCER (Origin), WATERFRONT/AVENTURA GOLF MAIN TAXI RANK (Destination) - GPCOJATA0318(1001KS1001L100051460)FROM JOHANNESBURG PARK CENTRAL TAXI RANK, LEFT INTO TWIST, PROCEED TO CLAREDON PLACE, PROCEED TO EMPIRE ROAD, RIGHT INTO JAN SMUTS, LEFT INTO REPUBLIC ROAD, LEFT INTO WATER FRONT SHOPPING CENTRE (AVENTURA GOLF MAIN TAXI RANK).

RETURN: THE SAME ROUTE IN REVERSE UP TO EMPIRE ROAD, RIGHT INTO CLAREDON PLACE, RIGHT INTO CLAIM STREET, RIGHT INTO PLEIN STREETINTO JACK MINCER TAXI RANK

7.1.1.7. JOHANNESBURG PARK CENTRAL TAXI RANK/JACK MINCER (Origin), BRYANSTON TEMPORARY ALLOCATED TAXI RANK (Destination) - GPCOJATA0317(1001KS1001L000051461)FROM JOHANNESBURG PARK CENTRAL TAXI RANK, TURN LEFT INTO TWIST STREET, INTO EMPIRE ROAD, RIGHT INTO JAN SMUTS AVENUE, RIGHT INTO WILLIAM NICOL HIGHWAY, INTO BRYANSTON SHOPPING CENTRE TEMPORARY ALLOCATED TAXI RANK AT CORNER HOBART ROAD AND WILLIAM NICOL HIGHWAY.

RETURN: INTO WILLIAM NICOL, VIA SILOWNS BACK INT WILLIAM NICOL, INTO JAN SMUTS, LEFT INTO EMPIRE, RIGHT INTO CLAIM STREET, AND RIGHT INTO PLEIN STREET INTO PARK CENTRAL.

- 7.1.1.8. JOHANNESBURG PARK CENTRAL TAXI RANK/JACK MINCER (Origin), SANDTON MAIN TAXI RANK @ 5TH STREET (Destination) - GPCOJATA0329(1001KS1001KU00051458)FROM JOHANNESBURG PARK CENTRAL TAXI RANK, LEFT INTO TWIST STREET, RIGHT CLARENDON PLACE, PROCEED TO LOUIS BOTHA, LEFT HOUGHTON DRIVE, PROCEED TO JOE SLOVO DRIVE TURN INTO RIGHT 2ND STREET, LEFT INTO WEST STREET, PROCEED INTO CENTRAL STREET, RIGHT INTO KRUGER STREET, LEFT INTO ATHOL OAKLANDS, VIA BERNAM, LEFT INTO CORLETT DRIVE, RIGHT INTO RUDD, VIA ILLOVO, INTO RIVONIA ROAD, LEFT INTO WITKOPPEN, INTO CAMBRIDGE ROAD IN PETERVALE. BACK TO SANDTON MAIN TAXI RANK AT 5TH STREET AND BACK IN THE SAME ROUTE IN REVERSE.
- 7.1.1.9. JOHANNESBURG PARK CENTRAL TAXI RANK/JACK MINCER (Origin), FOURWAYS SHOPPING CENTRE MAIN TAXI RANK (Destination) - GPCOJATA0338(1001KS1001LE00051466)FROM JOHANNESBURG PARK CENTRAL TAXI RANK/ JACK MINCER, TURN LEFT INTO TWIST STREET, TURN RIGHT INTO CLAREDON PLACE, PROCEED TO LOUIS BOTHA AVENUE, TURN LEFT INTO HOUGHTON DRIVE, PROCEED TO JOE SLOVO DRIVE, INTO N1 NORTH, PROCEED TO BEN SCHOEMAN INTO ROODEPOORT HIGHWAY, TURN LEFT R511 WILLIAM NICOL DRIVE, TURN SLOWNS SHOPPING CENTER, BACK INTO WILLIAM NICOL, LEFT INTO KING FISCHER STREET, INTO DOUGLASDALE SHOPPING CENTRE, BACK INTO WILLIAM NICOL, TURN RIGHT INTO MONTE CASINO BULARVARD, INTO TAXI RANK AT MONTE CASINO (OFF-LOADING & PICK UP PASSENGERS), TURN LEFT INTO WITTENKOPEN ROAD, RIGHT INTO PINELOPE STREET, INTO FOURWAYS CROSSING SHOPPING CENTRE, LEFT INTO WILLIAM NICOL, INTO GRAIGAVON STREET, INTO FOURWAY SHOPPING CENTRE (OFF-LOADING PASSENGERS), PROCEED TO ROOS STREET, TURN RIGHT INTO URANIUM STREET, RIGHT INTO LONEHILL BULAVARD INTO LONHILLE SHOPPING CENTRE, INTO TAXI LOADING BAY,

RETURN JOURNEY:

TURN RIGHT INTO LONEHILLE BOULEVARD, TURN LEFT INTO MAIN ROAD LEFT INTO ZINNIA ROAD INTO CASTLE KAYALAMI. BACK INTO MAIN ROAD. TURN RIGHT INTO WITKOPPEN ROAD, RIGHT INTO WILLIAM NICOL, AND LEFT INTO GRAIGAVON INTO FOURWAYS TAXI RANK. BACK TO JOHANNESBURG USING THE SAME ROUTE.

7.1.1.1 JOHANNESBURG PARK CENTRAL TAXI RANK/JACK MINCER (Origin), SANDTON MAIN TAXI RANK @ 5TH STREET (Destination) - GPCOJATA0328(1001KS1001KU00051467)FROM JOHANNESBURG PARK CENTRAL TAXI

RANK/ JACK MINCER, TURN LEFT INTO TWIST, TURN RIGHT INTO CLARENDEN PLACE, PROCEED TO LOUIS BOTHA AVENUE, LEFT INTO HOUGHTON DRIVE INTO JOE SLOVO DRIVE, TURN RIGHT INTO NEWTON ROAD, TURN LEFT WEST STREET, PROCEED STRAIGHT INTO CENTRAL STREET. TURN RIGHT INTO PRETORIA STREET VIA OAKLANDS, LEFT INTO KRUGER STREET, TURN LEFT INTO ATHOL OAKLANDS ROADS VIA BERNAM, TURN LEFT INTO CENTRAL AVENUE, TURN RIGHT INTO RIVONIA ROAD. LEFT INTO SANDTON TAXI RANK, BACK INTO RIVONIA ROAD, TURN LEFT INTO GRAYSTON DRIVE, TURN RIGHT INTO 11TH STREET IN BENMORE. VIA PARKMORE BUS AND TAXI TERMINAL, PROCEED TO PARKMORE GARDERNS, TURN RIGHT INTO OLYMPIA AVENUE, PROCEED INTO COLERAINE DRIVE TURN LEFT INTO BALLYCLARE DRIVE, RIGHT INTO RIVER CLUB SHOPPING CETRE, LFET INTO COLERAINE DRIVE, TURN LEFT INTO SUMMIT DRIVE INTO RIVERSIDE SHOPING CENTRE, BACK INTO BRYNSTON DRIVE, BACK INTO SUMMIT DRIVE VIA MORNING SHOPPING CENTRE, PROCEED TO MORNING SIDE MANOR, BACK INTO RIVONIA ROAD, RIGHT INTO RIVONIA BOULERVARD, LEFT INTO 12TH STREET, PETER VALE BACK INTO RIVONIA ROAD, LEFT INTO WITKOPEN, R564, LEFT INTO CAMBRIDGE BUSINESS PARK, INTO CAMBRIDGE ROAD INTO PETER VALE, TURN RIGHT INTO PAULSHOF PROCEED TO UMHLANGA AVENUE, LEFT INTO WITKOPEN ROAD(R564), LEFT INTO RIVONIA ROAD, PROCEED TO LEEUKOP GOLF COURSE.RETURN TO LEEUKOP ROAD INTO THE SHOPPING CENTER, INTO RIVONIA ROAD, LEFT INTO WITKOPEN, LEFT INTO NANYUKI ROAD INT SUNNINGHILL BUSINNES PARK, BACK INTO NANYUKI ROAD INTO BOLLING AVENUE, INTO GALOR MANOR, RIGHT INTO GALOR MANOR SHOPPING CENTER, BACK INTO BOLLING ROAD, STRAIGHT INTO KRAMER VILLE CBD AREA, PROCEED TO CATHRINE STREET, INTO 5TH STREET TAXI RANK IN SANDTON.

- 7.1.1.1 MIDRAND MAIN TAXI RANK @ HALFWAY HOUSE (Origin), BELLE OMBRE BUS AND TAXI TERMINUS (Destination) -GPCOJATA0307(1001KN1001KK10051469)FROM MIDRAND MAIN TAXI RANK, TURN RIGHT INTO MAIN STREET, TURN RIGHT INTO PRETORIA MAIN ROAD, TURN RIGHT INTO BRAKFONTEIN ROAD, PROCEED TO HIGHVELD CBD AREA, BACK INTO OLD JOHANNESBURG ROAD, TURN RIGHT INTO ROOIHUISKRAAL INTO THE SHOPPING COMPLEX, BACK INTO OLD JOHANNESBURG ROAD, VIA VALHALLA, PROCEED TO VOORTREKKER HOOGTE, INTO POTGIETER STREET, INTO BELLE OMBRE TAXI AND BUS TERMINALS. RETURN JOURNEY INTO SCHUBART STREET INTO THE SAME ROUTE DESCRIBED ABOVE.
- AOGPGP0110574 2) MR MTSHALI 5807255886080
 a) 25 PINE STREET, DUNDEE, DUNDEE, 3000 ALEXANDRA TAXI ASSOCIATION
 not available New OL
 b) 1 x 15 (Seating) Gazette Number: GPGWR294(NEW APPL) (30 Jun 2017)
- 7.1.) Proposed List of Routes
- 7.1.1.) Minibus taxi-type service
- 7.1.1.1. JOHANNESBURG PARK CENTRAL TAXI RANK/JACK MINCER (Origin), RANDBURG MAIN TAXI RANK @ HOMESTEAD ROAD (Destination) - GPCOJATA0325(1001KS1001L700051457)FROM JOHANNESBURG PARK CENTRAL TAXI RANK, LEFT INTO TWIST STREET PROCEED INTO EMPIRE ROAD, RIGHT INTO JAN SMUTS AVENUE, LEFT INTO RANDBURG TAXI RANK (OFF-LOAD), BACK INTO JAN SMUTS, RIGHT INTO HENDRICK VERWOERD DRIVE, LEFT INTO HOMESTEAD TAXI RANK (OFF-LOAD), BACK INTO HENDRICK VERWOERD INTO MAIN ROAD, TURN LEFT INTO WILLIAM NICOL, INTO SLOWNS SHOPPING CENTRE, BACK INTO WILLIAM NICOL, RIGHT INTO PETER PLACE, INTO HOMESTEAD TAXI RANK. RETURN WITH THE SAME ROUTE AS ABOVE
- 7.1.1.2. JOHANNESBURG PARK CENTRAL TAXI RANK/JACK MINCER (Origin), SANDTON MAIN TAXI RANK @ 5TH STREET (Destination) - GPCOJATA0329(1001KS1001KU00051458)FROM JOHANNESBURG PARK CENTRAL TAXI RANK, LEFT INTO TWIST STREET, RIGHT CLARENDON PLACE, PROCEED TO LOUIS BOTHA, LEFT HOUGHTON DRIVE, PROCEED TO JOE SLOVO DRIVE TURN INTO RIGHT 2ND STREET, LEFT INTO WEST STREET, PROCEED INTO CENTRAL STREET, RIGHT INTO KRUGER STREET, LEFT INTO ATHOL OAKLANDS, VIA BERNAM, LEFT INTO CORLETT DRIVE, RIGHT INTO RUDD, VIA ILLOVO, INTO RIVONIA ROAD, LEFT INTO WITKOPPEN, INTO CAMBRIDGE ROAD IN PETERVALE. BACK TO SANDTON MAIN TAXI RANK AT 5TH STREET AND BACK IN THE SAME ROUTE IN REVERSE.
- 7.1.1.3. RANDBURG MALL TAXI RANK @ JAN SMUTS & HENDRICK VERWOERD DRIVE (Origin), JOHANNESBURG PARK CENTRAL TAXI RANK/JACK MINCER (Destination) - GPCOJATA0340(1001L81001KS00051471)FROM RANDBURG MALL TAXI RANK AT JAN SMUTS AND HENDRICK VERWOERD AVENUES, TURN RIGHT INTO JAN SMUTS AVENUE, LEFT INTO WELLS AVENUE, PROCEED INTO MAIN AVENUE, RIGHT INTO 4TH AVENUE, PROCEED INTO 7TH AVENUE, LEFT INTO NEW TOWN AVENUE, VIA KILLARNEY, RIGHT INTO JOE SLOVO DRIVE, PROCEED INTO HOUGHTON DRIVE, RIGHT INTO LOUIS BOTHA AVENUE, TURN LEFT INTO CLAIM STREET,

TURN RIGHT INTO PLEIN STREET INTO JACK MINCER/PARK CENTRAL TAXI RANK.

RETURN JOURNEY: LEFT INTO TWIST STREET, RIGHT INTO CLAREDON PLACE, THEN FOLLOW THE ROUTE AS ABOVE.

7.1.1.4. JOHANNESBURG PARK CENTRAL TAXI RANK/JACK MINCER (Origin), FOURWAYS SHOPPING CENTRE MAIN TAXI RANK (Destination) - GPCOJATA0338(1001KS1001LE00051466)FROM JOHANNESBURG PARK CENTRAL TAXI RANK/ JACK MINCER, TURN LEFT INTO TWIST STREET, TURN RIGHT INTO CLAREDON PLACE, PROCEED TO LOUIS BOTHA AVENUE, TURN LEFT INTO HOUGHTON DRIVE, PROCEED TO JOE SLOVO DRIVE, INTO N1 NORTH, PROCEED TO BEN SCHOEMAN INTO ROODEPOORT HIGHWAY, TURN LEFT R511 WILLIAM NICOL DRIVE, TURN SLOWNS SHOPPING CENTER, BACK INTO WILLIAM NICOL, LEFT INTO KING FISCHER STREET, INTO DOUGLASDALE SHOPPING CENTRE, BACK INTO WILLIAM NICOL, TURN RIGHT INTO MONTE CASINO BULARVARD, INTO TAXI RANK AT MONTE CASINO (OFF-LOADING & PICK UP PASSENGERS), TURN LEFT INTO WITTENKOPEN ROAD, RIGHT INTO PINELOPE STREET, INTO FOURWAYS CROSSING SHOPPING CENTRE, LEFT INTO WILLIAM NICOL, INTO GRAIGAVON STREET, INTO FOURWAY SHOPPING CENTRE, BULAVARD INTO LONHILLE SHOPPING CENTRE, INTO TAXI LOADING BAY,

RETURN JOURNEY:

TURN RIGHT INTO LONEHILLE BOULEVARD, TURN LEFT INTO MAIN ROAD LEFT INTO ZINNIA ROAD INTO CASTLE KAYALAMI. BACK INTO MAIN ROAD. TURN RIGHT INTO WITKOPPEN ROAD, RIGHT INTO WILLIAM NICOL, AND LEFT INTO GRAIGAVON INTO FOURWAYS TAXI RANK. BACK TO JOHANNESBURG USING THE SAME ROUTE.

- 7.1.1.5. JOHANNESBURG PARK CENTRAL TAXI RANK/JACK MINCER (Origin), SANDTON MAIN TAXI RANK @ 5TH STREET (Destination) - GPCOJATA0328(1001KS1001KU00051467)FROM JOHANNESBURG PARK CENTRAL TAXI RANK/ JACK MINCER, TURN LEFT INTO TWIST, TURN RIGHT INTO CLARENDEN PLACE, PROCEED TO LOUIS BOTHA AVENUE, LEFT INTO HOUGHTON DRIVE INTO JOE SLOVO DRIVE, TURN RIGHT INTO NEWTON ROAD, TURN LEFT WEST STREET, PROCEED STRAIGHT INTO CENTRAL STREET. TURN RIGHT INTO PRETORIA STREET VIA OAKLANDS, LEFT INTO KRUGER STREET, TURN LEFT INTO ATHOL OAKLANDS ROADS VIA BERNAM, TURN LEFT INTO CENTRAL AVENUE, TURN RIGHT INTO RIVONIA ROAD. LEFT INTO SANDTON TAXI RANK, BACK INTO RIVONIA ROAD, TURN LEFT INTO GRAYSTON DRIVE, TURN RIGHT INTO 11TH STREET IN BENMORE. VIA PARKMORE BUS AND TAXI TERMINAL , PROCEED TO PARKMORE GARDERNS, TURN RIGHT INTO OLYMPIA AVENUE, PROCEED INTO COLERAINE DRIVE TURN LEFT INTO BALLYCLARE DRIVE, RIGHT INTO RIVER CLUB SHOPPING CETRE, LFET INTO COLERAINE DRIVE, TURN LEFT INTO SUMMIT DRIVE INTO RIVERSIDE SHOPING CENTRE, BACK INTO BRYNSTON DRIVE, BACK INTO SUMMIT DRIVE VIA MORNING SHOPPING CENTRE, PROCEED TO MORNING SIDE MANOR, BACK INTO RIVONIA ROAD, RIGHT INTO RIVONIA BOULERVARD, LEFT INTO 12TH STREET, PETER VALE BACK INTO RIVONIA ROAD, LEFT INTO WITKOPEN, R564, LEFT INTO CAMBRIDGE BUSINESS PARK, INTO CAMBRIDGE ROAD INTO PETER VALE, TURN RIGHT INTO PAULSHOF PROCEED TO UMHLANGA AVENUE, LEFT INTO WITKOPEN ROAD(R564), LEFT INTO RIVONIA ROAD, PROCEED TO LEEUKOP GOLF COURSE.RETURN TO LEEUKOP ROAD INTO THE SHOPPING CENTER, INTO RIVONIA ROAD, LEFT INTO WITKOPEN, LEFT INTO NANYUKI ROAD INT SUNNINGHILL BUSINNES PARK, BACK INTO NANYUKI ROAD INTO BOLLING AVENUE, INTO GALOR MANOR, RIGHT INTO GALOR MANOR SHOPPING CENTER, BACK INTO BOLLING ROAD, STRAIGHT INTO KRAMER VILLE CBD AREA, PROCEED TO CATHRINE STREET, INTO 5TH STREET TAXI RANK IN SANDTON.
- 7.1.1.6. JOHANNESBURG PARK CENTRAL TAXI RANK/JACK MINCER (Origin), WATERFRONT/AVENTURA GOLF MAIN TAXI RANK (Destination) - GPCOJATA0318(1001KS1001L100051460)FROM JOHANNESBURG PARK CENTRAL TAXI RANK, LEFT INTO TWIST, PROCEED TO CLAREDON PLACE, PROCEED TO EMPIRE ROAD, RIGHT INTO JAN SMUTS, LEFT INTO REPUBLIC ROAD, LEFT INTO WATER FRONT SHOPPING CENTRE (AVENTURA GOLF MAIN TAXI RANK).

RETURN: THE SAME ROUTE IN REVERSE UP TO EMPIRE ROAD, RIGHT INTO CLAREDON PLACE, RIGHT INTO CLAIM STREET, RIGHT INTO PLEIN STREETINTO JACK MINCER TAXI RANK

7.1.1.7. JOHANNESBURG PARK CENTRAL TAXI RANK/JACK MINCER (Origin), BRYANSTON TEMPORARY ALLOCATED TAXI RANK (Destination) - GPCOJATA0317(1001KS1001L000051461)FROM JOHANNESBURG PARK CENTRAL TAXI RANK, TURN LEFT INTO TWIST STREET, INTO EMPIRE ROAD, RIGHT INTO JAN SMUTS AVENUE, RIGHT INTO WILLIAM NICOL HIGHWAY, INTO BRYANSTON SHOPPING CENTRE TEMPORARY ALLOCATED TAXI RANK AT CORNER HOBART ROAD AND WILLIAM NICOL HIGHWAY. RETURN: INTO WILLIAM NICOL, VIA SILOWNS BACK INT WILLIAM NICOL, INTO JAN SMUTS, LEFT INTO EMPIRE, RIGHT INTO CLAIM STREET, AND RIGHT INTO PLEIN STREET INTO PARK CENTRAL.

- 7.1.1.8. JOHANNESBURG PARK CENTRAL TAXI RANK/JACK MINCER (Origin), MIDRAND MAIN TAXI RANK @ HALFWAY HOUSE (Destination) - GPCOJATA0339(1001KS1001KN00051463)FROM JOHANNESBURG PARK CENTRAL TAXI RANK/ JACK MINCER IN NOORD STREET INTO TWIST STREET, INTO CLARENDON PLACE, INTO LOUIS BOTHA AVENUE, INTO HOUGHTON DRIVE, INTO N1 NORTH. RIGHT MALBORO DRIVE, LEFT INTO MAIN PRETORIA ROAD VIA KELVIN, RIGHT INTO GIBSON DRIVE, INTO BUCCLEUCH SHOPPING CENTRE, BACK INTO MAIN PRETORIA ROAD, RIGHT INTO WOODMEAD DRIVE, RIGHT INTO WOODMEAD SHOPPING CENTRE (OFF-LOAD & PICK-UP PASSENGERS), BACK INTO WOODMEAD DRIVE, TURN RIGHT INTO R564, WOODMEAD NORTH, TURN LEFT INTO MAIN PRETORIA ROAD, TURN LEFT INTO ALLANDALE DRIVE, TURN RIGHT INTO BEKKER STREET, INTO WATERFALL PARK (OFF-LOAD & PICK-UP PASSENGERS), PROCEED INTO VORNA VALLEY SHOPPING CENTRE, BACK INTO LEVER ROAD, PROCEED TO HALFWAY SHOPPING CENTRE, BACK TO LEVER ROAD, INTO MIDWAY SHOPPING CENTRE, PROCEED TO SUPER SPAR SHOPPING CENTRE, PROCEED TO CARLSWALD SURBURB, BACK INTO LEVER ROAD, PROCEED TO MIDWAY SHOPPING CENTRE, PROCEED INTO VODA WORLD, THEN PROCEED TO NOORDWYK SHOPPING CENTRE, BACK INTO LEVER ROAD, INTO LE ROUX AVE, VIA CENETARY CENTRE, INTO GRAND CENTRAL (OFF-LOAD & PICK UP PASSENGERS), BACK INTO RICHARDS AVENUE, VIA GALLAGER ESTATE, TURN INTO MAIN PRETORIA ROAD, INTO HALFWAY HOUSE TAXI RANK, TURN RIGHT INTO MAIN PRETORIA ROAD VIA CROWTHRONE, BACK INTO MAIN PRETORIA ROAD, INTO COOPERATE PARK INDUSTRY, BACK TO PRETORIA ROAD INTO COOPERATES PARK NORTH, TURN RIGHT INTO SAMRAND PARK, TURN LEFT INTO OLIEVENHOUTBOSCH VIA KOSMOSDAL INDUSTRY (PICK UP & OFF-LOAD), INTO SAMRAND INDUSTRIAL AREA, BACK WITH THE SAME ROUTE TO JOHANNESBURG IN REVERSE.
- 7.1.1.9. JOHANNESBURG PARK CENTRAL TAXI RANK/JACK MINCER (Origin), NORWOOD BUS AND TAXI TERMINAL AT ATHOL AND HAMLIN STREET (Destination) - GPCOJATA0321(1001KS1001L300051464)FROM JOHANNESBURG PARK CENTRAL TAXI RANK/ JACK MINCER TAXI RANK, LEFT INTO TWIST STREET, INTO CLAREDON PLACE, LOUIS BOTHA, TURN LEFT INTO OSBORN DRIVE, TURN RIGHT INTO GRANT AVENUE, PROCEED INTO 6TH AVENUE, TURN RIGHT INTO NORWOOD SHOPPING CENTRE, BACK INTO 6TH AVENUE, TURN RIGHT INTO HAMLIN EXTENSION, TURN INTO BUS AND TAXI TERMINAL AT ATHOL ROAD, BACK INTO HAMLIN STREET, TURN RIGHT INTO SCOTTS STREET (OFF-LOAD & PICK UP PASSENGERS), BACK INTO HAMLIN STREET, INTO BUS & TAXI TERMINAL AND RETURN VIA THE SAME ROUTE IN REVERSE.
- 7.1.1.1 JOHANNESBURG JACK MINCER TAXI RANK (Origin), QUEENS (Parktown Estate) (Destination) -GPCOJATA0341(1001YI135KIH00058476)FROM JOHANNESBURG PARK CENTRAL / JACK MINCER TAXI RANK, LOAD, TURN RIGHT INTO TWIST STREET, TURN LEFT INTO CLARENDON PLACE, TURN LEFT INTO BOUNDARY ROAD, TURN LEFT INTO RIDGE ROAD, TURN RIGHT INTO YORK STREET, PROCEED INTO JUBILEE STREET, TURN RIGHT INTO QUEENS STREET, PROCEED TO JOHANNESBURG HOSPITAL TAXI RANK, DROP OFF AND LOAD.

RETURN ROUTE

FROM JOHANNEBSURG HOSPITAL TAXI RANK, LOAD, TURN LEFT INTO JUBILEE STREET, PROCEED AND TURN LEFT INTO RIDGE ROAD, TURN RIGHT INTO BOUNDARY ROAD, TURN RIGHT INTO WILLIES ROAD, TURN LEFT INTO CLAIM STREET, TURN RIGHT INTO PLEIN STREET, PROCEED INTO JOHANNESBURG PARK CENTRAL TAXI RANK, DROP OFF AND LOAD.

1) AOGPGP0110574 2) MR MTSHALI 5807255886080 8

New OL

4) not available

6)

3) 25 PINE STREET, DUNDEE, DUNDEE, 3000 ALEXANDRA TAXI ASSOCIATION
5) 1 x 15 (Seating)
Gazette Number: GPGWR294(NEW APPL) (30 Jun 2017)

- 7.1.) Proposed List of Routes
- 7.1.1.) Minibus taxi-type service
- 7.1.1.1. JOHANNESBURG JACK MINCER TAXI RANK (Origin), QUEENS (Parktown Estate) (Destination) -GPCOJATA0341(1001YI135KIH00058476)FROM JOHANNESBURG PARK CENTRAL / JACK MINCER TAXI RANK, LOAD, TURN RIGHT INTO TWIST STREET, TURN LEFT INTO CLARENDON PLACE, TURN LEFT INTO BOUNDARY ROAD, TURN LEFT INTO RIDGE ROAD, TURN RIGHT INTO YORK STREET, PROCEED INTO JUBILEE STREET, TURN RIGHT INTO QUEENS STREET, PROCEED TO JOHANNESBURG HOSPITAL TAXI RANK, DROP OFF AND LOAD.

RETURN ROUTE

FROM JOHANNEBSURG HOSPITAL TAXI RANK, LOAD, TURN LEFT INTO JUBILEE STREET, PROCEED AND TURN LEFT INTO RIDGE ROAD, TURN RIGHT INTO BOUNDARY ROAD, TURN RIGHT INTO WILLIES ROAD, TURN

LEFT INTO CLAIM STREET, TURN RIGHT INTO PLEIN STREET, PROCEED INTO JOHANNESBURG PARK CENTRAL TAXI RANK, DROP OFF AND LOAD.

- 7.1.1.2. JOHANNESBURG PARK CENTRAL TAXI RANK/JACK MINCER (Origin), NORWOOD BUS AND TAXI TERMINAL AT ATHOL AND HAMLIN STREET (Destination) - GPCOJATA0321(1001KS1001L300051464)FROM JOHANNESBURG PARK CENTRAL TAXI RANK/ JACK MINCER TAXI RANK, LEFT INTO TWIST STREET, INTO CLAREDON PLACE, LOUIS BOTHA, TURN LEFT INTO OSBORN DRIVE, TURN RIGHT INTO GRANT AVENUE, PROCEED INTO 6TH AVENUE, TURN RIGHT INTO NORWOOD SHOPPING CENTRE, BACK INTO 6TH AVENUE, TURN RIGHT INTO HAMLIN EXTENSION, TURN INTO BUS AND TAXI TERMINAL AT ATHOL ROAD, BACK INTO HAMLIN STREET, TURN RIGHT INTO SCOTTS STREET (OFF-LOAD & PICK UP PASSENGERS), BACK INTO HAMLIN STREET, INTO BUS & TAXI TERMINAL AND RETURN VIA THE SAME ROUTE IN REVERSE.
- 7.1.1.3. JOHANNESBURG PARK CENTRAL TAXI RANK/JACK MINCER (Origin), MIDRAND MAIN TAXI RANK @ HALFWAY HOUSE (Destination) - GPCOJATA0339(1001KS1001KN00051463)FROM JOHANNESBURG PARK CENTRAL TAXI RANK/ JACK MINCER IN NOORD STREET INTO TWIST STREET, INTO CLARENDON PLACE, INTO LOUIS BOTHA AVENUE, INTO HOUGHTON DRIVE, INTO N1 NORTH. RIGHT MALBORO DRIVE, LEFT INTO MAIN PRETORIA ROAD VIA KELVIN, RIGHT INTO GIBSON DRIVE, INTO BUCCLEUCH SHOPPING CENTRE, BACK INTO MAIN PRETORIA ROAD, RIGHT INTO WOODMEAD DRIVE, RIGHT INTO WOODMEAD SHOPPING CENTRE (OFF-LOAD & PICK-UP PASSENGERS), BACK INTO WOODMEAD DRIVE, TURN RIGHT INTO R564, WOODMEAD NORTH, TURN LEFT INTO MAIN PRETORIA ROAD, TURN LEFT INTO ALLANDALE DRIVE, TURN RIGHT INTO BEKKER STREET, INTO WATERFALL PARK (OFF-LOAD & PICK-UP PASSENGERS), PROCEED INTO VORNA VALLEY SHOPPING CENTRE, BACK INTO LEVER ROAD, PROCEED TO HALFWAY SHOPPING CENTRE, BACK TO LEVER ROAD, INTO MIDWAY SHOPPING CENTRE, PROCEED TO SUPER SPAR SHOPPING CENTRE, PROCEED TO CARLSWALD SURBURB, BACK INTO LEVER ROAD, PROCEED TO MIDWAY SHOPPING CENTRE, PROCEED INTO VODA WORLD, THEN PROCEED TO NOORDWYK SHOPPING CENTRE, BACK INTO LEVER ROAD, INTO LE ROUX AVE, VIA CENETARY CENTRE, INTO GRAND CENTRAL (OFF-LOAD & PICK UP PASSENGERS), BACK INTO RICHARDS AVENUE, VIA GALLAGER ESTATE, TURN INTO MAIN PRETORIA ROAD, INTO HALFWAY HOUSE TAXI RANK. TURN RIGHT INTO MAIN PRETORIA ROAD VIA CROWTHRONE, BACK INTO MAIN PRETORIA ROAD, INTO COOPERATE PARK INDUSTRY, BACK TO PRETORIA ROAD INTO COOPERATES PARK NORTH, TURN RIGHT INTO SAMRAND PARK, TURN LEFT INTO OLIEVENHOUTBOSCH VIA KOSMOSDAL INDUSTRY (PICK UP & OFF-LOAD), INTO SAMRAND INDUSTRIAL AREA, BACK WITH THE SAME ROUTE TO JOHANNESBURG IN REVERSE
- 7.1.1.4. JOHANNESBURG PARK CENTRAL TAXI RANK/JACK MINCER (Origin), BRYANSTON TEMPORARY ALLOCATED TAXI RANK (Destination) - GPCOJATA0317(1001KS1001L000051461)FROM JOHANNESBURG PARK CENTRAL TAXI RANK, TURN LEFT INTO TWIST STREET, INTO EMPIRE ROAD, RIGHT INTO JAN SMUTS AVENUE, RIGHT INTO WILLIAM NICOL HIGHWAY, INTO BRYANSTON SHOPPING CENTRE TEMPORARY ALLOCATED TAXI RANK AT CORNER HOBART ROAD AND WILLIAM NICOL HIGHWAY.

RETURN: INTO WILLIAM NICOL, VIA SILOWNS BACK INT WILLIAM NICOL, INTO JAN SMUTS, LEFT INTO EMPIRE, RIGHT INTO CLAIM STREET, AND RIGHT INTO PLEIN STREET INTO PARK CENTRAL.

7.1.1.5. JOHANNESBURG PARK CENTRAL TAXI RANK/JACK MINCER (Origin), WATERFRONT/AVENTURA GOLF MAIN TAXI RANK (Destination) - GPCOJATA0318(1001KS1001L100051460)FROM JOHANNESBURG PARK CENTRAL TAXI RANK, LEFT INTO TWIST, PROCEED TO CLAREDON PLACE, PROCEED TO EMPIRE ROAD, RIGHT INTO JAN SMUTS, LEFT INTO REPUBLIC ROAD, LEFT INTO WATER FRONT SHOPPING CENTRE (AVENTURA GOLF MAIN TAXI RANK).

RETURN: THE SAME ROUTE IN REVERSE UP TO EMPIRE ROAD, RIGHT INTO CLAREDON PLACE, RIGHT INTO CLAIM STREET, RIGHT INTO PLEIN STREETINTO JACK MINCER TAXI RANK

7.1.1.6. JOHANNESBURG PARK CENTRAL TAXI RANK/JACK MINCER (Origin), SANDTON MAIN TAXI RANK @ 5TH STREET (Destination) - GPCOJATA0328(1001KS1001KU00051467)FROM JOHANNESBURG PARK CENTRAL TAXI RANK/ JACK MINCER, TURN LEFT INTO TWIST, TURN RIGHT INTO CLARENDEN PLACE, PROCEED TO LOUIS BOTHA AVENUE, LEFT INTO HOUGHTON DRIVE INTO JOE SLOVO DRIVE, TURN RIGHT INTO NEWTON ROAD, TURN LEFT WEST STREET, PROCEED STRAIGHT INTO CENTRAL STREET. TURN RIGHT INTO PRETORIA STREET VIA OAKLANDS, LEFT INTO KRUGER STREET, TURN LEFT INTO ATHOL OAKLANDS ROADS VIA BERNAM, TURN LEFT INTO CENTRAL AVENUE, TURN RIGHT INTO RIVONIA ROAD. LEFT INTO SANDTON TAXI RANK, BACK INTO RIVONIA ROAD, TURN LEFT INTO GRAYSTON DRIVE, TURN RIGHT INTO 11TH STREET IN BENMORE. VIA PARKMORE BUS AND TAXI TERMINAL , PROCEED TO PARKMORE GARDERNS, TURN RIGHT INTO OLYMPIA AVENUE, PROCEED INTO COLERAINE DRIVE TURN LEFT INTO SUMMIT DRIVE, RIGHT INTO RIVER CLUB SHOPPING CETRE, LFET INTO COLERAINE DRIVE, TURN LEFT INTO SUMMIT DRIVE, RIGHT INTO RIVER CLUB SHOPPING CETRE, BACK INTO BRYNSTON DRIVE, BACK INTO SUMMIT DRIVE VIA MORNING SHOPPING CENTRE, PROCEED TO MORNING SIDE MANOR, BACK INTO RIVONIA ROAD, RIGHT INTO RIVONIA BOULERVARD,LEFT INTO 12TH STREET, PETER VALE BACK INTO RIVONIA ROAD, LEFT INTO WITKOPEN,R564,

LEFT INTO CAMBRIDGE BUSINESS PARK, INTO CAMBRIDGE ROAD INTO PETER VALE, TURN RIGHT INTO PAULSHOF PROCEED TO UMHLANGA AVENUE, LEFT INTO WITKOPEN ROAD(R564), LEFT INTO RIVONIA ROAD, PROCEED TO LEEUKOP GOLF COURSE.RETURN TO LEEUKOP ROAD INTO THE SHOPPING CENTER, INTO RIVONIA ROAD,LEFT INTO WITKOPEN, LEFT INTO NANYUKI ROAD INT SUNNINGHILL BUSINNES PARK, BACK INTO NANYUKI ROAD INTO BOLLING AVENUE, INTO GALOR MANOR, RIGHT INTO GALOR MANOR SHOPPING CENTER, BACK INTO BOLLING ROAD, STRAIGHT INTO KRAMER VILLE CBD AREA, PROCEED TO CATHRINE STREET, INTO 5TH STREET TAXI RANK IN SANDTON.

7.1.1.7. JOHANNESBURG PARK CENTRAL TAXI RANK/JACK MINCER (Origin), FOURWAYS SHOPPING CENTRE MAIN TAXI RANK (Destination) - GPCOJATA0338(1001KS1001LE00051466)FROM JOHANNESBURG PARK CENTRAL TAXI RANK/ JACK MINCER, TURN LEFT INTO TWIST STREET, TURN RIGHT INTO CLAREDON PLACE, PROCEED TO LOUIS BOTHA AVENUE, TURN LEFT INTO HOUGHTON DRIVE, PROCEED TO JOE SLOVO DRIVE, INTO N1 NORTH, PROCEED TO BEN SCHOEMAN INTO ROODEPOORT HIGHWAY, TURN LEFT R511 WILLIAM NICOL DRIVE, TURN SLOWNS SHOPPING CENTER, BACK INTO WILLIAM NICOL, LEFT INTO KING FISCHER STREET, INTO DOUGLASDALE SHOPPING CENTRE, BACK INTO WILLIAM NICOL, TURN RIGHT INTO MONTE CASINO BULARVARD, INTO TAXI RANK AT MONTE CASINO (OFF-LOADING & PICK UP PASSENGERS), TURN LEFT INTO WITTENKOPEN ROAD, RIGHT INTO PINELOPE STREET, INTO FOURWAYS CROSSING SHOPPING CENTRE, LEFT INTO WILLIAM NICOL, INTO GRAIGAVON STREET, INTO FOURWAY SHOPPING CENTRE (OFF-LOADING PASSENGERS), PROCEED TO ROOS STREET, TURN RIGHT INTO URANIUM STREET, RIGHT INTO LONEHILL BULAVARD INTO LONHILLE SHOPPING CENTRE, INTO TAXI LOADING BAY,

RETURN JOURNEY:

TURN RIGHT INTO LONEHILLE BOULEVARD, TURN LEFT INTO MAIN ROAD LEFT INTO ZINNIA ROAD INTO CASTLE KAYALAMI. BACK INTO MAIN ROAD. TURN RIGHT INTO WITKOPPEN ROAD, RIGHT INTO WILLIAM NICOL, AND LEFT INTO GRAIGAVON INTO FOURWAYS TAXI RANK. BACK TO JOHANNESBURG USING THE SAME ROUTE.

7.1.1.8. RANDBURG MALL TAXI RANK @ JAN SMUTS & HENDRICK VERWOERD DRIVE (Origin), JOHANNESBURG PARK CENTRAL TAXI RANK/JACK MINCER (Destination) - GPCOJATA0340(1001L81001KS00051471)FROM RANDBURG MALL TAXI RANK AT JAN SMUTS AND HENDRICK VERWOERD AVENUES, TURN RIGHT INTO JAN SMUTS AVENUE, LEFT INTO WELLS AVENUE, PROCEED INTO MAIN AVENUE, RIGHT INTO 4TH AVENUE, PROCEED INTO 7TH AVENUE, LEFT INTO NEW TOWN AVENUE, VIA KILLARNEY, RIGHT INTO JOE SLOVO DRIVE, PROCEED INTO HOUGHTON DRIVE, RIGHT INTO LOUIS BOTHA AVENUE, TURN LEFT INTO CLAIM STREET, TURN RIGHT INTO PLEIN STREET INTO JACK MINCER/PARK CENTRAL TAXI RANK.

RETURN JOURNEY: LEFT INTO TWIST STREET, RIGHT INTO CLAREDON PLACE, THEN FOLLOW THE ROUTE AS ABOVE.

- 7.1.1.9. JOHANNESBURG PARK CENTRAL TAXI RANK/JACK MINCER (Origin), SANDTON MAIN TAXI RANK @ 5TH STREET (Destination) - GPCOJATA0329(1001KS1001KU00051458)FROM JOHANNESBURG PARK CENTRAL TAXI RANK, LEFT INTO TWIST STREET, RIGHT CLARENDON PLACE, PROCEED TO LOUIS BOTHA, LEFT HOUGHTON DRIVE, PROCEED TO JOE SLOVO DRIVE TURN INTO RIGHT 2ND STREET, LEFT INTO WEST STREET, PROCEED INTO CENTRAL STREET, RIGHT INTO KRUGER STREET, LEFT INTO ATHOL OAKLANDS, VIA BERNAM, LEFT INTO CORLETT DRIVE, RIGHT INTO RUDD, VIA ILLOVO, INTO RIVONIA ROAD, LEFT INTO WITKOPPEN, INTO CAMBRIDGE ROAD IN PETERVALE. BACK TO SANDTON MAIN TAXI RANK AT 5TH STREET AND BACK IN THE SAME ROUTE IN REVERSE.
- 7.1.1.1 JOHANNESBURG PARK CENTRAL TAXI RANK/JACK MINCER (Origin), RANDBURG MAIN TAXI RANK @ HOMESTEAD ROAD (Destination) - GPCOJATA0325(1001KS1001L700051457)FROM JOHANNESBURG PARK CENTRAL TAXI RANK, LEFT INTO TWIST STREET PROCEED INTO EMPIRE ROAD, RIGHT INTO JAN SMUTS AVENUE, LEFT INTO RANDBURG TAXI RANK (OFF-LOAD), BACK INTO JAN SMUTS, RIGHT INTO HENDRICK VERWOERD DRIVE, LEFT INTO HOMESTEAD TAXI RANK (OFF-LOAD), BACK INTO HENDRICK VERWOERD INTO MAIN ROAD, TURN LEFT INTO WILLIAM NICOL, INTO SLOWNS SHOPPING CENTRE, BACK INTO WILLIAM NICOL, RIGHT INTO PETER PLACE, INTO HOMESTEAD TAXI RANK. RETURN WITH THE SAME ROUTE AS ABOVE

1) AOGPGP0110575 2) MR MTSHALI 5807255886080 1 3) 25 PINE STREET, DUNDEE, DUNDEE, 3000 ALEXANDRA TAXI ASSOCIATION 4) not available New OL6)

5) 1 x 15 (Seating) Gazette Number: GPGWR294(NEW APPL) (30 Jun 2017)

7.1.) Proposed List of Routes

7.1.1.) Minibus taxi-type service

7.1.1.1. JOHANNESBURG JACK MINCER TAXI RANK (Origin), QUEENS (Parktown Estate) (Destination) -GPCOJATA0341(1001YI135KIH00058476)FROM JOHANNESBURG PARK CENTRAL / JACK MINCER TAXI RANK, LOAD, TURN RIGHT INTO TWIST STREET, TURN LEFT INTO CLARENDON PLACE, TURN LEFT INTO BOUNDARY ROAD, TURN LEFT INTO RIDGE ROAD, TURN RIGHT INTO YORK STREET, PROCEED INTO JUBILEE STREET, TURN RIGHT INTO QUEENS STREET, PROCEED TO JOHANNESBURG HOSPITAL TAXI RANK, DROP OFF AND LOAD.

RETURN ROUTE

FROM JOHANNEBSURG HOSPITAL TAXI RANK, LOAD, TURN LEFT INTO JUBILEE STREET, PROCEED AND TURN LEFT INTO RIDGE ROAD, TURN RIGHT INTO BOUNDARY ROAD, TURN RIGHT INTO WILLIES ROAD, TURN LEFT INTO CLAIM STREET, TURN RIGHT INTO PLEIN STREET, PROCEED INTO JOHANNESBURG PARK CENTRAL TAXI RANK, DROP OFF AND LOAD.

7.1.1.2. JOHANNESBURG PARK CENTRAL TAXI RANK/JACK MINCER (Origin), WATERFRONT/AVENTURA GOLF MAIN TAXI RANK (Destination) - GPCOJATA0318(1001KS1001L100051460)FROM JOHANNESBURG PARK CENTRAL TAXI RANK, LEFT INTO TWIST, PROCEED TO CLAREDON PLACE, PROCEED TO EMPIRE ROAD, RIGHT INTO JAN SMUTS, LEFT INTO REPUBLIC ROAD, LEFT INTO WATER FRONT SHOPPING CENTRE (AVENTURA GOLF MAIN TAXI RANK).

RETURN: THE SAME ROUTE IN REVERSE UP TO EMPIRE ROAD, RIGHT INTO CLAREDON PLACE, RIGHT INTO CLAIM STREET, RIGHT INTO PLEIN STREETINTO JACK MINCER TAXI RANK

7.1.1.3. JOHANNESBURG PARK CENTRAL TAXI RANK/JACK MINCER (Origin), BRYANSTON TEMPORARY ALLOCATED TAXI RANK (Destination) - GPCOJATA0317(1001KS1001L000051461)FROM JOHANNESBURG PARK CENTRAL TAXI RANK, TURN LEFT INTO TWIST STREET, INTO EMPIRE ROAD, RIGHT INTO JAN SMUTS AVENUE, RIGHT INTO WILLIAM NICOL HIGHWAY, INTO BRYANSTON SHOPPING CENTRE TEMPORARY ALLOCATED TAXI RANK AT CORNER HOBART ROAD AND WILLIAM NICOL HIGHWAY.

RETURN: INTO WILLIAM NICOL, VIA SILOWNS BACK INT WILLIAM NICOL, INTO JAN SMUTS, LEFT INTO EMPIRE, RIGHT INTO CLAIM STREET, AND RIGHT INTO PLEIN STREET INTO PARK CENTRAL.

- 7.1.1.4. JOHANNESBURG PARK CENTRAL TAXI RANK/JACK MINCER (Origin), MIDRAND MAIN TAXI RANK @ HALFWAY HOUSE (Destination) - GPCOJATA0339(1001KS1001KN00051463)FROM JOHANNESBURG PARK CENTRAL TAXI RANK/ JACK MINCER IN NOORD STREET INTO TWIST STREET, INTO CLARENDON PLACE, INTO LOUIS BOTHA AVENUE. INTO HOUGHTON DRIVE, INTO N1 NORTH. RIGHT MALBORO DRIVE, LEFT INTO MAIN PRETORIA ROAD VIA KELVIN, RIGHT INTO GIBSON DRIVE, INTO BUCCLEUCH SHOPPING CENTRE, BACK INTO MAIN PRETORIA ROAD, RIGHT INTO WOODMEAD DRIVE, RIGHT INTO WOODMEAD SHOPPING CENTRE (OFF-LOAD & PICK-UP PASSENGERS), BACK INTO WOODMEAD DRIVE, TURN RIGHT INTO R564, WOODMEAD NORTH, TURN LEFT INTO MAIN PRETORIA ROAD, TURN LEFT INTO ALLANDALE DRIVE, TURN RIGHT INTO BEKKER STREET, INTO WATERFALL PARK (OFF-LOAD & PICK-UP PASSENGERS), PROCEED INTO VORNA VALLEY SHOPPING CENTRE, BACK INTO LEVER ROAD, PROCEED TO HALFWAY SHOPPING CENTRE, BACK TO LEVER ROAD, INTO MIDWAY SHOPPING CENTRE, PROCEED TO SUPER SPAR SHOPPING CENTRE, PROCEED TO CARLSWALD SURBURB, BACK INTO LEVER ROAD, PROCEED TO MIDWAY SHOPPING CENTRE, PROCEED INTO VODA WORLD, THEN PROCEED TO NOORDWYK SHOPPING CENTRE, BACK INTO LEVER ROAD, INTO LE ROUX AVE, VIA CENETARY CENTRE, INTO GRAND CENTRAL (OFF-LOAD & PICK UP PASSENGERS), BACK INTO RICHARDS AVENUE, VIA GALLAGER ESTATE, TURN INTO MAIN PRETORIA ROAD, INTO HALFWAY HOUSE TAXI RANK, TURN RIGHT INTO MAIN PRETORIA ROAD VIA CROWTHRONE, BACK INTO MAIN PRETORIA ROAD, INTO COOPERATE PARK INDUSTRY, BACK TO PRETORIA ROAD INTO COOPERATES PARK NORTH, TURN RIGHT INTO SAMRAND PARK, TURN LEFT INTO OLIEVENHOUTBOSCH VIA KOSMOSDAL INDUSTRY (PICK UP & OFF-LOAD), INTO SAMRAND INDUSTRIAL AREA, BACK WITH THE SAME ROUTE TO JOHANNESBURG IN REVERSE.
- 7.1.1.5. JOHANNESBURG PARK CENTRAL TAXI RANK/JACK MINCER (Origin), NORWOOD BUS AND TAXI TERMINAL AT ATHOL AND HAMLIN STREET (Destination) - GPCOJATA0321(1001KS1001L300051464)FROM JOHANNESBURG PARK CENTRAL TAXI RANK/ JACK MINCER TAXI RANK, LEFT INTO TWIST STREET, INTO CLAREDON PLACE, LOUIS BOTHA, TURN LEFT INTO OSBORN DRIVE, TURN RIGHT INTO GRANT AVENUE, PROCEED INTO 6TH AVENUE, TURN RIGHT INTO NORWOOD SHOPPING CENTRE, BACK INTO 6TH AVENUE, TURN RIGHT INTO HAMLIN EXTENSION, TURN INTO BUS AND TAXI TERMINAL AT ATHOL ROAD, BACK INTO HAMLIN STREET, TURN RIGHT INTO SCOTTS STREET (OFF-LOAD & PICK UP PASSENGERS), BACK INTO HAMLIN STREET, INTO BUS & TAXI TERMINAL AND RETURN VIA THE SAME ROUTE IN REVERSE.

7.1.1.6. JOHANNESBURG PARK CENTRAL TAXI RANK/JACK MINCER (Origin), FOURWAYS SHOPPING CENTRE MAIN TAXI RANK (Destination) - GPCOJATA0338(1001KS1001LE00051466)FROM JOHANNESBURG PARK CENTRAL TAXI RANK/ JACK MINCER, TURN LEFT INTO TWIST STREET, TURN RIGHT INTO CLAREDON PLACE, PROCEED TO LOUIS BOTHA AVENUE, TURN LEFT INTO HOUGHTON DRIVE, PROCEED TO JOE SLOVO DRIVE, INTO N1 NORTH, PROCEED TO BEN SCHOEMAN INTO ROODEPOORT HIGHWAY, TURN LEFT R511 WILLIAM NICOL DRIVE, TURN SLOWNS SHOPPING CENTER, BACK INTO WILLIAM NICOL, LEFT INTO KING FISCHER STREET, INTO DOUGLASDALE SHOPPING CENTRE, BACK INTO WILLIAM NICOL, TURN RIGHT INTO MONTE CASINO BULARVARD, INTO TAXI RANK AT MONTE CASINO (OFF-LOADING & PICK UP PASSENGERS), TURN LEFT INTO WITTENKOPEN ROAD, RIGHT INTO PINELOPE STREET, INTO FOURWAYS CROSSING SHOPPING CENTRE, LEFT INTO WILLIAM NICOL, INTO GRAIGAVON STREET, INTO FOURWAY SHOPPING CENTRE (OFF-LOADING PASSENGERS), PROCEED TO ROOS STREET, TURN RIGHT INTO URANIUM STREET, RIGHT INTO LONEHILL BULAVARD INTO LONHILLE SHOPPING CENTRE, INTO TAXI LOADING BAY,

RETURN JOURNEY:

TURN RIGHT INTO LONEHILLE BOULEVARD, TURN LEFT INTO MAIN ROAD LEFT INTO ZINNIA ROAD INTO CASTLE KAYALAMI. BACK INTO MAIN ROAD. TURN RIGHT INTO WITKOPPEN ROAD, RIGHT INTO WILLIAM NICOL, AND LEFT INTO GRAIGAVON INTO FOURWAYS TAXI RANK. BACK TO JOHANNESBURG USING THE SAME ROUTE.

- 7.1.1.7. JOHANNESBURG PARK CENTRAL TAXI RANK/JACK MINCER (Origin), SANDTON MAIN TAXI RANK @ 5TH STREET (Destination) - GPCOJATA0328(1001KS1001KU00051467)FROM JOHANNESBURG PARK CENTRAL TAXI RANK/ JACK MINCER, TURN LEFT INTO TWIST, TURN RIGHT INTO CLARENDEN PLACE, PROCEED TO LOUIS BOTHA AVENUE, LEFT INTO HOUGHTON DRIVE INTO JOE SLOVO DRIVE, TURN RIGHT INTO NEWTON ROAD, TURN LEFT WEST STREET, PROCEED STRAIGHT INTO CENTRAL STREET. TURN RIGHT INTO PRETORIA STREET VIA OAKLANDS, LEFT INTO KRUGER STREET, TURN LEFT INTO ATHOL OAKLANDS ROADS VIA BERNAM, TURN LEFT INTO CENTRAL AVENUE, TURN RIGHT INTO RIVONIA ROAD. LEFT INTO SANDTON TAXI RANK, BACK INTO RIVONIA ROAD, TURN LEFT INTO GRAYSTON DRIVE, TURN RIGHT INTO 11TH STREET IN BENMORE. VIA PARKMORE BUS AND TAXI TERMINAL, PROCEED TO PARKMORE GARDERNS, TURN RIGHT INTO OLYMPIA AVENUE, PROCEED INTO COLERAINE DRIVE TURN LEFT INTO BALLYCLARE DRIVE, RIGHT INTO RIVER CLUB SHOPPING CETRE, LFET INTO COLERAINE DRIVE, TURN LEFT INTO SUMMIT DRIVE INTO RIVERSIDE SHOPING CENTRE, BACK INTO BRYNSTON DRIVE, BACK INTO SUMMIT DRIVE VIA MORNING SHOPPING CENTRE, PROCEED TO MORNING SIDE MANOR, BACK INTO RIVONIA ROAD, RIGHT INTO RIVONIA BOULERVARD, LEFT INTO 12TH STREET, PETER VALE BACK INTO RIVONIA ROAD, LEFT INTO WITKOPEN, R564, LEFT INTO CAMBRIDGE BUSINESS PARK, INTO CAMBRIDGE ROAD INTO PETER VALE, TURN RIGHT INTO PAULSHOF PROCEED TO UMHLANGA AVENUE, LEFT INTO WITKOPEN ROAD(R564), LEFT INTO RIVONIA ROAD, PROCEED TO LEEUKOP GOLF COURSE.RETURN TO LEEUKOP ROAD INTO THE SHOPPING CENTER, INTO RIVONIA ROAD, LEFT INTO WITKOPEN, LEFT INTO NANYUKI ROAD INT SUNNINGHILL BUSINNES PARK, BACK INTO NANYUKI ROAD INTO BOLLING AVENUE, INTO GALOR MANOR, RIGHT INTO GALOR MANOR SHOPPING CENTER, BACK INTO BOLLING ROAD, STRAIGHT INTO KRAMER VILLE CBD AREA, PROCEED TO CATHRINE STREET, INTO 5TH STREET TAXI RANK IN SANDTON.
- 7.1.1.8. RANDBURG MALL TAXI RANK @ JAN SMUTS & HENDRICK VERWOERD DRIVE (Origin), JOHANNESBURG PARK CENTRAL TAXI RANK/JACK MINCER (Destination) - GPCOJATA0340(1001L81001KS00051471)FROM RANDBURG MALL TAXI RANK AT JAN SMUTS AND HENDRICK VERWOERD AVENUES, TURN RIGHT INTO JAN SMUTS AVENUE, LEFT INTO WELLS AVENUE, PROCEED INTO MAIN AVENUE, RIGHT INTO 4TH AVENUE, PROCEED INTO 7TH AVENUE, LEFT INTO NEW TOWN AVENUE, VIA KILLARNEY, RIGHT INTO JOE SLOVO DRIVE, PROCEED INTO HOUGHTON DRIVE, RIGHT INTO LOUIS BOTHA AVENUE, TURN LEFT INTO CLAIM STREET, TURN RIGHT INTO PLEIN STREET INTO JACK MINCER/PARK CENTRAL TAXI RANK.

RETURN JOURNEY: LEFT INTO TWIST STREET, RIGHT INTO CLAREDON PLACE, THEN FOLLOW THE ROUTE AS ABOVE.

7.1.1.9. JOHANNESBURG PARK CENTRAL TAXI RANK/JACK MINCER (Origin), RANDBURG MAIN TAXI RANK @ HOMESTEAD ROAD (Destination) - GPCOJATA0325(1001KS1001L700051457)FROM JOHANNESBURG PARK CENTRAL TAXI RANK, LEFT INTO TWIST STREET PROCEED INTO EMPIRE ROAD, RIGHT INTO JAN SMUTS AVENUE, LEFT INTO RANDBURG TAXI RANK (OFF-LOAD), BACK INTO JAN SMUTS, RIGHT INTO HENDRICK VERWOERD DRIVE, LEFT INTO HOMESTEAD TAXI RANK (OFF-LOAD), BACK INTO HENDRICK VERWOERD INTO MAIN ROAD, TURN LEFT INTO WILLIAM NICOL, INTO SLOWNS SHOPPING CENTRE, BACK INTO WILLIAM NICOL, RIGHT INTO PETER PLACE, INTO HOMESTEAD TAXI RANK. RETURN WITH THE SAME ROUTE AS ABOVE 7.1.1.1 JOHANNESBURG PARK CENTRAL TAXI RANK/JACK MINCER (Origin), SANDTON MAIN TAXI RANK @ 5TH STREET (Destination) - GPCOJATA0329(1001KS1001KU00051458)FROM JOHANNESBURG PARK CENTRAL TAXI RANK, LEFT INTO TWIST STREET, RIGHT CLARENDON PLACE, PROCEED TO LOUIS BOTHA, LEFT HOUGHTON DRIVE, PROCEED TO JOE SLOVO DRIVE TURN INTO RIGHT 2ND STREET, LEFT INTO WEST STREET, PROCEED INTO CENTRAL STREET, RIGHT INTO KRUGER STREET, LEFT INTO ATHOL OAKLANDS, VIA BERNAM, LEFT INTO CORLETT DRIVE, RIGHT INTO RUDD, VIA ILLOVO, INTO RIVONIA ROAD, LEFT INTO WITKOPPEN, INTO CAMBRIDGE ROAD IN PETERVALE. BACK TO SANDTON MAIN TAXI RANK AT 5TH STREET AND BACK IN THE SAME ROUTE IN REVERSE.

1) AOGPGP0110575 2) MR MTSHALI 5807255886080 4	3) 25 PINE STREET, DUNDEE, DUNDEE, 3000 ALEXANDRA TAXI ASSOCIATION
4) not available New OL	5) 1 x 15 (Seating)
6)	Gazette Number: GPGWR294(NEW APPL) (30 Jun 2017)

- 7.1.) Proposed List of Routes
- 7.1.1.) Minibus taxi-type service
- 7.1.1.1. JOHANNESBURG PARK CENTRAL TAXI RANK/JACK MINCER (Origin), RANDBURG MAIN TAXI RANK @ HOMESTEAD ROAD (Destination) - GPCOJATA0325(1001KS1001L700051457)FROM JOHANNESBURG PARK CENTRAL TAXI RANK, LEFT INTO TWIST STREET PROCEED INTO EMPIRE ROAD, RIGHT INTO JAN SMUTS AVENUE, LEFT INTO RANDBURG TAXI RANK (OFF-LOAD), BACK INTO JAN SMUTS, RIGHT INTO HENDRICK VERWOERD DRIVE, LEFT INTO HOMESTEAD TAXI RANK (OFF-LOAD), BACK INTO HENDRICK VERWOERD INTO MAIN ROAD, TURN LEFT INTO WILLIAM NICOL, INTO SLOWNS SHOPPING CENTRE, BACK INTO WILLIAM NICOL, RIGHT INTO PETER PLACE, INTO HOMESTEAD TAXI RANK. RETURN WITH THE SAME ROUTE AS ABOVE
- 7.1.1.2. JOHANNESBURG PARK CENTRAL TAXI RANK/JACK MINCER (Origin), SANDTON MAIN TAXI RANK @ 5TH STREET (Destination) - GPCOJATA0329(1001KS1001KU00051458)FROM JOHANNESBURG PARK CENTRAL TAXI RANK, LEFT INTO TWIST STREET, RIGHT CLARENDON PLACE, PROCEED TO LOUIS BOTHA, LEFT HOUGHTON DRIVE, PROCEED TO JOE SLOVO DRIVE TURN INTO RIGHT 2ND STREET, LEFT INTO WEST STREET, PROCEED INTO CENTRAL STREET, RIGHT INTO KRUGER STREET, LEFT INTO ATHOL OAKLANDS, VIA BERNAM, LEFT INTO CORLETT DRIVE, RIGHT INTO RUDD, VIA ILLOVO, INTO RIVONIA ROAD, LEFT INTO WITKOPPEN, INTO CAMBRIDGE ROAD IN PETERVALE. BACK TO SANDTON MAIN TAXI RANK AT 5TH STREET AND BACK IN THE SAME ROUTE IN REVERSE.
- 7.1.1.3. JOHANNESBURG PARK CENTRAL TAXI RANK/JACK MINCER (Origin), WATERFRONT/AVENTURA GOLF MAIN TAXI RANK (Destination) - GPCOJATA0318(1001KS1001L100051460)FROM JOHANNESBURG PARK CENTRAL TAXI RANK, LEFT INTO TWIST, PROCEED TO CLAREDON PLACE, PROCEED TO EMPIRE ROAD, RIGHT INTO JAN SMUTS, LEFT INTO REPUBLIC ROAD, LEFT INTO WATER FRONT SHOPPING CENTRE (AVENTURA GOLF MAIN TAXI RANK).

RETURN: THE SAME ROUTE IN REVERSE UP TO EMPIRE ROAD, RIGHT INTO CLAREDON PLACE, RIGHT INTO CLAIM STREET, RIGHT INTO PLEIN STREETINTO JACK MINCER TAXI RANK

7.1.1.4. JOHANNESBURG PARK CENTRAL TAXI RANK/JACK MINCER (Origin), BRYANSTON TEMPORARY ALLOCATED TAXI RANK (Destination) - GPCOJATA0317(1001KS1001L000051461)FROM JOHANNESBURG PARK CENTRAL TAXI RANK, TURN LEFT INTO TWIST STREET, INTO EMPIRE ROAD, RIGHT INTO JAN SMUTS AVENUE, RIGHT INTO WILLIAM NICOL HIGHWAY, INTO BRYANSTON SHOPPING CENTRE TEMPORARY ALLOCATED TAXI RANK AT CORNER HOBART ROAD AND WILLIAM NICOL HIGHWAY.

RETURN: INTO WILLIAM NICOL, VIA SILOWNS BACK INT WILLIAM NICOL, INTO JAN SMUTS, LEFT INTO EMPIRE, RIGHT INTO CLAIM STREET, AND RIGHT INTO PLEIN STREET INTO PARK CENTRAL.

7.1.1.5. JOHANNESBURG PARK CENTRAL TAXI RANK/JACK MINCER (Origin), SANDTON MAIN TAXI RANK @ 5TH STREET (Destination) - GPCOJATA0328(1001KS1001KU00051467)FROM JOHANNESBURG PARK CENTRAL TAXI RANK/ JACK MINCER, TURN LEFT INTO TWIST, TURN RIGHT INTO CLARENDEN PLACE, PROCEED TO LOUIS BOTHA AVENUE, LEFT INTO HOUGHTON DRIVE INTO JOE SLOVO DRIVE, TURN RIGHT INTO NEWTON ROAD,

TURN LEFT WEST STREET. PROCEED STRAIGHT INTO CENTRAL STREET. TURN RIGHT INTO PRETORIA STREET VIA OAKLANDS, LEFT INTO KRUGER STREET, TURN LEFT INTO ATHOL OAKLANDS ROADS VIA BERNAM, TURN LEFT INTO CENTRAL AVENUE, TURN RIGHT INTO RIVONIA ROAD. LEFT INTO SANDTON TAXI RANK, BACK INTO RIVONIA ROAD, TURN LEFT INTO GRAYSTON DRIVE, TURN RIGHT INTO 11TH STREET IN BENMORE. VIA PARKMORE BUS AND TAXI TERMINAL, PROCEED TO PARKMORE GARDERNS, TURN RIGHT INTO OLYMPIA AVENUE, PROCEED INTO COLERAINE DRIVE TURN LEFT INTO BALLYCLARE DRIVE, RIGHT INTO RIVER CLUB SHOPPING CETRE, LFET INTO COLERAINE DRIVE, TURN LEFT INTO SUMMIT DRIVE INTO RIVERSIDE SHOPING CENTRE, BACK INTO BRYNSTON DRIVE, BACK INTO SUMMIT DRIVE VIA MORNING SHOPPING CENTRE, PROCEED TO MORNING SIDE MANOR, BACK INTO RIVONIA ROAD, RIGHT INTO RIVONIA BOULERVARD, LEFT INTO 12TH STREET, PETER VALE BACK INTO RIVONIA ROAD, LEFT INTO WITKOPEN, R564, LEFT INTO CAMBRIDGE BUSINESS PARK, INTO CAMBRIDGE ROAD INTO PETER VALE, TURN RIGHT INTO PAULSHOF PROCEED TO UMHLANGA AVENUE, LEFT INTO WITKOPEN ROAD(R564), LEFT INTO RIVONIA ROAD, PROCEED TO LEEUKOP GOLF COURSE.RETURN TO LEEUKOP ROAD INTO THE SHOPPING CENTER, INTO RIVONIA ROAD, LEFT INTO WITKOPEN, LEFT INTO NANYUKI ROAD INT SUNNINGHILL BUSINNES PARK, BACK INTO NANYUKI ROAD INTO BOLLING AVENUE, INTO GALOR MANOR, RIGHT INTO GALOR MANOR SHOPPING CENTER, BACK INTO BOLLING ROAD, STRAIGHT INTO KRAMER VILLE CBD AREA, PROCEED TO CATHRINE STREET, INTO 5TH STREET TAXI RANK IN SANDTON.

7.1.1.6. RANDBURG MALL TAXI RANK @ JAN SMUTS & HENDRICK VERWOERD DRIVE (Origin), JOHANNESBURG PARK CENTRAL TAXI RANK/JACK MINCER (Destination) - GPCOJATA0340(1001L81001KS00051471)FROM RANDBURG MALL TAXI RANK AT JAN SMUTS AND HENDRICK VERWOERD AVENUES, TURN RIGHT INTO JAN SMUTS AVENUE, LEFT INTO WELLS AVENUE, PROCEED INTO MAIN AVENUE, RIGHT INTO 4TH AVENUE, PROCEED INTO 7TH AVENUE, LEFT INTO NEW TOWN AVENUE, VIA KILLARNEY, RIGHT INTO JOE SLOVO DRIVE, PROCEED INTO HOUGHTON DRIVE, RIGHT INTO LOUIS BOTHA AVENUE, TURN LEFT INTO CLAIM STREET, TURN RIGHT INTO PLEIN STREET INTO JACK MINCER/PARK CENTRAL TAXI RANK.

RETURN JOURNEY: LEFT INTO TWIST STREET, RIGHT INTO CLAREDON PLACE, THEN FOLLOW THE ROUTE AS ABOVE.

- 7.1.1.7. JOHANNESBURG PARK CENTRAL TAXI RANK/JACK MINCER (Origin), MIDRAND MAIN TAXI RANK @ HALFWAY HOUSE (Destination) - GPCOJATA0339(1001KS1001KN00051463)FROM JOHANNESBURG PARK CENTRAL TAXI RANK/ JACK MINCER IN NOORD STREET INTO TWIST STREET, INTO CLARENDON PLACE, INTO LOUIS BOTHA AVENUE, INTO HOUGHTON DRIVE, INTO N1 NORTH, RIGHT MALBORO DRIVE, LEFT INTO MAIN PRETORIA ROAD VIA KELVIN, RIGHT INTO GIBSON DRIVE, INTO BUCCLEUCH SHOPPING CENTRE, BACK INTO MAIN PRETORIA ROAD, RIGHT INTO WOODMEAD DRIVE, RIGHT INTO WOODMEAD SHOPPING CENTRE (OFF-LOAD & PICK-UP PASSENGERS), BACK INTO WOODMEAD DRIVE, TURN RIGHT INTO R564, WOODMEAD NORTH, TURN LEFT INTO MAIN PRETORIA ROAD, TURN LEFT INTO ALLANDALE DRIVE, TURN RIGHT INTO BEKKER STREET, INTO WATERFALL PARK (OFF-LOAD & PICK-UP PASSENGERS), PROCEED INTO VORNA VALLEY SHOPPING CENTRE, BACK INTO LEVER ROAD, PROCEED TO HALFWAY SHOPPING CENTRE, BACK TO LEVER ROAD, INTO MIDWAY SHOPPING CENTRE, PROCEED TO SUPER SPAR SHOPPING CENTRE, PROCEED TO CARLSWALD SURBURB, BACK INTO LEVER ROAD, PROCEED TO MIDWAY SHOPPING CENTRE, PROCEED INTO VODA WORLD, THEN PROCEED TO NOORDWYK SHOPPING CENTRE, BACK INTO LEVER ROAD, INTO LE ROUX AVE, VIA CENETARY CENTRE, INTO GRAND CENTRAL (OFF-LOAD & PICK UP PASSENGERS), BACK INTO RICHARDS AVENUE, VIA GALLAGER ESTATE, TURN INTO MAIN PRETORIA ROAD, INTO HALFWAY HOUSE TAXI RANK, TURN RIGHT INTO MAIN PRETORIA ROAD VIA CROWTHRONE, BACK INTO MAIN PRETORIA ROAD, INTO COOPERATE PARK INDUSTRY, BACK TO PRETORIA ROAD INTO COOPERATES PARK NORTH, TURN RIGHT INTO SAMRAND PARK, TURN LEFT INTO OLIEVENHOUTBOSCH VIA KOSMOSDAL INDUSTRY (PICK UP & OFF-LOAD), INTO SAMRAND INDUSTRIAL AREA, BACK WITH THE SAME ROUTE TO JOHANNESBURG IN REVERSE.
- 7.1.1.8. JOHANNESBURG PARK CENTRAL TAXI RANK/JACK MINCER (Origin), NORWOOD BUS AND TAXI TERMINAL AT ATHOL AND HAMLIN STREET (Destination) - GPCOJATA0321(1001KS1001L300051464)FROM JOHANNESBURG PARK CENTRAL TAXI RANK/ JACK MINCER TAXI RANK, LEFT INTO TWIST STREET, INTO CLAREDON PLACE, LOUIS BOTHA, TURN LEFT INTO OSBORN DRIVE, TURN RIGHT INTO GRANT AVENUE, PROCEED INTO 6TH AVENUE, TURN RIGHT INTO NORWOOD SHOPPING CENTRE, BACK INTO 6TH AVENUE, TURN RIGHT INTO HAMLIN EXTENSION, TURN INTO BUS AND TAXI TERMINAL AT ATHOL ROAD, BACK INTO HAMLIN STREET, TURN RIGHT INTO SCOTTS STREET (OFF-LOAD & PICK UP PASSENGERS), BACK INTO HAMLIN STREET, INTO BUS & TAXI TERMINAL AND RETURN VIA THE SAME ROUTE IN REVERSE.
- 7.1.1.9. JOHANNESBURG PARK CENTRAL TAXI RANK/JACK MINCER (Origin), FOURWAYS SHOPPING CENTRE MAIN TAXI RANK (Destination) - GPCOJATA0338(1001KS1001LE00051466)FROM JOHANNESBURG PARK CENTRAL TAXI RANK/ JACK MINCER, TURN LEFT INTO TWIST STREET, TURN RIGHT INTO CLAREDON PLACE, PROCEED TO LOUIS BOTHA AVENUE, TURN LEFT INTO HOUGHTON DRIVE, PROCEED TO JOE SLOVO DRIVE, INTO N1 NORTH, PROCEED TO BEN SCHOEMAN INTO ROODEPOORT HIGHWAY, TURN LEFT R511 WILLIAM NICOL DRIVE, TURN SLOWNS SHOPPING CENTER, BACK INTO WILLIAM NICOL, LEFT INTO KING FISCHER STREET, INTO DOUGLASDALE SHOPPING CENTRE, BACK INTO WILLIAM NICOL, TURN RIGHT INTO MONTE CASINO

BULARVARD, INTO TAXI RANK AT MONTE CASINO (OFF-LOADING & PICK UP PASSENGERS), TURN LEFT INTO WITTENKOPEN ROAD, RIGHT INTO PINELOPE STREET, INTO FOURWAYS CROSSING SHOPPING CENTRE, LEFT INTO WILLIAM NICOL, INTO GRAIGAVON STREET, INTO FOURWAY SHOPPING CENTRE (OFF-LOADING PASSENGERS), PROCEED TO ROOS STREET, TURN RIGHT INTO URANIUM STREET, RIGHT INTO LONHILL BULAVARD INTO LONHILLE SHOPPING CENTRE, INTO TAXI LOADING BAY,

RETURN JOURNEY:

TURN RIGHT INTO LONEHILLE BOULEVARD, TURN LEFT INTO MAIN ROAD LEFT INTO ZINNIA ROAD INTO CASTLE KAYALAMI. BACK INTO MAIN ROAD. TURN RIGHT INTO WITKOPPEN ROAD, RIGHT INTO WILLIAM NICOL, AND LEFT INTO GRAIGAVON INTO FOURWAYS TAXI RANK. BACK TO JOHANNESBURG USING THE SAME ROUTE.

7.1.1.1 JOHANNESBURG JACK MINCER TAXI RANK (Origin), QUEENS (Parktown Estate) (Destination) -GPCOJATA0341(1001YI135KIH00058476)FROM JOHANNESBURG PARK CENTRAL / JACK MINCER TAXI RANK, LOAD, TURN RIGHT INTO TWIST STREET, TURN LEFT INTO CLARENDON PLACE, TURN LEFT INTO BOUNDARY ROAD, TURN LEFT INTO RIDGE ROAD, TURN RIGHT INTO YORK STREET, PROCEED INTO JUBILEE STREET, TURN RIGHT INTO QUEENS STREET, PROCEED TO JOHANNESBURG HOSPITAL TAXI RANK, DROP OFF AND LOAD.

RETURN ROUTE FROM JOHANNEBSURG HOSPITAL TAXI RANK, LOAD, TURN LEFT INTO JUBILEE STREET, PROCEED AND TURN LEFT INTO RIDGE ROAD, TURN RIGHT INTO BOUNDARY ROAD, TURN RIGHT INTO WILLIES ROAD, TURN LEFT INTO CLAIM STREET, TURN RIGHT INTO PLEIN STREET, PROCEED INTO JOHANNESBURG PARK CENTRAL TAXI RANK, DROP OFF AND LOAD.

	´7	2) MR MTSHALI 5807255886080	ÁLEXANDRA T	ET, DUNDEE, DUNDEE, 3000 AXI ASSOCIATION
4 6) not available)	New OL	5) 1 x 15 (Seating) Gazette Number:) GPGWR294(NEW APPL) (30 Jun 2017)

- 7.1.) Proposed List of Routes
- 7.1.1.) Minibus taxi-type service
- 7.1.1.1. JOHANNESBURG PARK CENTRAL TAXI RANK/JACK MINCER (Origin), MIDRAND MAIN TAXI RANK @ HALFWAY HOUSE (Destination) - GPCOJATA0339(1001KS1001KN00051463)FROM JOHANNESBURG PARK CENTRAL TAXI RANK/ JACK MINCER IN NOORD STREET INTO TWIST STREET, INTO CLARENDON PLACE, INTO LOUIS BOTHA AVENUE, INTO HOUGHTON DRIVE, INTO N1 NORTH. RIGHT MALBORO DRIVE, LEFT INTO MAIN PRETORIA ROAD VIA KELVIN, RIGHT INTO GIBSON DRIVE, INTO BUCCLEUCH SHOPPING CENTRE, BACK INTO MAIN PRETORIA ROAD, RIGHT INTO WOODMEAD DRIVE, RIGHT INTO WOODMEAD SHOPPING CENTRE (OFF-LOAD & PICK-UP PASSENGERS), BACK INTO WOODMEAD DRIVE, TURN RIGHT INTO R564, WOODMEAD NORTH, TURN LEFT INTO MAIN PRETORIA ROAD, TURN LEFT INTO ALLANDALE DRIVE, TURN RIGHT INTO BEKKER STREET, INTO WATERFALL PARK (OFF-LOAD & PICK-UP PASSENGERS), PROCEED INTO VORNA VALLEY SHOPPING CENTRE, BACK INTO LEVER ROAD, PROCEED TO HALFWAY SHOPPING CENTRE, BACK TO LEVER ROAD, INTO MIDWAY SHOPPING CENTRE, PROCEED TO SUPER SPAR SHOPPING CENTRE, PROCEED TO CARLSWALD SURBURB, BACK INTO LEVER ROAD, PROCEED TO MIDWAY SHOPPING CENTRE, PROCEED INTO VODA WORLD, THEN PROCEED TO NOORDWYK SHOPPING CENTRE, BACK INTO LEVER ROAD, INTO LE ROUX AVE, VIA CENETARY CENTRE, INTO GRAND CENTRAL (OFF-LOAD & PICK UP PASSENGERS), BACK INTO RICHARDS AVENUE, VIA GALLAGER ESTATE, TURN INTO MAIN PRETORIA ROAD, INTO HALFWAY HOUSE TAXI RANK. TURN RIGHT INTO MAIN PRETORIA ROAD VIA CROWTHRONE, BACK INTO MAIN PRETORIA ROAD, INTO COOPERATE PARK INDUSTRY, BACK TO PRETORIA ROAD INTO COOPERATES PARK NORTH, TURN RIGHT INTO SAMRAND PARK, TURN LEFT INTO OLIEVENHOUTBOSCH VIA KOSMOSDAL INDUSTRY (PICK UP & OFF-LOAD), INTO SAMRAND INDUSTRIAL AREA, BACK WITH THE SAME ROUTE TO JOHANNESBURG IN REVERSE.
- 7.1.1.2. JOHANNESBURG PARK CENTRAL TAXI RANK/JACK MINCER (Origin), NORWOOD BUS AND TAXI TERMINAL AT ATHOL AND HAMLIN STREET (Destination) - GPCOJATA0321(1001KS1001L300051464)FROM JOHANNESBURG PARK CENTRAL TAXI RANK/ JACK MINCER TAXI RANK, LEFT INTO TWIST STREET, INTO CLAREDON PLACE, LOUIS BOTHA, TURN LEFT INTO OSBORN DRIVE, TURN RIGHT INTO GRANT AVENUE, PROCEED INTO 6TH AVENUE, TURN RIGHT INTO NORWOOD SHOPPING CENTRE, BACK INTO 6TH AVENUE, TURN RIGHT INTO HAMLIN EXTENSION, TURN INTO BUS AND TAXI TERMINAL AT ATHOL ROAD, BACK INTO HAMLIN STREET, TURN RIGHT INTO SCOTTS STREET (OFF-LOAD & PICK UP PASSENGERS), BACK INTO HAMLIN STREET, INTO BUS & TAXI TERMINAL AND RETURN VIA THE SAME ROUTE IN REVERSE.

7.1.1.3. RANDBURG MALL TAXI RANK @ JAN SMUTS & HENDRICK VERWOERD DRIVE (Origin), JOHANNESBURG PARK CENTRAL TAXI RANK/JACK MINCER (Destination) - GPCOJATA0340(1001L81001KS00051471)FROM RANDBURG MALL TAXI RANK AT JAN SMUTS AND HENDRICK VERWOERD AVENUES, TURN RIGHT INTO JAN SMUTS AVENUE, LEFT INTO WELLS AVENUE, PROCEED INTO MAIN AVENUE, RIGHT INTO 4TH AVENUE, PROCEED INTO 7TH AVENUE, LEFT INTO NEW TOWN AVENUE, VIA KILLARNEY, RIGHT INTO JOE SLOVO DRIVE, PROCEED INTO HOUGHTON DRIVE, RIGHT INTO LOUIS BOTHA AVENUE, TURN LEFT INTO CLAIM STREET, TURN RIGHT INTO PLEIN STREET INTO JACK MINCER/PARK CENTRAL TAXI RANK.

RETURN JOURNEY: LEFT INTO TWIST STREET, RIGHT INTO CLAREDON PLACE, THEN FOLLOW THE ROUTE AS ABOVE.

7.1.1.4. JOHANNESBURG PARK CENTRAL TAXI RANK/JACK MINCER (Origin), FOURWAYS SHOPPING CENTRE MAIN TAXI RANK (Destination) - GPCOJATA0338(1001KS1001LE00051466)FROM JOHANNESBURG PARK CENTRAL TAXI RANK/ JACK MINCER, TURN LEFT INTO TWIST STREET, TURN RIGHT INTO CLAREDON PLACE, PROCEED TO LOUIS BOTHA AVENUE, TURN LEFT INTO HOUGHTON DRIVE, PROCEED TO JOE SLOVO DRIVE, INTO N1 NORTH , PROCEED TO BEN SCHOEMAN INTO ROODEPOORT HIGHWAY, TURN LEFT R511 WILLIAM NICOL DRIVE, TURN SLOWNS SHOPPING CENTER, BACK INTO WILLIAM NICOL, LEFT INTO KING FISCHER STREET, INTO DOUGLASDALE SHOPPING CENTRE, BACK INTO WILLIAM NICOL, TURN RIGHT INTO MONTE CASINO BULARVARD, INTO TAXI RANK AT MONTE CASINO (OFF-LOADING & PICK UP PASSENGERS), TURN LEFT INTO WITTENKOPEN ROAD, RIGHT INTO PINELOPE STREET, INTO FOURWAYS CROSSING SHOPPING CENTRE, LEFT INTO WILLIAM NICOL, INTO GRAIGAVON STREET, INTO FOURWAY SHOPPING CENTRE (OFF-LOADING PASSENGERS), PROCEED TO ROOS STREET, TURN RIGHT INTO URANIUM STREET, RIGHT INTO LONEHILL BULAVARD INTO LONHILLE SHOPPING CENTRE, INTO TAXI LOADING BAY,

RETURN JOURNEY:

TURN RIGHT INTO LONEHILLE BOULEVARD, TURN LEFT INTO MAIN ROAD LEFT INTO ZINNIA ROAD INTO CASTLE KAYALAMI. BACK INTO MAIN ROAD. TURN RIGHT INTO WITKOPPEN ROAD, RIGHT INTO WILLIAM NICOL, AND LEFT INTO GRAIGAVON INTO FOURWAYS TAXI RANK. BACK TO JOHANNESBURG USING THE SAME ROUTE.

- 7.1.1.5. JOHANNESBURG PARK CENTRAL TAXI RANK/JACK MINCER (Origin), SANDTON MAIN TAXI RANK @ 5TH STREET (Destination) - GPCOJATA0328(1001KS1001KU00051467) FROM JOHANNESBURG PARK CENTRAL TAXI RANK/ JACK MINCER, TURN LEFT INTO TWIST, TURN RIGHT INTO CLARENDEN PLACE, PROCEED TO LOUIS BOTHA AVENUE, LEFT INTO HOUGHTON DRIVE INTO JOE SLOVO DRIVE, TURN RIGHT INTO NEWTON ROAD, TURN LEFT WEST STREET, PROCEED STRAIGHT INTO CENTRAL STREET. TURN RIGHT INTO PRETORIA STREET VIA OAKLANDS, LEFT INTO KRUGER STREET, TURN LEFT INTO ATHOL OAKLANDS ROADS VIA BERNAM, TURN LEFT INTO CENTRAL AVENUE, TURN RIGHT INTO RIVONIA ROAD. LEFT INTO SANDTON TAXI RANK, BACK INTO RIVONIA ROAD, TURN LEFT INTO GRAYSTON DRIVE, TURN RIGHT INTO 11TH STREET IN BENMORE. VIA PARKMORE BUS AND TAXI TERMINAL , PROCEED TO PARKMORE GARDERNS, TURN RIGHT INTO OLYMPIA AVENUE, PROCEED INTO COLERAINE DRIVE TURN LEFT INTO BALLYCLARE DRIVE, RIGHT INTO RIVER CLUB SHOPPING CETRE, LFET INTO COLERAINE DRIVE, TURN LEFT INTO SUMMIT DRIVE INTO RIVERSIDE SHOPING CENTRE, BACK INTO BRYNSTON DRIVE, BACK INTO SUMMIT DRIVE VIA MORNING SHOPPING CENTRE, PROCEED TO MORNING SIDE MANOR, BACK INTO RIVONIA ROAD, RIGHT INTO RIVONIA BOULERVARD, LEFT INTO 12TH STREET, PETER VALE BACK INTO RIVONIA ROAD, LEFT INTO WITKOPEN, R564, LEFT INTO CAMBRIDGE BUSINESS PARK, INTO CAMBRIDGE ROAD INTO PETER VALE, TURN RIGHT INTO PAULSHOF PROCEED TO UMHLANGA AVENUE, LEFT INTO WITKOPEN ROAD(R564), LEFT INTO RIVONIA ROAD, PROCEED TO LEEUKOP GOLF COURSE RETURN TO LEEUKOP ROAD INTO THE SHOPPING CENTER. INTO RIVONIA ROAD, LEFT INTO WITKOPEN, LEFT INTO NANYUKI ROAD INT SUNNINGHILL BUSINNES PARK, BACK INTO NANYUKI ROAD INTO BOLLING AVENUE, INTO GALOR MANOR, RIGHT INTO GALOR MANOR SHOPPING CENTER, BACK INTO BOLLING ROAD, STRAIGHT INTO KRAMER VILLE CBD AREA, PROCEED TO CATHRINE STREET, INTO 5TH STREET TAXI RANK IN SANDTON.
- 7.1.1.6. JOHANNESBURG PARK CENTRAL TAXI RANK/JACK MINCER (Origin), BRYANSTON TEMPORARY ALLOCATED TAXI RANK (Destination) - GPCOJATA0317(1001KS1001L000051461)FROM JOHANNESBURG PARK CENTRAL TAXI RANK, TURN LEFT INTO TWIST STREET, INTO EMPIRE ROAD, RIGHT INTO JAN SMUTS AVENUE, RIGHT INTO WILLIAM NICOL HIGHWAY, INTO BRYANSTON SHOPPING CENTRE TEMPORARY ALLOCATED TAXI RANK AT CORNER HOBART ROAD AND WILLIAM NICOL HIGHWAY.

RETURN: INTO WILLIAM NICOL, VIA SILOWNS BACK INT WILLIAM NICOL, INTO JAN SMUTS, LEFT INTO EMPIRE, RIGHT INTO CLAIM STREET, AND RIGHT INTO PLEIN STREET INTO PARK CENTRAL.

7.1.1.7. JOHANNESBURG PARK CENTRAL TAXI RANK/JACK MINCER (Origin), WATERFRONT/AVENTURA GOLF MAIN TAXI RANK (Destination) - GPCOJATA0318(1001KS1001L100051460)FROM JOHANNESBURG PARK CENTRAL TAXI RANK, LEFT INTO TWIST, PROCEED TO CLAREDON PLACE, PROCEED TO EMPIRE ROAD, RIGHT INTO JAN SMUTS, LEFT INTO REPUBLIC ROAD, LEFT INTO WATER FRONT SHOPPING CENTRE (AVENTURA GOLF MAIN TAXI RANK).

RETURN: THE SAME ROUTE IN REVERSE UP TO EMPIRE ROAD, RIGHT INTO CLAREDON PLACE, RIGHT INTO CLAIM STREET, RIGHT INTO PLEIN STREETINTO JACK MINCER TAXI RANK

- 7.1.1.8. JOHANNESBURG PARK CENTRAL TAXI RANK/JACK MINCER (Origin), RANDBURG MAIN TAXI RANK @ HOMESTEAD ROAD (Destination) - GPCOJATA0325(1001KS1001L700051457)FROM JOHANNESBURG PARK CENTRAL TAXI RANK, LEFT INTO TWIST STREET PROCEED INTO EMPIRE ROAD, RIGHT INTO JAN SMUTS AVENUE, LEFT INTO RANDBURG TAXI RANK (OFF-LOAD), BACK INTO JAN SMUTS, RIGHT INTO HENDRICK VERWOERD DRIVE, LEFT INTO HOMESTEAD TAXI RANK (OFF-LOAD), BACK INTO HENDRICK VERWOERD INTO MAIN ROAD, TURN LEFT INTO WILLIAM NICOL, INTO SLOWNS SHOPPING CENTRE, BACK INTO WILLIAM NICOL, RIGHT INTO PETER PLACE, INTO HOMESTEAD TAXI RANK. RETURN WITH THE SAME ROUTE AS ABOVE
- 7.1.1.9. JOHANNESBURG PARK CENTRAL TAXI RANK/JACK MINCER (Origin), SANDTON MAIN TAXI RANK @ 5TH STREET (Destination) - GPCOJATA0329(1001KS1001KU00051458)FROM JOHANNESBURG PARK CENTRAL TAXI RANK, LEFT INTO TWIST STREET, RIGHT CLARENDON PLACE, PROCEED TO LOUIS BOTHA, LEFT HOUGHTON DRIVE, PROCEED TO JOE SLOVO DRIVE TURN INTO RIGHT 2ND STREET, LEFT INTO WEST STREET, PROCEED INTO CENTRAL STREET, RIGHT INTO KRUGER STREET, LEFT INTO ATHOL OAKLANDS, VIA BERNAM, LEFT INTO CORLETT DRIVE, RIGHT INTO RUDD, VIA ILLOVO, INTO RIVONIA ROAD, LEFT INTO WITKOPPEN, INTO CAMBRIDGE ROAD IN PETERVALE. BACK TO SANDTON MAIN TAXI RANK AT 5TH STREET AND BACK IN THE SAME ROUTE IN REVERSE.
- 7.1.1.1 JOHANNESBURG JACK MINCER TAXI RANK (Origin), QUEENS (Parktown Estate) (Destination) -GPCOJATA0341(1001YI135KIH00058476)FROM JOHANNESBURG PARK CENTRAL / JACK MINCER TAXI RANK, LOAD, TURN RIGHT INTO TWIST STREET, TURN LEFT INTO CLARENDON PLACE, TURN LEFT INTO BOUNDARY ROAD, TURN LEFT INTO RIDGE ROAD, TURN RIGHT INTO YORK STREET, PROCEED INTO JUBILEE STREET, TURN RIGHT INTO QUEENS STREET, PROCEED TO JOHANNESBURG HOSPITAL TAXI RANK, DROP OFF AND LOAD.

RETURN ROUTE FROM JOHANNEBSURG HOSPITAL TAXI RANK, LOAD, TURN LEFT INTO JUBILEE STREET, PROCEED AND TURN LEFT INTO RIDGE ROAD, TURN RIGHT INTO BOUNDARY ROAD, TURN RIGHT INTO WILLIES ROAD, TURN LEFT INTO CLAIM STREET, TURN RIGHT INTO PLEIN STREET, PROCEED INTO JOHANNESBURG PARK CENTRAL TAXI RANK, DROP OFF AND LOAD.

1) AOGPGP0110641 2) ZM MAVUSO 6411225596082	3) 469 MEHLOMAKHULU DRIVE, DUBE VILLAGE,
1	SOWETO, 1804 ALEXANDRA TAXI ASSOCIATION
4) not available New OL6)	5) 1 x 11 (Seating) Gazette Number: GPGWR294(NEW APPL) (30 Jun 2017)

- 7.1.) Proposed List of Routes
- 7.1.1.) Minibus taxi-type service
- 7.1.1.1. JOHANNESBURG PARK CENTRAL TAXI RANK/JACK MINCER (Origin), RANDBURG MAIN TAXI RANK @ HOMESTEAD ROAD (Destination) - GPCOJATA0325(1001KS1001L700051457)FROM JOHANNESBURG PARK CENTRAL TAXI RANK, LEFT INTO TWIST STREET PROCEED INTO EMPIRE ROAD, RIGHT INTO JAN SMUTS AVENUE, LEFT INTO RANDBURG TAXI RANK (OFF-LOAD), BACK INTO JAN SMUTS, RIGHT INTO HENDRICK VERWOERD DRIVE, LEFT INTO HOMESTEAD TAXI RANK (OFF-LOAD), BACK INTO HENDRICK VERWOERD INTO MAIN ROAD, TURN LEFT INTO WILLIAM NICOL, INTO SLOWNS SHOPPING CENTRE, BACK INTO WILLIAM NICOL, RIGHT INTO PETER PLACE, INTO HOMESTEAD TAXI RANK. RETURN WITH THE SAME ROUTE AS ABOVE
- 7.1.1.2. JOHANNESBURG PARK CENTRAL TAXI RANK/JACK MINCER (Origin), SANDTON MAIN TAXI RANK @ 5TH STREET (Destination) - GPCOJATA0329(1001KS1001KU00051458)FROM JOHANNESBURG PARK CENTRAL TAXI

RANK, LEFT INTO TWIST STREET, RIGHT CLARENDON PLACE, PROCEED TO LOUIS BOTHA, LEFT HOUGHTON DRIVE, PROCEED TO JOE SLOVO DRIVE TURN INTO RIGHT 2ND STREET, LEFT INTO WEST STREET, PROCEED INTO CENTRAL STREET, RIGHT INTO KRUGER STREET, LEFT INTO ATHOL OAKLANDS, VIA BERNAM, LEFT INTO CORLETT DRIVE, RIGHT INTO RUDD, VIA ILLOVO, INTO RIVONIA ROAD, LEFT INTO WITKOPPEN, INTO CAMBRIDGE ROAD IN PETERVALE. BACK TO SANDTON MAIN TAXI RANK AT 5TH STREET AND BACK IN THE SAME ROUTE IN REVERSE.

- 7.1.1.3. MIDRAND MAIN TAXI RANK @ HALFWAY HOUSE (Origin), CENTURION TAXI RANK (Destination) -GPCOJATA0305(1001KN1001KT10051455)FROM HALFWAY TAXI RANK, RIGHT INTO OLD PRETORIA MAIN ROAD , RIGHT INTO BRAKFONTEIN ROAD, BACK INTO OLD JOHANNESBURG ROAD (R101), RIGHT INTO ROOIHUISKRAAL AVENUE INTO SHOPPING CENTRE , BACK INTO OLD JOHANNESBURG ROAD, RIGHT INTO SAREL BAARD STREET (M25), DROP OFF AND PICK UP AT VICKI DRIVE (CICULAR), BACK INTO SAREL STREET (M25), RIGHT INTO OLD JOHANNESBURG ROAD (R101), RIGHT INTO LENCHEN-AVENUE, PROCCED INTO LENCHEN-AVENUE NORTH, PROCEED INTO SUID STREET, LEFT INTO THE BUS AND TAXI TERMINAL IN CENTURION AND RETURN VIA THE SAME ROUTE IN REVERSE.
- 7.1.1.4. MIDRAND MAIN TAXI RANK @ HALFWAY HOUSE (Origin), BELLE OMBRE BUS AND TAXI TERMINUS (Destination) -GPCOJATA0307(1001KN1001KK10051469)FROM MIDRAND MAIN TAXI RANK, TURN RIGHT INTO MAIN STREET, TURN RIGHT INTO PRETORIA MAIN ROAD, TURN RIGHT INTO BRAKFONTEIN ROAD, PROCEED TO HIGHVELD CBD AREA, BACK INTO OLD JOHANNESBURG ROAD, TURN RIGHT INTO ROOIHUISKRAAL INTO THE SHOPPING COMPLEX, BACK INTO OLD JOHANNESBURG ROAD, VIA VALHALLA, PROCEED TO VOORTREKKER HOOGTE, INTO POTGIETER STREET, INTO BELLE OMBRE TAXI AND BUS TERMINALS. RETURN JOURNEY INTO SCHUBART STREET INTO THE SAME ROUTE DESCRIBED ABOVE.
- 7.1.1.5. JOHANNESBURG PARK CENTRAL TAXI RANK/JACK MINCER (Origin), SANDTON MAIN TAXI RANK @ 5TH STREET (Destination) - GPCOJATA0328(1001KS1001KU00051467)FROM JOHANNESBURG PARK CENTRAL TAXI RANK/ JACK MINCER, TURN LEFT INTO TWIST, TURN RIGHT INTO CLARENDEN PLACE, PROCEED TO LOUIS BOTHA AVENUE, LEFT INTO HOUGHTON DRIVE INTO JOE SLOVO DRIVE, TURN RIGHT INTO NEWTON ROAD, TURN LEFT WEST STREET, PROCEED STRAIGHT INTO CENTRAL STREET. TURN RIGHT INTO PRETORIA STREET VIA OAKLANDS, LEFT INTO KRUGER STREET, TURN LEFT INTO ATHOL OAKLANDS ROADS VIA BERNAM, TURN LEFT INTO CENTRAL AVENUE, TURN RIGHT INTO RIVONIA ROAD. LEFT INTO SANDTON TAXI RANK, BACK INTO RIVONIA ROAD, TURN LEFT INTO GRAYSTON DRIVE, TURN RIGHT INTO 11TH STREET IN BENMORE. VIA PARKMORE BUS AND TAXI TERMINAL, PROCEED TO PARKMORE GARDERNS, TURN RIGHT INTO OLYMPIA AVENUE, PROCEED INTO COLERAINE DRIVE TURN LEFT INTO BALLYCLARE DRIVE, RIGHT INTO RIVER CLUB SHOPPING CETRE, LFET INTO COLERAINE DRIVE, TURN LEFT INTO SUMMIT DRIVE INTO RIVERSIDE SHOPING CENTRE, BACK INTO BRYNSTON DRIVE, BACK INTO SUMMIT DRIVE VIA MORNING SHOPPING CENTRE, PROCEED TO MORNING SIDE MANOR, BACK INTO RIVONIA ROAD, RIGHT INTO RIVONIA BOULERVARD, LEFT INTO 12TH STREET, PETER VALE BACK INTO RIVONIA ROAD, LEFT INTO WITKOPEN, R564, LEFT INTO CAMBRIDGE BUSINESS PARK, INTO CAMBRIDGE ROAD INTO PETER VALE, TURN RIGHT INTO PAULSHOF PROCEED TO UMHLANGA AVENUE, LEFT INTO WITKOPEN ROAD(R564), LEFT INTO RIVONIA ROAD, PROCEED TO LEEUKOP GOLF COURSE RETURN TO LEEUKOP ROAD INTO THE SHOPPING CENTER. INTO RIVONIA ROAD, LEFT INTO WITKOPEN, LEFT INTO NANYUKI ROAD INT SUNNINGHILL BUSINNES PARK, BACK INTO NANYUKI ROAD INTO BOLLING AVENUE, INTO GALOR MANOR, RIGHT INTO GALOR MANOR SHOPPING CENTER, BACK INTO BOLLING ROAD, STRAIGHT INTO KRAMER VILLE CBD AREA, PROCEED TO CATHRINE STREET, INTO 5TH STREET TAXI RANK IN SANDTON.
- 7.1.1.6. JOHANNESBURG PARK CENTRAL TAXI RANK/JACK MINCER (Origin), MIDRAND MAIN TAXI RANK @ HALFWAY HOUSE (Destination) - GPCOJATA0339(1001KS1001KN00051463)FROM JOHANNESBURG PARK CENTRAL TAXI RANK/ JACK MINCER IN NOORD STREET INTO TWIST STREET, INTO CLARENDON PLACE, INTO LOUIS BOTHA AVENUE, INTO HOUGHTON DRIVE, INTO N1 NORTH. RIGHT MALBORO DRIVE, LEFT INTO MAIN PRETORIA ROAD VIA KELVIN, RIGHT INTO GIBSON DRIVE, INTO BUCCLEUCH SHOPPING CENTRE, BACK INTO MAIN PRETORIA ROAD, RIGHT INTO WOODMEAD DRIVE, RIGHT INTO WOODMEAD SHOPPING CENTRE (OFF-LOAD & PICK-UP PASSENGERS), BACK INTO WOODMEAD DRIVE, TURN RIGHT INTO R564, WOODMEAD NORTH, TURN LEFT INTO MAIN PRETORIA ROAD, TURN LEFT INTO ALLANDALE DRIVE, TURN RIGHT INTO BEKKER STREET, INTO WATERFALL PARK (OFF-LOAD & PICK-UP PASSENGERS), PROCEED INTO VORNA VALLEY SHOPPING CENTRE, BACK INTO LEVER ROAD, PROCEED TO HALFWAY SHOPPING CENTRE, BACK TO LEVER ROAD, INTO MIDWAY SHOPPING CENTRE, PROCEED TO SUPER SPAR SHOPPING CENTRE, PROCEED TO CARLSWALD SURBURB, BACK INTO LEVER ROAD, PROCEED TO MIDWAY SHOPPING CENTRE, PROCEED INTO VODA WORLD, THEN PROCEED TO NOORDWYK SHOPPING CENTRE, BACK INTO LEVER ROAD, INTO LE ROUX AVE VIA CENETARY CENTRE, INTO GRAND CENTRAL (OFF-LOAD & PICK UP PASSENGERS), BACK INTO RICHARDS AVENUE, VIA GALLAGER ESTATE, TURN INTO MAIN PRETORIA ROAD, INTO HALFWAY HOUSE TAXI RANK. TURN RIGHT INTO MAIN PRETORIA ROAD VIA CROWTHRONE, BACK INTO MAIN PRETORIA ROAD, INTO COOPERATE PARK INDUSTRY, BACK TO PRETORIA ROAD INTO COOPERATES PARK NORTH, TURN RIGHT

INTO SAMRAND PARK, TURN LEFT INTO OLIEVENHOUTBOSCH VIA KOSMOSDAL INDUSTRY (PICK UP & OFF-LOAD), INTO SAMRAND INDUSTRIAL AREA, BACK WITH THE SAME ROUTE TO JOHANNESBURG IN REVERSE.

- 7.1.1.7. JOHANNESBURG PARK CENTRAL TAXI RANK/JACK MINCER (Origin), NORWOOD BUS AND TAXI TERMINAL AT ATHOL AND HAMLIN STREET (Destination) - GPCOJATA0321(1001KS1001L300051464)FROM JOHANNESBURG PARK CENTRAL TAXI RANK/ JACK MINCER TAXI RANK, LEFT INTO TWIST STREET, INTO CLAREDON PLACE, LOUIS BOTHA, TURN LEFT INTO OSBORN DRIVE, TURN RIGHT INTO GRANT AVENUE, PROCEED INTO 6TH AVENUE, TURN RIGHT INTO NORWOOD SHOPPING CENTRE, BACK INTO 6TH AVENUE, TURN RIGHT INTO HAMLIN EXTENSION, TURN INTO BUS AND TAXI TERMINAL AT ATHOL ROAD, BACK INTO HAMLIN STREET, TURN RIGHT INTO SCOTTS STREET (OFF-LOAD & PICK UP PASSENGERS), BACK INTO HAMLIN STREET, INTO BUS & TAXI TERMINAL AND RETURN VIA THE SAME ROUTE IN REVERSE.
- 7.1.1.8. JOHANNESBURG PARK CENTRAL TAXI RANK/JACK MINCER (Origin), MODDERFONTEIN BUS AND TAXI TERMINUS (Destination) - GPCOJATA0322(1001KS1001L400051465)FROM JOHANNESBURG PARK CENTRAL TAXI RANK/ JACK MINCER, TURN LEFT INTO TWIST STREET AND TURN RIGHT INTO CLARENDON PLACE JOINING LOUIS BOTHA AVENUE. PROCEEDING TO ORANGE GROVE AND RIGHT INTO DUNNATOR STREET, LEFT INTO HATHORN STREET STRAIGHT INTO GEORGE AVENUE AND RIGHT INTO CLUB STREET, RIGHT INTO 8TH AVENUE, RIGHT INTO 4TH STREET, TURN LEFT INTO VAN RIEBEECK IN EDENVALE AND PROCEED WITH VAN RIEBEECK STREET, TURN RIGHT INTO GREENSTONE SHOPPING CENTRE, BACK INTO EDENVALE ROAD THEN PROCEED LONGMEADOW BUSSINESS PARK (OFF-LOAD AND LOAD PASSENGERS AT EAST CIRCLE), TURN LEFT INTO MODDERFONTEIN ROAD, (R25), CURVE LEFT INTO JOHANNESBURG ROAD, PROCEEDING INTO CANRENARY STREET, LEFT HIGH STREET, LEFT AGAIN INTO BLOEMFONTEIN AVENUE, UP TO MODDERFONTEIN BUS AND TAXI TERMINUS.

RETURN JOURNEY: BACK INTO BLOEFONTEIN AVENUE, INTO GEORGE STREET, RIGHT INTO MODDERFONTEIN ROAD (R25) CIRCLE, INTO FOUNDERS VIEW BUSINESS INDUSTRY, BACK INTO MODDERFONTEIN ROAD (R25) INTO THE SAME ROUTE DESCRIBED ABOVE TO JOHANNESBURG.

7.1.1.9. JOHANNESBURG PARK CENTRAL TAXI RANK/JACK MINCER (Origin), FOURWAYS SHOPPING CENTRE MAIN TAXI RANK (Destination) - GPCOJATA0338(1001KS1001LE00051466)FROM JOHANNESBURG PARK CENTRAL TAXI RANK/ JACK MINCER, TURN LEFT INTO TWIST STREET, TURN RIGHT INTO CLAREDON PLACE, PROCEED TO LOUIS BOTHA AVENUE, TURN LEFT INTO HOUGHTON DRIVE, PROCEED TO JOE SLOVO DRIVE, INTO N1 NORTH, PROCEED TO BEN SCHOEMAN INTO ROODEPOORT HIGHWAY, TURN LEFT R511 WILLIAM NICOL DRIVE, TURN SLOWNS SHOPPING CENTER, BACK INTO WILLIAM NICOL, LEFT INTO KING FISCHER STREET, INTO DOUGLASDALE SHOPPING CENTRE, BACK INTO WILLIAM NICOL, TURN RIGHT INTO MONTE CASINO BULARVARD, INTO TAXI RANK AT MONTE CASINO (OFF-LOADING & PICK UP PASSENGERS), TURN LEFT INTO WITTENKOPEN ROAD, RIGHT INTO PINELOPE STREET, INTO FOURWAYS CROSSING SHOPPING CENTRE, LEFT INTO WILLIAM NICOL, INTO GRAIGAVON STREET, INTO FOURWAY SHOPPING CENTRE (OFF-LOADING PASSENGERS), PROCEED TO ROOS STREET, TURN RIGHT INTO URANIUM STREET, RIGHT INTO LONEHILL BULAVARD INTO LONHILLE SHOPPING CENTRE, INTO TAXI LOADING BAY,

RETURN JOURNEY:

TURN RIGHT INTO LONEHILLE BOULEVARD, TURN LEFT INTO MAIN ROAD LEFT INTO ZINNIA ROAD INTO CASTLE KAYALAMI. BACK INTO MAIN ROAD. TURN RIGHT INTO WITKOPPEN ROAD, RIGHT INTO WILLIAM NICOL, AND LEFT INTO GRAIGAVON INTO FOURWAYS TAXI RANK. BACK TO JOHANNESBURG USING THE SAME ROUTE.

7.1.1.1 RANDBURG MALL TAXI RANK @ JAN SMUTS & HENDRICK VERWOERD DRIVE (Origin), JOHANNESBURG PARK CENTRAL TAXI RANK/JACK MINCER (Destination) - GPCOJATA0340(1001L81001KS00051471)FROM RANDBURG MALL TAXI RANK AT JAN SMUTS AND HENDRICK VERWOERD AVENUES, TURN RIGHT INTO JAN SMUTS AVENUE, LEFT INTO WELLS AVENUE, PROCEED INTO MAIN AVENUE, RIGHT INTO 4TH AVENUE, PROCEED INTO 7TH AVENUE, LEFT INTO NEW TOWN AVENUE, VIA KILLARNEY, RIGHT INTO JOE SLOVO DRIVE, PROCEED INTO HOUGHTON DRIVE, RIGHT INTO LOUIS BOTHA AVENUE, TURN LEFT INTO CLAIM STREET, TURN RIGHT INTO PLEIN STREET INTO JACK MINCER/PARK CENTRAL TAXI RANK.

RETURN JOURNEY: LEFT INTO TWIST STREET, RIGHT INTO CLAREDON PLACE, THEN FOLLOW THE ROUTE AS ABOVE.

7.1.1.1 MIDRAND MAIN TAXI RANK @ HALFWAY HOUSE (Origin), RIET-GAT TAXI RANK (MABOPANE) (Destination) -GPCOJATA0333(1001KN1001KJ10051470)FROM MIDRAND TAXI RANK, LOAD, TURN RIGHT INTO SOUTH

STREET, IURN RIGHT INTO OLD PRETORIA MAIN ROAD, PROCEED STRAIGHT INTO VALLALA VOORTREKKER HOOGTER, PROCEED STRAIGHT INTO POTGIETER STREET, TURN LEFT BLOED STREET, TURN RIGHT INTO DF MALAN DRIVE WEST, TURN LEFT INTO R80 (MABOPANE HIGHWAY), PROCEED AND TURN LEFT INTO MABOPANE STATION REITGAT TAXI RANK, DROP OFF AND LOAD

7.1.1.1 JOHANNESBURG JACK MINCER TAXI RANK (Origin), QUEENS (Parktown Estate) (Destination) -GPCOJATA0341(1001YI135KIH00058476)FROM JOHANNESBURG PARK CENTRAL / JACK MINCER TAXI RANK, LOAD, TURN RIGHT INTO TWIST STREET, TURN LEFT INTO CLARENDON PLACE, TURN LEFT INTO BOUNDARY ROAD, TURN LEFT INTO RIDGE ROAD, TURN RIGHT INTO YORK STREET, PROCEED INTO JUBILEE STREET, TURN RIGHT INTO QUEENS STREET, PROCEED TO JOHANNESBURG HOSPITAL TAXI RANK, DROP OFF AND LOAD.

RETURN ROUTE FROM JOHANNEBSURG HOSPITAL TAXI RANK, LOAD, TURN LEFT INTO JUBILEE STREET, PROCEED AND TURN LEFT INTO RIDGE ROAD, TURN RIGHT INTO BOUNDARY ROAD, TURN RIGHT INTO WILLIES ROAD, TURN LEFT INTO CLAIM STREET, TURN RIGHT INTO PLEIN STREET, PROCEED INTO JOHANNESBURG PARK CENTRAL TAXI RANK, DROP OFF AND LOAD.

1)	AOGPGP0110649 9	2) SS CHONCO 7301016385085			STREET, THOKOZA, EKURHULENI, RA TAXI ASSOCIATION
4)	not available	New OL	5)	1 x 15 (Seating)	
6)			Ga	zette Number:	GPGWR294(NEW APPL) (30 Jun 2017)

- 7.1.) Proposed List of Routes
- 7.1.1.) Minibus taxi-type service
- 7.1.1.1. ALEXANDRA MAIN TAXI RANK @ 15TH AVENUE (Origin), GATEWAY/CENTURION MAIN TAXI RANK (Destination) -GPCOJATA0304(1001KI1001KM10051481)FROM ALEXANDRA MAIN TAXI RANK AT 15TH AVENUE, TURN RIGHT INTO ROOSEVELDT, TURN LEFT INTO WATT STREET, VIA PAN AFRICA TAXI RANK, TURN RIGHT INTO MAIN PRETORIA ROAD VIA HALFWAY HOUSE TAXI RANK TURN INTO MAIN PRETORIA ROAD, TURN RIGHT INTO BRAKFONTEIN ROAD OFF-LOAD PROCEED INTO HIGHVELD CBD AREA, BACK INTO OLD JOHANESSBURG ROAD, TURN RIGHT INTO ROOIHUISKRAAL AVENUE, TURN INTO SHOPPING COMPLEX IN CENTURION, BACK TO OLD JOHANNESBURG ROAD TURN RIGHT INTO AT VICKI DRIVE CICULAR), BACK TO SAREL BAARD STREET (M25), BACK TO OLD JOHANESSBURG ROAD (101), RIGHT INTO LENCHEN-AVENUE, PROCEED INTO LENCHEN-AVENUE NORTH, INTO SUID STREET, LEFT INTO THE EXISTING TAXI RANK IN CENTURION AND RETURN VIA THE SAME ROUTE IN REVERSE.
- 7.1.1.2. ALEXANDRA MAIN TAXI RANK @ 15TH AVENUE (Origin), ALEXANDRA LOCAL OPERATIONS (Destination) -GPCOJATA0327(1001KI1001L900051483)FROM ALEXANDRA MAIN TAXI RANK AT 15TH AVENUE ALEXANDRA VIA THE FOLLOWING ROUTES TO PAN AFRICA: SELBOURNE STREET, INTO JOE NHLANHLA STREET, VASCO DA GAM, MALBORO, ROOSEVELT, EASTBANK, TSUTSUMANI VILLAGE AND LONDON ROAD, AND BACK INTO THE RANK AT 15TH AVENUE RANK, IN REVERSE.
- 7.1.1.3. JOHANNESBURG PARK CENTRAL TAXI RANK/JACK MINCER (Origin), FOURWAYS SHOPPING CENTRE MAIN TAXI RANK (Destination) - GPCOJATA0338(1001KS1001LE00051466)FROM JOHANNESBURG PARK CENTRAL TAXI RANK/ JACK MINCER, TURN LEFT INTO TWIST STREET, TURN RIGHT INTO CLAREDON PLACE, PROCEED TO LOUIS BOTHA AVENUE, TURN LEFT INTO HOUGHTON DRIVE, PROCEED TO JOE SLOVO DRIVE, INTO N1 NORTH , PROCEED TO BEN SCHOEMAN INTO ROODEPOORT HIGHWAY, TURN LEFT R511 WILLIAM NICOL DRIVE, TURN SLOWNS SHOPPING CENTER, BACK INTO WILLIAM NICOL, LEFT INTO KING FISCHER STREET, INTO DOUGLASDALE SHOPPING CENTRE, BACK INTO WILLIAM NICOL, TURN RIGHT INTO MONTE CASINO BULARVARD, INTO TAXI RANK AT MONTE CASINO (OFF-LOADING & PICK UP PASSENGERS), TURN LEFT INTO WITTENKOPEN ROAD, RIGHT INTO PINELOPE STREET, INTO FOURWAYS CROSSING SHOPPING CENTRE, LEFT INTO WILLIAM NICOL, INTO GRAIGAVON STREET, INTO FOURWAY SHOPPING CENTRE (OFF-LOADING PASSENGERS), PROCEED TO ROOS STREET, TURN RIGHT INTO URANIUM STREET, RIGHT INTO LONEHILL BULAVARD INTO LONHILLE SHOPPING CENTRE, INTO TAXI LOADING BAY,

RETURN JOURNEY:

TURN RIGHT INTO LONEHILLE BOULEVARD, TURN LEFT INTO MAIN ROAD LEFT INTO ZINNIA ROAD INTO CASTLE KAYALAMI. BACK INTO MAIN ROAD. TURN RIGHT INTO WITKOPPEN ROAD, RIGHT INTO WILLIAM NICOL, AND LEFT INTO GRAIGAVON INTO FOURWAYS TAXI RANK. BACK TO JOHANNESBURG USING THE SAME ROUTE.

- 7.1.1.4. MIDRAND MAIN TAXI RANK @ HALFWAY HOUSE (Origin), BELLE OMBRE BUS AND TAXI TERMINUS (Destination) -GPCOJATA0307(1001KN1001KK10051469)FROM MIDRAND MAIN TAXI RANK, TURN RIGHT INTO MAIN STREET, TURN RIGHT INTO PRETORIA MAIN ROAD, TURN RIGHT INTO BRAKFONTEIN ROAD, PROCEED TO HIGHVELD CBD AREA, BACK INTO OLD JOHANNESBURG ROAD, TURN RIGHT INTO ROOIHUISKRAAL INTO THE SHOPPING COMPLEX, BACK INTO OLD JOHANNESBURG ROAD, VIA VALHALLA, PROCEED TO VOORTREKKER HOOGTE, INTO POTGIETER STREET, INTO BELLE OMBRE TAXI AND BUS TERMINALS. RETURN JOURNEY INTO SCHUBART STREET INTO THE SAME ROUTE DESCRIBED ABOVE.
- 7.1.1.5. MIDRAND MAIN TAXI RANK @ HALFWAY HOUSE (Origin), RIET-GAT TAXI RANK (MABOPANE) (Destination) -GPCOJATA0333(1001KN1001KJ10051470)FROM MIDRAND TAXI RANK, LOAD, TURN RIGHT INTO SOUTH STREET, tURN RIGHT INTO OLD PRETORIA MAIN ROAD, PROCEED STRAIGHT INTO VALLALA VOORTREKKER HOOGTER, PROCEED STRAIGHT INTO POTGIETER STREET, TURN LEFT BLOED STREET, TURN RIGHT INTO DF MALAN DRIVE WEST, TURN LEFT INTO R80 (MABOPANE HIGHWAY), PROCEED AND TURN LEFT INTO MABOPANE STATION REITGAT TAXI RANK, DROP OFF AND LOAD
- 7.1.1.6. RANDBURG MALL TAXI RANK @ JAN SMUTS & HENDRICK VERWOERD DRIVE (Origin), JOHANNESBURG PARK CENTRAL TAXI RANK/JACK MINCER (Destination) - GPCOJATA0340(1001L81001KS00051471)FROM RANDBURG MALL TAXI RANK AT JAN SMUTS AND HENDRICK VERWOERD AVENUES, TURN RIGHT INTO JAN SMUTS AVENUE, LEFT INTO WELLS AVENUE, PROCEED INTO MAIN AVENUE, RIGHT INTO 4TH AVENUE, PROCEED INTO 7TH AVENUE, LEFT INTO NEW TOWN AVENUE, VIA KILLARNEY, RIGHT INTO JOE SLOVO DRIVE, PROCEED INTO HOUGHTON DRIVE, RIGHT INTO LOUIS BOTHA AVENUE, TURN LEFT INTO CLAIM STREET, TURN RIGHT INTO PLEIN STREET INTO JACK MINCER/PARK CENTRAL TAXI RANK.

RETURN JOURNEY: LEFT INTO TWIST STREET, RIGHT INTO CLAREDON PLACE, THEN FOLLOW THE ROUTE AS ABOVE.

7.1.1.7. ALEXANDRA MAIN TAXI RANK @ 15TH AVENUE (Origin), MIDRAND MAIN TAXI RANK @ HALFWAY HOUSE (Destination) - GPCOJATA0337(1001KI1001KN00051475)FROM ALEXANDRA MAIN TAXI RANK @ 15TH AVENUE, RIGHT INTO ROOSEVELDT STREET, RIGHT INTO WATT STREET, INTO PAN AFRICA TAXI RANK, LEFT INTO 3RD STREET, RIGHT INTO WATT STREET, RIGHT INTO PRETORIA MAIN ROAD, VIA KELVIN, LEFT INTO ALLANDALE ROAD, RIGHT INTO PRETORIA MAIN ROAD, RIGHT INTO PRETORIA MAIN ROAD, VIA KELVIN, LEFT INTO ALLANDALE ROAD, RIGHT INTO PRETORIA MAIN ROAD, RIGHT INTO MAIN STREET AT MIDRAND MAIN TAXI RANK (OFF-LOAD), BACK TO MAIN STREET, RIGHT INTO OLD PRETORIA ROAD, RIGHT INTO GRAND CENTRAL (OFF-LOAD PASSENGERS), BACK TO PRETORIA MAIN ROAD, LEFT INTO COOPERATE PARK, BACK TO MAIN PRETORIA ROAD, INTO COOPERATE PARK NORTH, RETURN TO MAIN PRETORIA ROAD, RIGHT INTO OLIFANTS ROAD, LEFT INTO LEVER ROAD IN NOORDWYK, LEFT INTO VODA WORLD, LEFT INTO LE ROUX AVENUE, PROCEED TO CRESWALD STREET, PROCEED TO MIDWAY SHOPPING CENTRE, PROCEED VORNA VALLEY, BACK TO LEVER ROAD, INTO LE ROUX TO HALFWAY HOUSE MAIN TAXI RANK IN MIDRAND.

RETURN JOURNEY: AS DESCRIBED ABOVE IN REVERSE.

- 7.1.1.8. MIDRAND MAIN TAXI RANK @ HALFWAY HOUSE (Origin), CENTURION TAXI RANK (Destination) -GPCOJATA0305(1001KN1001KT10051455)FROM HALFWAY TAXI RANK, RIGHT INTO OLD PRETORIA MAIN ROAD , RIGHT INTO BRAKFONTEIN ROAD, BACK INTO OLD JOHANNESBURG ROAD (R101), RIGHT INTO ROOIHUISKRAAL AVENUE INTO SHOPPING CENTRE , BACK INTO OLD JOHANNESBURG ROAD, RIGHT INTO SAREL BAARD STREET (M25), DROP OFF AND PICK UP AT VICKI DRIVE (CICULAR), BACK INTO SAREL STREET (M25), RIGHT INTO OLD JOHANNESBURG ROAD (R101), RIGHT INTO LENCHEN-AVENUE, PROCCED INTO LENCHEN-AVENUE NORTH, PROCEED INTO SUID STREET, LEFT INTO THE BUS AND TAXI TERMINAL IN CENTURION AND RETURN VIA THE SAME ROUTE IN REVERSE.
- 7.1.1.9. JOHANNESBURG PARK CENTRAL TAXI RANK/JACK MINCER (Origin), CENTURION TAXI RANK (Destination) -GPCOJATA0310(1001KS1001KT10051459)FROM JOHANNESBURG PARK CENTRAL TAXI RANK, LEFT INTO TWIST STREET, TURN RIGHT CLARENDON PLACE, PROCEED INTO LOUIS BOTHA AVENUE, LEFT INTO HOUGHTON DRIVE, PROCEED TO JOE SLOVO DRIVE PROCEED INTO N1 NORTH, RIGHT INTO OLIFANTSFONTEIN OFF RAMP, LEFT INTO OLD PRETORIA ROAD, RIGHT BRAKFONTEIN ROAD, PROCEED INTO HIGHVELD CBD AREA, BACK INTO OLD PRETORIA ROAD, BACK INTO OLD JOHANESSBURG ROAD,RIGHT INTO ROOIHUIS KRAAL AVE INTO THE SHOPPING COMPLEX, BACK INTO OLD JOHANNESBURG ROAD R101, RIGHT INTO SAREL BAAND STREET, M25,PROCEED VICKI DRIVE (CICULAR), SAREL STREET (M25),RIGHT INTO OLD JOHANESSBURG ROAD, (R101), RIGHT INTO LENCHEN AVENUE, NORTH, SUID STREET, TO CENTURION EXISTING TAXI RANK AND RETURN VIA THE SAME ROUTE.
- 7.1.1.1 JOHANNESBURG PARK CENTRAL TAXI RANK/JACK MINCER (Origin), NORWOOD BUS AND TAXI TERMINAL AT ATHOL AND HAMLIN STREET (Destination) GPCOJATA0321(1001KS1001L300051464)FROM JOHANNESBURG

PARK CENTRAL TAXI RANK/ JACK MINCER TAXI RANK, LEFT INTO TWIST STREET, INTO CLAREDON PLACE, LOUIS BOTHA, TURN LEFT INTO OSBORN DRIVE, TURN RIGHT INTO GRANT AVENUE, PROCEED INTO 6TH AVENUE, TURN RIGHT INTO NORWOOD SHOPPING CENTRE, BACK INTO 6TH AVENUE, TURN RIGHT INTO HAMLIN STREET, BACK INTO 6TH AVENUE, TURN RIGHT INTO BUS AND TAXI TERMINAL AT ATHOL ROAD, BACK INTO HAMLIN STREET, TURN RIGHT INTO SCOTTS STREET (OFF-LOAD & PICK UP PASSENGERS), BACK INTO HAMLIN STREET, INTO BUS & TAXI TERMINAL AND RETURN VIA THE SAME ROUTE IN REVERSE.

1) AOGPGP0110650 2) SS CHONCO 7301016385085	3) 208 KHUMALO STREET, THOKOZA, EKURHULENI,
0	1426 ALEXANDRA TAXI ASSOCIATION
 4) not available New OL 6) 	5) 1 x 15 (Seating) Gazette Number: GPGWR294(NEW APPL) (30 Jun 2017)

7.1.) Proposed List of Routes

- 7.1.1.) Minibus taxi-type service
- 7.1.1.1. MIDRAND MAIN TAXI RANK @ HALFWAY HOUSE (Origin), CENTURION TAXI RANK (Destination) -GPCOJATA0305(1001KN1001KT10051455)FROM HALFWAY TAXI RANK, RIGHT INTO OLD PRETORIA MAIN ROAD , RIGHT INTO BRAKFONTEIN ROAD, BACK INTO OLD JOHANNESBURG ROAD (R101), RIGHT INTO ROOIHUISKRAAL AVENUE INTO SHOPPING CENTRE , BACK INTO OLD JOHANNESBURG ROAD, RIGHT INTO SAREL BAARD STREET (M25), DROP OFF AND PICK UP AT VICKI DRIVE (CICULAR), BACK INTO SAREL STREET (M25), RIGHT INTO OLD JOHANNESBURG ROAD (R101), RIGHT INTO LENCHEN-AVENUE, PROCCED INTO LENCHEN-AVENUE NORTH, PROCEED INTO SUID STREET, LEFT INTO THE BUS AND TAXI TERMINAL IN CENTURION AND RETURN VIA THE SAME ROUTE IN REVERSE.
- 7.1.1.2. JOHANNESBURG PARK CENTRAL TAXI RANK/JACK MINCER (Origin), CENTURION TAXI RANK (Destination) -GPCOJATA0310(1001KS1001KT10051459)FROM JOHANNESBURG PARK CENTRAL TAXI RANK, LEFT INTO TWIST STREET, TURN RIGHT CLARENDON PLACE, PROCEED INTO LOUIS BOTHA AVENUE, LEFT INTO HOUGHTON DRIVE, PROCEED TO JOE SLOVO DRIVE PROCEED INTO N1 NORTH, RIGHT INTO OLIFANTSFONTEIN OFF RAMP, LEFT INTO OLD PRETORIA ROAD, RIGHT BRAKFONTEIN ROAD, PROCEED INTO HIGHVELD CBD AREA, BACK INTO OLD PRETORIA ROAD, BACK INTO OLD JOHANESSBURG ROAD, RIGHT INTO ROOIHUIS KRAAL AVE INTO THE SHOPPING COMPLEX, BACK INTO OLD JOHANESBURG ROAD R101, RIGHT INTO SAREL BAAND STREET, M25,PROCEED VICKI DRIVE (CICULAR), SAREL STREET (M25),RIGHT INTO OLD JOHANESSBURG ROAD, (R101), RIGHT INTO LENCHEN AVENUE, NORTH, SUID STREET, TO CENTURION EXISTING TAXI RANK AND RETURN VIA THE SAME ROUTE.
- 7.1.1.3. MIDRAND MAIN TAXI RANK @ HALFWAY HOUSE (Origin), RIET-GAT TAXI RANK (MABOPANE) (Destination) -GPCOJATA0333(1001KN1001KJ10051470)FROM MIDRAND TAXI RANK, LOAD, TURN RIGHT INTO SOUTH STREET, tURN RIGHT INTO OLD PRETORIA MAIN ROAD, PROCEED STRAIGHT INTO VALLALA VOORTREKKER HOOGTER, PROCEED STRAIGHT INTO POTGIETER STREET, TURN LEFT BLOED STREET, TURN RIGHT INTO DF MALAN DRIVE WEST, TURN LEFT INTO R80 (MABOPANE HIGHWAY), PROCEED AND TURN LEFT INTO MABOPANE STATION REITGAT TAXI RANK, DROP OFF AND LOAD
- 7.1.1.4. MIDRAND MAIN TAXI RANK @ HALFWAY HOUSE (Origin), BELLE OMBRE BUS AND TAXI TERMINUS (Destination) -GPCOJATA0307(1001KN1001KK10051469)FROM MIDRAND MAIN TAXI RANK, TURN RIGHT INTO MAIN STREET, TURN RIGHT INTO PRETORIA MAIN ROAD, TURN RIGHT INTO BRAKFONTEIN ROAD, PROCEED TO HIGHVELD CBD AREA, BACK INTO OLD JOHANNESBURG ROAD, TURN RIGHT INTO ROOIHUISKRAAL INTO THE SHOPPING COMPLEX, BACK INTO OLD JOHANNESBURG ROAD, VIA VALHALLA, PROCEED TO VOORTREKKER HOOGTE, INTO POTGIETER STREET, INTO BELLE OMBRE TAXI AND BUS TERMINALS. RETURN JOURNEY INTO SCHUBART STREET INTO THE SAME ROUTE DESCRIBED ABOVE.
- 7.1.1.5. JOHANNESBURG PARK CENTRAL TAXI RANK/JACK MINCER (Origin), NORWOOD BUS AND TAXI TERMINAL AT ATHOL AND HAMLIN STREET (Destination) - GPCOJATA0321(1001KS1001L300051464)FROM JOHANNESBURG PARK CENTRAL TAXI RANK/ JACK MINCER TAXI RANK, LEFT INTO TWIST STREET, INTO CLAREDON PLACE, LOUIS BOTHA, TURN LEFT INTO OSBORN DRIVE, TURN RIGHT INTO GRANT AVENUE, PROCEED INTO 6TH AVENUE, TURN RIGHT INTO NORWOOD SHOPPING CENTRE, BACK INTO 6TH AVENUE, TURN RIGHT INTO HAMLIN EXTENSION, TURN INTO BUS AND TAXI TERMINAL AT ATHOL ROAD, BACK INTO HAMLIN STREET, TURN RIGHT INTO SCOTTS STREET (OFF-LOAD & PICK UP PASSENGERS), BACK INTO HAMLIN STREET, INTO BUS & TAXI TERMINAL AND RETURN VIA THE SAME ROUTE IN REVERSE.

- 7.1.1.6. JOHANNESBURG PARK CENTRAL TAXI RANK/JACK MINCER (Origin), MIDRAND MAIN TAXI RANK @ HALFWAY HOUSE (Destination) - GPCOJATA0339(1001KS1001KN00051463)FROM JOHANNESBURG PARK CENTRAL TAXI RANK/ JACK MINCER IN NOORD STREET INTO TWIST STREET, INTO CLARENDON PLACE, INTO LOUIS BOTHA AVENUE, INTO HOUGHTON DRIVE, INTO N1 NORTH. RIGHT MALBORO DRIVE, LEFT INTO MAIN PRETORIA ROAD VIA KELVIN, RIGHT INTO GIBSON DRIVE, INTO BUCCLEUCH SHOPPING CENTRE, BACK INTO MAIN PRETORIA ROAD, RIGHT INTO WOODMEAD DRIVE, RIGHT INTO WOODMEAD SHOPPING CENTRE (OFF-LOAD & PICK-UP PASSENGERS), BACK INTO WOODMEAD DRIVE, TURN RIGHT INTO R564, WOODMEAD NORTH, TURN LEFT INTO MAIN PRETORIA ROAD, TURN LEFT INTO ALLANDALE DRIVE, TURN RIGHT INTO BEKKER STREET, INTO WATERFALL PARK (OFF-LOAD & PICK-UP PASSENGERS), PROCEED INTO VORNA VALLEY SHOPPING CENTRE, BACK INTO LEVER ROAD, PROCEED TO HALFWAY SHOPPING CENTRE, BACK TO LEVER ROAD, INTO MIDWAY SHOPPING CENTRE, PROCEED TO SUPER SPAR SHOPPING CENTRE, PROCEED TO CARLSWALD SURBURB, BACK INTO LEVER ROAD, PROCEED TO MIDWAY SHOPPING CENTRE, PROCEED INTO VODA WORLD, THEN PROCEED TO NOORDWYK SHOPPING CENTRE, BACK INTO LEVER ROAD, INTO LE ROUX AVE. VIA CENETARY CENTRE, INTO GRAND CENTRAL (OFF-LOAD & PICK UP PASSENGERS), BACK INTO RICHARDS AVENUE, VIA GALLAGER ESTATE, TURN INTO MAIN PRETORIA ROAD, INTO HALFWAY HOUSE TAXI RANK, TURN RIGHT INTO MAIN PRETORIA ROAD VIA CROWTHRONE, BACK INTO MAIN PRETORIA ROAD, INTO COOPERATE PARK INDUSTRY, BACK TO PRETORIA ROAD INTO COOPERATES PARK NORTH, TURN RIGHT INTO SAMRAND PARK, TURN LEFT INTO OLIEVENHOUTBOSCH VIA KOSMOSDAL INDUSTRY (PICK UP & OFF-LOAD), INTO SAMRAND INDUSTRIAL AREA, BACK WITH THE SAME ROUTE TO JOHANNESBURG IN REVERSE
- 7.1.1.7. JOHANNESBURG PARK CENTRAL TAXI RANK/JACK MINCER (Origin), FOURWAYS SHOPPING CENTRE MAIN TAXI RANK (Destination) - GPCOJATA0338(1001KS1001LE00051466)FROM JOHANNESBURG PARK CENTRAL TAXI RANK/ JACK MINCER, TURN LEFT INTO TWIST STREET, TURN RIGHT INTO CLAREDON PLACE, PROCEED TO LOUIS BOTHA AVENUE, TURN LEFT INTO HOUGHTON DRIVE, PROCEED TO JOE SLOVO DRIVE, INTO N1 NORTH, PROCEED TO BEN SCHOEMAN INTO ROODEPOORT HIGHWAY, TURN LEFT R511 WILLIAM NICOL DRIVE, TURN SLOWNS SHOPPING CENTER, BACK INTO WILLIAM NICOL, LEFT INTO KING FISCHER STREET, INTO DOUGLASDALE SHOPPING CENTRE, BACK INTO WILLIAM NICOL, TURN RIGHT INTO MONTE CASINO BULARVARD, INTO TAXI RANK AT MONTE CASINO (OFF-LOADING & PICK UP PASSENGERS), TURN LEFT INTO WITTENKOPEN ROAD, RIGHT INTO PINELOPE STREET, INTO FOURWAYS CROSSING SHOPPING CENTRE, LEFT INTO WILLIAM NICOL, INTO GRAIGAVON STREET, INTO FOURWAY SHOPPING CENTRE, BULAVARD INTO LONHILLE SHOPPING CENTRE, INTO TAXI LOADING BAY,

RETURN JOURNEY:

TURN RIGHT INTO LONEHILLE BOULEVARD, TURN LEFT INTO MAIN ROAD LEFT INTO ZINNIA ROAD INTO CASTLE KAYALAMI. BACK INTO MAIN ROAD. TURN RIGHT INTO WITKOPPEN ROAD, RIGHT INTO WILLIAM NICOL, AND LEFT INTO GRAIGAVON INTO FOURWAYS TAXI RANK. BACK TO JOHANNESBURG USING THE SAME ROUTE.

- 7.1.1.8. ALEXANDRA MAIN TAXI RANK @ 15TH AVENUE (Origin), GATEWAY/CENTURION MAIN TAXI RANK (Destination) -GPCOJATA0304(1001KI1001KM10051481)FROM ALEXANDRA MAIN TAXI RANK AT 15TH AVENUE, TURN RIGHT INTO ROOSEVELDT, TURN LEFT INTO WATT STREET, VIA PAN AFRICA TAXI RANK, TURN RIGHT INTO MAIN PRETORIA ROAD VIA HALFWAY HOUSE TAXI RANK TURN INTO MAIN PRETORIA ROAD, TURN RIGHT INTO BRAKFONTEIN ROAD OFF-LOAD PROCEED INTO HIGHVELD CBD AREA, BACK INTO OLD JOHANESSBURG ROAD, TURN RIGHT INTO ROOIHUISKRAAL AVENUE, TURN INTO SHOPPING COMPLEX IN CENTURION, BACK TO OLD JOHANNESBURG ROAD TURN RIGHT INTO AT VICKI DRIVE CICULAR), BACK TO SAREL BAARD STREET (M25), BACK TO OLD JOHANESSBURG ROAD (101), RIGHT INTO LENCHEN-AVENUE, PROCEED INTO LENCHEN-AVENUE NORTH, INTO SUID STREET, LEFT INTO THE EXISTING TAXI RANK IN CENTURION AND RETURN VIA THE SAME ROUTE IN REVERSE.
- 7.1.1.9. ALEXANDRA MAIN TAXI RANK @ 15TH AVENUE (Origin), MIDRAND MAIN TAXI RANK @ HALFWAY HOUSE (Destination) - GPCOJATA0337(1001KI1001KN00051475)FROM ALEXANDRA MAIN TAXI RANK @ 15TH AVENUE, RIGHT INTO ROOSEVELDT STREET, RIGHT INTO WATT STREET, INTO PAN AFRICA TAXI RANK, LEFT INTO 3RD STREET, RIGHT INTO WATT STREET, RIGHT INTO PRETORIA MAIN ROAD, VIA KELVIN, LEFT INTO ALLANDALE ROAD, RIGHT INTO PRETORIA MAIN ROAD, RIGHT INTO MAIN STREET AT MIDRAND MAIN TAXI RANK (OFF-LOAD), BACK TO MAIN STREET, RIGHT INTO OLD PRETORIA ROAD, RIGHT INTO GRAND CENTRAL (OFF-LOAD), BACK TO MAIN STREET, RIGHT INTO OLD PRETORIA ROAD, RIGHT INTO GRAND CENTRAL (OFF-LOAD, DASSENGERS), BACK TO PRETORIA MAIN ROAD, LEFT INTO COOPERATE PARK, BACK TO MAIN PRETORIA ROAD, INTO COOPERATE PARK NORTH, RETURN TO MAIN PRETORIA ROAD, RIGHT INTO OLIFANTS ROAD, LEFT INTO LEVER ROAD IN NOORDWYK, LEFT INTO VODA WORLD, LEFT INTO LE ROUX AVENUE, PROCEED TO CRESWALD STREET, PROCEED TO MIDWAY SHOPPING CENTRE, PROCEED VORNA VALLEY, BACK TO LEVER ROAD, INTO LE ROUX TO HALFWAY HOUSE MAIN TAXI RANK IN MIDRAND.

RETURN JOURNEY: AS DESCRIBED ABOVE IN REVERSE.

7.1.1.1 ALEXANDRA MAIN TAXI RANK @ 15TH AVENUE (Origin), ALEXANDRA LOCAL OPERATIONS (Destination) -GPCOJATA0327(1001KI1001L900051483)FROM ALEXANDRA MAIN TAXI RANK AT 15TH AVENUE ALEXANDRA VIA THE FOLLOWING ROUTES TO PAN AFRICA: SELBOURNE STREET, INTO JOE NHLANHLA STREET, VASCO DA GAM, MALBORO, ROOSEVELT, EASTBANK, TSUTSUMANI VILLAGE AND LONDON ROAD, AND BACK INTO THE RANK AT 15TH AVENUE RANK, IN REVERSE.

1) AOGPGP0110653 2) Z.V PHAKATHI 5502045468089	 MINI BUS TAXI TYPE, 51-10 AVENUE, ALEXANDRA,
3	2090 ALEXANDRA TAXI ASSOCIATION
 not available New OL 6) 	5) 1 x 14 (Seating) Gazette Number: GPGWR294(NEW APPL) (30 Jun 2017)

7.1.) Proposed List of Routes

7.1.1.) Minibus taxi-type service

- 7.1.1.1. JOHANNESBURG PARK CENTRAL TAXI RANK/JACK MINCER (Origin), LIMBRO PARK BUSINESS CENTRE TEMPORARY ALLOCATED TAXI RANK (Destination) - GPCOJATA0313(1001KS1001KW00051462)FROM JOHANNESBURG PARK CENTRAL TAXI RANK, TURN RIGHT INTO TWIST, CLAREDON PLACE, LOUIS BOTHA AVENUE, RIGHT INTO DUNNATOR, HATHORN, LEFT VILJOEN, JOSEPH AVENUE, ATHOL, JOHANESSBURG ROAD. LEFT INTO 2ND STREET, CORLET DRIVE, VAN DER LINDE, CANNING ROAD, MAIN ROAD, SHAKESPEARE ROAD, RIGHT VICTORIA ROAD, LEFT INTO SHERDIDAN ROAD, RIGHT INTO LONDON ROAD, LEFT INTO 1ST ROAD, LEFT INTO 2ND AVENUE, RIGHT INTO 3RD ROAD, LEFT INTO MALBORO ROAD, RIGHT INTO LIMBRO PARK BUSINESS CENTRE TEMPORARY ALLOCATED TAXI RANK AND RETURN WITH THE SAME ROUTE IN REVERSE.
- 7.1.1.2. JOHANNESBURG PARK CENTRAL TAXI RANK/JACK MINCER (Origin), NORWOOD BUS AND TAXI TERMINAL AT ATHOL AND HAMLIN STREET (Destination) - GPCOJATA0321(1001KS1001L300051464)FROM JOHANNESBURG PARK CENTRAL TAXI RANK/ JACK MINCER TAXI RANK, LEFT INTO TWIST STREET, INTO CLAREDON PLACE, LOUIS BOTHA, TURN LEFT INTO OSBORN DRIVE, TURN RIGHT INTO GRANT AVENUE, PROCEED INTO 6TH AVENUE, TURN RIGHT INTO NORWOOD SHOPPING CENTRE, BACK INTO 6TH AVENUE, TURN RIGHT INTO HAMLIN EXTENSION, TURN INTO BUS AND TAXI TERMINAL AT ATHOL ROAD, BACK INTO HAMLIN STREET, TURN RIGHT INTO SCOTTS STREET (OFF-LOAD & PICK UP PASSENGERS), BACK INTO HAMLIN STREET, INTO BUS & TAXI TERMINAL AND RETURN VIA THE SAME ROUTE IN REVERSE.
- 7.1.1.3. JOHANNESBURG PARK CENTRAL TAXI RANK/JACK MINCER (Origin), LIMBRO PARK BUSINESS CENTRE TEMPORARY ALLOCATED TAXI RANK (Destination) - GPCOJATA0332(1001KS1001KW00051456)FROM JCK MINCER PARK CENTRAL TAXI RANK, TURN LEFT INTO TWIST, TURN RIGHT INTO CLARANDON PLACE, PROCEED INTO LOUI BOTHA AVE, TURN RIGHT INTO HATHON STREET, TURNLEFT INTO JOSEPH STREET, TURN RIGHT INTO ATHOL, TURN LEFT INTO JHB ROAD, TURN LEFT MODDERFONTEIN ROAD, TURN LEFT WORDSWORTH STREET, TURN RIGHT INTO SHAKESPEAR STREET,
- 7.1.1.4. ALEXANDRA MAIN TAXI RANK @ 15TH AVENUE (Origin), MIDRAND MAIN TAXI RANK @ HALFWAY HOUSE (Destination) - GPCOJATA0337(1001KI1001KN00051475)FROM ALEXANDRA MAIN TAXI RANK @ 15TH AVENUE, RIGHT INTO ROOSEVELDT STREET, RIGHT INTO WATT STREET, INTO PAN AFRICA TAXI RANK, LEFT INTO 3RD STREET, RIGHT INTO WATT STREET, RIGHT INTO PRETORIA MAIN ROAD,VIA KELVIN, LEFT INTO ALLANDALE ROAD, RIGHT INTO PRETORIA MAIN ROAD, RIGHT INTO PRETORIA MAIN ROAD,VIA KELVIN, LEFT INTO ALLANDALE ROAD, RIGHT INTO PRETORIA MAIN ROAD, RIGHT INTO OLD PRETORIA ROAD, RIGHT INTO GRAND CENTRAL (OFF-LOAD), BACK TO MAIN STREET, RIGHT INTO OLD PRETORIA ROAD, RIGHT INTO GRAND CENTRAL (OFF-LOAD, INTO COPERATE, RIGHT INTO OLD PRETORIA ROAD, RIGHT INTO GRAND CENTRAL OFF-LOAD, INTO COPERATE PARK NORTH, RETURN TO MAIN PRETORIA ROAD, RIGHT INTO OLIFANTS ROAD, LEFT INTO LEVER ROAD IN NOORDWYK, LEFT INTO VODA WORLD, LEFT INTO LE ROUX AVENUE, PROCEED TO CRESWALD STREET, PROCEED TO MIDWAY SHOPPING CENTRE, PROCEED VORNA VALLEY, BACK TO LEVER ROAD, INTO LE ROUX TO HALFWAY HOUSE MAIN TAXI RANK IN MIDRAND.

RETURN JOURNEY: AS DESCRIBED ABOVE IN REVERSE.

7.1.1.5. ALEXANDRA MAIN TAXI RANK @ 15TH AVENUE (Origin), JOHANNESBURG PARK CENTRAL TAXI RANK/JACK MINCER (Destination) - GPCOJATA0326(1001KI1001KS00051476)FROM ALEXANDRA MAIN TAXI RANK @ 15TH AVENUE, RIGHT INTO ROOSEVELDT, RIGHT INTO WATT STREET INTO PAN AFRICA TAXI RANK, LEFT INTO 3RD STREET, RIGHT INTO WATT STREET, LEFT INTO MAIN PRETORIA ROAD PROCEED INTO LOUIS BOTHA AVENUE VIA BALFOUR SHOPPING CENTRE VIA ORANGE GROVE VIA YEOVILLE PROCEED TO CLAREDON PLACE PROCEED TO KLEIN STREET, LEFT INTO BREE STREET, LEFT INTO TWIST STREET INTO JACK MINCER/PARK CENTRAL TAXI RANK.

RETURN JOURNEY: TURN LEFT INTO TWIST INTO CLAREDON PLACE THEN USE THE SAME ROUTE AS ABOVE.

ALTERNATIVE RETURN JOURNEY:

FROM JACK MINCER, LEFT INTO TWIST, TURN RIGHT INTO CLAREDON PLACE, PROCEED TO LOUIS BOTHA, TURN LEFT INTO HOUGHTON DRIVE, PROCEED TO JOE SLOVO DRIVE, RIGHT INTO N1 SOUTH INTO N1 NORTH, OFF-RAMP INTO GREYSTON DRIVE, TURN RIGHT INTO GREYSTON DRIVE, PROCEED TO RAUTENBACH STREET, LEFT INTO FOX STREET, RIGHT INTO THORA CRESENT, LEFT MAIN PRETORIA ROAD, RIGHT INTO 4TH STREET IN MALBORO, RIGHT INTO 1ST AVENUE, LEFT INTO VASCO DA GAMA, RIGHT INTO 16TH AVENUE, RIGHT INTO SELBOURNE STREET INTO 15 TH AVENUE MAIN TAXI RANK.

7.1.1.6. JOHANNESBURG PARK CENTRAL TAXI RANK/JACK MINCER (Origin), MODDERFONTEIN BUS AND TAXI TERMINUS (Destination) - GPCOJATA0322(1001KS1001L400051465)FROM JOHANNESBURG PARK CENTRAL TAXI RANK/ JACK MINCER, TURN LEFT INTO TWIST STREET AND TURN RIGHT INTO CLARENDON PLACE JOINING LOUIS BOTHA AVENUE. PROCEEDING TO ORANGE GROVE AND RIGHT INTO DUNNATOR STREET, LEFT INTO HATHORN STREET STRAIGHT INTO GEORGE AVENUE AND RIGHT INTO CLUB STREET, RIGHT INTO 8TH AVENUE, RIGHT INTO 4TH STREET, TURN LEFT INTO VAN RIEBEECK IN EDENVALE AND PROCEED WITH VAN RIEBEECK STREET, TURN RIGHT INTO GREENSTONE SHOPPING CENTRE, BACK INTO EDENVALE ROAD THEN PROCEED LONGMEADOW BUSSINESS PARK (OFF-LOAD AND LOAD PASSENGERS AT EAST CIRCLE), TURN LEFT INTO MODDERFONTEIN ROAD, (R25), CURVE LEFT INTO JOHANNESBURG ROAD, PROCEEDING INTO CANRENARY STREET, LEFT HIGH STREET, LEFT AGAIN INTO BLOEMFONTEIN AVENUE, UP TO MODDERFONTEIN BUS AND TAXI TERMINUS.

RETURN JOURNEY: BACK INTO BLOEFONTEIN AVENUE, INTO GEORGE STREET, RIGHT INTO MODDERFONTEIN ROAD (R25) CIRCLE, INTO FOUNDERS VIEW BUSINESS INDUSTRY, BACK INTO MODDERFONTEIN ROAD (R25) INTO THE SAME ROUTE DESCRIBED ABOVE TO JOHANNESBURG.

- 7.1.1.7. ALEXANDRA MAIN TAXI RANK @ 15TH AVENUE (Origin), ALEXANDRA LOCAL OPERATIONS (Destination) -GPCOJATA0327(1001KI1001L900051483)FROM ALEXANDRA MAIN TAXI RANK AT 15TH AVENUE ALEXANDRA VIA THE FOLLOWING ROUTES TO PAN AFRICA: SELBOURNE STREET, INTO JOE NHLANHLA STREET, VASCO DA GAM, MALBORO, ROOSEVELT, EASTBANK, TSUTSUMANI VILLAGE AND LONDON ROAD, AND BACK INTO THE RANK AT 15TH AVENUE RANK, IN REVERSE.
- 7.1.1.8. ALEXANDRA MAIN TAXI RANK @ 15TH AVENUE (Origin), NATALSPRUIT HOSPITAL TAXI RANK IN KATLEHONG (Destination) - GPCOJATA0323(1001KI1001L510051478)FROM ALEXANDRA MAIN TAXI RANK @ 15TH AVENUE, TURN RIGHT INTO ROOSEVELT, TURN RIGHT INTO WATT STREET, TURN LEFT INTO 2ND STREET, TURN INTO PAN AFRICA TAXI RANK, TURN LEFT INTO LONDON ROAD, TURN RIGHT INTO CANNING ROAD, INTO MAIN ROAD THEN PROCEED TO WORDSWORTH ROAD, TURN LEFT INTO MODDERFONTEIN ROAD, LEFT INTO N3, LEFT INTO R103, INTO REEF ROAD, INTO MASAKHANE STREET, INTO KGOTSO STREET, RIGHT INTO NATALSPRUIT TAXI RANK IN KATLEHONG.

RETURN JOURNEY: FROM KATLEHONG WITH THE SAME ROUTE UP TO PAN AFRICA TAXI RANK, LEFT INTO SECOND STREET, RIGHT INTO SELBOURNE STREET, LEFT INTO 12TH AVENUE, RIGHT INTO SELBOURNE NORTH, RIGHT INTO 15TH AVENUE, LEFT INTO SELBOURNE, RIGHT INTO 18TH AVENUE, LEFT INTO ROOSEVELDT VIA FAR EASTBANK, RIGHT INTO FAR EASTBANK DRIVE, LEFT INTO AFRICA STREET, INTO SOUTH AFIRICA CRESCENT INTO TSUTSUMANI VILLAGE AND RETURN TO 15TH AVENUE TAXI RANK.

7.1.1.9. ALEXANDRA MAIN TAXI RANK @ 15TH AVENUE (Origin), DOORNFONEIN BUS AND TAXI TERMINALS (RANK) (Destination) - GPCOJATA0314(1001KI1001KX00051488)FROM ALEXANDRA MAIN TAXI RANK AT 15TH AVENUE, TURN RIGHT INTO ROOSEVELDT, RIGHT INTO WATT STREET, PROCEED TO PAN AFRICA TAXI RANK TURN LEFT INTO 3RD STREET, TURN RIGHT INTO WATT STREET, TURN LEFT INTO MAIN PRETORIA ROAD PROCEED INTO LOUIS BOTHA AVENUE, TURN LEFT INTO JOE SLOVO DRIVE, LEFT INTO ST ANDREWS STREET, TURN RIGHT INTO BUS AND TAXI TERMINALS IN DOORFONTEIN.

RETURN JOURNEY: TURN RIGHT INTO CHARLES STREET, BACK INTO JOE SLOVO, RETURN JOUNEY AS DESCRIBED ABOVE IN REVERSE.

7.1.1.1 JOHANNESBURG JACK MINCER TAXI RANK (Origin), QUEENS (Parktown Estate) (Destination) -GPCOJATA0341(1001YI135KIH00058476)FROM JOHANNESBURG PARK CENTRAL / JACK MINCER TAXI RANK, LOAD, TURN RIGHT INTO TWIST STREET, TURN LEFT INTO CLARENDON PLACE, TURN LEFT INTO BOUNDARY ROAD, TURN LEFT INTO RIDGE ROAD, TURN RIGHT INTO YORK STREET, PROCEED INTO JUBILEE STREET, TURN RIGHT INTO QUEENS STREET, PROCEED TO JOHANNESBURG HOSPITAL TAXI RANK, DROP OFF AND LOAD. RETURN ROUTE

FROM JOHANNEBSURG HOSPITAL TAXI RANK, LOAD, TURN LEFT INTO JUBILEE STREET, PROCEED AND TURN LEFT INTO RIDGE ROAD, TURN RIGHT INTO BOUNDARY ROAD, TURN RIGHT INTO WILLIES ROAD, TURN LEFT INTO CLAIM STREET, TURN RIGHT INTO PLEIN STREET, PROCEED INTO JOHANNESBURG PARK CENTRAL TAXI RANK, DROP OFF AND LOAD.

7.1.1.1 ALEXANDRA MAIN TAXI RANK @ 15TH AVENUE (Origin), JOHANNESBURG TEMPORARY ALLOCATED TAXI RANK @ CNR ALBERT & DELVERS STREET (Destination) - GPCOJATA0324(1001KI1001L600051484)FROM ALEXANDRA MAIN TAXI RANK AT 15TH AVENUE, RIGHT INTO ROOSEVELDT STREET, RIGHT INTO WATT STREET INTO PAN AFRICA TAXI RANK, LEFT INTO 3RD STREET, RIGHT INTO WATT STREET, LEFT INTO MAIN PRETORIA ROAD, PROCEED TO LOUIS BOTHA AVENUE, PROCEED TO CLARENDON PLACE, PROCEED TO KLEIN STREET, PROCEED INTO VON WILLIEGH STREET, LEFT INTO JOHANNESBURG TEMPOARY ALLOCATED TAXI RANK @ CORNER OF ALBERT AND DELVERS STREET).

RETURN JOURNEY, WITH THE SAME ROUTE UP TO PAN AFRICA TAXI RANK, LEFT INTO 2ND STREET, PROCEED T0 SELBOURNE STREET, LEFT INTO 12TH AVENUE, RIGHT INTO SELBOURNE NORTH, RIGHT INTO 15TH AVENUE, LEFT INTO SELBOURNE, RIGHT INTO 18TH AVENUE, LEFT INTO ROOSEVELDT VIA EASTBANK, FAR EASTBANK, RIGHT INTO FAR EASTBANK DRIVE, LEFT INTO SOUTH AFRICA CRESCENT IN TSUTSUMANI VILLAGE, BACK USING SAME ROUTE TO 15TH AVENUE TAXI RANK.

 AOGPGP0110683 2) KA MADIA 6708155622089 7 4) not available New OL 	 3) 80 LAMICHELLE COMPLEX, VORNA VALLEY, MIDRAND, 1685 ALEXANDRA TAXI ASSOCIATION 5) 1 x 14 (Seating)
6)	Gazette Number: GPGWR294(NEW APPL) (30 Jun 2017)

7.1.) Proposed List of Routes

- 7.1.1.) Minibus taxi-type service
- 7.1.1.1. JOHANNESBURG PARK CENTRAL TAXI RANK/JACK MINCER (Origin), WATERFRONT/AVENTURA GOLF MAIN TAXI RANK (Destination) - GPCOJATA0318(1001KS1001L100051460)FROM JOHANNESBURG PARK CENTRAL TAXI RANK, LEFT INTO TWIST, PROCEED TO CLAREDON PLACE, PROCEED TO EMPIRE ROAD, RIGHT INTO JAN SMUTS, LEFT INTO REPUBLIC ROAD, LEFT INTO WATER FRONT SHOPPING CENTRE (AVENTURA GOLF MAIN TAXI RANK).

RETURN: THE SAME ROUTE IN REVERSE UP TO EMPIRE ROAD, RIGHT INTO CLAREDON PLACE, RIGHT INTO CLAIM STREET, RIGHT INTO PLEIN STREETINTO JACK MINCER TAXI RANK

7.1.1.2. JOHANNESBURG PARK CENTRAL TAXI RANK/JACK MINCER (Origin), BRYANSTON TEMPORARY ALLOCATED TAXI RANK (Destination) - GPCOJATA0317(1001KS1001L000051461)FROM JOHANNESBURG PARK CENTRAL TAXI RANK, TURN LEFT INTO TWIST STREET, INTO EMPIRE ROAD, RIGHT INTO JAN SMUTS AVENUE, RIGHT INTO WILLIAM NICOL HIGHWAY, INTO BRYANSTON SHOPPING CENTRE TEMPORARY ALLOCATED TAXI RANK AT CORNER HOBART ROAD AND WILLIAM NICOL HIGHWAY.

RETURN: INTO WILLIAM NICOL, VIA SILOWNS BACK INT WILLIAM NICOL, INTO JAN SMUTS, LEFT INTO EMPIRE, RIGHT INTO CLAIM STREET, AND RIGHT INTO PLEIN STREET INTO PARK CENTRAL.

7.1.1.3. ALEXANDRA MAIN TAXI RANK @ 15TH AVENUE (Origin), MIDRAND MAIN TAXI RANK @ HALFWAY HOUSE (Destination) - GPCOJATA0337(1001KI1001KN00051475)FROM ALEXANDRA MAIN TAXI RANK @ 15TH AVENUE, RIGHT INTO ROOSEVELDT STREET, RIGHT INTO WATT STREET, INTO PAN AFRICA TAXI RANK, LEFT INTO 3RD STREET, RIGHT INTO WATT STREET, RIGHT INTO PRETORIA MAIN ROAD, VIA KELVIN, LEFT INTO ALLANDALE ROAD, RIGHT INTO PRETORIA MAIN ROAD, RIGHT INTO PRETORIA MAIN STREET AT MIDRAND MAIN TAXI RANK (OFF-LOAD), BACK TO MAIN STREET, RIGHT INTO OLD PRETORIA ROAD, RIGHT INTO GRAND CENTRAL (OFF-LOAD PASSENGERS), BACK TO PRETORIA MAIN ROAD, LEFT INTO COOPERATE PARK, BACK TO MAIN PRETORIA ROAD, INTO COOPERATE PARK NORTH, RETURN TO MAIN PRETORIA ROAD, RIGHT INTO OLIFANTS ROAD, LEFT INTO LEVER ROAD IN NOORDWYK, LEFT INTO VODA WORLD, LEFT INTO LE ROUX AVENUE, PROCEED TO CRESWALD STREET, PROCEED TO MIDWAY SHOPPING CENTRE, PROCEED VORNA VALLEY, BACK TO LEVER ROAD, INTO LE ROUX TO HALFWAY HOUSE MAIN TAXI RANK IN MIDRAND.

RETURN JOURNEY: AS DESCRIBED ABOVE IN REVERSE.

7.1.1.4. JOHANNESBURG PARK CENTRAL TAXI RANK/JACK MINCER (Origin), FOURWAYS SHOPPING CENTRE MAIN

TAXI RANK (Destination) - GPCOJATA0338(1001KS1001LE00051466)FROM JOHANNESBURG PARK CENTRAL TAXI RANK/ JACK MINCER, TURN LEFT INTO TWIST STREET, TURN RIGHT INTO CLAREDON PLACE, PROCEED TO LOUIS BOTHA AVENUE, TURN LEFT INTO HOUGHTON DRIVE, PROCEED TO JOE SLOVO DRIVE, INTO N1 NORTH, PROCEED TO BEN SCHOEMAN INTO ROODEPOORT HIGHWAY, TURN LEFT R511 WILLIAM NICOL DRIVE, TURN SLOWNS SHOPPING CENTER, BACK INTO WILLIAM NICOL, LEFT INTO KING FISCHER STREET, INTO DOUGLASDALE SHOPPING CENTRE, BACK INTO WILLIAM NICOL, TURN RIGHT INTO MONTE CASINO BULARVARD, INTO TAXI RANK AT MONTE CASINO (OFF-LOADING & PICK UP PASSENGERS), TURN LEFT INTO WITTENKOPEN ROAD, RIGHT INTO PINELOPE STREET, INTO FOURWAYS CROSSING SHOPPING CENTRE, LEFT INTO WILLIAM NICOL, INTO GRAIGAVON STREET, INTO FOURWAY SHOPPING CENTRE (OFF-LOADING PASSENGERS), PROCEED TO ROOS STREET, TURN RIGHT INTO URANIUM STREET, RIGHT INTO LONEHILL BULAVARD INTO LONHILLE SHOPPING CENTRE, INTO TAXI LOADING BAY,

RETURN JOURNEY:

TURN RIGHT INTO LONEHILLE BOULEVARD, TURN LEFT INTO MAIN ROAD LEFT INTO ZINNIA ROAD INTO CASTLE KAYALAMI. BACK INTO MAIN ROAD. TURN RIGHT INTO WITKOPPEN ROAD, RIGHT INTO WILLIAM NICOL, AND LEFT INTO GRAIGAVON INTO FOURWAYS TAXI RANK. BACK TO JOHANNESBURG USING THE SAME ROUTE.

- 7.1.1.5. JOHANNESBURG PARK CENTRAL TAXI RANK/JACK MINCER (Origin), MIDRAND MAIN TAXI RANK @ HALFWAY HOUSE (Destination) - GPCOJATA0339(1001KS1001KN00051463)FROM JOHANNESBURG PARK CENTRAL TAXI RANK/ JACK MINCER IN NOORD STREET INTO TWIST STREET, INTO CLARENDON PLACE, INTO LOUIS BOTHA AVENUE, INTO HOUGHTON DRIVE, INTO N1 NORTH. RIGHT MALBORO DRIVE, LEFT INTO MAIN PRETORIA ROAD VIA KELVIN, RIGHT INTO GIBSON DRIVE, INTO BUCCLEUCH SHOPPING CENTRE, BACK INTO MAIN PRETORIA ROAD, RIGHT INTO WOODMEAD DRIVE, RIGHT INTO WOODMEAD SHOPPING CENTRE (OFF-LOAD & PICK-UP PASSENGERS), BACK INTO WOODMEAD DRIVE, TURN RIGHT INTO R564, WOODMEAD NORTH, TURN LEFT INTO MAIN PRETORIA ROAD, TURN LEFT INTO ALLANDALE DRIVE, TURN RIGHT INTO BEKKER STREET, INTO WATERFALL PARK (OFF-LOAD & PICK-UP PASSENGERS), PROCEED INTO VORNA VALLEY SHOPPING CENTRE, BACK INTO LEVER ROAD, PROCEED TO HALFWAY SHOPPING CENTRE, BACK TO LEVER ROAD, INTO MIDWAY SHOPPING CENTRE, PROCEED TO SUPER SPAR SHOPPING CENTRE, PROCEED TO CARLSWALD SURBURB, BACK INTO LEVER ROAD, PROCEED TO MIDWAY SHOPPING CENTRE, PROCEED INTO VODA WORLD, THEN PROCEED TO NOORDWYK SHOPPING CENTRE, BACK INTO LEVER ROAD, INTO LE ROUX AVE, VIA CENETARY CENTRE, INTO GRAND CENTRAL (OFF-LOAD & PICK UP PASSENGERS), BACK INTO RICHARDS AVENUE, VIA GALLAGER ESTATE, TURN INTO MAIN PRETORIA ROAD, INTO HALFWAY HOUSE TAXI RANK, TURN RIGHT INTO MAIN PRETORIA ROAD VIA CROWTHRONE, BACK INTO MAIN PRETORIA ROAD, INTO COOPERATE PARK INDUSTRY, BACK TO PRETORIA ROAD INTO COOPERATES PARK NORTH, TURN RIGHT INTO SAMRAND PARK, TURN LEFT INTO OLIEVENHOUTBOSCH VIA KOSMOSDAL INDUSTRY (PICK UP & OFF-LOAD), INTO SAMRAND INDUSTRIAL AREA, BACK WITH THE SAME ROUTE TO JOHANNESBURG IN REVERSE.
- 7.1.1.6. JOHANNESBURG PARK CENTRAL TAXI RANK/JACK MINCER (Origin), NORWOOD BUS AND TAXI TERMINAL AT ATHOL AND HAMLIN STREET (Destination) - GPCOJATA0321(1001KS1001L300051464)FROM JOHANNESBURG PARK CENTRAL TAXI RANK/ JACK MINCER TAXI RANK, LEFT INTO TWIST STREET, INTO CLAREDON PLACE, LOUIS BOTHA, TURN LEFT INTO OSBORN DRIVE, TURN RIGHT INTO GRANT AVENUE, PROCEED INTO 6TH AVENUE, TURN RIGHT INTO NORWOOD SHOPPING CENTRE, BACK INTO 6TH AVENUE, TURN RIGHT INTO HAMLIN EXTENSION, TURN INTO BUS AND TAXI TERMINAL AT ATHOL ROAD, BACK INTO HAMLIN STREET, TURN RIGHT INTO SCOTTS STREET (OFF-LOAD & PICK UP PASSENGERS), BACK INTO HAMLIN STREET, INTO BUS & TAXI TERMINAL AND RETURN VIA THE SAME ROUTE IN REVERSE.
- 7.1.1.7. RANDBURG MALL TAXI RANK @ JAN SMUTS & HENDRICK VERWOERD DRIVE (Origin), JOHANNESBURG PARK CENTRAL TAXI RANK/JACK MINCER (Destination) - GPCOJATA0340(1001L81001KS00051471)FROM RANDBURG MALL TAXI RANK AT JAN SMUTS AND HENDRICK VERWOERD AVENUES, TURN RIGHT INTO JAN SMUTS AVENUE, LEFT INTO WELLS AVENUE, PROCEED INTO MAIN AVENUE, RIGHT INTO 4TH AVENUE, PROCEED INTO 7TH AVENUE, LEFT INTO NEW TOWN AVENUE, VIA KILLARNEY, RIGHT INTO JOE SLOVO DRIVE, PROCEED INTO HOUGHTON DRIVE, RIGHT INTO LOUIS BOTHA AVENUE, TURN LEFT INTO CLAIM STREET, TURN RIGHT INTO PLEIN STREET INTO JACK MINCER/PARK CENTRAL TAXI RANK.

RETURN JOURNEY: LEFT INTO TWIST STREET, RIGHT INTO CLAREDON PLACE, THEN FOLLOW THE ROUTE AS ABOVE.

1) AOGPGP0110686 2) JL HOBYANI 6003225532082

^{3) 94 3}RD AVE, ALEXANDRA, JOHANNESBURG, 2090

4 4) not available New OL

6)

ALEXANDRA TAXI ASSOCIATION 5) 1 x 14 (Seating) Gazette Number: GPGWR294(NEW APPL) (30 Jun 2017)

- 7.1.) Proposed List of Routes
- 7.1.1.) Minibus taxi-type service
- 7.1.1.1. JOHANNESBURG PARK CENTRAL TAXI RANK/JACK MINCER (Origin), MODDERFONTEIN BUS AND TAXI TERMINUS (Destination) - GPCOJATA0322(1001KS1001L400051465)FROM JOHANNESBURG PARK CENTRAL TAXI RANK/ JACK MINCER, TURN LEFT INTO TWIST STREET AND TURN RIGHT INTO CLARENDON PLACE JOINING LOUIS BOTHA AVENUE. PROCEEDING TO ORANGE GROVE AND RIGHT INTO DUNNATOR STREET, LEFT INTO HATHORN STREET STRAIGHT INTO GEORGE AVENUE AND RIGHT INTO CLUB STREET, RIGHT INTO 8TH AVENUE, RIGHT INTO 4TH STREET, TURN LEFT INTO VAN RIEBEECK IN EDENVALE AND PROCEED WITH VAN RIEBEECK STREET, TURN RIGHT INTO GREENSTONE SHOPPING CENTRE, BACK INTO EDENVALE ROAD THEN PROCEED LONGMEADOW BUSSINESS PARK (OFF-LOAD AND LOAD PASSENGERS AT EAST CIRCLE), TURN LEFT INTO MODDERFONTEIN ROAD, (R25), CURVE LEFT INTO JOHANNESBURG ROAD, PROCEEDING INTO CANRENARY STREET, LEFT HIGH STREET, LEFT AGAIN INTO BLOEMFONTEIN AVENUE, UP TO MODDERFONTEIN BUS AND TAXI TERMINUS.

RETURN JOURNEY: BACK INTO BLOEFONTEIN AVENUE, INTO GEORGE STREET, RIGHT INTO MODDERFONTEIN ROAD (R25) CIRCLE, INTO FOUNDERS VIEW BUSINESS INDUSTRY, BACK INTO MODDERFONTEIN ROAD (R25) INTO THE SAME ROUTE DESCRIBED ABOVE TO JOHANNESBURG.

- 7.1.1.2. JOHANNESBURG PARK CENTRAL TAXI RANK/JACK MINCER (Origin), NORWOOD BUS AND TAXI TERMINAL AT ATHOL AND HAMLIN STREET (Destination) - GPCOJATA0321(1001KS1001L300051464)FROM JOHANNESBURG PARK CENTRAL TAXI RANK/ JACK MINCER TAXI RANK, LEFT INTO TWIST STREET, INTO CLAREDON PLACE, LOUIS BOTHA, TURN LEFT INTO OSBORN DRIVE, TURN RIGHT INTO GRANT AVENUE, PROCEED INTO 6TH AVENUE, TURN RIGHT INTO NORWOOD SHOPPING CENTRE, BACK INTO 6TH AVENUE, TURN RIGHT INTO HAMLIN EXTENSION, TURN INTO BUS AND TAXI TERMINAL AT ATHOL ROAD, BACK INTO HAMLIN STREET, TURN RIGHT INTO SCOTTS STREET (OFF-LOAD & PICK UP PASSENGERS), BACK INTO HAMLIN STREET, INTO BUS & TAXI TERMINAL AND RETURN VIA THE SAME ROUTE IN REVERSE.
- 7.1.1.3. ALEXANDRA MAIN TAXI RANK @ 15TH AVENUE (Origin), JOHANNESBURG PARK CENTRAL TAXI RANK/JACK MINCER (Destination) - GPCOJATA0326(1001KI1001KS00051476)FROM ALEXANDRA MAIN TAXI RANK @ 15TH AVENUE, RIGHT INTO ROOSEVELDT, RIGHT INTO WATT STREET INTO PAN AFRICA TAXI RANK, LEFT INTO 3RD STREET, RIGHT INTO WATT STREET, LEFT INTO MAIN PRETORIA ROAD PROCEED INTO LOUIS BOTHA AVENUE VIA BALFOUR SHOPPING CENTRE VIA ORANGE GROVE VIA YEOVILLE PROCEED TO CLAREDON PLACE PROCEED TO KLEIN STREET, LEFT INTO BREE STREET, LEFT INTO TWIST STREET INTO JACK MINCER/PARK CENTRAL TAXI RANK.

RETURN JOURNEY: TURN LEFT INTO TWIST INTO CLAREDON PLACE THEN USE THE SAME ROUTE AS ABOVE.

ALTERNATIVE RETURN JOURNEY:

FROM JACK MINCER, LEFT INTO TWIST, TURN RIGHT INTO CLAREDON PLACE, PROCEED TO LOUIS BOTHA, TURN LEFT INTO HOUGHTON DRIVE, PROCEED TO JOE SLOVO DRIVE, RIGHT INTO N1 SOUTH INTO N1 NORTH, OFF-RAMP INTO GREYSTON DRIVE, TURN RIGHT INTO GREYSTON DRIVE, PROCEED TO RAUTENBACH STREET, LEFT INTO FOX STREET, RIGHT INTO THORA CRESENT, LEFT MAIN PRETORIA ROAD, RIGHT INTO 4TH STREET IN MALBORO, RIGHT INTO 1ST AVENUE, LEFT INTO VASCO DA GAMA, RIGHT INTO 16TH AVENUE, RIGHT INTO SELBOURNE STREET INTO 15 TH AVENUE MAIN TAXI RANK.

7.1.1.4. ALEXANDRA MAIN TAXI RANK @ 15TH AVENUE (Origin), NATALSPRUIT HOSPITAL TAXI RANK IN KATLEHONG (Destination) - GPCOJATA0323(1001KI1001L510051478)FROM ALEXANDRA MAIN TAXI RANK @ 15TH AVENUE, TURN RIGHT INTO ROOSEVELT, TURN RIGHT INTO WATT STREET, TURN LEFT INTO 2ND STREET, TURN INTO PAN AFRICA TAXI RANK, TURN LEFT INTO LONDON ROAD, TURN RIGHT INTO CANNING ROAD, INTO MAIN ROAD THEN PROCEED TO WORDSWORTH ROAD, TURN LEFT INTO MODDERFONTEIN ROAD, LEFT INTO N3, LEFT INTO R103, INTO REEF ROAD, INTO MASAKHANE STREET, INTO KGOTSO STREET, RIGHT INTO NATALSPRUIT TAXI RANK IN KATLEHONG.

RETURN JOURNEY: FROM KATLEHONG WITH THE SAME ROUTE UP TO PAN AFRICA TAXI RANK, LEFT INTO SECOND STREET, RIGHT INTO SELBOURNE STREET, LEFT INTO 12TH AVENUE, RIGHT INTO SELBOURNE NORTH, RIGHT INTO 15TH AVENUE, LEFT INTO SELBOURNE, RIGHT INTO 18TH AVENUE, LEFT INTO ROOSEVELDT VIA FAR EASTBANK, RIGHT INTO FAR EASTBANK DRIVE, LEFT INTO AFRICA STREET, INTO SOUTH AFIRICA CRESCENT INTO TSUTSUMANI VILLAGE AND RETURN TO 15TH AVENUE TAXI RANK.

- 7.1.1.5. ALEXANDRA MAIN TAXI RANK @ 15TH AVENUE (Origin), ALEXANDRA LOCAL OPERATIONS (Destination) -GPCOJATA0327(1001KI1001L900051483)FROM ALEXANDRA MAIN TAXI RANK AT 15TH AVENUE ALEXANDRA VIA THE FOLLOWING ROUTES TO PAN AFRICA: SELBOURNE STREET, INTO JOE NHLANHLA STREET, VASCO DA GAM, MALBORO, ROOSEVELT, EASTBANK, TSUTSUMANI VILLAGE AND LONDON ROAD, AND BACK INTO THE RANK AT 15TH AVENUE RANK, IN REVERSE.
- 7.1.1.6. ALEXANDRA MAIN TAXI RANK @ 15TH AVENUE (Origin), JOHANNESBURG TEMPORARY ALLOCATED TAXI RANK @ CNR ALBERT & DELVERS STREET (Destination) - GPCOJATA0324(1001KI1001L600051484)FROM ALEXANDRA MAIN TAXI RANK AT 15TH AVENUE, RIGHT INTO ROOSEVELDT STREET, RIGHT INTO WATT STREET INTO PAN AFRICA TAXI RANK, LEFT INTO 3RD STREET, RIGHT INTO WATT STREET, LEFT INTO MAIN PRETORIA ROAD, PROCEED TO LOUIS BOTHA AVENUE, PROCEED TO CLARENDON PLACE, PROCEED TO KLEIN STREET, PROCEED INTO VON WILLIEGH STREET, LEFT INTO JOHANNESBURG TEMPOARY ALLOCATED TAXI RANK @ CORNER OF ALBERT AND DELVERS STREET).

RETURN JOURNEY, WITH THE SAME ROUTE UP TO PAN AFRICA TAXI RANK, LEFT INTO 2ND STREET, PROCEED TO SELBOURNE STREET, LEFT INTO 12TH AVENUE, RIGHT INTO SELBOURNE NORTH, RIGHT INTO 15TH AVENUE, LEFT INTO SELBOURNE, RIGHT INTO 18TH AVENUE, LEFT INTO ROOSEVELDT VIA EASTBANK, FAR EASTBANK, RIGHT INTO FAR EASTBANK DRIVE, LEFT INTO SOUTH AFRICA CRESCENT IN TSUTSUMANI VILLAGE, BACK USING SAME ROUTE TO 15TH AVENUE TAXI RANK.

- 7.1.1.7. JOHANNESBURG PARK CENTRAL TAXI RANK/JACK MINCER (Origin), LIMBRO PARK BUSINESS CENTRE TEMPORARY ALLOCATED TAXI RANK (Destination) - GPCOJATA0313(1001KS1001KW00051462)FROM JOHANNESBURG PARK CENTRAL TAXI RANK, TURN RIGHT INTO TWIST, CLAREDON PLACE, LOUIS BOTHA AVENUE, RIGHT INTO DUNNATOR, HATHORN, LEFT VILJOEN, JOSEPH AVENUE, ATHOL, JOHANESSBURG ROAD. LEFT INTO 2ND STREET, CORLET DRIVE, VAN DER LINDE, CANNING ROAD, MAIN ROAD, SHAKESPEARE ROAD, RIGHT VICTORIA ROAD, LEFT INTO SHERDIDAN ROAD, RIGHT INTO LONDON ROAD, LEFT INTO 1ST ROAD, LEFT INTO 2ND AVENUE, RIGHT INTO 3RD ROAD, LEFT INTO MALBORO ROAD, RIGHT INTO LIMBRO PARK BUSINESS CENTRE TEMPORARY ALLOCATED TAXI RANK AND RETURN WITH THE SAME ROUTE IN REVERSE.
- 7.1.1.8. JOHANNESBURG PARK CENTRAL TAXI RANK/JACK MINCER (Origin), LIMBRO PARK BUSINESS CENTRE TEMPORARY ALLOCATED TAXI RANK (Destination) - GPCOJATA0332(1001KS1001KW00051456)FROM JCK MINCER PARK CENTRAL TAXI RANK, TURN LEFT INTO TWIST, TURN RIGHT INTO CLARANDON PLACE, PROCEED INTO LOUI BOTHA AVE, TURN RIGHT INTO HATHON STREET, TURNLEFT INTO JOSEPH STREET, TURN RIGHT INTO ATHOL, TURN LEFT INTO JHB ROAD, TURN LEFT MODDERFONTEIN ROAD, TURN LEFT WORDSWORTH STREET, TURN RIGHT INTO SHAKESPEAR STREET,
- 7.1.1.9. JOHANNESBURG JACK MINCER TAXI RANK (Origin), QUEENS (Parktown Estate) (Destination) -GPCOJATA0341(1001YI135KIH00058476)FROM JOHANNESBURG PARK CENTRAL / JACK MINCER TAXI RANK, LOAD, TURN RIGHT INTO TWIST STREET, TURN LEFT INTO CLARENDON PLACE, TURN LEFT INTO BOUNDARY ROAD, TURN LEFT INTO RIDGE ROAD, TURN RIGHT INTO YORK STREET, PROCEED INTO JUBILEE STREET, TURN RIGHT INTO QUEENS STREET, PROCEED TO JOHANNESBURG HOSPITAL TAXI RANK, DROP OFF AND LOAD.

RETURN ROUTE

FROM JOHANNEBSURG HOSPITAL TAXI RANK, LOAD, TURN LEFT INTO JUBILEE STREET, PROCEED AND TURN LEFT INTO RIDGE ROAD, TURN RIGHT INTO BOUNDARY ROAD, TURN RIGHT INTO WILLIES ROAD, TURN LEFT INTO CLAIM STREET, TURN RIGHT INTO PLEIN STREET, PROCEED INTO JOHANNESBURG PARK CENTRAL TAXI RANK, DROP OFF AND LOAD.

7.1.1.1 ALEXANDRA MAIN TAXI RANK @ 15TH AVENUE (Origin), DOORNFONEIN BUS AND TAXI TERMINALS (RANK) (Destination) - GPCOJATA0314(1001KI1001KX00051488)FROM ALEXANDRA MAIN TAXI RANK AT 15TH AVENUE, TURN RIGHT INTO ROOSEVELDT, RIGHT INTO WATT STREET, PROCEED TO PAN AFRICA TAXI RANK TURN LEFT INTO 3RD STREET, TURN RIGHT INTO WATT STREET, TURN LEFT INTO MAIN PRETORIA ROAD PROCEED INTO LOUIS BOTHA AVENUE, TURN LEFT INTO JOE SLOVO DRIVE, LEFT INTO ST ANDREWS STREET, TURN RIGHT INTO BUS AND TAXI TERMINALS IN DOORFONTEIN.

RETURN JOURNEY: TURN RIGHT INTO CHARLES STREET, BACK INTO JOE SLOVO, RETURN JOUNEY AS DESCRIBED ABOVE IN REVERSE.

1) AOGPGP0110686 2) JL HOBYANI 6003225532082

3) 94 3RD AVE, ALEXANDRA, JOHANNESBURG, 2090

5 4) not available New OL

6)

ALEXANDRA TAXI ASSOCIATION 5) 1 x 14 (Seating) Gazette Number: GPGWR294(NEW APPL) (30 Jun 2017)

- 7.1.) Proposed List of Routes
- 7.1.1.) Minibus taxi-type service
- 7.1.1.1. JOHANNESBURG PARK CENTRAL TAXI RANK/JACK MINCER (Origin), LIMBRO PARK BUSINESS CENTRE TEMPORARY ALLOCATED TAXI RANK (Destination) - GPCOJATA0332(1001KS1001KW00051456)FROM JCK MINCER PARK CENTRAL TAXI RANK, TURN LEFT INTO TWIST, TURN RIGHT INTO CLARANDON PLACE, PROCEED INTO LOUI BOTHA AVE, TURN RIGHT INTO HATHON STREET, TURNLEFT INTO JOSEPH STREET, TURN RIGHT INTO ATHOL, TURN LEFT INTO JHB ROAD, TURN LEFT MODDERFONTEIN ROAD, TURN LEFT WORDSWORTH STREET, TURN RIGHT INTO SHAKESPEAR STREET,
- 7.1.1.2. JOHANNESBURG PARK CENTRAL TAXI RANK/JACK MINCER (Origin), LIMBRO PARK BUSINESS CENTRE TEMPORARY ALLOCATED TAXI RANK (Destination) - GPCOJATA0313(1001KS1001KW00051462)FROM JOHANNESBURG PARK CENTRAL TAXI RANK, TURN RIGHT INTO TWIST, CLAREDON PLACE, LOUIS BOTHA AVENUE, RIGHT INTO DUNNATOR, HATHORN, LEFT VILJOEN, JOSEPH AVENUE, ATHOL, JOHANESSBURG ROAD. LEFT INTO 2ND STREET, CORLET DRIVE, VAN DER LINDE, CANNING ROAD, MAIN ROAD, SHAKESPEARE ROAD, RIGHT VICTORIA ROAD, LEFT INTO SHERDIDAN ROAD, RIGHT INTO LONDON ROAD, LEFT INTO 1ST ROAD, LEFT INTO 2ND AVENUE, RIGHT INTO 3RD ROAD, LEFT INTO MALBORO ROAD, RIGHT INTO LIMBRO PARK BUSINESS CENTRE TEMPORARY ALLOCATED TAXI RANK AND RETURN WITH THE SAME ROUTE IN REVERSE.
- 7.1.1.3. ALEXANDRA MAIN TAXI RANK @ 15TH AVENUE (Origin), ALEXANDRA LOCAL OPERATIONS (Destination) -GPCOJATA0327(1001KI1001L900051483)FROM ALEXANDRA MAIN TAXI RANK AT 15TH AVENUE ALEXANDRA VIA THE FOLLOWING ROUTES TO PAN AFRICA: SELBOURNE STREET, INTO JOE NHLANHLA STREET, VASCO DA GAM, MALBORO, ROOSEVELT, EASTBANK, TSUTSUMANI VILLAGE AND LONDON ROAD, AND BACK INTO THE RANK AT 15TH AVENUE RANK, IN REVERSE.
- 7.1.1.4. ALEXANDRA MAIN TAXI RANK @ 15TH AVENUE (Origin), JOHANNESBURG TEMPORARY ALLOCATED TAXI RANK @ CNR ALBERT & DELVERS STREET (Destination) - GPCOJATA0324(1001KI1001L600051484)FROM ALEXANDRA MAIN TAXI RANK AT 15TH AVENUE, RIGHT INTO ROOSEVELDT STREET, RIGHT INTO WATT STREET INTO PAN AFRICA TAXI RANK, LEFT INTO 3RD STREET, RIGHT INTO WATT STREET, LEFT INTO MAIN PRETORIA ROAD, PROCEED TO LOUIS BOTHA AVENUE, PROCEED TO CLARENDON PLACE, PROCEED TO KLEIN STREET, PROCEED INTO VON WILLIEGH STREET, LEFT INTO JOHANNESBURG TEMPOARY ALLOCATED TAXI RANK @ CORNER OF ALBERT AND DELVERS STREET).

RETURN JOURNEY, WITH THE SAME ROUTE UP TO PAN AFRICA TAXI RANK, LEFT INTO 2ND STREET, PROCEED TO SELBOURNE STREET, LEFT INTO 12TH AVENUE, RIGHT INTO SELBOURNE NORTH, RIGHT INTO 15TH AVENUE, LEFT INTO SELBOURNE, RIGHT INTO 18TH AVENUE, LEFT INTO ROOSEVELDT VIA EASTBANK, FAR EASTBANK, RIGHT INTO FAR EASTBANK DRIVE, LEFT INTO SOUTH AFRICA CRESCENT IN TSUTSUMANI VILLAGE, BACK USING SAME ROUTE TO 15TH AVENUE TAXI RANK.

7.1.1.5. ALEXANDRA MAIN TAXI RANK @ 15TH AVENUE (Origin), DOORNFONEIN BUS AND TAXI TERMINALS (RANK) (Destination) - GPCOJATA0314(1001KI1001KX00051488)FROM ALEXANDRA MAIN TAXI RANK AT 15TH AVENUE, TURN RIGHT INTO ROOSEVELDT, RIGHT INTO WATT STREET, PROCEED TO PAN AFRICA TAXI RANK TURN LEFT INTO 3RD STREET, TURN RIGHT INTO WATT STREET, TURN LEFT INTO MAIN PRETORIA ROAD PROCEED INTO LOUIS BOTHA AVENUE, TURN LEFT INTO JOE SLOVO DRIVE, LEFT INTO ST ANDREWS STREET, TURN RIGHT INTO BUS AND TAXI TERMINALS IN DOORFONTEIN.

RETURN JOURNEY: TURN RIGHT INTO CHARLES STREET, BACK INTO JOE SLOVO, RETURN JOUNEY AS DESCRIBED ABOVE IN REVERSE.

7.1.1.6. ALEXANDRA MAIN TAXI RANK @ 15TH AVENUE (Origin), NATALSPRUIT HOSPITAL TAXI RANK IN KATLEHONG (Destination) - GPCOJATA0323(1001KI1001L510051478)FROM ALEXANDRA MAIN TAXI RANK @ 15TH AVENUE, TURN RIGHT INTO ROOSEVELT, TURN RIGHT INTO WATT STREET, TURN LEFT INTO 2ND STREET, TURN INTO PAN AFRICA TAXI RANK, TURN LEFT INTO LONDON ROAD, TURN RIGHT INTO CANNING ROAD, INTO MAIN ROAD THEN PROCEED TO WORDSWORTH ROAD, TURN LEFT INTO MODDERFONTEIN ROAD, LEFT INTO N3, LEFT INTO R103, INTO REEF ROAD, INTO MASAKHANE STREET, INTO KGOTSO STREET, RIGHT INTO NATALSPRUIT TAXI RANK IN KATLEHONG.

RETURN JOURNEY: FROM KATLEHONG WITH THE SAME ROUTE UP TO PAN AFRICA TAXI RANK, LEFT INTO

SECOND STREET, RIGHT INTO SELBOURNE STREET, LEFT INTO 12TH AVENUE, RIGHT INTO SELBOURNE NORTH, RIGHT INTO 15TH AVENUE, LEFT INTO SELBOURNE, RIGHT INTO 18TH AVENUE, LEFT INTO ROOSEVELDT VIA FAR EASTBANK, RIGHT INTO FAR EASTBANK DRIVE, LEFT INTO AFRICA STREET, INTO SOUTH AFIRICA CRESCENT INTO TSUTSUMANI VILLAGE AND RETURN TO 15TH AVENUE TAXI RANK.

7.1.1.7. ALEXANDRA MAIN TAXI RANK @ 15TH AVENUE (Origin), JOHANNESBURG PARK CENTRAL TAXI RANK/JACK MINCER (Destination) - GPCOJATA0326(1001KI1001KS00051476)FROM ALEXANDRA MAIN TAXI RANK @ 15TH AVENUE, RIGHT INTO ROOSEVELDT, RIGHT INTO WATT STREET INTO PAN AFRICA TAXI RANK, LEFT INTO 3RD STREET, RIGHT INTO WATT STREET, LEFT INTO MAIN PRETORIA ROAD PROCEED INTO LOUIS BOTHA AVENUE VIA BALFOUR SHOPPING CENTRE VIA ORANGE GROVE VIA YEOVILLE PROCEED TO CLAREDON PLACE PROCEED TO KLEIN STREET, LEFT INTO BREE STREET, LEFT INTO TWIST STREET INTO JACK MINCER/PARK CENTRAL TAXI RANK.

RETURN JOURNEY: TURN LEFT INTO TWIST INTO CLAREDON PLACE THEN USE THE SAME ROUTE AS ABOVE.

ALTERNATIVE RETURN JOURNEY:

FROM JACK MINCER, LEFT INTO TWIST, TURN RIGHT INTO CLAREDON PLACE, PROCEED TO LOUIS BOTHA, TURN LEFT INTO HOUGHTON DRIVE, PROCEED TO JOE SLOVO DRIVE, RIGHT INTO N1 SOUTH INTO N1 NORTH, OFF-RAMP INTO GREYSTON DRIVE, TURN RIGHT INTO GREYSTON DRIVE, PROCEED TO RAUTENBACH STREET, LEFT INTO FOX STREET, RIGHT INTO THORA CRESENT, LEFT MAIN PRETORIA ROAD, RIGHT INTO 4TH STREET IN MALBORO, RIGHT INTO 1ST AVENUE, LEFT INTO VASCO DA GAMA, RIGHT INTO 16TH AVENUE, RIGHT INTO SELBOURNE STREET INTO 15 TH AVENUE MAIN TAXI RANK.

7.1.1.8. JOHANNESBURG JACK MINCER TAXI RANK (Origin), QUEENS (Parktown Estate) (Destination) -GPCOJATA0341(1001YI135KIH00058476)FROM JOHANNESBURG PARK CENTRAL / JACK MINCER TAXI RANK, LOAD, TURN RIGHT INTO TWIST STREET, TURN LEFT INTO CLARENDON PLACE, TURN LEFT INTO BOUNDARY ROAD, TURN LEFT INTO RIDGE ROAD, TURN RIGHT INTO YORK STREET, PROCEED INTO JUBILEE STREET, TURN RIGHT INTO QUEENS STREET, PROCEED TO JOHANNESBURG HOSPITAL TAXI RANK, DROP OFF AND LOAD.

RETURN ROUTE

FROM JOHANNEBSURG HOSPITAL TAXI RANK, LOAD, TURN LEFT INTO JUBILEE STREET, PROCEED AND TURN LEFT INTO RIDGE ROAD, TURN RIGHT INTO BOUNDARY ROAD, TURN RIGHT INTO WILLIES ROAD, TURN LEFT INTO CLAIM STREET, TURN RIGHT INTO PLEIN STREET, PROCEED INTO JOHANNESBURG PARK CENTRAL TAXI RANK, DROP OFF AND LOAD.

1) AOGPGP01106 7	86 2) JL HOBYANI 6003225532082	3) 94 3RD AVE, ALEXANDRA, JOHANNESBURG, 2090 ALEXANDRA TAXI ASSOCIATION
4) not available	New OL	5) 1 x 14 (Seating)
6)		Gazette Number: GPGWR294(NEW APPL) (30 Jun
		2017)

7.1.) Proposed List of Routes

7.1.1.) Minibus taxi-type service

7.1.1.1. JOHANNESBURG JACK MINCER TAXI RANK (Origin), QUEENS (Parktown Estate) (Destination) -GPCOJATA0341(1001YI135KIH00058476)FROM JOHANNESBURG PARK CENTRAL / JACK MINCER TAXI RANK, LOAD, TURN RIGHT INTO TWIST STREET, TURN LEFT INTO CLARENDON PLACE, TURN LEFT INTO BOUNDARY ROAD, TURN LEFT INTO RIDGE ROAD, TURN RIGHT INTO YORK STREET, PROCEED INTO JUBILEE STREET, TURN RIGHT INTO QUEENS STREET, PROCEED TO JOHANNESBURG HOSPITAL TAXI RANK, DROP OFF AND LOAD.

RETURN ROUTE

FROM JOHANNEBSURG HOSPITAL TAXI RANK, LOAD, TURN LEFT INTO JUBILEE STREET, PROCEED AND TURN LEFT INTO RIDGE ROAD, TURN RIGHT INTO BOUNDARY ROAD, TURN RIGHT INTO WILLIES ROAD, TURN LEFT INTO CLAIM STREET, TURN RIGHT INTO PLEIN STREET, PROCEED INTO JOHANNESBURG PARK CENTRAL TAXI RANK, DROP OFF AND LOAD.

7.1.1.2. ALEXANDRA MAIN TAXI RANK @ 15TH AVENUE (Origin), JOHANNESBURG TEMPORARY ALLOCATED TAXI RANK @ CNR ALBERT & DELVERS STREET (Destination) - GPCOJATA0324(1001KI1001L600051484)FROM ALEXANDRA MAIN TAXI RANK AT 15TH AVENUE, RIGHT INTO ROOSEVELDT STREET, RIGHT INTO WATT STREET INTO PAN AFRICA TAXI RANK, LEFT INTO 3RD STREET, RIGHT INTO WATT STREET, LEFT INTO MAIN PRETORIA ROAD, PROCEED TO LOUIS BOTHA AVENUE, PROCEED TO CLARENDON PLACE, PROCEED TO KLEIN STREET, PROCEED INTO VON WILLIEGH STREET, LEFT INTO JOHANNESBURG TEMPOARY ALLOCATED TAXI RANK @ CORNER OF ALBERT AND DELVERS STREET).

RETURN JOURNEY, WITH THE SAME ROUTE UP TO PAN AFRICA TAXI RANK, LEFT INTO 2ND STREET, PROCEED TO SELBOURNE STREET, LEFT INTO 12TH AVENUE, RIGHT INTO SELBOURNE NORTH, RIGHT INTO 15TH AVENUE, LEFT INTO SELBOURNE, RIGHT INTO 18TH AVENUE, LEFT INTO ROOSEVELDT VIA EASTBANK, FAR EASTBANK, RIGHT INTO FAR EASTBANK DRIVE, LEFT INTO SOUTH AFRICA CRESCENT IN TSUTSUMANI VILLAGE, BACK USING SAME ROUTE TO 15TH AVENUE TAXI RANK.

7.1.1.3. ALEXANDRA MAIN TAXI RANK @ 15TH AVENUE (Origin), DOORNFONEIN BUS AND TAXI TERMINALS (RANK) (Destination) - GPCOJATA0314(1001KI1001KX00051488)FROM ALEXANDRA MAIN TAXI RANK AT 15TH AVENUE, TURN RIGHT INTO ROOSEVELDT, RIGHT INTO WATT STREET, PROCEED TO PAN AFRICA TAXI RANK TURN LEFT INTO 3RD STREET, TURN RIGHT INTO WATT STREET, TURN LEFT INTO MAIN PRETORIA ROAD PROCEED INTO LOUIS BOTHA AVENUE, TURN LEFT INTO JOE SLOVO DRIVE, LEFT INTO ST ANDREWS STREET, TURN RIGHT INTO BUS AND TAXI TERMINALS IN DOORFONTEIN.

RETURN JOURNEY: TURN RIGHT INTO CHARLES STREET, BACK INTO JOE SLOVO, RETURN JOUNEY AS DESCRIBED ABOVE IN REVERSE.

7.1.1.4. ALEXANDRA MAIN TAXI RANK @ 15TH AVENUE (Origin), JOHANNESBURG PARK CENTRAL TAXI RANK/JACK MINCER (Destination) - GPCOJATA0326(1001KI1001KS00051476)FROM ALEXANDRA MAIN TAXI RANK @ 15TH AVENUE, RIGHT INTO ROOSEVELDT, RIGHT INTO WATT STREET INTO PAN AFRICA TAXI RANK, LEFT INTO 3RD STREET, RIGHT INTO WATT STREET, LEFT INTO MAIN PRETORIA ROAD PROCEED INTO LOUIS BOTHA AVENUE VIA BALFOUR SHOPPING CENTRE VIA ORANGE GROVE VIA YEOVILLE PROCEED TO CLAREDON PLACE PROCEED TO KLEIN STREET, LEFT INTO BREE STREET, LEFT INTO TWIST STREET INTO JACK MINCER/PARK CENTRAL TAXI RANK.

RETURN JOURNEY: TURN LEFT INTO TWIST INTO CLAREDON PLACE THEN USE THE SAME ROUTE AS ABOVE.

ALTERNATIVE RETURN JOURNEY:

FROM JACK MINCER, LEFT INTO TWIST, TURN RIGHT INTO CLAREDON PLACE, PROCEED TO LOUIS BOTHA, TURN LEFT INTO HOUGHTON DRIVE, PROCEED TO JOE SLOVO DRIVE, RIGHT INTO N1 SOUTH INTO N1 NORTH, OFF-RAMP INTO GREYSTON DRIVE, TURN RIGHT INTO GREYSTON DRIVE, PROCEED TO RAUTENBACH STREET, LEFT INTO FOX STREET, RIGHT INTO THORA CRESENT, LEFT MAIN PRETORIA ROAD, RIGHT INTO 4TH STREET IN MALBORO, RIGHT INTO 1ST AVENUE, LEFT INTO VASCO DA GAMA, RIGHT INTO 16TH AVENUE, RIGHT INTO SELBOURNE STREET INTO 15 TH AVENUE MAIN TAXI RANK.

7.1.1.5. ALEXANDRA MAIN TAXI RANK @ 15TH AVENUE (Origin), NATALSPRUIT HOSPITAL TAXI RANK IN KATLEHONG (Destination) - GPCOJATA0323(1001KI1001L510051478)FROM ALEXANDRA MAIN TAXI RANK @ 15TH AVENUE, TURN RIGHT INTO ROOSEVELT, TURN RIGHT INTO WATT STREET, TURN LEFT INTO 2ND STREET, TURN INTO PAN AFRICA TAXI RANK, TURN LEFT INTO LONDON ROAD, TURN RIGHT INTO CANNING ROAD, INTO MAIN ROAD THEN PROCEED TO WORDSWORTH ROAD, TURN LEFT INTO MODDERFONTEIN ROAD, LEFT INTO N3, LEFT INTO R103, INTO REEF ROAD, INTO MASAKHANE STREET, INTO KGOTSO STREET, RIGHT INTO NATALSPRUIT TAXI RANK IN KATLEHONG.

RETURN JOURNEY: FROM KATLEHONG WITH THE SAME ROUTE UP TO PAN AFRICA TAXI RANK, LEFT INTO SECOND STREET, RIGHT INTO SELBOURNE STREET, LEFT INTO 12TH AVENUE, RIGHT INTO SELBOURNE NORTH, RIGHT INTO 15TH AVENUE, LEFT INTO SELBOURNE, RIGHT INTO 18TH AVENUE, LEFT INTO ROOSEVELDT VIA FAR EASTBANK, RIGHT INTO FAR EASTBANK DRIVE, LEFT INTO AFRICA STREET, INTO SOUTH AFIRICA CRESCENT INTO TSUTSUMANI VILLAGE AND RETURN TO 15TH AVENUE TAXI RANK.

- 7.1.1.6. ALEXANDRA MAIN TAXI RANK @ 15TH AVENUE (Origin), ALEXANDRA LOCAL OPERATIONS (Destination) -GPCOJATA0327(1001KI1001L900051483)FROM ALEXANDRA MAIN TAXI RANK AT 15TH AVENUE ALEXANDRA VIA THE FOLLOWING ROUTES TO PAN AFRICA: SELBOURNE STREET, INTO JOE NHLANHLA STREET, VASCO DA GAM, MALBORO, ROOSEVELT, EASTBANK, TSUTSUMANI VILLAGE AND LONDON ROAD, AND BACK INTO THE RANK AT 15TH AVENUE RANK, IN REVERSE.
- 7.1.1.7. JOHANNESBURG PARK CENTRAL TAXI RANK/JACK MINCER (Origin), LIMBRO PARK BUSINESS CENTRE TEMPORARY ALLOCATED TAXI RANK (Destination) - GPCOJATA0332(1001KS1001KW00051456)FROM JCK MINCER PARK CENTRAL TAXI RANK, TURN LEFT INTO TWIST, TURN RIGHT INTO CLARANDON PLACE, PROCEED INTO LOUI BOTHA AVE, TURN RIGHT INTO HATHON STREET, TURNLEFT INTO JOSEPH STREET, TURN RIGHT INTO ATHOL, TURN LEFT INTO JHB ROAD, TURN LEFT MODDERFONTEIN ROAD, TURN LEFT WORDSWORTH STREET, TURN RIGHT INTO SHAKESPEAR STREET,

- 7.1.1.8. JOHANNESBURG PARK CENTRAL TAXI RANK/JACK MINCER (Origin), NORWOOD BUS AND TAXI TERMINAL AT ATHOL AND HAMLIN STREET (Destination) - GPCOJATA0321(1001KS1001L300051464)FROM JOHANNESBURG PARK CENTRAL TAXI RANK/ JACK MINCER TAXI RANK, LEFT INTO TWIST STREET, INTO CLAREDON PLACE, LOUIS BOTHA, TURN LEFT INTO OSBORN DRIVE, TURN RIGHT INTO GRANT AVENUE, PROCEED INTO 6TH AVENUE, TURN RIGHT INTO NORWOOD SHOPPING CENTRE, BACK INTO 6TH AVENUE, TURN RIGHT INTO HAMLIN EXTENSION, TURN INTO BUS AND TAXI TERMINAL AT ATHOL ROAD, BACK INTO HAMLIN STREET, TURN RIGHT INTO SCOTTS STREET (OFF-LOAD & PICK UP PASSENGERS), BACK INTO HAMLIN STREET, INTO BUS & TAXI TERMINAL AND RETURN VIA THE SAME ROUTE IN REVERSE.
- 7.1.1.9. JOHANNESBURG PARK CENTRAL TAXI RANK/JACK MINCER (Origin), LIMBRO PARK BUSINESS CENTRE TEMPORARY ALLOCATED TAXI RANK (Destination) - GPCOJATA0313(1001KS1001KW00051462)FROM JOHANNESBURG PARK CENTRAL TAXI RANK, TURN RIGHT INTO TWIST, CLAREDON PLACE, LOUIS BOTHA AVENUE, RIGHT INTO DUNNATOR, HATHORN, LEFT VILJOEN, JOSEPH AVENUE, ATHOL, JOHANESBURG ROAD. LEFT INTO 2ND STREET, CORLET DRIVE, VAN DER LINDE, CANNING ROAD, MAIN ROAD, SHAKESPEARE ROAD, RIGHT VICTORIA ROAD, LEFT INTO SHERDIDAN ROAD, RIGHT INTO LONDON ROAD, LEFT INTO 1ST ROAD, LEFT INTO 2ND AVENUE, RIGHT INTO 3RD ROAD, LEFT INTO MALBORO ROAD, RIGHT INTO LIMBRO PARK BUSINESS CENTRE TEMPORARY ALLOCATED TAXI RANK AND RETURN WITH THE SAME ROUTE IN REVERSE.

 AOGPGP01107 0 not available 	00 2) D.P MNDEBELE 7203265491087	,	STREET, GERMISTON, EKURHULENI, PRA TAXI ASSOCIATION
6)		, (),	, GPGWR294(NEW APPL) (30 Jun 2017)

7.1.) Proposed List of Routes

7.1.1.) Minibus taxi-type service

- 7.1.1.1. JOHANNESBURG PARK CENTRAL TAXI RANK/JACK MINCER (Origin), CENTURION TAXI RANK (Destination) -GPCOJATA0310(1001KS1001KT10051459)FROM JOHANNESBURG PARK CENTRAL TAXI RANK, LEFT INTO TWIST STREET,TURN RIGHT CLARENDON PLACE, PROCEED INTO LOUIS BOTHA AVENUE, LEFT INTO HOUGHTON DRIVE, PROCEED TO JOE SLOVO DRIVE PROCEED INTO N1 NORTH, RIGHT INTO OLIFANTSFONTEIN OFF RAMP, LEFT INTO OLD PRETORIA ROAD, RIGHT BRAKFONTEIN ROAD, PROCEED INTO HIGHVELD CBD AREA, BACK INTO OLD PRETORIA ROAD, BACK INTO OLD JOHANESSBURG ROAD,RIGHT INTO ROOIHUIS KRAAL AVE INTO THE SHOPPING COMPLEX, BACK INTO OLD JOHANNESBURG ROAD R101, RIGHT INTO SAREL BAAND STREET, M25,PROCEED VICKI DRIVE (CICULAR), SAREL STREET (M25),RIGHT INTO OLD JOHANESSBURG ROAD, (R101), RIGHT INTO LENCHEN AVENUE, NORTH, SUID STREET, TO CENTURION EXISTING TAXI RANK AND RETURN VIA THE SAME ROUTE.
- 7.1.1.2. ALEXANDRA MAIN TAXI RANK @ 15TH AVENUE (Origin), REEDS SHOPPING CENTRE IN ROOIHUISKRAAL (Destination) - GPCOJATA0303(1001KI1001KL10051454)FROM ALEXANDRA MAIN TAXI RANK AT 15TH AVENUE, TURN RIGHT INTO ROOSEVELT, TURN LEFT INTO WATT STREET VIA PAN AFRICA TAXI RANK, BACK INTO WATT STREET, TURN RIGHT INTO MAIN PRETORIA ROAD, TURN LEFT INTO MALBORO AVENUE, TURN RIGHT INTO N1 NORTH, TURN LEFT INTO ROOI HUISKRAAL OFF RAMP (121) OLD JOHANNESBURG ROAD (R101), TURN LEFT INTO UITSIG AVENUE, TURN LEFT INTO ROOI HUISKRAAL AVENUE, THE REEDS MALL TAXI RANK AND RETURN VIA THE SAME ROUTE IN REVERSE.
- 7.1.1.3. MIDRAND MAIN TAXI RANK @ HALFWAY HOUSE (Origin), CENTURION TAXI RANK (Destination) -GPCOJATA0305(1001KN1001KT10051455)FROM HALFWAY TAXI RANK, RIGHT INTO OLD PRETORIA MAIN ROAD , RIGHT INTO BRAKFONTEIN ROAD, BACK INTO OLD JOHANNESBURG ROAD (R101), RIGHT INTO ROOIHUISKRAAL AVENUE INTO SHOPPING CENTRE , BACK INTO OLD JOHANNESBURG ROAD, RIGHT INTO SAREL BAARD STREET (M25), DROP OFF AND PICK UP AT VICKI DRIVE (CICULAR), BACK INTO SAREL STREET (M25), RIGHT INTO OLD JOHANNESBURG ROAD (R101), RIGHT INTO LENCHEN-AVENUE, PROCCED INTO LENCHEN-AVENUE NORTH, PROCEED INTO SUID STREET, LEFT INTO THE BUS AND TAXI TERMINAL IN CENTURION AND RETURN VIA THE SAME ROUTE IN REVERSE.

7.1.1.4. ALEXANDRA MAIN TAXI RANK @ 15TH AVENUE (Origin), MIDRAND MAIN TAXI RANK @ HALFWAY HOUSE (Destination) - GPCOJATA0337(1001KI1001KN00051475)FROM ALEXANDRA MAIN TAXI RANK @ 15TH AVENUE, RIGHT INTO ROOSEVELDT STREET, RIGHT INTO WATT STREET, INTO PAN AFRICA TAXI RANK, LEFT INTO 3RD STREET, RIGHT INTO WATT STREET, RIGHT INTO PRETORIA MAIN ROAD, VIA KELVIN, LEFT INTO ALLANDALE ROAD, RIGHT INTO PRETORIA MAIN ROAD, RIGHT INTO MAIN STREET AT MIDRAND MAIN TAXI RANK (OFF-LOAD), BACK TO MAIN STREET, RIGHT INTO OLD PRETORIA ROAD, RIGHT INTO GRAND CENTRAL (OFF-LOAD), BACK TO MAIN STREET, RIGHT INTO OLD PRETORIA ROAD, RIGHT INTO GRAND CENTRAL (OFF-LOAD PASSENGERS), BACK TO PRETORIA MAIN ROAD, LEFT INTO COOPERATE PARK, BACK TO MAIN PRETORIA ROAD, INTO COOPERATE PARK NORTH, RETURN TO MAIN PRETORIA ROAD, RIGHT INTO OLIFANTS ROAD, LEFT INTO LEVER ROAD IN NOORDWYK, LEFT INTO VODA WORLD, LEFT INTO LE ROUX AVENUE, PROCEED TO CRESWALD STREET, PROCEED TO MIDWAY SHOPPING CENTRE, PROCEED VORNA VALLEY, BACK TO LEVER ROAD, INTO LE ROUX TO HALFWAY HOUSE MAIN TAXI RANK IN MIDRAND.

RETURN JOURNEY: AS DESCRIBED ABOVE IN REVERSE.

- 7.1.1.5. ALEXANDRA MAIN TAXI RANK @ 15TH AVENUE (Origin), GATEWAY/CENTURION MAIN TAXI RANK (Destination) -GPCOJATA0304(1001KI1001KM10051481)FROM ALEXANDRA MAIN TAXI RANK AT 15TH AVENUE, TURN RIGHT INTO ROOSEVELDT, TURN LEFT INTO WATT STREET, VIA PAN AFRICA TAXI RANK, TURN RIGHT INTO MAIN PRETORIA ROAD VIA HALFWAY HOUSE TAXI RANK TURN INTO MAIN PRETORIA ROAD, TURN RIGHT INTO BRAKFONTEIN ROAD OFF-LOAD PROCEED INTO HIGHVELD CBD AREA, BACK INTO OLD JOHANESSBURG ROAD, TURN RIGHT INTO ROOIHUISKRAAL AVENUE, TURN INTO SHOPPING COMPLEX IN CENTURION, BACK TO OLD JOHANNESBURG ROAD TURN RIGHT INTO AT VICKI DRIVE CICULAR), BACK TO SAREL BAARD STREET (M25), BACK TO OLD JOHANESSBURG ROAD (101), RIGHT INTO LENCHEN-AVENUE, PROCEED INTO LENCHEN-AVENUE NORTH, INTO SUID STREET, LEFT INTO THE EXISTING TAXI RANK IN CENTURION AND RETURN VIA THE SAME ROUTE IN REVERSE.
- 7.1.1.6. ALEXANDRA MAIN TAXI RANK @ 15TH AVENUE (Origin), RIET-GAT TAXI RANK (MABOPANE) (Destination) -GPCOJATA0301(1001KI1001KJ10051486)FROM ALEXANDRA MAIN TAXI RANK AT 15TH AVENUE, RIGHT INTO ROOSEVELT, INTO WATT STREET, VIA PAN AFRICA TAXI RANK, BACK TO INTO MAIN PRETORIA ROAD VIA HALFWAY HOUSE INTO OLD JOHANNESBURG ROAD VIA VALHALLA AND VOORTREKKER HOOGTE INTO POTGIETER STREET. TURN LEFT INTO BLOED STREET, TURN RIGHT INTO D.F MALAN DRIVE WEST, LEFT INTO R80, LEFT CURVE AND PROCEED STRAIGHT INTO R80, TURN RIGHT INTO MABOPANE STATION INTO RIET-GAT TAXI RANK, RETURN VIA THE SAME ROUTE IN REVERSE.
- 7.1.1.7. ALEXANDRA MAIN TAXI RANK @ 15TH AVENUE (Origin), BELLE OMBRE BUS AND TAXI TERMINUS (Destination) -GPCOJATA0302(1001KI1001KK10051487)FROM ALEXANDRA MAIN TAXI RANK AT 15TH AVENUE, TURN RIGHT INTO ROOSEVELDT STREET, INTO WATT STREET, VIA PAN AFRICA TAXI RANK, BACK INTO WATT STREET, TURN LEFT INTO MAIN PRETORIA ROAD VIA HALFWAY HOUSE, INTO OLD JOHANESSBURG ROAD VIA VALHALLA, VIA VOORTREKKER HOOGTE INTO POTGIETER STREET, TURN RIGHT INTO SCHUBART STREET, INTO BELLE OMBRE BUS AND TAXI TERMINUS, RETURN VIA SCHUBART STREET, TURN RIGHT INTO STRUBEN STREET, TURN RIGHT INTO POTGIETER STREET AND RETURN VIA THE SAME ROUTE IN REVERSE.
- 7.1.1.8. ALEXANDRA MAIN TAXI RANK @ 15TH AVENUE (Origin), ALEXANDRA LOCAL OPERATIONS (Destination) -GPCOJATA0327(1001KI1001L900051483)FROM ALEXANDRA MAIN TAXI RANK AT 15TH AVENUE ALEXANDRA VIA THE FOLLOWING ROUTES TO PAN AFRICA: SELBOURNE STREET, INTO JOE NHLANHLA STREET, VASCO DA GAM, MALBORO, ROOSEVELT, EASTBANK, TSUTSUMANI VILLAGE AND LONDON ROAD, AND BACK INTO THE RANK AT 15TH AVENUE RANK, IN REVERSE.
- 7.1.1.9. MIDRAND MAIN TAXI RANK @ HALFWAY HOUSE (Origin), BELLE OMBRE BUS AND TAXI TERMINUS (Destination) -GPCOJATA0307(1001KN1001KK10051469)FROM MIDRAND MAIN TAXI RANK, TURN RIGHT INTO MAIN STREET, TURN RIGHT INTO PRETORIA MAIN ROAD, TURN RIGHT INTO BRAKFONTEIN ROAD, PROCEED TO HIGHVELD CBD AREA, BACK INTO OLD JOHANNESBURG ROAD, TURN RIGHT INTO ROOIHUISKRAAL INTO THE SHOPPING COMPLEX, BACK INTO OLD JOHANNESBURG ROAD, VIA VALHALLA, PROCEED TO VOORTREKKER HOOGTE, INTO POTGIETER STREET, INTO BELLE OMBRE TAXI AND BUS TERMINALS. RETURN JOURNEY INTO SCHUBART STREET INTO THE SAME ROUTE DESCRIBED ABOVE.
- 7.1.1.1 MIDRAND MAIN TAXI RANK @ HALFWAY HOUSE (Origin), RIET-GAT TAXI RANK (MABOPANE) (Destination) -GPCOJATA0333(1001KN1001KJ10051470)FROM MIDRAND TAXI RANK, LOAD, TURN RIGHT INTO SOUTH STREET, tURN RIGHT INTO OLD PRETORIA MAIN ROAD, PROCEED STRAIGHT INTO VALLALA VOORTREKKER HOOGTER, PROCEED STRAIGHT INTO POTGIETER STREET, TURN LEFT BLOED STREET, TURN RIGHT INTO DF MALAN DRIVE WEST, TURN LEFT INTO R80 (MABOPANE HIGHWAY), PROCEED AND TURN LEFT INTO MABOPANE STATION REITGAT TAXI RANK, DROP OFF AND LOAD

3) 8-14TH AVENUE, ALEXANDRA, JOHANNESUR, 2000

GPGWR294(NEW APPL) (30 Jun

ALEXANDRA TAXI ASSOCIATION

2017)

5) 1 x 15 (Seating)

Gazette Number:

- 1) AOGPGP0110714 2) JI MASHELE 7511265497080 8
- 4) not available New OL

6)

- 7.1.) Proposed List of Routes
- 7.1.1.) Minibus taxi-type service
- 7.1.1.1. ALEXANDRA MAIN TAXI RANK @ 15TH AVENUE (Origin), JOHANNESBURG TEMPORARY ALLOCATED TAXI RANK @ CNR ALBERT & DELVERS STREET (Destination) - GPCOJATA0324(1001KI1001L600051484)FROM ALEXANDRA MAIN TAXI RANK AT 15TH AVENUE, RIGHT INTO ROOSEVELDT STREET, RIGHT INTO WATT STREET INTO PAN AFRICA TAXI RANK, LEFT INTO 3RD STREET, RIGHT INTO WATT STREET, LEFT INTO MAIN PRETORIA ROAD, PROCEED TO LOUIS BOTHA AVENUE, PROCEED TO CLARENDON PLACE, PROCEED TO KLEIN STREET, PROCEED INTO VON WILLIEGH STREET, LEFT INTO JOHANNESBURG TEMPOARY ALLOCATED TAXI RANK @ CORNER OF ALBERT AND DELVERS STREET).

RETURN JOURNEY, WITH THE SAME ROUTE UP TO PAN AFRICA TAXI RANK, LEFT INTO 2ND STREET, PROCEED TO SELBOURNE STREET, LEFT INTO 12TH AVENUE, RIGHT INTO SELBOURNE NORTH, RIGHT INTO 15TH AVENUE, LEFT INTO SELBOURNE, RIGHT INTO 18TH AVENUE, LEFT INTO ROOSEVELDT VIA EASTBANK, FAR EASTBANK, RIGHT INTO FAR EASTBANK DRIVE, LEFT INTO SOUTH AFRICA CRESCENT IN TSUTSUMANI VILLAGE, BACK USING SAME ROUTE TO 15TH AVENUE TAXI RANK.

- 7.1.1.2. ALEXANDRA MAIN TAXI RANK @ 15TH AVENUE (Origin), ALEXANDRA LOCAL OPERATIONS (Destination) -GPCOJATA0327(1001KI1001L900051483)FROM ALEXANDRA MAIN TAXI RANK AT 15TH AVENUE ALEXANDRA VIA THE FOLLOWING ROUTES TO PAN AFRICA: SELBOURNE STREET, INTO JOE NHLANHLA STREET, VASCO DA GAM, MALBORO, ROOSEVELT, EASTBANK, TSUTSUMANI VILLAGE AND LONDON ROAD, AND BACK INTO THE RANK AT 15TH AVENUE RANK, IN REVERSE.
- 7.1.1.3. ALEXANDRA MAIN TAXI RANK @ 15TH AVENUE (Origin), RANDBURG MAIN TAXI RANK @ HOMESTEAD AND HENDRICK VERWOERD DRIVE (Destination) - GPCOJATA0330(1001KI1001LA00051474)FROM 15TH AVENUE TAXI RANK, TURN RIGHT INTO ROOSEVELT, TURN RIGHT WATT STREET, INTO PAN AFRICA TAXI RANK, LEFT INTO 3RD STREET, RIGHT INTO WATT, LEFT INTO MAIN PRETORIA ROAD, TURN RIGHT ARKWRIGHT ROAD, PROCEED INTO KATHRINE STREET, PROCEED TO GRAYSTON DRIVE, TURN RIGHT INTO SANDTON DRIVE, TURN RIGHT INTO WILLIAM NICO, TURN LEFT REPUBLIC ROAD, TURN RIGHT JAN SMUTS AVENUE, LEFT INTO RANDBURG MALL TAXI RANK(OFF-LOAD & PICK- UP), LEFT INTO JAN SMUTS AVENUE, RIGHT INTO HENDRICK VERWOERD DRIVE, LEFT INTO HOMESTEAD TAXI RANK

RETURN: TURN LEFT INTO HENDRIK VERWORED DRIVE, RIGHT INTO PETER PLACE, LEFT INTO THE SHOPPING CENTER, RETURN TO HENDRIK VERWOERD DRIVE, LEFT INTO JAN SMUTS, RIGHT INTO RANBURG MALL TAXI RANK, PICK-UP, TRAVEL BACK WITH THE SAME ROUTE AS ABOVE.

7.1.1.4. ALEXANDRA MAIN TAXI RANK @ 15TH AVENUE (Origin), JOHANNESBURG PARK CENTRAL TAXI RANK/JACK MINCER (Destination) - GPCOJATA0326(1001KI1001KS00051476)FROM ALEXANDRA MAIN TAXI RANK @ 15TH AVENUE, RIGHT INTO ROOSEVELDT, RIGHT INTO WATT STREET INTO PAN AFRICA TAXI RANK, LEFT INTO 3RD STREET, RIGHT INTO WATT STREET, LEFT INTO MAIN PRETORIA ROAD PROCEED INTO LOUIS BOTHA AVENUE VIA BALFOUR SHOPPING CENTRE VIA ORANGE GROVE VIA YEOVILLE PROCEED TO CLAREDON PLACE PROCEED TO KLEIN STREET, LEFT INTO BREE STREET, LEFT INTO TWIST STREET INTO JACK MINCER/PARK CENTRAL TAXI RANK.

RETURN JOURNEY: TURN LEFT INTO TWIST INTO CLAREDON PLACE THEN USE THE SAME ROUTE AS ABOVE.

ALTERNATIVE RETURN JOURNEY:

FROM JACK MINCER, LEFT INTO TWIST, TURN RIGHT INTO CLAREDON PLACE, PROCEED TO LOUIS BOTHA, TURN LEFT INTO HOUGHTON DRIVE, PROCEED TO JOE SLOVO DRIVE, RIGHT INTO N1 SOUTH INTO N1 NORTH, OFF-RAMP INTO GREYSTON DRIVE, TURN RIGHT INTO GREYSTON DRIVE, PROCEED TO RAUTENBACH STREET, LEFT INTO FOX STREET, RIGHT INTO THORA CRESENT, LEFT MAIN PRETORIA ROAD, RIGHT INTO 4TH STREET IN MALBORO, RIGHT INTO 1ST AVENUE, LEFT INTO VASCO DA GAMA, RIGHT INTO 16TH AVENUE, RIGHT INTO SELBOURNE STREET INTO 15 TH AVENUE MAIN TAXI RANK.

7.1.1.5. ALEXANDRA MAIN TAXI RANK @ 15TH AVENUE (Origin), SANDTON MAIN TAXI RANK @ 5TH STREET (Destination) - GPCOJATA0331(1001KI1001KU00051436)FROM ALEXANDRA MAIN TAXI RANK @ 15TH AVENUE, TURN RIGHT INTO ROOSEVELDT, RIGHT INTO WATT STREET, INTO PAN AFRICA TAXI RANK, LEFT INTO 3RD STREET, TURN RIGHT INTO WATT STREET, LEFT INTO MAIN PRETORIA ROAD, TURN RIGHT ARKWRITE ROAD, PROCEED TO GRAYSTON DRIVE, TURN LEFT INTO KATHERINE STREET, TURN RIGHT INTO 5TH STREET TAXI RANK, LEFT INTO RIVONIA ROAD, TURN LEFT INTO WEST STREET, LEFT INTO GRAYSTON DRIVE, TURN RIGHT INTO 11TH AVENUE IN BENMORE, PROCEED INTO PARKMORE BUS TAXI TERMINALS, PROCEED TO PARKMORE GARDEN, TURN RIGHT INTO OLYMPIA AVENUE, PROCEED INTO CALORAIN DRIVE, TURN LEFT INTO BALLYCLARE DRIVE, RIGHT INTO RIVER CLUB SHOPPING CEBTRE, BACK INTO COLORANE DRIVE, LEFT INTO SUMMIT DRIVE, INTO BRYANSTON, TURN RIGHT INTO RIVERSIDE SHOPPING CENTRE, BACK INTO BRYNSTON DRIVE, INTO BRYNSTON SHOPPING CENTRE, BACK INTO BRYSTON DRIVE, INTO SUMMIT DIVE, INTO MORNING SIDE SHOPPING CENTRE, LEFT INTO RIVONIA ROAD VI AMORNING SIDE MANOR, INO RIVONIA BOULEVARD, BACK TO RIVONIA ROAD, LEFT INTO 12TH AVENUE, INTO PETERVALE SHOPPING CETRE, BACK INTO RIVONIA ROAD, LEFT INTO WITKOPEN ROAD, TURN RIGHT INTO PAULSHOF, BACK INTO WITKOPEN ROAD, TURN LEFT IN WILLIAM NICOL INOT MONTECASINO BOULEVARD, BACK IN WILLIAM NICOL DRIVE, VIA SLOWNS SHOPPING CENTER, BACK INTO WILLIAM NICOL, LEFT INTO KING FISHER STREET, PROCEED INTO DOUGLAS SHOPPING CENTRE, BACK INTO WILLIAM NICOL, LEFT INTO FOURWAY SHOPPING CENTRE, BACK INTO WILLIAM NICOL VIA FOURWAYS GARDEN VIA LONEHILL SHOPPING CENTRE, BACK INTO MAIN ROAD, LEFT INTO WITKOPEN, LEFT INTO SUNNINGHILL BUSINESS PARK, TURN BACK WITH NANYUKA STREET INTO BOWLING STREET INTO GALOR MANOR, INTO GALOR MANOR SHOPPING CENTRE, LEFT INTO KELVIN DRIVE, INTO WOODMEAD SHOPPING CENTRE, LEFT INTO MAIN PRETORIA ROAD, INTO GIBSON DRIVE, INTO BARKLEY SHOPPING CENTRE, INTO KELVIN SHOPPING CENTRE, BACK INTO MAIN PRETORIA, INTO WOODLANDS DRIVE, LEFT INTO BOWLING STREET, INTO KRAMERVILLE CBD AREA, INTO CATHRINE STREET, **RIGHT INTO 5TH STREET TAXI RANK**

RETURN WITH THE SAME ROUTE AS ABOVE IN REVERSE

1) AOGPGP0110714 2) JI MASHELE 7511265497080	3) 8-14TH AVENUE, ALEXANDRA, JOHANNESUR, 2000
9	ALEXANDRA TAXI ASSOCIATION
4) not available New OL6)	5) 1 x 14 (Seating) Gazette Number: GPGWR294(NEW APPL) (30 Jun 2017)

7.1.) Proposed List of Routes

- 7.1.1.) Minibus taxi-type service
- 7.1.1.1. ALEXANDRA MAIN TAXI RANK @ 15TH AVENUE (Origin), SANDTON MAIN TAXI RANK @ 5TH STREET (Destination) - GPCOJATA0331(1001KI1001KU00051436)FROM ALEXANDRA MAIN TAXI RANK @ 15TH AVENUE, TURN RIGHT INTO ROOSEVELDT, RIGHT INTO WATT STREET, INTO PAN AFRICA TAXI RANK, LEFT INTO 3RD STREET, TURN RIGHT INTO WATT STREET, LEFT INTO MAIN PRETORIA ROAD, TURN RIGHT ARKWRITE ROAD, PROCEED TO GRAYSTON DRIVE, TURN LEFT INTO KATHERINE STREET, TURN RIGHT INTO 5TH STREET TAXI RANK, LEFT INTO RIVONIA ROAD, TURN LEFT INTO WEST STREET, LEFT INTO GRAYSTON DRIVE, TURN RIGHT INTO 11TH AVENUE IN BENMORE, PROCEED INTO PARKMORE BUS TAXI TERMINALS, PROCEED TO PARKMORE GARDEN, TURN RIGHT INTO OLYMPIA AVENUE, PROCEED INTO CALORAIN DRIVE, TURN LEFT INTO BALLYCLARE DRIVE, RIGHT INTO RIVER CLUB SHOPPING CEBTRE, BACK INTO COLORANE DRIVE, LEFT INTO SUMMIT DRIVE, INTO BRYANSTON, TURN RIGHT INTO RIVERSIDE SHOPPING CENTRE, BACK INTO BRYNSTON DRIVE, INTO BRYNSTON SHOPPING CENTRE, BACK INTO BRYSTON DRIVE, INTO SUMMIT DIVE INTO MORNING SIDE SHOPPING CENTRE, LEFT INTO RIVONIA ROAD VI AMORNING SIDE MANOR, INO RIVONIA BOULEVARD, BACK TO RIVONIA ROAD, LEFT INTO 12TH AVENUE, INTO PETERVALE SHOPPING CETRE, BACK INTO RIVONIA ROAD, LEFT INTO WITKOPEN ROAD, TURN RIGHT INTO PAULSHOF, BACK INTO WITKOPEN ROAD, TURN LEFT IN WILLIAM NICOL INOT MONTECASINO BOULEVARD, BACK IN WILLIAM NICOL DRIVE, VIA SLOWNS SHOPPING CENTER, BACK INTO WILLIAM NICOL, LEFT INTO KING FISHER STREET, PROCEED INTO DOUGLAS SHOPPING CENTRE, BACK INTO WILLIAM NICOL, LEFT INTO FOURWAY SHOPPING CENTRE, BACK INTO WILLIAM NICOL VIA FOURWAYS GARDEN VIA LONEHILL SHOPPING CENTRE, BACK INTO MAIN ROAD, LEFT INTO WITKOPEN, LEFT INTO SUNNINGHILL BUSINESS PARK, TURN BACK WITH NANYUKA STREET INTO BOWLING STREET INTO GALOR MANOR, INTO GALOR MANOR SHOPPING CENTRE, LEFT INTO KELVIN DRIVE, INTO WOODMEAD SHOPPING CENTRE, LEFT INTO MAIN PRETORIA ROAD, INTO GIBSON DRIVE, INTO BARKLEY SHOPPING CENTRE, INTO KELVIN SHOPPING CENTRE, BACK INTO MAIN PRETORIA, INTO WOODLANDS DRIVE, LEFT INTO BOWLING STREET, INTO KRAMERVILLE CBD AREA, INTO CATHRINE STREET, **RIGHT INTO 5TH STREET TAXI RANK**

RETURN WITH THE SAME ROUTE AS ABOVE IN REVERSE

7.1.1.2. ALEXANDRA MAIN TAXI RANK @ 15TH AVENUE (Origin), ALEXANDRA LOCAL OPERATIONS (Destination) -GPCOJATA0327(1001KI1001L900051483)FROM ALEXANDRA MAIN TAXI RANK AT 15TH AVENUE ALEXANDRA VIA THE FOLLOWING ROUTES TO PAN AFRICA: SELBOURNE STREET, INTO JOE NHLANHLA STREET, VASCO DA GAM, MALBORO, ROOSEVELT, EASTBANK, TSUTSUMANI VILLAGE AND LONDON ROAD, AND BACK INTO THE RANK AT 15TH AVENUE RANK, IN REVERSE. 7.1.1.3. ALEXANDRA MAIN TAXI RANK @ 15TH AVENUE (Origin), JOHANNESBURG TEMPORARY ALLOCATED TAXI RANK @ CNR ALBERT & DELVERS STREET (Destination) - GPCOJATA0324(1001KI1001L600051484)FROM ALEXANDRA MAIN TAXI RANK AT 15TH AVENUE, RIGHT INTO ROOSEVELDT STREET, RIGHT INTO WATT STREET INTO PAN AFRICA TAXI RANK, LEFT INTO 3RD STREET, RIGHT INTO WATT STREET, LEFT INTO MAIN PRETORIA ROAD, PROCEED TO LOUIS BOTHA AVENUE, PROCEED TO CLARENDON PLACE, PROCEED TO KLEIN STREET, PROCEED INTO VON WILLIEGH STREET, LEFT INTO JOHANNESBURG TEMPOARY ALLOCATED TAXI RANK @ CORNER OF ALBERT AND DELVERS STREET).

RETURN JOURNEY, WITH THE SAME ROUTE UP TO PAN AFRICA TAXI RANK, LEFT INTO 2ND STREET, PROCEED TO SELBOURNE STREET, LEFT INTO 12TH AVENUE, RIGHT INTO SELBOURNE NORTH, RIGHT INTO 15TH AVENUE, LEFT INTO SELBOURNE, RIGHT INTO 18TH AVENUE, LEFT INTO ROOSEVELDT VIA EASTBANK, FAR EASTBANK, RIGHT INTO FAR EASTBANK DRIVE, LEFT INTO SOUTH AFRICA CRESCENT IN TSUTSUMANI VILLAGE, BACK USING SAME ROUTE TO 15TH AVENUE TAXI RANK.

7.1.1.4. ALEXANDRA MAIN TAXI RANK @ 15TH AVENUE (Origin), JOHANNESBURG PARK CENTRAL TAXI RANK/JACK MINCER (Destination) - GPCOJATA0326(1001KI1001KS00051476)FROM ALEXANDRA MAIN TAXI RANK @ 15TH AVENUE, RIGHT INTO ROOSEVELDT, RIGHT INTO WATT STREET INTO PAN AFRICA TAXI RANK, LEFT INTO 3RD STREET, RIGHT INTO WATT STREET, LEFT INTO MAIN PRETORIA ROAD PROCEED INTO LOUIS BOTHA AVENUE VIA BALFOUR SHOPPING CENTRE VIA ORANGE GROVE VIA YEOVILLE PROCEED TO CLAREDON PLACE PROCEED TO KLEIN STREET, LEFT INTO BREE STREET, LEFT INTO TWIST STREET INTO JACK MINCER/PARK CENTRAL TAXI RANK.

RETURN JOURNEY: TURN LEFT INTO TWIST INTO CLAREDON PLACE THEN USE THE SAME ROUTE AS ABOVE.

ALTERNATIVE RETURN JOURNEY:

FROM JACK MINCER, LEFT INTO TWIST, TURN RIGHT INTO CLAREDON PLACE, PROCEED TO LOUIS BOTHA, TURN LEFT INTO HOUGHTON DRIVE, PROCEED TO JOE SLOVO DRIVE, RIGHT INTO N1 SOUTH INTO N1 NORTH, OFF-RAMP INTO GREYSTON DRIVE, TURN RIGHT INTO GREYSTON DRIVE, PROCEED TO RAUTENBACH STREET, LEFT INTO FOX STREET, RIGHT INTO THORA CRESENT, LEFT MAIN PRETORIA ROAD, RIGHT INTO 4TH STREET IN MALBORO, RIGHT INTO 1ST AVENUE, LEFT INTO VASCO DA GAMA, RIGHT INTO 16TH AVENUE, RIGHT INTO SELBOURNE STREET INTO 15 TH AVENUE MAIN TAXI RANK.

7.1.1.5. ALEXANDRA MAIN TAXI RANK @ 15TH AVENUE (Origin), RANDBURG MAIN TAXI RANK @ HOMESTEAD AND HENDRICK VERWOERD DRIVE (Destination) - GPCOJATA0330(1001KI1001LA00051474)FROM 15TH AVENUE TAXI RANK, TURN RIGHT INTO ROOSEVELT, TURN RIGHT WATT STREET, INTO PAN AFRICA TAXI RANK, LEFT INTO 3RD STREET, RIGHT INTO WATT, LEFT INTO MAIN PRETORIA ROAD, TURN RIGHT ARKWRIGHT ROAD, PROCEED INTO KATHRINE STREET, PROCEED TO GRAYSTON DRIVE, TURN RIGHT INTO SANDTON DRIVE, TURN RIGHT INTO WILLIAM NICO, TURN LEFT REPUBLIC ROAD, TURN RIGHT JAN SMUTS AVENUE, LEFT INTO RANDBURG MALL TAXI RANK(OFF-LOAD & PICK- UP), LEFT INTO JAN SMUTS AVENUE, RIGHT INTO HENDRICK VERWOERD DRIVE, LEFT INTO HOMESTEAD TAXI RANK

RETURN: TURN LEFT INTO HENDRIK VERWORED DRIVE, RIGHT INTO PETER PLACE, LEFT INTO THE SHOPPING CENTER, RETURN TO HENDRIK VERWOERD DRIVE, LEFT INTO JAN SMUTS, RIGHT INTO RANBURG MALL TAXI RANK, PICK-UP, TRAVEL BACK WITH THE SAME ROUTE AS ABOVE.

1) AOGPGP0110715 2) JI MASHELE 7511265497080 0	3) 8-14TH AVENUE, ALEXANDRA, JOHANNESUR, 2000 ALEXANDRA TAXI ASSOCIATION
4) not available New OL	5) 1 x 14 (Seating)
6)	Gazette Number: GPGWR294(NEW APPL) (30 Jun 2017)
7.1.) Proposed List of Routes	

7.1.1.) Minibus taxi-type service

7.1.1.1. ALEXANDRA MAIN TAXI RANK @ 15TH AVENUE (Origin), SANDTON MAIN TAXI RANK @ 5TH STREET (Destination) - GPCOJATA0331(1001KI1001KU00051436)FROM ALEXANDRA MAIN TAXI RANK @ 15TH AVENUE, TURN RIGHT INTO ROOSEVELDT, RIGHT INTO WATT STREET, INTO PAN AFRICA TAXI RANK, LEFT INTO 3RD STREET, TURN RIGHT INTO WATT STREET, LEFT INTO MAIN PRETORIA ROAD, TURN RIGHT ARKWRITE ROAD, PROCEED TO GRAYSTON DRIVE, TURN LEFT INTO KATHERINE STREET, TURN RIGHT INTO 5TH STREET TAXI RANK, LEFT INTO RIVONIA ROAD, TURN LEFT INTO WEST STREET, LEFT INTO GRAYSTON DRIVE, TURN RIGHT INTO 11TH AVENUE IN BENMORE, PROCEED INTO PARKMORE BUS TAXI TERMINALS, PROCEED TO PARKMORE GARDEN, TURN RIGHT INTO OLYMPIA AVENUE, PROCEED INTO CALORAIN DRIVE, TURN LEFT INTO BALLYCLARE DRIVE, RIGHT INTO RIVER CLUB SHOPPING CEBTRE, BACK INTO COLORANE DRIVE, LEFT INTO SUMMIT DRIVE, INTO BRYANSTON, TURN RIGHT INTO RIVERSIDE SHOPPING CENTRE, BACK INTO BRYNSTON DRIVE, INTO BRYNSTON SHOPPING CENTRE, BACK INTO BRYSTON DRIVE, INTO SUMMIT DIVE, INTO MORNING SIDE SHOPPING CENTRE, LEFT INTO RIVONIA ROAD VI AMORNING SIDE MANOR, INO RIVONIA BOULEVARD, BACK TO RIVONIA ROAD, LEFT INTO 12TH AVENUE, INTO PETERVALE SHOPPING CETRE, BACK INTO RIVONIA ROAD, LEFT INTO WITKOPEN ROAD, TURN RIGHT INTO PAULSHOF, BACK INTO WITKOPEN ROAD, TURN LEFT IN WILLIAM NICOL INOT MONTECASINO BOULEVARD, BACK IN WILLIAM NICOL DRIVE, VIA SLOWNS SHOPPING CENTER, BACK INTO WILLIAM NICOL, LEFT INTO KING FISHER STREET, PROCEED INTO DOUGLAS SHOPPING CENTRE, BACK INTO WILLIAM NICOL, LEFT INTO FOURWAY SHOPPING CENTRE, BACK INTO WILLIAM NICOL VIA FOURWAYS GARDEN VIA LONEHILL SHOPPING CENTRE, BACK INTO MAIN ROAD, LEFT INTO WITKOPEN, LEFT INTO SUNNINGHILL BUSINESS PARK, TURN BACK WITH NANYUKA STREET INTO BOWLING STREET INTO GALOR MANOR, INTO GALOR MANOR SHOPPING CENTRE, LEFT INTO KELVIN DRIVE, INTO WOODMEAD SHOPPING CENTRE, LEFT INTO MAIN PRETORIA ROAD, INTO GIBSON DRIVE, INTO BARKLEY SHOPPING CENTRE, INTO KELVIN SHOPPING CENTRE, BACK INTO MAIN PRETORIA, INTO WOODLANDS DRIVE, LEFT INTO BOWLING STREET, INTO KRAMERVILLE CBD AREA, INTO CATHRINE STREET, **RIGHT INTO 5TH STREET TAXI RANK**

RETURN WITH THE SAME ROUTE AS ABOVE IN REVERSE

7.1.1.2. ALEXANDRA MAIN TAXI RANK @ 15TH AVENUE (Origin), RANDBURG MAIN TAXI RANK @ HOMESTEAD AND HENDRICK VERWOERD DRIVE (Destination) - GPCOJATA0330(1001KI1001LA00051474)FROM 15TH AVENUE TAXI RANK, TURN RIGHT INTO ROOSEVELT, TURN RIGHT WATT STREET, INTO PAN AFRICA TAXI RANK, LEFT INTO 3RD STREET, RIGHT INTO WATT, LEFT INTO MAIN PRETORIA ROAD, TURN RIGHT ARKWRIGHT ROAD, PROCEED INTO KATHRINE STREET, PROCEED TO GRAYSTON DRIVE, TURN RIGHT INTO SANDTON DRIVE, TURN RIGHT INTO WILLIAM NICO, TURN LEFT REPUBLIC ROAD, TURN RIGHT JAN SMUTS AVENUE, LEFT INTO RANDBURG MALL TAXI RANK(OFF-LOAD & PICK- UP), LEFT INTO JAN SMUTS AVENUE, RIGHT INTO HENDRICK VERWOERD DRIVE, LEFT INTO HOMESTEAD TAXI RANK

RETURN: TURN LEFT INTO HENDRIK VERWORED DRIVE, RIGHT INTO PETER PLACE, LEFT INTO THE SHOPPING CENTER, RETURN TO HENDRIK VERWOERD DRIVE, LEFT INTO JAN SMUTS, RIGHT INTO RANBURG MALL TAXI RANK, PICK-UP, TRAVEL BACK WITH THE SAME ROUTE AS ABOVE.

7.1.1.3. ALEXANDRA MAIN TAXI RANK @ 15TH AVENUE (Origin), JOHANNESBURG TEMPORARY ALLOCATED TAXI RANK @ CNR ALBERT & DELVERS STREET (Destination) - GPCOJATA0324(1001KI1001L600051484)FROM ALEXANDRA MAIN TAXI RANK AT 15TH AVENUE, RIGHT INTO ROOSEVELDT STREET, RIGHT INTO WATT STREET INTO PAN AFRICA TAXI RANK, LEFT INTO 3RD STREET, RIGHT INTO WATT STREET, LEFT INTO MAIN PRETORIA ROAD, PROCEED TO LOUIS BOTHA AVENUE, PROCEED TO CLARENDON PLACE, PROCEED TO KLEIN STREET, PROCEED INTO VON WILLIEGH STREET, LEFT INTO JOHANNESBURG TEMPOARY ALLOCATED TAXI RANK @ CORNER OF ALBERT AND DELVERS STREET).

RETURN JOURNEY, WITH THE SAME ROUTE UP TO PAN AFRICA TAXI RANK, LEFT INTO 2ND STREET, PROCEED T0 SELBOURNE STREET, LEFT INTO 12TH AVENUE, RIGHT INTO SELBOURNE NORTH, RIGHT INTO 15TH AVENUE, LEFT INTO SELBOURNE, RIGHT INTO 18TH AVENUE, LEFT INTO ROOSEVELDT VIA EASTBANK, FAR EASTBANK, RIGHT INTO FAR EASTBANK DRIVE, LEFT INTO SOUTH AFRICA CRESCENT IN TSUTSUMANI VILLAGE, BACK USING SAME ROUTE TO 15TH AVENUE TAXI RANK.

7.1.1.4. ALEXANDRA MAIN TAXI RANK @ 15TH AVENUE (Origin), JOHANNESBURG PARK CENTRAL TAXI RANK/JACK MINCER (Destination) - GPCOJATA0326(1001KI1001KS00051476)FROM ALEXANDRA MAIN TAXI RANK @ 15TH AVENUE, RIGHT INTO ROOSEVELDT, RIGHT INTO WATT STREET INTO PAN AFRICA TAXI RANK, LEFT INTO 3RD STREET, RIGHT INTO WATT STREET, LEFT INTO MAIN PRETORIA ROAD PROCEED INTO LOUIS BOTHA AVENUE VIA BALFOUR SHOPPING CENTRE VIA ORANGE GROVE VIA YEOVILLE PROCEED TO CLAREDON PLACE PROCEED TO KLEIN STREET, LEFT INTO BREE STREET, LEFT INTO TWIST STREET INTO JACK MINCER/PARK CENTRAL TAXI RANK.

RETURN JOURNEY: TURN LEFT INTO TWIST INTO CLAREDON PLACE THEN USE THE SAME ROUTE AS ABOVE.

ALTERNATIVE RETURN JOURNEY:

FROM JACK MINCER, LEFT INTO TWIST, TURN RIGHT INTO CLAREDON PLACE, PROCEED TO LOUIS BOTHA, TURN LEFT INTO HOUGHTON DRIVE, PROCEED TO JOE SLOVO DRIVE, RIGHT INTO N1 SOUTH INTO N1 NORTH, OFF-RAMP INTO GREYSTON DRIVE, TURN RIGHT INTO GREYSTON DRIVE, PROCEED TO RAUTENBACH STREET, LEFT INTO FOX STREET, RIGHT INTO THORA CRESENT, LEFT MAIN PRETORIA ROAD, RIGHT INTO 4TH STREET IN MALBORO, RIGHT INTO 1ST AVENUE, LEFT INTO VASCO DA GAMA, RIGHT INTO 16TH AVENUE, RIGHT INTO SELBOURNE STREET INTO 15 TH AVENUE MAIN TAXI RANK.

7.1.1.5. ALEXANDRA MAIN TAXI RANK @ 15TH AVENUE (Origin), ALEXANDRA LOCAL OPERATIONS (Destination) -GPCOJATA0327(1001KI1001L900051483)FROM ALEXANDRA MAIN TAXI RANK AT 15TH AVENUE ALEXANDRA VIA THE FOLLOWING ROUTES TO PAN AFRICA: SELBOURNE STREET, INTO JOE NHLANHLA STREET, VASCO DA GAM, MALBORO, ROOSEVELT, EASTBANK, TSUTSUMANI VILLAGE AND LONDON ROAD, AND BACK INTO THE RANK AT 15TH AVENUE RANK, IN REVERSE.

3) 55 WEBB STREET, YEOVILLE, GAUTENG, 2001

GPGWR294(NEW APPL) (30 Jun

ALEXANDRA TAXI ASSOCIATION

2017)

5) 1 x 14 (Seating)

Gazette Number:

1) AOGPGP0110715 2) BP MASIKANE 7712250705087 6

4) not available New OL

6)

7.1.) Proposed List of Routes

7.1.1.) Minibus taxi-type service

- 7.1.1.1. JOHANNESBURG PARK CENTRAL TAXI RANK/JACK MINCER (Origin), RANDBURG MAIN TAXI RANK @ HOMESTEAD ROAD (Destination) - GPCOJATA0325(1001KS1001L700051457)FROM JOHANNESBURG PARK CENTRAL TAXI RANK, LEFT INTO TWIST STREET PROCEED INTO EMPIRE ROAD, RIGHT INTO JAN SMUTS AVENUE, LEFT INTO RANDBURG TAXI RANK (OFF-LOAD), BACK INTO JAN SMUTS, RIGHT INTO HENDRICK VERWOERD DRIVE, LEFT INTO HOMESTEAD TAXI RANK (OFF-LOAD), BACK INTO HENDRICK VERWOERD INTO MAIN ROAD, TURN LEFT INTO WILLIAM NICOL, INTO SLOWNS SHOPPING CENTRE, BACK INTO WILLIAM NICOL, RIGHT INTO PETER PLACE, INTO HOMESTEAD TAXI RANK. RETURN WITH THE SAME ROUTE AS ABOVE
- 7.1.1.2. JOHANNESBURG PARK CENTRAL TAXI RANK/JACK MINCER (Origin), BRYANSTON TEMPORARY ALLOCATED TAXI RANK (Destination) - GPCOJATA0317(1001KS1001L000051461)FROM JOHANNESBURG PARK CENTRAL TAXI RANK, TURN LEFT INTO TWIST STREET, INTO EMPIRE ROAD, RIGHT INTO JAN SMUTS AVENUE, RIGHT INTO WILLIAM NICOL HIGHWAY, INTO BRYANSTON SHOPPING CENTRE TEMPORARY ALLOCATED TAXI RANK AT CORNER HOBART ROAD AND WILLIAM NICOL HIGHWAY.

RETURN: INTO WILLIAM NICOL, VIA SILOWNS BACK INT WILLIAM NICOL, INTO JAN SMUTS, LEFT INTO EMPIRE, RIGHT INTO CLAIM STREET, AND RIGHT INTO PLEIN STREET INTO PARK CENTRAL.

- 7.1.1.3. JOHANNESBURG PARK CENTRAL TAXI RANK/JACK MINCER (Origin), SANDTON MAIN TAXI RANK @ 5TH STREET (Destination) - GPCOJATA0329(1001KS1001KU00051458)FROM JOHANNESBURG PARK CENTRAL TAXI RANK, LEFT INTO TWIST STREET, RIGHT CLARENDON PLACE, PROCEED TO LOUIS BOTHA, LEFT HOUGHTON DRIVE, PROCEED TO JOE SLOVO DRIVE TURN INTO RIGHT 2ND STREET, LEFT INTO WEST STREET, PROCEED INTO CENTRAL STREET, RIGHT INTO KRUGER STREET, LEFT INTO ATHOL OAKLANDS, VIA BERNAM, LEFT INTO CORLETT DRIVE, RIGHT INTO RUDD, VIA ILLOVO, INTO RIVONIA ROAD, LEFT INTO WITKOPPEN, INTO CAMBRIDGE ROAD IN PETERVALE. BACK TO SANDTON MAIN TAXI RANK AT 5TH STREET AND BACK IN THE SAME ROUTE IN REVERSE.
- 7.1.1.4. JOHANNESBURG PARK CENTRAL TAXI RANK/JACK MINCER (Origin), FOURWAYS SHOPPING CENTRE MAIN TAXI RANK (Destination) - GPCOJATA0338(1001KS1001LE00051466)FROM JOHANNESBURG PARK CENTRAL TAXI RANK/ JACK MINCER, TURN LEFT INTO TWIST STREET, TURN RIGHT INTO CLAREDON PLACE, PROCEED TO LOUIS BOTHA AVENUE, TURN LEFT INTO HOUGHTON DRIVE, PROCEED TO JOE SLOVO DRIVE, INTO N1 NORTH, PROCEED TO BEN SCHOEMAN INTO ROODEPOORT HIGHWAY, TURN LEFT R511 WILLIAM NICOL DRIVE, TURN SLOWNS SHOPPING CENTER, BACK INTO WILLIAM NICOL, LEFT INTO KING FISCHER STREET, INTO DOUGLASDALE SHOPPING CENTRE, BACK INTO WILLIAM NICOL, TURN RIGHT INTO MONTE CASINO BULARVARD, INTO TAXI RANK AT MONTE CASINO (OFF-LOADING & PICK UP PASSENGERS), TURN LEFT INTO WITTENKOPEN ROAD, RIGHT INTO PINELOPE STREET, INTO FOURWAYS CROSSING SHOPPING CENTRE, LEFT INTO WILLIAM NICOL, INTO GRAIGAVON STREET, INTO FOURWAY SHOPPING CENTRE, DASSENGERS), PROCEED TO ROOS STREET, TURN RIGHT INTO URANIUM STREET, RIGHT INTO LONEHILL BULAVARD INTO LONHILLE SHOPPING CENTRE, INTO TAXI LOADING BAY,

RETURN JOURNEY:

TURN RIGHT INTO LONEHILLE BOULEVARD, TURN LEFT INTO MAIN ROAD LEFT INTO ZINNIA ROAD INTO CASTLE KAYALAMI. BACK INTO MAIN ROAD. TURN RIGHT INTO WITKOPPEN ROAD, RIGHT INTO WILLIAM NICOL, AND LEFT INTO GRAIGAVON INTO FOURWAYS TAXI RANK. BACK TO JOHANNESBURG USING THE

SAME ROUTE.

- 7.1.1.5. JOHANNESBURG PARK CENTRAL TAXI RANK/JACK MINCER (Origin), SANDTON MAIN TAXI RANK @ 5TH STREET (Destination) - GPCOJATA0328(1001KS1001KU00051467) FROM JOHANNESBURG PARK CENTRAL TAXI RANK/ JACK MINCER, TURN LEFT INTO TWIST, TURN RIGHT INTO CLARENDEN PLACE, PROCEED TO LOUIS BOTHA AVENUE, LEFT INTO HOUGHTON DRIVE INTO JOE SLOVO DRIVE, TURN RIGHT INTO NEWTON ROAD, TURN LEFT WEST STREET, PROCEED STRAIGHT INTO CENTRAL STREET. TURN RIGHT INTO PRETORIA STREET VIA OAKLANDS, LEFT INTO KRUGER STREET, TURN LEFT INTO ATHOL OAKLANDS ROADS VIA BERNAM, TURN LEFT INTO CENTRAL AVENUE, TURN RIGHT INTO RIVONIA ROAD. LEFT INTO SANDTON TAXI RANK, BACK INTO RIVONIA ROAD, TURN LEFT INTO GRAYSTON DRIVE, TURN RIGHT INTO 11TH STREET IN BENMORE. VIA PARKMORE BUS AND TAXI TERMINAL, PROCEED TO PARKMORE GARDERNS, TURN RIGHT INTO OLYMPIA AVENUE, PROCEED INTO COLERAINE DRIVE TURN LEFT INTO BALLYCLARE DRIVE, RIGHT INTO RIVER CLUB SHOPPING CETRE, LFET INTO COLERAINE DRIVE, TURN LEFT INTO SUMMIT DRIVE INTO RIVERSIDE SHOPING CENTRE, BACK INTO BRYNSTON DRIVE, BACK INTO SUMMIT DRIVE VIA MORNING SHOPPING CENTRE, PROCEED TO MORNING SIDE MANOR, BACK INTO RIVONIA ROAD, RIGHT INTO RIVONIA BOULERVARD, LEFT INTO 12TH STREET, PETER VALE BACK INTO RIVONIA ROAD, LEFT INTO WITKOPEN, R564, LEFT INTO CAMBRIDGE BUSINESS PARK, INTO CAMBRIDGE ROAD INTO PETER VALE, TURN RIGHT INTO PAULSHOF PROCEED TO UMHLANGA AVENUE, LEFT INTO WITKOPEN ROAD(R564), LEFT INTO RIVONIA ROAD, PROCEED TO LEEUKOP GOLF COURSE.RETURN TO LEEUKOP ROAD INTO THE SHOPPING CENTER, INTO RIVONIA ROAD, LEFT INTO WITKOPEN, LEFT INTO NANYUKI ROAD INT SUNNINGHILL BUSINNES PARK, BACK INTO NANYUKI ROAD INTO BOLLING AVENUE, INTO GALOR MANOR, RIGHT INTO GALOR MANOR SHOPPING CENTER, BACK INTO BOLLING ROAD, STRAIGHT INTO KRAMER VILLE CBD AREA, PROCEED TO CATHRINE STREET, INTO 5TH STREET TAXI RANK IN SANDTON.
- 7.1.1.6. RANDBURG MALL TAXI RANK @ JAN SMUTS & HENDRICK VERWOERD DRIVE (Origin), JOHANNESBURG PARK CENTRAL TAXI RANK/JACK MINCER (Destination) - GPCOJATA0340(1001L81001KS00051471)FROM RANDBURG MALL TAXI RANK AT JAN SMUTS AND HENDRICK VERWOERD AVENUES, TURN RIGHT INTO JAN SMUTS AVENUE, LEFT INTO WELLS AVENUE, PROCEED INTO MAIN AVENUE, RIGHT INTO 4TH AVENUE, PROCEED INTO 7TH AVENUE, LEFT INTO NEW TOWN AVENUE, VIA KILLARNEY, RIGHT INTO JOE SLOVO DRIVE, PROCEED INTO HOUGHTON DRIVE, RIGHT INTO LOUIS BOTHA AVENUE, TURN LEFT INTO CLAIM STREET, TURN RIGHT INTO PLEIN STREET INTO JACK MINCER/PARK CENTRAL TAXI RANK.

RETURN JOURNEY: LEFT INTO TWIST STREET, RIGHT INTO CLAREDON PLACE, THEN FOLLOW THE ROUTE AS ABOVE.

7.1.1.7. JOHANNESBURG PARK CENTRAL TAXI RANK/JACK MINCER (Origin), WATERFRONT/AVENTURA GOLF MAIN TAXI RANK (Destination) - GPCOJATA0318(1001KS1001L100051460)FROM JOHANNESBURG PARK CENTRAL TAXI RANK, LEFT INTO TWIST, PROCEED TO CLAREDON PLACE, PROCEED TO EMPIRE ROAD, RIGHT INTO JAN SMUTS, LEFT INTO REPUBLIC ROAD, LEFT INTO WATER FRONT SHOPPING CENTRE (AVENTURA GOLF MAIN TAXI RANK).

RETURN: THE SAME ROUTE IN REVERSE UP TO EMPIRE ROAD, RIGHT INTO CLAREDON PLACE, RIGHT INTO CLAIM STREET, RIGHT INTO PLEIN STREETINTO JACK MINCER TAXI RANK

1) AOGPGP0110763 2) PN HLOPHE 6106020658083	 3) 54 8th AVENUE, ALEXANDRA TOWNSHIP, ALEXANDRA, 2090 ALEXANDRA TAXI ASSOCIATION 5) 1 × 14 (Section)
4) not available New OL	5) 1 x 14 (Seating)
6)	Gazette Number: GPGWR294(NEW APPL) (30 Jun 2017)

7.1.) Proposed List of Routes

7.1.1.) Minibus taxi-type service

7.1.1.1. JOHANNESBURG PARK CENTRAL TAXI RANK/JACK MINCER (Origin), JABULA MAIN TAXI RANK IN EDENVALE (Destination) - GPCOJATA0334(1001KS1001LB10051468)FROM JOHNNESBURG PARK CENTRAL TAXI RANK, TURN LEFT INTO TWIST STREET, TURN RIGHT INTO CLARENDON PLACE, PROCEED TO LOUIS BOTHA, TURN RIGHT INTO 7TH STR, LEFT INTO 9TH, RIGHT INTO 8TH AVENUE, PROCEED TO CLUB STR PROCEED INTO LINKSFIELD ROAD VIA GLENDOWER, INTO 8TH AVENUE, RIGHT INTO 4TH STREET, RIGHT INTO VAN RIEBECK AVENUE (OFF-LOAD AT EDENMALL RANK) BACK INTO VAN RIEBECK STREET (OFF-LOADING AT EASTLEIGH), BACK INTO EDENVALE ROAD, RIGHT INTO GREENSTONE SHOPPING CENTRE, BACK INTO EDENVALE ROAD INTO LONG MEADOW CIRCLE, BACK INTO EDENVALE ROAD, INTO VAN RIEBECK STREET, RIGHT INTO 7TH STREET, PROCEED INTO JABULA TAXI RANK IN EDENVALE.

RETURN: FROM 7TH STREET, TURN RIGHT INTO POTGIETER STREET, USING THE SAME ROUTE AS ABOVE IN REVERSE.

- 7.1.1.2. ALEXANDRA MAIN TAXI RANK @ 15TH AVENUE (Origin), EDEN MALL MAIN TAXI RANK (EDENVALE) (Destination) - GPCOJATA0308(1001KI1001KQ00051490)FROM ALEXANDRA MAIN TAXI RANK AT 15TH AVENUE, TURN RIGHT INTO ROOSEVELDT, RIGHT INTO WATT STREET, VIA PAN AFRICA TAXI RANK. TURN RIGHT INTO 2NDSTREET, TURN LEFT INTO LONDON ROAD, RIGHT INTO CANNING AVENUE, PROCEED INTO MAIN ROAD, PROCEED INTO WORDSWORTH ROAD, LEFT INTO MODDERFONTEIN ROAD, RIGHT INTO M37 EDENVALE ROAD, LEFT INTO TERRACE ROAD, VIA SHAKA TAXI RANK, BACK INTO TERRACE ROAD, RIGHT INTO COULMBUS STREET, PROCEED INTO FOUNTAIN ROAD, TURN LEFT INTO EDENVALE ROAD, OFF LOAD AND PICK UP AT EASTELEIGH TAXI RANK. PROCEED INTO EDENVALE ROAD, TURN LEFT INTO VOORTREKKER AVENUE, TURN LEFT INTO EDEN MALL TAXI RANK, TURN LEFT INTO THIRD STREET, RIGHT INTO VAN RIEBEECK AVENUE, IN RETURN USING THE SAME ROUTES INDICATED ABOVE.
- 7.1.1.3. ALEXANDRA MAIN TAXI RANK @ 15TH AVENUE (Origin), SANDRINGHAM MAIN TAXI RANK (Destination) -GPCOJATA0312(1001KI1001KV00051489)FROM ALEXANDRA MAIN TAXI RANK AT 15TH AVENUE, TURN RIGHT INTO ROOSEVELDT, RIGHT INTO WATT STREET, TURN RIGHT INTO PAN AFRICA TAXI RANK, TURN RIGHT INTO 2ND STREET,TURN LEFT INTO JOHANNESBURG ROAD, PROCEED TO PRETORIA ROAD, LEFT INTO MODDERFONTEIN ROAD, PROCEED INTO GEORGE AVENUE, LEFT INTO ANNE STREET, INTO THE SANDRINGHAM MAIN TAXI RANK.

RETURN JOURNEY: SAME AS ROUTE VERIFIED BY KHUTHELE! (* TO BE COPIED AND PASTE)

- 7.1.1.4. ALEXANDRA MAIN TAXI RANK @ 15TH AVENUE (Origin), ALEXANDRA LOCAL OPERATIONS (Destination) -GPCOJATA0327(1001KI1001L900051483)FROM ALEXANDRA MAIN TAXI RANK AT 15TH AVENUE ALEXANDRA VIA THE FOLLOWING ROUTES TO PAN AFRICA: SELBOURNE STREET, INTO JOE NHLANHLA STREET, VASCO DA GAM, MALBORO, ROOSEVELT, EASTBANK, TSUTSUMANI VILLAGE AND LONDON ROAD, AND BACK INTO THE RANK AT 15TH AVENUE RANK, IN REVERSE.
- 7.1.1.5. ALEXANDRA MAIN TAXI RANK @ 15TH AVENUE (Origin), NATALSPRUIT HOSPITAL TAXI RANK IN KATLEHONG (Destination) - GPCOJATA0323(1001KI1001L510051478)FROM ALEXANDRA MAIN TAXI RANK @ 15TH AVENUE, TURN RIGHT INTO ROOSEVELT, TURN RIGHT INTO WATT STREET, TURN LEFT INTO 2ND STREET, TURN INTO PAN AFRICA TAXI RANK, TURN LEFT INTO LONDON ROAD, TURN RIGHT INTO CANNING ROAD, INTO MAIN ROAD THEN PROCEED TO WORDSWORTH ROAD, TURN LEFT INTO MODDERFONTEIN ROAD, LEFT INTO N3, LEFT INTO R103, INTO REEF ROAD, INTO MASAKHANE STREET, INTO KGOTSO STREET, RIGHT INTO NATALSPRUIT TAXI RANK IN KATLEHONG.

RETURN JOURNEY: FROM KATLEHONG WITH THE SAME ROUTE UP TO PAN AFRICA TAXI RANK, LEFT INTO SECOND STREET, RIGHT INTO SELBOURNE STREET, LEFT INTO 12TH AVENUE, RIGHT INTO SELBOURNE NORTH, RIGHT INTO 15TH AVENUE, LEFT INTO SELBOURNE, RIGHT INTO 18TH AVENUE, LEFT INTO ROOSEVELDT VIA FAR EASTBANK, RIGHT INTO FAR EASTBANK DRIVE, LEFT INTO AFRICA STREET, INTO SOUTH AFIRICA CRESCENT INTO TSUTSUMANI VILLAGE AND RETURN TO 15TH AVENUE TAXI RANK.

7.1.1.6. ALEXANDRA MAIN TAXI RANK @ 15TH AVENUE (Origin), KEMPTON PARK STATION TAXI RANK (Destination) -GPCOJATA0309(1001KI1001K610051479)FROM ALEXANDRA MAIN TAXI RANK AT 15TH AVENUE, TURN RIGHT INTO ROOSEVELT ROAD, RIGHT INTO WATT STREET, INTO PAN AFRICA TAXI RANK, RIGHT INTO 2ND STREET, TURN LEFT INTO LONDON ROAD, RIGHT INTO CANNING ROAD, PROCEED INTO MAIN ROAD, PROCEED INTO WORDSWORTH ROAD, TURN LEFT INTO MODDERFONTEIN ROAD, CURVE RIGHT INTO JOHANNESBURG ROAD, PROCEED INTO CENTENARY ROAD, LEFT INTO HIGH STREET, LEFT INTO BLOEMFONTEIN AVENUE, INTO BUS AND TAXI TERMINALS IN MODDERFONTEIN, RETURN BACK INTO BLOEMFONTIEN AVENUE, VIA HIGH STREET, VIA FOUNDERS VIEW (DROP OFF & PICK UP) LEFT INTO (R25) KEMPTON PARK PROCEED TO (M39) KEMPTON PARK, TURN LEFT INTO C.R. SWART STREET, TURN RIGHT INTO PRETORIA ROAD, TURN RIGHT INTO KEMPTON PARK TAXI RANK AND BACK, RETURN THE SAME ROUTE IN REVERSE.

4) not available New OL

 3) 54 8th AVENUE, ALEXANDRA TOWNSHIP, ALEXANDRA, 2090 ALEXANDRA TAXI ASSOCIATION
 5) 1 x 14 (Seating)

¹⁾ AOGPGP0110763 2) PN HLOPHE 6106020658083

³

Gazette Number: GPGWR294(NEW APPL) (30 Jun 2017)

7.1.) Proposed List of Routes

6)

- 7.1.1.) Minibus taxi-type service
- 7.1.1.1. ALEXANDRA MAIN TAXI RANK @ 15TH AVENUE (Origin), NATALSPRUIT HOSPITAL TAXI RANK IN KATLEHONG (Destination) GPCOJATA0323(1001KI1001L510051478)FROM ALEXANDRA MAIN TAXI RANK @ 15TH AVENUE, TURN RIGHT INTO ROOSEVELT, TURN RIGHT INTO WATT STREET, TURN LEFT INTO 2ND STREET, TURN INTO PAN AFRICA TAXI RANK, TURN LEFT INTO LONDON ROAD, TURN RIGHT INTO CANNING ROAD, INTO MAIN ROAD THEN PROCEED TO WORDSWORTH ROAD, TURN LEFT INTO MODDERFONTEIN ROAD, LEFT INTO N3, LEFT INTO R103, INTO REEF ROAD, INTO MASAKHANE STREET, INTO KGOTSO STREET, RIGHT INTO NATALSPRUIT TAXI RANK IN KATLEHONG.

RETURN JOURNEY: FROM KATLEHONG WITH THE SAME ROUTE UP TO PAN AFRICA TAXI RANK, LEFT INTO SECOND STREET, RIGHT INTO SELBOURNE STREET, LEFT INTO 12TH AVENUE, RIGHT INTO SELBOURNE NORTH, RIGHT INTO 15TH AVENUE, LEFT INTO SELBOURNE, RIGHT INTO 18TH AVENUE, LEFT INTO ROOSEVELDT VIA FAR EASTBANK, RIGHT INTO FAR EASTBANK DRIVE, LEFT INTO AFRICA STREET, INTO SOUTH AFIRICA CRESCENT INTO TSUTSUMANI VILLAGE AND RETURN TO 15TH AVENUE TAXI RANK.

- 7.1.1.2. ALEXANDRA MAIN TAXI RANK @ 15TH AVENUE (Origin), KEMPTON PARK STATION TAXI RANK (Destination) -GPCOJATA0309(1001KI1001K610051479)FROM ALEXANDRA MAIN TAXI RANK AT 15TH AVENUE, TURN RIGHT INTO ROOSEVELT ROAD, RIGHT INTO WATT STREET, INTO PAN AFRICA TAXI RANK, RIGHT INTO 2ND STREET, TURN LEFT INTO LONDON ROAD, RIGHT INTO CANNING ROAD, PROCEED INTO MAIN ROAD, PROCEED INTO WORDSWORTH ROAD, TURN LEFT INTO MODDERFONTEIN ROAD, CURVE RIGHT INTO JOHANNESBURG ROAD, PROCEED INTO CENTENARY ROAD, LEFT INTO HIGH STREET, LEFT INTO BLOEMFONTEIN AVENUE, INTO BUS AND TAXI TERMINALS IN MODDERFONTEIN, RETURN BACK INTO BLOEMFONTIEN AVENUE, VIA HIGH STREET, VIA FOUNDERS VIEW (DROP OFF & PICK UP) LEFT INTO (R25) KEMPTON PARK PROCEED TO (M39) KEMPTON PARK, TURN LEFT INTO C.R. SWART STREET, TURN RIGHT INTO PRETORIA ROAD, TURN RIGHT INTO KEMPTON PARK TAXI RANK AND BACK, RETURN THE SAME ROUTE IN REVERSE.
- 7.1.1.3. ALEXANDRA MAIN TAXI RANK @ 15TH AVENUE (Origin), ALEXANDRA LOCAL OPERATIONS (Destination) -GPCOJATA0327(1001KI1001L900051483)FROM ALEXANDRA MAIN TAXI RANK AT 15TH AVENUE ALEXANDRA VIA THE FOLLOWING ROUTES TO PAN AFRICA: SELBOURNE STREET, INTO JOE NHLANHLA STREET, VASCO DA GAM, MALBORO, ROOSEVELT, EASTBANK, TSUTSUMANI VILLAGE AND LONDON ROAD, AND BACK INTO THE RANK AT 15TH AVENUE RANK, IN REVERSE.
- 7.1.1.4. MIDRAND MAIN TAXI RANK @ HALFWAY HOUSE (Origin), RIET-GAT TAXI RANK (MABOPANE) (Destination) -GPCOJATA0333(1001KN1001KJ10051470)FROM MIDRAND TAXI RANK, LOAD, TURN RIGHT INTO SOUTH STREET, tURN RIGHT INTO OLD PRETORIA MAIN ROAD, PROCEED STRAIGHT INTO VALLALA VOORTREKKER HOOGTER, PROCEED STRAIGHT INTO POTGIETER STREET, TURN LEFT BLOED STREET, TURN RIGHT INTO DF MALAN DRIVE WEST, TURN LEFT INTO R80 (MABOPANE HIGHWAY), PROCEED AND TURN LEFT INTO MABOPANE STATION REITGAT TAXI RANK, DROP OFF AND LOAD
- 7.1.1.5. JOHANNESBURG PARK CENTRAL TAXI RANK/JACK MINCER (Origin), JABULA MAIN TAXI RANK IN EDENVALE (Destination) - GPCOJATA0334(1001KS1001LB10051468)FROM JOHNNESBURG PARK CENTRAL TAXI RANK, TURN LEFT INTO TWIST STREET, TURN RIGHT INTO CLARENDON PLACE, PROCEED TO LOUIS BOTHA, TURN RIGHT INTO 7TH STR, LEFT INTO 9TH, RIGHT INTO 8TH AVENUE, PROCEED TO CLUB STR PROCEED INTO LINKSFIELD ROAD VIA GLENDOWER, INTO 8TH AVENUE, RIGHT INTO 4TH STREET, RIGHT INTO VAN RIEBECK AVENUE (OFF-LOAD AT EDENMALL RANK) BACK INTO VAN RIEBECK STREET (OFF-LOADING AT EASTLEIGH), BACK INTO EDENVALE ROAD, RIGHT INTO GREENSTONE SHOPPING CENTRE, BACK INTO EDENVALE ROAD INTO LONG MEADOW CIRCLE, BACK INTO EDENVALE ROAD, INTO VAN RIEBECK STREET, RIGHT INTO 7TH STREET, PROCEED INTO JABULA TAXI RANK IN EDENVALE.

RETURN: FROM 7TH STREET, TURN RIGHT INTO POTGIETER STREET, USING THE SAME ROUTE AS ABOVE IN REVERSE.

7.1.1.6. ALEXANDRA MAIN TAXI RANK @ 15TH AVENUE (Origin), SANDRINGHAM MAIN TAXI RANK (Destination) -GPCOJATA0312(1001KI1001KV00051489)FROM ALEXANDRA MAIN TAXI RANK AT 15TH AVENUE, TURN RIGHT INTO ROOSEVELDT, RIGHT INTO WATT STREET, TURN RIGHT INTO PAN AFRICA TAXI RANK, TURN RIGHT INTO 2ND STREET,TURN LEFT INTO JOHANNESBURG ROAD, PROCEED TO PRETORIA ROAD, LEFT INTO MODDERFONTEIN ROAD, PROCEED INTO GEORGE AVENUE, LEFT INTO ANNE STREET, INTO THE SANDRINGHAM MAIN TAXI RANK.

RETURN JOURNEY: SAME AS ROUTE VERIFIED BY KHUTHELE! (* TO BE COPIED AND PASTE)

7.1.1.7. ALEXANDRA MAIN TAXI RANK @ 15TH AVENUE (Origin), EDEN MALL MAIN TAXI RANK (EDENVALE) (Destination) - GPCOJATA0308(1001KI1001KQ00051490)FROM ALEXANDRA MAIN TAXI RANK AT 15TH AVENUE, TURN RIGHT INTO ROOSEVELDT, RIGHT INTO WATT STREET, VIA PAN AFRICA TAXI RANK. TURN RIGHT INTO 2NDSTREET, TURN LEFT INTO LONDON ROAD, RIGHT INTO CANNING AVENUE, PROCEED INTO MAIN ROAD, PROCEED INTO WORDSWORTH ROAD, LEFT INTO MODDERFONTEIN ROAD, RIGHT INTO M37 EDENVALE ROAD, LEFT INTO TERRACE ROAD, VIA SHAKA TAXI RANK, BACK INTO TERRACE ROAD, RIGHT INTO COLUMBUS STREET, PROCEED INTO FOUNTAIN ROAD, TURN LEFT INTO EDENVALE ROAD, OFF LOAD AND PICK UP AT EASTELEIGH TAXI RANK. PROCEED INTO EDENVALE ROAD, TURN LEFT INTO VOORTREKKER AVENUE, TURN LEFT INTO EDEN MALL TAXI RANK, TURN LEFT INTO THIRD STREET, RIGHT INTO VAN RIEBEECK AVENUE, IN RETURN USING THE SAME ROUTES INDICATED ABOVE.

1) AOGPGP0110763 2) PN HLOPHE 6106020658083	 54 8th AVENUE, ALEXANDRA TOWNSHIP,
5	ALEXANDRA, 2090 ALEXANDRA TAXI ASSOCIATION
4) not available New OL6)	5) 1 x 14 (Seating) Gazette Number: GPGWR294(NEW APPL) (30 Jun 2017)

- 7.1.) Proposed List of Routes
- 7.1.1.) Minibus taxi-type service
- 7.1.1.1. JOHANNESBURG PARK CENTRAL TAXI RANK/JACK MINCER (Origin), JABULA MAIN TAXI RANK IN EDENVALE (Destination) - GPCOJATA0334(1001KS1001LB10051468)FROM JOHNNESBURG PARK CENTRAL TAXI RANK, TURN LEFT INTO TWIST STREET, TURN RIGHT INTO CLARENDON PLACE, PROCEED TO LOUIS BOTHA, TURN RIGHT INTO 7TH STR, LEFT INTO 9TH, RIGHT INTO 8TH AVENUE, PROCEED TO CLUB STR PROCEED INTO LINKSFIELD ROAD VIA GLENDOWER, INTO 8TH AVENUE, RIGHT INTO 4TH STREET, RIGHT INTO VAN RIEBECK AVENUE (OFF-LOAD AT EDENMALL RANK) BACK INTO VAN RIEBECK STREET (OFF-LOADING AT EASTLEIGH), BACK INTO EDENVALE ROAD, RIGHT INTO GREENSTONE SHOPPING CENTRE, BACK INTO EDENVALE ROAD INTO LONG MEADOW CIRCLE, BACK INTO EDENVALE ROAD, INTO VAN RIEBECK STREET, RIGHT INTO 7TH STREET, PROCEED INTO JABULA TAXI RANK IN EDENVALE.

RETURN: FROM 7TH STREET, TURN RIGHT INTO POTGIETER STREET, USING THE SAME ROUTE AS ABOVE IN REVERSE.

- 7.1.1.2. ALEXANDRA MAIN TAXI RANK @ 15TH AVENUE (Origin), ALEXANDRA LOCAL OPERATIONS (Destination) -GPCOJATA0327(1001KI1001L900051483)FROM ALEXANDRA MAIN TAXI RANK AT 15TH AVENUE ALEXANDRA VIA THE FOLLOWING ROUTES TO PAN AFRICA: SELBOURNE STREET, INTO JOE NHLANHLA STREET, VASCO DA GAM, MALBORO, ROOSEVELT, EASTBANK, TSUTSUMANI VILLAGE AND LONDON ROAD, AND BACK INTO THE RANK AT 15TH AVENUE RANK, IN REVERSE.
- 7.1.1.3. ALEXANDRA MAIN TAXI RANK @ 15TH AVENUE (Origin), KEMPTON PARK STATION TAXI RANK (Destination) -GPCOJATA0309(1001KI1001K610051479)FROM ALEXANDRA MAIN TAXI RANK AT 15TH AVENUE, TURN RIGHT INTO ROOSEVELT ROAD, RIGHT INTO WATT STREET, INTO PAN AFRICA TAXI RANK, RIGHT INTO 2ND STREET, TURN LEFT INTO LONDON ROAD, RIGHT INTO CANNING ROAD, PROCEED INTO MAIN ROAD, PROCEED INTO WORDSWORTH ROAD, TURN LEFT INTO MODDERFONTEIN ROAD, CURVE RIGHT INTO JOHANNESBURG ROAD, PROCEED INTO CENTENARY ROAD, LEFT INTO HIGH STREET, LEFT INTO BLOEMFONTEIN AVENUE, INTO BUS AND TAXI TERMINALS IN MODDERFONTEIN, RETURN BACK INTO BLOEMFONTIEN AVENUE, VIA HIGH STREET, VIA FOUNDERS VIEW (DROP OFF & PICK UP) LEFT INTO (R25) KEMPTON PARK PROCEED TO (M39) KEMPTON PARK, TURN LEFT INTO C.R. SWART STREET, TURN RIGHT INTO PRETORIA ROAD, TURN RIGHT INTO KEMPTON PARK TAXI RANK AND BACK, RETURN THE SAME ROUTE IN REVERSE.
- 7.1.1.4. ALEXANDRA MAIN TAXI RANK @ 15TH AVENUE (Origin), NATALSPRUIT HOSPITAL TAXI RANK IN KATLEHONG (Destination) - GPCOJATA0323(1001KI1001L510051478)FROM ALEXANDRA MAIN TAXI RANK @ 15TH AVENUE, TURN RIGHT INTO ROOSEVELT, TURN RIGHT INTO WATT STREET, TURN LEFT INTO 2ND STREET, TURN INTO PAN AFRICA TAXI RANK, TURN LEFT INTO LONDON ROAD, TURN RIGHT INTO CANNING ROAD, INTO MAIN ROAD THEN PROCEED TO WORDSWORTH ROAD, TURN LEFT INTO MODDERFONTEIN ROAD, LEFT INTO N3, LEFT INTO R103, INTO REEF ROAD, INTO MASAKHANE STREET, INTO KGOTSO STREET, RIGHT INTO NATALSPRUIT TAXI RANK IN KATLEHONG.

RETURN JOURNEY: FROM KATLEHONG WITH THE SAME ROUTE UP TO PAN AFRICA TAXI RANK, LEFT INTO

SECOND STREET, RIGHT INTO SELBOURNE STREET, LEFT INTO 12TH AVENUE, RIGHT INTO SELBOURNE NORTH, RIGHT INTO 15TH AVENUE, LEFT INTO SELBOURNE, RIGHT INTO 18TH AVENUE, LEFT INTO ROOSEVELDT VIA FAR EASTBANK, RIGHT INTO FAR EASTBANK DRIVE, LEFT INTO AFRICA STREET, INTO SOUTH AFIRICA CRESCENT INTO TSUTSUMANI VILLAGE AND RETURN TO 15TH AVENUE TAXI RANK.

- 7.1.1.5. ALEXANDRA MAIN TAXI RANK @ 15TH AVENUE (Origin), EDEN MALL MAIN TAXI RANK (EDENVALE) (Destination) - GPCOJATA0308(1001KI1001KQ00051490)FROM ALEXANDRA MAIN TAXI RANK AT 15TH AVENUE, TURN RIGHT INTO ROOSEVELDT, RIGHT INTO WATT STREET, VIA PAN AFRICA TAXI RANK. TURN RIGHT INTO 2NDSTREET, TURN LEFT INTO LONDON ROAD, RIGHT INTO CANNING AVENUE, PROCEED INTO MAIN ROAD, PROCEED INTO WORDSWORTH ROAD, LEFT INTO MODDERFONTEIN ROAD, RIGHT INTO M37 EDENVALE ROAD, LEFT INTO TERRACE ROAD, VIA SHAKA TAXI RANK, BACK INTO TERRACE ROAD, RIGHT INTO COLUMBUS STREET, PROCEED INTO FOUNTAIN ROAD, TURN LEFT INTO EDENVALE ROAD, OFF LOAD AND PICK UP AT EASTELEIGH TAXI RANK. PROCEED INTO EDENVALE ROAD, TURN LEFT INTO VOORTREKKER AVENUE, TURN LEFT INTO EDEN MALL TAXI RANK, TURN LEFT INTO THIRD STREET, RIGHT INTO VAN RIEBEECK AVENUE, IN RETURN USING THE SAME ROUTES INDICATED ABOVE.
- 7.1.1.6. ALEXANDRA MAIN TAXI RANK @ 15TH AVENUE (Origin), SANDRINGHAM MAIN TAXI RANK (Destination) -GPCOJATA0312(1001KI1001KV00051489)FROM ALEXANDRA MAIN TAXI RANK AT 15TH AVENUE, TURN RIGHT INTO ROOSEVELDT, RIGHT INTO WATT STREET, TURN RIGHT INTO PAN AFRICA TAXI RANK, TURN RIGHT INTO 2ND STREET,TURN LEFT INTO JOHANNESBURG ROAD, PROCEED TO PRETORIA ROAD, LEFT INTO MODDERFONTEIN ROAD, PROCEED INTO GEORGE AVENUE, LEFT INTO ANNE STREET, INTO THE SANDRINGHAM MAIN TAXI RANK.

RETURN JOURNEY: SAME AS ROUTE VERIFIED BY KHUTHELE! (* TO BE COPIED AND PASTE)

1) AOGPGP011076	33 2) PN HLOPHE 6106020658083	3) 54 8th AVENUE, ALE	,
7 4) not available	New OL	5) 1 x 14 (Seating)	ALEXANDRA TAXI ASSOCIATION
6)		Gazette Number: GP0 201	GWR294(NEW APPL) (30 Jun 7)

- 7.1.) Proposed List of Routes
- 7.1.1.) Minibus taxi-type service
- 7.1.1.1. ALEXANDRA MAIN TAXI RANK @ 15TH AVENUE (Origin), KEMPTON PARK STATION TAXI RANK (Destination) -GPCOJATA0309(1001KI1001K610051479)FROM ALEXANDRA MAIN TAXI RANK AT 15TH AVENUE, TURN RIGHT INTO ROOSEVELT ROAD, RIGHT INTO WATT STREET, INTO PAN AFRICA TAXI RANK, RIGHT INTO 2ND STREET, TURN LEFT INTO LONDON ROAD, RIGHT INTO CANNING ROAD, PROCEED INTO MAIN ROAD, PROCEED INTO WORDSWORTH ROAD, TURN LEFT INTO MODDERFONTEIN ROAD, CURVE RIGHT INTO JOHANNESBURG ROAD, PROCEED INTO CENTENARY ROAD, LEFT INTO HIGH STREET, LEFT INTO BLOEMFONTEIN AVENUE, INTO BUS AND TAXI TERMINALS IN MODDERFONTEIN, RETURN BACK INTO BLOEMFONTIEN AVENUE, VIA HIGH STREET, VIA FOUNDERS VIEW (DROP OFF & PICK UP) LEFT INTO (R25) KEMPTON PARK PROCEED TO (M39) KEMPTON PARK, TURN LEFT INTO C.R. SWART STREET, TURN RIGHT INTO PRETORIA ROAD, TURN RIGHT INTO KEMPTON PARK TAXI RANK AND BACK, RETURN THE SAME ROUTE IN REVERSE.
- 7.1.1.2. ALEXANDRA MAIN TAXI RANK @ 15TH AVENUE (Origin), NATALSPRUIT HOSPITAL TAXI RANK IN KATLEHONG (Destination) GPCOJATA0323(1001KI1001L510051478)FROM ALEXANDRA MAIN TAXI RANK @ 15TH AVENUE, TURN RIGHT INTO ROOSEVELT, TURN RIGHT INTO WATT STREET, TURN LEFT INTO 2ND STREET, TURN INTO PAN AFRICA TAXI RANK, TURN LEFT INTO LONDON ROAD, TURN RIGHT INTO CANNING ROAD, INTO MAIN ROAD THEN PROCEED TO WORDSWORTH ROAD, TURN LEFT INTO MODDERFONTEIN ROAD, LEFT INTO N3, LEFT INTO R103, INTO REEF ROAD, INTO MASAKHANE STREET, INTO KGOTSO STREET, RIGHT INTO NATALSPRUIT TAXI RANK IN KATLEHONG.

RETURN JOURNEY: FROM KATLEHONG WITH THE SAME ROUTE UP TO PAN AFRICA TAXI RANK, LEFT INTO SECOND STREET, RIGHT INTO SELBOURNE STREET, LEFT INTO 12TH AVENUE, RIGHT INTO SELBOURNE NORTH, RIGHT INTO 15TH AVENUE, LEFT INTO SELBOURNE, RIGHT INTO 18TH AVENUE, LEFT INTO ROOSEVELDT VIA FAR EASTBANK, RIGHT INTO FAR EASTBANK DRIVE, LEFT INTO AFRICA STREET, INTO SOUTH AFIRICA CRESCENT INTO TSUTSUMANI VILLAGE AND RETURN TO 15TH AVENUE TAXI RANK.

7.1.1.3. ALEXANDRA MAIN TAXI RANK @ 15TH AVENUE (Origin), ALEXANDRA LOCAL OPERATIONS (Destination) -GPCOJATA0327(1001KI1001L900051483)FROM ALEXANDRA MAIN TAXI RANK AT 15TH AVENUE ALEXANDRA VIA THE FOLLOWING ROUTES TO PAN AFRICA: SELBOURNE STREET, INTO JOE NHLANHLA STREET, VASCO DA GAM, MALBORO, ROOSEVELT, EASTBANK, TSUTSUMANI VILLAGE AND LONDON ROAD, AND BACK INTO THE RANK AT 15TH AVENUE RANK, IN REVERSE.

7.1.1.4. ALEXANDRA MAIN TAXI RANK @ 15TH AVENUE (Origin), SANDRINGHAM MAIN TAXI RANK (Destination) -GPCOJATA0312(1001KI1001KV00051489)FROM ALEXANDRA MAIN TAXI RANK AT 15TH AVENUE, TURN RIGHT INTO ROOSEVELDT, RIGHT INTO WATT STREET, TURN RIGHT INTO PAN AFRICA TAXI RANK, TURN RIGHT INTO 2ND STREET,TURN LEFT INTO JOHANNESBURG ROAD, PROCEED TO PRETORIA ROAD, LEFT INTO MODDERFONTEIN ROAD, PROCEED INTO GEORGE AVENUE, LEFT INTO ANNE STREET, INTO THE SANDRINGHAM MAIN TAXI RANK.

RETURN JOURNEY: SAME AS ROUTE VERIFIED BY KHUTHELE! (* TO BE COPIED AND PASTE)

- 7.1.1.5. ALEXANDRA MAIN TAXI RANK @ 15TH AVENUE (Origin), EDEN MALL MAIN TAXI RANK (EDENVALE) (Destination) - GPCOJATA0308(1001KI1001KQ00051490)FROM ALEXANDRA MAIN TAXI RANK AT 15TH AVENUE, TURN RIGHT INTO ROOSEVELDT, RIGHT INTO WATT STREET, VIA PAN AFRICA TAXI RANK. TURN RIGHT INTO 2NDSTREET, TURN LEFT INTO LONDON ROAD, RIGHT INTO CANNING AVENUE, PROCEED INTO MAIN ROAD, PROCEED INTO WORDSWORTH ROAD, LEFT INTO MODDERFONTEIN ROAD, RIGHT INTO M37 EDENVALE ROAD, LEFT INTO TERRACE ROAD, VIA SHAKA TAXI RANK, BACK INTO TERRACE ROAD, RIGHT INTO COLUMBUS STREET, PROCEED INTO FOUNTAIN ROAD, TURN LEFT INTO EDENVALE ROAD, OFF LOAD AND PICK UP AT EASTELEIGH TAXI RANK. PROCEED INTO EDENVALE ROAD, TURN LEFT INTO VONTREKKER AVENUE, TURN LEFT INTO EDEN MALL TAXI RANK, TURN LEFT INTO THIRD STREET, RIGHT INTO VAN RIEBEECK AVENUE, IN RETURN USING THE SAME ROUTES INDICATED ABOVE.
- 7.1.1.6. JOHANNESBURG PARK CENTRAL TAXI RANK/JACK MINCER (Origin), JABULA MAIN TAXI RANK IN EDENVALE (Destination) - GPCOJATA0334(1001KS1001LB10051468)FROM JOHNNESBURG PARK CENTRAL TAXI RANK, TURN LEFT INTO TWIST STREET, TURN RIGHT INTO CLARENDON PLACE, PROCEED TO LOUIS BOTHA, TURN RIGHT INTO 7TH STR, LEFT INTO 9TH, RIGHT INTO 8TH AVENUE, PROCEED TO CLUB STR PROCEED INTO LINKSFIELD ROAD VIA GLENDOWER, INTO 8TH AVENUE, RIGHT INTO 4TH STREET, RIGHT INTO VAN RIEBECK AVENUE (OFF-LOAD AT EDENMALL RANK) BACK INTO VAN RIEBECK STREET (OFF-LOADING AT EASTLEIGH), BACK INTO EDENVALE ROAD, RIGHT INTO GREENSTONE SHOPPING CENTRE, BACK INTO EDENVALE ROAD INTO LONG MEADOW CIRCLE, BACK INTO EDENVALE ROAD, INTO VAN RIEBECK STREET, RIGHT INTO 7TH STREET, PROCEED INTO JABULA TAXI RANK IN EDENVALE.

RETURN: FROM 7TH STREET, TURN RIGHT INTO POTGIETER STREET, USING THE SAME ROUTE AS ABOVE IN REVERSE.

7.1.1.7. MIDRAND MAIN TAXI RANK @ HALFWAY HOUSE (Origin), RIET-GAT TAXI RANK (MABOPANE) (Destination) -GPCOJATA0333(1001KN1001KJ10051470)FROM MIDRAND TAXI RANK, LOAD, TURN RIGHT INTO SOUTH STREET, tURN RIGHT INTO OLD PRETORIA MAIN ROAD, PROCEED STRAIGHT INTO VALLALA VOORTREKKER HOOGTER, PROCEED STRAIGHT INTO POTGIETER STREET, TURN LEFT BLOED STREET, TURN RIGHT INTO DF MALAN DRIVE WEST, TURN LEFT INTO R80 (MABOPANE HIGHWAY), PROCEED AND TURN LEFT INTO MABOPANE STATION REITGAT TAXI RANK, DROP OFF AND LOAD

1) AOGPGP0110997 3	2) SL HLATSHWAYO 7410285452086	,	, ALEXANDRA, JOHANNESBURG, DRA TAXI ASSOCIATION
4) not available6)	New OL	5) 1 x 14 (Seating) Gazette Number:	GPGWR294(NEW APPL) (30 Jun 2017)

- 7.1.) Proposed List of Routes
- 7.1.1.) Minibus taxi-type service
- 7.1.1.1. ALEXANDRA MAIN TAXI RANK @ 15TH AVENUE (Origin), SANDTON MAIN TAXI RANK @ 5TH STREET (Destination) - GPCOJATA0331(1001KI1001KU00051436)FROM ALEXANDRA MAIN TAXI RANK @ 15TH AVENUE, TURN RIGHT INTO ROOSEVELDT, RIGHT INTO WATT STREET, INTO PAN AFRICA TAXI RANK, LEFT INTO 3RD STREET, TURN RIGHT INTO WATT STREET, LEFT INTO MAIN PRETORIA ROAD, TURN RIGHT ARKWRITE ROAD, PROCEED TO GRAYSTON DRIVE, TURN LEFT INTO KATHERINE STREET, TURN RIGHT INTO 5TH STREET TAXI RANK, LEFT INTO RIVONIA ROAD, TURN LEFT INTO WEST STREET, LEFT INTO GRAYSTON DRIVE, TURN RIGHT INTO 11TH AVENUE IN BENMORE, PROCEED INTO PARKMORE BUS TAXI TERMINALS, PROCEED TO PARKMORE GARDEN, TURN RIGHT INTO OLYMPIA AVENUE, PROCEED INTO CALORAIN DRIVE, TURN LEFT INTO BALLYCLARE DRIVE, RIGHT INTO RIVER CLUB SHOPPING CEBTRE, BACK INTO COLORANE DRIVE, LEFT INTO SUMMIT DRIVE, INTO BRYNSTON, TURN RIGHT INTO RIVERSIDE SHOPPING CENTRE, BACK INTO BRYNSTON DRIVE, INTO BRYNSTON SHOPPING CENTRE, BACK INTO BRYSTON DRIVE, INTO SUMMIT DIVE,

INTO MORNING SIDE SHOPPING CENTRE, LEFT INTO RIVONIA ROAD VI AMORNING SIDE MANOR, INO RIVONIA BOULEVARD, BACK TO RIVONIA ROAD, LEFT INTO 12TH AVENUE, INTO PETERVALE SHOPPING CETRE, BACK INTO RIVONIA ROAD, LEFT INTO WITKOPEN ROAD, TURN RIGHT INTO PAULSHOF, BACK INTO WITKOPEN ROAD, TURN LEFT IN WILLIAM NICOL INOT MONTECASINO BOULEVARD, BACK IN WILLIAM NICOL DRIVE, VIA SLOWNS SHOPPING CENTRE, BACK INTO WILLIAM NICOL, LEFT INTO KING FISHER STREET, PROCEED INTO DOUGLAS SHOPPING CENTRE, BACK INTO WILLIAM NICOL, LEFT INTO FOURWAY SHOPPING CENTRE, BACK INTO WILLIAM NICOL VIA FOURWAYS GARDEN VIA LONEHILL SHOPPING CENTRE, BACK INTO MAIN ROAD, LEFT INTO WITKOPEN, LEFT INTO SUNNINGHILL BUSINESS PARK, TURN BACK WITH NANYUKA STREET INTO BOWLING STREET INTO GALOR MANOR, INTO GALOR MANOR SHOPPING CENTRE, LEFT INTO KELVIN DRIVE, INTO WOODMEAD SHOPPING CENTRE, LEFT INTO MAIN PRETORIA ROAD, INTO GIBSON DRIVE, INTO BARKLEY SHOPPING CENTRE, INTO KELVIN SHOPPING CENTRE, BACK INTO MAIN PRETORIA, INTO WOODLANDS DRIVE, LEFT INTO BOWLING STREET, INTO KRAMERVILLE CBD AREA, INTO CATHRINE STREET, RIGHT INTO 5TH STREET TAXI RANK

RETURN WITH THE SAME ROUTE AS ABOVE IN REVERSE

7.1.1.2. ALEXANDRA MAIN TAXI RANK @ 15TH AVENUE (Origin), SANDRINGHAM MAIN TAXI RANK (Destination) -GPCOJATA0312(1001KI1001KV00051489)FROM ALEXANDRA MAIN TAXI RANK AT 15TH AVENUE, TURN RIGHT INTO ROOSEVELDT, RIGHT INTO WATT STREET, TURN RIGHT INTO PAN AFRICA TAXI RANK, TURN RIGHT INTO 2ND STREET,TURN LEFT INTO JOHANNESBURG ROAD, PROCEED TO PRETORIA ROAD, LEFT INTO MODDERFONTEIN ROAD, PROCEED INTO GEORGE AVENUE, LEFT INTO ANNE STREET, INTO THE SANDRINGHAM MAIN TAXI RANK.

RETURN JOURNEY: SAME AS ROUTE VERIFIED BY KHUTHELE! (* TO BE COPIED AND PASTE)

- 7.1.1.3. ALEXANDRA MAIN TAXI RANK @ 15TH AVENUE (Origin), EDEN MALL MAIN TAXI RANK (EDENVALE) (Destination) - GPCOJATA0308(1001KI1001KQ00051490)FROM ALEXANDRA MAIN TAXI RANK AT 15TH AVENUE, TURN RIGHT INTO ROOSEVELDT, RIGHT INTO WATT STREET, VIA PAN AFRICA TAXI RANK. TURN RIGHT INTO 2NDSTREET, TURN LEFT INTO LONDON ROAD, RIGHT INTO CANNING AVENUE, PROCEED INTO MAIN ROAD, PROCEED INTO WORDSWORTH ROAD, LEFT INTO MODDERFONTEIN ROAD, RIGHT INTO M37 EDENVALE ROAD, LEFT INTO TERRACE ROAD, VIA SHAKA TAXI RANK, BACK INTO TERRACE ROAD, RIGHT INTO COLUMBUS STREET, PROCEED INTO FOUNTAIN ROAD, TURN LEFT INTO EDENVALE ROAD, OFF LOAD AND PICK UP AT EASTELEIGH TAXI RANK. PROCEED INTO EDENVALE ROAD, TURN LEFT INTO VOORTREKKER AVENUE, TURN LEFT INTO EDEN MALL TAXI RANK, TURN LEFT INTO THIRD STREET, RIGHT INTO VAN RIEBEECK AVENUE, IN RETURN USING THE SAME ROUTES INDICATED ABOVE.
- 7.1.1.4. ALEXANDRA MAIN TAXI RANK @ 15TH AVENUE (Origin), CRAIGHALL PARK TEMPORARY ALLOCATED TAXI RANK (Destination) - GPCOJATA0316(1001KI1001KZ00051482)FROM ALEXANDRA MAIN TAXI RANK AT 15TH AVENUE, TURN RIGHT ROOSEVELT, RIGHT INTO WATT STREET,INTO PAN AFRICA TAXI RANK, LEFT INT 3RD STREET TURN RIGHT INTO WATT STREET, LEFT INTO PRETORIA MAIN ROAD, PROCEED TO LOUIS BOTHA AVENUE, TURN RIGHT INTO CORLETT DRIVE, TURN LEFT INTO OXFORD, TURN RIGHT INTO JELLICOE, TURN RIGHT INTO JAN SMUTS AVENUE, TURN LEFT INTO CORNRAD DRIVE, TURN LEFT INTO BARKSTON, TURN BACK AT THE PINEGORIE POST OFFICE INTO CORNARD DRIVE, TURN LEFT INTO JAN SMUTS AVENUE, TURN LEFT INTO RANDBURG TAXI MALL.

RETURN JOURNEY: RIGHT INTO JAN SMUTS, LEFT INTO BOMBAS STREET, LEFT INTO OXFORD ROAD, RIGHT INTO CORLETT DRIVE, LEFT INTO LOUIS BOTHA AVENUE, INTO MAIN PRETORIA ROAD, LEFT INTO WATT STREET VIA PAN AFRICA TAXI RANK, LEFT INTO 2ND STREET INTO SELBOURNE, LEFT INTO 12TH AVENUE, RIGHT INTO SELBOURNE NORTH, RIGHT INTO 15TH AVENUE, LEFT INTO SELBOURNE RIGHT INTO 18TH AVENUE, LEFT INTO ROOSEVELDT, VIA EASTBANK, VIA FAR EASTBANK, RIGHT INTO EASTBANK DRIVE, LEFT INTO SOUTH AFRICA, INTO TSUTSUMANI VILLAGE, TRAVEL BACK USING SAME ROUTE TO 15TH AVENUE TAXI RANK

- 7.1.1.5. ALEXANDRA MAIN TAXI RANK @ 15TH AVENUE (Origin), ALEXANDRA LOCAL OPERATIONS (Destination) -GPCOJATA0327(1001KI1001L900051483)FROM ALEXANDRA MAIN TAXI RANK AT 15TH AVENUE ALEXANDRA VIA THE FOLLOWING ROUTES TO PAN AFRICA: SELBOURNE STREET, INTO JOE NHLANHLA STREET, VASCO DA GAM, MALBORO, ROOSEVELT, EASTBANK, TSUTSUMANI VILLAGE AND LONDON ROAD, AND BACK INTO THE RANK AT 15TH AVENUE RANK, IN REVERSE.
- 7.1.1.6. ALEXANDRA MAIN TAXI RANK @ 15TH AVENUE (Origin), CRADOCK MAIN TAXI RANK IN ROSEBANK (Destination) - GPCOJATA0320(1001KI1001L200051480)FROM ALEXANDRA MAIN TAXI RANK AT 15TH AVENUE, TURN RIGHT INTO ROOSEVELDT, RIGHT INTO WATT STREET, INTO PAN AFRICA TAXI RANK, LEFT INTO 3RD STREET, RIGHT INTO WATT STREET, LEFT INTO MAIN PRETORIA STREET, PROCEED IN LOUIS BOTHA AVENUE, RIGHT INTO CORLETTE DRIVE, LEFT INTO OXFORD ROAD, RIGHT INTO JELLICO STREET, LEFT INTO JAN SMUTS AVENUE, LEFT INTO BOLTON DRIVE, LEFT INTO OXFORD ROAD, TURN LEFT INTO BIERMAN ROAD, RIGHT

INTO CRADOCK TAXI RANK IN ROSEBANK AND RETURN SAME ROUTE IN REVERSE.

7.1.1.7. ALEXANDRA MAIN TAXI RANK @ 15TH AVENUE (Origin), DENVER BUS AND TAXI TERMINUS @ MAIN REEF ROAD (Destination) - GPCOJATA0335(1001KI1001LC10051477)FROM ALEXANDRA MAIN TAXI RANK @ 15TH AVENUE, TURN RIGHT INTO ROOSEVELDT STREET, RIGHT INTO WATT STREET, INTO PAN AFRICA TAXI RANK, LEFT INTO 3RD STREET, RIGHT INTO WATT STREET, INTO MAIN PRETORIA ROAD, PROCEED TO LOUIS BOTHA, TURN , LEFT INTO ACORN AVENUE, LEFT INTO ST PETER ROAD, PROCEED TO BEZUIDENHOUT STREET, PROCEED ECKSTEIN STREET, PROCEED INNES STREET, PROCEED INTO OBSERVATORY AVENUE, JOINING THE CURVE, 5TH STREET, INTO KITCHENER AVENUE, PROCEED TO MARATHON STREET, RIGHT INTO JULES STREET, THEN LEFT INTO 1ST STREET, PROCEED INTO MAIN REEF IN DENVER PROCEED THROUGH TO LOWER GERMISTON(OFF-LOAD AND PICK-UP)

RETURN: USE SAME ROAD UNTIL PAN AFRICA TAXI RANK, LEFT INTO 2ND STREET, PROCEED INTO SELBOURNE, LEFT TO 12TH AVENUE, RIGHT INTO SELBOURNE NORTH, RIGHT INTO 15TH AVENUE, LEFT INTO SELBOURNE, RIGHT TO 18TH AVENUE, LEFT TO ROOSEVELDT VIA EASTBANK, VIA FAR EASTBANK, RIGHT INOT FAR EASTBANK DRIVE,LEFT INTO SOUTH AFRICA CRESCENT IN TSUTSUMANI VILLAGE. BACK TO TAXI RANK IN 15TH AVENUE.

7.1.1.8. ALEXANDRA MAIN TAXI RANK @ 15TH AVENUE (Origin), MIDRAND MAIN TAXI RANK @ HALFWAY HOUSE (Destination) - GPCOJATA0337(1001KI1001KN00051475)FROM ALEXANDRA MAIN TAXI RANK @ 15TH AVENUE, RIGHT INTO ROOSEVELDT STREET, RIGHT INTO WATT STREET, INTO PAN AFRICA TAXI RANK, LEFT INTO 3RD STREET, RIGHT INTO WATT STREET, RIGHT INTO PRETORIA MAIN ROAD, VIA KELVIN, LEFT INTO ALLANDALE ROAD, RIGHT INTO PRETORIA MAIN ROAD, RIGHT INTO MAIN STREET AT MIDRAND MAIN TAXI RANK (OFF-LOAD), BACK TO MAIN STREET, RIGHT INTO OLD PRETORIA ROAD, RIGHT INTO GRAND CENTRAL (OFF-LOAD), BACK TO MAIN STREET, RIGHT INTO OLD PRETORIA ROAD, RIGHT INTO GRAND CENTRAL (OFF-LOAD, DASSENGERS), BACK TO PRETORIA MAIN ROAD, LEFT INTO COOPERATE PARK, BACK TO MAIN PRETORIA ROAD, INTO COOPERATE PARK NORTH, RETURN TO MAIN PRETORIA ROAD, RIGHT INTO OLIFANTS ROAD, LEFT INTO LEVER ROAD IN NOORDWYK, LEFT INTO VODA WORLD, LEFT INTO LE ROUX AVENUE, PROCEED TO CRESWALD STREET, PROCEED TO MIDWAY SHOPPING CENTRE, PROCEED VORNA VALLEY, BACK TO LEVER ROAD, INTO LE ROUX TO HALFWAY HOUSE MAIN TAXI RANK IN MIDRAND.

RETURN JOURNEY: AS DESCRIBED ABOVE IN REVERSE.

7.1.1.9. ALEXANDRA MAIN TAXI RANK @ 15TH AVENUE (Origin), EASTGATE MAIN TAXI RANK @ THE SHOPPING CENTRE (Destination) - GPCOJATA0336(1001KI1001LD10051473)STARTING FROM ALEXANDRA MAIN TAXI RANK AT 15TH AVENUE TAXI RANK, TURN RIGHT INTO ROOSEVELDT, RIGHT INTO WATT STREET, INTO PAN AFRICA TAXI RANK, LEFT INTO 3RD STREET, RIGHT INTO WATT STREET, LEFT INTO MAIN PRETORIA ROAD, PROCEED TO LOUIS BOTHA AVENUE, LEFT INTO ATHOL AVENUE, PROCEED LEFT INTO FREDERICK STREET. PROCEED INTO FRIEDLAND AVENUE, INTO QUEENS STREET, LEFT INTO CUMBERLAND ROAD, PROCEED INTO BRADFORD ROAD, LEFT INTO EASTGATE TAXI RANK. (OFFLOAD AND PICK-UP PASSENGERS). RETURN INTO CUMBERLAND ROAD, LEFT INTO BEDFORDVIEW SHOPPING COMPLEX, BACK INTO CUMBERLAND ROAD, LEFT INTO KITCHENER AVENUE THROUGH TO MARATHON STREET, RIGHT INTO JULES STREET, TURN LEFT INTO 1ST STREET JOIN MAIN REEF ROAD, LEFT INTO LOWER GERMISTON ROAD, BACK TO MAIN REEF ROAD, USING THE SAME ROUTES UP TO EASTGATE TAXI RANK.

RETURN JOURNEY: USING THE SAME ROUTE TO PAN AFRICA TAXI RANK, LEFT INTO 2ND STREET, PROCEED TO SELBOURNE, LEFT INTO 12TH AVENUE, RIGHT INTO SELBOURNE NORTH, RIGHT INTO 15TH AVENUE, LEFT INTO SELBOURNE, RIGHT INTO 18TH AVENUE VIA EASTBANK, VIA FAR EASTBANK, RIGHT INTO FAR EASTBANK DRIVE, LEFT INTO SA AVENUE, PROCEED TO SA CRESCENT INTO TSUTSUMANI VILLAGE, BACK INTO TAXI RANK @ 15TH AVENUE

7.1.1.1 ALEXANDRA MAIN TAXI RANK @ 15TH AVENUE (Origin), RANDBURG MAIN TAXI RANK @ HOMESTEAD AND HENDRICK VERWOERD DRIVE (Destination) - GPCOJATA0330(1001KI1001LA00051474)FROM 15TH AVENUE TAXI RANK, TURN RIGHT INTO ROOSEVELT, TURN RIGHT WATT STREET, INTO PAN AFRICA TAXI RANK, LEFT INTO 3RD STREET, RIGHT INTO WATT, LEFT INTO MAIN PRETORIA ROAD, TURN RIGHT ARKWRIGHT ROAD, PROCEED INTO KATHRINE STREET, PROCEED TO GRAYSTON DRIVE, TURN RIGHT INTO SANDTON DRIVE, TURN RIGHT INTO WILLIAM NICO, TURN LEFT REPUBLIC ROAD, TURN RIGHT JAN SMUTS AVENUE, LEFT INTO RANDBURG MALL TAXI RANK(OFF-LOAD & PICK- UP), LEFT INTO JAN SMUTS AVENUE, RIGHT INTO HENDRICK VERWOERD DRIVE, LEFT INTO HOMESTEAD TAXI RANK

RETURN: TURN LEFT INTO HENDRIK VERWORED DRIVE, RIGHT INTO PETER PLACE, LEFT INTO THE SHOPPING CENTER, RETURN TO HENDRIK VERWOERD DRIVE, LEFT INTO JAN SMUTS, RIGHT INTO RANBURG MALL TAXI RANK, PICK-UP, TRAVEL BACK WITH THE SAME ROUTE AS ABOVE.

3) 15TH - 13TH AVENUE, ALEXANDRA,

ASSOCIATION

5) 1 x 14 (Seating)

Gazette Number:

JOHANNESBURG, 2090 ALEXANDRA TAXI

2017)

GPGWR294(NEW APPL) (30 Jun

1) AOGPGP0111091 2) HN MABASO 5208150675084 8

4) not availableNew OL6)

,

7.1.) Proposed List of Routes

- 7.1.1.) Minibus taxi-type service
- 7.1.1.1. ALEXANDRA MAIN TAXI RANK @ 15TH AVENUE (Origin), NATALSPRUIT HOSPITAL TAXI RANK IN KATLEHONG (Destination) - GPCOJATA0323(1001KI1001L510051478)FROM ALEXANDRA MAIN TAXI RANK @ 15TH AVENUE, TURN RIGHT INTO ROOSEVELT, TURN RIGHT INTO WATT STREET, TURN LEFT INTO 2ND STREET, TURN INTO PAN AFRICA TAXI RANK, TURN LEFT INTO LONDON ROAD, TURN RIGHT INTO CANNING ROAD, INTO MAIN ROAD THEN PROCEED TO WORDSWORTH ROAD, TURN LEFT INTO MODDERFONTEIN ROAD, LEFT INTO N3, LEFT INTO R103, INTO REEF ROAD, INTO MASAKHANE STREET, INTO KGOTSO STREET, RIGHT INTO NATALSPRUIT TAXI RANK IN KATLEHONG.

RETURN JOURNEY: FROM KATLEHONG WITH THE SAME ROUTE UP TO PAN AFRICA TAXI RANK, LEFT INTO SECOND STREET, RIGHT INTO SELBOURNE STREET, LEFT INTO 12TH AVENUE, RIGHT INTO SELBOURNE NORTH, RIGHT INTO 15TH AVENUE, LEFT INTO SELBOURNE, RIGHT INTO 18TH AVENUE, LEFT INTO ROOSEVELDT VIA FAR EASTBANK, RIGHT INTO FAR EASTBANK DRIVE, LEFT INTO AFRICA STREET, INTO SOUTH AFIRICA CRESCENT INTO TSUTSUMANI VILLAGE AND RETURN TO 15TH AVENUE TAXI RANK.

7.1.1.2. ALEXANDRA MAIN TAXI RANK @ 15TH AVENUE (Origin), JOHANNESBURG PARK CENTRAL TAXI RANK/JACK MINCER (Destination) - GPCOJATA0326(1001KI1001KS00051476)FROM ALEXANDRA MAIN TAXI RANK @ 15TH AVENUE, RIGHT INTO ROOSEVELDT, RIGHT INTO WATT STREET INTO PAN AFRICA TAXI RANK, LEFT INTO 3RD STREET, RIGHT INTO WATT STREET, LEFT INTO MAIN PRETORIA ROAD PROCEED INTO LOUIS BOTHA AVENUE VIA BALFOUR SHOPPING CENTRE VIA ORANGE GROVE VIA YEOVILLE PROCEED TO CLAREDON PLACE PROCEED TO KLEIN STREET, LEFT INTO BREE STREET, LEFT INTO TWIST STREET INTO JACK MINCER/PARK CENTRAL TAXI RANK.

RETURN JOURNEY: TURN LEFT INTO TWIST INTO CLAREDON PLACE THEN USE THE SAME ROUTE AS ABOVE.

ALTERNATIVE RETURN JOURNEY:

FROM JACK MINCER, LEFT INTO TWIST, TURN RIGHT INTO CLAREDON PLACE, PROCEED TO LOUIS BOTHA, TURN LEFT INTO HOUGHTON DRIVE, PROCEED TO JOE SLOVO DRIVE, RIGHT INTO N1 SOUTH INTO N1 NORTH, OFF-RAMP INTO GREYSTON DRIVE, TURN RIGHT INTO GREYSTON DRIVE, PROCEED TO RAUTENBACH STREET, LEFT INTO FOX STREET, RIGHT INTO THORA CRESENT, LEFT MAIN PRETORIA ROAD, RIGHT INTO 4TH STREET IN MALBORO, RIGHT INTO 1ST AVENUE, LEFT INTO VASCO DA GAMA, RIGHT INTO 16TH AVENUE, RIGHT INTO SELBOURNE STREET INTO 15 TH AVENUE MAIN TAXI RANK.

7.1.1.3. ALEXANDRA MAIN TAXI RANK @ 15TH AVENUE (Origin), DOORNFONEIN BUS AND TAXI TERMINALS (RANK) (Destination) - GPCOJATA0314(1001KI1001KX00051488)FROM ALEXANDRA MAIN TAXI RANK AT 15TH AVENUE, TURN RIGHT INTO ROOSEVELDT, RIGHT INTO WATT STREET, PROCEED TO PAN AFRICA TAXI RANK TURN LEFT INTO 3RD STREET, TURN RIGHT INTO WATT STREET, TURN LEFT INTO MAIN PRETORIA ROAD PROCEED INTO LOUIS BOTHA AVENUE, TURN LEFT INTO JOE SLOVO DRIVE, LEFT INTO ST ANDREWS STREET, TURN RIGHT INTO BUS AND TAXI TERMINALS IN DOORFONTEIN.

RETURN JOURNEY: TURN RIGHT INTO CHARLES STREET, BACK INTO JOE SLOVO, RETURN JOUNEY AS DESCRIBED ABOVE IN REVERSE.

7.1.1.4. ALEXANDRA MAIN TAXI RANK @ 15TH AVENUE (Origin), JOHANNESBURG TEMPORARY ALLOCATED TAXI RANK @ CNR ALBERT & DELVERS STREET (Destination) - GPCOJATA0324(1001KI1001L600051484)FROM ALEXANDRA MAIN TAXI RANK AT 15TH AVENUE, RIGHT INTO ROOSEVELDT STREET, RIGHT INTO WATT STREET INTO PAN AFRICA TAXI RANK, LEFT INTO 3RD STREET, RIGHT INTO WATT STREET, LEFT INTO MAIN PRETORIA ROAD, PROCEED TO LOUIS BOTHA AVENUE, PROCEED TO CLARENDON PLACE, PROCEED TO KLEIN STREET, PROCEED INTO VON WILLIEGH STREET, LEFT INTO JOHANNESBURG TEMPOARY ALLOCATED TAXI RANK @ CORNER OF ALBERT AND DELVERS STREET).

RETURN JOURNEY, WITH THE SAME ROUTE UP TO PAN AFRICA TAXI RANK, LEFT INTO 2ND STREET, PROCEED T0 SELBOURNE STREET, LEFT INTO 12TH AVENUE, RIGHT INTO SELBOURNE NORTH, RIGHT INTO

15TH AVENUE, LEFT INTO SELBOURNE, RIGHT INTO 18TH AVENUE, LEFT INTO ROOSEVELDT VIA EASTBANK, FAR EASTBANK, RIGHT INTO FAR EASTBANK DRIVE, LEFT INTO SOUTH AFRICA CRESCENT IN TSUTSUMANI VILLAGE, BACK USING SAME ROUTE TO 15TH AVENUE TAXI RANK.

7.1.1.5. JOHANNESBURG JACK MINCER TAXI RANK (Origin), QUEENS (Parktown Estate) (Destination) -GPCOJATA0341(1001YI135KIH00058476)FROM JOHANNESBURG PARK CENTRAL / JACK MINCER TAXI RANK, LOAD, TURN RIGHT INTO TWIST STREET, TURN LEFT INTO CLARENDON PLACE, TURN LEFT INTO BOUNDARY ROAD, TURN LEFT INTO RIDGE ROAD, TURN RIGHT INTO YORK STREET, PROCEED INTO JUBILEE STREET, TURN RIGHT INTO QUEENS STREET, PROCEED TO JOHANNESBURG HOSPITAL TAXI RANK, DROP OFF AND LOAD.

RETURN ROUTE

FROM JOHANNEBSURG HOSPITAL TAXI RANK, LOAD, TURN LEFT INTO JUBILEE STREET, PROCEED AND TURN LEFT INTO RIDGE ROAD, TURN RIGHT INTO BOUNDARY ROAD, TURN RIGHT INTO WILLIES ROAD, TURN LEFT INTO CLAIM STREET, TURN RIGHT INTO PLEIN STREET, PROCEED INTO JOHANNESBURG PARK CENTRAL TAXI RANK, DROP OFF AND LOAD.

7.1.1.6. JOHANNESBURG PARK CENTRAL TAXI RANK/JACK MINCER (Origin), LIMBRO PARK BUSINESS CENTRE TEMPORARY ALLOCATED TAXI RANK (Destination) - GPCOJATA0332(1001KS1001KW00051456)FROM JCK MINCER PARK CENTRAL TAXI RANK, TURN LEFT INTO TWIST, TURN RIGHT INTO CLARANDON PLACE, PROCEED INTO LOUI BOTHA AVE, TURN RIGHT INTO HATHON STREET, TURNLEFT INTO JOSEPH STREET, TURN RIGHT INTO ATHOL, TURN LEFT INTO JHB ROAD, TURN LEFT MODDERFONTEIN ROAD, TURN LEFT WORDSWORTH STREET, TURN RIGHT INTO SHAKESPEAR STREET,

1) AOGPGP0111976 5	2) MG HAMISI 6011220492087	/	SCENT, EAST PARK, ALEXANDRA, DRA TAXI ASSOCIATION
4) not available 6)	New OL	5) 1 x 15 (Seating Gazette Number:) GPGWR294(NEW APPL) (30 Jun 2017)

7.1.) Proposed List of Routes

- 7.1.1.) Minibus taxi-type service
- 7.1.1.1. ALEXANDRA MAIN TAXI RANK @ 15TH AVENUE (Origin), ALEXANDRA LOCAL OPERATIONS (Destination) -GPCOJATA0327(1001KI1001L900051483)FROM ALEXANDRA MAIN TAXI RANK AT 15TH AVENUE ALEXANDRA VIA THE FOLLOWING ROUTES TO PAN AFRICA: SELBOURNE STREET, INTO JOE NHLANHLA STREET, VASCO DA GAM, MALBORO, ROOSEVELT, EASTBANK, TSUTSUMANI VILLAGE AND LONDON ROAD, AND BACK INTO THE RANK AT 15TH AVENUE RANK, IN REVERSE.
- 7.1.1.2. ALEXANDRA MAIN TAXI RANK @ 15TH AVENUE (Origin), JOHANNESBURG TEMPORARY ALLOCATED TAXI RANK @ CNR ALBERT & DELVERS STREET (Destination) - GPCOJATA0324(1001KI1001L600051484)FROM ALEXANDRA MAIN TAXI RANK AT 15TH AVENUE, RIGHT INTO ROOSEVELDT STREET, RIGHT INTO WATT STREET INTO PAN AFRICA TAXI RANK, LEFT INTO 3RD STREET, RIGHT INTO WATT STREET, LEFT INTO MAIN PRETORIA ROAD, PROCEED TO LOUIS BOTHA AVENUE, PROCEED TO CLARENDON PLACE, PROCEED TO KLEIN STREET, PROCEED INTO VON WILLIEGH STREET, LEFT INTO JOHANNESBURG TEMPOARY ALLOCATED TAXI RANK @ CORNER OF ALBERT AND DELVERS STREET).

RETURN JOURNEY, WITH THE SAME ROUTE UP TO PAN AFRICA TAXI RANK, LEFT INTO 2ND STREET, PROCEED T0 SELBOURNE STREET, LEFT INTO 12TH AVENUE, RIGHT INTO SELBOURNE NORTH, RIGHT INTO 15TH AVENUE, LEFT INTO SELBOURNE, RIGHT INTO 18TH AVENUE, LEFT INTO ROOSEVELDT VIA EASTBANK, FAR EASTBANK, RIGHT INTO FAR EASTBANK DRIVE, LEFT INTO SOUTH AFRICA CRESCENT IN TSUTSUMANI VILLAGE, BACK USING SAME ROUTE TO 15TH AVENUE TAXI RANK.

7.1.1.3. ALEXANDRA MAIN TAXI RANK @ 15TH AVENUE (Origin), DOORNFONEIN BUS AND TAXI TERMINALS (RANK) (Destination) - GPCOJATA0314(1001KI1001KX00051488)FROM ALEXANDRA MAIN TAXI RANK AT 15TH AVENUE, TURN RIGHT INTO ROOSEVELDT, RIGHT INTO WATT STREET, PROCEED TO PAN AFRICA TAXI RANK TURN LEFT INTO 3RD STREET, TURN RIGHT INTO WATT STREET, TURN LEFT INTO MAIN PRETORIA ROAD PROCEED INTO LOUIS BOTHA AVENUE, TURN LEFT INTO JOE SLOVO DRIVE, LEFT INTO ST ANDREWS STREET, TURN RIGHT INTO BUS AND TAXI TERMINALS IN DOORFONTEIN.

RETURN JOURNEY: TURN RIGHT INTO CHARLES STREET, BACK INTO JOE SLOVO, RETURN JOUNEY AS DESCRIBED ABOVE IN REVERSE.

7.1.1.4. JOHANNESBURG JACK MINCER TAXI RANK (Origin), QUEENS (Parktown Estate) (Destination) -GPCOJATA0341(1001YI135KIH00058476)FROM JOHANNESBURG PARK CENTRAL / JACK MINCER TAXI RANK, LOAD, TURN RIGHT INTO TWIST STREET, TURN LEFT INTO CLARENDON PLACE, TURN LEFT INTO BOUNDARY ROAD, TURN LEFT INTO RIDGE ROAD, TURN RIGHT INTO YORK STREET, PROCEED INTO JUBILEE STREET, TURN RIGHT INTO QUEENS STREET, PROCEED TO JOHANNESBURG HOSPITAL TAXI RANK, DROP OFF AND LOAD.

RETURN ROUTE

FROM JOHANNEBSURG HOSPITAL TAXI RANK, LOAD, TURN LEFT INTO JUBILEE STREET, PROCEED AND TURN LEFT INTO RIDGE ROAD, TURN RIGHT INTO BOUNDARY ROAD, TURN RIGHT INTO WILLIES ROAD, TURN LEFT INTO CLAIM STREET, TURN RIGHT INTO PLEIN STREET, PROCEED INTO JOHANNESBURG PARK CENTRAL TAXI RANK, DROP OFF AND LOAD.

- 7.1.1.5. JOHANNESBURG PARK CENTRAL TAXI RANK/JACK MINCER (Origin), LIMBRO PARK BUSINESS CENTRE TEMPORARY ALLOCATED TAXI RANK (Destination) - GPCOJATA0332(1001KS1001KW00051456)FROM JCK MINCER PARK CENTRAL TAXI RANK, TURN LEFT INTO TWIST, TURN RIGHT INTO CLARANDON PLACE, PROCEED INTO LOUI BOTHA AVE, TURN RIGHT INTO HATHON STREET, TURNLEFT INTO JOSEPH STREET, TURN RIGHT INTO ATHOL, TURN LEFT INTO JHB ROAD, TURN LEFT MODDERFONTEIN ROAD, TURN LEFT WORDSWORTH STREET, TURN RIGHT INTO SHAKESPEAR STREET,
- 7.1.1.6. JOHANNESBURG PARK CENTRAL TAXI RANK/JACK MINCER (Origin), NORWOOD BUS AND TAXI TERMINAL AT ATHOL AND HAMLIN STREET (Destination) - GPCOJATA0321(1001KS1001L300051464)FROM JOHANNESBURG PARK CENTRAL TAXI RANK/ JACK MINCER TAXI RANK, LEFT INTO TWIST STREET, INTO CLAREDON PLACE, LOUIS BOTHA, TURN LEFT INTO OSBORN DRIVE, TURN RIGHT INTO GRANT AVENUE, PROCEED INTO 6TH AVENUE, TURN RIGHT INTO NORWOOD SHOPPING CENTRE, BACK INTO 6TH AVENUE, TURN RIGHT INTO HAMLIN EXTENSION, TURN INTO BUS AND TAXI TERMINAL AT ATHOL ROAD, BACK INTO HAMLIN STREET, TURN RIGHT INTO SCOTTS STREET (OFF-LOAD & PICK UP PASSENGERS), BACK INTO HAMLIN STREET, INTO BUS & TAXI TERMINAL AND RETURN VIA THE SAME ROUTE IN REVERSE.
- 7.1.1.7. JOHANNESBURG PARK CENTRAL TAXI RANK/JACK MINCER (Origin), LIMBRO PARK BUSINESS CENTRE TEMPORARY ALLOCATED TAXI RANK (Destination) - GPCOJATA0313(1001KS1001KW00051462)FROM JOHANNESBURG PARK CENTRAL TAXI RANK, TURN RIGHT INTO TWIST, CLAREDON PLACE, LOUIS BOTHA AVENUE, RIGHT INTO DUNNATOR, HATHORN, LEFT VILJOEN, JOSEPH AVENUE, ATHOL, JOHANESSBURG ROAD. LEFT INTO 2ND STREET, CORLET DRIVE, VAN DER LINDE, CANNING ROAD, MAIN ROAD, SHAKESPEARE ROAD, RIGHT VICTORIA ROAD, LEFT INTO SHERDIDAN ROAD, RIGHT INTO LONDON ROAD, LEFT INTO 1ST ROAD, LEFT INTO 2ND AVENUE, RIGHT INTO 3RD ROAD, LEFT INTO MALBORO ROAD, RIGHT INTO LIMBRO PARK BUSINESS CENTRE TEMPORARY ALLOCATED TAXI RANK AND RETURN WITH THE SAME ROUTE IN REVERSE.
- 7.1.1.8. ALEXANDRA MAIN TAXI RANK @ 15TH AVENUE (Origin), NATALSPRUIT HOSPITAL TAXI RANK IN KATLEHONG (Destination) - GPCOJATA0323(1001KI1001L510051478)FROM ALEXANDRA MAIN TAXI RANK @ 15TH AVENUE, TURN RIGHT INTO ROOSEVELT, TURN RIGHT INTO WATT STREET, TURN LEFT INTO 2ND STREET, TURN INTO PAN AFRICA TAXI RANK, TURN LEFT INTO LONDON ROAD, TURN RIGHT INTO CANNING ROAD, INTO MAIN ROAD THEN PROCEED TO WORDSWORTH ROAD, TURN LEFT INTO MODDERFONTEIN ROAD, LEFT INTO N3, LEFT INTO R103, INTO REEF ROAD, INTO MASAKHANE STREET, INTO KGOTSO STREET, RIGHT INTO NATALSPRUIT TAXI RANK IN KATLEHONG.

RETURN JOURNEY: FROM KATLEHONG WITH THE SAME ROUTE UP TO PAN AFRICA TAXI RANK, LEFT INTO SECOND STREET, RIGHT INTO SELBOURNE STREET, LEFT INTO 12TH AVENUE, RIGHT INTO SELBOURNE NORTH, RIGHT INTO 15TH AVENUE, LEFT INTO SELBOURNE, RIGHT INTO 18TH AVENUE, LEFT INTO ROOSEVELDT VIA FAR EASTBANK, RIGHT INTO FAR EASTBANK DRIVE, LEFT INTO AFRICA STREET, INTO SOUTH AFIRICA CRESCENT INTO TSUTSUMANI VILLAGE AND RETURN TO 15TH AVENUE TAXI RANK.

7.1.1.9. ALEXANDRA MAIN TAXI RANK @ 15TH AVENUE (Origin), JOHANNESBURG PARK CENTRAL TAXI RANK/JACK MINCER (Destination) - GPCOJATA0326(1001KI1001KS00051476)FROM ALEXANDRA MAIN TAXI RANK @ 15TH AVENUE, RIGHT INTO ROOSEVELDT, RIGHT INTO WATT STREET INTO PAN AFRICA TAXI RANK, LEFT INTO 3RD STREET, RIGHT INTO WATT STREET, LEFT INTO MAIN PRETORIA ROAD PROCEED INTO LOUIS BOTHA AVENUE VIA BALFOUR SHOPPING CENTRE VIA ORANGE GROVE VIA YEOVILLE PROCEED TO CLAREDON PLACE PROCEED TO KLEIN STREET, LEFT INTO BREE STREET, LEFT INTO TWIST STREET INTO JACK MINCER/PARK CENTRAL TAXI RANK.

RETURN JOURNEY: TURN LEFT INTO TWIST INTO CLAREDON PLACE THEN USE THE SAME ROUTE AS ABOVE.

ALTERNATIVE RETURN JOURNEY:

FROM JACK MINCER, LEFT INTO TWIST, TURN RIGHT INTO CLAREDON PLACE, PROCEED TO LOUIS BOTHA, TURN LEFT INTO HOUGHTON DRIVE, PROCEED TO JOE SLOVO DRIVE, RIGHT INTO N1 SOUTH INTO N1 NORTH, OFF-RAMP INTO GREYSTON DRIVE, TURN RIGHT INTO GREYSTON DRIVE, PROCEED TO RAUTENBACH STREET, LEFT INTO FOX STREET, RIGHT INTO THORA CRESENT, LEFT MAIN PRETORIA ROAD, RIGHT INTO 4TH STREET IN MALBORO, RIGHT INTO 1ST AVENUE, LEFT INTO VASCO DA GAMA, RIGHT INTO 16TH AVENUE, RIGHT INTO SELBOURNE STREET INTO 15 TH AVENUE MAIN TAXI RANK.

7.1.1.1 JOHANNESBURG PARK CENTRAL TAXI RANK/JACK MINCER (Origin), MODDERFONTEIN BUS AND TAXI TERMINUS (Destination) - GPCOJATA0322(1001KS1001L400051465)FROM JOHANNESBURG PARK CENTRAL TAXI RANK/ JACK MINCER, TURN LEFT INTO TWIST STREET AND TURN RIGHT INTO CLARENDON PLACE JOINING LOUIS BOTHA AVENUE. PROCEEDING TO ORANGE GROVE AND RIGHT INTO DUNNATOR STREET, LEFT INTO HATHORN STREET STRAIGHT INTO GEORGE AVENUE AND RIGHT INTO CLUB STREET, RIGHT INTO 8TH AVENUE, RIGHT INTO 4TH STREET, TURN LEFT INTO VAN RIEBEECK IN EDENVALE AND PROCEED WITH VAN RIEBEECK STREET, TURN RIGHT INTO GREENSTONE SHOPPING CENTRE, BACK INTO EDENVALE ROAD THEN PROCEED LONGMEADOW BUSSINESS PARK (OFF-LOAD AND LOAD PASSENGERS AT EAST CIRCLE), TURN LEFT INTO MODDERFONTEIN ROAD, (R25), CURVE LEFT INTO JOHANNESBURG ROAD, PROCEEDING INTO CANRENARY STREET, LEFT HIGH STREET, LEFT AGAIN INTO BLOEMFONTEIN AVENUE, UP TO MODDERFONTEIN BUS AND TAXI TERMINUS.

RETURN JOURNEY: BACK INTO BLOEFONTEIN AVENUE, INTO GEORGE STREET, RIGHT INTO MODDERFONTEIN ROAD (R25) CIRCLE, INTO FOUNDERS VIEW BUSINESS INDUSTRY, BACK INTO MODDERFONTEIN ROAD (R25) INTO THE SAME ROUTE DESCRIBED ABOVE TO JOHANNESBURG.

3) 121 LION CRESCENT, EAST PARK, ALEXANDRA, 2090 ALEXANDRA TAXI ASSOCIATION

2017)

GPGWR294(NEW APPL) (30 Jun

AOGPGP0111976 2) MG HAMISI 6011220492087
 6
 4) not available New OL

6)

7.1.) Proposed List of Routes

- 7.1.1.) Minibus taxi-type service
- 7.1.1.1. JOHANNESBURG PARK CENTRAL TAXI RANK/JACK MINCER (Origin), LIMBRO PARK BUSINESS CENTRE TEMPORARY ALLOCATED TAXI RANK (Destination) - GPCOJATA0313(1001KS1001KW00051462)FROM JOHANNESBURG PARK CENTRAL TAXI RANK, TURN RIGHT INTO TWIST, CLAREDON PLACE, LOUIS BOTHA AVENUE, RIGHT INTO DUNNATOR, HATHORN, LEFT VILJOEN, JOSEPH AVENUE, ATHOL, JOHANESSBURG ROAD. LEFT INTO 2ND STREET, CORLET DRIVE, VAN DER LINDE, CANNING ROAD, MAIN ROAD, SHAKESPEARE ROAD, RIGHT VICTORIA ROAD, LEFT INTO SHERDIDAN ROAD, RIGHT INTO LONDON ROAD, LEFT INTO 1ST ROAD, LEFT INTO 2ND AVENUE, RIGHT INTO 3RD ROAD, LEFT INTO MALBORO ROAD, RIGHT INTO LIMBRO PARK BUSINESS CENTRE TEMPORARY ALLOCATED TAXI RANK AND RETURN WITH THE SAME ROUTE IN REVERSE.

5) 1 x 15 (Seating) Gazette Number:

7.1.1.2. ALEXANDRA MAIN TAXI RANK @ 15TH AVENUE (Origin), NATALSPRUIT HOSPITAL TAXI RANK IN KATLEHONG (Destination) - GPCOJATA0323(1001KI1001L510051478)FROM ALEXANDRA MAIN TAXI RANK @ 15TH AVENUE, TURN RIGHT INTO ROOSEVELT, TURN RIGHT INTO WATT STREET, TURN LEFT INTO 2ND STREET, TURN INTO PAN AFRICA TAXI RANK, TURN LEFT INTO LONDON ROAD, TURN RIGHT INTO CANNING ROAD, INTO MAIN ROAD THEN PROCEED TO WORDSWORTH ROAD, TURN LEFT INTO MODDERFONTEIN ROAD, LEFT INTO N3, LEFT INTO R103, INTO REEF ROAD, INTO MASAKHANE STREET, INTO KGOTSO STREET, RIGHT INTO NATALSPRUIT TAXI RANK IN KATLEHONG.

RETURN JOURNEY: FROM KATLEHONG WITH THE SAME ROUTE UP TO PAN AFRICA TAXI RANK, LEFT INTO SECOND STREET, RIGHT INTO SELBOURNE STREET, LEFT INTO 12TH AVENUE, RIGHT INTO SELBOURNE NORTH, RIGHT INTO 15TH AVENUE, LEFT INTO SELBOURNE, RIGHT INTO 18TH AVENUE, LEFT INTO ROOSEVELDT VIA FAR EASTBANK, RIGHT INTO FAR EASTBANK DRIVE, LEFT INTO AFRICA STREET, INTO SOUTH AFIRICA CRESCENT INTO TSUTSUMANI VILLAGE AND RETURN TO 15TH AVENUE TAXI RANK.

7.1.1.3. ALEXANDRA MAIN TAXI RANK @ 15TH AVENUE (Origin), JOHANNESBURG PARK CENTRAL TAXI RANK/JACK MINCER (Destination) - GPCOJATA0326(1001KI1001KS00051476)FROM ALEXANDRA MAIN TAXI RANK @ 15TH AVENUE, RIGHT INTO ROOSEVELDT, RIGHT INTO WATT STREET INTO PAN AFRICA TAXI RANK, LEFT INTO 3RD STREET, RIGHT INTO WATT STREET, LEFT INTO MAIN PRETORIA ROAD PROCEED INTO LOUIS BOTHA AVENUE VIA BALFOUR SHOPPING CENTRE VIA ORANGE GROVE VIA YEOVILLE PROCEED TO CLAREDON PLACE PROCEED TO KLEIN STREET, LEFT INTO BREE STREET, LEFT INTO TWIST STREET INTO JACK MINCER/PARK CENTRAL TAXI RANK.

RETURN JOURNEY: TURN LEFT INTO TWIST INTO CLAREDON PLACE THEN USE THE SAME ROUTE AS ABOVE.

ALTERNATIVE RETURN JOURNEY:

FROM JACK MINCER, LEFT INTO TWIST, TURN RIGHT INTO CLAREDON PLACE, PROCEED TO LOUIS BOTHA, TURN LEFT INTO HOUGHTON DRIVE, PROCEED TO JOE SLOVO DRIVE, RIGHT INTO N1 SOUTH INTO N1 NORTH, OFF-RAMP INTO GREYSTON DRIVE, TURN RIGHT INTO GREYSTON DRIVE, PROCEED TO RAUTENBACH STREET, LEFT INTO FOX STREET, RIGHT INTO THORA CRESENT, LEFT MAIN PRETORIA ROAD, RIGHT INTO 4TH STREET IN MALBORO, RIGHT INTO 1ST AVENUE, LEFT INTO VASCO DA GAMA, RIGHT INTO 16TH AVENUE, RIGHT INTO SELBOURNE STREET INTO 15 TH AVENUE MAIN TAXI RANK.

- 7.1.1.4. ALEXANDRA MAIN TAXI RANK @ 15TH AVENUE (Origin), ALEXANDRA LOCAL OPERATIONS (Destination) -GPCOJATA0327(1001KI1001L900051483)FROM ALEXANDRA MAIN TAXI RANK AT 15TH AVENUE ALEXANDRA VIA THE FOLLOWING ROUTES TO PAN AFRICA: SELBOURNE STREET, INTO JOE NHLANHLA STREET, VASCO DA GAM, MALBORO, ROOSEVELT, EASTBANK, TSUTSUMANI VILLAGE AND LONDON ROAD, AND BACK INTO THE RANK AT 15TH AVENUE RANK, IN REVERSE.
- 7.1.1.5. ALEXANDRA MAIN TAXI RANK @ 15TH AVENUE (Origin), JOHANNESBURG TEMPORARY ALLOCATED TAXI RANK @ CNR ALBERT & DELVERS STREET (Destination) - GPCOJATA0324(1001KI1001L600051484)FROM ALEXANDRA MAIN TAXI RANK AT 15TH AVENUE, RIGHT INTO ROOSEVELDT STREET, RIGHT INTO WATT STREET INTO PAN AFRICA TAXI RANK, LEFT INTO 3RD STREET, RIGHT INTO WATT STREET, LEFT INTO MAIN PRETORIA ROAD, PROCEED TO LOUIS BOTHA AVENUE, PROCEED TO CLARENDON PLACE, PROCEED TO KLEIN STREET, PROCEED INTO VON WILLIEGH STREET, LEFT INTO JOHANNESBURG TEMPOARY ALLOCATED TAXI RANK @ CORNER OF ALBERT AND DELVERS STREET).

RETURN JOURNEY, WITH THE SAME ROUTE UP TO PAN AFRICA TAXI RANK, LEFT INTO 2ND STREET, PROCEED TO SELBOURNE STREET, LEFT INTO 12TH AVENUE, RIGHT INTO SELBOURNE NORTH, RIGHT INTO 15TH AVENUE, LEFT INTO SELBOURNE, RIGHT INTO 18TH AVENUE, LEFT INTO ROOSEVELDT VIA EASTBANK, FAR EASTBANK, RIGHT INTO FAR EASTBANK DRIVE, LEFT INTO SOUTH AFRICA CRESCENT IN TSUTSUMANI VILLAGE, BACK USING SAME ROUTE TO 15TH AVENUE TAXI RANK.

- 7.1.1.6. JOHANNESBURG PARK CENTRAL TAXI RANK/JACK MINCER (Origin), NORWOOD BUS AND TAXI TERMINAL AT ATHOL AND HAMLIN STREET (Destination) - GPCOJATA0321(1001KS1001L300051464)FROM JOHANNESBURG PARK CENTRAL TAXI RANK/ JACK MINCER TAXI RANK, LEFT INTO TWIST STREET, INTO CLAREDON PLACE, LOUIS BOTHA, TURN LEFT INTO OSBORN DRIVE, TURN RIGHT INTO GRANT AVENUE, PROCEED INTO 6TH AVENUE, TURN RIGHT INTO NORWOOD SHOPPING CENTRE, BACK INTO 6TH AVENUE, TURN RIGHT INTO HAMLIN EXTENSION, TURN INTO BUS AND TAXI TERMINAL AT ATHOL ROAD, BACK INTO HAMLIN STREET, TURN RIGHT INTO SCOTTS STREET (OFF-LOAD & PICK UP PASSENGERS), BACK INTO HAMLIN STREET, INTO BUS & TAXI TERMINAL AND RETURN VIA THE SAME ROUTE IN REVERSE.
- 7.1.1.7. ALEXANDRA MAIN TAXI RANK @ 15TH AVENUE (Origin), DOORNFONEIN BUS AND TAXI TERMINALS (RANK) (Destination) - GPCOJATA0314(1001KI1001KX00051488)FROM ALEXANDRA MAIN TAXI RANK AT 15TH AVENUE, TURN RIGHT INTO ROOSEVELDT, RIGHT INTO WATT STREET, PROCEED TO PAN AFRICA TAXI RANK TURN LEFT INTO 3RD STREET, TURN RIGHT INTO WATT STREET, TURN LEFT INTO MAIN PRETORIA ROAD PROCEED INTO LOUIS BOTHA AVENUE, TURN LEFT INTO JOE SLOVO DRIVE, LEFT INTO ST ANDREWS STREET, TURN RIGHT INTO BUS AND TAXI TERMINALS IN DOORFONTEIN.

RETURN JOURNEY: TURN RIGHT INTO CHARLES STREET, BACK INTO JOE SLOVO, RETURN JOUNEY AS DESCRIBED ABOVE IN REVERSE.

7.1.1.8. JOHANNESBURG JACK MINCER TAXI RANK (Origin), QUEENS (Parktown Estate) (Destination) -GPCOJATA0341(1001YI135KIH00058476)FROM JOHANNESBURG PARK CENTRAL / JACK MINCER TAXI RANK, LOAD, TURN RIGHT INTO TWIST STREET, TURN LEFT INTO CLARENDON PLACE, TURN LEFT INTO BOUNDARY ROAD, TURN LEFT INTO RIDGE ROAD, TURN RIGHT INTO YORK STREET, PROCEED INTO JUBILEE STREET, TURN RIGHT INTO QUEENS STREET, PROCEED TO JOHANNESBURG HOSPITAL TAXI RANK, DROP OFF AND LOAD.

RETURN ROUTE

FROM JOHANNEBSURG HOSPITAL TAXI RANK, LOAD, TURN LEFT INTO JUBILEE STREET, PROCEED AND TURN LEFT INTO RIDGE ROAD, TURN RIGHT INTO BOUNDARY ROAD, TURN RIGHT INTO WILLIES ROAD, TURN LEFT INTO CLAIM STREET, TURN RIGHT INTO PLEIN STREET, PROCEED INTO JOHANNESBURG PARK

CENTRAL TAXI RANK, DROP OFF AND LOAD.

1) AOGPGP0112203 2) J.P VUNDLA 4010025280087 7	3) 90 PLEIN STREET, PAULS HOLF FLAT, JOHANNESBURG, 2001 ALEXANDRA TAXI ASSOCIATION
4) not available New OL6)	5) 1 x 15 (Seating) Gazette Number: GPGWR294(NEW APPL) (30 Jun 2017)

7.1.) Proposed List of Routes

7.1.1.) Minibus taxi-type service

- 7.1.1.1. JOHANNESBURG PARK CENTRAL TAXI RANK/JACK MINCER (Origin), NORWOOD BUS AND TAXI TERMINAL AT ATHOL AND HAMLIN STREET (Destination) - GPCOJATA0321(1001KS1001L300051464)FROM JOHANNESBURG PARK CENTRAL TAXI RANK/ JACK MINCER TAXI RANK, LEFT INTO TWIST STREET, INTO CLAREDON PLACE, LOUIS BOTHA, TURN LEFT INTO OSBORN DRIVE, TURN RIGHT INTO GRANT AVENUE, PROCEED INTO 6TH AVENUE, TURN RIGHT INTO NORWOOD SHOPPING CENTRE, BACK INTO 6TH AVENUE, TURN RIGHT INTO HAMLIN EXTENSION, TURN INTO BUS AND TAXI TERMINAL AT ATHOL ROAD, BACK INTO HAMLIN STREET, TURN RIGHT INTO SCOTTS STREET (OFF-LOAD & PICK UP PASSENGERS), BACK INTO HAMLIN STREET, INTO BUS & TAXI TERMINAL AND RETURN VIA THE SAME ROUTE IN REVERSE.
- 7.1.1.2. ALEXANDRA MAIN TAXI RANK @ 15TH AVENUE (Origin), ALEXANDRA LOCAL OPERATIONS (Destination) -GPCOJATA0327(1001KI1001L900051483)FROM ALEXANDRA MAIN TAXI RANK AT 15TH AVENUE ALEXANDRA VIA THE FOLLOWING ROUTES TO PAN AFRICA: SELBOURNE STREET, INTO JOE NHLANHLA STREET, VASCO DA GAM, MALBORO, ROOSEVELT, EASTBANK, TSUTSUMANI VILLAGE AND LONDON ROAD, AND BACK INTO THE RANK AT 15TH AVENUE RANK, IN REVERSE.
- 7.1.1.3. ALEXANDRA MAIN TAXI RANK @ 15TH AVENUE (Origin), DOORNFONEIN BUS AND TAXI TERMINALS (RANK) (Destination) - GPCOJATA0314(1001KI1001KX00051488)FROM ALEXANDRA MAIN TAXI RANK AT 15TH AVENUE, TURN RIGHT INTO ROOSEVELDT, RIGHT INTO WATT STREET, PROCEED TO PAN AFRICA TAXI RANK TURN LEFT INTO 3RD STREET, TURN RIGHT INTO WATT STREET, TURN LEFT INTO MAIN PRETORIA ROAD PROCEED INTO LOUIS BOTHA AVENUE, TURN LEFT INTO JOE SLOVO DRIVE, LEFT INTO ST ANDREWS STREET, TURN RIGHT INTO BUS AND TAXI TERMINALS IN DOORFONTEIN.

RETURN JOURNEY: TURN RIGHT INTO CHARLES STREET, BACK INTO JOE SLOVO, RETURN JOUNEY AS DESCRIBED ABOVE IN REVERSE.

7.1.1.4. ALEXANDRA MAIN TAXI RANK @ 15TH AVENUE (Origin), JOHANNESBURG PARK CENTRAL TAXI RANK/JACK MINCER (Destination) - GPCOJATA0326(1001KI1001KS00051476)FROM ALEXANDRA MAIN TAXI RANK @ 15TH AVENUE, RIGHT INTO ROOSEVELDT, RIGHT INTO WATT STREET INTO PAN AFRICA TAXI RANK, LEFT INTO 3RD STREET, RIGHT INTO WATT STREET, LEFT INTO MAIN PRETORIA ROAD PROCEED INTO LOUIS BOTHA AVENUE VIA BALFOUR SHOPPING CENTRE VIA ORANGE GROVE VIA YEOVILLE PROCEED TO CLAREDON PLACE PROCEED TO KLEIN STREET, LEFT INTO BREE STREET, LEFT INTO TWIST STREET INTO JACK MINCER/PARK CENTRAL TAXI RANK.

RETURN JOURNEY: TURN LEFT INTO TWIST INTO CLAREDON PLACE THEN USE THE SAME ROUTE AS ABOVE.

ALTERNATIVE RETURN JOURNEY:

FROM JACK MINCER, LEFT INTO TWIST, TURN RIGHT INTO CLAREDON PLACE, PROCEED TO LOUIS BOTHA, TURN LEFT INTO HOUGHTON DRIVE, PROCEED TO JOE SLOVO DRIVE, RIGHT INTO N1 SOUTH INTO N1 NORTH, OFF-RAMP INTO GREYSTON DRIVE, TURN RIGHT INTO GREYSTON DRIVE, PROCEED TO RAUTENBACH STREET, LEFT INTO FOX STREET, RIGHT INTO THORA CRESENT, LEFT MAIN PRETORIA ROAD, RIGHT INTO 4TH STREET IN MALBORO, RIGHT INTO 1ST AVENUE, LEFT INTO VASCO DA GAMA, RIGHT INTO 16TH AVENUE, RIGHT INTO SELBOURNE STREET INTO 15 TH AVENUE MAIN TAXI RANK.

7.1.1.5. JOHANNESBURG PARK CENTRAL TAXI RANK/JACK MINCER (Origin), LIMBRO PARK BUSINESS CENTRE TEMPORARY ALLOCATED TAXI RANK (Destination) - GPCOJATA0313(1001KS1001KW00051462)FROM JOHANNESBURG PARK CENTRAL TAXI RANK, TURN RIGHT INTO TWIST, CLAREDON PLACE, LOUIS BOTHA AVENUE, RIGHT INTO DUNNATOR, HATHORN, LEFT VILJOEN, JOSEPH AVENUE, ATHOL, JOHANESSBURG ROAD. LEFT INTO 2ND STREET, CORLET DRIVE, VAN DER LINDE, CANNING ROAD, MAIN ROAD, SHAKESPEARE ROAD, RIGHT VICTORIA ROAD, LEFT INTO SHERDIDAN ROAD, RIGHT INTO LONDON ROAD, LEFT INTO 1ST

ROAD, LEFT INTO 2ND AVENUE, RIGHT INTO 3RD ROAD, LEFT INTO MALBORO ROAD, RIGHT INTO LIMBRO PARK BUSINESS CENTRE TEMPORARY ALLOCATED TAXI RANK AND RETURN WITH THE SAME ROUTE IN REVERSE.

- 7.1.1.6. JOHANNESBURG PARK CENTRAL TAXI RANK/JACK MINCER (Origin), LIMBRO PARK BUSINESS CENTRE TEMPORARY ALLOCATED TAXI RANK (Destination) - GPCOJATA0332(1001KS1001KW00051456)FROM JCK MINCER PARK CENTRAL TAXI RANK, TURN LEFT INTO TWIST, TURN RIGHT INTO CLARANDON PLACE, PROCEED INTO LOUI BOTHA AVE, TURN RIGHT INTO HATHON STREET, TURNLEFT INTO JOSEPH STREET, TURN RIGHT INTO ATHOL, TURN LEFT INTO JHB ROAD, TURN LEFT MODDERFONTEIN ROAD, TURN LEFT WORDSWORTH STREET, TURN RIGHT INTO SHAKESPEAR STREET,
- 7.1.1.7. JOHANNESBURG JACK MINCER TAXI RANK (Origin), QUEENS (Parktown Estate) (Destination) -GPCOJATA0341(1001YI135KIH00058476)FROM JOHANNESBURG PARK CENTRAL / JACK MINCER TAXI RANK, LOAD, TURN RIGHT INTO TWIST STREET, TURN LEFT INTO CLARENDON PLACE, TURN LEFT INTO BOUNDARY ROAD, TURN LEFT INTO RIDGE ROAD, TURN RIGHT INTO YORK STREET, PROCEED INTO JUBILEE STREET, TURN RIGHT INTO QUEENS STREET, PROCEED TO JOHANNESBURG HOSPITAL TAXI RANK, DROP OFF AND LOAD.

RETURN ROUTE FROM JOHANNEBSURG HOSPITAL TAXI RANK, LOAD, TURN LEFT INTO JUBILEE STREET, PROCEED AND TURN LEFT INTO RIDGE ROAD, TURN RIGHT INTO BOUNDARY ROAD, TURN RIGHT INTO WILLIES ROAD, TURN LEFT INTO CLAIM STREET, TURN RIGHT INTO PLEIN STREET, PROCEED INTO JOHANNESBURG PARK CENTRAL TAXI RANK, DROP OFF AND LOAD.

1) AOGPGP0112205 2) P.M RATSOANA 5206305548081 8
3) 1926 EXT 1, SOSHANGUVE, JOHANNESBURG, 0001 ALEXANDRA TAXI ASSOCIATION
5) 1 x 15 (Seating) 6)
Gazette Number: GPGWR294(NEW APPL) (30 Jun 2017)

7.1.) Proposed List of Routes

7.1.1.) Minibus taxi-type service

- 7.1.1.1. ALEXANDRA MAIN TAXI RANK @ 15TH AVENUE (Origin), RIET-GAT TAXI RANK (MABOPANE) (Destination) -GPCOJATA0301(1001KI1001KJ10051486)FROM ALEXANDRA MAIN TAXI RANK AT 15TH AVENUE, RIGHT INTO ROOSEVELT, INTO WATT STREET, VIA PAN AFRICA TAXI RANK, BACK TO INTO MAIN PRETORIA ROAD VIA HALFWAY HOUSE INTO OLD JOHANNESBURG ROAD VIA VALHALLA AND VOORTREKKER HOOGTE INTO POTGIETER STREET. TURN LEFT INTO BLOED STREET, TURN RIGHT INTO D.F MALAN DRIVE WEST, LEFT INTO R80, LEFT CURVE AND PROCEED STRAIGHT INTO R80, TURN RIGHT INTO MABOPANE STATION INTO RIET-GAT TAXI RANK, RETURN VIA THE SAME ROUTE IN REVERSE.
- 7.1.1.2. ALEXANDRA MAIN TAXI RANK @ 15TH AVENUE (Origin), BELLE OMBRE BUS AND TAXI TERMINUS (Destination) -GPCOJATA0302(1001KI1001KK10051487)FROM ALEXANDRA MAIN TAXI RANK AT 15TH AVENUE, TURN RIGHT INTO ROOSEVELDT STREET, INTO WATT STREET, VIA PAN AFRICA TAXI RANK, BACK INTO WATT STREET, TURN LEFT INTO MAIN PRETORIA ROAD VIA HALFWAY HOUSE, INTO OLD JOHANESSBURG ROAD VIA VALHALLA, VIA VOORTREKKER HOOGTE INTO POTGIETER STREET, TURN RIGHT INTO SCHUBART STREET, INTO BELLE OMBRE BUS AND TAXI TERMINUS, RETURN VIA SCHUBART STREET, TURN RIGHT INTO STRUBEN STREET, TURN RIGHT INTO POTGIETER STREET AND RETURN VIA THE SAME ROUTE IN REVERSE.
- 7.1.1.3. SANDTON MAIN TAXI RANK @ 5TH STREET (Origin), BELLE OMBRE BUS AND TAXI TERMINUS (Destination) -GPCOJATA0311(1001KU1001KK10051472)FROM SANDTON MAIN TAXI RANK AT 5TH STREET, INTO KATHRINE STREET TURN RIGHT INTO MARLBORO DRIVE, TURN LEFT INTO N1 NORTH PROCEED INTO POTGIETER STREET, INTO BELLE OMBRE TAXI AND BUS AND TERMINALS.

RETURN JOURNEY : INTO SCHUBART AND INTO N1 NO SOUTH, TURN LEFT INTO ROODEPOORT HIGHWAY, TURN LEFT INTO RIVONIA OFF-RAMP INTO RIVONIA ROAD VIA RIVONIA MORNING SIDE , TURN RIGHT INTO SANDTON TAXI RANK.

7.1.1.4. ALEXANDRA MAIN TAXI RANK @ 15TH AVENUE (Origin), GATEWAY/CENTURION MAIN TAXI RANK (Destination) -GPCOJATA0304(1001KI1001KM10051481)FROM ALEXANDRA MAIN TAXI RANK AT 15TH AVENUE, TURN RIGHT INTO ROOSEVELDT, TURN LEFT INTO WATT STREET, VIA PAN AFRICA TAXI RANK, TURN RIGHT INTO MAIN PRETORIA ROAD VIA HALFWAY HOUSE TAXI RANK TURN INTO MAIN PRETORIA ROAD, TURN RIGHT INTO BRAKFONTEIN ROAD OFF-LOAD PROCEED INTO HIGHVELD CBD AREA, BACK INTO OLD JOHANESSBURG ROAD, TURN RIGHT INTO ROOIHUISKRAAL AVENUE, TURN INTO SHOPPING COMPLEX IN CENTURION, BACK

TO OLD JOHANNESBURG ROAD TURN RIGHT INTO SAREL BAARD STREET (M25), (OFF LOAD AND PICK UP AT VICKI DRIVE CICULAR), BACK TO SAREL BAARD STREET (M25), BACK TO OLD JOHANESSBURG ROAD (101), RIGHT INTO LENCHEN-AVENUE, PROCEED INTO LENCHEN-AVENUE NORTH, INTO SUID STREET, LEFT INTO THE EXISTING TAXI RANK IN CENTURION AND RETURN VIA THE SAME ROUTE IN REVERSE.

- 7.1.1.5. ALEXANDRA MAIN TAXI RANK @ 15TH AVENUE (Origin), REEDS SHOPPING CENTRE IN ROOIHUISKRAAL (Destination) - GPCOJATA0303(1001KI1001KL10051454)FROM ALEXANDRA MAIN TAXI RANK AT 15TH AVENUE, TURN RIGHT INTO ROOSEVELT, TURN LEFT INTO WATT STREET VIA PAN AFRICA TAXI RANK, BACK INTO WATT STREET, TURN RIGHT INTO MAIN PRETORIA ROAD, TURN LEFT INTO MALBORO AVENUE, TURN RIGHT INTO N1 NORTH, TURN LEFT INTO ROOI HUISKRAAL OFF RAMP (121) OLD JOHANNESBURG ROAD (R101), TURN LEFT INTO UITSIG AVENUE, TURN LEFT INTO ROOI HUISKRAAL AVENUE, THE REEDS MALL TAXI RANK AND RETURN VIA THE SAME ROUTE IN REVERSE.
- 7.1.1.6. MIDRAND MAIN TAXI RANK @ HALFWAY HOUSE (Origin), CENTURION TAXI RANK (Destination) -GPCOJATA0305(1001KN1001KT10051455)FROM HALFWAY TAXI RANK, RIGHT INTO OLD PRETORIA MAIN ROAD , RIGHT INTO BRAKFONTEIN ROAD, BACK INTO OLD JOHANNESBURG ROAD (R101), RIGHT INTO ROOIHUISKRAAL AVENUE INTO SHOPPING CENTRE , BACK INTO OLD JOHANNESBURG ROAD, RIGHT INTO SAREL BAARD STREET (M25), DROP OFF AND PICK UP AT VICKI DRIVE (CICULAR), BACK INTO SAREL STREET (M25), RIGHT INTO OLD JOHANNESBURG ROAD (R101), RIGHT INTO LENCHEN-AVENUE, PROCCED INTO LENCHEN-AVENUE NORTH, PROCEED INTO SUID STREET, LEFT INTO THE BUS AND TAXI TERMINAL IN CENTURION AND RETURN VIA THE SAME ROUTE IN REVERSE.
- 7.1.1.7. MIDRAND MAIN TAXI RANK @ HALFWAY HOUSE (Origin), RIET-GAT TAXI RANK (MABOPANE) (Destination) -GPCOJATA0333(1001KN1001KJ10051470)FROM MIDRAND TAXI RANK, LOAD, TURN RIGHT INTO SOUTH STREET, tURN RIGHT INTO OLD PRETORIA MAIN ROAD, PROCEED STRAIGHT INTO VALLALA VOORTREKKER HOOGTER, PROCEED STRAIGHT INTO POTGIETER STREET, TURN LEFT BLOED STREET, TURN RIGHT INTO DF MALAN DRIVE WEST, TURN LEFT INTO R80 (MABOPANE HIGHWAY), PROCEED AND TURN LEFT INTO MABOPANE STATION REITGAT TAXI RANK, DROP OFF AND LOAD
- 7.1.1.8. MIDRAND MAIN TAXI RANK @ HALFWAY HOUSE (Origin), BELLE OMBRE BUS AND TAXI TERMINUS (Destination) -GPCOJATA0307(1001KN1001KK10051469)FROM MIDRAND MAIN TAXI RANK, TURN RIGHT INTO MAIN STREET, TURN RIGHT INTO PRETORIA MAIN ROAD, TURN RIGHT INTO BRAKFONTEIN ROAD, PROCEED TO HIGHVELD CBD AREA, BACK INTO OLD JOHANNESBURG ROAD, TURN RIGHT INTO ROOIHUISKRAAL INTO THE SHOPPING COMPLEX, BACK INTO OLD JOHANNESBURG ROAD, VIA VALHALLA, PROCEED TO VOORTREKKER HOOGTE, INTO POTGIETER STREET, INTO BELLE OMBRE TAXI AND BUS TERMINALS. RETURN JOURNEY INTO SCHUBART STREET INTO THE SAME ROUTE DESCRIBED ABOVE.
- 7.1.1.9. JOHANNESBURG PARK CENTRAL TAXI RANK/JACK MINCER (Origin), CENTURION TAXI RANK (Destination) -GPCOJATA0310(1001KS1001KT10051459)FROM JOHANNESBURG PARK CENTRAL TAXI RANK, LEFT INTO TWIST STREET, TURN RIGHT CLARENDON PLACE, PROCEED INTO LOUIS BOTHA AVENUE, LEFT INTO HOUGHTON DRIVE, PROCEED TO JOE SLOVO DRIVE PROCEED INTO N1 NORTH, RIGHT INTO OLIFANTSFONTEIN OFF RAMP, LEFT INTO OLD PRETORIA ROAD, RIGHT BRAKFONTEIN ROAD, PROCEED INTO HIGHVELD CBD AREA, BACK INTO OLD PRETORIA ROAD, BACK INTO OLD JOHANESSBURG ROAD, RIGHT INTO ROOIHUIS KRAAL AVE INTO THE SHOPPING COMPLEX, BACK INTO OLD JOHANNESBURG ROAD R101, RIGHT INTO SAREL BAAND STREET, M25,PROCEED VICKI DRIVE (CICULAR), SAREL STREET (M25),RIGHT INTO OLD JOHANESSBURG ROAD, (R101), RIGHT INTO LENCHEN AVENUE, NORTH, SUID STREET, TO CENTURION EXISTING TAXI RANK AND RETURN VIA THE SAME ROUTE.

1) AOGPGP0113644 2) D.P RATOMBO 5802026017081

0

4) not available New OL

6)

7.1.) Proposed List of Routes

3) 98-10TH AVENUE, ALEXANDRA, ALEXANDRA, 2090 ALEXANDRA TAXI ASSOCIATION
5) 1 x 15 (Seating)
Gazette Number: GPGWR294(NEW APPL) (30 Jun 2017)

- 7.1.1.) Minibus taxi-type service
- 7.1.1.1. ALEXANDRA MAIN TAXI RANK @ 15TH AVENUE (Origin), NATALSPRUIT HOSPITAL TAXI RANK IN KATLEHONG (Destination) - GPCOJATA0323(1001KI1001L510051478)FROM ALEXANDRA MAIN TAXI RANK @ 15TH AVENUE, TURN RIGHT INTO ROOSEVELT, TURN RIGHT INTO WATT STREET, TURN LEFT INTO 2ND STREET, TURN INTO PAN AFRICA TAXI RANK, TURN LEFT INTO LONDON ROAD, TURN RIGHT INTO CANNING ROAD, INTO MAIN ROAD THEN PROCEED TO WORDSWORTH ROAD, TURN LEFT INTO MODDERFONTEIN ROAD, LEFT INTO N3, LEFT INTO R103, INTO REEF ROAD, INTO MASAKHANE STREET, INTO KGOTSO STREET, RIGHT INTO NATALSPRUIT TAXI RANK IN KATLEHONG.

RETURN JOURNEY: FROM KATLEHONG WITH THE SAME ROUTE UP TO PAN AFRICA TAXI RANK, LEFT INTO SECOND STREET, RIGHT INTO SELBOURNE STREET, LEFT INTO 12TH AVENUE, RIGHT INTO SELBOURNE NORTH, RIGHT INTO 15TH AVENUE, LEFT INTO SELBOURNE, RIGHT INTO 18TH AVENUE, LEFT INTO ROOSEVELDT VIA FAR EASTBANK, RIGHT INTO FAR EASTBANK DRIVE, LEFT INTO AFRICA STREET, INTO SOUTH AFIRICA CRESCENT INTO TSUTSUMANI VILLAGE AND RETURN TO 15TH AVENUE TAXI RANK.

7.1.1.2. ALEXANDRA MAIN TAXI RANK @ 15TH AVENUE (Origin), JOHANNESBURG PARK CENTRAL TAXI RANK/JACK MINCER (Destination) - GPCOJATA0326(1001KI1001KS00051476)FROM ALEXANDRA MAIN TAXI RANK @ 15TH AVENUE, RIGHT INTO ROOSEVELDT, RIGHT INTO WATT STREET INTO PAN AFRICA TAXI RANK, LEFT INTO 3RD STREET, RIGHT INTO WATT STREET, LEFT INTO MAIN PRETORIA ROAD PROCEED INTO LOUIS BOTHA AVENUE VIA BALFOUR SHOPPING CENTRE VIA ORANGE GROVE VIA YEOVILLE PROCEED TO CLAREDON PLACE PROCEED TO KLEIN STREET, LEFT INTO BREE STREET, LEFT INTO TWIST STREET INTO JACK MINCER/PARK CENTRAL TAXI RANK.

RETURN JOURNEY: TURN LEFT INTO TWIST INTO CLAREDON PLACE THEN USE THE SAME ROUTE AS ABOVE.

ALTERNATIVE RETURN JOURNEY:

FROM JACK MINCER, LEFT INTO TWIST, TURN RIGHT INTO CLAREDON PLACE, PROCEED TO LOUIS BOTHA, TURN LEFT INTO HOUGHTON DRIVE, PROCEED TO JOE SLOVO DRIVE, RIGHT INTO N1 SOUTH INTO N1 NORTH, OFF-RAMP INTO GREYSTON DRIVE, TURN RIGHT INTO GREYSTON DRIVE, PROCEED TO RAUTENBACH STREET, LEFT INTO FOX STREET, RIGHT INTO THORA CRESENT, LEFT MAIN PRETORIA ROAD, RIGHT INTO 4TH STREET IN MALBORO, RIGHT INTO 1ST AVENUE, LEFT INTO VASCO DA GAMA, RIGHT INTO 16TH AVENUE, RIGHT INTO SELBOURNE STREET INTO 15 TH AVENUE MAIN TAXI RANK.

7.1.1.3. ALEXANDRA MAIN TAXI RANK @ 15TH AVENUE (Origin), DOORNFONEIN BUS AND TAXI TERMINALS (RANK) (Destination) - GPCOJATA0314(1001KI1001KX00051488)FROM ALEXANDRA MAIN TAXI RANK AT 15TH AVENUE, TURN RIGHT INTO ROOSEVELDT, RIGHT INTO WATT STREET, PROCEED TO PAN AFRICA TAXI RANK TURN LEFT INTO 3RD STREET, TURN RIGHT INTO WATT STREET, TURN LEFT INTO MAIN PRETORIA ROAD PROCEED INTO LOUIS BOTHA AVENUE, TURN LEFT INTO JOE SLOVO DRIVE, LEFT INTO ST ANDREWS STREET, TURN RIGHT INTO BUS AND TAXI TERMINALS IN DOORFONTEIN.

RETURN JOURNEY: TURN RIGHT INTO CHARLES STREET, BACK INTO JOE SLOVO, RETURN JOUNEY AS DESCRIBED ABOVE IN REVERSE.

7.1.1.4. ALEXANDRA MAIN TAXI RANK @ 15TH AVENUE (Origin), JOHANNESBURG TEMPORARY ALLOCATED TAXI RANK @ CNR ALBERT & DELVERS STREET (Destination) - GPCOJATA0324(1001KI1001L600051484)FROM ALEXANDRA MAIN TAXI RANK AT 15TH AVENUE, RIGHT INTO ROOSEVELDT STREET, RIGHT INTO WATT STREET INTO PAN AFRICA TAXI RANK, LEFT INTO 3RD STREET, RIGHT INTO WATT STREET, LEFT INTO MAIN PRETORIA ROAD, PROCEED TO LOUIS BOTHA AVENUE, PROCEED TO CLARENDON PLACE, PROCEED TO KLEIN STREET, PROCEED INTO VON WILLIEGH STREET, LEFT INTO JOHANNESBURG TEMPOARY ALLOCATED TAXI RANK @ CORNER OF ALBERT AND DELVERS STREET).

RETURN JOURNEY, WITH THE SAME ROUTE UP TO PAN AFRICA TAXI RANK, LEFT INTO 2ND STREET, PROCEED TO SELBOURNE STREET, LEFT INTO 12TH AVENUE, RIGHT INTO SELBOURNE NORTH, RIGHT INTO 15TH AVENUE, LEFT INTO SELBOURNE, RIGHT INTO 18TH AVENUE, LEFT INTO ROOSEVELDT VIA EASTBANK, FAR EASTBANK, RIGHT INTO FAR EASTBANK DRIVE, LEFT INTO SOUTH AFRICA CRESCENT IN TSUTSUMANI VILLAGE, BACK USING SAME ROUTE TO 15TH AVENUE TAXI RANK.

7.1.1.5. ALEXANDRA MAIN TAXI RANK @ 15TH AVENUE (Origin), ALEXANDRA LOCAL OPERATIONS (Destination) -GPCOJATA0327(1001KI1001L900051483)FROM ALEXANDRA MAIN TAXI RANK AT 15TH AVENUE ALEXANDRA VIA THE FOLLOWING ROUTES TO PAN AFRICA: SELBOURNE STREET, INTO JOE NHLANHLA STREET, VASCO DA GAM, MALBORO, ROOSEVELT, EASTBANK, TSUTSUMANI VILLAGE AND LONDON ROAD, AND BACK INTO THE RANK AT 15TH AVENUE RANK, IN REVERSE.

- 7.1.1.6. JOHANNESBURG PARK CENTRAL TAXI RANK/JACK MINCER (Origin), NORWOOD BUS AND TAXI TERMINAL AT ATHOL AND HAMLIN STREET (Destination) - GPCOJATA0321(1001KS1001L300051464)FROM JOHANNESBURG PARK CENTRAL TAXI RANK/ JACK MINCER TAXI RANK, LEFT INTO TWIST STREET, INTO CLAREDON PLACE, LOUIS BOTHA, TURN LEFT INTO OSBORN DRIVE, TURN RIGHT INTO GRANT AVENUE, PROCEED INTO 6TH AVENUE, TURN RIGHT INTO NORWOOD SHOPPING CENTRE, BACK INTO 6TH AVENUE, TURN RIGHT INTO HAMLIN EXTENSION, TURN INTO BUS AND TAXI TERMINAL AT ATHOL ROAD, BACK INTO HAMLIN STREET, TURN RIGHT INTO SCOTTS STREET (OFF-LOAD & PICK UP PASSENGERS), BACK INTO HAMLIN STREET, INTO BUS & TAXI TERMINAL AND RETURN VIA THE SAME ROUTE IN REVERSE.
- 7.1.1.7. JOHANNESBURG JACK MINCER TAXI RANK (Origin), QUEENS (Parktown Estate) (Destination) -GPCOJATA0341(1001YI135KIH00058476)FROM JOHANNESBURG PARK CENTRAL / JACK MINCER TAXI RANK, LOAD, TURN RIGHT INTO TWIST STREET, TURN LEFT INTO CLARENDON PLACE, TURN LEFT INTO BOUNDARY ROAD, TURN LEFT INTO RIDGE ROAD, TURN RIGHT INTO YORK STREET, PROCEED INTO JUBILEE STREET, TURN RIGHT INTO QUEENS STREET, PROCEED TO JOHANNESBURG HOSPITAL TAXI RANK, DROP OFF AND LOAD.

RETURN ROUTE FROM JOHANNEBSURG HOSPITAL TAXI RANK, LOAD, TURN LEFT INTO JUBILEE STREET, PROCEED AND TURN LEFT INTO RIDGE ROAD, TURN RIGHT INTO BOUNDARY ROAD, TURN RIGHT INTO WILLIES ROAD, TURN LEFT INTO CLAIM STREET, TURN RIGHT INTO PLEIN STREET, PROCEED INTO JOHANNESBURG PARK CENTRAL TAXI RANK, DROP OFF AND LOAD.

 AOGPGP01136 9 not available 	52 2) D.P RATOMBO 5802026017081 New OL	/	UE, ALEXANDRA, ALEXANDRA, 2090 AXI ASSOCIATION
6)		, (),	GPGWR294(NEW APPL) (30 Jun 2017)

7.1.) Proposed List of Routes

- 7.1.1.) Minibus taxi-type service
- 7.1.1.1. JOHANNESBURG PARK CENTRAL TAXI RANK/JACK MINCER (Origin), NORWOOD BUS AND TAXI TERMINAL AT ATHOL AND HAMLIN STREET (Destination) - GPCOJATA0321(1001KS1001L300051464)FROM JOHANNESBURG PARK CENTRAL TAXI RANK/ JACK MINCER TAXI RANK, LEFT INTO TWIST STREET, INTO CLAREDON PLACE, LOUIS BOTHA, TURN LEFT INTO OSBORN DRIVE, TURN RIGHT INTO GRANT AVENUE, PROCEED INTO 6TH AVENUE, TURN RIGHT INTO NORWOOD SHOPPING CENTRE, BACK INTO 6TH AVENUE, TURN RIGHT INTO HAMLIN EXTENSION, TURN INTO BUS AND TAXI TERMINAL AT ATHOL ROAD, BACK INTO HAMLIN STREET, TURN RIGHT INTO SCOTTS STREET (OFF-LOAD & PICK UP PASSENGERS), BACK INTO HAMLIN STREET, INTO BUS & TAXI TERMINAL AND RETURN VIA THE SAME ROUTE IN REVERSE.
- 7.1.1.2. JOHANNESBURG PARK CENTRAL TAXI RANK/JACK MINCER (Origin), MODDERFONTEIN BUS AND TAXI TERMINUS (Destination) - GPCOJATA0322(1001KS1001L400051465)FROM JOHANNESBURG PARK CENTRAL TAXI RANK/ JACK MINCER, TURN LEFT INTO TWIST STREET AND TURN RIGHT INTO CLARENDON PLACE JOINING LOUIS BOTHA AVENUE. PROCEEDING TO ORANGE GROVE AND RIGHT INTO DUNNATOR STREET, LEFT INTO HATHORN STREET STRAIGHT INTO GEORGE AVENUE AND RIGHT INTO CLUB STREET, RIGHT INTO 8TH AVENUE, RIGHT INTO 4TH STREET, TURN LEFT INTO VAN RIEBEECK IN EDENVALE AND PROCEED WITH VAN RIEBEECK STREET, TURN RIGHT INTO GREENSTONE SHOPPING CENTRE, BACK INTO EDENVALE ROAD THEN PROCEED LONGMEADOW BUSSINESS PARK (OFF-LOAD AND LOAD PASSENGERS AT EAST CIRCLE), TURN LEFT INTO MODDERFONTEIN ROAD, (R25), CURVE LEFT INTO JOHANNESBURG ROAD, PROCEEDING INTO CANRENARY STREET, LEFT HIGH STREET, LEFT AGAIN INTO BLOEMFONTEIN AVENUE, UP TO MODDERFONTEIN BUS AND TAXI TERMINUS.

RETURN JOURNEY: BACK INTO BLOEFONTEIN AVENUE, INTO GEORGE STREET, RIGHT INTO MODDERFONTEIN ROAD (R25) CIRCLE, INTO FOUNDERS VIEW BUSINESS INDUSTRY, BACK INTO MODDERFONTEIN ROAD (R25) INTO THE SAME ROUTE DESCRIBED ABOVE TO JOHANNESBURG.

7.1.1.3. ALEXANDRA MAIN TAXI RANK @ 15TH AVENUE (Origin), ALEXANDRA LOCAL OPERATIONS (Destination) -GPCOJATA0327(1001KI1001L900051483)FROM ALEXANDRA MAIN TAXI RANK AT 15TH AVENUE ALEXANDRA VIA THE FOLLOWING ROUTES TO PAN AFRICA: SELBOURNE STREET, INTO JOE NHLANHLA STREET, VASCO DA GAM, MALBORO, ROOSEVELT, EASTBANK, TSUTSUMANI VILLAGE AND LONDON ROAD, AND BACK INTO THE RANK AT 15TH AVENUE RANK, IN REVERSE. 7.1.1.4. ALEXANDRA MAIN TAXI RANK @ 15TH AVENUE (Origin), JOHANNESBURG TEMPORARY ALLOCATED TAXI RANK @ CNR ALBERT & DELVERS STREET (Destination) - GPCOJATA0324(1001KI1001L600051484)FROM ALEXANDRA MAIN TAXI RANK AT 15TH AVENUE, RIGHT INTO ROOSEVELDT STREET, RIGHT INTO WATT STREET INTO PAN AFRICA TAXI RANK, LEFT INTO 3RD STREET, RIGHT INTO WATT STREET, LEFT INTO MAIN PRETORIA ROAD, PROCEED TO LOUIS BOTHA AVENUE, PROCEED TO CLARENDON PLACE, PROCEED TO KLEIN STREET, PROCEED INTO VON WILLIEGH STREET, LEFT INTO JOHANNESBURG TEMPOARY ALLOCATED TAXI RANK @ CORNER OF ALBERT AND DELVERS STREET).

RETURN JOURNEY, WITH THE SAME ROUTE UP TO PAN AFRICA TAXI RANK, LEFT INTO 2ND STREET, PROCEED TO SELBOURNE STREET, LEFT INTO 12TH AVENUE, RIGHT INTO SELBOURNE NORTH, RIGHT INTO 15TH AVENUE, LEFT INTO SELBOURNE, RIGHT INTO 18TH AVENUE, LEFT INTO ROOSEVELDT VIA EASTBANK, FAR EASTBANK, RIGHT INTO FAR EASTBANK DRIVE, LEFT INTO SOUTH AFRICA CRESCENT IN TSUTSUMANI VILLAGE, BACK USING SAME ROUTE TO 15TH AVENUE TAXI RANK.

7.1.1.5. ALEXANDRA MAIN TAXI RANK @ 15TH AVENUE (Origin), DOORNFONEIN BUS AND TAXI TERMINALS (RANK) (Destination) - GPCOJATA0314(1001KI1001KX00051488)FROM ALEXANDRA MAIN TAXI RANK AT 15TH AVENUE, TURN RIGHT INTO ROOSEVELDT, RIGHT INTO WATT STREET, PROCEED TO PAN AFRICA TAXI RANK TURN LEFT INTO 3RD STREET, TURN RIGHT INTO WATT STREET, TURN LEFT INTO MAIN PRETORIA ROAD PROCEED INTO LOUIS BOTHA AVENUE, TURN LEFT INTO JOE SLOVO DRIVE, LEFT INTO ST ANDREWS STREET, TURN RIGHT INTO BUS AND TAXI TERMINALS IN DOORFONTEIN.

RETURN JOURNEY: TURN RIGHT INTO CHARLES STREET, BACK INTO JOE SLOVO, RETURN JOUNEY AS DESCRIBED ABOVE IN REVERSE.

7.1.1.6. ALEXANDRA MAIN TAXI RANK @ 15TH AVENUE (Origin), JOHANNESBURG PARK CENTRAL TAXI RANK/JACK MINCER (Destination) - GPCOJATA0326(1001KI1001KS00051476)FROM ALEXANDRA MAIN TAXI RANK @ 15TH AVENUE, RIGHT INTO ROOSEVELDT, RIGHT INTO WATT STREET INTO PAN AFRICA TAXI RANK, LEFT INTO 3RD STREET, RIGHT INTO WATT STREET, LEFT INTO MAIN PRETORIA ROAD PROCEED INTO LOUIS BOTHA AVENUE VIA BALFOUR SHOPPING CENTRE VIA ORANGE GROVE VIA YEOVILLE PROCEED TO CLAREDON PLACE PROCEED TO KLEIN STREET, LEFT INTO BREE STREET, LEFT INTO TWIST STREET INTO JACK MINCER/PARK CENTRAL TAXI RANK.

RETURN JOURNEY: TURN LEFT INTO TWIST INTO CLAREDON PLACE THEN USE THE SAME ROUTE AS ABOVE.

ALTERNATIVE RETURN JOURNEY:

FROM JACK MINCER, LEFT INTO TWIST, TURN RIGHT INTO CLAREDON PLACE, PROCEED TO LOUIS BOTHA, TURN LEFT INTO HOUGHTON DRIVE, PROCEED TO JOE SLOVO DRIVE, RIGHT INTO N1 SOUTH INTO N1 NORTH, OFF-RAMP INTO GREYSTON DRIVE, TURN RIGHT INTO GREYSTON DRIVE, PROCEED TO RAUTENBACH STREET, LEFT INTO FOX STREET, RIGHT INTO THORA CRESENT, LEFT MAIN PRETORIA ROAD, RIGHT INTO 4TH STREET IN MALBORO, RIGHT INTO 1ST AVENUE, LEFT INTO VASCO DA GAMA, RIGHT INTO 16TH AVENUE, RIGHT INTO SELBOURNE STREET INTO 15 TH AVENUE MAIN TAXI RANK.

7.1.1.7. ALEXANDRA MAIN TAXI RANK @ 15TH AVENUE (Origin), NATALSPRUIT HOSPITAL TAXI RANK IN KATLEHONG (Destination) - GPCOJATA0323(1001KI1001L510051478)FROM ALEXANDRA MAIN TAXI RANK @ 15TH AVENUE, TURN RIGHT INTO ROOSEVELT, TURN RIGHT INTO WATT STREET, TURN LEFT INTO 2ND STREET, TURN INTO PAN AFRICA TAXI RANK, TURN LEFT INTO LONDON ROAD, TURN RIGHT INTO CANNING ROAD, INTO MAIN ROAD THEN PROCEED TO WORDSWORTH ROAD, TURN LEFT INTO MODDERFONTEIN ROAD, LEFT INTO N3, LEFT INTO R103, INTO REEF ROAD, INTO MASAKHANE STREET, INTO KGOTSO STREET, RIGHT INTO NATALSPRUIT TAXI RANK IN KATLEHONG.

RETURN JOURNEY: FROM KATLEHONG WITH THE SAME ROUTE UP TO PAN AFRICA TAXI RANK, LEFT INTO SECOND STREET, RIGHT INTO SELBOURNE STREET, LEFT INTO 12TH AVENUE, RIGHT INTO SELBOURNE NORTH, RIGHT INTO 15TH AVENUE, LEFT INTO SELBOURNE, RIGHT INTO 18TH AVENUE, LEFT INTO ROOSEVELDT VIA FAR EASTBANK, RIGHT INTO FAR EASTBANK DRIVE, LEFT INTO AFRICA STREET, INTO SOUTH AFIRICA CRESCENT INTO TSUTSUMANI VILLAGE AND RETURN TO 15TH AVENUE TAXI RANK.

7.1.1.8. JOHANNESBURG PARK CENTRAL TAXI RANK/JACK MINCER (Origin), RANDBURG MAIN TAXI RANK @ HOMESTEAD ROAD (Destination) - GPCOJATA0325(1001KS1001L700051457)FROM JOHANNESBURG PARK CENTRAL TAXI RANK, LEFT INTO TWIST STREET PROCEED INTO EMPIRE ROAD, RIGHT INTO JAN SMUTS AVENUE, LEFT INTO RANDBURG TAXI RANK (OFF-LOAD), BACK INTO JAN SMUTS, RIGHT INTO HENDRICK VERWOERD DRIVE, LEFT INTO HOMESTEAD TAXI RANK (OFF-LOAD), BACK INTO HENDRICK VERWOERD INTO

MAIN ROAD, TURN LEFT INTO WILLIAM NICOL, INTO SLOWNS SHOPPING CENTRE, BACK INTO WILLIAM NICOL, RIGHT INTO PETER PLACE, INTO HOMESTEAD TAXI RANK. RETURN WITH THE SAME ROUTE AS ABOVE

7.1.1.9. JOHANNESBURG JACK MINCER TAXI RANK (Origin), QUEENS (Parktown Estate) (Destination) -GPCOJATA0341(1001YI135KIH00058476)FROM JOHANNESBURG PARK CENTRAL / JACK MINCER TAXI RANK, LOAD, TURN RIGHT INTO TWIST STREET, TURN LEFT INTO CLARENDON PLACE, TURN LEFT INTO BOUNDARY ROAD, TURN LEFT INTO RIDGE ROAD, TURN RIGHT INTO YORK STREET, PROCEED INTO JUBILEE STREET, TURN RIGHT INTO QUEENS STREET, PROCEED TO JOHANNESBURG HOSPITAL TAXI RANK, DROP OFF AND LOAD.

RETURN ROUTE FROM JOHANNEBSURG HOSPITAL TAXI RANK, LOAD, TURN LEFT INTO JUBILEE STREET, PROCEED AND TURN LEFT INTO RIDGE ROAD, TURN RIGHT INTO BOUNDARY ROAD, TURN RIGHT INTO WILLIES ROAD, TURN LEFT INTO CLAIM STREET, TURN RIGHT INTO PLEIN STREET, PROCEED INTO JOHANNESBURG PARK CENTRAL TAXI RANK, DROP OFF AND LOAD.

1) AOGPGP011379 9	04 2) NZ CELE 6404020778088	3) ROOM 206 KHANGELANI COURT, CAROLINE CLAIM, HILLBROW, 2001 ALEXANDRA TAXI ASSOCIATION	
 4) not available 6) 	New OL	5) 1 x 13 (Seating) Gazette Number: GPGWR294(NEW APPL) (30 Jun 2017)	n

7.1.) Proposed List of Routes

- 7.1.1.) Minibus taxi-type service
- 7.1.1.1. JOHANNESBURG PARK CENTRAL TAXI RANK/JACK MINCER (Origin), RANDBURG MAIN TAXI RANK @ HOMESTEAD ROAD (Destination) - GPCOJATA0325(1001KS1001L700051457)FROM JOHANNESBURG PARK CENTRAL TAXI RANK, LEFT INTO TWIST STREET PROCEED INTO EMPIRE ROAD, RIGHT INTO JAN SMUTS AVENUE, LEFT INTO RANDBURG TAXI RANK (OFF-LOAD), BACK INTO JAN SMUTS, RIGHT INTO HENDRICK VERWOERD DRIVE, LEFT INTO HOMESTEAD TAXI RANK (OFF-LOAD), BACK INTO HENDRICK VERWOERD INTO MAIN ROAD, TURN LEFT INTO WILLIAM NICOL, INTO SLOWNS SHOPPING CENTRE, BACK INTO WILLIAM NICOL, RIGHT INTO PETER PLACE, INTO HOMESTEAD TAXI RANK. RETURN WITH THE SAME ROUTE AS ABOVE
- 7.1.1.2. JOHANNESBURG PARK CENTRAL TAXI RANK/JACK MINCER (Origin), SANDTON MAIN TAXI RANK @ 5TH STREET (Destination) - GPCOJATA0329(1001KS1001KU00051458)FROM JOHANNESBURG PARK CENTRAL TAXI RANK, LEFT INTO TWIST STREET, RIGHT CLARENDON PLACE, PROCEED TO LOUIS BOTHA, LEFT HOUGHTON DRIVE, PROCEED TO JOE SLOVO DRIVE TURN INTO RIGHT 2ND STREET, LEFT INTO WEST STREET, PROCEED INTO CENTRAL STREET, RIGHT INTO KRUGER STREET, LEFT INTO ATHOL OAKLANDS, VIA BERNAM, LEFT INTO CORLETT DRIVE, RIGHT INTO RUDD, VIA ILLOVO, INTO RIVONIA ROAD, LEFT INTO WITKOPPEN, INTO CAMBRIDGE ROAD IN PETERVALE. BACK TO SANDTON MAIN TAXI RANK AT 5TH STREET AND BACK IN THE SAME ROUTE IN REVERSE.
- 7.1.1.3. JOHANNESBURG PARK CENTRAL TAXI RANK/JACK MINCER (Origin), BRYANSTON TEMPORARY ALLOCATED TAXI RANK (Destination) - GPCOJATA0317(1001KS1001L000051461)FROM JOHANNESBURG PARK CENTRAL TAXI RANK, TURN LEFT INTO TWIST STREET, INTO EMPIRE ROAD, RIGHT INTO JAN SMUTS AVENUE, RIGHT INTO WILLIAM NICOL HIGHWAY, INTO BRYANSTON SHOPPING CENTRE TEMPORARY ALLOCATED TAXI RANK AT CORNER HOBART ROAD AND WILLIAM NICOL HIGHWAY.

RETURN: INTO WILLIAM NICOL, VIA SILOWNS BACK INT WILLIAM NICOL, INTO JAN SMUTS, LEFT INTO EMPIRE, RIGHT INTO CLAIM STREET, AND RIGHT INTO PLEIN STREET INTO PARK CENTRAL.

7.1.1.4. JOHANNESBURG PARK CENTRAL TAXI RANK/JACK MINCER (Origin), WATERFRONT/AVENTURA GOLF MAIN TAXI RANK (Destination) - GPCOJATA0318(1001KS1001L100051460)FROM JOHANNESBURG PARK CENTRAL TAXI RANK, LEFT INTO TWIST, PROCEED TO CLAREDON PLACE, PROCEED TO EMPIRE ROAD, RIGHT INTO JAN SMUTS, LEFT INTO REPUBLIC ROAD, LEFT INTO WATER FRONT SHOPPING CENTRE (AVENTURA GOLF MAIN TAXI RANK).

RETURN: THE SAME ROUTE IN REVERSE UP TO EMPIRE ROAD, RIGHT INTO CLAREDON PLACE, RIGHT INTO CLAIM STREET, RIGHT INTO PLEIN STREETINTO JACK MINCER TAXI RANK

- 7.1.1.5. ALEXANDRA MAIN TAXI RANK @ 15TH AVENUE (Origin), ALEXANDRA LOCAL OPERATIONS (Destination) -GPCOJATA0327(1001KI1001L900051483)FROM ALEXANDRA MAIN TAXI RANK AT 15TH AVENUE ALEXANDRA VIA THE FOLLOWING ROUTES TO PAN AFRICA: SELBOURNE STREET, INTO JOE NHLANHLA STREET, VASCO DA GAM, MALBORO, ROOSEVELT, EASTBANK, TSUTSUMANI VILLAGE AND LONDON ROAD, AND BACK INTO THE RANK AT 15TH AVENUE RANK, IN REVERSE.
- 7.1.1.6. JOHANNESBURG PARK CENTRAL TAXI RANK/JACK MINCER (Origin), FOURWAYS SHOPPING CENTRE MAIN TAXI RANK (Destination) - GPCOJATA0338(1001KS1001LE00051466)FROM JOHANNESBURG PARK CENTRAL TAXI RANK/ JACK MINCER, TURN LEFT INTO TWIST STREET, TURN RIGHT INTO CLAREDON PLACE, PROCEED TO LOUIS BOTHA AVENUE, TURN LEFT INTO HOUGHTON DRIVE, PROCEED TO JOE SLOVO DRIVE, INTO N1 NORTH , PROCEED TO BEN SCHOEMAN INTO ROODEPOORT HIGHWAY, TURN LEFT R511 WILLIAM NICOL DRIVE, TURN SLOWNS SHOPPING CENTER, BACK INTO WILLIAM NICOL, LEFT INTO KING FISCHER STREET, INTO DOUGLASDALE SHOPPING CENTRE, BACK INTO WILLIAM NICOL, TURN RIGHT INTO MONTE CASINO BULARVARD, INTO TAXI RANK AT MONTE CASINO (OFF-LOADING & PICK UP PASSENGERS), TURN LEFT INTO WITTENKOPEN ROAD, RIGHT INTO PINELOPE STREET, INTO FOURWAYS CROSSING SHOPPING CENTRE, LEFT INTO WILLIAM NICOL, INTO GRAIGAVON STREET, INTO FOURWAY SHOPPING CENTRE (OFF-LOADING PASSENGERS), PROCEED TO ROOS STREET, TURN RIGHT INTO URANIUM STREET, RIGHT INTO LONEHILL BULAVARD INTO LONHILLE SHOPPING CENTRE, INTO TAXI LOADING BAY,

RETURN JOURNEY:

TURN RIGHT INTO LONEHILLE BOULEVARD, TURN LEFT INTO MAIN ROAD LEFT INTO ZINNIA ROAD INTO CASTLE KAYALAMI. BACK INTO MAIN ROAD. TURN RIGHT INTO WITKOPPEN ROAD, RIGHT INTO WILLIAM NICOL, AND LEFT INTO GRAIGAVON INTO FOURWAYS TAXI RANK. BACK TO JOHANNESBURG USING THE SAME ROUTE.

- 7.1.1.7. JOHANNESBURG PARK CENTRAL TAXI RANK/JACK MINCER (Origin), SANDTON MAIN TAXI RANK @ 5TH STREET (Destination) - GPCOJATA0328(1001KS1001KU00051467)FROM JOHANNESBURG PARK CENTRAL TAXI RANK/ JACK MINCER, TURN LEFT INTO TWIST, TURN RIGHT INTO CLARENDEN PLACE, PROCEED TO LOUIS BOTHA AVENUE, LEFT INTO HOUGHTON DRIVE INTO JOE SLOVO DRIVE, TURN RIGHT INTO NEWTON ROAD, TURN LEFT WEST STREET, PROCEED STRAIGHT INTO CENTRAL STREET. TURN RIGHT INTO PRETORIA STREET VIA OAKLANDS, LEFT INTO KRUGER STREET, TURN LEFT INTO ATHOL OAKLANDS ROADS VIA BERNAM, TURN LEFT INTO CENTRAL AVENUE, TURN RIGHT INTO RIVONIA ROAD. LEFT INTO SANDTON TAXI RANK, BACK INTO RIVONIA ROAD, TURN LEFT INTO GRAYSTON DRIVE, TURN RIGHT INTO 11TH STREET IN BENMORE. VIA PARKMORE BUS AND TAXI TERMINAL, PROCEED TO PARKMORE GARDERNS, TURN RIGHT INTO OLYMPIA AVENUE, PROCEED INTO COLERAINE DRIVE TURN LEFT INTO BALLYCLARE DRIVE, RIGHT INTO RIVER CLUB SHOPPING CETRE, LFET INTO COLERAINE DRIVE, TURN LEFT INTO SUMMIT DRIVE INTO RIVERSIDE SHOPING CENTRE, BACK INTO BRYNSTON DRIVE, BACK INTO SUMMIT DRIVE VIA MORNING SHOPPING CENTRE, PROCEED TO MORNING SIDE MANOR, BACK INTO RIVONIA ROAD, RIGHT INTO RIVONIA BOULERVARD, LEFT INTO 12TH STREET, PETER VALE BACK INTO RIVONIA ROAD, LEFT INTO WITKOPEN, R564, LEFT INTO CAMBRIDGE BUSINESS PARK, INTO CAMBRIDGE ROAD INTO PETER VALE, TURN RIGHT INTO PAULSHOF PROCEED TO UMHLANGA AVENUE, LEFT INTO WITKOPEN ROAD(R564), LEFT INTO RIVONIA ROAD, PROCEED TO LEEUKOP GOLF COURSE.RETURN TO LEEUKOP ROAD INTO THE SHOPPING CENTER, INTO RIVONIA ROAD, LEFT INTO WITKOPEN, LEFT INTO NANYUKI ROAD INT SUNNINGHILL BUSINNES PARK, BACK INTO NANYUKI ROAD INTO BOLLING AVENUE, INTO GALOR MANOR, RIGHT INTO GALOR MANOR SHOPPING CENTER, BACK INTO BOLLING ROAD, STRAIGHT INTO KRAMER VILLE CBD AREA, PROCEED TO CATHRINE STREET, INTO 5TH STREET TAXI RANK IN SANDTON.
- 7.1.1.8. RANDBURG MALL TAXI RANK @ JAN SMUTS & HENDRICK VERWOERD DRIVE (Origin), JOHANNESBURG PARK CENTRAL TAXI RANK/JACK MINCER (Destination) - GPCOJATA0340(1001L81001KS00051471)FROM RANDBURG MALL TAXI RANK AT JAN SMUTS AND HENDRICK VERWOERD AVENUES, TURN RIGHT INTO JAN SMUTS AVENUE, LEFT INTO WELLS AVENUE, PROCEED INTO MAIN AVENUE, RIGHT INTO 4TH AVENUE, PROCEED INTO 7TH AVENUE, LEFT INTO NEW TOWN AVENUE, VIA KILLARNEY, RIGHT INTO JOE SLOVO DRIVE, PROCEED INTO HOUGHTON DRIVE, RIGHT INTO LOUIS BOTHA AVENUE, TURN LEFT INTO CLAIM STREET, TURN RIGHT INTO PLEIN STREET INTO JACK MINCER/PARK CENTRAL TAXI RANK.

RETURN JOURNEY: LEFT INTO TWIST STREET, RIGHT INTO CLAREDON PLACE, THEN FOLLOW THE ROUTE AS ABOVE.

- 1) AOGPGP0113804 2) NJ MUKWEVHO 6807140777089
- 1
- 4) not available New OL
- 6)

3) 7 PRINCESS STREET, MOSTYN HALL, PARKTOWN, 2193 ALEXANDRA TAXI ASSOCIATION

5) 1 x 15 (Seating) Gazette Number: GPGWR294(NEW APPL) (30 Jun

2017)

- 7.1.) Proposed List of Routes
- 7.1.1.) Minibus taxi-type service
- 7.1.1.1. ALEXANDRA MAIN TAXI RANK @ 15TH AVENUE (Origin), CRADOCK MAIN TAXI RANK IN ROSEBANK (Destination) - GPCOJATA0320(1001KI1001L200051480)FROM ALEXANDRA MAIN TAXI RANK AT 15TH AVENUE, TURN RIGHT INTO ROOSEVELDT, RIGHT INTO WATT STREET, INTO PAN AFRICA TAXI RANK, LEFT INTO 3RD STREET, RIGHT INTO WATT STREET, LEFT INTO MAIN PRETORIA STREET, PROCEED IN LOUIS BOTHA AVENUE, RIGHT INTO CORLETTE DRIVE, LEFT INTO OXFORD ROAD, RIGHT INTO JELLICO STREET, LEFT INTO JAN SMUTS AVENUE, LEFT INTO BOLTON DRIVE, LEFT INTO OXFORD ROAD, TURN LEFT INTO BIERMAN ROAD, RIGHT INTO CRADOCK TAXI RANK IN ROSEBANK AND RETURN SAME ROUTE IN REVERSE.
- 7.1.1.2. ALEXANDRA MAIN TAXI RANK @ 15TH AVENUE (Origin), CRAIGHALL PARK TEMPORARY ALLOCATED TAXI RANK (Destination) - GPCOJATA0316(1001KI1001KZ00051482)FROM ALEXANDRA MAIN TAXI RANK AT 15TH AVENUE, TURN RIGHT ROOSEVELT, RIGHT INTO WATT STREET,INTO PAN AFRICA TAXI RANK, LEFT INT 3RD STREET TURN RIGHT INTO WATT STREET, LEFT INTO PRETORIA MAIN ROAD, PROCEED TO LOUIS BOTHA AVENUE, TURN RIGHT INTO CORLETT DRIVE, TURN LEFT INTO OXFORD, TURN RIGHT INTO JELLICOE, TURN RIGHT INTO JAN SMUTS AVENUE, TURN LEFT INTO CORNRAD DRIVE, TURN LEFT INTO BARKSTON, TURN BACK AT THE PINEGORIE POST OFFICE INTO CORNARD DRIVE, TURN LEFT INTO JAN SMUTS AVENUE, TURN LEFT INTO RANDBURG TAXI MALL.

RETURN JOURNEY: RIGHT INTO JAN SMUTS, LEFT INTO BOMBAS STREET, LEFT INTO OXFORD ROAD, RIGHT INTO CORLETT DRIVE, LEFT INTO LOUIS BOTHA AVENUE, INTO MAIN PRETORIA ROAD, LEFT INTO WATT STREET VIA PAN AFRICA TAXI RANK, LEFT INTO 2ND STREET INTO SELBOURNE, LEFT INTO 12TH AVENUE, RIGHT INTO SELBOURNE NORTH, RIGHT INTO 15TH AVENUE, LEFT INTO SELBOURNE RIGHT INTO 18TH AVENUE, LEFT INTO ROOSEVELDT, VIA EASTBANK, VIA FAR EASTBANK, RIGHT INTO EASTBANK DRIVE, LEFT INTO SOUTH AFRICA, INTO TSUTSUMANI VILLAGE, TRAVEL BACK USING SAME ROUTE TO 15TH AVENUE TAXI RANK

- 7.1.1.3. ALEXANDRA MAIN TAXI RANK @ 15TH AVENUE (Origin), ALEXANDRA LOCAL OPERATIONS (Destination) -GPCOJATA0327(1001KI1001L900051483)FROM ALEXANDRA MAIN TAXI RANK AT 15TH AVENUE ALEXANDRA VIA THE FOLLOWING ROUTES TO PAN AFRICA: SELBOURNE STREET, INTO JOE NHLANHLA STREET, VASCO DA GAM, MALBORO, ROOSEVELT, EASTBANK, TSUTSUMANI VILLAGE AND LONDON ROAD, AND BACK INTO THE RANK AT 15TH AVENUE RANK, IN REVERSE.
- 7.1.1.4. ALEXANDRA MAIN TAXI RANK @ 15TH AVENUE (Origin), MIDRAND MAIN TAXI RANK @ HALFWAY HOUSE (Destination) - GPCOJATA0337(1001KI1001KN00051475)FROM ALEXANDRA MAIN TAXI RANK @ 15TH AVENUE, RIGHT INTO ROOSEVELDT STREET, RIGHT INTO WATT STREET, INTO PAN AFRICA TAXI RANK, LEFT INTO 3RD STREET, RIGHT INTO WATT STREET, RIGHT INTO PRETORIA MAIN ROAD, VIA KELVIN, LEFT INTO ALLANDALE ROAD, RIGHT INTO PRETORIA MAIN ROAD, RIGHT INTO MAIN STREET AT MIDRAND MAIN TAXI RANK (OFF-LOAD), BACK TO MAIN STREET, RIGHT INTO OLD PRETORIA ROAD, RIGHT INTO GRAND CENTRAL (OFF-LOAD), BACK TO MAIN STREET, RIGHT INTO OLD PRETORIA ROAD, RIGHT INTO GRAND CENTRAL (OFF-LOAD, NITO COPERATE, RIGHT INTO OLD PRETORIA ROAD, RIGHT INTO GRAND CENTRAL OFF-LOAD, INTO COPERATE PARK NORTH, RETURN TO MAIN PRETORIA ROAD, RIGHT INTO OLIFANTS ROAD, LEFT INTO LEVER ROAD IN NOORDWYK, LEFT INTO VODA WORLD, LEFT INTO LE ROUX AVENUE, PROCEED TO CRESWALD STREET, PROCEED TO MIDWAY SHOPPING CENTRE, PROCEED VORNA VALLEY, BACK TO LEVER ROAD, INTO LE ROUX TO HALFWAY HOUSE MAIN TAXI RANK IN MIDRAND.

RETURN JOURNEY: AS DESCRIBED ABOVE IN REVERSE.

7.1.1.5. ALEXANDRA MAIN TAXI RANK @ 15TH AVENUE (Origin), RANDBURG MAIN TAXI RANK @ HOMESTEAD AND HENDRICK VERWOERD DRIVE (Destination) - GPCOJATA0330(1001KI1001LA00051474)FROM 15TH AVENUE TAXI RANK, TURN RIGHT INTO ROOSEVELT, TURN RIGHT WATT STREET, INTO PAN AFRICA TAXI RANK, LEFT INTO 3RD STREET, RIGHT INTO WATT, LEFT INTO MAIN PRETORIA ROAD, TURN RIGHT ARKWRIGHT ROAD, PROCEED INTO KATHRINE STREET, PROCEED TO GRAYSTON DRIVE, TURN RIGHT INTO SANDTON DRIVE, TURN RIGHT INTO WILLIAM NICO, TURN LEFT REPUBLIC ROAD, TURN RIGHT JAN SMUTS AVENUE, LEFT INTO RANDBURG MALL TAXI RANK(OFF-LOAD & PICK- UP), LEFT INTO JAN SMUTS AVENUE, RIGHT INTO HENDRICK VERWOERD DRIVE, LEFT INTO HOMESTEAD TAXI RANK

RETURN: TURN LEFT INTO HENDRIK VERWORED DRIVE, RIGHT INTO PETER PLACE, LEFT INTO THE SHOPPING CENTER, RETURN TO HENDRIK VERWOERD DRIVE, LEFT INTO JAN SMUTS, RIGHT INTO RANBURG MALL TAXI RANK, PICK-UP, TRAVEL BACK WITH THE SAME ROUTE AS ABOVE.

- 7.1.1.6. JOHANNESBURG PARK CENTRAL TAXI RANK/JACK MINCER (Origin), SANDTON MAIN TAXI RANK @ 5TH STREET (Destination) - GPCOJATA0328(1001KS1001KU00051467)FROM JOHANNESBURG PARK CENTRAL TAXI RANK/ JACK MINCER, TURN LEFT INTO TWIST, TURN RIGHT INTO CLARENDEN PLACE, PROCEED TO LOUIS BOTHA AVENUE, LEFT INTO HOUGHTON DRIVE INTO JOE SLOVO DRIVE, TURN RIGHT INTO NEWTON ROAD, TURN LEFT WEST STREET, PROCEED STRAIGHT INTO CENTRAL STREET. TURN RIGHT INTO PRETORIA STREET VIA OAKLANDS, LEFT INTO KRUGER STREET, TURN LEFT INTO ATHOL OAKLANDS ROADS VIA BERNAM, TURN LEFT INTO CENTRAL AVENUE, TURN RIGHT INTO RIVONIA ROAD. LEFT INTO SANDTON TAXI RANK, BACK INTO RIVONIA ROAD, TURN LEFT INTO GRAYSTON DRIVE, TURN RIGHT INTO 11TH STREET IN BENMORE. VIA PARKMORE BUS AND TAXI TERMINAL, PROCEED TO PARKMORE GARDERNS, TURN RIGHT INTO OLYMPIA AVENUE, PROCEED INTO COLERAINE DRIVE TURN LEFT INTO BALLYCLARE DRIVE, RIGHT INTO RIVER CLUB SHOPPING CETRE, LFET INTO COLERAINE DRIVE, TURN LEFT INTO SUMMIT DRIVE INTO RIVERSIDE SHOPING CENTRE, BACK INTO BRYNSTON DRIVE, BACK INTO SUMMIT DRIVE VIA MORNING SHOPPING CENTRE, PROCEED TO MORNING SIDE MANOR, BACK INTO RIVONIA ROAD, RIGHT INTO RIVONIA BOULERVARD, LEFT INTO 12TH STREET, PETER VALE BACK INTO RIVONIA ROAD, LEFT INTO WITKOPEN, R564, LEFT INTO CAMBRIDGE BUSINESS PARK, INTO CAMBRIDGE ROAD INTO PETER VALE, TURN RIGHT INTO PAULSHOF PROCEED TO UMHLANGA AVENUE, LEFT INTO WITKOPEN ROAD(R564), LEFT INTO RIVONIA ROAD, PROCEED TO LEEUKOP GOLF COURSE.RETURN TO LEEUKOP ROAD INTO THE SHOPPING CENTER, INTO RIVONIA ROAD, LEFT INTO WITKOPEN, LEFT INTO NANYUKI ROAD INT SUNNINGHILL BUSINNES PARK, BACK INTO NANYUKI ROAD INTO BOLLING AVENUE, INTO GALOR MANOR, RIGHT INTO GALOR MANOR SHOPPING CENTER, BACK INTO BOLLING ROAD, STRAIGHT INTO KRAMER VILLE CBD AREA, PROCEED TO CATHRINE STREET, INTO 5TH STREET TAXI RANK IN SANDTON.
- 7.1.1.7. JOHANNESBURG PARK CENTRAL TAXI RANK/JACK MINCER (Origin), SANDTON MAIN TAXI RANK @ 5TH STREET (Destination) - GPCOJATA0329(1001KS1001KU00051458)FROM JOHANNESBURG PARK CENTRAL TAXI RANK, LEFT INTO TWIST STREET, RIGHT CLARENDON PLACE, PROCEED TO LOUIS BOTHA, LEFT HOUGHTON DRIVE, PROCEED TO JOE SLOVO DRIVE TURN INTO RIGHT 2ND STREET, LEFT INTO WEST STREET, PROCEED INTO CENTRAL STREET, RIGHT INTO KRUGER STREET, LEFT INTO ATHOL OAKLANDS, VIA BERNAM, LEFT INTO CORLETT DRIVE, RIGHT INTO RUDD, VIA ILLOVO, INTO RIVONIA ROAD, LEFT INTO WITKOPPEN, INTO CAMBRIDGE ROAD IN PETERVALE. BACK TO SANDTON MAIN TAXI RANK AT 5TH STREET AND BACK IN THE SAME ROUTE IN REVERSE.
- 7.1.1.8. ALEXANDRA MAIN TAXI RANK @ 15TH AVENUE (Origin), SANDTON MAIN TAXI RANK @ 5TH STREET (Destination) - GPCOJATA0331(1001KI1001KU00051436)FROM ALEXANDRA MAIN TAXI RANK @ 15TH AVENUE, TURN RIGHT INTO ROOSEVELDT, RIGHT INTO WATT STREET, INTO PAN AFRICA TAXI RANK, LEFT INTO 3RD STREET, TURN RIGHT INTO WATT STREET, LEFT INTO MAIN PRETORIA ROAD, TURN RIGHT ARKWRITE ROAD, PROCEED TO GRAYSTON DRIVE, TURN LEFT INTO KATHERINE STREET, TURN RIGHT INTO 5TH STREET TAXI RANK, LEFT INTO RIVONIA ROAD, TURN LEFT INTO WEST STREET, LEFT INTO GRAYSTON DRIVE, TURN RIGHT INTO 11TH AVENUE IN BENMORE, PROCEED INTO PARKMORE BUS TAXI TERMINALS, PROCEED TO PARKMORE GARDEN, TURN RIGHT INTO OLYMPIA AVENUE, PROCEED INTO CALORAIN DRIVE, TURN LEFT INTO BALLYCLARE DRIVE, RIGHT INTO RIVER CLUB SHOPPING CEBTRE, BACK INTO COLORANE DRIVE, LEFT INTO SUMMIT DRIVE, INTO BRYANSTON, TURN RIGHT INTO RIVERSIDE SHOPPING CENTRE, BACK INTO BRYNSTON DRIVE, INTO BRYNSTON SHOPPING CENTRE, BACK INTO BRYSTON DRIVE, INTO SUMMIT DIVE. INTO MORNING SIDE SHOPPING CENTRE, LEFT INTO RIVONIA ROAD VI AMORNING SIDE MANOR, INO RIVONIA BOULEVARD, BACK TO RIVONIA ROAD, LEFT INTO 12TH AVENUE, INTO PETERVALE SHOPPING CETRE, BACK INTO RIVONIA ROAD, LEFT INTO WITKOPEN ROAD, TURN RIGHT INTO PAULSHOF, BACK INTO WITKOPEN ROAD, TURN LEFT IN WILLIAM NICOL INOT MONTECASINO BOULEVARD, BACK IN WILLIAM NICOL DRIVE, VIA SLOWNS SHOPPING CENTER, BACK INTO WILLIAM NICOL, LEFT INTO KING FISHER STREET, PROCEED INTO DOUGLAS SHOPPING CENTRE, BACK INTO WILLIAM NICOL, LEFT INTO FOURWAY SHOPPING CENTRE, BACK INTO WILLIAM NICOL VIA FOURWAYS GARDEN VIA LONEHILL SHOPPING CENTRE, BACK INTO MAIN ROAD, LEFT INTO WITKOPEN, LEFT INTO SUNNINGHILL BUSINESS PARK, TURN BACK WITH NANYUKA STREET INTO BOWLING STREET INTO GALOR MANOR. INTO GALOR MANOR SHOPPING CENTRE, LEFT INTO KELVIN DRIVE. INTO WOODMEAD SHOPPING CENTRE, LEFT INTO MAIN PRETORIA ROAD, INTO GIBSON DRIVE, INTO BARKLEY SHOPPING CENTRE, INTO KELVIN SHOPPING CENTRE, BACK INTO MAIN PRETORIA, INTO WOODLANDS DRIVE, LEFT INTO BOWLING STREET, INTO KRAMERVILLE CBD AREA, INTO CATHRINE STREET, **RIGHT INTO 5TH STREET TAXI RANK**

RETURN WITH THE SAME ROUTE AS ABOVE IN REVERSE

JOHANNESBURG

Address to which representations must be submitted: The Secretary, Local Road Transportation Board, Private Bag X12, Johannesburg, 2000, and the respective applicant.

Adres waarheen vertoë gerig moet word: Die Sekretaris, Plaaslike Padvervoerraad, Privaat Sak X12, Johannesburg, 2000, en die betrokke applikant.

Full particulars in respect of each application are open to inspection at the Local Road Transportation Board's office.

Volle besonderhede ten opsigte van elke aansoek lê ter insae by die Plaaslike Padvervoerraad se kantoor.

GPGWR295

1) AOGPGP0122179 2) Mabidi Samuel Mongalo 59092655410833) 828 Moeketsi Ext. 1, KOKOSI LOCATION, 9 FOCHVILLE, 2515 5) 1 x 22 (Seating) 4) not available New OL Gazette Number: GPGWR295(NMBT) (03 Jul 2017) 6) 7.1.) Proposed List of Routes 7.1.1.) Scholar Transport 7.1.1.1. Fochville (Fochville) (Origin), Carletonville (Carletonville Rural) (Destination) -GPBRCEDUMONGALOMS(1204U91204UA00246361)The conveyance of Education service: National Route code: Board route code: Destination: To WESTFIELDS PRIMARY SCHOOL, DANIE THERON LAERSKOOL within MERAFONG CITY Municipality. Origin: From residential areas in FOCHVILLE in MERAFONG CITY Municipality. Description: The Education service is specifically for the conveyance of learners, students, pre-school children, and supervisors between places of residence (their) and Education, institutions. Time Tables: The schedules for this service is as follows: Departure times:06H00AM AND 07H15AM Return times: 14H30PM AND 15H30PM DETAILED ROUTE DESCRIPTION Starting from house no.13 Waterberry street at 06h00am, from Fochville to Carletonville to Westfields Primary School to Danie Theron Laerskool.Return the same route in reverse to residential area in and around FOCHVILLE areas in the afternoon, last drop off at homes until at 15h30pm. Service conditions imposed by the Gauteng Provincial Regulatory Entity: This operating license is subject to all relevant provisions of the National Land Transport Act 05 of 2009, the National Land Transport Regulations of 2009, the Regulations of Gauteng Public Transport Regulatory Entity of 2011, National Road Traffic Act 93 of 1996, Regulations in terms of the National Road Traffic Act, 1996 and all the by-laws relevant to the local authorities where the operator operates. 2. A valid certificate of fitness (COF) must be submitted to the Board on an annual basis, that is, one year from the date of issue. 3. The distinguishing mark issued with the operating licence must be displayed on the vehicle at all times in the manner prescribed. 4. The operator is also allowed to transport individuals or groups of passengers (Learners and educators) to and from their educational institution on unscheduled trips that are concerned exclusively with education-related activities. 5. The holder of this operating licence must have in their vehicle, at all times, a completed passenger list reflecting the name, contact person, contact number and address of each passenger. 6. The vehicle that was approved for the operations shall not be altered without the the Gauteng Provincial Regulatory Entity approval. 7. The authority and conditions contained herein may be reviewed at any time. NOTE: THESE CONDITIONS MUST BE DISPLAYED WITHIN THE VEHICLE AT ALL TIMES. 7.1.2.) Charter service 7.1.2.1. Pretoria (Origin), Pretoria (Destination) - GPBRCCHARTER02(1100HM1100HM00210425)THE CONVEYANCE OF : CHARTER TYPE SERVICES. NATIONAL ROUTE CODE: BOARD ROUTE CODE: GPBRCCHARTER02 DESTINATION: To points with a common destination within the boundaries of the Republic of South Africa and back to points within the province of Gauteng. ORIGIN: From points situated within the Province of Gauteng. DESCRIPTION: Trips must be between points situated within the Province of Gauteng to points with a common destination within the boundaries of the Republic of South Africa and transporting the same group back to the starting points within the Province of Gauteng. TIME-TABLE: Pre-arranged trips. SERVICE CONDITIONS IMPOSED BY GAUTENG PROVINCIAL REGULATORY ENTITY : 1. This operating license is subject to all relevant provisions of the National Land Transport Act 05 of 2009, the National Land Transport Regulations of 2009, the Regulations of Gauteng Public Transport Regulatory Entity of 2011, National Road Traffic Act 93 of 1996, Regulations in terms of the National Road Traffic Act, 1996 and all the by-laws relevant to the local authority within the applicant's area of operation. 2. A valid certificate of fitness (COF) must be submitted to the Gauteng Provincial Regulatory Entity on an annual basis, that is, one year from the date of issue. 3. The vehicle that was approved for the operations shall not be altered without the approval of the Gauteng Provincial Regulatory Entity. 4. The distinguishing mark issued with the operating licence must be displayed on the vehicle at all times in the manner prescribed. 5. This service is for the conveyance of groups of passengers on pre-arranged trips including special events with a chauffer driven vehicle. 6. A "special event" means a cultural, marriage, funerals, religious, sporting (supporters or participants), recreational event, or any entertainment, conference, exhibition or show, which is to occur or be held on a specific day or a number of 1

specific consecutive days at a predetermined venue or venues.

7. The vehicle must be marked in the prescribed manner.

8. In the case of a long distance service the holder must keep in the vehicle a complete passenger list as prescribed,

namely, name of passenger, contact person, contact number and address.

The authority and conditions contained herein may be reviewed at any time.
 NOTE: THESE CONDITIONS MUST BE DISPLAYED WITHIN THE VEHICLE AT ALL TIMES.

1) AOGPGP0122180 2) Mabidi Samuel Mongalo 5909265541083) 828 Moeketsi Ext. 1, KOKOSI LOCATION, 2 FOCHVILLE, 2515 4) not available New OL 5) 1 x 22 (Seating) 6) Gazette Number: GPGWR295(NMBT) (03 Jul 2017) 7.1.) Proposed List of Routes

7.1.1.) Scholar Transport

7.1.1.1. Fochville (Fochville) (Origin), Carletonville (Carletonville Rural) (Destination) -

GPBRCEDUMONGALOMS(1204U91204UA00246361)The conveyance of Education service: National Route code:

Board route code:

Destination: To WESTFIELDS PRIMARY SCHOOL, DANIE THERON LAERSKOOL within MERAFONG CITY Municipality.

Origin: From residential areas in FOCHVILLE in MERAFONG CITY Municipality.

Description: The Education service is specifically for the conveyance of learners, students, pre-school children, and supervisors between places of residence (their) and Education, institutions.

Time Tables: The schedules for this service is as follows:

Departure times:06H00AM AND 07H15AM

Return times: 14H30PM AND 15H30PM DETAILED ROUTE DESCRIPTION

Starting from house no.13 Waterberry street at 06h00am, from Fochville to Carletonville to Westfields Primary School to Danie Theron Laerskool.Return the same route in reverse to residential area in and around FOCHVILLE areas in the afternoon, last drop off at homes until at 15h30pm.

Service conditions imposed by the Gauteng Provincial Regulatory Entity:

This operating license is subject to all relevant provisions of the National Land Transport Act 05 of 2009, the National Land Transport Regulations of 2009, the Regulations of Gauteng Public Transport Regulatory Entity of 2011, National Road Traffic Act 93 of 1996, Regulations in terms of the National Road Traffic Act, 1996 and all the by-laws relevant to the local authorities where the operator operates.

2. A valid certificate of fitness (COF) must be submitted to the Board on an annual basis, that is, one year from the date of issue.

3. The distinguishing mark issued with the operating licence must be displayed on the vehicle at all times in the manner prescribed.

4. The operator is also allowed to transport individuals or groups of passengers (Learners and educators) to and from their educational institution on unscheduled trips that are concerned exclusively with education-related activities.

5. The holder of this operating licence must have in their vehicle, at all times, a completed passenger list reflecting the name, contact person, contact number and address of each passenger.

6. The vehicle that was approved for the operations shall not be altered without the the Gauteng Provincial Regulatory Entity approval.

7. The authority and conditions contained herein may be reviewed at any time.

NOTE: THESE CONDITIONS MUST BE DISPLAYED WITHIN THE VEHICLE AT ALL TIMES.

7.1.2.) Charter service

7.1.2.1. Pretoria (Origin), Pretoria (Destination) - GPBRCCHARTER02(1100HM1100HM00210425)THE CONVEYANCE OF : CHARTER TYPE SERVICES.

NATIONAL ROUTE CODE:

BOARD ROUTE CODE: GPBRCCHARTER02

DESTINATION: To points with a common destination within the boundaries of the Republic of South Africa and back to points within the province of Gauteng.

ORIGIN: From points situated within the Province of Gauteng.

DESCRIPTION: Trips must be between points situated within the Province of Gauteng to points with a common destination within the boundaries of the Republic of South Africa and transporting the same group back to the starting points within the Province of Gauteng.

TIME-TABLE: Pre-arranged trips.

SERVICE CONDITIONS IMPOSED BY GAUTENG PROVINCIAL REGULATORY ENTITY :

1. This operating license is subject to all relevant provisions of the National Land Transport Act 05 of 2009, the National Land Transport Regulations of 2009, the Regulations of Gauteng Public Transport Regulatory Entity of 2011, National Road Traffic Act 93 of 1996, Regulations in terms of the National Road Traffic Act, 1996 and all the by-laws relevant to the local authority within the applicant's area of operation.

2. A valid certificate of fitness (COF) must be submitted to the Gauteng Provincial Regulatory Entity on an annual basis,

that is, one year from the date of issue.

3. The vehicle that was approved for the operations shall not be altered without the approval of the Gauteng Provincial Regulatory Entity.

4. The distinguishing mark issued with the operating licence must be displayed on the vehicle at all times in the manner prescribed.

5. This service is for the conveyance of groups of passengers on pre-arranged trips including special events with a chauffer driven vehicle.

6. A "special event" means a cultural, marriage, funerals, religious, sporting (supporters or participants), recreational event, or any entertainment, conference, exhibition or show, which is to occur or be held on a specific day or a number of specific consecutive days at a predetermined venue or venues.

7. The vehicle must be marked in the prescribed manner.

8. In the case of a long distance service the holder must keep in the vehicle a complete passenger list as prescribed, namely, name of passenger, contact person, contact number and address.

9. The authority and conditions contained herein may be reviewed at any time.

NOTE: THESE CONDITIONS MUST BE DISPLAYED WITHIN THE VEHICLE AT ALL TIMES.

1) AOGPGP0122180 2) ZEN	NZILE PAPA 6003155301086 3	3) 565 1ST AVENUE	E, WEDELA,	CARLTONVILLE, 24	499
4) not available New C 6)		5) 1 x 13 (Seating) Gazette Number:	GPGWR295(NMBT) (03 Jul 2017	7)

7.1.) Proposed List of Routes

7.1.1.) Scholar Transport

7.1.1.1. Fochville (Fochville) (Origin), Carletonville (Carletonville Rural) (Destination) -

GPBRCEDUMONGALOMS(1204U91204UA00246361)The conveyance of Education service:

National Route code: Board route code:

Destination: To WESTFIELDS PRIMARY SCHOOL, DANIE THERON LAERSKOOL within MERAFONG CITY Municipality.

Origin: From residential areas in FOCHVILLE in MERAFONG CITY Municipality.

Description: The Education service is specifically for the conveyance of learners, students, pre-school children, and supervisors between places of residence (their) and Education, institutions.

Time Tables: The schedules for this service is as follows:

Departure times:06H00AM AND 07H15AM

Return times: 14H30PM AND 15H30PM

DETAILED ROUTE DESCRIPTION

Starting from house no.13 Waterberry street at 06h00am, from Fochville to Carletonville to Westfields Primary School to Danie Theron Laerskool.Return the same route in reverse to residential area in and around FOCHVILLE areas in the afternoon, last drop off at homes until at 15h30pm.

Service conditions imposed by the Gauteng Provincial Regulatory Entity:

This operating license is subject to all relevant provisions of the National Land Transport Act 05 of 2009, the National Land Transport Regulations of 2009, the Regulations of Gauteng Public Transport Regulatory Entity of 2011, National Road Traffic Act 93 of 1996, Regulations in terms of the National Road Traffic Act, 1996 and all the by-laws relevant to the local authorities where the operator operates.

2. A valid certificate of fitness (COF) must be submitted to the Board on an annual basis, that is, one year from the date of issue.

3. The distinguishing mark issued with the operating licence must be displayed on the vehicle at all times in the manner prescribed.

4. The operator is also allowed to transport individuals or groups of passengers (Learners and educators) to and from their educational institution on unscheduled trips that are concerned exclusively with education-related activities.

5. The holder of this operating licence must have in their vehicle, at all times, a completed passenger list reflecting the name, contact person, contact number and address of each passenger.

6. The vehicle that was approved for the operations shall not be altered without the the Gauteng Provincial Regulatory Entity approval.

7. The authority and conditions contained herein may be reviewed at any time.

NOTE: THESE CONDITIONS MUST BE DISPLAYED WITHIN THE VEHICLE AT ALL TIMES.

7.1.2.) Charter service

7.1.2.1. Pretoria (Origin), Pretoria (Destination) - GPBRCCHARTER02(1100HM1100HM00210425)THE CONVEYANCE OF : CHARTER TYPE SERVICES.

NATIONAL ROUTE CODE:

BOARD ROUTE CODE: GPBRCCHARTER02

DESTINATION: To points with a common destination within the boundaries of the Republic of South Africa and back to points within the province of Gauteng.

ORIGIN: From points situated within the Province of Gauteng.

DESCRIPTION: Trips must be between points situated within the Province of Gauteng to points with a common

destination within the boundaries of the Republic of South Africa and transporting the same group back to the starting points within the Province of Gauteng.

TIME-TABLE: Pre-arranged trips.

SERVICE CONDITIONS IMPOSED BY GAUTENG PROVINCIAL REGULATORY ENTITY :

1. This operating license is subject to all relevant provisions of the National Land Transport Act 05 of 2009, the National Land Transport Regulations of 2009, the Regulations of Gauteng Public Transport Regulatory Entity of 2011, National Road Traffic Act 93 of 1996, Regulations in terms of the National Road Traffic Act, 1996 and all the by-laws relevant to the local authority within the applicant's area of operation.

2. A valid certificate of fitness (COF) must be submitted to the Gauteng Provincial Regulatory Entity on an annual basis, that is, one year from the date of issue.

3. The vehicle that was approved for the operations shall not be altered without the approval of the Gauteng Provincial Regulatory Entity.

4. The distinguishing mark issued with the operating licence must be displayed on the vehicle at all times in the manner prescribed.

5. This service is for the conveyance of groups of passengers on pre-arranged trips including special events with a chauffer driven vehicle.

6. A "special event" means a cultural, marriage, funerals, religious, sporting (supporters or participants), recreational event, or any entertainment, conference, exhibition or show, which is to occur or be held on a specific day or a number of specific consecutive days at a predetermined venue or venues.

3) 1933 SOMPANE ROAD, KHUTSONG,

Gazette Number: GPGWR295(NMBT) (03 Jul 2017)

CARLTONVILLE, 2499

5) 1 x 9 (Seating)

7. The vehicle must be marked in the prescribed manner.

8. In the case of a long distance service the holder must keep in the vehicle a complete passenger list as prescribed,

namely, name of passenger, contact person, contact number and address.

9. The authority and conditions contained herein may be reviewed at any time.

NOTE: THESE CONDITIONS MUST BE DISPLAYED WITHIN THE VEHICLE AT ALL TIMES.

AOGPGP0122180 2) SELLO SHADRACK MONOTO
 4 5909225379087
 4) not available New OL

6)

7.1.) Proposed List of Routes

7.1.1.) Scholar Transport

7.1.1.1. Khutsong (Carletonville) (Origin), Carletonville (Carletonville Rural) (Destination) -

GPBRCEDUMONOTOSS(1204UK1204UA00246344)The conveyance of Education service:

National Route code:

Board route code:

Destination: To DANIE THERON LAERSKOOL, CARLETON JONES HIGH SCHOOL within MERAFONG City Municipality.

Origin: From residential areas in KHUTSONG in MERAFONG city Municipality.

Description: The Education service is specifically for the conveyance of learners, students, pre-school children, and supervisors between places of residence (their) and Education, institutions.

Time Tables: The schedules for this service is as follows:

Departure times:06:00AM AND 07:15AM

Return times:14:30PM AND 15:30PM

Detailed Route Description

Starting from 06h00 at Xhosa Section,Skopus Section,Batswaneng Section Ext5 to Westfields Primary School,Danie Theron,Jong Spem Primary.Return the same route in reverse to residential area in and around KHUTSONG areas in the afternoon, last drop off at homes until at 15h30pm.

Service conditions imposed by the Gauteng Provincial Regulatory Entity:

This operating license is subject to all relevant provisions of the National Land Transport Act 05 of 2009, the National Land Transport Regulations of 2009, the Regulations of Gauteng Public Transport Regulatory Entity of 2011, National Road Traffic Act 93 of 1996, Regulations in terms of the National Road Traffic Act, 1996 and all the by-laws relevant to the local authorities where the operator operates.

2. A valid certificate of fitness (COF) must be submitted to the Board on an annual basis, that is, one year from the date of issue.

3. The distinguishing mark issued with the operating licence must be displayed on the vehicle at all times in the manner prescribed.

4. The operator is also allowed to transport individuals or groups of passengers (Learners and educators) to and from their educational institution on unscheduled trips that are concerned exclusively with education-related activities.

5. The holder of this operating licence must have in their vehicle, at all times, a completed passenger list reflecting the name, contact person, contact number and address of each passenger.

6. The vehicle that was approved for the operations shall not be altered without the the Gauteng Provincial Regulatory Entity approval.

7. The authority and conditions contained herein may be reviewed at any time.

NOTE: THESE CONDITIONS MUST BE DISPLAYED WITHIN THE VEHICLE AT ALL TIMES.

7.1.2.) Charter service

7.1.2.1. Pretoria (Origin), Pretoria (Destination) - GPBRCCHARTER02(1100HM1100HM00210425)THE CONVEYANCE OF : CHARTER TYPE SERVICES.

NATIONAL ROUTE CODE:

BOARD ROUTE CODE:GPBRCCHARTER02

DESTINATION: To points with a common destination within the boundaries of the Republic of South Africa and back to points within the province of Gauteng.

ORIGIN: From points situated within the Province of Gauteng.

DESCRIPTION: Trips must be between points situated within the Province of Gauteng to points with a common destination within the boundaries of the Republic of South Africa and transporting the same group back to the starting points within the Province of Gauteng.

TIME-TABLE: Pre-arranged trips.

SERVICE CONDITIONS IMPOSED BY GAUTENG PROVINCIAL REGULATORY ENTITY :

1. This operating license is subject to all relevant provisions of the National Land Transport Act 05 of 2009, the National Land Transport Regulations of 2009, the Regulations of Gauteng Public Transport Regulatory Entity of 2011, National Road Traffic Act 93 of 1996, Regulations in terms of the National Road Traffic Act, 1996 and all the by-laws relevant to the local authority within the applicant's area of operation.

2. A valid certificate of fitness (COF) must be submitted to the Gauteng Provincial Regulatory Entity on an annual basis, that is, one year from the date of issue.

3. The vehicle that was approved for the operations shall not be altered without the approval of the Gauteng Provincial Regulatory Entity.

4. The distinguishing mark issued with the operating licence must be displayed on the vehicle at all times in the manner prescribed.

5. This service is for the conveyance of groups of passengers on pre-arranged trips including special events with a chauffer driven vehicle.

6. A "special event" means a cultural, marriage, funerals, religious, sporting (supporters or participants), recreational event, or any entertainment, conference, exhibition or show, which is to occur or be held on a specific day or a number of specific consecutive days at a predetermined venue or venues.

7. The vehicle must be marked in the prescribed manner.

8. In the case of a long distance service the holder must keep in the vehicle a complete passenger list as prescribed, namely, name of passenger, contact person, contact number and address.

9. The authority and conditions contained herein may be reviewed at any time.

NOTE: THESE CONDITIONS MUST BE DISPLAYED WITHIN THE VEHICLE AT ALL TIMES.

1) AOGPGP0122181 2) REBECCA MANKWE MOKELE 3) 1679 EXT 2, KOKOSI LOC, FOCHVILLE, 2515 0 8310180793080 4) not available New OL 6) 5) 1 x 13 (Seating) Gazette Number: GPGWR295(NMBT) (03 Jul 2017)

7.1.) Proposed List of Routes

7.1.1.) Scholar Transport

7.1.1.1. Kokosi (Fochville) (Origin), Fochville (Fochville) (Destination) - GPBRCEDUMOKELERM(1203CW1204U900248253)The conveyance of Education service:

National Route code: Board route code:

Destination: To CARLETON JONES HIGH SCHOOL AND GOUDWESWSKOOL/SCHOOL within Merafong City Municipality.

Origin: From residential areas in KOKOSI in Merafong City Municipality.

Description: The Education service is specifically for the conveyance of learners, students, pre-school children, and supervisors between places of residence (their) and Education, institutions.

Time Tables: The schedules for this service is as follows:

Departure times:06h00am and 07h30am

Return times:13h00pm and 13h30pm

ROUTE DESCRIPTION

Starting from house no.1679 ext2 Kokosi to GOUDWESWSKOOL/SCHOOL and CARLETON JONES HIGH SCHOOL.Return the same route in reverse to residential area in and around KOKOSI areas in the afternoon, last drop off at homes until at 15h30pm.

Service conditions imposed by the Gauteng Provincial Regulatory Entity:

This operating license is subject to all relevant provisions of the National Land Transport Act 05 of 2009, the National Land Transport Regulations of 2009, the Regulations of Gauteng Public Transport Regulatory Entity of 2011, National Road Traffic Act 93 of 1996, Regulations in terms of the National Road Traffic Act, 1996 and all the by-laws relevant to the local authorities where the operator operates.

2. A valid certificate of fitness (COF) must be submitted to the Board on an annual basis, that is, one year from the date of issue.

3. The distinguishing mark issued with the operating licence must be displayed on the vehicle at all times in the manner prescribed.

4. The operator is also allowed to transport individuals or groups of passengers (Learners and educators) to and from their educational institution on unscheduled trips that are concerned exclusively with education-related activities.5. The holder of this operating licence must have in their vehicle, at all times, a completed passenger list reflecting the

and address of each passenger.

6. The vehicle that was approved for the operations shall not be altered without the the Gauteng Provincial Regulatory Entity approval.

7. The authority and conditions contained herein may be reviewed at any time.

NOTE: THESE CONDITIONS MUST BE DISPLAYED WITHIN THE VEHICLE AT ALL TIMES.

7.1.2.) Charter service

7.1.2.1. Pretoria (Origin), Pretoria (Destination) - GPBRCCHARTER02(1100HM1100HM00210425)THE CONVEYANCE OF : CHARTER TYPE SERVICES.

NATIONAL ROUTE CODE:

BOARD ROUTE CODE: GPBRCCHARTER02

DESTINATION: To points with a common destination within the boundaries of the Republic of South Africa and back to points within the province of Gauteng.

ORIGIN: From points situated within the Province of Gauteng.

DESCRIPTION: Trips must be between points situated within the Province of Gauteng to points with a common destination within the boundaries of the Republic of South Africa and transporting the same group back to the starting points within the Province of Gauteng.

TIME-TABLE: Pre-arranged trips.

SERVICE CONDITIONS IMPOSED BY GAUTENG PROVINCIAL REGULATORY ENTITY :

1. This operating license is subject to all relevant provisions of the National Land Transport Act 05 of 2009, the National Land Transport Regulations of 2009, the Regulations of Gauteng Public Transport Regulatory Entity of 2011, National Road Traffic Act 93 of 1996, Regulations in terms of the National Road Traffic Act, 1996 and all the by-laws relevant to the local authority within the applicant's area of operation.

2. A valid certificate of fitness (COF) must be submitted to the Gauteng Provincial Regulatory Entity on an annual basis, that is, one year from the date of issue.

3. The vehicle that was approved for the operations shall not be altered without the approval of the Gauteng Provincial Regulatory Entity.

4. The distinguishing mark issued with the operating licence must be displayed on the vehicle at all times in the manner prescribed.

5. This service is for the conveyance of groups of passengers on pre-arranged trips including special events with a chauffer driven vehicle.

6. A "special event" means a cultural, marriage, funerals, religious, sporting (supporters or participants), recreational event, or any entertainment, conference, exhibition or show, which is to occur or be held on a specific day or a number of specific consecutive days at a predetermined venue or venues.

3) 20 CATLIN STREET, CHRISTAL COURT.

Gazette Number: GPGWR295(NMBT) (03 Jul 2017)

GERMISTON, GERMISTON, 1401

5) 1 x 22 (Seating)

7. The vehicle must be marked in the prescribed manner.

8. In the case of a long distance service the holder must keep in the vehicle a complete passenger list as prescribed, namely, name of passenger, contact person, contact number and address.

9. The authority and conditions contained herein may be reviewed at any time.

NOTE: THESE CONDITIONS MUST BE DISPLAYED WITHIN THE VEHICLE AT ALL TIMES.

1) AOGPGP0122188 2) MMUTLANA PETER MASEHELA 5 7901295905089

4) not available New OL

4) TIOL availat

6)

7.1.) Proposed List of Routes

7.1.1.) Charter service

7.1.1.1. Pretoria (Origin), Pretoria (Destination) - GPBRCCHARTER02(1100HM1100HM00210425)THE CONVEYANCE OF : CHARTER TYPE SERVICES.

NATIONAL ROUTE CODE:

BOARD ROUTE CODE: GPBRCCHARTER02

DESTINATION: To points with a common destination within the boundaries of the Republic of South Africa and back to points within the province of Gauteng.

ORIGIN: From points situated within the Province of Gauteng.

DESCRIPTION: Trips must be between points situated within the Province of Gauteng to points with a common destination within the boundaries of the Republic of South Africa and transporting the same group back to the starting points within the Province of Gauteng.

TIME-TABLE: Pre-arranged trips.

SERVICE CONDITIONS IMPOSED BY GAUTENG PROVINCIAL REGULATORY ENTITY :

1. This operating license is subject to all relevant provisions of the National Land Transport Act 05 of 2009, the National Land Transport Regulations of 2009, the Regulations of Gauteng Public Transport Regulatory Entity of 2011, National Road Traffic Act 93 of 1996, Regulations in terms of the National Road Traffic Act, 1996 and all the by-laws relevant to the local authority within the applicant's area of operation.

2. A valid certificate of fitness (COF) must be submitted to the Gauteng Provincial Regulatory Entity on an annual basis, that is, one year from the date of issue.

3. The vehicle that was approved for the operations shall not be altered without the approval of the Gauteng Provincial Regulatory Entity.

4. The distinguishing mark issued with the operating licence must be displayed on the vehicle at all times in the manner prescribed.

5. This service is for the conveyance of groups of passengers on pre-arranged trips including special events with a chauffer driven vehicle.

6. A "special event" means a cultural, marriage, funerals, religious, sporting (supporters or participants), recreational event, or any entertainment, conference, exhibition or show, which is to occur or be held on a specific day or a number of specific consecutive days at a predetermined venue or venues.

7. The vehicle must be marked in the prescribed manner.

8. In the case of a long distance service the holder must keep in the vehicle a complete passenger list as prescribed, namely, name of passenger, contact person, contact number and address.

The authority and conditions contained herein may be reviewed at any time.

NOTE: THESE CONDITIONS MUST BE DISPLAYED WITHIN THE VEHICLE AT ALL TIMES.

1) AOGPGP012218	3 2) MMUTLANA PETER MASEHELA	,	EET, CHRISTAL COURT,
7	7901295905089		GERMISTON, 1401
 4) not available 6) 	New OL	5) 1 x 15 (Seating) Gazette Number:	GPGWR295(NMBT) (03 Jul 2017)

- 7.1.) Proposed List of Routes
- 7.1.1.) Charter service

7.1.1.) Tuck-Tuck

- 7.1.1.1. Pretoria (Origin), Pretoria (Destination) GPBRCCHARTER02(1100HM1100HM00210425)THE CONVEYANCE OF : CHARTER TYPE SERVICES.
 - NATIONAL ROUTE CODE:

BOARD ROUTE CODE: GPBRCCHARTER02

DESTINATION: To points with a common destination within the boundaries of the Republic of South Africa and back to points within the province of Gauteng.

ORIGIN: From points situated within the Province of Gauteng.

DESCRIPTION: Trips must be between points situated within the Province of Gauteng to points with a common destination within the boundaries of the Republic of South Africa and transporting the same group back to the starting points within the Province of Gauteng. TIME-TABLE: Pre-arranged trips.

SERVICE CONDITIONS IMPOSED BY GAUTENG PROVINCIAL REGULATORY ENTITY :

1. This operating license is subject to all relevant provisions of the National Land Transport Act 05 of 2009, the National Land Transport Regulations of 2009, the Regulations of Gauteng Public Transport Regulatory Entity of 2011, National Road Traffic Act 93 of 1996, Regulations in terms of the National Road Traffic Act, 1996 and all the by-laws relevant to the local authority within the applicant's area of operation.

2. A valid certificate of fitness (COF) must be submitted to the Gauteng Provincial Regulatory Entity on an annual basis, that is, one year from the date of issue.

3. The vehicle that was approved for the operations shall not be altered without the approval of the Gauteng Provincial Regulatory Entity.

4. The distinguishing mark issued with the operating licence must be displayed on the vehicle at all times in the manner prescribed.

5. This service is for the conveyance of groups of passengers on pre-arranged trips including special events with a chauffer driven vehicle.

6. A "special event" means a cultural, marriage, funerals, religious, sporting (supporters or participants), recreational event, or any entertainment, conference, exhibition or show, which is to occur or be held on a specific day or a number of specific consecutive days at a predetermined venue or venues.

7. The vehicle must be marked in the prescribed manner.

8. In the case of a long distance service the holder must keep in the vehicle a complete passenger list as prescribed, namely, name of passenger, contact person, contact number and address.

9. The authority and conditions contained herein may be reviewed at any time.

NOTE: THESE CONDITIONS MUST BE DISPLAYED WITHIN THE VEHICLE AT ALL TIMES.

1) AOGPGP0122204 2	2) EBFAM TRADING EBFAM TRADING 2008/105162/23	3) 29 ELM ANENU	IE, EXT 2, LENASIA, 1827
 4) not available 6) 	New OL	5) 1 x 3 (Seating) Gazette Number:	GPGWR295(NMBT) (03 Jul 2017)
7.1.) Proposed List of	of Routes		

7.1.1.1. Lenasia (Doornkop / Soweto) (Origin), Lenasia (Doornkop / Soweto) (Destination) -

GPBRCTUKEBFAM(12058612058600252503)The conveyance of: Tuk Tuk service:

National Route code:

Board route code:

Destination: The operator shall be entitled to operate as a feeder service only within the boundaries of Nirvana Drive, Rose Avenue, Hummingbird Ave, Bangalore drive, and Protea Ave. All based within a 5km radius. and shall not be entitled to operate on scheduled mini-bus taxi route and bus routes within the area.

Origin: The operator shall commence his/her journey from LENANSIA in City of Johannesburg Metropolitan area. Description: Tuk-Tuk service means a public passenger road transport service provided in an urban area describing the destinations.

Time Tables: This is an unscheduled on demand.

Service conditions imposed by the GPRE:

1. This operating license is subject to all relevant provisions of the National Land Transport Act 05 of 2009, the National Land Transport Regulations of 2009, the Regulations of Gauteng Public Transport Regulatory Entity of 2011, National Road Traffic Act 93 of 1996, Regulations in terms of the National Road Traffic Act, 1996 and all the by-laws relevant to the local authorities where the operator operates.

2. A valid certificate of fitness (COF) must be submitted to the Gauteng Provincial Regulatory Entity Such a certificate shall be re-evaluated annually.

3. The permit holder shall have public passenger liability insurance in such amounts as determined by Gauteng Provincial Regulatory Entity, which shall be valid for the duration of the period of the operating licence and which shall be available in the vehicle for inspection at all times.

4. The distinguishing mark issued with the operating licence must be displayed on the vehicle at all times in the manner prescribed

5. The driver of the vehicle must be in possession of a valid Professional Driving Permit (PrDP).

6. A predetermined tariff per distance & waiting time per route which is advertised at Johannesburg as approved by Gauteng Provincial Regulatory Entity will be charged. The tariff shall also be displayed in the vehicle.

7. The vehicle must be marked in the prescribed manner.

8. The vehicle that was approved for the operations may not be altered without board's approval

9. The authority and conditions contained herein may be reviewed at any time.

1) AOGPGP0122204	2) EBFAM TRADING EBFAM TRADING	3) 29 ELM ANENU	E, EXT 2, LENASIA, 1827
6	2008/105162/23		
not available	New OL	5) 1 x 3 (Seating)	
6)		Gazette Number:	GPGWR295(NMBT) (03 Jul 2017)

7.1.) Proposed List of Routes

7.1.1.) Tuck-Tuck

7.1.1.1. Lenasia (Doornkop / Soweto) (Origin), Lenasia (Doornkop / Soweto) (Destination) -

GPBRCTUKEBFAM(12058612058600252503)The conveyance of: Tuk Tuk service:

National Route code:

Board route code:

Destination: The operator shall be entitled to operate as a feeder service only within the boundaries of Nirvana Drive. Rose Avenue, Hummingbird Ave, Bangalore drive, and Protea Ave. All based within a 5km radius. and shall not be entitled to operate on scheduled mini-bus taxi route and bus routes within the area.

Origin: The operator shall commence his/her journey from LENANSIA in City of Johannesburg Metropolitan area. Description: Tuk-Tuk service means a public passenger road transport service provided in an urban area describing the destinations.

Time Tables: This is an unscheduled on demand. Service conditions imposed by the GPRE:

1. This operating license is subject to all relevant provisions of the National Land Transport Act 05 of 2009, the National Land Transport Regulations of 2009, the Regulations of Gauteng Public Transport Regulatory Entity of 2011, National Road Traffic Act 93 of 1996, Regulations in terms of the National Road Traffic Act, 1996 and all the by-laws relevant to the local authorities where the operator operates.

2. A valid certificate of fitness (COF) must be submitted to the Gauteng Provincial Regulatory Entity Such a certificate shall be re-evaluated annually.

3. The permit holder shall have public passenger liability insurance in such amounts as determined by Gauteng Provincial Regulatory Entity, which shall be valid for the duration of the period of the operating licence and which shall be available in the vehicle for inspection at all times.

4. The distinguishing mark issued with the operating licence must be displayed on the vehicle at all times in the manner prescribed.

5. The driver of the vehicle must be in possession of a valid Professional Driving Permit (PrDP).

6. A predetermined tariff per distance & waiting time per route which is advertised at Johannesburg as approved by Gauteng Provincial Regulatory Entity will be charged. The tariff shall also be displayed in the vehicle.

- 7. The vehicle must be marked in the prescribed manner.
- The vehicle that was approved for the operations may not be altered without board's approval
 The authority and conditions contained herein may be reviewed at any time.

1) AOGI 9	PGP0122204	1 2) EBFAM TRA 2008/105162		3) 29 ELM ANENU	JE, EXT 2, LENASIA, 1827	
4) not av	/ailable	New OL		5) 1 x 3 (Seating)		
6)				Gazette Number:	GPGWR295(NMBT) (03 Jul 2017)	
,	posed List c Tuck-Tuck	of Routes				
,	Lenasia (Do GPBRCTUk National Ro Board route	KEBFAM(120586 ute code: code:) (Origin), Lenasia (Doornk 12058600252503)The con all be entitled to operate a:	veyance of: Tuk Tuk		
	Rose Avenue entitled to op Origin: The	ie, Hummingbird perate on schedu operator shall con Tuk-Tuk service	Ave, Bangalore drive, and iled mini-bus taxi route and mmence his/her journey fro	Protea Ave. All base d bus routes within th om LENANSIA in Cit	ed within a 5km radius. and shall not be	ıe
	Time Tables	s: This is an unso	cheduled on demand.			
	Service con	ditions imposed b	by the GPRE:	sions of the National I	Land Transport Act 05 of 2009, the Nation	al
	Road Traffic	Act 93 of 1996,			nsport Regulatory Entity of 2011, National fic Act, 1996 and all the by-laws relevant to	
		ertificate of fitness evaluated annuall		I to the Gauteng Prov	vincial Regulatory Entity Such a certificate	
	3. The perm Regulatory I	it holder shall ha	ve public passenger liabilit		amounts as determined by Gauteng Provir perating licence and which shall be availab	
				ence must be display	red on the vehicle at all times in the manne	er
	6. A predete Gauteng Pro	ermined tariff per ovincial Regulato	nust be in possession of a s distance & waiting time pe ry Entity will be charged. T ed in the prescribed manne	r route which is adve he tariff shall also be	ertised at Johannesburg as approved by	
	8. The vehic	le that was appro	oved for the operations ma ns contained herein may b	y not be altered with		
1) AOGI 6	PGP0122205	5 2) EBFAM TRA 2008/105162		3) 29 ELM ANENU	JE, EXT 2, LENASIA, 1827	
4) not av	/ailable	New OL		5) 1 x 3 (Seating)		
6)				Gazette Number:	GPGWR295(NMBT) (03 Jul 2017)	
7.1.) Pro	posed List c	of Routes				
7.1.1.)	Tuck-Tuck					
7.1.1.1.) (Origin), Lenasia (Doornk 12058600252503)The con			
	National Ro Board route	ute code:	,			
	Rose Avenu	ie, Hummingbird		Protea Ave. All base	ly within the boundaries of Nirvana Drive, ed within a 5km radius. and shall not be e area.	
	Origin: The	operator shall co Tuk-Tuk service	mmence his/her journey fr	om LENANSIA in Cit	y of Johannesburg Metropolitan area. ice provided in an urban area describing th	ıe
					9	

Time Tables: This is an unscheduled on demand.

Service conditions imposed by the GPRE:

1. This operating license is subject to all relevant provisions of the National Land Transport Act 05 of 2009, the National Land Transport Regulations of 2009, the Regulations of Gauteng Public Transport Regulatory Entity of 2011, National Road Traffic Act 93 of 1996, Regulations in terms of the National Road Traffic Act, 1996 and all the by-laws relevant to the local authorities where the operator operates.

2. A valid certificate of fitness (COF) must be submitted to the Gauteng Provincial Regulatory Entity Such a certificate shall be re-evaluated annually.

3. The permit holder shall have public passenger liability insurance in such amounts as determined by Gauteng Provincial Regulatory Entity, which shall be valid for the duration of the period of the operating licence and which shall be available in the vehicle for inspection at all times.

4. The distinguishing mark issued with the operating licence must be displayed on the vehicle at all times in the manner prescribed.

5. The driver of the vehicle must be in possession of a valid Professional Driving Permit (PrDP).

- 6. A predetermined tariff per distance & waiting time per route which is advertised at Johannesburg as approved by Gauteng Provincial Regulatory Entity will be charged. The tariff shall also be displayed in the vehicle.
- 7. The vehicle must be marked in the prescribed manner.
- 8. The vehicle that was approved for the operations may not be altered without board's approval

9. The authority and conditions contained herein may be reviewed at any time.

 AOGPGP012209 4 not available 6) 	94 2) HOLDINGS RISHONGILE HOWARD HOLDINGS(PTY)LTD 2014/005897/07 New OL	 3) 06 THWANE STREET, KALAFONG HEIGHTS, PRETORIA, 0008 5) 1 x 69 (Seating) Gazette Number: GPGWR295(NMBT) (03 Jul 2017)
7.1.) Proposed List 7.1.1.) Charter serv		
 7.1.1.1. Pretoria (C CHARTER NATIONAL BOARD R DESTINAT points with ORIGIN: F DESCRIPT destination points with TIME-TAB SERVICE 1. This ope Land Trans Road Traff the local at 2. A valid that is, one 3. The vef Regulatory 4. The dist prescribed 5. This sen chauffer dr 6. A "speci event, or a specific co 7. The veh 8. In the ca namely, na 9. The autt NOTE: TH 	Drigin), Pretoria (Destination) - GPBRCCHAR R TYPE SERVICES. L ROUTE CODE: OUTE CODE:GPBRCCHARTER02 TION: To points with a common destination we in the province of Gauteng. From points situated within the Province of Ga TION: Trips must be between points situated within the boundaries of the Republic of Sou in the Province of Gauteng. CONDITIONS IMPOSED BY GAUTENG PRI erating license is subject to all relevant provis sport Regulations of 2009, the Regulations of fic Act 93 of 1996, Regulations in terms of the uthority within the applicant's area of operatic certificate of fitness (COF) must be submitted by evar from the date of issue. hicle that was approved for the operating lice l. vice is for the conveyance of groups of passe riven vehicle. ial event" means a cultural, marriage, funeral any entertainment, conference, exhibition or s insecutive days at a predetermined venue or icle must be marked in the prescribed manne ase of a long distance service the holder must ame of passenger, contact person, contact nu hority and conditions Contained herein may b HESE CONDITIONS MUST BE DISPLAYED	within the Province of Gauteng to points with a common th Africa and transporting the same group back to the starting DVINCIAL REGULATORY ENTITY : ions of the National Land Transport Act 05 of 2009, the National Gauteng Public Transport Regulatory Entity of 2011, National National Road Traffic Act, 1996 and all the by-laws relevant to n. I to the Gauteng Provincial Regulatory Entity on an annual basis, all not be altered without the approval of the Gauteng Provincial ence must be displayed on the vehicle at all times in the manner engers on pre-arranged trips including special events with a s, religious, sporting (supporters or participants), recreational now, which is to occur or be held on a specific day or a number of venues. r. t keep in the vehicle a complete passenger list as prescribed, mber and address. e reviewed at any time.
7.1.2.) Bus-type-se	ervice	
GPBUSMA DOBSONV AND TURI	/ILLE ROÀD INTO OLD POTCHEFŚTROOM N LEFT INTO M1 NORRTH PROCEED STR/	ni (Greater Giyani Rural) (Destination) - G FROM CHIAWELO BUS TERMINUS AND PROCEED INTO I ROAD, PROCEED STRAIGHT NORTH PROCEED STRAIGHT AIGHT PASS JOHANNESBURG ON M1 NORTH, JOIN N1

DOBSONVILLE ROAD INTO OLD POTCHEFSTROOM ROAD, PROCEED STRAIGHT NORTH PROCEED STRAIGHT AND TURN LEFT INTO M1 NORRTH PROCEED STRAIGHT PASS JOHANNESBURG ON M1 NORTH, JOIN N1 NORTH AND TURN LEFT ON ALLANDALE ROAD, PROCEED STRAIGHT TURN LEFT INTO DANE ROAD PROCEED AND TURN RIGHT INTO MODDERFONTEIN ROAD, PICK UP AT MAYIBUYE SHOPPING CENTRE (SAVE MORE) TURN RIGHT BACK INTO MODDERFONTEIN ROAD PROCEED AND JOIN MAIN ROAD K101 PROCEED STRAIGHT, TURN RIGHT ON RIVERSIDE ROAD AND PICK UP NEXT TO SCORE SHOPPING CENTRE (IVORY PARK), PROCEED STRAIGHT, TURN LEFT INTO MAROKANE DRIVE, PROCEED AND TURN RIGHT ON R562 OLIFANTSFONTEIN ROAD, TURN LEFT ON R21 FREEWAY, PROCEED STARIGHT AND JOIN N1 NORTH PROCEED STARIGHT ON N1, AFTER NYL PLAZA STOP AT SASOL GARAGE FOR REFRESHMENTS, PROCEED STRAIGHT ON N1 NORTH PASS POLOKWANE, JOIN R81 TO GIYANI/TZANEEN ROAD PROCEED STRAIGHT TO JOIN R81 DIKGALE AND TURN LEFT AT MOOKETSI FILING STATION, PROCEED TO MAPHALLE ON THE R81 TO GIYANI BUS AND TAXI RANK, AND THEN PROCEED TO MALAMULELE BUS RANK. RETURN VIA THE SAME ROUTE IN REVERSE TO CHIAWELO BUS TERMINUS. FARES:

ADULTS: R200.00 CHILDREN: R160.00 SUNDAY TO MONDAY DEPART CHIAWELO BUS TERMINUS: 05:30 DESTINATION: MALAMULELE BUS RANK: 17:30

7.1.2.2. Soweto Other (Diepkloof / Meadowlands) (Origin), Makhado (Louis Trichardt Rural) (Destination) -GPBUSMASHAB02(12058V1209EZ10251259)FROM BOSMAN STATION TURN INTO BOSMAN STREET & RIGHT INTO SCHOEMAN STREETTURN LEFT INTO N1 FREEWAY AND PROCEED STRAIGHT, TURN LEFT INTO

MOOKGOPHONG PREVIOUSLY NABOOMSPRUIT FOR REFRESHMENTS, TURN RIGHT INTO N1 FREEWAY INTO

POLOKWANE THROUGH N1 AND INTO GROBLER STREET, TURN LEFT INTO LANDROS MAREE STREET AND REJOIN N1 TO THE NORTH PASS MATOKS INTO MAKHADO BUS TERMINALS. RETURN VIA THE SAME ROUTE IN REVERSE TO BOSMAN STATION. FARES: ADULTS: R200.00 CHILDREN: R160.00 SUNDAY TO MONDAY **BOSMAN STATION: 05:30** MAKHADO BUS TERMINALS: 17:30 1) AOGPGP0122094 2) NJ MPHAGO 7912115319088 3) 4876 RICHARD STREET, CHLOORKOP X53, EDENVILLE, 1610 4) not available New OL 5) 1 x 15 (Seating) Gazette Number: GPGWR295(NMBT) (03 Jul 2017) 6) 7.1.) Proposed List of Routes 7.1.1.) Charter service 7.1.1.1. Pretoria (Origin), Pretoria (Destination) - GPBRCCHARTER02(1100HM1100HM00210425)THE CONVEYANCE OF : CHARTER TYPE SERVICES. NATIONAL ROUTE CODE: BOARD ROUTE CODE: GPBRCCHARTER02 DESTINATION: To points with a common destination within the boundaries of the Republic of South Africa and back to points within the province of Gauteng. ORIGIN: From points situated within the Province of Gauteng. DESCRIPTION: Trips must be between points situated within the Province of Gauteng to points with a common destination within the boundaries of the Republic of South Africa and transporting the same group back to the starting points within the Province of Gauteng. TIME-TABLE: Pre-arranged trips. SERVICE CONDITIONS IMPOSED BY GAUTENG PROVINCIAL REGULATORY ENTITY : 1. This operating license is subject to all relevant provisions of the National Land Transport Act 05 of 2009, the National Land Transport Regulations of 2009, the Regulations of Gauteng Public Transport Regulatory Entity of 2011, National Road Traffic Act 93 of 1996, Regulations in terms of the National Road Traffic Act, 1996 and all the by-laws relevant to the local authority within the applicant's area of operation. 2. A valid certificate of fitness (COF) must be submitted to the Gauteng Provincial Regulatory Entity on an annual basis, that is, one year from the date of issue. 3. The vehicle that was approved for the operations shall not be altered without the approval of the Gauteng Provincial Regulatory Entity. 4. The distinguishing mark issued with the operating licence must be displayed on the vehicle at all times in the manner prescribed. 5. This service is for the conveyance of groups of passengers on pre-arranged trips including special events with a chauffer driven vehicle. 6. A "special event" means a cultural, marriage, funerals, religious, sporting (supporters or participants), recreational event, or any entertainment, conference, exhibition or show, which is to occur or be held on a specific day or a number of specific consecutive days at a predetermined venue or venues. 7. The vehicle must be marked in the prescribed manner. 8. In the case of a long distance service the holder must keep in the vehicle a complete passenger list as prescribed, namely, name of passenger, contact person, contact number and address. 9. The authority and conditions contained herein may be reviewed at any time. NOTE: THESE CONDITIONS MUST BE DISPLAYED WITHIN THE VEHICLE AT ALL TIMES. 1) AOGPGP0122095 2) HOLDINGS RISHONGILE HOWARD 3) 06 THWANE STREET, KALAFONG HEIGHTS, HOLDINGS(PTY)LTD 2014/005897/07 PRETORIA, 0008 0 4) not available New OL 5) 1 x 69 (Seating) Gazette Number: GPGWR295(NMBT) (03 Jul 2017) 6) 7.1.) Proposed List of Routes 7.1.1.) Charter service 7.1.1.1. Pretoria (Origin), Pretoria (Destination) - GPBRCCHARTER02(1100HM1100HM00210425)THE CONVEYANCE OF : CHARTER TYPE SERVICES. NATIONAL ROUTE CODE. BOARD ROUTE CODE: GPBRCCHARTER02 DESTINATION: To points with a common destination within the boundaries of the Republic of South Africa and back to

points within the province of Gauteng.

ORIGIN: From points situated within the Province of Gauteng.

DESCRIPTION: Trips must be between points situated within the Province of Gauteng to points with a common destination within the boundaries of the Republic of South Africa and transporting the same group back to the starting points within the Province of Gauteng.

TIME-TABLE: Pre-arranged trips.

SERVICE CONDITIONS IMPOSED BY GAUTENG PROVINCIAL REGULATORY ENTITY :

1. This operating license is subject to all relevant provisions of the National Land Transport Act 05 of 2009, the National Land Transport Regulations of 2009, the Regulations of Gauteng Public Transport Regulatory Entity of 2011, National Road Traffic Act 93 of 1996, Regulations in terms of the National Road Traffic Act, 1996 and all the by-laws relevant to the local authority within the applicant's area of operation.

2. A valid certificate of fitness (COF) must be submitted to the Gauteng Provincial Regulatory Entity on an annual basis, that is, one year from the date of issue.

3. The vehicle that was approved for the operations shall not be altered without the approval of the Gauteng Provincial Regulatory Entity.

4. The distinguishing mark issued with the operating licence must be displayed on the vehicle at all times in the manner prescribed.

5. This service is for the conveyance of groups of passengers on pre-arranged trips including special events with a chauffer driven vehicle.

6. A "special event" means a cultural, marriage, funerals, religious, sporting (supporters or participants), recreational event, or any entertainment, conference, exhibition or show, which is to occur or be held on a specific day or a number of specific consecutive days at a predetermined venue or venues.

7. The vehicle must be marked in the prescribed manner.

8. In the case of a long distance service the holder must keep in the vehicle a complete passenger list as prescribed, namely, name of passenger, contact person, contact number and address.

9. The authority and conditions contained herein may be reviewed at any time.

NOTE: THESE CONDITIONS MUST BE DISPLAYED WITHIN THE VEHICLE AT ALL TIMES.

7.1.2.) Bus-type-service

7.1.2.1. Soweto Other (Diepkloof / Meadowlands) (Origin), Giyani (Greater Giyani Rural) (Destination) -

GPBUSMASHAB01(12058V1208KJ10251257)LOADING FROM CHIAWELO BUS TERMINUS AND PROCEED INTO DOBSONVILLE ROAD INTO OLD POTCHEFSTROOM ROAD, PROCEED STRAIGHT NORTH PROCEED STRAIGHT AND TURN LEFT INTO M1 NORRTH PROCEED STRAIGHT PASS JOHANNESBURG ON M1 NORTH, JOIN N1 NORTH AND TURN LEFT ON ALLANDALE ROAD, PROCEED STRAIGHT TURN LEFT INTO DANE ROAD PROCEED AND TURN RIGHT INTO MODDERFONTEIN ROAD. PICK UP AT MAYIBUYE SHOPPING CENTRE (SAVE MORE) TURN RIGHT BACK INTO MODDERFONTEIN ROAD PROCEED AND JOIN MAIN ROAD K101 PROCEEED STRAIGHT, TURN RIGHT ON RIVERSIDE ROAD AND PICK UP NEXT TO SCORE SHOPPING CENTRE (IVORY PARK), PROCEED STRAIGHT, TURN LEFT INTO MAROKANE DRIVE, PROCEED AND TURN RIGHT ON R562 OLIFANTSFONTEIN ROAD, TURN LEFT ON R21 FREEWAY, PROCEED STARIGHT AND JOIN N1 NORTH PROCEED STARIGHT ON N1, AFTER NYL PLAZA STOP AT SASOL GARAGE FOR REFRESHMENTS, PROCEED STRAIGHT ON N1 NORTH PASS POLOKWANE, JOIN R81 TO GIYANI/TZANEEN ROAD PROCEED STRAIGHT TO JOIN R81 DIKGALE AND TURN LEFT AT MOOKETSI FILING STATION, PROCEED TO MAPHALLE ON THE R81 TO GIYANI BUS AND TAXI RANK, AND THEN PROCEED TO MALAMULELE BUS RANK USING R81. OFF LOADING ALONG THE ROUTE FROM MOOKETSI UNTIL MALAMULELE BUS RANK. RETURN VIA THE SAME ROUTE IN REVERSE TO CHIAWELO BUS TERMINUS. FARES:

ADULTS: R200.00 CHILDREN: R160.00 SUNDAY TO MONDAY DEPART CHIAWELO BUS TERMINUS: 05:30 DESTINATION: MALAMULELE BUS RANK: 17:30

7.1.2.2. Soweto Other (Diepkloof / Meadowlands) (Origin), Makhado (Louis Trichardt Rural) (Destination) -GPBUSMASHAB02(12058V1209EZ10251259)FROM BOSMAN STATION TURN INTO BOSMAN STREET & RIGHT INTO SCHOEMAN STREETTURN LEFT INTO N1 FREEWAY AND PROCEED STRAIGHT, TURN LEFT INTO MOOKGOPHONG PREVIOUSLY NABOOMSPRUIT FOR REFRESHMENTS, TURN RIGHT INTO N1 FREEWAY INTO POLOKWANE THROUGH N1 AND INTO GROBLER STREET, TURN LEFT INTO LANDROS MAREE STREET AND REJOIN N1 TO THE NORTH PASS MATOKS INTO MAKHADO BUS TERMINALS. RETURN VIA THE SAME ROUTE IN REVERSE TO BOSMAN STATION.

FARES: ADULTS: R200.00 CHILDREN: R160.00 SUNDAY TO MONDAY BOSMAN STATION: 05:30 MAKHADO BUS TERMINALS: 17:30

	/
 AOGPGP0122095 2) HOLDINGS RISHONGILE HOWARD 1 HOLDINGS(PTY)LTD 2014/005897/07 3) 06 THWANE STREET, KALAFONG HEIGHTS, PRETORIA, 0008 5) 1 v 00 (Operating) 	
4) not availableNew OL5) 1 x 69 (Seating)6)Gazette Number:GPGWR295(NMBT) (03 Jul 2017)	
7.1.) Proposed List of Routes7.1.1.) Charter service	
 7.1.1.1. Pretoria (Origin), Pretoria (Destination) - GPBRCCHARTER02(1100HM1100HM00210425)THE CONVEYANCE OF CHARTER TYPE SERVICES. NATIONAL ROUTE CODE: BOARD ROUTE CODE:GPBRCCHARTER02 DESTINATION: To points with a common destination within the boundaries of the Republic of South Africa and bac points within the province of Gauteng. 	
ORIGIN: From points situated within the Province of Gauteng. DESCRIPTION: Trips must be between points situated within the Province of Gauteng to points with a common destination within the boundaries of the Republic of South Africa and transporting the same group back to the startin points within the Province of Gauteng. TIME-TABLE: Pre-arranged trips.	ng
SERVICE CONDITIONS IMPOSED BY GAUTENG PROVINCIAL REGULATORY ENTITY : 1. This operating license is subject to all relevant provisions of the National Land Transport Act 05 of 2009, the Nation Land Transport Regulations of 2009, the Regulations of Gauteng Public Transport Regulatory Entity of 2011, Nation Road Traffic Act 93 of 1996, Regulations in terms of the National Road Traffic Act, 1996 and all the by-laws relevan the local authority within the applicant's area of operation.	nal t to
 A valid certificate of fitness (COF) must be submitted to the Gauteng Provincial Regulatory Entity on an annual b that is, one year from the date of issue. The vehicle that was approved for the operations shall not be altered without the approval of the Gauteng Provincial Provincial Statement of the statement of the operations shall not be altered without the approval of the Gauteng Provincial Statement of Statement of	
Regulatory Entity. 4. The distinguishing mark issued with the operating licence must be displayed on the vehicle at all times in the mar	
prescribed. 5. This service is for the conveyance of groups of passengers on pre-arranged trips including special events with a chauffer driven vehicle.	
6. A "special event" means a cultural, marriage, funerals, religious, sporting (supporters or participants), recreational event, or any entertainment, conference, exhibition or show, which is to occur or be held on a specific day or a num specific consecutive days at a predetermined venue or venues.	
 The vehicle must be marked in the prescribed manner. In the case of a long distance service the holder must keep in the vehicle a complete passenger list as prescribed namely, name of passenger, contact person, contact number and address. The authority and conditions contained herein may be reviewed at any time. NOTE: THESE CONDITIONS MUST BE DISPLAYED WITHIN THE VEHICLE AT ALL TIMES. 	1,
7.1.2.) Bus-type-service	
 7.1.2.1. Soweto Other (Diepkloof / Meadowlands) (Origin), Giyani (Greater Giyani Rural) (Destination) - GPBUSMASHAB01(12058V1208KJ10251257)LOADING FROM CHIAWELO BUS TERMINUS AND PROCEED IN DOBSONVILLE ROAD INTO OLD POTCHEFSTROOM ROAD, PROCEED STRAIGHT NORTH PROCEED STRAI AND TURN LEFT INTO M1 NORRTH PROCEED STRAIGHT PASS JOHANNESBURG ON M1 NORTH, JOIN N1 NORTH AND TURN LEFT ON ALLANDALE ROAD, PROCEED STRAIGHT TURN LEFT INTO DANE ROAD PROV AND TURN RIGHT INTO MODDERFONTEIN ROAD, PICK UP AT MAYIBUYE SHOPPING CENTRE (SAVE MOR TURN RIGHT BACK INTO MODDERFONTEIN ROAD PROCEED AND JOIN MAIN ROAD K101 PROCEEED STRAIGHT, TURN RIGHT ON RIVERSIDE ROAD AND PICK UP NEXT TO SCORE SHOPPING CENTRE (IVORY PARK), PROCEED STRAIGHT, TURN LEFT INTO MAROKANE DRIVE, PROCEED AND TURN RIGHT ON R562 OLIFANTSFONTEIN ROAD, TURN LEFT ON R21 FREEWAY, PROCEED STARIGHT AND JOIN N1 NORTH PROCEED STARIGHT ON N1, AFTER NYL PLAZA STOP AT SASOL GARAGE FOR REFRESHMENTS, PROCE STRAIGHT ON N1 NORTH PASS POLOKWANE, JOIN R81 TO GIYANI/TZANEEN ROAD PROCEED STRAIGHT TO JOIN R81 DIKGALE AND TURN LEFT AT MOOKETSI FILING STATION, PROCEED TO MAPHAL ON THE R81 TO GIYANI BUS AND TAXI RANK, AND THEN PROCEED TO MALAMULELE BUS RANK. RETURN VIA THE S ROUTE IN REVERSE TO CHIAWELO BUS TERMINUS. EADES. 	IGHT CEED E) C ED LE 81.

FARES: ADULTS: R200.00 CHILDREN: R160.00 SUNDAY TO MONDAY DEPART CHIAWELO BUS TERMINUS: 05:30 DESTINATION: MALAMULELE BUS RANK: 17:30

7.1.2.2. Soweto Other (Diepkloof / Meadowlands) (Origin), Makhado (Louis Trichardt Rural) (Destination) -GPBUSMASHAB02(12058V1209EZ10251259)FROM BOSMAN STATION TURN INTO BOSMAN STREET & RIGHT INTO SCHOEMAN STREETTURN LEFT INTO N1 FREEWAY AND PROCEED STRAIGHT, TURN LEFT INTO

MOOKGOPHONG PREVIOUSLY NABOOMSPRUIT FOR REFRESHMENTS, TURN RIGHT INTO N1 FREEWAY INTO POLOKWANE THROUGH N1 AND INTO GROBLER STREET, TURN LEFT INTO LANDROS MAREE STREET AND REJOIN N1 TO THE NORTH PASS MATOKS INTO MAKHADO BUS TERMINALS. RETURN VIA THE SAME ROUTE IN REVERSE TO BOSMAN STATION. FARES: ADULTS: R200.00 CHILDREN: R160.00 SUNDAY TO MONDAY **BOSMAN STATION: 05:30** MAKHADO BUS TERMINALS: 17:30 1) AOGPGP0122132 2) GUGULITHILE ALFRED NDWALAZA 3) 1633 MAGALIES PLACE, WEDELA, CARLTONVILLE, 5608065753084 2499 New OL 4) not available 5) 1 x 15 (Seating) Gazette Number: GPGWR295(NMBT) (03 Jul 2017) 6) 7.1.) Proposed List of Routes 7.1.1.) Charter service 7.1.1.1. Pretoria (Origin), Pretoria (Destination) - GPBRCCHARTER02(1100HM1100HM00210425)THE CONVEYANCE OF : CHARTER TYPE SERVICES. NATIONAL ROUTE CODE: BOARD ROUTE CODE: GPBRCCHARTER02 DESTINATION: To points with a common destination within the boundaries of the Republic of South Africa and back to points within the province of Gauteng. ORIGIN: From points situated within the Province of Gauteng. DESCRIPTION: Trips must be between points situated within the Province of Gauteng to points with a common destination within the boundaries of the Republic of South Africa and transporting the same group back to the starting points within the Province of Gauteng. TIME-TABLE: Pre-arranged trips. SERVICE CONDITIONS IMPOSED BY GAUTENG PROVINCIAL REGULATORY ENTITY : 1. This operating license is subject to all relevant provisions of the National Land Transport Act 05 of 2009, the National Land Transport Regulations of 2009, the Regulations of Gauteng Public Transport Regulatory Entity of 2011, National Road Traffic Act 93 of 1996, Regulations in terms of the National Road Traffic Act, 1996 and all the by-laws relevant to the local authority within the applicant's area of operation. 2. A valid certificate of fitness (COF) must be submitted to the Gauteng Provincial Regulatory Entity on an annual basis, that is, one year from the date of issue. 3. The vehicle that was approved for the operations shall not be altered without the approval of the Gauteng Provincial Regulatory Entity. 4. The distinguishing mark issued with the operating licence must be displayed on the vehicle at all times in the manner prescribed. 5. This service is for the conveyance of groups of passengers on pre-arranged trips including special events with a chauffer driven vehicle. 6. A "special event" means a cultural, marriage, funerals, religious, sporting (supporters or participants), recreational event, or any entertainment, conference, exhibition or show, which is to occur or be held on a specific day or a number of specific consecutive days at a predetermined venue or venues. 7. The vehicle must be marked in the prescribed manner. 8. In the case of a long distance service the holder must keep in the vehicle a complete passenger list as prescribed, namely, name of passenger, contact person, contact number and address. 9. The authority and conditions contained herein may be reviewed at any time. NOTE: THESE CONDITIONS MUST BE DISPLAYED WITHIN THE VEHICLE AT ALL TIMES. 1) AOGPGP0122133 2) G.H GENTLE 6704215203085 3) 16 BRONZE STR, ELDORADO PARK, JOHANNESBURG, 1813 8 4) not available New OL 5) 1 x 15 (Seating) Gazette Number: GPGWR295(NMBT) (03 Jul 2017) 6) 7.1.) Proposed List of Routes 7.1.1.) Charter service 7.1.1.1. Pretoria (Origin), Pretoria (Destination) - GPBRCCHARTER02(1100HM1100HM00210425)THE CONVEYANCE OF : CHARTER TYPE SERVICES. NATIONAL ROUTE CODE: BOARD ROUTE CODE: GPBRCCHARTER02 DESTINATION: To points with a common destination within the boundaries of the Republic of South Africa and back to 5

points within the province of Gauteng.

ORIGIN: From points situated within the Province of Gauteng.

DESCRIPTION: Trips must be between points situated within the Province of Gauteng to points with a common destination within the boundaries of the Republic of South Africa and transporting the same group back to the starting points within the Province of Gauteng.

TIME-TABLE: Pre-arranged trips.

SERVICE CONDITIONS IMPOSED BY GAUTENG PROVINCIAL REGULATORY ENTITY :

1. This operating license is subject to all relevant provisions of the National Land Transport Act 05 of 2009, the National Land Transport Regulations of 2009, the Regulations of Gauteng Public Transport Regulatory Entity of 2011, National Road Traffic Act 93 of 1996, Regulations in terms of the National Road Traffic Act, 1996 and all the by-laws relevant to the local authority within the applicant's area of operation.

2. A valid certificate of fitness (COF) must be submitted to the Gauteng Provincial Regulatory Entity on an annual basis, that is, one year from the date of issue.

3. The vehicle that was approved for the operations shall not be altered without the approval of the Gauteng Provincial Regulatory Entity.

4. The distinguishing mark issued with the operating licence must be displayed on the vehicle at all times in the manner prescribed.

5. This service is for the conveyance of groups of passengers on pre-arranged trips including special events with a chauffer driven vehicle.

6. A "special event" means a cultural, marriage, funerals, religious, sporting (supporters or participants), recreational event, or any entertainment, conference, exhibition or show, which is to occur or be held on a specific day or a number of specific consecutive days at a predetermined venue or venues.

7. The vehicle must be marked in the prescribed manner.

8. In the case of a long distance service the holder must keep in the vehicle a complete passenger list as prescribed, namely, name of passenger, contact person, contact number and address.

The authority and conditions contained herein may be reviewed at any time.

NOTE: THESE CONDITIONS MUST BE DISPLAYED WITHIN THE VEHICLE AT ALL TIMES.

1) AOGPGP0122134 2) G.H GENTLE 6704215203085 0	 16 BRONZE STR, ELDORADO PARK, JOHANNESBURG, 1813 	
4) not available New OL	5) 1 x 15 (Seating)	
6)	Gazette Number: GPGWR295(NMBT) (03 Jul 2017)	

7.1.) Proposed List of Routes

7.1.1.) Charter service

7.1.1.1. Pretoria (Origin), Pretoria (Destination) - GPBRCCHARTER02(1100HM1100HM00210425)THE CONVEYANCE OF : CHARTER TYPE SERVICES.

NATIONAL ROUTE CODE:

BOARD ROUTE CODE: GPBRCCHARTER02

DESTINATION: To points with a common destination within the boundaries of the Republic of South Africa and back to points within the province of Gauteng.

ORIGIN: From points situated within the Province of Gauteng.

DESCRIPTION: Trips must be between points situated within the Province of Gauteng to points with a common destination within the boundaries of the Republic of South Africa and transporting the same group back to the starting points within the Province of Gauteng.

TIME-TABLE: Pre-arranged trips.

SERVICE CONDITIONS IMPOSED BY GAUTENG PROVINCIAL REGULATORY ENTITY :

1. This operating license is subject to all relevant provisions of the National Land Transport Act 05 of 2009, the National Land Transport Regulations of 2009, the Regulations of Gauteng Public Transport Regulatory Entity of 2011, National Road Traffic Act 93 of 1996, Regulations in terms of the National Road Traffic Act, 1996 and all the by-laws relevant to the local authority within the applicant's area of operation.

2. A valid certificate of fitness (COF) must be submitted to the Gauteng Provincial Regulatory Entity on an annual basis, that is, one year from the date of issue.

3. The vehicle that was approved for the operations shall not be altered without the approval of the Gauteng Provincial Regulatory Entity.

4. The distinguishing mark issued with the operating licence must be displayed on the vehicle at all times in the manner prescribed.

5. This service is for the conveyance of groups of passengers on pre-arranged trips including special events with a chauffer driven vehicle.

6. A "special event" means a cultural, marriage, funerals, religious, sporting (supporters or participants), recreational event, or any entertainment, conference, exhibition or show, which is to occur or be held on a specific day or a number of specific consecutive days at a predetermined venue or venues.

7. The vehicle must be marked in the prescribed manner.

8. In the case of a long distance service the holder must keep in the vehicle a complete passenger list as prescribed, namely, name of passenger, contact person, contact number and address.

9. The authority and conditions contained herein may be reviewed at any time.

NOTE: THESE CONDITIONS MUST BE DISPLAYED WITHIN THE VEHICLE AT ALL TIMES.

1) AOGPGP0122134 2) G.H GENTLE 6704215203085	3) 16 BRONZE STR, ELDORADO PARK, JOHANNESBURG, 1813		
4) not available New OL	5) 1 x 15 (Seating)		
6		Gazette Number: GPGWR295(NMBT) (03 Jul 2017)		
7	(.1.) Proposed List of Routes			
	(1.1.) Charter service			
	 CHARTER TYPE SERVICES. NATIONAL ROUTE CODE: BOARD ROUTE CODE: BOARD ROUTE CODE: GPBRCCHARTER02 DESTINATION: To points with a common destinatio points within the province of Gauteng. ORIGIN: From points situated within the Province of DESCRIPTION: Trips must be between points situated destination within the brovince of Gauteng. TIME-TABLE: Pre-arranged trips. SERVICE CONDITIONS IMPOSED BY GAUTENG 1. This operating license is subject to all relevant proceed to a strain the application of the local authority within the applicant's area of oper 2. A valid certificate of fitness (COF) must be submit that is, one year from the date of issue. 3. The vehicle that was approved for the operating prescribed. 5. This service is for the conveyance of groups of pachauffer driven vehicle. 6. A "special event" means a cultural, marriage, function of the consecutive days at a predetermined venue 7. The vehicle must be marked in the prescribed marke	ted within the Province of Gauteng to points with a common South Africa and transporting the same group back to the starting PROVINCIAL REGULATORY ENTITY : ovisions of the National Land Transport Act 05 of 2009, the National s of Gauteng Public Transport Regulatory Entity of 2011, National the National Road Traffic Act, 1996 and all the by-laws relevant to ation. Itted to the Gauteng Provincial Regulatory Entity on an annual basis, shall not be altered without the approval of the Gauteng Provincial licence must be displayed on the vehicle at all times in the manner assengers on pre-arranged trips including special events with a erals, religious, sporting (supporters or participants), recreational or show, which is to occur or be held on a specific day or a number of or venues. nner. nust keep in the vehicle a complete passenger list as prescribed, t number and address. y be reviewed at any time.		
	4	JOHANNESBURG, 1813		
-) not available New OL	5) 1 x 15 (Seating) Gazette Number: GPGWR295(NMBT) (03 Jul 2017)		
6	, ,	Gazene Multipet. Gr GWAZ33(MMDT) (03 Jul 2017)		
	7.1.) Proposed List of Routes7.1.1.) Charter service			
7	 7.1.1.1. Pretoria (Origin), Pretoria (Destination) - GPBRCCHARTER02(1100HM1100HM00210425)THE CONVEYANCE OF : CHARTER TYPE SERVICES. NATIONAL ROUTE CODE: BOARD ROUTE CODE:GPBRCCHARTER02 DESTINATION: To points with a common destination within the boundaries of the Republic of South Africa and back to points within the province of Gauteng. 			

ORIGIN: From points situated within the Province of Gauteng.

DESCRIPTION: Trips must be between points situated within the Province of Gauteng to points with a common destination within the boundaries of the Republic of South Africa and transporting the same group back to the starting points within the Province of Gauteng.

TIME-TABLE: Pre-arranged trips.

SERVICE CONDITIONS IMPOSED BY GAUTENG PROVINCIAL REGULATORY ENTITY :

1. This operating license is subject to all relevant provisions of the National Land Transport Act 05 of 2009, the National Land Transport Regulations of 2009, the Regulations of Gauteng Public Transport Regulatory Entity of 2011, National Road Traffic Act 93 of 1996, Regulations in terms of the National Road Traffic Act, 1996 and all the by-laws relevant to the local authority within the applicant's area of operation.

2. A valid certificate of fitness (COF) must be submitted to the Gauteng Provincial Regulatory Entity on an annual basis, that is, one year from the date of issue.

3. The vehicle that was approved for the operations shall not be altered without the approval of the Gauteng Provincial Regulatory Entity.

4. The distinguishing mark issued with the operating licence must be displayed on the vehicle at all times in the manner prescribed.

5. This service is for the conveyance of groups of passengers on pre-arranged trips including special events with a chauffer driven vehicle.

6. A "special event" means a cultural, marriage, funerals, religious, sporting (supporters or participants), recreational event, or any entertainment, conference, exhibition or show, which is to occur or be held on a specific day or a number of specific consecutive days at a predetermined venue or venues.

7. The vehicle must be marked in the prescribed manner.

8. In the case of a long distance service the holder must keep in the vehicle a complete passenger list as prescribed,

namely, name of passenger, contact person, contact number and address. 9. The authority and conditions contained herein may be reviewed at any time.

NOTE: THESE CONDITIONS MUST BE DISPLAYED WITHIN THE VEHICLE AT ALL TIMES.

1) AOGPGP0122134	2) G.H GENTLE 6704215203085	3) 16 BRONZE ST	FR, ELDORADO PARK,
6		JOHANNESBU	RG, 1813
 4) not available 6) 	New OL	5) 1 x 15 (Seating) Gazette Number:) GPGWR295(NMBT) (03 Jul 2017)

7.1.) Proposed List of Routes

7.1.1.) Charter service

7.1.1.1. Pretoria (Origin), Pretoria (Destination) - GPBRCCHARTER02(1100HM1100HM00210425)THE CONVEYANCE OF : CHARTER TYPE SERVICES.

NATIONAL ROUTE CODE:

BOARD ROUTE CODE: GPBRCCHARTER02

DESTINATION: To points with a common destination within the boundaries of the Republic of South Africa and back to points within the province of Gauteng.

ORIGIN: From points situated within the Province of Gauteng.

DESCRIPTION: Trips must be between points situated within the Province of Gauteng to points with a common destination within the boundaries of the Republic of South Africa and transporting the same group back to the starting points within the Province of Gauteng. TIME-TABLE: Pre-arranged trips.

SERVICE CONDITIONS IMPOSED BY GAUTENG PROVINCIAL REGULATORY ENTITY :

1. This operating license is subject to all relevant provisions of the National Land Transport Act 05 of 2009, the National Land Transport Regulations of 2009, the Regulations of Gauteng Public Transport Regulatory Entity of 2011, National Road Traffic Act 93 of 1996, Regulations in terms of the National Road Traffic Act, 1996 and all the by-laws relevant to the local authority within the applicant's area of operation.

2. A valid certificate of fitness (COF) must be submitted to the Gauteng Provincial Regulatory Entity on an annual basis, that is, one year from the date of issue.

3. The vehicle that was approved for the operations shall not be altered without the approval of the Gauteng Provincial Regulatory Entity.

4. The distinguishing mark issued with the operating licence must be displayed on the vehicle at all times in the manner prescribed.

5. This service is for the conveyance of groups of passengers on pre-arranged trips including special events with a chauffer driven vehicle.

6. A "special event" means a cultural, marriage, funerals, religious, sporting (supporters or participants), recreational event, or any entertainment, conference, exhibition or show, which is to occur or be held on a specific day or a number of specific consecutive days at a predetermined venue or venues.

7. The vehicle must be marked in the prescribed manner.

8. In the case of a long distance service the holder must keep in the vehicle a complete passenger list as prescribed, namely, name of passenger, contact person, contact number and address.

9. The authority and conditions contained herein may be reviewed at any time.

NOTE: THESE CONDITIONS MUST BE DISPLAYED WITHIN THE VEHICLE AT ALL TIMES.

, , ,	NGWA HOWARG TRADING ANI JECTS CC 2010/137864/23	D 3) 7316 HABANEK ATTERDGEVILL	, , , , , , , , , , , , , , , , , , , ,
4) not availableNew OL6)		5) 1 x 69 (Seating)	
7.1.) Proposed List of Routes 7.1.1.) Charter service			
CHARTER TYPE SER NATIONAL ROUTE CO BOARD ROUTE COE DESTINATION: To po points within the provi ORIGIN: From points DESCRIPTION: Trips destination within the points within the Provi TIME-TABLE: Pre-arr SERVICE CONDITIO 1. This operating licer Land Transport Regul Road Traffic Act 93 of the local authority with 2. A valid certificate of that is, one year from 3. The vehicle that wa Regulatory Entity. 4. The distinguishing to prescribed. 5. This service is for th chauffer driven vehicle 6. A "special event" in event, or any entertail specific consecutive of 7. The vehicle must b 8. In the case of a lon namely, name of pass 9. The authority and of	RVICES. CODE: DE:GPBRCCHARTER02 Dints with a common destination wince of Gauteng. situated within the Province of Ga must be between points situated boundaries of the Republic of Sou ince of Gauteng. anged trips. NS IMPOSED BY GAUTENG PR use is subject to all relevant provise lations of 2009, the Regulations of f 1996, Regulations in terms of the nin the applicant's area of operation of fitness (COF) must be submitted the date of issue. as approved for the operating lice the conveyance of groups of passe e. neans a cultural, marriage, funera nment, conference, exhibition or s lays at a predetermined venue or e marked in the prescribed manne	within the boundaries of auteng. within the Province of uth Africa and transpo OVINCIAL REGULAT ions of the National L f Gauteng Public Trar e National Road Traffi on. d to the Gauteng Prov all not be altered with ence must be displayed engers on pre-arranged ls, religious, sporting of how, which is to occu venues. er. t keep in the vehicle a umber and address. e reviewed at any tim	and Transport Act 05 of 2009, the National hsport Regulatory Entity of 2011, National ic Act, 1996 and all the by-laws relevant to vincial Regulatory Entity on an annual basis, nout the approval of the Gauteng Provincial ed on the vehicle at all times in the manner ed trips including special events with a (supporters or participants), recreational ir or be held on a specific day or a number of a complete passenger list as prescribed, ne.
7.1.2.) Bus-type-service			
GPBUSMASHABO'I (1 DOBSONVILLE ROA AND TURN LEFT INT NORTH AND TURN I AND TURN RIGHT IN TURN RIGHT BACK STRAIGHT, TURN RI PARK), PROCEED S OLIFANTSFONTEIN PROCEED STARIGH STRAIGHT ON N1 N STRAIGHT TO JOIN ON THE R81 TO GIY OFF LOADING ALON	D INTO OLD POTCHEFSTROOM O M1 NORRTH PROCEED STR LEFT ON ALLANDALE ROAD, PF ITO MODDERFONTEIN ROAD, F INTO MODDERFONTEIN ROAD IGHT ON RIVERSIDE ROAD ANI TRAIGHT, TURN LEFT INTO MA ROAD, TURN LEFT ON R21 FRE IT ON N1, AFTER NYL PLAZA ST ORTH PASS POLOKWANE, JOIN R81 DIKGALE AND TURN LEFT ANI BUS AND TAXI RANK, AND	IG FROM CHIÁWELC I ROAD, PROCEED S AIGHT PASS JOHAN ROCEED STRAIGHT PICK UP AT MAYIBU PROCEED AND JOII D PICK UP NEXT TO ROKANE DRIVE, PR COP AT SASOL GAR. N R81 TO GIYANI/TZ/ AT MOOKETSI FILIN THEN PROCEED TC SI UNTIL MALAMULI	D BUS TERMINUS AND PROCEED INTO STRAIGHT NORTH PROCEED STRAIGHT INESBURG ON M1 NORTH, JOIN N1 TURN LEFT INTO DANE ROAD PROCEED YE SHOPPING CENTRE (SAVE MORE) N MAIN ROAD K101 PROCEEED SCORE SHOPPING CENTRE (IVORY ROCEED AND TURN RIGHT ON R562 STARIGHT AND JOIN N1 NORTH AGE FOR REFRESHMENTS, PROCEED

ROUTE IN REVERSE TO CHIAWELO BUS TERMINUS. FARES: ADULTS: R200.00 CHILDREN: R160.00 SUNDAY TO MONDAY DEPART CHIAWELO BUS TERMINUS: 05:30 DESTINATION: MALAMULELE BUS RANK: 17:30

 1) AOGPGP0122095 2)
 MBANGWA HOWARG TRADING AND 3)
 7316 HABANEKO STREET, LOTUS GARDENS, 3

 PROJECTS CC 2010/137864/23
 ATTERDGEVILLE, 0008

not available New OL

6)

7.1.) Proposed List of Routes

7.1.1.) Charter service

7.1.1.1. Pretoria (Origin), Pretoria (Destination) - GPBRCCHARTER02(1100HM1100HM00210425)THE CONVEYANCE OF : CHARTER TYPE SERVICES.

NATIONAL ROUTE CODE:

BOARD ROUTE CODE: GPBRCCHARTER02

DESTINATION: To points with a common destination within the boundaries of the Republic of South Africa and back to points within the province of Gauteng.

5) 1 x 69 (Seating)

Gazette Number:

GPGWR295(NMBT) (03 Jul 2017)

ORIGIN: From points situated within the Province of Gauteng.

DESCRIPTION: Trips must be between points situated within the Province of Gauteng to points with a common destination within the boundaries of the Republic of South Africa and transporting the same group back to the starting points within the Province of Gauteng.

TIME-TABLE: Pre-arranged trips.

SERVICE CONDITIONS IMPOSED BY GAUTENG PROVINCIAL REGULATORY ENTITY :

1. This operating license is subject to all relevant provisions of the National Land Transport Act 05 of 2009, the National Land Transport Regulations of 2009, the Regulations of Gauteng Public Transport Regulatory Entity of 2011, National Road Traffic Act 93 of 1996, Regulations in terms of the National Road Traffic Act, 1996 and all the by-laws relevant to the local authority within the applicant's area of operation.

2. A valid certificate of fitness (COF) must be submitted to the Gauteng Provincial Regulatory Entity on an annual basis, that is, one year from the date of issue.

3. The vehicle that was approved for the operations shall not be altered without the approval of the Gauteng Provincial Regulatory Entity.

4. The distinguishing mark issued with the operating licence must be displayed on the vehicle at all times in the manner prescribed.

5. This service is for the conveyance of groups of passengers on pre-arranged trips including special events with a chauffer driven vehicle.

6. A "special event" means a cultural, marriage, funerals, religious, sporting (supporters or participants), recreational event, or any entertainment, conference, exhibition or show, which is to occur or be held on a specific day or a number of specific consecutive days at a predetermined venue or venues.

7. The vehicle must be marked in the prescribed manner.

8. In the case of a long distance service the holder must keep in the vehicle a complete passenger list as prescribed,

namely, name of passenger, contact person, contact number and address.

9. The authority and conditions contained herein may be reviewed at any time.

NOTE: THESE CONDITIONS MUST BE DISPLAYED WITHIN THE VEHICLE AT ALL TIMES.

7.1.2.) Bus-type-service

7.1.2.1. Soweto Other (Diepkloof / Meadowlands) (Origin), Makhado (Louis Trichardt Rural) (Destination) -GPBUSMASHAB02(12058V1209EZ10251259)FROM BOSMAN STATION TURN INTO BOSMAN STREET & RIGHT INTO SCHOEMAN STREETTURN LEFT INTO N1 FREEWAY AND PROCEED STRAIGHT, TURN LEFT INTO MOOKGOPHONG PREVIOUSLY NABOOMSPRUIT FOR REFRESHMENTS, TURN RIGHT INTO N1 FREEWAY INTO POLOKWANE THROUGH N1 AND INTO GROBLER STREET, TURN LEFT INTO LANDROS MAREE STREET AND REJOIN N1 TO THE NORTH PASS MATOKS INTO MAKHADO BUS TERMINALS. RETURN VIA THE SAME ROUTE IN REVERSE TO BOSMAN STATION.

FARES: ADULTS: R200.00 CHILDREN: R160.00 SUNDAY TO MONDAY BOSMAN STATION: 05:30 MAKHADO BUS TERMINALS: 17:30

JOHANNESBURG

Address to which representations must be submitted: The Secretary, Local Road Transportation Board, Private Bag X12, Johannesburg, 2000, and the respective applicant.

Adres waarheen vertoë gerig moet word: Die Sekretaris, Plaaslike Padvervoerraad, Privaat Sak X12, Johannesburg, 2000, en die betrokke applikant.

Full particulars in respect of each application are open to inspection at the Local Road Transportation Board's office.

Volle besonderhede ten opsigte van elke aansoek lê ter insae by die Plaaslike Padvervoerraad se kantoor.

3) 41 LOGAN CRESCENT, ELDORADO PARK EXT 9,

TRANSPORT SERVICES

5) 1 x 15 (Seating) Gazette Number:

JHB, 1813 JOHANNESBURG SOUTHERN SUBURBS

GPGWR296(MBT) (04 Jul 2017)

GPGWR296

- 1) AOGPGP0122089 2) G.E. HABANA 7804285174080 2
- 4) LGPGP0118930 Transfer of OL

6)

- 7.1.) Proposed List of Routes
- 7.1.1.) Minibus taxi-type service
- 7.1.1.1. ELDORADO PARK EXT 9 TAXI RANK / KLIPTOWN TAXI RANK (Origin), JOHANNESBURG DOORNFONTEIN TAXI RANK (Destination) - GPCOJ(JSSTA)4001(10021E10021F00056752)FROM ELDORADO PARK EXTENSION 9 TAXI RANK, LOAD, PROCEED INTO ST.VINCENT STREET, TURN LET INTO EAST ROAD, PROCEED INTO BOUNDARY ROAD, TURN RIGHT INTO UNION AVENUE, TURN RIGHT INTO BUCKINGHAM AVENUE, TURN LEFT INTO ANYESBURY AVENUE, TURN RIGHT INTO SYD MOLENA STREET, TURN LEFT INTO GEORGE ELLIOT AVENUE, PROCEED AND TURN LEFT INTO CAVENDISH STREET, TURN RIGHT INTO UNION AVENUE, TURN RIGHT INTO MILNERTON STREET, TURN LEFT INTO MAPELABERG ROAD, TUN LEFT INTO WITTEBERG AVENUE, TURN RIGHT INTO UNION AVENUE, TURN LEFT INTO GOLDEN HIGHWAY, TURN RIGHT INTO MAIN ROAD, TURN RIGHT INTO COLUMBINE AVENUE, TURN LEFT INTO MN NORTH, PROCEED AND RETURN LEFT INTO CROWNWOOD ROAD, TURN RIGHT INTO NORTHERN PARKWAY ROAD, PROCEED INTO ALEMEIN ROAD, TURN LEFT INTO LANDBROUGH STREET, TURN RIGHT INTO BOOYSENS ROAD, PROCEED INTO SAUER STREET, TURN RIGHT INTO BREE STREET, TURN RIGHT INTO BOOYSENS ROAD, PROCEED INTO SAUER STREET, TURN RIGHT INTO BREE STREET, TURN RIGHT INTO END STREET, TURN RIGHT INTO ROCKY STREET, PROCEED INTO ERROR STREET, TURN RIGHT INTO STAIB STREET, PROCEED AND ENTER DOORNFONTEIN TAXI RANK, (CNR. STAIB AND ANGLE STREET)

RETURN ROUTE:

FROM DOORNFONTEIN TAXI RANK, LOAD PROCEED INTO ANGLE STREET, TURN RIGHT INTO VAN BEEK STREET, TURN LEFT INTO ERROR STREET, TURN LEFT INTO HEIDELBERG STREET, PROCEED AND JOIN M2 WEST, PROCEED AND JOIN GOLDEN HIHGWAY, TURN RIGHT INTO UNION AVENUE, TURN LEFT INTO WITTEBERG AVENUE, TURN RIGHT INTO MAPELBERG ROAD, TURN RIGHT INTO MILNERTON STREET, TURN LEFT INTO UNION AVENUE, TURN LEFT INTO BOUNDARY ROAD, PROCEED INTO EAST ROAD, TURN RIGHT INTO ST. VINCENT STREET, PROCEED AND ENTER ELDORADO PARK EXT 9 TAXI RANK, DROP OFF AND LOAD.

7.1.1.2. KLIPTOWN (WALTER SISULU SQUARE TAXI RANK) / ELDORADO PARK (Origin), ORANGE FARM BLUE TAXI RANK (Destination) - GPCOJ(JSSTA)4002(10021G10021H00056753)FROM KLPTOWN WALTER SISULU SQUARE TAXI RANK, LOAD, PROCEED INTO MAIN ROAD, TURN RIGHT INTO BRIDGE ROAD, TURN LEFT INTO FUSCHIA ROAD, TURN RIGHT INTO KLIPSPRUIT VALLEY ROAD, PROCEED INTO R558, TURN LEFT INTO R557, TURN RIGHT INTO GOLDEN HIGHWAY, TURN LEFT INTO UNKNOWN STREET, PROCEED AND ENTER ORANGE FARM BLUE TAXI RANK, DROP OFF AND LOAD.

RETURNING USING SAME ROUTE:

7.1.1.3. KLIPTOWN (WALTER SISULU SQUARE TAXI RANK) / ELDORADO PARK (Origin), LENASIA TAXI RANK (Destination) - GPCOJ(JSSTA)4003(10021G10021P00056754)FROM KLIPTON WALTER SISULU SQUARE TAXI RANK, LOAD, PROCEED INTO MAIN ROAD, TURN RIGHT INTO BRIDGE ROAD, TURN LEFT INTO FUSCIA ROAD, TURN RIGHT INTO KLIPSPRUIT VALLEY ROAD, TURN RIGHT INTO NIRVANA DRIVE, TURN LEFT INTO LENASIA DRIVE, TURN LEFT INTO ROSE AVENUE, TURN RIGHT INTO ELAND STREET, TURN RIGHT INTO ANEMONE AVENUE, PROCEED AND ENTER LENASIA TAXI RANK, (CNR ANEMONE AVENUE AND GEMSBOK STREET), DROP OFF AND LOAD.

RETURN USING SAME ROUTE

7.1.1.4. SOUTHGATE MALL TAXI RANK (Origin), ELDORADO PARK EXTENSION 5 TAXI RANK / KLIPTOWN TAXI RANK / NATURENA (Destination) - GPCOJ(JSSTA)4004(1001YK10021I00056756)FROM SOUTHGATE MALL TAXI RANK, LOAD, PROCEED AND TURN RIGHT INTO COLUMBINE AVENUE, TURN LEFT INTO MAIN ROAD, TURN LEFT INTO FLORA STREET, TURN RIGHT INTO JAN DE NECKER AVENUE, TURN LEFT INTO MALTA ROAD, TURN RIGHT INTO HEFER STREET, TURN LEFT INTO NICOL AVENUE, TURN RIGHT INTO HEFER STREET, PROCEED AND TURN LEFT INTO NICOL AVENUE, TURN RIGHT INTO HEFER STREET, PROCEED AND TURN LEFT INTO ROAD FROM VEREENIGING, TURN LEFT INTO JAN DE NECKER AVENUE, PROCEED INTO HOOF ROAD, PROCEED AND ENTER ELDORADO PARK EXT. 5 TAXI RANK, DROP OFF AND LOAD.

RETURN USING SAME ROUTE

7.1.1.5. SOUTHGATE MALL TAXI RANK (Origin), ELDORADO PARK EXTENSION 5 TAXI RANK / KLIPTOWN TAXI RANK / NATURENA (Destination) - GPOCJ(JSSTA)4004.A1(1001YK10021I00056757)FROM SOUTHGATE MALL TAXI RANK, LOAD, PROCEED AND TURN RIGHT INTO COLUMBINE AVENUE, PROCEED AND LEFT INTO GOLDEN HIGHWAY, TURN RIGHT INTO HOOF ROAD, PROCEED AND ENTER ELDORADO PARK EXT. 5 TAXI RANK, DROP OFF AND LOAD.

RETURN BACK USING SAME ROUTE

7.1.1.6. SOUTHGATE MALL TAXI RANK (Origin), ENNERDALE 1ST AGAAT TAXI RANK (Destination) -GPOCJ(JSSTA)4005(1001YK10021J00056760)FROM SOUTHGATE MALL TAXI RANK, LOAD, TURN LEFT INTO RIFLE RANGE ROAD, PROCEED AND TURN RIGHT INTO COLUMBINE AVENUE, TURN LEFT INTO GOLDEN HIGHWAY, TURN RIGHT INTO R557, TURN RIGHT INTO JAMES STREET, TURN LEFT INTO CARINA ROAD, TURN LEFT INTO POSEIDON STREET, PROCEED AND TURN LEFT INTO PERCY STREET, TURN RIGHT INTO SEVENTH AVENUE, TURN LEFT INTO UNKNOWN STREET, PROCEED INTO OLIVEN STREET, PROCEED INTO GEORGE STREET, TURN LEFT INTO MIMETIET STREET, PROCEED AND ENTER AGAAT ROAD ENNERDALE TAXI RANK, DROP OFF AND LOAD.

RETURN USING SAME ROUTE

7.1.1.7. KLIPTOWN STATION TAXI RANK (Origin), KLIPTOWN INDUSTRY TAXI RANK (Destination) -GPOCJ(JSSTA)4006(10021K10021L00056762)FROM KLIPTOWN STATION TAXI RANK, LOAD, PROCEED INTO STOCKWELL AVENUE, TURN LEFT INTO EAST ROAD, TURN LEFT INTO KIMBERLEY AVENUE, TURN LEFT INTO CAVENDISH ROAD, TURN RIGHT INTO STOCKWELL AVENUE, DROP OFF AND LOAD,

RETURN BACK USING SAME ROUTE

7.1.1.8. KLIPSPRUIT WEST SHOPPING CENTER TAXI RANK (Origin), JOHANNESBURG/ NATURENA / DOORNFONTEIN/ SOUTHGATE (Destination) - GPOCJ(JSSTA)4007(10021M10021N00056763)FROM KLIPSPRUIT WEST SHOPPING CENTER TAXI RANK, LOAD, PROCEED INTO ST. ETIENNE STREET, TURN LEFT INTO KLIPSPRUIT VALLEY ROAD, PROCEED INTO MAIN ROAD, PROCEED INTO HOOF ROAD, PROCEED INTO JAN DE NECKER DRIVE, TURN RIGHT INTO ROAD FROM VEREENIGING, TURN RIGHT INTO UNKNOWN STREET, PROCEED INTO HEFER STREET, TURN LEFT INTO NICOL AVENUE, TURN RIGHT INTO HEFER STREET, TURN LEFT INTO MALTER STREET, TURN RIGHT INTO JAN DE NECKER AVENUE, TURN LEFT INTO FLORA STREET, TURN RIGHT INTO MAIN ROAD, PROCEED INTO RIFLE RANGE ROAD, TURN LEFT INTO SHAKESPEARE AVENUE, TURN RIGHT INTO ALWEN WEST ROAD, PROCEED INTO DORADO ROAD, TURN RIGHT INTO NORTHERN PARKWAY ROAD, PROCEED INTO ALAMEIN ROAD, TURN LEFT INTO LANDSBOROUGH STREET, TURN RIGHT INTO BOOYSENS ROAD, PROCEED INTO SUAER STREET, PROCEED AND ENTER JOHANNESBURG METRO MALL TAXI RANK, DROP OFF AND LOAD.

RETURN USING SAME ROUTE

7.1.1.9. KLIPSPRUIT WEST SHOPPING CENTER TAXI RANK (Origin), JOHANNESBURG METRO MALL TAXI RANK (Destination) - GPOCJ(JSSTA)4007.A1(10021M1001RW00056764)FROM KLIPSPRUIT WEST SHOPPING CENTER TAXI RANK, LOAD, PROCEED INTO ST. ETIENNE STREET, TURN LEFT INTO KLIPSPRUIT VALLEY ROAD, TURN LEFT INTO FUSCIA ROAD, TURN RIGHT INTO BRIDGE ROAD, TURN LEFT INTO MAIN ROAD, TURN RIGHT INTO UNION AVENUE, PROCEED AND TURN LEFT INTO GOLDEN HIGHWAY, PROCEED AND JOIN N1 NORTH, PROCEED AND JOIN N12 EAST, PROCEED AND JOIN M1 NORTH, PROCEED AND TURN LEFT INTO SAUER STREET, PROCEED AND ENTER JOHANNESBURG METRO MALL TAXI RANK, DROP OFF AND LOAD.

RETURN USING SAME ROUTE

7.1.1.1 FREEDOM PARK (SHOPRITE) TAXI RANK (Origin), LENASIA TAXI RANK (Destination) -GPOCJ(JSSTA)4008(10021O10021P00056765)FREEDOM PARK SHOPRITE TAXI RANK, LOAD, PROCEED INTO JAN DE NECKER DRIVE, PROCEED INTO HOOF ROAD, TURN LEFT INTO CONCORDE ROAD, PROCEED INTO CAVENDISH ROAD, TURN RIGHT INTO KIMBERLEY AVENUE, TURN RIGHT INTO EAST ROAD, TURN LEFT INTO MAIN ROAD, PROCEED INTO KLIPSPRUIT VALLEY ROAD, TIRN RIGHT INTO NIRVANA DRIVE, TURN LEFT INTO LENASIA DRIVE, TURN LEFT INTO ROSE AVENUE, TURN RIGHT INTO ELAND STREET, TURN LEFT INTO ANEMONE AVENUE, PROCEED AND ENTER LENASIA TAXI RANK. (CNR ANEMONE AVENUE AND GEMSBOK STREET)

RETURN USING SAME ROUTE

7.1.1.1 SOUTHGATE MALL TAXI RANK (Origin), JOHANNESBURG DOORNFONTEIN TAXI RANK/ BRAAMFONTEIN/ COMMISSIONER STREET TAXI RANK (Destination) - GPOCJ(JSSTA)4009(1001YK10021T00056766)FROM SOUTHGATE MALL TAXI RANK, LOAD, TURN RIGHT INTO RIFLE RANGE ROAD, TURN LEFT INTO SHAKESPEARE AV EVENUE, TURN RIGHT INTO ALWEN WEST ROAD, PROCEED INTO DORADO AVENUE, TURN RIGHT INTO NORTHERN PARK WAY, PROCEED INTO ALAMEIN ROAD, TURN LEFT INTO LANDSBOROUGH STREET, TURN RIGHT INTO BOOYSENS ROAD, PROCEED INTO SAUER STREET, TURN RIGHT INTO BREE STREET, TURN LEFT INTO END STREET, TURN RIGHT INTO ROCKY STREET, PROCEED INTO ERROR STREET, TURN RIGHT INTO STAIB STREET, PROCEED AND ENTER DOORNFONTEIN TAXI RANK, (CNR STAIB STREET AND ANGLE STREET), DROP OFF AND LOAD.

RETURN USING SAME ROUTE

7.1.1.1 ZAKARIA PARK TAXI RANK (Origin), JOHANNESBURG METRO MALL TAXI RANK (Destination) -GPOCJ(JSSTA)4010(10021U1001RW00056767)FROM ZAKARIA PARK TAXI RANK, LOAD, PROCEED INTO TUMERIC AVENUE, PROCEED INTO CHILLE STREET, TURN RIGHT INTO GOLDEN HIGHWAY, TURN RIGHT INTO JAN DE NECKER DRIVE, PROCEED INTO OLD VEREENIGING ROAD, TURN RIGHT INTO GOLDEN HIGHWAY, TURN RIGHT INTO COLUMBINE AVENUE, TURN LEFT INTO M1 NORTH, PROCEED AND TURN LEFT INTO BOOYSENS ROAD, PROCEED INTO SAUER STREET, PROCEED AND ENTER JOHANNESBURG METRO MALL TAXI RANK, DROP OFF AND LOAD

RETURN USING SAME ROUTE

7.1.1.1 FREEDOM PARK TAXI RANK (Origin), ORANGE FARM BLUE TAXI RANK (Destination) -GPOCJ(JSSTA)4011(10021V10021H00056768)FREEDOM PARK SHOPRITE TAXI RANK, LOAD, PROCEED INTO JAN DE NECKER DRIVE, PROCEED INTO HOOF ROAD, TURN LEFT INTO CONCORDE ROAD, PROCEED INTO CAVENDISH ROAD, PROCEED AND TURN RIGHT INTO GOLDEN HIGHWAY, TURN LEFT INTO UNKNOWN STREET, PROCEED AND ENTER ORANGE FARM BLUE TAXI RANK. DROP OFF AND LOAD

RETURN ROUTE

FROM ORANGE FARM BLUE TAXI RANK, LOAD, TURN RIGHT INTO UNKNOWN STREET, TURN RIGHT INTO GOLDEN HIGHWAY, TURN LEFT INTO UNKNOWN ROAD, PROCEED INTO CAVENDISH ROAD, PROCEED AND TURN RIGHT INTO HOOF ROAD, PROCEED INTO JAN DE NECKER DRIVE, PROCEED AND ENTER FREEDOM PARK TAXI RANK, DROP OFF AND LOAD.

7.1.1.1 KLIPTOWN POST OFFICE WALTER SISULU SQUARE TAXI RANK / ELDORADO PARK (Origin), FREEDOM PARK KLIPTOWN TAXI RANK / NATURENA (Destination) - GPOCJ(JSSTA)4012(10021W10021X00056769)FROM KLIPTOWN WALTER SISULU SQUARE TAXI RANK, LOAD, PROCEED INTO UNION AVENUE, TURN RIGHT INTO MILNERTON STREET, TURN LEFT INTO MAPELABERG ROAD, TURN LEFT INTO WITTERBERG AVENUE, TURN RIGHT INTO UNION AVENUE, TURN LEFT INTO GOLDEN HIGHWAY, TURN LEFT INTO JAN DE NECKER DRIVE, TURN LEFT INTO PARKWAY DRIVE, PROCEED INTO CONVENYOR ROAD, TURN RIGHT INTO FURNACE STREET, TURN RIGHT INTO FOUNDRY STREET, TURN RIGHT INTO GONCORDE ROAD, PROCEED INTO GONCORDE ROAD, PROCEED INTO GONVERYOR ROAD, PROCEED INTO CONCORDE ROAD, PROCEED INTO CAVENDISH ROAD, TURN RIGHT INTO KIMBERLEY AVENUE, TURN RIGHT INTO EAST ROAD, PROCEED INTO GONDARY ROAD, PROCEED AND ENTER FREEDOM PARK KLIPTOWN TAXI RANK, DROP OFF AND LOAD.

RETURN USING SAME ROUTE

7.1.1.1 KLIPTOWN TAXI RANK / ELDORADO PARK (Origin), TO EDGARDALE TAXI RANK (Destination) -GPCOJ(JSSTA)4015(10022010022200056772)PROCEED ON THE N1 NORTH TAKE ROODEPOORT TURN OFF LEFT AND JOINS IN TO MAIN REEF ROAD TURN INTO PRESS STREET JOIN UP WITH LOKOMOTIVE STREET TURN LEFT FROM LOKOMOTIVE STREET TURN LEFT INTO HOOP STREET LEADING UP TO EDGARDALE.

RETURN ON SAME ROUTE.

7.1.1.1 KLIPTOWN TAXI RANK / ELDORADO PARK (Origin), TO VLAKFONTEIN TAXI RANK (Destination) -GPCOJ(JSSTA)4016(10022010022300056773)FROM KLIPTOWN TAXI RANK PROCEED TO UNION ROAD AT KLIPTOWN POST OFFICE. AT POST OFFICE TURN RIGHT INTO BOUNDRY ROAD PROCEED DOWN TO NANCEFIELD INDUSTRIAL AREA JOINING THE GOLDEN HIGHWAY. AT GOLDEN HIGHWAY TURN RIGHT AND PROCEED TO EIKENHOF FOURWAY STOP. AT FOURWAY STOP AT EIKENHOF PROCEED ON THE GOLDEN HIGHWAY UP TO ZACHARIA PARK. AT ZACHARIA PARK FILLING STATION (CALTEX) TURN LEFT OFF THE GOLDEN HIGHWAY ONTO TUMARIC DRIVE. DRIVE STRAIGHT AND TURN RIGHT ONTO CLOVE DRIVE PROCEED STRAIGHT AND TURN RIGHT IN BORAGE STREET. DRIVES ALONG THE ROAD UNTIL BY THE T-JUNCTION TURN LEFT INTO VLAKFONTEIN. NEXT TO JUNCTION TURN LEFT INTO THE NEXT INTERSECTION AT THE TERMINAL.

RETURN TRIP THE SAME

7.1.1.1 KLIPSPRUIT WEST TAXI RANK (Origin), BRAAMFONTEIN INFORMAL TAXI RANK (Destination) -GPCOJ(JSSTA)4017(10022410022500056774)FROM KLIPSPRUIT WEST SHOPPING CENTER TAXI RANK, LOAD, PROCEED INTO ST.ETTIENNE STREET, TURN LEFT INTO KLIPSPRUIT VALLEY ROAD, PROCEED INTO MAIN ROAD, PROCEED INTO HOOF ROAD, PROCEED INTO JAN DE NECKER DRIVE, TURN RIGHT INTO ROAD FROM VEREENIGING, TURN RIGHT INTO UNKNOWN STREET, PROCEED INTO HEFER STREET, TURN LEFT INTO

NICOL AVENUE, TURN RIGHT INTO HEFER STREET, TURN LEFT INOT MALTA STREET, TURN RIGHT INTO JAN DER NECKER AVENUE, TURN LEFT INTO FLORA STREET, TURN RIGHT INTO MAIN ROAD, PROCEED INTO RIFLE RANGE ROAD, TURN LEFT INTO SHAKESPEARE AVENUE, TURN RIGHT INTO ALWEN WEST STREET, PROCEED INTO DORADO ROAD, TURN RIGHT INTO NORTHERN PARKWAY ROAD, PROCEED INTO ALEMIEN ROAD, TURN RIGHT INTO LANDSBROUGH STREET, TURN RIGHT INTO BOOYSENS ROAD, PROCEED INTO SAUER STREET RIGHT INTO BREE STREET– IN BREE STREET TURN RIGHT INTO BE RISSIK STREET, LEFT TO BRAAMFONTEIN AND LEFT INTO DE KORTE UNTIL STATION ROAD, TURNING LEFT AT STATION ROAD AND RIGHT INTO WOLMARANS AND RIGHT ONTO THE M1 SOUTH ON RAMP RETURN TRIP.

7.1.1.1 FREEDOM PARK TAXI RANK (Origin), DOORNFONTEIN INFORMAL TAXI RANK (Destination) -GPCOJ(JSSTA)4018(10021V10022600056775)FROM FREEDOM PARK OLD VEREENIN\GING ROAD INTO GOLDEN HIGHWAY PASS (SUNCITY) DIEPLKOOF PRISON VIA MEREDALE MAIN ROAD INTO SOUTHGATE VIA RIFLE RANGE, LEFT INTO SHAKESPEARE, INTO ALWEN WEST PASS WITPOS AND GOLD REEF CITY, SOUTHDALE SHOPPING CENTRE, BOOYSENS ROAD VIA SELBY INTO SAUER STREET, RIGHT INTO BREE STREET, PROCEED TO DOORNFONTEIN.

ALTERNATIVELY FROM BREE STREET, TURN LEFT INTO RISSIK STREET, TURN LEFT INTO DE KORTE STREET, PROCEED TO BRAAMFONTEIN, DROP OFF AND LOAD.

- 7.1.1.1 SOUTHGATE SHOPPING CENTER TAXI RANK (Origin), ELDORADO PARK/ KLIPTOWN TAXI RANK (Destination) -GPCOJ(JSSTA)4019(10022710022800056776)FROM SOUTHGATE VIA NATURENA ONTO MAIN ROAD TO 2 ALTERNATIVE TURNS. STRAIGHT WITH MAIN ROAD OR RIGHT INTO COLUMBINE, LEFT ONTO GOLDEN HIGHWAY, DOWN MAIN ROAD, LEFT AT FLORA STREET, INTO NATURENA, THROUGH TO OLD VEREENIGING ROAD, TO FREEDOM PARK ACROSS GOLDEN HIGHWAY, INTO MAIN ROAD, INTO EXTENSION AND KLIPSPRUIT WEST, GOLDEN HIGHWAY, PAS DEVLAND, TURN RIGHT AT UNION ROAD TO ELDORADO EXTENSION 2, 6, 7, PROCEED TO KLIPTOWN AND KLIPSPRUIT WEST, DROP OFF AND LOAD.
- 7.1.1.2 KLIPSPRUIT WEST TAXI RANK (Origin), SOUTHGATE SHOPPING CENTER TAXI RANK (Destination) -GPCOJ(JSSTA)4020(10022410022700056778)FROM KLIPSPRUIT WEST SHOPPING CENTRE VIA UNION ROAD, ST. ETTIENE STREET VIA FUSCHIA ROAD, INTO BRIDGE STREET VIA KLIPTOWN POST OFFICE, UNION ROAD ONTO GOLDEN HIGHWAY TURN LEFT INTO GOLDEN HIGHWAY, PASS DEVELAND, DIEPKLOOF PRISON, PROCEED TO SOUTHGATE MALL, DROP OFF AND LOAD.
- 7.1.1.2 ELDORADO PARK/ KLIPTOWN TAXI RANK (Origin), JOHANNESBURG / DOORNFONTEIN/ BRAAMFONTEIN (Destination) - GPCOJ(JSSTA)4021(10022810022900056779)FROM EXTENSION 9 KLIPSPRUIT WEST, EXECTRA INTO MAIN ROAD, CROSSING GOLDEN HIGHWAY INTO FREEDOM PARK ALONG OLD VEREENIGING ROAD. RIGHT INTO NATURENA EXTENSION VIA FLORA STREET, STRIAGHT INTO SUNCITY DIEPKLOOF PRISON, INTO MAIN ROAD TO SOUTHGATE SHOPPING CENTRE, INTO RIFLE RANGE ROAD, LEFT INTO SHAKSPEARE VIA WITSPOS, GOLD REEF CITY INTO SOUTHDALE SHOPPING CENTRE, LEFT INTO LANDSBOROUGH STREET, INTO BOOYSENS ROAD, TO SELBY INTO SAUER STREET, RIGHT INTO BREE STREET, PROCEED TO DOORNFONTEIN.

ALTERNATIVELY FROM BREE STREET, TURN LEFT INTO RISSIK STREET, TURN LEFT INTO DE KORTE STREET, PROCEED TO BRAAMFONTEIN, DROP OFF AND LOAD.

7.1.1.2 SOUTHGATE SHOPPING CENTER TAXI RANK (Origin), CORRONATIONVILLE TAXI RANK (Destination) -GPCOJ(JSSTA)4022(10022710022A00056780)EXIT SOUTHGATE ONTO RIFLE RANGE ROAD TURNING RIGHT, PROCEED TURNING LEFT ONTO NASREC ROAD, PROCEED PAST FNB STADIUM, PROCEED STRIGHT UP TO MAIN REEF ROAD, TURN LEFT ON MAIN REEF ROAD, TURN RIGHT AT LINK ROAD, PROCEED TO NEWCLARE ROAD, PROCEEDING ON PRICE STREET, TURN RIGHT INTO FUEL ROAD, TURN RIGHT INTO OUDSHORING STREET AT THE TAXI RANK.

RETURN TRIP THE SAME.

7.1.1.2 BUSHKOPPIES ELDORADO PARK (Origin), JOHANNESBURG BRAAMFONTEIN (Destination) -GPCOJ(JSSTA)4023(10022B10022C00056782)FROM BUSHKOPPIES TAXI RANK ON THE CORNER OF STOCKWELL AND PALMERSTON STREET, PROCEED ON STEVE WEG, THROUGH BUSHKOPPIES ESTATES, TURNING LEFT INTO MALBOROUGH STREET, JOINING CONCORDE ROAD, TURNING RIGHT ONTO CONCORDE ROAD, JOINING MAIN ROAD, TURN RIGHT, PROCEED UP TO GOLDEN HIGHWAY PROCEED AND JOIN N1 NORTH, PROCEED AND JOIN N12 EAST, PROCEED AND JOIN M1 NORTH, PROCEED AND TURN LEFT INTO BOOYSENS ROAD, PROCEED INTO SAUER STREET, PROCEED AND ENTER JOHANNESBURG METRO MALL TAXI RANK, DROP OFF AND LOAD. 7.1.1.2 NATURENA TAXI RANK/ SUNCITY (Origin), DOORNFONTEIN INFORMAL TAXI RANK (Destination) -GPCOJ(JSSTA)4024(10022D10022600056784)FROM NATURENA TAXI RANK, LOAD, TURN RIGHT INTO JAN DE NECKER STREET, RIGHT INTO MAIN RAOD, PROCEED ONTO RIFLE RANGE ROAD, TURN LEFT ONTO SHAKEPEARE ROAD, PROCEED ONTO NORTHERN PARKWAY ROAD PROCEED PASS GOLD REEF CITY , PROCEED ONTO ALEMEIN STREET, TURN LEFT ONTO LANDSBROUGH ROAD, TURN RIGHT ONTO BOOYSENS ROAD, PROCEED ONTO SAUER STREET, TURN RIGHT ONTO BREE STREET UNTIL DOORNFONTEIN TAXI RANK

RETURN TRIP THE SAME

7.1.1.2 VLAKFONTEIN TAXI RANK (Origin), SOUTHGATE MALL TAXI RANK (Destination) -GPCOJ(JSSTA)4025(10020R1001YK00058553)FROM VLAKFONTEIN TAXI RANK, LOAD, TURN RIGHT INTO GOLDEN HIGHWAY, PROCEED AND PASS ELDORADO PARK, DEVLAND, VIKING AND TURN RIGHT INTO COLUMBINE AVENUE, TURN LEFT INTO SOUTHGATE MALL TAXI RANK, DROP OFF AND LOAD.

RETURN USING SAME ROUTE

FROM VLAKFONTEIN TURN RIGHT INTO GOLDEN HIGHWAY, PROCEED INTO JAN DE NECKER, TURN RIGHT INTO HEFER ROAD, PROCEED INTO NATURENA, TURN LEFT INTO MALTA ROAD,TURN RIGHT INTO JAN DE NECKER ROAD, TURN LEFT INTO FLORA STREET, TURN RIGHT INTO MAIN ROAD, TURN RIGHT INTO COLUMBINE ROAD, TURN LEFT INTO SOUTHGATE.

7.1.1.2 SLOVO PARK TAXI RANK / ELDORADO PARK (Origin), JOHANNESBURG METRO MALL TAXI RANK / BRAAMFONTEIN (Destination) - GPCOJ(JSSTA)4013(10021Y10021Z00056770)FROM SLOVO PARK TAXI RANK, LOAD, PROCEED INTO STOCKWELL AVENUE, TURN LEFT INTO CONCORDE TURN RIGHT INTO HOOF ROAD, GOLDEN HIGHWAY, PROCEED AND JOIN M1 NORTH, PROCEED AND TURN LEFT INTO BOOYSENS ROAD, PROCEED STRAIGHT INTO SAUER STREET, PROCEED AND ENTER JOHANNESBURG METRO MALL TAXI RANK, DROP OFF AND LOAD

RETURN ROUTE

FROM JOHANNESBURG METRO MALL TAXI RANK, LOAD, PROCEED AND TURN RIGHT INTO PIM STREET, TURN RIGHT INTO SIMMONDS STREET, TURN RIGHT INTO ANDERSON STREET, TURN LEFT INTO SAUER STREET, PROCEED INTO BOOYSENS ROAD, PROCEED INTO KIMBERLEY ROAD, PROCEED INTO M1 NORTH, PROCEED INTO GOLDEN HIGHWAY, TURN RIGHT INTO HOOF ROAD, TURN LEFT INTO CONCORDE ROAD, TURN RIGHT INTO STOCKWELL AVENUE, PROCEED AND ENTER SLOVO PARK TAXI RANK, DROP OFF AND LOAD.

7.1.1.2 KLIPTOWN TAXI RANK / ELDORADO PARK (Origin), TO NASREC FNB SOCCER STADIUM/ ORMONDE VIEW / AEROTON (Destination) - GPCOJ(JSSTA)4014(10022010022100056771)FROM KLIPTOWN/ ELDORADO PARK TAXI RANK, LOAD, PROCEED ON TO UNION ROAD. TURN LEFT INTO THE GOLDEN HIGHWAY AND PROCEED ON THE R553 JOINING ADCOCK INGHAM AND TURN RIGHT JOINING NASREC ROAD. PROCEED LEFT DOWN NASREC ROAD PASSING THE EXIBITION CENTRE AND TURN LEFT INTO NASREC.

RETURN ON SAME ROUTE

1) AOGPGP0122149 2) AA ERASMUS 7010095145084	3) 6 ERA STREET, ELDORADO PARK ESTATE,
9	ELDORADO PARK, 1813 JOHANNESBURG
	SOUTHERN SUBURBS TRANSPORT SERVICES
4) LGPGP0166097 Transfer of OL	5) 1 x 15 (Seating)
6)	Gazette Number: GPGWR296(MBT) (04 Jul 2017)
,	

- 7.1.) Proposed List of Routes
- 7.1.1.) Minibus taxi-type service
- 7.1.1.1. KLIPTOWN TAXI RANK / ELDORADO PARK (Origin), TO NASREC FNB SOCCER STADIUM/ ORMONDE VIEW / AEROTON (Destination) - GPCOJ(JSSTA)4014(10022010022100056771)FROM KLIPTOWN/ ELDORADO PARK TAXI RANK, LOAD, PROCEED ON TO UNION ROAD. TURN LEFT INTO THE GOLDEN HIGHWAY AND PROCEED ON THE R553 JOINING ADCOCK INGHAM AND TURN RIGHT JOINING NASREC ROAD. PROCEED LEFT DOWN NASREC ROAD PASSING THE EXIBITION CENTRE AND TURN LEFT INTO NASREC.

RETURN ON SAME ROUTE

7.1.1.2. KLIPTOWN TAXI RANK / ELDORADO PARK (Origin), TO EDGARDALE TAXI RANK (Destination) -GPCOJ(JSSTA)4015(10022010022200056772)PROCEED ON THE N1 NORTH TAKE ROODEPOORT TURN OFF LEFT AND JOINS IN TO MAIN REEF ROAD TURN INTO PRESS STREET JOIN UP WITH LOKOMOTIVE STREET TURN LEFT FROM LOKOMOTIVE STREET TURN LEFT INTO HOOP STREET LEADING UP TO EDGARDALE.

RETURN ON SAME ROUTE.

7.1.1.3. KLIPTOWN TAXI RANK / ELDORADO PARK (Origin), TO VLAKFONTEIN TAXI RANK (Destination) -GPCOJ(JSSTA)4016(10022010022300056773)FROM KLIPTOWN TAXI RANK PROCEED TO UNION ROAD AT KLIPTOWN POST OFFICE. AT POST OFFICE TURN RIGHT INTO BOUNDRY ROAD PROCEED DOWN TO NANCEFIELD INDUSTRIAL AREA JOINING THE GOLDEN HIGHWAY. AT GOLDEN HIGHWAY TURN RIGHT AND PROCEED TO EIKENHOF FOURWAY STOP. AT FOURWAY STOP AT EIKENHOF PROCEED ON THE GOLDEN HIGHWAY UP TO ZACHARIA PARK. AT ZACHARIA PARK FILLING STATION (CALTEX) TURN LEFT OFF THE GOLDEN HIGHWAY ONTO TUMARIC DRIVE. DRIVE STRAIGHT AND TURN RIGHT ONTO CLOVE DRIVE PROCEED STRAIGHT AND TURN RIGHT IN BORAGE STREET. DRIVES ALONG THE ROAD UNTIL BY THE T-JUNCTION TURN LEFT INTO VLAKFONTEIN. NEXT TO JUNCTION TURN LEFT INTO THE NEXT INTERSECTION AT THE TERMINAL.

RETURN TRIP THE SAME

- 7.1.1.4. KLIPSPRUIT WEST TAXI RANK (Origin), BRAAMFONTEIN INFORMAL TAXI RANK (Destination) -GPCOJ(JSSTA)4017(10022410022500056774)FROM KLIPSPRUIT WEST SHOPPING CENTER TAXI RANK, LOAD, PROCEED INTO ST.ETTIENNE STREET, TURN LEFT INTO KLIPSPRUIT VALLEY ROAD, PROCEED INTO MAIN ROAD, PROCEED INTO HOOF ROAD, PROCEED INTO JAN DE NECKER DRIVE, TURN RIGHT INTO ROAD FROM VEREENIGING, TURN RIGHT INTO UNKNOWN STREET, PROCEED INTO HEFER STREET, TURN LEFT INTO NICOL AVENUE, TURN RIGHT INTO HEFER STREET, TURN LEFT INOT MALTA STREET, TURN RIGHT INTO JAN DER NECKER AVENUE, TURN LEFT INTO FLORA STREET, TURN RIGHT INTO ALWEN WEST STREET, PROCEED INTO DORADO, TURN LEFT INTO SHAKESPEARE AVENUE, TURN RIGHT INTO ALWEN WEST STREET, PROCEED INTO DORADO ROAD, TURN RIGHT INTO NORTHERN PARKWAY ROAD, PROCEED INTO ALEMIEN ROAD, TURN RIGHT INTO LANDSBROUGH STREET, TURN RIGHT INTO BOOYSENS ROAD, PROCEED INTO SAUER STREET RIGHT INTO DE KORTE UNTIL STATION ROAD, TURNING LEFT AT STATION ROAD AND RIGHT INTO WOLMARANS AND RIGHT ONTO THE M1 SOUTH ON RAMP RETURN TRIP.
- 7.1.1.5. FREEDOM PARK TAXI RANK (Origin), DOORNFONTEIN INFORMAL TAXI RANK (Destination) -GPCOJ(JSSTA)4018(10021V10022600056775)FROM FREEDOM PARK OLD VEREENIN\GING ROAD INTO GOLDEN HIGHWAY PASS (SUNCITY) DIEPLKOOF PRISON VIA MEREDALE MAIN ROAD INTO SOUTHGATE VIA RIFLE RANGE, LEFT INTO SHAKESPEARE, INTO ALWEN WEST PASS WITPOS AND GOLD REEF CITY, SOUTHDALE SHOPPING CENTRE, BOOYSENS ROAD VIA SELBY INTO SAUER STREET, RIGHT INTO BREE STREET, PROCEED TO DOORNFONTEIN.

ALTERNATIVELY FROM BREE STREET, TURN LEFT INTO RISSIK STREET, TURN LEFT INTO DE KORTE STREET, PROCEED TO BRAAMFONTEIN, DROP OFF AND LOAD.

- 7.1.1.6. SOUTHGATE SHOPPING CENTER TAXI RANK (Origin), ELDORADO PARK/ KLIPTOWN TAXI RANK (Destination) -GPCOJ(JSSTA)4019(10022710022800056776)FROM SOUTHGATE VIA NATURENA ONTO MAIN ROAD TO 2 ALTERNATIVE TURNS. STRAIGHT WITH MAIN ROAD OR RIGHT INTO COLUMBINE, LEFT ONTO GOLDEN HIGHWAY, DOWN MAIN ROAD, LEFT AT FLORA STREET, INTO NATURENA, THROUGH TO OLD VEREENIGING ROAD, TO FREEDOM PARK ACROSS GOLDEN HIGHWAY, INTO MAIN ROAD, INTO EXTENSION AND KLIPSPRUIT WEST, GOLDEN HIGHWAY, PAS DEVLAND, TURN RIGHT AT UNION ROAD TO ELDORADO EXTENSION 2, 6, 7, PROCEED TO KLIPTOWN AND KLIPSPRUIT WEST, DROP OFF AND LOAD.
- 7.1.1.7. KLIPSPRUIT WEST TAXI RANK (Origin), SOUTHGATE SHOPPING CENTER TAXI RANK (Destination) -GPCOJ(JSSTA)4020(10022410022700056778)FROM KLIPSPRUIT WEST SHOPPING CENTRE VIA UNION ROAD, ST. ETTIENE STREET VIA FUSCHIA ROAD, INTO BRIDGE STREET VIA KLIPTOWN POST OFFICE, UNION ROAD ONTO GOLDEN HIGHWAY TURN LEFT INTO GOLDEN HIGHWAY, PASS DEVELAND, DIEPKLOOF PRISON, PROCEED TO SOUTHGATE MALL, DROP OFF AND LOAD.
- 7.1.1.8. ELDORADO PARK/ KLIPTOWN TAXI RANK (Origin), JOHANNESBURG / DOORNFONTEIN/ BRAAMFONTEIN (Destination) - GPCOJ(JSSTA)4021(10022810022900056779)FROM EXTENSION 9 KLIPSPRUIT WEST, EXECTRA INTO MAIN ROAD, CROSSING GOLDEN HIGHWAY INTO FREEDOM PARK ALONG OLD VEREENIGING ROAD. RIGHT INTO NATURENA EXTENSION VIA FLORA STREET, STRIAGHT INTO SUNCITY DIEPKLOOF PRISON, INTO MAIN ROAD TO SOUTHGATE SHOPPING CENTRE, INTO RIFLE RANGE ROAD, LEFT INTO SHAKSPEARE VIA WITSPOS, GOLD REEF CITY INTO SOUTHDALE SHOPPING CENTRE, LEFT INTO LANDSBOROUGH STREET, INTO BOOYSENS ROAD, TO SELBY INTO SAUER STREET, RIGHT INTO BREE STREET, PROCEED TO DOORNFONTEIN.

ALTERNATIVELY FROM BREE STREET, TURN LEFT INTO RISSIK STREET, TURN LEFT INTO DE KORTE STREET, PROCEED TO BRAAMFONTEIN, DROP OFF AND LOAD.

7.1.1.9. SOUTHGATE SHOPPING CENTER TAXI RANK (Origin), CORRONATIONVILLE TAXI RANK (Destination) -GPCOJ(JSSTA)4022(10022710022A00056780)EXIT SOUTHGATE ONTO RIFLE RANGE ROAD TURNING RIGHT, PROCEED TURNING LEFT ONTO NASREC ROAD, PROCEED PAST FNB STADIUM, PROCEED STRIGHT UP TO MAIN REEF ROAD, TURN LEFT ON MAIN REEF ROAD, TURN RIGHT AT LINK ROAD, PROCEED TO NEWCLARE ROAD, PROCEEDING ON PRICE STREET, TURN RIGHT INTO FUEL ROAD, TURN RIGHT INTO OUDSHORING STREET AT THE TAXI RANK.

RETURN TRIP THE SAME.

- 7.1.1.1 BUSHKOPPIES ELDORADO PARK (Origin), JOHANNESBURG BRAAMFONTEIN (Destination) -GPCOJ(JSSTA)4023(10022B10022C00056782)FROM BUSHKOPPIES TAXI RANK ON THE CORNER OF STOCKWELL AND PALMERSTON STREET, PROCEED ON STEVE WEG, THROUGH BUSHKOPPIES ESTATES, TURNING LEFT INTO MALBOROUGH STREET, JOINING CONCORDE ROAD, TURNING RIGHT ONTO CONCORDE ROAD, JOINING MAIN ROAD, TURN RIGHT, PROCEED UP TO GOLDEN HIGHWAY PROCEED AND JOIN N1 NORTH, PROCEED AND JOIN N12 EAST, PROCEED AND JOIN M1 NORTH, PROCEED AND TURN LEFT INTO BOOYSENS ROAD, PROCEED INTO SAUER STREET, PROCEED AND ENTER JOHANNESBURG METRO MALL TAXI RANK, DROP OFF AND LOAD.
- 7.1.1.1 NATURENA TAXI RANK/ SUNCITY (Origin), DOORNFONTEIN INFORMAL TAXI RANK (Destination) -GPCOJ(JSSTA)4024(10022D10022600056784)FROM NATURENA TAXI RANK, LOAD, TURN RIGHT INTO JAN DE NECKER STREET, RIGHT INTO MAIN RAOD, PROCEED ONTO RIFLE RANGE ROAD, TURN LEFT ONTO SHAKEPEARE ROAD, PROCEED ONTO NORTHERN PARKWAY ROAD PROCEED PASS GOLD REEF CITY , PROCEED ONTO ALEMEIN STREET, TURN LEFT ONTO LANDSBROUGH ROAD, TURN RIGHT ONTO BOOYSENS ROAD, PROCEED ONTO SAUER STREET, TURN RIGHT ONTO BREE STREET UNTIL DOORNFONTEIN TAXI RANK

RETURN TRIP THE SAME

7.1.1.1 VLAKFONTEIN TAXI RANK (Origin), SOUTHGATE MALL TAXI RANK (Destination) -GPCOJ(JSSTA)4025(10020R1001YK00058553)FROM VLAKFONTEIN TAXI RANK, LOAD, TURN RIGHT INTO GOLDEN HIGHWAY, PROCEED AND PASS ELDORADO PARK, DEVLAND, VIKING AND TURN RIGHT INTO COLUMBINE AVENUE, TURN LEFT INTO SOUTHGATE MALL TAXI RANK, DROP OFF AND LOAD.

RETURN USING SAME ROUTE

FROM VLAKFONTEIN TURN RIGHT INTO GOLDEN HIGHWAY, PROCEED INTO JAN DE NECKER, TURN RIGHT INTO HEFER ROAD, PROCEED INTO NATURENA, TURN LEFT INTO MALTA ROAD,TURN RIGHT INTO JAN DE NECKER ROAD, TURN LEFT INTO FLORA STREET, TURN RIGHT INTO MAIN ROAD, TURN RIGHT INTO COLUMBINE ROAD, TURN LEFT INTO SOUTHGATE.

7.1.1.1 ELDORADO PARK EXT 9 TAXI RANK / KLIPTOWN TAXI RANK (Origin), JOHANNESBURG DOORNFONTEIN TAXI RANK (Destination) - GPCOJ(JSSTA)4001(10021E10021F00056752)FROM ELDORADO PARK EXTENSION 9 TAXI RANK, LOAD, PROCEED INTO ST.VINCENT STREET, TURN LET INTO EAST ROAD, PROCEED INTO BOUNDARY ROAD, TURN RIGHT INTO UNION AVENUE, TURN RIGHT INTO BUCKINGHAM AVENUE, TURN LEFT INTO ANYESBURY AVENUE, TURN RIGHT INTO SYD MOLENA STREET, TURN LEFT INTO GEORGE ELLIOT AVENUE, PROCEED AND TURN LEFT INTO CAVENDISH STREET, TURN RIGHT INTO UNION AVENUE, TURN RIGHT INTO MILNERTON STREET, TURN LEFT INTO MAPELABERG ROAD, TUN LEFT INTO WITTEBERG AVENUE, TURN RIGHT INTO UNION AVENUE, TURN LEFT INTO GOLDEN HIGHWAY, TURN RIGHT INTO MAIN ROAD, TURN RIGHT INTO COLUMBINE AVENUE, TURN LEFT INTO MORTH, PROCEED AND RETURN LEFT INTO CROWNWOOD ROAD, TURN RIGHT INTO NORTHERN PARKWAY ROAD, PROCEED INTO ALEMEIN ROAD, TURN LEFT INTO LANDBROUGH STREET, TURN RIGHT INTO BOOYSENS ROAD, PROCEED INTO SAUER STREET, TURN RIGHT INTO BREE STREET, TURN RIGHT INTO BOOYSENS ROAD, PROCEED INTO SAUER STREET, TURN RIGHT INTO BREE STREET, TURN RIGHT INTO END STREET, TURN RIGHT INTO ROCKY STREET, PROCEED INTO ERROR STREET, TURN RIGHT INTO STAIB STREET, PROCEED AND ENTER DOORNFONTEIN TAXI RANK, (CNR. STAIB AND ANGLE STREET)

RETURN ROUTE:

FROM DOORNFONTEIN TAXI RANK, LOAD PROCEED INTO ANGLE STREET, TURN RIGHT INTO VAN BEEK STREET, TURN LEFT INTO ERROR STREET, TURN LEFT INTO HEIDELBERG STREET, PROCEED AND JOIN M2 WEST, PROCEED AND JOIN GOLDEN HIHGWAY, TURN RIGHT INTO UNION AVENUE, TURN LEFT INTO WITTEBERG AVENUE, TURN RIGHT INTO MAPELBERG ROAD, TURN RIGHT INTO MILNERTON STREET, TURN LEFT INTO UNION AVENUE, TURN LEFT INTO BOUNDARY ROAD, PROCEED INTO EAST ROAD, TURN RIGHT INTO ST. VINCENT STREET, PROCEED AND ENTER ELDORADO PARK EXT 9 TAXI RANK, DROP OFF AND LOAD.

7.1.1.1 KLIPTOWN (WALTER SISULU SQUARE TAXI RANK) / ELDORADO PARK (Origin), ORANGE FARM BLUE TAXI RANK

(Destination) - GPCOJ(JSSTA)4002(10021G10021H00056753)FROM KLPTOWN WALTER SISULU SQUARE TAXI RANK, LOAD, PROCEED INTO MAIN ROAD, TURN RIGHT INTO BRIDGE ROAD, TURN LEFT INTO FUSCHIA ROAD, TURN RIGHT INTO KLIPSPRUIT VALLEY ROAD, PROCEED INTO R558, TURN LEFT INTO R557, TURN RIGHT INTO GOLDEN HIGHWAY, TURN LEFT INTO UNKNOWN STREET, PROCEED AND ENTER ORANGE FARM BLUE TAXI RANK, DROP OFF AND LOAD.

RETURNING USING SAME ROUTE:

7.1.1.1 KLIPTOWN (WALTER SISULU SQUARE TAXI RANK) / ELDORADO PARK (Origin), LENASIA TAXI RANK (Destination) - GPCOJ(JSSTA)4003(10021G10021P00056754)FROM KLIPTON WALTER SISULU SQUARE TAXI RANK, LOAD, PROCEED INTO MAIN ROAD, TURN RIGHT INTO BRIDGE ROAD, TURN LEFT INTO FUSCIA ROAD, TURN RIGHT INTO KLIPSPRUIT VALLEY ROAD, TURN RIGHT INTO NIRVANA DRIVE, TURN LEFT INTO LENASIA DRIVE, TURN LEFT INTO ROSE AVENUE, TURN RIGHT INTO ELAND STREET, TURN RIGHT INTO ANEMONE AVENUE, PROCEED AND ENTER LENASIA TAXI RANK, (CNR ANEMONE AVENUE AND GEMSBOK STREET), DROP OFF AND LOAD.

RETURN USING SAME ROUTE

7.1.1.1 SOUTHGATE MALL TAXI RANK (Origin), ELDORADO PARK EXTENSION 5 TAXI RANK / KLIPTOWN TAXI RANK / NATURENA (Destination) - GPCOJ(JSSTA)4004(1001YK10021I00056756)FROM SOUTHGATE MALL TAXI RANK, LOAD, PROCEED AND TURN RIGHT INTO COLUMBINE AVENUE, TURN LEFT INTO MAIN ROAD, TURN LEFT INTO FLORA STREET, TURN RIGHT INTO JAN DE NECKER AVENUE, TURN LEFT INTO MALTA ROAD, TURN RIGHT INTO HEFER STREET, TURN LEFT INTO NICOL AVENUE, TURN RIGHT INTO HEFER STREET, PROCEED AND TURN LEFT INTO NICOL AVENUE, TURN RIGHT INTO HEFER STREET, PROCEED AND TURN LEFT INTO ROAD FROM VEREENIGING, TURN LEFT INTO JAN DE NECKER AVENUE, PROCEED INTO HOOF ROAD, PROCEED AND ENTER ELDORADO PARK EXT. 5 TAXI RANK, DROP OFF AND LOAD.

RETURN USING SAME ROUTE

7.1.1.1 SOUTHGATE MALL TAXI RANK (Origin), ELDORADO PARK EXTENSION 5 TAXI RANK / KLIPTOWN TAXI RANK / NATURENA (Destination) - GPOCJ(JSSTA)4004.A1(1001YK10021I00056757)FROM SOUTHGATE MALL TAXI RANK, LOAD, PROCEED AND TURN RIGHT INTO COLUMBINE AVENUE, PROCEED AND LEFT INTO GOLDEN HIGHWAY, TURN RIGHT INTO HOOF ROAD, PROCEED AND ENTER ELDORADO PARK EXT. 5 TAXI RANK, DROP OFF AND LOAD.

RETURN BACK USING SAME ROUTE

7.1.1.1 SOUTHGATE MALL TAXI RANK (Origin), ENNERDALE 1ST AGAAT TAXI RANK (Destination) -GPOCJ(JSSTA)4005(1001YK10021J00056760)FROM SOUTHGATE MALL TAXI RANK, LOAD,TURN LEFT INTO RIFLE RANGE ROAD, PROCEED AND TURN RIGHT INTO COLUMBINE AVENUE, TURN LEFT INTO GOLDEN HIGHWAY, TURN RIGHT INTO R557, TURN RIGHT INTO JAMES STREET, TURN LEFT INTO CARINA ROAD, TURN LEFT INTO POSEIDON STREET, PROCEED AND TURN LEFT INTO PERCY STREET, TURN RIGHT INTO SEVENTH AVENUE, TURN LEFT INTO UNKNOWN STREET, PROCEED INTO OLIVEN STREET, PROCEED INTO GEORGE STREET, TURN LEFT INTO MIMETIET STREET, PROCEED AND ENTER AGAAT ROAD ENNERDALE TAXI RANK, DROP OFF AND LOAD.

RETURN USING SAME ROUTE

7.1.1.1 KLIPTOWN STATION TAXI RANK (Origin), KLIPTOWN INDUSTRY TAXI RANK (Destination) -GPOCJ(JSSTA)4006(10021K10021L00056762)FROM KLIPTOWN STATION TAXI RANK, LOAD, PROCEED INTO STOCKWELL AVENUE, TURN LEFT INTO EAST ROAD, TURN LEFT INTO KIMBERLEY AVENUE, TURN LEFT INTO CAVENDISH ROAD, TURN RIGHT INTO STOCKWELL AVENUE, DROP OFF AND LOAD,

RETURN BACK USING SAME ROUTE

7.1.1.2 KLIPSPRUIT WEST SHOPPING CENTER TAXI RANK (Origin), JOHANNESBURG/ NATURENA / DOORNFONTEIN/ SOUTHGATE (Destination) - GPOCJ(JSSTA)4007(10021M10021N00056763)FROM KLIPSPRUIT WEST SHOPPING CENTER TAXI RANK, LOAD, PROCEED INTO ST. ETIENNE STREET, TURN LEFT INTO KLIPSPRUIT VALLEY ROAD, PROCEED INTO MAIN ROAD, PROCEED INTO HOOF ROAD, PROCEED INTO JAN DE NECKER DRIVE, TURN RIGHT INTO ROAD FROM VEREENIGING, TURN RIGHT INTO UNKNOWN STREET, PROCEED INTO HEFER STREET, TURN LEFT INTO NICOL AVENUE, TURN RIGHT INTO HEFER STREET, TURN LEFT INTO MALTER STREET, TURN RIGHT INTO JAN DE NECKER AVENUE, TURN LEFT INTO FLORA STREET, TURN RIGHT INTO MAIN ROAD, PROCEED INTO RIFLE RANGE ROAD, TURN LEFT INTO SHAKESPEARE AVENUE, TURN RIGHT INTO ALWEN WEST ROAD, PROCEED INTO DORADO ROAD, TURN RIGHT INTO NORTHERN PARKWAY ROAD, PROCEED INTO ALAMEIN ROAD, TURN LEFT INTO LANDSBOROUGH STREET, TURN RIGHT INTO BOOYSENS ROAD, PROCEED INTO SUAER STREET, PROCEED AND ENTER JOHANNESBURG METRO MALL TAXI RANK,

DROP OFF AND LOAD.

RETURN USING SAME ROUTE

7.1.1.2 KLIPSPRUIT WEST SHOPPING CENTER TAXI RANK (Origin), JOHANNESBURG METRO MALL TAXI RANK (Destination) - GPOCJ(JSSTA)4007.A1(10021M1001RW00056764)FROM KLIPSPRUIT WEST SHOPPING CENTER TAXI RANK, LOAD, PROCEED INTO ST. ETIENNE STREET, TURN LEFT INTO KLIPSPRUIT VALLEY ROAD, TURN LEFT INTO FUSCIA ROAD, TURN RIGHT INTO BRIDGE ROAD, TURN LEFT INTO MAIN ROAD, TURN RIGHT INTO UNION AVENUE, PROCEED AND TURN LEFT INTO GOLDEN HIGHWAY, PROCEED AND JOIN N1 NORTH, PROCEED AND JOIN N12 EAST, PROCEED AND JOIN M1 NORTH, PROCEED AND TURN LEFT INTO SAUER STREET, PROCEED AND ENTER JOHANNESBURG METRO MALL TAXI RANK, DROP OFF AND LOAD.

RETURN USING SAME ROUTE

7.1.1.2 FREEDOM PARK (SHOPRITE) TAXI RANK (Origin), LENASIA TAXI RANK (Destination) -

GPOCJ(JSSTA)4008(10021010021P00056765) FREEDOM PARK SHOPRITE TAXI RANK, LOAD, PROCEED INTO JAN DE NECKER DRIVE, PROCEED INTO HOOF ROAD, TURN LEFT INTO CONCORDE ROAD, PROCEED INTO CAVENDISH ROAD, TURN RIGHT INTO KIMBERLEY AVENUE, TURN RIGHT INTO EAST ROAD, TURN LEFT INTO MAIN ROAD, PROCEED INTO KLIPSPRUIT VALLEY ROAD, TIRN RIGHT INTO NIRVANA DRIVE, TURN LEFT INTO LENASIA DRIVE, TURN LEFT INTO ROSE AVENUE, TURN RIGHT INTO ELAND STREET, TURN LEFT INTO ANEMONE AVENUE, PROCEED AND ENTER LENASIA TAXI RANK. (CNR ANEMONE AVENUE AND GEMSBOK STREET)

RETURN USING SAME ROUTE

7.1.1.2 SOUTHGATE MALL TAXI RANK (Origin), JOHANNESBURG DOORNFONTEIN TAXI RANK/ BRAAMFONTEIN/ COMMISSIONER STREET TAXI RANK (Destination) - GPOCJ(JSSTA)4009(1001YK10021T00056766)FROM SOUTHGATE MALL TAXI RANK, LOAD, TURN RIGHT INTO RIFLE RANGE ROAD, TURN LEFT INTO SHAKESPEARE AV EVENUE, TURN RIGHT INTO ALWEN WEST ROAD, PROCEED INTO DORADO AVENUE, TURN RIGHT INTO NORTHERN PARK WAY, PROCEED INTO ALAMEIN ROAD, TURN LEFT INTO LANDSBOROUGH STREET, TURN RIGHT INTO BOOYSENS ROAD, PROCEED INTO SAUER STREET, TURN RIGHT INTO BOOYSENS ROAD, PROCEED INTO SAUER STREET, TURN RIGHT INTO BOOYSENS ROAD, PROCEED INTO ROCKY STREET, PROCEED INTO BREE STREET, TURN LEFT INTO END STREET, TURN RIGHT INTO ROCKY STREET, PROCEED INTO ERROR STREET, TURN RIGHT INTO STAIB STREET, PROCEED AND ENTER DOORNFONTEIN TAXI RANK, (CNR STAIB STREET AND ANGLE STREET), DROP OFF AND LOAD.

RETURN USING SAME ROUTE

7.1.1.2 ZAKARIA PARK TAXI RANK (Origin), JOHANNESBURG METRO MALL TAXI RANK (Destination) -GPOCJ(JSSTA)4010(10021U1001RW00056767)FROM ZAKARIA PARK TAXI RANK, LOAD, PROCEED INTO TUMERIC AVENUE, PROCEED INTO CHILLE STREET, TURN RIGHT INTO GOLDEN HIGHWAY, TURN RIGHT INTO JAN DE NECKER DRIVE, PROCEED INTO OLD VEREENIGING ROAD, TURN RIGHT INTO GOLDEN HIGHWAY, TURN RIGHT INTO COLUMBINE AVENUE, TURN LEFT INTO M1 NORTH, PROCEED AND TURN LEFT INTO BOOYSENS ROAD, PROCEED INTO SAUER STREET, PROCEED AND ENTER JOHANNESBURG METRO MALL TAXI RANK, DROP OFF AND LOAD

RETURN USING SAME ROUTE

7.1.1.2 FREEDOM PARK TAXI RANK (Origin), ORANGE FARM BLUE TAXI RANK (Destination) -GPOCJ(JSSTA)4011(10021V10021H00056768)FREEDOM PARK SHOPRITE TAXI RANK, LOAD, PROCEED INTO JAN DE NECKER DRIVE, PROCEED INTO HOOF ROAD, TURN LEFT INTO CONCORDE ROAD, PROCEED INTO CAVENDISH ROAD, PROCEED AND TURN RIGHT INTO GOLDEN HIGHWAY, TURN LEFT INTO UNKNOWN STREET, PROCEED AND ENTER ORANGE FARM BLUE TAXI RANK. DROP OFF AND LOAD

RETURN ROUTE

FROM ORANGE FARM BLUE TAXI RANK, LOAD, TURN RIGHT INTO UNKNOWN STREET, TURN RIGHT INTO GOLDEN HIGHWAY, TURN LEFT INTO UNKNOWN ROAD, PROCEED INTO CAVENDISH ROAD, PROCEED AND TURN RIGHT INTO HOOF ROAD, PROCEED INTO JAN DE NECKER DRIVE, PROCEED AND ENTER FREEDOM PARK TAXI RANK, DROP OFF AND LOAD.

7.1.1.2 KLIPTOWN POST OFFICE WALTER SISULU SQUARE TAXI RANK / ELDORADO PARK (Origin), FREEDOM PARK KLIPTOWN TAXI RANK / NATURENA (Destination) - GPOCJ(JSSTA)4012(10021W10021X00056769)FROM KLIPTOWN WALTER SISULU SQUARE TAXI RANK, LOAD, PROCEED INTO UNION AVENUE, TURN RIGHT INTO MILNERTON STREET, TURN LEFT INTO MAPELABERG ROAD, TURN LEFT INTO WITTERBERG AVENUE, TURN RIGHT INTO UNION AVENUE, TURN LEFT INTO GOLDEN HIGHWAY, TURN LEFT INTO JAN DE NECKER DRIVE,

TURN LEFT INTO PARKWAY DRIVE, PROCEED INTO CONVENYOR ROAD, TURN RIGHT INTO FURNACE STREET, TURN RIGHT INTO FOUNDRY STREET, TURN RIGHT INTO AAMBEELD STREET, TURN RIGHT INTO FUSIE STREET, TURN RIGHT INTO CONVERYOR ROAD, PROCEED INTO PARKWAY DRIVE, TURN RIGHT INTO JAN DE NECKER DRIVE, PROCEED INTO HOOF ROAD, TURN LEFT INTO CONCORDE ROAD, PROCEED INTO CAVENDISH ROAD, TURN RIGHT INTO KIMBERLEY AVENUE, TURN RIGHT INTO EAST ROAD, PROCEED INTO BOUNDARY ROAD, PROCEED AND ENTER FREEDOM PARK KLIPTOWN TAXI RANK, DROP OFF AND LOAD.

RETURN USING SAME ROUTE

7.1.1.2 SLOVO PARK TAXI RANK / ELDORADO PARK (Origin), JOHANNESBURG METRO MALL TAXI RANK / BRAAMFONTEIN (Destination) - GPCOJ(JSSTA)4013(10021Y10021Z00056770)FROM SLOVO PARK TAXI RANK, LOAD, PROCEED INTO STOCKWELL AVENUE, TURN LEFT INTO CONCORDE TURN RIGHT INTO HOOF ROAD, GOLDEN HIGHWAY, PROCEED AND JOIN M1 NORTH, PROCEED AND TURN LEFT INTO BOOYSENS ROAD, PROCEED STRAIGHT INTO SAUER STREET, PROCEED AND ENTER JOHANNESBURG METRO MALL TAXI RANK, DROP OFF AND LOAD

RETURN ROUTE

FROM JOHANNESBURG METRO MALL TAXI RANK, LOAD, PROCEED AND TURN RIGHT INTO PIM STREET, TURN RIGHT INTO SIMMONDS STREET, TURN RIGHT INTO ANDERSON STREET, TURN LEFT INTO SAUER STREET, PROCEED INTO BOOYSENS ROAD, PROCEED INTO KIMBERLEY ROAD, PROCEED INTO M1 NORTH, PROCEED INTO GOLDEN HIGHWAY, TURN RIGHT INTO HOOF ROAD, TURN LEFT INTO CONCORDE ROAD, TURN RIGHT INTO STOCKWELL AVENUE, PROCEED AND ENTER SLOVO PARK TAXI RANK, DROP OFF AND LOAD.

5) 1 x 15 (Seating)

5) 1 x 13 (Seating)

3) WESTONARIA, WESTONARIA, WESTONARIA, 1900

Gazette Number: GPGWR296(MBT) (04 Jul 2017)

3) 5470 EXT 3A, RIETFVALLEI, MOGALE CITY, 1754 KAGISO JHB BARA TRANSPORT SERVICES

Gazette Number: GPGWR296(MBT) (04 Jul 2017)

GREATER WESTONARIA TRANSPORT SERVICES

1) AOGPGP0122168 2) GJ DHLAMINI 8106065411081 9

- 4) LGPGP016051 Transfer of OL
- 6)

7.1.) Proposed List of Routes

7.1.1.) Minibus taxi-type service

7.1.1.1. BEKKERSDAL MAIN TAXI RANK KHOMO-EA-HLABA (Origin), RANDFONTEIN STATION MAIN TAXI RANK (Destination) - GPWRDMGWTS0525(1000141001G110050398)FROM KHOMO-EA-HLABA STREET, LOAD, TURN RIGHT INTO R28 TO RANDFONTEIN, PROCEED TO PELZVALLEY ROAD, DROP OFF AND PICK UP ALONG THE ROAD, PROCEED TO SEGAETSHO ROAD, DROP OFF AND PICK UP, PROCEED TO NGQONYELA STREET, DROP OFF AND PICK UP, PROCEED TO FOUR WAY STOP, DROP OFF, PROCEED TO RANDFONTEIN MAIN REEF ROAD, TURN LEFT INTO TWEEDE STREET, AND TURN RIGHT INTO VILLAGE STREET, DROP OFF, PROCEED TO SUTHERLAND STREET, TURN LEFT AND ENTER RANDFONTEIN STATION MAIN TAXI RANK, DROP OFF AND LOAD AND RETURN SAME ROUTE.

- 1) AOGPGP0122195 2) J SEFATSE 6812255570089
- 4) LGPGP0120140 Transfer of OL

6)

8

- 7.1.) Proposed List of Routes
- 7.1.1.) Minibus taxi-type service
- 7.1.1.1. LERATONG HOSPITAL MAIN TAXI RANK (Origin), JOHANNESBURG PARK CITY MAIN TAXI RANK (Destination) -GPWRDMKJBTS0601(1001H91001KS10053947)DEPART FROM LERATONG HOSPITAL MAIN TAXI RANK, TURN RIGHT INTO ADCOCK STREET, PROCEED TO THE INTERCECTION AND TURN LEFT INTO MAIN REEF ROAD, PROCEED PASS ROODEPOORT, PASS ROBERTSVILLE, PASS STORMHILL, PASS HIGH GATE SHOPPING CENTER, PROCEED WITH R41 PASS CRISIS, PAS FORDSBURG, PROCEDD PASS JHB CENTRAL POLICE STATION INTO MARKET STREET, TURN LEFT INTO SOUR STREET, PROCEED AND TURN RIGHT INTO BREE STREE, PROCEED AND TURN LEFT INTO RISSIK STREET, TURN RIGHT INTO DE VILLIERS STREET, TURN LEFT INTO WANDERES STREET, PROCEED INTO JHB PARK CITY MAIN TAXI RANK.

RETURN TRIP: TURN RIGHT INTO WONDERES STREET, TURN RIGHT INTO DE VILLIERS, TURN RIGHT INTO RISSKIK, PROCEED AND TURN LEFT INTO WOLMARANS STREET, PROCEED AND TURN RIGHT INTO MI SOUTH, TURN RIGHT INTO M2 WEST ROODEPORT, PROCEED INTO MAIN REEF ROAD AND TURN RIGHT INTO ADCOCK STREET AND TURN LEFT INTO LERATONG HOSPITAL MAIN TAXI RANK DURING THE TRIPS, BOTH TO AND FROM THERE ARE DROP OFFS AND LOADS. 7.1.1.2. KRUGERSDORP STATION MAIN TAXI RANK (Origin), JOHANNESBURG PARK CENTRAL TAXI RANK/JACK MINCER (Destination) - GPWRDMKJBTS0602(1000CE1001KS10053948)DEPART FROM KRUGERSDORP STATION MAIN TAXI RANK,TURN RIGHT INTO MARKET STREET, PROCEED AND TURN RIGHT INTO LUIPARD STREET, PROCEED INTO MAIN ROAD, PROCEED AND PASS LUIPARDSVLEI STATION, PROCEED AND TURN RIGHT INTO ONDERKKERS ROAD, PROCEED RIGHT UP TO BRAAMFONTEIN, PROCEED INTO SMITH STREET, TURN RIGHT INTO HARRISON, TURN LEFT INTO DEVILLIERS, TURN LEFT INTO WONDERES AND LEFT INTO JHB PARK CITY MAIN TAXI RANK. BACK THE SAME ROUTE

DURING THE TRIPS, BOTH TO AND FROM THERE ARE DROP OFFS AND PICK-UPS, UP-TO AND AFTER HENDRIEK POTGIETER.

7.1.1.3. SWANNEVILLE (LUSAKA) EXT 2&3 MAIN TAXI RANK (Origin), JOHANNESBURG PARK CITY MAIN TAXI RANK (Destination) - GPWRDMKJBTS0603(1001HF1001KS10053949)DEPART FROM SWANNEVILLE (LUSAKA) EXT 2 AND 3, TURN RIGHT INTO THIRD AVENUE, PROCEED AND TURN LEFT INTO FIRST AVENUE, PROCEED AND TURN RIGHT INTO MAIN REEF ROAD RIGHT THROUGH TO JHB, PROCEED INTO MARKET STREET AND TURN LEFT INTO SOUR STREET, TURN RIGHT INTO BREE STREET AND TURN LEFT INTO RISSIK AND LEFT INTO WANDERES, TURN LEFT INTO THE PARK CITY MAIN TAXI RANK

RETURN TRIP :

FROM JHB PARK CITY MAIN TAXI RANK, TURN RIGHT INTO WANDERERS STREET, TURN RIGHT INTO DE VILIERS, TURN RIGHT INTO RISSIK STREET, PROCEED AND TURN LEFT INTO WOLMARANS STREET, PROCEED AND TURN RIGHT INTO M1 SOUTH, PROCEED AND TURN RIGHT INTO M2 WEST, PROCEED AND TURN LEFT INTO MAIN REEF ROAD STRAIGHT RIGHT THROUGH UNTILL YOU TURN LEFT INTO FIRST AVENUE, TURN RIGHT INTO THIRD AVENUE, TURN LEFT INTO THE SWANNEVILLE (LUSAKA) MAIN TAXI RANK EXT 2 AND 3

DURING THE TRIPS, BOTH TO AND FROM THERE ARE DROP OFFS AND PICK-UPS, UP-TO AND AFTER HIGH GATE SHOPPNG CENTER.

7.1.1.4. SWANEVILLE (LUSAKA) TEMPORARY ALLOCATED TAXI RANK AT THE BEGINNING OF SAN PIPER STREET (Origin), JOHANNESBURG PARK CITY MAIN TAXI RANK (Destination) -GPWRDMKJBTS0604(1001HF1001KS10053950)DEPART FROM SWANEVILLE(LUSAKA) TEMPORARY ALLOCATED TAXI RANK AT THE BEGINNING OF SAN PIPER STREET,PROCEED AND TURN RIGHT INTO GEBA STREET, PROCEED AND TURN RIGHT INTO MAIN REEF ROAD RIGHT THROUGH TO JHB, PROCEED INTO MARKET STREET AND TURN LEFT INTO SAUER STREET, TURN RIGHT INTO BREE STREET AND TURN LEFT INTO RISSIK, TURN RIGHT INTO DE VILLIERS AND LEFT INTO WANDERES, TURN LEFT INTO THE PARK CITY MAIN TAXI RANK

RETURN TRIP :

FROM JHB PARK CITY MAIN TAXI RANK, TURN RIGHT INTO WANDERERS STREET, TURN RIGHT INTO DE VILIERS, TURN RIGHT INTO RISSIK STREET, PROCEED AND TURN LEFT INTO WOLMARANS STREET, PROCEED AND TURN RIGHT INTO M1 SOUTH, PROCEED AND TURN RIGHT INTO M2 WEST, PROCEED AND TURN LEFT INTO MAIN REEF ROAD STRAIGHT RIGHT THROUGH UNTILL YOU TURN LEFT INTO GEBA STREET, TURN LEFT INTO SAN PIPER STREET,PROCEED TO SWANEVILLE (LUSAKA) TEMPORARY ALLOCATED TAXI RANK AT THE BEGINNING OF SAN PIPER STREET.

DURING THE TRIPS, BOTH TO AND FROM THERE ARE DROP OFFS AND PICK-UPS, UP-TO HIGHGATE AND AFTER HIGHGATE ON RETURN TRIPS.

- 7.1.1.5. LERATONG HOSPITAL MAIN TAXI RANK (Origin), BARAGWANATH MAIN TAXI RANK (JOHANNESBURG) (Destination) - GPWRDMKJBTS0605(1001FB1001GE10053951)DEPART FROM LERATONG HOSPITAL MAIN TAXI RANK, TURN RIGHT INTO ADCOCK ROAD, PROCEED INTO IMPALA ROAD RIGHT THROUGH UP TO PROTEA GLEN, TURN LEFT BOULEVARD ROAD, PROCEED TO MDLALOSE ROAD, TURN RIGHT INTO NDABA STREET, TURN LEFT INTO M68, PROCEED RIGHT THROUGH UP TO BARAGWANATH HOSPTAL MAIN TAXI RANK. RETURN USING SAME ROUTE DURING THE TRIPS TO BARAGWANATH HOSPITAL MAIN TAXI RANK THERE IS ONLY OFFLOADING AND PICK-UPS ON RETURN TRIPS ONLY.
- 7.1.1.6. SWANEVILLE (LUSAKA) TEMPORARY ALLOCATED TAXI RANK AT THE BEGINNING OF SAN PIPER STREET (Origin), BARAGWANATH MAIN TAXI RANK (JOHANNESBURG) (Destination) -GPWRDMKJBTS0606(1001HF1001GE10053952)DEPART FROM SWANNEVILLE (LUSAKA) TEMPORARY ALLOCATED TAXI RANK AT THE BEGINNING OF SAN PIPER STREET, PROCEED AND TURN RIGHT INTO MAIN REEF ROAD, PRCEED AND TURN LEFT INTO IMPALA ROAD RIGHT THROUGH UP TO PROTEA GLEN, TURN

LEFT INTO BOULEVARD ROAD, PROCEED TO MDLALOSE ROAD, TURN RIGHT INTO INDABA DRIVE, TURN LEFT INTO M68, PROCEED RIGHT THROUGH UP TO BARAGWANATH HOSPTAL MAIN TAXI RANK. RETURN USING SAME ROUTE DURING THE TRIPS TO BARAGWANATH HOSPITAL MAIN TAXI RANK THERE IS ONLY OFFLOADING AND PICK-UPS ON RETURN TRIPS ONLY

- 7.1.1.7. LERATONG HOSPITAL MAIN TAXI RANK (Origin), LENASIA STATION MAIN TAXI RANK (Destination) -GPWRDMKJBTS0607(1001FB1001HJ10053953)DEPART FROM LERATONG MAIN TAXI RANK, TURN RIGHT INTO ADCOCK ROAD, ENTER INTO IMPALA ROAD,PROCEED INTO R558, PASS GREEN VILLAGE AND PROTEA GLEN T-JUCTION, TURN LEFT INTO R559, CROSS POTCH ROAD. TURN LEFT INTO R558 TO LENZ/SYFERFONTEIN. PROCEED ON R558 LENS ROAD, CROSS OVER RAIL LINE AND TURN RIGHT INTO LENASIA DRIVE - INTO THE LENASIA STATION MAIN RANK ON THE LEFT. VARIOUS PICK-UPS AND DROP-OFFS ALONG THE ROAD TO AND FROM
- 7.1.1.8. SWANEVILLE (LUSAKA) TEMPORARY ALLOCATED TAXI RANK AT THE BEGINNING OF SAN PIPER STREET (Origin), RANDFONTEIN MAIN TAXI RANK (Destination) - GPWRDMKJBTS0608(1001HF1001G510053954)FROM SWANEVILLE MAIN TAXI RANK ROAD PASS EXT 12, ENTER GEBA STREET INTO KAGISO AVENUE, TURN LEFT INTO MAIN REEF ROAD, R41, PROCEED AND TURN RIGHT INTO M13, ALTERNATIVELY STRAIGHT THROUGHT R41 UNTIL YOU ENTER OLD MAIN REEF ROAD, ENTER AZAADVILLE, TURN LEFT INTO TAJ MAHAL, TURN RIGHT INTO AZAADVILE AVE, TURN RIGHT INTO OLD MAIN REEF ROAD, PASS PONGWENI, TURN LEFT INTO MAIN REEF R28, TURN INTO CEMETRY RD, LEFT INTO RAILWAY STREET, TURN RIGHT INTO SUTHERLAND, TURN RIGHT INTO THE STATION MAIN TAXI RANK. RETURN BACK THE SAME ROUTE.

DROP OFF IN AZAADVILLE ON FORWARD TRIP AND PICK UP ON RETURN TRIP.

7.1.1.9. SWANNEVILLE (LUSAKA) EXT 2&3 MAIN TAXI RANK (Origin), RANDFONTEIN STATION MAIN TAXI RANK (Destination) - GPWRDMKJBTS0609(1001HF1001G110053955)FORM SWANNEVILLE (LUSAKA) EXT2 & 3 MAIN TAXI RANK, TURN RIGHT INTO THIRD AVE, TURN LEFT INTO FIRST AVE, TURN LEFT INTO MAIN FEEF RD R41, PROCEED AND TURN LEFT INTO MALGHUM RD, PASS RANDFONTEIN POLICE STATION INTO SUTHERLAND AVE, TURN RIGHT INTO STATION RD INTO MAIN RANK

RETURN ROUTE: FROM THE STATION MAIN RANK TURN LEFT INTPO STATION MAIN RD, ENTER RAILWAY STREET, TURN RIGHT INTO 9TH STREET TURN LEFT INTO MAIN REEF RD R28, TURN RIGHT INTO MAIN REEF RD R41, TURN RIGHT INTO FIRST AVE, TURN RIGHT INTO THIRD AVE AND ENTER THE MAIN RANK

FROM MALGHUM RD DROP OFF ONLY ALONG THE RD ON THE FOWARD TRI, BACK TRIPS PICK-UPS ONLY AS FROM R41

7.1.1.1 SWANNEVILLE (LUSAKA) EXT 2&3 MAIN TAXI RANK (Origin), KRUGERSDORP PRETORIA STREET MAIN TAXI RANK (Destination) - GPWRDMKJBTS0610(1001HF1001GA00053956)FROM SWANNEVILLE (LUSAKA) MAIN TAXI RANK EXT 2 & 3, TURN RIGHT INTO FIRST AVENUE, PROCEED TO THE T-JUNCTION AND TURN RIGHT INTO R41, TURN LEFT INTO M13, PROCEED TO R28 AND TURN LEFT, TURN RIGHT INTO MONUMENT STREET, TURN RIGHT INTO KRUGER STREET, TURN LEFT INTO COMMISSIONER STREET, TURN RIGHT INTO FOUNTAIN STREET AND ENTER THE KRUGERSDORP PRETORIA STREET MAIN TAXI RANK.

RETURN TRIP

FROM KRUGERSDORP PRETORIA STREET MAIN TAXI RANK, TURN LEFT INTO PRETOIA STREET, TURN RIGHT INTO PARDEKRAAL AVENUE, PROCEED TO M13, TURN RIGHT INTO MAIN REEF RD R41, TURN LEFT INTO FIRST AVE, TURN RIGHT INTO THIRD AVE LEADING TO THE SWANNEVILLE (LUSAKA) MAIN TAXI RANK EXT 2 AND 3

FORWAD PICK UP ALONG THE ROUTE TO KRUGERSDORP, ON RETURN TRIP START PICK UP FROM M13.

7.1.1.1 SWANEVILLE (LUSAKA) TEMPORARY ALLOCATED TAXI RANK AT THE BEGINNING OF SAN PIPER STREET (Origin), LERATONG HOSPITAL MAIN TAXI RANK (Destination) -GPWRDMKJBTS0611(1001HF1001FB00053957)FROM SWANEVILLE (LUSAKA) TEMPORARY ALLOCATED TAXI RANKB AT THE BEGINNING OF SAN PIPER STREET , ENTER SAN PIPER, PASS EXT 12, TURN RIGHT GEBA STREET, TURN RIGHT INTO MAIN REEF RD R41, TURN LEFT INTO ADCOCK, TURN LEFT INTO THE LERATONG HOSPITAL MAIN TAXI RANK

FROM, TURN RIGHT INTO ADCOCK, TURN RIGHT INTO MAIN REEF RD R41, TURN LEFT INTO GEBA TREET, TURN LEFT INTO SAN PIPER AND ENTER THE SWANNEVILLVE (LUSAKA) TEMPORARY ALLOCATED MAIN TAXI RANK AT THE BEGINING

LEFT ONTO SWANEVILLE ROAD VIA EXTENSION 12, TURN RIGHT INTO MAIN REEF ROAD R41,TURN LEFT INTO IMPALA ROAD RANK ON THE LEFT SIDE SAME IN RETURN.

PICK UP ON FORWARD TRIP AND RETURN TRIP ALONG THE ROUTE

 7.1.1.1 SWANNEVILLE (LUSAKA) EXT 2&3 MAIN TAXI RANK (Origin), LERATONG HOSPITAL MAIN TAXI RANK (Destination)
 - GPWRDMKJBTS0612(1001HF1001FB00053958)FROM SWANNEVILLE (LUSAKA) MAIN TAXI RANK EXT 2 & 3 , TURN RIGHT INTO 3RD, TURN LEFT INTO 1ST AVE, TURN RIGHT INTO R41 MAIN REEF RD, PASS EXT12, PROCEED TO LERATONG HOSPITAL, TURN LEFT INTO ADCOCK, TURN LEFT INTO LERATONG HOSPITAL MAIN TAXI RANK

RETURN ROUTE,

FROM THE LERATON HOSPITAL MAIN TAXI RANK, TURN RIGHT INTO ADCOCK, TURN RIGHT INTO MAIN REEF R41, PROCEED ALONG R41, TURN LEFT INTO 1ST, TURN RIGHT INTO 3RD AVE AND ENTER ENTER SWANNEVILLE (LUSAKA) MAIN TAXI RANK EXT 2 & 3

FORWARD AND RETURN TRIPS DROP OFFS AND PICK UPS ALONG THE ROUTE

7.1.1.1 SWANEVILLE (LUSAKA) TEMPORARY ALLOCATED TAXI RANK AT THE BEGINNING OF SAN PIPER STREET (Origin), ROODEPOORT AT LAPIES TEMPORARY TAXI RANK IN VAN WYK STREET (Destination) -GPWRDMKJBTS0613(1001HF1001HI10053959)FROM SWANNEVILLE TEMPORARY ALLOCATED TAXI RANK AT THE BEGINNING OF SAN PIPER STREET , PROCEED AND TURN RIGHT INTO GEBA STREET, PASS EXT 12 TURN RIGHT INTO MAIN REEF RD R41, PASS WITPOORTJIE INTO ROODEPOORT, TURN LEFT INTO DURBAN DEEP CROSSING INTO GUSTAV RD, TURN LEFT INTO GOUD, JOIN HADEL STREET, TURN RIGHT INTO PRESIDENT SQUARE STREET, JOIN VAN WYK, ENTER TEMPORARY RANK AT CONER VAN WYK AND GOVERNMENT STREETS,

RETURN,

FROM ROODEPOORT AT LAPIES TEMPORARY TAXI RAXI RANK IN VAN WYK STREET TURN RIGHT INTO GOV STREET, TURN RIGHT INTO MARE STREET, TURN LEFT INTO GUSTAV, TURN RIGHT INTO MAIN REEF RD R41, PROCEED ALONG R41, TURN LEFT INTO GEBA STREET, TURN LEFT INTO SAN PIPER AND ENTER SWANNEVILLE TEMPORARY ALLOCATED TAXI RANK AT THE BEGINNING OF SAN PIPER STREET

PICK UPS AND DROP OFFS ON BOTH FORWARD AND RETURN TRIPS ALONG THE ROUTE

7.1.1.1 SWANNEVILLE (LUSAKA) EXT 2&3 MAIN TAXI RANK (Origin), KRUGERSDORP (PRETORIUS STREET) TAXI RANK (Destination) - GPWRDMKJBTS0614(1001HF1000CE00053960)FROM RIETVLEI EXT 1 VIA EXT 2 & 3, TURN RIGHT INTO MAIN REEF ROAD, LEFT INTO K13 TO KRUGERSDORP, PRETORIUS STREET TAXI RANK. SAME IN RETURN

CANCELLED REFER TO ROUTE WRDM0152

7.1.1.1 TSEPISONG LOCATION EXT 1 MAIN TAXI RANK (Origin), BARAGWANATH MAIN TAXI RANK (JOHANNESBURG) (Destination) - GPWRDMKJBTS0615(1001HI1001GE00053962)FROM TSEPISONG LOCATION EXT 1 MAIN TAXI RANK, PROCEED TO EXT 2 MAIN RANK PICK UP POINT, PROCEED INTO IMPALA ROAD RIGHT THROUGH UP TO PROTEA GLEN, TURN LEFT INTO BOULEVARD ROAD, PROCEED TO MDLALOSE ROAD, TURN RIGHT INTO NDABA STREET, TURN LEFT INTO M68, PROCEED RIGHT THROUGH UP TO BARAGWANATH HOSPTAL MAIN TAXI RANK. RETURN USING SAME ROUTE DURING THE TRIPS TO BARAGWANATH HOSPITAL MAIN TAXI RANK THERE IS ONLY OFFLOADING AND PICK-UPS ON RETURN TRIPS ONLY.

7.1.1.1 TSEPISONG LOCATION EXT 1 MAIN TAXI RANK (Origin), JOHANNESBURG (FRAZER STREET) TEMPORARY ALLOCATED STREET (Destination) - GPWRDMKJBTS0616(1001HI1001RY00053963)FROM TSIPISONG LOCATION EXT 1 MAIN TAXI RANK, PROCEED TO EXT 2 MAIN RANK PICK UP POINT, PROCEED AND TURN LEFT INTO TO IMPALA RD, TURN RIGHT INTO MAIN REEF RD, PROCEED PASS ROODEPOORT, PASS ROBERTSVILLE, PASS STORMHILL, PASS HIGH GATE SHOPPING CENTER, PROCEED WITH R41 PASS CRISIS, PAS FORDSBURG, PROCEDD PASS JHB CENTRAL POLICE STATION INTO MARKET STREET, TURN LEFT INTO SOUR STREET, PROCEED AND TURN RIGHT INTO BREE STREET, TURN RIGHT INTO FRAZER STREET, ENTER TEMPORARY ALLOCATED TAXI RANK.

RETURN TRIP, TURN RIGHT INTO JEPPE, TURN RIGHT INTO SAUER STREET, STRAIGHT ALONG QUEEN ELIZABERTH BRIDGE, PROCEED AND TURN LEFT INTO WOLMARANS STREET, PROCEED AND TURN RIGHT INTO MI SOUTH, TURN RIGHT INTO M2 WEST ROODEPORT, PROCEED INTO MAIN REEF ROAD. TURN LEFT INTO IMPALA AND RIGHT INTO TSEPISONG LOCATION EXT 2 PICK UP POINT AND PROCEED TO EXT 1 MAIN

TAXI RANK.

ON BACKWARD TRIP PICK UP FROM HIGHGATE, FORWARD TRIP ONLY OFFLOAD FROM HIGHGATE TO JHB

7.1.1.1 TSEPISONG LOCATION EXT 1 MAIN TAXI RANK (Origin), LENASIA MAIN TAXI RANK (Destination) -GPWRDMKJBTS0617(1001HI1001HJ00053964)FROM TSEPISONG LOCATION EXT 1 MAIN TAXI RANK, PROCEED TO EXT 2 MAIN RANK PICK UP POINT, ENTER INTO IMPALA ROAD,PROCEED INTO R558, PASS GREEN VILLAGE AND PROTEA GLEN T-JUCTION, TURN LEFT INTO R559, CROSS POTCH ROAD. TURN LEFT INTO R558 TO LENZ/SYFERFONTEIN. PROCEED ON R558 LENS ROAD, CROSS OVER RAIL LINE AND TURN RIGHT INTO LENASIA DRIVE - INTO THE LENASIA STATION MAIN RANK ON THE LEFT. RETURN BACK THE SAME ROUTE

VARIOUS PICK-UPS AND DROP-OFFS ALONG THE ROAD TO AND FROM

1) AOGPGP0122216 2) NWA BRAPAT LOGISTIC AND PROJECT PO BOX 2406, GIYANI, MALAMULELE, 1818 MANAGEMENT PTY LTD 2012/206223/07 5 4) LGPGP0177934 Replacement of Vehicle 5) 1 x 78 (Seating) 6) Gazette Number: GPGWR296(MBT) (04 Jul 2017) 7.1.) Proposed List of Routes 7.1.1.) Charter service 7.1.1.1. Chiawelo (Doornkop / Soweto) (Origin), Chiawelo (Doornkop / Soweto) (Destination) -BRCGPJHBCCS(12058712058700203153)The conveyance : Charter type service. National Route code: Board route code: Destination: To points with a common destination within the boundaries of the Republic of South Africa and back to points within the province of Gauteng. Origin: From points situated within the Province of Gauteng. Description: Trips must be between points situated within the Province of Gauteng to points with a common destination within the boundaries of the Republic of South Africa and transporting the same group back to the starting points within the Province of Gauteng. Time Tables: Pre-arranged trips. Service conditions imposed by the : 1 This operating license is subject to all relevant provisions of the National Land Transport Act 05 of 2009, the National Land Transport Regulations of 2009, the Regulations of Gauteng Public Transport Regulatory Entity of 2011, National Road Traffic Act 93 of 1996, Regulations in terms of the National Road Traffic Act, 1996 and all the by-laws relevant to the local authority within the applicant's area of operation. 2. A valid certificate of fitness (COF) must be submitted to the Gauteng Provincial Regulatory Entity on an annual basis, that is, one year from the date of issue. 3. The vehicle that was approved for the operations shall not be altered without the approval of the Gauteng Provincial Regulatory Entity. 4. The distinguishing mark issued with the operating licence must be displayed on the vehicle at all times in the manner prescribed. 5. This service is for the conveyance of groups of passengers on pre-arranged trips including special events with a chauffer driven vehicle. 6. A "special event" means a cultural, marriage, funerals, religious, sporting (supporters or participants), recreational event, or any entertainment, conference, exhibition or show, which is to occur or be held on a specific day or a number of specific consecutive days at a predetermined venue or venues. 7. The vehicle must be marked in the prescribed manner. 8. In the case of a long distance service the holder must keep in the vehicle a complete passenger list as prescribed, namely, name of passenger, contact person, contact number and address. 9. The authority and conditions contained herein may be reviewed at any time. NOTE: THESE CONDITIONS MUST BE DISPLAYED WITHIN THE VEHICLE AT ALL TIMES.

 AOGPGP0122230 2) V VHUROMU 7509245868081 	4651 MANDELA STR, WEDELA EXT 3,
8	CARLTONVILLE, 2499 WEDELA TAXI ASSOCIATION
4) LGPGP01115198 Transfer of OL	5) 1 x 14 (Seating)
6)	Gazette Number: GPGWR296(MBT) (04 Jul 2017)

7.1.) Proposed List of Routes

7.1.1.) Minibus taxi-type service

- 7.1.1.1. ELANDSRAND GOLD MINE TAXI RANK (Origin), FOCHVILLE MAIN TAXI RANK (Destination) -GPWRDMWETA1913(1001HC1001HD00050429)FROM ELANDSRAND D MINE TAXI RANK, PROCEED AND TURN LEFT INTO BLYVOOR ROAD, PROCEED AND TURN LEFT INTO N12, TURN RIGHT INTO ELANDSFONTEIN/FOCHVILLE ROAD, PROCEED AND TURN RIGHT INTO KOKOSI TOWNSHIP, TURN LEFT INTO BEN SHIBURU STREET, PROCEED INTO KOKOSI TAXI RANK, DROP OFF AND LOAD, RETURN BACK INTO ELANDSFONTEIN/FOCHVILLE ROAD, PROCEED TO ZENEX GARAGE DROP OFF AND LOAD, TURN RIGHT INTO STEYN STREET, TURN LEFT INTO SKOOL STREET, PROCEED INTO FOCHVILLE MAIN TAXI RANK, DROP OFF AND LOAD AND BACK THE SAME ROUTE.
- 7.1.1.2. ELANDSRAND GOLD MINE TAXI RANK (Origin), KHUTSONG EXTENSION 3 MAIN TAXI RANK (NXUMALO STREET) (Destination) - GPWRDMWETA1919(1001HC10000E00050430)FROM ELANDSRAND GOLD MINE MAIN TAXI RANK, LOAD, PROCEED AND TURN LEFT INTO BLYVOOR ROAD, AND TURN RIGHT INTO DEELKRAAL /WELDVERDIEND ROAD, PROCEEED AND TURN LEFT INTO DEELKRAAL MAIN ROAD, DROP - OFF AT DEELKRAAL VILLAGE, PROCEED TO DEELKRAAL MAIN TAXI RANK, DROP OFF AND LOAD, AND RETURN BACK ONTO DEELKRAL/WELVERDIEND ROAD, PROCEED AND TURN RIGHT INTO WELVERDIEND/CARLETONVILLE ROAD AND TURN LEFT INTO SEVENTEENTH AVENUE, TURN RIGHT INTO 15TH AVENUE, TURN LEFT INTO SOMPANNE DRIVE, TURN LEFT INTO NZWANZWA DRIVE, AND PROCEED UP TO EXT 3 TAXI RANK, DROP OFF, PROCEED TO CARLTONVILLE MAIN TAXI RANK, DROP OFF AND LOAD.

RETURN ROUTE, FROM CARLTONVILLE MAIN TAXI RANK, TURN RIGHT INTO OSMIUM STREET, TURN RIGHT INTO KAOLINE STREET, PROCEED AND TURN LEFT INTO DOLLOMITE STREET, TURN RIGHT INTO R501, TURN LEFT INTO BLYVOOR ROAD, PROCEED TO NEW VILLAGE, DROP OFF AND LOAD, PROCEED TO BLYVOOR SPAR DROP OFF AND LOAD, PROCEDD TO ELLANDSRAND MINE, DROP OFF AND LOAD AT MAIN TAXI RANK, PROCEED TO WEDELA ON WEDELA/ELANDSRAND MINE ROAD. ENTER WEDELA AT SECOND AVENUE, TURN RIGHT INTO THIRD AVENUE, TURN LEFT INTO FIRST AVENUE, ENTER THE WEDELA MAIN TAXI RANK

- 7.1.1.3. ELANDSRAND GOLD MINE TAXI RANK (Origin), CARLETONVILLE MAIN TAXI RANK (Destination) -GPWRDMWETA1903(1001HC10000M00050431)FROM ELANDSRAND TAXI RANK, LOAD, PROCEED AND TURN RIGHT INTO BLYVOOR ROAD, DROP OFF AND LOAD AT BLYVOOR SPAR, PROCEED TO NEW VILLAGE, DROP OFF AND LOAD, PROCEED AND PASS BLYVOOR LAERSKOOL AND POST OFFICE, TURN RIGHT INTO R501 TURN LEFT INTO DOLOMITE STREET, TURN RIGHT INTO KAOLIN STREET, TURN LEFT AT OLD OK STORE, TURN RIGHT INTO ONYX DRIVE, PROCEED AND TURN RIGHT INTO CARLTONVILLE MAIN TAXI RANK, DROP OFF AND LOAD AND BACK THE SAME ROUTE.
- 7.1.1.4. WEDELA MAIN TAXI RANK (Origin), CARLETONVILLE MAIN TAXI RANK (Destination) -GPWRDMWETA1902(10000B10000M00050432)FROM WEDELA MAIN TAXI RANK, LOAD PROCEED TO ELANDSRAND, TURN RIGHT INTO BLYVOOR ROAD, DROP OFF AND LOAD, PROCEED PASS BLYVOOR MINES, TURN RIGHT INTO R501 TURN LEFT INTO DOLOMITE STREET, TURN RIGHT INTO KAOLIN STREET, TURN LEFT AT OLD OK STORE, TURN RIGHT INTO ONYX DRIVE, TURN RIGHT INTO CARLTONVILLE MAIN TAXI RANK, DROP OFF AND LOAD AND BACK THE SAME ROUTE
- 7.1.1.5. WEDELA MAIN TAXI RANK (Origin), FOCHVILLE MAIN TAXI RANK (Destination) -GPWRDMWETA1912(10000B1001HD00050433)FROM WEDELA MAIN TAXI RANK, LOAD, PROCEED PASS EXT-3, PROCEED AND TURN LEFT INTO BLYVOOR ROAD, TURN LEFT INTO N12, PROCEED AND TURN RIGHT INTO ELANDSFONTEIN, FOCHVILLE ROAD, PROCEED AND TURN RIGHT INTO KOKOSI TOWNSHIP, TURN LEFT INTO BEN SHIBURU STREET AND PROCEED TO KOKOSI TAXI RANK, DROP OFF, TURN BACK INTO ELANDSFONTEIN AND FOCHVILLE ROAD, PROCEED TO ZENEX GARAGE, DROP OFF AND LOAD, TURN RIGHT INTO STEYN STREET, TURN LEFT INTO SKOOL STREET, PROCEED INTO FOCHVILLE MAIN TAXI RANK, DROP OFF AND LOAD.RETURN THE SAME ROUTE.
- 7.1.1.6. WEDELA MAIN TAXI RANK (Origin), CARLETONVILLE MAIN TAXI RANK (Destination) -GPWRDMWETA1914(10000B10000M00050434)FROM WEDELA MAIN TAXI RANK, LOAD, PROCEED TO SAVUKA MINE, PASS EKHAYELIHLE RESIDENCE, PROCEED AND TURN LEFT INTO R500, DROP OFF AT LESLEY WILLIAMS HOSPITAL, PROCEED INTO ANNAN ROAD, DROP OFF AT 007 SHOPPING COMPLEX, PROCEED TO CARLETON JONES HIGH SCHOOL, PROCEED AND TURN LEFT INTO ONYX DRIVE, TURN LEFT INTO CARLTONVILLE MAIN TAXI RANK, DROP OFF AND LOAD AND BACK THE SAME ROUTE ALSO ALTERNATIVE TO ROUTE: GPWRDMWETA1902
- 7.1.1.7. WEDELA MAIN TAXI RANK (Origin), WESTERN DEEP LEVEL MINE TAXI RANK (Destination) -GPWRDMWETA1904(10000B1001HE00050435)FROM WEDELA MAIN TAXI RANK, LOAD, PROCEED TO WESTERN DEEP LEVELS; MPONENG MINE AND SAVUKA MINE, DROP OFF AND LOAD, PROCEED TO EKHAYELIHLE SETTLEMENT, DROP OFF AND LOAD, PROCEED TO TAUTONA MINE DROP OFF AND LOAD.RETURN THE SAME ROUTE.

SERVICES

5) 1 x 13 (Seating)

3) 4416 THERESO STREET, SIMUNYE, WESTONARIA,

1779 GREATER WESTONARIA TRANSPORT

Gazette Number: GPGWR296(MBT) (04 Jul 2017)

- 1) AOGPGP0122251 2) JM MATABANE 7508085345085 2
- 4) LGPGP016744 Transfer of OL
- 6)
- 7.1.) Proposed List of Routes
- 7.1.1.) Minibus taxi-type service
- 7.1.1.1. BEKKERSDAL MAIN TAXI RANK KHOMO-EA-HLABA (Origin), LENASIA & BARA MAIN TAXI RANK (STATRADE ROUTE MALL) (Destination) - GPWRDMGWTS0521(1000141001H200050390)FROM BEKKERSDAL MAIN RANK, RIGHT INTO KHOMO-EA-HLABA STREET, LOAD, THEN TURN LEFT INTO R28, THEN TURN LEFT INTO N12 LEADING TO JOHANNESBURG, THEN TURN RIGHT INTO R558 LEADING TO LENASIA, THEN TURN LEFT AND PROCEED OVER THE RAILWAY CROSSING, PROCEED TO MAIN RANK TRADE ROUTE MALL, DROP OFF, THEN BACK TO N12 LEADING TO JOHANNESBURG, THEN TURN LEFT INTO OLD POTCHEFSTROOM ROAD, STRAIGHT, PASS PROTEA GARDENS MALL, DROP OFF, PROCEED TO MOROKA POLICE STATION, DROP OFF ALONG THE ROAD, PROCEED TO PIMVILLE, DROP OFF, PROCEED TO BARAGWANATH TAXI RANK, DROP OFF AND LOAD AND RETURN THE SAME ROUTE.
- 7.1.1.2. BEKKERSDAL MAIN TAXI RANK KHOMO-EA-HLABA (Origin), WESTONARIA MAIN TAXI RANK (EDWARD STREET) (Destination) GPWRDMGWTS0505(1000141001GU00050392)FROM BEKKERSDAL MAIN TAXI RANK, LOAD, TURN

RIGHT INTO KHOMO-EA-HLABA STREET, PROCEED AND TURN LEFT INTO R28, PROCEED AND TURN RIGHT INTO VAN DER BEIJL STREET. DROP OFF AND PICK UP, PROCEED TO GRINAKER, DROP OFF AND PICK UP, THEN TURN LEFT TO RAILWAY CROSSING, THEN TURN RIGHT INTO INDUSTRIAL AREA INTO DARFCALL STREET, PROCEED AND TURN LEFT INTO EDWARD AVENUE, PROCEED AND TURN RIGHT INTO THE WESTONARIA EDWARD STREET TAXI RANK. DROP OFF AND LOAD.

RETURN THE SAM EROUTE

ALTERNATIVELY: FROM R28, DROP OFF AT REAKAGA ROAD, PROCEED AND TURN BACK INTO EDWARD STREET, PROCEED ON EDWARD AND DROP OFF ALONG THE ROAD, PROCEED UNTIL YOU EBTER THE WESTONARION EDWARD STREET TAXI RANK

RETURN: TURN RIGHT INTO FORBES STREET, TURN LEFT INTO BOTHA STREET, TURN RIGHT INTO EDWARD STREET, AND PROCEED THROUGH THE SAME ROUTE TO BEKKERSDAL MAIN TAXI RANK.

- 7.1.1.3. BEKKERSDAL MAIN TAXI RANK KHOMO-EA-HLABA (Origin), CARLETONVILLE MAIN TAXI RANK (Destination) -GPWRDMGWTS0529(10001410000M10050393)FROM BEKKERSDAL TAXI RANK ON KHOMO-EA-HLABA STREET, LOAD, TURN LEFT INTO R28, PROCEED PAST SIMUNYE SETTLEMENT UNTIL FOURWAY STOP (JOHANNESBURG-POTCHEFSTROOM). TURN RIGHT INTO N12 WEST, PROCEED AND TURN RIGHT INTO R501, PROCEED TO COROBRICK, DROP OFF, PROCEED TO EAST-DRIEFONTEIN ROAD, DROP OFF, PROCEED TO WEST-DRIEFONTEIN ROAD, DROP OFF, PROCEED TO FOURWAY STOP, TURN RIGHT INTO AGNEW ROAD, PROCEED OVER RAILWAY LINE INTO AGATE STREET, PROCEED PASS ANNAN ROAD, THEN TURN INTO ONXY AVENUE, AND THEN TURN LEFT INTO CARLETONVILLE TAXI RANK, DROP OFF AND LOAD AND BACK THE SAME ROUTE
- 7.1.1.4. WESTONARIA MAIN TAXI RANK (FORGES STREET) (Origin), RANDFONTEIN STATION MAIN TAXI RANK (Destination) - GPWRDMGWTS0501(1001GT1001G110050397)FROM WESTONARIA FORBES STREET MAIN TAXI RANK, LOAD, PROCEED INTO FORBES STREET, PROCEED INTO BOTHA STREET, PROCEED TO EDWARD STREET, PROCEED INTO R28, DROP-OFF AND LOAD NEXT TO SEGAETSHO ROAD, PROCEED TO NGQONYELA STREET, DROP -OFF AND PICK UP, PROCEED TO FOUR WAYS STOP, DROP OFF, PROCEED TO RANDFONTEIN MAIN REEF ROAD AND THEN TURN LEFT INTO TWEEDE STREET, TURN RIGHT INTO VILLAGE STREET, DROP OFF, PROCEED TO SUTHERLAND STREET, TURN RIGHT INTO RANDFONTEIN STATION MAIN TAXI RANK, DROP OFF AND LOAD. RETURN THE SAME ROUTE
- 7.1.1.5. WESTONARIA MAIN TAXI RANK (DAVIES STREET) (Origin), VENTERSPOST AND TOWNSHIP PICK UP POINT NEXT TO POST OFFICE (Destination) - GPWRDMGWTS0520(1001GU1001H100050406)FROM WESTONARIA FORBES RANK, LOAD, TURN LEFT INTO FORBES STREET, THEN LEFT INTO CONDRINGTON STREET, THEN RIGHT OVER THE RAILWAY CROSSING, PROCEED AND TURN LEFT INTO VANDERBIJL STREET, PROCEED STRAIGHT TO VENTERPOST MINE, DROP OFF AND LOAD, THEN PROCEED TO VENTERPOST TOWNSHIP, DROP OFF AND LOAD. AND RETURN THE SAME ROUTE.

1) AOGPGP0122251 2) JM MATABANE 7508085345085 6	3) 4416 THERESO STREET, SIMUNYE, WESTONARIA, 1779 GREATER WESTONARIA TRANSPORT SERVICES
4) LGPGP016743 Transfer of OL6)	5) 1 x 15 (Seating) Gazette Number: GPGWR296(MBT) (04 Jul 2017)

- 7.1.) Proposed List of Routes
- 7.1.1.) Minibus taxi-type service
- 7.1.1.1. BEKKERSDAL MAIN TAXI RANK KHOMO-EA-HLABA (Origin), RANDFONTEIN STATION MAIN TAXI RANK (Destination) - GPWRDMGWTS0525(1000141001G110050398)FROM KHOMO-EA-HLABA STREET, LOAD, TURN RIGHT INTO R28 TO RANDFONTEIN, PROCEED TO PELZVALLEY ROAD, DROP OFF AND PICK UP ALONG THE ROAD, PROCEED TO SEGAETSHO ROAD, DROP OFF AND PICK UP, PROCEED TO NGQONYELA STREET, DROP OFF AND PICK UP, PROCEED TO FOUR WAY STOP, DROP OFF, PROCEED TO RANDFONTEIN MAIN REEF ROAD, TURN LEFT INTO TWEEDE STREET, AND TURN RIGHT INTO VILLAGE STREET, DROP OFF, PROCEED TO SUTHERLAND STREET, TURN LEFT AND ENTER RANDFONTEIN STATION MAIN TAXI RANK, DROP OFF AND LOAD AND RETURN SAME ROUTE.
- 7.1.1.2. BEKKERSDAL MAIN TAXI RANK KHOMO-EA-HLABA (Origin), JOHANNESBURG WANDERES MAIN RANK (Destination) - GPWRDMGWTS0524(1000141001H600050394)FROM BEKKERSDAL TAXI RANK, LOAD, PROCEED INTO KHOMO-EA-HLABA STREET, PROCEED PASS BEKKERSDAL WEST CLINIC UNTIL STOP SIGN, TURN RIGHT INTO R28. AT THE FOUR-WAY STOP, TURN LEFT INTO N12, PROCEED PASS ZUURBEKOM GARAGE, DROP OFF

AND PICK UP, PROCEED TO LENZ N12 ROBOT, DROP OFF ALONG THE ROAD, PROCEED PASS THE SOWETO TURN-OFF, PROCEED ON N12, TURN LEFT INTO M2 EAST AND THEN TURN INTO RISSIK STREET. TURN RIGHT INTO BREE STREET AND THEN TURN LEFT INTO WANDERERS STREET, PROCEED AND ENTER WANDERES TAXI RANK. DROP OFF AND LOAD AND BACK THE SAME ROUTE.

 1) AOGPGP0122251 2) JM MATABANE 7508085345085 9	3) 4416 THERESO STREET, SIMUNYE, WESTONARIA, 1779 GREATER WESTONARIA TRANSPORT SERVICES
4) LGPGP016746 Transfer of OL	5) 1 x 13 (Seating)
6)	Gazette Number: GPGWR296(MBT) (04 Jul 2017)
7.1.) Proposed List of Routes	
7.1.1.) Minibus taxi-type service	
ÌNTO KHOMO-EA-HLABA STREET, PROCEED PAS INTO R28. AT THE FOUR-WAY STOP, TURN LEFT I AND PICK UP, PROCEED TO LENZ N12 ROBOT, DI TURN-OFF, PROCEED ON N12, TURN LEFT INTO N	00050394)FROM BEKKERSDAL TAXI RANK, LOAD, PROCEED S BEKKERSDAL WEST CLINIC UNTIL STOP SIGN, TURN RIGHT INTO N12, PROCEED PASS ZUURBEKOM GARAGE, DROP OFF ROP OFF ALONG THE ROAD, PROCEED PASS THE SOWETO M2 EAST AND THEN TURN INTO RISSIK STREET. TURN RIGHT WANDERERS STREET, PROCEED AND ENTER WANDERES
 1) AOGPGP0122277 2) SA RAMAANO 6912046005088 7	3) 106 CREAN STREET, WESTONARIA, WESTONARIA, 1780 WEDELA TAXI ASSOCIATION
4) LGPGP0183698 Transfer of OL	5) 1 x 15 (Seating)
6)	Gazette Number: GPGWR296(MBT) (04 Jul 2017)
7.1.) Proposed List of Routes	
7.1.1.) Minibus taxi-type service	
7.1.1.1. ELANDSRAND GOLD MINE TAXI RANK (Origin), FO GPWRDMWETA1913(1001HC1001HD00050429)FR LEFT INTO BLYVOOR ROAD, PROCEED AND TUR ELANDSFONTEIN/FOCHVILLE ROAD, PROCEED A BEN SHIBURU STREET, PROCEED INTO KOKOSI ELANDSFONTEIN/FOCHVILLE ROAD, PROCEED T	OM ELANDSRAND D MINE TAXI RANK, PROCEED AND TURN
(Destination) - GPWRDMWETA1919(1001HC10000E LOAD, PROCEED AND TURN LEFT INTO BLYVOOF /WELDVERDIEND ROAD, PROCEEED AND TURN L DEELKRAAL VILLAGE, PROCEED TO DEELKRAAL ONTO DEELKRAL/WELVERDIEND ROAD, PROCEE ROAD AND TURN LEFT INTO SEVENTEENTH AVEL	EFT INTO DEELKRAAL MAIN ROAD, DROP - OFF AT MAIN TAXI RANK, DROP OFF AND LOAD, AND RETURN BACK D AND TURN RIGHT INTO WELVERDIEND/CARLETONVILLE NUE, TURN RIGHT INTO 15TH AVENUE, TURN LEFT INTO A DRIVE, AND PROCEED UP TO EXT 3 TAXI RANK, DROP OFF,
INTO KAOLINE STREET, PROCEED AND TURN LEI LEFT INTO BLYVOOR ROAD, PROCEED TO NEW V SPAR DROP OFF AND LOAD, PROCEDD TO ELLAN PROCEED TO WEDELA ON WEDELA/ELANDSRAN	XI RANK, TURN RIGHT INTO OSMIUM STREET, TURN RIGHT FT INTO DOLLOMITE STREET, TURN RIGHT INTO R501, TURN /ILLAGE, DROP OFF AND LOAD, PROCEED TO BLYVOOR NDSRAND MINE, DROP OFF AND LOAD AT MAIN TAXI RANK, D MINE ROAD. ENTER WEDELA AT SECOND AVENUE, TURN RST AVENUE, ENTER THE WEDELA MAIN TAXI RANK

7.1.1.3. ELANDSRAND GOLD MINE TAXI RANK (Origin), CARLETONVILLE MAIN TAXI RANK (Destination) -GPWRDMWETA1903(1001HC10000M00050431)FROM ELANDSRAND TAXI RANK, LOAD, PROCEED AND TURN RIGHT INTO BLYVOOR ROAD, DROP OFF AND LOAD AT BLYVOOR SPAR, PROCEED TO NEW VILLAGE, DROP OFF AND LOAD, PROCEED AND PASS BLYVOOR LAERSKOOL AND POST OFFICE, TURN RIGHT INTO R501 TURN LEFT INTO DOLOMITE STREET, TURN RIGHT INTO KAOLIN STREET, TURN LEFT AT OLD OK STORE, TURN RIGHT INTO ONYX DRIVE, PROCEED AND TURN RIGHT INTO CARLTONVILLE MAIN TAXI RANK, DROP OFF AND LOAD AND BACK THE SAME ROUTE.

- 7.1.1.4. WEDELA MAIN TAXI RANK (Origin), CARLETONVILLE MAIN TAXI RANK (Destination) -GPWRDMWETA1902(10000B10000M00050432)FROM WEDELA MAIN TAXI RANK, LOAD PROCEED TO ELANDSRAND, TURN RIGHT INTO BLYVOOR ROAD, DROP OFF AND LOAD, PROCEED PASS BLYVOOR MINES, TURN RIGHT INTO R501 TURN LEFT INTO DOLOMITE STREET, TURN RIGHT INTO KAOLIN STREET, TURN LEFT AT OLD OK STORE, TURN RIGHT INTO ONYX DRIVE, TURN RIGHT INTO CARLTONVILLE MAIN TAXI RANK, DROP OFF AND LOAD AND BACK THE SAME ROUTE
- 7.1.1.5. WEDELA MAIN TAXI RANK (Origin), FOCHVILLE MAIN TAXI RANK (Destination) -GPWRDMWETA1912(10000B1001HD00050433)FROM WEDELA MAIN TAXI RANK, LOAD, PROCEED PASS EXT-3, PROCEED AND TURN LEFT INTO BLYVOOR ROAD, TURN LEFT INTO N12, PROCEED AND TURN RIGHT INTO ELANDSFONTEIN, FOCHVILLE ROAD, PROCEED AND TURN RIGHT INTO KOKOSI TOWNSHIP, TURN LEFT INTO BEN SHIBURU STREET AND PROCEED TO KOKOSI TAXI RANK, DROP OFF, TURN BACK INTO ELANDSFONTEIN AND FOCHVILLE ROAD, PROCEED TO ZENEX GARAGE, DROP OFF AND LOAD, TURN RIGHT INTO STEYN STREET, TURN LEFT INTO SKOOL STREET, PROCEED INTO FOCHVILLE MAIN TAXI RANK, DROP OFF AND LOAD.RETURN THE SAME ROUTE.
- 7.1.1.6. WEDELA MAIN TAXI RANK (Origin), CARLETONVILLE MAIN TAXI RANK (Destination) -GPWRDMWETA1914(10000B10000M00050434)FROM WEDELA MAIN TAXI RANK, LOAD, PROCEED TO SAVUKA MINE, PASS EKHAYELIHLE RESIDENCE, PROCEED AND TURN LEFT INTO R500, DROP OFF AT LESLEY WILLIAMS HOSPITAL, PROCEED INTO ANNAN ROAD, DROP OFF AT 007 SHOPPING COMPLEX, PROCEED TO CARLETON JONES HIGH SCHOOL, PROCEED AND TURN LEFT INTO ONYX DRIVE, TURN LEFT INTO CARLTONVILLE MAIN TAXI RANK, DROP OFF AND LOAD AND BACK THE SAME ROUTE ALSO ALTERNATIVE TO ROUTE: GPWRDMWETA1902
- 7.1.1.7. WEDELA MAIN TAXI RANK (Origin), WESTERN DEEP LEVEL MINE TAXI RANK (Destination) -GPWRDMWETA1904(10000B1001HE00050435)FROM WEDELA MAIN TAXI RANK, LOAD, PROCEED TO WESTERN DEEP LEVELS; MPONENG MINE AND SAVUKA MINE, DROP OFF AND LOAD, PROCEED TO EKHAYELIHLE SETTLEMENT, DROP OFF AND LOAD, PROCEED TO TAUTONA MINE DROP OFF AND LOAD.RETURN THE SAME ROUTE.

1) AOGPGP0122290 2) RC WILLIAMS 5408175035088 6

4) LGPGP0133650 Transfer of OL6)

3) 18 RANUNCULES STREET, RUSTERVAAL, VEREENIGING, 1918 ROSHNEE RUST TER VAAL TAXI ASS
5) 1 x 13 (Seating)
Gazette Number: GPGWR296(MBT) (04 Jul 2017)

- 7.1.) Proposed List of Routes
- 7.1.1.) Minibus taxi-type service
- 7.1.1.1. ROSHNEE TEMPORARY ALLOCATED TAXI RANK (Origin), VEREENIGING TAXIDO JUNCTION TAXI RANK (PLATFORM 47, 48 & 49) (Destination) - GPSDMRRTA1201(1001I11001I400050675)FROM ROSHNEE TEMPORARY ALLOCATED TAXI RANK PROCEED TO BILAL STREET TURN LEFT INTO IQBAL STREET TURN RIGHT INTO PRAKASH STREET TURN LEFT INTO SONNERBLOM STREET TURN RIGHT INTO SEDER STREET TURN LEFT TULIP STREET TURN RIGHT SONNERBLOM STREET DROP OFF AND LOAD AT CORNER KIEPERSOL ROAD AND SONNERBLOM STREET (RUSTEVAAL TEMPORARY ALLOCATED TAXI RANK). FROM THE TAXI RANK PROCEED ON KIEPERSOL ROAD TURN LEFT INTO JOHANNESBURG ROAD (R82) DROP OFF AND LOAD AT DAMFONTEIN FRUIT MARKET PROCEED TO WALDRIFT DROP OFF AND LOAD AT CORNER BERIL ROAD AND R82 PROCEED DROP OFF AND LOAD AT CORNER ZEA AVENUE AND R82 PROCEED DROP OFF AND LOAD AT CORNER PHEONIX AND R82 PROCEED DROP OFF AND LOAD AT CORNER RING ROAD AND R82 PROCEED DROP OFF AND LOAD AT CORNER HOUTKOP ROAD AND R82 PROCEED DROP OFF AT FARRADAY STREET PROCEED AT CORNER GENERAL SMUTS ROAD AND R82 DROP OFF TURN LEFT INTO UNION STREET TURN LEFT INTO TAXIDO JUNCTION TAXI RANK PLATFORM 47, 48 & 49 LOAD AND RETURN THE SAME ROUTE TO ROSHNEE TEMPORARY ALLOCATED TAXI RANK.
- 7.1.1.2. ROSHNEE TEMPORARY ALLOCATED TAXI RANK (Origin), VEREENIGING TAXIDO JUNCTION TAXI RANK (PLATFORM 47, 48 & 49) (Destination) - GPSDMRRTA1201A(10011110011400050676)FROM ROSHNEE TEMPORARY ALLOCATED TAXI RANK PROCEED TO BILAL STREET TURN RIGHT INTO IQBAL STREET AND TURN LEFT INTO JOHANNESBURG ROAD (R82) DROP OFF AND LOAD AT DAMFONTEIN FRUIT MARKET PROCEED TO WALDRIFT DROP OFF AND LOAD AT CORNER BERIL ROAD AND R82 PROCEED DROP OFF AND LOAD AT CORNER ZEA AVENUE AND R82 PROCEED DROP OFF AND LOAD AT CORNER PHEONIX AND R82 PROCEED DROP OFF AND LOAD AT CORNER RING ROAD AND R82 PROCEED DROP OFF AND LOAD AT CORNER HOUTKOP ROAD AND R82 PROCEED DROP OFF AT FARRADAY STREET PROCEED AT CORNER GENERAL SMUTS ROAD AND R82 DROP OFF TURN LEFT INTO UNION STREET TURN LEFT INTO TAXIDO JUNCTION TAXI RANK PLATFORM 47, 48 & 49 LOAD AND RETURN THE SAME ROUTE TO ROSHNEE TEMPORARY ALLOCATED TAXI RANK.

- 7.1.1.3. ROSHNEE TEMPORARY ALLOCATED TAXI RANK (Origin), POWERVILLE TONY TAKE AWAYS TEMPORARY ALLOCATED TAXI RANK (Destination) - GPSDMRRTA1204(1001I11001I700050677)FROM ROSHNEE TEMPORARY PROCEED TO BILAL STREET TURN LEFT INTO IQBAL STREET TURN RIGHT INTO PRAKASH STREET TURN LEFT INTO SONNERBLOM STREET TURN RIGHT INTO SEDER STREET TURN LEFT TULIP STREET TURN RIGHT SONNERBLOM STREET DROP OFF AND LOAD AT CORNER KIEPERSOL ROAD AND SONNERBLOM STREET (RUSTEVAAL TEMPORARY ALLOCATED TAXI RANK). FROM THE TAXI RANK PROCEED ON KIEPERSOL ROAD TURN LEFT INTO JOHANNESBURG ROAD (R82) TURN RIGHT TO LEEUKUL ROAD PROCEED AND JOIN VAN RIEBEEK ROAD TURN RIGHT TO KARIBA DROP OFF AND LOAD AT POWERVILLE TONY TAKE AWAYS TEMPORARY ALLOCATED TAXI RANK AND RETURN THE SAME ROUTE TO ROSHNEE TEMPORARY ALLOCATED TAXI RANK.
- 7.1.1.4. VEREENIGING TAXIDO JUCTION TAXI RANK (PLATFORM 48, 49 & 50) (Origin), DROMMERSVILLE TEMPORARY ALLOCATED TAXI RANK (Destination) - GPSDMRRTA1205(1001)91001)800050678)FROM VEREENIGING TAXIDO JUNCTION PLATFORM 48, 49 & 50 TURN RIGHT INTO UNION ROAD PROCEED INTO DE VILLIERS STREET TURN RIGHT INTO JOHANNESBURG ROAD TURN LEFT INTO GENERAL SMUTS ROAD TURN LEFT INTO SEN-ROOD STREET TURN RITGHT INTO HEINE MILLER STREET TURN LEFT INTO BASIL D'OLIVERA STREET TURN LEFT INTO WILFRED CUPIDO STREET TURN LEFT INTO PETER SKHOSANA STREET DROP OFF AND LOAD TURN RIGHT INTO SAM TSHABALALA STREET DROP OFF AND LOAD TURN RIGHT INTO DR KHUMALO STREET TURN RIGHT INTO NAAS BOTHA STREET BACK TO PETER SKHOSANA STREET TURN RIGHT INTO WILFRED CUPIDO STREET DROP OFF AND LOAD TURN RIGHT INTO BASIL D'OLIVERA TURN LEFT INTO FRANKIE FREDICKS STREET DROP OFF AND LOAD TURN LEFT INTO EROL TOBI STREET DROP OFF AND LOAD TURN RIGHT INTO ERNIE ELSE STREET DROP OFF AND LOAD TURN LEFT TO DINGAN THOBELA STREET [MINI-TAXI RANKIDROMMERSVILLE DROP OFF AND LOAD IN-RETURN TURN RIGHT INTO ERNIE ELS STREET TURN LEFT INTO EROL TOBI STREET LOAD TURN LEFT INTO FRANKIE FREDERICKS STREET LOAD TURN RIGHT INTO DOODLES TAPSCOTT STREET LOAD TURN LEFT INTO HEINE MILLER STREET LOAD TURN RIGHT INTO HOUT-KOP WEG LOAD ALONG THE ROUTE TURN RIGHT INTO JOHANNESBURG ROAD TURN LEFT INTO DE VILLIERS ROAD JOIN UNION ROAD TURN LEFT INTO VEREENIGING TAXIDO JUNCTION TAXI RANK PLATFORM 48.49 & 50.
- 7.1.1.5. VEREENIGING TAXIDO JUCTION TAXI RANK (Origin), WALDRIFT FRIENDLY GROCERY TEMPORARY ALLOCATED TAXI RANK (Destination) GPSDMRRTA1203(1001I31001I600050679)FROM VEREENIGING TAXIDO JUNCTION TAXI RANK TURN RIGHT INTO UNION ROAD TURN RIGHT INTO R82 PROCEED DROP OFF AND LOAD AT KOPANONG HOSPITAL, CHECKERS TURN RIGHT INTO PHOENIX STREET PROCEED AND JOIN LEE STREET DROP OFF AND LOAD ALONG THE ROUTE TURN LEFT INTO ZEA AVENUE TURN RIGHT INTO TOURMALINE STREET PROCEED TO WALDRIFT FRIENDLY GROCERY TEMPORARY ALLOCATED TAXI RANK TURN RIGHT DROP OFF AND LOAD AT CORNER BERIL ROAD AND R82 PROCEED DROP OFF AND LOAD AT CORNER ZEA AVENUE AND R82 PROCEED DROP OFF AND LOAD AT CORNER ZEA AVENUE AND R82 PROCEED DROP OFF AND LOAD AT CORNER RING ROAD AND R82 PROCEED DROP OFF AND LOAD AT CORNER RING ROAD AND R82 PROCEED DROP OFF AND LOAD AT CORNER HOUTKOP ROAD AND R82 PROCEED DROP OFF AND LOAD AT CORNER HOUTKOP ROAD AND R82 PROCEED DROP OFF AND LOAD AT CORNER BERI ROAD AND R82 PROCEED DROP OFF AND LOAD AT CORNER PHEONIX AND R82 PROCEED DROP OFF AND LOAD AT CORNER PHEONIX AND R82 PROCEED DROP OFF AND LOAD AT CORNER GENERAL SMUTS ROAD AND R82 PROCEED DROP OFF AND LOAD AT CORNER GENERAL SMUTS ROAD AND R82 PROCEED DROP OFF TURN LEFT INTO UNION STREET TURN LEFT INTO TAXIDO JUNCTION TAXI RANK PLATFORM 47, 48 & 49 AND RETURN BACK THE SAME ROUTE TO WALDRIFT FRIENDLY GROCERY TEMPORARY ALLOCATED TAXI RANK.
- 7.1.1.6. VEREENIGING TAXIDO JUCTION TAXI RANK (Origin), FALCONERIDGE SHOPPING CENTRE (Destination) -GPSDMRRTA1202(1001I31001I500050680)FROM VEREENIGING TAXIDO JUNCTION TAXI RANK TURN RIGHT INTO UNION ROAD TURN RIGHT INTO R82 PROCEED ON R82 TURN LEFT INTO JIMMY SENCLAIR ALONG THE ROUTE DROP OFF AND LOAD TURN RIGHT INTO OVERVAAL HIGH SCHOOL TURN LEFT INTO FALCORNRIDGE SHOPPING CENTRE TEMPORARY ALLOCATED TAXI RANK DROP OFF AND LOAD RETURN THE SAME ROUTE TO VEREENIGING TAXIDO JUNCTION TAXI RANK.

1) AOGPGP0122312 2) MM NICHOLSON 4806220606087	3) 6927 NGWAVUMA STREET, KAGISO, KAGISO, 1754
3	KRUGERSDORP & DISTRICT TAXI UNION
4) LGPGP016008 Transfer of OL6)	5) 1 x 13 (Seating) Gazette Number: GPGWR296(MBT) (04 Jul 2017)

7.1.) Proposed List of Routes

7.1.1.) Minibus taxi-type service

7.1.1.1. KAGISO EXT. 12 TEMPORARY ALLOCATED TAXI RANK (Origin), MONUMENT ATHOS CENTER TEMPORARY TAXI RANK (Destination) - GPWRDMKRUDITU0815(1001GF1001GL00050261)FROM KAGISO EXT. 12 TEMPORARY ALLOCATED TAXI RANK, TURN RIGHT INTO GEBA STREET, PROCEED AND CROSS MAIN REEF ROAD, LOAD AND PROCEED AND TURN LEFT INTO SEBENZISA DRIVE, PROCEED AND TURN RIGHT INTO KAGISO AVENUE, PROCEED TO KAGISO 1, TURN RIGHT INTO DASTILE STREET, PROCEED AND TURN LEFT INTO AINSLIE AVE, PROCEED AND TURN LEFT INTO MACLEAN STREET, PROCEED AND TURN RIGHT INTO TUDOR ROAD, PROCEED AND TURN LEFT INTO STATION ROAD, PROCEED AND TURN RIGHT INTO WINSOR ROAD, PROCEED

AND TURN LEFT MAIN REEF ROAD, PROCEED AND TURN RIGHT INTO BARRAT ROAD, TURN LEFT RESNICK STREET, PROCEED AND TURN LEFT INTO VOORTREKKER ROAD, PROCEED AND TURN RIGHT INTO ATHOS CENTER TEMPORARY ALLOCATED TAXI RANK.RETURN USING SAME ROUTE.

7.1.1.2. KAGISO EXT. 12 TEMPORARY ALLOCATED TAXI RANK (Origin), KRUGERSDORP MAIN TAXI RANK (Pretoria Street) (Destination) - GPWRDMKRUDITU0802(1001GF1000CD00050262)FROM KAGISO EXT. 12 TEMPORARY ALLOCATED TAXI RANK, TURN RIGHT INTO GEBA STREET, PROCEED AND PASS MAIN REEF ROAD, LOAD AND OFFLOAD, PROCEED AND TURN LEFT INTO SEBENZISA DRIVE, PROCEED AND TURN RIGHT INTO KAGISO AVENUE, PROCEED TO KAGISO 1, TURN RIGHT INTO DASTILE STREET, PROCEED AND TURN LEFT INTO AINSLIE AVE, PROCEED AND TURN LEFT INTO MACLEAN STREET, PROCEE AND TURN RIGHT INTO TUDOR ROAD, PROCEED AND TURN LEFT INTO STATION ROAD, PROCEED AND TURN RIGHT INTO TUDOR ROAD, DROCEED AND TURN RIGHT INTO R28 PAARDEKRAAL ROAD, TURN LEFT INTO COMMISSIONER STREET, TURN RIGHT INTO FOUNTAIN STREET, PROCEED AND TURN LEFT INTO PRETORIA STREET, TURN RIGHT INTO FOUNTAIN STREET, PROCEED AND TURN RIGHT INTO PRETORIA STREET, PROCEED AND TURN RIGHT INTO R28 PAARDEKRAAL ROAD, TURN LEFT INTO PRETORIA STREET, PROCEED AND TURN RIGHT INTO FOUNTAIN STREET, PROCEED AND TURN RIGHT INTO FOUNTAIN STREET, PROCEED AND TURN RIGHT INTO FOUNTAIN STREET, PROCEED AND TURN RIGHT INTO PRETORIA STREET, PROCEED AND TURN RIGHT INTO FOUNTAIN STREET, PROCEED AND TURN RIGHT INTO PRETORIA STREET, PROCEED AND TURN RIGHT INTO FOUNTAIN STREET, PROCEED AND TURN RIGHT INTO PRETORIA STREET, PROCEED AND TURN RIGHT INTO FOUNTAIN STREET, PROCEED AND TURN RIGHT INTO PRETORIA STREET, PROCEED AND TURN RIGHT INTO FOUNTAIN STREET, PROCEED AND TURN RIGHT INTO PRETORIA STREET, PROCEED AND TURN RIGHT INTO PRETORIA STREET, PROCEED AND TURN RIGHT INTO FOUNTAIN STREET, PROCEED AND TURN RIGHT INTO PRETORIA STREET, PROCEED AND TURN RIGHT INTO FOUNTAIN STREET, PROCEED AND TURN RIGHT INTO PRETORIA STREET, PROCEED AND FOUNTAIN FOUNTAIN STREET, PROCEED AND TURN RIGHT INTO PRETORIA STREET, PROCEED AND FOUNTAIN FOUNTAIN STREET, PROCEED AND TURN RIGHT INTO PRETORIA STREET, PROCEED AND FOUNTAIN FOUNTAIN STREET, PROCEED AND TURN RIGHT INTO PRETORIA STREET, PROCEED AND FOUNTAIN FOUNTAIN STREET, PROCEED AND FOUNTAIN FOUNTAIN

ALTENATIVE ROUTE:

FROM CNR SEBENZISA AND KAGISO DRIVE MINI RANK, TURN LEFT INTO SEBENZISA DRIVE, PROCEED AND PASS KAGISO AVENUE, PROCEED AND TURN LEFT INTO MOOROSI STREET, PROCEED AND TURN LEFT INTO THEMBA DRIVE, PROCEED AND TURN LEFT INTO KAGISO AVENUE, PROCEED AND TURN LEFT INTO OTLEGA DRIVE, PROCEED AND TURN RIGHT INTO K13, PROCEED INTO PAARDEKRAAL DRIVE R28, PROCEED AND TURN LEFT INTO LUIPAARD STREET, PROCEED AND TURN RIGHT INTO MARKET STREET, PROCEED AND TURN LEFT INTO COMMISSIONER STREET, PROCEED AND TURN RIGHT INTO FOUNTAIN STREET, PROCEED AND TURN RIGHT INTO FOUNTAIN STREET, PROCEED AND TURN RIGHT INTO PRETORIA STREET, PROCEED AND ENTER THE KRUGERSDORP PRETORIA STREET MAIN TAXI RANK.

7.1.1.3. KAGISO EXT. 12 TEMPORARY ALLOCATED TAXI RANK (Origin), KRUGERSDORP KEY-WEST SHOPPING CENTER MAIN TAXI RANK (Destination) - GPWRDMKRUDITU0809(1001GF1000CG00050263)FROM KAGISO EXT. 12 TEMPORARY ALLOCATED TAXI RANK, TURN RIGHT INTO GEBA STREET, PROCEED AND PASS MAIN REEF ROAD, LOAD AND OFFLOAD, PROCEED AND TURN LEFT INTO SEBENZISA DRIVE, PROCEED AND TURN RIGHT INTO KAGISO AVENUE, PROCEED AND TURN LEFT INTO SEBENZISA DRIVE, PROCEED AND TURN RIGHT INTO KAGISO AVENUE, PROCEED AND TURN LEFT INTO MACLEAN STREET, PROCEED AND TURN RIGHT INTO TUDOR ROAD, PROCEED AND TURN LEFT INTO MACLEAN STREET, PROCEED AND TURN RIGHT INTO TUDOR ROAD, PROCEED AND TURN LEFT INTO STATION ROAD, PROCEED AND TURN RIGHT INTO WINSOR ROAD, PROCEED AND TURN LEFT INTO MAIN REEF ROAD, PROCEED AND TURN RIGHT INTO BARRAT ROAD, TURN LEFT RESNICK STREET, PROCEED AND TURN LEFT INTO VOORTREKKER ROAD, PASS MONUMENT MALL, PROCEED AND PASS ATHOS CENTER, PROCEED INTO VILJOEN STREET, TURN RIGHT INTO CECIL KNIGHT STREET, PROCEED AND TURN RIGHT INTO RANT-EN-DAL SHOPPING COMPLEX AT CNR ROBERT BROOM DRIVE AND CECIL KNIGHT STREETS, DROP OFF, TURN LEFT AND RETURN TO CECIL KNIGHT STREET, PASS VILJOEN STREET, PROCEED AND TURN LEFT INTO KEY-WEST SHOPPING CENTER TAXI RANK.

PICK UP AND DROP OFF ALONG THE ROUTE.

7.1.1.4. KAGISO EXT. 12 TEMPORARY ALLOCATED TAXI RANK (Origin), BOLITONIA MILL STREET DROP OFF POINT (Destination) - GPWRDMKRUDITU0811(1001GF1001GJ00050264)FROM KAGISO EXT. 12 TEMPORARY ALLOCATED TAXI RANK, TURN RIGHT INTO GEBA STREET, PROCEED AND PASS MAIN REEF ROAD, LOAD AND OFFLOAD, PROCEED AND TURN LEFT INTO SEBENZISA DRIVE, PROCEED AND TURN RIGHT INTO KAGISO AVENUE, PROCEED TO KAGISO 1, TURN RIGHT INTO DASTILE STREET, PROCEED AND TURN LEFT INTO AINSLIE AVE, PROCEED AND TURN LEFT INTO MACLEAN STREET, PROCEED AND TURN RIGHT INTO TUDOR ROAD, PROCEED AND TURN LEFT INTO STATION ROAD, PROCEED AND TURN LEFT INTO WINSOR ROAD, PROCEED AND TURN RIGHT R28 PAARDEKRAAL ROAD, TURN LEFT LUIPAARD STREET, PROCEED AND TURN LEFT INTO MILL STREET DROP OFF POINT,

RETURN TO PRETORIA STREET MAIN TAXI RANK: USING THE FOLLOWING ROUTE: FROM MILL STREET TURN RIGHT TURN RIGHT INTO LUIPAARD STREET, PROCEED AND TURN LEFT INTO KRUGER STREET, TURN LEFT INTO PETORIA STREET, RIGHT INTO THE PRETORIA STREET MAIN RANK.

- 7.1.1.5. KRUGERSDORP MAIN TAXI RANK (Pretoria Street) (Origin), WESTGATE SHOPPING MALL MAIN TAXI RANK (Destination) - GPWRDMKRUDITU0813(1000CD1001GC10050266)FROM KRUGERSDORP MAIN TAXI RANK, TURN LEFT INTO PRETORIA STREET, LEFT INTO MARKET STREET, LEFT INTO R28, RIGHT INTO VOORTREKKERS STREET, PROCEED AND PASS ANTHOS CENTRE, DROP OFF AND LOAD, PROCEED TO MONUMENT MALL, DROP OFF AND LOAD, PROCEED TO WITPOORTJIE STATION, DROP OFF AND LOAD, PROCEED TO WILROGATE, DROP OFF, TURN RIGHT INTO RUHAMAH DRIVE, TURN LEFT INTO BONY-DOONE STREET, TURN LEFT INTO WESTGATE TAXI RANK AND BACK SAME ROUTE.
- 7.1.1.6. KRUGERSDORP STATION MAIN TAXI RANK (Origin), PARK CITY MAIN TAXI RANK (Johannesburg) (Destination) -GPWRDMKRUDITU0814(1000CE1000Z710050274)KRUGERSDORP STATION TAXI RANK, TURN RIGHT INTO MARKET STREET, PROCEED AND TURN RIGHT INTO LUIPAARD STREET, PROCEED INTO COMMISSIONER, TURN LEFT INTO BARRATT ROAD, PROCEED PASS LUIPAARDSVLEI STATION, PROCEED AND TURN RIGHT

INTO VOORTREKKER ROAD, PROCEED INTO ONDEKKERS ROAD, PROCEED PASS WILROGATE, PROCEED PASS WESTGATE SHOPPING CENTRE, PROCEED DROP OFF AND LOAD AT HORIZON VIEW, PROCEED DROP OFF AND LOAD AT FLORIDA JUNCTION, PROCEED AND DROP OFF AND LOAD AT FLORA CENTRE, PROCEED AND PASS HENDRIK POTGIETER INTERSECTION, PROCEED TO NEWLANDS, BRIXTON, OFF-LOAD. PROCEED TO BRAAMFONTEIN INTO SMITH STREET, TURN RIGHT INTO HARRISON STREET, PROCEED AND TURN LEFT INTO DEVILLIERS STREET, PROCEED AND TURN LEFT INTO WANDERERS STREET, TURN LEFT INTO PARK CITY MAIN TAXI RANK.

RETURN ROUTE

TURN RIGHT INTO WANDERERS STREET, TURN RIGHT INTO DEVILLIERS STREET, RIGHT INTO RISSIK STREET, PROCEED AND TURN LEFT INTO WOLMARANS STREET, PROCEED TO BRAAMFONTEIN, BRIXTON, NEWLANDS, DROP OFF AND LOAD, PROCEED INTO ONDEKKERS ROAD, FLORA CENTRE, DROP OFF AND LOAD, FLORIDA JUNCTION, DROP OFF AND LOAD, HORIZON VIEW, DROP OFF AND LOAD, PROCEED TO WESTGATE SHOPPING CENTRE, DROP OFF, PROCEED TO WILROGATE, DROP OFF, PROCEED TO WITPOORTJIE STATION, DROP OFF, PROCEED AND TURN LEFT INTO BARRATT ROAD, PROCEED TO LUIPAARDSVLEI STATION, DROP OFF, PROCEED AND TURN RIGHT INTO COMMISSIONER STREET, TURN LEFT INTO LUIPAARD STREET, TURN LEFT INTO MARKET STREET AND LEFT INTO KRUGERSDORP STATION MAIN TAXI RANK.

1) AOGPGP0122315 2) AE ABDULLAH 6611135171088 2	3) 12 GEORGIA AVENUE, ELDORADO PARK EXT 7, JOHANNESBURG, 1811 JOHANNESBURG SOUTHERN SUBURBS TRANSPORT SERVICES
4) LGPGP0121216 Transfer of OL6)	5) 1 x 15 (Seating) Gazette Number: GPGWR296(MBT) (04 Jul 2017)

7.1.) Proposed List of Routes

7.1.1.) Minibus taxi-type service

7.1.1.1. ELDORADO PARK EXT 9 TAXI RANK / KLIPTOWN TAXI RANK (Origin), JOHANNESBURG DOORNFONTEIN TAXI RANK (Destination) - GPCOJ(JSSTA)4001(10021E10021F00056752)FROM ELDORADO PARK EXTENSION 9 TAXI RANK, LOAD, PROCEED INTO ST.VINCENT STREET, TURN LET INTO EAST ROAD, PROCEED INTO BOUNDARY ROAD, TURN RIGHT INTO UNION AVENUE, TURN RIGHT INTO BUCKINGHAM AVENUE, TURN LEFT INTO ANYESBURY AVENUE, TURN RIGHT INTO SYD MOLENA STREET, TURN LEFT INTO GEORGE ELLIOT AVENUE, PROCEED AND TURN LEFT INTO CAVENDISH STREET, TURN RIGHT INTO UNION AVENUE, TURN RIGHT INTO MILNERTON STREET, TURN LEFT INTO MAPELABERG ROAD, TUN LEFT INTO WITTEBERG AVENUE, TURN RIGHT INTO UNION AVENUE, TURN LEFT INTO GOLDEN HIGHWAY, TURN RIGHT INTO MAIN ROAD, TURN RIGHT INTO COLUMBINE AVENUE, TURN LEFT INTO MORTH, PROCEED AND RETURN LEFT INTO CROWNWOOD ROAD, TURN RIGHT INTO NORTHERN PARKWAY ROAD, PROCEED INTO ALEMEIN ROAD, TURN LEFT INTO LANDBROUGH STREET, TURN RIGHT INTO BOOYSENS ROAD, PROCEED INTO ALEMEIN ROAD, TURN LEFT INTO LANDBROUGH STREET, TURN RIGHT INTO BOOYSENS ROAD, PROCEED INTO SAUER STREET, TURN RIGHT INTO BREE STREET, TURN RIGHT INTO END STREET, TURN RIGHT INTO ROCKY STREET, PROCEED INTO ERROR STREET, TURN RIGHT INTO STAIB STREET, PROCEED AND ENTER DOORNFONTEIN TAXI RANK, (CNR. STAIB AND ANGLE STREET)

RETURN ROUTE:

FROM DOORNFONTEIN TAXI RANK, LOAD PROCEED INTO ANGLE STREET, TURN RIGHT INTO VAN BEEK STREET, TURN LEFT INTO ERROR STREET, TURN LEFT INTO HEIDELBERG STREET, PROCEED AND JOIN M2 WEST, PROCEED AND JOIN GOLDEN HIHGWAY, TURN RIGHT INTO UNION AVENUE, TURN LEFT INTO WITTEBERG AVENUE, TURN RIGHT INTO MAPELBERG ROAD, TURN RIGHT INTO MILNERTON STREET, TURN LEFT INTO UNION AVENUE, TURN LEFT INTO BOUNDARY ROAD, PROCEED INTO EAST ROAD, TURN RIGHT INTO ST. VINCENT STREET, PROCEED AND ENTER ELDORADO PARK EXT 9 TAXI RANK, DROP OFF AND LOAD.

7.1.1.2. KLIPTOWN (WALTER SISULU SQUARE TAXI RANK) / ELDORADO PARK (Origin), ORANGE FARM BLUE TAXI RANK (Destination) - GPCOJ(JSSTA)4002(10021G10021H00056753)FROM KLPTOWN WALTER SISULU SQUARE TAXI RANK, LOAD, PROCEED INTO MAIN ROAD, TURN RIGHT INTO BRIDGE ROAD, TURN LEFT INTO FUSCHIA ROAD, TURN RIGHT INTO KLIPSPRUIT VALLEY ROAD, PROCEED INTO R558, TURN LEFT INTO R557, TURN RIGHT INTO GOLDEN HIGHWAY, TURN LEFT INTO UNKNOWN STREET, PROCEED AND ENTER ORANGE FARM BLUE TAXI RANK, DROP OFF AND LOAD.

RETURNING USING SAME ROUTE:

7.1.1.3. KLIPTOWN (WALTER SISULU SQUARE TAXI RANK) / ELDORADO PARK (Origin), LENASIA TAXI RANK (Destination) - GPCOJ(JSSTA)4003(10021G10021P00056754)FROM KLIPTON WALTER SISULU SQUARE TAXI RANK, LOAD, PROCEED INTO MAIN ROAD, TURN RIGHT INTO BRIDGE ROAD, TURN LEFT INTO FUSCIA ROAD, TURN RIGHT INTO KLIPSPRUIT VALLEY ROAD, TURN RIGHT INTO NIRVANA DRIVE, TURN LEFT INTO LENASIA DRIVE, TURN LEFT INTO ROSE AVENUE, TURN RIGHT INTO ELAND STREET, TURN RIGHT INTO ANEMONE AVENUE, PROCEED AND ENTER LENASIA TAXI RANK, (CNR ANEMONE AVENUE AND GEMSBOK STREET), DROP OFF AND LOAD. RETURN USING SAME ROUTE

7.1.1.4. SOUTHGATE MALL TAXI RANK (Origin), ELDORADO PARK EXTENSION 5 TAXI RANK / KLIPTOWN TAXI RANK / NATURENA (Destination) - GPCOJ(JSSTA)4004(1001YK10021I00056756)FROM SOUTHGATE MALL TAXI RANK, LOAD, PROCEED AND TURN RIGHT INTO COLUMBINE AVENUE, TURN LEFT INTO MAIN ROAD, TURN LEFT INTO FLORA STREET, TURN RIGHT INTO JAN DE NECKER AVENUE, TURN LEFT INTO MALTA ROAD, TURN RIGHT INTO HEFER STREET, TURN LEFT INTO NICOL AVENUE, TURN RIGHT INTO HEFER STREET, PROCEED AND TURN LEFT INTO NICOL AVENUE, TURN RIGHT INTO HEFER STREET, PROCEED AND TURN LEFT INTO ROAD FROM VEREENIGING, TURN LEFT INTO JAN DE NECKER AVENUE, PROCEED INTO HOOF ROAD, PROCEED AND ENTER ELDORADO PARK EXT. 5 TAXI RANK, DROP OFF AND LOAD.

RETURN USING SAME ROUTE

7.1.1.5. SOUTHGATE MALL TAXI RANK (Origin), ELDORADO PARK EXTENSION 5 TAXI RANK / KLIPTOWN TAXI RANK / NATURENA (Destination) - GPOCJ(JSSTA)4004.A1(1001YK10021I00056757)FROM SOUTHGATE MALL TAXI RANK, LOAD, PROCEED AND TURN RIGHT INTO COLUMBINE AVENUE, PROCEED AND LEFT INTO GOLDEN HIGHWAY, TURN RIGHT INTO HOOF ROAD, PROCEED AND ENTER ELDORADO PARK EXT. 5 TAXI RANK, DROP OFF AND LOAD.

RETURN BACK USING SAME ROUTE

7.1.1.6. SOUTHGATE MALL TAXI RANK (Origin), ENNERDALE 1ST AGAAT TAXI RANK (Destination) -GPOCJ(JSSTA)4005(1001YK10021J00056760)FROM SOUTHGATE MALL TAXI RANK, LOAD, TURN LEFT INTO RIFLE RANGE ROAD, PROCEED AND TURN RIGHT INTO COLUMBINE AVENUE, TURN LEFT INTO GOLDEN HIGHWAY, TURN RIGHT INTO R557, TURN RIGHT INTO JAMES STREET, TURN LEFT INTO CARINA ROAD, TURN LEFT INTO POSEIDON STREET, PROCEED AND TURN LEFT INTO PERCY STREET, TURN RIGHT INTO SEVENTH AVENUE, TURN LEFT INTO UNKNOWN STREET, PROCEED INTO OLIVEN STREET, PROCEED INTO GEORGE STREET, TURN LEFT INTO MIMETIET STREET, PROCEED AND ENTER AGAAT ROAD ENNERDALE TAXI RANK, DROP OFF AND LOAD.

RETURN USING SAME ROUTE

7.1.1.7. KLIPTOWN STATION TAXI RANK (Origin), KLIPTOWN INDUSTRY TAXI RANK (Destination) -GPOCJ(JSSTA)4006(10021K10021L00056762)FROM KLIPTOWN STATION TAXI RANK, LOAD, PROCEED INTO STOCKWELL AVENUE, TURN LEFT INTO EAST ROAD, TURN LEFT INTO KIMBERLEY AVENUE, TURN LEFT INTO CAVENDISH ROAD, TURN RIGHT INTO STOCKWELL AVENUE, DROP OFF AND LOAD,

RETURN BACK USING SAME ROUTE

7.1.1.8. KLIPSPRUIT WEST SHOPPING CENTER TAXI RANK (Origin), JOHANNESBURG/ NATURENA / DOORNFONTEIN/ SOUTHGATE (Destination) - GPOCJ(JSSTA)4007(10021M10021N00056763)FROM KLIPSPRUIT WEST SHOPPING CENTER TAXI RANK, LOAD, PROCEED INTO ST. ETIENNE STREET, TURN LEFT INTO KLIPSPRUIT VALLEY ROAD, PROCEED INTO MAIN ROAD, PROCEED INTO HOOF ROAD, PROCEED INTO JAN DE NECKER DRIVE, TURN RIGHT INTO ROAD FROM VEREENIGING, TURN RIGHT INTO UNKNOWN STREET, PROCEED INTO HEFER STREET, TURN LEFT INTO NICOL AVENUE, TURN RIGHT INTO UNKNOWN STREET, TURN LEFT INTO MALTER STREET, TURN RIGHT INTO JAN DE NECKER AVENUE, TURN LEFT INTO FLORA STREET, TURN RIGHT INTO MAIN ROAD, PROCEED INTO RIFLE RANGE ROAD, TURN LEFT INTO SHAKESPEARE AVENUE, TURN RIGHT INTO ALWEN WEST ROAD, PROCEED INTO DORADO ROAD, TURN RIGHT INTO NORTHERN PARKWAY ROAD, PROCEED INTO ALAMEIN ROAD, TURN LEFT INTO LANDSBOROUGH STREET, TURN RIGHT INTO BOOYSENS ROAD, PROCEED INTO SUAER STREET, PROCEED AND ENTER JOHANNESBURG METRO MALL TAXI RANK, DROP OFF AND LOAD.

RETURN USING SAME ROUTE

7.1.1.9. KLIPSPRUIT WEST SHOPPING CENTER TAXI RANK (Origin), JOHANNESBURG METRO MALL TAXI RANK (Destination) - GPOCJ(JSSTA)4007.A1(10021M1001RW00056764)FROM KLIPSPRUIT WEST SHOPPING CENTER TAXI RANK, LOAD, PROCEED INTO ST. ETIENNE STREET, TURN LEFT INTO KLIPSPRUIT VALLEY ROAD, TURN LEFT INTO FUSCIA ROAD, TURN RIGHT INTO BRIDGE ROAD, TURN LEFT INTO MAIN ROAD, TURN RIGHT INTO UNION AVENUE, PROCEED AND TURN LEFT INTO GOLDEN HIGHWAY, PROCEED AND JOIN N1 NORTH, PROCEED AND JOIN N12 EAST, PROCEED AND JOIN M1 NORTH, PROCEED AND JOIN N12 EAST, PROCEED AND JOIN M1 NORTH, PROCEED AND TURN STREET, PROCEED AND ENTER JOHANNESBURG METRO MALL TAXI RANK, DROP OFF AND LOAD.

RETURN USING SAME ROUTE

7.1.1.1 FREEDOM PARK (SHOPRITE) TAXI RANK (Origin), LENASIA TAXI RANK (Destination) -

GPOCJ(JSSTA)4008(10021010021P00056765)FREEDOM PARK SHOPRITE TAXI RANK, LOAD, PROCEED INTO JAN DE NECKER DRIVE, PROCEED INTO HOOF ROAD, TURN LEFT INTO CONCORDE ROAD, PROCEED INTO CAVENDISH ROAD, TURN RIGHT INTO KIMBERLEY AVENUE, TURN RIGHT INTO EAST ROAD, TURN LEFT INTO MAIN ROAD, PROCEED INTO KLIPSPRUIT VALLEY ROAD, TIRN RIGHT INTO NIRVANA DRIVE, TURN LEFT INTO LENASIA DRIVE, TURN LEFT INTO ROSE AVENUE, TURN RIGHT INTO ELAND STREET, TURN LEFT INTO ANEMONE AVENUE, PROCEED AND ENTER LENASIA TAXI RANK. (CNR ANEMONE AVENUE AND GEMSBOK STREET)

RETURN USING SAME ROUTE

7.1.1.1 SOUTHGATE MALL TAXI RANK (Origin), JOHANNESBURG DOORNFONTEIN TAXI RANK/ BRAAMFONTEIN/ COMMISSIONER STREET TAXI RANK (Destination) - GPOCJ(JSSTA)4009(1001YK10021T00056766)FROM SOUTHGATE MALL TAXI RANK, LOAD, TURN RIGHT INTO RIFLE RANGE ROAD, TURN LEFT INTO SHAKESPEARE AV EVENUE, TURN RIGHT INTO ALWEN WEST ROAD, PROCEED INTO DORADO AVENUE, TURN RIGHT INTO NORTHERN PARK WAY, PROCEED INTO ALAMEIN ROAD, TURN LEFT INTO LANDSBOROUGH STREET, TURN RIGHT INTO BOOYSENS ROAD, PROCEED INTO SAUER STREET, TURN RIGHT INTO BREE STREET, TURN LEFT INTO BOD STREET, TURN RIGHT INTO ROCKY STREET, PROCEED INTO ERROR STREET, TURN RIGHT INTO STAIB STREET, PROCEED AND ENTER DOORNFONTEIN TAXI RANK, (CNR STAIB STREET AND ANGLE STREET), DROP OFF AND LOAD.

RETURN USING SAME ROUTE

7.1.1.1 ZAKARIA PARK TAXI RANK (Origin), JOHANNESBURG METRO MALL TAXI RANK (Destination) -GPOCJ(JSSTA)4010(10021U1001RW00056767)FROM ZAKARIA PARK TAXI RANK, LOAD, PROCEED INTO TUMERIC AVENUE, PROCEED INTO CHILLE STREET, TURN RIGHT INTO GOLDEN HIGHWAY, TURN RIGHT INTO JAN DE NECKER DRIVE, PROCEED INTO OLD VEREENIGING ROAD, TURN RIGHT INTO GOLDEN HIGHWAY, TURN RIGHT INTO COLUMBINE AVENUE, TURN LEFT INTO M1 NORTH, PROCEED AND TURN LEFT INTO BOOYSENS ROAD, PROCEED INTO SAUER STREET, PROCEED AND ENTER JOHANNESBURG METRO MALL TAXI RANK, DROP OFF AND LOAD

RETURN USING SAME ROUTE

7.1.1.1 FREEDOM PARK TAXI RANK (Origin), ORANGE FARM BLUE TAXI RANK (Destination) -GPOCJ(JSSTA)4011(10021V10021H00056768)FREEDOM PARK SHOPRITE TAXI RANK, LOAD, PROCEED INTO JAN DE NECKER DRIVE, PROCEED INTO HOOF ROAD, TURN LEFT INTO CONCORDE ROAD, PROCEED INTO CAVENDISH ROAD, PROCEED AND TURN RIGHT INTO GOLDEN HIGHWAY, TURN LEFT INTO UNKNOWN STREET, PROCEED AND ENTER ORANGE FARM BLUE TAXI RANK. DROP OFF AND LOAD

RETURN ROUTE

FROM ORANGE FARM BLUE TAXI RANK, LOAD, TURN RIGHT INTO UNKNOWN STREET, TURN RIGHT INTO GOLDEN HIGHWAY, TURN LEFT INTO UNKNOWN ROAD, PROCEED INTO CAVENDISH ROAD, PROCEED AND TURN RIGHT INTO HOOF ROAD, PROCEED INTO JAN DE NECKER DRIVE, PROCEED AND ENTER FREEDOM PARK TAXI RANK, DROP OFF AND LOAD.

7.1.1.1 KLIPTOWN POST OFFICE WALTER SISULU SQUARE TAXI RANK / ELDORADO PARK (Origin), FREEDOM PARK KLIPTOWN TAXI RANK / NATURENA (Destination) - GPOCJ(JSSTA)4012(10021W10021X00056769)FROM KLIPTOWN WALTER SISULU SQUARE TAXI RANK, LOAD, PROCEED INTO UNION AVENUE, TURN RIGHT INTO MILNERTON STREET, TURN LEFT INTO MAPELABERG ROAD, TURN LEFT INTO WITTERBERG AVENUE, TURN RIGHT INTO UNION AVENUE, TURN LEFT INTO GOLDEN HIGHWAY, TURN LEFT INTO JAN DE NECKER DRIVE, TURN LEFT INTO PARKWAY DRIVE, PROCEED INTO CONVENYOR ROAD, TURN RIGHT INTO FURNACE STREET, TURN RIGHT INTO FOUNDRY STREET, TURN RIGHT INTO FURNACE, TURN RIGHT INTO FOUNDRY STREET, TURN RIGHT INTO FURNACE STREET, TURN RIGHT INTO CONVERYOR ROAD, PROCEED INTO PARKWAY DRIVE, TURN RIGHT INTO JAN DE NECKER DRIVE, PROCEED INTO HOOF ROAD, TURN LEFT INTO PARKWAY DRIVE, TURN RIGHT INTO FURNACE STREET, TURN RIGHT INTO FOUNDRY STREET, TURN RIGHT INTO FURNACE STREET, TURN RIGHT INTO CONVERYOR ROAD, PROCEED INTO PARKWAY DRIVE, TURN RIGHT INTO GONDERY STREET, TURN RIGHT INTO CONCORDE ROAD, PROCEED INTO CAVENDISH ROAD, TURN RIGHT INTO KIMBERLEY AVENUE, TURN RIGHT INTO EAST ROAD, PROCEED INTO BOUNDARY ROAD, PROCEED AND ENTER FREEDOM PARK KLIPTOWN TAXI RANK, DROP OFF AND LOAD.

RETURN USING SAME ROUTE

7.1.1.1 SLOVO PARK TAXI RANK / ELDORADO PARK (Origin), JOHANNESBURG METRO MALL TAXI RANK / BRAAMFONTEIN (Destination) - GPCOJ(JSSTA)4013(10021Y10021Z00056770)FROM SLOVO PARK TAXI RANK, LOAD, PROCEED INTO STOCKWELL AVENUE, TURN LEFT INTO CONCORDE TURN RIGHT INTO HOOF ROAD, GOLDEN HIGHWAY, PROCEED AND JOIN M1 NORTH, PROCEED AND TURN LEFT INTO BOOYSENS ROAD, PROCEED STRAIGHT INTO SAUER STREET, PROCEED AND ENTER JOHANNESBURG METRO MALL TAXI RANK, DROP OFF AND LOAD **RETURN ROUTE**

FROM JOHANNESBURG METRO MALL TAXI RANK, LOAD, PROCEED AND TURN RIGHT INTO PIM STREET, TURN RIGHT INTO SIMMONDS STREET, TURN RIGHT INTO ANDERSON STREET, TURN LEFT INTO SAUER STREET, PROCEED INTO BOOYSENS ROAD, PROCEED INTO KIMBERLEY ROAD, PROCEED INTO M1 NORTH, PROCEED INTO GOLDEN HIGHWAY, TURN RIGHT INTO HOOF ROAD, TURN LEFT INTO CONCORDE ROAD, TURN RIGHT INTO STOCKWELL AVENUE, PROCEED AND ENTER SLOVO PARK TAXI RANK, DROP OFF AND LOAD.

7.1.1.1 KLIPTOWN TAXI RANK / ELDORADO PARK (Origin), TO NASREC FNB SOCCER STADIUM/ ORMONDE VIEW / AEROTON (Destination) - GPCOJ(JSSTA)4014(10022010022100056771)FROM KLIPTOWN/ ELDORADO PARK TAXI RANK, LOAD, PROCEED ON TO UNION ROAD. TURN LEFT INTO THE GOLDEN HIGHWAY AND PROCEED ON THE R553 JOINING ADCOCK INGHAM AND TURN RIGHT JOINING NASREC ROAD. PROCEED LEFT DOWN NASREC ROAD PASSING THE EXIBITION CENTRE AND TURN LEFT INTO NASREC.

RETURN ON SAME ROUTE

7.1.1.1 KLIPTOWN TAXI RANK / ELDORADO PARK (Origin), TO EDGARDALE TAXI RANK (Destination) -GPCOJ(JSSTA)4015(10022010022200056772)PROCEED ON THE N1 NORTH TAKE ROODEPOORT TURN OFF LEFT AND JOINS IN TO MAIN REEF ROAD TURN INTO PRESS STREET JOIN UP WITH LOKOMOTIVE STREET TURN LEFT FROM LOKOMOTIVE STREET TURN LEFT INTO HOOP STREET LEADING UP TO EDGARDALE.

RETURN ON SAME ROUTE.

7.1.1.1 KLIPTOWN TAXI RANK / ELDORADO PARK (Origin), TO VLAKFONTEIN TAXI RANK (Destination) -GPCOJ(JSSTA)4016(10022010022300056773)FROM KLIPTOWN TAXI RANK PROCEED TO UNION ROAD AT KLIPTOWN POST OFFICE. AT POST OFFICE TURN RIGHT INTO BOUNDRY ROAD PROCEED DOWN TO NANCEFIELD INDUSTRIAL AREA JOINING THE GOLDEN HIGHWAY. AT GOLDEN HIGHWAY TURN RIGHT AND PROCEED TO EIKENHOF FOURWAY STOP. AT FOURWAY STOP AT EIKENHOF PROCEED ON THE GOLDEN HIGHWAY UP TO ZACHARIA PARK. AT ZACHARIA PARK FILLING STATION (CALTEX) TURN LEFT OFF THE GOLDEN HIGHWAY ONTO TUMARIC DRIVE. DRIVE STRAIGHT AND TURN RIGHT ONTO CLOVE DRIVE PROCEED STRAIGHT AND TURN RIGHT IN BORAGE STREET. DRIVES ALONG THE ROAD UNTIL BY THE T-JUNCTION TURN LEFT INTO VLAKFONTEIN. NEXT TO JUNCTION TURN LEFT INTO THE NEXT INTERSECTION AT THE TERMINAL.

RETURN TRIP THE SAME

- 7.1.1.1 KLIPSPRUIT WEST TAXI RANK (Origin), BRAAMFONTEIN INFORMAL TAXI RANK (Destination) -GPCOJ(JSSTA)4017(10022410022500056774)FROM KLIPSPRUIT WEST SHOPPING CENTER TAXI RANK, LOAD, PROCEED INTO ST.ETTIENNE STREET, TURN LEFT INTO KLIPSPRUIT VALLEY ROAD, PROCEED INTO MAIN ROAD, PROCEED INTO HOOF ROAD, PROCEED INTO JAN DE NECKER DRIVE, TURN RIGHT INTO ROAD FROM VEREENIGING, TURN RIGHT INTO UNKNOWN STREET, PROCEED INTO HEFER STREET, TURN LEFT INTO NICOL AVENUE, TURN RIGHT INTO HEFER STREET, TURN LEFT INOT MALTA STREET, TURN LEFT INTO PROCEED INTO ALEFT INTO HEFER STREET, TURN LEFT INOT MALTA STREET, TURN RIGHT INTO JAN DER NECKER AVENUE, TURN LEFT INTO FLORA STREET, TURN RIGHT INTO ALWEN WEST STREET, PROCEED INTO DORADO, TURN LEFT INTO SHAKESPEARE AVENUE, TURN RIGHT INTO ALWEN WEST STREET, PROCEED INTO DORADO ROAD, TURN RIGHT INTO NORTHERN PARKWAY ROAD, PROCEED INTO ALEMIEN ROAD, TURN RIGHT INTO LANDSBROUGH STREET, TURN RIGHT INTO BOOYSENS ROAD, PROCEED INTO SAUER STREET RIGHT INTO DE KORTE UNTIL STATION ROAD, TURNING LEFT AT STATION ROAD AND RIGHT INTO WOLMARANS AND RIGHT ONTO THE M1 SOUTH ON RAMP RETURN TRIP.
- 7.1.1.2 FREEDOM PARK TAXI RANK (Origin), DOORNFONTEIN INFORMAL TAXI RANK (Destination) -GPCOJ(JSSTA)4018(10021V10022600056775)FROM FREEDOM PARK OLD VEREENIN\GING ROAD INTO GOLDEN HIGHWAY PASS (SUNCITY) DIEPLKOOF PRISON VIA MEREDALE MAIN ROAD INTO SOUTHGATE VIA RIFLE RANGE, LEFT INTO SHAKESPEARE, INTO ALWEN WEST PASS WITPOS AND GOLD REEF CITY, SOUTHDALE SHOPPING CENTRE, BOOYSENS ROAD VIA SELBY INTO SAUER STREET, RIGHT INTO BREE STREET, PROCEED TO DOORNFONTEIN.

ALTERNATIVELY FROM BREE STREET, TURN LEFT INTO RISSIK STREET, TURN LEFT INTO DE KORTE STREET, PROCEED TO BRAAMFONTEIN, DROP OFF AND LOAD.

7.1.1.2 SOUTHGATE SHOPPING CENTER TAXI RANK (Origin), ELDORADO PARK/ KLIPTOWN TAXI RANK (Destination) -GPCOJ(JSSTA)4019(10022710022800056776)FROM SOUTHGATE VIA NATURENA ONTO MAIN ROAD TO 2 ALTERNATIVE TURNS. STRAIGHT WITH MAIN ROAD OR RIGHT INTO COLUMBINE, LEFT ONTO GOLDEN

HIGHWAY, DOWN MAIN ROAD, LEFT AT FLORA STREET, INTO NATURENA, THROUGH TO OLD VEREENIGING ROAD, TO FREEDOM PARK ACROSS GOLDEN HIGHWAY, INTO MAIN ROAD, INTO EXTENSION AND KLIPSPRUIT WEST, GOLDEN HIGHWAY, PAS DEVLAND, TURN RIGHT AT UNION ROAD TO ELDORADO EXTENSION 2, 6, 7, PROCEED TO KLIPTOWN AND KLIPSPRUIT WEST, DROP OFF AND LOAD.

- 7.1.1.2 KLIPSPRUIT WEST TAXI RANK (Origin), SOUTHGATE SHOPPING CENTER TAXI RANK (Destination) -GPCOJ(JSSTA)4020(10022410022700056778)FROM KLIPSPRUIT WEST SHOPPING CENTRE VIA UNION ROAD, ST. ETTIENE STREET VIA FUSCHIA ROAD, INTO BRIDGE STREET VIA KLIPTOWN POST OFFICE, UNION ROAD ONTO GOLDEN HIGHWAY TURN LEFT INTO GOLDEN HIGHWAY, PASS DEVELAND, DIEPKLOOF PRISON, PROCEED TO SOUTHGATE MALL, DROP OFF AND LOAD.
- 7.1.1.2 ELDORADO PARK/ KLIPTOWN TAXI RANK (Origin), JOHANNESBURG / DOORNFONTEIN/ BRAAMFONTEIN (Destination) - GPCOJ(JSSTA)4021(10022810022900056779)FROM EXTENSION 9 KLIPSPRUIT WEST, EXECTRA INTO MAIN ROAD, CROSSING GOLDEN HIGHWAY INTO FREEDOM PARK ALONG OLD VEREENIGING ROAD. RIGHT INTO NATURENA EXTENSION VIA FLORA STREET, STRIAGHT INTO SUNCITY DIEPKLOOF PRISON, INTO MAIN ROAD TO SOUTHGATE SHOPPING CENTRE, INTO RIFLE RANGE ROAD, LEFT INTO SHAKSPEARE VIA WITSPOS, GOLD REEF CITY INTO SOUTHDALE SHOPPING CENTRE, LEFT INTO LANDSBOROUGH STREET, INTO BOOYSENS ROAD, TO SELBY INTO SAUER STREET, RIGHT INTO BREE STREET, PROCEED TO DOORNFONTEIN.

ALTERNATIVELY FROM BREE STREET, TURN LEFT INTO RISSIK STREET, TURN LEFT INTO DE KORTE STREET, PROCEED TO BRAAMFONTEIN, DROP OFF AND LOAD.

7.1.1.2 SOUTHGATE SHOPPING CENTER TAXI RANK (Origin), CORRONATIONVILLE TAXI RANK (Destination) -GPCOJ(JSSTA)4022(10022710022A00056780)EXIT SOUTHGATE ONTO RIFLE RANGE ROAD TURNING RIGHT, PROCEED TURNING LEFT ONTO NASREC ROAD, PROCEED PAST FNB STADIUM, PROCEED STRIGHT UP TO MAIN REEF ROAD, TURN LEFT ON MAIN REEF ROAD, TURN RIGHT AT LINK ROAD, PROCEED TO NEWCLARE ROAD, PROCEEDING ON PRICE STREET, TURN RIGHT INTO FUEL ROAD, TURN RIGHT INTO OUDSHORING STREET AT THE TAXI RANK.

RETURN TRIP THE SAME.

- 7.1.1.2 BUSHKOPPIES ELDORADO PARK (Origin), JOHANNESBURG BRAAMFONTEIN (Destination) -GPCOJ(JSSTA)4023(10022B10022C00056782)FROM BUSHKOPPIES TAXI RANK ON THE CORNER OF STOCKWELL AND PALMERSTON STREET, PROCEED ON STEVE WEG, THROUGH BUSHKOPPIES ESTATES, TURNING LEFT INTO MALBOROUGH STREET, JOINING CONCORDE ROAD, TURNING RIGHT ONTO CONCORDE ROAD, JOINING MAIN ROAD, TURN RIGHT, PROCEED UP TO GOLDEN HIGHWAY PROCEED AND JOIN N1 NORTH, PROCEED AND JOIN N12 EAST, PROCEED AND JOIN M1 NORTH, PROCEED AND TURN LEFT INTO BOOYSENS ROAD, PROCEED INTO SAUER STREET, PROCEED AND ENTER JOHANNESBURG METRO MALL TAXI RANK, DROP OFF AND LOAD.
- 7.1.1.2 NATURENA TAXI RANK/ SUNCITY (Origin), DOORNFONTEIN INFORMAL TAXI RANK (Destination) -GPCOJ(JSSTA)4024(10022D10022600056784)FROM NATURENA TAXI RANK, LOAD, TURN RIGHT INTO JAN DE NECKER STREET, RIGHT INTO MAIN RAOD, PROCEED ONTO RIFLE RANGE ROAD, TURN LEFT ONTO SHAKEPEARE ROAD, PROCEED ONTO NORTHERN PARKWAY ROAD PROCEED PASS GOLD REEF CITY , PROCEED ONTO ALEMEIN STREET, TURN LEFT ONTO LANDSBROUGH ROAD, TURN RIGHT ONTO BOOYSENS ROAD, PROCEED ONTO SAUER STREET, TURN RIGHT ONTO BREE STREET UNTIL DOORNFONTEIN TAXI RANK

RETURN TRIP THE SAME

7.1.1.2 VLAKFONTEIN TAXI RANK (Origin), SOUTHGATE MALL TAXI RANK (Destination) -GPCOJ(JSSTA)4025(10020R1001YK00058553)FROM VLAKFONTEIN TAXI RANK, LOAD, TURN RIGHT INTO GOLDEN HIGHWAY, PROCEED AND PASS ELDORADO PARK, DEVLAND, VIKING AND TURN RIGHT INTO COLUMBINE AVENUE, TURN LEFT INTO SOUTHGATE MALL TAXI RANK, DROP OFF AND LOAD.

RETURN USING SAME ROUTE

FROM VLAKFONTEIN TURN RIGHT INTO GOLDEN HIGHWAY, PROCEED INTO JAN DE NECKER, TURN RIGHT INTO HEFER ROAD, PROCEED INTO NATURENA, TURN LEFT INTO MALTA ROAD,TURN RIGHT INTO JAN DE NECKER ROAD, TURN LEFT INTO FLORA STREET, TURN RIGHT INTO MAIN ROAD, TURN RIGHT INTO COLUMBINE ROAD, TURN LEFT INTO SOUTHGATE.

JOHANNESBURG

Address to which representations must be submitted: The Secretary, Local Road Transportation Board, Private Bag X12, Johannesburg, 2000, and the respective applicant.

Adres waarheen vertoë gerig moet word: Die Sekretaris, Plaaslike Padvervoerraad, Privaat Sak X12, Johannesburg, 2000, en die betrokke applikant.

Full particulars in respect of each application are open to inspection at the Local Road Transportation Board's office.

Volle besonderhede ten opsigte van elke aansoek lê ter insae by die Plaaslike Padvervoerraad se kantoor.

GPGWR297

5) 1 x 15 (Seating)

Gazette Number:

3) 6341 HEDEBE STREET, KAGISO 2, MOGALE CITY,

1745 KRUGERSDORP & DISTRICT TAXI UNION

(05 Jul 2017)

GPGWR297(NEW APPLICATIONS)

1) AOGPGP0122013 2) MS Sepheka 4811245432089

4) not available New OL

- 6)
- 7.1.) Proposed List of Routes
- 7.1.1.) Minibus taxi-type service
- 7.1.1.1. KAGISO EXT. 12 TEMPORARY ALLOCATED TAXI RANK (Origin), MONUMENT ATHOS CENTER TEMPORARY TAXI RANK (Destination) - GPWRDMKRUDITU0815(1001GF1001GL00050261)FROM KAGISO EXT. 12 TEMPORARY ALLOCATED TAXI RANK, TURN RIGHT INTO GEBA STREET, PROCEED AND CROSS MAIN REEF ROAD, LOAD AND PROCEED AND TURN LEFT INTO SEBENZISA DRIVE, PROCEED AND TURN RIGHT INTO KAGISO AVENUE, PROCEED TO KAGISO 1, TURN RIGHT INTO DASTILE STREET, PROCEED AND TURN LEFT INTO AINSLIE AVE, PROCEED AND TURN LEFT INTO MACLEAN STREET, PROCEED AND TURN RIGHT INTO TUDOR ROAD, PROCEED AND TURN LEFT INTO STATION ROAD, PROCEED AND TURN RIGHT INTO TUDOR ROAD, PROCEED AND TURN LEFT INTO STATION ROAD, PROCEED AND TURN RIGHT INTO WINSOR ROAD, PROCEED AND TURN LEFT MAIN REEF ROAD, PROCEED AND TURN RIGHT INTO BARRAT ROAD, TURN LEFT RESNICK STREET, PROCEED AND TURN LEFT INTO VOORTREKKER ROAD, PROCEED AND TURN RIGHT INTO ATHOS CENTER TEMPORARY ALLOCATED TAXI RANK.RETURN USING SAME ROUTE.
- 7.1.1.2. KAGISO EXT. 12 TEMPORARY ALLOCATED TAXI RANK (Origin), KRUGERSDORP MAIN TAXI RANK (Pretoria Street) (Destination) GPWRDMKRUDITU0802(1001GF1000CD00050262)FROM KAGISO EXT. 12 TEMPORARY ALLOCATED TAXI RANK, TURN RIGHT INTO GEBA STREET, PROCEED AND PASS MAIN REEF ROAD, LOAD AND OFFLOAD, PROCEED AND TURN LEFT INTO SEBENZISA DRIVE, PROCEED AND TURN RIGHT INTO KAGISO AVENUE, PROCEED TO KAGISO 1, TURN RIGHT INTO DASTILE STREET, PROCEED AND TURN LEFT INTO AINSLIE AVE, PROCEED AND TURN LEFT INTO MACLEAN STREET, PROCEED AND TURN RIGHT INTO TUDOR ROAD, PROCEED AND TURN LEFT INTO STATION ROAD, PROCEED AND TURN RIGHT INTO RET, PROCEED AND TURN RIGHT INTO ROAD, PROCEED AND TURN RIGHT INTO RET, PROCEED AND TURN RIGHT INTO ROAD, PROCEED AND TURN RIGHT INTO FOUNTAIN STREET, PROCEED AND TURN RIGHT INTO PRETORIA STREET, TURN RIGHT INTO FOUNTAIN STREET, PROCEED AND TURN RIGHT INTO PRETORIA STREET, PROCEED AND TURN RIGHT INTO FOUNTAIN STREET, PROCEED AND TURN RIGHT INTO PRETORIA STREET, PROCEED AND TURN RIGHT INTO FOUNTAIN STREET, PROCEED AND TURN RIGHT INTO PRETORIA STREET, PROCEED AND TURN RIGHT INTO FOUNTAIN STREET, PROCEED AND TURN RIGHT INTO PRETORIA STREET, PROCEED AND TURN RIGHT INTO FOUNTAIN STREET, PROCEED AND TURN RIGHT INTO PRETORIA STREET, PROCEED AND ENTER THE KRUGERSDORP PRETORIA STREET MAIN TAXI RANK.

ALTENATIVE ROUTE:

FROM CNR SEBENZISA AND KAGISO DRIVE MINI RANK, TURN LEFT INTO SEBENZISA DRIVE, PROCEED AND PASS KAGISO AVENUE, PROCEED AND TURN LEFT INTO MOOROSI STREET, PROCEED AND TURN LEFT INTO THEMBA DRIVE, PROCEED AND TURN LEFT INTO KAGISO AVENUE, PROCEED AND TURN LEFT INTO OTLEGA DRIVE, PROCEED AND TURN RIGHT INTO K13, PROCEED INTO PAARDEKRAAL DRIVE R28, PROCEED AND TURN LEFT INTO LUIPAARD STREET, PROCEED AND TURN RIGHT INTO MARKET STREET, PROCEED AND TURN LEFT INTO COMMISSIONER STREET, PROCEED AND TURN RIGHT INTO FOUNTAIN STREET, PROCEED AND ENTER THE KRUGERSDORP PRETORIA STREET MAIN TAXI RANK.

7.1.1.3. KAGISO EXT. 12 TEMPORARY ALLOCATED TAXI RANK (Origin), KRUGERSDORP KEY-WEST SHOPPING CENTER MAIN TAXI RANK (Destination) - GPWRDMKRUDITU0809(1001GF1000CG00050263)FROM KAGISO EXT. 12 TEMPORARY ALLOCATED TAXI RANK, TURN RIGHT INTO GEBA STREET, PROCEED AND PASS MAIN REEF ROAD, LOAD AND OFFLOAD, PROCEED AND TURN LEFT INTO SEBENZISA DRIVE, PROCEED AND TURN RIGHT INTO KAGISO AVENUE, PROCEED TO KAGISO 1, TURN RIGHT INTO DASTILE STREET, PROCEED AND TURN RIGHT INTO KAGISO AVENUE, PROCEED AND TURN LEFT INTO MACLEAN STREET, PROCEED AND TURN RIGHT INTO TUDOR ROAD, PROCEED AND TURN LEFT INTO MACLEAN STREET, PROCEED AND TURN RIGHT INTO TUDOR ROAD, PROCEED AND TURN LEFT INTO STATION ROAD, PROCEED AND TURN RIGHT INTO WINSOR ROAD, PROCEED AND TURN LEFT INTO MAIN REEF ROAD, PROCEED AND TURN RIGHT INTO BARRAT ROAD, TURN LEFT RESNICK STREET, PROCEED AND TURN LEFT INTO VOORTREKKER ROAD, PASS MONUMENT MALL, PROCEED AND PASS ATHOS CENTER, PROCEED INTO VILJOEN STREET, TURN RIGHT INTO CECIL KNIGHT STREET, PROCEED AND TURN RIGHT INTO RANT-EN-DAL SHOPPING COMPLEX AT CNR ROBERT BROOM DRIVE AND CECIL KNIGHT STREETS, DROP OFF, TURN LEFT AND RETURN TO CECIL KNIGHT STREET, PASS VILJOEN STREET, PROCEED AND TURN LEFT INTO KEY-WEST SHOPPING CENTER TAXI RANK.

PICK UP AND DROP OFF ALONG THE ROUTE.

7.1.1.4. KAGISO EXT. 12 TEMPORARY ALLOCATED TAXI RANK (Origin), BOLITONIA MILL STREET DROP OFF POINT (Destination) - GPWRDMKRUDITU0811(1001GF1001GJ00050264)FROM KAGISO EXT. 12 TEMPORARY ALLOCATED TAXI RANK, TURN RIGHT INTO GEBA STREET, PROCEED AND PASS MAIN REEF ROAD, LOAD AND OFFLOAD, PROCEED AND TURN LEFT INTO SEBENZISA DRIVE, PROCEED AND TURN RIGHT INTO KAGISO AVENUE, PROCEED TO KAGISO 1, TURN RIGHT INTO DASTILE STREET, PROCEED AND TURN LEFT INTO AINSLIE AVE, PROCEED AND TURN LEFT INTO MACLEAN STREET, PROCEED AND TURN RIGHT INTO TUDOR ROAD, PROCEED AND TURN LEFT INTO STATION ROAD, PROCEED AND TURN RIGHT INTO WINSOR ROAD, PROCEED AND TURN RIGHT R28 PAARDEKRAAL ROAD, TURN LEFT LUIPAARD STREET, PROCEED AND TURN LEFT INTO MILL STREET DROP OFF POINT,

RETURN TO PRETORIA STREET MAIN TAXI RANK: USING THE FOLLOWING ROUTE: FROM MILL STREET TURN

RIGHT TURN RIGHT INTO LUIPAARD STREET, PROCEED AND TURN LEFT INTO KRUGER STREET, TURN LEFT INTO PETORIA STREET, RIGHT INTO THE PRETORIA STREET MAIN RANK.

7.1.1.5. KAGISO EXT. 12 TEMPORARY ALLOCATED TAXI RANK (Origin), LUIPAARDSVLEI STATION MAIN TAXI RANK (Destination) - GPWRDMKRUDITU0801(1001GF1000CV00050265)FROM KAGISO EXT.12 TEMPORARY ALLOCATED TAXI RANK, TURN RIGHT INTO GEBA STREET, PROCEED AND PASS MAIN REEF ROAD, LOAD AND OFFLOAD, PROCEED AND TURN LEFT INTO SEBENZISA DRIVE, PROCEED AND TURN RIGHT INTO KAGISO AVENUE, PROCEED TO KAGISO 1, TURN RIGHT INTO DASTILE STREET, PROCEED AND TURN LEFT INTO AINSLIE AVENUE, PROCEED AND TURN LEFT INTO MALEAN STREET, PROCEE AND TURN RIGHT INTO TUDOR ROAD, PROCEED AND TURN LEFT INTO STATION ROAD, PROCEED AND TURN RIGHT INTO WINSOR ROAD, PROCEED AND TURN MAIN REEF ROAD, PROCEE AND TURN RIGHT INTO BARRAT ROAD, PROCEED AND TURN RIGHT INTO THE LUIPAARDSVLEI STATION MAIN TAXI RANK.

DROP OFF AND PICK UP ALONG THE ROUTE.

RETURN ROUTE THE SAME UNTIL SEBENZISA DRIVE:

TURN RIGHT INTO SEBENZISA DRIVE, PROCEED TO RIVERSIDE, TURN LEFT INTO MOOROSI STREET, PROCEED AND TURN LEFT INTO THEMBA DRIVE, PROCEED AND TURN RIGHT INTO KAGISO AVENUE, PROCEED PASS KAGISO MALL, PROCEED AND PASS OLD RANDFONTEIN ROAD, PROCEED AND PASS KAGISO EXT 9, PROCEED INTO SAN PIPER STREET, PROCEED AND TURN LEFT INTO GEBA STREET, PROCEED AND TURN RIGHT INTO KAGISO EXT. 12 TEMPORARY ALLOCATED TAXI RANK

- 7.1.1.6. KRUGERSDORP MAIN TAXI RANK (Pretoria Street) (Origin), WESTGATE SHOPPING MALL MAIN TAXI RANK (Destination) - GPWRDMKRUDITU0813(1000CD1001GC10050266)FROM KRUGERSDORP MAIN TAXI RANK, TURN LEFT INTO PRETORIA STREET, LEFT INTO MARKET STREET, LEFT INTO R28, RIGHT INTO VOORTREKKERS STREET, PROCEED AND PASS ANTHOS CENTRE, DROP OFF AND LOAD, PROCEED TO MONUMENT MALL, DROP OFF AND LOAD, PROCEED TO WITPOORTJIE STATION, DROP OFF AND LOAD, PROCEED TO WILROGATE, DROP OFF, TURN RIGHT INTO RUHAMAH DRIVE, TURN LEFT INTO BONY-DOONE STREET, TURN LEFT INTO WESTGATE TAXI RANK AND BACK SAMF ROUTF
- 7.1.1.7. KRUGERSDORP STATION MAIN TAXI RANK (Origin), RANDFONTEIN STATION MAIN TAXI RANK (Destination) -GPWRDMKRUDITU0803(1000CE1001G110050267)FROM KRUGERSDORP STATION TAXI RANK, TURN RIGHT INTO GEORGE NORTON STREET, TURN RIGHT INTO KRUGER STREET AND LEFT INTO MONUMENT STREET, TURN RIGHT INTO R28, DROP OFF AND LOAD AT LINDELANI, PROCEED TO ROAD HOUSE, DROP OFF AND LOAD PROCEED TO DELMAS MILLING COMPANY, DROP OFF AND LOAD, RIGHT INTO CEMETERY STREET,TURN LEFT INTO RAILWAY STREET PROCEED TO RANDFONTEIN STATION TAXI RANK AND

BACK THE SAME ROUTE TO KRUGERSDORP STATION TAXI RANK.

7.1.1.8. KRUGERSDORP MAIN TAXI RANK (LUIPAARD STREET) (Origin), MAGALIESBURG MAIN TAXI RANK (Destination) -GPWRDMKRUDITU0806(1000CF1001GK00050268)FROM LUIPAARD STREET MAIN TAXI RANK, TURN LEFT INTO LUIPAARD STREET INTO INDUSTRIA STREET, TURN LEFT INTO R24 PROCEED TO TARLTON, DROP OFF AND LOAD, PROCEED TO ORIENT, DROP OFF AND LOAD, PROCEED TO MAGALIESBURG TAXI RANK.

RETURN SAME ON ROUTE

7.1.1.9. KRUGERSDORP MAIN TAXI RANK (Pretoria Street) (Origin), MULDERSDRIFT KOEDOE CAFE TEMPORARY ALLOCATED TAXI RANK (Destination) - GPWRDMKRUDITU0804(1000CD1001GG00050272)KRUGERSDORP PRETORIA STREET TAXI RANK, TURN LEFT INTO PRETORIA STREET, LEFT INTO MARKET STREET PROCEED ONTO THE R28 KADIMA COUNTRY CLUB, DROP OFF AND LOAD, PROCEED TO CHANCLIFF, DROP OFF, PROCEED TO PINEHAVEN GARAGE, DROP OFF AND LOAD, PROCEED AND OFFRAMP AND TURN RIGHT INTO OLD PRETORIA ROAD TO MULDER'S DRIFT CBD, DROP OFF AND LOAD, PROCEED AND RIGHT INTO BEYERS NAUDE, TURN LEFT INTO OLD PRETORIA ROAD, PROCEED TO LION PARK, DROP OFF AND LOAD, PROCEED TO KUDOE CAFÉ, DROP OFF AND LOAD.

RETURN ON SAME ROUTE.

7.1.1.1 KRUGERSDORP MAIN TAXI RANK (LUIPAARD STREET) (Origin), KOSTER MAIN TAXI RANK (Destination) -GPWRDMKRUDITU0808(1000CF1001GH00050273)KRUGERSDORP STATION TAXI RANK, TURN RIGHT INTO GEORGE NORTON STREET, TURN RIGHT INTO KRUGER STREET, TURN LEFT INTO LUIPAARD STREET, PROCEED INTO INDUSTRIA STREET, PROCEEDS INTO R24 TO TARLTON PASS MAGALIESBURG, TURN LEFT INTO THE R509, PROCEED PASS DERBY, PROCEED TO KOSTER, PROCEED AND TURN RIGHT INTO TAXI RANK AND

RETURN ON SAME ROUTE

DROP OFF AND LOAD ALONG THE ROUTE.

7.1.1.1 KRUGERSDORP STATION MAIN TAXI RANK (Origin), PARK CITY MAIN TAXI RANK (Johannesburg) (Destination) -GPWRDMKRUDITU0814(1000CE1000Z710050274)KRUGERSDORP STATION TAXI RANK, TURN RIGHT INTO MARKET STREET, PROCEED AND TURN RIGHT INTO LUIPAARD STREET, PROCEED INTO COMMISSIONER, TURN LEFT INTO BARRATT ROAD, PROCEED PASS LUIPAARDSVLEI STATION, PROCEED AND TURN RIGHT INTO VOORTREKKER ROAD, PROCEED INTO ONDEKKERS ROAD, PROCEED PASS WILROGATE, PROCEED PASS WESTGATE SHOPPING CENTRE, PROCEED DROP OFF AND LOAD AT HORIZON VIEW, PROCEED DROP OFF AND LOAD AT FLORIDA JUNCTION, PROCEED AND DROP OFF AND LOAD AT FLORA CENTRE, PROCEED AND PASS HENDRIK POTGIETER INTERSECTION, PROCEED TO NEWLANDS, BRIXTON, OFF-LOAD. PROCEED TO BRAAMFONTEIN INTO SMITH STREET, TURN RIGHT INTO HARRISON STREET, PROCEED AND TURN LEFT INTO DEVILLIERS STREET, PROCEED AND TURN LEFT INTO WANDERERS STREET, TURN LEFT INTO PARK CITY MAIN TAXI RANK.

RETURN ROUTE

TURN RIGHT INTO WANDERERS STREET, TURN RIGHT INTO DEVILLIERS STREET, RIGHT INTO RISSIK STREET, PROCEED AND TURN LEFT INTO WOLMARANS STREET, PROCEED TO BRAAMFONTEIN, BRIXTON, NEWLANDS, DROP OFF AND LOAD, PROCEED INTO ONDEKKERS ROAD, FLORA CENTRE, DROP OFF AND LOAD, FLORIDA JUNCTION, DROP OFF AND LOAD, HORIZON VIEW, DROP OFF AND LOAD, PROCEED TO WESTGATE SHOPPING CENTRE, DROP OFF, PROCEED TO WILROGATE, DROP OFF, PROCEED TO WITPOORTJIE STATION, DROP OFF, PROCEED AND TURN LEFT INTO BARRATT ROAD, PROCEED TO LUIPAARDSVLEI STATION, DROP OFF, PROCEED AND TURN RIGHT INTO COMMISSIONER STREET, TURN LEFT INTO LUIPAARD STREET, TURN LEFT INTO MARKET STREET AND LEFT INTO KRUGERSDORP STATION MAIN TAXI RANK.

- 7.1.1.1 KRUGERSDORP MAIN TAXI RANK (LUIPAARD STREET) (Origin), MAGALIESBURG MAIN TAXI RANK (Destination) -GPWRDMKRUDITU0812(1000CF1001GK00050275)LUIPAARD STREET MAIN TAXI RANK LEFT INTO LUIPAARD STREET INTO INDUSTRIA STREET, LEFT INTO R24, PROCEED TO TARLTON, DROP OFF AND LOAD, PROCEED TO ORIENT, DROP OFF AND LOAD, PROCEED TO MAGALIESBURG MAIN TAXI RANK AND PROCEED AND TURN LEFT TO R509, RIGHT INTO THEMBALETHU STREET, PROCEED INTO BLAAUWBANK (MOGALE TOWNSHIP) DROP OFF ONLY AND LOAD ON RETURN TO THE MAGALIESBURG MAIN RANK AND RETURN THE SAME ROUTE, DROP OFF AND LOAD TO LUIPAARD STREET MAIN TAXI RANK. RETURN SAME ROUTE
- 7.1.1.1 KRUGERSDORP KEY-WEST SHOPPING CENTER MAIN TAXI RANK (Origin), CARLETONVILLE MAIN TAXI RANK (Destination) GPWRDMKRUDITU0830(1000CG10000M10050276)FROM KEY-WEST TAXI RANK, TURN INTO PAARDEKRAAL AVENUE, PROCEED AND TURN RIGHT INTO WINDSOR ROAD, PROCEED INTO MAIN REEF ROAD, PROCEED AND TURN RIGHT INTO R559, PROCEED AND PASS FINSBURY, PROCEED AND PASS THE HIGHWAY SPAR, PROCEED AND PASS VLEIKOP, PROCEED AND TURN RIGHT INTO R501, PROCEED PASS BLYBANK, PROCEED AND PASS RAILWAY STREET, PROCEED AND TURN LEFT INTO ANNAN ROAD, PROCEED AND TURN RIGHT INTO ONYX, PROCEED AND TURN LEFT INTO CARLTONVILLE MAIN TAXI RANK.

RETURN USING THE SAME ROUTE

- 7.1.1.1 KEY-WEST TEMPORARY ALLOCATRED TAXI RANK (KRUGERSDORP) (Origin), BEKKERSDAL MAIN TAXI RANK (WESTONARIA) (Destination) - GPWRDMKRUDITU0821(1001GS10001410050277)FROM KRUGERSDORP (KEY-WEST) TEMPORARY ALLOCATED TAXI RANK, TURN RIGHT PAARDEKRAAL DRIVE, TURN RIGHT INTO WINDSOR ROAD, R28, PROCEED INTO MAIN REEF ROAD, PROCEED TO RANDFONTEIN, PROCEED AND TURN LEFT INTO KGOMOYATLHABA, PROCEED TO BEKKERSDAL MAIN TAXI RANK AND BACK ON THE SAME ROUTE TO KRUGERSDORP (KEY-WEST) TEMPORARY ALLOCATED TAXI RANK. RETURN BACK THE SAME ROUTE
- 7.1.1.1 KRUGERSDORP STATION MAIN TAXI RANK (Origin), HEUNINGKLIP TEMPORARY ALLOCATED TAXI RANK (Pineheaven Loading Area) (Destination) - GPWRDMKRUDITU0833(1000CE1001GQ00050278)FROM KRUGERSDORP MAIN TAXI RANK, LOAD, TURN LEFT INTO FOUNTAIN STREET PROCEED INTO PRETORIA STREET, TURN LEFT INTO MARKET STREET, PROCEED AND TURN LEFT INTO PAARDEKRAAL ROAD, PROCEED STRAIGHT INTO R28, PROCEED TO PINEHEAVEN, TURN INTO N14, PROCEED TO HEUNINGKLIP, DROP OFF AND LOAD, PROCEED TO KROMDRAAI, MAKE A U-TURN AND RETURN BACK TO PINEHEAVEN TEMPORARY ALLOCATED TAXI RANK.

RETURN BACK USING SAME ROUTE.

7.1.1.1 KRUGERSDORP MAIN TAXI RANK (LUIPAARD STREET) (Origin), KROMDRAAI TEMPORARY ALLOCATED TAXI RANK (Destination) - GPWRDMKRUDITU0832(1000CF1001GP00050279)FROM KRUGERSDORP MAIN TAXI RANK,

LOAD, TURN RIGHT INTO FOUNTAIN STREET, TURN RIGHT INTO FOURTH STREET, TURN LEFT INTO ROBERT BROOM STREET, AND TURN RIGHT INTO R563 TO STERKFONTEIN, DROP OFF AND LOAD, PROCEED AND TURN RIGHT INTO KROMDRAAI ROAD, PROCEED INTO KROMDRAAI TEMPORARY ALLOCATED TAXI RANK. DROP OFF AND LOAD. RETURN BACK USING SAME ROUTE.

- 7.1.1.1 KRUGERSDORP MAIN TAXI RANK (LUIPAARD STREET) (Origin), HEKPOORT TEMPORARY ALLOCATED TAXI RANK (Destination) - GPWRDMKRUDITU0834(1000CF1001GR00050280)FROM KRUGERSDORP MAIN TAXI RANK, LOAD, TURN RIGHT INTO FOUNTAIN STREET, TURN RIGHT INTO FOURTH STREET, TURN LEFT INTO ROBERT BROOM STREET, AND TURN RIGHT INTO R563 TO STERKFONTEIN, DROP OFF AND LOAD, PROCEED TO T-JUNCTION TURN RIGHT INTO R560, PROCEED TO SHAMBECK, DROP OFF AND LOAD, MAKE A U-TURN AND PROCEED WITH R560 TO HEKPOORT TEMPORARY ALLOCATED TAXI RANK. DROP OFF AND LOAD
- 7.1.1.1 KRUGERSDORP MAIN TAXI RANK (Pretoria Street) (Origin), TSHEPISONG TEMPORARY ALLOCATED TAXI RANK (Destination) GPWRDMKRUDITU0828(1000CD1001GN00050281)KRUGERSDORP MAIN TAXI RANK, TURN LEFT INTO PRETORIA STREET, PROCEED AND TURN RIGHT INTO PARDEKRAAL DRIVE AND LEFT INTO WINDSOR ROAD PROCEED AND TURN RIGHT INTO STATION ROAD, TURN RIGHT INTO TUDOR ROAD, LEFT INTO MCLEAN STREET PROCEED AND TURN RIGHT INTO ADCOCK (R558), PROCEED AND TURN RIGHT INTO LERATONG MAIN TAXI RANK, DROP OFF AND TURN RIGHT INTO ADCOCK (R558), PROCEED INTO IMPALA ROAD (R558) TURN RIGHT AT THE SECOND TURN OFF INTO TSHEPISONG, DROP OFF AND LOAD, PROCEED TO EBUMNANDINI, DROP OFF AND LOAD, PROCEED AND TURN RIGHT INTO SANDPIPER STREET, LOAD AND OFF-LOAD, PROCEED TO KAGISO AVENUE, LOAD AND OFF-LOAD, TURN LEFT INTO OLD RANDFONTIEN ROAD, TURN RIGHT INTO K13, TURN LEFT INTO LIUPAARD STREET, TURN RIGHT INTO MARKET STREET, DROP OFF AT KRUGERSDORP LIBRARY, PROCEED AND TURN LEFT INTO COMMISSIONER STREET, DROP OFF AT ACKERMANS, PROCEED AND TURN RIGHT INTO FOUNTAIN STREET, DROP OFF, AT KRUGERSDORP LIBRARY, PROCEED AND TURN LEFT INTO FOUNTAIN STREET, DROP OFF, TURN RIGHT INTO PRETORIA STREET AND LEFT INTO KRUGERSDORP MAIN TAXI RANK.
- 7.1.1.1 KRUGERSDORP MAIN TAXI RANK (LUIPAARD STREET) (Origin), BRANDVLEI DROP OFF POINT AT RISING SUN STORE (Destination) - GPWRDMKRUDITU0831(1000CF1001GO00050282)LUIPAARD STREET MAIN TAXI RANK, TURN LEFT INTO LUIPAARDS STREET, PROCEED INTO INDUSTRIAL ROAD, PROCEED LEFT INTO R24, PROCEED TO TARLTON POST OFFICE, LOAD AND OFF LOAD, TURN LEFT INTO R41, PROCEED TO BRANDVLEI RISING SUN SUPERMARKET, DROP OFF AND LOAD, AND RETURN SAME ROUTE TO LUIPAARD STREET MAIN TAXI RANK.RETURN USING SAME ROUTE
- 7.1.1.2 KAGISO (Kagiso Ext) (Origin), Luipaardsvlei (Krugersdorp) (Destination) -GPWRDM(KRUDITU)0802(135EVF1204SM00132916)FROM KAGISO EXT.12 TEMPORARY ALLOCATED TAXI RANK, LOAD, TURN RIGHT INTO GEBA STREET, PROCEED AND PASS MAIN REEF ROAD, LOAD AND OFFLOAD, PROCEED AND TURN LEFT INTO SEBENZISA DRIVE, PROCEED AND TURN RIGHT INTO KAGISO AVENUE, PROCEED TO KAGISO 1, TURN RIGHT INTO DASTILE STREET, PROCEED AND TURN LEFT INTO AINSLIE AVENUE, PROCEED AND TURN LEFT INTO MACLEAN STREET, PROCEE AND TURN RIGHT INTO TUDOR ROAD, PROCEED AND TURN LEFT INTO STATION ROAD, PROCEED AND TURN RIGHT INTO WINSOR ROAD, PROCEED AND TURN MAIN REEF ROAD, PROCEE AND TURN RIGHT INTO BARRAT ROAD, PROCEED AND TURN RIGHT INTO THE LUIPAARDSVLEI STATION MAIN TAXI RANK, DROP OFF AND LOAD

DROP OFF AND PICK UP ALONG THE ROUTE.

RETURN ROUTE THE SAME UNTIL SEBENZISA DRIVE:

TURN RIGHT INTO SEBENZISA DRIVE, PROCEED TO RIVERSIDE, TURN LEFT INTO MOOROSI STREET, PROCEED AND TURN LEFT INTO THEMBA DRIVE, PROCEED AND TURN RIGHT INTO KAGISO AVENUE, PROCEED PASS KAGISO MALL, PROCEED AND PASS OLD RANDFONTEIN ROAD, PROCEED AND PASS KAGISO EXT 9, PROCEED INTO SAN PIPER STREET, PROCEED AND TURN LEFT INTO GEBA STREET, PROCEED AND TURN RIGHT INTO KAGISO EXT. 12 TEMPORARY ALLOCATED TAXI RANK, DROP OFF AND LOAD.

7.1.1.2 KRUGERSDORP STATION MAIN TAXI RANK (Origin), Burgersfort Taxi Rank (Destination) -GPWRDM(KRUDITU)0824(1000CE5000ZA10132917)FROM KAGISO LERATONG MAIN TAXI RANK LOAD, TURN RIGHT INTO ADCOCK STREET, TURN RIGHT INTO MAIN REEF ROAD TO RANDFONTEIN, PROCEED AND TURN RIGHT INTO M13 PROCEED STRAIGHT AND JOIN R28, PROCEED STRAIGHT AND JOIN N1, OFF RAMP INTO ZAMBEZI TURN LEFT INTO MOLOTO ROAD PROCEED AND TURN RIGHT INTO DENNILTON GROBLERSDAL ROAD PROCEED STRAIGHT AND TURN LEFT INTO R25, PROCEED STRAIGHT AND PASS GROBLERSDAL, PASS MOTETEMA, PASS TAFELKOP, PROCEED TO JANE FURSE PROCEED STRAIGHT INTO BURGERSFORT TAXI RANK, DROP OFF AND LOAD

RETURN BACK THE SAME ROUTE.

FROM KRUGERSDORP MAIN TAXI RANK LOAD, PROCEED STRAIGHT INTO FOUNTAIN STREET, TURN RIGHT INTO VON BRANDIS STREET, TURN RIGHT INTO FOURTH AVENUE, TURN LEFT INTO ROBERT BROOM STREET, TURN RIGHT INTO R563, PROCEED INTO FOURWAY STOP , PROCEED AND PASS STERKFONTEIN HOSPITAL , PROCEED STRAIGHT INTO MARUPENG , PROCEED STRAIGHT INTO FESTIVE , PROCEED AND TURN

LEFT INTO R560 TO BEKKERSKOOL, PROCEED STRAIGHT INTO SCHUMBURG SCHOOL, PROCEED STRAIGHT AND PASS SKEERPOORT DROP OF AND LOAD, PROCEED AND TURN LEFT INTO R511, TURN RIGHT INTO CROCODILE ROAD, PROCEED STRAIGHT INTO BRITS MAIN TAXI RANK DROP OFF AND LOAD, AND RETURN BACK SAME ROUTE TO KRUGERSDORP MAIN TAXI RANK.

7.1.1.2 MAIN REEF (R28) (Krugersdorp) (Origin), R375 (Mareetsane) (Destination) -GPWRDM(KRUDITU)0816(135HA8632MQD10132918)FROM LUIPAARDSVLEI (MAIN REEF ROAD) TAXI RANK LOAD, TURN RIGHT MAIN REEF ROAD ONTO R28, TURN INTO DUNCAN, TURN RIGHT INTO BOTHA. PROCEED TO R47, PASS VENTERSDORP VIA COLIGNY, AND TURN RIGHT INTO R505. PROCEED AND TURN LEFT INTO R61 WHICH BECOMES R11. PROCEED AND TURN RIGHT INTO R375. TURN LEFT ONTO GRAVEL ROAD INTO KHUNWANA AND RETURN ON THE SAME ROUTE.

 809 SWANEVILLE, KRUGERSDORP, KRUGERSDORP, 1739 Lusaka United Taxi Association
5) 1 x 14 (Seating)
Gazette Number: GPGWR297(NEW APPLICATIONS) (05 Jul 2017)

- 7.1.) Proposed List of Routes
- 7.1.1.) Minibus taxi-type service
- 7.1.1.1. SWANNEVILLE MAIN TAXI RANK (LUSAKA) (Origin), LUIPAARDSVLEI STATION MAIN TAXI RANK (Destination) -GPWRDMLUTA1205(1001HF1000CV00050486)FROM SWANNEVILLE (LUSAKA) MAIN TAXI RANK, LOAD, TURN RIGHT INTO SAN PIPER ROAD, PROCEED INTO KAGISO AVENUE, PROCEED AND PASS KAGISO EXTENSION 12, TURN RIGHT INTO GEBA STREET, PROCEED TO CHAMDOR AND TURN RIGHT INTO FRANSEN STREET, TURN RIGHT INTO MACLEAN STREET, TURN LEFT INTO ADCOCK ROAD, TURN LEFT INTO BARRAT ROAD, TURN LEFT AGAIN INTO LUIPARRDSVLEI STATION MAIN TAXI RANK, DROP OFF AND LOAD.RETURN ROUTE: SAME ROUTE BACK TO SWANNEVILLE (LUSAKA) MAIN TAXI RANK
- 7.1.1.2. SWANNEVILLE MAIN TAXI RANK (LUSAKA) (Origin), LERATONG HOSPITAL MAIN TAXI RANK (Destination) -GPWRDMLUTA1203(1001HF1001FB00050487)FROM SWANNEVILLE (LUSAKA) MAIN TAXI RANK, LOAD, TURN RIGHT INTO SAN PIPER STREET, PROCEED TO KAGISO EXT 12, DROP OFF, TURN RIGHT INTO GEBA STREET, PROCEED AND TURN RIGHT INTO MAIN REEF ROAD, TURN LEFT INTO ADCOCK ROAD AND TURN LEFT INTO LERATONG HOSPITAL MAIN TAXI RANK, DROP OFF AND LOAD AND BACK THE SAME ROUTE TO SWANNEVILLE (LUSAKA) MAIN TAXI RANK. ON RETURN TRIP THE DROP POINTS ARE PICK UP POINTS.
- 7.1.1.3. SWANNEVILLE MAIN TAXI RANK (LUSAKA) (Origin), CHAMDOR TEMPORARY ALLOCATED TAXI RANK (@ JACKOB STREET) (Destination) - GPWRDMLUTA1202(1001HF1001HG00050509)FROM SWANNEVILLE MAIN TAXI RANK, LOAD TURN RIGHT INTO SAN PIPER STREET, PROCEED TO KAGISO EXT 12, DROP OFF, TURN RIGHT INTO GEBA STREET, PROCEED TO KAGISO EXTENSION 6, DROP OFF, PROCEED TO KAGISO EAST PARK, DROP OFF, PROCEED TO KAGISO TSAKANI, DROP OFF, TURN LEFT INTO JACOB STREET, TURN RIGHT INTO CHAMDOR (TEMPORARY ALLOCATED TAXI RANK) AT JACOB STREET, DROP OFF AND LOAD.BACK THE SAME ROUTE TO SWANNEVILLE MAIN TAXI RANK
- 7.1.1.4. SWANNEVILLE MAIN TAXI RANK (LUSAKA) (Origin), KRUGERSDORP MAIN TAXI RANK (Pretoria Street) (Destination) - GPWRDMLUTA1201(1001HF1000CD00050510)FROM SWANNEVILLE(LUSAKA) MAIN TAXI RANK, LOAD, TURN RIGHT INTO SAN PIPER ROAD, PROCEED INTO KAGISO AVENUE, PROCEED AND PASS KAGISO EXT12, EXT14, AND EXT 9, TURN LEFT INTO OLD RANDFONTEIN ROAD, PASS KAGISO EXTENSION 6, TURN RIGHT INTO K13, PASS KAGISO EXTENSION 8, PROCEED TO PERDEKRAAL ROAD, TURN LEFT INTO COMMISSIONER STREET, DROP OFF AT BUS STOP OPPOSITE FIRE STATION IN KRUGERDORP, PROCEED INTO COMMISSIONER STREET, DROP OFF AT ACKERMANS STORE DROP OFF POINT, PROCEED INTO COMMISSIONER STREET, TURN RIGHT INTO FOUNTAIN STREET, DROP OFF AT DROP OFF POINT NEXT TO TRAFFIC DEPARTMENT, PROCEED INTO FOUNTAIN STREET, TURN RIGHT INTO PRETORIA STREET INTO KRUGERSDORP PRETORIA STREET MAIN TAXI RANK, DROP OFF; PROCEED INTO PRETORIA STREET, TURN LEFT INTO MARKET STREET, TURN LEFT INTO R28, TURN LEFT INTO KEYWEST SHOPPING MALL, DROP OFF.

RETURN TRIP TO THE KRUGERSDORP PRETORIA STREET MAIN TAXI RANK FROM KEY-WEST MALL TURN RIGHT INTO R28, TURN RIGHT INTO MARKET STREET, TURN RIGHT INTO PRETORIA STREET INTO KRUGERSDORP PRETORIA STREET MAIN TAXI RANK

RETURN TRIP TO SWANNEVILLE LUSAKA MAIN TAXI RANK: LOAD, TURN LEFT INTO PRETORIA STREET, PROCEED INTO FOUNTAIN STREET, TURN LEFT INTO COMMISSIONER STREET, TURN RIGHT INTO PERDEKRAAL STREET, PROCEED INTO K13, PASS KAGISO EXTENSION 8, TURN LEFT INTO OLD RANDFONTEIN ROAD, TURN RIGHT INTO KAGISO AVENUE, DROP OFF AT EXTENSION 9, 14, 12; PROCEED AND TURN LEFT INTO SAN PIPER STREET, TURN LEFT INTO SWANNEVILLE (LUSAKA) MAIN TAXI RANK. 7.1.1.5. SWANNEVILLE MAIN TAXI RANK (LUSAKA) (Origin), KAGISO MAIN TAXI RANK (SONOP GARAGE) (Destination) -GPWRDMLUTA1204(1001HF1001F900050511)FROM SWANNEVILLE(LUSAKA) MAIN TAXI RANK, LOAD, TURN RIGHT INTO SAN PIPER ROAD, PROCEED INTO KAGISO AVENUE, PROCEED AND PASS KAGISO EXTENSION 12, EXTENSION 14 AND EXTENSION 9, PROCEED INTO KAGISO AVENUE, PROCEED AND TURN AROUND AT NEW SHOP SUPERMARKET, PROCEED TO KAGISO AVENUE, TURN LEFT INTO KAGISO (SONOP GARAGE) MAIN TAXI RANK, DROP OFF AND LOAD. RETURN ROUTE AS FOLLOWS:

TURN RIGHT INTO KAGISO AVENUE, PROCEED TO EXTENSION 9,14,12; PROCEED TO SAN PIPER STREET, TURN LEFT INTO SWANNEVILLE (LUSAKA) MAIN TAXI RANK

ON RETURN TRIPS THEY PICK UP PASSENGERS FROM KAGISO MALL AND BEYOND.

7.1.1.6. SWANNEVILLE MAIN TAXI RANK (LUSAKA) (Origin), WESTGATE COMPLEX MAIN TAXI RANK (Destination) -GPWRDMLUTA1206(1001HF1001HH00050513)FROM SWANNEVILLE (LUSAKA) MAIN TAXI RANK, LOAD, TURN RIGHT INTO SAN PIPER ROAD, PROCEED INTO KAGISO AVENUE, PROCEED AND PASS KAGISO EXTENSION 12, TURN RIGHT INTO GEBA STREET, TURN RIGHT TO MAIN REEF ROAD, TURN LEFT INTO ADCOCK STREET, PROCEED TO CHAMDOR, TURN RIGHT INTO MAIN ROAD, PROCEED TO WITPOORTJIE, OFFLOAD; PROCEED INTO MAIN ROAD TO HORIZON STATION, OFFLOAD; PROCEED ON MAIN ROAD, PROCEED TO WILGESPRUIT DRIVE, DROP OFF, PROCEED TO BONNE-DOONE DRIVE, DROP OFF AND PROCEED INTO WESTGATE SHOPPING COMPLEX MAIN TAXI RANK, DROP OFF AND LOAD RETURN ROUTE: SAME ROUTE BACK TO SWANNEVILLE (LUSAKA) MAIN TAXI RANK

1) AOGPGP0122060 2) E MOREMI 5002025920084	3) PO BOX 157, SOUTHDALE, JHB, 2135 KAGISO JHB
6	BARA TRANSPORT SERVICES
 not available New OL 6) 	5) 1 x 13 (Seating) Gazette Number: GPGWR297(NEW APPLICATIONS) (05 Jul 2017)

7.1.) Proposed List of Routes

- 7.1.1.) Minibus taxi-type service
- 7.1.1.1. LERATONG HOSPITAL MAIN TAXI RANK (Origin), JOHANNESBURG PARK CITY MAIN TAXI RANK (Destination) -GPWRDMKJBTS0601(1001H91001KS10053947)DEPART FROM LERATONG HOSPITAL MAIN TAXI RANK, TURN RIGHT INTO ADCOCK STREET, PROCEED TO THE INTERCECTION AND TURN LEFT INTO MAIN REEF ROAD, PROCEED PASS ROODEPOORT, PASS ROBERTSVILLE, PASS STORMHILL, PASS HIGH GATE SHOPPING CENTER, PROCEED WITH R41 PASS CRISIS, PAS FORDSBURG, PROCEDD PASS JHB CENTRAL POLICE STATION INTO MARKET STREET, TURN LEFT INTO SOUR STREET, PROCEED AND TURN RIGHT INTO BREE STREE, PROCEED AND TURN LEFT INTO RISSIK STREET, TURN RIGHT INTO DE VILLIERS STREET, TURN LEFT INTO WANDERES STREET, PROCEED INTO JHB PARK CITY MAIN TAXI RANK.

RETURN TRIP: TURN RIGHT INTO WONDERES STREET, TURN RIGHT INTO DE VILLIERS, TURN RIGHT INTO RISSKIK, PROCEED AND TURN LEFT INTO WOLMARANS STREET, PROCEED AND TURN RIGHT INTO MI SOUTH, TURN RIGHT INTO M2 WEST ROODEPORT, PROCEED INTO MAIN REEF ROAD AND TURN RIGHT INTO ADCOCK STREET AND TURN LEFT INTO LERATONG HOSPITAL MAIN TAXI RANK DURING THE TRIPS, BOTH TO AND FROM THERE ARE DROP OFFS AND LOADS.

7.1.1.2. SWANEVILLE (LUSAKA) TEMPORARY ALLOCATED TAXI RANK AT THE BEGINNING OF SAN PIPER STREET (Origin), BARAGWANATH MAIN TAXI RANK (JOHANNESBURG) (Destination) -GPWRDMKJBTS0606(1001HF1001GE10053952)DEPART FROM SWANNEVILLE (LUSAKA) TEMPORARY ALLOCATED TAXI RANK AT THE BEGINNING OF SAN PIPER STREET, PROCEED AND TURN RIGHT INTO MAIN REEF ROAD, PRCEED AND TURN LEFT INTO IMPALA ROAD RIGHT THROUGH UP TO PROTEA GLEN, TURN LEFT INTO BOULEVARD ROAD, PROCEED TO MDLALOSE ROAD, TURN RIGHT INTO INDABA DRIVE, TURN LEFT INTO M68, PROCEED RIGHT THROUGH UP TO BARAGWANATH HOSPTAL MAIN TAXI RANK. RETURN USING SAME ROUTE DURING THE TRIPS TO BARAGWANATH HOSPITAL MAIN TAXI RANK THERE IS ONLY OFFLOADING AND PICK-UPS ON RETURN TRIPS ONLY.

7.1.1.3. LERATONG HOSPITAL MAIN TAXI RANK (Origin), LENASIA STATION MAIN TAXI RANK (Destination) -GPWRDMKJBTS0607(1001FB1001HJ10053953)DEPART FROM LERATONG MAIN TAXI RANK, TURN RIGHT INTO ADCOCK ROAD, ENTER INTO IMPALA ROAD,PROCEED INTO R558, PASS GREEN VILLAGE AND PROTEA GLEN T-JUCTION, TURN LEFT INTO R559, CROSS POTCH ROAD. TURN LEFT INTO R558 TO LENZ/SYFERFONTEIN. PROCEED ON R558 LENS ROAD, CROSS OVER RAIL LINE AND TURN RIGHT INTO LENASIA DRIVE - INTO THE LENASIA STATION MAIN RANK ON THE LEFT. VARIOUS PICK-UPS AND DROP-OFFS ALONG THE ROAD TO AND FROM 7.1.1.4. SWANEVILLE (LUSAKA) TEMPORARY ALLOCATED TAXI RANK AT THE BEGINNING OF SAN PIPER STREET (Origin), RANDFONTEIN MAIN TAXI RANK (Destination) - GPWRDMKJBTS0608(1001HF1001G510053954)FROM SWANEVILLE MAIN TAXI RANK ROAD PASS EXT 12, ENTER GEBA STREET INTO KAGISO AVENUE, TURN LEFT INTO MAIN REEF ROAD, R41, PROCEED AND TURN RIGHT INTO M13, ALTERNATIVELY STRAIGHT THROUGHT R41 UNTIL YOU ENTER OLD MAIN REEF ROAD, ENTER AZAADVILLE, TURN LEFT INTO TAJ MAHAL, TURN RIGHT INTO AZAADVILE AVE, TURN RIGHT INTO OLD MAIN REEF ROAD, PASS PONGWENI, TURN LEFT INTO MAIN REEF R28, TURN INTO CEMETRY RD, LEFT INTO RAILWAY STREET, TURN RIGHT INTO SUTHERLAND, TURN RIGHT INTO THE STATION MAIN TAXI RANK. RETURN BACK THE SAME ROUTE.

DROP OFF IN AZAADVILLE ON FORWARD TRIP AND PICK UP ON RETURN TRIP.

7.1.1.5. SWANNEVILLE (LUSAKA) EXT 2&3 MAIN TAXI RANK (Origin), RANDFONTEIN STATION MAIN TAXI RANK (Destination) - GPWRDMKJBTS0609(1001HF1001G110053955)FORM SWANNEVILLE (LUSAKA) EXT2 & 3 MAIN TAXI RANK, TURN RIGHT INTO THIRD AVE, TURN LEFT INTO FIRST AVE, TURN LEFT INTO MAIN FEEF RD R41, PROCEED AND TURN LEFT INTO MALGHUM RD, PASS RANDFONTEIN POLICE STATION INTO SUTHERLAND AVE, TURN RIGHT INTO STATION RD INTO MAIN RANK

RETURN ROUTE: FROM THE STATION MAIN RANK TURN LEFT INTPO STATION MAIN RD, ENTER RAILWAY STREET, TURN RIGHT INTO 9TH STREET TURN LEFT INTO MAIN REEF RD R28, TURN RIGHT INTO MAIN REEF RD R41, TURN RIGHT INTO FIRST AVE, TURN RIGHT INTO THIRD AVE AND ENTER THE MAIN RANK

FROM MALGHUM RD DROP OFF ONLY ALONG THE RD ON THE FOWARD TRI, BACK TRIPS PICK-UPS ONLY AS FROM R41

7.1.1.6. SWANNEVILLE (LUSAKA) EXT 2&3 MAIN TAXI RANK (Origin), KRUGERSDORP PRETORIA STREET MAIN TAXI RANK (Destination) - GPWRDMKJBTS0610(1001HF1001GA00053956)FROM SWANNEVILLE (LUSAKA) MAIN TAXI RANK EXT 2 & 3, TURN RIGHT INTO FIRST AVENUE, PROCEED TO THE T-JUNCTION AND TURN RIGHT INTO R41, TURN LEFT INTO M13, PROCEED TO R28 AND TURN LEFT, TURN RIGHT INTO MONUMENT STREET, TURN RIGHT INTO KRUGER STREET, TURN LEFT INTO COMMISSIONER STREET, TURN RIGHT INTO FOUNTAIN STREET AND ENTER THE KRUGERSDORP PRETORIA STREET MAIN TAXI RANK.

RETURN TRIP FROM KRUGERSDORP PRETORIA STREET MAIN TAXI RANK, TURN LEFT INTO PRETOIA STREET, TURN RIGHT INTO PARDEKRAAL AVENUE, PROCEED TO M13, TURN RIGHT INTO MAIN REEF RD R41, TURN LEFT INTO FIRST AVE, TURN RIGHT INTO THIRD AVE LEADING TO THE SWANNEVILLE (LUSAKA) MAIN TAXI RANK EXT 2 AND 3

FORWAD PICK UP ALONG THE ROUTE TO KRUGERSDORP, ON RETURN TRIP START PICK UP FROM M13.

7.1.1.7. SWANEVILLE (LUSAKA) TEMPORARY ALLOCATED TAXI RANK AT THE BEGINNING OF SAN PIPER STREET (Origin), LERATONG HOSPITAL MAIN TAXI RANK (Destination) -GPWRDMKJBTS0611(1001HF1001FB00053957)FROM SWANEVILLE (LUSAKA) TEMPORARY ALLOCATED TAXI RANKB AT THE BEGINNING OF SAN PIPER STREET , ENTER SAN PIPER, PASS EXT 12, TURN RIGHT GEBA STREET, TURN RIGHT INTO MAIN REEF RD R41, TURN LEFT INTO ADCOCK, TURN LEFT INTO THE LERATONG HOSPITAL MAIN TAXI RANK

FROM, TURN RIGHT INTO ADCOCK, TURN RIGHT INTO MAIN REEF RD R41, TURN LEFT INTO GEBA TREET, TURN LEFT INTO SAN PIPER AND ENTER THE SWANNEVILLVE (LUSAKA) TEMPORARY ALLOCATED MAIN TAXI RANK AT THE BEGINING LEFT ONTO SWANEVILLE ROAD VIA EXTENSION 12, TURN RIGHT INTO MAIN REEF ROAD R41, TURN LEFT INTO IMPALA ROAD RANK ON THE LEFT SIDE SAME IN RETURN.

PICK UP ON FORWARD TRIP AND RETURN TRIP ALONG THE ROUTE

7.1.1.8. SWANNEVILLE (LUSAKA) EXT 2&3 MAIN TAXI RANK (Origin), LERATONG HOSPITAL MAIN TAXI RANK (Destination) - GPWRDMKJBTS0612(1001HF1001FB00053958)FROM SWANNEVILLE (LUSAKA) MAIN TAXI RANK EXT 2 & 3 , TURN RIGHT INTO 3RD, TURN LEFT INTO 1ST AVE, TURN RIGHT INTO R41 MAIN REEF RD, PASS EXT12, PROCEED TO LERATONG HOSPITAL, TURN LEFT INTO ADCOCK, TURN LEFT INTO LERATONG HOSPITAL MAIN TAXI RANK

RETURN ROUTE,

FROM THE LERATON HOSPITAL MAIN TAXI RANK, TURN RIGHT INTO ADCOCK, TURN RIGHT INTO MAIN REEF R41, PROCEED ALONG R41, TURN LEFT INTO 1ST, TURN RIGHT INTO 3RD AVE AND ENTER ENTER SWANNEVILLE (LUSAKA) MAIN TAXI RANK EXT 2 & 3

FORWARD AND RETURN TRIPS DROP OFFS AND PICK UPS ALONG THE ROUTE

7.1.1.9. SWANEVILLE (LUSAKA) TEMPORARY ALLOCATED TAXI RANK AT THE BEGINNING OF SAN PIPER STREET (Origin), ROODEPOORT AT LAPIES TEMPORARY TAXI RANK IN VAN WYK STREET (Destination) -GPWRDMKJBTS0613(1001HF1001HI10053959)FROM SWANNEVILLE TEMPORARY ALLOCATED TAXI RANK AT THE BEGINNING OF SAN PIPER STREET, PROCEED AND TURN RIGHT INTO GEBA STREET, PASS EXT 12 TURN RIGHT INTO MAIN REEF RD R41, PASS WITPOORTJIE INTO ROODEPOORT, TURN LEFT INTO DURBAN DEEP CROSSING INTO GUSTAV RD, TURN LEFT INTO GOUD, JOIN HADEL STREET, TURN RIGHT INTO PRESIDENT SQUARE STREET, JOIN VAN WYK, ENTER TEMPORARY RANK AT CONER VAN WYK AND GOVERNMENT STREETS.

RETURN.

FROM ROODEPOORT AT LAPIES TEMPORARY TAXI RAXI RANK IN VAN WYK STREET TURN RIGHT INTO GOV STREET, TURN RIGHT INTO MARE STREET, TURN LEFT INTO GUSTAV, TURN RIGHT INTO MAIN REEF RD R41, PROCEED ALONG R41, TURN LEFT INTO GEBA STREET, TURN LEFT INTO SAN PIPER AND ENTER SWANNEVILLE TEMPORARY ALLOCATED TAXI RANK AT THE BEGINNING OF SAN PIPER STREET

PICK UPS AND DROP OFFS ON BOTH FORWARD AND RETURN TRIPS ALONG THE ROUTE

7.1.1.1 SWANNEVILLE (LUSAKA) EXT 2&3 MAIN TAXI RANK (Origin), KRUGERSDORP (PRETORIUS STREET) TAXI RANK (Destination) - GPWRDMKJBTS0614(1001HF1000CE00053960)FROM RIETVLEI EXT 1 VIA EXT 2 & 3, TURN RIGHT INTO MAIN REEF ROAD, LEFT INTO K13 TO KRUGERSDORP, PRETORIUS STREET TAXI RANK. SAME IN RETURN

CANCELLED REFER TO ROUTE WRDM0152

- 7.1.1.1 TSEPISONG LOCATION EXT 1 MAIN TAXI RANK (Origin), BARAGWANATH MAIN TAXI RANK (JOHANNESBURG) (Destination) - GPWRDMKJBTS0615(1001HI1001GE00053962)FROM TSEPISONG LOCATION EXT 1 MAIN TAXI RANK, PROCEED TO EXT 2 MAIN RANK PICK UP POINT, PROCEED INTO IMPALA ROAD RIGHT THROUGH UP TO PROTEA GLEN, TURN LEFT INTO BOULEVARD ROAD, PROCEED TO MDLALOSE ROAD, TURN RIGHT INTO NDABA STREET, TURN LEFT INTO M68, PROCEED RIGHT THROUGH UP TO BARAGWANATH HOSPTAL MAIN TAXI RANK. RETURN USING SAME ROUTE DURING THE TRIPS TO BARAGWANATH HOSPITAL MAIN TAXI RANK THERE IS ONLY OFFLOADING AND PICK-UPS ON RETURN TRIPS ONLY.
- 7.1.1.1 TSEPISONG LOCATION EXT 1 MAIN TAXI RANK (Origin), JOHANNESBURG (FRAZER STREET) TEMPORARY ALLOCATED STREET (Destination) - GPWRDMKJBTS0616(1001HI1001RY00053963)FROM TSIPISONG LOCATION EXT 1 MAIN TAXI RANK, PROCEED TO EXT 2 MAIN RANK PICK UP POINT, PROCEED AND TURN LEFT INTO TO IMPALA RD, TURN RIGHT INTO MAIN REEF RD, PROCEED PASS ROODEPOORT, PASS ROBERTSVILLE, PASS STORMHILL, PASS HIGH GATE SHOPPING CENTER, PROCEED WITH R41 PASS CRISIS, PAS FORDSBURG, PROCEDD PASS JHB CENTRAL POLICE STATION INTO MARKET STREET, TURN LEFT INTO SOUR STREET, PROCEED AND TURN RIGHT INTO BREE STREET, TURN RIGHT INTO FRAZER STREET, ENTER TEMPORARY ALLOCATED TAXI RANK.

RETURN TRIP, TURN RIGHT INTO JEPPE, TURN RIGHT INTO SAUER STREET, STRAIGHT ALONG QUEEN ELIZABERTH BRIDGE, PROCEED AND TURN LEFT INTO WOLMARANS STREET, PROCEED AND TURN RIGHT INTO MI SOUTH, TURN RIGHT INTO M2 WEST ROODEPORT, PROCEED INTO MAIN REEF ROAD. TURN LEFT INTO IMPALA AND RIGHT INTO TSEPISONG LOCATION EXT 2 PICK UP POINT AND PROCEED TO EXT 1 MAIN TAXI RANK.

ON BACKWARD TRIP PICK UP FROM HIGHGATE, FORWARD TRIP ONLY OFFLOAD FROM HIGHGATE TO JHB

7.1.1.1 TSEPISONG LOCATION EXT 1 MAIN TAXI RANK (Origin), LENASIA MAIN TAXI RANK (Destination) -GPWRDMKJBTS0617(1001HI1001HJ00053964)FROM TSEPISONG LOCATION EXT 1 MAIN TAXI RANK, PROCEED TO EXT 2 MAIN RANK PICK UP POINT, ENTER INTO IMPALA ROAD,PROCEED INTO R558, PASS GREEN VILLAGE AND PROTEA GLEN T-JUCTION, TURN LEFT INTO R559, CROSS POTCH ROAD. TURN LEFT INTO R558 TO LENZ/SYFERFONTEIN. PROCEED ON R558 LENS ROAD, CROSS OVER RAIL LINE AND TURN RIGHT INTO LENASIA DRIVE - INTO THE LENASIA STATION MAIN RANK ON THE LEFT. RETURN BACK THE SAME ROUTE

VARIOUS PICK-UPS AND DROP-OFFS ALONG THE ROAD TO AND FROM

7.1.1.1 KRUGERSDORP STATION MAIN TAXI RANK (Origin), JOHANNESBURG PARK CENTRAL TAXI RANK/JACK MINCER (Destination) - GPWRDMKJBTS0602(1000CE1001KS10053948)DEPART FROM KRUGERSDORP STATION MAIN TAXI RANK,TURN RIGHT INTO MARKET STREET, PROCEED AND TURN RIGHT INTO LUIPARD STREET, PROCEED INTO MAIN ROAD, PROCEED AND PASS LUIPARDSVLEI STATION, PROCEED AND TURN RIGHT INTO ONDERKKERS ROAD, PROCEED RIGHT UP TO BRAAMFONTEIN, PROCEED INTO SMITH STREET, TURN RIGHT INTO HARRISON, TURN LEFT INTO DEVILLIERS, TURN LEFT INTO WONDERES AND LEFT INTO JHB PARK CITY MAIN TAXI RANK. BACK THE SAME ROUTE

DURING THE TRIPS, BOTH TO AND FROM THERE ARE DROP OFFS AND PICK-UPS, UP-TO AND AFTER HENDRIEK POTGIETER.

7.1.1.1 SWANNEVILLE (LUSAKA) EXT 2&3 MAIN TAXI RANK (Origin), JOHANNESBURG PARK CITY MAIN TAXI RANK (Destination) - GPWRDMKJBTS0603(1001HF1001KS10053949)DEPART FROM SWANNEVILLE (LUSAKA) EXT 2 AND 3, TURN RIGHT INTO THIRD AVENUE, PROCEED AND TURN LEFT INTO FIRST AVENUE, PROCEED AND TURN RIGHT INTO MAIN REEF ROAD RIGHT THROUGH TO JHB, PROCEED INTO MARKET STREET AND TURN LEFT INTO SOUR STREET, TURN RIGHT INTO BREE STREET AND TURN LEFT INTO RISSIK AND LEFT INTO WANDERES, TURN LEFT INTO THE PARK CITY MAIN TAXI RANK

RETURN TRIP :

FROM JHB PARK CITY MAIN TAXI RANK, TURN RIGHT INTO WANDERERS STREET, TURN RIGHT INTO DE VILIERS, TURN RIGHT INTO RISSIK STREET, PROCEED AND TURN LEFT INTO WOLMARANS STREET, PROCEED AND TURN RIGHT INTO M1 SOUTH, PROCEED AND TURN RIGHT INTO M2 WEST, PROCEED AND TURN LEFT INTO MAIN REEF ROAD STRAIGHT RIGHT THROUGH UNTILL YOU TURN LEFT INTO FIRST AVENUE, TURN RIGHT INTO THIRD AVENUE, TURN LEFT INTO THE SWANNEVILLE (LUSAKA) MAIN TAXI RANK EXT 2 AND 3

DURING THE TRIPS, BOTH TO AND FROM THERE ARE DROP OFFS AND PICK-UPS, UP-TO AND AFTER HIGH GATE SHOPPNG CENTER.

7.1.1.1 SWANEVILLE (LUSAKA) TEMPORARY ALLOCATED TAXI RANK AT THE BEGINNING OF SAN PIPER STREET (Origin), JOHANNESBURG PARK CITY MAIN TAXI RANK (Destination) -GPWRDMKJBTS0604(1001HF1001KS10053950)DEPART FROM SWANEVILLE(LUSAKA) TEMPORARY ALLOCATED TAXI RANK AT THE BEGINNING OF SAN PIPER STREET,PROCEED AND TURN RIGHT INTO GEBA STREET, PROCEED AND TURN RIGHT INTO MAIN REEF ROAD RIGHT THROUGH TO JHB, PROCEED INTO MARKET STREET AND TURN LEFT INTO SAUER STREET, TURN RIGHT INTO BREE STREET AND TURN LEFT INTO RISSIK, TURN RIGHT INTO DE VILLIERS AND LEFT INTO WANDERES, TURN LEFT INTO THE PARK CITY MAIN TAXI RANK

RETURN TRIP :

FROM JHB PARK CITY MAIN TAXI RANK, TURN RIGHT INTO WANDERERS STREET, TURN RIGHT INTO DE VILIERS, TURN RIGHT INTO RISSIK STREET, PROCEED AND TURN LEFT INTO WOLMARANS STREET, PROCEED AND TURN RIGHT INTO M1 SOUTH, PROCEED AND TURN RIGHT INTO M2 WEST, PROCEED AND TURN LEFT INTO MAIN REEF ROAD STRAIGHT RIGHT THROUGH UNTILL YOU TURN LEFT INTO GEBA STREET, TURN LEFT INTO SAN PIPER STREET,PROCEED TO SWANEVILLE (LUSAKA) TEMPORARY ALLOCATED TAXI RANK AT THE BEGINNING OF SAN PIPER STREET.

DURING THE TRIPS, BOTH TO AND FROM THERE ARE DROP OFFS AND PICK-UPS, UP-TO HIGHGATE AND AFTER HIGHGATE ON RETURN TRIPS.

7.1.1.1 LERATONG HOSPITAL MAIN TAXI RANK (Origin), BARAGWANATH MAIN TAXI RANK (JOHANNESBURG) (Destination) - GPWRDMKJBTS0605(1001FB1001GE10053951)DEPART FROM LERATONG HOSPITAL MAIN TAXI RANK, TURN RIGHT INTO ADCOCK ROAD, PROCEED INTO IMPALA ROAD RIGHT THROUGH UP TO PROTEA GLEN, TURN LEFT BOULEVARD ROAD, PROCEED TO MDLALOSE ROAD, TURN RIGHT INTO NDABA STREET, TURN LEFT INTO M68, PROCEED RIGHT THROUGH UP TO BARAGWANATH HOSPTAL MAIN TAXI RANK. RETURN USING SAME ROUTE DURING THE TRIPS TO BARAGWANATH HOSPITAL MAIN TAXI RANK THERE IS ONLY OFFLOADING AND

DURING THE TRIPS TO BARAGWANATH HOSPITAL MAIN TAXI RANK THERE IS ONLY OFFLOADING AND PICK-UPS ON RETURN TRIPS ONLY.

1)	AOGPGP0122065 2)	E MOREMI	5002025920084
	2		

4) not available New OL

6)

3) PO BOX 157, SOUTHDALE, JHB, 2135 KAGISO JHB BARA TRANSPORT SERVICES
5) 1 x 14 (Seating)

Gazette Number: GPGWR297(NEW APPLICATIONS) (05 Jul 2017)

7.1.) Proposed List of Routes

7.1.1.) Minibus taxi-type service

7.1.1.1. LERATONG HOSPITAL MAIN TAXI RANK (Origin), BARAGWANATH MAIN TAXI RANK (JOHANNESBURG) (Destination) - GPWRDMKJBTS0605(1001FB1001GE10053951)DEPART FROM LERATONG HOSPITAL MAIN TAXI RANK, TURN RIGHT INTO ADCOCK ROAD, PROCEED INTO IMPALA ROAD RIGHT THROUGH UP TO PROTEA GLEN, TURN LEFT BOULEVARD ROAD, PROCEED TO MDLALOSE ROAD, TURN RIGHT INTO NDABA STREET, TURN LEFT INTO M68, PROCEED RIGHT THROUGH UP TO BARAGWANATH HOSPTAL MAIN TAXI RANK. RETURN USING SAME ROUTE DURING THE TRIPS TO BARAGWANATH HOSPITAL MAIN TAXI RANK THERE IS ONLY OFFLOADING AND PICK-UPS ON RETURN TRIPS ONLY.

7.1.1.2. SWANNEVILLE (LUSAKA) EXT 2&3 MAIN TAXI RANK (Origin), JOHANNESBURG PARK CITY MAIN TAXI RANK (Destination) - GPWRDMKJBTS0603(1001HF1001KS10053949)DEPART FROM SWANNEVILLE (LUSAKA) EXT 2 AND 3, TURN RIGHT INTO THIRD AVENUE, PROCEED AND TURN LEFT INTO FIRST AVENUE, PROCEED AND TURN RIGHT INTO MAIN REEF ROAD RIGHT THROUGH TO JHB, PROCEED INTO MARKET STREET AND TURN LEFT INTO SOUR STREET, TURN RIGHT INTO BREE STREET AND TURN LEFT INTO RISSIK AND LEFT INTO WANDERES, TURN LEFT INTO THE PARK CITY MAIN TAXI RANK

RETURN TRIP :

FROM JHB PARK CITY MAIN TAXI RANK, TURN RIGHT INTO WANDERERS STREET, TURN RIGHT INTO DE VILIERS, TURN RIGHT INTO RISSIK STREET, PROCEED AND TURN LEFT INTO WOLMARANS STREET, PROCEED AND TURN RIGHT INTO M1 SOUTH, PROCEED AND TURN RIGHT INTO M2 WEST, PROCEED AND TURN LEFT INTO MAIN REEF ROAD STRAIGHT RIGHT THROUGH UNTILL YOU TURN LEFT INTO FIRST AVENUE, TURN RIGHT INTO THIRD AVENUE, TURN LEFT INTO THE SWANNEVILLE (LUSAKA) MAIN TAXI RANK EXT 2 AND 3

DURING THE TRIPS, BOTH TO AND FROM THERE ARE DROP OFFS AND PICK-UPS, UP-TO AND AFTER HIGH GATE SHOPPNG CENTER.

7.1.1.3. SWANEVILLE (LUSAKA) TEMPORARY ALLOCATED TAXI RANK AT THE BEGINNING OF SAN PIPER STREET (Origin), JOHANNESBURG PARK CITY MAIN TAXI RANK (Destination) -GPWRDMKJBTS0604(1001HF1001KS10053950)DEPART FROM SWANEVILLE(LUSAKA) TEMPORARY ALLOCATED TAXI RANK AT THE BEGINNING OF SAN PIPER STREET,PROCEED AND TURN RIGHT INTO GEBA STREET, PROCEED AND TURN RIGHT INTO MAIN REEF ROAD RIGHT THROUGH TO JHB, PROCEED INTO MARKET STREET AND TURN LEFT INTO SAUER STREET, TURN RIGHT INTO BREE STREET AND TURN LEFT INTO RISSIK, TURN RIGHT INTO DE VILLIERS AND LEFT INTO WANDERES, TURN LEFT INTO THE PARK CITY MAIN TAXI RANK

RETURN TRIP :

FROM JHB PARK CITY MAIN TAXI RANK, TURN RIGHT INTO WANDERERS STREET, TURN RIGHT INTO DE VILIERS, TURN RIGHT INTO RISSIK STREET, PROCEED AND TURN LEFT INTO WOLMARANS STREET, PROCEED AND TURN RIGHT INTO M1 SOUTH, PROCEED AND TURN RIGHT INTO M2 WEST, PROCEED AND TURN LEFT INTO MAIN REEF ROAD STRAIGHT RIGHT THROUGH UNTILL YOU TURN LEFT INTO GEBA STREET, TURN LEFT INTO SAN PIPER STREET,PROCEED TO SWANEVILLE (LUSAKA) TEMPORARY ALLOCATED TAXI RANK AT THE BEGINNING OF SAN PIPER STREET.

DURING THE TRIPS, BOTH TO AND FROM THERE ARE DROP OFFS AND PICK-UPS, UP-TO HIGHGATE AND AFTER HIGHGATE ON RETURN TRIPS.

7.1.1.4. LERATONG HOSPITAL MAIN TAXI RANK (Origin), JOHANNESBURG PARK CITY MAIN TAXI RANK (Destination) -GPWRDMKJBTS0601(1001H91001KS10053947)DEPART FROM LERATONG HOSPITAL MAIN TAXI RANK, TURN RIGHT INTO ADCOCK STREET, PROCEED TO THE INTERCECTION AND TURN LEFT INTO MAIN REEF ROAD, PROCEED PASS ROODEPOORT, PASS ROBERTSVILLE, PASS STORMHILL, PASS HIGH GATE SHOPPING CENTER, PROCEED WITH R41 PASS CRISIS, PAS FORDSBURG, PROCEDD PASS JHB CENTRAL POLICE STATION INTO MARKET STREET, TURN LEFT INTO SOUR STREET, PROCEED AND TURN RIGHT INTO BREE STREE, PROCEED AND TURN LEFT INTO RISSIK STREET, TURN RIGHT INTO DE VILLIERS STREET, TURN LEFT INTO WANDERES STREET, PROCEED INTO JHB PARK CITY MAIN TAXI RANK.

RETURN TRIP: TURN RIGHT INTO WONDERES STREET, TURN RIGHT INTO DE VILLIERS, TURN RIGHT INTO RISSKIK, PROCEED AND TURN LEFT INTO WOLMARANS STREET, PROCEED AND TURN RIGHT INTO MI SOUTH, TURN RIGHT INTO M2 WEST ROODEPORT, PROCEED INTO MAIN REEF ROAD AND TURN RIGHT INTO ADCOCK STREET AND TURN LEFT INTO LERATONG HOSPITAL MAIN TAXI RANK DURING THE TRIPS, BOTH TO AND FROM THERE ARE DROP OFFS AND LOADS. 7.1.1.5. KRUGERSDORP STATION MAIN TAXI RANK (Origin), JOHANNESBURG PARK CENTRAL TAXI RANK/JACK MINCER (Destination) - GPWRDMKJBTS0602(1000CE1001KS10053948)DEPART FROM KRUGERSDORP STATION MAIN TAXI RANK,TURN RIGHT INTO MARKET STREET, PROCEED AND TURN RIGHT INTO LUIPARD STREET, PROCEED INTO MAIN ROAD, PROCEED AND PASS LUIPARDSVLEI STATION, PROCEED AND TURN RIGHT INTO ONDERKKERS ROAD, PROCEED RIGHT UP TO BRAAMFONTEIN, PROCEED INTO SMITH STREET, TURN RIGHT INTO HARRISON, TURN LEFT INTO DEVILLIERS, TURN LEFT INTO WONDERES AND LEFT INTO JHB PARK CITY MAIN TAXI RANK. BACK THE SAME ROUTE

DURING THE TRIPS, BOTH TO AND FROM THERE ARE DROP OFFS AND PICK-UPS, UP-TO AND AFTER HENDRIEK POTGIETER.

- 7.1.1.6. SWANEVILLE (LUSAKA) TEMPORARY ALLOCATED TAXI RANK AT THE BEGINNING OF SAN PIPER STREET (Origin), BARAGWANATH MAIN TAXI RANK (JOHANNESBURG) (Destination) -GPWRDMKJBTS0606(1001HF1001GE10053952)DEPART FROM SWANNEVILLE (LUSAKA) TEMPORARY ALLOCATED TAXI RANK AT THE BEGINNING OF SAN PIPER STREET, PROCEED AND TURN RIGHT INTO MAIN REEF ROAD, PRCEED AND TURN LEFT INTO IMPALA ROAD RIGHT THROUGH UP TO PROTEA GLEN, TURN LEFT INTO BOULEVARD ROAD, PROCEED TO MDLALOSE ROAD, TURN RIGHT INTO INDABA DRIVE, TURN LEFT INTO M68, PROCEED RIGHT THROUGH UP TO BARAGWANATH HOSPTAL MAIN TAXI RANK. RETURN USING SAME ROUTE DURING THE TRIPS TO BARAGWANATH HOSPITAL MAIN TAXI RANK THERE IS ONLY OFFLOADING AND PICK-UPS ON RETURN TRIPS ONLY.
- 7.1.1.7. LERATONG HOSPITAL MAIN TAXI RANK (Origin), LENASIA STATION MAIN TAXI RANK (Destination) -GPWRDMKJBTS0607(1001FB1001HJ10053953)DEPART FROM LERATONG MAIN TAXI RANK, TURN RIGHT INTO ADCOCK ROAD, ENTER INTO IMPALA ROAD,PROCEED INTO R558, PASS GREEN VILLAGE AND PROTEA GLEN T-JUCTION, TURN LEFT INTO R559, CROSS POTCH ROAD. TURN LEFT INTO R558 TO LENZ/SYFERFONTEIN. PROCEED ON R558 LENS ROAD, CROSS OVER RAIL LINE AND TURN RIGHT INTO LENASIA DRIVE - INTO THE LENASIA STATION MAIN RANK ON THE LEFT. VARIOUS PICK-UPS AND DROP-OFFS ALONG THE ROAD TO AND FROM
- 7.1.1.8. SWANEVILLE (LUSAKA) TEMPORARY ALLOCATED TAXI RANK AT THE BEGINNING OF SAN PIPER STREET (Origin), RANDFONTEIN MAIN TAXI RANK (Destination) - GPWRDMKJBTS0608(1001HF1001G510053954)FROM SWANEVILLE MAIN TAXI RANK ROAD PASS EXT 12, ENTER GEBA STREET INTO KAGISO AVENUE, TURN LEFT INTO MAIN REEF ROAD, R41, PROCEED AND TURN RIGHT INTO M13, ALTERNATIVELY STRAIGHT THROUGHT R41 UNTIL YOU ENTER OLD MAIN REEF ROAD, ENTER AZAADVILLE, TURN LEFT INTO TAJ MAHAL, TURN RIGHT INTO AZAADVILE AVE, TURN RIGHT INTO OLD MAIN REEF ROAD, PASS PONGWENI, TURN LEFT INTO MAIN REEF R28, TURN INTO CEMETRY RD, LEFT INTO RAILWAY STREET, TURN RIGHT INTO SUTHERLAND, TURN RIGHT INTO THE STATION MAIN TAXI RANK. RETURN BACK THE SAME ROUTE.

DROP OFF IN AZAADVILLE ON FORWARD TRIP AND PICK UP ON RETURN TRIP.

7.1.1.9. SWANNEVILLE (LUSAKA) EXT 2&3 MAIN TAXI RANK (Origin), RANDFONTEIN STATION MAIN TAXI RANK (Destination) - GPWRDMKJBTS0609(1001HF1001G110053955)FORM SWANNEVILLE (LUSAKA) EXT2 & 3 MAIN TAXI RANK, TURN RIGHT INTO THIRD AVE, TURN LEFT INTO FIRST AVE, TURN LEFT INTO MAIN FEEF RD R41, PROCEED AND TURN LEFT INTO MALGHUM RD, PASS RANDFONTEIN POLICE STATION INTO SUTHERLAND AVE, TURN RIGHT INTO STATION RD INTO MAIN RANK

RETURN ROUTE: FROM THE STATION MAIN RANK TURN LEFT INTPO STATION MAIN RD, ENTER RAILWAY STREET, TURN RIGHT INTO 9TH STREET TURN LEFT INTO MAIN REEF RD R28, TURN RIGHT INTO MAIN REEF RD R41, TURN RIGHT INTO FIRST AVE, TURN RIGHT INTO THIRD AVE AND ENTER THE MAIN RANK

FROM MALGHUM RD DROP OFF ONLY ALONG THE RD ON THE FOWARD TRI, BACK TRIPS PICK-UPS ONLY AS FROM R41

7.1.1.1 SWANNEVILLE (LUSAKA) EXT 2&3 MAIN TAXI RANK (Origin), KRUGERSDORP PRETORIA STREET MAIN TAXI RANK (Destination) - GPWRDMKJBTS0610(1001HF1001GA00053956)FROM SWANNEVILLE (LUSAKA) MAIN TAXI RANK EXT 2 & 3, TURN RIGHT INTO FIRST AVENUE, PROCEED TO THE T-JUNCTION AND TURN RIGHT INTO R41, TURN LEFT INTO M13, PROCEED TO R28 AND TURN LEFT, TURN RIGHT INTO MONUMENT STREET, TURN RIGHT INTO KRUGER STREET, TURN LEFT INTO COMMISSIONER STREET, TURN RIGHT INTO FOUNTAIN STREET AND ENTER THE KRUGERSDORP PRETORIA STREET MAIN TAXI RANK.

RETURN TRIP

FROM KRUGERSDORP PRETORIA STREET MAIN TAXI RANK, TURN LEFT INTO PRETOIA STREET, TURN RIGHT INTO PARDEKRAAL AVENUE, PROCEED TO M13, TURN RIGHT INTO MAIN REEF RD R41, TURN LEFT INTO FIRST AVE, TURN RIGHT INTO THIRD AVE LEADING TO THE SWANNEVILLE (LUSAKA) MAIN TAXI RANK EXT 2 AND 3

FORWAD PICK UP ALONG THE ROUTE TO KRUGERSDORP, ON RETURN TRIP START PICK UP FROM M13.

7.1.1.1 SWANEVILLE (LUSAKA) TEMPORARY ALLOCATED TAXI RANK AT THE BEGINNING OF SAN PIPER STREET (Origin), LERATONG HOSPITAL MAIN TAXI RANK (Destination) -GPWRDMKJBTS0611(1001HF1001FB00053957)FROM SWANEVILLE (LUSAKA) TEMPORARY ALLOCATED TAXI RANKB AT THE BEGINNING OF SAN PIPER STREET, ENTER SAN PIPER, PASS EXT 12, TURN RIGHT GEBA STREET, TURN RIGHT INTO MAIN REEF RD R41, TURN LEFT INTO ADCOCK, TURN LEFT INTO THE LERATONG HOSPITAL MAIN TAXI RANK

FROM, TURN RIGHT INTO ADCOCK, TURN RIGHT INTO MAIN REEF RD R41, TURN LEFT INTO GEBA TREET, TURN LEFT INTO SAN PIPER AND ENTER THE SWANNEVILLVE (LUSAKA) TEMPORARY ALLOCATED MAIN TAXI RANK AT THE BEGINING LEFT ONTO SWANEVILLE ROAD VIA EXTENSION 12, TURN RIGHT INTO MAIN REEF ROAD R41, TURN LEFT INTO IMPALA ROAD RANK ON THE LEFT SIDE SAME IN RETURN.

PICK UP ON FORWARD TRIP AND RETURN TRIP ALONG THE ROUTE

 7.1.1.1 SWANNEVILLE (LUSAKA) EXT 2&3 MAIN TAXI RANK (Origin), LERATONG HOSPITAL MAIN TAXI RANK (Destination)

 GPWRDMKJBTS0612(1001HF1001FB00053958)FROM SWANNEVILLE (LUSAKA) MAIN TAXI RANK EXT 2 & 3 , TURN RIGHT INTO 3RD, TURN LEFT INTO 1ST AVE, TURN RIGHT INTO R41 MAIN REEF RD, PASS EXT12, PROCEED TO LERATONG HOSPITAL, TURN LEFT INTO ADCOCK, TURN LEFT INTO LERATONG HOSPITAL MAIN TAXI RANK

RETURN ROUTE,

FROM THE LERATON HOSPITAL MAIN TAXI RANK, TURN RIGHT INTO ADCOCK, TURN RIGHT INTO MAIN REEF R41, PROCEED ALONG R41, TURN LEFT INTO 1ST, TURN RIGHT INTO 3RD AVE AND ENTER ENTER SWANNEVILLE (LUSAKA) MAIN TAXI RANK EXT 2 & 3

FORWARD AND RETURN TRIPS DROP OFFS AND PICK UPS ALONG THE ROUTE

7.1.1.1 SWANEVILLE (LUSAKA) TEMPORARY ALLOCATED TAXI RANK AT THE BEGINNING OF SAN PIPER STREET (Origin), ROODEPOORT AT LAPIES TEMPORARY TAXI RANK IN VAN WYK STREET (Destination) -GPWRDMKJBTS0613(1001HF1001HI10053959)FROM SWANNEVILLE TEMPORARY ALLOCATED TAXI RANK AT THE BEGINNING OF SAN PIPER STREET , PROCEED AND TURN RIGHT INTO GEBA STREET, PASS EXT 12 TURN RIGHT INTO MAIN REEF RD R41, PASS WITPOORTJIE INTO ROODEPOORT, TURN LEFT INTO DURBAN DEEP CROSSING INTO GUSTAV RD, TURN LEFT INTO GOUD, JOIN HADEL STREET, TURN RIGHT INTO PRESIDENT SQUARE STREET, JOIN VAN WYK, ENTER TEMPORARY RANK AT CONER VAN WYK AND GOVERNMENT STREETS,

RETURN.

FROM ROODEPOORT AT LAPIES TEMPORARY TAXI RAXI RANK IN VAN WYK STREET TURN RIGHT INTO GOV STREET, TURN RIGHT INTO MARE STREET, TURN LEFT INTO GUSTAV, TURN RIGHT INTO MAIN REEF RD R41, PROCEED ALONG R41, TURN LEFT INTO GEBA STREET, TURN LEFT INTO SAN PIPER AND ENTER SWANNEVILLE TEMPORARY ALLOCATED TAXI RANK AT THE BEGINNING OF SAN PIPER STREET

PICK UPS AND DROP OFFS ON BOTH FORWARD AND RETURN TRIPS ALONG THE ROUTE

7.1.1.1 SWANNEVILLE (LUSAKA) EXT 2&3 MAIN TAXI RANK (Origin), KRUGERSDORP (PRETORIUS STREET) TAXI RANK (Destination) - GPWRDMKJBTS0614(1001HF1000CE00053960)FROM RIETVLEI EXT 1 VIA EXT 2 & 3, TURN RIGHT INTO MAIN REEF ROAD, LEFT INTO K13 TO KRUGERSDORP, PRETORIUS STREET TAXI RANK. SAME IN RETURN

CANCELLED REFER TO ROUTE WRDM0152

7.1.1.1 TSEPISONG LOCATION EXT 1 MAIN TAXI RANK (Origin), BARAGWANATH MAIN TAXI RANK (JOHANNESBURG) (Destination) - GPWRDMKJBTS0615(1001HI1001GE00053962)FROM TSEPISONG LOCATION EXT 1 MAIN TAXI RANK, PROCEED TO EXT 2 MAIN RANK PICK UP POINT, PROCEED INTO IMPALA ROAD RIGHT THROUGH UP TO PROTEA GLEN, TURN LEFT INTO BOULEVARD ROAD, PROCEED TO MDLALOSE ROAD, TURN RIGHT INTO NDABA STREET, TURN LEFT INTO M68, PROCEED RIGHT THROUGH UP TO BARAGWANATH HOSPTAL MAIN TAXI RANK.

RETURN USING SAME ROUTE

DURING THE TRIPS TO BARAGWANATH HOSPITAL MAIN TAXI RANK THERE IS ONLY OFFLOADING AND PICK-UPS ON RETURN TRIPS ONLY.

7.1.1.1 TSEPISONG LOCATION EXT 1 MAIN TAXI RANK (Origin), JOHANNESBURG (FRAZER STREET) TEMPORARY ALLOCATED STREET (Destination) - GPWRDMKJBTS0616(1001HI1001RY00053963)FROM TSIPISONG LOCATION EXT 1 MAIN TAXI RANK, PROCEED TO EXT 2 MAIN RANK PICK UP POINT, PROCEED AND TURN LEFT INTO TO IMPALA RD, TURN RIGHT INTO MAIN REEF RD, PROCEED PASS ROODEPOORT, PASS ROBERTSVILLE, PASS STORMHILL, PASS HIGH GATE SHOPPING CENTER, PROCEED WITH R41 PASS CRISIS, PAS FORDSBURG, PROCEDD PASS JHB CENTRAL POLICE STATION INTO MARKET STREET, TURN LEFT INTO SOUR STREET, PROCEED AND TURN RIGHT INTO BREE STREET, TURN RIGHT INTO FRAZER STREET, ENTER TEMPORARY ALLOCATED TAXI RANK.

RETURN TRIP, TURN RIGHT INTO JEPPE, TURN RIGHT INTO SAUER STREET, STRAIGHT ALONG QUEEN ELIZABERTH BRIDGE, PROCEED AND TURN LEFT INTO WOLMARANS STREET, PROCEED AND TURN RIGHT INTO MI SOUTH, TURN RIGHT INTO M2 WEST ROODEPORT, PROCEED INTO MAIN REEF ROAD. TURN LEFT INTO IMPALA AND RIGHT INTO TSEPISONG LOCATION EXT 2 PICK UP POINT AND PROCEED TO EXT 1 MAIN TAXI RANK.

ON BACKWARD TRIP PICK UP FROM HIGHGATE, FORWARD TRIP ONLY OFFLOAD FROM HIGHGATE TO JHB

7.1.1.1 TSEPISONG LOCATION EXT 1 MAIN TAXI RANK (Origin), LENASIA MAIN TAXI RANK (Destination) -GPWRDMKJBTS0617(1001HI1001HJ00053964)FROM TSEPISONG LOCATION EXT 1 MAIN TAXI RANK, PROCEED TO EXT 2 MAIN RANK PICK UP POINT, ENTER INTO IMPALA ROAD,PROCEED INTO R558, PASS GREEN VILLAGE AND PROTEA GLEN T-JUCTION, TURN LEFT INTO R559, CROSS POTCH ROAD. TURN LEFT INTO R558 TO LENZ/SYFERFONTEIN. PROCEED ON R558 LENS ROAD, CROSS OVER RAIL LINE AND TURN RIGHT INTO LENASIA DRIVE - INTO THE LENASIA STATION MAIN RANK ON THE LEFT. RETURN BACK THE SAME ROUTE

VARIOUS PICK-UPS AND DROP-OFFS ALONG THE ROAD TO AND FROM

- 1) AOGPGP0122065 2) E MOREMI 5002025920084
- 4) not available New OL
- 6)

3) PO BOX 157, SOUTHDALE, JHB, 2135 KAGISO JHB BARA TRANSPORT SERVICES
5) 1 x 14 (Seating)
Gazette Number: GPGWR297(NEW APPLICATIONS) (05 Jul 2017)

- 7.1.) Proposed List of Routes
- 7.1.1.) Minibus taxi-type service
- 7.1.1.1. LERATONG HOSPITAL MAIN TAXI RANK (Origin), JOHANNESBURG PARK CITY MAIN TAXI RANK (Destination) -GPWRDMKJBTS0601(1001H91001KS10053947)DEPART FROM LERATONG HOSPITAL MAIN TAXI RANK, TURN RIGHT INTO ADCOCK STREET, PROCEED TO THE INTERCECTION AND TURN LEFT INTO MAIN REEF ROAD, PROCEED PASS ROODEPOORT, PASS ROBERTSVILLE, PASS STORMHILL, PASS HIGH GATE SHOPPING CENTER, PROCEED WITH R41 PASS CRISIS, PAS FORDSBURG, PROCEDD PASS JHB CENTRAL POLICE STATION INTO MARKET STREET, TURN LEFT INTO SOUR STREET, PROCEED AND TURN RIGHT INTO BREE STREE, PROCEED AND TURN LEFT INTO RISSIK STREET, TURN RIGHT INTO DE VILLIERS STREET, TURN LEFT INTO WANDERES STREET, PROCEED INTO JHB PARK CITY MAIN TAXI RANK.

RETURN TRIP: TURN RIGHT INTO WONDERES STREET, TURN RIGHT INTO DE VILLIERS, TURN RIGHT INTO RISSKIK, PROCEED AND TURN LEFT INTO WOLMARANS STREET, PROCEED AND TURN RIGHT INTO MI SOUTH, TURN RIGHT INTO M2 WEST ROODEPORT, PROCEED INTO MAIN REEF ROAD AND TURN RIGHT INTO ADCOCK STREET AND TURN LEFT INTO LERATONG HOSPITAL MAIN TAXI RANK DURING THE TRIPS. BOTH TO AND FROM THERE ARE DROP OFFS AND LOADS.

7.1.1.2. KRUGERSDORP STATION MAIN TAXI RANK (Origin), JOHANNESBURG PARK CENTRAL TAXI RANK/JACK MINCER (Destination) - GPWRDMKJBTS0602(1000CE1001KS10053948)DEPART FROM KRUGERSDORP STATION MAIN TAXI RANK,TURN RIGHT INTO MARKET STREET, PROCEED AND TURN RIGHT INTO LUIPARD STREET, PROCEED INTO MAIN ROAD, PROCEED AND PASS LUIPARDSVLEI STATION, PROCEED AND TURN RIGHT INTO ONDERKKERS ROAD, PROCEED RIGHT UP TO BRAAMFONTEIN, PROCEED INTO SMITH STREET, TURN RIGHT INTO HARRISON, TURN LEFT INTO DEVILLIERS, TURN LEFT INTO WONDERES AND LEFT INTO JHB PARK CITY MAIN TAXI RANK. BACK THE SAME ROUTE

DURING THE TRIPS, BOTH TO AND FROM THERE ARE DROP OFFS AND PICK-UPS, UP-TO AND AFTER

HENDRIEK POTGIETER.

7.1.1.3. SWANNEVILLE (LUSAKA) EXT 2&3 MAIN TAXI RANK (Origin), JOHANNESBURG PARK CITY MAIN TAXI RANK (Destination) - GPWRDMKJBTS0603(1001HF1001KS10053949)DEPART FROM SWANNEVILLE (LUSAKA) EXT 2 AND 3, TURN RIGHT INTO THIRD AVENUE, PROCEED AND TURN LEFT INTO FIRST AVENUE, PROCEED AND TURN RIGHT INTO MAIN REEF ROAD RIGHT THROUGH TO JHB, PROCEED INTO MARKET STREET AND TURN LEFT INTO SOUR STREET, TURN RIGHT INTO BREE STREET AND TURN LEFT INTO RISSIK AND LEFT INTO WANDERES, TURN LEFT INTO THE PARK CITY MAIN TAXI RANK

RETURN TRIP :

FROM JHB PARK CITY MAIN TAXI RANK, TURN RIGHT INTO WANDERERS STREET, TURN RIGHT INTO DE VILIERS, TURN RIGHT INTO RISSIK STREET, PROCEED AND TURN LEFT INTO WOLMARANS STREET, PROCEED AND TURN RIGHT INTO M1 SOUTH, PROCEED AND TURN RIGHT INTO M2 WEST, PROCEED AND TURN LEFT INTO MAIN REEF ROAD STRAIGHT RIGHT THROUGH UNTILL YOU TURN LEFT INTO FIRST AVENUE, TURN RIGHT INTO THIRD AVENUE, TURN LEFT INTO THE SWANNEVILLE (LUSAKA) MAIN TAXI RANK EXT 2 AND 3

DURING THE TRIPS, BOTH TO AND FROM THERE ARE DROP OFFS AND PICK-UPS, UP-TO AND AFTER HIGH GATE SHOPPNG CENTER.

7.1.1.4. SWANEVILLE (LUSAKA) TEMPORARY ALLOCATED TAXI RANK AT THE BEGINNING OF SAN PIPER STREET (Origin), JOHANNESBURG PARK CITY MAIN TAXI RANK (Destination) -GPWRDMKJBTS0604(1001HF1001KS10053950)DEPART FROM SWANEVILLE(LUSAKA) TEMPORARY ALLOCATED TAXI RANK AT THE BEGINNING OF SAN PIPER STREET,PROCEED AND TURN RIGHT INTO GEBA STREET, PROCEED AND TURN RIGHT INTO MAIN REEF ROAD RIGHT THROUGH TO JHB, PROCEED INTO MARKET STREET AND TURN LEFT INTO SAUER STREET, TURN RIGHT INTO BREE STREET AND TURN LEFT INTO RISSIK, TURN RIGHT INTO DE VILLIERS AND LEFT INTO WANDERES, TURN LEFT INTO THE PARK CITY MAIN TAXI RANK

RETURN TRIP :

FROM JHB PARK CITY MAIN TAXI RANK, TURN RIGHT INTO WANDERERS STREET, TURN RIGHT INTO DE VILIERS, TURN RIGHT INTO RISSIK STREET, PROCEED AND TURN LEFT INTO WOLMARANS STREET, PROCEED AND TURN RIGHT INTO M1 SOUTH, PROCEED AND TURN RIGHT INTO M2 WEST, PROCEED AND TURN LEFT INTO MAIN REEF ROAD STRAIGHT RIGHT THROUGH UNTILL YOU TURN LEFT INTO GEBA STREET, TURN LEFT INTO SAN PIPER STREET,PROCEED TO SWANEVILLE (LUSAKA) TEMPORARY ALLOCATED TAXI RANK AT THE BEGINNING OF SAN PIPER STREET.

DURING THE TRIPS, BOTH TO AND FROM THERE ARE DROP OFFS AND PICK-UPS, UP-TO HIGHGATE AND AFTER HIGHGATE ON RETURN TRIPS.

- 7.1.1.5. LERATONG HOSPITAL MAIN TAXI RANK (Origin), BARAGWANATH MAIN TAXI RANK (JOHANNESBURG) (Destination) - GPWRDMKJBTS0605(1001FB1001GE10053951)DEPART FROM LERATONG HOSPITAL MAIN TAXI RANK, TURN RIGHT INTO ADCOCK ROAD, PROCEED INTO IMPALA ROAD RIGHT THROUGH UP TO PROTEA GLEN, TURN LEFT BOULEVARD ROAD, PROCEED TO MDLALOSE ROAD, TURN RIGHT INTO NDABA STREET, TURN LEFT INTO M68, PROCEED RIGHT THROUGH UP TO BARAGWANATH HOSPTAL MAIN TAXI RANK. RETURN USING SAME ROUTE DURING THE TRIPS TO BARAGWANATH HOSPITAL MAIN TAXI RANK THERE IS ONLY OFFLOADING AND PICK-UPS ON RETURN TRIPS ONLY.
- 7.1.1.6. SWANEVILLE (LUSAKA) TEMPORARY ALLOCATED TAXI RANK AT THE BEGINNING OF SAN PIPER STREET (Origin), BARAGWANATH MAIN TAXI RANK (JOHANNESBURG) (Destination) -GPWRDMKJBTS0606(1001HF1001GE10053952)DEPART FROM SWANNEVILLE (LUSAKA) TEMPORARY ALLOCATED TAXI RANK AT THE BEGINNING OF SAN PIPER STREET, PROCEED AND TURN RIGHT INTO MAIN REEF ROAD, PRCEED AND TURN LEFT INTO IMPALA ROAD RIGHT THROUGH UP TO PROTEA GLEN, TURN LEFT INTO BOULEVARD ROAD, PROCEED TO MDLALOSE ROAD, TURN RIGHT INTO INDABA DRIVE, TURN LEFT INTO M68, PROCEED RIGHT THROUGH UP TO BARAGWANATH HOSPTAL MAIN TAXI RANK. RETURN USING SAME ROUTE DURING THE TRIPS TO BARAGWANATH HOSPITAL MAIN TAXI RANK THERE IS ONLY OFFLOADING AND PICK-UPS ON RETURN TRIPS ONLY.
- 7.1.1.7. LERATONG HOSPITAL MAIN TAXI RANK (Origin), LENASIA STATION MAIN TAXI RANK (Destination) -GPWRDMKJBTS0607(1001FB1001HJ10053953)DEPART FROM LERATONG MAIN TAXI RANK, TURN RIGHT INTO

ADCOCK ROAD, ENTER INTO IMPALA ROAD, PROCEED INTO R558, PASS GREEN VILLAGE AND PROTEA GLEN T-JUCTION, TURN LEFT INTO R559, CROSS POTCH ROAD. TURN LEFT INTO R558 TO LENZ/SYFERFONTEIN. PROCEED ON R558 LENS ROAD, CROSS OVER RAIL LINE AND TURN RIGHT INTO LENASIA DRIVE - INTO THE LENASIA STATION MAIN RANK ON THE LEFT.

VARIOUS PICK-UPS AND DROP-OFFS ALONG THE ROAD TO AND FROM

7.1.1.8. SWANEVILLE (LUSAKA) TEMPORARY ALLOCATED TAXI RANK AT THE BEGINNING OF SAN PIPER STREET (Origin), RANDFONTEIN MAIN TAXI RANK (Destination) - GPWRDMKJBTS0608(1001HF1001G510053954)FROM SWANEVILLE MAIN TAXI RANK ROAD PASS EXT 12, ENTER GEBA STREET INTO KAGISO AVENUE, TURN LEFT INTO MAIN REEF ROAD, R41, PROCEED AND TURN RIGHT INTO M13, ALTERNATIVELY STRAIGHT THROUGHT R41 UNTIL YOU ENTER OLD MAIN REEF ROAD, ENTER AZAADVILLE, TURN LEFT INTO TAJ MAHAL, TURN RIGHT INTO AZAADVILE AVE, TURN RIGHT INTO OLD MAIN REEF ROAD, PASS PONGWENI, TURN LEFT INTO MAIN REEF R28, TURN INTO CEMETRY RD, LEFT INTO RAILWAY STREET, TURN RIGHT INTO SUTHERLAND, TURN RIGHT INTO THE STATION MAIN TAXI RANK. RETURN BACK THE SAME ROUTE.

DROP OFF IN AZAADVILLE ON FORWARD TRIP AND PICK UP ON RETURN TRIP.

7.1.1.9. SWANNEVILLE (LUSAKA) EXT 2&3 MAIN TAXI RANK (Origin), RANDFONTEIN STATION MAIN TAXI RANK (Destination) - GPWRDMKJBTS0609(1001HF1001G110053955)FORM SWANNEVILLE (LUSAKA) EXT2 & 3 MAIN TAXI RANK, TURN RIGHT INTO THIRD AVE, TURN LEFT INTO FIRST AVE, TURN LEFT INTO MAIN FEEF RD R41, PROCEED AND TURN LEFT INTO MALGHUM RD, PASS RANDFONTEIN POLICE STATION INTO SUTHERLAND AVE, TURN RIGHT INTO STATION RD INTO MAIN RANK

RETURN ROUTE: FROM THE STATION MAIN RANK TURN LEFT INTPO STATION MAIN RD, ENTER RAILWAY STREET, TURN RIGHT INTO 9TH STREET TURN LEFT INTO MAIN REEF RD R28, TURN RIGHT INTO MAIN REEF RD R41, TURN RIGHT INTO FIRST AVE, TURN RIGHT INTO THIRD AVE AND ENTER THE MAIN RANK

FROM MALGHUM RD DROP OFF ONLY ALONG THE RD ON THE FOWARD TRI, BACK TRIPS PICK-UPS ONLY AS FROM R41

7.1.1.1 SWANNEVILLE (LUSAKA) EXT 2&3 MAIN TAXI RANK (Origin), KRUGERSDORP PRETORIA STREET MAIN TAXI RANK (Destination) - GPWRDMKJBTS0610(1001HF1001GA00053956)FROM SWANNEVILLE (LUSAKA) MAIN TAXI RANK EXT 2 & 3, TURN RIGHT INTO FIRST AVENUE, PROCEED TO THE T-JUNCTION AND TURN RIGHT INTO R41, TURN LEFT INTO M13, PROCEED TO R28 AND TURN LEFT, TURN RIGHT INTO MONUMENT STREET, TURN RIGHT INTO KRUGER STREET, TURN LEFT INTO COMMISSIONER STREET, TURN RIGHT INTO FOUNTAIN STREET AND ENTER THE KRUGERSDORP PRETORIA STREET MAIN TAXI RANK.

RETURN TRIP FROM KRUGERSDORP PRETORIA STREET MAIN TAXI RANK, TURN LEFT INTO PRETOIA STREET, TURN RIGHT INTO PARDEKRAAL AVENUE, PROCEED TO M13, TURN RIGHT INTO MAIN REEF RD R41, TURN LEFT INTO FIRST AVE, TURN RIGHT INTO THIRD AVE LEADING TO THE SWANNEVILLE (LUSAKA) MAIN TAXI RANK EXT 2 AND 3

FORWAD PICK UP ALONG THE ROUTE TO KRUGERSDORP, ON RETURN TRIP START PICK UP FROM M13.

7.1.1.1 SWANEVILLE (LUSAKA) TEMPORARY ALLOCATED TAXI RANK AT THE BEGINNING OF SAN PIPER STREET (Origin), LERATONG HOSPITAL MAIN TAXI RANK (Destination) -GPWRDMKJBTS0611(1001HF1001FB00053957)FROM SWANEVILLE (LUSAKA) TEMPORARY ALLOCATED TAXI RANKB AT THE BEGINNING OF SAN PIPER STREET , ENTER SAN PIPER, PASS EXT 12, TURN RIGHT GEBA STREET, TURN RIGHT INTO MAIN REEF RD R41, TURN LEFT INTO ADCOCK, TURN LEFT INTO THE LERATONG HOSPITAL MAIN TAXI RANK

FROM, TURN RIGHT INTO ADCOCK, TURN RIGHT INTO MAIN REEF RD R41, TURN LEFT INTO GEBA TREET, TURN LEFT INTO SAN PIPER AND ENTER THE SWANNEVILLVE (LUSAKA) TEMPORARY ALLOCATED MAIN TAXI RANK AT THE BEGINING LEFT ONTO SWANEVILLE ROAD VIA EXTENSION 12, TURN RIGHT INTO MAIN REEF ROAD R41, TURN LEFT INTO IMPALA ROAD RANK ON THE LEFT SIDE SAME IN RETURN.

PICK UP ON FORWARD TRIP AND RETURN TRIP ALONG THE ROUTE

7.1.1.1 SWANNEVILLE (LUSAKA) EXT 2&3 MAIN TAXI RANK (Origin), LERATONG HOSPITAL MAIN TAXI RANK (Destination) - GPWRDMKJBTS0612(1001HF1001FB00053958)FROM SWANNEVILLE (LUSAKA) MAIN TAXI RANK EXT 2 & 3 , TURN RIGHT INTO 3RD, TURN LEFT INTO 1ST AVE, TURN RIGHT INTO R41 MAIN REEF RD, PASS EXT12, PROCEED TO LERATONG HOSPITAL, TURN LEFT INTO ADCOCK, TURN LEFT INTO LERATONG HOSPITAL MAIN TAXI RANK RETURN ROUTE,

FROM THE LERATON HOSPITAL MAIN TAXI RANK, TURN RIGHT INTO ADCOCK, TURN RIGHT INTO MAIN REEF R41, PROCEED ALONG R41, TURN LEFT INTO 1ST, TURN RIGHT INTO 3RD AVE AND ENTER ENTER SWANNEVILLE (LUSAKA) MAIN TAXI RANK EXT 2 & 3

FORWARD AND RETURN TRIPS DROP OFFS AND PICK UPS ALONG THE ROUTE

7.1.1.1 SWANEVILLE (LUSAKA) TEMPORARY ALLOCATED TAXI RANK AT THE BEGINNING OF SAN PIPER STREET (Origin), ROODEPOORT AT LAPIES TEMPORARY TAXI RANK IN VAN WYK STREET (Destination) -GPWRDMKJBTS0613(1001HF1001HI10053959)FROM SWANNEVILLE TEMPORARY ALLOCATED TAXI RANK AT THE BEGINNING OF SAN PIPER STREET, PROCEED AND TURN RIGHT INTO GEBA STREET, PASS EXT 12 TURN RIGHT INTO MAIN REEF RD R41, PASS WITPOORTJIE INTO ROODEPOORT, TURN LEFT INTO DURBAN DEEP CROSSING INTO GUSTAV RD, TURN LEFT INTO GOUD, JOIN HADEL STREET, TURN RIGHT INTO PRESIDENT SQUARE STREET, JOIN VAN WYK, ENTER TEMPORARY RANK AT CONER VAN WYK AND GOVERNMENT STREETS,

RETURN,

FROM ROODEPOORT AT LAPIES TEMPORARY TAXI RAXI RANK IN VAN WYK STREET TURN RIGHT INTO GOV STREET, TURN RIGHT INTO MARE STREET, TURN LEFT INTO GUSTAV, TURN RIGHT INTO MAIN REEF RD R41, PROCEED ALONG R41, TURN LEFT INTO GEBA STREET, TURN LEFT INTO SAN PIPER AND ENTER SWANNEVILLE TEMPORARY ALLOCATED TAXI RANK AT THE BEGINNING OF SAN PIPER STREET

PICK UPS AND DROP OFFS ON BOTH FORWARD AND RETURN TRIPS ALONG THE ROUTE

7.1.1.1 SWANNEVILLE (LUSAKA) EXT 2&3 MAIN TAXI RANK (Origin), KRUGERSDORP (PRETORIUS STREET) TAXI RANK (Destination) - GPWRDMKJBTS0614(1001HF1000CE00053960)FROM RIETVLEI EXT 1 VIA EXT 2 & 3, TURN RIGHT INTO MAIN REEF ROAD, LEFT INTO K13 TO KRUGERSDORP, PRETORIUS STREET TAXI RANK. SAME IN RETURN

CANCELLED REFER TO ROUTE WRDM0152

- 7.1.1.1 TSEPISONG LOCATION EXT 1 MAIN TAXI RANK (Origin), BARAGWANATH MAIN TAXI RANK (JOHANNESBURG) (Destination) GPWRDMKJBTS0615(1001HI1001GE00053962)FROM TSEPISONG LOCATION EXT 1 MAIN TAXI RANK, PROCEED TO EXT 2 MAIN RANK PICK UP POINT, PROCEED INTO IMPALA ROAD RIGHT THROUGH UP TO PROTEA GLEN, TURN LEFT INTO BOULEVARD ROAD, PROCEED TO MDLALOSE ROAD, TURN RIGHT INTO NDABA STREET, TURN LEFT INTO M68, PROCEED RIGHT THROUGH UP TO BARAGWANATH HOSPTAL MAIN TAXI RANK. RETURN USING SAME ROUTE DURING THE TRIPS TO BARAGWANATH HOSPITAL MAIN TAXI RANK THERE IS ONLY OFFLOADING AND PICK-UPS ON RETURN TRIPS ONLY.
- 7.1.1.1 TSEPISONG LOCATION EXT 1 MAIN TAXI RANK (Origin), JOHANNESBURG (FRAZER STREET) TEMPORARY ALLOCATED STREET (Destination) - GPWRDMKJBTS0616(1001HI1001RY00053963)FROM TSIPISONG LOCATION EXT 1 MAIN TAXI RANK, PROCEED TO EXT 2 MAIN RANK PICK UP POINT, PROCEED AND TURN LEFT INTO TO IMPALA RD, TURN RIGHT INTO MAIN REEF RD, PROCEED PASS ROODEPOORT, PASS ROBERTSVILLE, PASS STORMHILL, PASS HIGH GATE SHOPPING CENTER, PROCEED WITH R41 PASS CRISIS, PAS FORDSBURG, PROCEDD PASS JHB CENTRAL POLICE STATION INTO MARKET STREET, TURN LEFT INTO SOUR STREET, PROCEED AND TURN RIGHT INTO BREE STREET, TURN RIGHT INTO FRAZER STREET, ENTER TEMPORARY ALLOCATED TAXI RANK.

RETURN TRIP, TURN RIGHT INTO JEPPE, TURN RIGHT INTO SAUER STREET, STRAIGHT ALONG QUEEN ELIZABERTH BRIDGE, PROCEED AND TURN LEFT INTO WOLMARANS STREET, PROCEED AND TURN RIGHT INTO MI SOUTH, TURN RIGHT INTO M2 WEST ROODEPORT, PROCEED INTO MAIN REEF ROAD. TURN LEFT INTO IMPALA AND RIGHT INTO TSEPISONG LOCATION EXT 2 PICK UP POINT AND PROCEED TO EXT 1 MAIN TAXI RANK.

ON BACKWARD TRIP PICK UP FROM HIGHGATE, FORWARD TRIP ONLY OFFLOAD FROM HIGHGATE TO JHB

7.1.1.1 TSEPISONG LOCATION EXT 1 MAIN TAXI RANK (Origin), LENASIA MAIN TAXI RANK (Destination) -GPWRDMKJBTS0617(1001HI1001HJ00053964)FROM TSEPISONG LOCATION EXT 1 MAIN TAXI RANK, PROCEED TO EXT 2 MAIN RANK PICK UP POINT, ENTER INTO IMPALA ROAD,PROCEED INTO R558, PASS GREEN VILLAGE AND PROTEA GLEN T-JUCTION, TURN LEFT INTO R559, CROSS POTCH ROAD. TURN LEFT INTO R558 TO LENZ/SYFERFONTEIN. PROCEED ON R558 LENS ROAD, CROSS OVER RAIL LINE AND TURN RIGHT INTO LENASIA DRIVE - INTO THE LENASIA STATION MAIN RANK ON THE LEFT.

RETURN BACK THE SAME ROUTE

VARIOUS PICK-UPS AND DROP-OFFS ALONG THE ROAD TO AND FROM

1) AOGPGP0122065 2) E MOREMI 5002025920084 5		3) PO BOX 157, SOUTHDALE, JHB, 2135 KAGISO JHB BARA TRANSPORT SERVICES	
4) not available	New OL	5) 1 x 14 (Seating)	
6)		Gazette Number: GPGWR297(NEW APPLICATIONS) (05 Jul 2017))

- 7.1.) Proposed List of Routes
- 7.1.1.) Minibus taxi-type service
- 7.1.1.1. LERATONG HOSPITAL MAIN TAXI RANK (Origin), JOHANNESBURG PARK CITY MAIN TAXI RANK (Destination) -GPWRDMKJBTS0601(1001H91001KS10053947)DEPART FROM LERATONG HOSPITAL MAIN TAXI RANK, TURN RIGHT INTO ADCOCK STREET, PROCEED TO THE INTERCECTION AND TURN LEFT INTO MAIN REEF ROAD, PROCEED PASS ROODEPOORT, PASS ROBERTSVILLE, PASS STORMHILL, PASS HIGH GATE SHOPPING CENTER, PROCEED WITH R41 PASS CRISIS, PAS FORDSBURG, PROCEDD PASS JHB CENTRAL POLICE STATION INTO MARKET STREET, TURN LEFT INTO SOUR STREET, PROCEED AND TURN RIGHT INTO BREE STREE, PROCEED AND TURN LEFT INTO RISSIK STREET, TURN RIGHT INTO DE VILLIERS STREET, TURN LEFT INTO WANDERES STREET, PROCEED INTO JHB PARK CITY MAIN TAXI RANK.

RETURN TRIP: TURN RIGHT INTO WONDERES STREET, TURN RIGHT INTO DE VILLIERS, TURN RIGHT INTO RISSKIK, PROCEED AND TURN LEFT INTO WOLMARANS STREET, PROCEED AND TURN RIGHT INTO MI SOUTH, TURN RIGHT INTO M2 WEST ROODEPORT, PROCEED INTO MAIN REEF ROAD AND TURN RIGHT INTO ADCOCK STREET AND TURN LEFT INTO LERATONG HOSPITAL MAIN TAXI RANK DURING THE TRIPS, BOTH TO AND FROM THERE ARE DROP OFFS AND LOADS.

7.1.1.2. TSEPISONG LOCATION EXT 1 MAIN TAXI RANK (Origin), JOHANNESBURG (FRAZER STREET) TEMPORARY ALLOCATED STREET (Destination) - GPWRDMKJBTS0616(1001HI1001RY00053963)FROM TSIPISONG LOCATION EXT 1 MAIN TAXI RANK, PROCEED TO EXT 2 MAIN RANK PICK UP POINT, PROCEED AND TURN LEFT INTO TO IMPALA RD, TURN RIGHT INTO MAIN REEF RD, PROCEED PASS ROODEPOORT, PASS ROBERTSVILLE, PASS STORMHILL, PASS HIGH GATE SHOPPING CENTER, PROCEED WITH R41 PASS CRISIS, PAS FORDSBURG, PROCEDD PASS JHB CENTRAL POLICE STATION INTO MARKET STREET, TURN LEFT INTO SOUR STREET, PROCEED AND TURN RIGHT INTO BREE STREET, TURN RIGHT INTO FRAZER STREET, ENTER TEMPORARY ALLOCATED TAXI RANK.

RETURN TRIP, TURN RIGHT INTO JEPPE, TURN RIGHT INTO SAUER STREET, STRAIGHT ALONG QUEEN ELIZABERTH BRIDGE, PROCEED AND TURN LEFT INTO WOLMARANS STREET, PROCEED AND TURN RIGHT INTO MI SOUTH, TURN RIGHT INTO M2 WEST ROODEPORT, PROCEED INTO MAIN REEF ROAD. TURN LEFT INTO IMPALA AND RIGHT INTO TSEPISONG LOCATION EXT 2 PICK UP POINT AND PROCEED TO EXT 1 MAIN TAXI RANK.

ON BACKWARD TRIP PICK UP FROM HIGHGATE, FORWARD TRIP ONLY OFFLOAD FROM HIGHGATE TO JHB

7.1.1.3. TSEPISONG LOCATION EXT 1 MAIN TAXI RANK (Origin), LENASIA MAIN TAXI RANK (Destination) -GPWRDMKJBTS0617(1001HI1001HJ00053964)FROM TSEPISONG LOCATION EXT 1 MAIN TAXI RANK, PROCEED TO EXT 2 MAIN RANK PICK UP POINT, ENTER INTO IMPALA ROAD,PROCEED INTO R558, PASS GREEN VILLAGE AND PROTEA GLEN T-JUCTION, TURN LEFT INTO R559, CROSS POTCH ROAD. TURN LEFT INTO R558 TO LENZ/SYFERFONTEIN. PROCEED ON R558 LENS ROAD, CROSS OVER RAIL LINE AND TURN RIGHT INTO LENASIA DRIVE - INTO THE LENASIA STATION MAIN RANK ON THE LEFT. RETURN BACK THE SAME ROUTE

VARIOUS PICK-UPS AND DROP-OFFS ALONG THE ROAD TO AND FROM

7.1.1.4. SWANNEVILLE (LUSAKA) EXT 2&3 MAIN TAXI RANK (Origin), KRUGERSDORP (PRETORIUS STREET) TAXI RANK (Destination) - GPWRDMKJBTS0614(1001HF1000CE00053960)FROM RIETVLEI EXT 1 VIA EXT 2 & 3, TURN RIGHT INTO MAIN REEF ROAD, LEFT INTO K13 TO KRUGERSDORP, PRETORIUS STREET TAXI RANK. SAME IN RETURN

CANCELLED REFER TO ROUTE WRDM0152

7.1.1.5. TSEPISONG LOCATION EXT 1 MAIN TAXI RANK (Origin), BARAGWANATH MAIN TAXI RANK (JOHANNESBURG) (Destination) - GPWRDMKJBTS0615(1001HI1001GE00053962)FROM TSEPISONG LOCATION EXT 1 MAIN TAXI

RANK, PROCEED TO EXT 2 MAIN RANK PICK UP POINT, PROCEED INTO IMPALA ROAD RIGHT THROUGH UP TO PROTEA GLEN, TURN LEFT INTO BOULEVARD ROAD, PROCEED TO MDLALOSE ROAD, TURN RIGHT INTO NDABA STREET, TURN LEFT INTO M68, PROCEED RIGHT THROUGH UP TO BARAGWANATH HOSPTAL MAIN TAXI RANK. RETURN USING SAME ROUTE DURING THE TRIPS TO BARAGWANATH HOSPITAL MAIN TAXI RANK THERE IS ONLY OFFLOADING AND PICK-UPS ON RETURN TRIPS ONLY.

 7.1.1.6. SWANNEVILLE (LUSAKA) EXT 2&3 MAIN TAXI RANK (Origin), LERATONG HOSPITAL MAIN TAXI RANK (Destination)

 GPWRDMKJBTS0612(1001HF1001FB00053958)FROM SWANNEVILLE (LUSAKA) MAIN TAXI RANK EXT 2 & 3 , TURN RIGHT INTO 3RD, TURN LEFT INTO 1ST AVE, TURN RIGHT INTO R41 MAIN REEF RD, PASS EXT12, PROCEED TO LERATONG HOSPITAL, TURN LEFT INTO ADCOCK, TURN LEFT INTO LERATONG HOSPITAL MAIN TAXI RANK

RETURN ROUTE,

FROM THE LERATON HOSPITAL MAIN TAXI RANK, TURN RIGHT INTO ADCOCK, TURN RIGHT INTO MAIN REEF R41, PROCEED ALONG R41, TURN LEFT INTO 1ST, TURN RIGHT INTO 3RD AVE AND ENTER ENTER SWANNEVILLE (LUSAKA) MAIN TAXI RANK EXT 2 & 3

FORWARD AND RETURN TRIPS DROP OFFS AND PICK UPS ALONG THE ROUTE

7.1.1.7. SWANEVILLE (LUSAKA) TEMPORARY ALLOCATED TAXI RANK AT THE BEGINNING OF SAN PIPER STREET (Origin), ROODEPOORT AT LAPIES TEMPORARY TAXI RANK IN VAN WYK STREET (Destination) -GPWRDMKJBTS0613(1001HF1001HI10053959)FROM SWANNEVILLE TEMPORARY ALLOCATED TAXI RANK AT THE BEGINNING OF SAN PIPER STREET, PROCEED AND TURN RIGHT INTO GEBA STREET, PASS EXT 12 TURN RIGHT INTO MAIN REEF RD R41, PASS WITPOORTJIE INTO ROODEPOORT, TURN LEFT INTO DURBAN DEEP CROSSING INTO GUSTAV RD, TURN LEFT INTO GOUD, JOIN HADEL STREET, TURN RIGHT INTO PRESIDENT SQUARE STREET, JOIN VAN WYK, ENTER TEMPORARY RANK AT CONER VAN WYK AND GOVERNMENT STREETS,

RETURN,

FROM ROODEPOORT AT LAPIES TEMPORARY TAXI RAXI RANK IN VAN WYK STREET TURN RIGHT INTO GOV STREET, TURN RIGHT INTO MARE STREET, TURN LEFT INTO GUSTAV, TURN RIGHT INTO MAIN REEF RD R41, PROCEED ALONG R41, TURN LEFT INTO GEBA STREET, TURN LEFT INTO SAN PIPER AND ENTER SWANNEVILLE TEMPORARY ALLOCATED TAXI RANK AT THE BEGINNING OF SAN PIPER STREET

PICK UPS AND DROP OFFS ON BOTH FORWARD AND RETURN TRIPS ALONG THE ROUTE

7.1.1.8. SWANNEVILLE (LUSAKA) EXT 2&3 MAIN TAXI RANK (Origin), KRUGERSDORP PRETORIA STREET MAIN TAXI RANK (Destination) - GPWRDMKJBTS0610(1001HF1001GA00053956)FROM SWANNEVILLE (LUSAKA) MAIN TAXI RANK EXT 2 & 3, TURN RIGHT INTO FIRST AVENUE, PROCEED TO THE T-JUNCTION AND TURN RIGHT INTO R41, TURN LEFT INTO M13, PROCEED TO R28 AND TURN LEFT, TURN RIGHT INTO MONUMENT STREET, TURN RIGHT INTO KRUGER STREET, TURN LEFT INTO COMMISSIONER STREET, TURN RIGHT INTO FOUNTAIN STREET AND ENTER THE KRUGERSDORP PRETORIA STREET MAIN TAXI RANK.

RETURN TRIP

FROM KRUGERSDORP PRETORIA STREET MAIN TAXI RANK, TURN LEFT INTO PRETOIA STREET, TURN RIGHT INTO PARDEKRAAL AVENUE, PROCEED TO M13, TURN RIGHT INTO MAIN REEF RD R41, TURN LEFT INTO FIRST AVE, TURN RIGHT INTO THIRD AVE LEADING TO THE SWANNEVILLE (LUSAKA) MAIN TAXI RANK EXT 2 AND 3

FORWAD PICK UP ALONG THE ROUTE TO KRUGERSDORP, ON RETURN TRIP START PICK UP FROM M13.

7.1.1.9. SWANEVILLE (LUSAKA) TEMPORARY ALLOCATED TAXI RANK AT THE BEGINNING OF SAN PIPER STREET (Origin), LERATONG HOSPITAL MAIN TAXI RANK (Destination) -GPWRDMKJBTS0611(1001HF1001FB00053957)FROM SWANEVILLE (LUSAKA) TEMPORARY ALLOCATED TAXI RANKB AT THE BEGINNING OF SAN PIPER STREET , ENTER SAN PIPER, PASS EXT 12, TURN RIGHT GEBA STREET, TURN RIGHT INTO MAIN REEF RD R41, TURN LEFT INTO ADCOCK, TURN LEFT INTO THE LERATONG HOSPITAL MAIN TAXI RANK

FROM, TURN RIGHT INTO ADCOCK, TURN RIGHT INTO MAIN REEF RD R41, TURN LEFT INTO GEBA TREET, TURN LEFT INTO SAN PIPER AND ENTER THE SWANNEVILLVE (LUSAKA) TEMPORARY ALLOCATED MAIN TAXI RANK AT THE BEGINING

LEFT ONTO SWANEVILLE ROAD VIA EXTENSION 12, TURN RIGHT INTO MAIN REEF ROAD R41, TURN LEFT INTO IMPALA ROAD RANK ON THE LEFT SIDE SAME IN RETURN.

PICK UP ON FORWARD TRIP AND RETURN TRIP ALONG THE ROUTE

7.1.1.1 SWANEVILLE (LUSAKA) TEMPORARY ALLOCATED TAXI RANK AT THE BEGINNING OF SAN PIPER STREET (Origin), RANDFONTEIN MAIN TAXI RANK (Destination) - GPWRDMKJBTS0608(1001HF1001G510053954)FROM SWANEVILLE MAIN TAXI RANK ROAD PASS EXT 12, ENTER GEBA STREET INTO KAGISO AVENUE, TURN LEFT INTO MAIN REEF ROAD, R41, PROCEED AND TURN RIGHT INTO M13, ALTERNATIVELY STRAIGHT THROUGHT R41 UNTIL YOU ENTER OLD MAIN REEF ROAD, ENTER AZAADVILLE, TURN LEFT INTO TAJ MAHAL, TURN RIGHT INTO AZAADVILE AVE, TURN RIGHT INTO OLD MAIN REEF ROAD, PASS PONGWENI, TURN LEFT INTO MAIN REEF R28, TURN INTO CEMETRY RD, LEFT INTO RAILWAY STREET, TURN RIGHT INTO SUTHERLAND, TURN RIGHT INTO THE STATION MAIN TAXI RANK. RETURN BACK THE SAME ROUTE.

DROP OFF IN AZAADVILLE ON FORWARD TRIP AND PICK UP ON RETURN TRIP.

7.1.1.1 SWANNEVILLE (LUSAKA) EXT 2&3 MAIN TAXI RANK (Origin), RANDFONTEIN STATION MAIN TAXI RANK (Destination) - GPWRDMKJBTS0609(1001HF1001G110053955)FORM SWANNEVILLE (LUSAKA) EXT2 & 3 MAIN TAXI RANK, TURN RIGHT INTO THIRD AVE, TURN LEFT INTO FIRST AVE, TURN LEFT INTO MAIN FEEF RD R41, PROCEED AND TURN LEFT INTO MALGHUM RD, PASS RANDFONTEIN POLICE STATION INTO SUTHERLAND AVE, TURN RIGHT INTO STATION RD INTO MAIN RANK

RETURN ROUTE: FROM THE STATION MAIN RANK TURN LEFT INTPO STATION MAIN RD, ENTER RAILWAY STREET, TURN RIGHT INTO 9TH STREET TURN LEFT INTO MAIN REEF RD R28, TURN RIGHT INTO MAIN REEF RD R41, TURN RIGHT INTO FIRST AVE, TURN RIGHT INTO THIRD AVE AND ENTER THE MAIN RANK

FROM MALGHUM RD DROP OFF ONLY ALONG THE RD ON THE FOWARD TRI, BACK TRIPS PICK-UPS ONLY AS FROM R41


- 7.1.1.1 SWANEVILLE (LUSAKA) TEMPORARY ALLOCATED TAXI RANK AT THE BEGINNING OF SAN PIPER STREET (Origin), BARAGWANATH MAIN TAXI RANK (JOHANNESBURG) (Destination) -GPWRDMKJBTS0606(1001HF1001GE10053952)DEPART FROM SWANNEVILLE (LUSAKA) TEMPORARY ALLOCATED TAXI RANK AT THE BEGINNING OF SAN PIPER STREET, PROCEED AND TURN RIGHT INTO MAIN REEF ROAD, PRCEED AND TURN LEFT INTO IMPALA ROAD RIGHT THROUGH UP TO PROTEA GLEN, TURN LEFT INTO BOULEVARD ROAD, PROCEED TO MDLALOSE ROAD, TURN RIGHT INTO INDABA DRIVE, TURN LEFT INTO M68, PROCEED RIGHT THROUGH UP TO BARAGWANATH HOSPTAL MAIN TAXI RANK. RETURN USING SAME ROUTE DURING THE TRIPS TO BARAGWANATH HOSPITAL MAIN TAXI RANK THERE IS ONLY OFFLOADING AND PICK-UPS ON RETURN TRIPS ONLY.
- 7.1.1.1 LERATONG HOSPITAL MAIN TAXI RANK (Origin), LENASIA STATION MAIN TAXI RANK (Destination) -GPWRDMKJBTS0607(1001FB1001HJ10053953)DEPART FROM LERATONG MAIN TAXI RANK, TURN RIGHT INTO ADCOCK ROAD, ENTER INTO IMPALA ROAD,PROCEED INTO R558, PASS GREEN VILLAGE AND PROTEA GLEN T-JUCTION, TURN LEFT INTO R559, CROSS POTCH ROAD. TURN LEFT INTO R558 TO LENZ/SYFERFONTEIN. PROCEED ON R558 LENS ROAD, CROSS OVER RAIL LINE AND TURN RIGHT INTO LENASIA DRIVE - INTO THE LENASIA STATION MAIN RANK ON THE LEFT. VARIOUS PICK-UPS AND DROP-OFFS ALONG THE ROAD TO AND FROM
- 7.1.1.1 SWANEVILLE (LUSAKA) TEMPORARY ALLOCATED TAXI RANK AT THE BEGINNING OF SAN PIPER STREET (Origin), JOHANNESBURG PARK CITY MAIN TAXI RANK (Destination) -GPWRDMKJBTS0604(1001HF1001KS10053950)DEPART FROM SWANEVILLE(LUSAKA) TEMPORARY ALLOCATED TAXI RANK AT THE BEGINNING OF SAN PIPER STREET,PROCEED AND TURN RIGHT INTO GEBA STREET, PROCEED AND TURN RIGHT INTO MAIN REEF ROAD RIGHT THROUGH TO JHB, PROCEED INTO MARKET STREET AND TURN LEFT INTO SAUER STREET, TURN RIGHT INTO BREE STREET AND TURN LEFT INTO RISSIK, TURN RIGHT INTO DE VILLIERS AND LEFT INTO WANDERES, TURN LEFT INTO THE PARK CITY MAIN TAXI RANK

RETURN TRIP :

FROM JHB PARK CITY MAIN TAXI RANK, TURN RIGHT INTO WANDERERS STREET, TURN RIGHT INTO DE VILIERS, TURN RIGHT INTO RISSIK STREET, PROCEED AND TURN LEFT INTO WOLMARANS STREET, PROCEED AND TURN RIGHT INTO M1 SOUTH, PROCEED AND TURN RIGHT INTO M2 WEST, PROCEED AND TURN LEFT INTO MAIN REEF ROAD STRAIGHT RIGHT THROUGH UNTILL YOU TURN LEFT INTO GEBA STREET, TURN LEFT INTO SAN PIPER STREET,PROCEED TO SWANEVILLE (LUSAKA) TEMPORARY ALLOCATED TAXI RANK AT THE BEGINNING OF SAN PIPER STREET.

CONTINUES ON PAGE 642 - PART 6

This gazette is also available free online at www.gpwonline.co.za



DURING THE TRIPS, BOTH TO AND FROM THERE ARE DROP OFFS AND PICK-UPS, UP-TO HIGHGATE AND AFTER HIGHGATE ON RETURN TRIPS.

- 7.1.1.1 LERATONG HOSPITAL MAIN TAXI RANK (Origin), BARAGWANATH MAIN TAXI RANK (JOHANNESBURG) (Destination) - GPWRDMKJBTS0605(1001FB1001GE10053951)DEPART FROM LERATONG HOSPITAL MAIN TAXI RANK, TURN RIGHT INTO ADCOCK ROAD, PROCEED INTO IMPALA ROAD RIGHT THROUGH UP TO PROTEA GLEN, TURN LEFT BOULEVARD ROAD, PROCEED TO MDLALOSE ROAD, TURN RIGHT INTO NDABA STREET, TURN LEFT INTO M68, PROCEED RIGHT THROUGH UP TO BARAGWANATH HOSPTAL MAIN TAXI RANK. RETURN USING SAME ROUTE DURING THE TRIPS TO BARAGWANATH HOSPITAL MAIN TAXI RANK THERE IS ONLY OFFLOADING AND PICK-UPS ON RETURN TRIPS ONLY.
- 7.1.1.1 KRUGERSDORP STATION MAIN TAXI RANK (Origin), JOHANNESBURG PARK CENTRAL TAXI RANK/JACK MINCER (Destination) - GPWRDMKJBTS0602(1000CE1001KS10053948)DEPART FROM KRUGERSDORP STATION MAIN TAXI RANK,TURN RIGHT INTO MARKET STREET, PROCEED AND TURN RIGHT INTO LUIPARD STREET, PROCEED INTO MAIN ROAD, PROCEED AND PASS LUIPARDSVLEI STATION, PROCEED AND TURN RIGHT INTO ONDERKKERS ROAD, PROCEED RIGHT UP TO BRAAMFONTEIN, PROCEED INTO SMITH STREET, TURN RIGHT INTO HARRISON, TURN LEFT INTO DEVILLIERS, TURN LEFT INTO WONDERES AND LEFT INTO JHB PARK CITY MAIN TAXI RANK. BACK THE SAME ROUTE

DURING THE TRIPS, BOTH TO AND FROM THERE ARE DROP OFFS AND PICK-UPS, UP-TO AND AFTER HENDRIEK POTGIETER.

7.1.1.1 SWANNEVILLE (LUSAKA) EXT 2&3 MAIN TAXI RANK (Origin), JOHANNESBURG PARK CITY MAIN TAXI RANK (Destination) - GPWRDMKJBTS0603(1001HF1001KS10053949)DEPART FROM SWANNEVILLE (LUSAKA) EXT 2 AND 3, TURN RIGHT INTO THIRD AVENUE, PROCEED AND TURN LEFT INTO FIRST AVENUE, PROCEED AND TURN RIGHT INTO MAIN REEF ROAD RIGHT THROUGH TO JHB, PROCEED INTO MARKET STREET AND TURN LEFT INTO SOUR STREET, TURN RIGHT INTO BREE STREET AND TURN LEFT INTO RISSIK AND LEFT INTO WANDERES, TURN LEFT INTO THE PARK CITY MAIN TAXI RANK

RETURN TRIP :

FROM JHB PARK CITY MAIN TAXI RANK, TURN RIGHT INTO WANDERERS STREET, TURN RIGHT INTO DE VILIERS, TURN RIGHT INTO RISSIK STREET, PROCEED AND TURN LEFT INTO WOLMARANS STREET, PROCEED AND TURN RIGHT INTO M1 SOUTH, PROCEED AND TURN RIGHT INTO M2 WEST, PROCEED AND TURN LEFT INTO MAIN REEF ROAD STRAIGHT RIGHT THROUGH UNTILL YOU TURN LEFT INTO FIRST AVENUE, TURN RIGHT INTO THIRD AVENUE, TURN LEFT INTO THE SWANNEVILLE (LUSAKA) MAIN TAXI RANK EXT 2 AND 3

DURING THE TRIPS, BOTH TO AND FROM THERE ARE DROP OFFS AND PICK-UPS, UP-TO AND AFTER HIGH GATE SHOPPNG CENTER.

1) AOGPGP0122065 9	2) E MOREMI 5002025920084	, , ,	OUTHDALE, JHB, 2135 KAGISO JHB ORT SERVICES
4) not available	New OL	5) 1 x 14 (Seating)	GPGWR297(NEW APPLICATIONS)
6)		Gazette Number:	(05 Jul 2017)

- 7.1.) Proposed List of Routes
- 7.1.1.) Minibus taxi-type service

7.1.1.1. TSEPISONG LOCATION EXT 1 MAIN TAXI RANK (Origin), LENASIA MAIN TAXI RANK (Destination) -GPWRDMKJBTS0617(1001HI1001HJ00053964)FROM TSEPISONG LOCATION EXT 1 MAIN TAXI RANK, PROCEED TO EXT 2 MAIN RANK PICK UP POINT, ENTER INTO IMPALA ROAD,PROCEED INTO R558, PASS GREEN VILLAGE AND PROTEA GLEN T-JUCTION, TURN LEFT INTO R559, CROSS POTCH ROAD. TURN LEFT INTO R558 TO LENZ/SYFERFONTEIN. PROCEED ON R558 LENS ROAD, CROSS OVER RAIL LINE AND TURN RIGHT INTO LENASIA DRIVE - INTO THE LENASIA STATION MAIN RANK ON THE LEFT. RETURN BACK THE SAME ROUTE

VARIOUS PICK-UPS AND DROP-OFFS ALONG THE ROAD TO AND FROM

7.1.1.2. TSEPISONG LOCATION EXT 1 MAIN TAXI RANK (Origin), BARAGWANATH MAIN TAXI RANK (JOHANNESBURG) (Destination) - GPWRDMKJBTS0615(1001HI1001GE00053962)FROM TSEPISONG LOCATION EXT 1 MAIN TAXI

RANK, PROCEED TO EXT 2 MAIN RANK PICK UP POINT, PROCEED INTO IMPALA ROAD RIGHT THROUGH UP TO PROTEA GLEN, TURN LEFT INTO BOULEVARD ROAD, PROCEED TO MDLALOSE ROAD, TURN RIGHT INTO NDABA STREET, TURN LEFT INTO M68, PROCEED RIGHT THROUGH UP TO BARAGWANATH HOSPTAL MAIN TAXI RANK. RETURN USING SAME ROUTE DURING THE TRIPS TO BARAGWANATH HOSPITAL MAIN TAXI RANK THERE IS ONLY OFFLOADING AND PICK-UPS ON RETURN TRIPS ONLY.

7.1.1.3. TSEPISONG LOCATION EXT 1 MAIN TAXI RANK (Origin), JOHANNESBURG (FRAZER STREET) TEMPORARY ALLOCATED STREET (Destination) - GPWRDMKJBTS0616(1001HI1001RY00053963)FROM TSIPISONG LOCATION EXT 1 MAIN TAXI RANK, PROCEED TO EXT 2 MAIN RANK PICK UP POINT, PROCEED AND TURN LEFT INTO TO IMPALA RD, TURN RIGHT INTO MAIN REEF RD, PROCEED PASS ROODEPOORT, PASS ROBERTSVILLE, PASS STORMHILL, PASS HIGH GATE SHOPPING CENTER, PROCEED WITH R41 PASS CRISIS, PAS FORDSBURG, PROCEDD PASS JHB CENTRAL POLICE STATION INTO MARKET STREET, TURN LEFT INTO SOUR STREET, PROCEED AND TURN RIGHT INTO BREE STREET, TURN RIGHT INTO FRAZER STREET, ENTER TEMPORARY ALLOCATED TAXI RANK.

RETURN TRIP, TURN RIGHT INTO JEPPE, TURN RIGHT INTO SAUER STREET, STRAIGHT ALONG QUEEN ELIZABERTH BRIDGE, PROCEED AND TURN LEFT INTO WOLMARANS STREET, PROCEED AND TURN RIGHT INTO MI SOUTH, TURN RIGHT INTO M2 WEST ROODEPORT, PROCEED INTO MAIN REEF ROAD. TURN LEFT INTO IMPALA AND RIGHT INTO TSEPISONG LOCATION EXT 2 PICK UP POINT AND PROCEED TO EXT 1 MAIN TAXI RANK.

ON BACKWARD TRIP PICK UP FROM HIGHGATE, FORWARD TRIP ONLY OFFLOAD FROM HIGHGATE TO JHB

7.1.1.4. SWANEVILLE (LUSAKA) TEMPORARY ALLOCATED TAXI RANK AT THE BEGINNING OF SAN PIPER STREET (Origin), ROODEPOORT AT LAPIES TEMPORARY TAXI RANK IN VAN WYK STREET (Destination) -GPWRDMKJBTS0613(1001HF1001HI10053959)FROM SWANNEVILLE TEMPORARY ALLOCATED TAXI RANK AT THE BEGINNING OF SAN PIPER STREET, PROCEED AND TURN RIGHT INTO GEBA STREET, PASS EXT 12 TURN RIGHT INTO MAIN REEF RD R41, PASS WITPOORTJIE INTO ROODEPOORT, TURN LEFT INTO DURBAN DEEP CROSSING INTO GUSTAV RD, TURN LEFT INTO GOUD, JOIN HADEL STREET, TURN RIGHT INTO PRESIDENT SQUARE STREET, JOIN VAN WYK, ENTER TEMPORARY RANK AT CONER VAN WYK AND GOVERNMENT STREETS,

RETURN,

FROM ROODEPOORT AT LAPIES TEMPORARY TAXI RAXI RANK IN VAN WYK STREET TURN RIGHT INTO GOV STREET, TURN RIGHT INTO MARE STREET, TURN LEFT INTO GUSTAV, TURN RIGHT INTO MAIN REEF RD R41, PROCEED ALONG R41, TURN LEFT INTO GEBA STREET, TURN LEFT INTO SAN PIPER AND ENTER SWANNEVILLE TEMPORARY ALLOCATED TAXI RANK AT THE BEGINNING OF SAN PIPER STREET

PICK UPS AND DROP OFFS ON BOTH FORWARD AND RETURN TRIPS ALONG THE ROUTE

7.1.1.5. SWANNEVILLE (LUSAKA) EXT 2&3 MAIN TAXI RANK (Origin), KRUGERSDORP (PRETORIUS STREET) TAXI RANK (Destination) - GPWRDMKJBTS0614(1001HF1000CE00053960)FROM RIETVLEI EXT 1 VIA EXT 2 & 3, TURN RIGHT INTO MAIN REEF ROAD, LEFT INTO K13 TO KRUGERSDORP, PRETORIUS STREET TAXI RANK. SAME IN RETURN

CANCELLED REFER TO ROUTE WRDM0152

7.1.1.6. SWANEVILLE (LUSAKA) TEMPORARY ALLOCATED TAXI RANK AT THE BEGINNING OF SAN PIPER STREET (Origin), LERATONG HOSPITAL MAIN TAXI RANK (Destination) -GPWRDMKJBTS0611(1001HF1001FB00053957)FROM SWANEVILLE (LUSAKA) TEMPORARY ALLOCATED TAXI RANKB AT THE BEGINNING OF SAN PIPER STREET , ENTER SAN PIPER, PASS EXT 12, TURN RIGHT GEBA STREET, TURN RIGHT INTO MAIN REEF RD R41, TURN LEFT INTO ADCOCK, TURN LEFT INTO THE LERATONG HOSPITAL MAIN TAXI RANK

FROM, TURN RIGHT INTO ADCOCK, TURN RIGHT INTO MAIN REEF RD R41, TURN LEFT INTO GEBA TREET, TURN LEFT INTO SAN PIPER AND ENTER THE SWANNEVILLVE (LUSAKA) TEMPORARY ALLOCATED MAIN TAXI RANK AT THE BEGINING LEFT ONTO SWANEVILLE ROAD VIA EXTENSION 12, TURN RIGHT INTO MAIN REEF ROAD R41, TURN LEFT INTO IMPALA ROAD RANK ON THE LEFT SIDE SAME IN RETURN.

PICK UP ON FORWARD TRIP AND RETURN TRIP ALONG THE ROUTE

7.1.1.7. SWANNEVILLE (LUSAKA) EXT 2&3 MAIN TAXI RANK (Origin), LERATONG HOSPITAL MAIN TAXI RANK (Destination)

- GPWRDMKJBTS0612(1001HF1001FB00053958)FROM SWANNEVILLE (LUSAKA) MAIN TAXI RANK EXT 2 & 3 , TURN RIGHT INTO 3RD, TURN LEFT INTO 1ST AVE, TURN RIGHT INTO R41 MAIN REEF RD, PASS EXT12, PROCEED TO LERATONG HOSPITAL, TURN LEFT INTO ADCOCK, TURN LEFT INTO LERATONG HOSPITAL MAIN TAXI RANK

RETURN ROUTE,

FROM THE LERATON HOSPITAL MAIN TAXI RANK, TURN RIGHT INTO ADCOCK, TURN RIGHT INTO MAIN REEF R41, PROCEED ALONG R41, TURN LEFT INTO 1ST, TURN RIGHT INTO 3RD AVE AND ENTER ENTER SWANNEVILLE (LUSAKA) MAIN TAXI RANK EXT 2 & 3

FORWARD AND RETURN TRIPS DROP OFFS AND PICK UPS ALONG THE ROUTE

7.1.1.8. SWANNEVILLE (LUSAKA) EXT 2&3 MAIN TAXI RANK (Origin), RANDFONTEIN STATION MAIN TAXI RANK (Destination) - GPWRDMKJBTS0609(1001HF1001G110053955)FORM SWANNEVILLE (LUSAKA) EXT2 & 3 MAIN TAXI RANK, TURN RIGHT INTO THIRD AVE, TURN LEFT INTO FIRST AVE, TURN LEFT INTO MAIN FEEF RD R41, PROCEED AND TURN LEFT INTO MALGHUM RD, PASS RANDFONTEIN POLICE STATION INTO SUTHERLAND AVE, TURN RIGHT INTO STATION RD INTO MAIN RANK

RETURN ROUTE: FROM THE STATION MAIN RANK TURN LEFT INTPO STATION MAIN RD, ENTER RAILWAY STREET, TURN RIGHT INTO 9TH STREET TURN LEFT INTO MAIN REEF RD R28, TURN RIGHT INTO MAIN REEF RD R41, TURN RIGHT INTO FIRST AVE, TURN RIGHT INTO THIRD AVE AND ENTER THE MAIN RANK

FROM MALGHUM RD DROP OFF ONLY ALONG THE RD ON THE FOWARD TRI, BACK TRIPS PICK-UPS ONLY AS FROM R41

7.1.1.9. SWANNEVILLE (LUSAKA) EXT 2&3 MAIN TAXI RANK (Origin), KRUGERSDORP PRETORIA STREET MAIN TAXI RANK (Destination) - GPWRDMKJBTS0610(1001HF1001GA00053956)FROM SWANNEVILLE (LUSAKA) MAIN TAXI RANK EXT 2 & 3, TURN RIGHT INTO FIRST AVENUE, PROCEED TO THE T-JUNCTION AND TURN RIGHT INTO R41, TURN LEFT INTO M13, PROCEED TO R28 AND TURN LEFT, TURN RIGHT INTO MONUMENT STREET, TURN RIGHT INTO KRUGER STREET, TURN LEFT INTO COMMISSIONER STREET, TURN RIGHT INTO FOUNTAIN STREET AND ENTER THE KRUGERSDORP PRETORIA STREET MAIN TAXI RANK.

RETURN TRIP

FROM KRUGERSDORP PRETORIA STREET MAIN TAXI RANK, TURN LEFT INTO PRETOIA STREET, TURN RIGHT INTO PARDEKRAAL AVENUE, PROCEED TO M13, TURN RIGHT INTO MAIN REEF RD R41, TURN LEFT INTO FIRST AVE, TURN RIGHT INTO THIRD AVE LEADING TO THE SWANNEVILLE (LUSAKA) MAIN TAXI RANK EXT 2 AND 3

FORWAD PICK UP ALONG THE ROUTE TO KRUGERSDORP, ON RETURN TRIP START PICK UP FROM M13.

- 7.1.1.1 LERATONG HOSPITAL MAIN TAXI RANK (Origin), LENASIA STATION MAIN TAXI RANK (Destination) -GPWRDMKJBTS0607(1001FB1001HJ10053953)DEPART FROM LERATONG MAIN TAXI RANK, TURN RIGHT INTO ADCOCK ROAD, ENTER INTO IMPALA ROAD,PROCEED INTO R558, PASS GREEN VILLAGE AND PROTEA GLEN T-JUCTION, TURN LEFT INTO R559, CROSS POTCH ROAD. TURN LEFT INTO R558 TO LENZ/SYFERFONTEIN. PROCEED ON R558 LENS ROAD, CROSS OVER RAIL LINE AND TURN RIGHT INTO LENASIA DRIVE - INTO THE LENASIA STATION MAIN RANK ON THE LEFT. VARIOUS PICK-UPS AND DROP-OFFS ALONG THE ROAD TO AND FROM
- 7.1.1.1 SWANEVILLE (LUSAKA) TEMPORARY ALLOCATED TAXI RANK AT THE BEGINNING OF SAN PIPER STREET (Origin), RANDFONTEIN MAIN TAXI RANK (Destination) - GPWRDMKJBTS0608(1001HF1001G510053954)FROM SWANEVILLE MAIN TAXI RANK ROAD PASS EXT 12, ENTER GEBA STREET INTO KAGISO AVENUE, TURN LEFT INTO MAIN REEF ROAD, R41, PROCEED AND TURN RIGHT INTO M13, ALTERNATIVELY STRAIGHT THROUGHT R41 UNTIL YOU ENTER OLD MAIN REEF ROAD, ENTER AZAADVILLE, TURN LEFT INTO TAJ MAHAL, TURN RIGHT INTO AZAADVILE AVE, TURN RIGHT INTO OLD MAIN REEF ROAD, PASS PONGWENI, TURN LEFT INTO MAIN REEF R28, TURN INTO CEMETRY RD, LEFT INTO RAILWAY STREET, TURN RIGHT INTO SUTHERLAND, TURN RIGHT INTO THE STATION MAIN TAXI RANK. RETURN BACK THE SAME ROUTE.

DROP OFF IN AZAADVILLE ON FORWARD TRIP AND PICK UP ON RETURN TRIP.

7.1.1.1 LERATONG HOSPITAL MAIN TAXI RANK (Origin), JOHANNESBURG PARK CITY MAIN TAXI RANK (Destination) -GPWRDMKJBTS0601(1001H91001KS10053947)DEPART FROM LERATONG HOSPITAL MAIN TAXI RANK, TURN RIGHT INTO ADCOCK STREET, PROCEED TO THE INTERCECTION AND TURN LEFT INTO MAIN REEF ROAD, PROCEED PASS ROODEPOORT, PASS ROBERTSVILLE, PASS STORMHILL, PASS HIGH GATE SHOPPING CENTER, PROCEED WITH R41 PASS CRISIS, PAS FORDSBURG, PROCEDD PASS JHB CENTRAL POLICE STATION INTO MARKET STREET, TURN LEFT INTO SOUR STREET, PROCEED AND TURN RIGHT INTO BREE

STREE, PROCEED AND TURN LEFT INTO RISSIK STREET, TURN RIGHT INTO DE VILLIERS STREET, TURN LEFT INTO WANDERES STREET, PROCEED INTO JHB PARK CITY MAIN TAXI RANK.

RETURN TRIP: TURN RIGHT INTO WONDERES STREET, TURN RIGHT INTO DE VILLIERS, TURN RIGHT INTO RISSKIK, PROCEED AND TURN LEFT INTO WOLMARANS STREET, PROCEED AND TURN RIGHT INTO MI SOUTH, TURN RIGHT INTO M2 WEST ROODEPORT, PROCEED INTO MAIN REEF ROAD AND TURN RIGHT INTO ADCOCK STREET AND TURN LEFT INTO LERATONG HOSPITAL MAIN TAXI RANK DURING THE TRIPS, BOTH TO AND FROM THERE ARE DROP OFFS AND LOADS.

7.1.1.1 KRUGERSDORP STATION MAIN TAXI RANK (Origin), JOHANNESBURG PARK CENTRAL TAXI RANK/JACK MINCER (Destination) - GPWRDMKJBTS0602(1000CE1001KS10053948)DEPART FROM KRUGERSDORP STATION MAIN TAXI RANK,TURN RIGHT INTO MARKET STREET, PROCEED AND TURN RIGHT INTO LUIPARD STREET, PROCEED INTO MAIN ROAD, PROCEED AND PASS LUIPARDSVLEI STATION, PROCEED AND TURN RIGHT INTO ONDERKKERS ROAD, PROCEED RIGHT UP TO BRAAMFONTEIN, PROCEED INTO SMITH STREET, TURN RIGHT INTO HARRISON, TURN LEFT INTO DEVILLIERS, TURN LEFT INTO WONDERES AND LEFT INTO JHB PARK CITY MAIN TAXI RANK. BACK THE SAME ROUTE

DURING THE TRIPS, BOTH TO AND FROM THERE ARE DROP OFFS AND PICK-UPS, UP-TO AND AFTER HENDRIEK POTGIETER.

7.1.1.1 SWANNEVILLE (LUSAKA) EXT 2&3 MAIN TAXI RANK (Origin), JOHANNESBURG PARK CITY MAIN TAXI RANK (Destination) - GPWRDMKJBTS0603(1001HF1001KS10053949)DEPART FROM SWANNEVILLE (LUSAKA) EXT 2 AND 3, TURN RIGHT INTO THIRD AVENUE, PROCEED AND TURN LEFT INTO FIRST AVENUE, PROCEED AND TURN RIGHT INTO MAIN REEF ROAD RIGHT THROUGH TO JHB, PROCEED INTO MARKET STREET AND TURN LEFT INTO SOUR STREET, TURN RIGHT INTO BREE STREET AND TURN LEFT INTO RISSIK AND LEFT INTO WANDERES, TURN LEFT INTO THE PARK CITY MAIN TAXI RANK

RETURN TRIP :

FROM JHB PARK CITY MAIN TAXI RANK, TURN RIGHT INTO WANDERERS STREET, TURN RIGHT INTO DE VILIERS, TURN RIGHT INTO RISSIK STREET, PROCEED AND TURN LEFT INTO WOLMARANS STREET, PROCEED AND TURN RIGHT INTO M1 SOUTH, PROCEED AND TURN RIGHT INTO M2 WEST, PROCEED AND TURN LEFT INTO MAIN REEF ROAD STRAIGHT RIGHT THROUGH UNTILL YOU TURN LEFT INTO FIRST AVENUE, TURN RIGHT INTO THIRD AVENUE, TURN LEFT INTO THE SWANNEVILLE (LUSAKA) MAIN TAXI RANK EXT 2 AND 3

DURING THE TRIPS, BOTH TO AND FROM THERE ARE DROP OFFS AND PICK-UPS, UP-TO AND AFTER HIGH GATE SHOPPNG CENTER.

7.1.1.1 SWANEVILLE (LUSAKA) TEMPORARY ALLOCATED TAXI RANK AT THE BEGINNING OF SAN PIPER STREET (Origin), JOHANNESBURG PARK CITY MAIN TAXI RANK (Destination) -GPWRDMKJBTS0604(1001HF1001KS10053950)DEPART FROM SWANEVILLE(LUSAKA) TEMPORARY ALLOCATED TAXI RANK AT THE BEGINNING OF SAN PIPER STREET,PROCEED AND TURN RIGHT INTO GEBA STREET, PROCEED AND TURN RIGHT INTO MAIN REEF ROAD RIGHT THROUGH TO JHB, PROCEED INTO MARKET STREET AND TURN LEFT INTO SAUER STREET, TURN RIGHT INTO BREE STREET AND TURN LEFT INTO RISSIK, TURN RIGHT INTO DE VILLIERS AND LEFT INTO WANDERES, TURN LEFT INTO THE PARK CITY MAIN TAXI RANK

RETURN TRIP :

FROM JHB PARK CITY MAIN TAXI RANK, TURN RIGHT INTO WANDERERS STREET, TURN RIGHT INTO DE VILIERS, TURN RIGHT INTO RISSIK STREET, PROCEED AND TURN LEFT INTO WOLMARANS STREET, PROCEED AND TURN RIGHT INTO M1 SOUTH, PROCEED AND TURN RIGHT INTO M2 WEST, PROCEED AND TURN LEFT INTO MAIN REEF ROAD STRAIGHT RIGHT THROUGH UNTILL YOU TURN LEFT INTO GEBA STREET, TURN LEFT INTO SAN PIPER STREET,PROCEED TO SWANEVILLE (LUSAKA) TEMPORARY ALLOCATED TAXI RANK AT THE BEGINNING OF SAN PIPER STREET.

DURING THE TRIPS, BOTH TO AND FROM THERE ARE DROP OFFS AND PICK-UPS, UP-TO HIGHGATE AND AFTER HIGHGATE ON RETURN TRIPS.

7.1.1.1 LERATONG HOSPITAL MAIN TAXI RANK (Origin), BARAGWANATH MAIN TAXI RANK (JOHANNESBURG) (Destination) - GPWRDMKJBTS0605(1001FB1001GE10053951)DEPART FROM LERATONG HOSPITAL MAIN TAXI RANK, TURN RIGHT INTO ADCOCK ROAD, PROCEED INTO IMPALA ROAD RIGHT THROUGH UP TO PROTEA GLEN, TURN LEFT BOULEVARD ROAD, PROCEED TO MDLALOSE ROAD, TURN RIGHT INTO NDABA STREET, TURN LEFT INTO M68, PROCEED RIGHT THROUGH UP TO BARAGWANATH HOSPTAL MAIN TAXI RANK. RETURN USING SAME ROUTE

DURING THE TRIPS TO BARAGWANATH HOSPITAL MAIN TAXI RANK THERE IS ONLY OFFLOADING AND PICK-UPS ON RETURN TRIPS ONLY.

7.1.1.1 SWANEVILLE (LUSAKA) TEMPORARY ALLOCATED TAXI RANK AT THE BEGINNING OF SAN PIPER STREET (Origin), BARAGWANATH MAIN TAXI RANK (JOHANNESBURG) (Destination) -GPWRDMKJBTS0606(1001HF1001GE10053952)DEPART FROM SWANNEVILLE (LUSAKA) TEMPORARY ALLOCATED TAXI RANK AT THE BEGINNING OF SAN PIPER STREET, PROCEED AND TURN RIGHT INTO MAIN REEF ROAD, PRCEED AND TURN LEFT INTO IMPALA ROAD RIGHT THROUGH UP TO PROTEA GLEN, TURN LEFT INTO BOULEVARD ROAD, PROCEED TO MDLALOSE ROAD, TURN RIGHT INTO INDABA DRIVE, TURN LEFT INTO M68, PROCEED RIGHT THROUGH UP TO BARAGWANATH HOSPTAL MAIN TAXI RANK. RETURN USING SAME ROUTE DURING THE TRIPS TO BARAGWANATH HOSPITAL MAIN TAXI RANK THERE IS ONLY OFFLOADING AND PICK-UPS ON RETURN TRIPS ONLY.

1) AOGPGP0122071 2) W RAMAFALO 7205295536088 3	 11356 UTLWANONG STREET, KAGISO, WEST RAND, 1754 Krugersdorp Zeerust Long Distance Transport Association 	
4) not available New OL	5) 1 x 15 (Seating)	
6)	Gazette Number: GPGWR297(NEW APPLICATIONS) (05 Jul 2017)	
7.4.) Drepended list of Devites		

7.1.) Proposed List of Routes

7.1.1.) Minibus taxi-type service

- 7.1.1.1. KRUGERSDORP STATION MAIN TAXI RANK (Origin), ROODEPOORT MAIN TAXI RANK (Destination) -GPWRDMKRUZELDTA1001(1000CE1001HI10050505)KRUGERSDORP STATION MAIN TAXI RANK, LOAD, TURN RIGHT MARKET STREET, TURN RIGHT AT LUIPAARD STREET, PROCEED STRAIGHT INTO BARRAT ROAD, TURN RIGHT INTO ONTDEKKERS ROAD, PASS WITPOORTJIE STATION. TURN RIGHT AT PROGRESS STREET, ENTER MAIN STREET AND TURN LEFT AT STATION STREET, ENTER ROODEPOORT TAXI RANK , DROP OFF AND LOAD AND BACK THE SAME ROUTE.
- 7.1.1.2. KRUGERSDORP STATION MAIN TAXI RANK (Origin), RANDFONTEIN STATION MAIN TAXI RANK (Destination) -GPWRDM(KRUZELDTA)0903(1000CE1001G110121845)KRUGERSDORP STATION MAIN TAXI RANK, LOAD, PROCEED INTO GEORGE NORTON STREET, TURN LÉFT INTO MILLS STREET, TURN RIGHT INTO R28, TURN RIGHT AT RAILWAY STREET. PROCEED TO RANDFONTEIN STATION MAIN TAXI RANK, DROP OFF AND LOAD. RETURN USING THE SAME ROUTE.

VARIOUS DROP OFFS AND PICK UPS ALONG THE SAME ROUTE

7.1.1.3. KRUGERSDORP STATION MAIN TAXI RANK (Origin), PARK CITY MAIN TAXI RANK (Johannesburg) (Destination) -GPWRDMKRUZELDTA1002(1000CE1000Z710050501)KRUGERSDORP STATION MAIN TAXI RANK, LOAD, PROCEED AND ENTER MARKET STREET, TURN RIGHT INTO LUIPAARD STREET, PROCEED INTO BARRAT ROAD. TURN RIGHT INTO ONTDEKKERS ROAD, PROCEED AND PASS NEWLANDS AT BRIXTON, PROCEED TO SMIT STREET AND TURN RIGHT INTO WANDERERS STREET TAXI RANK, DROP OFF AND LOAD.

RETURN TRIP FROM JHB PARK CITY MAIN TAXI RANK, TURN RIGHT INTO WANDERES STREET, TURN RIGHT INTO DE VILLIERS STREET, TURN RIGHT INTO RISSIK STREET, TURN LEFT INTO WOLMARANS STREET, PROCEED STRAIGHT THROUGH TO ONDEKKERS, TURN LEFT INTO VOORTREKKER STREET, PROCEED AND TURN RIGHT INT MAIN ROAD, PROCEED INTO LUIPARD STREET, TURN LEFT INTO MARKET STREET, PROCEED INTO KRUGERSDORP MAIN TAXI RANK, DROP OFF AND LOAD. PICK-UP POINTS UP TO DE LA REY, ON FORWARD ROUTE. AND DROP OFF AND PICK UP FROM BRIXTON ON RETURN TRIP.

1) AOGPGP0122090 2) MZ BALENI 7505145442084 9 New OI

4) not available

6)

7.1.) Proposed List of Routes

3) 5378/61 EXT 4, WEDELA, WESTRAND, 2499 WEDELA TAXI ASSOCIATION 5) 1 x 15 (Seating) Gazette Number: **GPGWR297(NEW APPLICATIONS)** (05 Jul 2017)

- 7.1.1.) Minibus taxi-type service
- 7.1.1.1. ELANDSRAND GOLD MINE TAXI RANK (Origin), FOCHVILLE MAIN TAXI RANK (Destination) -GPWRDMWETA1913(1001HC1001HD00050429)FROM ELANDSRAND D MINE TAXI RANK, PROCEED AND TURN LEFT INTO BLYVOOR ROAD, PROCEED AND TURN LEFT INTO N12, TURN RIGHT INTO ELANDSFONTEIN/FOCHVILLE ROAD, PROCEED AND TURN RIGHT INTO KOKOSI TOWNSHIP, TURN LEFT INTO BEN SHIBURU STREET, PROCEED INTO KOKOSI TAXI RANK, DROP OFF AND LOAD, RETURN BACK INTO ELANDSFONTEIN/FOCHVILLE ROAD, PROCEED TO ZENEX GARAGE DROP OFF AND LOAD, TURN RIGHT INTO STEYN STREET, TURN LEFT INTO SKOOL STREET, PROCEED INTO FOCHVILLE MAIN TAXI RANK, DROP OFF AND LOAD AND BACK THE SAME ROUTE.
- 7.1.1.2. ELANDSRAND GOLD MINE TAXI RANK (Origin), KHUTSONG EXTENSION 3 MAIN TAXI RANK (NXUMALO STREET) (Destination) - GPWRDMWETA1919(1001HC10000E00050430)FROM ELANDSRAND GOLD MINE MAIN TAXI RANK, LOAD, PROCEED AND TURN LEFT INTO BLYVOOR ROAD, AND TURN RIGHT INTO DEELKRAAL /WELDVERDIEND ROAD, PROCEEED AND TURN LEFT INTO DEELKRAAL MAIN ROAD, DROP - OFF AT DEELKRAAL VILLAGE, PROCEED TO DEELKRAAL MAIN TAXI RANK, DROP OFF AND LOAD, AND RETURN BACK ONTO DEELKRAL/WELVERDIEND ROAD, PROCEED AND TURN RIGHT INTO WELVERDIEND/CARLETONVILLE ROAD AND TURN LEFT INTO SEVENTEENTH AVENUE, TURN RIGHT INTO 15TH AVENUE, TURN LEFT INTO SOMPANNE DRIVE, TURN LEFT INTO NZWANZWA DRIVE, AND PROCEED UP TO EXT 3 TAXI RANK, DROP OFF, PROCEED TO CARLTONVILLE MAIN TAXI RANK, DROP OFF AND LOAD.

RETURN ROUTE, FROM CARLTONVILLE MAIN TAXI RANK, TURN RIGHT INTO OSMIUM STREET, TURN RIGHT INTO KAOLINE STREET, PROCEED AND TURN LEFT INTO DOLLOMITE STREET, TURN RIGHT INTO R501, TURN LEFT INTO BLYVOOR ROAD, PROCEED TO NEW VILLAGE, DROP OFF AND LOAD, PROCEED TO BLYVOOR SPAR DROP OFF AND LOAD, PROCEDD TO ELLANDSRAND MINE, DROP OFF AND LOAD AT MAIN TAXI RANK, PROCEED TO WEDELA ON WEDELA/ELANDSRAND MINE ROAD. ENTER WEDELA AT SECOND AVENUE, TURN RIGHT INTO THIRD AVENUE, TURN LEFT INTO FIRST AVENUE, ENTER THE WEDELA MAIN TAXI RANK

- 7.1.1.3. ELANDSRAND GOLD MINE TAXI RANK (Origin), CARLETONVILLE MAIN TAXI RANK (Destination) -GPWRDMWETA1903(1001HC10000M00050431)FROM ELANDSRAND TAXI RANK, LOAD, PROCEED AND TURN RIGHT INTO BLYVOOR ROAD, DROP OFF AND LOAD AT BLYVOOR SPAR, PROCEED TO NEW VILLAGE, DROP OFF AND LOAD, PROCEED AND PASS BLYVOOR LAERSKOOL AND POST OFFICE, TURN RIGHT INTO R501 TURN LEFT INTO DOLOMITE STREET, TURN RIGHT INTO KAOLIN STREET, TURN LEFT AT OLD OK STORE, TURN RIGHT INTO ONYX DRIVE, PROCEED AND TURN RIGHT INTO CARLTONVILLE MAIN TAXI RANK, DROP OFF AND LOAD AND BACK THE SAME ROUTE.
- 7.1.1.4. WEDELA MAIN TAXI RANK (Origin), CARLETONVILLE MAIN TAXI RANK (Destination) -GPWRDMWETA1902(10000B10000M00050432)FROM WEDELA MAIN TAXI RANK, LOAD PROCEED TO ELANDSRAND, TURN RIGHT INTO BLYVOOR ROAD, DROP OFF AND LOAD, PROCEED PASS BLYVOOR MINES, TURN RIGHT INTO R501 TURN LEFT INTO DOLOMITE STREET, TURN RIGHT INTO KAOLIN STREET, TURN LEFT AT OLD OK STORE, TURN RIGHT INTO ONYX DRIVE, TURN RIGHT INTO CARLTONVILLE MAIN TAXI RANK, DROP OFF AND LOAD AND BACK THE SAME ROUTE
- 7.1.1.5. WEDELA MAIN TAXI RANK (Origin), FOCHVILLE MAIN TAXI RANK (Destination) -GPWRDMWETA1912(10000B1001HD00050433)FROM WEDELA MAIN TAXI RANK, LOAD, PROCEED PASS EXT-3, PROCEED AND TURN LEFT INTO BLYVOOR ROAD, TURN LEFT INTO N12, PROCEED AND TURN RIGHT INTO ELANDSFONTEIN, FOCHVILLE ROAD, PROCEED AND TURN RIGHT INTO KOKOSI TOWNSHIP, TURN LEFT INTO BEN SHIBURU STREET AND PROCEED TO KOKOSI TAXI RANK, DROP OFF, TURN BACK INTO ELANDSFONTEIN AND FOCHVILLE ROAD, PROCEED TO ZENEX GARAGE, DROP OFF AND LOAD, TURN RIGHT INTO STEYN STREET, TURN LEFT INTO SKOOL STREET, PROCEED INTO FOCHVILLE MAIN TAXI RANK, DROP OFF AND LOAD.RETURN THE SAME ROUTE.
- 7.1.1.6. WEDELA MAIN TAXI RANK (Origin), CARLETONVILLE MAIN TAXI RANK (Destination) -GPWRDMWETA1914(10000B10000M00050434)FROM WEDELA MAIN TAXI RANK, LOAD, PROCEED TO SAVUKA MINE, PASS EKHAYELIHLE RESIDENCE, PROCEED AND TURN LEFT INTO R500, DROP OFF AT LESLEY WILLIAMS HOSPITAL, PROCEED INTO ANNAN ROAD, DROP OFF AT 007 SHOPPING COMPLEX, PROCEED TO CARLETON JONES HIGH SCHOOL, PROCEED AND TURN LEFT INTO ONYX DRIVE, TURN LEFT INTO CARLTONVILLE MAIN TAXI RANK, DROP OFF AND LOAD AND BACK THE SAME ROUTE ALSO ALTERNATIVE TO ROUTE: GPWRDMWETA1902
- 7.1.1.7. WEDELA MAIN TAXI RANK (Origin), WESTERN DEEP LEVEL MINE TAXI RANK (Destination) -GPWRDMWETA1904(10000B1001HE00050435)FROM WEDELA MAIN TAXI RANK, LOAD, PROCEED TO WESTERN DEEP LEVELS; MPONENG MINE AND SAVUKA MINE, DROP OFF AND LOAD, PROCEED TO EKHAYELIHLE SETTLEMENT, DROP OFF AND LOAD, PROCEED TO TAUTONA MINE DROP OFF AND LOAD.RETURN THE SAME ROUTE.

1) AOGPGP0122094 2) W RAMAFALO 7205295536088

3) 11356 UTLWANONG STREET, KAGISO, WEST

3

4) not available New OL6)

RAND, 1754 Krugersdorp Zeerust Long Distance Transport Association 5) 1 x 15 (Seating) Gazette Number: GPGWR297(NEW APPLICATIONS) (05 Jul 2017)

7.1.) Proposed List of Routes

- 7.1.1.) Minibus taxi-type service
- 7.1.1.1. KRUGERSDORP STATION MAIN TAXI RANK (Origin), PARK CITY MAIN TAXI RANK (Johannesburg) (Destination) -GPWRDMKRUZELDTA1002(1000CE1000Z710050501)KRUGERSDORP STATION MAIN TAXI RANK, LOAD, PROCEED AND ENTER MARKET STREET, TURN RIGHT INTO LUIPAARD STREET, PROCEED INTO BARRAT ROAD. TURN RIGHT INTO ONTDEKKERS ROAD, PROCEED AND PASS NEWLANDS AT BRIXTON, PROCEED TO SMIT STREET AND TURN RIGHT INTO WANDERERS STREET TAXI RANK, DROP OFF AND LOAD.

RETURN TRIP FROM JHB PARK CITY MAIN TAXI RANK, TURN RIGHT INTO WANDERES STREET, TURN RIGHT INTO DE VILLIERS STREET, TURN RIGHT INTO RISSIK STREET, TURN LEFT INTO WOLMARANS STREET, PROCEED STRAIGHT THROUGH TO ONDEKKERS, TURN LEFT INTO VOORTREKKER STREET, PROCEED AND TURN RIGHT INT MAIN ROAD, PROCEED INTO LUIPARD STREET, TURN LEFT INTO MARKET STREET, PROCEED INTO KRUGERSDORP MAIN TAXI RANK, DROP OFF AND LOAD. PICK-UP POINTS UP TO DE LA REY, ON FORWARD ROUTE. AND DROP OFF AND PICK UP FROM BRIXTON ON RETURN TRIP.

- 7.1.1.2. KRUGERSDORP STATION MAIN TAXI RANK (Origin), ROODEPOORT MAIN TAXI RANK (Destination) -GPWRDMKRUZELDTA1001(1000CE1001HI10050505)KRUGERSDORP STATION MAIN TAXI RANK, LOAD, TURN RIGHT MARKET STREET, TURN RIGHT AT LUIPAARD STREET, PROCEED STRAIGHT INTO BARRAT ROAD, TURN RIGHT INTO ONTDEKKERS ROAD, PASS WITPOORTJIE STATION. TURN RIGHT AT PROGRESS STREET, ENTER MAIN STREET AND TURN LEFT AT STATION STREET, ENTER ROODEPOORT TAXI RANK, DROP OFF AND LOAD AND BACK THE SAME ROUTE.
- 7.1.1.3. KRUGERSDORP STATION MAIN TAXI RANK (Origin), RANDFONTEIN STATION MAIN TAXI RANK (Destination) -GPWRDM(KRUZELDTA)0903(1000CE1001G110121845)KRUGERSDORP STATION MAIN TAXI RANK, LOAD, PROCEED INTO GEORGE NORTON STREET, TURN LEFT INTO MILLS STREET, TURN RIGHT INTO R28, TURN RIGHT AT RAILWAY STREET. PROCEED TO RANDFONTEIN STATION MAIN TAXI RANK, DROP OFF AND LOAD. RETURN USING THE SAME ROUTE.

VARIOUS DROP OFFS AND PICK UPS ALONG THE SAME ROUTE

1)	AOGPGP0122114	2) TSHIAMO SARAH SECHELE	3) 3479 SPRINGB	OK STREET, WEDELA,
	4	7203210672088	CARLTONVILLE	E, 2499 WEDELA TAXI ASSOCIATION
4)	not available	New OL	5) 1 x 15 (Seating)	
6)			Gazette Number:	GPGWR297(NEW APPLICATIONS)
				(05 Jul 2017)

7.1.) Proposed List of Routes

- 7.1.1.) Minibus taxi-type service
- 7.1.1.1. ELANDSRAND GOLD MINE TAXI RANK (Origin), FOCHVILLE MAIN TAXI RANK (Destination) -GPWRDMWETA1913(1001HC1001HD00050429)FROM ELANDSRAND D MINE TAXI RANK, PROCEED AND TURN LEFT INTO BLYVOOR ROAD, PROCEED AND TURN LEFT INTO N12, TURN RIGHT INTO ELANDSFONTEIN/FOCHVILLE ROAD, PROCEED AND TURN RIGHT INTO KOKOSI TOWNSHIP, TURN LEFT INTO BEN SHIBURU STREET, PROCEED INTO KOKOSI TAXI RANK, DROP OFF AND LOAD, RETURN BACK INTO ELANDSFONTEIN/FOCHVILLE ROAD, PROCEED TO ZENEX GARAGE DROP OFF AND LOAD, TURN RIGHT INTO STEYN STREET, TURN LEFT INTO SKOOL STREET, PROCEED INTO FOCHVILLE MAIN TAXI RANK, DROP OFF AND LOAD AND BACK THE SAME ROUTE.
- 7.1.1.2. ELANDSRAND GOLD MINE TAXI RANK (Origin), KHUTSONG EXTENSION 3 MAIN TAXI RANK (NXUMALO STREET) (Destination) GPWRDMWETA1919(1001HC10000E00050430)FROM ELANDSRAND GOLD MINE MAIN TAXI RANK, LOAD, PROCEED AND TURN LEFT INTO BLYVOOR ROAD, AND TURN RIGHT INTO DEELKRAAL //WELDVERDIEND ROAD, PROCEEED AND TURN LEFT INTO DEELKRAAL MAIN ROAD, DROP OFF AT DEELKRAAL VILLAGE, PROCEED TO DEELKRAAL MAIN TAXI RANK, DROP OFF AND LOAD, AND RETURN BACK ONTO DEELKRAL/WELVERDIEND ROAD, PROCEED AND TURN LEFT INTO METURN RIGHT INTO WELVERDIEND/CARLETONVILLE ROAD AND TURN LEFT INTO SEVENTEENTH AVENUE, TURN RIGHT INTO 15TH AVENUE, TURN LEFT INTO SOMPANNE DRIVE, TURN LEFT INTO NZWANZWA DRIVE, AND PROCEED UP TO EXT 3 TAXI RANK, DROP OFF, PROCEED TO CARLTONVILLE MAIN TAXI RANK, DROP OFF AND LOAD.

RETURN ROUTE, FROM CARLTONVILLE MAIN TAXI RANK, TURN RIGHT INTO OSMIUM STREET, TURN RIGHT INTO KAOLINE STREET, PROCEED AND TURN LEFT INTO DOLLOMITE STREET, TURN RIGHT INTO R501, TURN LEFT INTO BLYVOOR ROAD, PROCEED TO NEW VILLAGE, DROP OFF AND LOAD, PROCEED TO BLYVOOR SPAR DROP OFF AND LOAD, PROCEDD TO ELLANDSRAND MINE, DROP OFF AND LOAD AT MAIN TAXI RANK, PROCEED TO WEDELA ON WEDELA/ELANDSRAND MINE ROAD. ENTER WEDELA AT SECOND AVENUE, TURN RIGHT INTO THIRD AVENUE, TURN LEFT INTO FIRST AVENUE, ENTER THE WEDELA MAIN TAXI RANK

- 7.1.1.3. ELANDSRAND GOLD MINE TAXI RANK (Origin), CARLETONVILLE MAIN TAXI RANK (Destination) -GPWRDMWETA1903(1001HC10000M00050431)FROM ELANDSRAND TAXI RANK, LOAD, PROCEED AND TURN RIGHT INTO BLYVOOR ROAD, DROP OFF AND LOAD AT BLYVOOR SPAR, PROCEED TO NEW VILLAGE, DROP OFF AND LOAD, PROCEED AND PASS BLYVOOR LAERSKOOL AND POST OFFICE, TURN RIGHT INTO R501 TURN LEFT INTO DOLOMITE STREET, TURN RIGHT INTO KAOLIN STREET, TURN LEFT AT OLD OK STORE, TURN RIGHT INTO ONYX DRIVE, PROCEED AND TURN RIGHT INTO CARLTONVILLE MAIN TAXI RANK, DROP OFF AND LOAD AND BACK THE SAME ROUTE.
- 7.1.1.4. WEDELA MAIN TAXI RANK (Origin), CARLETONVILLE MAIN TAXI RANK (Destination) -GPWRDMWETA1902(10000B10000M00050432)FROM WEDELA MAIN TAXI RANK, LOAD PROCEED TO ELANDSRAND, TURN RIGHT INTO BLYVOOR ROAD, DROP OFF AND LOAD, PROCEED PASS BLYVOOR MINES, TURN RIGHT INTO R501 TURN LEFT INTO DOLOMITE STREET, TURN RIGHT INTO KAOLIN STREET, TURN LEFT AT OLD OK STORE, TURN RIGHT INTO ONYX DRIVE, TURN RIGHT INTO CARLTONVILLE MAIN TAXI RANK, DROP OFF AND LOAD AND BACK THE SAME ROUTE
- 7.1.1.5. WEDELA MAIN TAXI RANK (Origin), FOCHVILLE MAIN TAXI RANK (Destination) -GPWRDMWETA1912(10000B1001HD00050433)FROM WEDELA MAIN TAXI RANK, LOAD, PROCEED PASS EXT-3, PROCEED AND TURN LEFT INTO BLYVOOR ROAD, TURN LEFT INTO N12, PROCEED AND TURN RIGHT INTO ELANDSFONTEIN, FOCHVILLE ROAD, PROCEED AND TURN RIGHT INTO KOKOSI TOWNSHIP, TURN LEFT INTO BEN SHIBURU STREET AND PROCEED TO KOKOSI TAXI RANK, DROP OFF, TURN BACK INTO ELANDSFONTEIN AND FOCHVILLE ROAD, PROCEED TO ZENEX GARAGE, DROP OFF AND LOAD, TURN RIGHT INTO STEYN STREET, TURN LEFT INTO SKOOL STREET, PROCEED INTO FOCHVILLE MAIN TAXI RANK, DROP OFF AND LOAD.RETURN THE SAME ROUTE.
- 7.1.1.6. WEDELA MAIN TAXI RANK (Origin), CARLETONVILLE MAIN TAXI RANK (Destination) -GPWRDMWETA1914(10000B10000M00050434)FROM WEDELA MAIN TAXI RANK, LOAD, PROCEED TO SAVUKA MINE, PASS EKHAYELIHLE RESIDENCE, PROCEED AND TURN LEFT INTO R500, DROP OFF AT LESLEY WILLIAMS HOSPITAL, PROCEED INTO ANNAN ROAD, DROP OFF AT 007 SHOPPING COMPLEX, PROCEED TO CARLETON JONES HIGH SCHOOL, PROCEED AND TURN LEFT INTO ONYX DRIVE, TURN LEFT INTO CARLTONVILLE MAIN TAXI RANK, DROP OFF AND LOAD AND BACK THE SAME ROUTE ALSO ALTERNATIVE TO ROUTE: GPWRDMWETA1902
- 7.1.1.7. WEDELA MAIN TAXI RANK (Origin), WESTERN DEEP LEVEL MINE TAXI RANK (Destination) -GPWRDMWETA1904(10000B1001HE00050435)FROM WEDELA MAIN TAXI RANK, LOAD, PROCEED TO WESTERN DEEP LEVELS; MPONENG MINE AND SAVUKA MINE, DROP OFF AND LOAD, PROCEED TO EKHAYELIHLE SETTLEMENT, DROP OFF AND LOAD, PROCEED TO TAUTONA MINE DROP OFF AND LOAD.RETURN THE SAME ROUTE.

1) AOGPGP0122138 2) EM MAZONGOLO 8009256041081 2	3) 3438 MAGADI STREET, BEKKESDAL, WESTONARIA, 1779 GREATER WESTONARIA TRANSPORT SERVICES
4) not available New OL6)	5) 1 x 15 (Seating) Gazette Number: GPGWR297(NEW APPLICATIONS) (05 Jul 2017)

- 7.1.) Proposed List of Routes
- 7.1.1.) Minibus taxi-type service
- 7.1.1.1. BEKKERSDAL MAIN TAXI RANK KHOMO-EA-HLABA (Origin), LEEUDOORN MINE TAXI RANK (Destination) -GPWRDMGWTS0511(1001H51001GY00051613)FROM BEKKERSDAL MAIN TAXI RANK, LOAD, TURN RIGHT INTO KHOMO-EA-HLABA STREET, PROCEED TO R28 ROAD, TURN LEFT INTO R28, THEN TURN RIGHT INTO N12, LEADING TO POTCHEFSTROOM, THEN TURN LEFT INTO A PRIVATE ROAD, DROP OFF AND LOAD, PROCEED PASS GLENHARVIE, THEN TURN RIGHT INTO A PRIVATE ROAD LEADING TO LEEUDORN MINE TAXI RANK DROP OFF AND LOAD AND RETURN THE SAME ROUTE.
- 7.1.1.2. WESTONARIA MAIN TAXI RANK (DAVIES STREET) (Origin), LIBANON MINE TAXI RANK (Destination) -GPWRDMGWTS0514(1000VO1001GZ00051614)FROM WESTONARIA DAVIES STREET TAXI RANK, LOAD, TURN LEFT INTO PRESIDENT STYN STREET, TURN RIGHT INTO BOTHA STREET WHICH JOINS BRIDGES STREET, THEN PROCEED STRAIGHT TO LIBANON MINE TAXI RANK. DROP OFF AND LOAD. AND RETURN THE SAME ROUTE

- 7.1.1.3. BEKKERSDAL MAIN TAXI RANK KHOMO-EA-HLABA (Origin), WESTERN AREAS MINE MAIN TAXI RANK (Destination) - GPWRDMGWTS0538(1000VO1001GV00050401)FROM BEKKERSDAL MAIN TAXI RANK, LOAD, TURN LEFT INTO KHOMO-EA-HLABA STREET, TURN LEFT INTO R28, PROCEED PAST SIMUNYE SETTLEMENT, TURN LEFT INTO N12, THEN TURN RIGHT INTO PRIVATE ROAD LEADING TO WESTERN AREAS MINE TAXI RANK, DROP OFF AND LOAD. AND RETURN THE SAME ROUTE
- 7.1.1.4. WESTONARIA MAIN TAXI RANK (DAVIES STREET) (Origin), ELISBURG MINE TAXI RANK (Destination) -GPWRDMGWTS0509(1000VO1001GW00050402)FROM WESTONARIA DAVIES STREET RANK, LOAD, PROCEED INTO PRESIDENT STREET, PROCEED INTO VAN RIEBEECK STREET, PROCEED INTO NEPTUNUS STREET, THEN TURN RIGHT INTO R28, PROCEED PASS FOUR WAY STOP, DROP OFF AND PICK UP ALONG R28, PROCEED INTO R28 ROAD LEADING TO VEREENIGING, THEN TURN RIGHT INTO A PRIVATE ROAD PASSING HILLSHAVEN, DROP OFF AND PICK UP, THEN PROCEED INTO D1520 ROAD, TURN LEFT INTO A PRIVATE ROAD LEADING TO ELISBURG MINE TAXI RANK. DROP OFF AND LOAD AND RETURN THE SAME ROUTE.
- 7.1.1.5. WESTONARIA MAIN TAXI RANK (DAVIES STREET) (Origin), LENASIA & BARA STATION MAIN TAXI RANK (TRADE ROUTE MALL) (Destination) GPWRDMGWTS0522(1000VO1001H300050403)FROM WESTONARIA DAVIES STREET RANK, LOAD, PROCEED INTO PRESIDENT STREET, PROCEED INTO VAN RIEBEECK STREET, PROCEED INTO NEPUTUNUS STREET, TURN RIGHT INTO R28, THEN LEFT INTO N12, PROCEED TO ZUURBEKOM GARAGE, DROP OFF AND LOAD, PROCEED INTO R558, LEADING TO LENASIA, PROCEED OVER THE RAILWAY CROSSING, PROCEED TO TRADE ROUTE MALL MAIN RANK, DROP OFF BACK, RETURN BACK TO N12 LEADING TO JOHANNESBURG, THEN TURN LEFT INTO OLD POTCHEFSTROOM ROAD, PROCEED TO PROTEA GARDEN MALL, DROP OFF, PROCEED TO MOROKA POLICE STATION, DROP OFF ALONG THE ROAD, PROCEED TO PINVILLE, DROP OFF ALONG THE ROAD , PROCEED TO BARAGWANATH TAXI RANK, DROP OFF AND LOAD. AND RETURN THE SAME ROUTE
- 7.1.1.6. WESTONARIA MAIN TAXI RANK (DAVIES STREET) (Origin), KLOOF MINE TAXI RANK (Destination) -GPWRDMGWTS0510(1000VO1001GX00050404)FROM WESTONARIA DAVIES STREET TAXI RANK, LOAD, TURN LEFT INTO PRESIDENT STYN STREET, TURN RIGHT INTO VAN RIEBEECK STREET, TURN RIGHT INTO JAN BLIGNAUT STREET, THEN TURN RIGHT INTO N12 LEADING TO POTCHEFSTROOM, THEN TURN LEFT INTO A PRIVATE ROAD, DROP OFF AND PICK UP, TURN LEFT INTO BURNSKLOOF DRIVE, DROP OFF NEXT TO TOTAL GARAGE, PROCEED AND TURN LEFT INTO WATERKLOOF STREET, PROCEED PASS FOURWAY STOP, TURN RIGHT INTO BLOMSKLOOF DRIVE, PROCEED AND DROP OFF AND PICK UP AT SPAR, PROCEED AND TURN RIGHT INTO DE VILLIERSKLOOF STREET, DROP OFF, PROCEED AND TURN LEFT INTO BOROP OFF, TURN BACK AT PINE STREET AND RETURN ALONG PROTEA AVENUE, TURN LEFT INTO GLENHARVIE ROAD, PROCEED PASS KLOOF MINE MAIN OFFICES, PROCEED AND TURN LEFT INTO KLOOF OLD POST OFFICES, PROCEED AND TURN RIGHT INTO THE MINE MAIN GATE, PROCEED INTO THE MINE TAXI RANK, DROP OFF AND LOAD.RETURN THE SAME ROUTE
- 7.1.1.7. WESTONARIA MAIN TAXI RANK (EDWARD STREET) (Origin), COOKE 3 MINE TAXI RANK (Destination) -GPWRDMGWTS0527(1001GU1001HB10050405)FROM WESTONARIA EDWARD STREET MAIN TAXI RANK, LOAD, TURN RIGHT FORBES STREET, PROCEED AND TURN LEFT INTO VAN REEBIEK STREET, TURN LEFT INTO NEPTUNUS STREET, TURN RIGHT INTO R28, TURN LEFT INTO N12, PROCEED PASS SIMUNYE EXT 4, TURN LEFT INTO COOK SECTION PRIVATE RD, PROCEED ACROSS RAILWAY LINE, PROCEED AND ENTER COOK 3 MINE TAXI RANK, DROP OFF AND LOAD. RETURN THE SAME ROUTE
- 7.1.1.8. WESTONARIA MAIN TAXI RANK (DAVIES STREET) (Origin), VENTERSPOST AND TOWNSHIP PICK UP POINT NEXT TO POST OFFICE (Destination) - GPWRDMGWTS0520(1001GU1001H100050406)FROM WESTONARIA FORBES RANK, LOAD, TURN LEFT INTO FORBES STREET, THEN LEFT INTO CONDRINGTON STREET, THEN RIGHT OVER THE RAILWAY CROSSING, PROCEED AND TURN LEFT INTO VANDERBIJL STREET, PROCEED STRAIGHT TO VENTERPOST MINE, DROP OFF AND LOAD, THEN PROCEED TO VENTERPOST TOWNSHIP, DROP OFF AND LOAD. AND RETURN THE SAME ROUTE.
- 7.1.1.9. WESTONARIA MAIN TAXI RANK (DAVIES STREET) (Origin), RANDFONTEIN STATION MAIN TAXI RANK (Destination) - GPWRDMGWTS0526(1001GT1001G110050407)FROM FORBES STREET TAXI RANK, LOAD, PROCEED INTO FORBES STREET, PROCEED INTO BOTHA STREET, PROCEED UP TO EDWARDS STREET, TURN RIGHT INTO R28, PROCEED TO PEZVALLEY ROAD, DROP OFF, PROCEED TO SEGAETSHO ROAD DROP OFF, PROCEED TO NGQONYELA STREET, DROP OFF, PROCEED TO FOUR-WAY STOP, DROP OFF, PROCEED TO MAIN REEF ROAD IN RANDFONTEIN, TURN LEFT INTO TWEEDE STREET, TURN RIGHT INTO VILLAGE STREET, DROP OFF, PROCEED TO SUTHERLAND STREET, TURN LEFT INTO RANDFONTEIN STATION TAXI

RANK, DROP OFF AND LOAD AND RETURN THE SAME ROUTE.

- 7.1.1.1 WESTONARIA MAIN TAXI RANK (DAVIES STREET) (Origin), CARLETONVILLE MAIN TAXI RANK (Destination) -GPWRDMGWTS0528(1000VO10000M10051617)FROM DAVIES STREET TAXI RANK, LOAD, PROCEED INTO ALLEN STREET, TURN RIGHT INTO BOTHA STREET, TURN LEFT INTO LIBANON GOLD MINE PRIVATE ROAD, THEN TURN RIGHT INTO N12 (JOHANNESBURG-POTCHEFSTROOM ROAD), THEN TURN RIGHT INTO R501, PROCEED PASS COROBRICK, DROP OFF, PROCEED TO EAST-DRIEFONTEIN ROAD, DROP OFF, PROCEED TO WEST-DRIEFONTEIN ROAD, DROP OFF, PROCEED TO FOUR WAY STOP, TURN INTO AGNEW STREET, PROCEED OVER RAILWAY LINE INTO AGATE STREET,PROCEED PASS ANNAN ROAD, THEN TURN INTO ONYX AVENUE, THEN TURN LEFT INTO CARLETONVILLE TAXI RANK, DROP OFF AND LOAD. AND BACK SAME ROUTE.
- 7.1.1.1 BEKKERSDAL MAIN TAXI RANK KHOMO-EA-HLABA (Origin), LIBANON MINE TAXI RANK (Destination) -GPWRDMGWTS0513(1001H51001GZ00050376)FROM BEKEKRSDAL MAIN RANK, LOAD, TURN LEFT INTO KHOMO-EA-HLABA STREET, PROCEED TO R28 ROAD,TURN LEFT INTO R28, TURN RIGHT INTO VANDERBIJL STREET, TURN LEFT AND PROCEED OVER THE RAIL-WAY CROSSING,THEN TURN RIGHT AND LEFT THEN PROCEED STRAIGHT AND TURN RIGHT INTO BRIDGES STREET, PROCEED STRAIGHT TO LIBANON MINE TAXI RANK, DROP OFF AND LOAD RETURN USING SAME ROUTE BACK TO BEKKERSDAL
- 7.1.1.1 BEKKERSDAL MAIN TAXI RANK KHOMO-EA-HLABA (Origin), POORTJIE MAIN TAXI RANK (Destination) -GWRDMGWTS0539(1001H51001H000050377)FROM BEKKERSDAL KHOMO-EA-HLABA TAXI RANK, LOAD, TURN LEFT INTO KHOMO-EA-HLABA STREET, PROCEED AND TURN LEFT INTO R28, PROCEED PASS FOURWAY STOP (JHB-POTCH), PROCEED ON R28 AND ENTER POORTJIE MAIN TAXI RANK, DROP OFF AND LOAD AND BACK USING SAME ROUTE TO BEKKERSDAL VIA WESTONARIA
- 7.1.1.1 BEKKERSDAL MAIN TAXI RANK KHOMO-EA-HLABA (Origin), KLOOF MINE TAXI RANK (Destination) -GPWRDMGWTS0519(1001H51001GX00050378)FROM BEKKERSDAL MAIN RANK INTO KHOMO-EA-HLABA STREET, LOAD, TURN LEFT INTO R28, PROCEED PAST SIMUNYE SETTLEMENT INTO FOURWAY STOP, THEN TURN RIGHT INTO N12, PROCEED TILL PROTEA, DROP OFF AND LOAD ALONG THE ROAD, PROCEED TILL LIBANON PRIVATE ROAD, DROP OFF AND PICK UP ALONG THE ROAD, PROCEED AND TURN LEFT INTO GLENHARVIE PRIVATE ROAD, PROCEED AND TURN LEFT INTO BARNSKLOOF DRIVE, DROP OFF AND PICK UP NEXT TO TOTAL GARAGE, PROCEED AND TURN LEFT INTO BARNSKLOOF DRIVE, DROP OFF AND PICK UP NEXT TO TOTAL GARAGE, PROCEED AND DROP OFF ALONG THE ROAD TILL STOP SIGN, THEN TURN LEFT INTO WATERSKLOOF STREET, PROCEED PASSING FOUR-WAY STOP, TURN RIGHT INTO BLOMSKLOOF STREET, DROP OFF AND PICK UP AT SPAR, PROCEED AND TURN RIGHT INTO DEVILLIERS KLOOF STREET, DROP OFF AND PICK UP AT SPAR, PROCEED AND TURN LEFT INTO GLENHARVIE/KLOOF PRIVATE ROAD, PROCEED PASS KLOOF MINE OFFICES, DROP OFF AND PICK UP ALONG THE ROAD, PROCEED AND DROP OFF/PICK UP TILL PINE STREET AND RETURN THE SAME ROUTE, TURN LEFT INTO GLENHARVIE/KLOOF PRIVATE ROAD, PROCEED PASS KLOOF MINE OFFICES, DROP OFF AND PICK UP ALONG THE ROAD, PROCEED TO THREE WAY STOP AND TURN LEFT INTO KLOOF MINE TAXI RANK, DROP OFF AND LOAD AND BACK THE SAME ROUTE.
- 7.1.1.1 BEKKERSDAL MAIN TAXI RANK KHOMO-EA-HLABA (Origin), ELISBURG MINE TAXI RANK (Destination) -GPWRDMGWTS0518(1000141001GW00050379)FROM BEKKERSDAL MAIN RANK INTO KHOMO-EA-HLABA STREET, LOAD; PROCEED TO R28 ROAD, TURN LEFT INTO R28, THEN PROCEED STRAIGHT AND CROSS THE FOUR WAY STOP, DROP OFF AND PICK UP, THEN TURN RIGHT INTO A ROAD WHICH PASSES HILLSHAVEN, THEN TURN LEFT INTO A ROAD LEADING TOWARD THE MINE AND TURN LEFT INTO A PRIVATE MINE ROAD LEADING TO ELISBURG MINE RANK AND RETURN THE SAME ROUTE
- 7.1.1.1 BEKKERSDAL MAIN TAXI RANK KHOMO-EA-HLABA (Origin), POORTJIE MAIN TAXI RANK (Destination) -GPWRDMGWTS0516(1000141001H000050380)FROM BEKKERSDAL MAIN RANK KHOMO-EA-HLABA STREET, LOAD, TURN LEFT INTO R28, PROCEED PAST SIMUNYE SETTLEMENT, PROCEED PASS FOUR WAY STOP, PROCEED ALONG R28 TO ENGEN GARAGE, DROP OFF AND PICK UP, THEN PROCEED STRAIGHT ALONG A ROAD LEADING TO VEREENIGING THEN TURN LEFT INTO A ROAD LEADING TO POORTJIE TAXI RANK, DROP OFF AND LOAD AND RETURN THE SAME ROUTE.
- 7.1.1.1 WESTONARIA MAIN TAXI RANK (DAVIES STREET) (Origin), WESTERN AREAS MINE MAIN TAXI RANK (Destination) - GPWRDMGWTS0508(1000141001GV00050381)FROM WESTONARIA DAVIES STREET RANK, LOAD, PROCEED INTO PRESIDENT STREET, PROCEED INTO VAN RIEBECK STREET, PROCEED INTO NEPTUNUS STREET, THEN TURN RIGHT INTO R28, PROCEED AND TURN LEFT INTO N12, THEN TURN RIGHT INTO A PRIVATE ROAD LEADING STRAIGHT TO WESTERN AREAS MINE TAXI RANK, DROP OFF AND LOAD AND RETURN THE SAME ROUTE.
- 7.1.1.1 BEKKERSDAL MAIN TAXI RANK KHOMO-EA-HLABA (Origin), LEEUDOORN MINE TAXI RANK (Destination) -

GPWRDMGWTS0533(1000141001GY00050382)FROM BEKKERSDAL MAIN RANK, LOAD, TURN LEFT INTO KHOMO-EA-HLABA STREET, PROCEED AND TURN LEFT INTO R28, THEN TURN RIGHT INTO N12, TURN LEFT INTO PRIVATE ROAD PASSING GLENHARVIE, THEN TURN RIGHT INTO LEEUDORN MINE TAXI RANK, DROP OFF AND LOAD.

AND RETURN SAME ROUTE

- 7.1.1.1 BEKKERSDAL MAIN TAXI RANK KHOMO-EA-HLABA (Origin), LIBANON MINE TAXI RANK (Destination) -GPWRDMGWTS0534(1000141001GZ00050383)FROM BEKEKRSDAL MAIN RANK, LOAD, TURN LEFT INTO KHOMO-EA-HLABA STREET, PROCEED AND TURN LEFT INTO R28, TURN RIGHT INTO VANDERBIJL STREET, TURN LEFT AND PROCEED OVER RAILWAY LINE, TURN RIGHT INTO BRIDGES STREET, THEN PROCEED STRAIGHT TO LIBANON MINE TAXI RANK, DROP OFF AND LOAD RETURN USING SAME ROUTE BACK TO BEKKERSDAL
- 7.1.1.1 BEKKERSDAL MAIN TAXI RANK KHOMO-EA-HLABA (Origin), KLOOF MINE TAXI RANK (Destination) -GWRDMGWTS0536(1000141001GX00050384)FROM BEKKERSDAL MAIN RANK, LOAD, TURN LEFT INTO KHOMO-EA-HLABA STREET, PROCEED AND TURN LEFT INTO R28, TURN RIGHT INTO N12, THEN TURN LEFT INTO ROAD PASSING GLENHARVIE, THEN TURN LEFT INTO PRIVATE ROAD LEADING STRAIGHT TO KLOOF MINE TAXI RANK, DROP OFF AND LOAD AND RETURN BACK SAME ROUTE
- 7.1.1.2 BEKKERSDAL MAIN TAXI RANK KHOMO-EA-HLABA (Origin), CARLETONVILLE MAIN TAXI RANK (Destination) -GPWRDMGWTS0535(10001410000M10050385)FROM BEKKERSDAL MAIN RANK, LOAD, TURN LEFT INTO KHOMO-EA-HLABA STREET, PROCEED AND TURN LEFT INTO R28, PROCEED TILL FOUR-WAY STOP (JHB-POTCH), TURN RIGHT INTO N12 WEST, PROCEED AND TURN RIGHT INTO R501, PROCEED UNTIL FOUR-WAY STOP, TURN RIGHT INTO ADNEW STREET, PROCEED OVER RAILWAY LINE INTO AGATE STREET, PROCEED ACROSS ANNAN ROAD, PROCEED INTO ONXY AVENUE, THEN TURN LEFT INTO CARLETONVILLE TAXI RANK, DROP OFF AND LOAD AND BACK THE SAME ROUTE
- 7.1.1.2 BEKKERSDAL MAIN TAXI RANK KHOMO-EA-HLABA (Origin), ELISBURG MINE TAXI RANK (Destination) -GPWRDMGWTS0537(1000141001GW00050386)FROM BEKKERSDAL MAIN RANK, LOAD, TURN LEFT INTO KHOMO-EA-HLABA STREET, PROCEED AND TURN LEFT INTO R28,TURN RIGHT INTO N12, PROCEED STRAIGHT UNTIL TURNING RIGHT INTO ROAD PASSING HILLSHAVEN, TURN LEFT INTO ROAD LEADING TO ELISBURG MINE TAXI RANK, DROP OFF AND LOAD AND RETURN BACK TO BEKKERSDAL PASS WESTONARIA
- 7.1.1.2 BEKKERSDAL MAIN TAXI RANK KHOMO-EA-HLABA (Origin), VENTERSPOST AND TOWNSHIP PICK UP POINT NEXT TO POST OFFICE (Destination) - GPWRDMGWTS0532(1000141001H100050387)FROM BEKKERSDAL MAIN RANK, LOAD, TURN LEFT INTO KHOMO-EA-HLABA STREET, PROCEED STRAIGHT AND PASS THE R28, TURN RIGHT INTO A ROAD LEADING TO VENTERSPOST, PROCEED AND DROP OFF AT STOP SIGN, TURN RIGHT INTO VENTERSPOST PRIVATE ROAD, PROCEED AND ENTER VENTERSPOST TOWNSHIP TEMPORARY TAXI RANK NEXT TO POST OFFICE, DROP OFF AND LOAD. RETURN BACK THE SAME ROUTE
- 7.1.1.2 BEKKERSDAL MAIN TAXI RANK KHOMO-EA-HLABA (Origin), LERATON HOSPITAL TAXI RANK (Destination) -GPWRDMGWTS0531(1000141001H910050388)FROM BEKKERSDAL MAIN RANK, LOAD, TURN LEFT INTO KHOMO-EA-HLABA STREET, TURN LEFT INTO PANYA-PANYA STREET, PROCEED TO THE NORTH WEST EXIT, TURN RIGHT INTO THE ROAD BETWEEN R28 & R558, THEN STRAIGHT AND TURN LEFT INTO R559. THEN STRAIGHT AND PASS A FOURWAY STOP, AND LEFT INTO LERATONG HOSPITAL MAIN TAXI RANK, DROP OFF AND LOAD. AND RETURN SAME ROUTE

7.1.1.2 BEKKERSDAL MAIN TAXI RANK KHOMO-EA-HLABA (Origin), COOKE 1, 2,3 & DOORNKOP MINE TAXI RANK (Destination) - GPWRDMGWTS0530(1000141001HA10050389)FROM BEKKERSDAL MAIN RANK, LOAD, TURN LEFT INTO KHOMO-EA-HLABA STREET, TURN LEFT INTO PANYA-PANYA STREET, THEN PROCEED TOWARDS THE NORTH-WEST, EXIT INTO THE ROAD BETWEEN R28 & R559, THEN TURN RIGHT INTO COOKE 2 MINE RANK, DROP OFF AND LOAD, PROCEED TO COOKE 3 MINE RANK, DROP OFF AND LOAD,PROCEED TO COOKE 1 MINE RANK, DROP OFF AND LOAD,RETURN BACK TO R559, PROCEED AND TURN LEFT INTO R558, PROCEED AND RETURN THE SAME ROUTE TO BEKKERSDAL

7.1.1.2 BEKKERSDAL MAIN TAXI RANK KHOMO-EA-HLABA (Origin), LENASIA & BARA MAIN TAXI RANK (STATRADE ROUTE MALL) (Destination) - GPWRDMGWTS0521(1000141001H200050390)FROM BEKKERSDAL MAIN RANK, RIGHT INTO KHOMO-EA-HLABA STREET, LOAD, THEN TURN LEFT INTO R28, THEN TURN LEFT INTO N12 LEADING TO JOHANNESBURG, THEN TURN RIGHT INTO R558 LEADING TO LENASIA, THEN TURN LEFT AND PROCEED OVER THE RAILWAY CROSSING, PROCEED TO MAIN RANK TRADE ROUTE MALL, DROP OFF, THEN 30

This gazette is also available free online at www.gpwonline.co.za

BACK TO N12 LEADING TO JOHANNESBURG, THEN TURN LEFT INTO OLD POTCHEFSTROOM ROAD, STRAIGHT, PASS PROTEA GARDENS MALL, DROP OFF, PROCEED TO MOROKA POLICE STATION, DROP OFF ALONG THE ROAD, PROCEED TO PIMVILLE, DROP OFF, PROCEED TO BARAGWANATH TAXI RANK, DROP OFF AND LOAD AND RETURN THE SAME ROUTE.

- 7.1.1.2 BEKKERSDAL MAIN TAXI RANK KHOMO-EA-HLABA (Origin), WESTERN AREAS MINE MAIN TAXI RANK (Destination) - GPWRDMGWTS0517(1000141001GV00050391)FROM BEKKERSDAL MAIN RANK KHOMO-EA-HLABA STREET, LOAD,TURN LEFT INTO R28 PROCEED, PROCEED PAST SIMUNYE SETTLEMENT, PROCEED TO FOUR WAY STOP, DROP OFF AND LOAD THEN TURN LEFT INTO N12, THEN TURN RIGHT INTO A PRIVATE ROAD LEADING STRAIGHT TO WESTERN AREAS MINE TAXI RANK, DROP OFF AND LOAD AND RETURN THE SAME ROUTE
- 7.1.1.2 BEKKERSDAL MAIN TAXI RANK KHOMO-EA-HLABA (Origin), WESTONARIA MAIN TAXI RANK (EDWARD STREET) (Destination) - GPWRDMGWTS0505(1000141001GU00050392)FROM BEKKERSDAL MAIN TAXI RANK, LOAD, TURN RIGHT INTO KHOMO-EA-HLABA STREET, PROCEED AND TURN LEFT INTO R28, PROCEED AND TURN RIGHT INTO VAN DER BEIJL STREET. DROP OFF AND PICK UP, PROCEED TO GRINAKER, DROP OFF AND PICK UP, THEN TURN LEFT TO RAILWAY CROSSING, THEN TURN RIGHT INTO INDUSTRIAL AREA INTO DARFCALL STREET, PROCEED AND TURN LEFT INTO EDWARD AVENUE, PROCEED AND TURN RIGHT INTO THE WESTONARIA EDWARD STREET TAXI RANK. DROP OFF AND LOAD.

RETURN THE SAM EROUTE

ALTERNATIVELY: FROM R28, DROP OFF AT REAKAGA ROAD, PROCEED AND TURN BACK INTO EDWARD STREET, PROCEED ON EDWARD AND DROP OFF ALONG THE ROAD, PROCEED UNTIL YOU EBTER THE WESTONARION EDWARD STREET TAXI RANK

RETURN: TURN RIGHT INTO FORBES STREET, TURN LEFT INTO BOTHA STREET, TURN RIGHT INTO EDWARD STREET, AND PROCEED THROUGH THE SAME ROUTE TO BEKKERSDAL MAIN TAXI RANK.

- 7.1.1.2 BEKKERSDAL MAIN TAXI RANK KHOMO-EA-HLABA (Origin), CARLETONVILLE MAIN TAXI RANK (Destination) -GPWRDMGWTS0529(10001410000M10050393)FROM BEKKERSDAL TAXI RANK ON KHOMO-EA-HLABA STREET, LOAD, TURN LEFT INTO R28, PROCEED PAST SIMUNYE SETTLEMENT UNTIL FOURWAY STOP (JOHANNESBURG-POTCHEFSTROOM). TURN RIGHT INTO N12 WEST, PROCEED AND TURN RIGHT INTO R501, PROCEED TO COROBRICK, DROP OFF, PROCEED TO EAST-DRIEFONTEIN ROAD, DROP OFF, PROCEED TO WEST-DRIEFONTEIN ROAD, DROP OFF, PROCEED TO FOURWAY STOP, TURN RIGHT INTO AGNEW ROAD, PROCEED OVER RAILWAY LINE INTO AGATE STREET, PROCEED PASS ANNAN ROAD, THEN TURN INTO ONXY AVENUE, AND THEN TURN LEFT INTO CARLETONVILLE TAXI RANK, DROP OFF AND LOAD AND BACK THE SAME ROUTE
- 7.1.1.2 BEKKERSDAL MAIN TAXI RANK KHOMO-EA-HLABA (Origin), JOHANNESBURG WANDERES MAIN RANK (Destination) - GPWRDMGWTS0524(1000141001H600050394)FROM BEKKERSDAL TAXI RANK, LOAD, PROCEED INTO KHOMO-EA-HLABA STREET, PROCEED PASS BEKKERSDAL WEST CLINIC UNTIL STOP SIGN, TURN RIGHT INTO R28. AT THE FOUR-WAY STOP, TURN LEFT INTO N12, PROCEED PASS ZUURBEKOM GARAGE, DROP OFF AND PICK UP, PROCEED TO LENZ N12 ROBOT, DROP OFF ALONG THE ROAD, PROCEED PASS THE SOWETO TURN-OFF, PROCEED ON N12, TURN LEFT INTO M2 EAST AND THEN TURN INTO RISSIK STREET. TURN RIGHT INTO BREE STREET AND THEN TURN LEFT INTO WANDERERS STREET, PROCEED AND ENTER WANDERES TAXI RANK. DROP OFF AND LOAD AND BACK THE SAME ROUTE.
- 7.1.1.3 BEKKERSDAL MAIN TAXI RANK KHOMO-EA-HLABA (Origin), MACHAENENG TAXI RANK (Destination) -GPWRDMGWTS0547(1000141001H800050395)FROM BEKKERSDAL TAXI RANK, LOAD, TURN LEFT INTO KHOMO-EA-HLABA STREET, PROCEED AND TURN LEFT INTO R28 TO VEREENIGING, PROCEED AND PASS THE JHB-POTCH FOUR-WAY STOP. PROCEED ON R28 AND TURN LEFT INTO GOLDEN HIGHWAY, AND TURN RIGHT INTO EVATON. COLLECT HAWKERS FROM THE FOLLOWING ADDRESS – 293 AVENDAL RD, 276 BATES ROAD, 293 WEST ROAD, 380 AVONDAL ROAD, 277 AVONDAL RD BACK THE SAME ROUTE
- 7.1.1.3 WESTONARIA MAIN TAXI RANK (FORGES STREET) (Origin), RANDFONTEIN STATION MAIN TAXI RANK (Destination) - GPWRDMGWTS0501(1001GT1001G110050397)FROM WESTONARIA FORBES STREET MAIN TAXI RANK, LOAD, PROCEED INTO FORBES STREET, PROCEED INTO BOTHA STREET, PROCEED TO EDWARD STREET, PROCEED INTO R28, DROP-OFF AND LOAD NEXT TO SEGAETSHO ROAD, PROCEED TO NGQONYELA STREET, DROP -OFF AND PICK UP, PROCEED TO FOUR WAYS STOP, DROP OFF, PROCEED TO RANDFONTEIN MAIN REEF ROAD AND THEN TURN LEFT INTO TWEEDE STREET, TURN RIGHT INTO VILLAGE STREET, DROP OFF, PROCEED TO SUTHERLAND STREET, TURN RIGHT INTO RANDFONTEIN STATION MAIN TAXI RANK, DROP OFF AND LOAD.

RETURN THE SAME ROUTE

- 7.1.1.3 BEKKERSDAL MAIN TAXI RANK KHOMO-EA-HLABA (Origin), RANDFONTEIN STATION MAIN TAXI RANK (Destination) - GPWRDMGWTS0525(1000141001G110050398)FROM KHOMO-EA-HLABA STREET, LOAD, TURN RIGHT INTO R28 TO RANDFONTEIN, PROCEED TO PELZVALLEY ROAD, DROP OFF AND PICK UP ALONG THE ROAD, PROCEED TO SEGAETSHO ROAD, DROP OFF AND PICK UP, PROCEED TO NGQONYELA STREET, DROP OFF AND PICK UP, PROCEED TO FOUR WAY STOP, DROP OFF, PROCEED TO RANDFONTEIN MAIN REEF ROAD, TURN LEFT INTO TWEEDE STREET, AND TURN RIGHT INTO VILLAGE STREET, DROP OFF, PROCEED TO SUTHERLAND STREET, TURN LEFT AND ENTER RANDFONTEIN STATION MAIN TAXI RANK, DROP OFF AND LOAD AND RETURN SAME ROUTE.
- 7.1.1.3 WESTONARIA MAIN TAXI RANK (DAVIES STREET) (Origin), LEEUDOORN MINE TAXI RANK (Destination) -GPWRDMGWTS0512(1000VO1001GY00050399)FROM WESTONARIA DAVIES STREET MAIN RANK, LOAD, TURN LEFT INTO PRESIDENT STEIN STREET, PROCEED AND TURN RIGHT INTO VAN BIEBEEK STREET, TURN RIGHT INTO JAN BLIGNAUT ROAD, PROCEED AND JOIN N12 LEADING TO POTCEFSTROOM, THEN TURN LEFT INTO A PRIVATE ROAD, DROP OFF AND LOAD, PROCEED PASS GLENHARVIE, THEN TURN RIGHT INTO A PRIVATE ROAD LEADING TO LEEUDORN MINE TAXI RANK, DROP OFF AND LOAD AND RETURN THE SAME ROUTE
- 7.1.1.3 WESTONARIA MAIN TAXI RANK (DAVIES STREET) (Origin), POORTJIE MAIN TAXI RANK (Destination) -GPWRDMGWTS0515(1000VO1001H000050400)FROM WESTONARIA DAVIES STREET RANK, LOAD, PROCEED INTO PRESIDENT STREET, PROCEED INTO NEPTUNUS STREET, THEN TURN RIGHT INTO R28, PROCEED PASS FOUR WAY STOP, ALONG R28 DROP OFF, PROCEED TO ENGEN GARAGE DROP OFF AND PICK UP, PROCEED TO JACHFONTEIN, DROP OFF AND PICK UP, PROCEED AND TURN LEFT INTO A ROAD LEADING TO POORTJIE MAIN RANK, DROP OFF AND LOAD AND RETURN THE SAME ROUTE

1) AOGPGP0122138 2) BK LEPHOTO 6307045638080 5	3) 608 BROADWAY STREET, ZUURBEKOM, WESTONARIA, 1787 GREATER WESTONARIA TRANSPORT SERVICES
4) not available New OL6)	5) 1 x 15 (Seating) Gazette Number: GPGWR297(NEW APPLICATIONS) (05 Jul 2017)

7.1.) Proposed List of Routes

- 7.1.1.) Minibus taxi-type service
- 7.1.1.1. WESTONARIA MAIN TAXI RANK (DAVIES STREET) (Origin), CARLETONVILLE MAIN TAXI RANK (Destination) -GPWRDMGWTS0528(1000VO10000M10051617)FROM DAVIES STREET TAXI RANK, LOAD, PROCEED INTO ALLEN STREET, TURN RIGHT INTO BOTHA STREET, TURN LEFT INTO LIBANON GOLD MINE PRIVATE ROAD, THEN TURN RIGHT INTO N12 (JOHANNESBURG-POTCHEFSTROOM ROAD), THEN TURN RIGHT INTO R501, PROCEED PASS COROBRICK, DROP OFF, PROCEED TO EAST-DRIEFONTEIN ROAD, DROP OFF, PROCEED TO WEST-DRIEFONTEIN ROAD, DROP OFF, PROCEED TO FOUR WAY STOP, TURN INTO AGNEW STREET, PROCEED OVER RAILWAY LINE INTO AGATE STREET,PROCEED PASS ANNAN ROAD, THEN TURN INTO ONYX AVENUE, THEN TURN LEFT INTO CARLETONVILLE TAXI RANK, DROP OFF AND LOAD. AND BACK SAME ROUTE.
- 7.1.1.2. BEKKERSDAL MAIN TAXI RANK KHOMO-EA-HLABA (Origin), CARLETONVILLE MAIN TAXI RANK (Destination) -GPWRDMGWTS0529(10001410000M10050393)FROM BEKKERSDAL TAXI RANK ON KHOMO-EA-HLABA STREET, LOAD, TURN LEFT INTO R28, PROCEED PAST SIMUNYE SETTLEMENT UNTIL FOURWAY STOP (JOHANNESBURG-POTCHEFSTROOM). TURN RIGHT INTO N12 WEST, PROCEED AND TURN RIGHT INTO R501, PROCEED TO COROBRICK, DROP OFF, PROCEED TO EAST-DRIEFONTEIN ROAD, DROP OFF, PROCEED TO WEST-DRIEFONTEIN ROAD, DROP OFF, PROCEED TO FOURWAY STOP, TURN RIGHT INTO AGNEW ROAD, PROCEED OVER RAILWAY LINE INTO AGATE STREET, PROCEED PASS ANNAN ROAD, THEN TURN INTO ONXY AVENUE, AND THEN TURN LEFT INTO CARLETONVILLE TAXI RANK, DROP OFF AND LOAD AND BACK THE SAME ROUTE
- 7.1.1.3. BEKKERSDAL MAIN TAXI RANK KHOMO-EA-HLABA (Origin), JOHANNESBURG WANDERES MAIN RANK (Destination) - GPWRDMGWTS0524(1000141001H600050394)FROM BEKKERSDAL TAXI RANK, LOAD, PROCEED INTO KHOMO-EA-HLABA STREET, PROCEED PASS BEKKERSDAL WEST CLINIC UNTIL STOP SIGN, TURN RIGHT INTO R28. AT THE FOUR-WAY STOP, TURN LEFT INTO N12, PROCEED PASS ZUURBEKOM GARAGE, DROP OFF AND PICK UP, PROCEED TO LENZ N12 ROBOT, DROP OFF ALONG THE ROAD, PROCEED PASS THE SOWETO TURN-OFF, PROCEED ON N12, TURN LEFT INTO M2 EAST AND THEN TURN INTO RISSIK STREET. TURN RIGHT INTO BREE STREET AND THEN TURN LEFT INTO WANDERERS STREET, PROCEED AND ENTER WANDERES TAXI RANK. DROP OFF AND LOAD AND BACK THE SAME ROUTE.

- 7.1.1.4. BEKKERSDAL MAIN TAXI RANK KHOMO-EA-HLABA (Origin), MACHAENENG TAXI RANK (Destination) -GPWRDMGWTS0547(1000141001H800050395)FROM BEKKERSDAL TAXI RANK, LOAD, TURN LEFT INTO KHOMO-EA-HLABA STREET, PROCEED AND TURN LEFT INTO R28 TO VEREENIGING, PROCEED AND PASS THE JHB-POTCH FOUR-WAY STOP. PROCEED ON R28 AND TURN LEFT INTO GOLDEN HIGHWAY, AND TURN RIGHT INTO EVATON. COLLECT HAWKERS FROM THE FOLLOWING ADDRESS – 293 AVENDAL RD, 276 BATES ROAD, 293 WEST ROAD, 380 AVONDAL ROAD, 277 AVONDAL RD BACK THE SAME ROUTE
- 7.1.1.5. WESTONARIA MAIN TAXI RANK (FORGES STREET) (Origin), RANDFONTEIN STATION MAIN TAXI RANK (Destination) - GPWRDMGWTS0501(1001GT1001G110050397)FROM WESTONARIA FORBES STREET MAIN TAXI RANK, LOAD, PROCEED INTO FORBES STREET, PROCEED INTO BOTHA STREET, PROCEED TO EDWARD STREET, PROCEED INTO R28, DROP-OFF AND LOAD NEXT TO SEGAETSHO ROAD, PROCEED TO NGQONYELA STREET, DROP -OFF AND PICK UP, PROCEED TO FOUR WAYS STOP, DROP OFF, PROCEED TO RANDFONTEIN MAIN REEF ROAD AND THEN TURN LEFT INTO TWEEDE STREET, TURN RIGHT INTO VILLAGE STREET, DROP OFF, PROCEED TO SUTHERLAND STREET, TURN RIGHT INTO RANDFONTEIN STATION MAIN TAXI RANK, DROP OFF AND LOAD. RETURN THE SAME ROUTE
- 7.1.1.6. BEKKERSDAL MAIN TAXI RANK KHOMO-EA-HLABA (Origin), RANDFONTEIN STATION MAIN TAXI RANK (Destination) - GPWRDMGWTS0525(1000141001G110050398)FROM KHOMO-EA-HLABA STREET, LOAD, TURN RIGHT INTO R28 TO RANDFONTEIN, PROCEED TO PELZVALLEY ROAD, DROP OFF AND PICK UP ALONG THE ROAD, PROCEED TO SEGAETSHO ROAD, DROP OFF AND PICK UP, PROCEED TO NGQONYELA STREET, DROP OFF AND PICK UP, PROCEED TO FOUR WAY STOP, DROP OFF, PROCEED TO RANDFONTEIN MAIN REEF ROAD, TURN LEFT INTO TWEEDE STREET, AND TURN RIGHT INTO VILLAGE STREET, DROP OFF, PROCEED TO SUTHERLAND STREET, TURN LEFT AND ENTER RANDFONTEIN STATION MAIN TAXI RANK, DROP OFF AND LOAD AND RETURN SAME ROUTE.
- 7.1.1.7. WESTONARIA MAIN TAXI RANK (DAVIES STREET) (Origin), LEEUDOORN MINE TAXI RANK (Destination) -GPWRDMGWTS0512(1000VO1001GY00050399)FROM WESTONARIA DAVIES STREET MAIN RANK, LOAD, TURN LEFT INTO PRESIDENT STEIN STREET, PROCEED AND TURN RIGHT INTO VAN BIEBEEK STREET, TURN RIGHT INTO JAN BLIGNAUT ROAD, PROCEED AND JOIN N12 LEADING TO POTCEFSTROOM, THEN TURN LEFT INTO A PRIVATE ROAD, DROP OFF AND LOAD, PROCEED PASS GLENHARVIE, THEN TURN RIGHT INTO A PRIVATE ROAD LEADING TO LEEUDORN MINE TAXI RANK, DROP OFF AND LOAD AND RETURN THE SAME ROUTE
- 7.1.1.8. WESTONARIA MAIN TAXI RANK (DAVIES STREET) (Origin), POORTJIE MAIN TAXI RANK (Destination) -GPWRDMGWTS0515(1000VO1001H000050400)FROM WESTONARIA DAVIES STREET RANK, LOAD, PROCEED INTO PRESIDENT STREET, PROCEED INTO NEPTUNUS STREET, THEN TURN RIGHT INTO R28, PROCEED PASS FOUR WAY STOP, ALONG R28 DROP OFF, PROCEED TO ENGEN GARAGE DROP OFF AND PICK UP, PROCEED TO JACHFONTEIN, DROP OFF AND PICK UP, PROCEED AND TURN LEFT INTO A ROAD LEADING TO POORTJIE MAIN RANK, DROP OFF AND LOAD AND RETURN THE SAME ROUTE
- 7.1.1.9. BEKKERSDAL MAIN TAXI RANK KHOMO-EA-HLABA (Origin), WESTERN AREAS MINE MAIN TAXI RANK (Destination) - GPWRDMGWTS0538(1000VO1001GV00050401)FROM BEKKERSDAL MAIN TAXI RANK, LOAD, TURN LEFT INTO KHOMO-EA-HLABA STREET, TURN LEFT INTO R28, PROCEED PAST SIMUNYE SETTLEMENT, TURN LEFT INTO N12, THEN TURN RIGHT INTO PRIVATE ROAD LEADING TO WESTERN AREAS MINE TAXI RANK, DROP OFF AND LOAD. AND RETURN THE SAME ROUTE
- 7.1.1.1 WESTONARIA MAIN TAXI RANK (DAVIES STREET) (Origin), ELISBURG MINE TAXI RANK (Destination) -GPWRDMGWTS0509(1000VO1001GW00050402)FROM WESTONARIA DAVIES STREET RANK, LOAD, PROCEED INTO PRESIDENT STREET, PROCEED INTO VAN RIEBEECK STREET, PROCEED INTO NEPTUNUS STREET, THEN TURN RIGHT INTO R28, PROCEED PASS FOUR WAY STOP, DROP OFF AND PICK UP ALONG R28, PROCEED INTO R28 ROAD LEADING TO VEREENIGING, THEN TURN RIGHT INTO A PRIVATE ROAD PASSING HILLSHAVEN, DROP OFF AND PICK UP, THEN PROCEED INTO D1520 ROAD, TURN LEFT INTO A PRIVATE ROAD LEADING TO ELISBURG MINE TAXI RANK. DROP OFF AND LOAD AND RETURN THE SAME ROUTE.
- 7.1.1.1 WESTONARIA MAIN TAXI RANK (DAVIES STREET) (Origin), LENASIA & BARA STATION MAIN TAXI RANK (TRADE ROUTE MALL) (Destination) GPWRDMGWTS0522(1000VO1001H300050403)FROM WESTONARIA DAVIES STREET RANK, LOAD, PROCEED INTO PRESIDENT STREET, PROCEED INTO VAN RIEBEECK STREET, PROCEED INTO NEPUTUNUS STREET, TURN RIGHT INTO R28, THEN LEFT INTO N12, PROCEED TO ZUURBEKOM GARAGE, DROP OFF AND LOAD, PROCEED INTO R558, LEADING TO LENASIA, PROCEED OVER THE RAILWAY CROSSING, PROCEED TO TRADE ROUTE MALL MAIN RANK, DROP OFF BACK, RETURN BACK TO N12 LEADING TO JOHANNESBURG, THEN TURN LEFT INTO OLD POTCHEFSTROOM ROAD, PROCEED TO PROTEA GARDEN MALL, DROP OFF, PROCEED TO MOROKA POLICE STATION, DROP OFF ALONG THE ROAD, PROCEED TO PIMVILLE, DROP OFF ALONG THE ROAD, PROCEED TO BARAGWANATH TAXI RANK, DROP OFF

AND LOAD. AND RETURN THE SAME ROUTE

- 7.1.1.1 WESTONARIA MAIN TAXI RANK (DAVIES STREET) (Origin), KLOOF MINE TAXI RANK (Destination) -GPWRDMGWTS0510(1000VO1001GX00050404)FROM WESTONARIA DAVIES STREET TAXI RANK, LOAD, TURN LEFT INTO PRESIDENT STYN STREET, TURN RIGHT INTO VAN RIEBEECK STREET, TURN RIGHT INTO JAN BLIGNAUT STREET, THEN TURN RIGHT INTO N12 LEADING TO POTCHEFSTROOM, THEN TURN LEFT INTO A PRIVATE ROAD, DROP OFF AND PICK UP, TURN LEFT INTO BURNSKLOOF DRIVE, DROP OFF NEXT TO TOTAL GARAGE, PROCEED AND TURN LEFT INTO WATERKLOOF STREET, PROCEED PASS FOURWAY STOP, TURN RIGHT INTO BLOMSKLOOF DRIVE, PROCEED AND DROP OFF AND PICK UP AT SPAR, PROCEED AND TURN RIGHT INTO DE VILLIERSKLOOF STREET, DROP OFF, PROCEED AND TURN LEFT INTO PROTEA AVENUE, DROP OFF, TURN BACK AT PINE STREET AND RETURN ALONG PROTEA AVENUE, TURN LEFT INTO GLENHARVIE ROAD, PROCEED PASS KLOOF MINE MAIN OFFICES, PROCEED AND TURN LEFT NEXT TO THE KLOOF OLD POST OFFICES, PROCEED AND TURN RIGHT INTO THE MINE MAIN GATE, PROCEED INTO THE MINE TAXI RANK, DROP OFF AND LOAD.RETURN THE SAME ROUTE
- 7.1.1.1 WESTONARIA MAIN TAXI RANK (EDWARD STREET) (Origin), COOKE 3 MINE TAXI RANK (Destination) -GPWRDMGWTS0527(1001GU1001HB10050405)FROM WESTONARIA EDWARD STREET MAIN TAXI RANK, LOAD, TURN RIGHT FORBES STREET, PROCEED AND TURN LEFT INTO VAN REEBIEK STREET, TURN LEFT INTO NEPTUNUS STREET, TURN RIGHT INTO R28, TURN LEFT INTO N12, PROCEED PASS SIMUNYE EXT 4, TURN LEFT INTO COOK SECTION PRIVATE RD, PROCEED ACROSS RAILWAY LINE, PROCEED AND ENTER COOK 3 MINE TAXI RANK, DROP OFF AND LOAD. RETURN THE SAME ROUTE
- 7.1.1.1 WESTONARIA MAIN TAXI RANK (DAVIES STREET) (Origin), VENTERSPOST AND TOWNSHIP PICK UP POINT NEXT TO POST OFFICE (Destination) - GPWRDMGWTS0520(1001GU1001H100050406)FROM WESTONARIA FORBES RANK, LOAD, TURN LEFT INTO FORBES STREET, THEN LEFT INTO CONDRINGTON STREET, THEN RIGHT OVER THE RAILWAY CROSSING, PROCEED AND TURN LEFT INTO VANDERBIJL STREET, PROCEED STRAIGHT TO VENTERPOST MINE, DROP OFF AND LOAD, THEN PROCEED TO VENTERPOST TOWNSHIP, DROP OFF AND LOAD. AND RETURN THE SAME ROUTE.
- 7.1.1.1 WESTONARIA MAIN TAXI RANK (DAVIES STREET) (Origin), RANDFONTEIN STATION MAIN TAXI RANK (Destination) - GPWRDMGWTS0526(1001GT1001G110050407)FROM FORBES STREET TAXI RANK, LOAD PROCEED INTO FORBES STREET, PROCEED INTO BOTHA STREET, PROCEED UP TO EDWARDS STREET, TURN RIGHT INTO R28, PROCEED TO PEZVALLEY ROAD, DROP OFF, PROCEED TO SEGAETSHO ROAD DROP OFF, PROCEED TO NGQONYELA STREET, DROP OFF, PROCEED TO FOUR-WAY STOP, DROP OFF, PROCEED TO MAIN REEF ROAD IN RANDFONTEIN, TURN LEFT INTO TWEEDE STREET, TURN RIGHT INTO VILLAGE STREET, DROP OFF, PROCEED TO SUTHERLAND STREET, TURN LEFT INTO RANDFONTEIN STATION TAXI RANK, DROP OFF AND LOAD AND RETURN THE SAME ROUTE.
- 7.1.1.1 BEKKERSDAL MAIN TAXI RANK KHOMO-EA-HLABA (Origin), LEEUDOORN MINE TAXI RANK (Destination) -GPWRDMGWTS0511(1001H51001GY00051613)FROM BEKKERSDAL MAIN TAXI RANK, LOAD, TURN RIGHT INTO KHOMO-EA-HLABA STREET, PROCEED TO R28 ROAD, TURN LEFT INTO R28, THEN TURN RIGHT INTO N12, LEADING TO POTCHEFSTROOM, THEN TURN LEFT INTO A PRIVATE ROAD, DROP OFF AND LOAD, PROCEED PASS GLENHARVIE, THEN TURN RIGHT INTO A PRIVATE ROAD LEADING TO LEEUDORN MINE TAXI RANK DROP OFF AND LOAD AND RETURN THE SAME ROUTE.
- 7.1.1.1 WESTONARIA MAIN TAXI RANK (DAVIES STREET) (Origin), LIBANON MINE TAXI RANK (Destination) -GPWRDMGWTS0514(1000VO1001GZ00051614)FROM WESTONARIA DAVIES STREET TAXI RANK, LOAD, TURN LEFT INTO PRESIDENT STYN STREET, TURN RIGHT INTO BOTHA STREET WHICH JOINS BRIDGES STREET, THEN PROCEED STRAIGHT TO LIBANON MINE TAXI RANK. DROP OFF AND LOAD. AND RETURN THE SAME ROUTE
- 7.1.1.1 BEKKERSDAL MAIN TAXI RANK KHOMO-EA-HLABA (Origin), LIBANON MINE TAXI RANK (Destination) -GPWRDMGWTS0513(1001H51001GZ00050376)FROM BEKEKRSDAL MAIN RANK, LOAD, TURN LEFT INTO KHOMO-EA-HLABA STREET, PROCEED TO R28 ROAD, TURN LEFT INTO R28, TURN RIGHT INTO VANDERBIJL STREET, TURN LEFT AND PROCEED OVER THE RAIL-WAY CROSSING, THEN TURN RIGHT AND LEFT THEN PROCEED STRAIGHT AND TURN RIGHT INTO BRIDGES STREET, PROCEED STRAIGHT TO LIBANON MINE TAXI RANK, DROP OFF AND LOAD

RETURN USING SAME ROUTE BACK TO BEKKERSDAL

7.1.1.1 BEKKERSDAL MAIN TAXI RANK KHOMO-EA-HLABA (Origin), POORTJIE MAIN TAXI RANK (Destination) -GWRDMGWTS0539(1001H51001H000050377)FROM BEKKERSDAL KHOMO-EA-HLABA TAXI RANK, LOAD, TURN LEFT INTO KHOMO-EA-HLABA STREET, PROCEED AND TURN LEFT INTO R28, PROCEED PASS FOURWAY

STOP (JHB-POTCH), PROCEED ON R28 AND ENTER POORTJIE MAIN TAXI RANK, DROP OFF AND LOAD AND BACK USING SAME ROUTE TO BEKKERSDAL VIA WESTONARIA

- 7.1.1.2 BEKKERSDAL MAIN TAXI RANK KHOMO-EA-HLABA (Origin), KLOOF MINE TAXI RANK (Destination) -GPWRDMGWTS0519(1001H51001GX00050378)FROM BEKKERSDAL MAIN RANK INTO KHOMO-EA-HLABA STREET, LOAD, TURN LEFT INTO R28, PROCEED PAST SIMUNYE SETTLEMENT INTO FOURWAY STOP, THEN TURN RIGHT INTO N12, PROCEED TILL PROTEA, DROP OFF AND LOAD ALONG THE ROAD, PROCEED TILL LIBANON PRIVATE ROAD, DROP OFF AND PICK UP ALONG THE ROAD, PROCEED AND TURN LEFT INTO GLENHARVIE PRIVATE ROAD, PROCEED AND TURN LEFT INTO BARNSKLOOF DRIVE, DROP OFF AND PICK UP NEXT TO TOTAL GARAGE, PROCEED AND DROP OFF ALONG THE ROAD TILL STOP SIGN, THEN TURN LEFT INTO WATERSKLOOF STREET, PROCEED PASSING FOUR-WAY STOP, TURN RIGHT INTO BLOMSKLOOF STREET, DROP OFF AND PICK UP AT SPAR, PROCEED AND TURN RIGHT INTO DEVILLIERS KLOOF STREET, DROP OFF AND PICK UP TILL T-JUNCTION, TURN LEFT INTO PROTEA STREET, PROCEED AND DROP OFF/PICK UP TILL PINE STREET AND RETURN THE SAME ROUTE, TURN LEFT INTO GLENHARVIE/KLOOF PRIVATE ROAD, PROCEED PASS KLOOF MINE OFFICES, DROP OFF AND PICK UP ALONG THE ROAD, PROCEED TO THREE WAY STOP AND TURN LEFT INTO KLOOF MINE TAXI RANK, DROP OFF AND LOAD AND BACK THE SAME ROUTE.
- 7.1.1.2 BEKKERSDAL MAIN TAXI RANK KHOMO-EA-HLABA (Origin), ELISBURG MINE TAXI RANK (Destination) -GPWRDMGWTS0518(1000141001GW00050379)FROM BEKKERSDAL MAIN RANK INTO KHOMO-EA-HLABA STREET, LOAD; PROCEED TO R28 ROAD, TURN LEFT INTO R28, THEN PROCEED STRAIGHT AND CROSS THE FOUR WAY STOP, DROP OFF AND PICK UP, THEN TURN RIGHT INTO A ROAD WHICH PASSES HILLSHAVEN, THEN TURN LEFT INTO A ROAD LEADING TOWARD THE MINE AND TURN LEFT INTO A PRIVATE MINE ROAD LEADING TO ELISBURG MINE RANK AND RETURN THE SAME ROUTE
- 7.1.1.2 BEKKERSDAL MAIN TAXI RANK KHOMO-EA-HLABA (Origin), POORTJIE MAIN TAXI RANK (Destination) -GPWRDMGWTS0516(1000141001H000050380)FROM BEKKERSDAL MAIN RANK KHOMO-EA-HLABA STREET, LOAD, TURN LEFT INTO R28, PROCEED PAST SIMUNYE SETTLEMENT, PROCEED PASS FOUR WAY STOP, PROCEED ALONG R28 TO ENGEN GARAGE, DROP OFF AND PICK UP, THEN PROCEED STRAIGHT ALONG A ROAD LEADING TO VEREENIGING THEN TURN LEFT INTO A ROAD LEADING TO POORTJIE TAXI RANK, DROP OFF AND LOAD AND RETURN THE SAME ROUTE.
- 7.1.1.2 WESTONARIA MAIN TAXI RANK (DAVIES STREET) (Origin), WESTERN AREAS MINE MAIN TAXI RANK (Destination) - GPWRDMGWTS0508(1000141001GV00050381)FROM WESTONARIA DAVIES STREET RANK, LOAD, PROCEED INTO PRESIDENT STREET, PROCEED INTO VAN RIEBECK STREET, PROCEED INTO NEPTUNUS STREET, THEN TURN RIGHT INTO R28, PROCEED AND TURN LEFT INTO N12, THEN TURN RIGHT INTO A PRIVATE ROAD LEADING STRAIGHT TO WESTERN AREAS MINE TAXI RANK, DROP OFF AND LOAD AND RETURN THE SAME ROUTE.
- 7.1.1.2 BEKKERSDAL MAIN TAXI RANK KHOMO-EA-HLABA (Origin), LEEUDOORN MINE TAXI RANK (Destination) -GPWRDMGWTS0533(1000141001GY00050382)FROM BEKKERSDAL MAIN RANK, LOAD, TURN LEFT INTO KHOMO-EA-HLABA STREET, PROCEED AND TURN LEFT INTO R28, THEN TURN RIGHT INTO N12, TURN LEFT INTO PRIVATE ROAD PASSING GLENHARVIE, THEN TURN RIGHT INTO LEEUDORN MINE TAXI RANK, DROP OFF AND LOAD. AND RETURN SAME ROUTE
- 7.1.1.2 BEKKERSDAL MAIN TAXI RANK KHOMO-EA-HLABA (Origin), LIBANON MINE TAXI RANK (Destination) -GPWRDMGWTS0534(1000141001GZ00050383)FROM BEKEKRSDAL MAIN RANK, LOAD, TURN LEFT INTO KHOMO-EA-HLABA STREET, PROCEED AND TURN LEFT INTO R28, TURN RIGHT INTO VANDERBIJL STREET, TURN LEFT AND PROCEED OVER RAILWAY LINE, TURN RIGHT INTO BRIDGES STREET, THEN PROCEED STRAIGHT TO LIBANON MINE TAXI RANK, DROP OFF AND LOAD RETURN USING SAME ROUTE BACK TO BEKKERSDAL
- 7.1.1.2 BEKKERSDAL MAIN TAXI RANK KHOMO-EA-HLABA (Origin), KLOOF MINE TAXI RANK (Destination) -GWRDMGWTS0536(1000141001GX00050384)FROM BEKKERSDAL MAIN RANK, LOAD, TURN LEFT INTO KHOMO-EA-HLABA STREET, PROCEED AND TURN LEFT INTO R28, TURN RIGHT INTO N12, THEN TURN LEFT INTO ROAD PASSING GLENHARVIE, THEN TURN LEFT INTO PRIVATE ROAD LEADING STRAIGHT TO KLOOF MINE TAXI RANK, DROP OFF AND LOAD AND RETURN BACK SAME ROUTE
- 7.1.1.2 BEKKERSDAL MAIN TAXI RANK KHOMO-EA-HLABA (Origin), CARLETONVILLE MAIN TAXI RANK (Destination) -GPWRDMGWTS0535(10001410000M10050385)FROM BEKKERSDAL MAIN RANK, LOAD, TURN LEFT INTO KHOMO-EA-HLABA STREET, PROCEED AND TURN LEFT INTO R28, PROCEED TILL FOUR-WAY STOP

(JHB-POTCH), TURN RIGHT INTO N12 WEST, PROCEED AND TURN RIGHT INTO R501, PROCEED UNTIL FOUR-WAY STOP, TURN RIGHT INTO ADNEW STREET, PROCEED OVER RAILWAY LINE INTO AGATE STREET, PROCEED ACROSS ANNAN ROAD, PROCEED INTO ONXY AVENUE, THEN TURN LEFT INTO CARLETONVILLE TAXI RANK, DROP OFF AND LOAD AND BACK THE SAME ROUTE

- 7.1.1.2 BEKKERSDAL MAIN TAXI RANK KHOMO-EA-HLABA (Origin), ELISBURG MINE TAXI RANK (Destination) -GPWRDMGWTS0537(1000141001GW00050386)FROM BEKKERSDAL MAIN RANK, LOAD, TURN LEFT INTO KHOMO-EA-HLABA STREET, PROCEED AND TURN LEFT INTO R28,TURN RIGHT INTO N12, PROCEED STRAIGHT UNTIL TURNING RIGHT INTO ROAD PASSING HILLSHAVEN, TURN LEFT INTO ROAD LEADING TO ELISBURG MINE TAXI RANK, DROP OFF AND LOAD AND RETURN BACK TO BEKKERSDAL PASS WESTONARIA
- 7.1.1.2 BEKKERSDAL MAIN TAXI RANK KHOMO-EA-HLABA (Origin), VENTERSPOST AND TOWNSHIP PICK UP POINT NEXT TO POST OFFICE (Destination) - GPWRDMGWTS0532(1000141001H100050387)FROM BEKKERSDAL MAIN RANK, LOAD, TURN LEFT INTO KHOMO-EA-HLABA STREET, PROCEED STRAIGHT AND PASS THE R28, TURN RIGHT INTO A ROAD LEADING TO VENTERSPOST, PROCEED AND DROP OFF AT STOP SIGN, TURN RIGHT INTO VENTERSPOST PRIVATE ROAD, PROCEED AND ENTER VENTERSPOST TOWNSHIP TEMPORARY TAXI RANK NEXT TO POST OFFICE, DROP OFF AND LOAD. RETURN BACK THE SAME ROUTE
- 7.1.1.3 BEKKERSDAL MAIN TAXI RANK KHOMO-EA-HLABA (Origin), LERATON HOSPITAL TAXI RANK (Destination) -GPWRDMGWTS0531(1000141001H910050388)FROM BEKKERSDAL MAIN RANK, LOAD, TURN LEFT INTO KHOMO-EA-HLABA STREET, TURN LEFT INTO PANYA-PANYA STREET, PROCEED TO THE NORTH WEST EXIT, TURN RIGHT INTO THE ROAD BETWEEN R28 & R558, THEN STRAIGHT AND TURN LEFT INTO R559. THEN STRAIGHT AND PASS A FOURWAY STOP, AND LEFT INTO LERATONG HOSPITAL MAIN TAXI RANK, DROP OFF AND LOAD. AND RETURN SAME ROUTE
- 7.1.1.3 BEKKERSDAL MAIN TAXI RANK KHOMO-EA-HLABA (Origin), COOKE 1, 2,3 & DOORNKOP MINE TAXI RANK (Destination) - GPWRDMGWTS0530(1000141001HA10050389)FROM BEKKERSDAL MAIN RANK, LOAD, TURN LEFT INTO KHOMO-EA-HLABA STREET, TURN LEFT INTO PANYA-PANYA STREET, THEN PROCEED TOWARDS THE NORTH-WEST, EXIT INTO THE ROAD BETWEEN R28 & R559, THEN TURN RIGHT INTO COOKE 2 MINE RANK, DROP OFF AND LOAD, PROCEED TO COOKE 3 MINE RANK, DROP OFF AND LOAD,PROCEED TO COOKE 1 MINE RANK, DROP OFF AND LOAD,RETURN BACK TO R559, PROCEED AND TURN LEFT INTO R558, PROCEED AND RETURN THE SAME ROUTE TO BEKKERSDAL
- 7.1.1.3 BEKKERSDAL MAIN TAXI RANK KHOMO-EA-HLABA (Origin), LENASIA & BARA MAIN TAXI RANK (STATRADE ROUTE MALL) (Destination) GPWRDMGWTS0521(1000141001H200050390)FROM BEKKERSDAL MAIN RANK, RIGHT INTO KHOMO-EA-HLABA STREET, LOAD, THEN TURN LEFT INTO R28, THEN TURN LEFT INTO N12 LEADING TO JOHANNESBURG, THEN TURN RIGHT INTO R558 LEADING TO LENASIA, THEN TURN LEFT AND PROCEED OVER THE RAILWAY CROSSING, PROCEED TO MAIN RANK TRADE ROUTE MALL, DROP OFF, THEN BACK TO N12 LEADING TO JOHANNESBURG, THEN TURN LEFT INTO OLD POTCHEFSTROOM ROAD, STRAIGHT, PASS PROTEA GARDENS MALL, DROP OFF, PROCEED TO MOROKA POLICE STATION, DROP OFF ALONG THE ROAD, PROCEED TO PIMVILLE, DROP OFF, PROCEED TO BARAGWANATH TAXI RANK, DROP OFF AND LOAD AND RETURN THE SAME ROUTE.
- 7.1.1.3 BEKKERSDAL MAIN TAXI RANK KHOMO-EA-HLABA (Origin), WESTERN AREAS MINE MAIN TAXI RANK (Destination) - GPWRDMGWTS0517(1000141001GV00050391)FROM BEKKERSDAL MAIN RANK KHOMO-EA-HLABA STREET, LOAD,TURN LEFT INTO R28 PROCEED, PROCEED PAST SIMUNYE SETTLEMENT, PROCEED TO FOUR WAY STOP, DROP OFF AND LOAD THEN TURN LEFT INTO N12, THEN TURN RIGHT INTO A PRIVATE ROAD LEADING STRAIGHT TO WESTERN AREAS MINE TAXI RANK, DROP OFF AND LOAD AND RETURN THE SAME ROUTE
- 7.1.1.3 BEKKERSDAL MAIN TAXI RANK KHOMO-EA-HLABA (Origin), WESTONARIA MAIN TAXI RANK (EDWARD STREET) (Destination) - GPWRDMGWTS0505(1000141001GU00050392)FROM BEKKERSDAL MAIN TAXI RANK, LOAD, TURN RIGHT INTO KHOMO-EA-HLABA STREET, PROCEED AND TURN LEFT INTO R28, PROCEED AND TURN RIGHT INTO VAN DER BEIJL STREET. DROP OFF AND PICK UP, PROCEED TO GRINAKER, DROP OFF AND PICK UP, THEN TURN LEFT TO RAILWAY CROSSING, THEN TURN RIGHT INTO INDUSTRIAL AREA INTO DARFCALL STREET, PROCEED AND TURN LEFT INTO EDWARD AVENUE, PROCEED AND TURN RIGHT INTO THE WESTONARIA EDWARD STREET TAXI RANK. DROP OFF AND LOAD.

RETURN THE SAM EROUTE

ALTERNATIVELY: FROM R28, DROP OFF AT REAKAGA ROAD, PROCEED AND TURN BACK INTO EDWARD

STREET, PROCEED ON EDWARD AND DROP OFF ALONG THE ROAD, PROCEED UNTIL YOU EBTER THE WESTONARION EDWARD STREET TAXI RANK

RETURN: TURN RIGHT INTO FORBES STREET, TURN LEFT INTO BOTHA STREET, TURN RIGHT INTO EDWARD STREET, AND PROCEED THROUGH THE SAME ROUTE TO BEKKERSDAL MAIN TAXI RANK.

1) AOGPGP012216 6	4 2) Mziwekhaya Jezile 7312075613085	, , ,	nutsong, Carletonville, 2499 LE UNITED TAXI ASSOCIATION
4) not available	New OL	5) 1 x 13 (Seating)	
6)		Gazette Number:	GPGWR297(NEW APPLICATIONS) (05 Jul 2017)

- 7.1.) Proposed List of Routes
- 7.1.1.) Minibus taxi-type service
- 7.1.1.1. CARLETONVILLE MAIN TAXI RANK (Origin), JOHANNESBURG PARK CITY MAIN TAXI RANK (Destination) -GPWRDM(CUTA)0313(10000M1001S010119737)FROM CARLETONVILLE MAIN TAXI RANK)TURN RIGHT INTO ONYX DRIVE, PROCEED INTO AGATE STR, TURN RIGHT INTO AGNEW ROAD, TURN LEFT INTO N12 TO JOHANNESBURG, TURN RIGHT INTO R558, TURN LEFT AND PROCEED ACROSS RAILWAY LINE INTO LENASIA DRIVE, ENTER LENASIA MAIN TAXI RANK DROP OFF AND PROCEED INTO NERVANE DRIVE, TURN RIGHT INTO N12, TURN LEFT INTO SOUTH GATE SHOPPING MALL MAIN TAXI RANK, DROP OFF ONLY, RETURN TO N12, PROCEED AND TURN LEFT INTO RISSIK STREET, PROCEED AND TURN RIGHT INTO DE VILLIERS STR.. PROCEED AND TURN LEFT INTO WANDERES STREET, PROCEED AND TURN LEFT INTO PARK CITY MAIN TAXI RANK DROP OFF LOAD

AND BACK SAME ROUTE.

7.1.1.2. CARLETONVILLE MAIN TAXI RANK (Origin), WELVERDIEND MAIN TAXI RANK (on 10th Avenue) (Destination) -GPWRDMCUTA0304(10000M10000100049945)FROM CARLETONVILLE MAIN TAXI RANK, TURN RIGHT INTO ONYX DRIVE, TURN LEFT INTO ANNAN ROAD, AND TURN LEFT INTO STATION STREET. PROCEED INTO OBERHOLZER MAIN TAXI RANK PICKUP ONLY, AND PROCEED PASS FRIENDLY SUPERMARKET, PROCEED INTO R501, PROCEED PASS WELVERDIEND POLICE STATION, OFFLOAD AND PICK UP, MAKE A U-TURN AT POLICE STATION AND REJOIN R501, TURN LEFT AND CROSS RAIL-LINE INTO 17TH AVENUE, TURN LEFT INTO 10TH AVENUE, TURN RIGHT INTO WELVERDIEND MAIN TAXI RANK AND

RETURN USING SAME ROUTE

7.1.1.3. CARLETONVILLE MAIN TAXI RANK (Origin), EAST DRIEFONTEIN MINE TAXI RANK (Driefontein) (Destination) -GPWRDMCUTA0321(10000M10000P00049946)FROM CARLETONVILLE MAIN TAXI RANK,TURN RIGHT INTO ONYX DRIVE, PROCEED INTO AGATE STREET, TURN RIGHT INTO AGNEW ROAD, TURN LEFT INTO N12, PROCEED TO CEMENTATION, DROP OFF, PROCEED AND TURN RIGHT INTO LEEUWPOORT DRIVE, TURN RIGHT INTO EAST DRIEFONTEIN MINE TAXI RANK AND

BACK THE SAME ROUTE.

- 7.1.1.4. CARLETONVILLE MAIN TAXI RANK (Origin), WESTDRIEFONTEIN MINE TAXI RANK (Westdriefontein) (Destination) -GPWRDMCUTA0322(10000M10000Q00049947)FROM CARLETONVILLE MAIN TAXI RANK, TURN RIGHT INTO ONYX DRIVE, PROCEED INTO AGATE STREET, TURN RIGHT INTO AGNEW ROAD, TURN LEFT INTO N12, TURN RIGHT INTO PRIVATE ROAD, DROP OFF AT MARRIED COUTERS, PROCEED TO NO. 4 MINE TAXI RANK, DROP OFF AND PICK UP, RETURN THE SAME ROUTE
- 7.1.1.5. CARLETONVILLE MAIN TAXI RANK (Origin), KHUTSONG EXTENSION 3 MAIN TAXI RANK (NXUMALO STREET) (Destination) - GPWRDMCUTA0331(10000M10000E00049948)FROM CARLTONVILLE MAIN TAXI RANK, LOAD, TURN RIGHT INTO ONYX DRIVE, TURN LEFT ANNAN ROAD, TURN LEFT INTO SOUTH STREET, TURN RIGHT INTO ADA STREET, PROCEED AND TURN LEFT INTO WELVERDIEND ROAD, TURN LEFT INTO KHUTSONG SOUTH MAIN TAXI RANK. DROP AND PICK UP, TURN RIGHT INTO SOMPANO STREET, PROCEED AND TURN LEFT INTO MOFOBE STREET, TURN LEFT INTO NXUMALO DRIVE, PROCEED AND TURN RIGHT INTO NZWANZWA DRIVE, TURN LEFT INTO NXUMALO DRIVE, PROCEED INTO KHUTSONG MAIN TAXI RANK ON NXUMALO STREET, DROP OFF AND LOAD,

RETURN THE SAME ROUTE

7.1.1.6. CARLETONVILLE MAIN TAXI RANK (Origin), Khutsong South Taxi Rank (Khutsong South) (Destination) -GPWRDMCUTA0303A(10000M10000800049949)FROM CARLTONVILLE MAIN TAXI RANK, LOAD, TURN RIGHT INTO ONYX DRIVE, TURN LEFT INTO ANNAN ROAD, PROCEED AND TURN LEFT INTO SOUTH STREET, TURN RIGHT INTO ADA STREET, PROCEED AND TURN RIGHT INTO OBERHOLZER MAIN TAXI RANK, LOAD AND

PROCEED PASS TRAFFIC DEPARTMENT AND JOIN R500, TURN LEFT INTO WELVERDIEND ROAD AND PROCEED TO WATERSEDGE GARAGE, DROP OFF, PROCEED TO LIVING GOLD, DROP OFF AND LOAD, PROCEED AND TURN LEFT INTO KHUTSONG SOUTH MAIN TAXI RANK, DROP OFF AND LOAD ALTERNATE TO ROUTE GPWRDMCUTA0303

7.1.1.7. CARLETONVILLE MAIN TAXI RANK (Origin), MPONENG MINE TAXI RANK (Western Deep levels South) (Destination) -GPWRDMCUTA0324(10000M1001EZ00049950)FROM CARLTONVILLE MAIN TAXI RANK, TURN RIGHT INTO ONYX DRIVE, TURN RIGHT INTO ANNAN ROAD, PROCEED INTO R500, PROCEED TO WALMASERU SETTLEMENT, DROP OFF AND PICK UP, TURN RIGHT INTO PRIVATE ROAD AND PROCEED TO MPONENG MINE TAXI RANK AND

RETURN THE SAME ROUTE

- 7.1.1.8. CARLETONVILLE MAIN TAXI RANK (Origin), DEPAN FARMS AND BRANDVLEI FARMS (Destination) -GPWRDMCUTA0329(10000M1001F100049951)FROM CARLTONVILLE MAIN TAXI RANK, TURN RIGHT ONXY DRIVE, TURN RIGHT INTO ANNAN ROAD, PROCEED INTO STATION STREET, TURN LEFT INTO VAN ZYL STREET, LOAD, TURN LEFT INTO ADA ROAD, PROCEED INTO R500, PROCEED TO DEPAN FARMS, DROP OFF AND LOAD, PROCEED PASS FOURWAY STOP, TURN RIGHT INTO KRUGERSDORP ROAD, PROCEED TO BRANDTVLEI, DROP OFF AND PICK UP AT BRANDTVLEI GARAGE, MAKE A U-TURN AND RETURN BACK THE SAME ROUTE
- 7.1.1.9. CARLETONVILLE MAIN TAXI RANK (Origin), NEW INDUSTRIAL (HAWLAGE STREET TAXI RANK) (Destination) -GPWRDMCUTA0333(10000M1001EX00049952)FROM CARLTONVILLE MAIN TAXI RANK,TURN RIGHT INTO ONYX DRIVE, PROCEED INTO ARGATE STREET, TURN RIGHT INTO AGNEW ROAD, PROCEED ACROSS RAILWAY LINE, TURN LEFT INTO HAWLAGE STREET, PROCEED AND ENTER INTO INDUSTRIA AREA HAWLAGE STREET TAXI RANK,

RETURN THE SAME ROUTE

7.1.1.1 KHUTSONG EXTENSION 3 MAIN TAXI RANK (NXUMALO STREET) (Origin), WELVERDIEND MAIN TAXI RANK (on 10th Avenue) (Destination) - GPWRDMCUTA0336(10000E10000100049953)FROM KHUTSONG MAIN TAXI RANK ON NXUMALO STREET, TURN LEFT INTO NZWANZWA DRIVE, PROCEED AND TURN RIGHT INTO SOMPANE DRIVE, PROCEED AND TURN RIGHT INTO WEVERDIEND ROAD, DROP OFF AND LOAD, PROCEED AND TURN LEFT INTO SEVENTEETH AVENUE, TURN RIGHT INTO TENTH AVENUE, PROCEED AND ENTER THE WELVERDIEND MAIN TAXI RANK ON 10TH AVENUE,

RETURN BACK THE SAME ROUTE

7.1.1.1 KHUTSONG EXTENSION 3 MAIN TAXI RANK (NXUMALO STREET) (Origin), Carletonville Taxi Rank (EXT 7& 9) (Destination) - GPWRDMCUTA0334(10000E1001EW00049954)FROM KHUTSONG MAIN TAXI RANK ON NXUMALO STREET, TURN LEFT INTO NZWANZWA DRIVE, PROCEED AND TURN RIGHT INTO SOMPANE DRIVE, TURN LEFT INTO WELVERDIEND ROAD, PROCEED AND TURN RIGHT INTO R500, PROCEED AND TURN LEFT AFTER THE BRIDGE INTO STATION STREET, PROCEED AND TURN LEFT INTO PAUL KRUGER STREET, TURN RIGHT INTO ONYX DRIVE, TURN RIGHT INTO CORRONATION STREET, TURN LEFT INTO BLOUBERG STREET, DROP OFF AND PICK UP ALL THE WAY

AND RETURN ALONG THE SAME ROUTE

7.1.1.1 KHUTSONG EXTENSION 3 MAIN TAXI RANK (NXUMALO STREET) (Origin), Carletonville Taxi Rank (EXT 7& 9) (Destination) - GPWRDMCUTA0335(10000E1001EW00049955)FROM KHUTSONG MAIN TAXI RANK ON NXUMALO STREET, TURN LEFT INTO NZWANZWA DRIVE, PROCEED AND TURN RIGHT INTO SOMPANE DRIVE, TURN LEFT INTO WELVERDIEND ROAD, PROCEED AND TURN RIGHT INTO R500, PROCEED AND TURN LEFT AFTER THE BRIDGE INTO STATION STREET, PROCEED AND TURN LEFT INTO PAUL KRUGER STREET, TURN RIGHT INTO ONYX DRIVE, TURN RIGHT INTO CORRONATION STREET, TURN LEFT INTO BLOUBERG STREET, DROP OFF, PICK UP ALL THE WAY ON RETURN DROP OFF AND PICK UP AT CHECKER'S STORE

AND RETURN ALONG THE SAME ROUTE

7.1.1.1 CARLETONVILLE MAIN TAXI RANK (Origin), HARMONY GOLD MINE TAXI RANK (Destination) -GPWRDMCUTA0337(10000M1001EY00049956)FROM THE CARLETONVILLE MAIN TAXI RANK, TURN LEFT INTO ONYX DRIVE. PROCEED TO CHECKERS, DROP OFF AND LOAD, PROCEED AND TURN RIGHT INTO N12 / R29, PROCEED AND TURN LEFT INTO HARMONEY DRIVE, PROCEED INTO HARMONY MINE NO.1 TAXI RANK, DROP OFF AND PICK UP, RETURN TO HARMONY DRIVE AND PROCEED TO HARMONY MINE NO. 3 TAXI RANK DROP AND PICK UP,

RETURN THE SAME ROUTE

7.1.1.1 CARLETONVILLE MAIN TAXI RANK (Origin), KHUTSONG EXTENSION 3 MAIN TAXI RANK (NXUMALO STREET) (Destination) - GPWRDMCUTA0303(10000M10000E00049932)FROM CARLETONVILLE MAIN TAXI RANK)TURN RIGHT INTO ONYX DRIVE, PROCEED INTO AGATE STR, TURN RIGHT INTO AGNEW ROAD, TURN LEFT INTO N12 TO JOHANNESBURG, TURN RIGHT INTO R558, TURN LEFT AND PROCEED ACROSS RAILWAY LINE INTO LENASIA DRIVE, ENTER LENASIA MAIN TAXI RANK DROP OFF AND PROCEED INTO NERVANE DRIVE, TURN RIGHT INTO N12, TURN LEFT INTO SOUTH GATE SHOPPING MALL MAIN TAXI RANK, DROP OFF ONLY, RETURN TO N12, PROCEED AND TURN LEFT INTO RISSIK STREET, PROCEED AND TURN RIGHT INTO DE VILLIERS STR.. PROCEED AND TURN LEFT INTO WANDERES STREET, PROCEED AND TURN LEFT INTO PARK CITY MAIN TAXI RANK DROP OFF LOAD

AND BACK SAME ROUTE.

7.1.1.1 CARLETONVILLE MAIN TAXI RANK (Origin), Deelkraal Mine Taxi Rank (Deelkraal) (Destination) -GPWRDMCUTA0319(10000M10000700049935)FROM CARLETONVILLE MAIN TAXI RANK, TURN LEFT INTO ONYX DRIVE. PROCEED AND TURN RIGHT INTO N12/ R29, TURN LEFT INTO WELVERDIEND / EANDSRAND DRIVE, PROCEED AND TURN RIGHT INTO DEELKRAAL DRIVE, PROCEED AND TURN LEFT INTO DEELKRAAL VILLAGE, DROP OFF AND PICK UP AND PROCEED INTO DEELKRAAL MINE MAIN TAXI RANK DROP PICKUP

AND BACK SAME ROUTE.

7.1.1.1 CARLETONVILLE MAIN TAXI RANK (Origin), Blyvoor Mine Taxi Rank (Blyvoor Rank) (Destination) -GPWRDMCUTA0305(10000M10000C00049937)FROM CARLETONVILLE MAIN TAXI RANK, TURN LEFT, INTO ONYX DRIVE, PROCEED, TURN LEFT INTO DOLOMITE DRIVE, PROCEED AND TURN RIGHT INTO N12 / R 29, TURN LEFT INTO BLYVOOR DRIVE, TURN LEFT INTO BLYVOOR VILLAGE MAIN TAXI RANK, DROP OFF AND PICKUP, PROCEED TO NEW VILLAGE SETTLEMENT, TURN RIGHT INTO VALHALLA STREET DROP OFF AND PICK UP, PROCEED INTO 40TH AVE, PROCEED AND CURVE INTO 35TH AVENUE, PROCEED INTO NO. 2 AND NO. 3 MINE TAXI RANK DROP OFF PICKUP

AND BACK SAME ROUTE.

7.1.1.1 CARLETONVILLE MAIN TAXI RANK (Origin), Tshwane Main Taxi Rank (Bloed Street) (Destination) -GPWRDMCUTA0345(10000M1001EV10049938)FROM CARLETONVILLE MAIN TAXI RANK, TURN RIGHT INTO ONYX DRIVE, TURN LEFT INTO ANNAN ROAD, TURN LEFT INTO STATION STREET, TURN LEFT INTO TARLTON, PROCEED INTO R500 PASS TRAFFIC DEPARTMENT, PASS DE PAN SETTLEMENT, TURN RIGHT INTO N14, TURN RIGHT AT THE T-JUNCTION INTO HEKPOORT/KRUGERSDORP ROAD, TURN LEFT TO REJOIN N14, TURN LEFT AT 4 WAY- STOP AT MULDERSDRIFT GARAGE, DROP OFF ONLY PROCEED AND TURN LEFT INTO CENTURION MAIN TAXI RANK, DROP OFF ONLY, PROCEED INTO R28 AND ENTER BOSMAN STREET TURN RIGHT INTO SOUTHPANSBERG STREET AND ENTER BLOED STREET MAIN TAXI RANK DROP OFF,

RETURN: TURN LEFT INTO SCHUBBAT STREET, PROCEED TO R28, PROCEED AND RETURN BACK THE SAME ROUTE

7.1.1.1 CARLETONVILLE MAIN TAXI RANK (Origin), Baragwanath Hospital Main Taxi Rank (old Potchefstroom Road) (Destination) - GPWRDMCUTA0312(10000M10008210049939)FROM CARLETONVILLE MAIN TAXI RANK, TURN RIGHT INTO ONYX DRIVE, PROCEED INTO AGATE STREET, TURN RIGHT INTO AGNEW ROAD, TURN LEFT INTO N12 TO JOHANNESBURG, TURN LEFT INTO R68, TURN RIGHT INTO OLD POTCH RD (SOWETO), PROCEED PASS MOROKA POLICE STATION INTO BARAGWANATH HOSPITAL MAIN TAXI RANK, DROP OFF AND LOAD

AND BACK SAME ROUTE.

7.1.1.1 CARLETONVILLE MAIN TAXI RANK (Origin), Leratong Hospital Main Taxi Rank (Destination) -GPWRDMCUTA0315(10000M1000CO10049941)FROM CARLETONVILLE MAIN TAXI RANK, TURN RIGHT INTO ONYX DRIVE. PROCEED INTO AGATE STREET. TURN RIGHT INTO AGNEW ROAD, TURN LEFT INTO N12 TO JOHANNESBURG, TURN LEFT INTO R28, PROCEED PASS RANDFONTEIN INTO MAIN REEF ROAD TO KRUGERSDORP, TURN LEFT INTO MONUMENT ROAD, PROCEED INTO KRUGER STREET, TURN LEFT INTO LUIPAARD MAIN TAXI RANK DROP OFF ONLY AND PROCEED LEFT INTO PRETORIA STREET, PROCEED INTO KRUGERSDORP MAIN TAXI RANK, DROP OFF ONLY, PROCEED AND TURN RIGHT INTO R558, PROCEED INTO ADCOCK ROAD, PROCEED INTO LERATONG HOSPITAL MAIN TAXI RANK DROP AND LOAD,

BACK THE SAME ROUTE

7.1.1.2 CARLETONVILLE MAIN TAXI RANK (Origin), WESTONARIA MAIN TAXI RANK (DAVIES STREET) (Destination) -GPWRDMCUTA0338(10000M1000VO10049942)FROM CARLETONVILLE MAIN TAXI RANK, TURN RIGHT INTO ONYX DRIVE, PROCEED INTO AGATE STREET. TURN RIGHT INTO AGNEW ROAD, TURN LEFT INTO N12, PROCEED AND TURN RIGHT INTO BLIGNAUT LAAN, PROCEED INTO VAN REEBECK STREET, TURN LEFT INTO DAVIE STREET, PROCEED AND ENTER THE WESTONARIA MAIN TAXI RANK,

RETURN THE SAME ROUTE

7.1.1.2 CARLETONVILLE MAIN TAXI RANK (Origin), COROBRICKOR MAIN TAXI RANK (Destination) -GPWRDMCUTA0328(10000M1001F000049944)FROM CARLETONVILLE MAIN TAXI RANK, TURN RIGHT INTO ONYX DRIVE, PROCEED INTO AGATE STREET. TURN RIGHT INTO AGNEW ROAD, TURN LEFT INTO N12, PROCEED TO CEMENTATION, DROP OFF ONLY, PROCEED AND TURN RIGHT INTO LEEUWPOORT DRIVE, PROCEED TO LEEUWPOORT SQUATERS CAMP, PROCEED TO LEEUWPOORT MAIN TAXI RANK, DROP-PICKUP, AND REJOIN LEEUWPOORT DR. TURN RIGHT INTO N12, TURN LEFT INTO COROBRICKOR MAIN TAXI RANK

AND BACK THE SAME ROUTE

1) AOGPGP0122165 2) Mziwekhaya Jezile 7312075613085	3) 6466 EXT 3 , Khutsong, Carletonville, 2499
0	CARLETONVILLE UNITED TAXI ASSOCIATION
4) not available New OL6)	5) 1 x 13 (Seating) Gazette Number: GPGWR297(NEW APPLICATIONS) (05 Jul 2017)

7.1.) Proposed List of Routes

- 7.1.1.) Minibus taxi-type service
- 7.1.1.1. CARLETONVILLE MAIN TAXI RANK (Origin), KHUTSONG EXTENSION 3 MAIN TAXI RANK (NXUMALO STREET) (Destination) - GPWRDMCUTA0303(10000M10000E00049932)FROM CARLETONVILLE MAIN TAXI RANK)TURN RIGHT INTO ONYX DRIVE, PROCEED INTO AGATE STR, TURN RIGHT INTO AGNEW ROAD, TURN LEFT INTO N12 TO JOHANNESBURG, TURN RIGHT INTO R558, TURN LEFT AND PROCEED ACROSS RAILWAY LINE INTO LENASIA DRIVE, ENTER LENASIA MAIN TAXI RANK DROP OFF AND PROCEED INTO NERVANE DRIVE, TURN RIGHT INTO N12, TURN LEFT INTO SOUTH GATE SHOPPING MALL MAIN TAXI RANK, DROP OFF ONLY, RETURN TO N12, PROCEED AND TURN LEFT INTO RISSIK STREET, PROCEED AND TURN RIGHT INTO DE VILLIERS STR... PROCEED AND TURN LEFT INTO WANDERES STREET, PROCEED AND TURN LEFT INTO PARK CITY MAIN TAXI RANK DROP OFF LOAD

AND BACK SAME ROUTE.

7.1.1.2. CARLETONVILLE MAIN TAXI RANK (Origin), Deelkraal Mine Taxi Rank (Deelkraal) (Destination) -GPWRDMCUTA0319(10000M10000700049935)FROM CARLETONVILLE MAIN TAXI RANK, TURN LEFT INTO ONYX DRIVE. PROCEED AND TURN RIGHT INTO N12/ R29, TURN LEFT INTO WELVERDIEND / EANDSRAND DRIVE, PROCEED AND TURN RIGHT INTO DEELKRAAL DRIVE, PROCEED AND TURN LEFT INTO DEELKRAAL VILLAGE, DROP OFF AND PICK UP AND PROCEED INTO DEELKRAAL MINE MAIN TAXI RANK DROP PICKUP

AND BACK SAME ROUTE.

7.1.1.3. CARLETONVILLE MAIN TAXI RANK (Origin), Blyvoor Mine Taxi Rank (Blyvoor Rank) (Destination) -GPWRDMCUTA0305(10000M10000C00049937)FROM CARLETONVILLE MAIN TAXI RANK, TURN LEFT, INTO ONYX DRIVE, PROCEED, TURN LEFT INTO DOLOMITE DRIVE, PROCEED AND TURN RIGHT INTO N12 / R 29, TURN LEFT INTO BLYVOOR DRIVE, TURN LEFT INTO BLYVOOR VILLAGE MAIN TAXI RANK, DROP OFF AND PICKUP, PROCEED TO NEW VILLAGE SETTLEMENT, TURN RIGHT INTO VALHALLA STREET DROP OFF AND PICK UP, PROCEED INTO 40TH AVE, PROCEED AND CURVE INTO 35TH AVENUE, PROCEED INTO NO. 2 AND NO. 3 MINE TAXI RANK DROP OFF PICKUP

AND BACK SAME ROUTE.

7.1.1.4. CARLETONVILLE MAIN TAXI RANK (Origin), Tshwane Main Taxi Rank (Bloed Street) (Destination) -GPWRDMCUTA0345(10000M1001EV10049938)FROM CARLETONVILLE MAIN TAXI RANK, TURN RIGHT INTO ONYX DRIVE, TURN LEFT INTO ANNAN ROAD, TURN LEFT INTO STATION STREET, TURN LEFT INTO TARLTON, PROCEED INTO R500 PASS TRAFFIC DEPARTMENT, PASS DE PAN SETTLEMENT, TURN RIGHT INTO N14, TURN RIGHT AT THE T-JUNCTION INTO HEKPOORT/KRUGERSDORP ROAD, TURN LEFT TO REJOIN N14, TURN LEFT AT 4 WAY- STOP AT MULDERSDRIFT GARAGE, DROP OFF ONLY PROCEED AND TURN LEFT INTO CENTURION MAIN TAXI RANK, DROP OFF ONLY, PROCEED INTO R28 AND ENTER BOSMAN STREET TURN RIGHT INTO SOUTHPANSBERG STREET AND ENTER BLOED STREET MAIN TAXI RANK DROP OFF,

RETURN: TURN LEFT INTO SCHUBBAT STREET, PROCEED TO R28, PROCEED AND RETURN BACK THE SAME ROUTE

7.1.1.5. CARLETONVILLE MAIN TAXI RANK (Origin), Baragwanath Hospital Main Taxi Rank (old Potchefstroom Road) (Destination) - GPWRDMCUTA0312(10000M10008210049939)FROM CARLETONVILLE MAIN TAXI RANK, TURN RIGHT INTO ONYX DRIVE, PROCEED INTO AGATE STREET, TURN RIGHT INTO AGNEW ROAD, TURN LEFT INTO N12 TO JOHANNESBURG, TURN LEFT INTO R68, TURN RIGHT INTO OLD POTCH RD (SOWETO), PROCEED PASS MOROKA POLICE STATION INTO BARAGWANATH HOSPITAL MAIN TAXI RANK, DROP OFF AND LOAD

AND BACK SAME ROUTE.

7.1.1.6. CARLETONVILLE MAIN TAXI RANK (Origin), Leratong Hospital Main Taxi Rank (Destination) -GPWRDMCUTA0315(10000M1000CO10049941)FROM CARLETONVILLE MAIN TAXI RANK, TURN RIGHT INTO ONYX DRIVE. PROCEED INTO AGATE STREET. TURN RIGHT INTO AGNEW ROAD, TURN LEFT INTO N12 TO JOHANNESBURG, TURN LEFT INTO R28, PROCEED PASS RANDFONTEIN INTO MAIN REEF ROAD TO KRUGERSDORP, TURN LEFT INTO MONUMENT ROAD, PROCEED INTO KRUGER STREET, TURN LEFT INTO LUIPAARD MAIN TAXI RANK DROP OFF ONLY AND PROCEED LEFT INTO PRETORIA STREET, PROCEED INTO KRUGERSDORP MAIN TAXI RANK, DROP OFF ONLY, PROCEED AND TURN RIGHT INTO R558, PROCEED INTO ADCOCK ROAD, PROCEED INTO LERATONG HOSPITAL MAIN TAXI RANK DROP AND LOAD,

BACK THE SAME ROUTE

7.1.1.7. CARLETONVILLE MAIN TAXI RANK (Origin), WESTONARIA MAIN TAXI RANK (DAVIES STREET) (Destination) -GPWRDMCUTA0338(10000M1000VO10049942)FROM CARLETONVILLE MAIN TAXI RANK, TURN RIGHT INTO ONYX DRIVE, PROCEED INTO AGATE STREET. TURN RIGHT INTO AGNEW ROAD, TURN LEFT INTO N12, PROCEED AND TURN RIGHT INTO BLIGNAUT LAAN, PROCEED INTO VAN REEBECK STREET, TURN LEFT INTO DAVIE STREET, PROCEED AND ENTER THE WESTONARIA MAIN TAXI RANK,

RETURN THE SAME ROUTE

7.1.1.8. CARLETONVILLE MAIN TAXI RANK (Origin), COROBRICKOR MAIN TAXI RANK (Destination) -GPWRDMCUTA0328(10000M1001F000049944)FROM CARLETONVILLE MAIN TAXI RANK, TURN RIGHT INTO ONYX DRIVE, PROCEED INTO AGATE STREET. TURN RIGHT INTO AGNEW ROAD, TURN LEFT INTO N12, PROCEED TO CEMENTATION, DROP OFF ONLY, PROCEED AND TURN RIGHT INTO LEEUWPOORT DRIVE, PROCEED TO LEEUWPOORT SQUATERS CAMP, PROCEED TO LEEUWPOORT MAIN TAXI RANK, DROP-PICKUP, AND REJOIN LEEUWPOORT DR. TURN RIGHT INTO N12, TURN LEFT INTO COROBRICKOR MAIN TAXI RANK

AND BACK THE SAME ROUTE

7.1.1.9. CARLETONVILLE MAIN TAXI RANK (Origin), WELVERDIEND MAIN TAXI RANK (on 10th Avenue) (Destination) -GPWRDMCUTA0304(10000M10000100049945)FROM CARLETONVILLE MAIN TAXI RANK, TURN RIGHT INTO ONYX DRIVE, TURN LEFT INTO ANNAN ROAD, AND TURN LEFT INTO STATION STREET. PROCEED INTO OBERHOLZER MAIN TAXI RANK PICKUP ONLY, AND PROCEED PASS FRIENDLY SUPERMARKET, PROCEED INTO R501, PROCEED PASS WELVERDIEND POLICE STATION, OFFLOAD AND PICK UP, MAKE A U-TURN AT POLICE STATION AND REJOIN R501, TURN LEFT AND CROSS RAIL-LINE INTO 17TH AVENUE, TURN LEFT INTO 10TH AVENUE, TURN RIGHT INTO WELVERDIEND MAIN TAXI RANK AND

RETURN USING SAME ROUTE

7.1.1.1 CARLETONVILLE MAIN TAXI RANK (Origin), EAST DRIEFONTEIN MINE TAXI RANK (Driefontein) (Destination) -GPWRDMCUTA0321(10000M10000P00049946)FROM CARLETONVILLE MAIN TAXI RANK,TURN RIGHT INTO ONYX DRIVE, PROCEED INTO AGATE STREET, TURN RIGHT INTO AGNEW ROAD, TURN LEFT INTO N12, PROCEED TO CEMENTATION, DROP OFF, PROCEED AND TURN RIGHT INTO LEEUWPOORT DRIVE, TURN RIGHT INTO EAST DRIEFONTEIN MINE TAXI RANK AND

BACK THE SAME ROUTE.

- 7.1.1.1 CARLETONVILLE MAIN TAXI RANK (Origin), WESTDRIEFONTEIN MINE TAXI RANK (Westdriefontein) (Destination) -GPWRDMCUTA0322(10000M10000Q00049947)FROM CARLETONVILLE MAIN TAXI RANK, TURN RIGHT INTO ONYX DRIVE, PROCEED INTO AGATE STREET, TURN RIGHT INTO AGNEW ROAD, TURN LEFT INTO N12, TURN RIGHT INTO PRIVATE ROAD, DROP OFF AT MARRIED COUTERS, PROCEED TO NO. 4 MINE TAXI RANK, DROP OFF AND PICK UP, RETURN THE SAME ROUTE
- 7.1.1.1 CARLETONVILLE MAIN TAXI RANK (Origin), KHUTSONG EXTENSION 3 MAIN TAXI RANK (NXUMALO STREET) (Destination) - GPWRDMCUTA0331(10000M10000E00049948)FROM CARLTONVILLE MAIN TAXI RANK, LOAD, TURN RIGHT INTO ONYX DRIVE, TURN LEFT ANNAN ROAD,TURN LEFT INTO SOUTH STREET, TURN RIGHT INTO ADA STREET, PROCEED AND TURN LEFT INTO WELVERDIEND ROAD, TURN LEFT INTO KHUTSONG SOUTH MAIN TAXI RANK. DROP AND PICK UP, TURN RIGHT INTO SOMPANO STREET, PROCEED AND TURN LEFT INTO MOFOBE STREET, TURN LEFT INTO NXUMALO DRIVE, PROCEED AND TURN RIGHT INTO NZWANZWA DRIVE, TURN LEFT INTO NXUMALO DRIVE, PROCEED INTO KHUTSONG MAIN TAXI RANK ON NXUMALO STREET, DROP OFF AND LOAD,

RETURN THE SAME ROUTE

7.1.1.1 CARLETONVILLE MAIN TAXI RANK (Origin), Khutsong South Taxi Rank (Khutsong South) (Destination) -GPWRDMCUTA0303A(10000M10000800049949)FROM CARLTONVILLE MAIN TAXI RANK, LOAD, TURN RIGHT INTO ONYX DRIVE, TURN LEFT INTO ANNAN ROAD, PROCEED AND TURN LEFT INTO SOUTH STREET, TURN

RIGHT INTO ADA STREET, PROCEED AND TURN RIGHT INTO OBERHOLZER MAIN TAXI RANK, LOAD AND PROCEED PASS TRAFFIC DEPARTMENT AND JOIN R500, TURN LEFT INTO WELVERDIEND ROAD AND PROCEED TO WATERSEDGE GARAGE, DROP OFF, PROCEED TO LIVING GOLD, DROP OFF AND LOAD, PROCEED AND TURN LEFT INTO KHUTSONG SOUTH MAIN TAXI RANK, DROP OFF AND LOAD ALTERNATE TO ROUTE GPWRDMCUTA0303

7.1.1.1 CARLETONVILLE MAIN TAXI RANK (Origin), MPONENG MINE TAXI RANK (Western Deep levels South) (Destination) -GPWRDMCUTA0324(10000M1001EZ00049950)FROM CARLTONVILLE MAIN TAXI RANK, TURN RIGHT INTO ONYX DRIVE, TURN RIGHT INTO ANNAN ROAD, PROCEED INTO R500, PROCEED TO WALMASERU SETTLEMENT, DROP OFF AND PICK UP, TURN RIGHT INTO PRIVATE ROAD AND PROCEED TO MPONENG MINE TAXI RANK AND

RETURN THE SAME ROUTE

- 7.1.1.1 CARLETONVILLE MAIN TAXI RANK (Origin), DEPAN FARMS AND BRANDVLEI FARMS (Destination) -GPWRDMCUTA0329(10000M1001F100049951)FROM CARLTONVILLE MAIN TAXI RANK, TURN RIGHT ONXY DRIVE, TURN RIGHT INTO ANNAN ROAD, PROCEED INTO STATION STREET, TURN LEFT INTO VAN ZYL STREET, LOAD, TURN LEFT INTO ADA ROAD, PROCEED INTO R500, PROCEED TO DEPAN FARMS, DROP OFF AND LOAD, PROCEED PASS FOURWAY STOP, TURN RIGHT INTO KRUGERSDORP ROAD, PROCEED TO BRANDTVLEI, DROP OFF AND PICK UP AT BRANDTVLEI GARAGE, MAKE A U-TURN AND RETURN BACK THE SAME ROUTE
- 7.1.1.1 CARLETONVILLE MAIN TAXI RANK (Origin), NEW INDUSTRIAL (HAWLAGE STREET TAXI RANK) (Destination) -GPWRDMCUTA0333(10000M1001EX00049952)FROM CARLTONVILLE MAIN TAXI RANK,TURN RIGHT INTO ONYX DRIVE, PROCEED INTO ARGATE STREET, TURN RIGHT INTO AGNEW ROAD, PROCEED ACROSS RAILWAY LINE, TURN LEFT INTO HAWLAGE STREET, PROCEED AND ENTER INTO INDUSTRIA AREA HAWLAGE STREET TAXI RANK,

RETURN THE SAME ROUTE

7.1.1.1 KHUTSONG EXTENSION 3 MAIN TAXI RANK (NXUMALO STREET) (Origin), WELVERDIEND MAIN TAXI RANK (on 10th Avenue) (Destination) - GPWRDMCUTA0336(10000E10000100049953)FROM KHUTSONG MAIN TAXI RANK ON NXUMALO STREET, TURN LEFT INTO NZWANZWA DRIVE, PROCEED AND TURN RIGHT INTO SOMPANE DRIVE, PROCEED AND TURN RIGHT INTO WEVERDIEND ROAD, DROP OFF AND LOAD, PROCEED AND TURN LEFT INTO SEVENTEETH AVENUE, TURN RIGHT INTO TENTH AVENUE, PROCEED AND ENTER THE WELVERDIEND MAIN TAXI RANK ON 10TH AVENUE,

RETURN BACK THE SAME ROUTE

7.1.1.1 KHUTSONG EXTENSION 3 MAIN TAXI RANK (NXUMALO STREET) (Origin), Carletonville Taxi Rank (EXT 7& 9) (Destination) - GPWRDMCUTA0334(10000E1001EW00049954)FROM KHUTSONG MAIN TAXI RANK ON NXUMALO STREET, TURN LEFT INTO NZWANZWA DRIVE, PROCEED AND TURN RIGHT INTO SOMPANE DRIVE, TURN LEFT INTO WELVERDIEND ROAD, PROCEED AND TURN RIGHT INTO R500, PROCEED AND TURN LEFT AFTER THE BRIDGE INTO STATION STREET, PROCEED AND TURN LEFT INTO PAUL KRUGER STREET, TURN RIGHT INTO ONYX DRIVE, TURN RIGHT INTO CORRONATION STREET, TURN LEFT INTO BLOUBERG STREET, DROP OFF AND PICK UP ALL THE WAY

AND RETURN ALONG THE SAME ROUTE

7.1.1.1 KHUTSONG EXTENSION 3 MAIN TAXI RANK (NXUMALO STREET) (Origin), Carletonville Taxi Rank (EXT 7& 9) (Destination) - GPWRDMCUTA0335(10000E1001EW00049955)FROM KHUTSONG MAIN TAXI RANK ON NXUMALO STREET, TURN LEFT INTO NZWANZWA DRIVE, PROCEED AND TURN RIGHT INTO SOMPANE DRIVE, TURN LEFT INTO WELVERDIEND ROAD, PROCEED AND TURN RIGHT INTO R500, PROCEED AND TURN LEFT AFTER THE BRIDGE INTO STATION STREET, PROCEED AND TURN LEFT INTO PAUL KRUGER STREET, TURN RIGHT INTO ONYX DRIVE, TURN RIGHT INTO CORRONATION STREET, TURN LEFT INTO BLOUBERG STREET, DROP OFF, PICK UP ALL THE WAY

ON RETURN DROP OFF AND PICK UP AT CHECKER'S STORE

AND RETURN ALONG THE SAME ROUTE

7.1.1.2 CARLETONVILLE MAIN TAXI RANK (Origin), HARMONY GOLD MINE TAXI RANK (Destination) -GPWRDMCUTA0337(10000M1001EY00049956)FROM THE CARLETONVILLE MAIN TAXI RANK, TURN LEFT INTO ONYX DRIVE. PROCEED TO CHECKERS, DROP OFF AND LOAD, PROCEED AND TURN RIGHT INTO N12 / R29, PROCEED AND TURN LEFT INTO HARMONEY DRIVE, PROCEED INTO HARMONY MINE NO.1 TAXI RANK, DROP OFF AND PICK UP, RETURN TO HARMONY DRIVE AND PROCEED TO HARMONY MINE NO. 3 TAXI RANK DROP AND PICK UP,

RETURN THE SAME ROUTE

7.1.1.2 CARLETONVILLE MAIN TAXI RANK (Origin), JOHANNESBURG PARK CITY MAIN TAXI RANK (Destination) -GPWRDM(CUTA)0313(10000M1001S010119737)FROM CARLETONVILLE MAIN TAXI RANK)TURN RIGHT INTO ONYX DRIVE, PROCEED INTO AGATE STR, TURN RIGHT INTO AGNEW ROAD, TURN LEFT INTO N12 TO JOHANNESBURG, TURN RIGHT INTO R558, TURN LEFT AND PROCEED ACROSS RAILWAY LINE INTO LENASIA DRIVE, ENTER LENASIA MAIN TAXI RANK DROP OFF AND PROCEED INTO NERVANE DRIVE, TURN RIGHT INTO N12, TURN LEFT INTO SOUTH GATE SHOPPING MALL MAIN TAXI RANK, DROP OFF ONLY, RETURN TO N12, PROCEED AND TURN LEFT INTO RISSIK STREET, PROCEED AND TURN RIGHT INTO DE VILLIERS STR.. PROCEED AND TURN LEFT INTO WANDERES STREET, PROCEED AND TURN LEFT INTO PARK CITY MAIN TAXI RANK DROP OFF LOAD

AND BACK SAME ROUTE.

9

4) not available New OL

6)

- 7.1.) Proposed List of Routes
- 7.1.1.) Minibus taxi-type service
- 7.1.1.1. TOEKOMSRUS TEMPORARY ALLOCATED TAXI RANK (DIAMANT STREET) (Origin), RANDFONTEIN STATION MAIN TAXI RANK (VIA AUREUS INDUSTRIAL AREA) (Destination) -GPWRDMRTTA1702(1001HQ1001GB00051207)FROM TOEKOMSRUS DIAMANT STREET TAXI RANK, LOAD, TURN RIGHT INTO RETIEF STREET, PROCEED INTO AUREUS INDUSTRIAL AREA ON VOLVO STREET. PROCEED TO CHRYSLER STREET, TURN RIGHT INTO FIAT STREET, TURN LEFT INTO HONDA STREET TURN RIGHT INTO FEDLER STREET, AND TURN LEFT INTO SECOND STREET, TURN RIGHT INTO RAILWAY STREET AND ENTER RANDFONTEIN STATION TAXI RANK, DROP OFF AND LOAD.

5) 1 x 14 (Seating)

Gazette Number:

3) 1448 GOLD STREET, RANDFONTEIN, WEST RAND,

GPGWR297(NEW APPLICATIONS)

1852 Randfontein Toekomsrus Taxi Association

(05 Jul 2017)

RETURN:

PROCEED INTO STATION STREET, TURN RIGHT INTO SEVENTH STREET, PROCEED TO VILLAGE SQUARE, TURN RIGHT INTO PARK STREET, TURN LEFT INTO FEDLER STREET, TURN RIGHT INTO MAIN REEF ROAD, TURN LEFT INTO RETIEF STREET, TURN LEFT INTO TOEKOMSRUS DIAMANT STREET TAXI RANK, DROP OFF AND LOAD.

- 7.1.1.2. MOHLAKENG MAIN TAXI RANK (@ Four Square shopping complex) (Origin), HARMONY GOLD MINE TAXI RANK (Destination) - GPWRDMRTTA1705(1001FZ135GO000051209)FROM MOHLAKENG MAIN TAXI RANK AT FOURSQUARE SHOPPING MALL, LOAD, TURN RIGHT INTO RALERATO STREET, PROCEED PASS MUNICIPALITY OFFICES, PROCEED AND EXIT MOHLAKENG TOWNSHIP, TURN RIGHT INTO ZUURBEKOM ROAD, PROCEED PASS TOEKOMSRUS, PROCEED PASS MOHLAKENG EXTENSION SEVEN, PROCEED AND TURN RIGHT INTO COOKE 1 MINE TAXI RANK, DROP OFF AND LOAD, AND TURN BACK TO ZUURBEKOM ROAD, PROCEED AND TURN RIGHT INTO ZUURBEKOM ROAD, PROCEED AND TURN RIGHT INTO ZUURBEKOM ROAD, PROCEED AND TURN RIGHT INTO ZUURBEKOM ROAD, PROCEED AND TURN LEFT INTO COOKE 2 MINE TAXI RANK, DROP OFF AND LOAD, PROCEED TO COOKE 3 MINE TAXI RANK, DROP OFF AND LOAD. RETURN BACK ON SAME ROUTE.
- 7.1.1.3. RANDFONTEIN STATION MAIN TAXI RANK (Origin), LERATON HOSPITAL TAXI RANK (Destination) -GPWRDMRTTA1706(1001G11001G500051210)FROM RANDFONTEIN STATION MAIN TAXI RANK, LOAD, TURN LEFT INTO RAILWAY STREET, PROCEED AND TURN LEFT INTO MAIN REEF ROAD. PROCEED AND TURN RIGHT INTO OLD MAIN REEF, PROCEED TO AZAADVILLE, DROP OFF AND LOAD, PROCEED PASS POWER STATION, DROP OFF AND LOAD AT KAGISO MALL, PROCEED, PROCEED UNTILL T-JUNCTION, TURN RIGHT INTO GEBA ROAD, PROCEED TO THE ROBOTS, DROP OFF AND LOAD, TURN LEFT INTO MAIN REEF ROAD. PROCEED AND TURN LEFT INTO ADCOCK ROAD, PROCEED AND TURN LEFT INTO LERATONG HOSPITAL MAIN TAXI RANK, DROP OFF AND LOAD BACK THE SAME ROUTE
- 7.1.1.4. TOEKOMSRUS TEMPORARY ALLOCATED TAXI RANK (DIAMANT STREET) (Origin), DEVLAND INDUSTRIAL AREA @ METRO SHOPPING MALL (Destination) - GPWRDMRTTA1707(1001HQ1001HR00051212)FROM TOEKOMSRUS TEMPORARY ALLOCATED TAXI RANK AT DIAMONT STREET, LOAD, TURN LEFT INTO GOLD STREET, PROCEED AND TURN LEFT INTO R559, TURN RIGHT INTO R558, TURN LEFT INTO N12, PROCEED ONTO MAIN ROAD, DROP OFF, TURN LEFT INTO GOLDEN HIGHWAY, TURN LEFT INTO THE DEVLAND INDUSTRIAL AREA AT METRO SHOPPING CENTER, DROP OFF AND LOAD.

RETURN USING SAME ROUTE

7.1.1.5. RANDFONTEIN STATION MAIN TAXI RANK (Origin), CARLETONVILLE MAIN TAXI RANK (Destination) -GPWRDMRTTA1711(1001G110000M10051214)FROM RANDFONTEIN STATION MAIN TAXI RANK, LOAD, TURN RIGHT INTO STATION STREET, TURN LEFT INTO SUTHERLAND STREET, TURN RIGHT INTO FEDLER STREET, PROCEED AND TURN RIGHT INTO MERCEDES ROAD, PROCEED AND TURN RIGHT INTO R559, PROCEED PASS FINSBURY, PROCEED PASS HIGHWAY SPAR, PROCEED PASS VLEIKOP, PROCEED AND TURN RIGHT INTO R501, PROCEED PASS BLYBANK, PROCEED AND JOIN RAILWAY STREET, PROCEED AND TURN LEFT INTO ANNAN ROAD, PROCEED AND TURN RIGHT AT FOURWAY STOP INTO ONYX DRIVE, TURN LEFT INTO CARLTONVILLE MAIN TAXI RANK, DROP OFF AND LOAD. RETURN USING SAME ROUTE

7.1.1.6. TOEKOMSRUS TEMPORARY ALLOCATED TAXI RANK (DIAMANT STREET) (Origin), RANDFONTEIN STATION MAIN TAXI RANK (Destination) - GPWRDMRTTA1701(1001HQ1001G100050572)FROM TOEKOMSRUS DIAMANT STREET TAXI RANK, LOAD, TURN RIGHT INTO RETIEF SRTEET, TURN RIGHT INTO MAIN REEF ROAD, TURN LEFT INTO SECOND STREET, TURN RIGHT INTO VILLAGE STREET, DROP OFF, PROCEED AND TURN LEFT INTO SUTHERLAND AVENUE, DROP OFF AT STUBB STREET, TURN LEFT INTO RAILWAY STREET, ENTER INTO THE RANDFONTEIN STATION MAIN TAXI RANK, DROP OFF AND LOAD. RETURN. AS FOLLOWS: ENTER RAILWAY STREET, TURN LEFT INTO SECOND STREET, TURN RIGHT INTO FEDLER STREET, TURN LEFT INTO FIRST STREET, TURN RIGHT INTO MAIN REEF ROAD, TURN LEFT INTO RETIEF STREET, TURN LEFT INTO TOEKOMSRUS DIAMANT STREET TAXI RANK.

ALTERNATE ROUTE: FROM DAIMANT STREET, TURN RIGHT INTO RETIEF STREET, PROCEED INTO MAIN REEF ROAD, TURN RIGHT AND PROCEED TO CBD VILLAGE STREET TAXI RANK, DROP OFF AND LOAD. RETURN THE SAME ROUTE

7.1.1.7. TOEKOMSRUS TEMPORARY ALLOCATED TAXI RANK (DIAMANT STREET) (Origin), KRUGERSDORP TEMPORARY ALLOCATED TAXI RANK (COMMISSIONER STREET) (Destination) -GPWRDMRTTA1703(1001HQ1001HS10050574)FROM TOEKOMSRUS DIAMANT STREET TAXI RANK, LOAD, TURN RIGHT INTO RETIEF STREET, TURN RIGHT INTO MAIN REEF ROAD, PROCEED ONTO THE R28, TURN LEFT INTO MILLS STREET, PROCEED AND TURN LEFT INTO KRUGER STREET, DROP OFF, PROCEED ACROSS LUIPAARD STREET. DROP OFF, PROCEED ACROSS OCKER STREET, DROP OFF, PROCEED AND TURN RIGHT INTO KRUGERSDORP COMMISSIONER STREET TEMPORARY ALLOCATED TAXI RANK, DROP OFF AND LOAD. AND RETURN SAME ROUTE.

1) AOGPGP0122208 2) OG MJALI 7306075343081 2	3) 716 IKHAYALETHU, KHUTSONG, CARLETONVILLE, 2499 BLACK UNION OF SOUTHERN AFRICA TAXI OPERATORS
4) not available New OL6)	5) 1 x 13 (Seating) Gazette Number: GPGWR297(NEW APPLICATIONS) (05 Jul 2017)

7.1.) Proposed List of Routes

7.1.1.) Minibus taxi-type service

- 7.1.1.1. CARLETONVILLE MAIN TAXI RANK (Origin), BLYBANK MAIN TAXI RANK (Destination) -GPWRDMBUSATO0103(10000M1001IE00050841)FROM CARLTONVILLE MAIN TAXI RANK, LOAD, TURN RIGHT INTO ONYX DRIVE, TURN LEFT INTO ANNAN ROAD, TURN RIGHT INTO STATION STREET, PROCEED AND JOIN R501, TURN RIGHT INTO SEALYHAM LAAN, TURN RIGHT INTO PELICAN STREET AND TURN RIGHT INTO QUAIL STREET, ENTER THE BLYBANK TAXI RANK ON QUAIL STREET, DROP OFF AND LOAD AND RETURN BACK TO CARLTONVILLE MAIN TAXI RANK ON THE SAME ROUTE
- 7.1.1.2. CARLETONVILLE MAIN TAXI RANK (Origin), Randfontein Station (Randfontein) (Destination) -GPWRDM(BUSATO)0101(10000M1000C110048559)FROM CARLTONVILLE MAIN TAXI RANK, LOAD, TURN RIGHT INTO ONYX DRIVE; TURN LEFT INTO ANNAN ROAD, TURN RIGHT INTO STATION STREET, EXITING INTO R501 ROAD TO RANDFONTEIN. TURN LEFT INTO MERCEDES STREET, TURN LEFT INTO FEDLER STREET, TURN LEFT INTO SECOND STREET AND TURN RIGHT INTO STATION STREET TAXI RANK, DROP OFF AND LOAD AND RETURN BACK TO CARLTONVILLE MAIN TAXI RANK THE SAME ROUTE
- 7.1.1.3. CARLETONVILLE MAIN TAXI RANK (Origin), MARABASTAD MAIN TAXI RANK (Destination) -GPWRDM(BUSATO)0106(10000M1000LO10048562)FROM CARLTONVILLE MAIN TAXI RANK, LOAD, TURN RIGHT INTO ONYX RYLAAN, TURN LEFT INTO ANNAN ROAD, PROCEED AND TURN LEFT INTO STATION STREET, TURN RIGHT INTO ADA STREET, PROCEED INTO R500, PROCEED INTO R47,TURN RIGHT INTO R24, PROCEED INTO R563,TURN LEFT INTO R47, PROCEED AND JOIN R28. TURN LEFT INTO R511, ENTER CHURCH STREET AND ENTER PRETORIA (MARABASTAD) TAXI RANK, DROP OFF AND LOAD, AND RETURN BACK THE SAME ROUTE TO CARLETONVILLE.

7.1.1.4. CARLETONVILLE MAIN TAXI RANK (Origin), EVATON TEMPORARY ALLOCATED TAXI RANK (Destination) -GPWRDM(BUSATO)0102(10000M1205SE10048565)FROM CARLTONVILLE MAIN TAXI RANK, LOAD TURN LEFT INTO OSMIUM STREET, TURN RIGHT INTO ANNAN ROAD, EXITING INTO R500 ROAD TO PARYS, TURN LEFT INTO RAATSAKRAAL ROAD AND TURN LEFT INTO GOLDEN HIGHWAY R553, TURN RIGHT INTO MOSHOESHOE STREET, TURN RIGHT INTO ADAMS STREET AND TURN LEFT INTO WEST STREET, ENTERING THE EVATON MAIN TAXI RANK, DROP OFF AND LOAD AND RETURN BACK TO CARLETONVILLE MAIN TAXI RANK.

1) AOGPGP0122	215 2) Isaac Tshotlego Seakantwa	3) Box 4620, Brits, E	BRITS, 0250 KRUGERSDORP &
5	4808175602087	DISTRICT TAXI L	JNION
 4) not available 6) 	New OL		GPGWR297(NEW APPLICATIONS) (05 Jul 2017)

7.1.) Proposed List of Routes

7.1.1.) Minibus taxi-type service

7.1.1.1. KAGISO (Kagiso Ext) (Origin), Luipaardsvlei (Krugersdorp) (Destination) -

GPWRDM(KRUDITU)0802(135EVF1204SM00132916)FROM KAGISO EXT.12 TEMPORARY ALLOCATED TAXI RANK, LOAD, TURN RIGHT INTO GEBA STREET, PROCEED AND PASS MAIN REEF ROAD, LOAD AND OFFLOAD, PROCEED AND TURN LEFT INTO SEBENZISA DRIVE, PROCEED AND TURN RIGHT INTO KAGISO AVENUE, PROCEED TO KAGISO 1, TURN RIGHT INTO DASTILE STREET, PROCEED AND TURN LEFT INTO AINSLIE AVENUE, PROCEED AND TURN LEFT INTO MACLEAN STREET, PROCEE AND TURN RIGHT INTO TUDOR ROAD, PROCEED AND TURN LEFT INTO MACLEAN STREET, PROCEE AND TURN RIGHT INTO TUDOR ROAD, PROCEED AND TURN LEFT INTO STATION ROAD, PROCEED AND TURN RIGHT INTO WINSOR ROAD, PROCEED AND TURN MAIN REEF ROAD, PROCEE AND TURN RIGHT INTO BARRAT ROAD, PROCEED AND TURN RIGHT INTO THE LUIPAARDSVLEI STATION MAIN TAXI RANK, DROP OFF AND LOAD

DROP OFF AND PICK UP ALONG THE ROUTE.

RETURN ROUTE THE SAME UNTIL SEBENZISA DRIVE:

TURN RIGHT INTO SEBENZISA DRIVE, PROCEED TO RIVERSIDE, TURN LEFT INTO MOOROSI STREET, PROCEED AND TURN LEFT INTO THEMBA DRIVE, PROCEED AND TURN RIGHT INTO KAGISO AVENUE, PROCEED PASS KAGISO MALL, PROCEED AND PASS OLD RANDFONTEIN ROAD, PROCEED AND PASS KAGISO EXT 9, PROCEED INTO SAN PIPER STREET, PROCEED AND TURN LEFT INTO GEBA STREET, PROCEED AND TURN RIGHT INTO KAGISO EXT. 12 TEMPORARY ALLOCATED TAXI RANK, DROP OFF AND LOAD.

7.1.1.2. KRUGERSDORP STATION MAIN TAXI RANK (Origin), Burgersfort Taxi Rank (Destination) -

GPWRDM(KRUDITU)0824(1000CE5000ZA10132917) FROM KAGISO LERATONG MAIN TAXI RANK LOAD, TURN RIGHT INTO ADCOCK STREET, TURN RIGHT INTO MAIN REEF ROAD TO RANDFONTEIN, PROCEED AND TURN RIGHT INTO M13 PROCEED STRAIGHT AND JOIN R28, PROCEED STRAIGHT AND JOIN N1, OFF RAMP INTO ZAMBEZI TURN LEFT INTO MOLOTO ROAD PROCEED AND TURN RIGHT INTO DENNILTON GROBLERSDAL ROAD PROCEED STRAIGHT AND TURN LEFT INTO R25, PROCEED STRAIGHT AND PASS GROBLERSDAL, PASS MOTETEMA, PASS TAFELKOP, PROCEED TO JANE FURSE PROCEED STRAIGHT INTO BURGERSFORT TAXI RANK, DROP OFF AND LOAD

RETURN BACK THE SAME ROUTE.

FROM KRUGERSDORP MAIN TAXI RANK LOAD, PROCEED STRAIGHT INTO FOUNTAIN STREET, TURN RIGHT INTO VON BRANDIS STREET, TURN RIGHT INTO FOURTH AVENUE, TURN LEFT INTO ROBERT BROOM STREET, TURN RIGHT INTO R563, PROCEED INTO FOURWAY STOP, PROCEED AND PASS STERKFONTEIN HOSPITAL, PROCEED STRAIGHT INTO MARUPENG, PROCEED STRAIGHT INTO FESTIVE, PROCEED AND TURN LEFT INTO R560 TO BEKKERSKOOL, PROCEED STRAIGHT INTO SCHUMBURG SCHOOL, PROCEED STRAIGHT AND PASS SKEERPOORT DROP OF AND LOAD, PROCEED AND TURN LEFT INTO R511, TURN RIGHT INTO CROCODILE ROAD, PROCEED STRAIGHT INTO BRITS MAIN TAXI RANK DROP OFF AND LOAD, AND RETURN BACK SAME ROUTE TO KRUGERSDORP MAIN TAXI RANK.

- 7.1.1.3. MAIN REEF (R28) (Krugersdorp) (Origin), R375 (Mareetsane) (Destination) -GPWRDM(KRUDITU)0816(135HA8632MQD10132918)FROM LUIPAARDSVLEI (MAIN REEF ROAD) TAXI RANK LOAD, TURN RIGHT MAIN REEF ROAD ONTO R28, TURN INTO DUNCAN, TURN RIGHT INTO BOTHA. PROCEED TO R47, PASS VENTERSDORP VIA COLIGNY, AND TURN RIGHT INTO R505. PROCEED AND TURN LEFT INTO R61 WHICH BECOMES R11. PROCEED AND TURN RIGHT INTO R375. TURN LEFT ONTO GRAVEL ROAD INTO KHUNWANA AND RETURN ON THE SAME ROUTE.
- 7.1.1.4. KAGISO EXT. 12 TEMPORARY ALLOCATED TAXI RANK (Origin), MONUMENT ATHOS CENTER TEMPORARY TAXI RANK (Destination) - GPWRDMKRUDITU0815(1001GF1001GL00050261)FROM KAGISO EXT. 12 TEMPORARY ALLOCATED TAXI RANK, TURN RIGHT INTO GEBA STREET, PROCEED AND CROSS MAIN REEF ROAD, LOAD AND PROCEED AND TURN LEFT INTO SEBENZISA DRIVE, PROCEED AND TURN RIGHT INTO KAGISO AVENUE, PROCEED TO KAGISO 1, TURN RIGHT INTO DASTILE STREET, PROCEED AND TURN LEFT INTO AINSLIE AVE, PROCEED AND TURN LEFT INTO MACLEAN STREET, PROCEED AND TURN RIGHT INTO TUDOR ROAD, PROCEED AND TURN LEFT INTO STATION ROAD, PROCEED AND TURN RIGHT INTO WINSOR ROAD, PROCEED

AND TURN LEFT MAIN REEF ROAD, PROCEED AND TURN RIGHT INTO BARRAT ROAD, TURN LEFT RESNICK STREET, PROCEED AND TURN LEFT INTO VOORTREKKER ROAD, PROCEED AND TURN RIGHT INTO ATHOS CENTER TEMPORARY ALLOCATED TAXI RANK.RETURN USING SAME ROUTE.

7.1.1.5. KAGISO EXT. 12 TEMPORARY ALLOCATED TAXI RANK (Origin), KRUGERSDORP MAIN TAXI RANK (Pretoria Street) (Destination) - GPWRDMKRUDITU0802(1001GF1000CD00050262)FROM KAGISO EXT. 12 TEMPORARY ALLOCATED TAXI RANK, TURN RIGHT INTO GEBA STREET, PROCEED AND PASS MAIN REEF ROAD, LOAD AND OFFLOAD, PROCEED AND TURN LEFT INTO SEBENZISA DRIVE, PROCEED AND TURN RIGHT INTO KAGISO AVENUE, PROCEED TO KAGISO 1, TURN RIGHT INTO DASTILE STREET, PROCEED AND TURN LEFT INTO AINSLIE AVE, PROCEED AND TURN LEFT INTO MACLEAN STREET, PROCEE AND TURN RIGHT INTO TUDOR ROAD, PROCEED AND TURN LEFT INTO STATION ROAD, PROCEED AND TURN RIGHT INTO TODOR ROAD, DAND TURN RIGHT INTO R28 PAARDEKRAAL ROAD, TURN LEFT INTO COMMISSIONER STREET, TURN RIGHT INTO FOUNTAIN STREET, PROCEED AND TURN RIGHT INTO PRETORIA STREET, PROCEED AND TURN RIGHT INTO R28 PAARDEKRAAL ROAD, TURN LEFT INTO COMMISSIONER STREET, TURN RIGHT INTO FOUNTAIN STREET, PROCEED AND TURN RIGHT INTO PRETORIA STREET, PROCEED AND TURN RIGHT INTO FOUNTAIN STREET, PROCEED AND TURN RIGHT INTO PRETORIA STREET, PROCEED AND TURN RIGHT INTO FOUNTAIN STREET, PROCEED AND TURN RIGHT INTO PRETORIA STREET, PROCEED AND TURN RIGHT INTO FOUNTAIN STREET, PROCEED AND TURN RIGHT INTO PRETORIA STREET, PROCEED AND TURN RIGHT INTO FOUNTAIN STREET, PROCEED AND TURN RIGHT INTO PRETORIA STREET, PROCEED AND TURN RIGHT INTO FOUNTAIN STREET, PROCEED AND TURN RIGHT INTO PRETORIA STREET, PROCEED AND TURN RIGHT INTO FOUNTAIN STREET, PROCEED AND TURN RIGHT INTO PRETORIA STREET, PROCEED AND TURN RIGHT INTO FOUNTAIN STREET, PROCEED AND TURN RIGHT INTO PRETORIA STREET, PROCEED AND TURN RIGHT INTO FOUNTAIN STREET, PROCEED AND TURN RIGHT INTO PRETORIA STREET, PROCEED AND FOUNTAIN STREET, PROCEED AND TURN RIGHT INTO PRETORIA STREET, PROCEED AND ENTER THE KRUGERSDORP PRETORIA STREET MAIN TAXI RANK.

ALTENATIVE ROUTE:

FROM CNR SEBENZISA AND KAGISO DRIVE MINI RANK, TURN LEFT INTO SEBENZISA DRIVE, PROCEED AND PASS KAGISO AVENUE, PROCEED AND TURN LEFT INTO MOOROSI STREET, PROCEED AND TURN LEFT INTO THEMBA DRIVE, PROCEED AND TURN LEFT INTO KAGISO AVENUE, PROCEED AND TURN LEFT INTO OTLEGA DRIVE, PROCEED AND TURN RIGHT INTO K13, PROCEED INTO PAARDEKRAAL DRIVE R28, PROCEED AND TURN LEFT INTO LUIPAARD STREET, PROCEED AND TURN RIGHT INTO MARKET STREET, PROCEED AND TURN LEFT INTO COMMISSIONER STREET, PROCEED AND TURN RIGHT INTO FOUNTAIN STREET, PROCEED AND ENTER THE KRUGERSDORP PRETORIA STREET MAIN TAXI RANK.

7.1.1.6. KAGISO EXT. 12 TEMPORARY ALLOCATED TAXI RANK (Origin), KRUGERSDORP KEY-WEST SHOPPING CENTER MAIN TAXI RANK (Destination) - GPWRDMKRUDITU0809(1001GF1000CG00050263)FROM KAGISO EXT. 12 TEMPORARY ALLOCATED TAXI RANK, TURN RIGHT INTO GEBA STREET, PROCEED AND PASS MAIN REEF ROAD, LOAD AND OFFLOAD, PROCEED AND TURN LEFT INTO SEBENZISA DRIVE, PROCEED AND TURN RIGHT INTO KAGISO AVENUE, PROCEED TO KAGISO 1, TURN RIGHT INTO DASTILE STREET, PROCEED AND TURN RIGHT INTO AINSLIE AVE, PROCEED AND TURN LEFT INTO MACLEAN STREET, PROCEED AND TURN RIGHT INTO TUDOR ROAD, PROCEED AND TURN LEFT INTO MACLEAN STREET, PROCEED AND TURN RIGHT INTO TUDOR ROAD, PROCEED AND TURN LEFT INTO MAIN REEF ROAD, PROCEED AND TURN RIGHT INTO WINSOR ROAD, PROCEED AND TURN LEFT INTO MAIN REEF ROAD, PROCEED AND TURN RIGHT INTO BARRAT ROAD, TURN LEFT RESNICK STREET, PROCEED AND TURN LEFT INTO VOORTREKKER ROAD, PASS MONUMENT MALL, PROCEED AND PASS ATHOS CENTER, PROCEED INTO VILJOEN STREET, TURN RIGHT INTO CECIL KNIGHT STREET, PROCEED AND TURN RIGHT INTO RANT-EN-DAL SHOPPING COMPLEX AT CNR ROBERT BROOM DRIVE AND CECIL KNIGHT STREETS, DROP OFF, TURN LEFT AND RETURN TO CECIL KNIGHT STREET, PASS VILJOEN STREET, PROCEED AND TURN LEFT INTO KEY-WEST SHOPPING CENTER TAXI RANK.

PICK UP AND DROP OFF ALONG THE ROUTE.

7.1.1.7. KAGISO EXT. 12 TEMPORARY ALLOCATED TAXI RANK (Origin), BOLITONIA MILL STREET DROP OFF POINT (Destination) - GPWRDMKRUDITU0811(1001GF1001GJ00050264)FROM KAGISO EXT. 12 TEMPORARY ALLOCATED TAXI RANK, TURN RIGHT INTO GEBA STREET, PROCEED AND PASS MAIN REEF ROAD, LOAD AND OFFLOAD, PROCEED AND TURN LEFT INTO SEBENZISA DRIVE, PROCEED AND TURN RIGHT INTO KAGISO AVENUE, PROCEED TO KAGISO 1, TURN RIGHT INTO DASTILE STREET, PROCEED AND TURN LEFT INTO AINSLIE AVE, PROCEED AND TURN LEFT INTO MACLEAN STREET, PROCEED AND TURN RIGHT INTO TUDOR ROAD, PROCEED AND TURN LEFT INTO STATION ROAD, PROCEED AND TURN LEFT INTO WINSOR ROAD, PROCEED AND TURN RIGHT R28 PAARDEKRAAL ROAD, TURN LEFT LUIPAARD STREET, PROCEED AND TURN LEFT INTO MILL STREET DROP OFF POINT,

RETURN TO PRETORIA STREET MAIN TAXI RANK: USING THE FOLLOWING ROUTE: FROM MILL STREET TURN RIGHT TURN RIGHT INTO LUIPAARD STREET, PROCEED AND TURN LEFT INTO KRUGER STREET, TURN LEFT INTO PETORIA STREET, RIGHT INTO THE PRETORIA STREET MAIN RANK.

7.1.1.8. KAGISO EXT. 12 TEMPORARY ALLOCATED TAXI RANK (Origin), LUIPAARDSVLEI STATION MAIN TAXI RANK (Destination) - GPWRDMKRUDITU0801(1001GF1000CV00050265)FROM KAGISO EXT.12 TEMPORARY ALLOCATED TAXI RANK, TURN RIGHT INTO GEBA STREET, PROCEED AND PASS MAIN REEF ROAD, LOAD AND OFFLOAD, PROCEED AND TURN LEFT INTO SEBENZISA DRIVE, PROCEED AND TURN RIGHT INTO KAGISO AVENUE, PROCEED TO KAGISO 1, TURN RIGHT INTO DASTILE STREET, PROCEED AND TURN LEFT INTO AINSLIE AVENUE, PROCEED AND TURN LEFT INTO MACLEAN STREET, PROCEE AND TURN RIGHT INTO TUDOR ROAD, PROCEED AND TURN LEFT INTO STATION ROAD, PROCEED AND TURN RIGHT INTO WINSOR ROAD, PROCEED AND TURN MAIN REEF ROAD, PROCEE AND TURN RIGHT INTO BARRAT ROAD, PROCEED AND TURN RIGHT INTO THE LUIPAARDSVLEI STATION MAIN TAXI RANK.

DROP OFF AND PICK UP ALONG THE ROUTE.

RETURN ROUTE THE SAME UNTIL SEBENZISA DRIVE:

TURN RIGHT INTO SEBENZISA DRIVE, PROCEED TO RIVERSIDE, TURN LEFT INTO MOOROSI STREET, PROCEED AND TURN LEFT INTO THEMBA DRIVE, PROCEED AND TURN RIGHT INTO KAGISO AVENUE, PROCEED PASS KAGISO MALL, PROCEED AND PASS OLD RANDFONTEIN ROAD, PROCEED AND PASS KAGISO EXT 9, PROCEED INTO SAN PIPER STREET, PROCEED AND TURN LEFT INTO GEBA STREET, PROCEED AND TURN RIGHT INTO KAGISO EXT. 12 TEMPORARY ALLOCATED TAXI RANK

- 7.1.1.9. KRUGERSDORP MAIN TAXI RANK (Pretoria Street) (Origin), WESTGATE SHOPPING MALL MAIN TAXI RANK (Destination) - GPWRDMKRUDITU0813(1000CD1001GC10050266)FROM KRUGERSDORP MAIN TAXI RANK, TURN LEFT INTO PRETORIA STREET, LEFT INTO MARKET STREET, LEFT INTO R28, RIGHT INTO VOORTREKKERS STREET, PROCEED AND PASS ANTHOS CENTRE, DROP OFF AND LOAD, PROCEED TO MONUMENT MALL, DROP OFF AND LOAD, PROCEED TO WITPOORTJIE STATION, DROP OFF AND LOAD, PROCEED TO WILROGATE, DROP OFF, TURN RIGHT INTO RUHAMAH DRIVE, TURN LEFT INTO BONY-DOONE STREET, TURN LEFT INTO WESTGATE TAXI RANK AND BACK SAME ROUTE.
- 7.1.1.1 KRUGERSDORP STATION MAIN TAXI RANK (Origin), RANDFONTEIN STATION MAIN TAXI RANK (Destination) -GPWRDMKRUDITU0803(1000CE1001G110050267)FROM KRUGERSDORP STATION TAXI RANK, TURN RIGHT INTO GEORGE NORTON STREET, TURN RIGHT INTO KRUGER STREET AND LEFT INTO MONUMENT STREET, TURN RIGHT INTO R28, DROP OFF AND LOAD AT LINDELANI, PROCEED TO ROAD HOUSE, DROP OFF AND LOAD PROCEED TO DELMAS MILLING COMPANY, DROP OFF AND LOAD, RIGHT INTO CEMETERY STREET,TURN LEFT INTO RAILWAY STREET PROCEED TO RANDFONTEIN STATION TAXI RANK AND

BACK THE SAME ROUTE TO KRUGERSDORP STATION TAXI RANK.

7.1.1.1 KRUGERSDORP MAIN TAXI RANK (LUIPAARD STREET) (Origin), MAGALIESBURG MAIN TAXI RANK (Destination) -GPWRDMKRUDITU0806(1000CF1001GK00050268)FROM LUIPAARD STREET MAIN TAXI RANK, TURN LEFT INTO LUIPAARD STREET INTO INDUSTRIA STREET, TURN LEFT INTO R24 PROCEED TO TARLTON, DROP OFF AND LOAD, PROCEED TO ORIENT, DROP OFF AND LOAD, PROCEED TO MAGALIESBURG TAXI RANK.

RETURN SAME ON ROUTE

7.1.1.1 KRUGERSDORP MAIN TAXI RANK (Pretoria Street) (Origin), MULDERSDRIFT KOEDOE CAFE TEMPORARY ALLOCATED TAXI RANK (Destination) - GPWRDMKRUDITU0804(1000CD1001GG00050272)KRUGERSDORP PRETORIA STREET TAXI RANK, TURN LEFT INTO PRETORIA STREET, LEFT INTO MARKET STREET PROCEED ONTO THE R28 KADIMA COUNTRY CLUB, DROP OFF AND LOAD, PROCEED TO CHANCLIFF, DROP OFF, PROCEED TO PINEHAVEN GARAGE, DROP OFF AND LOAD, PROCEED AND OFFRAMP AND TURN RIGHT INTO OLD PRETORIA ROAD TO MULDER'S DRIFT CBD, DROP OFF AND LOAD, PROCEED AND RIGHT INTO BEYERS NAUDE, TURN LEFT INTO OLD PRETORIA ROAD, PROCEED TO LION PARK, DROP OFF AND LOAD, PROCEED TO KUDOE CAFÉ, DROP OFF AND LOAD.

RETURN ON SAME ROUTE.

7.1.1.1 KRUGERSDORP MAIN TAXI RANK (LUIPAARD STREET) (Origin), KOSTER MAIN TAXI RANK (Destination) -GPWRDMKRUDITU0808(1000CF1001GH00050273)KRUGERSDORP STATION TAXI RANK, TURN RIGHT INTO GEORGE NORTON STREET, TURN RIGHT INTO KRUGER STREET, TURN LEFT INTO LUIPAARD STREET, PROCEED INTO INDUSTRIA STREET, PROCEEDS INTO R24 TO TARLTON PASS MAGALIESBURG, TURN LEFT INTO THE R509, PROCEED PASS DERBY, PROCEED TO KOSTER, PROCEED AND TURN RIGHT INTO TAXI RANK AND

RETURN ON SAME ROUTE DROP OFF AND LOAD ALONG THE ROUTE.

7.1.1.1 KRUGERSDORP STATION MAIN TAXI RANK (Origin), PARK CITY MAIN TAXI RANK (Johannesburg) (Destination) -GPWRDMKRUDITU0814(1000CE1000Z710050274)KRUGERSDORP STATION TAXI RANK, TURN RIGHT INTO MARKET STREET, PROCEED AND TURN RIGHT INTO LUIPAARD STREET, PROCEED INTO COMMISSIONER, TURN LEFT INTO BARRATT ROAD, PROCEED PASS LUIPAARDSVLEI STATION, PROCEED AND TURN RIGHT INTO VOORTREKKER ROAD, PROCEED INTO ONDEKKERS ROAD, PROCEED PASS WILROGATE, PROCEED PASS WESTGATE SHOPPING CENTRE, PROCEED DROP OFF AND LOAD AT HORIZON VIEW, PROCEED DROP OFF AND LOAD AT FLORIDA JUNCTION, PROCEED AND DROP OFF AND LOAD AT FLORA CENTRE, PROCEED AND PASS HENDRIK POTGIETER INTERSECTION, PROCEED TO NEWLANDS, BRIXTON, OFF-LOAD. PROCEED TO BRAAMFONTEIN INTO SMITH STREET, TURN RIGHT INTO HARRISON STREET, PROCEED AND TURN LEFT INTO DEVILLIERS STREET, PROCEED AND TURN LEFT INTO WANDERERS STREET, TURN LEFT INTO PARK CITY MAIN TAXI RANK.

RETURN ROUTE

TURN RIGHT INTO WANDERERS STREET, TURN RIGHT INTO DEVILLIERS STREET, RIGHT INTO RISSIK STREET, PROCEED AND TURN LEFT INTO WOLMARANS STREET, PROCEED TO BRAAMFONTEIN, BRIXTON, NEWLANDS, DROP OFF AND LOAD, PROCEED INTO ONDEKKERS ROAD, FLORA CENTRE, DROP OFF AND LOAD, FLORIDA JUNCTION, DROP OFF AND LOAD, HORIZON VIEW, DROP OFF AND LOAD, PROCEED TO WESTGATE SHOPPING CENTRE, DROP OFF, PROCEED TO WILROGATE, DROP OFF, PROCEED TO WITPOORTJIE STATION, DROP OFF, PROCEED AND TURN LEFT INTO BARRATT ROAD, PROCEED TO LUIPAARDSVLEI STATION, DROP OFF, PROCEED AND TURN RIGHT INTO COMMISSIONER STREET, TURN LEFT INTO LUIPAARD STREET, TURN LEFT INTO MARKET STREET AND LEFT INTO KRUGERSDORP STATION MAIN TAXI RANK.

- 7.1.1.1 KRUGERSDORP MAIN TAXI RANK (LUIPAARD STREET) (Origin), MAGALIESBURG MAIN TAXI RANK (Destination) -GPWRDMKRUDITU0812(1000CF1001GK00050275)LUIPAARD STREET MAIN TAXI RANK LEFT INTO LUIPAARD STREET INTO INDUSTRIA STREET, LEFT INTO R24, PROCEED TO TARLTON, DROP OFF AND LOAD, PROCEED TO ORIENT, DROP OFF AND LOAD, PROCEED TO MAGALIESBURG MAIN TAXI RANK AND PROCEED AND TURN LEFT TO R509, RIGHT INTO THEMBALETHU STREET, PROCEED INTO BLAAUWBANK (MOGALE TOWNSHIP) DROP OFF ONLY AND LOAD ON RETURN TO THE MAGALIESBURG MAIN RANK AND RETURN THE SAME ROUTE, DROP OFF AND LOAD TO LUIPAARD STREET MAIN TAXI RANK. RETURN SAME ROUTE
- 7.1.1.1 KRUGERSDORP KEY-WEST SHOPPING CENTER MAIN TAXI RANK (Origin), CARLETONVILLE MAIN TAXI RANK (Destination) GPWRDMKRUDITU0830(1000CG10000M10050276)FROM KEY-WEST TAXI RANK, TURN INTO PAARDEKRAAL AVENUE, PROCEED AND TURN RIGHT INTO WINDSOR ROAD, PROCEED INTO MAIN REEF ROAD, PROCEED AND TURN RIGHT INTO R559, PROCEED AND PASS FINSBURY, PROCEED AND PASS THE HIGHWAY SPAR, PROCEED AND PASS VLEIKOP, PROCEED AND TURN RIGHT INTO R501, PROCEED PASS BLYBANK, PROCEED AND PASS RAILWAY STREET, PROCEED AND TURN LEFT INTO ANNAN ROAD, PROCEED AND TURN RIGHT INTO ONYX, PROCEED AND TURN LEFT INTO CARLTONVILLE MAIN TAXI RANK.

RETURN USING THE SAME ROUTE

- 7.1.1.1 KEY-WEST TEMPORARY ALLOCATRED TAXI RANK (KRUGERSDORP) (Origin), BEKKERSDAL MAIN TAXI RANK (WESTONARIA) (Destination) - GPWRDMKRUDITU0821(1001GS10001410050277)FROM KRUGERSDORP (KEY-WEST) TEMPORARY ALLOCATED TAXI RANK, TURN RIGHT PAARDEKRAAL DRIVE, TURN RIGHT INTO WINDSOR ROAD, R28, PROCEED INTO MAIN REEF ROAD, PROCEED TO RANDFONTEIN, PROCEED AND TURN LEFT INTO KGOMOYATLHABA, PROCEED TO BEKKERSDAL MAIN TAXI RANK AND BACK ON THE SAME ROUTE TO KRUGERSDORP (KEY-WEST) TEMPORARY ALLOCATED TAXI RANK. RETURN BACK THE SAME ROUTE
- 7.1.1.1 KRUGERSDORP STATION MAIN TAXI RANK (Origin), HEUNINGKLIP TEMPORARY ALLOCATED TAXI RANK (Pineheaven Loading Area) (Destination) - GPWRDMKRUDITU0833(1000CE1001GQ00050278)FROM KRUGERSDORP MAIN TAXI RANK, LOAD, TURN LEFT INTO FOUNTAIN STREET PROCEED INTO PRETORIA STREET, TURN LEFT INTO MARKET STREET, PROCEED AND TURN LEFT INTO PAARDEKRAAL ROAD, PROCEED STRAIGHT INTO R28, PROCEED TO PINEHEAVEN, TURN INTO N14, PROCEED TO HEUNINGKLIP, DROP OFF AND LOAD, PROCEED TO KROMDRAAI, MAKE A U-TURN AND RETURN BACK TO PINEHEAVEN TEMPORARY ALLOCATED TAXI RANK.

RETURN BACK USING SAME ROUTE.

- 7.1.1.1 KRUGERSDORP MAIN TAXI RANK (LUIPAARD STREET) (Origin), KROMDRAAI TEMPORARY ALLOCATED TAXI RANK (Destination) - GPWRDMKRUDITU0832(1000CF1001GP00050279)FROM KRUGERSDORP MAIN TAXI RANK, LOAD, TURN RIGHT INTO FOUNTAIN STREET, TURN RIGHT INTO FOURTH STREET, TURN LEFT INTO ROBERT BROOM STREET, AND TURN RIGHT INTO R563 TO STERKFONTEIN, DROP OFF AND LOAD, PROCEED AND TURN RIGHT INTO KROMDRAAI ROAD, PROCEED INTO KROMDRAAI TEMPORARY ALLOCATED TAXI RANK. DROP OFF AND LOAD. RETURN BACK USING SAME ROUTE.
- 7.1.1.2 KRUGERSDORP MAIN TAXI RANK (LUIPAARD STREET) (Origin), HEKPOORT TEMPORARY ALLOCATED TAXI RANK (Destination) - GPWRDMKRUDITU0834(1000CF1001GR00050280)FROM KRUGERSDORP MAIN TAXI RANK, LOAD, TURN RIGHT INTO FOUNTAIN STREET, TURN RIGHT INTO FOURTH STREET, TURN LEFT INTO ROBERT BROOM STREET, AND TURN RIGHT INTO R563 TO STERKFONTEIN, DROP OFF AND LOAD, PROCEED TO T-JUNCTION TURN RIGHT INTO R560, PROCEED TO SHAMBECK, DROP OFF AND LOAD, MAKE A U-TURN AND PROCEED WITH R560 TO HEKPOORT TEMPORARY ALLOCATED TAXI RANK. DROP OFF AND LOAD
- 7.1.1.2 KRUGERSDORP MAIN TAXI RANK (Pretoria Street) (Origin), TSHEPISONG TEMPORARY ALLOCATED TAXI RANK (Destination) GPWRDMKRUDITU0828(1000CD1001GN00050281)KRUGERSDORP MAIN TAXI RANK, TURN LEFT

INTO PRETORIA STREET, PROCEED AND TURN RIGHT INTO PARDEKRAAL DRIVE AND LEFT INTO WINDSOR ROAD PROCEED AND TURN RIGHT INTO STATION ROAD, TURN RIGHT INTO TUDOR ROAD, LEFT INTO MCLEAN STREET PROCEED AND TURN RIGHT INTO ADCOCK (R558), PROCEED AND TURN RIGHT INTO LERATONG MAIN TAXI RANK, DROP OFF AND TURN RIGHT INTO ADCOCK (R558), PROCEED INTO IMPALA ROAD (R558) TURN RIGHT AT THE SECOND TURN OFF INTO TSHEPISONG, DROP OFF AND LOAD, PROCEED TO EBUMNANDINI, DROP OFF AND LOAD, PROCEED AND TURN RIGHT INTO SANDPIPER STREET, LOAD AND OFF-LOAD, PROCEED TO KAGISO AVENUE, LOAD AND OFF-LOAD, TURN LEFT INTO OLD RANDFONTIEN ROAD, TURN RIGHT INTO K13, TURN LEFT INTO LIUPAARD STREET, TURN RIGHT INTO MARKET STREET, DROP OFF AT KRUGERSDORP LIBRARY, PROCEED AND TURN LEFT INTO COMMISSIONER STREET, DROP OFF AT ACKERMANS, PROCEED AND TURN RIGHT INTO FOUNTAIN STREET, DROP OFF, TURN RIGHT INTO PRETORIA STREET AND LEFT INTO KRUGERSDORP MAIN TAXI RANK.

7.1.1.2 KRUGERSDORP MAIN TAXI RANK (LUIPAARD STREET) (Origin), BRANDVLEI DROP OFF POINT AT RISING SUN STORE (Destination) - GPWRDMKRUDITU0831(1000CF1001GO00050282)LUIPAARD STREET MAIN TAXI RANK, TURN LEFT INTO LUIPAARDS STREET, PROCEED INTO INDUSTRIAL ROAD, PROCEED LEFT INTO R24, PROCEED TO TARLTON POST OFFICE, LOAD AND OFF LOAD, TURN LEFT INTO R41, PROCEED TO BRANDVLEI RISING SUN SUPERMARKET, DROP OFF AND LOAD, AND RETURN SAME ROUTE TO LUIPAARD STREET MAIN TAXI RANK.RETURN USING SAME ROUTE

1) AOGPGP0122221 2) BS MBUZWENI 6907285335089 9	3) 3499 MEHLOMAKHULU STREET, BEKKERSDAL, WESTONARIA, 1779 GREATER WESTONARIA TRANSPORT SERVICES
4) not available New OL6)	5) 1 x 15 (Seating) Gazette Number: GPGWR297(NEW APPLICATIONS) (05 Jul 2017)

7.1.) Proposed List of Routes

- 7.1.1.) Minibus taxi-type service
- 7.1.1.1. BEKKERSDAL MAIN TAXI RANK KHOMO-EA-HLABA (Origin), LIBANON MINE TAXI RANK (Destination) -GPWRDMGWTS0513(1001H51001GZ00050376)FROM BEKEKRSDAL MAIN RANK, LOAD, TURN LEFT INTO KHOMO-EA-HLABA STREET, PROCEED TO R28 ROAD,TURN LEFT INTO R28, TURN RIGHT INTO VANDERBIJL STREET, TURN LEFT AND PROCEED OVER THE RAIL-WAY CROSSING,THEN TURN RIGHT AND LEFT THEN PROCEED STRAIGHT AND TURN RIGHT INTO BRIDGES STREET, PROCEED STRAIGHT TO LIBANON MINE TAXI RANK, DROP OFF AND LOAD RETURN USING SAME ROUTE BACK TO BEKKERSDAL
- 7.1.1.2. BEKKERSDAL MAIN TAXI RANK KHOMO-EA-HLABA (Origin), POORTJIE MAIN TAXI RANK (Destination) -GWRDMGWTS0539(1001H51001H000050377)FROM BEKKERSDAL KHOMO-EA-HLABA TAXI RANK, LOAD, TURN LEFT INTO KHOMO-EA-HLABA STREET, PROCEED AND TURN LEFT INTO R28, PROCEED PASS FOURWAY STOP (JHB-POTCH), PROCEED ON R28 AND ENTER POORTJIE MAIN TAXI RANK, DROP OFF AND LOAD AND BACK USING SAME ROUTE TO BEKKERSDAL VIA WESTONARIA
- 7.1.1.3. WESTONARIA MAIN TAXI RANK (DAVIES STREET) (Origin), WESTERN AREAS MINE MAIN TAXI RANK (Destination) - GPWRDMGWTS0508(1000141001GV00050381)FROM WESTONARIA DAVIES STREET RANK, LOAD, PROCEED INTO PRESIDENT STREET, PROCEED INTO VAN RIEBECK STREET, PROCEED INTO NEPTUNUS STREET, THEN TURN RIGHT INTO R28, PROCEED AND TURN LEFT INTO N12, THEN TURN RIGHT INTO A PRIVATE ROAD LEADING STRAIGHT TO WESTERN AREAS MINE TAXI RANK, DROP OFF AND LOAD AND RETURN THE SAME ROUTE.
- 7.1.1.4. BEKKERSDAL MAIN TAXI RANK KHOMO-EA-HLABA (Origin), ELISBURG MINE TAXI RANK (Destination) -GPWRDMGWTS0518(1000141001GW00050379)FROM BEKKERSDAL MAIN RANK INTO KHOMO-EA-HLABA STREET, LOAD; PROCEED TO R28 ROAD, TURN LEFT INTO R28, THEN PROCEED STRAIGHT AND CROSS THE FOUR WAY STOP, DROP OFF AND PICK UP, THEN TURN RIGHT INTO A ROAD WHICH PASSES HILLSHAVEN, THEN TURN LEFT INTO A ROAD LEADING TOWARD THE MINE AND TURN LEFT INTO A PRIVATE MINE ROAD LEADING TO ELISBURG MINE RANK AND RETURN THE SAME ROUTE
- 7.1.1.5. BEKKERSDAL MAIN TAXI RANK KHOMO-EA-HLABA (Origin), VENTERSPOST AND TOWNSHIP PICK UP POINT NEXT TO POST OFFICE (Destination) - GPWRDMGWTS0532(1000141001H100050387)FROM BEKKERSDAL MAIN RANK, LOAD, TURN LEFT INTO KHOMO-EA-HLABA STREET, PROCEED STRAIGHT AND PASS THE R28, TURN RIGHT INTO A ROAD LEADING TO VENTERSPOST, PROCEED AND DROP OFF AT STOP SIGN, TURN RIGHT INTO VENTERSPOST PRIVATE ROAD, PROCEED AND ENTER VENTERSPOST TOWNSHIP TEMPORARY TAXI

RANK NEXT TO POST OFFICE, DROP OFF AND LOAD. RETURN BACK THE SAME ROUTE

- 7.1.1.6. BEKKERSDAL MAIN TAXI RANK KHOMO-EA-HLABA (Origin), CARLETONVILLE MAIN TAXI RANK (Destination) -GPWRDMGWTS0535(10001410000M10050385)FROM BEKKERSDAL MAIN RANK, LOAD, TURN LEFT INTO KHOMO-EA-HLABA STREET, PROCEED AND TURN LEFT INTO R28, PROCEED TILL FOUR-WAY STOP (JHB-POTCH), TURN RIGHT INTO N12 WEST, PROCEED AND TURN RIGHT INTO R501, PROCEED UNTIL FOUR-WAY STOP, TURN RIGHT INTO ADNEW STREET, PROCEED OVER RAILWAY LINE INTO AGATE STREET, PROCEED ACROSS ANNAN ROAD, PROCEED INTO ONXY AVENUE, THEN TURN LEFT INTO CARLETONVILLE TAXI RANK, DROP OFF AND LOAD AND BACK THE SAME ROUTE
- 7.1.1.7. BEKKERSDAL MAIN TAXI RANK KHOMO-EA-HLABA (Origin), LIBANON MINE TAXI RANK (Destination) -GPWRDMGWTS0534(1000141001GZ00050383)FROM BEKEKRSDAL MAIN RANK, LOAD, TURN LEFT INTO KHOMO-EA-HLABA STREET, PROCEED AND TURN LEFT INTO R28, TURN RIGHT INTO VANDERBIJL STREET, TURN LEFT AND PROCEED OVER RAILWAY LINE, TURN RIGHT INTO BRIDGES STREET, THEN PROCEED STRAIGHT TO LIBANON MINE TAXI RANK, DROP OFF AND LOAD RETURN USING SAME ROUTE BACK TO BEKKERSDAL
- 7.1.1.8. BEKKERSDAL MAIN TAXI RANK KHOMO-EA-HLABA (Origin), KLOOF MINE TAXI RANK (Destination) -GPWRDMGWTS0519(1001H51001GX00050378)FROM BEKKERSDAL MAIN RANK INTO KHOMO-EA-HLABA STREET, LOAD, TURN LEFT INTO R28, PROCEED PAST SIMUNYE SETTLEMENT INTO FOURWAY STOP, THEN TURN RIGHT INTO N12, PROCEED TILL PROTEA, DROP OFF AND LOAD ALONG THE ROAD, PROCEED TILL LIBANON PRIVATE ROAD, DROP OFF AND PICK UP ALONG THE ROAD, PROCEED AND TURN LEFT INTO GLENHARVIE PRIVATE ROAD, PROCEED AND TURN LEFT INTO BARNSKLOOF DRIVE, DROP OFF AND PICK UP NEXT TO TOTAL GARAGE, PROCEED AND DROP OFF ALONG THE ROAD TILL STOP SIGN, THEN TURN LEFT INTO WATERSKLOOF STREET, PROCEED PASSING FOUR-WAY STOP, TURN RIGHT INTO BLOMSKLOOF STREET, DROP OFF AND PICK UP AT SPAR, PROCEED AND TURN RIGHT INTO DEVILLIERS KLOOF STREET, DROP OFF AND PICK UP AT SPAR, PROCEED AND TURN LEFT INTO GLENHARVIE/KLOOF PRIVATE ROAD, PROCEED AND RETURN THE SAME ROUTE, TURN LEFT INTO GLENHARVIE/KLOOF PRIVATE ROAD, PROCEED PASS KLOOF MINE OFFICES, DROP OFF AND PICK UP ALONG THE ROAD, PROCEED TO THREE WAY STOP AND TURN LEFT INTO KLOOF MINE TAXI RANK, DROP OFF AND LOAD AND BACK THE SAME ROUTE.
- 7.1.1.9. BEKKERSDAL MAIN TAXI RANK KHOMO-EA-HLABA (Origin), POORTJIE MAIN TAXI RANK (Destination) -GPWRDMGWTS0516(1000141001H000050380)FROM BEKKERSDAL MAIN RANK KHOMO-EA-HLABA STREET, LOAD, TURN LEFT INTO R28, PROCEED PAST SIMUNYE SETTLEMENT, PROCEED PASS FOUR WAY STOP, PROCEED ALONG R28 TO ENGEN GARAGE, DROP OFF AND PICK UP, THEN PROCEED STRAIGHT ALONG A ROAD LEADING TO VEREENIGING THEN TURN LEFT INTO A ROAD LEADING TO POORTJIE TAXI RANK, DROP OFF AND LOAD AND RETURN THE SAME ROUTE.
- 7.1.1.1 BEKKERSDAL MAIN TAXI RANK KHOMO-EA-HLABA (Origin), LEEUDOORN MINE TAXI RANK (Destination) -GPWRDMGWTS0533(1000141001GY00050382)FROM BEKKERSDAL MAIN RANK, LOAD, TURN LEFT INTO KHOMO-EA-HLABA STREET, PROCEED AND TURN LEFT INTO R28, THEN TURN RIGHT INTO N12, TURN LEFT INTO PRIVATE ROAD PASSING GLENHARVIE, THEN TURN RIGHT INTO LEEUDORN MINE TAXI RANK, DROP OFF AND LOAD. AND RETURN SAME ROUTE
- 7.1.1.1 BEKKERSDAL MAIN TAXI RANK KHOMO-EA-HLABA (Origin), KLOOF MINE TAXI RANK (Destination) -GWRDMGWTS0536(1000141001GX00050384)FROM BEKKERSDAL MAIN RANK, LOAD, TURN LEFT INTO KHOMO-EA-HLABA STREET, PROCEED AND TURN LEFT INTO R28, TURN RIGHT INTO N12, THEN TURN LEFT INTO ROAD PASSING GLENHARVIE, THEN TURN LEFT INTO PRIVATE ROAD LEADING STRAIGHT TO KLOOF MINE TAXI RANK, DROP OFF AND LOAD AND RETURN BACK SAME ROUTE
- 7.1.1.1 WESTONARIA MAIN TAXI RANK (DAVIES STREET) (Origin), POORTJIE MAIN TAXI RANK (Destination) -GPWRDMGWTS0515(1000VO1001H000050400)FROM WESTONARIA DAVIES STREET RANK, LOAD, PROCEED INTO PRESIDENT STREET, PROCEED INTO NEPTUNUS STREET, THEN TURN RIGHT INTO R28, PROCEED PASS FOUR WAY STOP, ALONG R28 DROP OFF, PROCEED TO ENGEN GARAGE DROP OFF AND PICK UP, PROCEED TO JACHFONTEIN, DROP OFF AND PICK UP, PROCEED AND TURN LEFT INTO A ROAD LEADING TO POORTJIE MAIN RANK, DROP OFF AND LOAD AND RETURN THE SAME ROUTE
- 7.1.1.1 BEKKERSDAL MAIN TAXI RANK KHOMO-EA-HLABA (Origin), JOHANNESBURG WANDERES MAIN RANK (Destination) - GPWRDMGWTS0524(1000141001H600050394)FROM BEKKERSDAL TAXI RANK, LOAD, PROCEED

INTO KHOMO-EA-HLABA STREET, PROCEED PASS BEKKERSDAL WEST CLINIC UNTIL STOP SIGN, TURN RIGHT INTO R28. AT THE FOUR-WAY STOP, TURN LEFT INTO N12, PROCEED PASS ZUURBEKOM GARAGE, DROP OFF AND PICK UP, PROCEED TO LENZ N12 ROBOT, DROP OFF ALONG THE ROAD, PROCEED PASS THE SOWETO TURN-OFF, PROCEED ON N12, TURN LEFT INTO M2 EAST AND THEN TURN INTO RISSIK STREET. TURN RIGHT INTO BREE STREET AND THEN TURN LEFT INTO WANDERERS STREET, PROCEED AND ENTER WANDERES TAXI RANK. DROP OFF AND LOAD AND BACK THE SAME ROUTE.

- 7.1.1.1 WESTONARIA MAIN TAXI RANK (FORGES STREET) (Origin), RANDFONTEIN STATION MAIN TAXI RANK (Destination) - GPWRDMGWTS0501(1001GT1001G110050397)FROM WESTONARIA FORBES STREET MAIN TAXI RANK, LOAD, PROCEED INTO FORBES STREET, PROCEED INTO BOTHA STREET, PROCEED TO EDWARD STREET, PROCEED INTO R28, DROP-OFF AND LOAD NEXT TO SEGAETSHO ROAD, PROCEED TO NGQONYELA STREET, DROP -OFF AND PICK UP, PROCEED TO FOUR WAYS STOP, DROP OFF, PROCEED TO RANDFONTEIN MAIN REEF ROAD AND THEN TURN LEFT INTO TWEEDE STREET, TURN RIGHT INTO VILLAGE STREET, DROP OFF, PROCEED TO SUTHERLAND STREET, TURN RIGHT INTO RANDFONTEIN STATION MAIN TAXI RANK, DROP OFF AND LOAD. RETURN THE SAME ROUTE
- 7.1.1.1 WESTONARIA MAIN TAXI RANK (DAVIES STREET) (Origin), LEEUDOORN MINE TAXI RANK (Destination) -GPWRDMGWTS0512(1000VO1001GY00050399)FROM WESTONARIA DAVIES STREET MAIN RANK, LOAD, TURN LEFT INTO PRESIDENT STEIN STREET, PROCEED AND TURN RIGHT INTO VAN BIEBEEK STREET, TURN RIGHT INTO JAN BLIGNAUT ROAD, PROCEED AND JOIN N12 LEADING TO POTCEFSTROOM, THEN TURN LEFT INTO A PRIVATE ROAD, DROP OFF AND LOAD, PROCEED PASS GLENHARVIE, THEN TURN RIGHT INTO A PRIVATE ROAD LEADING TO LEEUDORN MINE TAXI RANK, DROP OFF AND LOAD AND RETURN THE SAME ROUTE
- 7.1.1.1 BEKKERSDAL MAIN TAXI RANK KHOMO-EA-HLABA (Origin), WESTERN AREAS MINE MAIN TAXI RANK (Destination) - GPWRDMGWTS0538(1000VO1001GV00050401)FROM BEKKERSDAL MAIN TAXI RANK, LOAD, TURN LEFT INTO KHOMO-EA-HLABA STREET, TURN LEFT INTO R28, PROCEED PAST SIMUNYE SETTLEMENT, TURN LEFT INTO N12, THEN TURN RIGHT INTO PRIVATE ROAD LEADING TO WESTERN AREAS MINE TAXI RANK, DROP OFF AND LOAD. AND RETURN THE SAME ROUTE
- 7.1.1.1 BEKKERSDAL MAIN TAXI RANK KHOMO-EA-HLABA (Origin), RANDFONTEIN STATION MAIN TAXI RANK (Destination) - GPWRDMGWTS0525(1000141001G110050398)FROM KHOMO-EA-HLABA STREET, LOAD, TURN RIGHT INTO R28 TO RANDFONTEIN, PROCEED TO PELZVALLEY ROAD, DROP OFF AND PICK UP ALONG THE ROAD, PROCEED TO SEGAETSHO ROAD, DROP OFF AND PICK UP, PROCEED TO NGQONYELA STREET, DROP OFF AND PICK UP, PROCEED TO FOUR WAY STOP, DROP OFF, PROCEED TO RANDFONTEIN MAIN REEF ROAD, TURN LEFT INTO TWEEDE STREET, AND TURN RIGHT INTO VILLAGE STREET, DROP OFF, PROCEED TO SUTHERLAND STREET, TURN LEFT AND ENTER RANDFONTEIN STATION MAIN TAXI RANK, DROP OFF AND LOAD AND RETURN SAME ROUTE.
- 7.1.1.1 BEKKERSDAL MAIN TAXI RANK KHOMO-EA-HLABA (Origin), MACHAENENG TAXI RANK (Destination) -GPWRDMGWTS0547(1000141001H800050395)FROM BEKKERSDAL TAXI RANK, LOAD, TURN LEFT INTO KHOMO-EA-HLABA STREET, PROCEED AND TURN LEFT INTO R28 TO VEREENIGING, PROCEED AND PASS THE JHB-POTCH FOUR-WAY STOP. PROCEED ON R28 AND TURN LEFT INTO GOLDEN HIGHWAY, AND TURN RIGHT INTO EVATON. COLLECT HAWKERS FROM THE FOLLOWING ADDRESS – 293 AVENDAL RD, 276 BATES ROAD, 293 WEST ROAD, 380 AVONDAL ROAD, 277 AVONDAL RD BACK THE SAME ROUTE
- 7.1.1.1 BEKKERSDAL MAIN TAXI RANK KHOMO-EA-HLABA (Origin), CARLETONVILLE MAIN TAXI RANK (Destination) -GPWRDMGWTS0529(10001410000M10050393)FROM BEKKERSDAL TAXI RANK ON KHOMO-EA-HLABA STREET, LOAD, TURN LEFT INTO R28, PROCEED PAST SIMUNYE SETTLEMENT UNTIL FOURWAY STOP (JOHANNESBURG-POTCHEFSTROOM). TURN RIGHT INTO N12 WEST, PROCEED AND TURN RIGHT INTO R501, PROCEED TO COROBRICK, DROP OFF, PROCEED TO EAST-DRIEFONTEIN ROAD, DROP OFF, PROCEED TO WEST-DRIEFONTEIN ROAD, DROP OFF, PROCEED TO FOURWAY STOP, TURN RIGHT INTO AGNEW ROAD, PROCEED OVER RAILWAY LINE INTO AGATE STREET, PROCEED PASS ANNAN ROAD, THEN TURN INTO ONXY AVENUE, AND THEN TURN LEFT INTO CARLETONVILLE TAXI RANK, DROP OFF AND LOAD AND BACK THE SAME ROUTE
- 7.1.1.2 BEKKERSDAL MAIN TAXI RANK KHOMO-EA-HLABA (Origin), ELISBURG MINE TAXI RANK (Destination) -GPWRDMGWTS0537(1000141001GW00050386)FROM BEKKERSDAL MAIN RANK, LOAD, TURN LEFT INTO KHOMO-EA-HLABA STREET, PROCEED AND TURN LEFT INTO R28,TURN RIGHT INTO N12, PROCEED STRAIGHT UNTIL TURNING RIGHT INTO ROAD PASSING HILLSHAVEN, TURN LEFT INTO ROAD LEADING TO ELISBURG MINE TAXI RANK, DROP OFF AND LOAD AND RETURN BACK TO BEKKERSDAL PASS WESTONARIA

- 7.1.1.2 BEKKERSDAL MAIN TAXI RANK KHOMO-EA-HLABA (Origin), LERATON HOSPITAL TAXI RANK (Destination) -GPWRDMGWTS0531(1000141001H910050388)FROM BEKKERSDAL MAIN RANK, LOAD, TURN LEFT INTO KHOMO-EA-HLABA STREET, TURN LEFT INTO PANYA-PANYA STREET, PROCEED TO THE NORTH WEST EXIT, TURN RIGHT INTO THE ROAD BETWEEN R28 & R558, THEN STRAIGHT AND TURN LEFT INTO R559. THEN STRAIGHT AND PASS A FOURWAY STOP, AND LEFT INTO LERATONG HOSPITAL MAIN TAXI RANK, DROP OFF AND LOAD. AND RETURN SAME ROUTE
- 7.1.1.2 BEKKERSDAL MAIN TAXI RANK KHOMO-EA-HLABA (Origin), LENASIA & BARA MAIN TAXI RANK (STATRADE ROUTE MALL) (Destination) GPWRDMGWTS0521(1000141001H200050390)FROM BEKKERSDAL MAIN RANK, RIGHT INTO KHOMO-EA-HLABA STREET, LOAD, THEN TURN LEFT INTO R28, THEN TURN LEFT INTO N12 LEADING TO JOHANNESBURG, THEN TURN RIGHT INTO R558 LEADING TO LENASIA, THEN TURN LEFT AND PROCEED OVER THE RAILWAY CROSSING, PROCEED TO MAIN RANK TRADE ROUTE MALL, DROP OFF, THEN BACK TO N12 LEADING TO JOHANNESBURG, THEN TURN LEFT INTO OLD POTCHEFSTROOM ROAD, STRAIGHT, PASS PROTEA GARDENS MALL, DROP OFF, PROCEED TO MOROKA POLICE STATION, DROP OFF ALONG THE ROAD, PROCEED TO PIMVILLE, DROP OFF, PROCEED TO BARAGWANATH TAXI RANK, DROP OFF AND LOAD AND RETURN THE SAME ROUTE.
- 7.1.1.2 BEKKERSDAL MAIN TAXI RANK KHOMO-EA-HLABA (Origin), WESTONARIA MAIN TAXI RANK (EDWARD STREET) (Destination) - GPWRDMGWTS0505(1000141001GU00050392)FROM BEKKERSDAL MAIN TAXI RANK, LOAD, TURN RIGHT INTO KHOMO-EA-HLABA STREET, PROCEED AND TURN LEFT INTO R28, PROCEED AND TURN RIGHT INTO VAN DER BEIJL STREET. DROP OFF AND PICK UP, PROCEED TO GRINAKER, DROP OFF AND PICK UP, THEN TURN LEFT TO RAILWAY CROSSING, THEN TURN RIGHT INTO INDUSTRIAL AREA INTO DARFCALL STREET, PROCEED AND TURN LEFT INTO EDWARD AVENUE, PROCEED AND TURN RIGHT INTO THE WESTONARIA EDWARD STREET TAXI RANK. DROP OFF AND LOAD.

RETURN THE SAM EROUTE

ALTERNATIVELY: FROM R28, DROP OFF AT REAKAGA ROAD, PROCEED AND TURN BACK INTO EDWARD STREET, PROCEED ON EDWARD AND DROP OFF ALONG THE ROAD, PROCEED UNTIL YOU EBTER THE WESTONARION EDWARD STREET TAXI RANK

RETURN: TURN RIGHT INTO FORBES STREET, TURN LEFT INTO BOTHA STREET, TURN RIGHT INTO EDWARD STREET, AND PROCEED THROUGH THE SAME ROUTE TO BEKKERSDAL MAIN TAXI RANK.

- 7.1.1.2 BEKKERSDAL MAIN TAXI RANK KHOMO-EA-HLABA (Origin), WESTERN AREAS MINE MAIN TAXI RANK (Destination) - GPWRDMGWTS0517(1000141001GV00050391)FROM BEKKERSDAL MAIN RANK KHOMO-EA-HLABA STREET, LOAD,TURN LEFT INTO R28 PROCEED, PROCEED PAST SIMUNYE SETTLEMENT, PROCEED TO FOUR WAY STOP, DROP OFF AND LOAD THEN TURN LEFT INTO N12, THEN TURN RIGHT INTO A PRIVATE ROAD LEADING STRAIGHT TO WESTERN AREAS MINE TAXI RANK, DROP OFF AND LOAD AND RETURN THE SAME ROUTE
- 7.1.1.2 BEKKERSDAL MAIN TAXI RANK KHOMO-EA-HLABA (Origin), COOKE 1, 2,3 & DOORNKOP MINE TAXI RANK (Destination) - GPWRDMGWTS0530(1000141001HA10050389)FROM BEKKERSDAL MAIN RANK, LOAD, TURN LEFT INTO KHOMO-EA-HLABA STREET, TURN LEFT INTO PANYA-PANYA STREET, THEN PROCEED TOWARDS THE NORTH-WEST, EXIT INTO THE ROAD BETWEEN R28 & R559, THEN TURN RIGHT INTO COOKE 2 MINE RANK, DROP OFF AND LOAD, PROCEED TO COOKE 3 MINE RANK, DROP OFF AND LOAD,PROCEED TO COOKE 1 MINE RANK, DROP OFF AND LOAD,RETURN BACK TO R559, PROCEED AND TURN LEFT INTO R558, PROCEED AND RETURN THE SAME ROUTE TO BEKKERSDAL
- 7.1.1.2 BEKKERSDAL MAIN TAXI RANK KHOMO-EA-HLABA (Origin), LEEUDOORN MINE TAXI RANK (Destination) -GPWRDMGWTS0511(1001H51001GY00051613)FROM BEKKERSDAL MAIN TAXI RANK, LOAD, TURN RIGHT INTO KHOMO-EA-HLABA STREET, PROCEED TO R28 ROAD, TURN LEFT INTO R28, THEN TURN RIGHT INTO N12, LEADING TO POTCHEFSTROOM, THEN TURN LEFT INTO A PRIVATE ROAD, DROP OFF AND LOAD, PROCEED PASS GLENHARVIE, THEN TURN RIGHT INTO A PRIVATE ROAD LEADING TO LEEUDORN MINE TAXI RANK DROP OFF AND LOAD AND RETURN THE SAME ROUTE.
- 7.1.1.2 WESTONARIA MAIN TAXI RANK (DAVIES STREET) (Origin), LIBANON MINE TAXI RANK (Destination) -GPWRDMGWTS0514(1000VO1001GZ00051614)FROM WESTONARIA DAVIES STREET TAXI RANK, LOAD, TURN LEFT INTO PRESIDENT STYN STREET, TURN RIGHT INTO BOTHA STREET WHICH JOINS BRIDGES STREET, THEN PROCEED STRAIGHT TO LIBANON MINE TAXI RANK. DROP OFF AND LOAD. AND RETURN THE SAME ROUTE
- 7.1.1.2 WESTONARIA MAIN TAXI RANK (DAVIES STREET) (Origin), RANDFONTEIN STATION MAIN TAXI RANK (Destination) - GPWRDMGWTS0526(1001GT1001G110050407)FROM FORBES STREET TAXI RANK, LOAD, PROCEED INTO FORBES STREET, PROCEED INTO BOTHA STREET, PROCEED UP TO EDWARDS STREET,

TURN RIGHT INTO R28, PROCEED TO PEZVALLEY ROAD, DROP OFF, PROCEED TO SEGAETSHO ROAD DROP OFF, PROCEED TO NGQONYELA STREET, DROP OFF, PROCEED TO FOUR-WAY STOP, DROP OFF, PROCEED TO MAIN REEF ROAD IN RANDFONTEIN, TURN LEFT INTO TWEEDE STREET, TURN RIGHT INTO VILLAGE STREET, DROP OFF, PROCEED TO SUTHERLAND STREET, TURN LEFT INTO RANDFONTEIN STATION TAXI RANK, DROP OFF AND LOAD AND RETURN THE SAME ROUTE.

7.1.1.2 WESTONARIA MAIN TAXI RANK (DAVIES STREET) (Origin), LENASIA & BARA STATION MAIN TAXI RANK (TRADE ROUTE MALL) (Destination) - GPWRDMGWTS0522(1000VO1001H300050403)FROM WESTONARIA DAVIES STREET RANK, LOAD, PROCEED INTO PRESIDENT STREET, PROCEED INTO VAN RIEBEECK STREET, PROCEED INTO NEPUTUNUS STREET, TURN RIGHT INTO R28, THEN LEFT INTO N12, PROCEED TO ZUURBEKOM GARAGE, DROP OFF AND LOAD, PROCEED INTO R558, LEADING TO LENASIA, PROCEED OVER THE RAILWAY CROSSING, PROCEED TO TRADE ROUTE MALL MAIN RANK, DROP OFF BACK, RETURN BACK TO N12 LEADING TO JOHANNESBURG, THEN TURN LEFT INTO OLD POTCHEFSTROOM ROAD, PROCEED TO PROTEA GARDEN MALL, DROP OFF, PROCEED TO MOROKA POLICE STATION, DROP OFF ALONG THE ROAD, PROCEED TO PIMVILLE, DROP OFF ALONG THE ROAD , PROCEED TO BARAGWANATH TAXI RANK, DROP OFF AND LOAD.

AND RETURN THE SAME ROUTE

- 7.1.1.3 WESTONARIA MAIN TAXI RANK (EDWARD STREET) (Origin), COOKE 3 MINE TAXI RANK (Destination) -GPWRDMGWTS0527(1001GU1001HB10050405)FROM WESTONARIA EDWARD STREET MAIN TAXI RANK, LOAD, TURN RIGHT FORBES STREET, PROCEED AND TURN LEFT INTO VAN REEBIEK STREET, TURN LEFT INTO NEPTUNUS STREET, TURN RIGHT INTO R28, TURN LEFT INTO N12, PROCEED PASS SIMUNYE EXT 4, TURN LEFT INTO COOK SECTION PRIVATE RD, PROCEED ACROSS RAILWAY LINE, PROCEED AND ENTER COOK 3 MINE TAXI RANK, DROP OFF AND LOAD. RETURN THE SAME ROUTE
- 7.1.1.3 WESTONARIA MAIN TAXI RANK (DAVIES STREET) (Origin), VENTERSPOST AND TOWNSHIP PICK UP POINT NEXT TO POST OFFICE (Destination) - GPWRDMGWTS0520(1001GU1001H100050406)FROM WESTONARIA FORBES RANK, LOAD, TURN LEFT INTO FORBES STREET, THEN LEFT INTO CONDRINGTON STREET, THEN RIGHT OVER THE RAILWAY CROSSING, PROCEED AND TURN LEFT INTO VANDERBIJL STREET, PROCEED STRAIGHT TO VENTERPOST MINE, DROP OFF AND LOAD, THEN PROCEED TO VENTERPOST TOWNSHIP, DROP OFF AND LOAD. AND RETURN THE SAME ROUTE.
- 7.1.1.3 WESTONARIA MAIN TAXI RANK (DAVIES STREET) (Origin), KLOOF MINE TAXI RANK (Destination) -GPWRDMGWTS0510(1000VO1001GX00050404)FROM WESTONARIA DAVIES STREET TAXI RANK, LOAD, TURN LEFT INTO PRESIDENT STYN STREET, TURN RIGHT INTO VAN RIEBEECK STREET, TURN RIGHT INTO JAN BLIGNAUT STREET, THEN TURN RIGHT INTO N12 LEADING TO POTCHEFSTROOM, THEN TURN LEFT INTO A PRIVATE ROAD, DROP OFF AND PICK UP, TURN LEFT INTO BURNSKLOOF DRIVE, DROP OFF NEXT TO TOTAL GARAGE, PROCEED AND TURN LEFT INTO WATERKLOOF STREET, PROCEED PASS FOURWAY STOP, TURN RIGHT INTO BLOMSKLOOF DRIVE, PROCEED AND DROP OFF AND PICK UP AT SPAR, PROCEED AND TURN RIGHT INTO DE VILLIERSKLOOF STREET, DROP OFF, PROCEED AND TURN LEFT INTO BOROP OFF, TURN BACK AT PINE STREET AND RETURN ALONG PROTEA AVENUE, TURN LEFT INTO GLENHARVIE ROAD, PROCEED PASS KLOOF MINE MAIN OFFICES, PROCEED AND TURN LEFT INTO HE KLOOF OLD POST OFFICES, PROCEED AND TURN RIGHT INTO THE MINE MAIN GATE, PROCEED INTO THE MINE TAXI RANK, DROP OFF AND LOAD.RETURN THE SAME ROUTE
- 7.1.1.3 WESTONARIA MAIN TAXI RANK (DAVIES STREET) (Origin), ELISBURG MINE TAXI RANK (Destination) -GPWRDMGWTS0509(1000VO1001GW00050402)FROM WESTONARIA DAVIES STREET RANK, LOAD, PROCEED INTO PRESIDENT STREET, PROCEED INTO VAN RIEBEECK STREET, PROCEED INTO NEPTUNUS STREET, THEN TURN RIGHT INTO R28, PROCEED PASS FOUR WAY STOP, DROP OFF AND PICK UP ALONG R28, PROCEED INTO R28 ROAD LEADING TO VEREENIGING, THEN TURN RIGHT INTO A PRIVATE ROAD PASSING HILLSHAVEN, DROP OFF AND PICK UP, THEN PROCEED INTO D1520 ROAD, TURN LEFT INTO A PRIVATE ROAD LEADING TO ELISBURG MINE TAXI RANK. DROP OFF AND LOAD AND RETURN THE SAME ROUTE.
- 7.1.1.3 WESTONARIA MAIN TAXI RANK (DAVIES STREET) (Origin), CARLETONVILLE MAIN TAXI RANK (Destination) -GPWRDMGWTS0528(1000VO10000M10051617)FROM DAVIES STREET TAXI RANK, LOAD, PROCEED INTO ALLEN STREET, TURN RIGHT INTO BOTHA STREET, TURN LEFT INTO LIBANON GOLD MINE PRIVATE ROAD, THEN TURN RIGHT INTO N12 (JOHANNESBURG-POTCHEFSTROOM ROAD), THEN TURN RIGHT INTO R501, PROCEED PASS COROBRICK, DROP OFF, PROCEED TO EAST-DRIEFONTEIN ROAD, DROP OFF, PROCEED TO WEST-DRIEFONTEIN ROAD, DROP OFF, PROCEED TO FOUR WAY STOP, TURN INTO AGNEW STREET, PROCEED OVER RAILWAY LINE INTO AGATE STREET,PROCEED PASS ANNAN ROAD, THEN TURN INTO ONYX AVENUE, THEN TURN LEFT INTO CARLETONVILLE TAXI RANK, DROP OFF AND LOAD. AND BACK SAME ROUTE.

1) AOGPGP0122222 2) T LEBEWANA 4703255549086

4) not availableNew OL6)

3) 4 MULLIN STREET, WESTONARIA, WESTONARIA, 1779 GREATER WESTONARIA TRANSPORT SERVICES
5) 1 x 15 (Seating)
Gazette Number: GPGWR297(NEW APPLICATIONS) (05 Jul 2017)

- 7.1.) Proposed List of Routes
- 7.1.1.) Minibus taxi-type service
- 7.1.1.1. BEKKERSDAL MAIN TAXI RANK KHOMO-EA-HLABA (Origin), POORTJIE MAIN TAXI RANK (Destination) -GWRDMGWTS0539(1001H51001H000050377)FROM BEKKERSDAL KHOMO-EA-HLABA TAXI RANK, LOAD, TURN LEFT INTO KHOMO-EA-HLABA STREET, PROCEED AND TURN LEFT INTO R28, PROCEED PASS FOURWAY STOP (JHB-POTCH), PROCEED ON R28 AND ENTER POORTJIE MAIN TAXI RANK, DROP OFF AND LOAD AND BACK USING SAME ROUTE TO BEKKERSDAL VIA WESTONARIA
- 7.1.1.2. WESTONARIA MAIN TAXI RANK (DAVIES STREET) (Origin), LIBANON MINE TAXI RANK (Destination) -GPWRDMGWTS0514(1000VO1001GZ00051614)FROM WESTONARIA DAVIES STREET TAXI RANK, LOAD, TURN LEFT INTO PRESIDENT STYN STREET, TURN RIGHT INTO BOTHA STREET WHICH JOINS BRIDGES STREET, THEN PROCEED STRAIGHT TO LIBANON MINE TAXI RANK. DROP OFF AND LOAD. AND RETURN THE SAME ROUTE
- 7.1.1.3. WESTONARIA MAIN TAXI RANK (DAVIES STREET) (Origin), CARLETONVILLE MAIN TAXI RANK (Destination) -GPWRDMGWTS0528(1000VO10000M10051617)FROM DAVIES STREET TAXI RANK, LOAD, PROCEED INTO ALLEN STREET, TURN RIGHT INTO BOTHA STREET, TURN LEFT INTO LIBANON GOLD MINE PRIVATE ROAD, THEN TURN RIGHT INTO N12 (JOHANNESBURG-POTCHEFSTROOM ROAD), THEN TURN RIGHT INTO R501, PROCEED PASS COROBRICK, DROP OFF, PROCEED TO EAST-DRIEFONTEIN ROAD, DROP OFF, PROCEED TO WEST-DRIEFONTEIN ROAD, DROP OFF, PROCEED TO FOUR WAY STOP, TURN INTO AGNEW STREET, PROCEED OVER RAILWAY LINE INTO AGATE STREET,PROCEED PASS ANNAN ROAD, THEN TURN INTO ONYX AVENUE, THEN TURN LEFT INTO CARLETONVILLE TAXI RANK, DROP OFF AND LOAD. AND BACK SAME ROUTE.
- 7.1.1.4. WESTONARIA MAIN TAXI RANK (DAVIES STREET) (Origin), RANDFONTEIN STATION MAIN TAXI RANK (Destination) - GPWRDMGWTS0526(1001GT1001G110050407)FROM FORBES STREET TAXI RANK, LOAD, PROCEED INTO FORBES STREET, PROCEED INTO BOTHA STREET, PROCEED UP TO EDWARDS STREET, TURN RIGHT INTO R28, PROCEED TO PEZVALLEY ROAD, DROP OFF, PROCEED TO SEGAETSHO ROAD DROP OFF, PROCEED TO NGQONYELA STREET, DROP OFF, PROCEED TO FOUR-WAY STOP, DROP OFF, PROCEED TO MAIN REEF ROAD IN RANDFONTEIN, TURN LEFT INTO TWEEDE STREET, TURN RIGHT INTO VILLAGE STREET, DROP OFF, PROCEED TO SUTHERLAND STREET, TURN LEFT INTO RANDFONTEIN STATION TAXI RANK, DROP OFF AND LOAD AND RETURN THE SAME ROUTE.
- 7.1.1.5. BEKKERSDAL MAIN TAXI RANK KHOMO-EA-HLABA (Origin), LEEUDOORN MINE TAXI RANK (Destination) -GPWRDMGWTS0511(1001H51001GY00051613)FROM BEKKERSDAL MAIN TAXI RANK, LOAD, TURN RIGHT INTO KHOMO-EA-HLABA STREET, PROCEED TO R28 ROAD, TURN LEFT INTO R28, THEN TURN RIGHT INTO N12, LEADING TO POTCHEFSTROOM, THEN TURN LEFT INTO A PRIVATE ROAD, DROP OFF AND LOAD, PROCEED PASS GLENHARVIE, THEN TURN RIGHT INTO A PRIVATE ROAD LEADING TO LEEUDORN MINE TAXI RANK DROP OFF AND LOAD AND RETURN THE SAME ROUTE.
- 7.1.1.6. WESTONARIA MAIN TAXI RANK (EDWARD STREET) (Origin), COOKE 3 MINE TAXI RANK (Destination) -GPWRDMGWTS0527(1001GU1001HB10050405)FROM WESTONARIA EDWARD STREET MAIN TAXI RANK, LOAD, TURN RIGHT FORBES STREET, PROCEED AND TURN LEFT INTO VAN REEBIEK STREET, TURN LEFT INTO NEPTUNUS STREET, TURN RIGHT INTO R28, TURN LEFT INTO N12, PROCEED PASS SIMUNYE EXT 4, TURN LEFT INTO COOK SECTION PRIVATE RD, PROCEED ACROSS RAILWAY LINE, PROCEED AND ENTER COOK 3 MINE TAXI RANK, DROP OFF AND LOAD. RETURN THE SAME ROUTE
- 7.1.1.7. WESTONARIA MAIN TAXI RANK (DAVIES STREET) (Origin), VENTERSPOST AND TOWNSHIP PICK UP POINT NEXT TO POST OFFICE (Destination) - GPWRDMGWTS0520(1001GU1001H100050406)FROM WESTONARIA FORBES RANK, LOAD, TURN LEFT INTO FORBES STREET, THEN LEFT INTO CONDRINGTON STREET, THEN RIGHT OVER THE RAILWAY CROSSING, PROCEED AND TURN LEFT INTO VANDERBIJL STREET, PROCEED STRAIGHT TO VENTERPOST MINE, DROP OFF AND LOAD, THEN PROCEED TO VENTERPOST TOWNSHIP, DROP OFF AND LOAD. AND RETURN THE SAME ROUTE.

7.1.1.8. WESTONARIA MAIN TAXI RANK (DAVIES STREET) (Origin), LENASIA & BARA STATION MAIN TAXI RANK (TRADE ROUTE MALL) (Destination) - GPWRDMGWTS0522(1000VO1001H300050403)FROM WESTONARIA DAVIES STREET RANK, LOAD, PROCEED INTO PRESIDENT STREET, PROCEED INTO VAN RIEBEECK STREET, PROCEED INTO NEPUTUNUS STREET, TURN RIGHT INTO R28, THEN LEFT INTO N12, PROCEED TO ZUURBEKOM GARAGE, DROP OFF AND LOAD, PROCEED INTO R558, LEADING TO LENASIA, PROCEED OVER THE RAILWAY CROSSING, PROCEED TO TRADE ROUTE MALL MAIN RANK, DROP OFF BACK, RETURN BACK TO N12 LEADING TO JOHANNESBURG, THEN TURN LEFT INTO OLD POTCHEFSTROOM ROAD, PROCEED TO PROTEA GARDEN MALL, DROP OFF, PROCEED TO MOROKA POLICE STATION, DROP OFF ALONG THE ROAD, PROCEED TO PIMVILLE, DROP OFF ALONG THE ROAD , PROCEED TO BARAGWANATH TAXI RANK, DROP OFF AND LOAD.

AND RETURN THE SAME ROUTE

- 7.1.1.9. WESTONARIA MAIN TAXI RANK (DAVIES STREET) (Origin), KLOOF MINE TAXI RANK (Destination) -GPWRDMGWTS0510(1000VO1001GX00050404)FROM WESTONARIA DAVIES STREET TAXI RANK, LOAD, TURN LEFT INTO PRESIDENT STYN STREET, TURN RIGHT INTO VAN RIEBEECK STREET, TURN RIGHT INTO JAN BLIGNAUT STREET, THEN TURN RIGHT INTO N12 LEADING TO POTCHEFSTROOM, THEN TURN LEFT INTO A PRIVATE ROAD, DROP OFF AND PICK UP, TURN LEFT INTO BURNSKLOOF DRIVE, DROP OFF NEXT TO TOTAL GARAGE, PROCEED AND TURN LEFT INTO WATERKLOOF STREET, PROCEED PASS FOURWAY STOP, TURN RIGHT INTO BLOMSKLOOF DRIVE, PROCEED AND DROP OFF AND PICK UP AT SPAR, PROCEED AND TURN RIGHT INTO DE VILLIERSKLOOF STREET, DROP OFF, PROCEED AND TURN LEFT INTO BROP OFF, TURN BACK AT PINE STREET AND RETURN ALONG PROTEA AVENUE, TURN LEFT INTO GLENHARVIE ROAD, PROCEED PASS KLOOF MINE MAIN OFFICES, PROCEED AND TURN LEFT INTO KLOOF OLD POST OFFICES, PROCEED AND TURN RIGHT INTO THE MINE MAIN GATE, PROCEED INTO THE MINE TAXI RANK, DROP OFF AND LOAD.RETURN THE SAME ROUTE
- 7.1.1.1 BEKKERSDAL MAIN TAXI RANK KHOMO-EA-HLABA (Origin), WESTERN AREAS MINE MAIN TAXI RANK (Destination) - GPWRDMGWTS0538(1000VO1001GV00050401)FROM BEKKERSDAL MAIN TAXI RANK, LOAD, TURN LEFT INTO KHOMO-EA-HLABA STREET, TURN LEFT INTO R28, PROCEED PAST SIMUNYE SETTLEMENT, TURN LEFT INTO N12, THEN TURN RIGHT INTO PRIVATE ROAD LEADING TO WESTERN AREAS MINE TAXI RANK, DROP OFF AND LOAD. AND RETURN THE SAME ROUTE
- 7.1.1.1 WESTONARIA MAIN TAXI RANK (DAVIES STREET) (Origin), ELISBURG MINE TAXI RANK (Destination) -GPWRDMGWTS0509(1000VO1001GW00050402)FROM WESTONARIA DAVIES STREET RANK, LOAD, PROCEED INTO PRESIDENT STREET, PROCEED INTO VAN RIEBEECK STREET, PROCEED INTO NEPTUNUS STREET, THEN TURN RIGHT INTO R28, PROCEED PASS FOUR WAY STOP, DROP OFF AND PICK UP ALONG R28, PROCEED INTO R28 ROAD LEADING TO VEREENIGING, THEN TURN RIGHT INTO A PRIVATE ROAD PASSING HILLSHAVEN, DROP OFF AND PICK UP, THEN PROCEED INTO D1520 ROAD, TURN LEFT INTO A PRIVATE ROAD LEADING TO ELISBURG MINE TAXI RANK. DROP OFF AND LOAD AND RETURN THE SAME ROUTE.
- 7.1.1.1 WESTONARIA MAIN TAXI RANK (DAVIES STREET) (Origin), LEEUDOORN MINE TAXI RANK (Destination) -GPWRDMGWTS0512(1000VO1001GY00050399)FROM WESTONARIA DAVIES STREET MAIN RANK, LOAD, TURN LEFT INTO PRESIDENT STEIN STREET, PROCEED AND TURN RIGHT INTO VAN BIEBEEK STREET, TURN RIGHT INTO JAN BLIGNAUT ROAD, PROCEED AND JOIN N12 LEADING TO POTCEFSTROOM, THEN TURN LEFT INTO A PRIVATE ROAD, DROP OFF AND LOAD, PROCEED PASS GLENHARVIE, THEN TURN RIGHT INTO A PRIVATE ROAD LEADING TO LEEUDORN MINE TAXI RANK, DROP OFF AND LOAD AND RETURN THE SAME ROUTE
- 7.1.1.1 WESTONARIA MAIN TAXI RANK (DAVIES STREET) (Origin), POORTJIE MAIN TAXI RANK (Destination) -GPWRDMGWTS0515(1000VO1001H000050400)FROM WESTONARIA DAVIES STREET RANK, LOAD, PROCEED INTO PRESIDENT STREET, PROCEED INTO NEPTUNUS STREET, THEN TURN RIGHT INTO R28, PROCEED PASS FOUR WAY STOP, ALONG R28 DROP OFF, PROCEED TO ENGEN GARAGE DROP OFF AND PICK UP, PROCEED TO JACHFONTEIN, DROP OFF AND PICK UP, PROCEED AND TURN LEFT INTO A ROAD LEADING TO POORTJIE MAIN RANK, DROP OFF AND LOAD AND RETURN THE SAME ROUTE
- 7.1.1.1 WESTONARIA MAIN TAXI RANK (FORGES STREET) (Origin), RANDFONTEIN STATION MAIN TAXI RANK (Destination) - GPWRDMGWTS0501(1001GT1001G110050397)FROM WESTONARIA FORBES STREET MAIN TAXI RANK, LOAD, PROCEED INTO FORBES STREET, PROCEED INTO BOTHA STREET, PROCEED TO EDWARD STREET, PROCEED INTO R28, DROP-OFF AND LOAD NEXT TO SEGAETSHO ROAD, PROCEED TO NGQONYELA STREET, DROP -OFF AND PICK UP, PROCEED TO FOUR WAYS STOP, DROP OFF, PROCEED TO RANDFONTEIN MAIN REEF ROAD AND THEN TURN LEFT INTO TWEEDE STREET, TURN RIGHT INTO VILLAGE STREET, DROP OFF, PROCEED TO SUTHERLAND STREET, TURN RIGHT INTO RANDFONTEIN STATION MAIN TAXI RANK, DROP OFF AND LOAD. RETURN THE SAME ROUTE

- 7.1.1.1 BEKKERSDAL MAIN TAXI RANK KHOMO-EA-HLABA (Origin), RANDFONTEIN STATION MAIN TAXI RANK (Destination) - GPWRDMGWTS0525(1000141001G110050398)FROM KHOMO-EA-HLABA STREET, LOAD, TURN RIGHT INTO R28 TO RANDFONTEIN, PROCEED TO PELZVALLEY ROAD, DROP OFF AND PICK UP ALONG THE ROAD, PROCEED TO SEGAETSHO ROAD, DROP OFF AND PICK UP, PROCEED TO NGQONYELA STREET, DROP OFF AND PICK UP, PROCEED TO FOUR WAY STOP, DROP OFF, PROCEED TO RANDFONTEIN MAIN REEF ROAD, TURN LEFT INTO TWEEDE STREET, AND TURN RIGHT INTO VILLAGE STREET, DROP OFF, PROCEED TO SUTHERLAND STREET, TURN LEFT AND ENTER RANDFONTEIN STATION MAIN TAXI RANK, DROP OFF AND LOAD AND RETURN SAME ROUTE.
- 7.1.1.1 BEKKERSDAL MAIN TAXI RANK KHOMO-EA-HLABA (Origin), JOHANNESBURG WANDERES MAIN RANK (Destination) - GPWRDMGWTS0524(1000141001H600050394)FROM BEKKERSDAL TAXI RANK, LOAD, PROCEED INTO KHOMO-EA-HLABA STREET, PROCEED PASS BEKKERSDAL WEST CLINIC UNTIL STOP SIGN, TURN RIGHT INTO R28. AT THE FOUR-WAY STOP, TURN LEFT INTO N12, PROCEED PASS ZUURBEKOM GARAGE, DROP OFF AND PICK UP, PROCEED TO LENZ N12 ROBOT, DROP OFF ALONG THE ROAD, PROCEED PASS THE SOWETO TURN-OFF, PROCEED ON N12, TURN LEFT INTO M2 EAST AND THEN TURN INTO RISSIK STREET. TURN RIGHT INTO BREE STREET AND THEN TURN LEFT INTO WANDERERS STREET, PROCEED AND ENTER WANDERES TAXI RANK. DROP OFF AND LOAD AND BACK THE SAME ROUTE.
- 7.1.1.1 BEKKERSDAL MAIN TAXI RANK KHOMO-EA-HLABA (Origin), MACHAENENG TAXI RANK (Destination) -GPWRDMGWTS0547(1000141001H800050395)FROM BEKKERSDAL TAXI RANK, LOAD, TURN LEFT INTO KHOMO-EA-HLABA STREET, PROCEED AND TURN LEFT INTO R28 TO VEREENIGING, PROCEED AND PASS THE JHB-POTCH FOUR-WAY STOP. PROCEED ON R28 AND TURN LEFT INTO GOLDEN HIGHWAY, AND TURN RIGHT INTO EVATON. COLLECT HAWKERS FROM THE FOLLOWING ADDRESS – 293 AVENDAL RD, 276 BATES ROAD, 293 WEST ROAD, 380 AVONDAL ROAD, 277 AVONDAL RD BACK THE SAME ROUTE
- 7.1.1.1 BEKKERSDAL MAIN TAXI RANK KHOMO-EA-HLABA (Origin), LIBANON MINE TAXI RANK (Destination) -GPWRDMGWTS0513(1001H51001GZ00050376)FROM BEKEKRSDAL MAIN RANK, LOAD, TURN LEFT INTO KHOMO-EA-HLABA STREET, PROCEED TO R28 ROAD,TURN LEFT INTO R28, TURN RIGHT INTO VANDERBIJL STREET, TURN LEFT AND PROCEED OVER THE RAIL-WAY CROSSING,THEN TURN RIGHT AND LEFT THEN PROCEED STRAIGHT AND TURN RIGHT INTO BRIDGES STREET, PROCEED STRAIGHT TO LIBANON MINE TAXI RANK, DROP OFF AND LOAD RETURN USING SAME ROUTE BACK TO BEKKERSDAL
- 7.1.1.1 BEKKERSDAL MAIN TAXI RANK KHOMO-EA-HLABA (Origin), WESTONARIA MAIN TAXI RANK (EDWARD STREET) (Destination) - GPWRDMGWTS0505(1000141001GU00050392)FROM BEKKERSDAL MAIN TAXI RANK, LOAD, TURN
- (Destination) GPWRDMGWTS0505(1000141001GU0050392)FROM BEKKERSDAL MAIN TAXI RANK (LOAD, TURN RIGHT INTO KHOMO-EA-HLABA STREET, PROCEED AND TURN LEFT INTO R28, PROCEED AND TURN RIGHT INTO VAN DER BEIJL STREET. DROP OFF AND PICK UP, PROCEED TO GRINAKER, DROP OFF AND PICK UP, THEN TURN LEFT TO RAILWAY CROSSING, THEN TURN RIGHT INTO INDUSTRIAL AREA INTO DARFCALL STREET, PROCEED AND TURN LEFT INTO EDWARD AVENUE, PROCEED AND TURN RIGHT INTO THE WESTONARIA EDWARD STREET TAXI RANK. DROP OFF AND LOAD.

RETURN THE SAM EROUTE

ALTERNATIVELY: FROM R28, DROP OFF AT REAKAGA ROAD, PROCEED AND TURN BACK INTO EDWARD STREET, PROCEED ON EDWARD AND DROP OFF ALONG THE ROAD, PROCEED UNTIL YOU EBTER THE WESTONARION EDWARD STREET TAXI RANK

RETURN: TURN RIGHT INTO FORBES STREET, TURN LEFT INTO BOTHA STREET, TURN RIGHT INTO EDWARD STREET, AND PROCEED THROUGH THE SAME ROUTE TO BEKKERSDAL MAIN TAXI RANK.

- 7.1.1.2 BEKKERSDAL MAIN TAXI RANK KHOMO-EA-HLABA (Origin), CARLETONVILLE MAIN TAXI RANK (Destination) -GPWRDMGWTS0529(10001410000M10050393)FROM BEKKERSDAL TAXI RANK ON KHOMO-EA-HLABA STREET, LOAD, TURN LEFT INTO R28, PROCEED PAST SIMUNYE SETTLEMENT UNTIL FOURWAY STOP (JOHANNESBURG-POTCHEFSTROOM). TURN RIGHT INTO N12 WEST, PROCEED AND TURN RIGHT INTO R501, PROCEED TO COROBRICK, DROP OFF, PROCEED TO EAST-DRIEFONTEIN ROAD, DROP OFF, PROCEED TO WEST-DRIEFONTEIN ROAD, DROP OFF, PROCEED TO FOURWAY STOP, TURN RIGHT INTO AGNEW ROAD, PROCEED OVER RAILWAY LINE INTO AGATE STREET, PROCEED PASS ANNAN ROAD, THEN TURN INTO ONXY AVENUE, AND THEN TURN LEFT INTO CARLETONVILLE TAXI RANK, DROP OFF AND LOAD AND BACK THE SAME ROUTE
- 7.1.1.2 BEKKERSDAL MAIN TAXI RANK KHOMO-EA-HLABA (Origin), LENASIA & BARA MAIN TAXI RANK (STATRADE ROUTE MALL) (Destination) - GPWRDMGWTS0521(1000141001H200050390)FROM BEKKERSDAL MAIN RANK, RIGHT INTO KHOMO-EA-HLABA STREET, LOAD, THEN TURN LEFT INTO R28, THEN TURN LEFT INTO N12 LEADING TO JOHANNESBURG, THEN TURN RIGHT INTO R558 LEADING TO LENASIA, THEN TURN LEFT AND PROCEED OVER THE RAILWAY CROSSING, PROCEED TO MAIN RANK TRADE ROUTE MALL, DROP OFF, THEN

BACK TO N12 LEADING TO JOHANNESBURG, THEN TURN LEFT INTO OLD POTCHEFSTROOM ROAD, STRAIGHT, PASS PROTEA GARDENS MALL, DROP OFF, PROCEED TO MOROKA POLICE STATION, DROP OFF ALONG THE ROAD, PROCEED TO PIMVILLE, DROP OFF, PROCEED TO BARAGWANATH TAXI RANK, DROP OFF AND LOAD AND RETURN THE SAME ROUTE.

- 7.1.1.2 BEKKERSDAL MAIN TAXI RANK KHOMO-EA-HLABA (Origin), WESTERN AREAS MINE MAIN TAXI RANK (Destination) - GPWRDMGWTS0517(1000141001GV00050391)FROM BEKKERSDAL MAIN RANK KHOMO-EA-HLABA STREET, LOAD, TURN LEFT INTO R28 PROCEED, PROCEED PAST SIMUNYE SETTLEMENT, PROCEED TO FOUR WAY STOP, DROP OFF AND LOAD THEN TURN LEFT INTO N12, THEN TURN RIGHT INTO A PRIVATE ROAD LEADING STRAIGHT TO WESTERN AREAS MINE TAXI RANK, DROP OFF AND LOAD AND RETURN THE SAME ROUTE
- 7.1.1.2 BEKKERSDAL MAIN TAXI RANK KHOMO-EA-HLABA (Origin), LERATON HOSPITAL TAXI RANK (Destination) -GPWRDMGWTS0531(1000141001H910050388)FROM BEKKERSDAL MAIN RANK, LOAD, TURN LEFT INTO KHOMO-EA-HLABA STREET, TURN LEFT INTO PANYA-PANYA STREET, PROCEED TO THE NORTH WEST EXIT, TURN RIGHT INTO THE ROAD BETWEEN R28 & R558, THEN STRAIGHT AND TURN LEFT INTO R559. THEN STRAIGHT AND PASS A FOURWAY STOP, AND LEFT INTO LERATONG HOSPITAL MAIN TAXI RANK, DROP OFF AND LOAD. AND RETURN SAME ROUTE
- 7.1.1.2 BEKKERSDAL MAIN TAXI RANK KHOMO-EA-HLABA (Origin), COOKE 1, 2,3 & DOORNKOP MINE TAXI RANK (Destination) - GPWRDMGWTS0530(1000141001HA10050389)FROM BEKKERSDAL MAIN RANK, LOAD, TURN LEFT INTO KHOMO-EA-HLABA STREET, TURN LEFT INTO PANYA-PANYA STREET, THEN PROCEED TOWARDS THE NORTH-WEST, EXIT INTO THE ROAD BETWEEN R28 & R559, THEN TURN RIGHT INTO COOKE 2 MINE RANK, DROP OFF AND LOAD, PROCEED TO COOKE 3 MINE RANK, DROP OFF AND LOAD,PROCEED TO COOKE 1 MINE RANK, DROP OFF AND LOAD,RETURN BACK TO R559, PROCEED AND TURN LEFT INTO R558, PROCEED AND RETURN THE SAME ROUTE TO BEKKERSDAL
- 7.1.1.2 BEKKERSDAL MAIN TAXI RANK KHOMO-EA-HLABA (Origin), ELISBURG MINE TAXI RANK (Destination) -GPWRDMGWTS0537(1000141001GW00050386)FROM BEKKERSDAL MAIN RANK, LOAD, TURN LEFT INTO KHOMO-EA-HLABA STREET, PROCEED AND TURN LEFT INTO R28,TURN RIGHT INTO N12, PROCEED STRAIGHT UNTIL TURNING RIGHT INTO ROAD PASSING HILLSHAVEN, TURN LEFT INTO ROAD LEADING TO ELISBURG MINE TAXI RANK, DROP OFF AND LOAD AND RETURN BACK TO BEKKERSDAL PASS WESTONARIA
- 7.1.1.2 BEKKERSDAL MAIN TAXI RANK KHOMO-EA-HLABA (Origin), VENTERSPOST AND TOWNSHIP PICK UP POINT NEXT TO POST OFFICE (Destination) - GPWRDMGWTS0532(1000141001H100050387)FROM BEKKERSDAL MAIN RANK, LOAD, TURN LEFT INTO KHOMO-EA-HLABA STREET, PROCEED STRAIGHT AND PASS THE R28, TURN RIGHT INTO A ROAD LEADING TO VENTERSPOST, PROCEED AND DROP OFF AT STOP SIGN, TURN RIGHT INTO VENTERSPOST PRIVATE ROAD, PROCEED AND ENTER VENTERSPOST TOWNSHIP TEMPORARY TAXI RANK NEXT TO POST OFFICE, DROP OFF AND LOAD. RETURN BACK THE SAME ROUTE
- 7.1.1.2 BEKKERSDAL MAIN TAXI RANK KHOMO-EA-HLABA (Origin), KLOOF MINE TAXI RANK (Destination) -GWRDMGWTS0536(1000141001GX00050384)FROM BEKKERSDAL MAIN RANK, LOAD, TURN LEFT INTO KHOMO-EA-HLABA STREET, PROCEED AND TURN LEFT INTO R28, TURN RIGHT INTO N12, THEN TURN LEFT INTO ROAD PASSING GLENHARVIE, THEN TURN LEFT INTO PRIVATE ROAD LEADING STRAIGHT TO KLOOF MINE TAXI RANK, DROP OFF AND LOAD AND RETURN BACK SAME ROUTE
- 7.1.1.2 BEKKERSDAL MAIN TAXI RANK KHOMO-EA-HLABA (Origin), CARLETONVILLE MAIN TAXI RANK (Destination) -GPWRDMGWTS0535(10001410000M10050385)FROM BEKKERSDAL MAIN RANK, LOAD, TURN LEFT INTO KHOMO-EA-HLABA STREET, PROCEED AND TURN LEFT INTO R28, PROCEED TILL FOUR-WAY STOP (JHB-POTCH), TURN RIGHT INTO N12 WEST, PROCEED AND TURN RIGHT INTO R501, PROCEED UNTIL FOUR-WAY STOP, TURN RIGHT INTO ADNEW STREET, PROCEED OVER RAILWAY LINE INTO AGATE STREET, PROCEED ACROSS ANNAN ROAD, PROCEED INTO ONXY AVENUE, THEN TURN LEFT INTO CARLETONVILLE TAXI RANK, DROP OFF AND LOAD AND BACK THE SAME ROUTE
- 7.1.1.2 BEKKERSDAL MAIN TAXI RANK KHOMO-EA-HLABA (Origin), LEEUDOORN MINE TAXI RANK (Destination) -GPWRDMGWTS0533(1000141001GY00050382)FROM BEKKERSDAL MAIN RANK, LOAD, TURN LEFT INTO KHOMO-EA-HLABA STREET, PROCEED AND TURN LEFT INTO R28, THEN TURN RIGHT INTO N12, TURN LEFT INTO PRIVATE ROAD PASSING GLENHARVIE, THEN TURN RIGHT INTO LEEUDORN MINE TAXI RANK, DROP OFF AND LOAD. AND RETURN SAME ROUTE

- 7.1.1.3 BEKKERSDAL MAIN TAXI RANK KHOMO-EA-HLABA (Origin), LIBANON MINE TAXI RANK (Destination) -GPWRDMGWTS0534(1000141001GZ00050383)FROM BEKEKRSDAL MAIN RANK, LOAD, TURN LEFT INTO KHOMO-EA-HLABA STREET, PROCEED AND TURN LEFT INTO R28, TURN RIGHT INTO VANDERBIJL STREET, TURN LEFT AND PROCEED OVER RAILWAY LINE, TURN RIGHT INTO BRIDGES STREET, THEN PROCEED STRAIGHT TO LIBANON MINE TAXI RANK, DROP OFF AND LOAD RETURN USING SAME ROUTE BACK TO BEKKERSDAL
- 7.1.1.3 BEKKERSDAL MAIN TAXI RANK KHOMO-EA-HLABA (Origin), POORTJIE MAIN TAXI RANK (Destination) -GPWRDMGWTS0516(1000141001H000050380)FROM BEKKERSDAL MAIN RANK KHOMO-EA-HLABA STREET, LOAD, TURN LEFT INTO R28, PROCEED PAST SIMUNYE SETTLEMENT, PROCEED PASS FOUR WAY STOP, PROCEED ALONG R28 TO ENGEN GARAGE, DROP OFF AND PICK UP, THEN PROCEED STRAIGHT ALONG A ROAD LEADING TO VEREENIGING THEN TURN LEFT INTO A ROAD LEADING TO POORTJIE TAXI RANK, DROP OFF AND LOAD AND RETURN THE SAME ROUTE.
- 7.1.1.3 WESTONARIA MAIN TAXI RANK (DAVIES STREET) (Origin), WESTERN AREAS MINE MAIN TAXI RANK (Destination) - GPWRDMGWTS0508(1000141001GV00050381)FROM WESTONARIA DAVIES STREET RANK, LOAD, PROCEED INTO PRESIDENT STREET, PROCEED INTO VAN RIEBECK STREET, PROCEED INTO NEPTUNUS STREET, THEN TURN RIGHT INTO R28, PROCEED AND TURN LEFT INTO N12, THEN TURN RIGHT INTO A PRIVATE ROAD LEADING STRAIGHT TO WESTERN AREAS MINE TAXI RANK, DROP OFF AND LOAD AND RETURN THE SAME ROUTE.
- 7.1.1.3 BEKKERSDAL MAIN TAXI RANK KHOMO-EA-HLABA (Origin), KLOOF MINE TAXI RANK (Destination) -GPWRDMGWTS0519(1001H51001GX00050378)FROM BEKKERSDAL MAIN RANK INTO KHOMO-EA-HLABA STREET, LOAD, TURN LEFT INTO R28, PROCEED PAST SIMUNYE SETTLEMENT INTO FOURWAY STOP, THEN TURN RIGHT INTO N12, PROCEED TILL PROTEA, DROP OFF AND LOAD ALONG THE ROAD, PROCEED TILL LIBANON PRIVATE ROAD, DROP OFF AND PICK UP ALONG THE ROAD, PROCEED AND TURN LEFT INTO GLENHARVIE PRIVATE ROAD, PROCEED AND TURN LEFT INTO BARNSKLOOF DRIVE, DROP OFF AND PICK UP NEXT TO TOTAL GARAGE, PROCEED AND DROP OFF ALONG THE ROAD TILL STOP SIGN, THEN TURN LEFT INTO WATERSKLOOF STREET, PROCEED PASSING FOUR-WAY STOP, TURN RIGHT INTO BLOMSKLOOF STREET, DROP OFF AND PICK UP AT SPAR, PROCEED AND TURN RIGHT INTO DEVILLIERS KLOOF STREET, DROP OFF AND PICK UP TILL T-JUNCTION, TURN LEFT INTO PROTEA STREET, PROCEED AND DROP OFF/PICK UP TILL PINE STREET AND RETURN THE SAME ROUTE, TURN LEFT INTO GLENHARVIE/KLOOF PRIVATE ROAD, PROCEED PASS KLOOF MINE OFFICES, DROP OFF AND PICK UP ALONG THE ROAD, PROCEED TO THREE WAY STOP AND TURN LEFT INTO KLOOF MINE TAXI RANK, DROP OFF AND LOAD AND BACK THE SAME ROUTE.
- 7.1.1.3 BEKKERSDAL MAIN TAXI RANK KHOMO-EA-HLABA (Origin), ELISBURG MINE TAXI RANK (Destination) -GPWRDMGWTS0518(1000141001GW00050379)FROM BEKKERSDAL MAIN RANK INTO KHOMO-EA-HLABA STREET, LOAD; PROCEED TO R28 ROAD, TURN LEFT INTO R28, THEN PROCEED STRAIGHT AND CROSS THE FOUR WAY STOP, DROP OFF AND PICK UP, THEN TURN RIGHT INTO A ROAD WHICH PASSES HILLSHAVEN, THEN TURN LEFT INTO A ROAD LEADING TOWARD THE MINE AND TURN LEFT INTO A PRIVATE MINE ROAD LEADING TO ELISBURG MINE RANK AND RETURN THE SAME ROUTE

1) AOGPGP0122222 2) T MENZIWA 7203255403084	3) P O BOX 1238, WESTONARIA, WESTONARIA, 1780
3	GREATER WESTONARIA TRANSPORT SERVICES
4) not available New OL6)	5) 1 x 15 (Seating) Gazette Number: GPGWR297(NEW APPLICATIONS) (05 Jul 2017)

7.1.) Proposed List of Routes

7.1.1.) Minibus taxi-type service

7.1.1.1. BEKKERSDAL MAIN TAXI RANK KHOMO-EA-HLABA (Origin), COOKE 1, 2,3 & DOORNKOP MINE TAXI RANK (Destination) - GPWRDMGWTS0530(1000141001HA10050389)FROM BEKKERSDAL MAIN RANK, LOAD, TURN LEFT INTO KHOMO-EA-HLABA STREET, TURN LEFT INTO PANYA-PANYA STREET, THEN PROCEED TOWARDS THE NORTH-WEST, EXIT INTO THE ROAD BETWEEN R28 & R559, THEN TURN RIGHT INTO COOKE 2 MINE RANK, DROP OFF AND LOAD, PROCEED TO COOKE 3 MINE RANK, DROP OFF AND LOAD,PROCEED TO COOKE 1 MINE RANK, DROP OFF AND LOAD,RETURN BACK TO R559, PROCEED AND TURN LEFT INTO R558, PROCEED AND RETURN THE SAME ROUTE TO BEKKERSDAL

- 7.1.1.2. BEKKERSDAL MAIN TAXI RANK KHOMO-EA-HLABA (Origin), LENASIA & BARA MAIN TAXI RANK (STATRADE ROUTE MALL) (Destination) GPWRDMGWTS0521(1000141001H200050390)FROM BEKKERSDAL MAIN RANK, RIGHT INTO KHOMO-EA-HLABA STREET, LOAD, THEN TURN LEFT INTO R28, THEN TURN LEFT INTO N12 LEADING TO JOHANNESBURG, THEN TURN RIGHT INTO R558 LEADING TO LENASIA, THEN TURN LEFT AND PROCEED OVER THE RAILWAY CROSSING, PROCEED TO MAIN RANK TRADE ROUTE MALL, DROP OFF, THEN BACK TO N12 LEADING TO JOHANNESBURG, THEN TURN LEFT INTO OLD POTCHEFSTROOM ROAD, STRAIGHT, PASS PROTEA GARDENS MALL, DROP OFF, PROCEED TO MOROKA POLICE STATION, DROP OFF ALONG THE ROAD, PROCEED TO PIMVILLE, DROP OFF, PROCEED TO BARAGWANATH TAXI RANK, DROP OFF AND LOAD AND RETURN THE SAME ROUTE.
- 7.1.1.3. BEKKERSDAL MAIN TAXI RANK KHOMO-EA-HLABA (Origin), WESTERN AREAS MINE MAIN TAXI RANK (Destination) - GPWRDMGWTS0517(1000141001GV00050391)FROM BEKKERSDAL MAIN RANK KHOMO-EA-HLABA STREET, LOAD,TURN LEFT INTO R28 PROCEED, PROCEED PAST SIMUNYE SETTLEMENT, PROCEED TO FOUR WAY STOP, DROP OFF AND LOAD THEN TURN LEFT INTO N12, THEN TURN RIGHT INTO A PRIVATE ROAD LEADING STRAIGHT TO WESTERN AREAS MINE TAXI RANK, DROP OFF AND LOAD AND RETURN THE SAME ROUTE
- 7.1.1.4. BEKKERSDAL MAIN TAXI RANK KHOMO-EA-HLABA (Origin), WESTONARIA MAIN TAXI RANK (EDWARD STREET) (Destination) - GPWRDMGWTS0505(1000141001GU00050392)FROM BEKKERSDAL MAIN TAXI RANK, LOAD, TURN RIGHT INTO KHOMO-EA-HLABA STREET, PROCEED AND TURN LEFT INTO R28, PROCEED AND TURN RIGHT INTO VAN DER BEIJL STREET. DROP OFF AND PICK UP, PROCEED TO GRINAKER, DROP OFF AND PICK UP, THEN TURN LEFT TO RAILWAY CROSSING, THEN TURN RIGHT INTO INDUSTRIAL AREA INTO DARFCALL STREET, PROCEED AND TURN LEFT INTO EDWARD AVENUE, PROCEED AND TURN RIGHT INTO THE WESTONARIA EDWARD STREET TAXI RANK. DROP OFF AND LOAD.

RETURN THE SAM EROUTE

ALTERNATIVELY: FROM R28, DROP OFF AT REAKAGA ROAD, PROCEED AND TURN BACK INTO EDWARD STREET, PROCEED ON EDWARD AND DROP OFF ALONG THE ROAD, PROCEED UNTIL YOU EBTER THE WESTONARION EDWARD STREET TAXI RANK

RETURN: TURN RIGHT INTO FORBES STREET, TURN LEFT INTO BOTHA STREET, TURN RIGHT INTO EDWARD STREET, AND PROCEED THROUGH THE SAME ROUTE TO BEKKERSDAL MAIN TAXI RANK.

- 7.1.1.5. BEKKERSDAL MAIN TAXI RANK KHOMO-EA-HLABA (Origin), CARLETONVILLE MAIN TAXI RANK (Destination) -GPWRDMGWTS0529(10001410000M10050393)FROM BEKKERSDAL TAXI RANK ON KHOMO-EA-HLABA STREET, LOAD, TURN LEFT INTO R28, PROCEED PAST SIMUNYE SETTLEMENT UNTIL FOURWAY STOP (JOHANNESBURG-POTCHEFSTROOM). TURN RIGHT INTO N12 WEST, PROCEED AND TURN RIGHT INTO R501, PROCEED TO COROBRICK, DROP OFF, PROCEED TO EAST-DRIEFONTEIN ROAD, DROP OFF, PROCEED TO WEST-DRIEFONTEIN ROAD, DROP OFF, PROCEED TO FOURWAY STOP, TURN RIGHT INTO AGNEW ROAD, PROCEED OVER RAILWAY LINE INTO AGATE STREET, PROCEED PASS ANNAN ROAD, THEN TURN INTO ONXY AVENUE, AND THEN TURN LEFT INTO CARLETONVILLE TAXI RANK, DROP OFF AND LOAD AND BACK THE SAME ROUTE
- 7.1.1.6. BEKKERSDAL MAIN TAXI RANK KHOMO-EA-HLABA (Origin), JOHANNESBURG WANDERES MAIN RANK (Destination) - GPWRDMGWTS0524(1000141001H600050394)FROM BEKKERSDAL TAXI RANK, LOAD, PROCEED INTO KHOMO-EA-HLABA STREET, PROCEED PASS BEKKERSDAL WEST CLINIC UNTIL STOP SIGN, TURN RIGHT INTO R28. AT THE FOUR-WAY STOP, TURN LEFT INTO N12, PROCEED PASS ZUURBEKOM GARAGE, DROP OFF AND PICK UP, PROCEED TO LENZ N12 ROBOT, DROP OFF ALONG THE ROAD, PROCEED PASS THE SOWETO TURN-OFF, PROCEED ON N12, TURN LEFT INTO M2 EAST AND THEN TURN INTO RISSIK STREET. TURN RIGHT INTO BREE STREET AND THEN TURN LEFT INTO WANDERERS STREET, PROCEED AND ENTER WANDERES TAXI RANK. DROP OFF AND LOAD AND BACK THE SAME ROUTE.
- 7.1.1.7. BEKKERSDAL MAIN TAXI RANK KHOMO-EA-HLABA (Origin), MACHAENENG TAXI RANK (Destination) -GPWRDMGWTS0547(1000141001H800050395)FROM BEKKERSDAL TAXI RANK, LOAD, TURN LEFT INTO KHOMO-EA-HLABA STREET, PROCEED AND TURN LEFT INTO R28 TO VEREENIGING, PROCEED AND PASS THE JHB-POTCH FOUR-WAY STOP. PROCEED ON R28 AND TURN LEFT INTO GOLDEN HIGHWAY, AND TURN RIGHT INTO EVATON. COLLECT HAWKERS FROM THE FOLLOWING ADDRESS – 293 AVENDAL RD, 276 BATES ROAD, 293 WEST ROAD, 380 AVONDAL ROAD, 277 AVONDAL RD BACK THE SAME ROUTE
- 7.1.1.8. WESTONARIA MAIN TAXI RANK (FORGES STREET) (Origin), RANDFONTEIN STATION MAIN TAXI RANK (Destination) - GPWRDMGWTS0501(1001GT1001G110050397)FROM WESTONARIA FORBES STREET MAIN TAXI RANK, LOAD, PROCEED INTO FORBES STREET, PROCEED INTO BOTHA STREET, PROCEED TO EDWARD STREET, PROCEED INTO R28, DROP-OFF AND LOAD NEXT TO SEGAETSHO ROAD, PROCEED TO NGQONYELA STREET, DROP -OFF AND PICK UP, PROCEED TO FOUR WAYS STOP, DROP OFF, PROCEED TO RANDFONTEIN

MAIN REEF ROAD AND THEN TURN LEFT INTO TWEEDE STREET, TURN RIGHT INTO VILLAGE STREET, DROP OFF, PROCEED TO SUTHERLAND STREET, TURN RIGHT INTO RANDFONTEIN STATION MAIN TAXI RANK, DROP OFF AND LOAD. RETURN THE SAME ROUTE

- 7.1.1.9. BEKKERSDAL MAIN TAXI RANK KHOMO-EA-HLABA (Origin), RANDFONTEIN STATION MAIN TAXI RANK (Destination) - GPWRDMGWTS0525(1000141001G110050398)FROM KHOMO-EA-HLABA STREET, LOAD, TURN RIGHT INTO R28 TO RANDFONTEIN, PROCEED TO PELZVALLEY ROAD, DROP OFF AND PICK UP ALONG THE ROAD, PROCEED TO SEGAETSHO ROAD, DROP OFF AND PICK UP, PROCEED TO NGQONYELA STREET, DROP OFF AND PICK UP, PROCEED TO FOUR WAY STOP, DROP OFF, PROCEED TO RANDFONTEIN MAIN REEF ROAD, TURN LEFT INTO TWEEDE STREET, AND TURN RIGHT INTO VILLAGE STREET, DROP OFF, PROCEED TO SUTHERLAND STREET, TURN LEFT AND ENTER RANDFONTEIN STATION MAIN TAXI RANK, DROP OFF AND LOAD AND RETURN SAME ROUTE.
- 7.1.1.1 WESTONARIA MAIN TAXI RANK (DAVIES STREET) (Origin), LEEUDOORN MINE TAXI RANK (Destination) -GPWRDMGWTS0512(1000VO1001GY00050399)FROM WESTONARIA DAVIES STREET MAIN RANK, LOAD, TURN LEFT INTO PRESIDENT STEIN STREET, PROCEED AND TURN RIGHT INTO VAN BIEBEEK STREET, TURN RIGHT INTO JAN BLIGNAUT ROAD, PROCEED AND JOIN N12 LEADING TO POTCEFSTROOM, THEN TURN LEFT INTO A PRIVATE ROAD, DROP OFF AND LOAD, PROCEED PASS GLENHARVIE, THEN TURN RIGHT INTO A PRIVATE ROAD LEADING TO LEEUDORN MINE TAXI RANK, DROP OFF AND LOAD AND RETURN THE SAME ROUTE
- 7.1.1.1 WESTONARIA MAIN TAXI RANK (DAVIES STREET) (Origin), POORTJIE MAIN TAXI RANK (Destination) -GPWRDMGWTS0515(1000VO1001H000050400)FROM WESTONARIA DAVIES STREET RANK, LOAD, PROCEED INTO PRESIDENT STREET, PROCEED INTO NEPTUNUS STREET, THEN TURN RIGHT INTO R28, PROCEED PASS FOUR WAY STOP, ALONG R28 DROP OFF, PROCEED TO ENGEN GARAGE DROP OFF AND PICK UP, PROCEED TO JACHFONTEIN, DROP OFF AND PICK UP, PROCEED AND TURN LEFT INTO A ROAD LEADING TO POORTJIE MAIN RANK, DROP OFF AND LOAD AND RETURN THE SAME ROUTE
- 7.1.1.1 BEKKERSDAL MAIN TAXI RANK KHOMO-EA-HLABA (Origin), WESTERN AREAS MINE MAIN TAXI RANK (Destination) - GPWRDMGWTS0538(1000VO1001GV00050401)FROM BEKKERSDAL MAIN TAXI RANK, LOAD, TURN LEFT INTO KHOMO-EA-HLABA STREET, TURN LEFT INTO R28, PROCEED PAST SIMUNYE SETTLEMENT, TURN LEFT INTO N12, THEN TURN RIGHT INTO PRIVATE ROAD LEADING TO WESTERN AREAS MINE TAXI RANK, DROP OFF AND LOAD. AND RETURN THE SAME ROUTE
- 7.1.1.1 BEKKERSDAL MAIN TAXI RANK KHOMO-EA-HLABA (Origin), LIBANON MINE TAXI RANK (Destination) -GPWRDMGWTS0534(1000141001GZ00050383)FROM BEKEKRSDAL MAIN RANK, LOAD, TURN LEFT INTO KHOMO-EA-HLABA STREET, PROCEED AND TURN LEFT INTO R28, TURN RIGHT INTO VANDERBIJL STREET, TURN LEFT AND PROCEED OVER RAILWAY LINE, TURN RIGHT INTO BRIDGES STREET, THEN PROCEED STRAIGHT TO LIBANON MINE TAXI RANK, DROP OFF AND LOAD RETURN USING SAME ROUTE BACK TO BEKKERSDAL
- 7.1.1.1 BEKKERSDAL MAIN TAXI RANK KHOMO-EA-HLABA (Origin), KLOOF MINE TAXI RANK (Destination) -GWRDMGWTS0536(1000141001GX00050384)FROM BEKKERSDAL MAIN RANK, LOAD, TURN LEFT INTO KHOMO-EA-HLABA STREET, PROCEED AND TURN LEFT INTO R28, TURN RIGHT INTO N12, THEN TURN LEFT INTO ROAD PASSING GLENHARVIE, THEN TURN LEFT INTO PRIVATE ROAD LEADING STRAIGHT TO KLOOF MINE TAXI RANK, DROP OFF AND LOAD AND RETURN BACK SAME ROUTE
- 7.1.1.1 BEKKERSDAL MAIN TAXI RANK KHOMO-EA-HLABA (Origin), CARLETONVILLE MAIN TAXI RANK (Destination) -GPWRDMGWTS0535(10001410000M10050385)FROM BEKKERSDAL MAIN RANK, LOAD, TURN LEFT INTO KHOMO-EA-HLABA STREET, PROCEED AND TURN LEFT INTO R28, PROCEED TILL FOUR-WAY STOP (JHB-POTCH), TURN RIGHT INTO N12 WEST, PROCEED AND TURN RIGHT INTO R501, PROCEED UNTIL FOUR-WAY STOP, TURN RIGHT INTO ADNEW STREET, PROCEED OVER RAILWAY LINE INTO AGATE STREET, PROCEED ACROSS ANNAN ROAD, PROCEED INTO ONXY AVENUE, THEN TURN LEFT INTO CARLETONVILLE TAXI RANK, DROP OFF AND LOAD AND BACK THE SAME ROUTE
- 7.1.1.1 BEKKERSDAL MAIN TAXI RANK KHOMO-EA-HLABA (Origin), ELISBURG MINE TAXI RANK (Destination) -GPWRDMGWTS0537(1000141001GW00050386)FROM BEKKERSDAL MAIN RANK, LOAD, TURN LEFT INTO KHOMO-EA-HLABA STREET, PROCEED AND TURN LEFT INTO R28,TURN RIGHT INTO N12, PROCEED STRAIGHT UNTIL TURNING RIGHT INTO ROAD PASSING HILLSHAVEN, TURN LEFT INTO ROAD LEADING TO ELISBURG MINE TAXI RANK, DROP OFF AND LOAD AND RETURN BACK TO BEKKERSDAL PASS WESTONARIA

- 7.1.1.1 BEKKERSDAL MAIN TAXI RANK KHOMO-EA-HLABA (Origin), VENTERSPOST AND TOWNSHIP PICK UP POINT NEXT TO POST OFFICE (Destination) - GPWRDMGWTS0532(1000141001H100050387)FROM BEKKERSDAL MAIN RANK, LOAD, TURN LEFT INTO KHOMO-EA-HLABA STREET, PROCEED STRAIGHT AND PASS THE R28, TURN RIGHT INTO A ROAD LEADING TO VENTERSPOST, PROCEED AND DROP OFF AT STOP SIGN, TURN RIGHT INTO VENTERSPOST PRIVATE ROAD, PROCEED AND ENTER VENTERSPOST TOWNSHIP TEMPORARY TAXI RANK NEXT TO POST OFFICE, DROP OFF AND LOAD. RETURN BACK THE SAME ROUTE
- 7.1.1.1 BEKKERSDAL MAIN TAXI RANK KHOMO-EA-HLABA (Origin), LERATON HOSPITAL TAXI RANK (Destination) -GPWRDMGWTS0531(1000141001H910050388)FROM BEKKERSDAL MAIN RANK, LOAD, TURN LEFT INTO KHOMO-EA-HLABA STREET, TURN LEFT INTO PANYA-PANYA STREET, PROCEED TO THE NORTH WEST EXIT, TURN RIGHT INTO THE ROAD BETWEEN R28 & R558, THEN STRAIGHT AND TURN LEFT INTO R559. THEN STRAIGHT AND PASS A FOURWAY STOP, AND LEFT INTO LERATONG HOSPITAL MAIN TAXI RANK, DROP OFF AND LOAD. AND RETURN SAME ROUTE
- 7.1.1.1 BEKKERSDAL MAIN TAXI RANK KHOMO-EA-HLABA (Origin), ELISBURG MINE TAXI RANK (Destination) -GPWRDMGWTS0518(1000141001GW00050379)FROM BEKKERSDAL MAIN RANK INTO KHOMO-EA-HLABA STREET, LOAD; PROCEED TO R28 ROAD, TURN LEFT INTO R28, THEN PROCEED STRAIGHT AND CROSS THE FOUR WAY STOP, DROP OFF AND PICK UP, THEN TURN RIGHT INTO A ROAD WHICH PASSES HILLSHAVEN, THEN TURN LEFT INTO A ROAD LEADING TOWARD THE MINE AND TURN LEFT INTO A PRIVATE MINE ROAD LEADING TO ELISBURG MINE RANK AND RETURN THE SAME ROUTE
- 7.1.1.2 BEKKERSDAL MAIN TAXI RANK KHOMO-EA-HLABA (Origin), POORTJIE MAIN TAXI RANK (Destination) -GPWRDMGWTS0516(1000141001H000050380)FROM BEKKERSDAL MAIN RANK KHOMO-EA-HLABA STREET, LOAD, TURN LEFT INTO R28, PROCEED PAST SIMUNYE SETTLEMENT, PROCEED PASS FOUR WAY STOP, PROCEED ALONG R28 TO ENGEN GARAGE, DROP OFF AND PICK UP, THEN PROCEED STRAIGHT ALONG A ROAD LEADING TO VEREENIGING THEN TURN LEFT INTO A ROAD LEADING TO POORTJIE TAXI RANK, DROP OFF AND LOAD AND RETURN THE SAME ROUTE.
- 7.1.1.2 WESTONARIA MAIN TAXI RANK (DAVIES STREET) (Origin), WESTERN AREAS MINE MAIN TAXI RANK (Destination) - GPWRDMGWTS0508(1000141001GV00050381)FROM WESTONARIA DAVIES STREET RANK, LOAD, PROCEED INTO PRESIDENT STREET, PROCEED INTO VAN RIEBECK STREET, PROCEED INTO NEPTUNUS STREET, THEN TURN RIGHT INTO R28, PROCEED AND TURN LEFT INTO N12, THEN TURN RIGHT INTO A PRIVATE ROAD LEADING STRAIGHT TO WESTERN AREAS MINE TAXI RANK, DROP OFF AND LOAD AND RETURN THE SAME ROUTE.
- 7.1.1.2 BEKKERSDAL MAIN TAXI RANK KHOMO-EA-HLABA (Origin), LEEUDOORN MINE TAXI RANK (Destination) -GPWRDMGWTS0533(1000141001GY00050382)FROM BEKKERSDAL MAIN RANK, LOAD, TURN LEFT INTO KHOMO-EA-HLABA STREET, PROCEED AND TURN LEFT INTO R28, THEN TURN RIGHT INTO N12, TURN LEFT INTO PRIVATE ROAD PASSING GLENHARVIE, THEN TURN RIGHT INTO LEEUDORN MINE TAXI RANK, DROP OFF AND LOAD. AND RETURN SAME ROUTE
- 7.1.1.2 BEKKERSDAL MAIN TAXI RANK KHOMO-EA-HLABA (Origin), POORTJIE MAIN TAXI RANK (Destination) -GWRDMGWTS0539(1001H51001H000050377)FROM BEKKERSDAL KHOMO-EA-HLABA TAXI RANK, LOAD, TURN LEFT INTO KHOMO-EA-HLABA STREET, PROCEED AND TURN LEFT INTO R28, PROCEED PASS FOURWAY STOP (JHB-POTCH), PROCEED ON R28 AND ENTER POORTJIE MAIN TAXI RANK, DROP OFF AND LOAD AND BACK USING SAME ROUTE TO BEKKERSDAL VIA WESTONARIA
- 7.1.1.2 BEKKERSDAL MAIN TAXI RANK KHOMO-EA-HLABA (Origin), KLOOF MINE TAXI RANK (Destination) -GPWRDMGWTS0519(1001H51001GX00050378)FROM BEKKERSDAL MAIN RANK INTO KHOMO-EA-HLABA STREET, LOAD, TURN LEFT INTO R28, PROCEED PAST SIMUNYE SETTLEMENT INTO FOURWAY STOP, THEN TURN RIGHT INTO N12, PROCEED TILL PROTEA, DROP OFF AND LOAD ALONG THE ROAD, PROCEED TILL LIBANON PRIVATE ROAD, DROP OFF AND PICK UP ALONG THE ROAD, PROCEED AND TURN LEFT INTO GLENHARVIE PRIVATE ROAD, PROCEED AND TURN LEFT INTO BARNSKLOOF DRIVE, DROP OFF AND PICK UP NEXT TO TOTAL GARAGE, PROCEED AND DROP OFF ALONG THE ROAD TILL STOP SIGN, THEN TURN LEFT INTO WATERSKLOOF STREET, PROCEED PASSING FOUR-WAY STOP, TURN RIGHT INTO BLOMSKLOOF STREET, DROP OFF AND PICK UP AT SPAR, PROCEED AND TURN RIGHT INTO DEVILLIERS KLOOF STREET, DROP OFF AND PICK UP AT SPAR, PROCEED AND TURN LEFT INTO GLENHARVIE/KLOOF STREET, DROP OFF AND PICK UP TILL T-JUNCTION, TURN LEFT INTO PROTEA STREET, PROCEED AND DROP OFF/PICK UP TILL PINE STREET AND RETURN THE SAME ROUTE, TURN LEFT INTO GLENHARVIE/KLOOF PRIVATE ROAD, PROCEED PASS KLOOF MINE OFFICES, DROP OFF AND PICK UP ALONG THE ROAD, PROCEED TO THREE WAY STOP AND TURN LEFT INTO KLOOF MINE TAXI RANK, DROP OFF AND LOAD AND BACK THE SAME

ROUTE.

- 7.1.1.2 BEKKERSDAL MAIN TAXI RANK KHOMO-EA-HLABA (Origin), LIBANON MINE TAXI RANK (Destination) -GPWRDMGWTS0513(1001H51001GZ00050376)FROM BEKEKRSDAL MAIN RANK, LOAD, TURN LEFT INTO KHOMO-EA-HLABA STREET, PROCEED TO R28 ROAD,TURN LEFT INTO R28, TURN RIGHT INTO VANDERBIJL STREET, TURN LEFT AND PROCEED OVER THE RAIL-WAY CROSSING,THEN TURN RIGHT AND LEFT THEN PROCEED STRAIGHT AND TURN RIGHT INTO BRIDGES STREET, PROCEED STRAIGHT TO LIBANON MINE TAXI RANK, DROP OFF AND LOAD RETURN USING SAME ROUTE BACK TO BEKKERSDAL
- 7.1.1.2 WESTONARIA MAIN TAXI RANK (DAVIES STREET) (Origin), ELISBURG MINE TAXI RANK (Destination) -GPWRDMGWTS0509(1000VO1001GW00050402)FROM WESTONARIA DAVIES STREET RANK, LOAD, PROCEED INTO PRESIDENT STREET, PROCEED INTO VAN RIEBEECK STREET, PROCEED INTO NEPTUNUS STREET, THEN TURN RIGHT INTO R28, PROCEED PASS FOUR WAY STOP, DROP OFF AND PICK UP ALONG R28, PROCEED INTO R28 ROAD LEADING TO VEREENIGING, THEN TURN RIGHT INTO A PRIVATE ROAD PASSING HILLSHAVEN, DROP OFF AND PICK UP, THEN PROCEED INTO D1520 ROAD, TURN LEFT INTO A PRIVATE ROAD LEADING TO ELISBURG MINE TAXI RANK. DROP OFF AND LOAD AND RETURN THE SAME ROUTE.
- 7.1.1.2 WESTONARIA MAIN TAXI RANK (DAVIES STREET) (Origin), LENASIA & BARA STATION MAIN TAXI RANK (TRADE ROUTE MALL) (Destination) GPWRDMGWTS0522(1000VO1001H300050403)FROM WESTONARIA DAVIES STREET RANK, LOAD, PROCEED INTO PRESIDENT STREET, PROCEED INTO VAN RIEBEECK STREET, PROCEED INTO NEPUTUNUS STREET, TURN RIGHT INTO R28, THEN LEFT INTO N12, PROCEED TO ZUURBEKOM GARAGE, DROP OFF AND LOAD, PROCEED INTO R558, LEADING TO LENASIA, PROCEED OVER THE RAILWAY CROSSING, PROCEED TO TRADE ROUTE MALL MAIN RANK, DROP OFF BACK, RETURN BACK TO N12 LEADING TO JOHANNESBURG, THEN TURN LEFT INTO OLD POTCHEFSTROOM ROAD, PROCEED TO PROTEA GARDEN MALL, DROP OFF, PROCEED TO MOROKA POLICE STATION, DROP OFF ALONG THE ROAD, PROCEED TO PIMVILLE, DROP OFF ALONG THE ROAD , PROCEED TO BARAGWANATH TAXI RANK, DROP OFF AND LOAD. AND RETURN THE SAME ROUTE
- 7.1.1.2 WESTONARIA MAIN TAXI RANK (DAVIES STREET) (Origin), KLOOF MINE TAXI RANK (Destination) -GPWRDMGWTS0510(1000VO1001GX00050404)FROM WESTONARIA DAVIES STREET TAXI RANK, LOAD, TURN LEFT INTO PRESIDENT STYN STREET, TURN RIGHT INTO VAN RIEBEECK STREET, TURN RIGHT INTO JAN BLIGNAUT STREET, THEN TURN RIGHT INTO N12 LEADING TO POTCHEFSTROOM, THEN TURN LEFT INTO A PRIVATE ROAD, DROP OFF AND PICK UP, TURN LEFT INTO BURNSKLOOF DRIVE, DROP OFF NEXT TO TOTAL GARAGE, PROCEED AND TURN LEFT INTO WATERKLOOF STREET, PROCEED PASS FOURWAY STOP, TURN RIGHT INTO BLOMSKLOOF DRIVE, PROCEED AND DROP OFF AND PICK UP AT SPAR, PROCEED AND TURN RIGHT INTO DE VILLIERSKLOOF STREET, DROP OFF, PROCEED AND TURN LEFT INTO PROTEA AVENUE, DROP OFF, TURN BACK AT PINE STREET AND RETURN ALONG PROTEA AVENUE, TURN LEFT INTO GLENHARVIE ROAD, PROCEED PASS KLOOF MINE MAIN OFFICES, PROCEED AND TURN LEFT INTO THE KLOOF OLD POST OFFICES, PROCEED AND TURN RIGHT INTO THE MINE MAIN GATE, PROCEED INTO THE MINE TAXI RANK, DROP OFF AND LOAD.RETURN THE SAME ROUTE
- 7.1.1.2 WESTONARIA MAIN TAXI RANK (EDWARD STREET) (Origin), COOKE 3 MINE TAXI RANK (Destination) -GPWRDMGWTS0527(1001GU1001HB10050405)FROM WESTONARIA EDWARD STREET MAIN TAXI RANK, LOAD, TURN RIGHT FORBES STREET, PROCEED AND TURN LEFT INTO VAN REEBIEK STREET, TURN LEFT INTO NEPTUNUS STREET, TURN RIGHT INTO R28, TURN LEFT INTO N12, PROCEED PASS SIMUNYE EXT 4, TURN LEFT INTO COOK SECTION PRIVATE RD, PROCEED ACROSS RAILWAY LINE, PROCEED AND ENTER COOK 3 MINE TAXI RANK, DROP OFF AND LOAD. RETURN THE SAME ROUTE
- 7.1.1.3 WESTONARIA MAIN TAXI RANK (DAVIES STREET) (Origin), VENTERSPOST AND TOWNSHIP PICK UP POINT NEXT TO POST OFFICE (Destination) - GPWRDMGWTS0520(1001GU1001H100050406)FROM WESTONARIA FORBES RANK, LOAD, TURN LEFT INTO FORBES STREET, THEN LEFT INTO CONDRINGTON STREET, THEN RIGHT OVER THE RAILWAY CROSSING, PROCEED AND TURN LEFT INTO VANDERBIJL STREET, PROCEED STRAIGHT TO VENTERPOST MINE, DROP OFF AND LOAD, THEN PROCEED TO VENTERPOST TOWNSHIP, DROP OFF AND LOAD. AND RETURN THE SAME ROUTE.
- 7.1.1.3 WESTONARIA MAIN TAXI RANK (DAVIES STREET) (Origin), RANDFONTEIN STATION MAIN TAXI RANK (Destination) - GPWRDMGWTS0526(1001GT1001G110050407)FROM FORBES STREET TAXI RANK, LOAD, PROCEED INTO FORBES STREET, PROCEED INTO BOTHA STREET, PROCEED UP TO EDWARDS STREET, TURN RIGHT INTO R28, PROCEED TO PEZVALLEY ROAD, DROP OFF, PROCEED TO SEGAETSHO ROAD DROP

OFF, PROCEED TO NGQONYELA STREET, DROP OFF, PROCEED TO FOUR-WAY STOP, DROP OFF, PROCEED TO MAIN REEF ROAD IN RANDFONTEIN, TURN LEFT INTO TWEEDE STREET, TURN RIGHT INTO VILLAGE STREET, DROP OFF, PROCEED TO SUTHERLAND STREET, TURN LEFT INTO RANDFONTEIN STATION TAXI RANK, DROP OFF AND LOAD AND RETURN THE SAME ROUTE.

- 7.1.1.3 WESTONARIA MAIN TAXI RANK (DAVIES STREET) (Origin), LIBANON MINE TAXI RANK (Destination) -GPWRDMGWTS0514(1000VO1001GZ00051614)FROM WESTONARIA DAVIES STREET TAXI RANK, LOAD, TURN LEFT INTO PRESIDENT STYN STREET, TURN RIGHT INTO BOTHA STREET WHICH JOINS BRIDGES STREET, THEN PROCEED STRAIGHT TO LIBANON MINE TAXI RANK. DROP OFF AND LOAD. AND RETURN THE SAME ROUTE
- 7.1.1.3 WESTONARIA MAIN TAXI RANK (DAVIES STREET) (Origin), CARLETONVILLE MAIN TAXI RANK (Destination) -GPWRDMGWTS0528(1000VO10000M10051617)FROM DAVIES STREET TAXI RANK, LOAD, PROCEED INTO ALLEN STREET, TURN RIGHT INTO BOTHA STREET, TURN LEFT INTO LIBANON GOLD MINE PRIVATE ROAD, THEN TURN RIGHT INTO N12 (JOHANNESBURG-POTCHEFSTROOM ROAD), THEN TURN RIGHT INTO R501, PROCEED PASS COROBRICK, DROP OFF, PROCEED TO EAST-DRIEFONTEIN ROAD, DROP OFF, PROCEED TO WEST-DRIEFONTEIN ROAD, DROP OFF, PROCEED TO FOUR WAY STOP, TURN INTO AGNEW STREET, PROCEED OVER RAILWAY LINE INTO AGATE STREET,PROCEED PASS ANNAN ROAD, THEN TURN INTO ONYX AVENUE, THEN TURN LEFT INTO CARLETONVILLE TAXI RANK, DROP OFF AND LOAD. AND BACK SAME ROUTE.
- 7.1.1.3 BEKKERSDAL MAIN TAXI RANK KHOMO-EA-HLABA (Origin), LEEUDOORN MINE TAXI RANK (Destination) -GPWRDMGWTS0511(1001H51001GY00051613)FROM BEKKERSDAL MAIN TAXI RANK, LOAD, TURN RIGHT INTO KHOMO-EA-HLABA STREET, PROCEED TO R28 ROAD, TURN LEFT INTO R28, THEN TURN RIGHT INTO N12, LEADING TO POTCHEFSTROOM, THEN TURN LEFT INTO A PRIVATE ROAD, DROP OFF AND LOAD, PROCEED PASS GLENHARVIE, THEN TURN RIGHT INTO A PRIVATE ROAD LEADING TO LEEUDORN MINE TAXI RANK DROP OFF AND LOAD AND RETURN THE SAME ROUTE.

- 1) AOGPGP0122132 2) AI NWEDAMUTSWU 7002076107084 3) P.O BOX 161, TARLTON, KRUGERSDORP, 1749 0
- 4) not available New OL
- 6)

- **KRUGERSDORP & DISTRICT TAXI UNION**
- 5) 1 x 15 (Seating)
- **GPGWR297(NEW APPLICATIONS)** Gazette Number: (05 Jul 2017)

- 7.1.) Proposed List of Routes
- 7.1.1.) Minibus taxi-type service
- 7.1.1.1. KAGISO EXT. 12 TEMPORARY ALLOCATED TAXI RANK (Origin), MONUMENT ATHOS CENTER TEMPORARY TAXI RANK (Destination) - GPWRDMKRUDITU0815(1001GF1001GL00050261)FROM KAGISO EXT. 12 TEMPORARY ALLOCATED TAXI RANK, TURN RIGHT INTO GEBA STREET, PROCEED AND CROSS MAIN REEF ROAD, LOAD AND PROCEED AND TURN LEFT INTO SEBENZISA DRIVE, PROCEED AND TURN RIGHT INTO KAGISO AVENUE, PROCEED TO KAGISO 1, TURN RIGHT INTO DASTILE STREET, PROCEED AND TURN LEFT INTO AINSLIE AVE, PROCEED AND TURN LEFT INTO MACLEAN STREET, PROCEED AND TURN RIGHT INTO TUDOR ROAD, PROCEED AND TURN LEFT INTO STATION ROAD, PROCEED AND TURN RIGHT INTO WINSOR ROAD, PROCEED AND TURN LEFT MAIN REEF ROAD, PROCEED AND TURN RIGHT INTO BARRAT ROAD, TURN LEFT RESNICK STREET. PROCEED AND TURN LEFT INTO VOORTREKKER ROAD, PROCEED AND TURN RIGHT INTO ATHOS CENTER TEMPORARY ALLOCATED TAXI RANK.RETURN USING SAME ROUTE.
- 7.1.1.2. KAGISO EXT. 12 TEMPORARY ALLOCATED TAXI RANK (Origin), KRUGERSDORP MAIN TAXI RANK (Pretoria Street) (Destination) - GPWRDMKRUDITU0802(1001GF1000CD00050262)FROM KAGISO EXT. 12 TEMPORARY ALLOCATED TAXI RANK, TURN RIGHT INTO GEBA STREET, PROCEED AND PASS MAIN REEF ROAD, LOAD AND OFFLOAD, PROCEED AND TURN LEFT INTO SEBENZISA DRIVE, PROCEED AND TURN RIGHT INTO KAGISO AVENUE, PROCEED TO KAGISO 1, TURN RIGHT INTO DASTILE STREET, PROCEED AND TURN LEFT INTO AINSLIE AVE, PROCEED AND TURN LEFT INTO MACLEAN STREET, PROCEE AND TURN RIGHT INTO TUDOR ROAD, PROCEED AND TURN LEFT INTO STATION ROAD, PROCEED AND TURN LEFT INTO WINSOR ROAD, PROCEED AND TURN RIGHT INTO R28 PAARDEKRAAL ROAD, TURN LEFT INTO COMMISSIONER STREET, TURN RIGHT INTO FOUNTAIN STREET, PROCEED AND TURN RIGHT INTO PRETORIA STREET, PROCEED AND ENTER THE KRUGERSDORP PRETORIA STREET MAIN TAXI RANK.

ALTENATIVE ROUTE:

FROM CNR SEBENZISA AND KAGISO DRIVE MINI RANK, TURN LEFT INTO SEBENZISA DRIVE, PROCEED AND PASS KAGISO AVENUE, PROCEED AND TURN LEFT INTO MOOROSI STREET, PROCEED AND TURN LEFT INTO THEMBA DRIVE, PROCEED AND TURN LEFT INTO KAGISO AVENUE, PROCEED AND TURN LEFT INTO OTLEGA DRIVE, PROCEED AND TURN RIGHT INTO K13, PROCEED INTO PAARDEKRAAL DRIVE R28, PROCEED AND TURN LEFT INTO LUIPAARD STREET, PROCEED AND TURN RIGHT INTO MARKET STREET, PROCEED AND TURN LEFT INTO COMMISSIONER STREET, PROCEED AND TURN RIGHT INTO FOUNTAIN STREET, PROCEED AND TURN RIGHT INTO PRETORIA STREET, PROCEED AND ENTER THE KRUGERSDORP PRETORIA STREET MAIN TAXI RANK.

7.1.1.3. KAGISO EXT. 12 TEMPORARY ALLOCATED TAXI RANK (Origin), KRUGERSDORP KEY-WEST SHOPPING CENTER MAIN TAXI RANK (Destination) - GPWRDMKRUDITU0809(1001GF1000CG00050263)FROM KAGISO EXT. 12 TEMPORARY ALLOCATED TAXI RANK, TURN RIGHT INTO GEBA STREET, PROCEED AND PASS MAIN REEF ROAD, LOAD AND OFFLOAD, PROCEED AND TURN LEFT INTO SEBENZISA DRIVE, PROCEED AND TURN RIGHT INTO KAGISO AVENUE, PROCEED TO KAGISO 1, TURN RIGHT INTO DASTILE STREET, PROCEED AND TURN LEFT INTO AINSLIE AVE, PROCEED AND TURN LEFT INTO MACLEAN STREET, PROCEED AND TURN RIGHT INTO TUDOR ROAD, PROCEED AND TURN LEFT INTO STATION ROAD, PROCEED AND TURN RIGHT INTO WINSOR ROAD, PROCEED AND TURN LEFT INTO MAIN REEF ROAD, PROCEED AND TURN RIGHT INTO BARRAT ROAD, TURN LEFT RESNICK STREET, PROCEED AND TURN LEFT INTO VOORTREKKER ROAD, PASS MONUMENT MALL, PROCEED AND PASS ATHOS CENTER, PROCEED INTO VILJOEN STREET, TURN RIGHT INTO CECIL KNIGHT STREET, PROCEED AND TURN RIGHT INTO RANT-EN-DAL SHOPPING COMPLEX AT CNR ROBERT BROOM DRIVE AND CECIL KNIGHT STREETS, DROP OFF, TURN LEFT AND RETURN TO CECIL KNIGHT STREET, PASS VILJOEN STREET, PROCEED AND TURN LEFT INTO KEY-WEST SHOPPING CENTER TAXI RANK.

PICK UP AND DROP OFF ALONG THE ROUTE.

7.1.1.4. KAGISO EXT. 12 TEMPORARY ALLOCATED TAXI RANK (Origin), BOLITONIA MILL STREET DROP OFF POINT (Destination) - GPWRDMKRUDITU0811(1001GF1001GJ00050264)FROM KAGISO EXT. 12 TEMPORARY ALLOCATED TAXI RANK, TURN RIGHT INTO GEBA STREET, PROCEED AND PASS MAIN REEF ROAD, LOAD AND OFFLOAD, PROCEED AND TURN LEFT INTO SEBENZISA DRIVE, PROCEED AND TURN RIGHT INTO KAGISO AVENUE, PROCEED TO KAGISO 1, TURN RIGHT INTO DASTILE STREET, PROCEED AND TURN LEFT INTO AINSLIE AVE, PROCEED AND TURN LEFT INTO MACLEAN STREET, PROCEED AND TURN RIGHT INTO TUDOR ROAD, PROCEED AND TURN LEFT INTO STATION ROAD, PROCEED AND TURN LEFT INTO WINSOR ROAD, PROCEED AND TURN RIGHT R28 PAARDEKRAAL ROAD, TURN LEFT LUIPAARD STREET, PROCEED AND TURN LEFT INTO MILL STREET DROP OFF POINT,

RETURN TO PRETORIA STREET MAIN TAXI RANK: USING THE FOLLOWING ROUTE: FROM MILL STREET TURN

RIGHT TURN RIGHT INTO LUIPAARD STREET, PROCEED AND TURN LEFT INTO KRUGER STREET, TURN LEFT INTO PETORIA STREET, RIGHT INTO THE PRETORIA STREET MAIN RANK.

7.1.1.5. KAGISO EXT. 12 TEMPORARY ALLOCATED TAXI RANK (Origin), LUIPAARDSVLEI STATION MAIN TAXI RANK (Destination) - GPWRDMKRUDITU0801(1001GF1000CV00050265)FROM KAGISO EXT.12 TEMPORARY ALLOCATED TAXI RANK, TURN RIGHT INTO GEBA STREET, PROCEED AND PASS MAIN REEF ROAD, LOAD AND OFFLOAD, PROCEED AND TURN LEFT INTO SEBENZISA DRIVE, PROCEED AND TURN RIGHT INTO KAGISO AVENUE, PROCEED TO KAGISO 1, TURN RIGHT INTO DASTILE STREET, PROCEED AND TURN LEFT INTO AINSLIE AVENUE, PROCEED AND TURN LEFT INTO MACLEAN STREET, PROCEE AND TURN RIGHT INTO TUDOR ROAD, PROCEED AND TURN LEFT INTO STATION ROAD, PROCEED AND TURN RIGHT INTO WINSOR ROAD, PROCEED AND TURN MAIN REEF ROAD, PROCEE AND TURN RIGHT INTO BARRAT ROAD, PROCEED AND TURN RIGHT INTO THE LUIPAARDSVLEI STATION MAIN TAXI RANK.

DROP OFF AND PICK UP ALONG THE ROUTE.

RETURN ROUTE THE SAME UNTIL SEBENZISA DRIVE:

TURN RIGHT INTO SEBENZISA DRIVE, PROCEED TO RIVERSIDE, TURN LEFT INTO MOOROSI STREET, PROCEED AND TURN LEFT INTO THEMBA DRIVE, PROCEED AND TURN RIGHT INTO KAGISO AVENUE, PROCEED PASS KAGISO MALL, PROCEED AND PASS OLD RANDFONTEIN ROAD, PROCEED AND PASS KAGISO EXT 9, PROCEED INTO SAN PIPER STREET, PROCEED AND TURN LEFT INTO GEBA STREET, PROCEED AND TURN RIGHT INTO KAGISO EXT. 12 TEMPORARY ALLOCATED TAXI RANK

- 7.1.1.6. KRUGERSDORP MAIN TAXI RANK (Pretoria Street) (Origin), WESTGATE SHOPPING MALL MAIN TAXI RANK (Destination) - GPWRDMKRUDITU0813(1000CD1001GC10050266)FROM KRUGERSDORP MAIN TAXI RANK, TURN LEFT INTO PRETORIA STREET, LEFT INTO MARKET STREET, LEFT INTO R28, RIGHT INTO VOORTREKKERS STREET, PROCEED AND PASS ANTHOS CENTRE, DROP OFF AND LOAD, PROCEED TO MONUMENT MALL, DROP OFF AND LOAD, PROCEED TO WITPOORTJIE STATION, DROP OFF AND LOAD, PROCEED TO WILROGATE, DROP OFF, TURN RIGHT INTO RUHAMAH DRIVE, TURN LEFT INTO BONY-DOONE STREET, TURN LEFT INTO WESTGATE TAXI RANK AND BACK SAME ROUTF
- 7.1.1.7. KRUGERSDORP STATION MAIN TAXI RANK (Origin), RANDFONTEIN STATION MAIN TAXI RANK (Destination) -GPWRDMKRUDITU0803(1000CE1001G110050267)FROM KRUGERSDORP STATION TAXI RANK, TURN RIGHT INTO GEORGE NORTON STREET, TURN RIGHT INTO KRUGER STREET AND LEFT INTO MONUMENT STREET, TURN RIGHT INTO R28, DROP OFF AND LOAD AT LINDELANI, PROCEED TO ROAD HOUSE, DROP OFF AND LOAD PROCEED TO DELMAS MILLING COMPANY, DROP OFF AND LOAD, RIGHT INTO CEMETERY STREET,TURN LEFT INTO RAILWAY STREET PROCEED TO RANDFONTEIN STATION TAXI RANK AND

BACK THE SAME ROUTE TO KRUGERSDORP STATION TAXI RANK.

7.1.1.8. KRUGERSDORP MAIN TAXI RANK (LUIPAARD STREET) (Origin), MAGALIESBURG MAIN TAXI RANK (Destination) -GPWRDMKRUDITU0806(1000CF1001GK00050268)FROM LUIPAARD STREET MAIN TAXI RANK, TURN LEFT INTO LUIPAARD STREET INTO INDUSTRIA STREET, TURN LEFT INTO R24 PROCEED TO TARLTON, DROP OFF AND LOAD, PROCEED TO ORIENT, DROP OFF AND LOAD, PROCEED TO MAGALIESBURG TAXI RANK.

RETURN SAME ON ROUTE

7.1.1.9. KRUGERSDORP MAIN TAXI RANK (Pretoria Street) (Origin), MULDERSDRIFT KOEDOE CAFE TEMPORARY ALLOCATED TAXI RANK (Destination) - GPWRDMKRUDITU0804(1000CD1001GG00050272)KRUGERSDORP PRETORIA STREET TAXI RANK, TURN LEFT INTO PRETORIA STREET, LEFT INTO MARKET STREET PROCEED ONTO THE R28 KADIMA COUNTRY CLUB, DROP OFF AND LOAD, PROCEED TO CHANCLIFF, DROP OFF, PROCEED TO PINEHAVEN GARAGE, DROP OFF AND LOAD, PROCEED AND OFFRAMP AND TURN RIGHT INTO OLD PRETORIA ROAD TO MULDER'S DRIFT CBD, DROP OFF AND LOAD, PROCEED AND RIGHT INTO BEYERS NAUDE, TURN LEFT INTO OLD PRETORIA ROAD, PROCEED TO LION PARK, DROP OFF AND LOAD, PROCEED TO KUDOE CAFÉ, DROP OFF AND LOAD.

RETURN ON SAME ROUTE.

7.1.1.1 KRUGERSDORP MAIN TAXI RANK (LUIPAARD STREET) (Origin), KOSTER MAIN TAXI RANK (Destination) -GPWRDMKRUDITU0808(1000CF1001GH00050273)KRUGERSDORP STATION TAXI RANK, TURN RIGHT INTO GEORGE NORTON STREET, TURN RIGHT INTO KRUGER STREET, TURN LEFT INTO LUIPAARD STREET, PROCEED INTO INDUSTRIA STREET, PROCEEDS INTO R24 TO TARLTON PASS MAGALIESBURG, TURN LEFT INTO THE R509, PROCEED PASS DERBY, PROCEED TO KOSTER, PROCEED AND TURN RIGHT INTO TAXI RANK AND

RETURN ON SAME ROUTE

DROP OFF AND LOAD ALONG THE ROUTE.

7.1.1.1 KRUGERSDORP STATION MAIN TAXI RANK (Origin), PARK CITY MAIN TAXI RANK (Johannesburg) (Destination) -GPWRDMKRUDITU0814(1000CE1000Z710050274)KRUGERSDORP STATION TAXI RANK, TURN RIGHT INTO MARKET STREET, PROCEED AND TURN RIGHT INTO LUIPAARD STREET, PROCEED INTO COMMISSIONER, TURN LEFT INTO BARRATT ROAD, PROCEED PASS LUIPAARDSVLEI STATION, PROCEED AND TURN RIGHT INTO VOORTREKKER ROAD, PROCEED INTO ONDEKKERS ROAD, PROCEED PASS WILROGATE, PROCEED PASS WESTGATE SHOPPING CENTRE, PROCEED DROP OFF AND LOAD AT HORIZON VIEW, PROCEED DROP OFF AND LOAD AT FLORIDA JUNCTION, PROCEED AND DROP OFF AND LOAD AT FLORA CENTRE, PROCEED AND PASS HENDRIK POTGIETER INTERSECTION, PROCEED TO NEWLANDS, BRIXTON, OFF-LOAD. PROCEED TO BRAAMFONTEIN INTO SMITH STREET, TURN RIGHT INTO HARRISON STREET, PROCEED AND TURN LEFT INTO DEVILLIERS STREET, PROCEED AND TURN LEFT INTO WANDERERS STREET, TURN LEFT INTO PARK CITY MAIN TAXI RANK.

RETURN ROUTE

TURN RIGHT INTO WANDERERS STREET, TURN RIGHT INTO DEVILLIERS STREET, RIGHT INTO RISSIK STREET, PROCEED AND TURN LEFT INTO WOLMARANS STREET, PROCEED TO BRAAMFONTEIN, BRIXTON, NEWLANDS, DROP OFF AND LOAD, PROCEED INTO ONDEKKERS ROAD, FLORA CENTRE, DROP OFF AND LOAD, FLORIDA JUNCTION, DROP OFF AND LOAD, HORIZON VIEW, DROP OFF AND LOAD, PROCEED TO WESTGATE SHOPPING CENTRE, DROP OFF, PROCEED TO WILROGATE, DROP OFF, PROCEED TO WITPOORTJIE STATION, DROP OFF, PROCEED AND TURN LEFT INTO BARRATT ROAD, PROCEED TO LUIPAARDSVLEI STATION, DROP OFF, PROCEED AND TURN RIGHT INTO COMMISSIONER STREET, TURN LEFT INTO LUIPAARD STREET, TURN LEFT INTO MARKET STREET AND LEFT INTO KRUGERSDORP STATION MAIN TAXI RANK.

- 7.1.1.1 KRUGERSDORP MAIN TAXI RANK (LUIPAARD STREET) (Origin), MAGALIESBURG MAIN TAXI RANK (Destination) -GPWRDMKRUDITU0812(1000CF1001GK00050275)LUIPAARD STREET MAIN TAXI RANK LEFT INTO LUIPAARD STREET INTO INDUSTRIA STREET, LEFT INTO R24, PROCEED TO TARLTON, DROP OFF AND LOAD, PROCEED TO ORIENT, DROP OFF AND LOAD, PROCEED TO MAGALIESBURG MAIN TAXI RANK AND PROCEED AND TURN LEFT TO R509, RIGHT INTO THEMBALETHU STREET, PROCEED INTO BLAAUWBANK (MOGALE TOWNSHIP) DROP OFF ONLY AND LOAD ON RETURN TO THE MAGALIESBURG MAIN RANK AND RETURN THE SAME ROUTE, DROP OFF AND LOAD TO LUIPAARD STREET MAIN TAXI RANK. RETURN SAME ROUTE
- 7.1.1.1 KRUGERSDORP KEY-WEST SHOPPING CENTER MAIN TAXI RANK (Origin), CARLETONVILLE MAIN TAXI RANK (Destination) GPWRDMKRUDITU0830(1000CG10000M10050276)FROM KEY-WEST TAXI RANK, TURN INTO PAARDEKRAAL AVENUE, PROCEED AND TURN RIGHT INTO WINDSOR ROAD, PROCEED INTO MAIN REEF ROAD, PROCEED AND TURN RIGHT INTO R559, PROCEED AND PASS FINSBURY, PROCEED AND PASS THE HIGHWAY SPAR, PROCEED AND PASS VLEIKOP, PROCEED AND TURN RIGHT INTO R501, PROCEED PASS BLYBANK, PROCEED AND PASS RAILWAY STREET, PROCEED AND TURN LEFT INTO ANNAN ROAD, PROCEED AND TURN RIGHT INTO ONYX, PROCEED AND TURN LEFT INTO CARLTONVILLE MAIN TAXI RANK.

RETURN USING THE SAME ROUTE

- 7.1.1.1 KEY-WEST TEMPORARY ALLOCATRED TAXI RANK (KRUGERSDORP) (Origin), BEKKERSDAL MAIN TAXI RANK (WESTONARIA) (Destination) - GPWRDMKRUDITU0821(1001GS10001410050277)FROM KRUGERSDORP (KEY-WEST) TEMPORARY ALLOCATED TAXI RANK, TURN RIGHT PAARDEKRAAL DRIVE, TURN RIGHT INTO WINDSOR ROAD, R28, PROCEED INTO MAIN REEF ROAD, PROCEED TO RANDFONTEIN, PROCEED AND TURN LEFT INTO KGOMOYATLHABA, PROCEED TO BEKKERSDAL MAIN TAXI RANK AND BACK ON THE SAME ROUTE TO KRUGERSDORP (KEY-WEST) TEMPORARY ALLOCATED TAXI RANK. RETURN BACK THE SAME ROUTE
- 7.1.1.1 KRUGERSDORP STATION MAIN TAXI RANK (Origin), HEUNINGKLIP TEMPORARY ALLOCATED TAXI RANK (Pineheaven Loading Area) (Destination) - GPWRDMKRUDITU0833(1000CE1001GQ00050278)FROM KRUGERSDORP MAIN TAXI RANK, LOAD, TURN LEFT INTO FOUNTAIN STREET PROCEED INTO PRETORIA STREET, TURN LEFT INTO MARKET STREET, PROCEED AND TURN LEFT INTO PAARDEKRAAL ROAD, PROCEED STRAIGHT INTO R28, PROCEED TO PINEHEAVEN, TURN INTO N14, PROCEED TO HEUNINGKLIP, DROP OFF AND LOAD, PROCEED TO KROMDRAAI, MAKE A U-TURN AND RETURN BACK TO PINEHEAVEN TEMPORARY ALLOCATED TAXI RANK.

RETURN BACK USING SAME ROUTE.

7.1.1.1 KRUGERSDORP MAIN TAXI RANK (LUIPAARD STREET) (Origin), KROMDRAAI TEMPORARY ALLOCATED TAXI RANK (Destination) - GPWRDMKRUDITU0832(1000CF1001GP00050279)FROM KRUGERSDORP MAIN TAXI RANK,

LOAD, TURN RIGHT INTO FOUNTAIN STREET, TURN RIGHT INTO FOURTH STREET, TURN LEFT INTO ROBERT BROOM STREET, AND TURN RIGHT INTO R563 TO STERKFONTEIN, DROP OFF AND LOAD, PROCEED AND TURN RIGHT INTO KROMDRAAI ROAD, PROCEED INTO KROMDRAAI TEMPORARY ALLOCATED TAXI RANK. DROP OFF AND LOAD. RETURN BACK USING SAME ROUTE.

- 7.1.1.1 KRUGERSDORP MAIN TAXI RANK (LUIPAARD STREET) (Origin), HEKPOORT TEMPORARY ALLOCATED TAXI RANK (Destination) - GPWRDMKRUDITU0834(1000CF1001GR00050280)FROM KRUGERSDORP MAIN TAXI RANK, LOAD, TURN RIGHT INTO FOUNTAIN STREET, TURN RIGHT INTO FOURTH STREET, TURN LEFT INTO ROBERT BROOM STREET, AND TURN RIGHT INTO R563 TO STERKFONTEIN, DROP OFF AND LOAD, PROCEED TO T-JUNCTION TURN RIGHT INTO R560, PROCEED TO SHAMBECK, DROP OFF AND LOAD, MAKE A U-TURN AND PROCEED WITH R560 TO HEKPOORT TEMPORARY ALLOCATED TAXI RANK. DROP OFF AND LOAD
- 7.1.1.1 KRUGERSDORP MAIN TAXI RANK (Pretoria Street) (Origin), TSHEPISONG TEMPORARY ALLOCATED TAXI RANK (Destination) GPWRDMKRUDITU0828(1000CD1001GN00050281)KRUGERSDORP MAIN TAXI RANK, TURN LEFT INTO PRETORIA STREET, PROCEED AND TURN RIGHT INTO PARDEKRAAL DRIVE AND LEFT INTO WINDSOR ROAD PROCEED AND TURN RIGHT INTO STATION ROAD, TURN RIGHT INTO TUDOR ROAD, LEFT INTO MCLEAN STREET PROCEED AND TURN RIGHT INTO ADCOCK (R558), PROCEED AND TURN RIGHT INTO LERATONG MAIN TAXI RANK, DROP OFF AND TURN RIGHT INTO ADCOCK (R558), PROCEED INTO IMPALA ROAD (R558) TURN RIGHT AT THE SECOND TURN OFF INTO TSHEPISONG, DROP OFF AND LOAD, PROCEED TO EBUMNANDINI, DROP OFF AND LOAD, PROCEED AND TURN RIGHT INTO SANDPIPER STREET, LOAD AND OFF-LOAD, PROCEED TO KAGISO AVENUE, LOAD AND OFF-LOAD, TURN LEFT INTO OLD RANDFONTIEN ROAD, TURN RIGHT INTO K13, TURN LEFT INTO LIUPAARD STREET, TURN RIGHT INTO MARKET STREET, DROP OFF AT ACKERMANS, PROCEED AND TURN RIGHT INTO FOUNTAIN STREET, DROP OFF AT ACKERMANS, PROCEED AND TURN RIGHT INTO FOUNTAIN STREET, DROP OFF, TURN RIGHT INTO PRETORIA STREET AND LEFT INTO KRUGERSDORP MAIN TAXI RANK.
- 7.1.1.1 KRUGERSDORP MAIN TAXI RANK (LUIPAARD STREET) (Origin), BRANDVLEI DROP OFF POINT AT RISING SUN STORE (Destination) - GPWRDMKRUDITU0831(1000CF1001GO00050282)LUIPAARD STREET MAIN TAXI RANK, TURN LEFT INTO LUIPAARDS STREET, PROCEED INTO INDUSTRIAL ROAD, PROCEED LEFT INTO R24, PROCEED TO TARLTON POST OFFICE, LOAD AND OFF LOAD, TURN LEFT INTO R41, PROCEED TO BRANDVLEI RISING SUN SUPERMARKET, DROP OFF AND LOAD, AND RETURN SAME ROUTE TO LUIPAARD STREET MAIN TAXI RANK.RETURN USING SAME ROUTE
- 7.1.1.2 KAGISO (Kagiso Ext) (Origin), Luipaardsvlei (Krugersdorp) (Destination) -GPWRDM(KRUDITU)0802(135EVF1204SM00132916)FROM KAGISO EXT.12 TEMPORARY ALLOCATED TAXI RANK, LOAD, TURN RIGHT INTO GEBA STREET, PROCEED AND PASS MAIN REEF ROAD, LOAD AND OFFLOAD, PROCEED AND TURN LEFT INTO SEBENZISA DRIVE, PROCEED AND TURN RIGHT INTO KAGISO AVENUE, PROCEED TO KAGISO 1, TURN RIGHT INTO DASTILE STREET, PROCEED AND TURN LEFT INTO AINSLIE AVENUE, PROCEED AND TURN LEFT INTO MACLEAN STREET, PROCEE AND TURN RIGHT INTO TUDOR ROAD, PROCEED AND TURN LEFT INTO STATION ROAD, PROCEED AND TURN RIGHT INTO WINSOR ROAD, PROCEED AND TURN MAIN REEF ROAD, PROCEE AND TURN RIGHT INTO BARRAT ROAD, PROCEED AND TURN RIGHT INTO THE LUIPAARDSVLEI STATION MAIN TAXI RANK, DROP OFF AND LOAD

DROP OFF AND PICK UP ALONG THE ROUTE.

RETURN ROUTE THE SAME UNTIL SEBENZISA DRIVE:

TURN RIGHT INTO SEBENZISA DRIVE, PROCEED TO RIVERSIDE, TURN LEFT INTO MOOROSI STREET, PROCEED AND TURN LEFT INTO THEMBA DRIVE, PROCEED AND TURN RIGHT INTO KAGISO AVENUE, PROCEED PASS KAGISO MALL, PROCEED AND PASS OLD RANDFONTEIN ROAD, PROCEED AND PASS KAGISO EXT 9, PROCEED INTO SAN PIPER STREET, PROCEED AND TURN LEFT INTO GEBA STREET, PROCEED AND TURN RIGHT INTO KAGISO EXT. 12 TEMPORARY ALLOCATED TAXI RANK, DROP OFF AND LOAD.

7.1.1.2 KRUGERSDORP STATION MAIN TAXI RANK (Origin), Burgersfort Taxi Rank (Destination) -GPWRDM(KRUDITU)0824(1000CE5000ZA10132917)FROM KAGISO LERATONG MAIN TAXI RANK LOAD, TURN RIGHT INTO ADCOCK STREET, TURN RIGHT INTO MAIN REEF ROAD TO RANDFONTEIN, PROCEED AND TURN RIGHT INTO M13 PROCEED STRAIGHT AND JOIN R28, PROCEED STRAIGHT AND JOIN N1, OFF RAMP INTO ZAMBEZI TURN LEFT INTO MOLOTO ROAD PROCEED AND TURN RIGHT INTO DENNILTON GROBLERSDAL ROAD PROCEED STRAIGHT AND TURN LEFT INTO R25, PROCEED STRAIGHT AND PASS GROBLERSDAL, PASS MOTETEMA, PASS TAFELKOP, PROCEED TO JANE FURSE PROCEED STRAIGHT INTO BURGERSFORT TAXI RANK, DROP OFF AND LOAD

RETURN BACK THE SAME ROUTE.

FROM KRUGERSDORP MAIN TAXI RANK LOAD, PROCEED STRAIGHT INTO FOUNTAIN STREET, TURN RIGHT INTO VON BRANDIS STREET, TURN RIGHT INTO FOURTH AVENUE, TURN LEFT INTO ROBERT BROOM STREET, TURN RIGHT INTO R563, PROCEED INTO FOURWAY STOP, PROCEED AND PASS STERKFONTEIN HOSPITAL, PROCEED STRAIGHT INTO MARUPENG, PROCEED STRAIGHT INTO FESTIVE, PROCEED AND TURN

LEFT INTO R560 TO BEKKERSKOOL, PROCEED STRAIGHT INTO SCHUMBURG SCHOOL, PROCEED STRAIGHT AND PASS SKEERPOORT DROP OF AND LOAD, PROCEED AND TURN LEFT INTO R511, TURN RIGHT INTO CROCODILE ROAD, PROCEED STRAIGHT INTO BRITS MAIN TAXI RANK DROP OFF AND LOAD, AND RETURN BACK SAME ROUTE TO KRUGERSDORP MAIN TAXI RANK.

7.1.1.2 MAIN REEF (R28) (Krugersdorp) (Origin), R375 (Mareetsane) (Destination) -

GPWRDM(KRUDÍTU)0816(135HA8632MQD10132918)FROM LUIPAARDŚVLEI (MAIN REEF ROAD) TAXI RANK LOAD, TURN RIGHT MAIN REEF ROAD ONTO R28, TURN INTO DUNCAN, TURN RIGHT INTO BOTHA. PROCEED TO R47, PASS VENTERSDORP VIA COLIGNY, AND TURN RIGHT INTO R505. PROCEED AND TURN LEFT INTO R61 WHICH BECOMES R11. PROCEED AND TURN RIGHT INTO R375. TURN LEFT ONTO GRAVEL ROAD INTO KHUNWANA AND RETURN ON THE SAME ROUTE.

- 1) AOGPGP0122234 2) M TYATYEKA 5801046121089 5
- 4) not available New OL
- 6)

- 3) 2943 DLAMINI STREET, BEKKERSDAL LOCATION, WESTONARIA, 1780 GREATER WESTONARIA TRANSPORT SERVICES
- 5) 1 x 15 (Seating)
- Gazette Number: GPGWR297(NEW APPLICATIONS) (05 Jul 2017)

- 7.1.) Proposed List of Routes
- 7.1.1.) Minibus taxi-type service
- 7.1.1.1. BEKKERSDAL MAIN TAXI RANK KHOMO-EA-HLABA (Origin), LIBANON MINE TAXI RANK (Destination) -GPWRDMGWTS0513(1001H51001GZ00050376)FROM BEKEKRSDAL MAIN RANK, LOAD, TURN LEFT INTO KHOMO-EA-HLABA STREET, PROCEED TO R28 ROAD,TURN LEFT INTO R28, TURN RIGHT INTO VANDERBIJL STREET, TURN LEFT AND PROCEED OVER THE RAIL-WAY CROSSING,THEN TURN RIGHT AND LEFT THEN PROCEED STRAIGHT AND TURN RIGHT INTO BRIDGES STREET, PROCEED STRAIGHT TO LIBANON MINE TAXI RANK, DROP OFF AND LOAD RETURN USING SAME ROUTE BACK TO BEKKERSDAL
- 7.1.1.2. BEKKERSDAL MAIN TAXI RANK KHOMO-EA-HLABA (Origin), POORTJIE MAIN TAXI RANK (Destination) -GWRDMGWTS0539(1001H51001H000050377)FROM BEKKERSDAL KHOMO-EA-HLABA TAXI RANK, LOAD, TURN LEFT INTO KHOMO-EA-HLABA STREET, PROCEED AND TURN LEFT INTO R28, PROCEED PASS FOURWAY STOP (JHB-POTCH), PROCEED ON R28 AND ENTER POORTJIE MAIN TAXI RANK, DROP OFF AND LOAD AND BACK USING SAME ROUTE TO BEKKERSDAL VIA WESTONARIA
- 7.1.1.3. BEKKERSDAL MAIN TAXI RANK KHOMO-EA-HLABA (Origin), KLOOF MINE TAXI RANK (Destination) -GPWRDMGWTS0519(1001H51001GX00050378)FROM BEKKERSDAL MAIN RANK INTO KHOMO-EA-HLABA STREET, LOAD, TURN LEFT INTO R28, PROCEED PAST SIMUNYE SETTLEMENT INTO FOURWAY STOP, THEN TURN RIGHT INTO N12, PROCEED TILL PROTEA, DROP OFF AND LOAD ALONG THE ROAD, PROCEED TILL LIBANON PRIVATE ROAD, DROP OFF AND PICK UP ALONG THE ROAD, PROCEED AND TURN LEFT INTO GLENHARVIE PRIVATE ROAD, PROCEED AND TURN LEFT INTO BARNSKLOOF DRIVE, DROP OFF AND PICK UP NEXT TO TOTAL GARAGE, PROCEED AND DROP OFF ALONG THE ROAD TILL STOP SIGN, THEN TURN LEFT INTO WATERSKLOOF STREET, PROCEED PASSING FOUR-WAY STOP, TURN RIGHT INTO BLOMSKLOOF STREET, DROP OFF AND PICK UP AT SPAR, PROCEED AND TURN RIGHT INTO DEVILLIERS KLOOF STREET, DROP OFF AND PICK UP TILL T-JUNCTION, TURN LEFT INTO PROTEA STREET, PROCEED AND DROP OFF/PICK UP TILL PINE STREET AND RETURN THE SAME ROUTE, TURN LEFT INTO GLENHARVIE/KLOOF PRIVATE ROAD, PROCEED PASS KLOOF MINE OFFICES, DROP OFF AND PICK UP ALONG THE ROAD, PROCEED TO THREE WAY STOP AND TURN LEFT INTO KLOOF MINE TAXI RANK, DROP OFF AND LOAD AND BACK THE SAME ROUTE.
- 7.1.1.4. BEKKERSDAL MAIN TAXI RANK KHOMO-EA-HLABA (Origin), ELISBURG MINE TAXI RANK (Destination) -GPWRDMGWTS0518(1000141001GW00050379)FROM BEKKERSDAL MAIN RANK INTO KHOMO-EA-HLABA STREET, LOAD; PROCEED TO R28 ROAD, TURN LEFT INTO R28, THEN PROCEED STRAIGHT AND CROSS THE FOUR WAY STOP, DROP OFF AND PICK UP, THEN TURN RIGHT INTO A ROAD WHICH PASSES HILLSHAVEN, THEN TURN LEFT INTO A ROAD LEADING TOWARD THE MINE AND TURN LEFT INTO A PRIVATE MINE ROAD LEADING TO ELISBURG MINE RANK AND RETURN THE SAME ROUTE
- 7.1.1.5. BEKKERSDAL MAIN TAXI RANK KHOMO-EA-HLABA (Origin), POORTJIE MAIN TAXI RANK (Destination) -GPWRDMGWTS0516(1000141001H000050380)FROM BEKKERSDAL MAIN RANK KHOMO-EA-HLABA STREET, LOAD, TURN LEFT INTO R28, PROCEED PAST SIMUNYE SETTLEMENT, PROCEED PASS FOUR WAY STOP, PROCEED ALONG R28 TO ENGEN GARAGE, DROP OFF AND PICK UP, THEN PROCEED STRAIGHT ALONG A ROAD LEADING TO VEREENIGING THEN TURN LEFT INTO A ROAD LEADING TO POORTJIE TAXI RANK, DROP OFF AND LOAD AND RETURN THE SAME ROUTE.
- 7.1.1.6. WESTONARIA MAIN TAXI RANK (DAVIES STREET) (Origin), WESTERN AREAS MINE MAIN TAXI RANK (Destination) - GPWRDMGWTS0508(1000141001GV00050381)FROM WESTONARIA DAVIES STREET RANK, LOAD, PROCEED INTO PRESIDENT STREET, PROCEED INTO VAN RIEBECK STREET, PROCEED INTO NEPTUNUS STREET, THEN TURN RIGHT INTO R28, PROCEED AND TURN LEFT INTO N12, THEN TURN RIGHT INTO A PRIVATE ROAD LEADING STRAIGHT TO WESTERN AREAS MINE TAXI RANK, DROP OFF AND LOAD AND RETURN THE SAME ROUTE.
- 7.1.1.7. BEKKERSDAL MAIN TAXI RANK KHOMO-EA-HLABA (Origin), LEEUDOORN MINE TAXI RANK (Destination) -GPWRDMGWTS0533(1000141001GY00050382)FROM BEKKERSDAL MAIN RANK, LOAD, TURN LEFT INTO KHOMO-EA-HLABA STREET, PROCEED AND TURN LEFT INTO R28, THEN TURN RIGHT INTO N12, TURN LEFT INTO PRIVATE ROAD PASSING GLENHARVIE, THEN TURN RIGHT INTO LEEUDORN MINE TAXI RANK, DROP

OFF AND LOAD. AND RETURN SAME ROUTE

- 7.1.1.8. BEKKERSDAL MAIN TAXI RANK KHOMO-EA-HLABA (Origin), LIBANON MINE TAXI RANK (Destination) -GPWRDMGWTS0534(1000141001GZ00050383)FROM BEKEKRSDAL MAIN RANK, LOAD, TURN LEFT INTO KHOMO-EA-HLABA STREET, PROCEED AND TURN LEFT INTO R28, TURN RIGHT INTO VANDERBIJL STREET, TURN LEFT AND PROCEED OVER RAILWAY LINE, TURN RIGHT INTO BRIDGES STREET, THEN PROCEED STRAIGHT TO LIBANON MINE TAXI RANK, DROP OFF AND LOAD RETURN USING SAME ROUTE BACK TO BEKKERSDAL
- 7.1.1.9. BEKKERSDAL MAIN TAXI RANK KHOMO-EA-HLABA (Origin), KLOOF MINE TAXI RANK (Destination) -GWRDMGWTS0536(1000141001GX00050384)FROM BEKKERSDAL MAIN RANK, LOAD, TURN LEFT INTO KHOMO-EA-HLABA STREET, PROCEED AND TURN LEFT INTO R28, TURN RIGHT INTO N12, THEN TURN LEFT INTO ROAD PASSING GLENHARVIE, THEN TURN LEFT INTO PRIVATE ROAD LEADING STRAIGHT TO KLOOF MINE TAXI RANK, DROP OFF AND LOAD AND RETURN BACK SAME ROUTE
- 7.1.1.1 BEKKERSDAL MAIN TAXI RANK KHOMO-EA-HLABA (Origin), CARLETONVILLE MAIN TAXI RANK (Destination) -GPWRDMGWTS0535(10001410000M10050385)FROM BEKKERSDAL MAIN RANK, LOAD, TURN LEFT INTO KHOMO-EA-HLABA STREET, PROCEED AND TURN LEFT INTO R28, PROCEED TILL FOUR-WAY STOP (JHB-POTCH), TURN RIGHT INTO N12 WEST, PROCEED AND TURN RIGHT INTO R501, PROCEED UNTIL FOUR-WAY STOP, TURN RIGHT INTO ADNEW STREET, PROCEED OVER RAILWAY LINE INTO AGATE STREET, PROCEED ACROSS ANNAN ROAD, PROCEED INTO ONXY AVENUE, THEN TURN LEFT INTO CARLETONVILLE TAXI RANK, DROP OFF AND LOAD AND BACK THE SAME ROUTE
- 7.1.1.1 BEKKERSDAL MAIN TAXI RANK KHOMO-EA-HLABA (Origin), ELISBURG MINE TAXI RANK (Destination) -GPWRDMGWTS0537(1000141001GW00050386)FROM BEKKERSDAL MAIN RANK, LOAD, TURN LEFT INTO KHOMO-EA-HLABA STREET, PROCEED AND TURN LEFT INTO R28,TURN RIGHT INTO N12, PROCEED STRAIGHT UNTIL TURNING RIGHT INTO ROAD PASSING HILLSHAVEN, TURN LEFT INTO ROAD LEADING TO ELISBURG MINE TAXI RANK, DROP OFF AND LOAD AND RETURN BACK TO BEKKERSDAL PASS WESTONARIA
- 7.1.1.1 BEKKERSDAL MAIN TAXI RANK KHOMO-EA-HLABA (Origin), CARLETONVILLE MAIN TAXI RANK (Destination) -GPWRDMGWTS0529(10001410000M10050393)FROM BEKKERSDAL TAXI RANK ON KHOMO-EA-HLABA STREET, LOAD, TURN LEFT INTO R28, PROCEED PAST SIMUNYE SETTLEMENT UNTIL FOURWAY STOP (JOHANNESBURG-POTCHEFSTROOM). TURN RIGHT INTO N12 WEST, PROCEED AND TURN RIGHT INTO R501, PROCEED TO COROBRICK, DROP OFF, PROCEED TO EAST-DRIEFONTEIN ROAD, DROP OFF, PROCEED TO WEST-DRIEFONTEIN ROAD, DROP OFF, PROCEED TO FOURWAY STOP, TURN RIGHT INTO AGNEW ROAD, PROCEED OVER RAILWAY LINE INTO AGATE STREET, PROCEED PASS ANNAN ROAD, THEN TURN INTO ONXY AVENUE, AND THEN TURN LEFT INTO CARLETONVILLE TAXI RANK, DROP OFF AND LOAD AND BACK THE SAME ROUTE
- 7.1.1.1 BEKKERSDAL MAIN TAXI RANK KHOMO-EA-HLABA (Origin), JOHANNESBURG WANDERES MAIN RANK (Destination) - GPWRDMGWTS0524(1000141001H600050394)FROM BEKKERSDAL TAXI RANK, LOAD, PROCEED INTO KHOMO-EA-HLABA STREET, PROCEED PASS BEKKERSDAL WEST CLINIC UNTIL STOP SIGN, TURN RIGHT INTO R28. AT THE FOUR-WAY STOP, TURN LEFT INTO N12, PROCEED PASS ZUURBEKOM GARAGE, DROP OFF AND PICK UP, PROCEED TO LENZ N12 ROBOT, DROP OFF ALONG THE ROAD, PROCEED PASS THE SOWETO TURN-OFF, PROCEED ON N12, TURN LEFT INTO M2 EAST AND THEN TURN INTO RISSIK STREET. TURN RIGHT INTO BREE STREET AND THEN TURN LEFT INTO WANDERERS STREET, PROCEED AND ENTER WANDERES TAXI RANK. DROP OFF AND LOAD AND BACK THE SAME ROUTE.
- 7.1.1.1 BEKKERSDAL MAIN TAXI RANK KHOMO-EA-HLABA (Origin), MACHAENENG TAXI RANK (Destination) -GPWRDMGWTS0547(1000141001H800050395)FROM BEKKERSDAL TAXI RANK, LOAD, TURN LEFT INTO KHOMO-EA-HLABA STREET, PROCEED AND TURN LEFT INTO R28 TO VEREENIGING, PROCEED AND PASS THE JHB-POTCH FOUR-WAY STOP. PROCEED ON R28 AND TURN LEFT INTO GOLDEN HIGHWAY, AND TURN RIGHT INTO EVATON. COLLECT HAWKERS FROM THE FOLLOWING ADDRESS – 293 AVENDAL RD, 276 BATES ROAD, 293 WEST ROAD, 380 AVONDAL ROAD, 277 AVONDAL RD BACK THE SAME ROUTE
- 7.1.1.1 WESTONARIA MAIN TAXI RANK (FORGES STREET) (Origin), RANDFONTEIN STATION MAIN TAXI RANK (Destination) - GPWRDMGWTS0501(1001GT1001G110050397)FROM WESTONARIA FORBES STREET MAIN TAXI RANK, LOAD, PROCEED INTO FORBES STREET, PROCEED INTO BOTHA STREET, PROCEED TO EDWARD STREET, PROCEED INTO R28, DROP-OFF AND LOAD NEXT TO SEGAETSHO ROAD, PROCEED TO NGQONYELA STREET, DROP -OFF AND PICK UP, PROCEED TO FOUR WAYS STOP, DROP OFF, PROCEED TO RANDFONTEIN

MAIN REEF ROAD AND THEN TURN LEFT INTO TWEEDE STREET, TURN RIGHT INTO VILLAGE STREET, DROP OFF, PROCEED TO SUTHERLAND STREET, TURN RIGHT INTO RANDFONTEIN STATION MAIN TAXI RANK, DROP OFF AND LOAD. RETURN THE SAME ROUTE

- 7.1.1.1 BEKKERSDAL MAIN TAXI RANK KHOMO-EA-HLABA (Origin), RANDFONTEIN STATION MAIN TAXI RANK (Destination) - GPWRDMGWTS0525(1000141001G110050398)FROM KHOMO-EA-HLABA STREET, LOAD, TURN RIGHT INTO R28 TO RANDFONTEIN, PROCEED TO PELZVALLEY ROAD, DROP OFF AND PICK UP ALONG THE ROAD, PROCEED TO SEGAETSHO ROAD, DROP OFF AND PICK UP, PROCEED TO NGQONYELA STREET, DROP OFF AND PICK UP, PROCEED TO FOUR WAY STOP, DROP OFF, PROCEED TO RANDFONTEIN MAIN REEF ROAD, TURN LEFT INTO TWEEDE STREET, AND TURN RIGHT INTO VILLAGE STREET, DROP OFF, PROCEED TO SUTHERLAND STREET, TURN LEFT AND ENTER RANDFONTEIN STATION MAIN TAXI RANK, DROP OFF AND LOAD AND RETURN SAME ROUTE.
- 7.1.1.1 WESTONARIA MAIN TAXI RANK (DAVIES STREET) (Origin), LEEUDOORN MINE TAXI RANK (Destination) -GPWRDMGWTS0512(1000VO1001GY00050399)FROM WESTONARIA DAVIES STREET MAIN RANK, LOAD, TURN LEFT INTO PRESIDENT STEIN STREET, PROCEED AND TURN RIGHT INTO VAN BIEBEEK STREET, TURN RIGHT INTO JAN BLIGNAUT ROAD, PROCEED AND JOIN N12 LEADING TO POTCEFSTROOM, THEN TURN LEFT INTO A PRIVATE ROAD, DROP OFF AND LOAD, PROCEED PASS GLENHARVIE, THEN TURN RIGHT INTO A PRIVATE ROAD LEADING TO LEEUDORN MINE TAXI RANK, DROP OFF AND LOAD AND RETURN THE SAME ROUTE
- 7.1.1.1 WESTONARIA MAIN TAXI RANK (DAVIES STREET) (Origin), POORTJIE MAIN TAXI RANK (Destination) -GPWRDMGWTS0515(1000VO1001H000050400)FROM WESTONARIA DAVIES STREET RANK, LOAD, PROCEED INTO PRESIDENT STREET, PROCEED INTO NEPTUNUS STREET, THEN TURN RIGHT INTO R28, PROCEED PASS FOUR WAY STOP, ALONG R28 DROP OFF, PROCEED TO ENGEN GARAGE DROP OFF AND PICK UP, PROCEED TO JACHFONTEIN, DROP OFF AND PICK UP, PROCEED AND TURN LEFT INTO A ROAD LEADING TO POORTJIE MAIN RANK, DROP OFF AND LOAD AND RETURN THE SAME ROUTE
- 7.1.1.1 BEKKERSDAL MAIN TAXI RANK KHOMO-EA-HLABA (Origin), WESTERN AREAS MINE MAIN TAXI RANK (Destination) - GPWRDMGWTS0538(1000VO1001GV00050401)FROM BEKKERSDAL MAIN TAXI RANK, LOAD, TURN LEFT INTO KHOMO-EA-HLABA STREET, TURN LEFT INTO R28, PROCEED PAST SIMUNYE SETTLEMENT, TURN LEFT INTO N12, THEN TURN RIGHT INTO PRIVATE ROAD LEADING TO WESTERN AREAS MINE TAXI RANK, DROP OFF AND LOAD. AND RETURN THE SAME ROUTE
- 7.1.1.2 WESTONARIA MAIN TAXI RANK (DAVIES STREET) (Origin), ELISBURG MINE TAXI RANK (Destination) -GPWRDMGWTS0509(1000VO1001GW00050402)FROM WESTONARIA DAVIES STREET RANK, LOAD, PROCEED INTO PRESIDENT STREET, PROCEED INTO VAN RIEBEECK STREET, PROCEED INTO NEPTUNUS STREET, THEN TURN RIGHT INTO R28, PROCEED PASS FOUR WAY STOP, DROP OFF AND PICK UP ALONG R28, PROCEED INTO R28 ROAD LEADING TO VEREENIGING, THEN TURN RIGHT INTO A PRIVATE ROAD PASSING HILLSHAVEN, DROP OFF AND PICK UP, THEN PROCEED INTO D1520 ROAD, TURN LEFT INTO A PRIVATE ROAD LEADING TO ELISBURG MINE TAXI RANK. DROP OFF AND LOAD AND RETURN THE SAME ROUTE.
- 7.1.1.2 WESTONARIA MAIN TAXI RANK (DAVIES STREET) (Origin), LENASIA & BARA STATION MAIN TAXI RANK (TRADE ROUTE MALL) (Destination) GPWRDMGWTS0522(1000VO1001H300050403)FROM WESTONARIA DAVIES STREET RANK, LOAD, PROCEED INTO PRESIDENT STREET, PROCEED INTO VAN RIEBEECK STREET, PROCEED INTO NEPUTUNUS STREET, TURN RIGHT INTO R28, THEN LEFT INTO N12, PROCEED TO ZUURBEKOM GARAGE, DROP OFF AND LOAD, PROCEED INTO R558, LEADING TO LENASIA, PROCEED OVER THE RAILWAY CROSSING, PROCEED TO TRADE ROUTE MALL MAIN RANK, DROP OFF BACK, RETURN BACK TO N12 LEADING TO JOHANNESBURG, THEN TURN LEFT INTO OLD POTCHEFSTROOM ROAD, PROCEED TO PROTEA GARDEN MALL, DROP OFF, PROCEED TO MOROKA POLICE STATION, DROP OFF ALONG THE ROAD, PROCEED TO PIMVILLE, DROP OFF ALONG THE ROAD , PROCEED TO BARAGWANATH TAXI RANK, DROP OFF AND LOAD. AND RETURN THE SAME ROUTE
- 7.1.1.2 WESTONARIA MAIN TAXI RANK (DAVIES STREET) (Origin), KLOOF MINE TAXI RANK (Destination) -GPWRDMGWTS0510(1000VO1001GX00050404)FROM WESTONARIA DAVIES STREET TAXI RANK, LOAD, TURN LEFT INTO PRESIDENT STYN STREET, TURN RIGHT INTO VAN RIEBEECK STREET, TURN RIGHT INTO JAN BLIGNAUT STREET, THEN TURN RIGHT INTO N12 LEADING TO POTCHEFSTROOM, THEN TURN LEFT INTO A PRIVATE ROAD, DROP OFF AND PICK UP, TURN LEFT INTO BURNSKLOOF DRIVE, DROP OFF NEXT TO TOTAL GARAGE, PROCEED AND TURN LEFT INTO WATERKLOOF STREET, PROCEED PASS FOURWAY STOP, TURN RIGHT INTO BLOMSKLOOF DRIVE, PROCEED AND DROP OFF AND PICK UP AT SPAR, PROCEED AND TURN RIGHT INTO DE VILLIERSKLOOF STREET, DROP OFF, PROCEED AND TURN LEFT INTO PROTEA AVENUE, DROP OFF, TURN BACK AT PINE STREET AND RETURN ALONG PROTEA AVENUE, TURN LEFT INTO

GLENHARVIE ROAD, PROCEED PASS KLOOF MINE MAIN OFFICES, PROCEED AND TURN LEFT NEXT TO THE KLOOF OLD POST OFFICES, PROCEED AND TURN RIGHT INTO THE MINE MAIN GATE, PROCEED INTO THE MINE TAXI RANK, DROP OFF AND LOAD.RETURN THE SAME ROUTE

- 7.1.1.2 WESTONARIA MAIN TAXI RANK (EDWARD STREET) (Origin), COOKE 3 MINE TAXI RANK (Destination) -GPWRDMGWTS0527(1001GU1001HB10050405)FROM WESTONARIA EDWARD STREET MAIN TAXI RANK, LOAD, TURN RIGHT FORBES STREET, PROCEED AND TURN LEFT INTO VAN REEBIEK STREET, TURN LEFT INTO NEPTUNUS STREET, TURN RIGHT INTO R28, TURN LEFT INTO N12, PROCEED PASS SIMUNYE EXT 4, TURN LEFT INTO COOK SECTION PRIVATE RD, PROCEED ACROSS RAILWAY LINE, PROCEED AND ENTER COOK 3 MINE TAXI RANK, DROP OFF AND LOAD. RETURN THE SAME ROUTE
- 7.1.1.2 WESTONARIA MAIN TAXI RANK (DAVIES STREET) (Origin), VENTERSPOST AND TOWNSHIP PICK UP POINT NEXT TO POST OFFICE (Destination) - GPWRDMGWTS0520(1001GU1001H100050406)FROM WESTONARIA FORBES RANK, LOAD, TURN LEFT INTO FORBES STREET, THEN LEFT INTO CONDRINGTON STREET, THEN RIGHT OVER THE RAILWAY CROSSING, PROCEED AND TURN LEFT INTO VANDERBIJL STREET, PROCEED STRAIGHT TO VENTERPOST MINE, DROP OFF AND LOAD, THEN PROCEED TO VENTERPOST TOWNSHIP, DROP OFF AND LOAD. AND RETURN THE SAME ROUTE.
- 7.1.1.2 WESTONARIA MAIN TAXI RANK (DAVIES STREET) (Origin), RANDFONTEIN STATION MAIN TAXI RANK (Destination) - GPWRDMGWTS0526(1001GT1001G110050407)FROM FORBES STREET TAXI RANK, LOAD, PROCEED INTO FORBES STREET, PROCEED INTO BOTHA STREET, PROCEED UP TO EDWARDS STREET, TURN RIGHT INTO R28, PROCEED TO PEZVALLEY ROAD, DROP OFF, PROCEED TO SEGAETSHO ROAD DROP OFF, PROCEED TO NGQONYELA STREET, DROP OFF, PROCEED TO FOUR-WAY STOP, DROP OFF, PROCEED TO MAIN REEF ROAD IN RANDFONTEIN, TURN LEFT INTO TWEEDE STREET, TURN RIGHT INTO VILLAGE STREET, DROP OFF, PROCEED TO SUTHERLAND STREET, TURN LEFT INTO RANDFONTEIN STATION TAXI RANK, DROP OFF AND LOAD AND RETURN THE SAME ROUTE.
- 7.1.1.2 BEKKERSDAL MAIN TAXI RANK KHOMO-EA-HLABA (Origin), VENTERSPOST AND TOWNSHIP PICK UP POINT NEXT TO POST OFFICE (Destination) - GPWRDMGWTS0532(1000141001H100050387)FROM BEKKERSDAL MAIN RANK, LOAD, TURN LEFT INTO KHOMO-EA-HLABA STREET, PROCEED STRAIGHT AND PASS THE R28, TURN RIGHT INTO A ROAD LEADING TO VENTERSPOST, PROCEED AND DROP OFF AT STOP SIGN, TURN RIGHT INTO VENTERSPOST PRIVATE ROAD, PROCEED AND ENTER VENTERSPOST TOWNSHIP TEMPORARY TAXI RANK NEXT TO POST OFFICE, DROP OFF AND LOAD. RETURN BACK THE SAME ROUTE
- 7.1.1.2 BEKKERSDAL MAIN TAXI RANK KHOMO-EA-HLABA (Origin), LERATON HOSPITAL TAXI RANK (Destination) -GPWRDMGWTS0531(1000141001H910050388)FROM BEKKERSDAL MAIN RANK, LOAD, TURN LEFT INTO KHOMO-EA-HLABA STREET, TURN LEFT INTO PANYA-PANYA STREET, PROCEED TO THE NORTH WEST EXIT, TURN RIGHT INTO THE ROAD BETWEEN R28 & R558, THEN STRAIGHT AND TURN LEFT INTO R559. THEN STRAIGHT AND PASS A FOURWAY STOP, AND LEFT INTO LERATONG HOSPITAL MAIN TAXI RANK, DROP OFF AND LOAD. AND RETURN SAME ROUTE
- 7.1.1.2 BEKKERSDAL MAIN TAXI RANK KHOMO-EA-HLABA (Origin), COOKE 1, 2,3 & DOORNKOP MINE TAXI RANK (Destination) - GPWRDMGWTS0530(1000141001HA10050389)FROM BEKKERSDAL MAIN RANK, LOAD, TURN LEFT INTO KHOMO-EA-HLABA STREET, TURN LEFT INTO PANYA-PANYA STREET, THEN PROCEED TOWARDS THE NORTH-WEST, EXIT INTO THE ROAD BETWEEN R28 & R559, THEN TURN RIGHT INTO COOKE 2 MINE RANK, DROP OFF AND LOAD, PROCEED TO COOKE 3 MINE RANK, DROP OFF AND LOAD,PROCEED TO COOKE 1 MINE RANK, DROP OFF AND LOAD,RETURN BACK TO R559, PROCEED AND TURN LEFT INTO R558, PROCEED AND RETURN THE SAME ROUTE TO BEKKERSDAL
- 7.1.1.2 BEKKERSDAL MAIN TAXI RANK KHOMO-EA-HLABA (Origin), LENASIA & BARA MAIN TAXI RANK (STATRADE ROUTE MALL) (Destination) - GPWRDMGWTS0521(1000141001H200050390)FROM BEKKERSDAL MAIN RANK, RIGHT INTO KHOMO-EA-HLABA STREET, LOAD, THEN TURN LEFT INTO R28, THEN TURN LEFT INTO N12 LEADING TO JOHANNESBURG, THEN TURN RIGHT INTO R558 LEADING TO LENASIA, THEN TURN LEFT AND PROCEED OVER THE RAILWAY CROSSING, PROCEED TO MAIN RANK TRADE ROUTE MALL, DROP OFF, THEN BACK TO N12 LEADING TO JOHANNESBURG, THEN TURN LEFT INTO OLD POTCHEFSTROOM ROAD, STRAIGHT, PASS PROTEA GARDENS MALL, DROP OFF, PROCEED TO MOROKA POLICE STATION, DROP OFF ALONG THE ROAD, PROCEED TO PIMVILLE, DROP OFF, PROCEED TO BARAGWANATH TAXI RANK, DROP OFF AND LOAD AND RETURN THE SAME ROUTE.
- 7.1.1.3 BEKKERSDAL MAIN TAXI RANK KHOMO-EA-HLABA (Origin), WESTERN AREAS MINE MAIN TAXI RANK

(Destination) - GPWRDMGWTS0517(1000141001GV00050391)FROM BEKKERSDAL MAIN RANK KHOMO-EA-HLABA STREET, LOAD,TURN LEFT INTO R28 PROCEED, PROCEED PAST SIMUNYE SETTLEMENT, PROCEED TO FOUR WAY STOP, DROP OFF AND LOAD THEN TURN LEFT INTO N12, THEN TURN RIGHT INTO A PRIVATE ROAD LEADING STRAIGHT TO WESTERN AREAS MINE TAXI RANK, DROP OFF AND LOAD AND RETURN THE SAME ROUTE

7.1.1.3 BEKKERSDAL MAIN TAXI RANK KHOMO-EA-HLABA (Origin), WESTONARIA MAIN TAXI RANK (EDWARD STREET) (Destination) - GPWRDMGWTS0505(1000141001GU00050392)FROM BEKKERSDAL MAIN TAXI RANK, LOAD, TURN RIGHT INTO KHOMO-EA-HLABA STREET, PROCEED AND TURN LEFT INTO R28, PROCEED AND TURN RIGHT INTO VAN DER BEIJL STREET. DROP OFF AND PICK UP, PROCEED TO GRINAKER, DROP OFF AND PICK UP, THEN TURN LEFT TO RAILWAY CROSSING, THEN TURN RIGHT INTO INDUSTRIAL AREA INTO DARFCALL STREET, PROCEED AND TURN LEFT INTO EDWARD AVENUE, PROCEED AND TURN RIGHT INTO THE WESTONARIA EDWARD STREET TAXI RANK. DROP OFF AND LOAD.

RETURN THE SAM EROUTE

ALTERNATIVELY: FROM R28, DROP OFF AT REAKAGA ROAD, PROCEED AND TURN BACK INTO EDWARD STREET, PROCEED ON EDWARD AND DROP OFF ALONG THE ROAD, PROCEED UNTIL YOU EBTER THE WESTONARION EDWARD STREET TAXI RANK

RETURN: TURN RIGHT INTO FORBES STREET, TURN LEFT INTO BOTHA STREET, TURN RIGHT INTO EDWARD STREET, AND PROCEED THROUGH THE SAME ROUTE TO BEKKERSDAL MAIN TAXI RANK.

- 7.1.1.3 BEKKERSDAL MAIN TAXI RANK KHOMO-EA-HLABA (Origin), LEEUDOORN MINE TAXI RANK (Destination) -GPWRDMGWTS0511(1001H51001GY00051613)FROM BEKKERSDAL MAIN TAXI RANK, LOAD, TURN RIGHT INTO KHOMO-EA-HLABA STREET, PROCEED TO R28 ROAD, TURN LEFT INTO R28, THEN TURN RIGHT INTO N12, LEADING TO POTCHEFSTROOM, THEN TURN LEFT INTO A PRIVATE ROAD, DROP OFF AND LOAD, PROCEED PASS GLENHARVIE, THEN TURN RIGHT INTO A PRIVATE ROAD LEADING TO LEEUDORN MINE TAXI RANK DROP OFF AND LOAD AND RETURN THE SAME ROUTE.
- 7.1.1.3 WESTONARIA MAIN TAXI RANK (DAVIES STREET) (Origin), LIBANON MINE TAXI RANK (Destination) -GPWRDMGWTS0514(1000VO1001GZ00051614)FROM WESTONARIA DAVIES STREET TAXI RANK, LOAD, TURN LEFT INTO PRESIDENT STYN STREET, TURN RIGHT INTO BOTHA STREET WHICH JOINS BRIDGES STREET, THEN PROCEED STRAIGHT TO LIBANON MINE TAXI RANK. DROP OFF AND LOAD. AND RETURN THE SAME ROUTE
- 7.1.1.3 WESTONARIA MAIN TAXI RANK (DAVIES STREET) (Origin), CARLETONVILLE MAIN TAXI RANK (Destination) -GPWRDMGWTS0528(1000VO10000M10051617)FROM DAVIES STREET TAXI RANK, LOAD, PROCEED INTO ALLEN STREET, TURN RIGHT INTO BOTHA STREET, TURN LEFT INTO LIBANON GOLD MINE PRIVATE ROAD, THEN TURN RIGHT INTO N12 (JOHANNESBURG-POTCHEFSTROOM ROAD), THEN TURN RIGHT INTO R501, PROCEED PASS COROBRICK, DROP OFF, PROCEED TO EAST-DRIEFONTEIN ROAD, DROP OFF, PROCEED TO WEST-DRIEFONTEIN ROAD, DROP OFF, PROCEED TO FOUR WAY STOP, TURN INTO AGNEW STREET, PROCEED OVER RAILWAY LINE INTO AGATE STREET,PROCEED PASS ANNAN ROAD, THEN TURN INTO ONYX AVENUE, THEN TURN LEFT INTO CARLETONVILLE TAXI RANK, DROP OFF AND LOAD. AND BACK SAME ROUTE.

1) AOGPGP0122234 2) M TYATYEKA 5801046121089 6	3) 2943 DLAMINI STREET, BEKKERSDAL LOCATION, WESTONARIA, 1780 GREATER WESTONARIA TRANSPORT SERVICES	
 not available New OL 6) 	5) 1 x 15 (Seating) Gazette Number: GPGWR297(NEW APPLICATIONS) (05 Jul 2017)	

7.1.) Proposed List of Routes

- 7.1.1.) Minibus taxi-type service
- 7.1.1.1. BEKKERSDAL MAIN TAXI RANK KHOMO-EA-HLABA (Origin), WESTONARIA MAIN TAXI RANK (EDWARD STREET) (Destination) - GPWRDMGWTS0505(1000141001GU00050392)FROM BEKKERSDAL MAIN TAXI RANK, LOAD, TURN RIGHT INTO KHOMO-EA-HLABA STREET, PROCEED AND TURN LEFT INTO R28, PROCEED AND TURN RIGHT INTO VAN DER BEIJL STREET. DROP OFF AND PICK UP, PROCEED TO GRINAKER, DROP OFF AND PICK UP, THEN TURN LEFT TO RAILWAY CROSSING, THEN TURN RIGHT INTO INDUSTRIAL AREA INTO DARFCALL STREET, PROCEED AND TURN LEFT INTO EDWARD AVENUE, PROCEED AND TURN RIGHT INTO THE WESTONARIA EDWARD STREET TAXI RANK. DROP OFF AND LOAD.

RETURN THE SAM EROUTE

ALTERNATIVELY: FROM R28, DROP OFF AT REAKAGA ROAD, PROCEED AND TURN BACK INTO EDWARD STREET, PROCEED ON EDWARD AND DROP OFF ALONG THE ROAD, PROCEED UNTIL YOU EBTER THE WESTONARION EDWARD STREET TAXI RANK

RETURN: TURN RIGHT INTO FORBES STREET, TURN LEFT INTO BOTHA STREET, TURN RIGHT INTO EDWARD STREET, AND PROCEED THROUGH THE SAME ROUTE TO BEKKERSDAL MAIN TAXI RANK.

- 7.1.1.2. BEKKERSDAL MAIN TAXI RANK KHOMO-EA-HLABA (Origin), CARLETONVILLE MAIN TAXI RANK (Destination) -GPWRDMGWTS0529(10001410000M10050393)FROM BEKKERSDAL TAXI RANK ON KHOMO-EA-HLABA STREET, LOAD, TURN LEFT INTO R28, PROCEED PAST SIMUNYE SETTLEMENT UNTIL FOURWAY STOP (JOHANNESBURG-POTCHEFSTROOM). TURN RIGHT INTO N12 WEST, PROCEED AND TURN RIGHT INTO R501, PROCEED TO COROBRICK, DROP OFF, PROCEED TO EAST-DRIEFONTEIN ROAD, DROP OFF, PROCEED TO WEST-DRIEFONTEIN ROAD, DROP OFF, PROCEED TO FOURWAY STOP, TURN RIGHT INTO AGNEW ROAD, PROCEED OVER RAILWAY LINE INTO AGATE STREET, PROCEED PASS ANNAN ROAD, THEN TURN INTO ONXY AVENUE, AND THEN TURN LEFT INTO CARLETONVILLE TAXI RANK, DROP OFF AND LOAD AND BACK THE SAME ROUTE
- 7.1.1.3. BEKKERSDAL MAIN TAXI RANK KHOMO-EA-HLABA (Origin), LENASIA & BARA MAIN TAXI RANK (STATRADE ROUTE MALL) (Destination) GPWRDMGWTS0521(1000141001H200050390)FROM BEKKERSDAL MAIN RANK, RIGHT INTO KHOMO-EA-HLABA STREET, LOAD, THEN TURN LEFT INTO R28, THEN TURN LEFT INTO N12 LEADING TO JOHANNESBURG, THEN TURN RIGHT INTO R558 LEADING TO LENASIA, THEN TURN LEFT AND PROCEED OVER THE RAILWAY CROSSING, PROCEED TO MAIN RANK TRADE ROUTE MALL, DROP OFF, THEN BACK TO N12 LEADING TO JOHANNESBURG, THEN TURN LEFT INTO OLD POTCHEFSTROOM ROAD, STRAIGHT, PASS PROTEA GARDENS MALL, DROP OFF, PROCEED TO MOROKA POLICE STATION, DROP OFF ALONG THE ROAD, PROCEED TO PIMVILLE, DROP OFF, PROCEED TO BARAGWANATH TAXI RANK, DROP OFF AND LOAD AND RETURN THE SAME ROUTE.
- 7.1.1.4. BEKKERSDAL MAIN TAXI RANK KHOMO-EA-HLABA (Origin), WESTERN AREAS MINE MAIN TAXI RANK (Destination) - GPWRDMGWTS0517(1000141001GV00050391)FROM BEKKERSDAL MAIN RANK KHOMO-EA-HLABA STREET, LOAD,TURN LEFT INTO R28 PROCEED, PROCEED PAST SIMUNYE SETTLEMENT, PROCEED TO FOUR WAY STOP, DROP OFF AND LOAD THEN TURN LEFT INTO N12, THEN TURN RIGHT INTO A PRIVATE ROAD LEADING STRAIGHT TO WESTERN AREAS MINE TAXI RANK, DROP OFF AND LOAD AND RETURN THE SAME ROUTE
- 7.1.1.5. BEKKERSDAL MAIN TAXI RANK KHOMO-EA-HLABA (Origin), LERATON HOSPITAL TAXI RANK (Destination) -GPWRDMGWTS0531(1000141001H910050388)FROM BEKKERSDAL MAIN RANK, LOAD, TURN LEFT INTO KHOMO-EA-HLABA STREET, TURN LEFT INTO PANYA-PANYA STREET, PROCEED TO THE NORTH WEST EXIT, TURN RIGHT INTO THE ROAD BETWEEN R28 & R558, THEN STRAIGHT AND TURN LEFT INTO R559. THEN STRAIGHT AND PASS A FOURWAY STOP, AND LEFT INTO LERATONG HOSPITAL MAIN TAXI RANK, DROP OFF AND LOAD. AND RETURN SAME ROUTE
- 7.1.1.6. BEKKERSDAL MAIN TAXI RANK KHOMO-EA-HLABA (Origin), COOKE 1, 2,3 & DOORNKOP MINE TAXI RANK (Destination) - GPWRDMGWTS0530(1000141001HA10050389)FROM BEKKERSDAL MAIN RANK, LOAD, TURN LEFT INTO KHOMO-EA-HLABA STREET, TURN LEFT INTO PANYA-PANYA STREET, THEN PROCEED TOWARDS THE NORTH-WEST, EXIT INTO THE ROAD BETWEEN R28 & R559, THEN TURN RIGHT INTO COOKE 2 MINE RANK, DROP OFF AND LOAD, PROCEED TO COOKE 3 MINE RANK, DROP OFF AND LOAD,PROCEED TO COOKE 1 MINE RANK, DROP OFF AND LOAD,RETURN BACK TO R559, PROCEED AND TURN LEFT INTO R558, PROCEED AND RETURN THE SAME ROUTE TO BEKKERSDAL
- 7.1.1.7. BEKKERSDAL MAIN TAXI RANK KHOMO-EA-HLABA (Origin), JOHANNESBURG WANDERES MAIN RANK (Destination) - GPWRDMGWTS0524(1000141001H600050394)FROM BEKKERSDAL TAXI RANK, LOAD, PROCEED INTO KHOMO-EA-HLABA STREET, PROCEED PASS BEKKERSDAL WEST CLINIC UNTIL STOP SIGN, TURN RIGHT INTO R28. AT THE FOUR-WAY STOP, TURN LEFT INTO N12, PROCEED PASS ZUURBEKOM GARAGE, DROP OFF AND PICK UP, PROCEED TO LENZ N12 ROBOT, DROP OFF ALONG THE ROAD, PROCEED PASS THE SOWETO TURN-OFF, PROCEED ON N12, TURN LEFT INTO M2 EAST AND THEN TURN INTO RISSIK STREET. TURN RIGHT INTO BREE STREET AND THEN TURN LEFT INTO WANDERERS STREET, PROCEED AND ENTER WANDERES TAXI RANK. DROP OFF AND LOAD AND BACK THE SAME ROUTE.
- 7.1.1.8. BEKKERSDAL MAIN TAXI RANK KHOMO-EA-HLABA (Origin), MACHAENENG TAXI RANK (Destination) -GPWRDMGWTS0547(1000141001H800050395)FROM BEKKERSDAL TAXI RANK, LOAD, TURN LEFT INTO KHOMO-EA-HLABA STREET, PROCEED AND TURN LEFT INTO R28 TO VEREENIGING, PROCEED AND PASS THE JHB-POTCH FOUR-WAY STOP. PROCEED ON R28 AND TURN LEFT INTO GOLDEN HIGHWAY, AND TURN RIGHT INTO EVATON. COLLECT HAWKERS FROM THE FOLLOWING ADDRESS – 293 AVENDAL RD, 276 BATES ROAD,

293 WEST ROAD, 380 AVONDAL ROAD, 277 AVONDAL RD BACK THE SAME ROUTE

- 7.1.1.9. WESTONARIA MAIN TAXI RANK (FORGES STREET) (Origin), RANDFONTEIN STATION MAIN TAXI RANK (Destination) - GPWRDMGWTS0501(1001GT1001G110050397)FROM WESTONARIA FORBES STREET MAIN TAXI RANK, LOAD, PROCEED INTO FORBES STREET, PROCEED INTO BOTHA STREET, PROCEED TO EDWARD STREET, PROCEED INTO R28, DROP-OFF AND LOAD NEXT TO SEGAETSHO ROAD, PROCEED TO NGQONYELA STREET, DROP -OFF AND PICK UP, PROCEED TO FOUR WAYS STOP, DROP OFF, PROCEED TO RANDFONTEIN MAIN REEF ROAD AND THEN TURN LEFT INTO TWEEDE STREET, TURN RIGHT INTO VILLAGE STREET, DROP OFF, PROCEED TO SUTHERLAND STREET, TURN RIGHT INTO RANDFONTEIN STATION MAIN TAXI RANK, DROP OFF AND LOAD. RETURN THE SAME ROUTE
- 7.1.1.1 BEKKERSDAL MAIN TAXI RANK KHOMO-EA-HLABA (Origin), RANDFONTEIN STATION MAIN TAXI RANK (Destination) - GPWRDMGWTS0525(1000141001G110050398)FROM KHOMO-EA-HLABA STREET, LOAD, TURN RIGHT INTO R28 TO RANDFONTEIN, PROCEED TO PELZVALLEY ROAD, DROP OFF AND PICK UP ALONG THE ROAD, PROCEED TO SEGAETSHO ROAD, DROP OFF AND PICK UP, PROCEED TO NGQONYELA STREET, DROP OFF AND PICK UP, PROCEED TO FOUR WAY STOP, DROP OFF, PROCEED TO RANDFONTEIN MAIN REEF ROAD, TURN LEFT INTO TWEEDE STREET, AND TURN RIGHT INTO VILLAGE STREET, DROP OFF, PROCEED TO SUTHERLAND STREET, TURN LEFT AND ENTER RANDFONTEIN STATION MAIN TAXI RANK, DROP OFF AND LOAD AND RETURN SAME ROUTE.
- 7.1.1.1 WESTONARIA MAIN TAXI RANK (DAVIES STREET) (Origin), LEEUDOORN MINE TAXI RANK (Destination) -GPWRDMGWTS0512(1000VO1001GY00050399)FROM WESTONARIA DAVIES STREET MAIN RANK, LOAD, TURN LEFT INTO PRESIDENT STEIN STREET, PROCEED AND TURN RIGHT INTO VAN BIEBEEK STREET, TURN RIGHT INTO JAN BLIGNAUT ROAD, PROCEED AND JOIN N12 LEADING TO POTCEFSTROOM, THEN TURN LEFT INTO A PRIVATE ROAD, DROP OFF AND LOAD, PROCEED PASS GLENHARVIE, THEN TURN RIGHT INTO A PRIVATE ROAD LEADING TO LEEUDORN MINE TAXI RANK, DROP OFF AND LOAD AND RETURN THE SAME ROUTE
- 7.1.1.1 WESTONARIA MAIN TAXI RANK (DAVIES STREET) (Origin), POORTJIE MAIN TAXI RANK (Destination) -GPWRDMGWTS0515(1000VO1001H000050400)FROM WESTONARIA DAVIES STREET RANK, LOAD, PROCEED INTO PRESIDENT STREET, PROCEED INTO NEPTUNUS STREET, THEN TURN RIGHT INTO R28, PROCEED PASS FOUR WAY STOP, ALONG R28 DROP OFF, PROCEED TO ENGEN GARAGE DROP OFF AND PICK UP, PROCEED TO JACHFONTEIN, DROP OFF AND PICK UP, PROCEED AND TURN LEFT INTO A ROAD LEADING TO POORTJIE MAIN RANK, DROP OFF AND LOAD AND RETURN THE SAME ROUTE
- 7.1.1.1 BEKKERSDAL MAIN TAXI RANK KHOMO-EA-HLABA (Origin), WESTERN AREAS MINE MAIN TAXI RANK (Destination) - GPWRDMGWTS0538(1000VO1001GV00050401)FROM BEKKERSDAL MAIN TAXI RANK, LOAD, TURN LEFT INTO KHOMO-EA-HLABA STREET, TURN LEFT INTO R28, PROCEED PAST SIMUNYE SETTLEMENT, TURN LEFT INTO N12, THEN TURN RIGHT INTO PRIVATE ROAD LEADING TO WESTERN AREAS MINE TAXI RANK, DROP OFF AND LOAD. AND RETURN THE SAME ROUTE
- 7.1.1.1 WESTONARIA MAIN TAXI RANK (DAVIES STREET) (Origin), ELISBURG MINE TAXI RANK (Destination) -GPWRDMGWTS0509(1000VO1001GW00050402)FROM WESTONARIA DAVIES STREET RANK, LOAD, PROCEED INTO PRESIDENT STREET, PROCEED INTO VAN RIEBEECK STREET, PROCEED INTO NEPTUNUS STREET, THEN TURN RIGHT INTO R28, PROCEED PASS FOUR WAY STOP, DROP OFF AND PICK UP ALONG R28, PROCEED INTO R28 ROAD LEADING TO VEREENIGING, THEN TURN RIGHT INTO A PRIVATE ROAD PASSING HILLSHAVEN, DROP OFF AND PICK UP, THEN PROCEED INTO D1520 ROAD, TURN LEFT INTO A PRIVATE ROAD LEADING TO ELISBURG MINE TAXI RANK. DROP OFF AND LOAD AND RETURN THE SAME ROUTE.
- 7.1.1.1 WESTONARIA MAIN TAXI RANK (DAVIES STREET) (Origin), LENASIA & BARA STATION MAIN TAXI RANK (TRADE ROUTE MALL) (Destination) - GPWRDMGWTS0522(1000VO1001H300050403)FROM WESTONARIA DAVIES STREET RANK, LOAD, PROCEED INTO PRESIDENT STREET, PROCEED INTO VAN RIEBEECK STREET, PROCEED INTO NEPUTUNUS STREET, TURN RIGHT INTO R28, THEN LEFT INTO N12, PROCEED TO ZUURBEKOM GARAGE, DROP OFF AND LOAD, PROCEED INTO R558, LEADING TO LENASIA, PROCEED OVER THE RAILWAY CROSSING, PROCEED TO TRADE ROUTE MALL MAIN RANK, DROP OFF BACK, RETURN BACK TO N12 LEADING TO JOHANNESBURG, THEN TURN LEFT INTO OLD POTCHEFSTROOM ROAD, PROCEED TO PROTEA GARDEN MALL, DROP OFF, PROCEED TO MOROKA POLICE STATION, DROP OFF ALONG THE ROAD, PROCEED TO PIMVILLE, DROP OFF ALONG THE ROAD , PROCEED TO BARAGWANATH TAXI RANK, DROP OFF AND LOAD.

AND RETURN THE SAME ROUTE

7.1.1.1 WESTONARIA MAIN TAXI RANK (DAVIES STREET) (Origin), KLOOF MINE TAXI RANK (Destination) -

GPWRDMGWTS0510(1000VO1001GX00050404)FROM WESTONARIA DAVIES STREET TAXI RANK, LOAD, TURN LEFT INTO PRESIDENT STYN STREET, TURN RIGHT INTO VAN RIEBEECK STREET, TURN RIGHT INTO JAN BLIGNAUT STREET, THEN TURN RIGHT INTO N12 LEADING TO POTCHEFSTROOM, THEN TURN LEFT INTO A PRIVATE ROAD, DROP OFF AND PICK UP, TURN LEFT INTO BURNSKLOOF DRIVE, DROP OFF NEXT TO TOTAL GARAGE, PROCEED AND TURN LEFT INTO WATERKLOOF STREET, PROCEED PASS FOURWAY STOP, TURN RIGHT INTO BLOMSKLOOF DRIVE, PROCEED AND DROP OFF, NDPICK UP AT SPAR, PROCEED AND TURN RIGHT INTO DE VILLIERSKLOOF STREET, DROP OFF, PROCEED AND TURN LEFT INTO BORD OFF, TURN BACK AT PINE STREET, AND RETURN ALONG PROTEA AVENUE, TURN LEFT INTO GLENHARVIE ROAD, PROCEED AND TURN RIGHT INTO THE MINE MAIN OFFICES, PROCEED AND TURN LEFT NEXT TO THE KLOOF OLD POST OFFICES, PROCEED AND TURN RIGHT INTO THE MINE MAIN GATE, PROCEED INTO THE MINE TAXI RANK, DROP OFF AND LOAD.RETURN THE SAME ROUTE

- 7.1.1.1 WESTONARIA MAIN TAXI RANK (EDWARD STREET) (Origin), COOKE 3 MINE TAXI RANK (Destination) -GPWRDMGWTS0527(1001GU1001HB10050405)FROM WESTONARIA EDWARD STREET MAIN TAXI RANK, LOAD, TURN RIGHT FORBES STREET, PROCEED AND TURN LEFT INTO VAN REEBIEK STREET, TURN LEFT INTO NEPTUNUS STREET, TURN RIGHT INTO R28, TURN LEFT INTO N12, PROCEED PASS SIMUNYE EXT 4, TURN LEFT INTO COOK SECTION PRIVATE RD, PROCEED ACROSS RAILWAY LINE, PROCEED AND ENTER COOK 3 MINE TAXI RANK, DROP OFF AND LOAD. RETURN THE SAME ROUTE
- 7.1.1.1 WESTONARIA MAIN TAXI RANK (DAVIES STREET) (Origin), VENTERSPOST AND TOWNSHIP PICK UP POINT NEXT TO POST OFFICE (Destination) - GPWRDMGWTS0520(1001GU1001H100050406)FROM WESTONARIA FORBES RANK, LOAD, TURN LEFT INTO FORBES STREET, THEN LEFT INTO CONDRINGTON STREET, THEN RIGHT OVER THE RAILWAY CROSSING, PROCEED AND TURN LEFT INTO VANDERBIJL STREET, PROCEED STRAIGHT TO VENTERPOST MINE, DROP OFF AND LOAD, THEN PROCEED TO VENTERPOST TOWNSHIP, DROP OFF AND LOAD. AND RETURN THE SAME ROUTE.
- 7.1.1.1 WESTONARIA MAIN TAXI RANK (DAVIES STREET) (Origin), RANDFONTEIN STATION MAIN TAXI RANK (Destination) - GPWRDMGWTS0526(1001GT1001G110050407)FROM FORBES STREET TAXI RANK, LOAD, PROCEED INTO FORBES STREET, PROCEED INTO BOTHA STREET, PROCEED UP TO EDWARDS STREET, TURN RIGHT INTO R28, PROCEED TO PEZVALLEY ROAD, DROP OFF, PROCEED TO SEGAETSHO ROAD DROP OFF, PROCEED TO NGQONYELA STREET, DROP OFF, PROCEED TO FOUR-WAY STOP, DROP OFF, PROCEED TO MAIN REEF ROAD IN RANDFONTEIN, TURN LEFT INTO TWEEDE STREET, TURN RIGHT INTO VILLAGE STREET, DROP OFF, PROCEED TO SUTHERLAND STREET, TURN LEFT INTO RANDFONTEIN STATION TAXI RANK, DROP OFF AND LOAD AND RETURN THE SAME ROUTE.
- 7.1.1.2 BEKKERSDAL MAIN TAXI RANK KHOMO-EA-HLABA (Origin), LEEUDOORN MINE TAXI RANK (Destination) -GPWRDMGWTS0511(1001H51001GY00051613)FROM BEKKERSDAL MAIN TAXI RANK, LOAD, TURN RIGHT INTO KHOMO-EA-HLABA STREET, PROCEED TO R28 ROAD, TURN LEFT INTO R28, THEN TURN RIGHT INTO N12, LEADING TO POTCHEFSTROOM, THEN TURN LEFT INTO A PRIVATE ROAD, DROP OFF AND LOAD, PROCEED PASS GLENHARVIE, THEN TURN RIGHT INTO A PRIVATE ROAD LEADING TO LEEUDORN MINE TAXI RANK DROP OFF AND LOAD AND RETURN THE SAME ROUTE.
- 7.1.1.2 WESTONARIA MAIN TAXI RANK (DAVIES STREET) (Origin), LIBANON MINE TAXI RANK (Destination) -GPWRDMGWTS0514(1000VO1001GZ00051614)FROM WESTONARIA DAVIES STREET TAXI RANK, LOAD, TURN LEFT INTO PRESIDENT STYN STREET, TURN RIGHT INTO BOTHA STREET WHICH JOINS BRIDGES STREET, THEN PROCEED STRAIGHT TO LIBANON MINE TAXI RANK. DROP OFF AND LOAD. AND RETURN THE SAME ROUTE
- 7.1.1.2 WESTONARIA MAIN TAXI RANK (DAVIES STREET) (Origin), CARLETONVILLE MAIN TAXI RANK (Destination) -GPWRDMGWTS0528(1000VO10000M10051617)FROM DAVIES STREET TAXI RANK, LOAD, PROCEED INTO ALLEN STREET, TURN RIGHT INTO BOTHA STREET, TURN LEFT INTO LIBANON GOLD MINE PRIVATE ROAD, THEN TURN RIGHT INTO N12 (JOHANNESBURG-POTCHEFSTROOM ROAD), THEN TURN RIGHT INTO R501, PROCEED PASS COROBRICK, DROP OFF, PROCEED TO EAST-DRIEFONTEIN ROAD, DROP OFF, PROCEED TO WEST-DRIEFONTEIN ROAD, DROP OFF, PROCEED TO FOUR WAY STOP, TURN INTO AGNEW STREET, PROCEED OVER RAILWAY LINE INTO AGATE STREET,PROCEED PASS ANNAN ROAD, THEN TURN INTO ONYX AVENUE, THEN TURN LEFT INTO CARLETONVILLE TAXI RANK, DROP OFF AND LOAD. AND BACK SAME ROUTE.
- 7.1.1.2 BEKKERSDAL MAIN TAXI RANK KHOMO-EA-HLABA (Origin), ELISBURG MINE TAXI RANK (Destination) -GPWRDMGWTS0537(1000141001GW00050386)FROM BEKKERSDAL MAIN RANK, LOAD, TURN LEFT INTO KHOMO-EA-HLABA STREET, PROCEED AND TURN LEFT INTO R28,TURN RIGHT INTO N12, PROCEED STRAIGHT UNTIL TURNING RIGHT INTO ROAD PASSING HILLSHAVEN, TURN LEFT INTO ROAD LEADING TO ELISBURG MINE TAXI RANK, DROP OFF AND LOAD AND RETURN BACK TO BEKKERSDAL PASS WESTONARIA

- 7.1.1.2 BEKKERSDAL MAIN TAXI RANK KHOMO-EA-HLABA (Origin), VENTERSPOST AND TOWNSHIP PICK UP POINT NEXT TO POST OFFICE (Destination) - GPWRDMGWTS0532(1000141001H100050387)FROM BEKKERSDAL MAIN RANK, LOAD, TURN LEFT INTO KHOMO-EA-HLABA STREET, PROCEED STRAIGHT AND PASS THE R28, TURN RIGHT INTO A ROAD LEADING TO VENTERSPOST, PROCEED AND DROP OFF AT STOP SIGN, TURN RIGHT INTO VENTERSPOST PRIVATE ROAD, PROCEED AND ENTER VENTERSPOST TOWNSHIP TEMPORARY TAXI RANK NEXT TO POST OFFICE, DROP OFF AND LOAD. RETURN BACK THE SAME ROUTE
- 7.1.1.2 BEKKERSDAL MAIN TAXI RANK KHOMO-EA-HLABA (Origin), KLOOF MINE TAXI RANK (Destination) -GWRDMGWTS0536(1000141001GX00050384)FROM BEKKERSDAL MAIN RANK, LOAD, TURN LEFT INTO KHOMO-EA-HLABA STREET, PROCEED AND TURN LEFT INTO R28, TURN RIGHT INTO N12, THEN TURN LEFT INTO ROAD PASSING GLENHARVIE, THEN TURN LEFT INTO PRIVATE ROAD LEADING STRAIGHT TO KLOOF MINE TAXI RANK, DROP OFF AND LOAD AND RETURN BACK SAME ROUTE
- 7.1.1.2 BEKKERSDAL MAIN TAXI RANK KHOMO-EA-HLABA (Origin), CARLETONVILLE MAIN TAXI RANK (Destination) -GPWRDMGWTS0535(10001410000M10050385)FROM BEKKERSDAL MAIN RANK, LOAD, TURN LEFT INTO KHOMO-EA-HLABA STREET, PROCEED AND TURN LEFT INTO R28, PROCEED TILL FOUR-WAY STOP (JHB-POTCH), TURN RIGHT INTO N12 WEST, PROCEED AND TURN RIGHT INTO R501, PROCEED UNTIL FOUR-WAY STOP, TURN RIGHT INTO ADNEW STREET, PROCEED OVER RAILWAY LINE INTO AGATE STREET, PROCEED ACROSS ANNAN ROAD, PROCEED INTO ONXY AVENUE, THEN TURN LEFT INTO CARLETONVILLE TAXI RANK, DROP OFF AND LOAD AND BACK THE SAME ROUTE
- 7.1.1.2 BEKKERSDAL MAIN TAXI RANK KHOMO-EA-HLABA (Origin), LEEUDOORN MINE TAXI RANK (Destination) -GPWRDMGWTS0533(1000141001GY00050382)FROM BEKKERSDAL MAIN RANK, LOAD, TURN LEFT INTO KHOMO-EA-HLABA STREET, PROCEED AND TURN LEFT INTO R28, THEN TURN RIGHT INTO N12, TURN LEFT INTO PRIVATE ROAD PASSING GLENHARVIE, THEN TURN RIGHT INTO LEEUDORN MINE TAXI RANK, DROP OFF AND LOAD. AND RETURN SAME ROUTE
- 7.1.1.2 BEKKERSDAL MAIN TAXI RANK KHOMO-EA-HLABA (Origin), LIBANON MINE TAXI RANK (Destination) -GPWRDMGWTS0534(1000141001GZ00050383)FROM BEKEKRSDAL MAIN RANK, LOAD, TURN LEFT INTO KHOMO-EA-HLABA STREET, PROCEED AND TURN LEFT INTO R28, TURN RIGHT INTO VANDERBIJL STREET, TURN LEFT AND PROCEED OVER RAILWAY LINE, TURN RIGHT INTO BRIDGES STREET, THEN PROCEED STRAIGHT TO LIBANON MINE TAXI RANK, DROP OFF AND LOAD RETURN USING SAME ROUTE BACK TO BEKKERSDAL
- 7.1.1.2 BEKKERSDAL MAIN TAXI RANK KHOMO-EA-HLABA (Origin), POORTJIE MAIN TAXI RANK (Destination) -GPWRDMGWTS0516(1000141001H000050380)FROM BEKKERSDAL MAIN RANK KHOMO-EA-HLABA STREET, LOAD, TURN LEFT INTO R28, PROCEED PAST SIMUNYE SETTLEMENT, PROCEED PASS FOUR WAY STOP, PROCEED ALONG R28 TO ENGEN GARAGE, DROP OFF AND PICK UP, THEN PROCEED STRAIGHT ALONG A ROAD LEADING TO VEREENIGING THEN TURN LEFT INTO A ROAD LEADING TO POORTJIE TAXI RANK, DROP OFF AND LOAD AND RETURN THE SAME ROUTE.
- 7.1.1.3 WESTONARIA MAIN TAXI RANK (DAVIES STREET) (Origin), WESTERN AREAS MINE MAIN TAXI RANK (Destination) - GPWRDMGWTS0508(1000141001GV00050381)FROM WESTONARIA DAVIES STREET RANK, LOAD, PROCEED INTO PRESIDENT STREET, PROCEED INTO VAN RIEBECK STREET, PROCEED INTO NEPTUNUS STREET, THEN TURN RIGHT INTO R28, PROCEED AND TURN LEFT INTO N12, THEN TURN RIGHT INTO A PRIVATE ROAD LEADING STRAIGHT TO WESTERN AREAS MINE TAXI RANK, DROP OFF AND LOAD AND RETURN THE SAME ROUTE.
- 7.1.1.3 BEKKERSDAL MAIN TAXI RANK KHOMO-EA-HLABA (Origin), KLOOF MINE TAXI RANK (Destination) -GPWRDMGWTS0519(1001H51001GX00050378)FROM BEKKERSDAL MAIN RANK INTO KHOMO-EA-HLABA STREET, LOAD, TURN LEFT INTO R28, PROCEED PAST SIMUNYE SETTLEMENT INTO FOURWAY STOP, THEN TURN RIGHT INTO N12, PROCEED TILL PROTEA, DROP OFF AND LOAD ALONG THE ROAD, PROCEED TILL LIBANON PRIVATE ROAD, DROP OFF AND PICK UP ALONG THE ROAD, PROCEED AND TURN LEFT INTO GLENHARVIE PRIVATE ROAD, PROCEED AND TURN LEFT INTO BARNSKLOOF DRIVE, DROP OFF AND PICK UP NEXT TO TOTAL GARAGE, PROCEED AND DROP OFF ALONG THE ROAD TILL STOP SIGN, THEN TURN LEFT INTO WATERSKLOOF STREET, PROCEED PASSING FOUR-WAY STOP, TURN RIGHT INTO BLOMSKLOOF STREET, DROP OFF AND PICK UP AT SPAR, PROCEED AND TURN RIGHT INTO DEVILLIERS KLOOF STREET, DROP OFF AND PICK UP AT SPAR, PROCEED AND TURN LEFT INTO GLENHARVIE/KLOOF STREET, DROP OFF AND PICK UP TILL T-JUNCTION, TURN LEFT INTO PROTEA STREET, PROCEED AND DROP OFF/PICK UP TILL PINE STREET AND RETURN THE SAME ROUTE, TURN LEFT INTO GLENHARVIE/KLOOF PRIVATE ROAD, PROCEED PASS KLOOF MINE OFFICES, DROP OFF AND PICK UP ALONG THE ROAD, PROCEED TO THREE WAY STOP AND TURN LEFT INTO KLOOF MINE TAXI RANK, DROP OFF AND LOAD AND BACK THE SAME

ROUTE.

- 7.1.1.3 BEKKERSDAL MAIN TAXI RANK KHOMO-EA-HLABA (Origin), ELISBURG MINE TAXI RANK (Destination) -GPWRDMGWTS0518(1000141001GW00050379)FROM BEKKERSDAL MAIN RANK INTO KHOMO-EA-HLABA STREET, LOAD; PROCEED TO R28 ROAD, TURN LEFT INTO R28, THEN PROCEED STRAIGHT AND CROSS THE FOUR WAY STOP, DROP OFF AND PICK UP, THEN TURN RIGHT INTO A ROAD WHICH PASSES HILLSHAVEN, THEN TURN LEFT INTO A ROAD LEADING TOWARD THE MINE AND TURN LEFT INTO A PRIVATE MINE ROAD LEADING TO ELISBURG MINE RANK AND RETURN THE SAME ROUTE
- 7.1.1.3 BEKKERSDAL MAIN TAXI RANK KHOMO-EA-HLABA (Origin), LIBANON MINE TAXI RANK (Destination) -GPWRDMGWTS0513(1001H51001GZ00050376)FROM BEKEKRSDAL MAIN RANK, LOAD, TURN LEFT INTO KHOMO-EA-HLABA STREET, PROCEED TO R28 ROAD,TURN LEFT INTO R28, TURN RIGHT INTO VANDERBIJL STREET, TURN LEFT AND PROCEED OVER THE RAIL-WAY CROSSING,THEN TURN RIGHT AND LEFT THEN PROCEED STRAIGHT AND TURN RIGHT INTO BRIDGES STREET, PROCEED STRAIGHT TO LIBANON MINE TAXI RANK, DROP OFF AND LOAD RETURN USING SAME ROUTE BACK TO BEKKERSDAL
- 7.1.1.3 BEKKERSDAL MAIN TAXI RANK KHOMO-EA-HLABA (Origin), POORTJIE MAIN TAXI RANK (Destination) -GWRDMGWTS0539(1001H51001H000050377)FROM BEKKERSDAL KHOMO-EA-HLABA TAXI RANK, LOAD, TURN LEFT INTO KHOMO-EA-HLABA STREET, PROCEED AND TURN LEFT INTO R28, PROCEED PASS FOURWAY STOP (JHB-POTCH), PROCEED ON R28 AND ENTER POORTJIE MAIN TAXI RANK, DROP OFF AND LOAD AND BACK USING SAME ROUTE TO BEKKERSDAL VIA WESTONARIA

1) AOGPGP0122258 2) NJ MONTSHO 4008025422089 8		3) 4575 THEMBA DRIVE, KAGISO 2, MOGALE CITY, KRUGERSDORP, 1754 GREATER KRUGERSDORP TAXI ASSOCIATION		
 4) not available 6) 	New OL	5) 1 x 15 (Seating) Gazette Number:) GPGWR297(NEW APPLICATIONS) (05 Jul 2017)	

- 7.1.) Proposed List of Routes
- 7.1.1.) Minibus taxi-type service
- 7.1.1.1. Kagiso Ext 12 Main Taxi Rank (Origin), Leratong Hospital Main Taxi Rank (Destination) -
- GPWRDMGKTA0418(1001FC1000CO00050130)FROM KAGISO EXT 12 MAIN TAXI RANK, LOAD, TURN RIGHT INTO GEBA STREET, PROCEED AND TURN RIGHT INTO MAIN REEF ROAD, PROCEED AND TURN LEFT INTO ADCOCK STREET, TURN LEFT INTO THE LERATONG HOSPITAL MAIN TAXI RANK, DROP OFF AND LOAD.RETURN BACK USING SAME ROUTE
- 7.1.1.2. Kagiso Ext 12 Main Taxi Rank (Origin), CHAMDOR PILLANS STREET DROP OFF AND PICK UP POINT (Destination) -GPWRDMGKTA0419(1001FC1001FE00050131)FROM KAGISO EXT 12 MAIN TAXI RANK, LOAD, TURN RIGHT INTO GEBA STREET, TURN LEFT INTO JACOB STREET, PROCEED AND TURN RIGHT INTO FRANSEN STREET, TURN LEFT INTO MCLEAN STREET AND TURN LEFT INTO PILLANS STREET, DROP OFF AND LOAD, PROCEED AND TURN LEFT INTO JACOB STREET, TURN RIGHT INTO GEBA AND PROCEED TO KAGISO EXT 12 MAIN TAXI RANK.
- 7.1.1.3. KAGISO EXT 12, 13, 14 MAIN TAXI RANK AT GEBA STREET (Origin), Monument Shopping Center Taxi Rank (Krugersdorp) (Destination) - GPWRDMGKTA0417(1001FF1000CW00050132)FROM KAGISO EXT 12, 13, 14 MAIN TAXI RANK AT GEBA STREET, LOAD, TURN RIGHT INTO GEBA STREET, TURN LEFT INTO JACOB STREET, AND TURN RIGHT FRASEN STREET, TURN RIGHT INTO MCLEAN, TURN LEFT INTO ADCOCK STREET, PROCEED PASS MAIN STREET, TURN RIGHT INTO BARRAT STREET, TURN LEFT INTO VOORTREKKER ROAD, PROCEED AND TURN RIGHT INTO MONUMENT SHOPPING COMPLEX MAIN TAXI RANK, DROP OFF AND LOAD, RETURN USING THE SAME ROUTE BACK TO KAGISO EXT 12, 13 AND 14 TAXI RANK AT GEBA STREET.
- 7.1.1.4. KAGISO EXT 6 TEMPORARY ALLOCATED TAXI RANK (BOMENO STREET) (Origin), LERATONG HOSPITAL MAIN TAXI RANK (Destination) - GPWRDMGKTA0421(1001FH1001FB00050133)FROM KAGISO EXT 6 TEMPORARY ALLOCATED TAXI RANK, LOAD, PROCEED INTO BOMENO STREET, TURN LEFT INTO UTHWANONG STREET, PROCEED AND TURN RIGHT INTO GEBA STREET, TURN LEFT INTO MAIN REEF ROAD, TURN LEFT INTO ADCOCK STREET, PROCEED AND TURN LEFT INTO LERATONG HOSPITAL MAIN TAXI RANK, DROP OFF AND LOAD.RETURN USING SAME ROUTE.
- 7.1.1.5. Kagiso Ext 12 Main Taxi Rank (Origin), LUIPAARDSVLEI STATION MAIN TAXI RANK (Destination) -GPWRDMGKTA0416(1001FC1000CV00050134)FROM KAGISO EXT.12 MAIN TAXI RANK, LOAD, TURN RIGHT INTO

GEBA STREET, PROCEED AND TURN LEFT INTO JACOB STREET, PROCEED AND TURN RIGHT INTO FRANSEN STREET, PROCEED AND TURN RIGHT INTO MACLEAN STREET, PROCEED AND TURN LEFT INTO ADCOCK STREET, PROCEED PASS MAIN REEF ROAD, TURN LEFT INTO BARRAT ROAD, TURN LEFT INTO THE LUIPAARDSVLEI STATION MAIN TAXI RANK, DROP OFF AND LOAD. RETURN USING THE SAME ROUTE BACK TO KAGISO MAIN TAXI RANK

- 7.1.1.6. Kagiso Main Taxi Rank (Kagiso) (Origin), Leratong Hospital Main Taxi Rank (Destination) -GPWRDMGKTA0423(1000CB1000CO00050135)FROM KAGISO MAIN TAXI RANK, LOAD, TURN LEFT INTO KAGISO AVENUE, PROCEED TO KAGISO MALL, DROP OFF, TURN LEFT INTO MAIN REEF AND TURN LEFT NTO ADCOCK STREET, PROCEED AND TURN LEFT INTO LERATONG HOSPITAL MAIN TAXI RANK, DROP OFF AND LOAD. RETURN USING SAME ROUTE.
- 7.1.1.7. KAGISO MAIN TAXI RANK (SONOP GARAGE) (Origin), Johannesburg Temporary allocated Taxi Rank (C/o Plein and King George Street) (Destination) - GPWRDMGKTA0404(1001F91001F710050136)FROM KAGISO MAIN TAXI RANK, LOAD, TURN RIGHT INTO KAGISO AVENUE, PROCEED AND JOIN TUDOR ROAD. TURN LEFT INTO STATION STREET AND TURN RIGHT INTO WINDSOR ROAD, PROCEED AND TURN LEFT INTO LUIPAARD STREET, TURN RIGHT INTO BARRAT ROAD, PROCEED INTO ONTDEKKERS ROAD, PROCEED INTO SMITH STREET, TURN RIGHT INTO KING GEORGE STREET, TURN RIGHT INTO NOORD STREET, DROP OFF AND LOAD.
- 7.1.1.8. Kagiso Main Taxi Rank (Kagiso) (Origin), Chamdor Industrial area (* Round route back to origin) (Destination) -GPWRDMGKTA0403(1000CB1001F600050137)FROM KAGISO MAIN TAXI RANK, LOAD, TURN RIGHT INTO KAGISO AVENUE, TURN RIGHT INTO JACOB STREET, PROCEED AND TURN LEFT INTO FRANSEN STREET, PROCEED AND TURN RIGHT INTO MACLEAN STREET, TURN RIGHT INTO ADCOCK STREET IN CHAMDOR, DROP OFF AND LOAD, TURN BACK AND RETURN BACK USING SAME ROUTE TO KAGISO MAIN TAXI RANK.
- 7.1.1.9. Leratong Hospital Main Taxi Rank (Origin), WITPOORTJIE SHOPPING CENTER MAIN TAXI RANK (Destination) -GPWRDMGKTA0420(1000CO1001FI00050138)FROM LERATONG HOSPITAL MAIN TAXI RANK, LOAD, TURN LEFT INTO ADCOCK STREET, TURN RIGHT INTO SHANNON STREET, TURN LEFT INTO BELL STREET, TURN RIGHT INTO DUBLIN STREET AND TURN RIGHT INTO OLIVER STREET, PROCEED UNTIL PICK N' PAY SHOPPING CENTRE, DROP OFF AND LOAD. RETURN BACK USING SAME ROUTE
- 7.1.1.1 Leratong Hospital Main Taxi Rank (Origin), CHAMDOR DROP OFF AND PICK UP POINT AT FRANSEN STREET (Destination) - GPWRDMGKTA0412(1000CO1001FD00050139)FROM LERATONG HOSPITAL MAIN TAXI RANK, LOAD, TURN LEFT INTO ADCOCK STREET, TURN LEFT INTO MCLEAN STREET, PROCEED AND TURN LEFT INTO FRANSEN STREET, TURN LEFT INTO JACOB STREET AND TURN RIGHT INTO ADCOCK AVENUE, PROCEED AND TURN RIGHT INTO LERATONG HOSPITAL MAIN TAXI RANK.DROP OFF AND PICK UP ALONG THE ROUTE
- 7.1.1.1 KAGISO MAIN TAXI RANK (SONOP GARAGE) (Origin), LERATONG HOSPITAL MAIN TAXI RANK (Destination) -GPWRDMGKTA0410(1001F91001FB00050140)FROM KAGISO SONOP MAIN TAXI RANK, LOAD, TURN RIGHT INTO SEBENZISA STREET, TURN LEFT INTO MOOROSI, TURN LEFT INTO THEMBA STREET, AND TURN LEFT INTO KAGISO AVENUE, AND TURN RIGHT INTO SEBENZISA STREET, AND TURN LEFT INTO GEBA STREET, AND TURN RIGHT INTO JACOB STREET, AND TURN RIGHT INTO ADCOCK STREET, AND ENTER THE LERATONG HOSPITAL MAIN TAXI RANK, DROP OFF AND LOAD AND RETURN USING SAME ROUTE.
- 7.1.1.1 KAGISO MAIN TAXI RANK (SONOP GARAGE) (Origin), PRETORIA STATION MAIN TAXI RANK (BOSMAN STREET) (Destination) - GPWRDMGKTA0407(1001F91001FJ10050141)FROM KAGISO SONOP MAIN TAXI RANK, LOAD, TURN RIGHT INTO KAGISO AVENUE, TURN LEFT INTO STATION ROAD, TURN LEFT INTO WINDSOR STREET, TURN RIGHT INTO PARDEKRAAL ROAD, TURN LEFT INTO LUIPAARD STREET, TURN RIGHT INTO MARKET, PROCEED INTO R28, PROCEED AND JOIN N14, PROCEED UNTIL YOU ENTER BEN SCHOEMAN ROAD, PROCEED AND ENTER PRETORIA AT C-MAXIMUM PRISON ON POTGIETER STREET, TURN RIGHT INTO JACOB MAREE STREET, PROCEED AND ENTER BOSMAN STREET MAIN TAXI RANK, DROP OFF AND LOAD,

ALTENATIVELY,

FROM POTGIETER STREET, TURN LEFT INTO PROES STREET, TURN LEFT INTO JERUSALEM STREET AND PROCEED TO MARABASTAD TAXI RANK, OFFLOAD ONLY AND RETURN BACK TO BOSMAN STATION MAIN TAXI RANK.RETURN BACK THE SAME ROUTE TO KAGISO SONOP MAIN TAXI RANK

7.1.1.1 KAGISO MAIN TAXI RANK (SONOP GARAGE) (Origin), KRUGERSDORP MAIN TAXI RANK (Pretoria Street) (Destination) - GPWRDMGKTA0409(1001F91000CD00050142)FROM KAGISO SONOP MAIN TAXI RANK, LOAD, TURN RIGHT INTO KAGISO AVENUE, PROCEED TO KAGISO 1, TURN RIGHT INTO DASTILE STREET, PROCEED AND TURN LEFT INTO AINSLIE AVENUE, PROCEED AND TURN LEFT INTO MACLEAN STREET, PROCEED AND TURN RIGHT INTO TUDOR ROAD, PROCEED AND TURN LEFT INTO STATION ROAD, PROCEED AND TURN LEFT INTO WINSOR ROAD, PROCEED AND TURN RIGHT INTO R28 PAARDEKRAAL ROAD, TURN LEFT INTO COMMISSIONER STREET, TURN RIGHT INTO FOUNTAIN STREET, PROCEED AND TURN RIGHT INTO PRETORIA STREET, PROCEED AND ENTER THE KRUGERSDORP PRETORIA STREET MAIN TAXI RANK, DROP OF AND LOAD.

ALTERNATIVE ROUTE:

FROM CNR SEBENZISA AND KAGISO DRIVE MINI RANK, TURN LEFT INTO SEBENZISA DRIVE, PROCEED AND

PASS KAGISO AVENUE, PROCEED AND TURN LEFT INTO MOOROSI STREET, PROCEED AND TURN LEFT INTO THEMBA DRIVE, PROCEED AND TURN LEFT INTO KAGISO AVENUE, PROCEED AND TURN LEFT INTO OTLEGA DRIVE, PROCEED AND TURN RIGHT INTO K13, PROCEED INTO PAARDEKRAAL DRIVE R28, PROCEED AND TURN LEFT INTO LUIPAARD STREET, PROCEED AND TURN RIGHT INTO MARKET STREET, PROCEED AND TURN LEFT INTO COMMISSIONER STREET, PROCEED AND TURN RIGHT INTO FOUNTAIN STREET, PROCEED AND TURN RIGHT INTO PRETORIA STREET, PROCEED AND ENTER THE KRUGERSDORP PRETORIA STREET MAIN TAXI RANK.

RETURN USING SAME ROUTES

- 7.1.1.1 KAGISO MAIN TAXI RANK (SONOP GARAGE) (Origin), LUIPAARDSVLEI STATION MAIN TAXI RANK (Destination) -GPWRDMGKTA0408(1001F91000CV00050143)FROM KAGISO SONOP MAIN TAXI RANK, LOAD, TURN RIGHT INTO KAGISO AVENUE, PROCEED TO KAGISO 1, TURN RIGHT INTO DASTILE STREET, PROCEED AND TURN LEFT INTO AINSLIE AVENUE, PROCEED AND TURN LEFT INTO MACLEAN STREET, PROCEED AND TURN RIGHT INTO TUDOR ROAD, PROCEED AND TURN LEFT INTO STATION ROAD, PROCEED AND TURN RIGHT INTO WINSOR ROAD, PROCEED AND TURN LEFT MAIN REEF ROAD, PROCEED AND TURN RIGHT INTO BARRAT ROAD, PROCEED AND TURN RIGHT INTO THE LUIPAARDSVLEI STATION MAIN TAXI RANK, DROP OFF AND LOAD. RETURN THE SAME ROUTE DROP OFF AND PICK UP ALONG THE ROUTE.
- 7.1.1.1 KAGISO MAIN TAXI RANK (SONOP GARAGE) (Origin), Monument Shopping Center Taxi Rank (Krugersdorp) (Destination) GPWRDMGKTA0405(1001F91000CW00050144)FROM KAGISO SONOP MAIN TAXI RANK, LOAD, TURN RIGHT INTO KAGISO AVENUE, PROCEED TO KAGISO 1, TURN RIGHT INTO DASTILE STREET, PROCEED AND TURN LEFT INTO MACLEAN STREET, PROCEED AND TURN LEFT INTO TUDOR ROAD, PROCEED AND TURN LEFT INTO MACLEAN STREET, PROCEED AND TURN RIGHT INTO TUDOR ROAD, PROCEED AND TURN LEFT INTO STATION ROAD, PROCEED AND TURN RIGHT INTO WINSOR ROAD, PROCEED AND TURN LEFT MAIN REEF ROAD, PROCEED AND TURN RIGHT INTO BARRAT ROAD, TURN LEFT RESNICK STREET, PROCEED AND TURN LEFT INTO VOORTREKKER ROAD, PROCEED AND TURN RIGHT INTO ATHOS CENTER TEMPORARY ALLOCATED TAXI RANK DROP OFF AND LOAD AND RETURN BACK USING SAME ROUTE.
- 7.1.1.1 KAGISO MAIN TAXI RANK (SONOP GARAGE) (Origin), Westgate Main Taxi Rank (Roodepoort) (Destination) -GPWRDMGKTA0406(1001F91001F810050145)FROM KAGISO SONOP MAIN TAXI RANK, LOAD, TURN RIGHT INTO KAGISO AVENUE, PROCEED INTO TUDOR ROAD, PROCEED AND TURN LEFT INTO STATION STREET, TURN LEFT INTO WINDSOR ROAD, AND TURN LEFT INTO LUIPAARD ROAD, PROCEED AND TURN RIGHT INTO BARRAT ROAD, TURN RIGHT INTO ONTDEKKERS ROAD, PROCEED AND TURN RIGHT INTO BOONEY-DOONE STREET, TURN RIGHT INTO WEST GATE SHOPPING CENTRE MAIN TAXI RANK. DROP OFF AND LOAD.RETURN BACK USING SAME ROUTE DROP OFF AND LOAD AT WILRO GATE AND PRINCESS CROSSING ON FORWARD AND RETURN TRIPS.
- 7.1.1.1 KAGISO MAIN TAXI RANK (SONOP GARAGE) (Origin), Kagiso Ext 12 Main Taxi Rank (Destination) -GPWRDMGKTA0411(1001F91001FC00050146)FROM KAGISO SONOP MAIN RANK, LOAD TURN RIGHT INTO SEBENZISA STREET, TURN RIGHT TO GEBA STREET, PROCEED PASS MAIN REEF ROAD UNTIL KAGISO EXT 12 MAIN TAXI RANK, DROP OFF AND PICK UP, TURN LEFT INTO SANPIPER STREET, PROCEED TO SWANNEVILLE AND DROP OFF ALONG THE ROUTE. RETURN TO KAGISO SONOP ON THE SAME ROUTE
- 7.1.1.1 Kagiso Main Taxi Rank (Kagiso) (Origin), Witpoortjie Shopping Center Temporary allocated Taxi Rank (Destination) -GPWRDMGKTA0402(1000CB1001F500050147)FROM KAGISO MAIN TAXI RANK, LOAD, TURN RIGHT INTO SEBENZISA DRIVE, TURN LEFT INTO GEBA STREET, TURN RIGHT INTO ADCOCK STREET, TURN RIGHT INTO SHANON STREET, TURN LEFT INTO BELL STREET, PROCEED AND TURN RIGHT INTO DUBLIN STREET, PROCEED AND TURN RIGHT INTO OLIVER STREET, TURN RIGHT INTO WITPOORTJIE SHOPPING CENTER TEMPORARY ALLOCATED TAXI RANK. DROP OFF AND LOAD AND RETURN BACK USING SAME ROUTE.
- 7.1.1.1 Kagiso Main Taxi Rank (Kagiso) (Origin), Vlakfontein Temporary Allocated Taxi Rank (Destination) -GPWRDMGKTA0401(1000CB1001F310050148)FROM KAGISO MAIN TAXI RANK, LOAD, TURN RIGHT INTO SEBENZISA DRIVE, TURN LEFT INTO GEBA STREET, PROCEED AND TURN RIGHT INTO JACOB STREET, TURN RIGHT INTO ADCOCK STREET, PROCEED INTO IMPALA ROAD, PROCEED TO VLAKFONTEIN TEMPORARY ALLOCATED TAXI RANK, DROP OFF AND LOAD AND RETURN USING SAME ROUTE
- 7.1.1.2 KAGISO EXT 8 TEMPORARY ALLOCATED TAXI RANK (OTLEGA STREET) (Origin), Leratong Hospital Main Taxi Rank (Destination) - GPWRDMGKTA0422(1001FG1000CO00050149)FROM KAGISO EXT 8 TEMPORARY ALLOCATED TAXI RANK, LOAD, PROCEED INTO OTLEGA STREET, TURN LEFT INTO GEBA STREET, TURN RIGHT INTO JACOB STREET, TURN RIGHT INTO ADCOCK STREET, TURN RIGHT INTO LERATONG HOSPITAL MAIN TAXI RANK, DROP OFF AND LOAD.RETURN USING THE SAME ROUTE

1) AOGPGP0122265 2) SIMPHIWE MNQIBISA 7805235517088 3) 2670/34 PELICAH STREET, CARLETONVILLE,

2

4) not available New OL

6)

WESTRAND, 2499 BLACK UNION OF SOUTHERN AFRICA TAXI OPERATORS

5) 1 x 15 (Seating)

Gazette Number: GPGWR297(NEW APPLICATIONS) (05 Jul 2017)

7.1.) Proposed List of Routes7.1.1.) Minibus taxi-type service

7.1.1.1. CARLETONVILLE MAIN TAXI RANK (Origin), Randfontein Station (Randfontein) (Destination) -GPWRDM(BUSATO)0101(10000M1000C110048559)FROM CARLTONVILLE MAIN TAXI RANK, LOAD, TURN RIGHT INTO ONYX DRIVE; TURN LEFT INTO ANNAN ROAD, TURN RIGHT INTO STATION STREET, EXITING INTO R501 ROAD TO RANDFONTEIN. TURN LEFT INTO MERCEDES STREET, TURN LEFT INTO FEDLER STREET, TURN LEFT INTO SECOND STREET AND TURN RIGHT INTO STATION STREET TAXI RANK, DROP OFF AND LOAD AND RETURN BACK TO CARLTONVILLE MAIN TAXI RANK THE SAME ROUTE

- 7.1.1.2. CARLETONVILLE MAIN TAXI RANK (Origin), MARABASTAD MAIN TAXI RANK (Destination) -GPWRDM(BUSATO)0106(10000M1000LO10048562)FROM CARLTONVILLE MAIN TAXI RANK, LOAD, TURN RIGHT INTO ONYX RYLAAN, TURN LEFT INTO ANNAN ROAD, PROCEED AND TURN LEFT INTO STATION STREET, TURN RIGHT INTO ADA STREET, PROCEED INTO R500, PROCEED INTO R47,TURN RIGHT INTO R24, PROCEED INTO R563,TURN LEFT INTO R47, PROCEED AND JOIN R28. TURN LEFT INTO R511, ENTER CHURCH STREET AND ENTER PRETORIA (MARABASTAD) TAXI RANK, DROP OFF AND LOAD, AND RETURN BACK THE SAME ROUTE TO CARLETONVILLE.
- 7.1.1.3. CARLETONVILLE MAIN TAXI RANK (Origin), EVATON TEMPORARY ALLOCATED TAXI RANK (Destination) -GPWRDM(BUSATO)0102(10000M1205SE10048565)FROM CARLTONVILLE MAIN TAXI RANK, LOAD TURN LEFT INTO OSMIUM STREET, TURN RIGHT INTO ANNAN ROAD, EXITING INTO R500 ROAD TO PARYS, TURN LEFT INTO RAATSAKRAAL ROAD AND TURN LEFT INTO GOLDEN HIGHWAY R553, TURN RIGHT INTO MOSHOESHOE STREET, TURN RIGHT INTO ADAMS STREET AND TURN LEFT INTO WEST STREET, ENTERING THE EVATON MAIN TAXI RANK, DROP OFF AND LOAD AND RETURN BACK TO CARLETONVILLE MAIN TAXI RANK.
- 7.1.1.4. CARLETONVILLE MAIN TAXI RANK (Origin), BLYBANK MAIN TAXI RANK (Destination) -GPWRDMBUSATO0103(10000M1001IE00050841)FROM CARLTONVILLE MAIN TAXI RANK, LOAD, TURN RIGHT INTO ONYX DRIVE, TURN LEFT INTO ANNAN ROAD, TURN RIGHT INTO STATION STREET, PROCEED AND JOIN R501, TURN RIGHT INTO SEALYHAM LAAN, TURN RIGHT INTO PELICAN STREET AND TURN RIGHT INTO QUAIL STREET, ENTER THE BLYBANK TAXI RANK ON QUAIL STREET, DROP OFF AND LOAD AND RETURN BACK TO CARLTONVILLE MAIN TAXI RANK ON THE SAME ROUTE

1) AOGPGP0122294 2) MP MIYA 6407015520084 9	3) 500 MAIN STREET, WEDELA, CARLTONVILLE, 2499 WEDELA TAXI ASSOCIATION
4) not available New OL6)	5) 1 x 15 (Seating) Gazette Number: GPGWR297(NEW APPLICATIONS) (05 Jul 2017)

7.1.) Proposed List of Routes

7.1.1.) Minibus taxi-type service

- 7.1.1.1. ELANDSRAND GOLD MINE TAXI RANK (Origin), FOCHVILLE MAIN TAXI RANK (Destination) -GPWRDMWETA1913(1001HC1001HD00050429)FROM ELANDSRAND D MINE TAXI RANK, PROCEED AND TURN LEFT INTO BLYVOOR ROAD, PROCEED AND TURN LEFT INTO N12, TURN RIGHT INTO ELANDSFONTEIN/FOCHVILLE ROAD, PROCEED AND TURN RIGHT INTO KOKOSI TOWNSHIP, TURN LEFT INTO BEN SHIBURU STREET, PROCEED INTO KOKOSI TAXI RANK, DROP OFF AND LOAD, RETURN BACK INTO ELANDSFONTEIN/FOCHVILLE ROAD, PROCEED TO ZENEX GARAGE DROP OFF AND LOAD, TURN RIGHT INTO STEYN STREET, TURN LEFT INTO SKOOL STREET, PROCEED INTO FOCHVILLE MAIN TAXI RANK, DROP OFF AND LOAD AND BACK THE SAME ROUTE.
- 7.1.1.2. ELANDSRAND GOLD MINE TAXI RANK (Origin), KHUTSONG EXTENSION 3 MAIN TAXI RANK (NXUMALO STREET) (Destination) - GPWRDMWETA1919(1001HC10000E00050430)FROM ELANDSRAND GOLD MINE MAIN TAXI RANK, LOAD, PROCEED AND TURN LEFT INTO BLYVOOR ROAD, AND TURN RIGHT INTO DEELKRAAL /WELDVERDIEND ROAD, PROCEEED AND TURN LEFT INTO DEELKRAAL MAIN ROAD, DROP - OFF AT DEELKRAAL VILLAGE, PROCEED TO DEELKRAAL MAIN TAXI RANK, DROP OFF AND LOAD, AND RETURN BACK ONTO DEELKRAL/WELVERDIEND ROAD, PROCEED AND TURN RIGHT INTO WELVERDIEND/CARLETONVILLE ROAD AND TURN LEFT INTO SEVENTEENTH AVENUE, TURN RIGHT INTO 15TH AVENUE, TURN LEFT INTO SOMPANNE DRIVE, TURN LEFT INTO NZWANZWA DRIVE, AND PROCEED UP TO EXT 3 TAXI RANK, DROP OFF, PROCEED TO CARLTONVILLE MAIN TAXI RANK, DROP OFF AND LOAD.

RETURN ROUTE, FROM CARLTONVILLE MAIN TAXI RANK, TURN RIGHT INTO OSMIUM STREET, TURN RIGHT INTO KAOLINE STREET, PROCEED AND TURN LEFT INTO DOLLOMITE STREET, TURN RIGHT INTO R501, TURN LEFT INTO BLYVOOR ROAD, PROCEED TO NEW VILLAGE, DROP OFF AND LOAD, PROCEED TO BLYVOOR

SPAR DROP OFF AND LOAD, PROCEDD TO ELLANDSRAND MINE, DROP OFF AND LOAD AT MAIN TAXI RANK, PROCEED TO WEDELA ON WEDELA/ELANDSRAND MINE ROAD. ENTER WEDELA AT SECOND AVENUE, TURN RIGHT INTO THIRD AVENUE, TURN LEFT INTO FIRST AVENUE, ENTER THE WEDELA MAIN TAXI RANK

- 7.1.1.3. ELANDSRAND GOLD MINE TAXI RANK (Origin), CARLETONVILLE MAIN TAXI RANK (Destination) -GPWRDMWETA1903(1001HC10000M00050431)FROM ELANDSRAND TAXI RANK, LOAD, PROCEED AND TURN RIGHT INTO BLYVOOR ROAD, DROP OFF AND LOAD AT BLYVOOR SPAR, PROCEED TO NEW VILLAGE, DROP OFF AND LOAD, PROCEED AND PASS BLYVOOR LAERSKOOL AND POST OFFICE, TURN RIGHT INTO R501 TURN LEFT INTO DOLOMITE STREET, TURN RIGHT INTO KAOLIN STREET, TURN LEFT AT OLD OK STORE, TURN RIGHT INTO ONYX DRIVE, PROCEED AND TURN RIGHT INTO CARLTONVILLE MAIN TAXI RANK, DROP OFF AND LOAD AND BACK THE SAME ROUTE.
- 7.1.1.4. WEDELA MAIN TAXI RANK (Origin), CARLETONVILLE MAIN TAXI RANK (Destination) -GPWRDMWETA1902(10000B10000M00050432)FROM WEDELA MAIN TAXI RANK, LOAD PROCEED TO ELANDSRAND, TURN RIGHT INTO BLYVOOR ROAD, DROP OFF AND LOAD, PROCEED PASS BLYVOOR MINES, TURN RIGHT INTO R501 TURN LEFT INTO DOLOMITE STREET, TURN RIGHT INTO KAOLIN STREET, TURN LEFT AT OLD OK STORE, TURN RIGHT INTO ONYX DRIVE, TURN RIGHT INTO CARLTONVILLE MAIN TAXI RANK, DROP OFF AND LOAD AND BACK THE SAME ROUTE
- 7.1.1.5. WEDELA MAIN TAXI RANK (Origin), FOCHVILLE MAIN TAXI RANK (Destination) -GPWRDMWETA1912(10000B1001HD00050433)FROM WEDELA MAIN TAXI RANK, LOAD, PROCEED PASS EXT-3, PROCEED AND TURN LEFT INTO BLYVOOR ROAD, TURN LEFT INTO N12, PROCEED AND TURN RIGHT INTO ELANDSFONTEIN, FOCHVILLE ROAD, PROCEED AND TURN RIGHT INTO KOKOSI TOWNSHIP, TURN LEFT INTO BEN SHIBURU STREET AND PROCEED TO KOKOSI TAXI RANK, DROP OFF, TURN BACK INTO ELANDSFONTEIN AND FOCHVILLE ROAD, PROCEED TO ZENEX GARAGE, DROP OFF AND LOAD, TURN RIGHT INTO STEYN STREET, TURN LEFT INTO SKOOL STREET, PROCEED INTO FOCHVILLE MAIN TAXI RANK, DROP OFF AND LOAD.RETURN THE SAME ROUTE.
- 7.1.1.6. WEDELA MAIN TAXI RANK (Origin), CARLETONVILLE MAIN TAXI RANK (Destination) -GPWRDMWETA1914(10000B10000M00050434)FROM WEDELA MAIN TAXI RANK, LOAD, PROCEED TO SAVUKA MINE, PASS EKHAYELIHLE RESIDENCE, PROCEED AND TURN LEFT INTO R500, DROP OFF AT LESLEY WILLIAMS HOSPITAL, PROCEED INTO ANNAN ROAD, DROP OFF AT 007 SHOPPING COMPLEX, PROCEED TO CARLETON JONES HIGH SCHOOL, PROCEED AND TURN LEFT INTO ONYX DRIVE, TURN LEFT INTO CARLTONVILLE MAIN TAXI RANK, DROP OFF AND LOAD AND BACK THE SAME ROUTE ALSO ALTERNATIVE TO ROUTE: GPWRDMWETA1902
- 7.1.1.7. WEDELA MAIN TAXI RANK (Origin), WESTERN DEEP LEVEL MINE TAXI RANK (Destination) -GPWRDMWETA1904(10000B1001HE00050435)FROM WEDELA MAIN TAXI RANK, LOAD, PROCEED TO WESTERN DEEP LEVELS; MPONENG MINE AND SAVUKA MINE, DROP OFF AND LOAD, PROCEED TO EKHAYELIHLE SETTLEMENT, DROP OFF AND LOAD, PROCEED TO TAUTONA MINE DROP OFF AND LOAD.RETURN THE SAME ROUTE.

1) AOGPGP0122295 2) MP MIYA 6407015520084	3) 500 MAIN STREET, WEDELA, CARLTONVILLE, 2499
2	WEDELA TAXI ASSOCIATION
4) not available New OL6)	5) 1 x 15 (Seating) Gazette Number: GPGWR297(NEW APPLICATIONS) (05 Jul 2017)

7.1.) Proposed List of Routes

7.1.1.) Minibus taxi-type service

- 7.1.1.1. ELANDSRAND GOLD MINE TAXI RANK (Origin), FOCHVILLE MAIN TAXI RANK (Destination) -GPWRDMWETA1913(1001HC1001HD00050429)FROM ELANDSRAND D MINE TAXI RANK, PROCEED AND TURN LEFT INTO BLYVOOR ROAD, PROCEED AND TURN LEFT INTO N12, TURN RIGHT INTO ELANDSFONTEIN/FOCHVILLE ROAD, PROCEED AND TURN RIGHT INTO KOKOSI TOWNSHIP, TURN LEFT INTO BEN SHIBURU STREET, PROCEED INTO KOKOSI TAXI RANK, DROP OFF AND LOAD, RETURN BACK INTO ELANDSFONTEIN/FOCHVILLE ROAD, PROCEED TO ZENEX GARAGE DROP OFF AND LOAD, TURN RIGHT INTO STEYN STREET, TURN LEFT INTO SKOOL STREET, PROCEED INTO FOCHVILLE MAIN TAXI RANK, DROP OFF AND LOAD AND BACK THE SAME ROUTE.
- 7.1.1.2. ELANDSRAND GOLD MINE TAXI RANK (Origin), KHUTSONG EXTENSION 3 MAIN TAXI RANK (NXUMALO STREET) (Destination) - GPWRDMWETA1919(1001HC10000E00050430)FROM ELANDSRAND GOLD MINE MAIN TAXI RANK, LOAD, PROCEED AND TURN LEFT INTO BLYVOOR ROAD, AND TURN RIGHT INTO DEELKRAAL /WELDVERDIEND ROAD, PROCEEED AND TURN LEFT INTO DEELKRAAL MAIN ROAD, DROP - OFF AT DEELKRAAL VILLAGE, PROCEED TO DEELKRAAL MAIN TAXI RANK, DROP OFF AND LOAD, AND RETURN BACK ONTO DEELKRAL/WELVERDIEND ROAD, PROCEED AND TURN RIGHT INTO WELVERDIEND/CARLETONVILLE ROAD AND TURN LEFT INTO SEVENTEENTH AVENUE, TURN RIGHT INTO 15TH AVENUE, TURN LEFT INTO

SOMPANNE DRIVE, TURN LEFT INTO NZWANZWA DRIVE, AND PROCEED UP TO EXT 3 TAXI RANK, DROP OFF, PROCEED TO CARLTONVILLE MAIN TAXI RANK, DROP OFF AND LOAD.

RETURN ROUTE, FROM CARLTONVILLE MAIN TAXI RANK, TURN RIGHT INTO OSMIUM STREET, TURN RIGHT INTO KAOLINE STREET, PROCEED AND TURN LEFT INTO DOLLOMITE STREET, TURN RIGHT INTO R501, TURN LEFT INTO BLYVOOR ROAD, PROCEED TO NEW VILLAGE, DROP OFF AND LOAD, PROCEED TO BLYVOOR SPAR DROP OFF AND LOAD, PROCEDD TO ELLANDSRAND MINE, DROP OFF AND LOAD AT MAIN TAXI RANK, PROCEED TO WEDELA ON WEDELA/ELANDSRAND MINE ROAD. ENTER WEDELA AT SECOND AVENUE, TURN RIGHT INTO THIRD AVENUE, TURN LEFT INTO FIRST AVENUE, ENTER THE WEDELA MAIN TAXI RANK

- 7.1.1.3. ELANDSRAND GOLD MINE TAXI RANK (Origin), CARLETONVILLE MAIN TAXI RANK (Destination) -GPWRDMWETA1903(1001HC10000M00050431)FROM ELANDSRAND TAXI RANK, LOAD, PROCEED AND TURN RIGHT INTO BLYVOOR ROAD, DROP OFF AND LOAD AT BLYVOOR SPAR, PROCEED TO NEW VILLAGE, DROP OFF AND LOAD, PROCEED AND PASS BLYVOOR LAERSKOOL AND POST OFFICE, TURN RIGHT INTO R501 TURN LEFT INTO DOLOMITE STREET, TURN RIGHT INTO KAOLIN STREET, TURN LEFT AT OLD OK STORE, TURN RIGHT INTO ONYX DRIVE, PROCEED AND TURN RIGHT INTO CARLTONVILLE MAIN TAXI RANK, DROP OFF AND LOAD AND BACK THE SAME ROUTE.
- 7.1.1.4. WEDELA MAIN TAXI RANK (Origin), CARLETONVILLE MAIN TAXI RANK (Destination) -GPWRDMWETA1902(10000B10000M00050432)FROM WEDELA MAIN TAXI RANK, LOAD PROCEED TO ELANDSRAND, TURN RIGHT INTO BLYVOOR ROAD, DROP OFF AND LOAD, PROCEED PASS BLYVOOR MINES, TURN RIGHT INTO R501 TURN LEFT INTO DOLOMITE STREET, TURN RIGHT INTO KAOLIN STREET, TURN LEFT AT OLD OK STORE, TURN RIGHT INTO ONYX DRIVE, TURN RIGHT INTO CARLTONVILLE MAIN TAXI RANK, DROP OFF AND LOAD AND BACK THE SAME ROUTE
- 7.1.1.5. WEDELA MAIN TAXI RANK (Origin), FOCHVILLE MAIN TAXI RANK (Destination) -GPWRDMWETA1912(10000B1001HD00050433)FROM WEDELA MAIN TAXI RANK, LOAD, PROCEED PASS EXT-3, PROCEED AND TURN LEFT INTO BLYVOOR ROAD, TURN LEFT INTO N12, PROCEED AND TURN RIGHT INTO ELANDSFONTEIN, FOCHVILLE ROAD, PROCEED AND TURN RIGHT INTO KOKOSI TOWNSHIP, TURN LEFT INTO BEN SHIBURU STREET AND PROCEED TO KOKOSI TAXI RANK, DROP OFF, TURN BACK INTO ELANDSFONTEIN AND FOCHVILLE ROAD, PROCEED TO ZENEX GARAGE, DROP OFF AND LOAD, TURN RIGHT INTO STEYN STREET, TURN LEFT INTO SKOOL STREET, PROCEED INTO FOCHVILLE MAIN TAXI RANK, DROP OFF AND LOAD.RETURN THE SAME ROUTE.
- 7.1.1.6. WEDELA MAIN TAXI RANK (Origin), CARLETONVILLE MAIN TAXI RANK (Destination) -GPWRDMWETA1914(10000B10000M00050434)FROM WEDELA MAIN TAXI RANK, LOAD, PROCEED TO SAVUKA MINE, PASS EKHAYELIHLE RESIDENCE, PROCEED AND TURN LEFT INTO R500, DROP OFF AT LESLEY WILLIAMS HOSPITAL, PROCEED INTO ANNAN ROAD, DROP OFF AT 007 SHOPPING COMPLEX, PROCEED TO CARLETON JONES HIGH SCHOOL, PROCEED AND TURN LEFT INTO ONYX DRIVE, TURN LEFT INTO CARLTONVILLE MAIN TAXI RANK, DROP OFF AND LOAD AND BACK THE SAME ROUTE ALSO ALTERNATIVE TO ROUTE: GPWRDMWETA1902
- 7.1.1.7. WEDELA MAIN TAXI RANK (Origin), WESTERN DEEP LEVEL MINE TAXI RANK (Destination) -GPWRDMWETA1904(10000B1001HE00050435)FROM WEDELA MAIN TAXI RANK, LOAD, PROCEED TO WESTERN DEEP LEVELS; MPONENG MINE AND SAVUKA MINE, DROP OFF AND LOAD, PROCEED TO EKHAYELIHLE SETTLEMENT, DROP OFF AND LOAD, PROCEED TO TAUTONA MINE DROP OFF AND LOAD.RETURN THE SAME ROUTE.

1) AOGPGP0122311 2) M P MODIPA 5112095566087 4	3) 292 KOOKO STREET, MUNSIEVILLE, KRUGERSDORP, 1739 MUNSIEVILLE TAXI ASSOCIATION
4) not available New OL6)	5) 1 x 15 (Seating) Gazette Number: GPGWR297(NEW APPLICATIONS) (05 Jul 2017)

- 7.1.) Proposed List of Routes
- 7.1.1.) Minibus taxi-type service
- 7.1.1.1. KRUGERSDORP STATION MAIN TAXI RANK (Origin), RANDFONTEIN STATION MAIN TAXI RANK (Destination) -GPWRDMMTA1402(1000CE1001G110050515)FROM KRUGERDORP STATION MAIN TAXI RANK, LOAD, TURN LEFT INTO GEORGE NORTON STREET, TURN RIGHT INTO MONUMENT STREET, TURN RIGHT INTO MAIN REEF ROAD, PROCEED AND TURN RIGHT INTO STATION STREET AT HOMELAKE STATION, PROCEED ALONG STATION STREET UNTIL YOU TURN RIGHT INTO SUTHERLAND STREET. PROCEED TO RANDFONTEIN STATION MAIN TAXI RANK, DROP OFF AND LOAD. RETURN THE SAME ROUTE FIRST PICK UP FROM EXCEL GARAGE ALONG THE R28 ON FORWARD TRIP, ON RETURN TRIP FIRST PICK FROM ROAD HOUSE ON MAIN REEF ROAD.

7.1.1.2. KRUGERSDORP STATION MAIN TAXI RANK (Origin), LENASIA STATION MAIN TAXI RANK (Destination) -GPWRDMMTA1406(1000CE1001HJ10050516)FROM KRUGERSDORP MAIN STATION TAXI RANK, LOAD, TURN RIGHT INTO MARKET STREET, PROCEED AND TURN RIGHT INTO LUIPARD STREET, TURN RIGHT INTO K14, TURN LEFT INTO M14, PROCEED AND TURN RIGHT INTO R558, PROCEED AND TURN RIGHT INTO IMPALA ROAD, PROCEED AND CROSS THE RAILWAY LINE, TURN RIGHT INTO LENASIA DRIVE, TURN LEFT INTO RAIWAY STREET, TURN LEFT INTO ROSE STREET AND ENTER LENASIA STATION MAIN TAXI RANK, DROP OFF AND LOAD.

RETURN THE SAME ROUTE. NO PICK-UPS AND DROP-OFFS

7.1.1.3. KRUGERSDORP STATION MAIN TAXI RANK (Origin), PARK CITY MAIN TAXI RANK (Johannesburg) (Destination) -GPWRDMMTA1404(1001GA1000Z710050517)FROM KRUGERSDORP STATION MAIN TAXI RANK, LOAD, TURN RIGHT INTO GEORGE NORTON STREET, TURN RIGHT INTO MARKET STREET, TURN RIGHT INTO LUIPAARD STREET, PROCEED TO COMMISSIONER STREET, TURN LEFT INTO BARRAT ROAD, TURN RIGHT INTO ONDEKKERS ROAD, PROCEED AND JOIN SMITH STREET IN BRAAMFONTEIN, TURN RIGHT INTO HARRISON STREET, TURN LEFT INTO DEVILLIERS STREET PROCEED AND TURN LEFT INTO WANDERERS STREET AND TURN LEFT AGAIN INTO JOHANNESBURG PARK CITY MAIN TAXI RANK, DROP OFF AND LOAD. RETURN:

FROM PARK CITY RANK TURN RIGHT INTO RISSIK, TURN LEFT INTO WOLMARANS, PROCEED AND JOIN ODERKKERS AND FROM THERE JOIN THE SAME ROUTE AS FOLLOWED TO JHB, BACK TO KRUGERSDORP MAIN STATION.

PICK UP ONLY AFTER CROSSING NORTON STREET IN ROODEPOORT. NO PICK-UPS ON FORWARD TRIP.

7.1.1.4. KRUGERSDORP STATION MAIN TAXI RANK (Origin), WESTGATE SHOPPING MALL MAIN TAXI RANK (Destination) - GPWRDMMTA1412(1000CE1001GC10050518)FROM KRUGERSDORP STATION MAIN TAXI RANK, LOAD, TURN RIGHT INTO GEORGE NORTON STREET, TURN RIGHT INTO MARKET STREET, TURN RIGHT INTO LUIPAARD STREET, PROCEED TO COMMISSIONER STREET, TURN LEFT INTO BARRAT ROAD, TURN RIGHT INTO ONDEKKERS ROAD, PROCEED AND TURN RIGHT INTO BONNY-DOONE STREET, PROCEED ALONG RAILWAY LINE, TURN LEFT INTO THE WESTGATE MALL MAIN TAXI RANK, DROP OFF AND LOAD.

RETURN USING SAME ROUTE BACK TO KRUGERSDORP.

7.1.1.5. KRUGERSDORP STATION MAIN TAXI RANK (Origin), BOSMONT STATION TAXI RANK IN PRETORIA (Destination) -GPWRDMMTS1401(1000CE1001HP00050519)FROM KRUGERSDORP STATION MAIN TAXI RANK, LOAD, TURN RIGHT AND ENTER MARKET STREET, PROCEED AND TURN LEFT INTO PARDEKRAAL ROAD, PROCEED INTO R28, PROCEED AND JOIN N14, PROCEED UNTIL YOU ENTER BEN SCHOEMAN STREET, ENTER PRETORIA AT C-MAXIMUM PRISON ON POTGIETER STREET, TURN RIGHT INTO JACOB MAREE STREET, ENTER BOSMAN STREET MAIN TAXI RANK, DROP OFF AND LOAD.

ALTENATIVELY, FROM POTGIETER STREET, TURN LEFT INTO PROES STREET, TURN LEFT INTO JERUSALEM STREET AND PROCEED TO MARABASTAD TAXI RANK, OFFLOAD ONLY AND RETURN BACK TO BOSMONT STATION MAIN TAXI RANK. LOAD

RETURN BACK THE SAME ROUTE TO KRUGERSDORP STATION MAIN TAXI RANK

7.1.1.6. MUNSIEVILLE POLICE STATION MAIN TAXI RANK (Origin), WITPOORTJIE STATION MAIN TAXI RANK (Destination) - GPWRDMMTA1408(1001HK1001HO00050520)FROM MUNSIEVILLE POLICE STATION MAIN TAXI RANK, LOAD TURN LEFT INTO MOGOPANE STREET, PROCEED AND TURN LEFT INTO ROBERTBROOM DRIVE, TURN LEFT INTO CECIL KNIGHT STREET, TURN LEFT AND JOIN VILJOEN STREET, PROCEED TO VOORTREKKER DRIVE, PASS SILVER FIELD SHOPPING CENTER, TURN LEFT INTO THE WITPOORTJIE STATION. DROP OFF AND LOAD.

RETURN USING THE SAME ROUTE BACK TO MUNSIEVILLE

- 7.1.1.7. MUNSIEVILLE POLICE STATION MAIN TAXI RANK (Origin), DELPORT TRAFFIC DEPARTMENT (Destination) -GPWRDMMTA1410(1001HK1001HN00050521)FROM MUNSIEVILLE POLICE STATION MAIN TAXI RANK, LOAD, TURN LEFT INTO MOKGATLE STREET, TURN LEFT INTO GOPANE STREET, TURN RIGHT INTO ROBERTBROOM DRIVE, TURN LEFT INTO MOORKROFT ROAD, TURN RIGHT INTO RUSTERNBURG ROAD, PROCEED AND TURN RIGHT INTO WHEELER STREET, TURN RIGHT TOWARDS DELPORT TRAFFIC DEPARTMENT, MAKE A U-TURN, DROP OFF AND PICK UP AND RETURN USING THE SAME ROUTE.
- 7.1.1.8. MUNSIEVILLE POLICE STATION MAIN TAXI RANK (Origin), MAGALIESBURG BP GARAGE TEMPORARY

ALLOCATED TAXI RANK (Destination) - GPWRDMMTA1411(1001HK1001HL00050522)FROM MUNSIEVILLE POLICE STATION MAIN TAXI RANK, LOAD, TURN LEFT INTO MOKGATLE STREET, TURN LEFT INTO GOPANE STREET, TURN RIGHT INTO ROBERTBROOM DRIVE, PROCEED TO T-JUNCTION AND TURN RIGHT INTO RUSTERNBURG ROAD, PROCEED INTO MAGALIESBURG BP GARAGE TEMPORARY ALLOCATED TAXI RANK, DROP OFF AND LOAD. RETURN USING THE SAME ROUTE.

7.1.1.9. MUNSIEVILLE POLICE STATION MAIN TAXI RANK (Origin), LERATONG HOSPITAL MAIN TAXI RANK (Destination) -GPWRDMMTA1405(1001HK1001FB00050523)FROM MUNSIEVILLE POLICE STATION TAXI RANK, LOAD, TURN LEFT INTO MOKGATLE STREET, TURN LEFT INTO GOPANE STREET, TURN LEFT INTO ROBERTBROOM DRIVE, TURN RIGHT INTO STERKFONTEIN ROAD, TURN LEFT INTO PRESIDENT STREET, TURN RIGHT INTO KRUGER STREET, TURN LEFT INTO COMMISSIONER STREET, PROCEED STRAIGHT AND JOIN MAIN REEF ROAD, TURN RIGHT INTO LUISHAM STREET, PROCEED AND JOIN ADCOCK ROAD, PROCEED AND TURN RIGHT INTO LERATONG HOSPITAL MAIN TAXI RANK, DROP OFF AND LOAD.

RETURN THE SAME ROUTE. NO PICK UPS NO DROP OFFS.

7.1.1.1 MUNSIEVILLE POLICE STATION MAIN TAXI RANK (Origin), KRUGERSDORP STATION MAIN TAXI RANK (Destination) - GPWRDMMTA1409(1001HK1000CE00050524)FROM MUNSINVILLE POLICE STATION MAIN TAXI RANK, TURN LEFT INTO MOKGATLE STREET, TURN LEFT INTO GOPANE STREET, TURN LEFT INTO ROBERTBROOM DRIVE, TURN RIGHT INTO STERKFONTEIN ROAD, TURN LEFT INTO FOUNTEIN STREET, TURN LEFT INTO PRETORIA STREET MAIN RANK, DROP OFF, PROCEED AND TURN RIGHT INTO KRUGER STREET, PROCEED TO KRUGERSDORP STATION TAXI RANK, DROP OFF AND LOAD.

ALTENATIVELY: TURN RIGHT INTO VAN RIEBEEK STREET, TURN LEFT INTO COMMISSIONER STREET, TURN RIGHT INTO MUNSIE AVENUE, TURN LEFT INTO LUIPARD STREET, TURN RIGHT INTO KRUGER STREET AND PROCEED TO KRUGERSDORP STATION MAIN TAXI RANK, DROP OFF AND LOAD

RETURN ON THE SAME ROUTE PICK UP AND DROP OFF ALL THE WAY.

1) AOGPGP012232	1 2) GUGULITHILE ALFRED NDWALAZA	3) 1633 MAGALIE	S PLACE, WEDELA, CARLTONVILLE,
6	5608065753084	2499 WEDELA	TAXI ASSOCIATION
not available	New OL	5) 1 x 15 (Seating))
6)		Gazette Number:	GPGWR297(NEW APPLICATIONS) (05 Jul 2017)

7.1.) Proposed List of Routes

- 7.1.1.) Minibus taxi-type service
- 7.1.1.1. WEDELA MAIN TAXI RANK (Origin), FOCHVILLE MAIN TAXI RANK (Destination) -GPWRDMWETA1912(10000B1001HD00050433)FROM WEDELA MAIN TAXI RANK, LOAD, PROCEED PASS EXT-3, PROCEED AND TURN LEFT INTO BLYVOOR ROAD, TURN LEFT INTO N12, PROCEED AND TURN RIGHT INTO ELANDSFONTEIN, FOCHVILLE ROAD, PROCEED AND TURN RIGHT INTO KOKOSI TOWNSHIP, TURN LEFT INTO BEN SHIBURU STREET AND PROCEED TO KOKOSI TAXI RANK, DROP OFF, TURN BACK INTO ELANDSFONTEIN AND FOCHVILLE ROAD, PROCEED TO ZENEX GARAGE, DROP OFF AND LOAD, TURN RIGHT INTO STEYN STREET, TURN LEFT INTO SKOOL STREET, PROCEED INTO FOCHVILLE MAIN TAXI RANK, DROP OFF AND LOAD.RETURN THE SAME ROUTE.
- 7.1.1.2. WEDELA MAIN TAXI RANK (Origin), CARLETONVILLE MAIN TAXI RANK (Destination) -GPWRDMWETA1914(10000B10000M00050434)FROM WEDELA MAIN TAXI RANK, LOAD, PROCEED TO SAVUKA MINE, PASS EKHAYELIHLE RESIDENCE, PROCEED AND TURN LEFT INTO R500, DROP OFF AT LESLEY WILLIAMS HOSPITAL, PROCEED INTO ANNAN ROAD, DROP OFF AT 007 SHOPPING COMPLEX, PROCEED TO CARLETON JONES HIGH SCHOOL, PROCEED AND TURN LEFT INTO ONYX DRIVE, TURN LEFT INTO CARLTONVILLE MAIN TAXI RANK, DROP OFF AND LOAD AND BACK THE SAME ROUTE ALSO ALTERNATIVE TO ROUTE: GPWRDMWETA1902
- 7.1.1.3. ELANDSRAND GOLD MINE TAXI RANK (Origin), CARLETONVILLE MAIN TAXI RANK (Destination) -GPWRDMWETA1903(1001HC10000M00050431)FROM ELANDSRAND TAXI RANK, LOAD, PROCEED AND TURN RIGHT INTO BLYVOOR ROAD, DROP OFF AND LOAD AT BLYVOOR SPAR, PROCEED TO NEW VILLAGE, DROP OFF AND LOAD, PROCEED AND PASS BLYVOOR LAERSKOOL AND POST OFFICE, TURN RIGHT INTO R501 TURN LEFT INTO DOLOMITE STREET, TURN RIGHT INTO KAOLIN STREET, TURN LEFT AT OLD OK STORE, TURN RIGHT INTO ONYX DRIVE, PROCEED AND TURN RIGHT INTO CARLTONVILLE MAIN TAXI RANK, DROP OFF AND LOAD AND BACK THE SAME ROUTE.

- 7.1.1.4. WEDELA MAIN TAXI RANK (Origin), CARLETONVILLE MAIN TAXI RANK (Destination) -GPWRDMWETA1902(10000B10000M00050432)FROM WEDELA MAIN TAXI RANK, LOAD PROCEED TO ELANDSRAND, TURN RIGHT INTO BLYVOOR ROAD, DROP OFF AND LOAD, PROCEED PASS BLYVOOR MINES, TURN RIGHT INTO R501 TURN LEFT INTO DOLOMITE STREET, TURN RIGHT INTO KAOLIN STREET, TURN LEFT AT OLD OK STORE, TURN RIGHT INTO ONYX DRIVE, TURN RIGHT INTO CARLTONVILLE MAIN TAXI RANK, DROP OFF AND LOAD AND BACK THE SAME ROUTE
- 7.1.1.5. WEDELA MAIN TAXI RANK (Origin), WESTERN DEEP LEVEL MINE TAXI RANK (Destination) -GPWRDMWETA1904(10000B1001HE00050435)FROM WEDELA MAIN TAXI RANK, LOAD, PROCEED TO WESTERN DEEP LEVELS; MPONENG MINE AND SAVUKA MINE, DROP OFF AND LOAD, PROCEED TO EKHAYELIHLE SETTLEMENT, DROP OFF AND LOAD, PROCEED TO TAUTONA MINE DROP OFF AND LOAD.RETURN THE SAME ROUTE.
- 7.1.1.6. ELANDSRAND GOLD MINE TAXI RANK (Origin), FOCHVILLE MAIN TAXI RANK (Destination) -GPWRDMWETA1913(1001HC1001HD00050429)FROM ELANDSRAND D MINE TAXI RANK, PROCEED AND TURN LEFT INTO BLYVOOR ROAD, PROCEED AND TURN LEFT INTO N12, TURN RIGHT INTO ELANDSFONTEIN/FOCHVILLE ROAD, PROCEED AND TURN RIGHT INTO KOKOSI TOWNSHIP, TURN LEFT INTO BEN SHIBURU STREET, PROCEED INTO KOKOSI TAXI RANK, DROP OFF AND LOAD, RETURN BACK INTO ELANDSFONTEIN/FOCHVILLE ROAD, PROCEED TO ZENEX GARAGE DROP OFF AND LOAD, TURN RIGHT INTO STEYN STREET, TURN LEFT INTO SKOOL STREET, PROCEED INTO FOCHVILLE MAIN TAXI RANK, DROP OFF AND LOAD AND BACK THE SAME ROUTE.
- 7.1.1.7. ELANDSRAND GOLD MINE TAXI RANK (Origin), KHUTSONG EXTENSION 3 MAIN TAXI RANK (NXUMALO STREET) (Destination) - GPWRDMWETA1919(1001HC10000E00050430)FROM ELANDSRAND GOLD MINE MAIN TAXI RANK, LOAD, PROCEED AND TURN LEFT INTO BLYVOOR ROAD, AND TURN RIGHT INTO DEELKRAAL /WELDVERDIEND ROAD, PROCEEED AND TURN LEFT INTO DEELKRAAL MAIN ROAD, DROP - OFF AT DEELKRAAL VILLAGE, PROCEED TO DEELKRAAL MAIN TAXI RANK, DROP OFF AND LOAD, AND RETURN BACK ONTO DEELKRAL/WELVERDIEND ROAD, PROCEED AND TURN RIGHT INTO WELVERDIEND/CARLETONVILLE ROAD AND TURN LEFT INTO SEVENTEENTH AVENUE, TURN RIGHT INTO 15TH AVENUE, TURN LEFT INTO SOMPANNE DRIVE, TURN LEFT INTO NZWANZWA DRIVE, AND PROCEED UP TO EXT 3 TAXI RANK, DROP OFF, PROCEED TO CARLTONVILLE MAIN TAXI RANK, DROP OFF AND LOAD.

RETURN ROUTE, FROM CARLTONVILLE MAIN TAXI RANK, TURN RIGHT INTO OSMIUM STREET, TURN RIGHT INTO KAOLINE STREET, PROCEED AND TURN LEFT INTO DOLLOMITE STREET, TURN RIGHT INTO R501, TURN LEFT INTO BLYVOOR ROAD, PROCEED TO NEW VILLAGE, DROP OFF AND LOAD, PROCEED TO BLYVOOR SPAR DROP OFF AND LOAD, PROCEDD TO ELLANDSRAND MINE, DROP OFF AND LOAD AT MAIN TAXI RANK, PROCEED TO WEDELA ON WEDELA/ELANDSRAND MINE ROAD. ENTER WEDELA AT SECOND AVENUE, TURN RIGHT INTO THIRD AVENUE, TURN LEFT INTO FIRST AVENUE, ENTER THE WEDELA MAIN TAXI RANK

 1) AOGPGP0122332 2) N MBAMBO 7203156289087
 3) 2610 DOVE STREET, BLY BANK 2499, CARLTON VILLE, 2500 BLACK UNION OF SOUTHERN AFRICA TAXI OPERATORS

 4) not available
 New OL
 5) 1 x 15 (Seating)

 6)
 Gazette Number:
 GPGWR297(NEW APPLICATIONS) (05 Jul 2017)

7.1.) Proposed List of Routes

- 7.1.1.) Minibus taxi-type service
- 7.1.1.1. CARLETONVILLE MAIN TAXI RANK (Origin), BLYBANK MAIN TAXI RANK (Destination) -GPWRDMBUSATO0103(10000M1001IE00050841)FROM CARLTONVILLE MAIN TAXI RANK, LOAD, TURN RIGHT INTO ONYX DRIVE, TURN LEFT INTO ANNAN ROAD, TURN RIGHT INTO STATION STREET, PROCEED AND JOIN R501, TURN RIGHT INTO SEALYHAM LAAN, TURN RIGHT INTO PELICAN STREET AND TURN RIGHT INTO QUAIL STREET, ENTER THE BLYBANK TAXI RANK ON QUAIL STREET, DROP OFF AND LOAD AND RETURN BACK TO CARLTONVILLE MAIN TAXI RANK ON THE SAME ROUTE
- 7.1.1.2. CARLETONVILLE MAIN TAXI RANK (Origin), Randfontein Station (Randfontein) (Destination) -GPWRDM(BUSATO)0101(10000M1000C110048559)FROM CARLTONVILLE MAIN TAXI RANK, LOAD, TURN RIGHT INTO ONYX DRIVE; TURN LEFT INTO ANNAN ROAD, TURN RIGHT INTO STATION STREET, EXITING INTO R501 ROAD TO RANDFONTEIN. TURN LEFT INTO MERCEDES STREET, TURN LEFT INTO FEDLER STREET, TURN LEFT INTO SECOND STREET AND TURN RIGHT INTO STATION STREET TAXI RANK, DROP OFF AND LOAD AND RETURN BACK TO CARLTONVILLE MAIN TAXI RANK THE SAME ROUTE
- 7.1.1.3. CARLETONVILLE MAIN TAXI RANK (Origin), MARABASTAD MAIN TAXI RANK (Destination) -GPWRDM(BUSATO)0106(10000M1000LO10048562)FROM CARLTONVILLE MAIN TAXI RANK, LOAD, TURN RIGHT INTO ONYX RYLAAN, TURN LEFT INTO ANNAN ROAD, PROCEED AND TURN LEFT INTO STATION STREET, TURN RIGHT INTO ADA STREET, PROCEED INTO R500, PROCEED INTO R47,TURN RIGHT INTO R24, PROCEED INTO

R563, TURN LEFT INTO R47, PROCEED AND JOIN R28. TURN LEFT INTO R511, ENTER CHURCH STREET AND ENTER PRETORIA (MARABASTAD) TAXI RANK, DROP OFF AND LOAD, AND RETURN BACK THE SAME ROUTE TO CARLETONVILLE.

7.1.1.4. CARLETONVILLE MAIN TAXI RANK (Origin), EVATON TEMPORARY ALLOCATED TAXI RANK (Destination) -GPWRDM(BUSATO)0102(10000M1205SE10048565)FROM CARLTONVILLE MAIN TAXI RANK, LOAD TURN LEFT INTO OSMIUM STREET, TURN RIGHT INTO ANNAN ROAD, EXITING INTO R500 ROAD TO PARYS, TURN LEFT INTO RAATSAKRAAL ROAD AND TURN LEFT INTO GOLDEN HIGHWAY R553, TURN RIGHT INTO MOSHOESHOE STREET, TURN RIGHT INTO ADAMS STREET AND TURN LEFT INTO WEST STREET, ENTERING THE EVATON MAIN TAXI RANK, DROP OFF AND LOAD AND RETURN BACK TO CARLETONVILLE MAIN TAXI RANK.

1) AOGPGP0122335 8	2) N FICA 6904145656085	,	EET, CARLTONVILLE, MERAFONG, NION OF SOUTHERN AFRICA TAXI
 4) not available 6) 	New OL	5) 1 x 15 (Seating Gazette Number:	GPGWR297(NEW APPLICATIONS)
			(05 Jul 2017)

- 7.1.) Proposed List of Routes
- 7.1.1.) Minibus taxi-type service
- 7.1.1.1. CARLETONVILLE MAIN TAXI RANK (Origin), BLYBANK MAIN TAXI RANK (Destination) -GPWRDMBUSATO0103(10000M1001IE00050841)FROM CARLTONVILLE MAIN TAXI RANK, LOAD, TURN RIGHT INTO ONYX DRIVE, TURN LEFT INTO ANNAN ROAD, TURN RIGHT INTO STATION STREET, PROCEED AND JOIN R501, TURN RIGHT INTO SEALYHAM LAAN, TURN RIGHT INTO PELICAN STREET AND TURN RIGHT INTO QUAIL STREET, ENTER THE BLYBANK TAXI RANK ON QUAIL STREET, DROP OFF AND LOAD AND RETURN BACK TO CARLTONVILLE MAIN TAXI RANK ON THE SAME ROUTE
- 7.1.1.2. CARLETONVILLE MAIN TAXI RANK (Origin), Randfontein Station (Randfontein) (Destination) -GPWRDM(BUSATO)0101(10000M1000C110048559)FROM CARLTONVILLE MAIN TAXI RANK, LOAD, TURN RIGHT INTO ONYX DRIVE; TURN LEFT INTO ANNAN ROAD, TURN RIGHT INTO STATION STREET, EXITING INTO R501 ROAD TO RANDFONTEIN. TURN LEFT INTO MERCEDES STREET, TURN LEFT INTO FEDLER STREET, TURN LEFT INTO SECOND STREET AND TURN RIGHT INTO STATION STREET TAXI RANK, DROP OFF AND LOAD AND RETURN BACK TO CARLTONVILLE MAIN TAXI RANK THE SAME ROUTE
- 7.1.1.3. CARLETONVILLE MAIN TAXI RANK (Origin), MARABASTAD MAIN TAXI RANK (Destination) -GPWRDM(BUSATO)0106(10000M1000LO10048562)FROM CARLTONVILLE MAIN TAXI RANK, LOAD, TURN RIGHT INTO ONYX RYLAAN, TURN LEFT INTO ANNAN ROAD, PROCEED AND TURN LEFT INTO STATION STREET, TURN RIGHT INTO ADA STREET, PROCEED INTO R500, PROCEED INTO R47,TURN RIGHT INTO R24, PROCEED INTO R563,TURN LEFT INTO R47, PROCEED AND JOIN R28. TURN LEFT INTO R511, ENTER CHURCH STREET AND ENTER PRETORIA (MARABASTAD) TAXI RANK, DROP OFF AND LOAD, AND RETURN BACK THE SAME ROUTE TO CARLETONVILLE.
- 7.1.1.4. CARLETONVILLE MAIN TAXI RANK (Origin), EVATON TEMPORARY ALLOCATED TAXI RANK (Destination) -GPWRDM(BUSATO)0102(10000M1205SE10048565)FROM CARLTONVILLE MAIN TAXI RANK, LOAD TURN LEFT INTO OSMIUM STREET, TURN RIGHT INTO ANNAN ROAD, EXITING INTO R500 ROAD TO PARYS, TURN LEFT INTO RAATSAKRAAL ROAD AND TURN LEFT INTO GOLDEN HIGHWAY R553, TURN RIGHT INTO MOSHOESHOE STREET, TURN RIGHT INTO ADAMS STREET AND TURN LEFT INTO WEST STREET, ENTERING THE EVATON MAIN TAXI RANK, DROP OFF AND LOAD AND RETURN BACK TO CARLETONVILLE MAIN TAXI RANK.

1) AOGPGP0122341 2) PF MODISE 54100755 2	543088 3) 2684 KHUTSONG, CARLETONVILLE, CARLETONVILLE, 2499 CARLETONVILLE UNITED TAXI ASSOCIATION
 4) not available New OL 6) 	5) 1 x 15 (Seating) Gazette Number: GPGWR297(NEW APPLICATIONS) (05 Jul 2017)

7.1.) Proposed List of Routes

7.1.1.) Minibus taxi-type service

7.1.1.1. CARLETONVILLE MAIN TAXI RANK (Origin), KHUTSONG EXTENSION 3 MAIN TAXI RANK (NXUMALO STREET) (Destination) - GPWRDMCUTA0303(10000M10000E00049932)FROM CARLETONVILLE MAIN TAXI RANK)TURN RIGHT INTO ONYX DRIVE, PROCEED INTO AGATE STR, TURN RIGHT INTO AGNEW ROAD, TURN LEFT INTO N12 TO JOHANNESBURG, TURN RIGHT INTO R558, TURN LEFT AND PROCEED ACROSS RAILWAY LINE INTO LENASIA DRIVE, ENTER LENASIA MAIN TAXI RANK DROP OFF AND PROCEED INTO NERVANE DRIVE, TURN RIGHT INTO N12, TURN LEFT INTO SOUTH GATE SHOPPING MALL MAIN TAXI RANK, DROP OFF ONLY, RETURN TO N12, PROCEED AND TURN LEFT INTO RISSIK STREET, PROCEED AND TURN RIGHT INTO DE VILLIERS STR..

PROCEED AND TURN LEFT INTO WANDERES STREET, PROCEED AND TURN LEFT INTO PARK CITY MAIN TAXI RANK DROP OFF LOAD

AND BACK SAME ROUTE.

7.1.1.2. CARLETONVILLE MAIN TAXI RANK (Origin), Deelkraal Mine Taxi Rank (Deelkraal) (Destination) -GPWRDMCUTA0319(10000M10000700049935)FROM CARLETONVILLE MAIN TAXI RANK, TURN LEFT INTO ONYX DRIVE. PROCEED AND TURN RIGHT INTO N12/ R29, TURN LEFT INTO WELVERDIEND / EANDSRAND DRIVE, PROCEED AND TURN RIGHT INTO DEELKRAAL DRIVE, PROCEED AND TURN LEFT INTO DEELKRAAL VILLAGE, DROP OFF AND PICK UP AND PROCEED INTO DEELKRAAL MINE MAIN TAXI RANK DROP PICKUP

AND BACK SAME ROUTE.

7.1.1.3. CARLETONVILLE MAIN TAXI RANK (Origin), Blyvoor Mine Taxi Rank (Blyvoor Rank) (Destination) -GPWRDMCUTA0305(10000M10000C00049937)FROM CARLETONVILLE MAIN TAXI RANK, TURN LEFT, INTO ONYX DRIVE, PROCEED, TURN LEFT INTO DOLOMITE DRIVE, PROCEED AND TURN RIGHT INTO N12 / R 29, TURN LEFT INTO BLYVOOR DRIVE, TURN LEFT INTO BLYVOOR VILLAGE MAIN TAXI RANK, DROP OFF AND PICKUP, PROCEED TO NEW VILLAGE SETTLEMENT, TURN RIGHT INTO VALHALLA STREET DROP OFF AND PICK UP, PROCEED INTO 40TH AVE, PROCEED AND CURVE INTO 35TH AVENUE, PROCEED INTO NO. 2 AND NO. 3 MINE TAXI RANK DROP OFF PICKUP

AND BACK SAME ROUTE.

7.1.1.4. CARLETONVILLE MAIN TAXI RANK (Origin), Tshwane Main Taxi Rank (Bloed Street) (Destination) -GPWRDMCUTA0345(10000M1001EV10049938)FROM CARLETONVILLE MAIN TAXI RANK, TURN RIGHT INTO ONYX DRIVE, TURN LEFT INTO ANNAN ROAD, TURN LEFT INTO STATION STREET, TURN LEFT INTO TARLTON, PROCEED INTO R500 PASS TRAFFIC DEPARTMENT, PASS DE PAN SETTLEMENT, TURN RIGHT INTO N14, TURN RIGHT AT THE T-JUNCTION INTO HEKPOORT/KRUGERSDORP ROAD, TURN LEFT TO REJOIN N14, TURN LEFT AT 4 WAY- STOP AT MULDERSDRIFT GARAGE, DROP OFF ONLY PROCEED AND TURN LEFT INTO CENTURION MAIN TAXI RANK, DROP OFF ONLY, PROCEED INTO R28 AND ENTER BOSMAN STREET TURN RIGHT INTO SOUTHPANSBERG STREET AND ENTER BLOED STREET MAIN TAXI RANK DROP OFF,

RETURN: TURN LEFT INTO SCHUBBAT STREET, PROCEED TO R28, PROCEED AND RETURN BACK THE SAME ROUTE

7.1.1.5. CARLETONVILLE MAIN TAXI RANK (Origin), Baragwanath Hospital Main Taxi Rank (old Potchefstroom Road) (Destination) - GPWRDMCUTA0312(10000M10008210049939)FROM CARLETONVILLE MAIN TAXI RANK, TURN RIGHT INTO ONYX DRIVE, PROCEED INTO AGATE STREET, TURN RIGHT INTO AGNEW ROAD, TURN LEFT INTO N12 TO JOHANNESBURG, TURN LEFT INTO R68, TURN RIGHT INTO OLD POTCH RD (SOWETO), PROCEED PASS MOROKA POLICE STATION INTO BARAGWANATH HOSPITAL MAIN TAXI RANK, DROP OFF AND LOAD

AND BACK SAME ROUTE.

7.1.1.6. CARLETONVILLE MAIN TAXI RANK (Origin), Leratong Hospital Main Taxi Rank (Destination) -GPWRDMCUTA0315(10000M1000CO10049941)FROM CARLETONVILLE MAIN TAXI RANK, TURN RIGHT INTO ONYX DRIVE. PROCEED INTO AGATE STREET. TURN RIGHT INTO AGNEW ROAD, TURN LEFT INTO N12 TO JOHANNESBURG, TURN LEFT INTO R28, PROCEED PASS RANDFONTEIN INTO MAIN REEF ROAD TO KRUGERSDORP, TURN LEFT INTO MONUMENT ROAD, PROCEED INTO KRUGER STREET, TURN LEFT INTO LUIPAARD MAIN TAXI RANK DROP OFF ONLY AND PROCEED LEFT INTO PRETORIA STREET, PROCEED INTO KRUGERSDORP MAIN TAXI RANK, DROP OFF ONLY, PROCEED AND TURN RIGHT INTO R558, PROCEED INTO ADCOCK ROAD, PROCEED INTO LERATONG HOSPITAL MAIN TAXI RANK DROP AND LOAD,

BACK THE SAME ROUTE

7.1.1.7. CARLETONVILLE MAIN TAXI RANK (Origin), WESTONARIA MAIN TAXI RANK (DAVIES STREET) (Destination) -GPWRDMCUTA0338(10000M1000VO10049942)FROM CARLETONVILLE MAIN TAXI RANK, TURN RIGHT INTO ONYX DRIVE, PROCEED INTO AGATE STREET. TURN RIGHT INTO AGNEW ROAD, TURN LEFT INTO N12, PROCEED AND TURN RIGHT INTO BLIGNAUT LAAN, PROCEED INTO VAN REEBECK STREET, TURN LEFT INTO DAVIE STREET, PROCEED AND ENTER THE WESTONARIA MAIN TAXI RANK,

RETURN THE SAME ROUTE

7.1.1.8. CARLETONVILLE MAIN TAXI RANK (Origin), COROBRICKOR MAIN TAXI RANK (Destination) -GPWRDMCUTA0328(10000M1001F000049944)FROM CARLETONVILLE MAIN TAXI RANK, TURN RIGHT INTO ONYX DRIVE, PROCEED INTO AGATE STREET. TURN RIGHT INTO AGNEW ROAD, TURN LEFT INTO N12, PROCEED TO CEMENTATION, DROP OFF ONLY, PROCEED AND TURN RIGHT INTO LEEUWPOORT DRIVE, PROCEED TO LEEUWPOORT SQUATERS CAMP, PROCEED TO LEEUWPOORT MAIN TAXI RANK, DROP-PICKUP, AND REJOIN LEEUWPOORT DR. TURN RIGHT INTO N12, TURN LEFT INTO COROBRICKOR MAIN TAXI RANK

AND BACK THE SAME ROUTE

7.1.1.9. CARLETONVILLE MAIN TAXI RANK (Origin), WELVERDIEND MAIN TAXI RANK (on 10th Avenue) (Destination) -GPWRDMCUTA0304(10000M10000100049945)FROM CARLETONVILLE MAIN TAXI RANK, TURN RIGHT INTO ONYX DRIVE, TURN LEFT INTO ANNAN ROAD, AND TURN LEFT INTO STATION STREET. PROCEED INTO OBERHOLZER MAIN TAXI RANK PICKUP ONLY, AND PROCEED PASS FRIENDLY SUPERMARKET, PROCEED INTO R501, PROCEED PASS WELVERDIEND POLICE STATION, OFFLOAD AND PICK UP, MAKE A U-TURN AT POLICE STATION AND REJOIN R501, TURN LEFT AND CROSS RAIL-LINE INTO 17TH AVENUE, TURN LEFT INTO 10TH AVENUE, TURN RIGHT INTO WELVERDIEND MAIN TAXI RANK AND

RETURN USING SAME ROUTE

7.1.1.1 CARLETONVILLE MAIN TAXI RANK (Origin), EAST DRIEFONTEIN MINE TAXI RANK (Driefontein) (Destination) -GPWRDMCUTA0321(10000M10000P00049946)FROM CARLETONVILLE MAIN TAXI RANK,TURN RIGHT INTO ONYX DRIVE, PROCEED INTO AGATE STREET, TURN RIGHT INTO AGNEW ROAD, TURN LEFT INTO N12, PROCEED TO CEMENTATION, DROP OFF, PROCEED AND TURN RIGHT INTO LEEUWPOORT DRIVE, TURN RIGHT INTO EAST DRIEFONTEIN MINE TAXI RANK AND

BACK THE SAME ROUTE.

- 7.1.1.1 CARLETONVILLE MAIN TAXI RANK (Origin), WESTDRIEFONTEIN MINE TAXI RANK (Westdriefontein) (Destination) -GPWRDMCUTA0322(10000M10000Q00049947)FROM CARLETONVILLE MAIN TAXI RANK, TURN RIGHT INTO ONYX DRIVE, PROCEED INTO AGATE STREET, TURN RIGHT INTO AGNEW ROAD, TURN LEFT INTO N12, TURN RIGHT INTO PRIVATE ROAD, DROP OFF AT MARRIED COUTERS, PROCEED TO NO. 4 MINE TAXI RANK, DROP OFF AND PICK UP, RETURN THE SAME ROUTE
- 7.1.1.1 CARLETONVILLE MAIN TAXI RANK (Origin), KHUTSONG EXTENSION 3 MAIN TAXI RANK (NXUMALO STREET) (Destination) - GPWRDMCUTA0331(10000M10000E00049948)FROM CARLTONVILLE MAIN TAXI RANK, LOAD, TURN RIGHT INTO ONYX DRIVE, TURN LEFT ANNAN ROAD, TURN LEFT INTO SOUTH STREET, TURN RIGHT INTO ADA STREET, PROCEED AND TURN LEFT INTO WELVERDIEND ROAD, TURN LEFT INTO KHUTSONG SOUTH MAIN TAXI RANK. DROP AND PICK UP, TURN RIGHT INTO SOMPANO STREET, PROCEED AND TURN LEFT INTO MOFOBE STREET, TURN LEFT INTO NXUMALO DRIVE, PROCEED AND TURN RIGHT INTO NZWANZWA DRIVE, TURN LEFT INTO NXUMALO DRIVE, PROCEED INTO KHUTSONG MAIN TAXI RANK ON NXUMALO STREET, DROP OFF AND LOAD,

RETURN THE SAME ROUTE

- 7.1.1.1 CARLETONVILLE MAIN TAXI RANK (Origin), Khutsong South Taxi Rank (Khutsong South) (Destination) -GPWRDMCUTA0303A(10000M10000800049949)FROM CARLTONVILLE MAIN TAXI RANK, LOAD, TURN RIGHT INTO ONYX DRIVE, TURN LEFT INTO ANNAN ROAD, PROCEED AND TURN LEFT INTO SOUTH STREET, TURN RIGHT INTO ADA STREET, PROCEED AND TURN RIGHT INTO OBERHOLZER MAIN TAXI RANK, LOAD AND PROCEED PASS TRAFFIC DEPARTMENT AND JOIN R500, TURN LEFT INTO WELVERDIEND ROAD AND PROCEED TO WATERSEDGE GARAGE, DROP OFF, PROCEED TO LIVING GOLD, DROP OFF AND LOAD, PROCEED AND TURN LEFT INTO KHUTSONG SOUTH MAIN TAXI RANK,DROP OFF AND LOAD ALTERNATE TO ROUTE GPWRDMCUTA0303
- 7.1.1.1 CARLETONVILLE MAIN TAXI RANK (Origin), MPONENG MINE TAXI RANK (Western Deep levels South) (Destination) -GPWRDMCUTA0324(10000M1001EZ00049950)FROM CARLTONVILLE MAIN TAXI RANK, TURN RIGHT INTO ONYX DRIVE, TURN RIGHT INTO ANNAN ROAD, PROCEED INTO R500, PROCEED TO WALMASERU SETTLEMENT, DROP OFF AND PICK UP, TURN RIGHT INTO PRIVATE ROAD AND PROCEED TO MPONENG MINE TAXI RANK AND

RETURN THE SAME ROUTE

- 7.1.1.1 CARLETONVILLE MAIN TAXI RANK (Origin), DEPAN FARMS AND BRANDVLEI FARMS (Destination) -GPWRDMCUTA0329(10000M1001F100049951)FROM CARLTONVILLE MAIN TAXI RANK, TURN RIGHT ONXY DRIVE, TURN RIGHT INTO ANNAN ROAD, PROCEED INTO STATION STREET, TURN LEFT INTO VAN ZYL STREET, LOAD, TURN LEFT INTO ADA ROAD, PROCEED INTO R500, PROCEED TO DEPAN FARMS, DROP OFF AND LOAD, PROCEED PASS FOURWAY STOP, TURN RIGHT INTO KRUGERSDORP ROAD, PROCEED TO BRANDTVLEI, DROP OFF AND PICK UP AT BRANDTVLEI GARAGE, MAKE A U-TURN AND RETURN BACK THE SAME ROUTE
- 7.1.1.1 CARLETONVILLE MAIN TAXI RANK (Origin), NEW INDUSTRIAL (HAWLAGE STREET TAXI RANK) (Destination) -GPWRDMCUTA0333(10000M1001EX00049952)FROM CARLTONVILLE MAIN TAXI RANK,TURN RIGHT INTO ONYX DRIVE, PROCEED INTO ARGATE STREET, TURN RIGHT INTO AGNEW ROAD, PROCEED ACROSS RAILWAY LINE, TURN LEFT INTO HAWLAGE STREET, PROCEED AND ENTER INTO INDUSTRIA AREA HAWLAGE STREET TAXI RANK,

RETURN THE SAME ROUTE

7.1.1.1 KHUTSONG EXTENSION 3 MAIN TAXI RANK (NXUMALO STREET) (Origin), WELVERDIEND MAIN TAXI RANK (on 10th Avenue) (Destination) - GPWRDMCUTA0336(10000E10000100049953)FROM KHUTSONG MAIN TAXI RANK ON NXUMALO STREET, TURN LEFT INTO NZWANZWA DRIVE, PROCEED AND TURN RIGHT INTO SOMPANE DRIVE, PROCEED AND TURN RIGHT INTO WEVERDIEND ROAD, DROP OFF AND LOAD, PROCEED AND TURN LEFT INTO SEVENTEETH AVENUE, TURN RIGHT INTO TENTH AVENUE, PROCEED AND ENTER THE WELVERDIEND MAIN TAXI RANK ON 10TH AVENUE,

RETURN BACK THE SAME ROUTE

7.1.1.1 KHUTSONG EXTENSION 3 MAIN TAXI RANK (NXUMALO STREET) (Origin), Carletonville Taxi Rank (EXT 7& 9) (Destination) - GPWRDMCUTA0334(10000E1001EW00049954)FROM KHUTSONG MAIN TAXI RANK ON NXUMALO STREET, TURN LEFT INTO NZWANZWA DRIVE, PROCEED AND TURN RIGHT INTO SOMPANE DRIVE, TURN LEFT INTO WELVERDIEND ROAD, PROCEED AND TURN RIGHT INTO R500, PROCEED AND TURN LEFT AFTER THE BRIDGE INTO STATION STREET, PROCEED AND TURN LEFT INTO PAUL KRUGER STREET, TURN RIGHT INTO ONYX DRIVE, TURN RIGHT INTO CORRONATION STREET, TURN LEFT INTO BLOUBERG STREET, DROP OFF AND PICK UP ALL THE WAY

AND RETURN ALONG THE SAME ROUTE

7.1.1.1 KHUTSONG EXTENSION 3 MAIN TAXI RANK (NXUMALO STREET) (Origin), Carletonville Taxi Rank (EXT 7& 9) (Destination) - GPWRDMCUTA0335(10000E1001EW00049955)FROM KHUTSONG MAIN TAXI RANK ON NXUMALO STREET, TURN LEFT INTO NZWANZWA DRIVE, PROCEED AND TURN RIGHT INTO SOMPANE DRIVE, TURN LEFT INTO WELVERDIEND ROAD, PROCEED AND TURN RIGHT INTO R500, PROCEED AND TURN LEFT AFTER THE BRIDGE INTO STATION STREET, PROCEED AND TURN LEFT INTO PAUL KRUGER STREET, TURN RIGHT INTO ONYX DRIVE, TURN RIGHT INTO CORRONATION STREET, TURN LEFT INTO BLOUBERG STREET, DROP OFF, PICK UP ALL THE WAY

ON RETURN DROP OFF AND PICK UP AT CHECKER'S STORE

AND RETURN ALONG THE SAME ROUTE

7.1.1.2 CARLETONVILLE MAIN TAXI RANK (Origin), HARMONY GOLD MINE TAXI RANK (Destination) -GPWRDMCUTA0337(10000M1001EY00049956)FROM THE CARLETONVILLE MAIN TAXI RANK, TURN LEFT INTO ONYX DRIVE. PROCEED TO CHECKERS, DROP OFF AND LOAD, PROCEED AND TURN RIGHT INTO N12 / R29, PROCEED AND TURN LEFT INTO HARMONEY DRIVE, PROCEED INTO HARMONY MINE NO.1 TAXI RANK, DROP OFF AND PICK UP, RETURN TO HARMONY DRIVE AND PROCEED TO HARMONY MINE NO. 3 TAXI RANK DROP AND PICK UP.

RETURN THE SAME ROUTE

7.1.1.2 CARLETONVILLE MAIN TAXI RANK (Origin), JOHANNESBURG PARK CITY MAIN TAXI RANK (Destination) -GPWRDM(CUTA)0313(10000M1001S010119737)FROM CARLETONVILLE MAIN TAXI RANK)TURN RIGHT INTO ONYX DRIVE, PROCEED INTO AGATE STR, TURN RIGHT INTO AGNEW ROAD, TURN LEFT INTO N12 TO JOHANNESBURG, TURN RIGHT INTO R558, TURN LEFT AND PROCEED ACROSS RAILWAY LINE INTO LENASIA DRIVE, ENTER LENASIA MAIN TAXI RANK DROP OFF AND PROCEED INTO NERVANE DRIVE, TURN RIGHT INTO N12, TURN LEFT INTO SOUTH GATE SHOPPING MALL MAIN TAXI RANK, DROP OFF ONLY, RETURN TO N12, PROCEED AND TURN LEFT INTO RISSIK STREET, PROCEED AND TURN RIGHT INTO DE VILLIERS STR.. PROCEED AND TURN LEFT INTO WANDERES STREET, PROCEED AND TURN LEFT INTO PARK CITY MAIN TAXI RANK DROP OFF LOAD

AND BACK SAME ROUTE.

JOHANNESBURG

Address to which representations must be submitted: The Secretary, Local Road Transportation Board, Private Bag X12, Johannesburg, 2000, and the respective applicant.

Adres waarheen vertoë gerig moet word: Die Sekretaris, Plaaslike Padvervoerraad, Privaat Sak X12, Johannesburg, 2000, en die betrokke applikant.

Full particulars in respect of each application are open to inspection at the Local Road Transportation Board's office.

Volle besonderhede ten opsigte van elke aansoek lê ter insae by die Plaaslike Padvervoerraad se kantoor.

GPGWR300

 AOGPGP0122227 2) APM COACH LINE APM COACH LINE 9 (PTY)LTD 2017/160965/07 4) not available New OL 	 NO 1404 PEBBLE CREEK ESTATE, GREENSTONE, JOHANNESBURG, 1609 1 x 65 (Seating) 	
6)	Gazette Number: GPGWR300(NMBT) (19 Jul 2017)	
7.1.) Proposed List of Routes7.1.1.) Charter service		
 CHARTER TYPE SERVICES. NATIONAL ROUTE CODE: BOARD ROUTE CODE:GPBRCCHARTER02 DESTINATION: To points with a common destination points within the province of Gauteng. ORIGIN: From points situated within the Province of 0 DESCRIPTION: Trips must be between points situate destination within the boundaries of the Republic of S points within the Province of Gauteng. TIME-TABLE: Pre-arranged trips. SERVICE CONDITIONS IMPOSED BY GAUTENG F 1. This operating license is subject to all relevant provLand Transport Regulations of 2009, the Regulations Road Traffic Act 93 of 1996, Regulations in terms of the local authority within the applicant's area of opera 2. A valid certificate of fitness (COF) must be submit that is, one year from the date of issue. 3. The vehicle that was approved for the operations regulatory Entity. 4. The distinguishing mark issued with the operating l prescribed. 5. This service is for the conveyance of groups of past chauffer driven vehicle. 6. A "special event" means a cultural, marriage, fune event, or any entertainment, conference, exhibition of specific consecutive days at a predetermined venue of 7. The vehicle must be marked in the prescribed marked in the p	ed within the Province of Gauteng to points with a common south Africa and transporting the same group back to the starting PROVINCIAL REGULATORY ENTITY : visions of the National Land Transport Act 05 of 2009, the National of Gauteng Public Transport Regulatory Entity of 2011, National the National Road Traffic Act, 1996 and all the by-laws relevant to titon. ted to the Gauteng Provincial Regulatory Entity on an annual basis, shall not be altered without the approval of the Gauteng Provincial licence must be displayed on the vehicle at all times in the manner essengers on pre-arranged trips including special events with a rals, religious, sporting (supporters or participants), recreational r show, which is to occur or be held on a specific day or a number of por venues. Inter. ust keep in the vehicle a complete passenger list as prescribed, number and address.	
1) AOGPGP0122228 2) APM COACH LINE APM COACH LI 2 (PTY)LTD 2017/160965/07	JOHANNESBURG, 1609	
4) not available New OL6)	5) 1 x 65 (Seating) Gazette Number: GPGWR300(NMBT) (19 Jul 2017)	
7.1.) Proposed List of Routes7.1.1.) Charter service		
 7.1.1.1. Pretoria (Origin), Pretoria (Destination) - GPBRCCHARTER02(1100HM1100HM00210425)THE CONVEYANCE OF : CHARTER TYPE SERVICES. NATIONAL ROUTE CODE: BOARD ROUTE CODE:GPBRCCHARTER02 DESTINATION: To points with a common destination within the boundaries of the Republic of South Africa and back to points within the province of Gauteng. ORIGIN: From points situated within the Province of Gauteng. DESCRIPTION: Trips must be between points situated within the Province of Gauteng to points with a common destination within the boundaries of the Republic of South Africa and transporting the same group back to the starting points within the Province of Gauteng. TIME-TABLE: Pre-arranged trips. SERVICE CONDITIONS IMPOSED BY GAUTENG PROVINCIAL REGULATORY ENTITY : 1. This operating license is subject to all relevant provisions of the National Land Transport Act 05 of 2009, the National Land Transport Regulations of 2009, the Regulations of Gauteng Public Transport Regulatory Entity of 2011, National Road Traffic Act 93 of 1996, Regulations in terms of the National Road Traffic Act, 1996 and all the by-laws relevant to 		

the local authority within the applicant's area of operation. 2. A valid certificate of fitness (COF) must be submitted to the Gauteng Provincial Regulatory Entity on an annual basis, that is, one year from the date of issue.

3. The vehicle that was approved for the operations shall not be altered without the approval of the Gauteng Provincial

Regulatory Entity.

4. The distinguishing mark issued with the operating licence must be displayed on the vehicle at all times in the manner prescribed.

5. This service is for the conveyance of groups of passengers on pre-arranged trips including special events with a chauffer driven vehicle.

6. A "special event" means a cultural, marriage, funerals, religious, sporting (supporters or participants), recreational event, or any entertainment, conference, exhibition or show, which is to occur or be held on a specific day or a number of specific consecutive days at a predetermined venue or venues.

7. The vehicle must be marked in the prescribed manner.

8. In the case of a long distance service the holder must keep in the vehicle a complete passenger list as prescribed, namely, name of passenger, contact person, contact number and address.

9. The authority and conditions contained herein may be reviewed at any time.

NOTE: THESE CONDITIONS MUST BE DISPLAYED WITHIN THE VEHICLE AT ALL TIMES.

1) AOGPGP0122317 2 3	AZWIANEWI FREDDY TSHIGABE 7607295424084	3) 15730/78 BAARDWIPSTER ATTERIDGEVILLE X 34, TS	
	lew OL	5) 1 x 15 (Seating)	
6)		Gazette Number: GPGWR30	NMBT) (19 Jul 2017)
0)		Gazette Number. Of GW130	
7.1.) Proposed List of F	Routes		
7.1.1.) Charter service			
,			
CHARTER TY NATIONAL RC BOARD ROUT DESTINATION points within th ORIGIN: From DESCRIPTION destination with points within th TIME-TABLE: SERVICE CON 1. This operatin Land Transpor Road Traffic A the local autho 2. A valid certi that is, one yea 3. The vehicle Regulatory Ent 4. The distingu prescribed. 5. This service chauffer driver 6. A "special e event, or any e specific consec 7. The vehicle 8. In the case of namely, name 9. The authorit NOTE: THESI	E CODE:GPBRCCHARTER02 I: To points with a common destination with province of Gauteng. points situated within the Province of Gauteng. V: Trips must be between points situated within the boundaries of the Republic of Source Pre-arranged trips. NDITIONS IMPOSED BY GAUTENG PRO ing license is subject to all relevant provisi t Regulations of 2009, the Regulations of ct 93 of 1996, Regulations in terms of the rity within the applicant's area of operatio ficate of fitness (COF) must be submitted ar from the date of issue. that was approved for the operations sha tity. ishing mark issued with the operating lices is for the conveyance of groups of passe	thin the boundaries of the Republiteng. within the Province of Gauteng to the Africa and transporting the same DVINCIAL REGULATORY ENTIT ons of the National Land Transport Gauteng Public Transport Regula National Road Traffic Act, 1996 and to the Gauteng Provincial Regula Il not be altered without the appro- nce must be displayed on the velo- ngers on pre-arranged trips included a, religious, sporting (supporters of ow, which is to occur or be held of enues. keep in the vehicle a complete pon ber and address. reviewed at any time. VITHIN THE VEHICLE AT ALL T	ic of South Africa and back to points with a common he group back to the starting Y : rt Act 05 of 2009, the National atory Entity of 2011, National and all the by-laws relevant to atory Entity on an annual basis, oval of the Gauteng Provincial hicle at all times in the manner ding special events with a or participants), recreational on a specific day or a number of assenger list as prescribed, IMES.
1) AUGPGP0122317 2	7607295424084	 15730/78 BAARDWIPSTERT ATTERIDGEVILLE X 34, TSI 	
4) not available N	lew OL	5) 1 x 15 (Seating)	
6)		Gazette Number: GPGWR30	0(NMBT) (19 Jul 2017)
-,			
7.1.) Proposed List of F	Routes		
7.1.1.) Charter service			
7.1.1.1. Pretoria (Origir	n), Pretoria (Destination) - GPBRCCHAR PE SERVICES. DUTE CODE:	ER02(1100HM1100HM0021042	
			2

BOARD ROUTE CODE:GPBRCCHARTER02

DESTINATION: To points with a common destination within the boundaries of the Republic of South Africa and back to points within the province of Gauteng.

ORIGIN: From points situated within the Province of Gauteng.

DESCRIPTION: Trips must be between points situated within the Province of Gauteng to points with a common destination within the boundaries of the Republic of South Africa and transporting the same group back to the starting points within the Province of Gauteng.

TIME-TABLE: Pre-arranged trips.

SERVICE CONDITIONS IMPOSED BY GAUTENG PROVINCIAL REGULATORY ENTITY :

1. This operating license is subject to all relevant provisions of the National Land Transport Act 05 of 2009, the National Land Transport Regulations of 2009, the Regulations of Gauteng Public Transport Regulatory Entity of 2011, National Road Traffic Act 93 of 1996, Regulations in terms of the National Road Traffic Act, 1996 and all the by-laws relevant to the local authority within the applicant's area of operation.

2. A valid certificate of fitness (COF) must be submitted to the Gauteng Provincial Regulatory Entity on an annual basis, that is, one year from the date of issue.

3. The vehicle that was approved for the operations shall not be altered without the approval of the Gauteng Provincial Regulatory Entity.

4. The distinguishing mark issued with the operating licence must be displayed on the vehicle at all times in the manner prescribed.

. 5. This service is for the conveyance of groups of passengers on pre-arranged trips including special events with a chauffer driven vehicle.

6. A "special event" means a cultural, marriage, funerals, religious, sporting (supporters or participants), recreational event, or any entertainment, conference, exhibition or show, which is to occur or be held on a specific day or a number of specific consecutive days at a predetermined venue or venues.

7. The vehicle must be marked in the prescribed manner.

8. In the case of a long distance service the holder must keep in the vehicle a complete passenger list as prescribed, namely, name of passenger, contact person, contact number and address.

9. The authority and conditions contained herein may be reviewed at any time.

NOTE: THESE CONDITIONS MUST BE DISPLAYED WITHIN THE VEHICLE AT ALL TIMES.

1) AOGPGP0122317 2) ALUIMELWI JOHN TSHIGABE	3) 1114 KEURBOOM STREET, SUNDOWNER, JHB,
8 5701155422080	2165
4) not available New OL	5) 1 x 15 (Seating)
6)	Gazette Number: GPGWR300(NMBT) (19. Jul 2017)

6)

7.1.) Proposed List of Routes

7.1.1.) Charter service

7.1.1.1. Pretoria (Origin), Pretoria (Destination) - GPBRCCHARTER02(1100HM1100HM00210425)THE CONVEYANCE OF : CHARTER TYPE SERVICES.

NATIONAL ROUTE CODE:

BOARD ROUTE CODE: GPBRCCHARTER02

DESTINATION: To points with a common destination within the boundaries of the Republic of South Africa and back to points within the province of Gauteng.

ORIGIN: From points situated within the Province of Gauteng.

DESCRIPTION: Trips must be between points situated within the Province of Gauteng to points with a common destination within the boundaries of the Republic of South Africa and transporting the same group back to the starting points within the Province of Gauteng.

TIME-TABLE: Pre-arranged trips.

SERVICE CONDITIONS IMPOSED BY GAUTENG PROVINCIAL REGULATORY ENTITY :

1. This operating license is subject to all relevant provisions of the National Land Transport Act 05 of 2009, the National Land Transport Regulations of 2009, the Regulations of Gauteng Public Transport Regulatory Entity of 2011, National Road Traffic Act 93 of 1996, Regulations in terms of the National Road Traffic Act, 1996 and all the by-laws relevant to the local authority within the applicant's area of operation.

2. A valid certificate of fitness (COF) must be submitted to the Gauteng Provincial Regulatory Entity on an annual basis, that is, one year from the date of issue.

3. The vehicle that was approved for the operations shall not be altered without the approval of the Gauteng Provincial Regulatory Entity.

4. The distinguishing mark issued with the operating licence must be displayed on the vehicle at all times in the manner prescribed.

5. This service is for the conveyance of groups of passengers on pre-arranged trips including special events with a chauffer driven vehicle.

6. A "special event" means a cultural, marriage, funerals, religious, sporting (supporters or participants), recreational event, or any entertainment, conference, exhibition or show, which is to occur or be held on a specific day or a number of specific consecutive days at a predetermined venue or venues.

7. The vehicle must be marked in the prescribed manner.

8. In the case of a long distance service the holder must keep in the vehicle a complete passenger list as prescribed, namely, name of passenger, contact person, contact number and address.

9. The authority and conditions contained herein may be reviewed at any time. NOTE: THESE CONDITIONS MUST BE DISPLAYED WITHIN THE VEHICLE AT ALL TIMES.

 1) AOGPGP0122318 1	2) MF RAMARUMO 5303095571082	3) PO BOX1147, F	RANDBURG, RANDBURG, 2090
 4) not available 6) 	New OL	5) 1 x 15 (Seating) Gazette Number:	
7.1.) Proposed List o	f Routes		
7.1.1.) Charter servi	ce		
CHARTER T NATIONAL BOARD RO DESTINATIU points within ORIGIN: Fro DESCRIPTI destination v points within TIME-TABLI SERVICE C 1. This oper Land Transp Road Traffic the local aut 2. A valid co that is, one y 3. The vehi Regulatory F 4. The distin prescribed. 5. This servi chauffer driv 6. A "specia event, or am specific cons 7. The vehic 8. In the cas namely, nan 9. The autho	bort Regulations of 2009, the Regulations of Act 93 of 1996, Regulations in terms of the hority within the applicant's area of operatio ertificate of fitness (COF) must be submitted year from the date of issue. Cle that was approved for the operations sha Entity. guishing mark issued with the operating lice ce is for the conveyance of groups of passe en vehicle. I event" means a cultural, marriage, funerals	ithin the boundaries within the Province of th Africa and transpo- DVINCIAL REGULA ons of the National I Gauteng Public Tra National Road Traff n. I to the Gauteng Pro all not be altered with ence must be display ngers on pre-arrang s, religious, sporting now, which is to occur renues. r. keep in the vehicle mber and address.	of the Republic of South Africa and back to of Gauteng to points with a common orting the same group back to the starting TORY ENTITY : Land Transport Act 05 of 2009, the National nsport Regulatory Entity of 2011, National fic Act, 1996 and all the by-laws relevant to vincial Regulatory Entity on an annual basis, nout the approval of the Gauteng Provincial red on the vehicle at all times in the manner ed trips including special events with a (supporters or participants), recreational ur or be held on a specific day or a number of a complete passenger list as prescribed, ne.

1779

5) 1 x 13 (Seating)

3) 73 BEVERLY DRIVE, HILLSHAVEN, WESTONARIA,

Gazette Number: GPGWR300(NMBT) (19 Jul 2017)

- 1) AOGPGP0121436 2) ISAAC BHEKUYISE SELOI 4 6302275664088
- 4) not available New OL

6)

- 7.1.) Proposed List of Routes
- 7.1.1.) Scholar Transport
- 7.1.1.1. Hillshaven (Westonaria) (Origin), Glenharvie (Westonaria) (Destination) -

GPBRCEDUSELOI(1204V31204UX00245831)The conveyance of Education service:

National Route code: Board route code:

Destination: To PROSPERITUS PRIMARY AND SECONDARY SCHOOLS WITHIN WESTRAND DISTRICT MUNICIPALITY.

Origin: From 73 BEVERLY DRIVE IN WESTONARIA (WESTRAND DISTRICT MUNICIPALITY).

Description: The Education service is specifically for the conveyance of learners, students, pre-school children, and supervisors between places of residence (their) and Education, institutions.

Time Tables: The schedules for this service is as follows:

- Departure times: 05H45 AM TO 07H45 AM
- Return times: 13H00 PM TO 17H00 PM

DETAILED ROUTE DESCRIPTION:

Depart from house number 73 Beverly Drive in Hillshaven turn right into Mainreef Road, proceed straight into Glenharvie Combined School and turn back to Mainreef Road, turn right into T-junction and proceed straight into Fochville Road, turn left into Southdeep Mine, turn left into T-junction and load at the gate same route back to Mainreef Road, T-junction turn right and proceed straight to the T-junction turn left into Randfontein Road, proceed to crossed road and turn left to Westonaria, turn right at the stop sign offload and return back the same route.

Service conditions imposed by the Gauteng Provincial Regulatory Entity:

1. This operating license is subject to all relevant provisions of the National Land Transport Act 05 of 2009, the National Land Transport Regulations of 2009, the Regulations of Gauteng Public Transport Regulatory Entity of 2011, National Road Traffic Act 93 of 1996, Regulations in terms of the National Road Traffic Act, 1996 and all the by-laws relevant to the local authorities where the operator operates.

2. A valid certificate of fitness (COF) must be submitted to the Board on an annual basis, that is, one year from the date of issue.

3. The distinguishing mark issued with the operating licence must be displayed on the vehicle at all times in the manner prescribed.

4. The operator is also allowed to transport individuals or groups of passengers (Learners and educators) to and from their educational institution on unscheduled trips that are concerned exclusively with education-related activities.5. The holder of this operating licence must have in their vehicle, at all times, a completed passenger list reflecting the

name, contact person, contact number and address of each passenger.

6. The vehicle that was approved for the operations shall not be altered without the the Gauteng Provincial Regulatory Entity approval.

7. The authority and conditions contained herein may be reviewed at any time.

NOTE: THESE CONDITIONS MUST BE DISPLAYED WITHIN THE VEHICLE AT ALL TIMES.

- 7.1.2.) Charter service
- 7.1.2.1. Pretoria (Origin), Pretoria (Destination) GPBRCCHARTER02(1100HM1100HM00210425)THE CONVEYANCE OF : CHARTER TYPE SERVICES.

NATIONAL ROUTE CODE:

BOARD ROUTE CODE: GPBRCCHARTER02

DESTINATION: To points with a common destination within the boundaries of the Republic of South Africa and back to points within the province of Gauteng.

ORIGIN: From points situated within the Province of Gauteng.

DESCRIPTION: Trips must be between points situated within the Province of Gauteng to points with a common destination within the boundaries of the Republic of South Africa and transporting the same group back to the starting points within the Province of Gauteng.

TIME-TABLE: Pre-arranged trips.

SERVICE CONDITIONS IMPOSED BY GAUTENG PROVINCIAL REGULATORY ENTITY :

1. This operating license is subject to all relevant provisions of the National Land Transport Act 05 of 2009, the National Land Transport Regulations of 2009, the Regulations of Gauteng Public Transport Regulatory Entity of 2011, National Road Traffic Act 93 of 1996, Regulations in terms of the National Road Traffic Act, 1996 and all the by-laws relevant to the local authority within the applicant's area of operation.

2. A valid certificate of fitness (COF) must be submitted to the Gauteng Provincial Regulatory Entity on an annual basis, that is, one year from the date of issue.

3. The vehicle that was approved for the operations shall not be altered without the approval of the Gauteng Provincial Regulatory Entity.

4. The distinguishing mark issued with the operating licence must be displayed on the vehicle at all times in the manner prescribed.

5. This service is for the conveyance of groups of passengers on pre-arranged trips including special events with a chauffer driven vehicle.

6. A "special event" means a cultural, marriage, funerals, religious, sporting (supporters or participants), recreational event, or any entertainment, conference, exhibition or show, which is to occur or be held on a specific day or a number of specific consecutive days at a predetermined venue or venues. 7. The vehicle must be marked in the prescribed manner. 8. In the case of a long distance service the holder must keep in the vehicle a complete passenger list as prescribed, namely, name of passenger, contact person, contact number and address. 9. The authority and conditions contained herein may be reviewed at any time. NOTE: THESE CONDITIONS MUST BE DISPLAYED WITHIN THE VEHICLE AT ALL TIMES. 1) AOGPGP0121792 2) KELMAN NGELEKA 5707215869087 3) 01 SATUKNUS STREET, WESTONAREA, WESTONARIA, 1779 New OI 5) 1 x 19 (Seating) 4) not available 6) Gazette Number: GPGWR300(NMBT) (19 Jul 2017) 7.1.) Proposed List of Routes 7.1.1.) Scholar Transport 7.1.1.1. Westonaria (Westonaria) (Origin), Westonaria (Westonaria) (Destination) -GPBRCEDUNGELEKAK01(1204UZ1204UZ00248363)The conveyance of Education service: National Route code: Board route code: Destination: Education, school institutions to be listed. Origin: Places of residence to be listed. Description: The Education service is specifically for the conveyance of learners, students, pre-school children, and supervisors between places of residence (their) and Education, institutions. Time Tables: The schedules for this service is as follows: Departure times: Return times: Departure from house No.1 Saturn us Street at 06h00 and stop0602 on house No5. Saturn us Street to pick up a learner, drive straight and then turn left on leo Street. At the junction of Leo and Jupiter street turn to right and proceed to Mars Street then turn right at the junction of Mars and Sarel Ceilliers street proceed and turn left and joined Haarmlem street then drive towards Van Der Sarel and trun left drive towards north of Van Van Der Stel street. At the junction for Van Der Stell and Botha Street turn to left and proceed to Botha Street. Then at 16h10 stop near utopia flats and pick up a learner at house No.5 proceed on Botha and approach an intersection of Botha and Steyn Street and proceed on Steyn Street and turn left on the corner of steyn and Davies streets. Then drive straight on Davies Street towards the flats and stop 06h13 pick up leraners at house 78. Proceed on Allen street turn left on Briggs street approached intersection of Edward and Corringtition street and drive straight on Corringtition street, stop 06h15 and pick up a learner ay house NO.5 drive approach Allen street and turn to the right on Normand street and turn to left on Forbes street then stop 06h20 and pick up learners at house No.5. Drive straight on Forbes Street then approached De Wet Street. Drive Wet street towards the circle and join to Briggs street, then stop 05h25 and pick up learners at house No.31 and proceed straight on Briggs street and approach Briggs and Edward street crossing. Then drive straight to school, return from school to home Service conditions imposed by the Gauteng Provincial Regulatory Entity: 1. This operating license is subject to all relevant provisions of the National Land Transport Act 05 of 2009, the National Land Transport Regulations of 2009, the Regulations of Gauteng Public Transport Regulatory Entity of 2011, National Road Traffic Act 93 of 1996, Regulations in terms of the National Road Traffic Act, 1996 and all the by-laws relevant to the local authorities where the operator operates. 2.A valid certificate of fitness (COF) must be submitted to the Board on an annual basis, that is, one year from the date of issue. 3. The distinguishing mark issued with the operating licence must be displayed on the vehicle at all times in the manner prescribed. 4. The operator is also allowed to transport individuals or groups of passengers (Learners and educators) to and from their educational institution on unscheduled trips that are concerned exclusively with education-related activities. 5. The holder of this operating licence must have in their vehicle, at all times, a completed passenger list reflecting the name, contact person, contact number and address of each passenger. 6. The vehicle that was approved for the operations shall not be altered without the Gauteng Provincial Regulatory Entity approval 7. The authority and conditions contained herein may be reviewed at any time. NOTE: THESE CONDITIONS MUST BE DISPLAYED WITHIN THE VEHICLE AT ALL TIMES. 7.1.2.) Charter service 7.1.2.1. Pretoria (Origin), Pretoria (Destination) - GPBRCCHARTER02(1100HM1100HM00210425)THE CONVEYANCE OF : CHARTER TYPE SERVICES. NATIONAL ROUTE CODE: BOARD ROUTE CODE: GPBRCCHARTER02 2

DESTINATION: To points with a common destination within the boundaries of the Republic of South Africa and back to points within the province of Gauteng.

ORIGIN: From points situated within the Province of Gauteng.

DESCRIPTION: Trips must be between points situated within the Province of Gauteng to points with a common destination within the boundaries of the Republic of South Africa and transporting the same group back to the starting points within the Province of Gauteng.

TIME-TABLE: Pre-arranged trips.

SERVICE CONDITIONS IMPOSED BY GAUTENG PROVINCIAL REGULATORY ENTITY :

1. This operating license is subject to all relevant provisions of the National Land Transport Act 05 of 2009, the National Land Transport Regulations of 2009, the Regulations of Gauteng Public Transport Regulatory Entity of 2011, National Road Traffic Act 93 of 1996, Regulations in terms of the National Road Traffic Act, 1996 and all the by-laws relevant to the local authority within the applicant's area of operation.

2. A valid certificate of fitness (COF) must be submitted to the Gauteng Provincial Regulatory Entity on an annual basis, that is, one year from the date of issue.

3. The vehicle that was approved for the operations shall not be altered without the approval of the Gauteng Provincial Regulatory Entity.

4. The distinguishing mark issued with the operating licence must be displayed on the vehicle at all times in the manner prescribed.

5. This service is for the conveyance of groups of passengers on pre-arranged trips including special events with a chauffer driven vehicle.

6. A "special event" means a cultural, marriage, funerals, religious, sporting (supporters or participants), recreational event, or any entertainment, conference, exhibition or show, which is to occur or be held on a specific day or a number of specific consecutive days at a predetermined venue or venues.

7. The vehicle must be marked in the prescribed manner.

8. In the case of a long distance service the holder must keep in the vehicle a complete passenger list as prescribed, namely, name of passenger, contact person, contact number and address.

9. The authority and conditions contained herein may be reviewed at any time.

NOTE: THESE CONDITIONS MUST BE DISPLAYED WITHIN THE VEHICLE AT ALL TIMES.

JOHANNESBURG

Address to which representations must be submitted: The Secretary, Local Road Transportation Board, Private Bag X12, Johannesburg, 2000, and the respective applicant.

Adres waarheen vertoë gerig moet word: Die Sekretaris, Plaaslike Padvervoerraad, Privaat Sak X12, Johannesburg, 2000, en die betrokke applikant.

Full particulars in respect of each application are open to inspection at the Local Road Transportation Board's office.

Volle besonderhede ten opsigte van elke aansoek lê ter insae by die Plaaslike Padvervoerraad se kantoor.

NMBTSHW87

1) AOGPGP0120879 2) FIROZ ISMAIL 7608165236087

4) not available New OL

6)

- 7.1.) Proposed List of Routes
- 7.1.1.) Metered taxi

7.1.1.1. Area of Operation - THE CONVEYANCE: METERED TAXI SERVICE.

NATIONAL ROUTE CODE:

BOARD ROUTE CODE: GPBRCMETISMAIL

DESTINATION: To Any Where in the Republic Of South Africa.

ORIGIN: The Operator is allowed to start the journey From a Private Holding / Parking Area at 18 Owls Nest Cnr Willem Botha and Owl Avenue Wierda Park Centurion within TSHWANE Metropolitan Municipality.

DESCRIPTION: Conveyance of Metered Taxi passengers may stand for hire at a holding area as defined above and is available for hire by hailing, by telephone or by any other communication the Tshwane Metropolitan Area to anywhere within the Boundaries of the Republic of South Africa.

TIME TABLES: Not Applicable

SERVICE CONDITIONS IMPOSED BY THE GAUTENG PROVINCIAL REGULATORY ENTITY:

1. This Operating License Is Subject To All Relevant Provisions Of The National Land Transport Act 05 Of 2009, The National Land Transport Regulations Of 2009, The Regulations Of Gauteng Public Transport Regulatory Entity Of 2011, National Road Traffic Act 93 Of 1996, Regulations In Terms Of The National Road Traffic Act, 1996 And All The By-Laws Relevant To The Local Authorities Where The Operator Operates.

2. A Valid Certificate Of Fitness (Cof) Must Be Submitted To The Gauteng Provincial Regulatory Entity. On An Annual Basis, That Is, One Year from the Date of Issue.

3. The Distinguishing Mark Issued With The Operating Licence Must Be Displayed On The Vehicle At All Times In The Manner Prescribed.

. The Operator Is Allowed To Operate A Public Transport Service By Means Of A Motor Vehicle Which Is Designed, Or Lawfully Adapted, In Compliance With The National Road Traffic Act, (Act No. 93 Of 1996), To Carry Fewer Than 7 Seated Persons, Including The Driver, Where That Vehicle:

(A) Is Available For Hire by Hailing, By Telephone Or Otherwise;

(B) May Stand For Hire at A Rank as Defined Above; And

(C) Is Equipped With A Sealed Meter Calibrated To The Specific Vehicle In Use, In Good Working Order, For The Purpose Of Determining The Fare Payable.

5. Metered Taxis May Leave Their Defined Areas of Operation If: They Carry the Same Passengers To and From Their Destinations or If The Taxi Returns Empty.

6. The Vehicle Must Be Marked In The Prescribed Manner.

7. The Vehicle That Was Approved for the Operations Shall Not Be Altered without the Gauteng Provincial Regulatory Entity's Approval.

A Metered Taxi May Be Operated At A Fare Not Determined By The Meter If The Fare For The Particular Journey Is Agreed Before The Journey Begins.

THE AUTHORITY AND CONDITIONS CONTAINED HEREIN MAY BE REVIEWED AT ANY TIME.

NOTE: THESE CONDITIONS MUST BE DISPLAYED WITHIN THE VEHICLE AT ALL TIMES. -

GPBRCMETISMAIL(1205MG12059J10240479)THE CONVEYANCE: METERED TAXI SERVICE.

NATIONAL ROUTE CODE:

BOARD ROUTE CODE: GPBRCMETISMAIL

DESTINATION: To Any Where in the Republic Of South Africa.

ORIGIN: The Operator is allowed to start the journey From a Private Holding / Parking Area at 18 Owls Nest Cnr Willem Botha and Owl Avenue Wierda Park Centurion within TSHWANE Metropolitan Municipality.

DESCRIPTION: Conveyance of Metered Taxi passengers may stand for hire at a holding area as defined above and is available for hire by hailing, by telephone or by any other communication the Tshwane Metropolitan Area to anywhere within the Boundaries of the Republic of South Africa.

TIME TABLES: Not Applicable

SERVICE CONDITIONS IMPOSED BY THE GAUTENG PROVINCIAL REGULATORY ENTITY:

1. This Operating License Is Subject To All Relevant Provisions Of The National Land Transport Act 05 Of 2009, The National Land Transport Regulations Of 2009, The Regulations Of Gauteng Public Transport Regulatory Entity Of 2011, National Road Traffic Act 93 Of 1996, Regulations In Terms Of The National Road Traffic Act, 1996 And All The By-Laws Relevant To The Local Authorities Where The Operator Operates.

2. A Valid Certificate Of Fitness (Cof) Must Be Submitted To The Gauteng Provincial Regulatory Entity. On An Annual Basis, That Is, One Year from the Date of Issue.

3. The Distinguishing Mark Issued With The Operating Licence Must Be Displayed On The Vehicle At All Times In The Manner Prescribed.

. The Operator Is Allowed To Operate A Public Transport Service By Means Of A Motor Vehicle Which Is Designed, Or Lawfully Adapted, In Compliance With The National Road Traffic Act, (Act No. 93 Of 1996), To Carry Fewer Than 7 Seated Persons, Including The Driver, Where That Vehicle:

(A) Is Available For Hire by Hailing, By Telephone Or Otherwise;

(B) May Stand For Hire at A Rank as Defined Above; And

(C) Is Équipped With A Sealed Meter Calibrated To The Specific Vehicle In Use, In Good Working Order, For The Purpose Of Determining The Fare Payable.

5. Metered Taxis May Leave Their Defined Areas of Operation If: They Carry the Same Passengers To and From Their

1

3) 6 DIANNE CLOSE, ELDOGLEN ESTATE, ELDORAIGNE, 0157
5) 1 x 4 (Seating) Gazette Number: NMBTSHW87 (26 Jul 2017) Destinations or If The Taxi Returns Empty.

6. The Vehicle Must Be Marked In The Prescribed Manner.

7. The Vehicle That Was Approved for the Operations Shall Not Be Altered without the Gauteng Provincial Regulatory Entity's Approval.

A Metered Taxi May Be Operated At A Fare Not Determined By The Meter If The Fare For The Particular Journey Is Agreed Before The Journey Begins.

THE AUTHORITY AND CONDITIONS CONTAINED HEREIN MAY BE REVIEWED AT ANY TIME. NOTE: THESE CONDITIONS MUST BE DISPLAYED WITHIN THE VEHICLE AT ALL TIMES.

1) AOGPGP0121777	7 2) GRACE MAKONANE MAKAPANE	,	R STONE ROAD, THE ORCHARDS EXT
9	8305090301081	11, AKASIA, 01	82
not available	New OL	5) 1 x 4 (Seating)	
6)		Gazette Number:	NMBTSHW87 (26 Jul 2017)
7 4) Duran	C D a vita a		

7.1.) Proposed List of Routes

7.1.1.) Metered taxi

7.1.1.1. Area of Operation - THE CONVEYANCE: METERED TAXI SERVICE.

NATIONAL ROUTE CODE:

BOARD ROUTE CODE: GPBRCMETMAKAPANE

DESTINATION: To Any Where in the Republic Of South Africa.

ORIGIN: The Operator is allowed to start the journey from 28 Weatherstone rd Akisia within TSHWANE Metropolitan Municipality.

DESCRIPTION: Conveyance of Metered Taxi passengers may stand for hire at a holding area as defined above and is available for hire by hailing, by telephone or by any other communication the Tshwane Metropolitan Area to anywhere within the Boundaries of the Republic of South Africa.

TIME TABLES: Not Applicable

SERVICE CONDITIONS IMPOSED BY THE GAUTENG PROVINCIAL REGULATORY ENTITY:

1. This Operating License Is Subject To All Relevant Provisions Of The National Land Transport Act 05 Of 2009, The National Land Transport Regulations Of 2009, The Regulations Of Gauteng Public Transport Regulatory Entity Of 2011, National Road Traffic Act 93 Of 1996, Regulations In Terms Of The National Road Traffic Act, 1996 And All The By-Laws Relevant To The Local Authorities Where The Operator Operates.

2. A Valid Certificate Of Fitness (Cof) Must Be Submitted To The Gauteng Provincial Regulatory Entity. On An Annual Basis, That Is, One Year from the Date of Issue.

3. The Distinguishing Mark Issued With The Operating Licence Must Be Displayed On The Vehicle At All Times In The Manner Prescribed.

. The Operator Is Allowed To Operate A Public Transport Service By Means Of A Motor Vehicle Which Is Designed, Or Lawfully Adapted, In Compliance With The National Road Traffic Act, (Act No. 93 Of 1996), To Carry Fewer Than 7 Seated Persons, Including The Driver, Where That Vehicle:

(A) Is Available For Hire By Hailing, By Telephone Or Otherwise;

(B) May Stand For Hire At A Rank As Defined Above; And

(C) Is Equipped With A Sealed Meter Calibrated To The Specific Vehicle In Use, In Good Working Order, For The Purpose Of Determining The Fare Payable.

5. Metered Taxis May Leave Their Defined Areas of Operation If: They Carry the Same Passengers To and From Their Destinations or If The Taxi Returns Empty.

6. The Vehicle Must Be Marked In The Prescribed Manner.

7. The Vehicle That Was Approved for the Operations Shall Not Be Altered without the Gauteng Provincial Regulatory Entity's Approval.

A Metered Taxi May Be Operated At A Fare Not Determined By The Meter If The Fare For The Particular Journey Is Agreed Before The Journey Begins.

THE AUTHORITY AND CONDITIONS CONTAINED HEREIN MAY BE REVIEWED AT ANY TIME.

NOTE: THESE CONDITIONS MUST BE DISPLAYED WITHIN THE VEHICLE AT ALL TIMES. -

GPBRCMETMAKAPANE(1201GG12059J10249598)THE CONVEYANCE: METERED TAXI SERVICE. NATIONAL ROUTE CODE:

BOARD ROUTE CODE: GPBRCMETMAKAPANE

DESTINATION: To Any Where in the Republic Of South Africa.

ORIGIN: The Operator is allowed to start the journey from 28 Weatherstone rd Akisia within TSHWANE Metropolitan Municipality.

DESCRIPTION: Conveyance of Metered Taxi passengers may stand for hire at a holding area as defined above and is available for hire by hailing, by telephone or by any other communication the Tshwane Metropolitan Area to anywhere within the Boundaries of the Republic of South Africa.

TIME TABLES: Not Applicable

SERVICE CONDITIONS IMPOSED BY THE GAUTENG PROVINCIAL REGULATORY ENTITY:

1. This Operating License Is Subject To All Relevant Provisions Of The National Land Transport Act 05 Of 2009, The National Land Transport Regulations Of 2009, The Regulations Of Gauteng Public Transport Regulatory Entity Of 2011, National Road Traffic Act 93 Of 1996, Regulations In Terms Of The National Road Traffic Act, 1996 And All The By-Laws Relevant To The Local Authorities Where The Operator Operates.

2. A Valid Certificate Of Fitness (Cof) Must Be Submitted To The Gauteng Provincial Regulatory Entity. On An Annual

Basis, That Is, One Year from the Date of Issue.

3. The Distinguishing Mark Issued With The Operating Licence Must Be Displayed On The Vehicle At All Times In The Manner Prescribed.

. The Operator Is Allowed To Operate A Public Transport Service By Means Of A Motor Vehicle Which Is Designed, Or Lawfully Adapted, In Compliance With The National Road Traffic Act, (Act No. 93 Of 1996), To Carry Fewer Than 7 Seated Persons, Including The Driver, Where That Vehicle:

(A) Is Available For Hire By Hailing, By Telephone Or Otherwise;

(B) May Stand For Hire At A Rank As Defined Above; And

(C) Is Equipped With A Sealed Meter Calibrated To The Specific Vehicle In Use, In Good Working Order, For The Purpose Of Determining The Fare Payable.

5. Metered Taxis May Leave Their Defined Areas of Operation If: They Carry the Same Passengers To and From Their Destinations or If The Taxi Returns Empty.

6. The Vehicle Must Be Marked In The Prescribed Manner.

7. The Vehicle That Was Approved for the Operations Shall Not Be Altered without the Gauteng Provincial Regulatory Entity's Approval.

A Metered Taxi May Be Operated At A Fare Not Determined By The Meter If The Fare For The Particular Journey Is Agreed Before The Journey Begins.

THE AUTHORITY AND CONDITIONS CONTAINED HEREIN MAY BE REVIEWED AT ANY TIME.

NOTE: THESE CONDITIONS MUST BE DISPLAYED WITHIN THE VEHICLE AT ALL TIMES.

1) AOGPGP0121815 2) LOUIS OUPA MASELA 78021256430823) 130BRAND WEG, SILVERTON, PRETORIA, 0184 5

not available	New OL	5) 1 x 4 (Seating)	
6)		Gazette Number:	NMBTSHW87 (26 Jul 2017)

7.1.) Proposed List of Routes

7.1.1.) Metered taxi

7.1.1.1. Area of Operation - The conveyance: Metered taxi service.

National Route code:

Board route code:

Destination: To any where in the Republic of South Africa. (This must be in accordance with the application made before the Gauteng Provincial Regulatory Entity.).

Origin: The operator is allowed to start the journey from CNR SCHEIDING & PAUL KRUGER(PRETORIA STATION) IN TSHWANE METRO.

Description:

Time Tables: Not applicable

Service conditions imposed by the Gauteng Provincial Regulatory Entity:

1. This operating license is subject to all relevant provisions of the National Land Transport Act 05 of 2009, the National Land Transport Regulations of 2009, the Regulations of Gauteng Public Transport Regulatory Entity of 2011, National Road Traffic Act 93 of 1996, Regulations in terms of the National Road Traffic Act, 1996 and all the by-laws relevant to the local authorities where the operator operates.

2. A valid certificate of fitness (COF) must be submitted to the Gauteng Provincial Regulatory Entity., on an annual basis, that is, one year from the date of issue.

3. The distinguishing mark issued with the operating licence must be displayed on the vehicle at all times in the manner prescribed.

4. The operator is allowed to operate a public transport service by means of a motor vehicle which is designed, or lawfully adapted, in compliance with the National Road Traffic Act, (Act No. 93 of 1996), to carry fewer than 7 seated persons, including the driver, where that vehicle:

(a) is available for hire by hailing, by telephone or otherwise;

(b) may stand for hire at a rank as defined above; and

(c) is equipped with a sealed meter calibrated to the specific vehicle in use, in good working order, for the purpose of determining the fare payable.

5. Metered taxis may leave their defined areas of operation if:

They carry the same passengers to and from their destinations or if the taxi returns empty.

6. The vehicle must be marked in the prescribed manner.

7. The vehicle that was approved for the operations shall not be altered without the Gauteng Provincial Regulatory Entity's approval.

7. A metered taxi may be operated at a fare not determined by the meter if the fare for the particular journey is agreed before the journey begins.

8. The authority and conditions contained herein may be reviewed at any time.

NOTE: THESÉ CONDITIONS MUST BE DISPLAYED WITHIN THE VEHICLE AT ALL TIMES. -

GPBRCMETTMTC1(136V34136V3400204580)The conveyance: Metered taxi service.

National Route code:

Board route code:

Destination: To any where in the Republic of South Africa. (This must be in accordance with the application made before the Gauteng Provincial Regulatory Entity.).

Origin: The operator is allowed to start the journey from CNR SCHEIDING & PAUL KRUGER(PRETORIA STATION) IN

TSHWANE METRO.

Description:

Time Tables: Not applicable

Service conditions imposed by the Gauteng Provincial Regulatory Entity:

1. This operating license is subject to all relevant provisions of the National Land Transport Act 05 of 2009, the National Land Transport Regulations of 2009, the Regulations of Gauteng Public Transport Regulatory Entity of 2011, National Road Traffic Act 93 of 1996, Regulations in terms of the National Road Traffic Act, 1996 and all the by-laws relevant to the local authorities where the operator operates.

2. A valid certificate of fitness (COF) must be submitted to the Gauteng Provincial Regulatory Entity., on an annual basis, that is, one year from the date of issue.

3. The distinguishing mark issued with the operating licence must be displayed on the vehicle at all times in the manner prescribed.

4. The operator is allowed to operate a public transport service by means of a motor vehicle which is designed, or lawfully adapted, in compliance with the National Road Traffic Act, (Act No. 93 of 1996), to carry fewer than 7 seated persons, including the driver, where that vehicle:

(a) is available for hire by hailing, by telephone or otherwise;

(b) may stand for hire at a rank as defined above; and

(c) is equipped with a sealed meter calibrated to the specific vehicle in use, in good working order, for the purpose of determining the fare payable.

5. Metered taxis may leave their defined areas of operation if:

They carry the same passengers to and from their destinations or if the taxi returns empty.

6. The vehicle must be marked in the prescribed manner.

7. The vehicle that was approved for the operations shall not be altered without the Gauteng Provincial Regulatory Entity's approval.

7. A metered taxi may be operated at a fare not determined by the meter if the fare for the particular journey is agreed before the journey begins.

8. The authority and conditions contained herein may be reviewed at any time.

NOTE: THESE CONDITIONS MUST BE DISPLAYED WITHIN THE VEHICLE AT ALL TIMES.

1) AOGPGP0121816 2) RANTSAE KAIZER LEBALLO 4 4605065496087

- 4) not available New OL
- 6)

3) 9 MATLE STREET, ATTERIDGEVILLE, PRETORIA, 0008
5) 1 x 15 (Seating)

Gazette Number: NMBTSHW87 (26 Jul 2017)

7.1.) Proposed List of Routes

7.1.1.) Charter service

7.1.1.1. Pretoria (Origin), Pretoria (Destination) - GPBRCCHARTER02(1100HM1100HM00210425)THE CONVEYANCE OF : CHARTER TYPE SERVICES.

NATIONAL ROUTE CODE:

BOARD ROUTE CODE: GPBRCCHARTER02

DESTINATION: To points with a common destination within the boundaries of the Republic of South Africa and back to points within the province of Gauteng.

ORIGIN: From points situated within the Province of Gauteng.

DESCRIPTION: Trips must be between points situated within the Province of Gauteng to points with a common destination within the boundaries of the Republic of South Africa and transporting the same group back to the starting points within the Province of Gauteng.

TIME-TABLE: Pre-arranged trips.

SERVICE CONDITIONS IMPOSED BY GAUTENG PROVINCIAL REGULATORY ENTITY :

1. This operating license is subject to all relevant provisions of the National Land Transport Act 05 of 2009, the National Land Transport Regulations of 2009, the Regulations of Gauteng Public Transport Regulatory Entity of 2011, National Road Traffic Act 93 of 1996, Regulations in terms of the National Road Traffic Act, 1996 and all the by-laws relevant to the local authority within the applicant's area of operation.

2. A valid certificate of fitness (COF) must be submitted to the Gauteng Provincial Regulatory Entity on an annual basis, that is, one year from the date of issue.

3. The vehicle that was approved for the operations shall not be altered without the approval of the Gauteng Provincial Regulatory Entity.

4. The distinguishing mark issued with the operating licence must be displayed on the vehicle at all times in the manner prescribed.

5. This service is for the conveyance of groups of passengers on pre-arranged trips including special events with a chauffer driven vehicle.

6. A "special event" means a cultural, marriage, funerals, religious, sporting (supporters or participants), recreational event, or any entertainment, conference, exhibition or show, which is to occur or be held on a specific day or a number of specific consecutive days at a predetermined venue or venues.

7. The vehicle must be marked in the prescribed manner.

8. In the case of a long distance service the holder must keep in the vehicle a complete passenger list as prescribed, namely, name of passenger, contact person, contact number and address.

9. The authority and conditions contained herein may be reviewed at any time.

NOTE: THESE CONDITIONS MUST BE DISPLAYED WITHIN THE VEHICLE AT ALL TIMES.

1) AOGPGP0121822 2) OUDAN SAMUEL NGOBENE 7 6808175505080	3) 429 ACANZA STREET, MONTANA, PRETORIA, 0182
4) not available New OL	5) 1 x 17 (Seating)
6)	Gazette Number: NMBTSHW87 (26 Jul 2017)
7.1.) Proposed List of Routes	
7.1.1.) Educational Transport	
7.1.1.1. Montana (Pretoria) (Origin), Pretoria Univ & Schools (
GPBRCEDUNGOBENE(1205691205NN00249938)TH	E CONVEYANCE OF EDUCATION SERVICES:
NATIONAL ROUTE CODE: BOARD ROUTE CODE: GPBRCEDUNGOBENE	
DESTINATION: To Himalaya Secondary School, Laud School, Sunrise School, and Valhalla Primary school	
ORIGIN: From Montana within Tshwane metropolitan DESCRIPTION: The Education service is specifically supervisors between places of residence (their) and E	for the conveyance of learners, students, pre-school children, and
TIME TABLES: The schedules for this service are as 1 DEPARTURE TIMES: 06:00AM TO 07:50	
RETURN TIMES: 13:45 TO 16:30 DETAILED ROUTE DESCRIPTION:	
Departure From house No. 4350 Extension 5 Phuma	street , at 6:00am drive to Ingonyama Street turn left to Dr Afred
bus stop at 6:15am and turn left to Mango Street, to p towards extension 8, pickup 8 learners at 6:35am and	then turn right to Pherekgong Street and pickup 4 learners at the ick up a learner at 6:25am and drive back to Ingonyama Street drive towards extension 2 and pickup Diepsloot Clinic Centre and 2
learners at Erasmia Primary School at 7:00am, and t	th towards Pretoria West and turn right to Eli Street to drop off urn right drive to R55 strength and turn left to Sunrise School to ium strength proceed to Bengal Street to Himalaya Secondary
School drop off 7:10am, drive strength to 325 Himala	a Street and drop at Laudium Heights Primary School at 7:15am left 325 Carmine Street Laudium Primary School to drop off at
7:25am then drive to R55 then right strength about 2k	m and then left M2 Road strength and then turn right Alaric Road
Road drop at Valhalla Primary School at 7:50am. After	o stop and then right Imatra Road, Cnr.Meteor Road and Olden ernoon pick up start at 13:45 and the last child drop off is at 16:30,
From there using the same route way back home. SERVICE CONDITIONS IMPOSED BY THE GAUTEN	NG PROVINCIAL REGULATORY ENTITY:
Land Transport Regulations of 2009, and the Regulati	visions of the National Land Transport Act 05 of 2009, the National ons of Gauteng Public Transport Regulatory Entity of 2011, erms of the National Road Traffic Act, 1996 and all the by-laws
relevant to the local authorities where the operator op 2. A valid certificate of fitness (COF) must be submitte	
of issue. 3. The distinguishing mark issued with the operating li prescribed.	cence must be displayed on the vehicle at all times in the manner
4. The operator is also allowed to transport individuals	or groups of passengers (Learners and educators) to and from are concerned exclusively with education-related activities.
The holder of this operating licence must have in th name, contact person, contact number and address or	eir vehicle, at all times, a completed passenger list reflecting the feach passenger.
The vehicle that was approved for the operations sh approval.	nall not be altered without the Gauteng Provincial Regulatory Entity
7. The authority and conditions contained herein may NOTE: THESE CONDITIONS MUST BE DISPLAYED	
7.1.2.) Charter service	
7.1.2.1. Pretoria (Origin), Pretoria (Destination) - GPBRCCHA CHARTER TYPE SERVICES. NATIONAL ROUTE CODE:	RTER02(1100HM1100HM00210425)THE CONVEYANCE OF :
BOARD ROUTE CODE: GPBRCCHARTER02	within the boundaries of the Republic of South Africa and back to
points within the province of Gauteng. ORIGIN: From points situated within the Province of G	
DESCRIPTION: Trips must be between points situate	d within the Province of Gauteng to points with a common buth Africa and transporting the same group back to the starting
TIME-TABLE: Pre-arranged trips. SERVICE CONDITIONS IMPOSED BY GAUTENG PI	ROVINCIAL REGULATORY ENTITY
	5

1. This operating license is subject to all relevant provisions of the National Land Transport Act 05 of 2009, the National Land Transport Regulations of 2009, the Regulations of Gauteng Public Transport Regulatory Entity of 2011, National Road Traffic Act 93 of 1996, Regulations in terms of the National Road Traffic Act, 1996 and all the by-laws relevant to the local authority within the applicant's area of operation.

2. A valid certificate of fitness (COF) must be submitted to the Gauteng Provincial Regulatory Entity on an annual basis, that is, one year from the date of issue.

3. The vehicle that was approved for the operations shall not be altered without the approval of the Gauteng Provincial Regulatory Entity.

4. The distinguishing mark issued with the operating licence must be displayed on the vehicle at all times in the manner prescribed.

5. This service is for the conveyance of groups of passengers on pre-arranged trips including special events with a chauffer driven vehicle.

6. A "special event" means a cultural, marriage, funerals, religious, sporting (supporters or participants), recreational event, or any entertainment, conference, exhibition or show, which is to occur or be held on a specific day or a number of specific consecutive days at a predetermined venue or venues.

7. The vehicle must be marked in the prescribed manner.

8. In the case of a long distance service the holder must keep in the vehicle a complete passenger list as prescribed, namely, name of passenger, contact person, contact number and address.

The authority and conditions contained herein may be reviewed at any time.

NOTE: THESE CONDITIONS MUST BE DISPLAYED WITHIN THE VEHICLE AT ALL TIMES.

1) AOGPGP0121830 2)TLAKA CABS AND SHUTTLES (PTY)3) 8055 EXT KGAUTA STREET, NELLMAPIUS,
PRETORIA, 01224) not availableNew OL5) 1 x 4 (Seating)6)Gazette Number:NMBTSHW87 (26 Jul 2017)

7.1.) Proposed List of Routes

7.1.1.) Metered taxi

7.1.1.1. Area of Operation - THE CONVEYANCE: METERED TAXI SERVICE.

NATIONAL ROUTE CODE:

BOARD ROUTE CODE: GPBRCMETTLAKA

DESTINATION: To Any Where in the Republic Of South Africa.

ORIGIN: The Operator is allowed to start the journey from 80555 Kgauta Street, NELLMAPIUS X7 within TSHWANE Metropolitan Municipality.

DESCRIPTION: Conveyance of Metered Taxi passengers may stand for hire at a holding area as defined above and is available for hire by hailing, by telephone or by any other communication the Tshwane Metropolitan Area to anywhere within the Boundaries of the Republic of South Africa.

TIME TABLES: Not Applicable

SERVICE CONDITIONS IMPOSED BY THE GAUTENG PROVINCIAL REGULATORY ENTITY:

1. This Operating License Is Subject To All Relevant Provisions Of The National Land Transport Act 05 Of 2009, The National Land Transport Regulations Of 2009, The Regulations Of Gauteng Public Transport Regulatory Entity Of 2011, National Road Traffic Act 93 Of 1996, Regulations In Terms Of The National Road Traffic Act, 1996 And All The By-Laws Relevant To The Local Authorities Where The Operator Operates.

2. A Valid Certificate Of Fitness (Cof) Must Be Submitted To The Gauteng Provincial Regulatory Entity. On An Annual Basis, That Is, One Year from the Date of Issue.

3. The Distinguishing Mark Issued With The Operating Licence Must Be Displayed On The Vehicle At All Times In The Manner Prescribed.

4. The Operator Is Allowed To Operate A Public Transport Service By Means Of A Motor Vehicle Which Is Designed, Or Lawfully Adapted, In Compliance With The National Road Traffic Act, (Act No. 93 Of 1996), To Carry Fewer Than 7 Seated Persons, Including The Driver, Where That Vehicle:

(A) Is Available For Hire By Hailing, By Telephone Or Otherwise;

(B) May Stand For Hire At A Rank As Defined Above; And

(C) Is Equipped With A Sealed Meter Calibrated To The Specific Vehicle In Use, In Good Working Order, For The Purpose Of Determining The Fare Payable.

5. Metered Taxis May Leave Their Defined Areas of Operation If: They Carry the Same Passengers To and From Their Destinations or If The Taxi Returns Empty.

6. The Vehicle Must Be Marked In The Prescribed Manner.

7. The Vehicle That Was Approved for the Operations Shall Not Be Altered without the Gauteng Provincial Regulatory Entity's Approval.

A Metered Taxi May Be Operated At A Fare Not Determined By The Meter If The Fare For The Particular Journey Is Agreed Before The Journey Begins.

THE AUTHORITY AND CONDITIONS CONTAINED HEREIN MAY BE REVIEWED AT ANY TIME.

NOTE: THESE CONDITIONS MUST BE DISPLAYED WITHIN THE VEHICLE AT ALL TIMES. -

GPBRCMETTLAKA(1205RM12059J10249959)THE CONVEYANCE: METERED TAXI SERVICE.

NATIONAL ROUTE CODE:

BOARD ROUTE CODE: GPBRCMETTLAKA

DESTINATION: To Any Where in the Republic Of South Africa.

ORIGIN: The Operator is allowed to start the journey from 80555 Kgauta Street, NELLMAPIUS X7 within TSHWANE Metropolitan Municipality.

DESCRIPTION: Conveyance of Metered Taxi passengers may stand for hire at a holding area as defined above and is available for hire by hailing, by telephone or by any other communication the Tshwane Metropolitan Area to anywhere within the Boundaries of the Republic of South Africa.

TIME TABLES: Not Applicable

SERVICE CONDITIONS IMPOSED BY THE GAUTENG PROVINCIAL REGULATORY ENTITY:

1. This Operating License Is Subject To All Relevant Provisions Of The National Land Transport Act 05 Of 2009, The National Land Transport Regulations Of 2009, The Regulations Of Gauteng Public Transport Regulatory Entity Of 2011, National Road Traffic Act 93 Of 1996, Regulations In Terms Of The National Road Traffic Act, 1996 And All The By-Laws Relevant To The Local Authorities Where The Operator Operates.

2. A Valid Certificate Of Fitness (Cof) Must Be Submitted To The Gauteng Provincial Regulatory Entity. On An Annual Basis, That Is, One Year from the Date of Issue.

3. The Distinguishing Mark Issued With The Operating Licence Must Be Displayed On The Vehicle At All Times In The Manner Prescribed.

4. The Operator Is Allowed To Operate A Public Transport Service By Means Of A Motor Vehicle Which Is Designed, Or Lawfully Adapted, In Compliance With The National Road Traffic Act, (Act No. 93 Of 1996), To Carry Fewer Than 7 Seated Persons, Including The Driver, Where That Vehicle:

(A) Is Available For Hire By Hailing, By Telephone Or Otherwise;

(B) May Stand For Hire At A Rank As Defined Above; And

(C) Is Equipped With A Sealed Meter Calibrated To The Specific Vehicle In Use, In Good Working Order, For The Purpose Of Determining The Fare Payable.

5. Metered Taxis May Leave Their Defined Areas of Operation If: They Carry the Same Passengers To and From Their Destinations or If The Taxi Returns Empty.

6. The Vehicle Must Be Marked In The Prescribed Manner.

7. The Vehicle That Was Approved for the Operations Shall Not Be Altered without the Gauteng Provincial Regulatory Entity's Approval.

A Metered Taxi May Be Operated At A Fare Not Determined By The Meter If The Fare For The Particular Journey Is Agreed Before The Journey Begins.

THE AUTHORITY AND CONDITIONS CONTAINED HEREIN MAY BE REVIEWED AT ANY TIME. NOTE: THESE CONDITIONS MUST BE DISPLAYED WITHIN THE VEHICLE AT ALL TIMES.

1) AOGPGP012183	30 2) TLAKA CABS AND SHUTTLES (PT)	Y) 3) 8055 EXT KGAUTA STREET, NELLMAPIUS,
6	LTD 2017/149525/07	PRETORIA, 0122
4) not available	New OL	5) 1 x 4 (Seating)
6)		Gazette Number: NMBTSHW87 (26 Jul 2017)

- 7.1.) Proposed List of Routes
- 7.1.1.) Metered taxi

7.1.1.1. Area of Operation - THE CONVEYANCE: METERED TAXI SERVICE.

NATIONAL ROUTE CODE: BOARD ROUTE CODE: GPBRCMETTLAKA

DESTINATION: To Any Where in the Republic Of South Africa.

ORIGIN: The Operator is allowed to start the journey from 80555 Kgauta Street, NELLMAPIUS X7 within TSHWANE Metropolitan Municipality.

DESCRIPTION: Conveyance of Metered Taxi passengers may stand for hire at a holding area as defined above and is available for hire by hailing, by telephone or by any other communication the Tshwane Metropolitan Area to anywhere within the Boundaries of the Republic of South Africa.

TIME TABLES: Not Applicable

SERVICE CONDITIONS IMPOSED BY THE GAUTENG PROVINCIAL REGULATORY ENTITY:

1. This Operating License Is Subject To All Relevant Provisions Of The National Land Transport Act 05 Of 2009, The National Land Transport Regulations Of 2009, The Regulations Of Gauteng Public Transport Regulatory Entity Of 2011, National Road Traffic Act 93 Of 1996, Regulations In Terms Of The National Road Traffic Act, 1996 And All The By-Laws Relevant To The Local Authorities Where The Operator Operates.

2. A Valid Certificate Of Fitness (Cof) Must Be Submitted To The Gauteng Provincial Regulatory Entity. On An Annual Basis, That Is, One Year from the Date of Issue.

3. The Distinguishing Mark Issued With The Operating Licence Must Be Displayed On The Vehicle At All Times In The Manner Prescribed.

4. The Operator Is Allowed To Operate A Public Transport Service By Means Of A Motor Vehicle Which Is Designed, Or Lawfully Adapted, In Compliance With The National Road Traffic Act, (Act No. 93 Of 1996), To Carry Fewer Than 7 Seated Persons, Including The Driver, Where That Vehicle:

(A) Is Available For Hire By Hailing, By Telephone Or Otherwise;

(B) May Stand For Hire At A Rank As Defined Above; And

(C) Is Équipped With A Sealed Meter Calibrated To The Specific Vehicle In Use, In Good Working Order, For The Purpose Of Determining The Fare Payable.

5. Metered Taxis May Leave Their Defined Areas of Operation If: They Carry the Same Passengers To and From Their Destinations or If The Taxi Returns Empty.

6. The Vehicle Must Be Marked In The Prescribed Manner.

7. The Vehicle That Was Approved for the Operations Shall Not Be Altered without the Gauteng Provincial Regulatory Entity's Approval.

A Metered Taxi May Be Operated At A Fare Not Determined By The Meter If The Fare For The Particular Journey Is Agreed Before The Journey Begins.

THE AUTHORITY AND CONDITIONS CONTAINED HEREIN MAY BE REVIEWED AT ANY TIME.

NOTE: THESE CONDITIONS MUST BE DISPLAYED WITHIN THE VEHICLE AT ALL TIMES. -

GPBRCMETTLAKA(1205RM12059J10249959)THE CONVEYANCE: METERED TAXI SERVICE.

NATIONAL ROUTE CODE:

BOARD ROUTE CODE: GPBRCMETTLAKA

DESTINATION: To Any Where in the Republic Of South Africa.

ORIGIN: The Operator is allowed to start the journey from 80555 Kgauta Street, NELLMAPIUS X7 within TSHWANE Metropolitan Municipality.

DESCRIPTION: Conveyance of Metered Taxi passengers may stand for hire at a holding area as defined above and is available for hire by hailing, by telephone or by any other communication the Tshwane Metropolitan Area to anywhere within the Boundaries of the Republic of South Africa.

TIME TABLES: Not Applicable

SERVICE CONDITIONS IMPOSED BY THE GAUTENG PROVINCIAL REGULATORY ENTITY:

1. This Operating License Is Subject To All Relevant Provisions Of The National Land Transport Act 05 Of 2009, The National Land Transport Regulations Of 2009, The Regulations Of Gauteng Public Transport Regulatory Entity Of 2011, National Road Traffic Act 93 Of 1996, Regulations In Terms Of The National Road Traffic Act, 1996 And All The By-Laws Relevant To The Local Authorities Where The Operator Operates.

2. A Valid Certificate Of Fitness (Cof) Must Be Submitted To The Gauteng Provincial Regulatory Entity. On An Annual Basis, That Is, One Year from the Date of Issue.

3. The Distinguishing Mark Issued With The Operating Licence Must Be Displayed On The Vehicle At All Times In The Manner Prescribed.

4. The Operator Is Allowed To Operate A Public Transport Service By Means Of A Motor Vehicle Which Is Designed, Or Lawfully Adapted, In Compliance With The National Road Traffic Act, (Act No. 93 Of 1996), To Carry Fewer Than 7 Seated Persons, Including The Driver, Where That Vehicle:

(A) Is Available For Hire By Hailing, By Telephone Or Otherwise;

(B) May Stand For Hire At A Rank As Defined Above; And

(C) Is Equipped With A Sealed Meter Calibrated To The Specific Vehicle In Use, In Good Working Order, For The Purpose Of Determining The Fare Payable.

5. Metered Taxis May Leave Their Defined Areas of Operation If: They Carry the Same Passengers To and From Their Destinations or If The Taxi Returns Empty.

6. The Vehicle Must Be Marked In The Prescribed Manner.

7. The Vehicle That Was Approved for the Operations Shall Not Be Altered without the Gauteng Provincial Regulatory Entity's Approval.

A Metered Taxi May Be Operated At A Fare Not Determined By The Meter If The Fare For The Particular Journey Is Agreed Before The Journey Begins.

THE AUTHORITY AND CONDITIONS CONTAINED HEREIN MAY BE REVIEWED AT ANY TIME.

NOTE: THESE CONDITIONS MUST BE DISPLAYED WITHIN THE VEHICLE AT ALL TIMES.

1) AOGPGP0121837 2) MULALO NEMATANDANI		3) 6566 MOGOPA STREET, AMANDASIG EXT 22,	
2	8611105629089	PRETORIA, 0182	
not available	New OL	5) 1 x 4 (Seating)	
6)		Gazette Number: NMBTSHW87 (26 Jul 2017)	

7.1.) Proposed List of Routes

7.1.1.) Metered taxi

7.1.1.1. Area of Operation - THE CONVEYANCE: METERED TAXI SERVICE.

NATIONAL ROUTE CODE:

BOARD ROUTE CODE: GPBRCMETNEMATANDANI

DESTINATION: To Any Where in the Republic Of South Africa.

ORIGIN: The Operator is allowed to start the journey from 6493 Bandura Street, 6566 Mogapa Street, AMANDASIG X 42 within TSHWANE Metropolitan Municipality.

DESCRIPTION: Conveyance of Metered Taxi passengers may stand for hire at a holding area as defined above and is available for hire by hailing, by telephone or by any other communication the Tshwane Metropolitan Area to anywhere within the Boundaries of the Republic of South Africa.

TIME TABLES: Not Applicable

SERVICE CONDITIONS IMPOSED BY THE GAUTENG PROVINCIAL REGULATORY ENTITY:

1. This Operating License Is Subject To All Relevant Provisions Of The National Land Transport Act 05 Of 2009, The National Land Transport Regulations Of 2009, The Regulations Of Gauteng Public Transport Regulatory Entity Of 2011, National Road Traffic Act 93 Of 1996, Regulations In Terms Of The National Road Traffic Act, 1996 And All The By-Laws Relevant To The Local Authorities Where The Operator Operates.

2. A Valid Certificate Of Fitness (Cof) Must Be Submitted To The Gauteng Provincial Regulatory Entity. On An Annual Basis, That Is, One Year from the Date of Issue.

3. The Distinguishing Mark Issued With The Operating Licence Must Be Displayed On The Vehicle At All Times In The Manner Prescribed.

4. The Operator Is Allowed To Operate A Public Transport Service By Means Of A Motor Vehicle Which Is Designed, Or Lawfully Adapted, In Compliance With The National Road Traffic Act, (Act No. 93 Of 1996), To Carry Fewer Than 7 Seated Persons, Including The Driver, Where That Vehicle:

(A) Is Available For Hire By Hailing, By Telephone Or Otherwise;

(B) May Stand For Hire At A Rank As Defined Above; And

(C) Is Equipped With A Sealed Meter Calibrated To The Specific Vehicle In Use, In Good Working Order, For The Purpose Of Determining The Fare Payable.

5. Metered Taxis May Leave Their Defined Areas of Operation If: They Carry the Same Passengers To and From Their Destinations or If The Taxi Returns Empty.

6. The Vehicle Must Be Marked In The Prescribed Manner.

7. The Vehicle That Was Approved for the Operations Shall Not Be Altered without the Gauteng Provincial Regulatory Entity's Approval.

A Metered Taxi May Be Operated At A Fare Not Determined By The Meter If The Fare For The Particular Journey Is Agreed Before The Journey Begins.

THE AUTHORITY AND CONDITIONS CONTAINED HEREIN MAY BE REVIEWED AT ANY TIME.

NOTE: THESE CONDITIONS MUST BE DISPLAYED WITHIN THE VEHICLE AT ALL TIMES. -

GPBRCMETNEMATANDANI(1201GF12059J10250074)THE CONVEYANCE: METERED TAXI SERVICE.

NATIONAL ROUTE CODE:

BOARD ROUTE CODE: GPBRCMETNEMATANDANI

DESTINATION: To Any Where in the Republic Of South Africa.

ORIGIN: The Operator is allowed to start the journey from 6493 Bandura Street, 6566 Mogapa Street, AMANDASIG X 42 within TSHWANE Metropolitan Municipality.

DESCRIPTION: Conveyance of Metered Taxi passengers may stand for hire at a holding area as defined above and is available for hire by hailing, by telephone or by any other communication the Tshwane Metropolitan Area to anywhere within the Boundaries of the Republic of South Africa.

TIME TABLES: Not Applicable

SERVICE CONDITIONS IMPOSED BY THE GAUTENG PROVINCIAL REGULATORY ENTITY:

1. This Operating License Is Subject To All Relevant Provisions Of The National Land Transport Act 05 Of 2009, The National Land Transport Regulations Of 2009, The Regulations Of Gauteng Public Transport Regulatory Entity Of 2011, National Road Traffic Act 93 Of 1996, Regulations In Terms Of The National Road Traffic Act, 1996 And All The By-Laws Relevant To The Local Authorities Where The Operator Operates.

2. A Valid Certificate Of Fitness (Cof) Must Be Submitted To The Gauteng Provincial Regulatory Entity. On An Annual Basis, That Is, One Year from the Date of Issue.

3. The Distinguishing Mark Issued With The Operating Licence Must Be Displayed On The Vehicle At All Times In The Manner Prescribed.

4. The Operator Is Allowed To Operate A Public Transport Service By Means Of A Motor Vehicle Which Is Designed, Or Lawfully Adapted, In Compliance With The National Road Traffic Act, (Act No. 93 Of 1996), To Carry Fewer Than 7 Seated Persons, Including The Driver, Where That Vehicle:

(A) Is Available For Hire By Hailing, By Telephone Or Otherwise;

(B) May Stand For Hire At A Rank As Defined Above; And

(Ć) Is Équipped With A Sealed Meter Calibrated To The Specific Vehicle In Use, In Good Working Order, For The Purpose Of Determining The Fare Payable.

5. Metered Taxis May Leave Their Defined Areas of Operation If: They Carry the Same Passengers To and From Their Destinations or If The Taxi Returns Empty.

6. The Vehicle Must Be Marked In The Prescribed Manner.

7. The Vehicle That Was Approved for the Operations Shall Not Be Altered without the Gauteng Provincial Regulatory Entity's Approval.

A Metered Taxi May Be Operated At A Fare Not Determined By The Meter If The Fare For The Particular Journey Is Agreed Before The Journey Begins.

THE AUTHORITY AND CONDITIONS CONTAINED HEREIN MAY BE REVIEWED AT ANY TIME. NOTE: THESE CONDITIONS MUST BE DISPLAYED WITHIN THE VEHICLE AT ALL TIMES.

1) AOGPGP01218	50 2) ERNEST THABANI DLUNGWANA	3) 500 JAN BONTJIES ROAD, 37 VILLA SORENTC
Z	8109025655086	TSHWANE, 0182
not available	New OL	5) 1 x 9 (Seating)
6)		Gazette Number: NMBTSHW87 (26 Jul 2017)

7.1.) Proposed List of Routes

7.1.1.) Educational Transport

7.1.1.1. Montana (Pretoria) (Origin), Pretoria Univ & Schools (Pretoria) (Destination) -GPBRCEDUDLUNGWANA(1205691205NN00247283) THE CONVEYANCE OF EDUCATION SERVICES: NATIONAL ROUTE CODE: BOARD ROUTE CODE: GPBRCEDUDLUNGWANA DESTINATION: To SONITUS SCHOOL within Tshwane Municipality. ORIGIN: From 37 Villa Sorrento, MONTANA X 83 within Tshwane Municipality DESCRIPTION: The Education service is specifically for the conveyance of learners, students, pre-school children, and supervisors between places of residence (their) and Education, institutions. TIME TABLES: The schedules for this service are as follows: DEPARTURE TIMES: 05H00 - 07H00 RETURN TIMES: 13H55 - 15H30 DETAILED ROUTE DESCRIPTION: Departure from house 37 Villa Sorrento, Jan Bantjies Rd I turn right on 3rd Road and left onto Cecil Ave. I then turn right onto Orsula Street, turn left onto Marija Street and right onto Sefako Makgatho Dr, I turn left onto Lavender Street towards Paul Kruger and continue onto Es'kia Mphahlele Dr, turn right onto R80 and take the Bremmer Street off ramp, turn left onto Denyssen Ave and right at Borwa Street and left onto Dzonga Street where I pick up the first learner at 05:30. Then turn back and join R80 towards Wonder park and off ramp to Brits Rd/R513where I pick up another learner, proceed to President Stevn and I pick up two learners, turn right onto Ben Viljoen Street and pick up another learner. I drive back and join President Steyn towards Lavender Rd, turn left onto Sefako Makgatho Dr and right onto Albrecht Street, turn left onto Van De Linde Street and pick up a learner then join Sefako Makgatho towards Montana. On Veronica Street I turn left and right onto 3rd Rd where I pick up another learner. From there I turn left onto Dr Swanepoel Rd and right onto Jeupd Rd where I pick up another learner, proceed towards Van De Merwe Rd and pick up another learner, then turn right to join Sefako Makgatho Dr towards East Lynne. At old Moloto Rd I pick up the last learner and turn right onto Baviaanspoort Rd and left to Sonitus School, reach school at 07:00 and drop off all the learners. At 13:55 I pick up the learners from school to home and I use the same route, the last learner I drop off at 15:30. SERVICE CONDITIONS IMPOSED BY THE GAUTENG PROVINCIAL REGULATORY ENTITY: 1. This operating license is subject to all relevant provisions of the National Land Transport Act 05 of 2009, the National Land Transport Regulations of 2009, the Regulations of Gauteng Public Transport Regulatory Entity of 2011, National Road Traffic Act 93 of 1996, Regulations in terms of the National Road Traffic Act, 1996 and all the by-laws relevant to the local authorities where the operator operates. 2. A valid certificate of fitness (COF) must be submitted to the Board on an annual basis, that is, one year from the date of issue. 3. The distinguishing mark issued with the operating licence must be displayed on the vehicle at all times in the manner prescribed. 4. The operator is also allowed to transport individuals or groups of passengers (Learners and educators) to and from their educational institution on unscheduled trips that are concerned exclusively with education-related activities. 5. The holder of this operating licence must have in their vehicle, at all times, a completed passenger list reflecting the name, contact person, contact number and address of each passenger. 6. The vehicle that was approved for the operations shall not be altered without the Gauteng Provincial Regulatory Entity approval

7. The authority and conditions contained herein may be reviewed at any time.

NOTE: THESE CONDITIONS MUST BE DISPLAYED WITHIN THE VEHICLE AT ALL TIMES

1) AOGPGP0121860 2) JACOB MOAGI MOTLHABANE		3) 10859 BLOCK E	EXT 3, MABOPANE, PRETORIA, 0190
0	7408046075089		
not available	New OL	5) 1 x 4 (Seating)	
6)		Gazette Number:	NMBTSHW87 (26 Jul 2017)

7.1.) Proposed List of Routes

7.1.1.) Metered taxi

7.1.1.1. Area of Operation - THE CONVEYANCE: METERED TAXI SERVICE.

NATIONAL ROUTE CODE:

BOARD ROUTE CODE: GPBRCMETMOTLHABANE

DESTINATION: To Any Where in the Republic Of South Africa.

ORIGIN: The Operator is allowed to start the journey from 10859 Block M Extension 3, MABOPANE within TSHWANE Metropolitan Municipality.

DESCRIPTION: Conveyance of Metered Taxi passengers may stand for hire at a holding area as defined above and is available for hire by hailing, by telephone or by any other communication the Tshwane Metropolitan Area to anywhere within the Boundaries of the Republic of South Africa.

TIME TABLES: Not Applicable

SERVICE CONDITIONS IMPOSED BY THE GAUTENG PROVINCIAL REGULATORY ENTITY:

1. This Operating License Is Subject To All Relevant Provisions Of The National Land Transport Act 05 Of 2009, The National Land Transport Regulations Of 2009, The Regulations Of Gauteng Public Transport Regulatory Entity Of 2011, National Road Traffic Act 93 Of 1996, Regulations In Terms Of The National Road Traffic Act, 1996 And All The By-Laws Relevant To The Local Authorities Where The Operator Operates.

2. A Valid Certificate Of Fitness (Cof) Must Be Submitted To The Gauteng Provincial Regulatory Entity. On An Annual Basis, That Is, One Year from the Date of Issue.

3. The Distinguishing Mark Issued With The Operating Licence Must Be Displayed On The Vehicle At All Times In The Manner Prescribed.

The Operator Is Allowed To Operate A Public Transport Service By Means Of A Motor Vehicle Which Is Designed, Or Lawfully Adapted, In Compliance With The National Road Traffic Act, (Act No. 93 Of 1996), To Carry Fewer Than 7 Seated Persons, Including The Driver, Where That Vehicle:

(A) Is Available For Hire By Hailing, By Telephone Or Otherwise;

(B) May Stand For Hire At A Rank As Defined Above; And

(C) Is Equipped With A Sealed Meter Calibrated To The Specific Vehicle In Use, In Good Working Order, For The Purpose Of Determining The Fare Payable.

5. Metered Taxis May Leave Their Defined Areas of Operation If: They Carry the Same Passengers To and From Their Destinations or If The Taxi Returns Empty.

6. The Vehicle Must Be Marked In The Prescribed Manner.

7. The Vehicle That Was Approved for the Operations Shall Not Be Altered without the Gauteng Provincial Regulatory Entity's Approval.

A Metered Taxi May Be Operated At A Fare Not Determined By The Meter If The Fare For The Particular Journey Is Agreed Before The Journey Begins.

THE AUTHORITY AND CONDITIONS CONTAINED HEREIN MAY BE REVIEWED AT ANY TIME.

NOTE: THESE CONDITIONS MUST BE DISPLAYED WITHIN THE VEHICLE AT ALL TIMES. -

GPBRCMETMOTLHABANE(12062J12059J10250257)THE CONVEYANCE: METERED TAXI SERVICE.

NATIONAL ROUTE CODE:

BOARD ROUTE CODE: GPBRCMETMOTLHABANE

DESTINATION: To Any Where in the Republic Of South Africa.

ORIGIN: The Operator is allowed to start the journey from 10859 Block M Extension 3, MABOPANE within TSHWANE Metropolitan Municipality.

DESCRIPTION: Conveyance of Metered Taxi passengers may stand for hire at a holding area as defined above and is available for hire by hailing, by telephone or by any other communication the Tshwane Metropolitan Area to anywhere within the Boundaries of the Republic of South Africa.

TIME TABLES: Not Applicable

SERVICE CONDITIONS IMPOSED BY THE GAUTENG PROVINCIAL REGULATORY ENTITY:

1. This Operating License Is Subject To All Relevant Provisions Of The National Land Transport Act 05 Of 2009, The National Land Transport Regulations Of 2009, The Regulations Of Gauteng Public Transport Regulatory Entity Of 2011, National Road Traffic Act 93 Of 1996, Regulations In Terms Of The National Road Traffic Act, 1996 And All The By-Laws Relevant To The Local Authorities Where The Operator Operates.

2. A Valid Certificate Of Fitness (Cof) Must Be Submitted To The Gauteng Provincial Regulatory Entity. On An Annual Basis, That Is, One Year from the Date of Issue.

3. The Distinguishing Mark Issued With The Operating Licence Must Be Displayed On The Vehicle At All Times In The Manner Prescribed.

The Operator Is Allowed To Operate A Public Transport Service By Means Of A Motor Vehicle Which Is Designed, Or Lawfully Adapted, In Compliance With The National Road Traffic Act, (Act No. 93 Of 1996), To Carry Fewer Than 7 Seated Persons, Including The Driver, Where That Vehicle:

(A) Is Available For Hire By Hailing, By Telephone Or Otherwise;

(B) May Stand For Hire At A Rank As Defined Above; And

(C) Is Equipped With A Sealed Meter Calibrated To The Specific Vehicle In Use, In Good Working Order, For The Purpose Of Determining The Fare Payable.

5. Metered Taxis May Leave Their Defined Areas of Operation If: They Carry the Same Passengers To and From Their Destinations or If The Taxi Returns Empty.

6. The Vehicle Must Be Marked In The Prescribed Manner.

7. The Vehicle That Was Approved for the Operations Shall Not Be Altered without the Gauteng Provincial Regulatory Entity's Approval.

A Metered Taxi May Be Operated At A Fare Not Determined By The Meter If The Fare For The Particular Journey Is Agreed Before The Journey Begins.

THE AUTHORITY AND CONDITIONS CONTAINED HEREIN MAY BE REVIEWED AT ANY TIME. NOTE: THESE CONDITIONS MUST BE DISPLAYED WITHIN THE VEHICLE AT ALL TIMES.

1) AOGPGP0121864 2) IDAH MABASA 7504250468083 8		 HOUSE NO 6074, SHALLOT STREET, THE ORCHARDS, 0182 	
4) not available	New OL	5) 1 x 4 (Seating)	
6)		Gazette Number: NMBTSHW87 (26 Jul 2017)

7.1.) Proposed List of Routes

7.1.1.) Metered taxi

7.1.1.1. Area of Operation - THE CONVEYANCE: METERED TAXI SERVICE. NATIONAL ROUTE CODE:

BOARD ROUTE CODE: GPBRCMETMABASA2 DESTINATION: To Any Where in the Republic Of South Africa.

ORIGIN: The Operator is allowed to start the journey from 6074, Shallot Street, Extension 47, THE ORCHARDS within TSHWANE Metropolitan Municipality.

DESCRIPTION: Conveyance of Metered Taxi passengers may stand for hire at a holding area as defined above and is available for hire by hailing, by telephone or by any other communication the Tshwane Metropolitan Area to anywhere within the Boundaries of the Republic of South Africa.

TIME TABLES: Not Applicable

SERVICE CONDITIONS IMPOSED BY THE GAUTENG PROVINCIAL REGULATORY ENTITY:

1. This Operating License Is Subject To All Relevant Provisions Of The National Land Transport Act 05 Of 2009, The National Land Transport Regulations Of 2009, The Regulations Of Gauteng Public Transport Regulatory Entity Of 2011, National Road Traffic Act 93 Of 1996, Regulations In Terms Of The National Road Traffic Act, 1996 And All The By-Laws Relevant To The Local Authorities Where The Operator Operates.

2. A Valid Certificate Of Fitness (Cof) Must Be Submitted To The Gauteng Provincial Regulatory Entity. On An Annual Basis, That Is, One Year from the Date of Issue.

3. The Distinguishing Mark Issued With The Operating Licence Must Be Displayed On The Vehicle At All Times In The Manner Prescribed.

4. The Operator Is Allowed To Operate A Public Transport Service By Means Of A Motor Vehicle Which Is Designed, Or Lawfully Adapted, In Compliance With The National Road Traffic Act, (Act No. 93 Of 1996), To Carry Fewer Than 7 Seated Persons, Including The Driver, Where That Vehicle:

(A) Is Available For Hire By Hailing, By Telephone Or Otherwise;

(B) May Stand For Hire At A Rank As Defined Above; And

(C) Is Equipped With A Sealed Meter Calibrated To The Specific Vehicle In Use, In Good Working Order, For The Purpose Of Determining The Fare Payable.

5. Metered Taxis May Leave Their Defined Areas of Operation If: They Carry the Same Passengers To and From Their Destinations or If The Taxi Returns Empty.

6. The Vehicle Must Be Marked In The Prescribed Manner.

7. The Vehicle That Was Approved for the Operations Shall Not Be Altered without the Gauteng Provincial Regulatory Entity's Approval.

A Metered Taxi May Be Operated At A Fare Not Determined By The Meter If The Fare For The Particular Journey Is Agreed Before The Journey Begins.

THE AUTHORITY AND CONDITIONS CONTAINED HEREIN MAY BE REVIEWED AT ANY TIME.

NOTE: THESE CONDITIONS MUST BE DISPLAYED WITHIN THE VEHICLE AT ALL TIMES. -

GPBRCMETMABASA2(1205UQ12059J10250340)THE CONVEYANCE: METERED TAXI SERVICE.

NATIONAL ROUTE CODE:

BOARD ROUTE CODE: GPBRCMETMABASA2

DESTINATION: To Any Where in the Republic Of South Africa.

ORIGIN: The Operator is allowed to start the journey from 6074, Shallot Street, Extension 47, THE ORCHARDS within TSHWANE Metropolitan Municipality.

DESCRIPTION: Conveyance of Metered Taxi passengers may stand for hire at a holding area as defined above and is available for hire by hailing, by telephone or by any other communication the Tshwane Metropolitan Area to anywhere within the Boundaries of the Republic of South Africa.

TIME TABLES: Not Applicable

SERVICE CONDITIONS IMPOSED BY THE GAUTENG PROVINCIAL REGULATORY ENTITY:

1. This Operating License Is Subject To All Relevant Provisions Of The National Land Transport Act 05 Of 2009, The National Land Transport Regulations Of 2009, The Regulations Of Gauteng Public Transport Regulatory Entity Of 2011, National Road Traffic Act 93 Of 1996, Regulations In Terms Of The National Road Traffic Act, 1996 And All The By-Laws Relevant To The Local Authorities Where The Operator Operates.

2. A Valid Certificate Of Fitness (Cof) Must Be Submitted To The Gauteng Provincial Regulatory Entity. On An Annual Basis, That Is, One Year from the Date of Issue.

3. The Distinguishing Mark Issued With The Operating Licence Must Be Displayed On The Vehicle At All Times In The Manner Prescribed.

4. The Operator Is Allowed To Operate A Public Transport Service By Means Of A Motor Vehicle Which Is Designed, Or Lawfully Adapted, In Compliance With The National Road Traffic Act, (Act No. 93 Of 1996), To Carry Fewer Than 7 Seated Persons, Including The Driver, Where That Vehicle:

(A) Is Available For Hire By Hailing, By Telephone Or Otherwise;

(B) May Stand For Hire At A Rank As Defined Above; And

(C) Is Equipped With A Sealed Meter Calibrated To The Specific Vehicle In Use, In Good Working Order, For The Purpose Of Determining The Fare Payable.

5. Metered Taxis May Leave Their Defined Areas of Operation If: They Carry the Same Passengers To and From Their Destinations or If The Taxi Returns Empty.

6. The Vehicle Must Be Marked In The Prescribed Manner.

7. The Vehicle That Was Approved for the Operations Shall Not Be Altered without the Gauteng Provincial Regulatory Entity's Approval.

A Metered Taxi May Be Operated At A Fare Not Determined By The Meter If The Fare For The Particular Journey Is Agreed Before The Journey Begins.

THE AUTHORITY AND CONDITIONS CONTAINED HEREIN MAY BE REVIEWED AT ANY TIME.

NOTE: THESE CONDITIONS MUST BE DISPLAYED WITHIN THE VEHICLE AT ALL TIMES.

1) AOGPGP0122108 2) MASHAU CONMET HOLDINGS

3) B112 MONOPATI 280, VISAGIE STREET, PRETORIA,

0001

5) 1 x 4 (Seating)

Gazette Number: NMBTSHW87 (26 Jul 2017)

3 2016/446868/07

4) not available New OL

6)

7.1.) Proposed List of Routes

7.1.1.) Metered taxi

7.1.1.1. Area of Operation - THE CONVEYANCE: METERED TAXI SERVICE.

NATIONAL ROUTE CODE: BOARD ROUTE CODE: GPBRCMETMASHAU

DESTINATION: To Any Where in the Republic Of South Africa.

ORIGIN: The Operator is allowed to start the journey from 280 Monopati Visagie Street PRETORIA within TSHWANE Metropolitan Municipality.

DESCRIPTION: Conveyance of Metered Taxi passengers may stand for hire at a holding area as defined above and is available for hire by hailing, by telephone or by any other communication the Tshwane Metropolitan Area to anywhere within the Boundaries of the Republic of South Africa.

TIME TABLES: Not Applicable

SERVICE CONDITIONS IMPOSED BY THE GAUTENG PROVINCIAL REGULATORY ENTITY:

1. This Operating License Is Subject To All Relevant Provisions Of The National Land Transport Act 05 Of 2009, The National Land Transport Regulations Of 2009, The Regulations Of Gauteng Public Transport Regulatory Entity Of 2011, National Road Traffic Act 93 Of 1996, Regulations In Terms Of The National Road Traffic Act, 1996 And All The By-Laws Relevant To The Local Authorities Where The Operator Operates.

2. A Valid Certificate Of Fitness (Cof) Must Be Submitted To The Gauteng Provincial Regulatory Entity. On An Annual Basis, That Is, One Year from the Date of Issue.

3. The Distinguishing Mark Issued With The Operating Licence Must Be Displayed On The Vehicle At All Times In The Manner Prescribed.

. The Operator Is Allowed To Operate A Public Transport Service By Means Of A Motor Vehicle Which Is Designed, Or Lawfully Adapted, In Compliance With The National Road Traffic Act, (Act No. 93 Of 1996), To Carry Fewer Than 7 Seated Persons, Including The Driver, Where That Vehicle:

(A) Is Available For Hire By Hailing, By Telephone Or Otherwise;

(B) May Stand For Hire At A Rank As Defined Above; And

(C) Is Équipped With A Sealed Meter Calibrated To The Specific Vehicle In Use, In Good Working Order, For The Purpose Of Determining The Fare Payable.

5. Metered Taxis May Leave Their Defined Areas of Operation If: They Carry the Same Passengers To and From Their Destinations or If The Taxi Returns Empty.

6. The Vehicle Must Be Marked In The Prescribed Manner.

7. The Vehicle That Was Approved for the Operations Shall Not Be Altered without the Gauteng Provincial Regulatory Entity's Approval.

A Metered Taxi May Be Operated At A Fare Not Determined By The Meter If The Fare For The Particular Journey Is Agreed Before The Journey Begins.

THE AUTHORITY AND CONDITIONS CONTAINED HEREIN MAY BE REVIEWED AT ANY TIME.

NOTE: THESE CONDITIONS MUST BE DISPLAYED WITHIN THE VEHICLE AT ALL TIMES. -

GPBRCMETMASHAU(1100HM12059J10252485)THE CONVEYANCE: METERED TAXI SERVICE.

NATIONAL ROUTE CODE:

BOARD ROUTE CODE: GPBRCMETMASHAU

DESTINATION: To Any Where in the Republic Of South Africa.

ORIGIN: The Operator is allowed to start the journey from 280 Monopati Visagie Street PRETORIA within TSHWANE Metropolitan Municipality.

DESCRIPTION: Conveyance of Metered Taxi passengers may stand for hire at a holding area as defined above and is available for hire by hailing, by telephone or by any other communication the Tshwane Metropolitan Area to anywhere within the Boundaries of the Republic of South Africa.

TIME TABLES: Not Applicable

SERVICE CONDITIONS IMPOSED BY THE GAUTENG PROVINCIAL REGULATORY ENTITY:

1. This Operating License Is Subject To All Relevant Provisions Of The National Land Transport Act 05 Of 2009, The National Land Transport Regulations Of 2009, The Regulations Of Gauteng Public Transport Regulatory Entity Of 2011, National Road Traffic Act 93 Of 1996, Regulations In Terms Of The National Road Traffic Act, 1996 And All The By-Laws Relevant To The Local Authorities Where The Operator Operates.

2. A Valid Certificate Of Fitness (Cof) Must Be Submitted To The Gauteng Provincial Regulatory Entity. On An Annual Basis, That Is, One Year from the Date of Issue.

3. The Distinguishing Mark Issued With The Operating Licence Must Be Displayed On The Vehicle At All Times In The Manner Prescribed.

. The Operator Is Allowed To Operate A Public Transport Service By Means Of A Motor Vehicle Which Is Designed, Or Lawfully Adapted, In Compliance With The National Road Traffic Act, (Act No. 93 Of 1996), To Carry Fewer Than 7 Seated Persons, Including The Driver, Where That Vehicle:

(A) Is Available For Hire By Hailing, By Telephone Or Otherwise;

(B) May Stand For Hire At A Rank As Defined Above; And

(C) Is Equipped With A Sealed Meter Calibrated To The Specific Vehicle In Use, In Good Working Order, For The Purpose Of Determining The Fare Payable.

5. Metered Taxis May Leave Their Defined Areas of Operation If: They Carry the Same Passengers To and From Their Destinations or If The Taxi Returns Empty.

6. The Vehicle Must Be Marked In The Prescribed Manner.

7. The Vehicle That Was Approved for the Operations Shall Not Be Altered without the Gauteng Provincial Regulatory Entity's Approval.

A Metered Taxi May Be Operated At A Fare Not Determined By The Meter If The Fare For The Particular Journey Is Agreed Before The Journey Begins.

THE AUTHORITY AND CONDITIONS CONTAINED HEREIN MAY BE REVIEWED AT ANY TIME.

NOTE: THESE CONDITIONS MUST BE DISPLAYED WITHIN THE VEHICLE AT ALL TIMES.

1) AOGPGP0122109 2) KURA-BAHATI CONSULTANT SERVICE) SUITE 201 STANDARD PLAZA, 440 HILDA STREET, 0 CC 2007/189199/23 HATFIELD, 0083

-		
4) not available	New OL	

6)

7.1.) Proposed List of Routes

7.1.1.) Metered taxi

7.1.1.1. Area of Operation - THE CONVEYANCE: METERED TAXI SERVICE.

NATIONAL ROUTE CODE: BOARD ROUTE CODE: GPBRCMETKURABAHATI

DESTINATION: To Any Where in the Republic Of South Africa.

ORIGIN: The Operator is allowed to start the journey from 440 Hilda Street, HATFIELD within TSHWANE Metropolitan Municipality.

5) 1 x 4 (Seating)

Gazette Number: NMBTSHW87 (26 Jul 2017)

DESCRIPTION: Conveyance of Metered Taxi passengers may stand for hire at a holding area as defined above and is available for hire by hailing, by telephone or by any other communication the Tshwane Metropolitan Area to anywhere within the Boundaries of the Republic of South Africa.

TIME TABLES: Not Applicable

SERVICE CONDITIONS IMPOSED BY THE GAUTENG PROVINCIAL REGULATORY ENTITY:

1. This Operating License Is Subject To All Relevant Provisions Of The National Land Transport Act 05 Of 2009, The National Land Transport Regulations Of 2009, The Regulations Of Gauteng Public Transport Regulatory Entity Of 2011, National Road Traffic Act 93 Of 1996, Regulations In Terms Of The National Road Traffic Act, 1996 And All The By-Laws Relevant To The Local Authorities Where The Operator Operates.

2. A Valid Certificate Of Fitness (Cof) Must Be Submitted To The Gauteng Provincial Regulatory Entity. On An Annual Basis, That Is, One Year from the Date of Issue.

3. The Distinguishing Mark Issued With The Operating Licence Must Be Displayed On The Vehicle At All Times In The Manner Prescribed.

. The Operator Is Allowed To Operate A Public Transport Service By Means Of A Motor Vehicle Which Is Designed, Or Lawfully Adapted, In Compliance With The National Road Traffic Act, (Act No. 93 Of 1996), To Carry Fewer Than 7 Seated Persons, Including The Driver, Where That Vehicle:

(A) Is Available For Hire By Hailing, By Telephone Or Otherwise;

(B) May Stand For Hire At A Rank As Defined Above; And

(C) Is Équipped With A Sealed Meter Calibrated To The Specific Vehicle In Use, In Good Working Order, For The Purpose Of Determining The Fare Payable.

5. Metered Taxis May Leave Their Defined Areas of Operation If: They Carry the Same Passengers To and From Their Destinations or If The Taxi Returns Empty.

6. The Vehicle Must Be Marked In The Prescribed Manner.

7. The Vehicle That Was Approved for the Operations Shall Not Be Altered without the Gauteng Provincial Regulatory Entity's Approval.

A Metered Taxi May Be Operated At A Fare Not Determined By The Meter If The Fare For The Particular Journey Is Agreed Before The Journey Begins.

THE AUTHORITY AND CONDITIONS CONTAINED HEREIN MAY BE REVIEWED AT ANY TIME.

NOTE: THESE CONDITIONS MUST BE DISPLAYED WITHIN THE VEHICLE AT ALL TIMES. -

GPBRCMETKURABAHATI(1205NS12059J10252237)THE CONVEYANCE: METERED TAXI SERVICE. NATIONAL ROUTE CODE:

BOARD ROUTE CODE: GPBRCMETKURABAHATI

DESTINATION: To Any Where in the Republic Of South Africa.

ORIGIN: The Operator is allowed to start the journey from 440 Hilda Street, HATFIELD within TSHWANE Metropolitan Municipality.

DESCRIPTION: Conveyance of Metered Taxi passengers may stand for hire at a holding area as defined above and is available for hire by hailing, by telephone or by any other communication the Tshwane Metropolitan Area to anywhere within the Boundaries of the Republic of South Africa.

TIME TABLES: Not Applicable

SERVICE CONDITIONS IMPOSED BY THE GAUTENG PROVINCIAL REGULATORY ENTITY:

1. This Operating License Is Subject To All Relevant Provisions Of The National Land Transport Act 05 Of 2009, The National Land Transport Regulations Of 2009, The Regulations Of Gauteng Public Transport Regulatory Entity Of 2011, National Road Traffic Act 93 Of 1996, Regulations In Terms Of The National Road Traffic Act, 1996 And All The By-Laws Relevant To The Local Authorities Where The Operator Operates.

2. A Valid Certificate Of Fitness (Cof) Must Be Submitted To The Gauteng Provincial Regulatory Entity. On An Annual Basis, That Is, One Year from the Date of Issue.

3. The Distinguishing Mark Issued With The Operating Licence Must Be Displayed On The Vehicle At All Times In The Manner Prescribed.

. The Operator Is Allowed To Operate A Public Transport Service By Means Of A Motor Vehicle Which Is Designed, Or Lawfully Adapted, In Compliance With The National Road Traffic Act, (Act No. 93 Of 1996), To Carry Fewer Than 7 Seated Persons, Including The Driver, Where That Vehicle:

(A) Is Available For Hire By Hailing, By Telephone Or Otherwise;

(B) May Stand For Hire At A Rank As Defined Above; And

(C) Is Equipped With A Sealed Meter Calibrated To The Specific Vehicle In Use, In Good Working Order, For The Purpose Of Determining The Fare Payable.

5. Metered Taxis May Leave Their Defined Areas of Operation If: They Carry the Same Passengers To and From Their Destinations or If The Taxi Returns Empty.

6. The Vehicle Must Be Marked In The Prescribed Manner.

7. The Vehicle That Was Approved for the Operations Shall Not Be Altered without the Gauteng Provincial Regulatory Entity's Approval.

A Metered Taxi May Be Operated At A Fare Not Determined By The Meter If The Fare For The Particular Journey Is Agreed Before The Journey Begins.

THE AUTHORITY AND CONDITIONS CONTAINED HEREIN MAY BE REVIEWED AT ANY TIME. NOTE: THESE CONDITIONS MUST BE DISPLAYED WITHIN THE VEHICLE AT ALL TIMES.

1) AOGPGP0122109 2) KURA-BAHATI CONSULTING SERVICES 440 HILDA STREET, HATFIELD, PRETORIA, 0083 2 CC 2007/189919/23

not available

6)

5) 1 x 4 (Seating) Gazette Number: NMBTSHW87 (26 Jul 2017)

7.1.) Proposed List of Routes

7.1.1.) Metered taxi

7.1.1.1. Area of Operation - THE CONVEYANCE: METERED TAXI SERVICE.

NATIONAL ROUTE CODE:

New OL

BOARD ROUTE CODE: GPBRCMETKURABAHATI

DESTINATION: To Any Where in the Republic Of South Africa.

ORIGIN: The Operator is allowed to start the journey from 440 Hilda Street, HATFIELD within TSHWANE Metropolitan Municipality.

DESCRIPTION: Conveyance of Metered Taxi passengers may stand for hire at a holding area as defined above and is available for hire by hailing, by telephone or by any other communication the Tshwane Metropolitan Area to anywhere within the Boundaries of the Republic of South Africa.

TIME TABLES: Not Applicable

SERVICE CONDITIONS IMPOSED BY THE GAUTENG PROVINCIAL REGULATORY ENTITY:

1. This Operating License Is Subject To All Relevant Provisions Of The National Land Transport Act 05 Of 2009, The National Land Transport Regulations Of 2009, The Regulations Of Gauteng Public Transport Regulatory Entity Of 2011, National Road Traffic Act 93 Of 1996, Regulations In Terms Of The National Road Traffic Act, 1996 And All The By-Laws Relevant To The Local Authorities Where The Operator Operates.

2. A Valid Certificate Of Fitness (Cof) Must Be Submitted To The Gauteng Provincial Regulatory Entity. On An Annual Basis, That Is, One Year from the Date of Issue.

3. The Distinguishing Mark Issued With The Operating Licence Must Be Displayed On The Vehicle At All Times In The Manner Prescribed.

. The Operator Is Allowed To Operate A Public Transport Service By Means Of A Motor Vehicle Which Is Designed, Or Lawfully Adapted, In Compliance With The National Road Traffic Act, (Act No. 93 Of 1996), To Carry Fewer Than 7 Seated Persons, Including The Driver, Where That Vehicle:

(A) Is Available For Hire By Hailing, By Telephone Or Otherwise;

(B) May Stand For Hire At A Rank As Defined Above; And

(C) Is Équipped With A Sealed Meter Calibrated To The Specific Vehicle In Use, In Good Working Order, For The Purpose Of Determining The Fare Payable.

5. Metered Taxis May Leave Their Defined Areas of Operation If: They Carry the Same Passengers To and From Their Destinations or If The Taxi Returns Empty.

6. The Vehicle Must Be Marked In The Prescribed Manner.

7. The Vehicle That Was Approved for the Operations Shall Not Be Altered without the Gauteng Provincial Regulatory Entity's Approval.

A Metered Taxi May Be Operated At A Fare Not Determined By The Meter If The Fare For The Particular Journey Is Agreed Before The Journey Begins.

THE AUTHORITY AND CONDITIONS CONTAINED HEREIN MAY BE REVIEWED AT ANY TIME.

NOTE: THESE CONDITIONS MUST BE DISPLAYED WITHIN THE VEHICLE AT ALL TIMES. -

GPBRCMETKURABAHATI(1205NS12059J10252237)THE CONVEYANCE: METERED TAXI SERVICE.

NATIONAL ROUTE CODE:

BOARD ROUTE CODE: GPBRCMETKURABAHATI

DESTINATION: To Any Where in the Republic Of South Africa.

ORIGIN: The Operator is allowed to start the journey from 440 Hilda Street, HATFIELD within TSHWANE Metropolitan Municipality.

DESCRIPTION: Conveyance of Metered Taxi passengers may stand for hire at a holding area as defined above and is available for hire by hailing, by telephone or by any other communication the Tshwane Metropolitan Area to anywhere within the Boundaries of the Republic of South Africa.

TIME TABLES: Not Applicable

SERVICE CONDITIONS IMPOSED BY THE GAUTENG PROVINCIAL REGULATORY ENTITY:

1. This Operating License Is Subject To All Relevant Provisions Of The National Land Transport Act 05 Of 2009, The National Land Transport Regulations Of 2009, The Regulations Of Gauteng Public Transport Regulatory Entity Of 2011, National Road Traffic Act 93 Of 1996, Regulations In Terms Of The National Road Traffic Act, 1996 And All The By-Laws Relevant To The Local Authorities Where The Operator Operates.

2. A Valid Certificate Of Fitness (Cof) Must Be Submitted To The Gauteng Provincial Regulatory Entity. On An Annual Basis, That Is, One Year from the Date of Issue.

3. The Distinguishing Mark Issued With The Operating Licence Must Be Displayed On The Vehicle At All Times In The Manner Prescribed.

The Operator Is Allowed To Operate A Public Transport Service By Means Of A Motor Vehicle Which Is Designed, Or Lawfully Adapted, In Compliance With The National Road Traffic Act, (Act No. 93 Of 1996), To Carry Fewer Than 7 Seated Persons, Including The Driver, Where That Vehicle:

(A) Is Available For Hire By Hailing, By Telephone Or Otherwise;

(B) May Stand For Hire At A Rank As Defined Above; And

(C) Is Equipped With A Sealed Meter Calibrated To The Specific Vehicle In Use, In Good Working Order, For The Purpose Of Determining The Fare Payable.

5. Metered Taxis May Leave Their Defined Areas of Operation If: They Carry the Same Passengers To and From Their Destinations or If The Taxi Returns Empty.

6. The Vehicle Must Be Marked In The Prescribed Manner.

7. The Vehicle That Was Approved for the Operations Shall Not Be Altered without the Gauteng Provincial Regulatory Entity's Approval.

A Metered Taxi May Be Operated At A Fare Not Determined By The Meter If The Fare For The Particular Journey Is Agreed Before The Journey Begins.

THE AUTHORITY AND CONDITIONS CONTAINED HEREIN MAY BE REVIEWED AT ANY TIME. NOTE: THESE CONDITIONS MUST BE DISPLAYED WITHIN THE VEHICLE AT ALL TIMES.

1) AOGPGP0122109 2) ZWONAKA ARZIKI INVESTMENT (PTY3) SUITE 201 STANDARD PLAZA, 440 HILDA STREET HATFIELD, PRETORIA, 0088 LTD 2010/021769/07 3 New OL 5) 1 x 4 (Seating)

- 4) not available
- 6)

NMBTSHW87 (26 Jul 2017) Gazette Number:

7.1.) Proposed List of Routes

7.1.1.) Metered taxi

7.1.1.1. Area of Operation - THE CONVEYANCE: METERED TAXI SERVICE.

NATIONAL ROUTE CODE:

BOARD ROUTE CODE: GPBRCMETZWONAKA

DESTINATION: To Any Where in the Republic Of South Africa.

ORIGIN: The Operator is allowed to start the journey from 440 Hilda Street, HATFIELD within TSHWANE Metropolitan Municipality

DESCRIPTION: Conveyance of Metered Taxi passengers may stand for hire at a holding area as defined above and is available for hire by hailing, by telephone or by any other communication the Tshwane Metropolitan Area to anywhere within the Boundaries of the Republic of South Africa.

TIME TABLES: Not Applicable

SERVICE CONDITIONS IMPOSED BY THE GAUTENG PROVINCIAL REGULATORY ENTITY:

1. This Operating License Is Subject To All Relevant Provisions Of The National Land Transport Act 05 Of 2009, The National Land Transport Regulations Of 2009, The Regulations Of Gauteng Public Transport Regulatory Entity Of 2011, National Road Traffic Act 93 Of 1996, Regulations In Terms Of The National Road Traffic Act, 1996 And All The By-Laws Relevant To The Local Authorities Where The Operator Operates.

2. A Valid Certificate Of Fitness (Cof) Must Be Submitted To The Gauteng Provincial Regulatory Entity. On An Annual Basis, That Is, One Year from the Date of Issue.

3. The Distinguishing Mark Issued With The Operating Licence Must Be Displayed On The Vehicle At All Times In The Manner Prescribed.

4. The Operator Is Allowed To Operate A Public Transport Service By Means Of A Motor Vehicle Which Is Designed, Or Lawfully Adapted, In Compliance With The National Road Traffic Act, (Act No. 93 Of 1996), To Carry Fewer Than 7 Seated Persons, Including The Driver, Where That Vehicle:

(A) Is Available For Hire By Hailing, By Telephone Or Otherwise;

(B) May Stand For Hire At A Rank As Defined Above; And

(C) Is Equipped With A Sealed Meter Calibrated To The Specific Vehicle In Use, In Good Working Order, For The Purpose Of Determining The Fare Payable.

5. Metered Taxis May Leave Their Defined Areas of Operation If: They Carry the Same Passengers To and From Their Destinations or If The Taxi Returns Empty.

6. The Vehicle Must Be Marked In The Prescribed Manner.

7. The Vehicle That Was Approved for the Operations Shall Not Be Altered without the Gauteng Provincial Regulatory

Entity's Approval.

A Metered Taxi May Be Operated At A Fare Not Determined By The Meter If The Fare For The Particular Journey Is Agreed Before The Journey Begins.

THE AUTHORITY AND CONDITIONS CONTAINED HEREIN MAY BE REVIEWED AT ANY TIME.

NOTE: THESE CONDITIONS MUST BE DISPLAYED WITHIN THE VEHICLE AT ALL TIMES. -

GPBRCMETZWONAKA(1205NS12059J10252235)THE CONVEYANCE: METERED TAXI SERVICE.

NATIONAL ROUTE CODE:

BOARD ROUTE CODE: GPBRCMETZWONAKA

DESTINATION: To Any Where in the Republic Of South Africa.

ORIGIN: The Operator is allowed to start the journey from 440 Hilda Street, HATFIELD within TSHWANE Metropolitan Municipality.

DESCRIPTION: Conveyance of Metered Taxi passengers may stand for hire at a holding area as defined above and is available for hire by hailing, by telephone or by any other communication the Tshwane Metropolitan Area to anywhere within the Boundaries of the Republic of South Africa.

TIME TABLES: Not Applicable

SERVICE CONDITIONS IMPOSED BY THE GAUTENG PROVINCIAL REGULATORY ENTITY:

1. This Operating License Is Subject To All Relevant Provisions Of The National Land Transport Act 05 Of 2009, The National Land Transport Regulations Of 2009, The Regulations Of Gauteng Public Transport Regulatory Entity Of 2011, National Road Traffic Act 93 Of 1996, Regulations In Terms Of The National Road Traffic Act, 1996 And All The By-Laws Relevant To The Local Authorities Where The Operator Operates.

2. A Valid Certificate Of Fitness (Cof) Must Be Submitted To The Gauteng Provincial Regulatory Entity. On An Annual Basis, That Is, One Year from the Date of Issue.

3. The Distinguishing Mark Issued With The Operating Licence Must Be Displayed On The Vehicle At All Times In The Manner Prescribed.

4. The Operator Is Allowed To Operate A Public Transport Service By Means Of A Motor Vehicle Which Is Designed, Or Lawfully Adapted, In Compliance With The National Road Traffic Act, (Act No. 93 Of 1996), To Carry Fewer Than 7 Seated Persons, Including The Driver, Where That Vehicle:

(A) Is Available For Hire By Hailing, By Telephone Or Otherwise;

(B) May Stand For Hire At A Rank As Defined Above; And

(C) Is Equipped With A Sealed Meter Calibrated To The Specific Vehicle In Use, In Good Working Order, For The Purpose Of Determining The Fare Payable.

5. Metered Taxis May Leave Their Defined Areas of Operation If: They Carry the Same Passengers To and From Their Destinations or If The Taxi Returns Empty.

6. The Vehicle Must Be Marked In The Prescribed Manner.

7. The Vehicle That Was Approved for the Operations Shall Not Be Altered without the Gauteng Provincial Regulatory Entity's Approval.

A Metered Taxi May Be Operated At A Fare Not Determined By The Meter If The Fare For The Particular Journey Is Agreed Before The Journey Begins.

THE AUTHORITY AND CONDITIONS CONTAINED HEREIN MAY BE REVIEWED AT ANY TIME. NOTE: THESE CONDITIONS MUST BE DISPLAYED WITHIN THE VEHICLE AT ALL TIMES.

1) AOGPGP0122109 2)ZWONAKA ARZIKI INVESTMENT (PTY3)SUITE 201 STANDARD PLAZA, 440 HILDA STREET5LTD 2010/021769/07HATFIELD, PRETORIA, 00884) not availableNew OL5) 1 x 4 (Seating)

6)

7.1.) Proposed List of Routes

7.1.1.) Metered taxi

7.1.1.1. Area of Operation - THE CONVEYANCE: METERED TAXI SERVICE.

NATIONAL ROUTE CODE:

BOARD ROUTE CODE: GPBRCMETZWONAKA

DESTINATION: To Any Where in the Republic Of South Africa.

ORIGIN: The Operator is allowed to start the journey from 440 Hilda Street, HATFIELD within TSHWANE Metropolitan Municipality.

Gazette Number: NMBTSHW87 (26 Jul 2017)

DESCRIPTION: Conveyance of Metered Taxi passengers may stand for hire at a holding area as defined above and is available for hire by hailing, by telephone or by any other communication the Tshwane Metropolitan Area to anywhere within the Boundaries of the Republic of South Africa.

TIME TABLES: Not Applicable

SERVICE CONDITIONS IMPOSED BY THE GAUTENG PROVINCIAL REGULATORY ENTITY:

1. This Operating License Is Subject To All Relevant Provisions Of The National Land Transport Act 05 Of 2009, The National Land Transport Regulations Of 2009, The Regulations Of Gauteng Public Transport Regulatory Entity Of 2011, National Road Traffic Act 93 Of 1996, Regulations In Terms Of The National Road Traffic Act, 1996 And All The By-Laws Relevant To The Local Authorities Where The Operator Operates.

2. A Valid Certificate Of Fitness (Cof) Must Be Submitted To The Gauteng Provincial Regulatory Entity. On An Annual Basis, That Is, One Year from the Date of Issue.

3. The Distinguishing Mark Issued With The Operating Licence Must Be Displayed On The Vehicle At All Times In The Manner Prescribed.

4. The Operator Is Allowed To Operate A Public Transport Service By Means Of A Motor Vehicle Which Is Designed, Or Lawfully Adapted, In Compliance With The National Road Traffic Act, (Act No. 93 Of 1996), To Carry Fewer Than 7 Seated Persons, Including The Driver, Where That Vehicle:

(A) Is Available For Hire By Hailing, By Telephone Or Otherwise;

(B) May Stand For Hire At A Rank As Defined Above; And

(C) Is Equipped With A Sealed Meter Calibrated To The Specific Vehicle In Use, In Good Working Order, For The Purpose Of Determining The Fare Payable.

5. Metered Taxis May Leave Their Defined Areas of Operation If: They Carry the Same Passengers To and From Their Destinations or If The Taxi Returns Empty.

6. The Vehicle Must Be Marked In The Prescribed Manner.

7. The Vehicle That Was Approved for the Operations Shall Not Be Altered without the Gauteng Provincial Regulatory Entity's Approval.

A Metered Taxi May Be Operated At A Fare Not Determined By The Meter If The Fare For The Particular Journey Is Agreed Before The Journey Begins.

THE AUTHORITY AND CONDITIONS CONTAINED HEREIN MAY BE REVIEWED AT ANY TIME.

NOTE: THESE CONDITIONS MUST BE DISPLAYED WITHIN THE VEHICLE AT ALL TIMES. -

GPBRCMETZWONAKA(1205NS12059J10252235)THE CONVEYANCE: METERED TAXI SERVICE.

NATIONAL ROUTE CODE:

BOARD ROUTE CODE: GPBRCMETZWONAKA

DESTINATION: To Any Where in the Republic Of South Africa.

ORIGIN: The Operator is allowed to start the journey from 440 Hilda Street, HATFIELD within TSHWANE Metropolitan Municipality.

DESCRIPTION: Conveyance of Metered Taxi passengers may stand for hire at a holding area as defined above and is available for hire by hailing, by telephone or by any other communication the Tshwane Metropolitan Area to anywhere within the Boundaries of the Republic of South Africa.

TIME TABLES: Not Applicable

SERVICE CONDITIONS IMPOSED BY THE GAUTENG PROVINCIAL REGULATORY ENTITY:

1. This Operating License Is Subject To All Relevant Provisions Of The National Land Transport Act 05 Of 2009, The National Land Transport Regulations Of 2009, The Regulations Of Gauteng Public Transport Regulatory Entity Of 2011, National Road Traffic Act 93 Of 1996, Regulations In Terms Of The National Road Traffic Act, 1996 And All The By-Laws Relevant To The Local Authorities Where The Operator Operates.

2. A Valid Certificate Of Fitness (Cof) Must Be Submitted To The Gauteng Provincial Regulatory Entity. On An Annual Basis, That Is, One Year from the Date of Issue.

3. The Distinguishing Mark Issued With The Operating Licence Must Be Displayed On The Vehicle At All Times In The Manner Prescribed.

4. The Operator Is Allowed To Operate A Public Transport Service By Means Of A Motor Vehicle Which Is Designed, Or Lawfully Adapted, In Compliance With The National Road Traffic Act, (Act No. 93 Of 1996), To Carry Fewer Than 7 Seated Persons, Including The Driver, Where That Vehicle:

(A) Is Available For Hire By Hailing, By Telephone Or Otherwise;

(B) May Stand For Hire At A Rank As Defined Above; And

(Ć) Is Équipped With A Sealed Meter Calibrated To The Specific Vehicle In Use, In Good Working Order, For The Purpose Of Determining The Fare Payable.

5. Metered Taxis May Leave Their Defined Areas of Operation If: They Carry the Same Passengers To and From Their Destinations or If The Taxi Returns Empty.

6. The Vehicle Must Be Marked In The Prescribed Manner.

7. The Vehicle That Was Approved for the Operations Shall Not Be Altered without the Gauteng Provincial Regulatory Entity's Approval.

A Metered Taxi May Be Operated At A Fare Not Determined By The Meter If The Fare For The Particular Journey Is Agreed Before The Journey Begins.

THE AUTHORITY AND CONDITIONS CONTAINED HEREIN MAY BE REVIEWED AT ANY TIME.

NOTE: THESE CONDITIONS MUST BE DISPLAYED WITHIN THE VEHICLE AT ALL TIMES.

1) AOGPGP01221	14 2) DE JAGER LEGACY 201214	 THE WOODS NO 35, KENT STREET, MEYERSPARK,
8	2016/367810/07	0184
 4) not available 6) 	New OL	5) 1 x 4 (Seating) Gazette Number: NMBTSHW87 (26 Jul 2017)

7.1.) Proposed List of Routes

7.1.1.) Metered taxi

7.1.1.1. Area of Operation - THE CONVEYANCE: METERED TAXI SERVICE.

NATIONAL ROUTE CODE: BOARD ROUTE CODE: GPBRCMETDEJAGER

DESTINATION: To Any Where in the Republic Of South Africa.

ORIGIN: The Operator is allowed to start the journey from 35 kent street the woods - PRETORIA within TSHWANE Metropolitan Municipality.

DESCRIPTION: Conveyance of Metered Taxi passengers may stand for hire at a holding area as defined above and is available for hire by hailing, by telephone or by any other communication the Tshwane Metropolitan Area to anywhere

within the Boundaries of the Republic of South Africa.

TIME TABLES: Not Applicable

SERVICE CONDITIONS IMPOSED BY THE GAUTENG PROVINCIAL REGULATORY ENTITY:

1. This Operating License Is Subject To All Relevant Provisions Of The National Land Transport Act 05 Of 2009, The National Land Transport Regulations Of 2009, The Regulations Of Gauteng Public Transport Regulatory Entity Of 2011, National Road Traffic Act 93 Of 1996, Regulations In Terms Of The National Road Traffic Act, 1996 And All The By-Laws Relevant To The Local Authorities Where The Operator Operates.

2. A Valid Certificate Of Fitness (Cof) Must Be Submitted To The Gauteng Provincial Regulatory Entity. On An Annual Basis, That Is, One Year from the Date of Issue.

3. The Distinguishing Mark Issued With The Operating Licence Must Be Displayed On The Vehicle At All Times In The Manner Prescribed.

The Operator Is Allowed To Operate A Public Transport Service By Means Of A Motor Vehicle Which Is Designed, Or Lawfully Adapted, In Compliance With The National Road Traffic Act, (Act No. 93 Of 1996), To Carry Fewer Than 7 Seated Persons, Including The Driver, Where That Vehicle:

(A) Is Available For Hire By Hailing, By Telephone Or Otherwise;

(B) May Stand For Hire At A Rank As Defined Above; And

(C) Is Equipped With A Sealed Meter Calibrated To The Specific Vehicle In Use, In Good Working Order, For The Purpose Of Determining The Fare Payable.

5. Metered Taxis May Leave Their Defined Areas of Operation If: They Carry the Same Passengers To and From Their Destinations or If The Taxi Returns Empty.

6. The Vehicle Must Be Marked In The Prescribed Manner.

7. The Vehicle That Was Approved for the Operations Shall Not Be Altered without the Gauteng Provincial Regulatory Entity's Approval.

A Metered Taxi May Be Operated At A Fare Not Determined By The Meter If The Fare For The Particular Journey Is Agreed Before The Journey Begins.

THE AUTHORITY AND CONDITIONS CONTAINED HEREIN MAY BE REVIEWED AT ANY TIME.

NOTE: THESE CONDITIONS MUST BE DISPLAYED WITHIN THE VEHICLE AT ALL TIMES. -

GPBRCMETDEJAGER(1205N912059J10252502)THE CONVEYANCE: METERED TAXI SERVICE.

NATIONAL ROUTE CODE:

BOARD ROUTE CODE: GPBRCMETDEJAGER DESTINATION: To Any Where in the Republic Of South Africa.

ORIGIN: The Operator is allowed to start the journey from 35 kent street the woods - PRETORIA within TSHWANE Metropolitan Municipality.

DESCRIPTION: Conveyance of Metered Taxi passengers may stand for hire at a holding area as defined above and is available for hire by hailing, by telephone or by any other communication the Tshwane Metropolitan Area to anywhere within the Boundaries of the Republic of South Africa.

TIME TABLES: Not Applicable

SERVICE CONDITIONS IMPOSED BY THE GAUTENG PROVINCIAL REGULATORY ENTITY:

1. This Operating License Is Subject To All Relevant Provisions Of The National Land Transport Act 05 Of 2009, The National Land Transport Regulations Of 2009, The Regulations Of Gauteng Public Transport Regulatory Entity Of 2011, National Road Traffic Act 93 Of 1996, Regulations In Terms Of The National Road Traffic Act, 1996 And All The By-Laws Relevant To The Local Authorities Where The Operator Operates.

2. A Valid Certificate Of Fitness (Cof) Must Be Submitted To The Gauteng Provincial Regulatory Entity. On An Annual Basis, That Is, One Year from the Date of Issue.

3. The Distinguishing Mark Issued With The Operating Licence Must Be Displayed On The Vehicle At All Times In The Manner Prescribed.

The Operator Is Allowed To Operate A Public Transport Service By Means Of A Motor Vehicle Which Is Designed, Or Lawfully Adapted, In Compliance With The National Road Traffic Act, (Act No. 93 Of 1996), To Carry Fewer Than 7 Seated Persons, Including The Driver, Where That Vehicle:

(A) Is Available For Hire By Hailing, By Telephone Or Otherwise;

(B) May Stand For Hire At A Rank As Defined Above; And

(C) Is Équipped With A Sealed Meter Calibrated To The Specific Vehicle In Use, In Good Working Order, For The Purpose Of Determining The Fare Payable.

5. Metered Taxis May Leave Their Defined Areas of Operation If: They Carry the Same Passengers To and From Their Destinations or If The Taxi Returns Empty.

6. The Vehicle Must Be Marked In The Prescribed Manner.

7. The Vehicle That Was Approved for the Operations Shall Not Be Altered without the Gauteng Provincial Regulatory Entity's Approval.

A Metered Taxi May Be Operated At A Fare Not Determined By The Meter If The Fare For The Particular Journey Is Agreed Before The Journey Begins.

THE AUTHORITY AND CONDITIONS CONTAINED HEREIN MAY BE REVIEWED AT ANY TIME. NOTE: THESE CONDITIONS MUST BE DISPLAYED WITHIN THE VEHICLE AT ALL TIMES.

1) AOGPGP0122148 2) 4 MILES AND MILES (PTY) LTD 7 2017/112852/07

4) not available New OL

6)

3) 61 E SAAL STREET, ZWAVELPOORT, PRETORIA, 0081

5) 1 x 4 (Seating) Gazette Number: NMBTSHW87 (26 Jul 2017)

7.1.) Proposed List of Routes

7.1.1.) Metered taxi

7.1.1.1. Area of Operation - THE CONVEYANCE: METERED TAXI SERVICE.

NATIONAL ROUTE CODE: BOARD ROUTE CODE: GPBRCMET4MILES

DESTINATION: To Any Where in the Republic Of South Africa.

ORIGIN: The Operator is allowed to start the journey from 61E Saal street, ZWAVELPOORT within TSHWANE Metropolitan Municipality.

DESCRIPTION: Conveyance of Metered Taxi passengers may stand for hire at a holding area as defined above and is available for hire by hailing, by telephone or by any other communication the Tshwane Metropolitan Area to anywhere within the Boundaries of the Republic of South Africa.

TIME TABLES: Not Applicable

SERVICE CONDITIONS IMPOSED BY THE GAUTENG PROVINCIAL REGULATORY ENTITY:

1. This Operating License Is Subject To All Relevant Provisions Of The National Land Transport Act 05 Of 2009, The National Land Transport Regulations Of 2009, The Regulations Of Gauteng Public Transport Regulatory Entity Of 2011, National Road Traffic Act 93 Of 1996, Regulations In Terms Of The National Road Traffic Act, 1996 And All The By-Laws Relevant To The Local Authorities Where The Operator Operates.

2. A Valid Certificate Of Fitness (Cof) Must Be Submitted To The Gauteng Provincial Regulatory Entity. On An Annual Basis, That Is, One Year from the Date of Issue.

3. The Distinguishing Mark Issued With The Operating Licence Must Be Displayed On The Vehicle At All Times In The Manner Prescribed.

The Operator Is Allowed To Operate A Public Transport Service By Means Of A Motor Vehicle Which Is Designed, Or Lawfully Adapted, In Compliance With The National Road Traffic Act, (Act No. 93 Of 1996), To Carry Fewer Than 7 Seated Persons, Including The Driver, Where That Vehicle:

(A) Is Available For Hire By Hailing, By Telephone Or Otherwise;

(B) May Stand For Hire At A Rank As Defined Above; And

(C) Is Équipped With A Sealed Meter Calibrated To The Specific Vehicle In Use, In Good Working Order, For The Purpose Of Determining The Fare Payable.

5. Metered Taxis May Leave Their Defined Areas of Operation If: They Carry the Same Passengers To and From Their Destinations or If The Taxi Returns Empty.

6. The Vehicle Must Be Marked In The Prescribed Manner.

7. The Vehicle That Was Approved for the Operations Shall Not Be Altered without the Gauteng Provincial Regulatory Entity's Approval.

A Metered Taxi May Be Operated At A Fare Not Determined By The Meter If The Fare For The Particular Journey Is Agreed Before The Journey Begins.

THE AUTHORITY AND CONDITIONS CONTAINED HEREIN MAY BE REVIEWED AT ANY TIME.

NOTE: THESE CONDITIONS MUST BE DISPLAYED WITHIN THE VEHICLE AT ALL TIMES. -

GPBRCMET4MILES(1205N912059J10252722)THE CONVEYANCE: METERED TAXI SERVICE.

NATIONAL ROUTE CODE:

BOARD ROUTE CODE: GPBRCMET4MILES

DESTINATION: To Any Where in the Republic Of South Africa.

ORIGIN: The Operator is allowed to start the journey from 61E Saal street, ZWAVELPOORT within TSHWANE Metropolitan Municipality.

DESCRIPTION: Conveyance of Metered Taxi passengers may stand for hire at a holding area as defined above and is available for hire by hailing, by telephone or by any other communication the Tshwane Metropolitan Area to anywhere within the Boundaries of the Republic of South Africa.

TIME TABLES: Not Applicable

SERVICE CONDITIONS IMPOSED BY THE GAUTENG PROVINCIAL REGULATORY ENTITY:

1. This Operating License Is Subject To All Relevant Provisions Of The National Land Transport Act 05 Of 2009, The National Land Transport Regulations Of 2009, The Regulations Of Gauteng Public Transport Regulatory Entity Of 2011, National Road Traffic Act 93 Of 1996, Regulations In Terms Of The National Road Traffic Act, 1996 And All The By-Laws Relevant To The Local Authorities Where The Operator Operates.

2. A Valid Certificate Of Fitness (Cof) Must Be Submitted To The Gauteng Provincial Regulatory Entity. On An Annual Basis, That Is, One Year from the Date of Issue.

3. The Distinguishing Mark Issued With The Operating Licence Must Be Displayed On The Vehicle At All Times In The Manner Prescribed.

The Operator Is Allowed To Operate A Public Transport Service By Means Of A Motor Vehicle Which Is Designed, Or Lawfully Adapted, In Compliance With The National Road Traffic Act, (Act No. 93 Of 1996), To Carry Fewer Than 7 Seated Persons, Including The Driver, Where That Vehicle:

(A) Is Available For Hire By Hailing, By Telephone Or Otherwise;

(B) May Stand For Hire At A Rank As Defined Above; And

(C) Is Equipped With A Sealed Meter Calibrated To The Specific Vehicle In Use, In Good Working Order, For The

Purpose Of Determining The Fare Payable. 5. Metered Taxis May Leave Their Defined Areas of Operation If: They Carry the Same Passengers To and From Their

Destinations or If The Taxi Returns Empty. 6. The Vehicle Must Be Marked In The Prescribed Manner.

7. The Vehicle That Was Approved for the Operations Shall Not Be Altered without the Gauteng Provincial Regulatory Entity's Approval.

A Metered Taxi May Be Operated At A Fare Not Determined By The Meter If The Fare For The Particular Journey Is

Agreed Before The Journey Begins. THE AUTHORITY AND CONDITIONS CONTAINED HEREIN MAY BE REVIEWED AT ANY TIME. NOTE: THESE CONDITIONS MUST BE DISPLAYED WITHIN THE VEHICLE AT ALL TIMES.

´5	3 2) RENDZONENE TRAVEL AND TRANSPORT 2005/155050/23	876, PRETORIA	TRAVEL AND TOURS, P.O BOX A, 0001
 4) not available 6) 	New OL	 1 x 4 (Seating) Gazette Number: 	NMBTSHW87 (26 Jul 2017)
7.1.) Proposed List	of Routes		
7.1.1.) Metered tax	i		
 7.1.1.1. Area of Op NATIONAL BOARD RC DESTINAT ORIGIN: T Metropolita DESCRIPT available fo within the B TIME TABI SERVICE 0 1. This Ope National La National La National RC Relevant T 2. A Valid Basis, Tha 3. The Dist Manner Pri The Opera Lawfully Ac Seated Per (A) Is Avail (B) May St (C) Is Equi Purpose O 5. Metered Destination 6. The Veh 7. The Veh 7. The Veh 7. The Veh 8. Adered Agreed Be THE AUTH NOTE: TH GPBRCME NATIONAL BOARD RC DESTINAT ORIGIN: T Metropolita DESCRIPT available fo within the B TIME TABI SERVICE 0 1. This Ope National La National RC Relevant T 2. A Valid Basis, Tha 3. The Dist Manner Pri The Opera 	eration - THE CONVEYANCE: METERED T . ROUTE CODE: DUTE CODE: GPBRCMETRENDZONENE TON: To Any Where in the Republic Of South the Operator is allowed to start the journey from municipality. TION: Conveyance of Metered Taxi passenging or hire by halling, by telephone or by any oth Boundaries of the Republic of South Africa. LES: Not Applicable CONDITIONS IMPOSED BY THE GAUTENC erating License Is Subject To All Relevant Pr and Transport Regulations Of 2009, The Regulations In To o The Local Authorities Where The Operator Certificate Of Fitness (Cof) Must Be Submitt t Is, One Year from the Date of Issue. inguishing Mark Issued With The Operating escribed. tor Is Allowed To Operate A Public Transport dapted, In Compliance With The National Ro rsons, Including The Driver, Where That Veh able For Hire By Hailing, By Telephone Or Cand For Hire At A Rank As Defined Above; A pped With A Sealed Meter Calibrated To The f Determining The Fare Payable. d Taxis May Leave Their Defined Areas of Of is or If The Taxi Returns Empty. icle Must Be Marked In The Prescribed Man icle That Was Approved for the Operations S proval. Taxi May Be Operated At A Fare Not Deterr fore The Journey Begins. IORITY AND CONDITIONS CONTAINED HI IESE CONDITIONS MUST BE DISPLAYED ETRENDZONENE(1205NS12059J10252733 . ROUTE CODE: DUTE CODE: GPBRCMETRENDZONENE TON: To Any Where in the Republic Of South the Operator is allowed to start the journey from municipality. TION: Conveyance of Metered Taxi passengio or hire by hailing, by telephone or by any oth Boundaries of the Republic of South Africa. LES: Not Applicable CONDITIONS IMPOSED BY THE GAUTENC and Traffic Act 93 Of 1996, Regulations In To or The Local Authorities Where The Operator certificate OF Fitness (Cof) Must Be Submitt t Is, One Year from the Date of Issue. inguishing Mark Issued With The Operating contarter of Fitness (Cof) Must Be Submitt t Is, One Year from the Date of Issue. inguishing Mark Issued With The Operating	h Africa. om 1239 Francis Baa ers may stand for hire er communication the G PROVINCIAL REG rovisions Of The Natio gulations Of Gauteng erms Of The National r Operates. ed To The Gauteng F Licence Must Be Disp t Service By Means O ad Traffic Act, (Act N nicle: Otherwise; And e Specific Vehicle In N peration If: They Carr ner. Shall Not Be Altered M nined By The Meter I EREIN MAY BE REV WITHIN THE VEHIC OTHE CONVEYANCE h Africa. om 1239 Francis Baa ers may stand for hire er communication the G PROVINCIAL REG ovisions Of The National r Operates. ed To The Gauteng F Licence Must Be Disp t Service By Means O	e at a holding area as defined above and is a Tshwane Metropolitan Area to anywhere BULATORY ENTITY: onal Land Transport Act 05 Of 2009, The Public Transport Regulatory Entity Of 2011, I Road Traffic Act, 1996 And All The By-Laws Provincial Regulatory Entity. On An Annual played On The Vehicle At All Times In The Of A Motor Vehicle Which Is Designed, Or o. 93 Of 1996), To Carry Fewer Than 7 Use, In Good Working Order, For The ry the Same Passengers To and From Their without the Gauteng Provincial Regulatory f The Fare For The Particular Journey Is "IEWED AT ANY TIME. LE AT ALL TIMES E: METERED TAXI SERVICE. and Street, HATFIELD within TSHWANE e at a holding area as defined above and is a Tshwane Metropolitan Area to anywhere SULATORY ENTITY: onal Land Transport Act 05 Of 2009, The Public Transport Regulatory Entity Of 2011, I Road Traffic Act, 1996 And All The By-Laws Provincial Regulatory Entity. On An Annual played On The Vehicle At All Times In The Of A Motor Vehicle Which Is Designed, Or
			21

Seated Persons, Including The Driver, Where That Vehicle: (A) Is Available For Hire By Hailing, By Telephone Or Otherwise;

(B) May Stand For Hire At A Rank As Defined Above; And

(C) Is Equipped With A Sealed Meter Calibrated To The Specific Vehicle In Use, In Good Working Order, For The Purpose Of Determining The Fare Payable.

5. Metered Taxis May Leave Their Defined Areas of Operation If: They Carry the Same Passengers To and From Their Destinations or If The Taxi Returns Empty.

6. The Vehicle Must Be Marked In The Prescribed Manner.

7. The Vehicle That Was Approved for the Operations Shall Not Be Altered without the Gauteng Provincial Regulatory Entity's Approval.

A Metered Taxi May Be Operated At A Fare Not Determined By The Meter If The Fare For The Particular Journey Is Agreed Before The Journey Begins.

THE AUTHORITY AND CONDITIONS CONTAINED HEREIN MAY BE REVIEWED AT ANY TIME. NOTE: THESE CONDITIONS MUST BE DISPLAYED WITHIN THE VEHICLE AT ALL TIMES.

1) AOGPGP0122196 2) SHAUN THANDO NYANGONI 0 9211106259082	 72 VALLEY FARM, MOOIKLOOF RIDGE, PRETORIA, 0181
 4) not available New OL 6) 	5) 1 x 4 (Seating) Gazette Number: NMBTSHW87 (26 Jul 2017)
7.1.) Proposed List of Routes	
7.1.1.) Metered taxi	
7.1.1.1. Area of Operation - THE CONVEYANCE: METERED T	AXI SERVICE
NATIONAL ROUTE CODE:	AN BERNICE.
BOARD ROUTE CODE: GPBRCMETNYANGONI	
DESTINATION: To Any Where in the Republic Of South	
Metropolitan Municipality.	om 72 Valley Farm, MOOIKLOOF RIDGE within TSHWANE
	ers may stand for hire at a holding area as defined above and is
	er communication the Tshwane Metropolitan Area to anywhere
within the Boundaries of the Republic of South Africa. TIME TABLES: Not Applicable	
SERVICE CONDITIONS IMPOSED BY THE GAUTENO	G PROVINCIAL REGULATORY ENTITY:
1. This Operating License Is Subject To All Relevant Pro	ovisions Of The National Land Transport Act 05 Of 2009, The
	ulations Of Gauteng Public Transport Regulatory Entity Of 2011,
Relevant To The Local Authorities Where The Operator	erms Of The National Road Traffic Act, 1996 And All The By-Laws
	d To The Gauteng Provincial Regulatory Entity. On An Annual
Basis, That Is, One Year from the Date of Issue.	
The Distinguishing Mark Issued With The Operating I Manner Prescribed.	Licence Must Be Displayed On The Vehicle At All Times In The
4. The Operator Is Allowed To Operate A Public Transp	ort Service By Means Of A Motor Vehicle Which Is Designed, Or ad Traffic Act, (Act No. 93 Of 1996), To Carry Fewer Than 7 icle:
(A) Is Available For Hire By Hailing, By Telephone Or O	
(B) May Stand For Hire At A Rank As Defined Above; A	
Purpose Of Determining The Fare Payable.	e Specific Vehicle In Use, In Good Working Order, For The
	peration If: They Carry the Same Passengers To and From Their
Destinations or If The Taxi Returns Empty.	
6. The Vehicle Must Be Marked In The Prescribed Man	ner. Shall Not Be Altered without the Gauteng Provincial Regulatory
Entity's Approval.	shall Not be Altered without the Gauteng Provincial Regulatory
	nined By The Meter If The Fare For The Particular Journey Is
Agreed Before The Journey Begins. THE AUTHORITY AND CONDITIONS CONTAINED HE	
NOTE: THESE CONDITIONS MUST BE DISPLAYED	
GPBRCMETNYANGONI(1205N912059J10253230)TH	
NATIONAL ROUTE CODE:	
BOARD ROUTE CODE: GPBRCMETNYANGONI DESTINATION: To Any Where in the Republic Of South	Africa
	om 72 Valley Farm, MOOIKLOOF RIDGE within TSHWANE
Metropolitan Municipality.	· · ·
	ers may stand for hire at a holding area as defined above and is er communication the Tshwane Metropolitan Area to anywhere
	22

SERVICE CONDITIONS IMPOSED BY THE GAUTENG PROVINCIAL REGULATORY ENTITY:

1. This Operating License Is Subject To All Relevant Provisions Of The National Land Transport Act 05 Of 2009, The National Land Transport Regulations Of 2009, The Regulations Of Gauteng Public Transport Regulatory Entity Of 2011, National Road Traffic Act 93 Of 1996, Regulations In Terms Of The National Road Traffic Act, 1996 And All The By-Laws Relevant To The Local Authorities Where The Operator Operates.

2. A Valid Certificate Of Fitness (Cof) Must Be Submitted To The Gauteng Provincial Regulatory Entity. On An Annual Basis, That Is, One Year from the Date of Issue.

3. The Distinguishing Mark Issued With The Operating Licence Must Be Displayed On The Vehicle At All Times In The Manner Prescribed.

4. The Operator Is Allowed To Operate A Public Transport Service By Means Of A Motor Vehicle Which Is Designed, Or Lawfully Adapted, In Compliance With The National Road Traffic Act, (Act No. 93 Of 1996), To Carry Fewer Than 7 Seated Persons, Including The Driver, Where That Vehicle:

(A) Is Available For Hire By Hailing, By Telephone Or Otherwise;

(B) May Stand For Hire At A Rank As Defined Above; And

(C) Is Equipped With A Sealed Meter Calibrated To The Specific Vehicle In Use, In Good Working Order, For The Purpose Of Determining The Fare Payable.

5. Metered Taxis May Leave Their Defined Areas of Operation If: They Carry the Same Passengers To and From Their Destinations or If The Taxi Returns Empty.

6. The Vehicle Must Be Marked In The Prescribed Manner.

7. The Vehicle That Was Approved for the Operations Shall Not Be Altered without the Gauteng Provincial Regulatory Entity's Approval.

A Metered Taxi May Be Operated At A Fare Not Determined By The Meter If The Fare For The Particular Journey Is Agreed Before The Journey Begins.

THE AUTHORITY AND CONDITIONS CONTAINED HEREIN MAY BE REVIEWED AT ANY TIME. NOTE: THESE CONDITIONS MUST BE DISPLAYED WITHIN THE VEHICLE AT ALL TIMES.

1) AOGPGP0122196 2) SHAUN THANDO NYANGONI 3) 72 VALLEY FARM, MOOIKLOOF RIDGE, PRETORIA, 9211106259082 4) not available New OL

0181 5) 1 x 4 (Seating)

Gazette Number: NMBTSHW87 (26 Jul 2017)

7.1.) Proposed List of Routes

7.1.1.) Metered taxi

6)

7.1.1.1. Area of Operation - THE CONVEYANCE: METERED TAXI SERVICE.

NATIONAL ROUTE CODE:

BOARD ROUTE CODE: GPBRCMETNYANGONI

DESTINATION: To Any Where in the Republic Of South Africa.

ORIGIN: The Operator is allowed to start the journey from 72 Valley Farm, MOOIKLOOF RIDGE within TSHWANE Metropolitan Municipality.

DESCRIPTION: Conveyance of Metered Taxi passengers may stand for hire at a holding area as defined above and is available for hire by hailing, by telephone or by any other communication the Tshwane Metropolitan Area to anywhere within the Boundaries of the Republic of South Africa.

TIME TABLES: Not Applicable

SERVICE CONDITIONS IMPOSED BY THE GAUTENG PROVINCIAL REGULATORY ENTITY:

1. This Operating License Is Subject To All Relevant Provisions Of The National Land Transport Act 05 Of 2009, The National Land Transport Regulations Of 2009, The Regulations Of Gauteng Public Transport Regulatory Entity Of 2011, National Road Traffic Act 93 Of 1996, Regulations In Terms Of The National Road Traffic Act, 1996 And All The By-Laws Relevant To The Local Authorities Where The Operator Operates.

2. A Valid Certificate Of Fitness (Cof) Must Be Submitted To The Gauteng Provincial Regulatory Entity. On An Annual Basis, That Is, One Year from the Date of Issue.

3. The Distinguishing Mark Issued With The Operating Licence Must Be Displayed On The Vehicle At All Times In The Manner Prescribed.

4. The Operator Is Allowed To Operate A Public Transport Service By Means Of A Motor Vehicle Which Is Designed, Or Lawfully Adapted, In Compliance With The National Road Traffic Act, (Act No. 93 Of 1996), To Carry Fewer Than 7 Seated Persons, Including The Driver, Where That Vehicle:

(A) Is Available For Hire By Hailing, By Telephone Or Otherwise;

(B) May Stand For Hire At A Rank As Defined Above; And

(C) Is Equipped With A Sealed Meter Calibrated To The Specific Vehicle In Use, In Good Working Order, For The Purpose Of Determining The Fare Payable.

5. Metered Taxis May Leave Their Defined Areas of Operation If: They Carry the Same Passengers To and From Their Destinations or If The Taxi Returns Empty.

6. The Vehicle Must Be Marked In The Prescribed Manner.

7. The Vehicle That Was Approved for the Operations Shall Not Be Altered without the Gauteng Provincial Regulatory Entity's Approval.

A Metered Taxi May Be Operated At A Fare Not Determined By The Meter If The Fare For The Particular Journey Is Agreed Before The Journey Begins.

THE AUTHORITY AND CONDITIONS CONTAINED HEREIN MAY BE REVIEWED AT ANY TIME.

NOTE: THESE CONDITIONS MUST BE DISPLAYED WITHIN THE VEHICLE AT ALL TIMES. -GPBRCMETNYANGONI(1205N912059J10253230)THE CONVEYANCE: METERED TAXI SERVICE. NATIONAL ROUTE CODE: BOARD ROUTE CODE: GPBRCMETNYANGONI DESTINATION: To Any Where in the Republic Of South Africa. ORIGIN: The Operator is allowed to start the journey from 72 Valley Farm, MOOIKLOOF RIDGE within TSHWANE Metropolitan Municipality. DESCRIPTION: Conveyance of Metered Taxi passengers may stand for hire at a holding area as defined above and is available for hire by hailing, by telephone or by any other communication the Tshwane Metropolitan Area to anywhere within the Boundaries of the Republic of South Africa. TIME TABLES: Not Applicable SERVICE CONDITIONS IMPOSED BY THE GAUTENG PROVINCIAL REGULATORY ENTITY: 1. This Operating License Is Subject To All Relevant Provisions Of The National Land Transport Act 05 Of 2009, The National Land Transport Regulations Of 2009, The Regulations Of Gauteng Public Transport Regulatory Entity Of 2011, National Road Traffic Act 93 Of 1996, Regulations In Terms Of The National Road Traffic Act, 1996 And All The By-Laws Relevant To The Local Authorities Where The Operator Operates. 2. A Valid Certificate Of Fitness (Cof) Must Be Submitted To The Gauteng Provincial Regulatory Entity. On An Annual Basis, That Is, One Year from the Date of Issue. 3. The Distinguishing Mark Issued With The Operating Licence Must Be Displayed On The Vehicle At All Times In The Manner Prescribed 4. The Operator Is Allowed To Operate A Public Transport Service By Means Of A Motor Vehicle Which Is Designed, Or Lawfully Adapted, In Compliance With The National Road Traffic Act, (Act No. 93 Of 1996), To Carry Fewer Than 7 Seated Persons, Including The Driver, Where That Vehicle: (A) Is Available For Hire By Hailing, By Telephone Or Otherwise; (B) May Stand For Hire At A Rank As Defined Above; And (C) Is Equipped With A Sealed Meter Calibrated To The Specific Vehicle In Use, In Good Working Order, For The Purpose Of Determining The Fare Payable. 5. Metered Taxis May Leave Their Defined Areas of Operation If: They Carry the Same Passengers To and From Their Destinations or If The Taxi Returns Empty. 6. The Vehicle Must Be Marked In The Prescribed Manner. 7. The Vehicle That Was Approved for the Operations Shall Not Be Altered without the Gauteng Provincial Regulatory Entity's Approval. A Metered Taxi May Be Operated At A Fare Not Determined By The Meter If The Fare For The Particular Journey Is Agreed Before The Journey Begins. THE AUTHORITY AND CONDITIONS CONTAINED HEREIN MAY BE REVIEWED AT ANY TIME. NOTE: THESE CONDITIONS MUST BE DISPLAYED WITHIN THE VEHICLE AT ALL TIMES. 1) AOGPGP0122221 2) VALDO INACIO CUSTADIO CUNA 3) 529 EDMOND STREET, ARCADIA, TSHWANE, 0083 8808276216080 5) 1 x 4 (Seating) 4) not available New OL Gazette Number: NMBTSHW87 (26 Jul 2017) 7.1.) Proposed List of Routes

7.1.1.) Metered taxi

6

6)

7.1.1.1. Area of Operation - THE CONVEYANCE: METERED TAXI SERVICE.

NATIONAL ROUTE CODE:

BOARD ROUTE CODE: GPBRCMETCUNA

DESTINATION: To Any Where in the Republic Of South Africa.

ORIGIN: The Operator is allowed to start the journey from 529 Edmond Street, ARCADIA within TSHWANE Metropolitan Municipality.

DESCRIPTION: Conveyance of Metered Taxi passengers may stand for hire at a holding area as defined above and is available for hire by hailing, by telephone or by any other communication the Tshwane Metropolitan Area to anywhere within the Boundaries of the Republic of South Africa.

TIME TABLES: Not Applicable

SERVICE CONDITIONS IMPOSED BY THE GAUTENG PROVINCIAL REGULATORY ENTITY:

1. This Operating License Is Subject To All Relevant Provisions Of The National Land Transport Act 05 Of 2009, The National Land Transport Regulations Of 2009, The Regulations Of Gauteng Public Transport Regulatory Entity Of 2011, National Road Traffic Act 93 Of 1996, Regulations In Terms Of The National Road Traffic Act, 1996 And All The By-Laws Relevant To The Local Authorities Where The Operator Operates.

2. A Valid Certificate Of Fitness (Cof) Must Be Submitted To The Gauteng Provincial Regulatory Entity. On An Annual Basis, That Is, One Year from the Date of Issue.

3. The Distinguishing Mark Issued With The Operating Licence Must Be Displayed On The Vehicle At All Times In The Manner Prescribed.

4. The Operator Is Allowed To Operate A Public Transport Service By Means Of A Motor Vehicle Which Is Designed, Or Lawfully Adapted, In Compliance With The National Road Traffic Act, (Act No. 93 Of 1996), To Carry Fewer Than 7 Seated Persons, Including The Driver, Where That Vehicle:

(A) Is Available For Hire By Hailing, By Telephone Or Otherwise;

(B) May Stand For Hire At A Rank As Defined Above; And

(C) Is Equipped With A Sealed Meter Calibrated To The Specific Vehicle In Use, In Good Working Order, For The Purpose Of Determining The Fare Payable.

5. Metered Taxis May Leave Their Defined Areas of Operation If: They Carry the Same Passengers To and From Their Destinations or If The Taxi Returns Empty.

6. The Vehicle Must Be Marked In The Prescribed Manner.

7. The Vehicle That Was Approved for the Operations Shall Not Be Altered without the Gauteng Provincial Regulatory Entity's Approval.

A Metered Taxi May Be Operated At A Fare Not Determined By The Meter If The Fare For The Particular Journey Is Agreed Before The Journey Begins.

THE AUTHORITY AND CONDITIONS CONTAINED HEREIN MAY BE REVIEWED AT ANY TIME.

NOTE: THESE CONDITIONS MUST BE DISPLAYED WITHIN THE VEHICLE AT ALL TIMES. -

GPBRCMETCUNA(1205NK12059J10253231)THE CONVEYANCE: METERED TAXI SERVICE.

NATIONAL ROUTE CODE:

BOARD ROUTE CODE: GPBRCMETCUNA

DESTINATION: To Any Where in the Republic Of South Africa.

ORIGIN: The Operator is allowed to start the journey from 529 Edmond Street, ARCADIA within TSHWANE Metropolitan Municipality.

DESCRIPTION: Conveyance of Metered Taxi passengers may stand for hire at a holding area as defined above and is available for hire by hailing, by telephone or by any other communication the Tshwane Metropolitan Area to anywhere within the Boundaries of the Republic of South Africa.

TIME TABLES: Not Applicable

SERVICE CONDITIONS IMPOSED BY THE GAUTENG PROVINCIAL REGULATORY ENTITY:

1. This Operating License Is Subject To All Relevant Provisions Of The National Land Transport Act 05 Of 2009, The National Land Transport Regulations Of 2009, The Regulations Of Gauteng Public Transport Regulatory Entity Of 2011, National Road Traffic Act 93 Of 1996, Regulations In Terms Of The National Road Traffic Act, 1996 And All The By-Laws Relevant To The Local Authorities Where The Operator Operates.

2. A Valid Certificate Of Fitness (Cof) Must Be Submitted To The Gauteng Provincial Regulatory Entity. On An Annual Basis, That Is, One Year from the Date of Issue.

3. The Distinguishing Mark Issued With The Operating Licence Must Be Displayed On The Vehicle At All Times In The Manner Prescribed.

4. The Operator Is Allowed To Operate A Public Transport Service By Means Of A Motor Vehicle Which Is Designed, Or Lawfully Adapted, In Compliance With The National Road Traffic Act, (Act No. 93 Of 1996), To Carry Fewer Than 7 Seated Persons, Including The Driver, Where That Vehicle:

(A) Is Available For Hire By Hailing, By Telephone Or Otherwise;

(B) May Stand For Hire At A Rank As Defined Above; And

(C) Is Equipped With A Sealed Meter Calibrated To The Specific Vehicle In Use, In Good Working Order, For The Purpose Of Determining The Fare Payable.

5. Metered Taxis May Leave Their Defined Areas of Operation If: They Carry the Same Passengers To and From Their Destinations or If The Taxi Returns Empty.

6. The Vehicle Must Be Marked In The Prescribed Manner.

7. The Vehicle That Was Approved for the Operations Shall Not Be Altered without the Gauteng Provincial Regulatory Entity's Approval.

A Metered Taxi May Be Operated At A Fare Not Determined By The Meter If The Fare For The Particular Journey Is Agreed Before The Journey Begins.

THE AUTHORITY AND CONDITIONS CONTAINED HEREIN MAY BE REVIEWED AT ANY TIME. NOTE: THESE CONDITIONS MUST BE DISPLAYED WITHIN THE VEHICLE AT ALL TIMES.

, , ,		2243 2) KATLEGO THABO VINCENT MAKGAMATHO 8606275762082	3) 6828 GOSHAWA STREET, THATCHFIELD HILLS ESTATE, RUA VISTA EXT 12, 0158		
	4) not available	New OL	5) 1 x 4 (Seating)		
	6)		Gazette Number:	NMBTSHW87 (26 Jul 2017)	
7.1.) Proposed List of Routes7.1.1.) Metered taxi					
7.1.1.1. Area of Operation - THE CONVEYANCE: METERED TAXI SERVICE. NATIONAL ROUTE CODE: BOARD ROUTE CODE: GPBRCMETMAKGAMATHO DESTINATION: To Any Where in the Republic Of South Africa. ORIGIN: The Operator is allowed to start the journey from Rua Vista X12, CENTURION within TSHWANE Me Municipality.					
	DESCR	PTION: Conveyance of Metered Taxi passer of or hire by hailing, by telephone or by any of	• •	5	

within the Boundaries of the Republic of South Africa.

TIME TABLES: Not Applicable

SERVICE CONDITIONS IMPOSED BY THE GAUTENG PROVINCIAL REGULATORY ENTITY:

1. This Operating License Is Subject To All Relevant Provisions Of The National Land Transport Act 05 Of 2009, The

No. 41034 747

National Land Transport Regulations Of 2009, The Regulations Of Gauteng Public Transport Regulatory Entity Of 2011, National Road Traffic Act 93 Of 1996, Regulations In Terms Of The National Road Traffic Act, 1996 And All The By-Laws Relevant To The Local Authorities Where The Operator Operates.

2. A Valid Certificate Of Fitness (Cof) Must Be Submitted To The Gauteng Provincial Regulatory Entity. On An Annual Basis, That Is, One Year from the Date of Issue.

3. The Distinguishing Mark Issued With The Operating Licence Must Be Displayed On The Vehicle At All Times In The Manner Prescribed.

4. The Operator Is Allowed To Operate A Public Transport Service By Means Of A Motor Vehicle Which Is Designed, Or Lawfully Adapted, In Compliance With The National Road Traffic Act, (Act No. 93 Of 1996), To Carry Fewer Than 7 Seated Persons, Including The Driver, Where That Vehicle:

(A) Is Available For Hire By Hailing, By Telephone Or Otherwise;

(B) May Stand For Hire At A Rank As Defined Above; And

(C) Is Equipped With A Sealed Meter Calibrated To The Specific Vehicle In Use, In Good Working Order, For The Purpose Of Determining The Fare Payable.

5. Metered Taxis May Leave Their Defined Areas of Operation If: They Carry the Same Passengers To and From Their Destinations or If The Taxi Returns Empty.

6. The Vehicle Must Be Marked In The Prescribed Manner.

7. The Vehicle That Was Approved for the Operations Shall Not Be Altered without the Gauteng Provincial Regulatory Entity's Approval.

A Metered Taxi May Be Operated At A Fare Not Determined By The Meter If The Fare For The Particular Journey Is Agreed Before The Journey Begins.

THE AUTHORITY AND CONDITIONS CONTAINED HEREIN MAY BE REVIEWED AT ANY TIME.

NOTE: THESE CONDITIONS MUST BE DISPLAYED WITHIN THE VEHICLE AT ALL TIMES. -

GPBRCMETMAKGAMATHO(1205MG12059J10253496)THE CONVEYANCE: METERED TAXI SERVICE. NATIONAL ROUTE CODE:

BOARD ROUTE CODE: GPBRCMETMAKGAMATHO

DESTINATION: To Any Where in the Republic Of South Africa.

ORIGIN: The Operator is allowed to start the journey from Rua Vista X12, CENTURION within TSHWANE Metropolitan Municipality.

DESCRIPTION: Conveyance of Metered Taxi passengers may stand for hire at a holding area as defined above and is available for hire by hailing, by telephone or by any other communication the Tshwane Metropolitan Area to anywhere within the Boundaries of the Republic of South Africa.

TIME TABLES: Not Applicable

SERVICE CONDITIONS IMPOSED BY THE GAUTENG PROVINCIAL REGULATORY ENTITY:

1. This Operating License Is Subject To All Relevant Provisions Of The National Land Transport Act 05 Of 2009, The National Land Transport Regulations Of 2009, The Regulations Of Gauteng Public Transport Regulatory Entity Of 2011, National Road Traffic Act 93 Of 1996, Regulations In Terms Of The National Road Traffic Act, 1996 And All The By-Laws Relevant To The Local Authorities Where The Operator Operates.

2. A Valid Certificate Of Fitness (Cof) Must Be Submitted To The Gauteng Provincial Regulatory Entity. On An Annual Basis, That Is, One Year from the Date of Issue.

3. The Distinguishing Mark Issued With The Operating Licence Must Be Displayed On The Vehicle At All Times In The Manner Prescribed.

4. The Operator Is Allowed To Operate A Public Transport Service By Means Of A Motor Vehicle Which Is Designed, Or Lawfully Adapted, In Compliance With The National Road Traffic Act, (Act No. 93 Of 1996), To Carry Fewer Than 7 Seated Persons, Including The Driver, Where That Vehicle:

(A) Is Available For Hire By Hailing, By Telephone Or Otherwise;

(B) May Stand For Hire At A Rank As Defined Above; And

(C) Is Equipped With A Sealed Meter Calibrated To The Specific Vehicle In Use, In Good Working Order, For The Purpose Of Determining The Fare Payable.

5. Metered Taxis May Leave Their Defined Areas of Operation If: They Carry the Same Passengers To and From Their Destinations or If The Taxi Returns Empty.

6. The Vehicle Must Be Marked In The Prescribed Manner.

7. The Vehicle That Was Approved for the Operations Shall Not Be Altered without the Gauteng Provincial Regulatory Entity's Approval.

A Metered Taxi May Be Operated At A Fare Not Determined By The Meter If The Fare For The Particular Journey Is Agreed Before The Journey Begins.

THE AUTHORITY AND CONDITIONS CONTAINED HEREIN MAY BE REVIEWED AT ANY TIME. NOTE: THESE CONDITIONS MUST BE DISPLAYED WITHIN THE VEHICLE AT ALL TIMES.

1) AOGPGP0122304 2) TSHOLOFELO SOPHIE VUMA

- 8108250431080
- 4) not available New OL
- 6)

 3) 4677B FIREWOOD STREET, 424 FIREWOOD THE REEDS, PRETORIA, 0157
 5) 1 x 9 (Seating)
 Gazette Number: NMBTSHW87 (26 Jul 2017)

7.1.) Proposed List of Routes

7.1.1.) Charter service

7.1.1.1. Pretoria (Origin), Pretoria (Destination) - GPBRCCHARTER02(1100HM1100HM00210425)THE CONVEYANCE OF :

CHARTER TYPE SERVICES.

NATIONAL ROUTE CODE: BOARD ROUTE CODE: GPBRCCHARTER02

DESTINATION: To points with a common destination within the boundaries of the Republic of South Africa and back to points within the province of Gauteng.

ORIGIN: From points situated within the Province of Gauteng.

DESCRIPTION: Trips must be between points situated within the Province of Gauteng to points with a common destination within the boundaries of the Republic of South Africa and transporting the same group back to the starting points within the Province of Gauteng.

TIME-TABLE: Pre-arranged trips.

SERVICE CONDITIONS IMPOSED BY GAUTENG PROVINCIAL REGULATORY ENTITY :

1. This operating license is subject to all relevant provisions of the National Land Transport Act 05 of 2009, the National Land Transport Regulations of 2009, the Regulations of Gauteng Public Transport Regulatory Entity of 2011, National Road Traffic Act 93 of 1996, Regulations in terms of the National Road Traffic Act, 1996 and all the by-laws relevant to the local authority within the applicant's area of operation.

2. A valid certificate of fitness (COF) must be submitted to the Gauteng Provincial Regulatory Entity on an annual basis, that is, one year from the date of issue.

3. The vehicle that was approved for the operations shall not be altered without the approval of the Gauteng Provincial Regulatory Entity.

4. The distinguishing mark issued with the operating licence must be displayed on the vehicle at all times in the manner prescribed.

5. This service is for the conveyance of groups of passengers on pre-arranged trips including special events with a chauffer driven vehicle.

6. A "special event" means a cultural, marriage, funerals, religious, sporting (supporters or participants), recreational event, or any entertainment, conference, exhibition or show, which is to occur or be held on a specific day or a number of specific consecutive days at a predetermined venue or venues.

7. The vehicle must be marked in the prescribed manner.

8. In the case of a long distance service the holder must keep in the vehicle a complete passenger list as prescribed, namely, name of passenger, contact person, contact number and address.

9. The authority and conditions contained herein may be reviewed at any time.

NOTE: THESE CONDITIONS MUST BE DISPLAYED WITHIN THE VEHICLE AT ALL TIMES.

1) AOGPGP0122314 2) RICHARD MATSUANE MATSOMELA 3) 59 ZONE 1, GA RANKUWA, PRETORIA, 0208 9 6412065771082 4) not available New OL 5) 1 x 9 (Seating) Gazette Number: NMBTSHW87 (26 Jul 2017)

6)

7.1.) Proposed List of Routes

7.1.1.) Charter service

7.1.1.1. Pretoria (Origin), Pretoria (Destination) - GPBRCCHARTER02(1100HM1100HM00210425)THE CONVEYANCE OF : CHARTER TYPE SERVICES.

NATIONAL ROUTE CODE:

BOARD ROUTE CODE: GPBRCCHARTER02

DESTINATION: To points with a common destination within the boundaries of the Republic of South Africa and back to points within the province of Gauteng.

ORIGIN: From points situated within the Province of Gauteng.

DESCRIPTION: Trips must be between points situated within the Province of Gauteng to points with a common destination within the boundaries of the Republic of South Africa and transporting the same group back to the starting points within the Province of Gauteng.

TIME-TABLE: Pre-arranged trips.

SERVICE CONDITIONS IMPOSED BY GAUTENG PROVINCIAL REGULATORY ENTITY

1. This operating license is subject to all relevant provisions of the National Land Transport Act 05 of 2009, the National Land Transport Regulations of 2009, the Regulations of Gauteng Public Transport Regulatory Entity of 2011, National Road Traffic Act 93 of 1996, Regulations in terms of the National Road Traffic Act, 1996 and all the by-laws relevant to the local authority within the applicant's area of operation.

2. A valid certificate of fitness (COF) must be submitted to the Gauteng Provincial Regulatory Entity on an annual basis, that is, one year from the date of issue.

3. The vehicle that was approved for the operations shall not be altered without the approval of the Gauteng Provincial Regulatory Entity.

4. The distinguishing mark issued with the operating licence must be displayed on the vehicle at all times in the manner prescribed.

5. This service is for the conveyance of groups of passengers on pre-arranged trips including special events with a chauffer driven vehicle.

6. A "special event" means a cultural, marriage, funerals, religious, sporting (supporters or participants), recreational event, or any entertainment, conference, exhibition or show, which is to occur or be held on a specific day or a number of specific consecutive days at a predetermined venue or venues.

7. The vehicle must be marked in the prescribed manner.

8. In the case of a long distance service the holder must keep in the vehicle a complete passenger list as prescribed, namely, name of passenger, contact person, contact number and address.
9. The authority and conditions contained herein may be reviewed at any time.
NOTE: THESE CONDITIONS MUST BE DISPLAYED WITHIN THE VEHICLE AT ALL TIMES.

1) AOGPGP01223 5	17 2) RODERICK ARTHUR ANTHONY JO 6811055103083	NE S) 376 JACOBUS AVE, EERSTERUST, PRETORIA, 0022		
4) not available	New OL	5) 1 x 15 (Seating)		
6)		Gazette Number: NMBTSHW87 (26 Jul 2017)		
7.1.) Proposed List	of Routes			
7.1.1.) Charter ser	vice			
CHARTEF NATIONA BOARD R DESTINA points with ORIGIN: F DESCRIP destination points with TIME-TAB SERVICE 1. This opt Land Tran Road Traf the local a 2. A valid that is, ond 3. The vei Regulatory 4. The dist prescribed 5. This set chauffer d 6. A "spec event, or a specific co 7. The vef 8. In the c: namely, na 9. The aut	R TYPE SERVICES. L ROUTE CODE: OUTE CODE:GPBRCCHARTER02 TION: To points with a common destination in the province of Gauteng. From points situated within the Province of C TION: Trips must be between points situated within the boundaries of the Republic of S in the Province of Gauteng. GLE: Pre-arranged trips. CONDITIONS IMPOSED BY GAUTENG P erating license is subject to all relevant prov sport Regulations of 2009, the Regulations fic Act 93 of 1996, Regulations in terms of t uthority within the applicant's area of opera certificate of fitness (COF) must be submitt a year from the date of issue. hicle that was approved for the operations s y Entity. tinguishing mark issued with the operating I L vice is for the conveyance of groups of pas riven vehicle. ial event'' means a cultural, marriage, funer any entertainment, conference, exhibition or insecutive days at a predetermined venue of hicle must be marked in the prescribed man	d within the Province of Gauteng to points with a common both Africa and transporting the same group back to the starting ROVINCIAL REGULATORY ENTITY : isions of the National Land Transport Act 05 of 2009, the National of Gauteng Public Transport Regulatory Entity of 2011, National ne National Road Traffic Act, 1996 and all the by-laws relevant to ion. ed to the Gauteng Provincial Regulatory Entity on an annual basis, hall not be altered without the approval of the Gauteng Provincial cence must be displayed on the vehicle at all times in the manner sengers on pre-arranged trips including special events with a als, religious, sporting (supporters or participants), recreational show, which is to occur or be held on a specific day or a number of r venues. ner. Ist keep in the vehicle a complete passenger list as prescribed, number and address. be reviewed at any time.		
1) AOGPGP01223 8	20 2) JABULANE JACOB PHETLA 5609045726083	3) 6521 CRESCENT, 2121 SEBOPA STREET, MAMELODI EAST, 0122		
4) not available	New OL	5) 1 x 15 (Seating)		
6)		Gazette Number: NMBTSHW87 (26 Jul 2017)		
7.1.) Proposed List 7.1.1.) Educationa				
,	•	(Pretoria) (Destination) -		
GPBRCEI NATIONA BOARD R DESTINA ORIGIN: F DESCRIP Supervisor TIME TAB DEPARTU RETURN	 7.1.1.1. Mamelodi (Pretoria) (Origin), Pretoria Univ & Schools (Pretoria) (Destination) - GPBRCEDUPHETLA(1205RN1205NN00254097)THE CONVEYANCE OF EDUCATION SERVICES: NATIONAL ROUTE CODE: BOARD ROUTE CODE: GPBRCEDUPHETLA DESTINATION: To LITTLE STRIVERS PRE- SCHOOL within TSHWANE Metropolitan Municipality. ORIGIN: From residential areas in MAMELODI in Tshwane metropolitan Municipality. DESCRIPTION: The Education service is specifically for the conveyance of learners, students, pre-school children, a supervisors between places of residence (their) and Education, institutions. TIME TABLES: The schedules for this service are as follows: DEPARTURE TIMES: 05:00 AM AND 07:45 AM RETURN TIMES: 14:20PM AND 16:00 PM DETAILED ROUTE DESCRIPTION: 			

Depart from house no: 6521 Mamelodi West Pasty Street proceed straight to pick up learners at house no;4294 Mahube Valley, then turn right into Mokoe Street and turn left to Kapa Street to pick up learners at house no:25359, then proceed straight to pick up learners at house no: 25360, then turn left into Ribeiro Street then turn left into Tsamaya Street join Rantsele Street to pick up learners at house no; 6803, then turn right to Manzine Street to pick up learners at house no 26506, then turn left to Hinterland Street proceed straight then turn left into Tsamaya Street right to Shabangu street then left to Lebotse Street to pick up learners at house no: 7012 Mamelodi West section U, then back to Shabangu Street and turn left to Letwaba Street to pick up learners at house no: 03 then make a U-turn and drive Letwaba Street turn left to Shabangu Street from there turn right to Mapalla street then right to Magodiela Street to pick up learners at house no: 463 at Section B and also pick up a learner at house no: 642, then proceed to turn left into Shango street right into Kubone Street and right to Njabeleng Street and then left into Waza Street to pick up learners at house no; 6846 section 5, then turn right to Sekhukhumbane street, then right to Sibande Street, right to Tsamaya Street proceed straight and turn left to to Simon Vermoteng Street , left to Sameo Park to drop off the learners in Little TARIVERS Pre-School. Afternoon pick ups start at 16:00 and the last learner is droped off at 17:30. Using the same route back home

SERVICE CONDITIONS IMPOSED BY THE GAUTENG PROVINCIAL REGULATORY drop

ENTITY: 1. This operating license is subject to all relevant provisions of the National Land Transport Act 05 of 2009, the National Land Transport Regulations of 2009, and the Regulations of Gauteng Public Transport Regulatory Entity of 2011, National Road Traffic Act 93 of 1996, Regulations in terms of the National Road Traffic Act, 1996 and all the by-laws relevant to the local authorities where the operator operates.

2. A valid certificate of fitness (COF) must be submitted to the Board on an annual basis, that is, one year from the date of issue.

3. The distinguishing mark issued with the operating licence must be displayed on the vehicle at all times in the manner prescribed.

4. The operator is also allowed to transport individuals or groups of passengers (Learners and educators) to and from their educational institution on unscheduled trips that are concerned exclusively with education-related activities.

5. The holder of this operating licence must have in their vehicle, at all times, a completed passenger list reflecting the name, contact person, contact number and address of each passenger.

6. The vehicle that was approved for the operations shall not be altered without the Gauteng Provincial Regulatory Entity approval.

7. The authority and conditions contained herein may be reviewed at any time.

NOTE: THESE CONDITIONS MUST BE DISPLAYED WITHIN THE VEHICLE AT ALL TIMES.

7.1.2.) Charter service

7.1.2.1. Pretoria (Origin), Pretoria (Destination) - GPBRCCHARTER02(1100HM1100HM00210425)THE CONVEYANCE OF : CHARTER TYPE SERVICES.

NATIONAL ROUTE CODE:

BOARD ROUTE CODE: GPBRCCHARTER02

DESTINATION: To points with a common destination within the boundaries of the Republic of South Africa and back to points within the province of Gauteng.

ORIGIN: From points situated within the Province of Gauteng.

DESCRIPTION: Trips must be between points situated within the Province of Gauteng to points with a common destination within the boundaries of the Republic of South Africa and transporting the same group back to the starting points within the Province of Gauteng.

TIME-TABLE: Pre-arranged trips.

SERVICE CONDITIONS IMPOSED BY GAUTENG PROVINCIAL REGULATORY ENTITY :

1. This operating license is subject to all relevant provisions of the National Land Transport Act 05 of 2009, the National Land Transport Regulations of 2009, the Regulations of Gauteng Public Transport Regulatory Entity of 2011, National Road Traffic Act 93 of 1996, Regulations in terms of the National Road Traffic Act, 1996 and all the by-laws relevant to the local authority within the applicant's area of operation.

2. A valid certificate of fitness (COF) must be submitted to the Gauteng Provincial Regulatory Entity on an annual basis, that is, one year from the date of issue.

3. The vehicle that was approved for the operations shall not be altered without the approval of the Gauteng Provincial Regulatory Entity.

4. The distinguishing mark issued with the operating licence must be displayed on the vehicle at all times in the manner prescribed.

5. This service is for the conveyance of groups of passengers on pre-arranged trips including special events with a chauffer driven vehicle.

6. A "special event" means a cultural, marriage, funerals, religious, sporting (supporters or participants), recreational event, or any entertainment, conference, exhibition or show, which is to occur or be held on a specific day or a number of specific consecutive days at a predetermined venue or venues.

7. The vehicle must be marked in the prescribed manner.

8. In the case of a long distance service the holder must keep in the vehicle a complete passenger list as prescribed, namely, name of passenger, contact person, contact number and address.

9. The authority and conditions contained herein may be reviewed at any time.

NOTE: THESE CONDITIONS MUST BE DISPLAYED WITHIN THE VEHICLE AT ALL TIMES.

1) AOGPGP0122351 2) KHANGELANI JAMES ZONDI

3) STAND NO 30119, MAMELODI EAST, PRETORIA,

0122

5) 1 x 15 (Seating)

Gazette Number: NMBTSHW87 (26 Jul 2017)

6 8403295601080

4) not available New OL

6)

7.1.) Proposed List of Routes

7.1.1.) Charter service

- 7.1.1.1. Pretoria (Origin), Pretoria (Destination) GPBRCCHARTER02(1100HM1100HM00210425)THE CONVEYANCE OF : CHARTER TYPE SERVICES.
 - NATIONAL ROUTE CODE:

BOARD ROUTE CODE:GPBRCCHARTER02

DESTINATION: To points with a common destination within the boundaries of the Republic of South Africa and back to points within the province of Gauteng.

ORIGIN: From points situated within the Province of Gauteng.

DESCRIPTION: Trips must be between points situated within the Province of Gauteng to points with a common destination within the boundaries of the Republic of South Africa and transporting the same group back to the starting points within the Province of Gauteng.

TIME-TABLE: Pre-arranged trips.

SERVICE CONDITIONS IMPOSED BY GAUTENG PROVINCIAL REGULATORY ENTITY :

1. This operating license is subject to all relevant provisions of the National Land Transport Act 05 of 2009, the National Land Transport Regulations of 2009, the Regulations of Gauteng Public Transport Regulatory Entity of 2011, National Road Traffic Act 93 of 1996, Regulations in terms of the National Road Traffic Act, 1996 and all the by-laws relevant to the local authority within the applicant's area of operation.

2. A valid certificate of fitness (COF) must be submitted to the Gauteng Provincial Regulatory Entity on an annual basis, that is, one year from the date of issue.

3. The vehicle that was approved for the operations shall not be altered without the approval of the Gauteng Provincial Regulatory Entity.

4. The distinguishing mark issued with the operating licence must be displayed on the vehicle at all times in the manner prescribed.

5. This service is for the conveyance of groups of passengers on pre-arranged trips including special events with a chauffer driven vehicle.

6. A "special event" means a cultural, marriage, funerals, religious, sporting (supporters or participants), recreational event, or any entertainment, conference, exhibition or show, which is to occur or be held on a specific day or a number of specific consecutive days at a predetermined venue or venues.

7. The vehicle must be marked in the prescribed manner.

8. In the case of a long distance service the holder must keep in the vehicle a complete passenger list as prescribed,

namely, name of passenger, contact person, contact number and address.

9. The authority and conditions contained herein may be reviewed at any time.

NOTE: THESE CONDITIONS MUST BE DISPLAYED WITHIN THE VEHICLE AT ALL TIMES.

1) AOGPGP0122364 2) ZSC INVESTMENTS 2016/195910/07 3) 461 CRONWOOD, CORNWALLHILL ESTATE, IRENE, 2 0181

4) not available New OL

6)

5) 1 x 20 (Seating) Gazette Number: NMBTSHW87 (26 J

Gazette Number: NMBTSHW87 (26 Jul 2017)

7.1.) Proposed List of Routes

7.1.1.) Charter service

7.1.1.1. Pretoria (Origin), Pretoria (Destination) - GPBRCCHARTER02(1100HM1100HM00210425)THE CONVEYANCE OF : CHARTER TYPE SERVICES.

NATIONAL ROUTE CODE:

BOARD ROUTE CODE: GPBRCCHARTER02

DESTINATION: To points with a common destination within the boundaries of the Republic of South Africa and back to points within the province of Gauteng.

ORIGIN: From points situated within the Province of Gauteng.

DESCRIPTION: Trips must be between points situated within the Province of Gauteng to points with a common destination within the boundaries of the Republic of South Africa and transporting the same group back to the starting points within the Province of Gauteng.

TIME-TABLE: Pre-arranged trips.

SERVICE CONDITIONS IMPOSED BY GAUTENG PROVINCIAL REGULATORY ENTITY :

1. This operating license is subject to all relevant provisions of the National Land Transport Act 05 of 2009, the National Land Transport Regulations of 2009, the Regulations of Gauteng Public Transport Regulatory Entity of 2011, National Road Traffic Act 93 of 1996, Regulations in terms of the National Road Traffic Act, 1996 and all the by-laws relevant to the local authority within the applicant's area of operation.

2. A valid certificate of fitness (COF) must be submitted to the Gauteng Provincial Regulatory Entity on an annual basis, that is, one year from the date of issue.

3. The vehicle that was approved for the operations shall not be altered without the approval of the Gauteng Provincial Regulatory Entity.

4. The distinguishing mark issued with the operating licence must be displayed on the vehicle at all times in the manner prescribed.

5. This service is for the conveyance of groups of passengers on pre-arranged trips including special events with a chauffer driven vehicle.

6. A "special event" means a cultural, marriage, funerals, religious, sporting (supporters or participants), recreational event, or any entertainment, conference, exhibition or show, which is to occur or be held on a specific day or a number of specific consecutive days at a predetermined venue or venues.

7. The vehicle must be marked in the prescribed manner.

8. In the case of a long distance service the holder must keep in the vehicle a complete passenger list as prescribed, namely, name of passenger, contact person, contact number and address.

The authority and conditions contained herein may be reviewed at any time.

NOTE: THESE CONDITIONS MUST BE DISPLAYED WITHIN THE VEHICLE AT ALL TIMES.

1) AOGPGP0122364 2) EVANS JESAYA CHABALALA 3) 2716 SECTION J, MAMELODI WEST, PRETORIA, 5609025473086 0122 4 4) not available New OL 5) 1 x 22 (Seating) 6) Gazette Number: NMBTSHW87 (26 Jul 2017) 7.1.) Proposed List of Routes 7.1.1.) Charter service 7.1.1.1. Pretoria (Origin), Pretoria (Destination) - GPBRCCHARTER02(1100HM1100HM00210425)THE CONVEYANCE OF : CHARTER TYPE SERVICES. NATIONAL ROUTE CODE: BOARD ROUTE CODE: GPBRCCHARTER02 DESTINATION: To points with a common destination within the boundaries of the Republic of South Africa and back to points within the province of Gauteng. ORIGIN: From points situated within the Province of Gauteng. DESCRIPTION: Trips must be between points situated within the Province of Gauteng to points with a common destination within the boundaries of the Republic of South Africa and transporting the same group back to the starting points within the Province of Gauteng. TIME-TABLE: Pre-arranged trips. SERVICE CONDITIONS IMPOSED BY GAUTENG PROVINCIAL REGULATORY ENTITY : 1. This operating license is subject to all relevant provisions of the National Land Transport Act 05 of 2009, the National Land Transport Regulations of 2009, the Regulations of Gauteng Public Transport Regulatory Entity of 2011, National Road Traffic Act 93 of 1996, Regulations in terms of the National Road Traffic Act, 1996 and all the by-laws relevant to the local authority within the applicant's area of operation. 2. A valid certificate of fitness (COF) must be submitted to the Gauteng Provincial Regulatory Entity on an annual basis, that is, one year from the date of issue. 3. The vehicle that was approved for the operations shall not be altered without the approval of the Gauteng Provincial Regulatory Entity. 4. The distinguishing mark issued with the operating licence must be displayed on the vehicle at all times in the manner prescribed. 5. This service is for the conveyance of groups of passengers on pre-arranged trips including special events with a chauffer driven vehicle. 6. A "special event" means a cultural, marriage, funerals, religious, sporting (supporters or participants), recreational event, or any entertainment, conference, exhibition or show, which is to occur or be held on a specific day or a number of specific consecutive days at a predetermined venue or venues. 7. The vehicle must be marked in the prescribed manner. 8. In the case of a long distance service the holder must keep in the vehicle a complete passenger list as prescribed, namely, name of passenger, contact person, contact number and address. 9. The authority and conditions contained herein may be reviewed at any time. NOTE: THESE CONDITIONS MUST BE DISPLAYED WITHIN THE VEHICLE AT ALL TIMES. 1) AOGPGP0122365 2) ALFRED JONAS BUTHELEZI 3) 6498 EXT 3, SOSHANGUVE, TSHWANE, 0152 7204195581088 2 4) not available New OI 5) 1 x 6 (Seating) Gazette Number: NMBTSHW87 (26 Jul 2017) 6) 7.1.) Proposed List of Routes 7.1.1.) Metered taxi 7.1.1.1. Area of Operation - The conveyance: Metered taxi service. National Route code: Board route code:

Destination: To any where in the Republic of South Africa. (This must be in accordance with the application made before

the Gauteng Provincial Regulatory Entity.).

Origin: The operator is allowed to start the journey from AKASIA, WONDERPARK MALL IN TSHWANE METRO Description:

Time Tables: Not applicable

Service conditions imposed by the Gauteng Provincial Regulatory Entity:

1. This operating license is subject to all relevant provisions of the National Land Transport Act 05 of 2009, the National Land Transport Regulations of 2009, the Regulations of Gauteng Public Transport Regulatory Entity of 2011, National Road Traffic Act 93 of 1996, Regulations in terms of the National Road Traffic Act, 1996 and all the by-laws relevant to the local authorities where the operator operates.

2. A valid certificate of fitness (COF) must be submitted to the Gauteng Provincial Regulatory Entity., on an annual basis, that is, one year from the date of issue.

3. The distinguishing mark issued with the operating licence must be displayed on the vehicle at all times in the manner prescribed.

4. The operator is allowed to operate a public transport service by means of a motor vehicle which is designed, or lawfully adapted, in compliance with the National Road Traffic Act, (Act No. 93 of 1996), to carry fewer than 7 seated persons, including the driver, where that vehicle:

(a) is available for hire by hailing, by telephone or otherwise;

(b) may stand for hire at a rank as defined above; and

(c) is equipped with a sealed meter calibrated to the specific vehicle in use, in good working order, for the purpose of determining the fare payable.

5. Metered taxis may leave their defined areas of operation if:

They carry the same passengers to and from their destinations or if

the taxi returns empty.

6. The vehicle must be marked in the prescribed manner.

7. The vehicle that was approved for the operations shall not be altered without the Gauteng Provincial Regulatory Entity's approval.

8. A metered taxi may be operated at a fare not determined by the meter if the fare for the particular journey is agreed before the journey begins.

9. The authority and conditions contained herein may be reviewed at any time.

NOTE: THESE CONDITIONS MUST BE DISPLAYED WITHIN THE VEHICLE AT ALL TIMES. -

GPBRCMETAMC(1201GG1201GG00205429)The conveyance: Metered taxi service.

National Route code:

Board route code:

Destination: To any where in the Republic of South Africa. (This must be in accordance with the application made before the Gauteng Provincial Regulatory Entity.).

Origin: The operator is allowed to start the journey from AKASIA, WONDERPARK MALL IN TSHWANE METRO Description:

Time Tables: Not applicable

Service conditions imposed by the Gauteng Provincial Regulatory Entity:

1. This operating license is subject to all relevant provisions of the National Land Transport Act 05 of 2009, the National Land Transport Regulations of 2009, the Regulations of Gauteng Public Transport Regulatory Entity of 2011, National Road Traffic Act 93 of 1996, Regulations in terms of the National Road Traffic Act, 1996 and all the by-laws relevant to the local authorities where the operator operates.

2. A valid certificate of fitness (COF) must be submitted to the Gauteng Provincial Regulatory Entity., on an annual basis, that is, one year from the date of issue.

3. The distinguishing mark issued with the operating licence must be displayed on the vehicle at all times in the manner prescribed.

4. The operator is allowed to operate a public transport service by means of a motor vehicle which is designed, or lawfully adapted, in compliance with the National Road Traffic Act, (Act No. 93 of 1996), to carry fewer than 7 seated persons, including the driver, where that vehicle:

(a) is available for hire by hailing, by telephone or otherwise;

(b) may stand for hire at a rank as defined above; and

(c) is equipped with a sealed meter calibrated to the specific vehicle in use, in good working order, for the purpose of determining the fare payable.

5. Metered taxis may leave their defined areas of operation if:

They carry the same passengers to and from their destinations or if

the taxi returns empty.

6. The vehicle must be marked in the prescribed manner.

7. The vehicle that was approved for the operations shall not be altered without the Gauteng Provincial Regulatory Entity's approval.

8. A metered taxi may be operated at a fare not determined by the meter if the fare for the particular journey is agreed before the journey begins.

9. The authority and conditions contained herein may be reviewed at any time.

NOTE: THESE CONDITIONS MUST BE DISPLAYED WITHIN THE VEHICLE AT ALL TIMES.

1) AOGPGP0122365 2) ALFRED JONAS BUTHELEZI 4 7204195581088 3) 6498 EXT 3, SOSHANGUVE, TSHWANE, 0152

4) not available New OL

5) 1 x 6 (Seating)

6)

Gazette Number: NMBTSHW87 (26 Jul 2017)

7.1.) Proposed List of Routes

7.1.1.) Metered taxi

7.1.1.1. Area of Operation - The conveyance: Metered taxi service.

National Route code:

Board route code:

Destination: To any where in the Republic of South Africa. (This must be in accordance with the application made before the Gauteng Provincial Regulatory Entity.).

Origin: The operator is allowed to start the journey from AKASIA, WONDERPARK MALL IN TSHWANE METRO Description:

Time Tables: Not applicable

Service conditions imposed by the Gauteng Provincial Regulatory Entity:

1. This operating license is subject to all relevant provisions of the National Land Transport Act 05 of 2009, the National Land Transport Regulations of 2009, the Regulations of Gauteng Public Transport Regulatory Entity of 2011, National Road Traffic Act 93 of 1996, Regulations in terms of the National Road Traffic Act, 1996 and all the by-laws relevant to the local authorities where the operator operates.

2. A valid certificate of fitness (COF) must be submitted to the Gauteng Provincial Regulatory Entity., on an annual basis, that is, one year from the date of issue.

3. The distinguishing mark issued with the operating licence must be displayed on the vehicle at all times in the manner prescribed.

4. The operator is allowed to operate a public transport service by means of a motor vehicle which is designed, or lawfully adapted, in compliance with the National Road Traffic Act, (Act No. 93 of 1996), to carry fewer than 7 seated persons, including the driver, where that vehicle:

(a) is available for hire by hailing, by telephone or otherwise;

(b) may stand for hire at a rank as defined above; and

(c) is equipped with a sealed meter calibrated to the specific vehicle in use, in good working order, for the purpose of determining the fare payable.

5. Metered taxis may leave their defined areas of operation if:

They carry the same passengers to and from their destinations or if

the taxi returns empty.

6. The vehicle must be marked in the prescribed manner.

7. The vehicle that was approved for the operations shall not be altered without the Gauteng Provincial Regulatory Entity's approval.

8. A metered taxi may be operated at a fare not determined by the meter if the fare for the particular journey is agreed before the journey begins.

9. The authority and conditions contained herein may be reviewed at any time.

NOTE: THESE CONDITIONS MUST BE DISPLAYED WITHIN THE VEHICLE AT ALL TIMES. -

GPBRCMETAMC(1201GG1201GG00205429)The conveyance: Metered taxi service.

National Route code:

Board route code:

Destination: To any where in the Republic of South Africa. (This must be in accordance with the application made before the Gauteng Provincial Regulatory Entity.).

Origin: The operator is allowed to start the journey from AKASIA, WONDERPARK MALL IN TSHWANE METRO Description:

Time Tables: Not applicable

Service conditions imposed by the Gauteng Provincial Regulatory Entity:

1. This operating license is subject to all relevant provisions of the National Land Transport Act 05 of 2009, the National Land Transport Regulations of 2009, the Regulations of Gauteng Public Transport Regulatory Entity of 2011, National Road Traffic Act 93 of 1996, Regulations in terms of the National Road Traffic Act, 1996 and all the by-laws relevant to the local authorities where the operator operates.

2. A valid certificate of fitness (COF) must be submitted to the Gauteng Provincial Regulatory Entity., on an annual basis, that is, one year from the date of issue.

3. The distinguishing mark issued with the operating licence must be displayed on the vehicle at all times in the manner prescribed.

4. The operator is allowed to operate a public transport service by means of a motor vehicle which is designed, or lawfully adapted, in compliance with the National Road Traffic Act, (Act No. 93 of 1996), to carry fewer than 7 seated persons, including the driver, where that vehicle:

(a) is available for hire by hailing, by telephone or otherwise;

(b) may stand for hire at a rank as defined above; and

(c) is equipped with a sealed meter calibrated to the specific vehicle in use, in good working order, for the purpose of determining the fare payable.

5. Metered taxis may leave their defined areas of operation if:

They carry the same passengers to and from their destinations or if the taxi returns empty.

6. The vehicle must be marked in the prescribed manner.

7. The vehicle that was approved for the operations shall not be altered without the Gauteng Provincial Regulatory

Entity's approval.

8. A metered taxi may be operated at a fare not determined by the meter if the fare for the particular journey is agreed

before the journey begins. 9. The authority and conditions contained herein may be reviewed at any time. NOTE: THESE CONDITIONS MUST BE DISPLAYED WITHIN THE VEHICLE AT ALL TIMES.

1) AOGPGP0122365 2) JOHANNA GWENDOLINE KGWELE 6 6204080587084	3) 1 PINE STREET, THE ORCHARDS, PRETORIA, 0201				
4) not available New OL6)	5) 1 x 6 (Seating) Gazette Number: NMBTSHW87 (26 Jul 2017)				
7.1.) Proposed List of Routes					
7.1.1.) Metered taxi					
7.1.1.1. Area of Operation - The conveyance: Metered taxi service. National Route code:					
Board route code: Destination: To any where in the Republic of South Africa. (This must be in accordance with the application made be the Gauteng Provincial Regulatory Entity.).					
Origin: The operator is allowed to start the journey from AKASIA, WONDERPARK MALL IN TSHWANE METRO Description:					
Time Tables: Not applicable Service conditions imposed by the Gautena Provincial F	Regulatory Entity				
Service conditions imposed by the Gauteng Provincial Regulatory Entity: 1. This operating license is subject to all relevant provisions of the National Land Transport Act 05 of 2009, the National Land Transport Regulations of 2009, the Regulations of Gauteng Public Transport Regulatory Entity of 2011, National Road Traffic Act 93 of 1996, Regulations in terms of the National Road Traffic Act, 1996 and all the by-laws relevant to					
the local authorities where the operator operates.	t to the Gauteng Provincial Regulatory Entity., on an annual basis,				
that is, one year from the date of issue.	ence must be displayed on the vehicle at all times in the manner				
prescribed.					
4. The operator is allowed to operate a public transport adapted, in compliance with the National Road Traffic A including the driver, where that vehicle:	service by means of a motor vehicle which is designed, or lawfully act, (Act No. 93 of 1996), to carry fewer than 7 seated persons,				
(a) is available for hire by hailing, by telephone or other	wise;				
(b) may stand for hire at a rank as defined above; and(c) is equipped with a sealed meter calibrated to the spectrum	ecific vehicle in use, in good working order, for the purpose of				
determining the fare payable. 5. Metered taxis may leave their defined areas of opera	ation if:				
They carry the same passengers to and from their desti					
the taxi returns empty. 6. The vehicle must be marked in the prescribed manne					
The vehicle that was approved for the operations sha Entity's approval.	Il not be altered without the Gauteng Provincial Regulatory				
	ned by the meter if the fare for the particular journey is agreed				
9. The authority and conditions contained herein may be					
NOTE: THESE CONDITIONS MUST BE DISPLAYED GPBRCMETAMC(1201GG1201GG00205429)The conv					
National Route code: Board route code:					
	ca. (This must be in accordance with the application made before				
Origin: The operator is allowed to start the journey from	AKASIA, WONDERPARK MALL IN TSHWANE METRO				
Description: Time Tables: Not applicable					
	Regulatory Entity: ions of the National Land Transport Act 05 of 2009, the National ^c Gauteng Public Transport Regulatory Entity of 2011, National				
	National Road Traffic Act, 1996 and all the by-laws relevant to				
	t to the Gauteng Provincial Regulatory Entity., on an annual basis,				
The distinguishing mark issued with the operating lice prescribed.	ence must be displayed on the vehicle at all times in the manner				
	service by means of a motor vehicle which is designed, or lawfully act, (Act No. 93 of 1996), to carry fewer than 7 seated persons,				
 (a) is available for hire by hailing, by telephone or othen (b) may stand for hire at a rank as defined above; and 	wise;				
	34				

(c) is equipped with a sealed meter calibrated to the specific vehicle in use, in good working order, for the purpose of determining the fare payable.

5. Metered taxis may leave their defined areas of operation if:

They carry the same passengers to and from their destinations or if the taxi returns empty.

6. The vehicle must be marked in the prescribed manner.

7. The vehicle that was approved for the operations shall not be altered without the Gauteng Provincial Regulatory Entity's approval.

8. A metered taxi may be operated at a fare not determined by the meter if the fare for the particular journey is agreed before the journey begins.

9. The authority and conditions contained herein may be reviewed at any time.

NOTE: THESE CONDITIONS MUST BE DISPLAYED WITHIN THE VEHICLE AT ALL TIMES.

1) AOGPGP012236 8	5 2) JOHANNA GWENDOLINE KGWELE 6204080587084	3) 1 PINE STREET, THE ORCHARDS, PRETORIA, 0201
4) not available6)	New OL	5) 1 x 6 (Seating) Gazette Number: NMBTSHW87 (26 Jul 2017)
0)		
7.1.) Proposed List	of Routes	
7.1.1.) Metered tax	i	
 7.1.1.) Metered tax 7.1.1.1 Area of Op National Ri Board rout Destination the Gauter Origin: The Description Time Table Service con 1. This ope Land Trans Road Traff the local at 2. A valid 4 that is, one 3. The disti prescribed 4. The ope adapted, ir including th (a) is availa (b) may sta (c) is equip determinin 5. Metered They carry the taxi retu 6. The veh 7. The veh Entity's app 8. A metero before the 9. The auth NOTE: TH GPBRCME National Ri Board routh Destination the Gauter Origin: The Description Time Table Service con 1. This ope Land Trans Road Traff 	i eration - The conveyance: Metered taxi ser oute code: e code: : To any where in the Republic of South Af gProvincial Regulatory Entity.). e operator is allowed to start the journey from: ess: Not applicable nditions imposed by the Gauteng Provincia erating license is subject to all relevant prov sport Regulations of 2009, the Regulations ic Act 93 of 1996, Regulations in terms of the uthorities where the operator operates. certificate of fitness (COF) must be submitte eyear from the date of issue. inguishing mark issued with the operating lienee driver, where that vehicle: able for hire by hailing, by telephone or othe and for hire at a rank as defined above; and pped with a sealed meter calibrated to the s g the fare payable. d taxis may leave their defined areas of ope the same passengers to and from their des urns empty. icle must be marked in the prescribed mani- icle that was approved for the operations sl proval. ed taxi may be operated at a fare not detern journey begins. nority and conditions contained herein may IESE CONDITIONS MUST BE DISPLAYEIE ETAMC(1201GG1201GG00205429)The co- oute code: e code: h: To any where in the Republic of South Af- ig Provincial Regulatory Entity.). e operator is allowed to start the journey from: es: Not applicable notitions imposed by the Gauteng Provincia erating license is subject to all relevant prov- sport Regulations of 2009, the Regulations	rica. (This must be in accordance with the application made before in AKASIA, WONDERPARK MALL IN TSHWANE METRO Regulatory Entity: isions of the National Land Transport Act 05 of 2009, the National of Gauteng Public Transport Regulatory Entity of 2011, National ne National Road Traffic Act, 1996 and all the by-laws relevant to ed to the Gauteng Provincial Regulatory Entity., on an annual basis, cence must be displayed on the vehicle at all times in the manner it service by means of a motor vehicle which is designed, or lawfully Act, (Act No. 93 of 1996), to carry fewer than 7 seated persons, envise; becific vehicle in use, in good working order, for the purpose of ration if: titnations or if her. hall not be altered without the Gauteng Provincial Regulatory nined by the meter if the fare for the particular journey is agreed be reviewed at any time. D WITHIN THE VEHICLE AT ALL TIMES hveyance: Metered taxi service.

2. A valid certificate of fitness (COF) must be submitted to the Gauteng Provincial Regulatory Entity., on an annual basis, that is, one year from the date of issue.

3. The distinguishing mark issued with the operating licence must be displayed on the vehicle at all times in the manner prescribed.

4. The operator is allowed to operate a public transport service by means of a motor vehicle which is designed, or lawfully adapted, in compliance with the National Road Traffic Act, (Act No. 93 of 1996), to carry fewer than 7 seated persons, including the driver, where that vehicle:

(a) is available for hire by hailing, by telephone or otherwise;

(b) may stand for hire at a rank as defined above; and

(c) is equipped with a sealed meter calibrated to the specific vehicle in use, in good working order, for the purpose of determining the fare payable.

5. Metered taxis may leave their defined areas of operation if:

They carry the same passengers to and from their destinations or if

the taxi returns empty.

6. The vehicle must be marked in the prescribed manner.

7. The vehicle that was approved for the operations shall not be altered without the Gauteng Provincial Regulatory Entity's approval.

8. A metered taxi may be operated at a fare not determined by the meter if the fare for the particular journey is agreed before the journey begins.

9. The authority and conditions contained herein may be reviewed at any time.

NOTE: THESE CONDITIONS MUST BE DISPLAYED WITHIN THE VEHICLE AT ALL TIMES.

1) AOGPGP012236	6 2) JOHANNA GWENDOLINE KGWELE	3) 1 PINE STREE	T, THE ORCHARDS, PRETORIA, 0201
0	6204080587084		
not available	New OL	5) 1 x 6 (Seating)	
6)		Gazette Number:	NMBTSHW87 (26 Jul 2017)

7.1.) Proposed List of Routes

7.1.1.) Metered taxi

7.1.1.1. Area of Operation - The conveyance: Metered taxi service.

National Route code: Board route code:

Destination: To any where in the Republic of South Africa. (This must be in accordance with the application made before the Gauteng Provincial Regulatory Entity.).

Origin: The operator is allowed to start the journey from AKASIA, WONDERPARK MALL IN TSHWANE METRO Description:

Time Tables: Not applicable

Service conditions imposed by the Gauteng Provincial Regulatory Entity:

1. This operating license is subject to all relevant provisions of the National Land Transport Act 05 of 2009, the National Land Transport Regulations of 2009, the Regulations of Gauteng Public Transport Regulatory Entity of 2011, National Road Traffic Act 93 of 1996, Regulations in terms of the National Road Traffic Act, 1996 and all the by-laws relevant to the local authorities where the operator operates.

2. A valid certificate of fitness (COF) must be submitted to the Gauteng Provincial Regulatory Entity., on an annual basis, that is, one year from the date of issue.

3. The distinguishing mark issued with the operating licence must be displayed on the vehicle at all times in the manner prescribed.

4. The operator is allowed to operate a public transport service by means of a motor vehicle which is designed, or lawfully adapted, in compliance with the National Road Traffic Act, (Act No. 93 of 1996), to carry fewer than 7 seated persons, including the driver, where that vehicle:

(a) is available for hire by hailing, by telephone or otherwise;

(b) may stand for hire at a rank as defined above; and

(c) is equipped with a sealed meter calibrated to the specific vehicle in use, in good working order, for the purpose of determining the fare payable.

5. Metered taxis may leave their defined areas of operation if:

They carry the same passengers to and from their destinations or if

the taxi returns empty.

6. The vehicle must be marked in the prescribed manner.

7. The vehicle that was approved for the operations shall not be altered without the Gauteng Provincial Regulatory Entity's approval.

8. A metered taxi may be operated at a fare not determined by the meter if the fare for the particular journey is agreed before the journey begins.

9. The authority and conditions contained herein may be reviewed at any time.

NOTE: THESE CONDITIONS MUST BE DISPLAYED WITHIN THE VEHICLE AT ALL TIMES. -

GPBRCMETAMC(1201GG1201GG00205429)The conveyance: Metered taxi service.

National Route code:

Board route code:

Destination: To any where in the Republic of South Africa. (This must be in accordance with the application made before

the Gauteng Provincial Regulatory Entity.).

Origin: The operator is allowed to start the journey from AKASIA, WONDERPARK MALL IN TSHWANE METRO Description:

Time Tables: Not applicable

Service conditions imposed by the Gauteng Provincial Regulatory Entity:

1. This operating license is subject to all relevant provisions of the National Land Transport Act 05 of 2009, the National Land Transport Regulations of 2009, the Regulations of Gauteng Public Transport Regulatory Entity of 2011, National Road Traffic Act 93 of 1996, Regulations in terms of the National Road Traffic Act, 1996 and all the by-laws relevant to the local authorities where the operator operates.

2. A valid certificate of fitness (COF) must be submitted to the Gauteng Provincial Regulatory Entity., on an annual basis, that is, one year from the date of issue.

3. The distinguishing mark issued with the operating licence must be displayed on the vehicle at all times in the manner prescribed.

4. The operator is allowed to operate a public transport service by means of a motor vehicle which is designed, or lawfully adapted, in compliance with the National Road Traffic Act, (Act No. 93 of 1996), to carry fewer than 7 seated persons, including the driver, where that vehicle:

(a) is available for hire by hailing, by telephone or otherwise;

(b) may stand for hire at a rank as defined above; and

(c) is equipped with a sealed meter calibrated to the specific vehicle in use, in good working order, for the purpose of determining the fare payable.

5. Metered taxis may leave their defined areas of operation if:

They carry the same passengers to and from their destinations or if

the taxi returns empty.

6. The vehicle must be marked in the prescribed manner.

7. The vehicle that was approved for the operations shall not be altered without the Gauteng Provincial Regulatory Entity's approval.

8. A metered taxi may be operated at a fare not determined by the meter if the fare for the particular journey is agreed before the journey begins.

9. The authority and conditions contained herein may be reviewed at any time.

NOTE: THESE CONDITIONS MUST BE DISPLAYED WITHIN THE VEHICLE AT ALL TIMES.

1) AOGPGP0122366 2) JOHANNA GWENDOLINE KGWELE 3) 1 PINE STREET, THE ORCHARDS, PRETORIA, 0201 2 6204080587084 4) not available New OL 5) 1 x 6 (Seating)

Gazette Number: NMBTSHW87 (26 Jul 2017)

7.1.) Proposed List of Routes

7.1.1.) Metered taxi

6)

7.1.1.1. Area of Operation - The conveyance: Metered taxi service.

National Route code: Board route code:

Destination: To any where in the Republic of South Africa. (This must be in accordance with the application made before the Gauteng Provincial Regulatory Entity.).

Origin: The operator is allowed to start the journey from AKASIA, WONDERPARK MALL IN TSHWANE METRO Description:

Time Tables: Not applicable

Service conditions imposed by the Gauteng Provincial Regulatory Entity:

1. This operating license is subject to all relevant provisions of the National Land Transport Act 05 of 2009, the National Land Transport Regulations of 2009, the Regulations of Gauteng Public Transport Regulatory Entity of 2011, National Road Traffic Act 93 of 1996, Regulations in terms of the National Road Traffic Act, 1996 and all the by-laws relevant to the local authorities where the operator operates.

2. A valid certificate of fitness (COF) must be submitted to the Gauteng Provincial Regulatory Entity., on an annual basis, that is, one year from the date of issue.

3. The distinguishing mark issued with the operating licence must be displayed on the vehicle at all times in the manner prescribed.

4. The operator is allowed to operate a public transport service by means of a motor vehicle which is designed, or lawfully adapted, in compliance with the National Road Traffic Act, (Act No. 93 of 1996), to carry fewer than 7 seated persons, including the driver, where that vehicle:

(a) is available for hire by hailing, by telephone or otherwise;

(b) may stand for hire at a rank as defined above; and

(c) is equipped with a sealed meter calibrated to the specific vehicle in use, in good working order, for the purpose of determining the fare payable.

5. Metered taxis may leave their defined areas of operation if:

They carry the same passengers to and from their destinations or if

the taxi returns empty.

6. The vehicle must be marked in the prescribed manner.

7. The vehicle that was approved for the operations shall not be altered without the Gauteng Provincial Regulatory

Entity's approval.

8. A metered taxi may be operated at a fare not determined by the meter if the fare for the particular journey is agreed before the journey begins.

9. The authority and conditions contained herein may be reviewed at any time.

NOTE: THESE CONDITIONS MUST BE DISPLAYED WITHIN THE VEHICLE AT ALL TIMES. -

GPBRCMETAMC(1201GG1201GG00205429)The conveyance: Metered taxi service.

National Route code:

Board route code:

Destination: To any where in the Republic of South Africa. (This must be in accordance with the application made before the Gauteng Provincial Regulatory Entity.).

Origin: The operator is allowed to start the journey from AKASIA, WONDERPARK MALL IN TSHWANE METRO Description:

Time Tables: Not applicable

Service conditions imposed by the Gauteng Provincial Regulatory Entity:

1. This operating license is subject to all relevant provisions of the National Land Transport Act 05 of 2009, the National Land Transport Regulations of 2009, the Regulations of Gauteng Public Transport Regulatory Entity of 2011, National Road Traffic Act 93 of 1996, Regulations in terms of the National Road Traffic Act, 1996 and all the by-laws relevant to the local authorities where the operator operates.

2. A valid certificate of fitness (COF) must be submitted to the Gauteng Provincial Regulatory Entity., on an annual basis, that is, one year from the date of issue.

3. The distinguishing mark issued with the operating licence must be displayed on the vehicle at all times in the manner prescribed.

4. The operator is allowed to operate a public transport service by means of a motor vehicle which is designed, or lawfully adapted, in compliance with the National Road Traffic Act, (Act No. 93 of 1996), to carry fewer than 7 seated persons, including the driver, where that vehicle:

(a) is available for hire by hailing, by telephone or otherwise;

(b) may stand for hire at a rank as defined above; and

(c) is equipped with a sealed meter calibrated to the specific vehicle in use, in good working order, for the purpose of determining the fare payable.

5. Metered taxis may leave their defined areas of operation if:

They carry the same passengers to and from their destinations or if

the taxi returns empty.

6. The vehicle must be marked in the prescribed manner.

7. The vehicle that was approved for the operations shall not be altered without the Gauteng Provincial Regulatory Entity's approval.

8. A metered taxi may be operated at a fare not determined by the meter if the fare for the particular journey is agreed before the journey begins.

9. The authority and conditions contained herein may be reviewed at any time.

NOTE: THESE CONDITIONS MUST BE DISPLAYED WITHIN THE VEHICLE AT ALL TIMES.

1) AOGPGP0122366 2) ISAAC MOTHOBI 6211125886082

New OL

3) 10 HIBISCUS AVENUE, CHANTELLE EXT 4, TSHWANE, 0200
5) 1 x 6 (Seating)
Gazette Number: NMBTSHW87 (26 Jul 2017)

7.1.) Proposed List of Routes

7.1.1.) Metered taxi

4) not available

6)

7.1.1.1. Area of Operation - The conveyance: Metered taxi service.

National Route code:

Board route code:

Destination: To any where in the Republic of South Africa. (This must be in accordance with the application made before the Gauteng Provincial Regulatory Entity.).

Origin: The operator is allowed to start the journey from AKASIA, WONDERPARK MALL IN TSHWANE METRO Description:

Time Tables: Not applicable

Service conditions imposed by the Gauteng Provincial Regulatory Entity:

1. This operating license is subject to all relevant provisions of the National Land Transport Act 05 of 2009, the National Land Transport Regulations of 2009, the Regulations of Gauteng Public Transport Regulatory Entity of 2011, National Road Traffic Act 93 of 1996, Regulations in terms of the National Road Traffic Act, 1996 and all the by-laws relevant to the local authorities where the operator operates.

2. A valid certificate of fitness (COF) must be submitted to the Gauteng Provincial Regulatory Entity., on an annual basis, that is, one year from the date of issue.

3. The distinguishing mark issued with the operating licence must be displayed on the vehicle at all times in the manner prescribed.

4. The operator is allowed to operate a public transport service by means of a motor vehicle which is designed, or lawfully adapted, in compliance with the National Road Traffic Act, (Act No. 93 of 1996), to carry fewer than 7 seated persons, including the driver, where that vehicle:

(a) is available for hire by hailing, by telephone or otherwise;

(b) may stand for hire at a rank as defined above; and

(c) is equipped with a sealed meter calibrated to the specific vehicle in use, in good working order, for the purpose of determining the fare payable.

5. Metered taxis may leave their defined areas of operation if:

They carry the same passengers to and from their destinations or if

the taxi returns empty.

6. The vehicle must be marked in the prescribed manner.

7. The vehicle that was approved for the operations shall not be altered without the Gauteng Provincial Regulatory Entity's approval.

8. A metered taxi may be operated at a fare not determined by the meter if the fare for the particular journey is agreed before the journey begins.

9. The authority and conditions contained herein may be reviewed at any time.

NOTE: THESÉ CONDITIONS MUST BE DISPLAYED WITHIN THE VEHICLE AT ALL TIMES. -

GPBRCMETAMC(1201GG1201GG00205429)The conveyance: Metered taxi service.

National Route code:

Board route code:

Destination: To any where in the Republic of South Africa. (This must be in accordance with the application made before the Gauteng Provincial Regulatory Entity.).

Origin: The operator is allowed to start the journey from AKASIA, WONDERPARK MALL IN TSHWANE METRO Description:

Time Tables: Not applicable

Service conditions imposed by the Gauteng Provincial Regulatory Entity:

1. This operating license is subject to all relevant provisions of the National Land Transport Act 05 of 2009, the National Land Transport Regulations of 2009, the Regulations of Gauteng Public Transport Regulatory Entity of 2011, National Road Traffic Act 93 of 1996, Regulations in terms of the National Road Traffic Act, 1996 and all the by-laws relevant to the local authorities where the operator operates.

2. A valid certificate of fitness (COF) must be submitted to the Gauteng Provincial Regulatory Entity., on an annual basis, that is, one year from the date of issue.

3. The distinguishing mark issued with the operating licence must be displayed on the vehicle at all times in the manner prescribed.

4. The operator is allowed to operate a public transport service by means of a motor vehicle which is designed, or lawfully adapted, in compliance with the National Road Traffic Act, (Act No. 93 of 1996), to carry fewer than 7 seated persons, including the driver, where that vehicle:

(a) is available for hire by hailing, by telephone or otherwise;

(b) may stand for hire at a rank as defined above; and

(c) is equipped with a sealed meter calibrated to the specific vehicle in use, in good working order, for the purpose of determining the fare payable.

5. Metered taxis may leave their defined areas of operation if:

They carry the same passengers to and from their destinations or if

the taxi returns empty.

6. The vehicle must be marked in the prescribed manner.

7. The vehicle that was approved for the operations shall not be altered without the Gauteng Provincial Regulatory Entity's approval.

8. A metered taxi may be operated at a fare not determined by the meter if the fare for the particular journey is agreed before the journey begins.

9. The authority and conditions contained herein may be reviewed at any time.

NOTE: THESE CONDITIONS MUST BE DISPLAYED WITHIN THE VEHICLE AT ALL TIMES.

 1) AOGPGP0122366 2) ISAAC MOTHOBI 6211125886082 5	 10 HIBISCUS AVENUE, CHANTELLE EXT 4, TSHWANE, 0200
4) not available New OL	5) 1 x 6 (Seating)
6)	Gazette Number: NMBTSHW87 (26 Jul 2017)
7.1.) Proposed List of Routes	
7.1.1.) Metered taxi	
7.1.1.1. Area of Operation - The conveyance: Metered taxi serve National Route code:	vice.

Board route code:

Destination: To any where in the Republic of South Africa. (This must be in accordance with the application made before the Gauteng Provincial Regulatory Entity.).

Origin: The operator is allowed to start the journey from AKASIA, WONDERPARK MALL IN TSHWANE METRO Description:

Time Tables: Not applicable

Service conditions imposed by the Gauteng Provincial Regulatory Entity:

1. This operating license is subject to all relevant provisions of the National Land Transport Act 05 of 2009, the National Land Transport Regulations of 2009, the Regulations of Gauteng Public Transport Regulatory Entity of 2011, National

Road Traffic Act 93 of 1996, Regulations in terms of the National Road Traffic Act, 1996 and all the by-laws relevant to the local authorities where the operator operates.

2. A valid certificate of fitness (COF) must be submitted to the Gauteng Provincial Regulatory Entity., on an annual basis, that is, one year from the date of issue.

3. The distinguishing mark issued with the operating licence must be displayed on the vehicle at all times in the manner prescribed.

4. The operator is allowed to operate a public transport service by means of a motor vehicle which is designed, or lawfully adapted, in compliance with the National Road Traffic Act, (Act No. 93 of 1996), to carry fewer than 7 seated persons, including the driver, where that vehicle:

(a) is available for hire by hailing, by telephone or otherwise;

(b) may stand for hire at a rank as defined above; and

(c) is equipped with a sealed meter calibrated to the specific vehicle in use, in good working order, for the purpose of determining the fare payable.

5. Metered taxis may leave their defined areas of operation if:

They carry the same passengers to and from their destinations or if

the taxi returns empty.

6. The vehicle must be marked in the prescribed manner.

7. The vehicle that was approved for the operations shall not be altered without the Gauteng Provincial Regulatory Entity's approval.

8. A metered taxi may be operated at a fare not determined by the meter if the fare for the particular journey is agreed before the journey begins.

9. The authority and conditions contained herein may be reviewed at any time.

NOTE: THESE CONDITIONS MUST BE DISPLAYED WITHIN THE VEHICLE AT ALL TIMES. -

GPBRCMETAMC(1201GG1201GG00205429)The conveyance: Metered taxi service.

National Route code:

Board route code:

Destination: To any where in the Republic of South Africa. (This must be in accordance with the application made before the Gauteng Provincial Regulatory Entity.).

Origin: The operator is allowed to start the journey from AKASIA, WONDERPARK MALL IN TSHWANE METRO Description:

Time Tables: Not applicable

Service conditions imposed by the Gauteng Provincial Regulatory Entity:

1. This operating license is subject to all relevant provisions of the National Land Transport Act 05 of 2009, the National Land Transport Regulations of 2009, the Regulations of Gauteng Public Transport Regulatory Entity of 2011, National Road Traffic Act 93 of 1996, Regulations in terms of the National Road Traffic Act, 1996 and all the by-laws relevant to the local authorities where the operator operates.

2. A valid certificate of fitness (COF) must be submitted to the Gauteng Provincial Regulatory Entity., on an annual basis, that is, one year from the date of issue.

3. The distinguishing mark issued with the operating licence must be displayed on the vehicle at all times in the manner prescribed.

4. The operator is allowed to operate a public transport service by means of a motor vehicle which is designed, or lawfully adapted, in compliance with the National Road Traffic Act, (Act No. 93 of 1996), to carry fewer than 7 seated persons, including the driver, where that vehicle:

(a) is available for hire by hailing, by telephone or otherwise;

(b) may stand for hire at a rank as defined above; and

(c) is equipped with a sealed meter calibrated to the specific vehicle in use, in good working order, for the purpose of determining the fare payable.

5. Metered taxis may leave their defined areas of operation if:

They carry the same passengers to and from their destinations or if

the taxi returns empty.

6. The vehicle must be marked in the prescribed manner.

7. The vehicle that was approved for the operations shall not be altered without the Gauteng Provincial Regulatory Entity's approval.

8. A metered taxi may be operated at a fare not determined by the meter if the fare for the particular journey is agreed before the journey begins.

5) 1 x 6 (Seating)

10 WILLEM BOTHA STREET, THE ORCHADS EXT

Gazette Number: NMBTSHW87 (26 Jul 2017)

9. The authority and conditions contained herein may be reviewed at any time.

NOTE: THESÉ CONDITIONS MUST BE DISPLAYED WITHIN THE VEHICLE AT ALL TIMES.

 AOGPGP0122366 2) JOHANNA MOHUBE MOLAPO	3) 10 WILLEM BOTHA ST
8	7411030294088	24, PRETORIA, 0182

4١	not available	New OL
4)	not available	New OL

6)

7.1.) Proposed List of Routes

7.1.1.) Metered taxi

7.1.1.1. Area of Operation - The conveyance: Metered taxi service. National Route code: Board route code:

Destination: To any where in the Republic of South Africa. (This must be in accordance with the application made before the Gauteng Provincial Regulatory Entity.).

Origin: The operator is allowed to start the journey from AKASIA, WONDERPARK MALL IN TSHWANE METRO Description:

Time Tables: Not applicable

Service conditions imposed by the Gauteng Provincial Regulatory Entity:

1. This operating license is subject to all relevant provisions of the National Land Transport Act 05 of 2009, the National Land Transport Regulations of 2009, the Regulations of Gauteng Public Transport Regulatory Entity of 2011, National Road Traffic Act 93 of 1996, Regulations in terms of the National Road Traffic Act, 1996 and all the by-laws relevant to the local authorities where the operator operates.

2. A valid certificate of fitness (COF) must be submitted to the Gauteng Provincial Regulatory Entity., on an annual basis, that is, one year from the date of issue.

3. The distinguishing mark issued with the operating licence must be displayed on the vehicle at all times in the manner prescribed.

4. The operator is allowed to operate a public transport service by means of a motor vehicle which is designed, or lawfully adapted, in compliance with the National Road Traffic Act, (Act No. 93 of 1996), to carry fewer than 7 seated persons, including the driver, where that vehicle:

(a) is available for hire by hailing, by telephone or otherwise;

(b) may stand for hire at a rank as defined above; and

(c) is equipped with a sealed meter calibrated to the specific vehicle in use, in good working order, for the purpose of determining the fare payable.

5. Metered taxis may leave their defined areas of operation if:

They carry the same passengers to and from their destinations or if

the taxi returns empty.

6. The vehicle must be marked in the prescribed manner.

7. The vehicle that was approved for the operations shall not be altered without the Gauteng Provincial Regulatory Entity's approval.

8. A metered taxi may be operated at a fare not determined by the meter if the fare for the particular journey is agreed before the journey begins.

9. The authority and conditions contained herein may be reviewed at any time.

NOTE: THESE CONDITIONS MUST BE DISPLAYED WITHIN THE VEHICLE AT ALL TIMES. -

GPBRCMETAMC(1201GG1201GG00205429)The conveyance: Metered taxi service.

National Route code:

Board route code:

Destination: To any where in the Republic of South Africa. (This must be in accordance with the application made before the Gauteng Provincial Regulatory Entity.).

Origin: The operator is allowed to start the journey from AKASIA, WONDERPARK MALL IN TSHWANE METRO Description:

Time Tables: Not applicable

Service conditions imposed by the Gauteng Provincial Regulatory Entity:

1. This operating license is subject to all relevant provisions of the National Land Transport Act 05 of 2009, the National Land Transport Regulations of 2009, the Regulations of Gauteng Public Transport Regulatory Entity of 2011, National Road Traffic Act 93 of 1996, Regulations in terms of the National Road Traffic Act, 1996 and all the by-laws relevant to the local authorities where the operator operates.

2. A valid certificate of fitness (COF) must be submitted to the Gauteng Provincial Regulatory Entity., on an annual basis, that is, one year from the date of issue.

3. The distinguishing mark issued with the operating licence must be displayed on the vehicle at all times in the manner prescribed.

4. The operator is allowed to operate a public transport service by means of a motor vehicle which is designed, or lawfully adapted, in compliance with the National Road Traffic Act, (Act No. 93 of 1996), to carry fewer than 7 seated persons, including the driver, where that vehicle:

(a) is available for hire by hailing, by telephone or otherwise;

(b) may stand for hire at a rank as defined above; and

(c) is equipped with a sealed meter calibrated to the specific vehicle in use, in good working order, for the purpose of determining the fare payable.

5. Metered taxis may leave their defined areas of operation if:

They carry the same passengers to and from their destinations or if

the taxi returns empty.

6. The vehicle must be marked in the prescribed manner.

7. The vehicle that was approved for the operations shall not be altered without the Gauteng Provincial Regulatory Entity's approval.

8. A metered taxi may be operated at a fare not determined by the meter if the fare for the particular journey is agreed before the journey begins.

9. The authority and conditions contained herein may be reviewed at any time.

NOTE: THESE CONDITIONS MUST BE DISPLAYED WITHIN THE VEHICLE AT ALL TIMES.

1) AOGPGP0122367 2) JACOB REUBEN SETSHEDI

3) 36 HOFFMAN ROAD, THE ORCHARDS EXT 13,

5204205726089

4) not available New OL

6)

1

7.1.) Proposed List of Routes

7.1.1.) Metered taxi

7.1.1.1. Area of Operation - The conveyance: Metered taxi service.

National Route code:

Board route code:

Destination: To any where in the Republic of South Africa. (This must be in accordance with the application made before the Gauteng Provincial Regulatory Entity.).

TSHWANE, 0201

Gazette Number: NMBTSHW87 (26 Jul 2017)

5) 1 x 6 (Seating)

Origin: The operator is allowed to start the journey from AKASIA, WONDERPARK MALL IN TSHWANE METRO Description:

Time Tables: Not applicable

Service conditions imposed by the Gauteng Provincial Regulatory Entity:

1. This operating license is subject to all relevant provisions of the National Land Transport Act 05 of 2009, the National Land Transport Regulations of 2009, the Regulations of Gauteng Public Transport Regulatory Entity of 2011, National Road Traffic Act 93 of 1996, Regulations in terms of the National Road Traffic Act, 1996 and all the by-laws relevant to the local authorities where the operator operates.

2. A valid certificate of fitness (COF) must be submitted to the Gauteng Provincial Regulatory Entity., on an annual basis, that is, one year from the date of issue.

3. The distinguishing mark issued with the operating licence must be displayed on the vehicle at all times in the manner prescribed.

4. The operator is allowed to operate a public transport service by means of a motor vehicle which is designed, or lawfully adapted, in compliance with the National Road Traffic Act, (Act No. 93 of 1996), to carry fewer than 7 seated persons, including the driver, where that vehicle:

(a) is available for hire by hailing, by telephone or otherwise;

(b) may stand for hire at a rank as defined above; and

(c) is equipped with a sealed meter calibrated to the specific vehicle in use, in good working order, for the purpose of determining the fare payable.

5. Metered taxis may leave their defined areas of operation if:

They carry the same passengers to and from their destinations or if

the taxi returns empty.

6. The vehicle must be marked in the prescribed manner.

7. The vehicle that was approved for the operations shall not be altered without the Gauteng Provincial Regulatory Entity's approval.

8. A metered taxi may be operated at a fare not determined by the meter if the fare for the particular journey is agreed before the journey begins.

9. The authority and conditions contained herein may be reviewed at any time.

NOTE: THESE CONDITIONS MUST BE DISPLAYED WITHIN THE VEHICLE AT ALL TIMES. -

GPBRCMETAMC(1201GG1201GG00205429)The conveyance: Metered taxi service.

National Route code:

Board route code:

Destination: To any where in the Republic of South Africa. (This must be in accordance with the application made before the Gauteng Provincial Regulatory Entity.).

Origin: The operator is allowed to start the journey from AKASIA, WONDERPARK MALL IN TSHWANE METRO Description:

Time Tables: Not applicable

Service conditions imposed by the Gauteng Provincial Regulatory Entity:

1. This operating license is subject to all relevant provisions of the National Land Transport Act 05 of 2009, the National Land Transport Regulations of 2009, the Regulations of Gauteng Public Transport Regulatory Entity of 2011, National Road Traffic Act 93 of 1996, Regulations in terms of the National Road Traffic Act, 1996 and all the by-laws relevant to the local authorities where the operator operates.

2. A valid certificate of fitness (COF) must be submitted to the Gauteng Provincial Regulatory Entity., on an annual basis, that is, one year from the date of issue.

3. The distinguishing mark issued with the operating licence must be displayed on the vehicle at all times in the manner prescribed.

4. The operator is allowed to operate a public transport service by means of a motor vehicle which is designed, or lawfully adapted, in compliance with the National Road Traffic Act, (Act No. 93 of 1996), to carry fewer than 7 seated persons, including the driver, where that vehicle:

(a) is available for hire by hailing, by telephone or otherwise;

(b) may stand for hire at a rank as defined above; and

(c) is equipped with a sealed meter calibrated to the specific vehicle in use, in good working order, for the purpose of determining the fare payable.

5. Metered taxis may leave their defined areas of operation if:

They carry the same passengers to and from their destinations or if

the taxi returns empty.

6. The vehicle must be marked in the prescribed manner.

7. The vehicle that was approved for the operations shall not be altered without the Gauteng Provincial Regulatory

Entity's approval.

8. A metered taxi may be operated at a fare not determined by the meter if the fare for the particular journey is agreed before the journey begins.

9. The authority and conditions contained herein may be reviewed at any time. NOTE: THESE CONDITIONS MUST BE DISPLAYED WITHIN THE VEHICLE AT ALL TIMES.

1) AOGPGP012236 4	7 2) LOYISO LLOYD NGXITHO 7811215353080	3) 56 PEARCY EA PRETORIA WE	AGLE STREET, PHILIP NEL PARK, ST, 0184
not available	New OL	5) 1 x 4 (Seating)	
6)		Gazette Number:	NMBTSHW87 (26 Jul 2017)
7.1.) Proposed List of 7.1.1.) Metered taxi			
NATIONAL BOARD RC DESTINATI ORIGIN: Th Metropolitar DESCRIPT available foi within the B TIME TABL SERVICE C 1. This Ope National La National Ro Relevant Tc 2. Valid Cer Basis, That 3. The Distii Manner Pre 4. The Opei Lawfully Ad Seated Pers (A) Is Availa (B) May Sta (C) Is Equip Purpose Of 5. Metered Destinations 6. The Vehi 7. The Vehi Entity's App A Metered Agreed Befo THE AUTHO NOTE: THI GPBRCME NATIONAL BOARD RC DESTINATI ORIGIN: Th Metropolitar DESCRIPT available foo within the B TIME TABL SERVICE C 1. This Ope National La National Ro Relevant Tc 2. Valid Cer Basis, That	n Municipality. ION: Conveyance of Metered Taxi passenger r hire by hailing, by telephone or by any other oundaries of the Republic of South Africa. ES: Not Applicable CONDITIONS IMPOSED BY THE GAUTENC rating License Is Subject To All Relevant Pro- nd Transport Regulations Of 2009, The Reg- ad Traffic Act 93 Of 1996, Regulations In Te- to The Local Authorities Where The Operator tificate Of Fitness (Cof) Must Be Submitted Is, One Year from the Date of Issue. nguishing Mark Issued With The Operating Li- scribed. rator Is Allowed To Operate A Public Transp apted, In Compliance With The National Ro- sons, Including The Driver, Where That Vehi- able For Hire By Hailing, By Telephone Or O and For Hire At A Rank As Defined Above; A oped With A Sealed Meter Calibrated To The Determining The Fare Payable. Taxis May Leave Their Defined Areas of Op- s or If The Taxi Returns Empty. cle Must Be Marked In The Prescribed Manr cle That Was Approved for the Operations S roval. Taxi May Be Operated At A Fare Not Determ ore The Journey Begins. ORITY AND CONDITIONS CONTAINED HE ESE CONDITIONS MUST BE DISPLAYED VI TNGXITHO(1205UE12059J10254530)THE I ROUTE CODE: DUTE CODE: GPBRCMETNGXITHO ION: To Any Where in the Republic Of South the Operator is allowed to start the journey from n Municipality. ION: Conveyance of Metered Taxi passenger r hire by hailing, by telephone or by any other oundaries of the Republic of South Africa. ES: Not Applicable CONDITIONS IMPOSED BY THE GAUTENC rating License Is Subject To All Relevant Pro- nd Transport Regulations Of 2009, The Reg- and Traffic Act 93 Of 1996, Regulations In Te- or The Local Authorities Where The Operator tificate Of Fitness (Cof) Must Be Submitted Is, One Year from the Date of Issue. nguishing Mark Issued With The Operating License Is Subject To All Relevant Pro- nd Transport Regulations Of 2009, The Reg- and Traffic Act 93 Of 1996, Regulations In Te- or The Local Authorities Where The Operator tificate Of Fitness (Cof) Must Be Su	a Africa. Im 56 sytze wierda a ers may stand for him- er communication the B PROVINCIAL REG- positions Of The National Operates. To The Gauteng Pro- Licence Must Be Dis- ort Service By Mean ad Traffic Act, (Act No- cle: therwise; nd Specific Vehicle In- eration If: They Carr her. Specific Vehicle In- ers May BE REV WITHIN THE VEHIC CONVEYANCE: ME Africa. Im 56 sytze wierda a ers may stand for him- er communication the B PROVINCIAL REG positions Of Gauteng Indianos Of Gauteng Indianos Of Gauteng Provisions Of The National Operates. To The Gauteng Pro-	e Tshwane Metropolitan Area to anywhere GULATORY ENTITY: onal Land Transport Regulatory Entity Of 2011, I Road Traffic Act, 1996 And All The By-Laws avincial Regulatory Entity. On An Annual played On The Vehicle At All Times In The us Of A Motor Vehicle Which Is Designed, Or to. 93 Of 1996), To Carry Fewer Than 7 Use, In Good Working Order, For The y the Same Passengers To and From Their without the Gauteng Provincial Regulatory If The Fare For The Particular Journey Is VIEWED AT ANY TIME. ELE AT ALL TIMES TERED TAXI SERVICE. Avenue, PHILIP NEL PARK within TSHWANE e at a holding area as defined above and is a Tshwane Metropolitan Area to anywhere GULATORY ENTITY: onal Land Transport Act 05 Of 2009, The Public Transport Regulatory Entity Of 2011, I Road Traffic Act, 1996 And All The By-Laws avincial Regulatory Entity. On An Annual

4. The Operator Is Allowed To Operate A Public Transport Service By Means Of A Motor Vehicle Which Is Designed, Or Lawfully Adapted, In Compliance With The National Road Traffic Act, (Act No. 93 Of 1996), To Carry Fewer Than 7 Seated Persons, Including The Driver, Where That Vehicle:

(A) Is Available For Hire By Hailing, By Telephone Or Otherwise;

(B) May Stand For Hire At A Rank As Defined Above; And

(C) Is Equipped With A Sealed Meter Calibrated To The Specific Vehicle In Use, In Good Working Order, For The Purpose Of Determining The Fare Payable.

5. Metered Taxis May Leave Their Defined Areas of Operation If: They Carry the Same Passengers To and From Their Destinations or If The Taxi Returns Empty.

6. The Vehicle Must Be Marked In The Prescribed Manner.

7. The Vehicle That Was Approved for the Operations Shall Not Be Altered without the Gauteng Provincial Regulatory Entity's Approval.

A Metered Taxi May Be Operated At A Fare Not Determined By The Meter If The Fare For The Particular Journey Is Agreed Before The Journey Begins.

THE AUTHORITY AND CONDITIONS CONTAINED HEREIN MAY BE REVIEWED AT ANY TIME. NOTE: THESE CONDITIONS MUST BE DISPLAYED WITHIN THE VEHICLE AT ALL TIMES.

1) AOGPGP012236	67 2) SEPEKE SAMUEL MATHABE	3) STAND 161, 6681 AMAZONDE STREET,
9	7307235834084	SOSHANGUVE, 0152
not available	New OL	5) 1 x 6 (Seating)
6)		Gazette Number: NMBTSHW87 (26 Jul 2017)

)

7.1.) Proposed List of Routes

7.1.1.) Metered taxi

7.1.1.1. Area of Operation - The conveyance: Metered taxi service.

National Route code: Board route code:

Destination: To any where in the Republic of South Africa. (This must be in accordance with the application made before the Gauteng Provincial Regulatory Entity.).

Origin: The operator is allowed to start the journey from AKASIA, WONDERPARK MALL IN TSHWANE METRO Description:

Time Tables: Not applicable

Service conditions imposed by the Gauteng Provincial Regulatory Entity:

1. This operating license is subject to all relevant provisions of the National Land Transport Act 05 of 2009, the National Land Transport Regulations of 2009, the Regulations of Gauteng Public Transport Regulatory Entity of 2011, National Road Traffic Act 93 of 1996, Regulations in terms of the National Road Traffic Act, 1996 and all the by-laws relevant to the local authorities where the operator operates.

2. A valid certificate of fitness (COF) must be submitted to the Gauteng Provincial Regulatory Entity., on an annual basis, that is, one year from the date of issue.

3. The distinguishing mark issued with the operating licence must be displayed on the vehicle at all times in the manner prescribed.

4. The operator is allowed to operate a public transport service by means of a motor vehicle which is designed, or lawfully adapted, in compliance with the National Road Traffic Act, (Act No. 93 of 1996), to carry fewer than 7 seated persons, including the driver, where that vehicle:

(a) is available for hire by hailing, by telephone or otherwise;

(b) may stand for hire at a rank as defined above; and

(c) is equipped with a sealed meter calibrated to the specific vehicle in use, in good working order, for the purpose of determining the fare payable.

5. Metered taxis may leave their defined areas of operation if:

They carry the same passengers to and from their destinations or if

the taxi returns empty.

6. The vehicle must be marked in the prescribed manner.

7. The vehicle that was approved for the operations shall not be altered without the Gauteng Provincial Regulatory Entity's approval.

8. A metered taxi may be operated at a fare not determined by the meter if the fare for the particular journey is agreed before the journey begins.

9. The authority and conditions contained herein may be reviewed at any time.

NOTE: THESE CONDITIONS MUST BE DISPLAYED WITHIN THE VEHICLE AT ALL TIMES. -

GPBRCMETAMC(1201GG1201GG00205429)The conveyance: Metered taxi service.

National Route code:

Board route code:

Destination: To any where in the Republic of South Africa. (This must be in accordance with the application made before the Gauteng Provincial Regulatory Entity.).

Origin: The operator is allowed to start the journey from AKASIA, WONDERPARK MALL IN TSHWANE METRO Description:

Time Tables: Not applicable

Service conditions imposed by the Gauteng Provincial Regulatory Entity:

1. This operating license is subject to all relevant provisions of the National Land Transport Act 05 of 2009, the National Land Transport Regulations of 2009, the Regulations of Gauteng Public Transport Regulatory Entity of 2011, National Road Traffic Act 93 of 1996, Regulations in terms of the National Road Traffic Act, 1996 and all the by-laws relevant to the local authorities where the operator operates.

2. A valid certificate of fitness (COF) must be submitted to the Gauteng Provincial Regulatory Entity., on an annual basis, that is, one year from the date of issue.

3. The distinguishing mark issued with the operating licence must be displayed on the vehicle at all times in the manner prescribed.

4. The operator is allowed to operate a public transport service by means of a motor vehicle which is designed, or lawfully adapted, in compliance with the National Road Traffic Act, (Act No. 93 of 1996), to carry fewer than 7 seated persons, including the driver, where that vehicle:

(a) is available for hire by hailing, by telephone or otherwise;

(b) may stand for hire at a rank as defined above; and

(c) is equipped with a sealed meter calibrated to the specific vehicle in use, in good working order, for the purpose of determining the fare payable.

5. Metered taxis may leave their defined areas of operation if:

They carry the same passengers to and from their destinations or if

the taxi returns empty.

6. The vehicle must be marked in the prescribed manner.

7. The vehicle that was approved for the operations shall not be altered without the Gauteng Provincial Regulatory Entity's approval.

8. A metered taxi may be operated at a fare not determined by the meter if the fare for the particular journey is agreed before the journey begins.

9. The authority and conditions contained herein may be reviewed at any time.

NOTE: THESE CONDITIONS MUST BE DISPLAYED WITHIN THE VEHICLE AT ALL TIMES.

1) AOGPGP0122368	3 2) SEPEKE SAMUEL MATHABE	3) STAND 161, 66	81 AMAZONDE STREET,
0	7307235834084	SOSHANGUVE	, 0152
not available	New OL	5) 1 x 6 (Seating)	
6)		Gazette Number:	NMBTSHW87 (26 Jul 2017)

7.1.) Proposed List of Routes

7.1.1.) Metered taxi

7.1.1.1. Area of Operation - The conveyance: Metered taxi service.

National Route code:

Board route code:

Destination: To any where in the Republic of South Africa. (This must be in accordance with the application made before the Gauteng Provincial Regulatory Entity.).

Origin: The operator is allowed to start the journey from AKASIA, WONDERPARK MALL IN TSHWANE METRO

Description: Time Tables: Not applicable

Service conditions imposed by the Gauteng Provincial Regulatory Entity:

1. This operating license is subject to all relevant provisions of the National Land Transport Act 05 of 2009, the National Land Transport Regulations of 2009, the Regulations of Gauteng Public Transport Regulatory Entity of 2011, National Road Traffic Act 93 of 1996, Regulations in terms of the National Road Traffic Act, 1996 and all the by-laws relevant to the local authorities where the operator operates.

2. A valid certificate of fitness (COF) must be submitted to the Gauteng Provincial Regulatory Entity., on an annual basis, that is, one year from the date of issue.

3. The distinguishing mark issued with the operating licence must be displayed on the vehicle at all times in the manner prescribed.

4. The operator is allowed to operate a public transport service by means of a motor vehicle which is designed, or lawfully adapted, in compliance with the National Road Traffic Act, (Act No. 93 of 1996), to carry fewer than 7 seated persons, including the driver, where that vehicle:

(a) is available for hire by hailing, by telephone or otherwise;

(b) may stand for hire at a rank as defined above; and

(c) is equipped with a sealed meter calibrated to the specific vehicle in use, in good working order, for the purpose of determining the fare payable.

5. Metered taxis may leave their defined areas of operation if:

They carry the same passengers to and from their destinations or if

the taxi returns empty.

6. The vehicle must be marked in the prescribed manner.

7. The vehicle that was approved for the operations shall not be altered without the Gauteng Provincial Regulatory Entity's approval.

8. A metered taxi may be operated at a fare not determined by the meter if the fare for the particular journey is agreed before the journey begins.

9. The authority and conditions contained herein may be reviewed at any time.

NOTE: THESE CONDITIONS MUST BE DISPLAYED WITHIN THE VEHICLE AT ALL TIMES. -

GPBRCMETAMC(1201GG1201GG00205429)The conveyance: Metered taxi service.

National Route code:

Board route code:

Destination: To any where in the Republic of South Africa. (This must be in accordance with the application made before the Gauteng Provincial Regulatory Entity.).

Origin: The operator is allowed to start the journey from AKASIA, WONDERPARK MALL IN TSHWANE METRO Description:

Time Tables: Not applicable

Service conditions imposed by the Gauteng Provincial Regulatory Entity:

1. This operating license is subject to all relevant provisions of the National Land Transport Act 05 of 2009, the National Land Transport Regulations of 2009, the Regulations of Gauteng Public Transport Regulatory Entity of 2011, National Road Traffic Act 93 of 1996, Regulations in terms of the National Road Traffic Act, 1996 and all the by-laws relevant to the local authorities where the operator operates.

2. A valid certificate of fitness (COF) must be submitted to the Gauteng Provincial Regulatory Entity., on an annual basis, that is, one year from the date of issue.

3. The distinguishing mark issued with the operating licence must be displayed on the vehicle at all times in the manner prescribed.

4. The operator is allowed to operate a public transport service by means of a motor vehicle which is designed, or lawfully adapted, in compliance with the National Road Traffic Act, (Act No. 93 of 1996), to carry fewer than 7 seated persons, including the driver, where that vehicle:

(a) is available for hire by hailing, by telephone or otherwise;

(b) may stand for hire at a rank as defined above; and

(c) is equipped with a sealed meter calibrated to the specific vehicle in use, in good working order, for the purpose of determining the fare payable.

5. Metered taxis may leave their defined areas of operation if:

They carry the same passengers to and from their destinations or if

the taxi returns empty.

6. The vehicle must be marked in the prescribed manner.

7. The vehicle that was approved for the operations shall not be altered without the Gauteng Provincial Regulatory Entity's approval.

8. A metered taxi may be operated at a fare not determined by the meter if the fare for the particular journey is agreed before the journey begins.

9. The authority and conditions contained herein may be reviewed at any time.

NOTE: THESE CONDITIONS MUST BE DISPLAYED WITHIN THE VEHICLE AT ALL TIMES.

1) AOGPGP0122368 2) SEPEKE SAMUEL MATHABE	3) STAND 161, 6681 AMAZONDE STREET,
1 7307235834084	SOSHANGUVE, 0152
4) not available New OL6)	5) 1 x 6 (Seating) Gazette Number: NMBTSHW87 (26 Jul 2017)

7.1.) Proposed List of Routes

7.1.1.) Metered taxi

7.1.1.1. Area of Operation - The conveyance: Metered taxi service.

National Route code:

Board route code:

Destination: To any where in the Republic of South Africa. (This must be in accordance with the application made before the Gauteng Provincial Regulatory Entity.).

Origin: The operator is allowed to start the journey from AKASIA, WONDERPARK MALL IN TSHWANE METRO Description:

Time Tables: Not applicable

Service conditions imposed by the Gauteng Provincial Regulatory Entity:

1. This operating license is subject to all relevant provisions of the National Land Transport Act 05 of 2009, the National Land Transport Regulations of 2009, the Regulations of Gauteng Public Transport Regulatory Entity of 2011, National Road Traffic Act 93 of 1996, Regulations in terms of the National Road Traffic Act, 1996 and all the by-laws relevant to the local authorities where the operator operates.

2. A valid certificate of fitness (COF) must be submitted to the Gauteng Provincial Regulatory Entity., on an annual basis, that is, one year from the date of issue.

3. The distinguishing mark issued with the operating licence must be displayed on the vehicle at all times in the manner prescribed.

4. The operator is allowed to operate a public transport service by means of a motor vehicle which is designed, or lawfully adapted, in compliance with the National Road Traffic Act, (Act No. 93 of 1996), to carry fewer than 7 seated persons, including the driver, where that vehicle:

(a) is available for hire by hailing, by telephone or otherwise;


(b) may stand for hire at a rank as defined above; and

(c) is equipped with a sealed meter calibrated to the specific vehicle in use, in good working order, for the purpose of determining the fare payable.

5. Metered taxis may leave their defined areas of operation if:

CONTINUES ON PAGE 770 - PART 7

This gazette is also available free online at www.gpwonline.co.za



They carry the same passengers to and from their destinations or if

the taxi returns empty.

6. The vehicle must be marked in the prescribed manner.

7. The vehicle that was approved for the operations shall not be altered without the Gauteng Provincial Regulatory Entity's approval.

8. A metered taxi may be operated at a fare not determined by the meter if the fare for the particular journey is agreed before the journey begins.

9. The authority and conditions contained herein may be reviewed at any time.

NOTE: THESE CONDITIONS MUST BE DISPLAYED WITHIN THE VEHICLE AT ALL TIMES. -

GPBRCMETAMC(1201GG1201GG00205429)The conveyance: Metered taxi service.

National Route code:

Board route code:

Destination: To any where in the Republic of South Africa. (This must be in accordance with the application made before the Gauteng Provincial Regulatory Entity.).

Origin: The operator is allowed to start the journey from AKASIA, WONDERPARK MALL IN TSHWANE METRO Description:

Time Tables: Not applicable

Service conditions imposed by the Gauteng Provincial Regulatory Entity:

1. This operating license is subject to all relevant provisions of the National Land Transport Act 05 of 2009, the National Land Transport Regulations of 2009, the Regulations of Gauteng Public Transport Regulatory Entity of 2011, National Road Traffic Act 93 of 1996, Regulations in terms of the National Road Traffic Act, 1996 and all the by-laws relevant to the local authorities where the operator operates.

2. A valid certificate of fitness (COF) must be submitted to the Gauteng Provincial Regulatory Entity., on an annual basis, that is, one year from the date of issue.

3. The distinguishing mark issued with the operating licence must be displayed on the vehicle at all times in the manner prescribed.

4. The operator is allowed to operate a public transport service by means of a motor vehicle which is designed, or lawfully adapted, in compliance with the National Road Traffic Act, (Act No. 93 of 1996), to carry fewer than 7 seated persons, including the driver, where that vehicle:

(a) is available for hire by hailing, by telephone or otherwise;

(b) may stand for hire at a rank as defined above; and

(c) is equipped with a sealed meter calibrated to the specific vehicle in use, in good working order, for the purpose of determining the fare payable.

5. Metered taxis may leave their defined areas of operation if:

They carry the same passengers to and from their destinations or if

the taxi returns empty.

6. The vehicle must be marked in the prescribed manner.

7. The vehicle that was approved for the operations shall not be altered without the Gauteng Provincial Regulatory Entity's approval.

8. A metered taxi may be operated at a fare not determined by the meter if the fare for the particular journey is agreed before the journey begins.

5) 1 x 18 (Seating)

Gazette Number: NMBTSHW87 (26 Jul 2017)

9. The authority and conditions contained herein may be reviewed at any time.

NOTE: THESE CONDITIONS MUST BE DISPLAYED WITHIN THE VEHICLE AT ALL TIMES.

1) AOGPGP0122371 2) MASHEGOANYANE ABRAM MATLALA3) 2924 EXT 4, REFILWE, CULLINAN, 1003 4 6205035694081

4) not available New OL

6)

7.1.) Proposed List of Routes

7.1.1.) Charter service

7.1.1.1. Pretoria (Origin), Pretoria (Destination) - GPBRCCHARTER02(1100HM1100HM00210425)THE CONVEYANCE OF : CHARTER TYPE SERVICES.

NATIONAL ROUTE CODE:

BOARD ROUTE CODE: GPBRCCHARTER02

DESTINATION: To points with a common destination within the boundaries of the Republic of South Africa and back to points within the province of Gauteng.

ORIGIN: From points situated within the Province of Gauteng.

DESCRIPTION: Trips must be between points situated within the Province of Gauteng to points with a common destination within the boundaries of the Republic of South Africa and transporting the same group back to the starting points within the Province of Gauteng.

TIME-TABLE: Pre-arranged trips.

SERVICE CONDITIONS IMPOSED BY GAUTENG PROVINCIAL REGULATORY ENTITY :

1. This operating license is subject to all relevant provisions of the National Land Transport Act 05 of 2009, the National Land Transport Regulations of 2009, the Regulations of Gauteng Public Transport Regulatory Entity of 2011, National Road Traffic Act 93 of 1996, Regulations in terms of the National Road Traffic Act, 1996 and all the by-laws relevant to the local authority within the applicant's area of operation.

2. A valid certificate of fitness (COF) must be submitted to the Gauteng Provincial Regulatory Entity on an annual basis, that is, one year from the date of issue.

3. The vehicle that was approved for the operations shall not be altered without the approval of the Gauteng Provincial Regulatory Entity.

4. The distinguishing mark issued with the operating licence must be displayed on the vehicle at all times in the manner prescribed.

5. This service is for the conveyance of groups of passengers on pre-arranged trips including special events with a chauffer driven vehicle.

6. A "special event" means a cultural, marriage, funerals, religious, sporting (supporters or participants), recreational event, or any entertainment, conference, exhibition or show, which is to occur or be held on a specific day or a number of specific consecutive days at a predetermined venue or venues.

7. The vehicle must be marked in the prescribed manner.

8. In the case of a long distance service the holder must keep in the vehicle a complete passenger list as prescribed, namely, name of passenger, contact person, contact number and address.

9. The authority and conditions contained herein may be reviewed at any time.

NOTE: THESE CONDITIONS MUST BE DISPLAYED WITHIN THE VEHICLE AT ALL TIMES.

1) AOGPGP01223	73 2) MOTONGWASE THOMAS BALOYI	3) 872 BLOCK P, SOSHANGUVE, TSHWANE, 0152
8	6204105324083	
not available	New OL	5) 1 x 22 (Seating)
6)		Gazette Number: NMBTSHW87 (26 Jul 2017)

- 7.1.) Proposed List of Routes
- 7.1.1.) Charter service
- 7.1.1.1. Pretoria (Origin), Pretoria (Destination) GPBRCCHARTER02(1100HM1100HM00210425)THE CONVEYANCE OF : CHARTER TYPE SERVICES.
 - NATIONAL ROUTE CODE:

BOARD ROUTE CODE: GPBRCCHARTER02

DESTINATION: To points with a common destination within the boundaries of the Republic of South Africa and back to points within the province of Gauteng.

ORIGIN: From points situated within the Province of Gauteng.

DESCRIPTION: Trips must be between points situated within the Province of Gauteng to points with a common destination within the boundaries of the Republic of South Africa and transporting the same group back to the starting points within the Province of Gauteng. TIME-TABLE: Pre-arranged trips.

SERVICE CONDITIONS IMPOSED BY GAUTENG PROVINCIAL REGULATORY ENTITY :

1. This operating license is subject to all relevant provisions of the National Land Transport Act 05 of 2009, the National Land Transport Regulations of 2009, the Regulations of Gauteng Public Transport Regulatory Entity of 2011, National Road Traffic Act 93 of 1996, Regulations in terms of the National Road Traffic Act, 1996 and all the by-laws relevant to the local authority within the applicant's area of operation.

2. A valid certificate of fitness (COF) must be submitted to the Gauteng Provincial Regulatory Entity on an annual basis, that is, one year from the date of issue.

3. The vehicle that was approved for the operations shall not be altered without the approval of the Gauteng Provincial Regulatory Entity.

4. The distinguishing mark issued with the operating licence must be displayed on the vehicle at all times in the manner prescribed.

5. This service is for the conveyance of groups of passengers on pre-arranged trips including special events with a chauffer driven vehicle.

6. A "special event" means a cultural, marriage, funerals, religious, sporting (supporters or participants), recreational event, or any entertainment, conference, exhibition or show, which is to occur or be held on a specific day or a number of specific consecutive days at a predetermined venue or venues.

7. The vehicle must be marked in the prescribed manner.

8. In the case of a long distance service the holder must keep in the vehicle a complete passenger list as prescribed, namely, name of passenger, contact person, contact number and address.

9. The authority and conditions contained herein may be reviewed at any time.

NOTE: THESE CONDITIONS MUST BE DISPLAYED WITHIN THE VEHICLE AT ALL TIMES.

- 1) AOGPGP0122375 2) PHILIP BIGBOY MABENA
- 6 6402085452086 New OL

4) not available 6)

7.1.) Proposed List of Routes

3) 1379 MOKGABUDI STREET, REFILWE, CULLINAN, 1003

5) 1 x 13 (Seating)

Gazette Number: NMBTSHW87 (26 Jul 2017)

^{7.1.1.)} Educational Transport

- 7.1.1.1. Refilwe (Cullinan/Rayton) (Origin), Pretoria Univ & Schools (Pretoria) (Destination) -
 - GPBRCEDUMAB2(1201D01205NN10254577)THE CONVEYANCE OF EDUCATION SERVICES:
 - NATIONAL ROUTE CODE:
 - BOARD ROUTE CODE: GPBRCEDUMAB2
 - DESTINATION: To Edendale School within Tshwane Metropolitan Municipality.
 - ORIGIN: From residential areas in Refilwe Cullinan within Tshwane Metropolitan Municipality.

DESCRIPTION: The Education service is specifically for the conveyance of learners, students, pre-school children, and supervisors between places of residence (their) and Education, institutions.

TIME TABLES: The schedules for this service are as follows:

DEPARTURE TIMES: 06H15 AM - 07h20 AM

RETURN TIMES: 14H00 PM - 15H15

DETAILED ROUTE DESCRIPTION: Starting point from house No: 1379 Mokgabudi Street Refilwe Cullinan 06:15am, I proceed straight to Mokgabudi Street, turn left into Maifadi Street proceed straight T-junction, stop sign I turn right into tswelopele drive, collect learner No. 1 house No. 3404 kaglso Dempule 06:25am, turn left into 9th street proceed straight with 9th street and turn right into 2nd street collect learner no. 02 Thando Seopela house No. 3501 06:30am and learner No.3 Pulane Phakanyane house No. 3662 at 06:34am proceed straight. Turn left into 5th street proceed straight, collect learner No. 4 Masego Mokonyane house No. 3568 06:40am. Proceed straight, turn right into 8th street, T-junction, stop sign, turn left int 9th street back, proceed straight collect learner No. 05 Bokang Matlala house No. 3024 06:42am and turn left into 25th street proceed straight turn left again into 17th street collect learner No. 06 & 07 Lesego and Bontle Maelisa house 3105 06:45am. Proceed straight, stop sign, T-junction turn left into 19th street proceed straight, collcet learner No. 08 & 09 Dimpho and Tshepiso Mampa house No. 3117 06: 48am. Proceed straight, turn right into 26th street and turn left into 25th street, collect learner No. 10, Onkgopotse Mohajane house No. 2956 proceed straight collect learner No. 11, Juju Mahlangu house No. 2959 06:50am and straight with 28th street, stop sign, T-Junction turn left into 9th Street proceed straight, stop sign, T-junction turn into Tswelopele street and left into Mohlamoyane street and right into Tshepo street collect learner No. 12, Tumi Mohlala house No. 4584 06:53am, reverse back to Mohlamoyane street, proceed straight. Stop sign, T-junction, turn left into Kgoadire Street proceed straight to collect learner 13 & 14. Phenvo and Junior Kgomo, House No. 4678 06:55am. Stop sign, T-junction, turn left into Ntswi Street proceed straight, stop sign, T-junction turn right into Rumo Drive proceed straight T-junction, stop sign. I turn into into R515 Road and straight to Cullinan Fourways stop sign, I turn left into R513 Pretoria Road. I proceed straight with R513 stop sign, Railway line at CullinanTown Fourway, stop sign, I turn left into Oak Avenue Street and proceed to stop sign, turn right into Hotel Street and proceed with R513 to Pretoria Sefako Makgatho Road R513 Nooitgedacht Farm Edendale School. Arrival Time: 07:20am

After school start time 14:00pm from Edendale School, I turn right on to R513 Cullinan Road to Refilwe Cullinan, I proceed straight with R513 road to Cullinan and curve left to Refilwe, I Then turn left into Rumo Drive, Refilwe Cullinan. Last Learner Arrival Time: 15:15pm

SERVICE CONDITIONS IMPOSED BY THE GAUTENG PROVINCIAL REGULATORY ENTITY:

1. This operating license is subject to all relevant provisions of the National Land Transport Act 05 of 2009, the National Land Transport Regulations of 2009, and the Regulations of Gauteng Public Transport Regulatory Entity of 2011, National Road Traffic Act 93 of 1996, Regulations in terms of the National Road Traffic Act, 1996 and all the by-laws relevant to the local authorities where the operator operates.

2. A valid certificate of fitness (COF) must be submitted to the Board on an annual basis, that is, one year from the date of issue.

3. The distinguishing mark issued with the operating licence must be displayed on the vehicle at all times in the manner prescribed.

4. The operator is also allowed to transport individuals or groups of passengers (Learners and educators) to and from their educational institution on unscheduled trips that are concerned exclusively with education-related activities.

5. The holder of this operating licence must have in their vehicle, at all times, a completed passenger list reflecting the name, contact person, contact number and address of each passenger.

6. The vehicle that was approved for the operations shall not be altered without the Gauteng Provincial Regulatory Entity approval.

7. The authority and conditions contained herein may be reviewed at any time.

NOTE: THESE CONDITIONS MUST BE DISPLAYED WITHIN THE VEHICLE AT ALL TIMES

7.1.2.) Charter service

7.1.2.1. Pretoria (Origin), Pretoria (Destination) - GPBRCCHARTER02(1100HM1100HM00210425)THE CONVEYANCE OF : CHARTER TYPE SERVICES.

NATIONAL ROUTE CODE:

BOARD ROUTE CODE: GPBRCCHARTER02

DESTINATION: To points with a common destination within the boundaries of the Republic of South Africa and back to points within the province of Gauteng.

ORIGIN: From points situated within the Province of Gauteng.

DESCRIPTION: Trips must be between points situated within the Province of Gauteng to points with a common destination within the boundaries of the Republic of South Africa and transporting the same group back to the starting points within the Province of Gauteng.

TIME-TABLE: Pre-arranged trips.

SERVICE CONDITIONS IMPOSED BY GAUTENG PROVINCIAL REGULATORY ENTITY :

1. This operating license is subject to all relevant provisions of the National Land Transport Act 05 of 2009, the National Land Transport Regulations of 2009, the Regulations of Gauteng Public Transport Regulatory Entity of 2011, National Road Traffic Act 93 of 1996, Regulations in terms of the National Road Traffic Act, 1996 and all the by-laws relevant to

the local authority within the applicant's area of operation.

2. A valid certificate of fitness (COF) must be submitted to the Gauteng Provincial Regulatory Entity on an annual basis, that is, one year from the date of issue.

3. The vehicle that was approved for the operations shall not be altered without the approval of the Gauteng Provincial Regulatory Entity.

4. The distinguishing mark issued with the operating licence must be displayed on the vehicle at all times in the manner prescribed.

5. This service is for the conveyance of groups of passengers on pre-arranged trips including special events with a chauffer driven vehicle.

6. A "special event" means a cultural, marriage, funerals, religious, sporting (supporters or participants), recreational event, or any entertainment, conference, exhibition or show, which is to occur or be held on a specific day or a number of specific consecutive days at a predetermined venue or venues.

7. The vehicle must be marked in the prescribed manner.

8. In the case of a long distance service the holder must keep in the vehicle a complete passenger list as prescribed, namely, name of passenger, contact person, contact number and address.

9. The authority and conditions contained herein may be reviewed at any time.

NOTE: THESE CONDITIONS MUST BE DISPLAYED WITHIN THE VEHICLE AT ALL TIMES.

1) AOGPGP0122376 2) SEIPATI JANE MOLOISANE	3) 6614 BASBOOM STREET, THE ORCHARDS,
5 7706210490087	TSHWANE, 0184
4) not available New OL	5) 1 x 21 (Seating)
6)	Gazette Number: NMBTSHW87 (26 Jul 2017)

7.1.) Proposed List of Routes

7.1.1.) Educational Transport

7.1.1.1. Soshanguve (Northern Pretoria) (Origin), Pretoria Univ & Schools (Pretoria) (Destination) -GPBRCEDUMOLOISANE(12055T1205NN00254622)THE CONVEYANCE OF EDUCATION SERVICES:

NATIONAL ROUTE CODE:

BOARD ROUTE CODE: GPBRCEDUMOLOISANE

DESTINATION: To HAAKDOORN PRIMARY School within Tshwane Metropolitan Municipality.

ORIGIN: From residential areas in Soshanguve within Tshwane Metropolitan Municipality.

DESCRIPTION: The Education service is specifically for the conveyance of learners, students, pre-school children, and supervisors between places of residence (their) and Education, institutions.

TIME TABLES: The schedules for this service are as follows:

DEPARTURE TIMES: 04H25 AM - 07h15 AM

RETURN TIMES: 14H00 PM - 16H10

DETAILED ROUTE DESCRIPTION: Departure from house No.1259 lock P Soshanguve at 4:25, travels on M53 Soutpan road, turn into R80, off ramp into Ruth first road. The vehicle goes between Block UU and L, crosses Buitekant and afterwards it crosses M17 to Itsoseng and picks up two learners at house No. 843 Phase 6 at 5:15am. Cross M17 road to Soshanguve Block TT and pick up a learner at house No. 1641 Tierhout street at 5:25am and then pick up another learner at house No. 16418. The vehicle then goes from Block TT, crosses M17 road to Soshanguve extension 1 to pick up a learner at house No 1747 ext 1 at 5:35am and goes to huse No 1743 to pick up another learner in the same street then move to pick up another learner at house No 1246 ext 1 at 5:45. At 5:50 the vehicle picks up a learner residing at house No. 1337 ext 1 and then go to house No. 1105 ext 1 to pick up another learner at 5:54 then at 6:00 pick up two more learners at house No. 2311 ext 1 then move to house No. 2413 ext 1 to pick up a learner at 6:07 and the moves to house No. 1890 to pick another learner. From there the vehicle crosses to Hebron road ext 11 to pick up another learner at house No. 13308 ext 11, Khalathi street at 6:20am and then it goews to Legama street at house No. 14490 to pick up another learner at 6:25am. The vehicle then goes to extension 8 using Khomotio street crossing M17 road and pick up a learner at house No 17342 ext 8 at Umfomothi street at 6:35 and moves to pick up another learner at house No. 17377 ext 8 and then moves to extension 4 at house No. 22647 to pick up two more learners. From there the vehicle travels on Hebron road by pasiing Block xx and vv crossing over to R80, turns to Haardoring road reaching Haarkdoring Primary School at 7:05am. At 14:00 the vehicle picks up all the learners and uses the same route back to drop off all the learners at thyeir residential homes.

SERVICE CONDITIONS IMPOSED BY THE GAUTENG PROVINCIAL REGULATORY ENTITY:

1. This operating license is subject to all relevant provisions of the National Land Transport Act 05 of 2009, the National Land Transport Regulations of 2009, and the Regulations of Gauteng Public Transport Regulatory Entity of 2011, National Road Traffic Act 93 of 1996, Regulations in terms of the National Road Traffic Act, 1996 and all the by-laws relevant to the local authorities where the operator operates.

2. A valid certificate of fitness (COF) must be submitted to the Board on an annual basis, that is, one year from the date of issue.

3. The distinguishing mark issued with the operating licence must be displayed on the vehicle at all times in the manner prescribed.

4. The operator is also allowed to transport individuals or groups of passengers (Learners and educators) to and from their educational institution on unscheduled trips that are concerned exclusively with education-related activities.
5. The holder of this operating licence must have in their vehicle, at all times, a completed passenger list reflecting the name, contact person, contact number and address of each passenger.

6. The vehicle that was approved for the operations shall not be altered without the Gauteng Provincial Regulatory Entity

approval.

7. The authority and conditions contained herein may be reviewed at any time. NOTE: THESE CONDITIONS MUST BE DISPLAYED WITHIN THE VEHICLE AT ALL TIMES

7.1.2.) Charter service

7.1.2.1. Pretoria (Origin), Pretoria (Destination) - GPBRCCHARTER02(1100HM1100HM00210425)THE CONVEYANCE OF : CHARTER TYPE SERVICES.

NATIONAL ROUTE CODE:

BOARD ROUTE CODE: GPBRCCHARTER02

DESTINATION: To points with a common destination within the boundaries of the Republic of South Africa and back to points within the province of Gauteng.

ORIGIN: From points situated within the Province of Gauteng.

DESCRIPTION: Trips must be between points situated within the Province of Gauteng to points with a common destination within the boundaries of the Republic of South Africa and transporting the same group back to the starting points within the Province of Gauteng.

TIME-TABLE: Pre-arranged trips.

SERVICE CONDITIONS IMPOSED BY GAUTENG PROVINCIAL REGULATORY ENTITY :

1. This operating license is subject to all relevant provisions of the National Land Transport Act 05 of 2009, the National Land Transport Regulations of 2009, the Regulations of Gauteng Public Transport Regulatory Entity of 2011, National Road Traffic Act 93 of 1996, Regulations in terms of the National Road Traffic Act, 1996 and all the by-laws relevant to the local authority within the applicant's area of operation.

2. A valid certificate of fitness (COF) must be submitted to the Gauteng Provincial Regulatory Entity on an annual basis, that is, one year from the date of issue.

3. The vehicle that was approved for the operations shall not be altered without the approval of the Gauteng Provincial Regulatory Entity.

4. The distinguishing mark issued with the operating licence must be displayed on the vehicle at all times in the manner prescribed.

5. This service is for the conveyance of groups of passengers on pre-arranged trips including special events with a chauffer driven vehicle.

6. A "special event" means a cultural, marriage, funerals, religious, sporting (supporters or participants), recreational event, or any entertainment, conference, exhibition or show, which is to occur or be held on a specific day or a number of specific consecutive days at a predetermined venue or venues.

7. The vehicle must be marked in the prescribed manner.

8. In the case of a long distance service the holder must keep in the vehicle a complete passenger list as prescribed,

namely, name of passenger, contact person, contact number and address.

9. The authority and conditions contained herein may be reviewed at any time.

NOTE: THESE CONDITIONS MUST BE DISPLAYED WITHIN THE VEHICLE AT ALL TIMES.

1) AOGPGP0122	400 2) NONDUMISO ABEGAIL MOTAU	3) 10B FISHEAGLE STREET, AMBERFIELD HEIGHTS,
0	7802010448084	LENSTRIDA, 0157
not available	New OL	5) 1 x 4 (Seating)
6)		Gazette Number: NMBTSHW87 (26 Jul 2017)

7.1.) Proposed List of Routes

7.1.1.) Metered taxi

7.1.1.1. Area of Operation - THE CONVEYANCE: METERED TAXI SERVICE.

NATIONAL ROUTE CODE:

BOARD ROUTE CODE: GPBRCMETMOTAU

DESTINATION: To Any Where in the Republic Of South Africa.

ORIGIN: The Operator is allowed to start the journey from 10B Fish Eagle Street, CENTURION within TSHWANE Metropolitan Municipality.

DESCRIPTION: Conveyance of Metered Taxi passengers may stand for hire at a holding area as defined above and is available for hire by hailing, by telephone or by any other communication the Tshwane Metropolitan Area to anywhere within the Boundaries of the Republic of South Africa.

TIME TABLES: Not Applicable

SERVICE CONDITIONS IMPOSED BY THE GAUTENG PROVINCIAL REGULATORY ENTITY:

1. This Operating License Is Subject To All Relevant Provisions Of The National Land Transport Act 05 Of 2009, The National Land Transport Regulations Of 2009, The Regulations Of Gauteng Public Transport Regulatory Entity Of 2011, National Road Traffic Act 93 Of 1996, Regulations In Terms Of The National Road Traffic Act, 1996 And All The By-Laws Relevant To The Local Authorities Where The Operator Operates.

2. A Valid Certificate Of Fitness (Cof) Must Be Submitted To The Gauteng Provincial Regulatory Entity. On An Annual Basis, That Is, One Year from the Date of Issue.

3. The Distinguishing Mark Issued With The Operating Licence Must Be Displayed On The Vehicle At All Times In The Manner Prescribed.

4. The Operator Is Allowed To Operate A Public Transport Service By Means Of A Motor Vehicle Which Is Designed, Or Lawfully Adapted, In Compliance With The National Road Traffic Act, (Act No. 93 Of 1996), To Carry Fewer Than 7

Seated Persons, Including The Driver, Where That Vehicle:

(A) Is Available For Hire By Hailing, By Telephone Or Otherwise;

(B) May Stand For Hire At A Rank As Defined Above; And

(C) Is Equipped With A Sealed Meter Calibrated To The Specific Vehicle In Use, In Good Working Order, For The Purpose Of Determining The Fare Payable.

5. Metered Taxis May Leave Their Defined Areas of Operation If: They Carry the Same Passengers To and From Their Destinations or If The Taxi Returns Empty.

6. The Vehicle Must Be Marked In The Prescribed Manner.

7. The Vehicle That Was Approved for the Operations Shall Not Be Altered without the Gauteng Provincial Regulatory Entity's Approval.

A Metered Taxi May Be Operated At A Fare Not Determined By The Meter If The Fare For The Particular Journey Is Agreed Before The Journey Begins.

THE AUTHORITY AND CONDITIONS CONTAINED HEREIN MAY BE REVIEWED AT ANY TIME.

NOTE: THESE CONDITIONS MUST BE DISPLAYED WITHIN THE VEHICLE AT ALL TIMES. -

GPBRCMETMOTAU(1205MG12059J10254880)THE CONVEYANCE: METERED TAXI SERVICE.

NATIONAL ROUTE CODE:

BOARD ROUTE CODE: GPBRCMETMOTAU

DESTINATION: To Any Where in the Republic Of South Africa.

ORIGIN: The Operator is allowed to start the journey from 10B Fish Eagle Street, CENTURION within TSHWANE Metropolitan Municipality.

DESCRIPTION: Conveyance of Metered Taxi passengers may stand for hire at a holding area as defined above and is available for hire by hailing, by telephone or by any other communication the Tshwane Metropolitan Area to anywhere within the Boundaries of the Republic of South Africa.

TIME TABLES: Not Applicable

SERVICE CONDITIONS IMPOSED BY THE GAUTENG PROVINCIAL REGULATORY ENTITY:

1. This Operating License Is Subject To All Relevant Provisions Of The National Land Transport Act 05 Of 2009, The National Land Transport Regulations Of 2009, The Regulations Of Gauteng Public Transport Regulatory Entity Of 2011, National Road Traffic Act 93 Of 1996, Regulations In Terms Of The National Road Traffic Act, 1996 And All The By-Laws Relevant To The Local Authorities Where The Operator Operates.

2. A Valid Certificate Of Fitness (Cof) Must Be Submitted To The Gauteng Provincial Regulatory Entity. On An Annual Basis, That Is, One Year from the Date of Issue.

3. The Distinguishing Mark Issued With The Operating Licence Must Be Displayed On The Vehicle At All Times In The Manner Prescribed.

4. The Operator Is Allowed To Operate A Public Transport Service By Means Of A Motor Vehicle Which Is Designed, Or Lawfully Adapted, In Compliance With The National Road Traffic Act, (Act No. 93 Of 1996), To Carry Fewer Than 7 Seated Persons, Including The Driver, Where That Vehicle:

(A) Is Available For Hire By Hailing, By Telephone Or Otherwise;

(B) May Stand For Hire At A Rank As Defined Above; And

(C) Is Équipped With A Sealed Meter Calibrated To The Specific Vehicle In Use, In Good Working Order, For The Purpose Of Determining The Fare Payable.

5. Metered Taxis May Leave Their Defined Areas of Operation If: They Carry the Same Passengers To and From Their Destinations or If The Taxi Returns Empty.

6. The Vehicle Must Be Marked In The Prescribed Manner.

7. The Vehicle That Was Approved for the Operations Shall Not Be Altered without the Gauteng Provincial Regulatory Entity's Approval.

A Metered Taxi May Be Operated At A Fare Not Determined By The Meter If The Fare For The Particular Journey Is Agreed Before The Journey Begins.

THE AUTHORITY AND CONDITIONS CONTAINED HEREIN MAY BE REVIEWED AT ANY TIME.

NOTE: THESE CONDITIONS MUST BE DISPLAYED WITHIN THE VEHICLE AT ALL TIMES.

1) AOGPGP0122412 2) MANDLA THOMAS NDLOVU 2 7202285366089	3) 5024 EXT 3, REFILWE, CULLINAN, 1003	
4) not available New OL	5) 1 x 15 (Seating)	
6)	Gazette Number: NMBTSHW87 (26 Jul 2017)	
7.1.) Proposed List of Routes		
7.1.1.) Educational Transport		
 7.1.1.1. Refilwe (Cullinan/Rayton) (Origin), Pretoria Univ & S GPBRCEDUNDLOV(1201D01205NN10254779)TH NATIONAL ROUTE CODE: BOARD ROUTE CODE: GPBRCEDUNDLOVU DESTINATION: To ONVERWACHT PRIMARY SCI ORIGIN: From residential areas in Refilwe Cullinan DESCRIPTION: The Education service is specifical supervisors between places of residence (their) and 	E CONVEYANCE OF EDUCATION SERVICES: HOOL within Tshwane Metropolitan Municipality. within Tshwane Metropolitan Municipality. Iy for the conveyance of learners, students, pre-school children, and	
TIME TABLES: The schedules for this service are as follows: DEPARTURE TIMES: 06H30 AM – 07h25 AM		

RETURN TIMES: 14H00 PM - 15H20

DETAILED ROUTE DESCRIPTION: Departure from house No.5024 Lephoyio street cullinan ext 3 at 6:30am. Proceed straight to Lephoyi street curve left at the T-junction stop sign, turn right on to Big Mama street to collect one learner at house no. 5089 then proceed straight with Big mama street and turn right into Diloane street to collect two learners at house no.5090 then proceed straight with Diloane street and turn to Maseko street and collect another learner then turn left into Sikhonde street then right to Monama street and right again to Lelukubu street to collect another learner. From T-junction stop sight to Dikathading street to ext 4 to collect another learner then turn left to the taxi rank and turn left at the T-junction to Phahloane steet at house no.7 to pick up two more learners then proceed straight to Rumo drive T-junction stop sign and proceed past Kentsane supermarket to collect another learner at house no.9 and proceed straight to Refilwe entrance route and turn left to R53 Refilwe road then straight to Owerwaght road to the Onverwaght Primary school. Afterschool, pick up the learners at 14h00 and use the same route back to the residential areas SERVICE CONDITIONS IMPOSED BY THE GAUTENG PROVINCIAL REGULATORY ENTITY:

1. This operating license is subject to all relevant provisions of the National Land Transport Act 05 of 2009, the National Land Transport Regulations of 2009, and the Regulations of Gauteng Public Transport Regulatory Entity of 2011, National Road Traffic Act 93 of 1996, Regulations in terms of the National Road Traffic Act, 1996 and all the by-laws relevant to the local authorities where the operator operates.

2. A valid certificate of fitness (COF) must be submitted to the Board on an annual basis, that is, one year from the date of issue.

3. The distinguishing mark issued with the operating licence must be displayed on the vehicle at all times in the manner prescribed.

4. The operator is also allowed to transport individuals or groups of passengers (Learners and educators) to and from their educational institution on unscheduled trips that are concerned exclusively with education-related activities.
5. The holder of this operating licence must have in their vehicle, at all times, a completed passenger list reflecting the name, contact person, contact number and address of each passenger.

6. The vehicle that was approved for the operations shall not be altered without the Gauteng Provincial Regulatory Entity approval.

7. The authority and conditions contained herein may be reviewed at any time.

NOTE: THESE CONDITIONS MUST BE DISPLAYED WITHIN THE VEHICLE AT ALL TIMES

7.1.2.) Charter service

7.1.2.1. Pretoria (Origin), Pretoria (Destination) - GPBRCCHARTER02(1100HM1100HM00210425)THE CONVEYANCE OF : CHARTER TYPE SERVICES.

NATIONAL ROUTE CODE:

BOARD ROUTE CODE: GPBRCCHARTER02

DESTINATION: To points with a common destination within the boundaries of the Republic of South Africa and back to points within the province of Gauteng.

ORIGIN: From points situated within the Province of Gauteng.

DESCRIPTION: Trips must be between points situated within the Province of Gauteng to points with a common destination within the boundaries of the Republic of South Africa and transporting the same group back to the starting points within the Province of Gauteng.

TIME-TABLE: Pre-arranged trips.

SERVICE CONDITIONS IMPOSED BY GAUTENG PROVINCIAL REGULATORY ENTITY :

1. This operating license is subject to all relevant provisions of the National Land Transport Act 05 of 2009, the National Land Transport Regulations of 2009, the Regulations of Gauteng Public Transport Regulatory Entity of 2011, National Road Traffic Act 93 of 1996, Regulations in terms of the National Road Traffic Act, 1996 and all the by-laws relevant to the local authority within the applicant's area of operation.

2. A valid certificate of fitness (COF) must be submitted to the Gauteng Provincial Regulatory Entity on an annual basis, that is, one year from the date of issue.

3. The vehicle that was approved for the operations shall not be altered without the approval of the Gauteng Provincial Regulatory Entity.

4. The distinguishing mark issued with the operating licence must be displayed on the vehicle at all times in the manner prescribed.

5. This service is for the conveyance of groups of passengers on pre-arranged trips including special events with a chauffer driven vehicle.

6. A "special event" means a cultural, marriage, funerals, religious, sporting (supporters or participants), recreational event, or any entertainment, conference, exhibition or show, which is to occur or be held on a specific day or a number of specific consecutive days at a predetermined venue or venues.

7. The vehicle must be marked in the prescribed manner.

8. In the case of a long distance service the holder must keep in the vehicle a complete passenger list as prescribed, namely, name of passenger, contact person, contact number and address.

The authority and conditions contained herein may be reviewed at any time.

NOTE: THESE CONDITIONS MUST BE DISPLAYED WITHIN THE VEHICLE AT ALL TIMES.

1) AOGPGP0122413 2)	SHADRACK MOTSHABISENG

1 MASHEGO 7907305357088

4) not available New OL

3) NO 7 MANOTSHE STREET, ATTERIDGEVILLE, PRETORIA, 0008
5) 1 x 9 (Seating)
Gazette Number: NMBTSHW87 (26 Jul 2017)

6)

Galoko Hambol. Himb Hollitol (20 oai 2017)

ς,

7.1.) Proposed List of Routes

7.1.1.) Educational Transport

7.1.1.1. Lotus Gardens (Pretoria) (Origin), Pretoria Univ & Schools (Pretoria) (Destination) -

GPBRCEDUMASHEGO(1205TX1205NN00254895)THE CONVEYANCE OF EDUCATION SERVICES:

NATIONAL ROUTE CODE:

BOARD ROUTE CODE: GPBRCEDUMASHEGO

DESTINATION: To DEHUIWEL PRIMARY SCHOOL and ELMAR TECHNICAL COLLEGE within Tshwane Metropolitan Municipality.

ORIGIN: From residential areas in 483 DIJON STREET, LOTUS GARDENS within Tshwane Metropolitan Municipality. DESCRIPTION: The Education service is specifically for the conveyance of learners, students, pre-school children, and supervisors between places of residence (their) and Education, institutions.

TIME TABLES: The schedules for this service are as follows:

DEPARTURE TIMES: 05H35 AM - 07h15 AM

RETURN TIMES: 13H00 PM - 15H45

DETAILED ROUTE DESCRIPTION: Departure from house no. 483 Dijon street Lotus Gradens and drive to 30 Amofolo street Saulsville at 5:45 and pick up one learner then drive to hose no. 43 in Mphalane street at 5:55 and pick up another learner then drive to Padi street at house no. 129 in atteridgevill to pick up a learner then drive to Mbolekwa street and pick up a leaner at 6:15 then drive to Phala street at house no. 27 to pick up a learner then drive to house n0.38 in Matjie street and pick up the last learner at 6:30 then drive down via Church street and first drop at Dehuiwel primary school then go off to drop at Elmar Technical College in Rebecca street at 7:15. In the afternoon, pick up the learners at 13:00 using the same route back to the residential houses and drop off the last learner at 15:15

SERVICE CONDITIONS IMPOSED BY THE GAUTENG PROVINCIAL REGULATORY ENTITY:

1. This operating license is subject to all relevant provisions of the National Land Transport Act 05 of 2009, the National Land Transport Regulations of 2009, and the Regulations of Gauteng Public Transport Regulatory Entity of 2011, National Road Traffic Act 93 of 1996, Regulations in terms of the National Road Traffic Act, 1996 and all the by-laws relevant to the local authorities where the operator operates.

2. A valid certificate of fitness (COF) must be submitted to the Board on an annual basis, that is, one year from the date of issue.

3. The distinguishing mark issued with the operating licence must be displayed on the vehicle at all times in the manner prescribed.

4. The operator is also allowed to transport individuals or groups of passengers (Learners and educators) to and from their educational institution on unscheduled trips that are concerned exclusively with education-related activities. 5. The holder of this operating licence must have in their vehicle, at all times, a completed passenger list reflecting the name, contact person, contact number and address of each passenger.

6. The vehicle that was approved for the operations shall not be altered without the Gauteng Provincial Regulatory Entity approval.

7. The authority and conditions contained herein may be reviewed at any time.

NOTE: THESE CONDITIONS MUST BE DISPLAYED WITHIN THE VEHICLE AT ALL TIMES

1) AOGPGP01224	15 2) JOSEPH ZACARIAS NOVELA	3) 4870 EXT 3, REFILWE, CULLINAN, 1003
0	6810115422087	
not available	New OL	5) 1 x 13 (Seating)
6)		Gazette Number: NMBTSHW87 (26 Jul 2017)

7.1.) Proposed List of Routes

7.1.1.) Educational Transport

7.1.1.1. Refilwe (Cullinan/Rayton) (Origin), Pretoria Univ & Schools (Pretoria) (Destination) -

GPBRCEDUNOVELA(1201D01205NN10254791)THE CONVEYANCE OF EDUCATION SERVICES:

NATIONAL ROUTE CODE:

BOARD ROUTE CODE: GPBRCEDUNOVELA

DESTINATION: To CHOKOE PRIMARY SCHOOL within Tshwane Metropolitan Municipality.

ORIGIN: From residential areas in Refilwe Cullinan within Tshwane Metropolitan Municipality.

DESCRIPTION: The Education service is specifically for the conveyance of learners, students, pre-school children, and supervisors between places of residence (their) and Education, institutions.

TIME TABLES: The schedules for this service are as follows: DEPARTURE TIMES: 06H30 AM – 07h25 AM

RETURN TIMES: 14H00 PM - 15H20 DETAILED ROUTE DESCRIPTION: Departure from house no. 112 turn left to Camels Foot street to collect two learners

at 6:30am then proceed straight to Xisane street at house no. 130 to collect another learner then proceed with Xisane street and turn left to house no. 134 to collect two learners at 6:41. Proceed straight to Thungwa street at house no.202 to pick up 4 learners at 6:44am then proceed to turn left at Vhumboni street at house no. 262 and collect one learner then turn right to Mothoko street at house no. 333 to collect two more learners then turn left at Amaghising street at house no. 369 and collect one learner at 6:54 then arrive at the school at 7:25am. Afterschool, pick up the learners at 14hoo and use the same route back to the residential houses.

SERVICE CONDITIONS IMPOSED BY THE GAUTENG PROVINCIAL REGULATORY ENTITY:

1. This operating license is subject to all relevant provisions of the National Land Transport Act 05 of 2009, the National Land Transport Regulations of 2009, and the Regulations of Gauteng Public Transport Regulatory Entity of 2011, National Road Traffic Act 93 of 1996, Regulations in terms of the National Road Traffic Act, 1996 and all the by-laws relevant to the local authorities where the operator operates.

2. A valid certificate of fitness (COF) must be submitted to the Board on an annual basis, that is, one year from the date of issue.

3. The distinguishing mark issued with the operating licence must be displayed on the vehicle at all times in the manner prescribed.

4. The operator is also allowed to transport individuals or groups of passengers (Learners and educators) to and from their educational institution on unscheduled trips that are concerned exclusively with education-related activities.

5. The holder of this operating licence must have in their vehicle, at all times, a completed passenger list reflecting the name, contact person, contact number and address of each passenger.

6. The vehicle that was approved for the operations shall not be altered without the Gauteng Provincial Regulatory Entity approval.

7. The authority and conditions contained herein may be reviewed at any time.

NOTE: THESE CONDITIONS MUST BE DISPLAYED WITHIN THE VEHICLE AT ALL TIMES

7.1.2.) Charter service

7.1.2.1. Pretoria (Origin), Pretoria (Destination) - GPBRCCHARTER02(1100HM1100HM00210425)THE CONVEYANCE OF : CHARTER TYPE SERVICES.

NATIONAL ROUTE CODE:

BOARD ROUTE CODE: GPBRCCHARTER02

DESTINATION: To points with a common destination within the boundaries of the Republic of South Africa and back to points within the province of Gauteng.

ORIGIN: From points situated within the Province of Gauteng.

DESCRIPTION: Trips must be between points situated within the Province of Gauteng to points with a common destination within the boundaries of the Republic of South Africa and transporting the same group back to the starting points within the Province of Gauteng.

TIME-TABLE: Pre-arranged trips.

SERVICE CONDITIONS IMPOSED BY GAUTENG PROVINCIAL REGULATORY ENTITY :

1. This operating license is subject to all relevant provisions of the National Land Transport Act 05 of 2009, the National Land Transport Regulations of 2009, the Regulations of Gauteng Public Transport Regulatory Entity of 2011, National Road Traffic Act 93 of 1996, Regulations in terms of the National Road Traffic Act, 1996 and all the by-laws relevant to the local authority within the applicant's area of operation.

2. A valid certificate of fitness (COF) must be submitted to the Gauteng Provincial Regulatory Entity on an annual basis, that is, one year from the date of issue.

3. The vehicle that was approved for the operations shall not be altered without the approval of the Gauteng Provincial Regulatory Entity.

4. The distinguishing mark issued with the operating licence must be displayed on the vehicle at all times in the manner prescribed.

5. This service is for the conveyance of groups of passengers on pre-arranged trips including special events with a chauffer driven vehicle.

6. A "special event" means a cultural, marriage, funerals, religious, sporting (supporters or participants), recreational event, or any entertainment, conference, exhibition or show, which is to occur or be held on a specific day or a number of specific consecutive days at a predetermined venue or venues.

7. The vehicle must be marked in the prescribed manner.

8. In the case of a long distance service the holder must keep in the vehicle a complete passenger list as prescribed,

namely, name of passenger, contact person, contact number and address.

9. The authority and conditions contained herein may be reviewed at any time.

NOTE: THESE CONDITIONS MUST BE DISPLAYED WITHIN THE VEHICLE AT ALL TIMES.

3	7 2) YK LENGWATHI TRAVELLING & TOURISEM (PTY) (LTD 2016/284747	/07 PRETORIA, 018	LLERIE STREET, DANVILLE, 33
not available	New OL	5) 1 x 4 (Seating)	
6)		Gazette Number:	NMBTSHW87 (26 Jul 2017)
7.1.) Proposed List 7.1.1.) Metered tax			
 7.1.1.1. Area of Operation - THE CONVEYANCE: METERED TAXI SERVICE. NATIONAL ROUTE CODE: BOARD ROUTE CODE: GPBRCMETYK DESTINATION: To Any Where in the Republic Of South Africa. ORIGIN: The Operator is allowed to start the journey from 190 BERGARTILLERIE ROAD, DANVILLE within TSHWANE Metropolitan Municipality. 			

DESCRIPTION: Conveyance of Metered Taxi passengers may stand for hire at a holding area as defined above and is available for hire by hailing, by telephone or by any other communication the Tshwane Metropolitan Area to anywhere

within the Boundaries of the Republic of South Africa.

TIME TABLES: Not Applicable

SERVICE CONDITIONS IMPOSED BY THE GAUTENG PROVINCIAL REGULATORY ENTITY:

1. This Operating License Is Subject To All Relevant Provisions Of The National Land Transport Act 05 Of 2009, The National Land Transport Regulations Of 2009, The Regulations Of Gauteng Public Transport Regulatory Entity Of 2011, National Road Traffic Act 93 Of 1996, Regulations In Terms Of The National Road Traffic Act, 1996 And All The By-Laws Relevant To The Local Authorities Where The Operator Operates.

2. A Valid Certificate Of Fitness (Cof) Must Be Submitted To The Gauteng Provincial Regulatory Entity. On An Annual Basis, That Is, One Year from the Date of Issue.

3. The Distinguishing Mark Issued With The Operating Licence Must Be Displayed On The Vehicle At All Times In The Manner Prescribed.

. The Operator Is Allowed To Operate A Public Transport Service By Means Of A Motor Vehicle Which Is Designed, Or Lawfully Adapted, In Compliance With The National Road Traffic Act, (Act No. 93 Of 1996), To Carry Fewer Than 7 Seated Persons, Including The Driver, Where That Vehicle:

(A) Is Available For Hire By Hailing, By Telephone Or Otherwise;

(B) May Stand For Hire At A Rank As Defined Above; And

(C) Is Equipped With A Sealed Meter Calibrated To The Specific Vehicle In Use, In Good Working Order, For The Purpose Of Determining The Fare Payable.

5. Metered Taxis May Leave Their Defined Areas of Operation If: They Carry the Same Passengers To and From Their Destinations or If The Taxi Returns Empty.

6. The Vehicle Must Be Marked In The Prescribed Manner.

7. The Vehicle That Was Approved for the Operations Shall Not Be Altered without the Gauteng Provincial Regulatory Entity's Approval.

A Metered Taxi May Be Operated At A Fare Not Determined By The Meter If The Fare For The Particular Journey Is Agreed Before The Journey Begins.

THE AUTHORITY AND CONDITIONS CONTAINED HEREIN MAY BE REVIEWED AT ANY TIME.

NOTE: THESE CONDITIONS MUST BE DISPLAYED WITHIN THE VEHICLE AT ALL TIMES. -

GPBRCMETYK(1205U812059J10254464)THE CONVEYANCE: METERED TAXI SERVICE.

NATIONAL ROUTE CODE:

BOARD ROUTE CODE: GPBRCMETYK

DESTINATION: To Any Where in the Republic Of South Africa.

ORIGIN: The Operator is allowed to start the journey from 190 BERGARTILLERIE ROAD, DANVILLE within TSHWANE Metropolitan Municipality.

DESCRIPTION: Conveyance of Metered Taxi passengers may stand for hire at a holding area as defined above and is available for hire by hailing, by telephone or by any other communication the Tshwane Metropolitan Area to anywhere within the Boundaries of the Republic of South Africa.

TIME TABLES: Not Applicable

SERVICE CONDITIONS IMPOSED BY THE GAUTENG PROVINCIAL REGULATORY ENTITY:

1. This Operating License Is Subject To All Relevant Provisions Of The National Land Transport Act 05 Of 2009, The National Land Transport Regulations Of 2009, The Regulations Of Gauteng Public Transport Regulatory Entity Of 2011, National Road Traffic Act 93 Of 1996, Regulations In Terms Of The National Road Traffic Act, 1996 And All The By-Laws Relevant To The Local Authorities Where The Operator Operates.

2. A Valid Certificate Of Fitness (Cof) Must Be Submitted To The Gauteng Provincial Regulatory Entity. On An Annual Basis, That Is, One Year from the Date of Issue.

3. The Distinguishing Mark Issued With The Operating Licence Must Be Displayed On The Vehicle At All Times In The Manner Prescribed.

. The Operator Is Allowed To Operate A Public Transport Service By Means Of A Motor Vehicle Which Is Designed, Or Lawfully Adapted, In Compliance With The National Road Traffic Act, (Act No. 93 Of 1996), To Carry Fewer Than 7 Seated Persons, Including The Driver, Where That Vehicle:

(A) Is Available For Hire By Hailing, By Telephone Or Otherwise;

(B) May Stand For Hire At A Rank As Defined Above; And

(C) Is Equipped With A Sealed Meter Calibrated To The Specific Vehicle In Use, In Good Working Order, For The Purpose Of Determining The Fare Payable.

5. Metered Taxis May Leave Their Defined Areas of Operation If: They Carry the Same Passengers To and From Their Destinations or If The Taxi Returns Empty.

6. The Vehicle Must Be Marked In The Prescribed Manner.

7. The Vehicle That Was Approved for the Operations Shall Not Be Altered without the Gauteng Provincial Regulatory Entity's Approval.

A Metered Taxi May Be Operated At A Fare Not Determined By The Meter If The Fare For The Particular Journey Is Agreed Before The Journey Begins.

THE AUTHORITY AND CONDITIONS CONTAINED HEREIN MAY BE REVIEWED AT ANY TIME. NOTE: THESE CONDITIONS MUST BE DISPLAYED WITHIN THE VEHICLE AT ALL TIMES.

8 MASHEGO 7907305357088

4) not available New OL

6)

3) NO 7 MANOTSHE STREET, ATTERIDGEVILLE, PRETORIA, 0008
5) 1 x 7 (Seating)
Gazette Number: NMBTSHW87 (26 Jul 2017)

- 7.1.) Proposed List of Routes
- 7.1.1.) Educational Transport
- 7.1.1.1. Lotus Gardens (Pretoria) (Origin), Pretoria Univ & Schools (Pretoria) (Destination) -

GPBRCEDUMASHEGO(1205TX1205NN00254895)THE CONVEYANCE OF EDUCATION SERVICES: NATIONAL ROUTE CODE:

BOARD ROUTE CODE: GPBRCEDUMASHEGO

DESTINATION: To DEHUIWEL PRIMARY SCHOOL and ELMAR TECHNICAL COLLEGE within Tshwane Metropolitan Municipality.

ORIGIN: From residential areas in 483 DIJON STREET, LOTUS GARDENS within Tshwane Metropolitan Municipality. DESCRIPTION: The Education service is specifically for the conveyance of learners, students, pre-school children, and supervisors between places of residence (their) and Education, institutions.

TIME TABLES: The schedules for this service are as follows:

DEPARTURE TIMES: 05H35 AM - 07h15 AM

RETURN TIMES: 13H00 PM - 15H45

DETAILED ROUTE DESCRIPTION: Departure from house no. 483 Dijon street Lotus Gradens and drive to 30 Amofolo street Saulsville at 5:45 and pick up one learner then drive to hose no. 43 in Mphalane street at 5:55 and pick up another learner then drive to Padi street at house no. 129 in atteridgevill to pick up a learner then drive to Mbolekwa street and pick up a learner at 6:15 then drive to Phala street at house no. 27 to pick up a learner then drive to house n0.38 in Matjie street and pick up the last learner at 6:30 then drive down via Church street and first drop at Dehuiwel primary school then go off to drop at Elmar Technical College in Rebecca street at 7:15. In the afternoon, pick up the learners at 13:00 using the same route back to the residential houses and drop off the last learner at 15:15

SERVICE CONDITIONS IMPOSED BY THE GAUTENG PROVINCIAL REGULATORY ENTITY:

1. This operating license is subject to all relevant provisions of the National Land Transport Act 05 of 2009, the National Land Transport Regulations of 2009, and the Regulations of Gauteng Public Transport Regulatory Entity of 2011, National Road Traffic Act 93 of 1996, Regulations in terms of the National Road Traffic Act, 1996 and all the by-laws relevant to the local authorities where the operator operates.

2. A valid certificate of fitness (COF) must be submitted to the Board on an annual basis, that is, one year from the date of issue.

3. The distinguishing mark issued with the operating licence must be displayed on the vehicle at all times in the manner prescribed.

4. The operator is also allowed to transport individuals or groups of passengers (Learners and educators) to and from their educational institution on unscheduled trips that are concerned exclusively with education-related activities.

5. The holder of this operating licence must have in their vehicle, at all times, a completed passenger list reflecting the name, contact person, contact number and address of each passenger.

6. The vehicle that was approved for the operations shall not be altered without the Gauteng Provincial Regulatory Entity approval.

7. The authority and conditions contained herein may be reviewed at any time.

NOTE: THESE CONDITIONS MUST BE DISPLAYED WITHIN THE VEHICLE AT ALL TIMES

1) AOGPGP0122429	2) MBULANA JOHANNES SEKHONDE	3) 4707 EXT 3, REFILWE, CULLINAN, 1003
3	5211185486089	
not available	New OL	5) 1 x 13 (Seating)
6)		Gazette Number: NMBTSHW87 (26 Jul 2017)

7.1.) Proposed List of Routes

7.1.1.) Educational Transport

7.1.1.1. CULLINAN MAIN TAXI RANK* (Origin), Pretoria Univ & Schools (Pretoria) (Destination) -

GPBRCEDUSEKHONDE(10020)F1205NN10253622)THE CONVEYANCE OF EDUCATION SERVICES:

NATIONAL ROUTE CODE: BOARD ROUTE CODE: GPBRCEDUSEKHONDE

DESTINATION: To SEDIBENG PRIMARY SCHOOL AND CHOKOE PRIMARY SCHOL within TSHWANE Metropolitan Municipality.

ORIGIN: From residential areas in CULLINAN in Tshwane metropolitan Municipality.

DESCRIPTION: The Education service is specifically for the conveyance of learners, students, pre-school children, and supervisors between places of residence (their) and Education, institutions.

TIME TABLES: The schedules for this service are as follows:

DEPARTURE TIMES: 06:45 AM TO 07 30AM

RETURN TIMES: 14:00PM AND 15:20 PM

DETAILED ROUTE DESCRIPTION:

Depart from house no: 4707 EXT 3 Refilwe at 06:45h00, driving to ext 9, turn right and right again at the stop sign, then turn left pass the soccer field and turn right to Maxindyani street, then turn left into Vumbhoni crescent to pick up learners then turn right to Mathokgo street then turn left to Amaqhina crescent proceed to Wild Rasin Street then turn left into Xidweta street to pick up learners proceed to and turn left to Amaqhina street to pick up a learner then drive to Vumboni crescent then turn right to pick up learners close to 3 big trees, then curve right to ext 10, pass the main gravel road, on the first street turn left to pick up 4 learners at the T-Junction and proceed straight with gravel road and turn left at the gate pass the soccer field drive into Rumo Drive in ext 3 at the library then turn left into Tswelopele proceed to

turn left Mthimunve street and drive on after the reservoir and network Ariel turn left to Jivane street to drop off the learners at Sedibeng Primary School at07:30 then proceed to and at the stop sign turn right to Masina street at the stop sign turn left pass ZCC drop off learners at Chokoe Primary School at 07:40. After school I pick up learners at Chokoe Primary school at 14:00 and at Sedibeng Primary School at 14:30 and the last learner is dropped off at 15:30and use the same route back home.

SERVICE CONDITIONS IMPOSED BY THE GAUTENG PROVINCIAL REGULATORY

ENTITY: 1. This operating license is subject to all relevant provisions of the National Land Transport Act 05 of 2009, the National Land Transport Regulations of 2009, and the Regulations of Gauteng Public Transport Regulatory Entity of 2011, National Road Traffic Act 93 of 1996, Regulations in terms of the National Road Traffic Act, 1996 and all the by-laws relevant to the local authorities where the operator operates.

2. A valid certificate of fitness (COF) must be submitted to the Board on an annual basis, that is, one year from the date of issue.

3. The distinguishing mark issued with the operating licence must be displayed on the vehicle at all times in the manner prescribed.

4. The operator is also allowed to transport individuals or groups of passengers (Learners and educators) to and from their educational institution on unscheduled trips that are concerned exclusively with education-related activities. 5. The holder of this operating licence must have in their vehicle, at all times, a completed passenger list reflecting the name, contact person, contact number and address of each passenger.

6. The vehicle that was approved for the operations shall not be altered without the Gauteng Provincial Regulatory Entity approval

7. The authority and conditions contained herein may be reviewed at any time.

NOTE: THESE CONDITIONS MUST BE DISPLAYED WITHIN THE VEHICLE AT ALL TIMES

7.1.2.) Charter service

7.1.2.1. Pretoria (Origin), Pretoria (Destination) - GPBRCCHARTER02(1100HM1100HM00210425)THE CONVEYANCE OF : CHARTER TYPE SERVICES.

NATIONAL ROUTE CODE:

BOARD ROUTE CODE: GPBRCCHARTER02

DESTINATION: To points with a common destination within the boundaries of the Republic of South Africa and back to points within the province of Gauteng.

ORIGIN: From points situated within the Province of Gauteng.

DESCRIPTION: Trips must be between points situated within the Province of Gauteng to points with a common destination within the boundaries of the Republic of South Africa and transporting the same group back to the starting points within the Province of Gauteng.

TIME-TABLE: Pre-arranged trips.

SERVICE CONDITIONS IMPOSED BY GAUTENG PROVINCIAL REGULATORY ENTITY :

1. This operating license is subject to all relevant provisions of the National Land Transport Act 05 of 2009, the National Land Transport Regulations of 2009, the Regulations of Gauteng Public Transport Regulatory Entity of 2011, National Road Traffic Act 93 of 1996, Regulations in terms of the National Road Traffic Act, 1996 and all the by-laws relevant to the local authority within the applicant's area of operation.

2. A valid certificate of fitness (COF) must be submitted to the Gauteng Provincial Regulatory Entity on an annual basis, that is, one year from the date of issue.

3. The vehicle that was approved for the operations shall not be altered without the approval of the Gauteng Provincial Regulatory Entity.

4. The distinguishing mark issued with the operating licence must be displayed on the vehicle at all times in the manner prescribed.

5. This service is for the conveyance of groups of passengers on pre-arranged trips including special events with a chauffer driven vehicle.

6. A "special event" means a cultural, marriage, funerals, religious, sporting (supporters or participants), recreational event, or any entertainment, conference, exhibition or show, which is to occur or be held on a specific day or a number of specific consecutive days at a predetermined venue or venues.

Gazette Number: NMBTSHW87 (26 Jul 2017)

7. The vehicle must be marked in the prescribed manner.

8. In the case of a long distance service the holder must keep in the vehicle a complete passenger list as prescribed, namely, name of passenger, contact person, contact number and address.

9. The authority and conditions contained herein may be reviewed at any time.

NOTE: THESE CONDITIONS MUST BE DISPLAYED WITHIN THE VEHICLE AT ALL TIMES.

1) AOGPGP012242	9 2) ELIZABETH NGWAKWANE KWINDA	3) 694 NICO SMITH STREET, RIETFONTEIN,
5	7701011087083	PRETORIA, 0084
4) not available	New OL	5) 1 x 21 (Seating)

4) not available New OL

6)

7.1.) Proposed List of Routes

7.1.1.) Charter service

7.1.1.1. Pretoria (Origin), Pretoria (Destination) - GPBRCCHARTER02(1100HM1100HM00210425)THE CONVEYANCE OF : CHARTER TYPE SERVICES.

NATIONAL ROUTE CODE:

BOARD ROUTE CODE: GPBRCCHARTER02

DESTINATION: To points with a common destination within the boundaries of the Republic of South Africa and back to points within the province of Gauteng.

ORIGIN: From points situated within the Province of Gauteng.

DESCRIPTION: Trips must be between points situated within the Province of Gauteng to points with a common

destination within the boundaries of the Republic of South Africa and transporting the same group back to the starting points within the Province of Gauteng.

TIME-TABLE: Pre-arranged trips.

SERVICE CONDITIONS IMPOSED BY GAUTENG PROVINCIAL REGULATORY ENTITY :

1. This operating license is subject to all relevant provisions of the National Land Transport Act 05 of 2009, the National Land Transport Regulations of 2009, the Regulations of Gauteng Public Transport Regulatory Entity of 2011, National Road Traffic Act 93 of 1996, Regulations in terms of the National Road Traffic Act, 1996 and all the by-laws relevant to the local authority within the applicant's area of operation.

2. A valid certificate of fitness (COF) must be submitted to the Gauteng Provincial Regulatory Entity on an annual basis, that is, one year from the date of issue.

3. The vehicle that was approved for the operations shall not be altered without the approval of the Gauteng Provincial Regulatory Entity.

4. The distinguishing mark issued with the operating licence must be displayed on the vehicle at all times in the manner prescribed.

5. This service is for the conveyance of groups of passengers on pre-arranged trips including special events with a chauffer driven vehicle.

6. A "special event" means a cultural, marriage, funerals, religious, sporting (supporters or participants), recreational event, or any entertainment, conference, exhibition or show, which is to occur or be held on a specific day or a number of specific consecutive days at a predetermined venue or venues.

7. The vehicle must be marked in the prescribed manner.

8. In the case of a long distance service the holder must keep in the vehicle a complete passenger list as prescribed, namely, name of passenger, contact person, contact number and address.

9. The authority and conditions contained herein may be reviewed at any time.

NOTE: THESE CONDITIONS MUST BE DISPLAYED WITHIN THE VEHICLE AT ALL TIMES.

1) AOGPGP0122429	2) S AND B PROJECTS (PTY) LTD	3) 19 DEO EXULI	ΓΟ, ANNLIN, PRETORIA, 0001
7	2012/077521/07		
not available	New OL	5) 1 x 4 (Seating)	
6)		Gazette Number:	NMBTSHW87 (26 Jul 2017)

7.1.) Proposed List of Routes

7.1.1.) Metered taxi

7.1.1.1. Area of Operation - THE CONVEYANCE: METERED TAXI SERVICE.

NATIONAL ROUTE CODE: BOARD ROUTE CODE: GPBRCMETANDB

DESTINATION: To Any Where in the Republic Of South Africa.

ORIGIN: The Operator is allowed to start the journey from 19 Deo Exulto, 10 Celery Street, ANNLIN within TSHWANE Metropolitan Municipality.

DESCRIPTION: Conveyance of Metered Taxi passengers may stand for hire at a holding area as defined above and is available for hire by hailing, by telephone or by any other communication the Tshwane Metropolitan Area to anywhere within the Boundaries of the Republic of South Africa.

TIME TABLES: Not Applicable

SERVICE CONDITIONS IMPOSED BY THE GAUTENG PROVINCIAL REGULATORY ENTITY:

1. This Operating License Is Subject To All Relevant Provisions Of The National Land Transport Act 05 Of 2009, The National Land Transport Regulations Of 2009, The Regulations Of Gauteng Public Transport Regulatory Entity Of 2011, National Road Traffic Act 93 Of 1996, Regulations In Terms Of The National Road Traffic Act, 1996 And All The By-Laws Relevant To The Local Authorities Where The Operator Operates.

2. A Valid Certificate Of Fitness (Cof) Must Be Submitted To The Gauteng Provincial Regulatory Entity. On An Annual Basis, That Is, One Year from the Date of Issue.

3. The Distinguishing Mark Issued With The Operating Licence Must Be Displayed On The Vehicle At All Times In The Manner Prescribed.

4. The Operator Is Allowed To Operate A Public Transport Service By Means Of A Motor Vehicle Which Is Designed, Or Lawfully Adapted, In Compliance With The National Road Traffic Act, (Act No. 93 Of 1996), To Carry Fewer Than 7 Seated Persons, Including The Driver, Where That Vehicle:

(A) Is Available For Hire By Hailing, By Telephone Or Otherwise;

(B) May Stand For Hire At A Rank As Defined Above; And

(C) Is Equipped With A Sealed Meter Calibrated To The Specific Vehicle In Use, In Good Working Order, For The Purpose Of Determining The Fare Payable.

5. Metered Taxis May Leave Their Defined Areas of Operation If: They Carry the Same Passengers To and From Their Destinations or If The Taxi Returns Empty.

6. The Vehicle Must Be Marked In The Prescribed Manner.

7. The Vehicle That Was Approved for the Operations Shall Not Be Altered without the Gauteng Provincial Regulatory Entity's Approval.

A Metered Taxi May Be Operated At A Fare Not Determined By The Meter If The Fare For The Particular Journey Is Agreed Before The Journey Begins.

THE AUTHORITY AND CONDITIONS CONTAINED HEREIN MAY BE REVIEWED AT ANY TIME.

NOTE: THESE CONDITIONS MUST BE DISPLAYED WITHIN THE VEHICLE AT ALL TIMES. -

GPBRCMETANDB(12056612059J10254872)THE CONVEYANCE: METERED TAXI SERVICE.

NATIONAL ROUTE CODE:

BOARD ROUTE CODE: GPBRCMETANDB

DESTINATION: To Any Where in the Republic Of South Africa.

ORIGIN: The Operator is allowed to start the journey from 19 Deo Exulto, 10 Celery Street, ANNLIN within TSHWANE Metropolitan Municipality.

DESCRIPTION: Conveyance of Metered Taxi passengers may stand for hire at a holding area as defined above and is available for hire by hailing, by telephone or by any other communication the Tshwane Metropolitan Area to anywhere within the Boundaries of the Republic of South Africa.

TIME TABLES: Not Applicable

SERVICE CONDITIONS IMPOSED BY THE GAUTENG PROVINCIAL REGULATORY ENTITY:

1. This Operating License Is Subject To All Relevant Provisions Of The National Land Transport Act 05 Of 2009, The National Land Transport Regulations Of 2009, The Regulations Of Gauteng Public Transport Regulatory Entity Of 2011, National Road Traffic Act 93 Of 1996, Regulations In Terms Of The National Road Traffic Act, 1996 And All The By-Laws Relevant To The Local Authorities Where The Operator Operates.

2. A Valid Certificate Of Fitness (Cof) Must Be Submitted To The Gauteng Provincial Regulatory Entity. On An Annual Basis, That Is, One Year from the Date of Issue.

3. The Distinguishing Mark Issued With The Operating Licence Must Be Displayed On The Vehicle At All Times In The Manner Prescribed.

4. The Operator Is Allowed To Operate A Public Transport Service By Means Of A Motor Vehicle Which Is Designed, Or Lawfully Adapted, In Compliance With The National Road Traffic Act, (Act No. 93 Of 1996), To Carry Fewer Than 7 Seated Persons, Including The Driver, Where That Vehicle:

(A) Is Available For Hire By Hailing, By Telephone Or Otherwise;

(B) May Stand For Hire At A Rank As Defined Above; And

(C) Is Equipped With A Sealed Meter Calibrated To The Specific Vehicle In Use, In Good Working Order, For The Purpose Of Determining The Fare Payable.

5. Metered Taxis May Leave Their Defined Areas of Operation If: They Carry the Same Passengers To and From Their Destinations or If The Taxi Returns Empty.

6. The Vehicle Must Be Marked In The Prescribed Manner.

7. The Vehicle That Was Approved for the Operations Shall Not Be Altered without the Gauteng Provincial Regulatory Entity's Approval.

A Metered Taxi May Be Operated At A Fare Not Determined By The Meter If The Fare For The Particular Journey Is Agreed Before The Journey Begins.

3) 3906 UNIT D EXT 6, TEMBA, HAMMANSKRAAL, 0407

NMBTSHW87 (26 Jul 2017)

THE AUTHORITY AND CONDITIONS CONTAINED HEREIN MAY BE REVIEWED AT ANY TIME.

NOTE: THESE CONDITIONS MUST BE DISPLAYED WITHIN THE VEHICLE AT ALL TIMES.

1) AOGPGP0122443 2) TIANE SAMUEL MOKOBANE 4 6602235740088

not available	New OL

6)

7.1.) Proposed List of Routes

7.1.1.) Charter service

7.1.1.1. Pretoria (Origin), Pretoria (Destination) - GPBRCCHARTER02(1100HM1100HM00210425)THE CONVEYANCE OF : CHARTER TYPE SERVICES.

NATIONAL ROUTE CODE:

BOARD ROUTE CODE:GPBRCCHARTER02

DESTINATION: To points with a common destination within the boundaries of the Republic of South Africa and back to points within the province of Gauteng.

5) 1 x 15 (Seating) Gazette Number:

ORIGIN: From points situated within the Province of Gauteng.

DESCRIPTION: Trips must be between points situated within the Province of Gauteng to points with a common destination within the boundaries of the Republic of South Africa and transporting the same group back to the starting points within the Province of Gauteng.

TIME-TABLE: Pre-arranged trips.

SERVICE CONDITIONS IMPOSED BY GAUTENG PROVINCIAL REGULATORY ENTITY :

1. This operating license is subject to all relevant provisions of the National Land Transport Act 05 of 2009, the National Land Transport Regulations of 2009, the Regulations of Gauteng Public Transport Regulatory Entity of 2011, National Road Traffic Act 93 of 1996, Regulations in terms of the National Road Traffic Act, 1996 and all the by-laws relevant to the local authority within the applicant's area of operation.

2. A valid certificate of fitness (COF) must be submitted to the Gauteng Provincial Regulatory Entity on an annual basis, that is, one year from the date of issue.

3. The vehicle that was approved for the operations shall not be altered without the approval of the Gauteng Provincial Regulatory Entity.

4. The distinguishing mark issued with the operating licence must be displayed on the vehicle at all times in the manner prescribed.

5. This service is for the conveyance of groups of passengers on pre-arranged trips including special events with a chauffer driven vehicle.

6. A "special event" means a cultural, marriage, funerals, religious, sporting (supporters or participants), recreational event, or any entertainment, conference, exhibition or show, which is to occur or be held on a specific day or a number of specific consecutive days at a predetermined venue or venues.

7. The vehicle must be marked in the prescribed manner.

8. In the case of a long distance service the holder must keep in the vehicle a complete passenger list as prescribed, namely, name of passenger, contact person, contact number and address.

The authority and conditions contained herein may be reviewed at any time.

NOTE: THESE CONDITIONS MUST BE DISPLAYED WITHIN THE VEHICLE AT ALL TIMES.

1) AOGPGP0122463 2) ALFRED JONAS BUTHELEZI
63) 6498 EXT 3, SOSHANGUVE, TSHWANE, 01524) not availableNew OL5) 1 x 6 (Seating)6)Gazette Number:NMBTSHW87 (26 Jul 2017)

7.1.) Proposed List of Routes

7.1.1.) Metered taxi

7.1.1.1. Area of Operation - The conveyance: Metered taxi service.

National Route code:

Board route code:

Destination: To any where in the Republic of South Africa. (This must be in accordance with the application made before the Gauteng Provincial Regulatory Entity.).

Origin: The operator is allowed to start the journey from AKASIA, WONDERPARK MALL IN TSHWANE METRO Description:

Time Tables: Not applicable

Service conditions imposed by the Gauteng Provincial Regulatory Entity:

1. This operating license is subject to all relevant provisions of the National Land Transport Act 05 of 2009, the National Land Transport Regulations of 2009, the Regulations of Gauteng Public Transport Regulatory Entity of 2011, National Road Traffic Act 93 of 1996, Regulations in terms of the National Road Traffic Act, 1996 and all the by-laws relevant to the local authorities where the operator operates.

2. A valid certificate of fitness (COF) must be submitted to the Gauteng Provincial Regulatory Entity., on an annual basis, that is, one year from the date of issue.

3. The distinguishing mark issued with the operating licence must be displayed on the vehicle at all times in the manner prescribed.

4. The operator is allowed to operate a public transport service by means of a motor vehicle which is designed, or lawfully adapted, in compliance with the National Road Traffic Act, (Act No. 93 of 1996), to carry fewer than 7 seated persons, including the driver, where that vehicle:

(a) is available for hire by hailing, by telephone or otherwise;

(b) may stand for hire at a rank as defined above; and

(c) is equipped with a sealed meter calibrated to the specific vehicle in use, in good working order, for the purpose of determining the fare payable.

5. Metered taxis may leave their defined areas of operation if:

They carry the same passengers to and from their destinations or if

the taxi returns empty.

6. The vehicle must be marked in the prescribed manner.

7. The vehicle that was approved for the operations shall not be altered without the Gauteng Provincial Regulatory Entity's approval.

8. A metered taxi may be operated at a fare not determined by the meter if the fare for the particular journey is agreed before the journey begins.

9. The authority and conditions contained herein may be reviewed at any time.

NOTE: THESE CONDITIONS MUST BE DISPLAYED WITHIN THE VEHICLE AT ALL TIMES. -

GPBRCMETAMC(1201GG1201GG00205429)The conveyance: Metered taxi service.

National Route code:

Board route code:

Destination: To any where in the Republic of South Africa. (This must be in accordance with the application made before the Gauteng Provincial Regulatory Entity.).

Origin: The operator is allowed to start the journey from AKASIA, WONDERPARK MALL IN TSHWANE METRO Description:

Time Tables: Not applicable

Service conditions imposed by the Gauteng Provincial Regulatory Entity:

1. This operating license is subject to all relevant provisions of the National Land Transport Act 05 of 2009, the National Land Transport Regulations of 2009, the Regulations of Gauteng Public Transport Regulatory Entity of 2011, National

Road Traffic Act 93 of 1996, Regulations in terms of the National Road Traffic Act, 1996 and all the by-laws relevant to the local authorities where the operator operates.

2. A valid certificate of fitness (COF) must be submitted to the Gauteng Provincial Regulatory Entity., on an annual basis, that is, one year from the date of issue.

3. The distinguishing mark issued with the operating licence must be displayed on the vehicle at all times in the manner prescribed.

4. The operator is allowed to operate a public transport service by means of a motor vehicle which is designed, or lawfully adapted, in compliance with the National Road Traffic Act, (Act No. 93 of 1996), to carry fewer than 7 seated persons, including the driver, where that vehicle:

(a) is available for hire by hailing, by telephone or otherwise;

(b) may stand for hire at a rank as defined above; and

(c) is equipped with a sealed meter calibrated to the specific vehicle in use, in good working order, for the purpose of determining the fare payable.

5. Metered taxis may leave their defined areas of operation if:

They carry the same passengers to and from their destinations or if

the taxi returns empty.

6. The vehicle must be marked in the prescribed manner.

7. The vehicle that was approved for the operations shall not be altered without the Gauteng Provincial Regulatory Entity's approval.

8. A metered taxi may be operated at a fare not determined by the meter if the fare for the particular journey is agreed before the journey begins.

9. The authority and conditions contained herein may be reviewed at any time.

NOTE: THESE CONDITIONS MUST BE DISPLAYED WITHIN THE VEHICLE AT ALL TIMES.

1) AOGPGP01224	163 2) ALFRED JONAS BUTHELEZI	3) 6498 EXT 3, SOSHANGUVE, TSHWANE, 0152
8	7204195581088	
4) not available	New OL	5) 1 x 6 (Seating)
6)		Gazette Number: NMBTSHW87 (26 Jul 2017)

7.1.) Proposed List of Routes

7.1.1.) Metered taxi

7.1.1.1. Area of Operation - The conveyance: Metered taxi service.

National Route code:

Board route code:

Destination: To any where in the Republic of South Africa. (This must be in accordance with the application made before the Gauteng Provincial Regulatory Entity.).

Origin: The operator is allowed to start the journey from AKASIA, WONDERPARK MALL IN TSHWANE METRO Description:

Time Tables: Not applicable

Service conditions imposed by the Gauteng Provincial Regulatory Entity:

1. This operating license is subject to all relevant provisions of the National Land Transport Act 05 of 2009, the National Land Transport Regulations of 2009, the Regulations of Gauteng Public Transport Regulatory Entity of 2011, National Road Traffic Act 93 of 1996, Regulations in terms of the National Road Traffic Act, 1996 and all the by-laws relevant to the local authorities where the operator operates.

2. A valid certificate of fitness (COF) must be submitted to the Gauteng Provincial Regulatory Entity., on an annual basis, that is, one year from the date of issue.

3. The distinguishing mark issued with the operating licence must be displayed on the vehicle at all times in the manner prescribed.

4. The operator is allowed to operate a public transport service by means of a motor vehicle which is designed, or lawfully adapted, in compliance with the National Road Traffic Act, (Act No. 93 of 1996), to carry fewer than 7 seated persons, including the driver, where that vehicle:

(a) is available for hire by hailing, by telephone or otherwise;

(b) may stand for hire at a rank as defined above; and

(c) is equipped with a sealed meter calibrated to the specific vehicle in use, in good working order, for the purpose of determining the fare payable.

5. Metered taxis may leave their defined areas of operation if:

They carry the same passengers to and from their destinations or if

the taxi returns empty.

6. The vehicle must be marked in the prescribed manner.

7. The vehicle that was approved for the operations shall not be altered without the Gauteng Provincial Regulatory Entity's approval.

8. A metered taxi may be operated at a fare not determined by the meter if the fare for the particular journey is agreed before the journey begins.

9. The authority and conditions contained herein may be reviewed at any time.

NOTE: THESE CONDITIONS MUST BE DISPLAYED WITHIN THE VEHICLE AT ALL TIMES. -

GPBRCMETAMC(1201GG1201GG00205429)The conveyance: Metered taxi service.

National Route code:

Board route code:

Destination: To any where in the Republic of South Africa. (This must be in accordance with the application made before the Gauteng Provincial Regulatory Entity.).

Origin: The operator is allowed to start the journey from AKASIA, WONDERPARK MALL IN TSHWANE METRO Description:

Time Tables: Not applicable

Service conditions imposed by the Gauteng Provincial Regulatory Entity:

1. This operating license is subject to all relevant provisions of the National Land Transport Act 05 of 2009, the National Land Transport Regulations of 2009, the Regulations of Gauteng Public Transport Regulatory Entity of 2011, National Road Traffic Act 93 of 1996, Regulations in terms of the National Road Traffic Act, 1996 and all the by-laws relevant to the local authorities where the operator operates.

2. A valid certificate of fitness (COF) must be submitted to the Gauteng Provincial Regulatory Entity., on an annual basis, that is, one year from the date of issue.

3. The distinguishing mark issued with the operating licence must be displayed on the vehicle at all times in the manner prescribed.

4. The operator is allowed to operate a public transport service by means of a motor vehicle which is designed, or lawfully adapted, in compliance with the National Road Traffic Act, (Act No. 93 of 1996), to carry fewer than 7 seated persons, including the driver, where that vehicle:

(a) is available for hire by hailing, by telephone or otherwise;

(b) may stand for hire at a rank as defined above; and

(c) is equipped with a sealed meter calibrated to the specific vehicle in use, in good working order, for the purpose of determining the fare payable.

5. Metered taxis may leave their defined areas of operation if:

They carry the same passengers to and from their destinations or if the taxi returns empty.

6. The vehicle must be marked in the prescribed manner.

7. The vehicle that was approved for the operations shall not be altered without the Gauteng Provincial Regulatory Entity's approval.

8. A metered taxi may be operated at a fare not determined by the meter if the fare for the particular journey is agreed before the journey begins.

9. The authority and conditions contained herein may be reviewed at any time.

NOTE: THESE CONDITIONS MUST BE DISPLAYED WITHIN THE VEHICLE AT ALL TIMES.

1) AOGPGP0122463 2) LETHLOGONOLO OSCAR 9 MOGOKONYANE 7907175409084 3) 1151 PEARL BUSH, EXT 4 TIMBERVATI, KARENPARK, 0182

4) not available New OL

6)

7.1.) Proposed List of Routes

7.1.1.) Metered taxi

7.1.1.1. Area of Operation - The conveyance: Metered taxi service.

National Route code:

Board route code:

Destination: To any where in the Republic of South Africa. (This must be in accordance with the application made before the Gauteng Provincial Regulatory Entity.).

5) 1 x 6 (Seating)

Gazette Number:

NMBTSHW87 (26 Jul 2017)

Origin: The operator is allowed to start the journey from AKASIA, WONDERPARK MALL IN TSHWANE METRO Description:

Time Tables: Not applicable

Service conditions imposed by the Gauteng Provincial Regulatory Entity:

1. This operating license is subject to all relevant provisions of the National Land Transport Act 05 of 2009, the National Land Transport Regulations of 2009, the Regulations of Gauteng Public Transport Regulatory Entity of 2011, National Road Traffic Act 93 of 1996, Regulations in terms of the National Road Traffic Act, 1996 and all the by-laws relevant to the local authorities where the operator operates.

2. A valid certificate of fitness (COF) must be submitted to the Gauteng Provincial Regulatory Entity., on an annual basis, that is, one year from the date of issue.

3. The distinguishing mark issued with the operating licence must be displayed on the vehicle at all times in the manner prescribed.

4. The operator is allowed to operate a public transport service by means of a motor vehicle which is designed, or lawfully adapted, in compliance with the National Road Traffic Act, (Act No. 93 of 1996), to carry fewer than 7 seated persons, including the driver, where that vehicle:

(a) is available for hire by hailing, by telephone or otherwise;

(b) may stand for hire at a rank as defined above; and

(c) is equipped with a sealed meter calibrated to the specific vehicle in use, in good working order, for the purpose of determining the fare payable.

5. Metered taxis may leave their defined areas of operation if:

They carry the same passengers to and from their destinations or if the taxi returns empty.

6. The vehicle must be marked in the prescribed manner.

7. The vehicle that was approved for the operations shall not be altered without the Gauteng Provincial Regulatory Entity's approval.

8. A metered taxi may be operated at a fare not determined by the meter if the fare for the particular journey is agreed before the journey begins.

9. The authority and conditions contained herein may be reviewed at any time.

NOTE: THESÉ CONDITIONS MUST BE DISPLAYED WITHIN THE VEHICLE AT ALL TIMES. -

GPBRCMETAMC(1201GG1201GG00205429)The conveyance: Metered taxi service.

National Route code:

Board route code:

Destination: To any where in the Republic of South Africa. (This must be in accordance with the application made before the Gauteng Provincial Regulatory Entity.).

Origin: The operator is allowed to start the journey from AKASIA, WONDERPARK MALL IN TSHWANE METRO Description:

Time Tables: Not applicable

Service conditions imposed by the Gauteng Provincial Regulatory Entity:

1. This operating license is subject to all relevant provisions of the National Land Transport Act 05 of 2009, the National Land Transport Regulations of 2009, the Regulations of Gauteng Public Transport Regulatory Entity of 2011, National Road Traffic Act 93 of 1996, Regulations in terms of the National Road Traffic Act, 1996 and all the by-laws relevant to the local authorities where the operator operates.

2. A valid certificate of fitness (COF) must be submitted to the Gauteng Provincial Regulatory Entity., on an annual basis, that is, one year from the date of issue.

3. The distinguishing mark issued with the operating licence must be displayed on the vehicle at all times in the manner prescribed.

4. The operator is allowed to operate a public transport service by means of a motor vehicle which is designed, or lawfully adapted, in compliance with the National Road Traffic Act, (Act No. 93 of 1996), to carry fewer than 7 seated persons, including the driver, where that vehicle:

(a) is available for hire by hailing, by telephone or otherwise;

(b) may stand for hire at a rank as defined above; and

(c) is equipped with a sealed meter calibrated to the specific vehicle in use, in good working order, for the purpose of determining the fare payable.

5. Metered taxis may leave their defined areas of operation if:

They carry the same passengers to and from their destinations or if

the taxi returns empty.

6. The vehicle must be marked in the prescribed manner.

7. The vehicle that was approved for the operations shall not be altered without the Gauteng Provincial Regulatory Entity's approval.

8. A metered taxi may be operated at a fare not determined by the meter if the fare for the particular journey is agreed before the journey begins.

0201

5) 1 x 6 (Seating)

Gazette Number:

3) 99 RIBBON STREET, THE ORCHARDS, TSHWANE,

NMBTSHW87 (26 Jul 2017)

9. The authority and conditions contained herein may be reviewed at any time.

NOTE: THESE CONDITIONS MUST BE DISPLAYED WITHIN THE VEHICLE AT ALL TIMES.

1) AOGPGP0122464 2) THATANO WALTER RANGAKA TW 0 5202126029088

4)	not available	New OL

6)

7.1.) Proposed List of Routes

7.1.1.) Metered taxi

7.1.1.1. Area of Operation - The conveyance: Metered taxi service.

National Route code:

Board route code:

Destination: To any where in the Republic of South Africa. (This must be in accordance with the application made before the Gauteng Provincial Regulatory Entity.).

Origin: The operator is allowed to start the journey from AKASIA, WONDERPARK MALL IN TSHWANE METRO Description:

Time Tables: Not applicable

Service conditions imposed by the Gauteng Provincial Regulatory Entity:

1. This operating license is subject to all relevant provisions of the National Land Transport Act 05 of 2009, the National Land Transport Regulations of 2009, the Regulations of Gauteng Public Transport Regulatory Entity of 2011, National Road Traffic Act 93 of 1996, Regulations in terms of the National Road Traffic Act, 1996 and all the by-laws relevant to the local authorities where the operator operates.

2. A valid certificate of fitness (COF) must be submitted to the Gauteng Provincial Regulatory Entity., on an annual basis, that is, one year from the date of issue.

3. The distinguishing mark issued with the operating licence must be displayed on the vehicle at all times in the manner prescribed.

4. The operator is allowed to operate a public transport service by means of a motor vehicle which is designed, or lawfully

adapted, in compliance with the National Road Traffic Act, (Act No. 93 of 1996), to carry fewer than 7 seated persons, including the driver, where that vehicle:

(a) is available for hire by hailing, by telephone or otherwise;

(b) may stand for hire at a rank as defined above; and

(c) is equipped with a sealed meter calibrated to the specific vehicle in use, in good working order, for the purpose of determining the fare payable.

5. Metered taxis may leave their defined areas of operation if:

They carry the same passengers to and from their destinations or if

the taxi returns empty.

6. The vehicle must be marked in the prescribed manner.

7. The vehicle that was approved for the operations shall not be altered without the Gauteng Provincial Regulatory Entity's approval.

8. A metered taxi may be operated at a fare not determined by the meter if the fare for the particular journey is agreed before the journey begins.

9. The authority and conditions contained herein may be reviewed at any time.

NOTE: THESE CONDITIONS MUST BE DISPLAYED WITHIN THE VEHICLE AT ALL TIMES. -

GPBRCMETAMC(1201GG1201GG00205429)The conveyance: Metered taxi service.

National Route code:

Board route code:

Destination: To any where in the Republic of South Africa. (This must be in accordance with the application made before the Gauteng Provincial Regulatory Entity.).

Origin: The operator is allowed to start the journey from AKASIA, WONDERPARK MALL IN TSHWANE METRO Description:

Time Tables: Not applicable

Service conditions imposed by the Gauteng Provincial Regulatory Entity:

1. This operating license is subject to all relevant provisions of the National Land Transport Act 05 of 2009, the National Land Transport Regulations of 2009, the Regulations of Gauteng Public Transport Regulatory Entity of 2011, National Road Traffic Act 93 of 1996, Regulations in terms of the National Road Traffic Act, 1996 and all the by-laws relevant to the local authorities where the operator operates.

2. A valid certificate of fitness (COF) must be submitted to the Gauteng Provincial Regulatory Entity., on an annual basis, that is, one year from the date of issue.

3. The distinguishing mark issued with the operating licence must be displayed on the vehicle at all times in the manner prescribed.

4. The operator is allowed to operate a public transport service by means of a motor vehicle which is designed, or lawfully adapted, in compliance with the National Road Traffic Act, (Act No. 93 of 1996), to carry fewer than 7 seated persons, including the driver, where that vehicle:

(a) is available for hire by hailing, by telephone or otherwise;

(b) may stand for hire at a rank as defined above; and

(c) is equipped with a sealed meter calibrated to the specific vehicle in use, in good working order, for the purpose of determining the fare payable.

5. Metered taxis may leave their defined areas of operation if:

They carry the same passengers to and from their destinations or if

the taxi returns empty.

6. The vehicle must be marked in the prescribed manner.

7. The vehicle that was approved for the operations shall not be altered without the Gauteng Provincial Regulatory Entity's approval.

8. A metered taxi may be operated at a fare not determined by the meter if the fare for the particular journey is agreed before the journey begins.

9. The authority and conditions contained herein may be reviewed at any time.

NOTE: THESE CONDITIONS MUST BE DISPLAYED WITHIN THE VEHICLE AT ALL TIMES.

1) AOGPGP0122464 2) BATENG JOSEPH SEFIKE 1 8610045568084	3) 116 BESEMBOK, AMANDASIG, TSHWANE, 0184
4) not available New OL6)	5) 1 x 6 (Seating) Gazette Number: NMBTSHW87 (26 Jul 2017)
7.4.) Draw and List of Davids a	

7.1.) Proposed List of Routes

7.1.1.) Metered taxi

7.1.1.1. Area of Operation - The conveyance: Metered taxi service.

National Route code:

Board route code:

Destination: To any where in the Republic of South Africa. (This must be in accordance with the application made before the Gauteng Provincial Regulatory Entity.).

Origin: The operator is allowed to start the journey from AKASIA, WONDERPARK MALL IN TSHWANE METRO Description:

Time Tables: Not applicable

Service conditions imposed by the Gauteng Provincial Regulatory Entity:

1. This operating license is subject to all relevant provisions of the National Land Transport Act 05 of 2009, the National Land Transport Regulations of 2009, the Regulations of Gauteng Public Transport Regulatory Entity of 2011, National Road Traffic Act 93 of 1996, Regulations in terms of the National Road Traffic Act, 1996 and all the by-laws relevant to the local authorities where the operator operates.

2. A valid certificate of fitness (COF) must be submitted to the Gauteng Provincial Regulatory Entity., on an annual basis, that is, one year from the date of issue.

3. The distinguishing mark issued with the operating licence must be displayed on the vehicle at all times in the manner prescribed.

4. The operator is allowed to operate a public transport service by means of a motor vehicle which is designed, or lawfully adapted, in compliance with the National Road Traffic Act, (Act No. 93 of 1996), to carry fewer than 7 seated persons, including the driver, where that vehicle:

(a) is available for hire by hailing, by telephone or otherwise;

(b) may stand for hire at a rank as defined above; and

(c) is equipped with a sealed meter calibrated to the specific vehicle in use, in good working order, for the purpose of determining the fare payable.

5. Metered taxis may leave their defined areas of operation if:

They carry the same passengers to and from their destinations or if

the taxi returns empty.

6. The vehicle must be marked in the prescribed manner.

7. The vehicle that was approved for the operations shall not be altered without the Gauteng Provincial Regulatory Entity's approval.

8. A metered taxi may be operated at a fare not determined by the meter if the fare for the particular journey is agreed before the journey begins.

9. The authority and conditions contained herein may be reviewed at any time.

NOTE: THESE CONDITIONS MUST BE DISPLAYED WITHIN THE VEHICLE AT ALL TIMES. -

GPBRCMETAMC(1201GG1201GG00205429)The conveyance: Metered taxi service.

National Route code:

Board route code:

Destination: To any where in the Republic of South Africa. (This must be in accordance with the application made before the Gauteng Provincial Regulatory Entity.).

Origin: The operator is allowed to start the journey from AKASIA, WONDERPARK MALL IN TSHWANE METRO Description:

Time Tables: Not applicable

Service conditions imposed by the Gauteng Provincial Regulatory Entity:

1. This operating license is subject to all relevant provisions of the National Land Transport Act 05 of 2009, the National Land Transport Regulations of 2009, the Regulations of Gauteng Public Transport Regulatory Entity of 2011, National Road Traffic Act 93 of 1996, Regulations in terms of the National Road Traffic Act, 1996 and all the by-laws relevant to the local authorities where the operator operates.

2. A valid certificate of fitness (COF) must be submitted to the Gauteng Provincial Regulatory Entity., on an annual basis, that is, one year from the date of issue.

3. The distinguishing mark issued with the operating licence must be displayed on the vehicle at all times in the manner prescribed.

4. The operator is allowed to operate a public transport service by means of a motor vehicle which is designed, or lawfully adapted, in compliance with the National Road Traffic Act, (Act No. 93 of 1996), to carry fewer than 7 seated persons, including the driver, where that vehicle:

(a) is available for hire by hailing, by telephone or otherwise;

(b) may stand for hire at a rank as defined above; and

(c) is equipped with a sealed meter calibrated to the specific vehicle in use, in good working order, for the purpose of determining the fare payable.

5. Metered taxis may leave their defined areas of operation if:

They carry the same passengers to and from their destinations or if

the taxi returns empty.

6. The vehicle must be marked in the prescribed manner.

7. The vehicle that was approved for the operations shall not be altered without the Gauteng Provincial Regulatory Entity's approval.

8. A metered taxi may be operated at a fare not determined by the meter if the fare for the particular journey is agreed before the journey begins.

9. The authority and conditions contained herein may be reviewed at any time.

NOTE: THESE CONDITIONS MUST BE DISPLAYED WITHIN THE VEHICLE AT ALL TIMES.

6)

7.1.) Proposed List of Routes

7.1.1.) Charter service

5) 1 x 71 (Seating) Gazette Number: NMBTSHW87 (26 Jul 2017)

 ¹⁾ AOGPGP0122468 2) SHOCKS BUS HIRE 2001/036474/23
 3) 150 BLOCK N, MABOPANE, PRETORIA, 0190

 2
 2

 4) not available
 New OL

 5) 1 x 71 (Seating)

7.1.1.1. Pretoria (Origin), Pretoria (Destination) - GPBRCCHARTER02(1100HM1100HM00210425)THE CONVEYANCE OF : CHARTER TYPE SERVICES.

NATIONAL ROUTE CODE:

BOARD ROUTE CODE: GPBRCCHARTER02

DESTINATION: To points with a common destination within the boundaries of the Republic of South Africa and back to points within the province of Gauteng.

ORIGIN: From points situated within the Province of Gauteng.

DESCRIPTION: Trips must be between points situated within the Province of Gauteng to points with a common destination within the boundaries of the Republic of South Africa and transporting the same group back to the starting points within the Province of Gauteng.

TIME-TABLE: Pre-arranged trips.

SERVICE CONDITIONS IMPOSED BY GAUTENG PROVINCIAL REGULATORY ENTITY :

1. This operating license is subject to all relevant provisions of the National Land Transport Act 05 of 2009, the National Land Transport Regulations of 2009, the Regulations of Gauteng Public Transport Regulatory Entity of 2011, National Road Traffic Act 93 of 1996, Regulations in terms of the National Road Traffic Act, 1996 and all the by-laws relevant to the local authority within the applicant's area of operation.

2. A valid certificate of fitness (COF) must be submitted to the Gauteng Provincial Regulatory Entity on an annual basis, that is, one year from the date of issue.

3. The vehicle that was approved for the operations shall not be altered without the approval of the Gauteng Provincial Regulatory Entity.

4. The distinguishing mark issued with the operating licence must be displayed on the vehicle at all times in the manner prescribed.

5. This service is for the conveyance of groups of passengers on pre-arranged trips including special events with a chauffer driven vehicle.

6. A "special event" means a cultural, marriage, funerals, religious, sporting (supporters or participants), recreational event, or any entertainment, conference, exhibition or show, which is to occur or be held on a specific day or a number of specific consecutive days at a predetermined venue or venues.

7. The vehicle must be marked in the prescribed manner.

8. In the case of a long distance service the holder must keep in the vehicle a complete passenger list as prescribed, namely, name of passenger, contact person, contact number and address.

9. The authority and conditions contained herein may be reviewed at any time.

NOTE: THESE CONDITIONS MUST BE DISPLAYED WITHIN THE VEHICLE AT ALL TIMES.

1) AOGPGP0122469 6	2) KWATHLANO SHUTTLE AND CHAUFFER SERVICES 2001/039226/2	,	ET, ARCADIA, PRETORIA, 0001
4) not available	New OL	5) 1 x 4 (Seating)	
6)		Gazette Number:	NMBTSHW87 (26 Jul 2017)
7.1.) Proposed List o			
7.1.1.) Scheduled se	rvice		
GPBRCSHL National Rou Board route Destination: trips). Origin: Preto Description: Tambo Inter Municipalitie Time Tables SERVICE C 1.This opera Land Transp Road Traffic the local aut 2.A valid cer that is, one y 3.The disting prescribed. 4.A predeter Provincial R 5.The vehicl 6.The vehicl approval. 7.The autho	code: GPBRCSHUTKWATHLANO Greater Tshwane Metro, Johannesburg Me Shuttle service means a public passenger r national Airport (on Pre-Arranged Trips) in the s, and GREATER TSHWANE Metropolitan : This is an unscheduled service on demand ONDITIONS IMPOSED BY THE GAUTENC ting license is subject to all relevant provision ort Regulations of 2009, the Regulations of Act 93 of 1996, Regulations in terms of the horities where the operator operates. tificate of fitness (COF) must be submitted the year from the date of issue. guishing mark issued with the operating licer mined tariff of (see attached Copy) per route egulatory Entity will be charged. e must be marked in the prescribed manner	The conveyance: Sh tro, Ekurhuleni Metro y) oad transport service he EKURHULENI an Municipality areas.(s d. 6 PUBLIC TRANSPC ons of the National Li Gauteng Public Tran National Road Traffi to the Gauteng Provi nce must be displaye e which is advertised in to be altered without reviewed at any time	and OR Tambo Airport (On Pre-Arranged e provided: in the following limited area: O.R. d JOHANNESBURG Metropolitan see attached Tariffs List) ORT REGULATORY ENTITY: and Transport Act 05 of 2009, the National hsport Regulatory Entity of 2011, National ic Act, 1996 and all the by-laws relevant to incial Regulatory Entity on an annual basis, ed on the vehicle at all times in the manner I at TSHWANE as approved by the Gauteng but the Gauteng Provincial Regulatory Entity e.

2			
4 1 1 1 1	2) KWATHLANO SHUTTLE AND CHAUFFER SERVICES 2001/03922		ET, ARCADIA, PRETORIA, 0001
not available	New OL	5) 1 x 13 (Seating)	
6)		Gazette Number:	NMBTSHW87 (26 Jul 2017)
7.1.) Proposed List of	of Routes		
7.1.1.) Scheduled se	ervice		
 7.1.1.) Scheduled service 7.1.1.1. Lynwood Park (Pretoria) (Origin), Johannesburg Other (Johannesburg South) (Destination) - GPBRCSHUTKWATHLANO(1205OJ12059J10254155)The conveyance: Shuttle service. National Route code: Board route code: GPBRCSHUTKWATHLANO Destination: Greater Tshwane Metro, Johannesburg Metro, Ekurhuleni Metro and OR Tambo Airport (On Pre-Arranged trips). Origin: Pretoria CBD (Tshwane Metropolitan Municipality) Description: Shuttle service means a public passenger road transport service provided: in the following limited area: O.R. Tambo International Airport (on Pre-Arranged Trips) in the EKURHULENI and JOHANNESBURG Metropolitan Municipalities, and GREATER TSHWANE Metropolitan Municipality areas.(see attached Tariffs List) Time Tables: This is an unscheduled service on demand. SERVICE CONDITIONS IMPOSED BY THE GAUTENG PUBLIC TRANSPORT REGULATORY ENTITY: 1.This operating license is subject to all relevant provisions of the National Land Transport Regulations of 2009, the Regulations of Gauteng Public Transport Regulatory Entity of 2011, National Road Traffic Act 93 of 1996, Regulations in terms of the National Road Traffic Act, 1996 and all the by-laws relevant to the local authorities where the operator operates. 2.A valid certificate of fitness (COF) must be submitted to the Gauteng Provincial Regulatory Entity on an annual basis, that is, one year from the date of issue. 3.The distinguishing mark issued with the operating licence must be displayed on the vehicle at all times in the manner prescribed. 4.A predetermined tariff of (see attached Copy) per route which is advertised at TSHWANE as approved by the Gauteng Provincial Regulatory Entity will be charged. 5.The vehicle must be marked in the prescribed manner. 6.The vehicle that was approved for the operations shall not be altered without the Gauteng Provincial Regulatory Entity 			
	rity and conditions contained herein may		
	ESE CONDITIONS MUST BE DISPLAYE		
NOTE. TH			LE AT ALL TIMES.
NOTE. III			LE AT ALL TIMES.
	2) KWATHLANO SHUTTLE AND CHAUFFER SERVICES 2001/03922	3) 227 HILL STRE	ET, ARCADIA, PRETORIA, 0001
 AOGPGP0122470 9 not available 	2) KWATHLANO SHUTTLE AND	3) 227 HILL STRE 6/23 5) 1 x 4 (Seating)	ET, ARCADIA, PRETORIA, 0001
1) AOGPGP012247(9	2) KWATHLANO SHUTTLE AND CHAUFFER SERVICES 2001/03922	3) 227 HILL STRE 16/23	
 AOGPGP0122470 9 not available 	2) KWATHLANO SHUTTLE AND CHAUFFER SERVICES 2001/03922 New OL	3) 227 HILL STRE 6/23 5) 1 x 4 (Seating)	ET, ARCADIA, PRETORIA, 0001
 AOGPGP0122470 9 not available 6) 	0 2) KWATHLANO SHUTTLE AND CHAUFFER SERVICES 2001/03922 New OL	3) 227 HILL STRE 6/23 5) 1 x 4 (Seating)	ET, ARCADIA, PRETORIA, 0001
 AOGPGP012247(9 not available 7.1.) Proposed List of 7.1.1.) Scheduled so 7.1.1.1. Lynwood Pa GPBRCSHU National Ro 	 2) KWATHLANO SHUTTLE AND CHAUFFER SERVICES 2001/03922 New OL of Routes ervice ark (Pretoria) (Origin), Johannesburg Othe JTKWATHLANO(1205OJ12059J1025415 ute code: 	3) 227 HILL STRE 6/23 5) 1 x 4 (Seating) Gazette Number: er (Johannesburg South	ET, ARCADIA, PRETORIA, 0001 NMBTSHW87 (26 Jul 2017) n) (Destination) -
 AOGPGP012247(9 not available 7.1.) Proposed List of 7.1.1.) Scheduled se 7.1.1.1. Lynwood Pa GPBRCSHI National Ro Board route Destination: trips). 	 2) KWATHLANO SHUTTLE AND CHAUFFER SERVICES 2001/03922 New OL of Routes ervice ark (Pretoria) (Origin), Johannesburg Othe JTKWATHLANO(12050J12059J1025416 ute code: code: GPBRCSHUTKWATHLANO Greater Tshwane Metro, Johannesburg 	 3) 227 HILL STRE 6/23 5) 1 x 4 (Seating) Gazette Number: er (Johannesburg South 55)The conveyance: Sh Metro, Ekurhuleni Metro 	ET, ARCADIA, PRETORIA, 0001 NMBTSHW87 (26 Jul 2017) n) (Destination) -
 AOGPGP012247(9 not available 7.1.) Proposed List of 7.1.1.) Scheduled set 7.1.1.1. Lynwood Pa GPBRCSHU National Ro Board route Destination: trips). Origin: Prete Description: Tambo Inter Municipalitie 	 D 2) KWATHLANO SHUTTLE AND CHAUFFER SERVICES 2001/03922 New OL of Routes pervice ark (Pretoria) (Origin), Johannesburg Othe JTKWATHLANO(12050J12059J1025415 ute code: code: GPBRCSHUTKWATHLANO Greater Tshwane Metro, Johannesburg pria CBD (Tshwane Metropolitan Municip Shuttle service means a public passenger national Airport (on Pre-Arranged Trips) i as, and GREATER TSHWANE Metropolit 	 3) 227 HILL STRE 5) 1 x 4 (Seating) Gazette Number: er (Johannesburg South 55)The conveyance: Sh Metro, Ekurhuleni Metro ality) er road transport service n the EKURHULENI ar an Municipality areas.(s 	ET, ARCADIA, PRETORIA, 0001 NMBTSHW87 (26 Jul 2017) n) (Destination) - uttle service. o and OR Tambo Airport (On Pre-Arranged e provided: in the following limited area: O.R. id JOHANNESBURG Metropolitan
 AOGPGP012247(9 not available r.1.) Proposed List of r.1.1) Scheduled so r.1.1.1. Lynwood Pa GPBRCSHU National Ro Board route Destination: trips). Origin: Pretor Description: Tambo Inter Municipalitie Time Tables SERVICE O 1.This opera Land Trans 	 D 2) KWATHLANO SHUTTLE AND CHAUFFER SERVICES 2001/03922 New OL of Routes ervice ark (Pretoria) (Origin), Johannesburg Othe JTKWATHLANO(1205OJ12059J1025415 ute code: code: GPBRCSHUTKWATHLANO Greater Tshwane Metro, Johannesburg pria CBD (Tshwane Metropolitan Municip, Shuttle service means a public passenge national Airport (on Pre-Arranged Trips) i es, and GREATER TSHWANE Metropolit s: This is an unscheduled service on dem ONDITIONS IMPOSED BY THE GAUTE ating license is subject to all relevant prov poort Regulations of 2009, the Regulations 	 3) 227 HILL STRE 3) 227 HILL STRE 5) 1 x 4 (Seating) Gazette Number: er (Johannesburg Soutt 55)The conveyance: Sh Metro, Ekurhuleni Metro ality) er road transport servica n the EKURHULENI ar an Municipality areas.(s and. NG PUBLIC TRANSPC isions of the National L of Gauteng Public Tran 	ET, ARCADIA, PRETORIA, 0001 NMBTSHW87 (26 Jul 2017) a) (Destination) - uttle service. b and OR Tambo Airport (On Pre-Arranged c provided: in the following limited area: O.R. d JOHANNESBURG Metropolitan see attached Tariffs List) DRT REGULATORY ENTITY: and Transport Act 05 of 2009, the National hsport Regulatory Entity of 2011, National
 AOGPGP0122470 not available not available 7.1.) Proposed List of 7.1.1.) Scheduled so 7.1.1.1. Lynwood Pa GPBRCSHU National Ro Board route Destination: trips). Origin: Preto Description: Tambo Inten Municipalitie Time Tables SERVICE O 1.This opera Land Transg Road Traffic the local aut 2.A valid ce 	 D 2) KWATHLANO SHUTTLE AND CHAUFFER SERVICES 2001/03922 New OL of Routes ervice ark (Pretoria) (Origin), Johannesburg Othe JTKWATHLANO(1205OJ12059J1025415 ute code: code: GPBRCSHUTKWATHLANO Greater Tshwane Metropolitan Municip. Shuttle service means a public passenge rnational Airport (on Pre-Arranged Trips) i es, and GREATER TSHWANE Metropolit s: This is an unscheduled service on dem GONDITIONS IMPOSED BY THE GAUTE ating license is subject to all relevant prov port Regulations of 2009, the Regulations c Act 93 of 1996, Regulations in terms of thorities where the operator operates. 	 3) 227 HILL STRE 3) 227 HILL STRE 5) 1 x 4 (Seating) Gazette Number: er (Johannesburg South 55)The conveyance: Sh Metro, Ekurhuleni Metro ality) er road transport service n the EKURHULENI ar an Municipality areas.(s and. NG PUBLIC TRANSPC isions of the National L of Gauteng Public Transport 	ET, ARCADIA, PRETORIA, 0001 NMBTSHW87 (26 Jul 2017) n) (Destination) - uttle service. o and OR Tambo Airport (On Pre-Arranged e provided: in the following limited area: O.R. d JOHANNESBURG Metropolitan see attached Tariffs List) DRT REGULATORY ENTITY: and Transport Act 05 of 2009, the National
 AOGPGP012247(9 not available 7.1.) Proposed List of 7.1.1.) Scheduled se 7.1.1.1. Lynwood Pa GPBRCSHU National Ro Board route Destination: trips). Origin: Prete Description: Tambo Inter Municipalitie Time Tables SERVICE O 1.This opera Land Transj Road Traffic the local au 2.A valid ce that is, one 	 D 2) KWATHLANO SHUTTLE AND CHAUFFER SERVICES 2001/03922 New OL of Routes pervice ark (Pretoria) (Origin), Johannesburg Othe JTKWATHLANO(12050J12059J1025415 ute code: code: GPBRCSHUTKWATHLANO Greater Tshwane Metro, Johannesburg pria CBD (Tshwane Metropolitan Municip Shuttle service means a public passenge national Airport (on Pre-Arranged Trips) i as, and GREATER TSHWANE Metropolit S: This is an unscheduled service on dem ONDITIONS IMPOSED BY THE GAUTE ating license is subject to all relevant prov port Regulations of 2009, the Regulations c Act 93 of 1996, Regulations in terms of i thorities where the operator operates. rtificate of fitness (COF) must be submitte year from the date of issue. 	 3) 227 HILL STRE 26/23 5) 1 x 4 (Seating) Gazette Number: er (Johannesburg South 55)The conveyance: Sh Metro, Ekurhuleni Metro ality) er road transport service n the EKURHULENI ar an Municipality areas.(s and. NG PUBLIC TRANSPC isions of the National L of Gauteng Public Traifier ed to the Gauteng Provi 	ET, ARCADIA, PRETORIA, 0001 NMBTSHW87 (26 Jul 2017) a) (Destination) - uttle service. b) and OR Tambo Airport (On Pre-Arranged c) provided: in the following limited area: O.R. d) JOHANNESBURG Metropolitan see attached Tariffs List) DRT REGULATORY ENTITY: and Transport Act 05 of 2009, the National hsport Regulatory Entity of 2011, National ic Act, 1996 and all the by-laws relevant to
 AOGPGP012247(9 not available 7.1.) Proposed List of 7.1.1) Scheduled se 7.1.1.1 Lynwood Pa GPBRCSHU National Ro Board route Destination: trips). Origin: Prete Description: Tambo Intel Municipalitie Time Tables SERVICE Of 1.This opera Land Transj Road Traffic the local au 2.A valid ce that is, one 3.The distin prescribed. 	 D 2) KWATHLANO SHUTTLE AND CHAUFFER SERVICES 2001/03922 New OL of Routes ervice ark (Pretoria) (Origin), Johannesburg Othe JTKWATHLANO(12050J12059J1025415 ute code: code: GPBRCSHUTKWATHLANO Greater Tshwane Metro, Johannesburg oria CBD (Tshwane Metropolitan Municip. Shuttle service means a public passenge rnational Airport (on Pre-Arranged Trips) i es, and GREATER TSHWANE Metropolita : This is an unscheduled service on dem CONDITIONS IMPOSED BY THE GAUTE ating license is subject to all relevant prov poort Regulations of 2009, the Regulations c Act 93 of 1996, Regulations in terms of thorities where the operator operates. rtificate of fitness (COF) must be submitte year from the date of issue. guishing mark issued with the operating license 	3) 227 HILL STRE 5) 1 x 4 (Seating) Gazette Number: er (Johannesburg South 55)The conveyance: Sh Metro, Ekurhuleni Metro ality) er road transport service n the EKURHULENI ar an Municipality areas.(s and. NG PUBLIC TRANSPC isions of the National L of Gauteng Public Traif the National Road Traff ed to the Gauteng Provi cence must be displayed	ET, ARCADIA, PRETORIA, 0001 NMBTSHW87 (26 Jul 2017) n) (Destination) - uttle service. o and OR Tambo Airport (On Pre-Arranged e provided: in the following limited area: O.R. d JOHANNESBURG Metropolitan see attached Tariffs List) DRT REGULATORY ENTITY: and Transport Act 05 of 2009, the National hsport Regulatory Entity of 2011, National ic Act, 1996 and all the by-laws relevant to ncial Regulatory Entity on an annual basis,

Provincial Regulatory Entity will be charged.

5. The vehicle must be marked in the prescribed manner.

6.The vehicle that was approved for the operations shall not be altered without the Gauteng Provincial Regulatory Entity approval.

7. The authority and conditions contained herein may be reviewed at any time.

NOTE: THESE CONDITIONS MUST BE DISPLAYED WITHIN THE VEHICLE AT ALL TIMES.

1) AOGPGP0122471 2) KWATHLANO SHUTTLE AND 3) 227 HILL STREET, ARCADIA, PRETORIA, 0001 CHAUFFER SERVICES 2001/039226/23 4) not available New OL 5) 1 x 4 (Seating) 6) Gazette Number: NMBTSHW87 (26 Jul 2017) 7.1.) Proposed List of Routes 7.1.1.) Scheduled service 7.1.1.1. Lynwood Park (Pretoria) (Origin), Johannesburg Other (Johannesburg South) (Destination) -GPBRCSHUTKWATHLANO(1205OJ12059J10254155)The conveyance: Shuttle service. National Route code: Board route code: GPBRCSHUTKWATHLANO Destination: Greater Tshwane Metro, Johannesburg Metro, Ekurhuleni Metro and OR Tambo Airport (On Pre-Arranged trips). Origin: Pretoria CBD (Tshwane Metropolitan Municipality) Description: Shuttle service means a public passenger road transport service provided: in the following limited area: O.R. Tambo International Airport (on Pre-Arranged Trips) in the EKURHULENI and JOHANNESBURG Metropolitan Municipalities, and GREATER TSHWANE Metropolitan Municipality areas.(see attached Tariffs List) Time Tables: This is an unscheduled service on demand. SERVICE CONDITIONS IMPOSED BY THE GAUTENG PUBLIC TRANSPORT REGULATORY ENTITY: 1. This operating license is subject to all relevant provisions of the National Land Transport Act 05 of 2009, the National Land Transport Regulations of 2009, the Regulations of Gauteng Public Transport Regulatory Entity of 2011, National Road Traffic Act 93 of 1996, Regulations in terms of the National Road Traffic Act, 1996 and all the by-laws relevant to the local authorities where the operator operates. 2.A valid certificate of fitness (COF) must be submitted to the Gauteng Provincial Regulatory Entity on an annual basis, that is, one year from the date of issue. 3. The distinguishing mark issued with the operating licence must be displayed on the vehicle at all times in the manner prescribed. 4.A predetermined tariff of (see attached Copy) per route which is advertised at TSHWANE as approved by the Gauteng Provincial Regulatory Entity will be charged. 5. The vehicle must be marked in the prescribed manner. 6. The vehicle that was approved for the operations shall not be altered without the Gauteng Provincial Regulatory Entity approval. 7. The authority and conditions contained herein may be reviewed at any time. NOTE: THESE CONDITIONS MUST BE DISPLAYED WITHIN THE VEHICLE AT ALL TIMES. 1) AOGPGP0122471 2) ON THE GO ALERT (PTY) LTD 3) 1589 BLOCK U, MABOPANE, PRETORIA, 0190 2014/091169/07 4) not available New OL 5) 1 x 15 (Seating) Gazette Number: NMBTSHW87 (26 Jul 2017) 6) 7.1.) Proposed List of Routes 7.1.1.) Charter service 7.1.1.1. Pretoria (Origin), Pretoria (Destination) - GPBRCCHARTER02(1100HM1100HM00210425)THE CONVEYANCE OF : CHARTER TYPE SERVICES. NATIONAL ROUTE CODE: BOARD ROUTE CODE: GPBRCCHARTER02 DESTINATION: To points with a common destination within the boundaries of the Republic of South Africa and back to points within the province of Gauteng. ORIGIN: From points situated within the Province of Gauteng. DESCRIPTION: Trips must be between points situated within the Province of Gauteng to points with a common destination within the boundaries of the Republic of South Africa and transporting the same group back to the starting points within the Province of Gauteng. TIME-TABLE: Pre-arranged trips. SERVICE CONDITIONS IMPOSED BY GAUTENG PROVINCIAL REGULATORY ENTITY : 1. This operating license is subject to all relevant provisions of the National Land Transport Act 05 of 2009, the National Land Transport Regulations of 2009, the Regulations of Gauteng Public Transport Regulatory Entity of 2011, National Road Traffic Act 93 of 1996, Regulations in terms of the National Road Traffic Act, 1996 and all the by-laws relevant to

the local authority within the applicant's area of operation. 2. A valid certificate of fitness (COF) must be submitted to the Gauteng Provincial Regulatory Entity on an annual basis, that is, one year from the date of issue. 3. The vehicle that was approved for the operations shall not be altered without the approval of the Gauteng Provincial Regulatory Entity 4. The distinguishing mark issued with the operating licence must be displayed on the vehicle at all times in the manner prescribed. 5. This service is for the conveyance of groups of passengers on pre-arranged trips including special events with a chauffer driven vehicle. 6. A "special event" means a cultural, marriage, funerals, religious, sporting (supporters or participants), recreational event, or any entertainment, conference, exhibition or show, which is to occur or be held on a specific day or a number of specific consecutive days at a predetermined venue or venues. 7. The vehicle must be marked in the prescribed manner. 8. In the case of a long distance service the holder must keep in the vehicle a complete passenger list as prescribed, namely, name of passenger, contact person, contact number and address. 9. The authority and conditions contained herein may be reviewed at any time. NOTE: THESE CONDITIONS MUST BE DISPLAYED WITHIN THE VEHICLE AT ALL TIMES. 1) AOGPGP0122474 2) KWATHLANO SHUTTLE AND 3) 227 HILL STREET, ARCADIA, PRETORIA, 0001 2 CHAUFFER SERVICES 2001/039226/23 4) not available New OL 5) 1 x 4 (Seating) Gazette Number: NMBTSHW87 (26 Jul 2017) 6) 7.1.) Proposed List of Routes 7.1.1.) Scheduled service 7.1.1.1. Lynwood Park (Pretoria) (Origin), Johannesburg Other (Johannesburg South) (Destination) -GPBRCSHUTKWATHLANO(1205OJ12059J10254155)The conveyance: Shuttle service. National Route code: Board route code: GPBRCSHUTKWATHLANO Destination: Greater Tshwane Metro, Johannesburg Metro, Ekurhuleni Metro and OR Tambo Airport (On Pre-Arranged trips). Origin: Pretoria CBD (Tshwane Metropolitan Municipality) Description: Shuttle service means a public passenger road transport service provided: in the following limited area: O.R. Tambo International Airport (on Pre-Arranged Trips) in the EKURHULENI and JOHANNESBURG Metropolitan Municipalities, and GREATER TSHWANE Metropolitan Municipality areas.(see attached Tariffs List) Time Tables: This is an unscheduled service on demand. SERVICE CONDITIONS IMPOSED BY THE GAUTENG PUBLIC TRANSPORT REGULATORY ENTITY: 1. This operating license is subject to all relevant provisions of the National Land Transport Act 05 of 2009, the National Land Transport Regulations of 2009, the Regulations of Gauteng Public Transport Regulatory Entity of 2011, National Road Traffic Act 93 of 1996, Regulations in terms of the National Road Traffic Act, 1996 and all the by-laws relevant to the local authorities where the operator operates. 2.A valid certificate of fitness (COF) must be submitted to the Gauteng Provincial Regulatory Entity on an annual basis, that is, one year from the date of issue. 3. The distinguishing mark issued with the operating licence must be displayed on the vehicle at all times in the manner prescribed. 4.A predetermined tariff of (see attached Copy) per route which is advertised at TSHWANE as approved by the Gauteng Provincial Regulatory Entity will be charged. 5. The vehicle must be marked in the prescribed manner. 6. The vehicle that was approved for the operations shall not be altered without the Gauteng Provincial Regulatory Entity approval. 7. The authority and conditions contained herein may be reviewed at any time. NOTE: THESE CONDITIONS MUST BE DISPLAYED WITHIN THE VEHICLE AT ALL TIMES. 1) AOGPGP0122474 2) KWATHLANO SHUTTLE AND 3) 227 HILL STREET, ARCADIA, PRETORIA, 0001 CHAUFFER SERVICES 2001/039226/23 6 4) not available New OI 5) 1 x 4 (Seating) Gazette Number: NMBTSHW87 (26 Jul 2017) 6) 7.1.) Proposed List of Routes 7.1.1.) Scheduled service 7.1.1.1. Lynwood Park (Pretoria) (Origin), Johannesburg Other (Johannesburg South) (Destination) -

C1.1.1. Lynwood Park (Pretoria) (Origin), Jonannesburg Other (Jonannesburg South) (Destination) GPBRCSHUTKWATHLANO(1205OJ12059J10254155)The conveyance: Shuttle service. National Route code: Board route code: GPBRCSHUTKWATHLANO

70

Destination: Greater Tshwane Metro, Johannesburg Metro, Ekurhuleni Metro and OR Tambo Airport (On Pre-Arranged trips).

Origin: Pretoria CBD (Tshwane Metropolitan Municipality)

Description: Shuttle service means a public passenger road transport service provided: in the following limited area: O.R. Tambo International Airport (on Pre-Arranged Trips) in the EKURHULENI and JOHANNESBURG Metropolitan Municipalities, and GREATER TSHWANE Metropolitan Municipality areas.(see attached Tariffs List) Time Tables: This is an unscheduled service on demand.

SERVICE CONDITIONS IMPOSED BY THE GAUTENG PUBLIC TRANSPORT REGULATORY ENTITY:

1. This operating license is subject to all relevant provisions of the National Land Transport Act 05 of 2009, the National Land Transport Regulations of 2009, the Regulations of Gauteng Public Transport Regulatory Entity of 2011, National Road Traffic Act 93 of 1996, Regulations in terms of the National Road Traffic Act, 1996 and all the by-laws relevant to the local authorities where the operator operates.

2.A valid certificate of fitness (COF) must be submitted to the Gauteng Provincial Regulatory Entity on an annual basis, that is, one year from the date of issue.

3. The distinguishing mark issued with the operating licence must be displayed on the vehicle at all times in the manner prescribed.

4.A predetermined tariff of (see attached Copy) per route which is advertised at TSHWANE as approved by the Gauteng Provincial Regulatory Entity will be charged.

5. The vehicle must be marked in the prescribed manner.

6. The vehicle that was approved for the operations shall not be altered without the Gauteng Provincial Regulatory Entity approval.

7. The authority and conditions contained herein may be reviewed at any time.

NOTE: THESE CONDITIONS MUST BE DISPLAYED WITHIN THE VEHICLE AT ALL TIMES.

 1) AOGPGP0122474 8	2) KWATHLANO SHUTTLE AND CHAUFFER SERVICES 2001/039226/2		ET, ARCADIA, PRETORIA, 0001
 4) not available 6) 	New OL	5) 1 x 13 (Seating) Gazette Number:	NMBTSHW87 (26 Jul 2017)
7.1.) Proposed List of 7.1.1.) Scheduled set			
GPBRCSHU National Rou Board route of Destination: 0 trips). Origin: Preto Description: 9 Tambo Interr Municipalities Time Tables: SERVICE CO 1.This operat Land Transpo Road Traffic the local auth 2.A valid cert that is, one y 3.The disting prescribed. 4.A predeterr Provincial Re 5.The vehicle 6.The vehicle approval. 7.The author	code: GPBRCSHUTKWATHLANO Greater Tshwane Metro, Johannesburg Met vria CBD (Tshwane Metropolitan Municipality	The conveyance: Shi tro, Ekurhuleni Metro () oad transport service the EKURHULENI an Municipality areas.(s I. PUBLIC TRANSPO ons of the National La Gauteng Public Trar National Road Traffi to the Gauteng Provin the must be displaye e which is advertised not be altered witho reviewed at any time	Autile service. and OR Tambo Airport (On Pre-Arranged a provided: in the following limited area: O.R. d JOHANNESBURG Metropolitan ee attached Tariffs List) ORT REGULATORY ENTITY: and Transport Act 05 of 2009, the National asport Regulatory Entity of 2011, National c Act, 1996 and all the by-laws relevant to incial Regulatory Entity on an annual basis, ed on the vehicle at all times in the manner at TSHWANE as approved by the Gauteng ut the Gauteng Provincial Regulatory Entity e.

1) AOGPGP0122474	2) KWATHLANO SHUTTLE AND	3) 227 HILL STRE	ET, ARCADIA, PRETORIA, 0001
9	CHAUFFER SERVICES 2001/039226/	23	
not available	New OL	5) 1 x 4 (Seating)	
6)		Gazette Number:	NMBTSHW87 (26 Jul 2017)

7.1.) Proposed List of Routes

7.1.1.) Scheduled service

7.1.1.1. Lynwood Park (Pretoria) (Origin), Johannesburg Other (Johannesburg South) (Destination) -

GPBRCSHUTKWATHLANO(12050J12059J10254155)The conveyance: Shuttle service.

National Route code:

Board route code: GPBRCSHUTKWATHLANO

Destination: Greater Tshwane Metro, Johannesburg Metro, Ekurhuleni Metro and OR Tambo Airport (On Pre-Arranged trips).

Origin: Pretoria CBD (Tshwane Metropolitan Municipality)

Description: Shuttle service means a public passenger road transport service provided: in the following limited area: O.R. Tambo International Airport (on Pre-Arranged Trips) in the EKURHULENI and JOHANNESBURG Metropolitan Municipalities, and GREATER TSHWANE Metropolitan Municipality areas.(see attached Tariffs List)

Time Tables: This is an unscheduled service on demand.

SERVICE CONDITIONS IMPOSED BY THE GAUTENG PUBLIC TRANSPORT REGULATORY ENTITY:

1. This operating license is subject to all relevant provisions of the National Land Transport Act 05 of 2009, the National Land Transport Regulations of 2009, the Regulations of Gauteng Public Transport Regulatory Entity of 2011, National Road Traffic Act 93 of 1996, Regulations in terms of the National Road Traffic Act, 1996 and all the by-laws relevant to the local authorities where the operator operates.

2.A valid certificate of fitness (COF) must be submitted to the Gauteng Provincial Regulatory Entity on an annual basis, that is, one year from the date of issue.

3. The distinguishing mark issued with the operating licence must be displayed on the vehicle at all times in the manner prescribed.

4.A predetermined tariff of (see attached Copy) per route which is advertised at TSHWANE as approved by the Gauteng Provincial Regulatory Entity will be charged.

5. The vehicle must be marked in the prescribed manner.

6. The vehicle that was approved for the operations shall not be altered without the Gauteng Provincial Regulatory Entity approval.

7. The authority and conditions contained herein may be reviewed at any time.

NOTE: THESE CONDITIONS MUST BE DISPLAYED WITHIN THE VEHICLE AT ALL TIMES.

1) AOGPGP012247	5 2) KWATHLANO SHUTTLE AND	3) 227 HILL STRE	ET, ARCADIA, PRETORIA, 0001
0	CHAUFFER SERVICES 2001/03922	6/23	
not available	New OL	5) 1 x 4 (Seating)	
6)		Gazette Number:	NMBTSHW87 (26 Jul 2017)

6)

7.1.) Proposed List of Routes

7.1.1.) Scheduled service

7.1.1.1. Lynwood Park (Pretoria) (Origin), Johannesburg Other (Johannesburg South) (Destination) -

GPBRCSHUTKWATHLANO(12050J12059J10254155)The conveyance: Shuttle service.

National Route code:

Board route code: GPBRCSHUTKWATHLANO

Destination: Greater Tshwane Metro, Johannesburg Metro, Ekurhuleni Metro and OR Tambo Airport (On Pre-Arranged trips).

Origin: Pretoria CBD (Tshwane Metropolitan Municipality)

Description: Shuttle service means a public passenger road transport service provided: in the following limited area: O.R. Tambo International Airport (on Pre-Arranged Trips) in the EKURHULENI and JOHANNESBURG Metropolitan Municipalities, and GREATER TSHWANE Metropolitan Municipality areas (see attached Tariffs List) Time Tables: This is an unscheduled service on demand.

SERVICE CONDITIONS IMPOSED BY THE GAUTENG PUBLIC TRANSPORT REGULATORY ENTITY:

1. This operating license is subject to all relevant provisions of the National Land Transport Act 05 of 2009, the National Land Transport Regulations of 2009, the Regulations of Gauteng Public Transport Regulatory Entity of 2011, National Road Traffic Act 93 of 1996, Regulations in terms of the National Road Traffic Act, 1996 and all the by-laws relevant to the local authorities where the operator operates.

2.A valid certificate of fitness (COF) must be submitted to the Gauteng Provincial Regulatory Entity on an annual basis, that is, one year from the date of issue.

3. The distinguishing mark issued with the operating licence must be displayed on the vehicle at all times in the manner prescribed.

4.A predetermined tariff of (see attached Copy) per route which is advertised at TSHWANE as approved by the Gauteng Provincial Regulatory Entity will be charged.

5. The vehicle must be marked in the prescribed manner.

6. The vehicle that was approved for the operations shall not be altered without the Gauteng Provincial Regulatory Entity approval.

7. The authority and conditions contained herein may be reviewed at any time.

NOTE: THESE CONDITIONS MUST BE DISPLAYED WITHIN THE VEHICLE AT ALL TIMES.

1) AOGPGP0122475 2) KWATHLANO SHUTTLE AND 3) 227 HILL STREET, ARCADIA, PRETORIA, 0001 2 CHAUFFER SERVICES 2001/039226/23
4) not available New OL 5) 1 x 4 (Seating) 6) Gazette Number: NMBTSHW87 (26 Jul 2017)
7.1.) Proposed List of Routes7.1.1.) Scheduled service
 7.1.1.1. Lynwood Park (Pretoria) (Origin), Johannesburg Other (Johannesburg South) (Destination) - GPBRCSHUTKWATHLANO(12050J12059J10254155)The conveyance: Shuttle service. National Route code: Board route code: GPBRCSHUTKWATHLANO Destination: Greater Tshwane Metro, Johannesburg Metro, Ekurhuleni Metro and OR Tambo Airport (On Pre-Arranged trips). Origin: Pretoria CBD (Tshwane Metropolitan Municipality) Description: Shuttle service means a public passenger road transport service provided: in the following limited area: O.R. Tambo International Airport (on Pre-Arranged Trips) in the EKURHULENI and JOHANNESBURG Metropolitan Municipalities, and GREATER TSHWANE Metropolitan Municipality areas.(see attached Tariffs List) Time Tables: This is an unscheduled service on demand. SERVICE CONDITIONS IMPOSED BY THE GAUTENG PUBLIC TRANSPORT REGULATORY ENTITY: 1.This operating license is subject to all relevant provisions of the National Land Transport Act 05 of 2009, the National Land Transport Regulations of 2009, the Regulations of Gauteng Public Transport Regulatory Entity of 2011, National Road Traffic Act 93 of 1996, Regulations in terms of the National Road Traffic Act, 1996 and all the by-laws relevant to the local authorities where the operator operaters. 2.A valid certificate of fitness (COF) must be submitted to the Gauteng Provincial Regulatory Entity on an annual basis, that is, one year from the date of issue. 3.The distinguishing mark issued with the operating licence must be displayed on the vehicle at all times in the manner prescribed. 4.A predetermined tariff of (see attached Copy) per route which is advertised at TSHWANE as approved by the Gauteng Provincial Regulatory Entity will be charged. 5.The vehicle must be marked in the prescribed manner. 6.The vehicle must be marked in the prescribed manner. 7.The authority and conditions contained herein may be reviewed at any time. NOTE: THESE CONDITIONS MUST BE DISPLAYED W
1) AOGPGP0122475 2)KWATHLANO SHUTTLE AND CHAUFFER SERVICES 2001/039226/233) 227 HILL STREET, ARCADIA, PRETORIA, 00016CHAUFFER SERVICES 2001/039226/234) not availableNew OL5) 1 x 4 (Seating)
6) Gazette Number: NMBTSHW87 (26 Jul 2017)
7.1.) Proposed List of Routes 7.1.1.) Scheduled service
 7.1.1.1. Lynwood Park (Pretoria) (Origin), Johannesburg Other (Johannesburg South) (Destination) - GPBRCSHUTKWATHLANO(1205OJ12059J10254155)The conveyance: Shuttle service. National Route code: Board route code: GPBRCSHUTKWATHLANO Destination: Greater Tshwane Metro, Johannesburg Metro, Ekurhuleni Metro and OR Tambo Airport (On Pre-Arranged
trips). Origin: Pretoria CBD (Tshwane Metropolitan Municipality) Description: Shuttle service means a public passenger road transport service provided: in the following limited area: O.R. Tambo International Airport (on Pre-Arranged Trips) in the EKURHULENI and JOHANNESBURG Metropolitan Municipalities, and GREATER TSHWANE Metropolitan Municipality areas.(see attached Tariffs List)
lime Lables: This is an unscheduled service on demand.
Time Tables: This is an unscheduled service on demand. SERVICE CONDITIONS IMPOSED BY THE GAUTENG PUBLIC TRANSPORT REGULATORY ENTITY: 1.This operating license is subject to all relevant provisions of the National Land Transport Act 05 of 2009, the National Land Transport Regulations of 2009, the Regulations of Gauteng Public Transport Regulatory Entity of 2011, National Road Traffic Act 93 of 1996, Regulations in terms of the National Road Traffic Act, 1996 and all the by-laws relevant to the local authorities where the operator operates. 2 A valid certificate of fitness (COE) must be submitted to the Gauteng Provincial Regulatory Entity on an annual basis
 SERVICE CONDITIONS IMPOSED BY THE GAUTENG PUBLIC TRANSPORT REGULATORY ENTITY: 1. This operating license is subject to all relevant provisions of the National Land Transport Act 05 of 2009, the National Land Transport Regulations of 2009, the Regulations of Gauteng Public Transport Regulatory Entity of 2011, National Road Traffic Act 93 of 1996, Regulations in terms of the National Road Traffic Act, 1996 and all the by-laws relevant to the local authorities where the operator operates. 2.A valid certificate of fitness (COF) must be submitted to the Gauteng Provincial Regulatory Entity on an annual basis, that is, one year from the date of issue. 3. The distinguishing mark issued with the operating licence must be displayed on the vehicle at all times in the manner
 SERVICE CONDITIONS IMPOSED BY THE GAUTENG PUBLIC TRANSPORT REGULATORY ENTITY: 1. This operating license is subject to all relevant provisions of the National Land Transport Act 05 of 2009, the National Land Transport Regulations of 2009, the Regulations of Gauteng Public Transport Regulatory Entity of 2011, National Road Traffic Act 93 of 1996, Regulations in terms of the National Road Traffic Act, 1996 and all the by-laws relevant to the local authorities where the operator operates. 2.A valid certificate of fitness (COF) must be submitted to the Gauteng Provincial Regulatory Entity on an annual basis, that is, one year from the date of issue. 3. The distinguishing mark issued with the operating licence must be displayed on the vehicle at all times in the manner prescribed. 4.A predetermined tariff of (see attached Copy) per route which is advertised at TSHWANE as approved by the Gauteng Provincial Regulatory Entity will be charged.
 SERVICE CONDITIONS IMPOSED BY THE GAUTENG PUBLIC TRANSPORT REGULATORY ENTITY: 1. This operating license is subject to all relevant provisions of the National Land Transport Act 05 of 2009, the National Land Transport Regulations of 2009, the Regulations of Gauteng Public Transport Regulatory Entity of 2011, National Road Traffic Act 93 of 1996, Regulations in terms of the National Road Traffic Act, 1996 and all the by-laws relevant to the local authorities where the operator operates. 2.A valid certificate of fitness (COF) must be submitted to the Gauteng Provincial Regulatory Entity on an annual basis, that is, one year from the date of issue. 3. The distinguishing mark issued with the operating licence must be displayed on the vehicle at all times in the manner prescribed. 4.A predetermined tariff of (see attached Copy) per route which is advertised at TSHWANE as approved by the Gauteng

approval. 7.The authority and conditions contained herein may be reviewed at any time. NOTE: THESE CONDITIONS MUST BE DISPLAYED WITHIN THE VEHICLE AT ALL TIMES.

1) AOGPGP0122475 2) KWATHLANO SHUTTLE AND 7 CHAUFFER SERVICES 2001/039226/	3) 227 HILL STREET, ARCADIA, PRETORIA, 0001 /23
4) not available New OL	5) 1 x 4 (Seating)
6)	Gazette Number: NMBTSHW87 (26 Jul 2017)
0)	
7.1.) Proposed List of Routes	
7.1.1.) Scheduled service	
,	
7.1.1.1. Lynwood Park (Pretoria) (Origin), Johannesburg Other	
GPBRCSHUTKWATHLANO(1205OJ12059J10254155)) ne conveyance: Shuttle service.
National Route code:	
Board route code: GPBRCSHUTKWATHLANO	star Elevelació Mater and OD Taraka Aireat (On Des Arranges)
	etro, Ekurhuleni Metro and OR Tambo Airport (On Pre-Arranged
trips).	
Origin: Pretoria CBD (Tshwane Metropolitan Municipali	
	road transport service provided: in the following limited area: O.R.
	the EKURHULENI and JOHANNESBURG Metropolitan
Municipalities, and GREATER TSHWANE Metropolitan	
Time Tables: This is an unscheduled service on deman	
SERVICE CONDITIONS IMPOSED BY THE GAUTEN	
	ions of the National Land Transport Act 05 of 2009, the National
	f Gauteng Public Transport Regulatory Entity of 2011, National
	e National Road Traffic Act, 1996 and all the by-laws relevant to
the local authorities where the operator operates.	
	to the Gauteng Provincial Regulatory Entity on an annual basis,
that is, one year from the date of issue.	
5 5 1 5	ence must be displayed on the vehicle at all times in the manner
prescribed.	
	te which is advertised at TSHWANE as approved by the Gauteng
Provincial Regulatory Entity will be charged.	
5. The vehicle must be marked in the prescribed manne	
	Il not be altered without the Gauteng Provincial Regulatory Entity
approval.	
7. The authority and conditions contained herein may be	
NOTE: THESE CONDITIONS MUST BE DISPLAYED	WITHIN THE VEHICLE AT ALL TIMES.

PORT ELIZABETH

Address to which representations must be submitted: The Secretary, Local Road Transportation Board, Private Bag X6010, Port Elizabeth, 6056, and the respective applicant.

Adres waarheen vertoë gerig moet word: Die Sekretaris, Plaaslike Padvervoerraad, Privaat Sak X6010, Port Elizabeth, 6056, en die betrokke applikant.

Full particulars in respect of each application are open to inspection at the Local Road Transportation Board's office.

Volle besonderhede ten opsigte van elke aansoek lê ter insae by die Plaaslike Padvervoerraad se kantoor.

GGECWD265					
1) AOECWDLB1358 2) SIDNEY JAMES HOLLAND 09 6303165184088	 3) 43 McHARDY AVENUE, STEYTLER TOWNSHIP, PORT ELIZABETH, 6001 5) 4 x 2 (20 ether) 				
4) LECWDLB41601 Transfer of OL6)	5) 1 x 6 (Seating) Gazette Number: GGECWD265 (12 Aug 2017)				
7.1.) Proposed List of Routes7.1.1.) Metered taxi					
ELIZABETH TO POINTS SITUATED WITHIN THE RE ECBRCWDMCAB001(ECECBRCWDMCAB0128721)	IN THE NELSON MANDELA METROPOLITAN AREA OF PORT PUBLIC OF SOUTH AFRICA AND RETURN FROM POINTS SITUATED WITHIN THE NELSON MANDELA OINTS SITUATED WITHIN THE REPUBLIC OF SOUTH AFRICA				
1) AOECWDLB1359 2) Tulani Martin Qeqe 7210095501084 18	3) 6 ELLES MERE, MONTMEDY ROAD, PORT ELIZABETH, 6000				
 not available New OL 6) 	5) 1 x 4 (Seating) Gazette Number: GGECWD265 (12 Aug 2017)				
7.1.) Proposed List of Routes7.1.1.) Metered taxi					
ELIZABETH TO POINTS SITUATED WITHIN THE PR ECBRCWDMCAB002(ECECBRCWDMCAB0128722)	IN THE NELSON MANDELA METROPOLITAN AREA OF PORT ROVINCE OF THE EASTERN CAPE AND RETURN FROM POINTS SITUATED WITHIN THE NELSON MANDELA OINTS SITUATED WITHIN THE PROVINCE OF THE EASTERN				
1) AOECWDLB1359 2) GART BERTRAM UITHALER 24 7604295218087	3) 9 KIDO CRESCENT, EXT 21, CHATTY, 6059				
4) LECWDLB21695 Transfer of OL6)	5) 1 x 4 (Seating) Gazette Number: GGECWD265 (12 Aug 2017)				
7.1.) Proposed List of Routes7.1.1.) Metered taxi					
ELIZABETH TO POINTS SITUATED WITHIN THE PR ECBRCWDMCAB002(ECECBRCWDMCAB0128722)	IN THE NELSON MANDELA METROPOLITAN AREA OF PORT ROVINCE OF THE EASTERN CAPE AND RETURN FROM POINTS SITUATED WITHIN THE NELSON MANDELA OINTS SITUATED WITHIN THE PROVINCE OF THE EASTERN				
1) AOECWDLB1359 2) GART BERTRAM UITHALER 25 7604295218087	3) 9 KIDO CRESCENT, EXT 21, CHATTY, 6059				
 4) LECWDLB20602 Transfer of OL 6) 	5) 1 x 4 (Seating) Gazette Number: GGECWD265 (12 Aug 2017)				
7.1.) Proposed List of Routes7.1.1.) Metered taxi					
ELIZABETH TO POINTS SITUATED WITHIN THE PR ECBRCWDMCAB002(ECECBRCWDMCAB0128722)	IN THE NELSON MANDELA METROPOLITAN AREA OF PORT ROVINCE OF THE EASTERN CAPE AND RETURN FROM POINTS SITUATED WITHIN THE NELSON MANDELA OINTS SITUATED WITHIN THE PROVINCE OF THE EASTERN				
1) AOECWDLB1359 2) MC FULA 8906205349087 32	3) 07 KULA STREET, KWANOBUHLE, UITENHAGE, 6242 Uitenhage and District Taxi Association				
 not available New OL Uitenhage and District Taxi Association PO Box 1330, Uitenhage, Uitenhage, 6230 	5) 1 x 13 (Seating) Gazette Number: GGECWD265 (12 Aug 2017)				

7.1.) Proposed List of Routes

7.1.1.) Minibus taxi-type service

7.1.1.1. Uitenhage (Origin), Uitenhage (Destination) - ecbrcwd375(3100L93100L900045813)a) From Durban Str Taxi Rank into Durban Str into Magennis Str into MelBrookes Ave cross the bridge into Matanzima Rd into Ponana Tini Rd into Zinto Str cross Pityana Str into Mondile Rd, join Ponana Tini Rd again and return via the same route.

b) From Durban Str Taxi Rank into Durban Str into Magennis Str into MelBrookes Ave cross the bridge into Matanzima Rd into Ponana Tini Rd into Mondile rd into Pilani Ntsiko Rd into Ngeyakhe Str into 1st Ave into Pilani Ntsiko Rd into Lawrence Vingi Rd into Ponana Tini Rd and return via the same route.

c) From Durban Str Taxi Rank into Durban Str into Magennis Str into MelBrookes Ave cross the bridge into Matanzima Rd into Ponana Tini Rd into Mbengo Rd into Pilani Ntsiko Rd into Lawrence Vinqi into Ponana Tini Rd and return via the same route.

d) From Durban Str Taxi Rank into Durban Str into Magennis Str into MelBrooks Ave cross the bridge into Matanzima Rd into Ponana Tini Rd into Mondile str into Makapa Str into Dlala Str into Ponana Tini Rd and return via the same route

or

From Makapa Str into Nyanda Str into Nxarane Str cross Pityana Str into Ponana Tini Rd and return to Durban Str Taxi Rank.

7.1.1.2. Uitenhage (Origin), Uitenhage (Destination) - ecbrcwd376(3100L93100L900045814)a) From Durban Str Taxi Rank into Durban Str into Magennis Rd into MelBrooks Rd into Matanzima Rd into Kama Str into Ngangelizwe into Ndlambe into Potao Str into Tshiwo Str into Phalo Str into Khozi into Hlungulu into Hintsa into Phalo Str into Matanzima Rd into Nkulu Str into Siwasa Str into Siwani into Tyhulu Str into Rayi Str into Relu Str joining Bucwa Str into Kwinana Str into Lindani Cresc then into Mabandla Square and return via the same route.

b) From Durban Str Taxi Rank into Durban Str into Magennis Rd into Melbrooks Rd into Matanzima Rd into Mabandla Rd into Bantom Str cross Bucwa Str then cross Nkohli Str then cross Zolile Nogcazi Str down into Bantom to the end of Tyok's ville, then into Helen Joseph into Philemon Kona into Fundam into Bucwa into Kwinana into Lindani Cresc into Mabandla Square and return via the same route.

- 7.1.1.3. Uitenhage (Origin), Kirkwood (Destination) ecbrcwd377(3100L931009Q10045815)From Durban Str Taxi Rank, Uitenhage into lower Drostdy join Caledon into Church Str then Graaff-Reinet Rd, turn onto R75 to Moses Mabida taxi rank, Kirkwood (pick up & drop off) and return via the same route. Or alternatively via Addo taxi rank.
- 7.1.1.4. Uitenhage (Origin), Port Elizabeth (Destination) ecbrcwd378(3100L93100NP00045816)From Durban Str Taxi Rank, Uitenhage into Durban Str into Algoa Rd via Despatch join R75 then into Uitenhage Road via Kwamagxaki and Kwadwesi then into Govan Mbeki ave into Holland Str into Strand Str Taxi Rank, Port Elizabeth and return via the same route.
- 7.1.1.5. Uitenhage (Origin), Njoli Square (Nelson Mandela Rural) (Destination) ecbrcwd379(3100L93209UO00045817)From Durban Str Taxi Rank, Uitenhage into Durban Str into Algoa Rd via Despatch, join R75 into Ralo then into Koyana then into Njoli Square taxi rank and return via Daku Rd, Struandale Rd, Koyana Str and join R75 back to Durban Str Taxi Rank, Uitenhage.
- 7.1.1.6. Uitenhage (Origin), Uitenhage (Destination) ecbrcwd380(3100L93100L900045818)From Durban Str Taxi rank into Durban Str into Gibon Str into Kamesh Rd then turn into 24th Ave into Maduna Rd into 20th Ave, Tambo Village, then join 24th Ave and return via the same route.
- 7.1.1.7. Uitenhage (Origin), Despatch (Destination) ecbrcwd381(3100L931004700045819)From Durban Str taxi rank proceed into Algoa Rd pass Goodyear and Volkswagen factories pass the bridge and turn into Botha Rd into Main Rd, Despatch proceed across the robot into Azalia Park and turn back into Main Rd, Despatch proceed until turn into Handel Str into Berg Str into Bergsig Str proceed to Daleview pass Resevoir Hills proceed and turn into Lorrie Rd pass Kayamnandi Cemetary into Thobil Busakwe Str down to 4-way stop proceed into Fort Calata Str proceed pass Nomathamsanqa School into Nonthinga Str proceed to J Moroko Str join Busakwe Str into Chief Albert Luthuli Rd into Voortrekker Str into Botha Str proceed into Durban Str taxi rank, Uitenhage.
- 7.1.1.8. Uitenhage (Origin), Uitenhage (Destination) ecbrcwd382(3100L93100L900045820)From Durban Str taxi rank into Caledon Str proceed into Market Str into Birds Str into John Str (pick up and drop off) proceed into Cuyler Str cross bridge to join Rocklands Rd (pick up and drop off) to Rocklands turn into Wide Horizon Rd and to all farms surroundings or proceed straight to Rocklands garage (pick up & drop off), proceed via Thornhill and all surroundings farms and via Fairview (pick up and drop off) proceed to St. Albans (pick up & drop off) and return via the same route.
- 7.1.1.9. Uitenhage (Origin), Umtata (Destination) ecbrcwd383(3100L93100L110045821)From Durban Str Taxi Rank, Uitenhage into Durban Str into Drostdy Rd into Caledon Str to Riebeeck Hoogte into Daniel Pienaar Rd into Addo Rd into Coega Rd join the N2 via Beaufort str taxi rank, Grahamstown (pick up & drop off) via Peddie (pick up & drop off) via Walker str taxi rank, King William's Town (pick up & drop off) via Main str, Bisho (pick up & drop off) via Butterworth via Main str, Komga (pick up & drop off) via Main str, Idutywa (pick up & drop off) straight into Mandela Dr into the taxi rank at York Rd,

Umtata (pick up & drop off)and return via the same route.

7.1.1.1 Uitenhage (Origin), Graaff-Reinet (Destination) - ecbrcwd384(3100L931006B10045822)From Durban Str Taxi Rank, Uitenhage into Durban Str into Market Str into Caledon Str into Church Str join Graaff-Reinet Rd onto the R75 via Bricks Field str, Jansenville (pick up & drop off) to Goedhals Square, Graaff-Reinet (pick up & drop off) and return via the same route.

3) 89 Ndakana Street, NU 7 Motherwell, Swaartkops

Gazette Number: GGECWD265 (12 Aug 2017)

DISTRICTS TAXI ASSOCIATION

5) 1 x 15 (Seating)

Valley, Port Elizabeth, 6029 PORT ELIZABETH AND

1) AOECWDLB1359 2) M Vuke 6603165740080 35

- 4) not available New OL
- 6) PORT ELIZABETH AND DISTRICTS TAXI ASSOCIATION 801 CORNER HOUSE, MAIN STREET, PORT ELIZABETH, 6001

7.1.) Proposed List of Routes

- 7.1.1.) Minibus taxi-type service
- 7.1.1.1. Njoli Square (Nelson Mandela Rural) (Origin), Griffin Street Taxi Rank (Port Elizabeth) (Destination) ecbrcwd021(3209UO320AG900045298)From Njoli Square, Kwazakhele along Njoli Rd into Ntshekisa Str into Commercial Rd, Govan Mbeki Ave to Griffen Str Taxi Rank and return via Holland Str into Govan Mbeki Ave onto Settlers Freeway into Burman Road into Old Grahamstown Rd into Ferguson via Mendi Rd into Ngesi str into Ntshekisa Rd into Njoli Road to Njoli Square,Kwazakhele.
- 7.1.1.2. Njoli Square (Nelson Mandela Rural) (Origin), Korsten (Nelson Mandela Rural) (Destination) ecbrcwd022(3209UO3200CY00045299)From Njoli Square, Kwazakhele along Njoli Rd into Ntshekisa Str into Chase Str into Keeton Str into Lindsay Rd into Standford Rd into Durban Rd taxi rank, Korsten and return via the same route.
- 7.1.1.3. XHAMA (Motherwell) (Origin), Griffin Street Taxi Rank (Port Elizabeth) (Destination) ecbrcwd040(3328W2320AG900045340)From Xhama Str taxi rank, NU12, Motherwell into Nkcembe str into Ngedle str into Addo rd onto N2 Freeway (Settlers) via Russell rd to Griffen str taxi rank and return via the same route.
- 7.1.1.4. MKWENKWE (KwaDwesi) (Origin), Griffin Street Taxi Rank (Port Elizabeth) (Destination) ecbrcwd046(332EVB320AG900045349)From Mkwenkwe str taxi rank, Kwadwesi along Mkwenkwe str cross Uitenhage rd into Ralo str into Bethelsdorp rd into Uitenhage rd into Commercial rd into Govan Mbeki Ave into Griffen str taxi rank and return via the same route.
- 7.1.1.5. MKWENKWE (KwaDwesi) (Origin), DURBAN (Korsten) (Destination) ecbrcwd047(332EVB332AQQ00045350)From Mkwenkwe str taxi rank, Kwadwesi along Mkwenkwe str cross Uitenhage rd into Ralo str into Bethelsdorp rd into Uitenhage rd into Chase str into Keeton str into Lindsay rd into Standford rd into Durban rd taxi rank, Korsten and return via the same route.
- 7.1.1.6. NJOLI (Kwazakhele) (Origin), Siwalala Taxi Rank (Destination) ecbrcwd057(332GEE30014I10045360)From Singlemen's Quarters taxi rank, Njoli Rd, Kwazakhele into Ntshekisa Str into Ferguson Rd into old Grahamstown rd onto N2 via Nanaga via Grahamstown via Peddie via King William's Town via Komga via Butterworth (drop off) via Idutywa (drop off), via Umtata Main rank, York rd (pick up & drop off) and return via the same route.
- 7.1.1.7. Griffin Street Taxi Rank (Port Elizabeth) (Origin), Humansdorp (Destination) ecbrcwd062(320AG931008810045366)From Griffin Str taxi rank Holland Str into Govan Mbeki Ave onto Settlers Freeway, onto N2 via R330 to Hankey Main Rd taxi rank (pick up & drop off) proceed R330 to Meerblock taxi rank, Jeffreys Bay (pick up & drop off) back onto R330 onto R102 to Humansdorp taxi rank (pick up & drop off) and return via R102 onto N2 to Griffen Str taxi rank, Port Elizabeth.
- 7.1.1.8. NJOLI (Kwazakhele) (Origin), Engcobo (Destination) ecbrcwd058(332GEE31005D10045362)From Singlemen's Quarters taxi rank, Njoli rd, Kwazakhele into Ntshekisa Str into Ferguson Rd into old Grahamstown Rdn into Baxter Rd into Burman Rd onto N2 via Nanaga via Grahamstown, via Fort Beaufort via Seymour via Whittlesea via Queenstown via Cofimvaba to Engcobo High str taxi rank (pick up & drop off) and return via the same route.

7.1.) Proposed List of Routes

7.1.1.) Metered taxi

 ¹⁾ AOECWDLB1359
 2) EDINS INVESTMENTS 201017333923
 3) 423 GOVAN MBEKI AVENUE, NORTH END, PORT ELIZABETH, 6007

 37
 37
 5) 1 x 4 (Seating)

 6)
 Gazette Number:
 GGECWD265 (12 Aug 2017)

7.1.1.1. Area of Operation - FROM POINTS SITUATED WITHIN THE NELSON MANDELA METROPOLITAN AREA OF PORT ELIZABETH TO POINTS SITUATED WITHIN THE PROVINCE OF THE EASTERN CAPE AND RETURN. -ECBRCWDMCAB002(ECECBRCWDMCAB0128722)FROM POINTS SITUATED WITHIN THE NELSON MANDELA METROPOLITAN AREA OF PORT ELIZABETH TO POINTS SITUATED WITHIN THE PROVINCE OF THE EASTERN CAPE AND RETURN.

 AOECWDLB1359 2) SHEEREEN BAGUS 900731056008 60 not available New OL 	NEWTON PARK, 6019
6)	5) 1 x 4 (Seating) Gazette Number: GGECWD265 (12 Aug 2017)
7.1.) Proposed List of Routes7.1.1.) Metered taxi	
ELIZABETH TO POINTS SITUATED WITHIN THE F ECBRCWDMCAB002(ECECBRCWDMCAB0128722	HIN THE NELSON MANDELA METROPOLITAN AREA OF PORT PROVINCE OF THE EASTERN CAPE AND RETURN PROM POINTS SITUATED WITHIN THE NELSON MANDELA POINTS SITUATED WITHIN THE PROVINCE OF THE EASTERN
1) AOECWDLB1359 2) PIETER JACOBUS VENTER 69 7209085086080	 69D VIRTY AVENUE, LORRAINE, PORT ELIZABETH, 6070
4) not available New OL6)	5) 1 x 4 (Seating) Gazette Number: GGECWD265 (12 Aug 2017)
7.1.) Proposed List of Routes7.1.1.) Metered taxi	
ELIZABETH TO POINTS SITUATED WITHIN THE F ECBRCWDMCAB002(ECECBRCWDMCAB0128722	HIN THE NELSON MANDELA METROPOLITAN AREA OF PORT PROVINCE OF THE EASTERN CAPE AND RETURN PROM POINTS SITUATED WITHIN THE NELSON MANDELA POINTS SITUATED WITHIN THE PROVINCE OF THE EASTERN
1) AOECWDLB1359 2) MICHAEL JAMES KIMBERLEY 79 8308105264088	 186 VILLIERS ROAD, WALMER, PORT ELIZABETH, 6070
4) not available New OL6)	5) 1 x 4 (Seating) Gazette Number: GGECWD265 (12 Aug 2017)
7.1.) Proposed List of Routes7.1.1.) Metered taxi	
ELIZABETH TO POINTS SITUATED WITHIN THE F ECBRCWDMCAB002(ECECBRCWDMCAB0128722	HIN THE NELSON MANDELA METROPOLITAN AREA OF PORT PROVINCE OF THE EASTERN CAPE AND RETURN PROM POINTS SITUATED WITHIN THE NELSON MANDELA POINTS SITUATED WITHIN THE PROVINCE OF THE EASTERN
1) AOECWDLB1359 2) SN Nakani 6107065575083 85	 65 Mdani Str, Zwide, Port Elizabeth, 6001 PORT ELIZABETH AND DISTRICTS TAXI ASSOCIATION
 4) not available New OL 6) PORT ELIZABETH AND DISTRICTS TAXI ASSOCIATION 801 CORNER HOUSE, MAIN STREET, PORT ELIZABETI 6001 	
7.1.) Proposed List of Routes7.1.1.) Minibus taxi-type service	
7.1.1.1. MKWENKWE (KwaDwesi) (Origin), Griffin Street Tax ecbrcwd046(332EVB320AG900045349)From Mkwe	ki Rank (Port Elizabeth) (Destination) - nkwe str taxi rank, Kwadwesi along Mkwenkwe str cross Uitenhage into Commercial rd into Govan Mbeki Ave into Griffen str taxi rank

- 7.1.1.2. Griffin Street Taxi Rank (Port Elizabeth) (Origin), East London (Destination) ecbrcwd055(320AG931004U10045358)From Griffen Str taxi rank Holland Str into Govan Mbeki Avenue onto Settlers Freeway, N2 north via Colchester, via Grahamstown, via Beaufort Street taxi rank (drop off) via Peddie taxi rank (drop off) to Cathcart Str taxi rank, King William's Town (pick up & drop off) proceed onto N2 to Mdantsane, Qumza High Way taxi rank, East London (pick up & drop off) and return via the same route.
- 7.1.1.3. NJOLI (Kwazakhele) (Origin), Siwalala Taxi Rank (Destination) ecbrcwd057(332GEE30014I10045360)From Singlemen's Quarters taxi rank, Njoli Rd, Kwazakhele into Ntshekisa Str into Ferguson Rd into old Grahamstown rd onto N2 via Nanaga via Grahamstown via Peddie via King William's Town via Komga via Butterworth (drop off) via Idutywa (drop off), via Umtata Main rank, York rd (pick up & drop off) and return via the same route.
- 7.1.1.4. Njoli Square (Nelson Mandela Rural) (Origin), Griffin Street Taxi Rank (Port Elizabeth) (Destination) ecbrcwd021(3209UO320AG900045298)From Njoli Square, Kwazakhele along Njoli Rd into Ntshekisa Str into Commercial Rd, Govan Mbeki Ave to Griffen Str Taxi Rank and return via Holland Str into Govan Mbeki Ave onto Settlers Freeway into Burman Road into Old Grahamstown Rd into Ferguson via Mendi Rd into Ngesi str into Ntshekisa Rd into Njoli Road to Njoli Square,Kwazakhele.
- 7.1.1.5. Njoli Square (Nelson Mandela Rural) (Origin), Korsten (Nelson Mandela Rural) (Destination) ecbrcwd022(3209UO3200CY00045299)From Njoli Square, Kwazakhele along Njoli Rd into Ntshekisa Str into Chase Str into Keeton Str into Lindsay Rd into Standford Rd into Durban Rd taxi rank, Korsten and return via the same route.
- 7.1.1.6. Veeplaas (Nelson Mandela Rural) (Origin), DURBAN (Korsten) (Destination) ecbrcwd029(32007X332AQQ00045307)From Crown taxi rank, Koyana Str, Veeplaas along Koyana Str into Spondo Str into Uitenhage Rd into Chase Str into Keeton Str into Lindsay Rd into Standford Rd into Durban Rd taxi rank, Korsten and return via the same route.
- 7.1.1.7. Veeplaas (Nelson Mandela Rural) (Origin), Griffin Street Taxi Rank (Port Elizabeth) (Destination) ecbrcwd030(32007X320AG900045308)From Crown taxi rank, Koyana Str, Veeplaas along Koyana Str into Njoli Rd into Ntshekisa str into Commercial Rd into Govan Mbeki Ave into Griffen Str taxi rank And return via the same route or via Settlers freeway into Commercial Rd into Uitenhage Rd into Spondo Str into Soweto Square into Mbane str into Koyana Str to Crown taxi rank, Koyana Str.
- 7.1.1.8. Griffin Street Taxi Rank (Port Elizabeth) (Origin), Humansdorp (Destination) ecbrcwd062(320AG931008810045366)From Griffin Str taxi rank Holland Str into Govan Mbeki Ave onto Settlers Freeway, onto N2 via R330 to Hankey Main Rd taxi rank (pick up & drop off) proceed R330 to Meerblock taxi rank, Jeffreys Bay (pick up & drop off) back onto R330 onto R102 to Humansdorp taxi rank (pick up & drop off) and return via R102 onto N2 to Griffen Str taxi rank, Port Elizabeth.

3) 403 COEGA VILLAGE, WELLS ESTATES, PORT

GGECWD265 (12 Aug 2017)

ELIZABETH, 6211

5) 1 x 4 (Seating)

Gazette Number:

1) AOECWDLB1360 2) EDMUND PHUMZILE XAKO 21 8502175753083

4) not available New OL

6)

7.1.) Proposed List of Routes

7.1.1.) Metered taxi

7.1.1.1. Area of Operation - FROM POINTS SITUATED WITHIN THE NELSON MANDELA METROPOLITAN AREA OF PORT ELIZABETH TO POINTS SITUATED WITHIN THE PROVINCE OF THE EASTERN CAPE AND RETURN. -ECBRCWDMCAB002(ECECBRCWDMCAB0128722)FROM POINTS SITUATED WITHIN THE NELSON MANDELA METROPOLITAN AREA OF PORT ELIZABETH TO POINTS SITUATED WITHIN THE PROVINCE OF THE EASTERN CAPE AND RETURN.

1) AOECWDLB1360 2) BUNCWANE PHILASANDE NGILANA 3) 93 HEUGH ROAD, WALMER, PORT ELIZABETH, 23 9011105608085 6070

4) not availableNew OL5) 1 x 4 (Seating)6)Gazette Number:GGECWD265 (12 Aug 2017)

7.1.) Proposed List of Routes

7.1.1.) Metered taxi

7.1.1.1. Area of Operation - FROM POINTS SITUATED WITHIN THE NELSON MANDELA METROPOLITAN AREA OF PORT ELIZABETH TO POINTS SITUATED WITHIN THE PROVINCE OF THE EASTERN CAPE AND RETURN. -ECBRCWDMCAB002(ECECBRCWDMCAB0128722)FROM POINTS SITUATED WITHIN THE NELSON MANDELA

5

METROPOLITAN AREA OF PORT ELIZABETH TO POINTS SITUATED WITHIN THE PROVINCE OF THE EASTERN CAPE AND RETURN.

25	60 2) ABU BAKR SIDEEQ ABRAHAMS 9109245142088	NEWTON PAR	NRD MEWS, KING EDWARD STREET, K, 6020
 4) not available 6) 	New OL	5) 1 x 4 (Seating) Gazette Number:	GGECWD265 (12 Aug 2017)
7.1.) Proposed Lis 7.1.1.) Metered ta			
ELIZABE ECBRCW METROP	peration - FROM POINTS SITUATED WITHII TH TO POINTS SITUATED WITHIN THE PR /DMCAB002(ECECBRCWDMCAB0128722)F OLITAN AREA OF PORT ELIZABETH TO PO ID RETURN.	OVINCE OF THE EA	STERN CAPE AND RETURN ATED WITHIN THE NELSON MANDELA
 1) AOECWDLB13 26	60 2) THOZAMA ELIZABETH GORA 6210140653089	3) 19 EXTENSION GRAHAMSTOV	I 5, JOZA LOCATION, VN, 6130
 4) not available 6) 	New OL	5) 1 x 4 (Seating) Gazette Number:	GGECWD265 (12 Aug 2017)
7.1.) Proposed Lis 7.1.1.) Metered ta			
ELIZABE ECBRCW METROP	peration - FROM POINTS SITUATED WITHII TH TO POINTS SITUATED WITHIN THE PR /DMCAB002(ECECBRCWDMCAB0128722)F OLITAN AREA OF PORT ELIZABETH TO PO ID RETURN.	OVINCE OF THE EA	STERN CAPE AND RETURN ATED WITHIN THE NELSON MANDELA
 1) AOECWDLB13 35	60 2) BONGILE PATRICK KONDLO 6009285788084	PORT ELIZABE	DSI STREET NU 3, MOTHERWELL, ETH, 6211 PORT ELIZABETH AND
4) not available	New OL	5) 1 x 15 (Seating)	XI ASSOCIATION
6) PORT ELIZABE	ETH AND DISTRICTS TAXI ASSOCIATION HOUSE, MAIN STREET, PORT ELIZABETH,	Gazette Number:	
7.1.) Proposed Lis 7.1.1.) Minibus ta:			
Quarters into Burm	wazakhele) (Origin), Engcobo (Destination) - taxi rank, Njoli rd, Kwazakhele into Ntshekisa an Rd onto N2 via Nanaga via Grahamstowr a to Engcobo High str taxi rank (pick up & dro	Str into Ferguson Ro , via Fort Beaufort via	l into old Grahamstown Rdn into Baxter Rd a Seymour via Whittlesea via Queenstown via
rank, NU ²	MA (Motherwell) (Origin), Uitenhage (Destina I, Ngonyama str, Motherwell along Ngoyama I taxi rank, Uitenhage (pick up & drop off) and	str into Maku rd into /	
ecbrcwd0 Freeway, Jeffreys E	eet Taxi Rank (Port Elizabeth) (Origin), Huma 62(320AG931008810045366)From Griffin Str onto N2 via R330 to Hankey Main Rd taxi rar Bay (pick up & drop off) back onto R330 onto R o N2 to Griffen Str taxi rank, Port Elizabeth.	r taxi rank Holland Str nk (pick up & drop off)	into Govan Mbeki Ave onto Settlers) proceed R330 to Meerblock taxi rank,
ecbrcwd0 onto N2 F	ell (Nelson Mandela Rural) (Origin), DURBAN 39(3200JS332AQQ00045316)From NU1 taxi Freeway into Kempston rd into Durban rd taxi ha str into Ngonyama str to NU6 taxi rank.	rank, Motherwell alo	ng Ngonyama str into Maku rd into Addo rd
7.1.1.5. XHAMA (Motherwell) (Origin), Griffin Street Taxi Rank	(Port Elizabeth) (Des	tination) -

ecbrcwd040(3328W2320AG900045340)From Xhama Str taxi rank, NU12, Motherwell into Nkcembe str into Ngedle str

into Addo rd onto N2 Freeway (Settlers) via Russell rd to Griffen str taxi rank and return via the same route.

- 7.1.1.6. GOVAN MBEKI (PE-Central) (Origin), UPE (Urban) (Nelson Mandela Rural) (Destination) ecbrcwd042(332AG83209UN00045342)From Griffen str taxi rank, Holland Str into Govan Mbeki Ave onto Settlers freeway into Humewood Dr into 2nd Ave into College Campus, into 3rd Ave into Erasmus dr into Admirelity Dr into University Drive and turn at UPE Entrance and return via the same route.
- 7.1.1.7. MKWENKWE (KwaDwesi) (Origin), Griffin Street Taxi Rank (Port Elizabeth) (Destination) ecbrcwd046(332EVB320AG900045349)From Mkwenkwe str taxi rank, Kwadwesi along Mkwenkwe str cross Uitenhage rd into Ralo str into Bethelsdorp rd into Uitenhage rd into Commercial rd into Govan Mbeki Ave into Griffen str taxi rank and return via the same route.
- 7.1.1.8. Njoli Square (Nelson Mandela Rural) (Origin), Griffin Street Taxi Rank (Port Elizabeth) (Destination) ecbrcwd021(3209UO320AG900045298)From Njoli Square, Kwazakhele along Njoli Rd into Ntshekisa Str into
 Commercial Rd,
 Govan Mbeki Ave to Griffen Str Taxi Rank and return via Holland Str into Govan Mbeki
 Ave onto Settlers Freeway into Burman Road into Old Grahamstown Rd into Ferguson
 - via Mendi Rd into Ngesi str into Ntshekisa Rd into Njoli Road to Njoli Square, Kwazakhele.
- 1) AOECWDLB1360 2) A JOHN 7605285334081 44
- 4) not available New OL
- 6)

7.1.) Proposed List of Routes

- 7.1.1.) Charter service
- 7.1.1.1. Nelson Mandela Metropolitan area (Origin), Nelson Mandela Metropolitan area (Destination) -ECBRCWDCHART001(3100P03100P000128167)FROM POINTS SITUATED WITHIN THE NELSON MANDELA METROPOLITAN AREA OF PORT ELIZABETH TO POINTS SITUATED WITHIN THE REPUBLIC OF SOUTH AFRICA AND RETURN.

3) 3 LYNN STREET, BLUEWATER BAY, PORT

Gazette Number: GGECWD265 (12 Aug 2017)

3) 4535 EXT.7, JOZA LOCATION, GRAHAMSTOWN,

GGECWD265 (12 Aug 2017)

6140 GRAHAMSTOWN TAXI ASSOCIATION

ELIZABETH, 6001

5) 1 x 21 (Seating)

5) 1 x 15 (Seating)

Gazette Number:

1) AOECWDLB1360 2) SINDILE JEFFREY MKALIPI 51 7505056684088

4) not available New OL

- 6) GRAHAMSTOWN TAXI ASSOCIATION 7 LINK STREET, GRAHAMSTOWN, GRAHAMSTOWN, 6140
- 7.1.) Proposed List of Routes

7.1.1.) Minibus taxi-type service

- 7.1.1.1. Grahamstown (Origin), Durban Taxi Rank (Destination) ecbrcwd0988(31006E20018410205273)From Grahamstown Taxi Rank, Link Street, join Beaufort Street via Raglan Road, join N2 via Peddie, King William's Town, Butterworth, Idutywa, Umtata, Kokstad, Port Sheptone to Durban Taxi Rank (drop off and pick up) and return via the same route.
- 7.1.1.2. Grahamstown (Origin), Grahamstown (Destination) ecbrcwd086(31006E31006E00045447)1. From Queen Str taxi rank into Chapel Str into Beaufort Str and Raglan Rd into Albert Rd into "A" Street into Kenya into "B" Street into "D" Street then into Newtown Extension into Raglan Rd and return via the same route.

2. From Queen Str taxi rank into Chapel Str into Beaufort Str and Raglan Rd into Albert Rd into Mandela Rd - Tantyi, turn into Ncame Str, Joza into Sani Str, Extension 5, 6, 7 and 8, then turn into Vellem Str into Nompondo and return via the same route.

3. From Queen Str taxi rank into Chapel Str into Beaufort Str and Raglan Rd into Albert Rd into "B" Street into "D" Street then into Newtown Extension into Raglan Rd and return via the same route.

- 7.1.1.3. Grahamstown (Origin), Khayelitsha (Khayelitsha) (Destination) ecbrcwd088(31006E4200P910045449)From taxi rank, Link str, Grahamstown into Beaufort str onto N2 freeway via Colchester via Port Elizabeth via Hankey via Humansdorp via N2 Freeway via Kwanothula taxi rank, Plettenberg Bay (pick up & drop off) via taxi rank into Nielson Str, Knysna (pick up & drop off) via Thembalethu taxi rank, George (pick up & drop off) via Kwanonqaba taxi rank, Mossel Bay (pick up & drop off) proceed to Khayelitsha taxi rank, Cape Town (pick up & drop off) and return via the same route.
- 7.1.1.4. Grahamstown (Origin), Cradock (Destination) ecbrcwd090(31006E31003H10045451)From taxi rank, Link str, Grahamstown via Beaufort str into Somerset str via Cradock rd via Bedford taxi rank (pick up & drop off) proceed to Lingelihle taxi rank, Cradock (pick up & drop off) and return via the same route.

- 7.1.1.5. Grahamstown (Origin), Graaff-Reinet (Destination) ecbrcwd091(31006E31006B10045452)From taxi rank, Link str, Grahamstown via Beaufort str into Somerset str via Riebeeck East via Kommadagga, via Cradock via Somerset East taxi rank (pick up & drop off) proceed to Goedhals Square taxi rank, Graaff-Reinet (pick up & drop off) and return via the same route.
- 7.1.1.6. Grahamstown (Origin), Umtata (Destination) ecbrcwd094(31006E3100LI10045456)From taxi rank, Link str, Grahamstown via Beaufort str via Raglan rd onto N2 freeway via Peddie via King taxi rank, Tyler str, King William's Town (pick up & drop off) via Kei rd via Butterworth via Idutywa proceed to Golden Egg taxi rank, Umtata (pick up & drop off) and return via the same route.
- 7.1.1.7. Grahamstown (Origin), Johannesburg Taxi Rank (Destination) ecbrcwd096(31006E1000Z310045458)From taxi rank, Link str, Grahamstown via Beaufort str via Raglan rd onto N2 freeway via Fort Beaufort via Seymore via Whittlesea, Queenstown via Jamestown via Aliwal North via Rouxville, via Bloemfontein proceed to Park Station taxi rank, Johannesburg (pick up & drop off) and return via the same route.
- 7.1.1.8. Grahamstown (Origin), Mdantsane (East London) (Destination) ecbrcwd098(31006E3204IW10045461)From taxi rank, Link str, Grahamstown via Beaufort str via Raglan rd onto N2 freeway via Peddie via King William's Town proceed to Highway taxi rank, Mdantsane, East London (pick up & drop off) and return via the same route.

3) 62 NCEMEME STREET, NU 7 MOTHERWELL, PORT ELIZABETH, 6211 PORT ELIZABETH AND

Gazette Number: GGECWD265 (12 Aug 2017)

DISTRICTS TAXI ASSOCIATION

5) 1 x 15 (Seating)

1) AOECWDLB1360	2)	GCOBANI GLADMAN MLOMZALI
88		6612175398086

- 4) not available New OL
- 6) PORT ELIZABETH AND DISTRICTS TAXI ASSOCIATION 801 CORNER HOUSE, MAIN STREET, PORT ELIZABETH, 6001
- 7.1.) Proposed List of Routes
- 7.1.1.) Minibus taxi-type service
- 7.1.1.1. Griffin Street Taxi Rank (Port Elizabeth) (Origin), East London (Destination) ecbrcwd055(320AG931004U10045358)From Griffen Str taxi rank Holland Str into Govan Mbeki Avenue onto Settlers Freeway, N2 north via Colchester, via Grahamstown, via Beaufort Street taxi rank (drop off) via Peddie taxi rank (drop off) to Cathcart Str taxi rank, King William's Town (pick up & drop off) proceed onto N2 to Mdantsane, Qumza High Way taxi rank, East London (pick up & drop off) and return via the same route.
- 7.1.1.2. NJOLI (Kwazakhele) (Origin), Durban Metro (Destination) ecbrcwd056(332GEE21004R10045359)From Singlemen's Quarters taxi rank, Njoli Rd, Kwazakhele into Ntshekisa Str into Ferguson Rd into old Grahamstown rd onto N2 via Nanaga via Grahamstown via Peddie via King William's Town via Komga via Butterworth (drop off) via Idutywa (drop off), via Umtata Main rank, York rd (drop off & pick up) via Qumbu (drop off) via Mount Frere via Mount Ayliff via Kokstad via Hardin via Port Shepstone via Empangeni to Beria Str taxi rank, Durban (pick up & drop off) and return via the same route.
- 7.1.1.3. MKWENKWE (KwaDwesi) (Origin), Griffin Street Taxi Rank (Port Elizabeth) (Destination) ecbrcwd046(332EVB320AG900045349)From Mkwenkwe str taxi rank, Kwadwesi along Mkwenkwe str cross Uitenhage rd into Ralo str into Bethelsdorp rd into Uitenhage rd into Commercial rd into Govan Mbeki Ave into Griffen str taxi rank and return via the same route.
- 7.1.1.4. Njoli Square (Nelson Mandela Rural) (Origin), Korsten (Nelson Mandela Rural) (Destination) ecbrcwd022(3209UO3200CY00045299)From Njoli Square, Kwazakhele along Njoli Rd into Ntshekisa Str into Chase Str into Keeton Str into Lindsay Rd into Standford Rd into Durban Rd taxi rank, Korsten and return via the same route.
- 7.1.1.5. Njoli Square (Nelson Mandela Rural) (Origin), Griffin Street Taxi Rank (Port Elizabeth) (Destination) ecbrcwd021(3209UO320AG900045298)From Njoli Square, Kwazakhele along Njoli Rd into Ntshekisa Str into Commercial Rd, Govan Mbeki Ave to Griffen Str Taxi Rank and return via Holland Str into Govan Mbeki Ave onto Settlers Freeway into Burman Road into Old Grahamstown Rd into Ferguson via Mendi Rd into Ngesi str into Ntshekisa Rd into Njoli Road to Njoli Square,Kwazakhele.
- 7.1.1.6. Veeplaas (Nelson Mandela Rural) (Origin), Griffin Street Taxi Rank (Port Elizabeth) (Destination) ecbrcwd030(32007X320AG900045308)From Crown taxi rank, Koyana Str, Veeplaas along Koyana Str into Njoli Rd into Ntshekisa str into Commercial Rd into Govan Mbeki Ave into Griffen Str taxi rank And return via the same route or via Settlers freeway into Commercial Rd into Uitenhage Rd into Spondo Str into Soweto Square into Mbane str into Koyana Str to Crown taxi rank, Koyana Str.
- 7.1.1.7. NU6 Motherwell (Nelson Mandela Rural) (Origin), Griffin Street Taxi Rank (Port Elizabeth) (Destination) ecbrcwd038(3209UR320AG900045315)From NU6 taxi rank, Weza Str, Motherwell into Nzunga Str onto M17 into old Grahamstown Rd through Swartkops, onto N2 freeway through to Griffen Str taxi rank and return via M17 into Nzunga Str

into Weza Str into Nyara str into Kaulela Str into Tyityaba Str into Nkcembe Str to Xhama str taxi rank, N12, Motherwell.

- 7.1.1.8. Griffin Street Taxi Rank (Port Elizabeth) (Origin), Humansdorp (Destination) ecbrcwd062(320AG931008810045366)From Griffin Str taxi rank Holland Str into Govan Mbeki Ave onto Settlers Freeway, onto N2 via R330 to Hankey Main Rd taxi rank (pick up & drop off) proceed R330 to Meerblock taxi rank, Jeffreys Bay (pick up & drop off) back onto R330 onto R102 to Humansdorp taxi rank (pick up & drop off) and return via R102 onto N2 to Griffen Str taxi rank, Port Elizabeth.
- 1) AOECWDLB1360 2) LM GOWANA 4606170536080 89
- 4) not available New OL
- Western Suburbs Taxi Association Highfield Road Kempstone Motors, Port Elizabeth, Port Elizabeth, 6001
- 3) 31 BENCRAIG BURCHELL DRIVE, FRANCIS, EVATT PARK, PORT ELIZABETH, 6225 Western Suburbs Taxi Association
 5) 1 x 15 (Seating)
- Gazette Number: GGECWD265 (12 Aug 2017)
- 7.1.) Proposed List of Routes
- 7.1.1.) Minibus taxi-type service
- 7.1.1.1. Greenbushes (Nelson Mandela Rural) (Origin), Korsten (Nelson Mandela Rural) (Destination) ecbrcwd001(3209U33200CY00045270)From Kuyga taxi rank, Greenbushes into Old Cape Rd onto Freeway (N2), into Disa Ave into Burt Dr into Kempston Rd into Durban Rd, into Cottrell Str into taxi rank on the corner of Cottrell Str and Highfield Rd, Korsten and return via the same route.
- 7.1.1.2. Korsten (Nelson Mandela Rural) (Origin), Korsten (Nelson Mandela Rural) (Destination) ecbrcwd002(3200CY3200CY00045271)From taxi rank on the corner of Cottrell Str and Highfield Rd, Korsten into Cottrell Str into Durban Rd into Kempston Rd into Burt Dr into Disa Ave into Warbler Str (or from taxi rank into Highfield Rd into Ablett Str into Standford Rd onto N2 in Warbler Str – no pick up) to Westering area and return via Boshoff Str onto the Freeway (N2) into Disa Ave into Burt Drive into Kempston Rd into Durban Rd into Cottrell Str into the taxi rank on the corner of Cottrell Str and Highfield Road, Korsten.
- 7.1.1.3. COTTERELL (Korsten) (Origin), Draaifontein (Nelson Mandela Rural) (Destination) -

ecbrcwd003(332I363209U800045272)From taxi rank on the corner of Cottrell Str and Highfield Rd, Korsten into Cottrell Str into Durban Rd into Kempston Rd into Burt Dr into Disa Ave onto Freeway (N2), (or from taxi rank into Highfield Rd into Ablett Str into Standford Rd onto N2 Freeway – no pick up) left at turn-off to Kragga Kamma Rd, via Sunridge Park, Lorraine, Theescombe, Richmond, Lakeside, Colleen Glen to Seaview and Draaifontein area and return via the same route or

Return via Colleen Glen, Lakeside, Richmond, Theescombe, Lorraine, Sunridge Park into Kragga Kamma Rd onto Old Cape Road via Newton Park, Greenacres, down Langenhoven Dr into Kempston Rd into Durban Rd into Cottrell Str into taxi rank on the corner of Cottrell Str and Highfield Rd, Korsten.

7.1.1.4. COTTERELL (Korsten) (Origin), Kabega Park (Nelson Mandela Rural) (Destination) -

ecbrcwd004(332I7O3200E000045273)From taxi rank on the corner of Cottrell Str and Highfield Rd, Korsten into Cottrell Str into Durban Rd into Kempston Rd into Burt Dr into Disa Ave onto Freeway (N2), (or from taxi rank into Highfield Rd into Ablett Str into Standford Rd onto N2 Freeway – no pick up) into second turn-off into Samantha Rd into Frikkie Kotze Dr into Walker Dr (Sherwood area) into Devon Rd into Caledon Str into Headingley Rd into Penridge Rd into Delt Str into Avondale Rd, Kabega Park into Northumberland Ave into Old Cape Rd onto Freeway (N2) into Disa Ave into Burt Drive into Kempston Rd into Cottrell Str into taxi rank on the corner of Cottrell Str and Highfield Road, Korsten.

7.1.1.5. COTTERELL (Korsten) (Origin), Lorraine (Nelson Mandela Rural) (Destination) -

ecbrcwd005(332I7O3200E100045274)From taxi rank on the corner of Cottrell Str and Highfield Rd into Cottrell Str into Durban Rd into Kempston Rd into Burt Dr into Disa Ave onto Freeway (N2), (or from taxi rank into Highfield Rd into Ablett Str into Standford Rd onto N2 Freeway – no pick up), left turn-off to Kragga Kamma turn at robot in Circular dr into Van Eck Str into Luneville Rd into Kragga Kamma Rd onto Freeway (N2), into Disa Ave into Burt Dr into Kempston Rd into Durban Rd to taxi rank at the corner of Cottrell Str and Highfield rd, Korsten or

Return from Luneville Rd into Van Eck Str into Pine Ave into William Moffett Expressway to Old Cape Rd into Langenhoven Dr into Kempston Rd into Gately Rd into Cottrell Str into taxi rank at the corner of Cottrell Str and Highfield Rd, Korsten.

7.1.1.6. COTTERELL (Korsten) (Origin), THORNHILL (Mount Croix) (Destination) - ecbrcwd006(332I7O3329YE00045275)From taxi rank on the corner of Cottrell Str and Highfield Rd, Korsten into Cottrell Str into Durban Rd into Kempston Rd into Burt Dr into Disa Ave onto Freeway (N2) into Old Cape Rd, (or from taxi rank into Highfield Rd into Ablett Str into Standford Rd onto N2 Freeway into Old Cape Rd – no pick up) via Linton Grange, Kabega Park, Rowallan Park to Kuyga taxi rank, Greenbushes proceed to St. Albans, to Witteklip(Woodridge School) proceed to Thornhill station (pick up & drop off) and return via the same route.

not available	8003075020087	6070	
6)	New OL	5) 1 x 7 (Seating) Gazette Number: G	GECWD265 (12 Aug 2017)
7.1.) Proposed List			
7.1.1.) Tourist servi			
ELIZABETI ECBRCWE	eration - FROM POINTS SITUATED WIT H TO POINTS SITUATED WITHIN THE F DTOUR001(ECECBRCWDTOUR0128654 DLITAN AREA OF PORT ELIZABETH TO JRN.	REPUBLIC OF SOUTH AFF I)FROM POINTS SITUATE	RICA AND RETURN D WITHIN THE NELSON MANDELA
1) AOECWDLB1360 95	0 2) KNB INDUSTREIS (PTY)LTD CK201421498607		REET, NEWTON PARK, PORT
4) not available	New OL	ELIZABETH, 6045 5) 1 x 9 (Seating)	
6)		, (),	GECWD265 (12 Aug 2017)
7.1.) Proposed List 7.1.1.) Tourist servi			
7.1.1.1. Area of Op ELIZABETI ECBRCWE	eration - FROM POINTS SITUATED WIT H TO POINTS SITUATED WITHIN THE F DTOUR001(ECECBRCWDTOUR0128654 DLITAN AREA OF PORT ELIZABETH TO	REPUBLIC OF SOUTH AFF I)FROM POINTS SITUATE	RICA AND RETURN D WITHIN THE NELSON MANDELA
,	0 2) KNB INDUSTREIS (PTY)LTD	,	REET, NEWTON PARK, PORT
97 4) not available	CK201421498607 New OL	ELIZABETH, 6045 5) 1 x 5 (Seating)	
6)	New OL	, , , , ,	GECWD265 (12 Aug 2017)
7.1.) Proposed List 7.1.1.) Tourist servi			
ELIZABETI	eration - FROM POINTS SITUATED WIT H TO POINTS SITUATED WITHIN THE F		RICA AND RETURN
	DTOUR001(ECECBRCWDTOUR0128654 DLITAN AREA OF PORT ELIZABETH TO JRN.		
METROPC AND RETU	LITAN AREA OF PORT ELIZABETH TO	POINTS SITUATED WITH	
METROPC AND RETU 1) AOECWDLB1360 98	DLITAN ARÈA OF PORT ELIZABETH TO JRN. 0 2) KNB INDUSTREIS (PTY)LTD CK201421498607	POINTS SITUATED WITH 3) 46 MANGOLD STF ELIZABETH, 6045	IN THE REPUBLIC OF SOUTH AFRIC
METROPC AND RETU 1) AOECWDLB1360 98 4) not available	DLITAN ARÈA OF PORT ELIZABETH TO JRN. 0 2) KNB INDUSTREIS (PTY)LTD	3) 46 MANGOLD STF ELIZABETH, 6045 5) 1 x 17 (Seating)	IN THE REPUBLIC OF SOUTH AFRIC
METROPC AND RETU 1) AOECWDLB136(98 4) not available 6) 7.1.) Proposed List	DLITAN AREA OF PORT ELIZABETH TO JRN. 0 2) KNB INDUSTREIS (PTY)LTD CK201421498607 New OL of Routes	3) 46 MANGOLD STF ELIZABETH, 6045 5) 1 x 17 (Seating)	IN THE REPUBLIC OF SOUTH AFRIC, REET, NEWTON PARK, PORT
METROPC AND RETU 98 4) not available 6) 7.1.) Proposed List 7.1.1.) Tourist servi 7.1.1.1. Area of Op ELIZABETI ECBRCWE	DLITAN AREA OF PORT ELIZABETH TO JRN. 0 2) KNB INDUSTREIS (PTY)LTD CK201421498607 New OL of Routes ice eration - FROM POINTS SITUATED WIT H TO POINTS SITUATED WITHIN THE F DTOUR001(ECECBRCWDTOUR0128654 DLITAN AREA OF PORT ELIZABETH TO	 POINTS SITUATED WITH 3) 46 MANGOLD STF ELIZABETH, 6045 5) 1 x 17 (Seating) Gazette Number: G HIN THE NELSON MANDER REPUBLIC OF SOUTH AFF FROM POINTS SITUATE 	IN THE REPUBLIC OF SOUTH AFRIC REET, NEWTON PARK, PORT GECWD265 (12 Aug 2017) ELA METROPOLITAN AREA OF PORT RICA AND RETURN D WITHIN THE NELSON MANDELA
METROPC AND RETU 1) AOECWDLB1360 98 4) not available 6) 7.1.) Proposed List 7.1.1.) Tourist servi 7.1.1.1. Area of Op ELIZABETI ECBRCWE METROPC AND RETU	DLITAN AREA OF PORT ELIZABETH TO JRN. 0 2) KNB INDUSTREIS (PTY)LTD CK201421498607 New OL of Routes ice eration - FROM POINTS SITUATED WIT H TO POINTS SITUATED WITHIN THE F DTOUR001(ECECBRCWDTOUR0128654 DLITAN AREA OF PORT ELIZABETH TO	3) 46 MANGOLD STF ELIZABETH, 6045 5) 1 x 17 (Seating) Gazette Number: G HIN THE NELSON MANDE EPUBLIC OF SOUTH AFF POINTS SITUATED WITH 3) 62 CARELSE STRI	IN THE REPUBLIC OF SOUTH AFRIC REET, NEWTON PARK, PORT GECWD265 (12 Aug 2017) ELA METROPOLITAN AREA OF PORT RICA AND RETURN D WITHIN THE NELSON MANDELA
METROPC AND RETU 1) AOECWDLB1360 98 4) not available 6) 7.1.) Proposed List 7.1.1.) Tourist servi 7.1.1.1. Area of Op ELIZABETI ECBRCWE METROPC AND RETU 1) AOECWDLB1360 99 4) not available	DLITAN AREA OF PORT ELIZABETH TO JRN. 0 2) KNB INDUSTREIS (PTY)LTD CK201421498607 New OL of Routes ice eration - FROM POINTS SITUATED WIT H TO POINTS SITUATED WITHIN THE F DTOUR001(ECECBRCWDTOUR0128654 DLITAN AREA OF PORT ELIZABETH TO JRN.	3) 46 MANGOLD STF ELIZABETH, 6045 5) 1 x 17 (Seating) Gazette Number: G HIN THE NELSON MANDE REPUBLIC OF SOUTH AFF POINTS SITUATED WITH 3) 62 CARELSE STRI ELIZABETH, 6025 Association 5) 1 x 10 (Seating)	IN THE REPUBLIC OF SOUTH AFRICA REET, NEWTON PARK, PORT GECWD265 (12 Aug 2017) ELA METROPOLITAN AREA OF PORT RICA AND RETURN D WITHIN THE NELSON MANDELA IN THE REPUBLIC OF SOUTH AFRICA

- 7.1.) Proposed List of Routes
- 7.1.1.) Minibus taxi-type service
- 7.1.1.1. Uitenhage (Origin), Uitenhage (Destination) ecbrcwd375(3100L93100L900045813)a) From Durban Str Taxi Rank into Durban Str into Magennis Str into MelBrookes Ave cross the bridge into Matanzima Rd into Ponana Tini Rd into Zinto Str cross Pityana Str into Mondile Rd, join Ponana Tini Rd again and return via the same route.

b) From Durban Str Taxi Rank into Durban Str into Magennis Str into MelBrookes Ave cross the bridge into Matanzima Rd into Ponana Tini Rd into Mondile rd into Pilani Ntsiko Rd into Ngeyakhe Str into 1st Ave into Pilani Ntsiko Rd into Lawrence Vingi Rd into Ponana Tini Rd and return via the same route.

c) From Durban Str Taxi Rank into Durban Str into Magennis Str into MelBrookes Ave cross the bridge into Matanzima Rd into Ponana Tini Rd into Mbengo Rd into Pilani Ntsiko Rd into Lawrence Vinqi into Ponana Tini Rd and return via the same route.

d) From Durban Str Taxi Rank into Durban Str into Magennis Str into MelBrooks Ave cross the bridge into Matanzima Rd into Ponana Tini Rd into Mondile str into Makapa Str into Dlala Str into Ponana Tini Rd and return via the same route or

From Makapa Str into Nyanda Str into Nxarane Str cross Pityana Str into Ponana Tini Rd and return to Durban Str Taxi Rank.

7.1.1.2. Uitenhage (Origin), Uitenhage (Destination) - ecbrcwd376(3100L93100L900045814)a) From Durban Str Taxi Rank into Durban Str into Magennis Rd into MelBrooks Rd into Matanzima Rd into Kama Str into Ngangelizwe into Ndlambe into Potao Str into Tshiwo Str into Phalo Str into Khozi into Hlungulu into Hintsa into Phalo Str into Matanzima Rd into Nkulu Str into Siwasa Str into Siwani into Tyhulu Str into Rayi Str into Relu Str joining Bucwa Str into Kwinana Str into Lindani Cresc then into Mabandla Square and return via the same route.

b) From Durban Str Taxi Rank into Durban Str into Magennis Rd into Melbrooks Rd into Matanzima Rd into Mabandla Rd into Bantom Str cross Bucwa Str then cross Nkohli Str then cross Zolile Nogcazi Str down into Bantom to the end of Tyok's ville, then into Helen Joseph into Philemon Kona into Fundam into Bucwa into Kwinana into Lindani Cresc into Mabandla Square and return via the same route.

- 7.1.1.3. Uitenhage (Origin), Kirkwood (Destination) ecbrcwd377(3100L931009Q10045815)From Durban Str Taxi Rank, Uitenhage into lower Drostdy join Caledon into Church Str then Graaff-Reinet Rd, turn onto R75 to Moses Mabida taxi rank, Kirkwood (pick up & drop off) and return via the same route. Or alternatively via Addo taxi rank.
- 7.1.1.4. Uitenhage (Origin), Port Elizabeth (Destination) ecbrcwd378(3100L93100NP00045816)From Durban Str Taxi Rank, Uitenhage into Durban Str into Algoa Rd via Despatch join R75 then into Uitenhage Road via Kwamagxaki and Kwadwesi then into Govan Mbeki ave into Holland Str into Strand Str Taxi Rank, Port Elizabeth and return via the same route.
- 7.1.1.5. Uitenhage (Origin), Njoli Square (Nelson Mandela Rural) (Destination) ecbrcwd379(3100L93209UO00045817)From Durban Str Taxi Rank, Uitenhage into Durban Str into Algoa Rd via Despatch, join R75 into Ralo then into Koyana then into Njoli Square taxi rank and return via Daku Rd, Struandale Rd, Koyana Str and join R75 back to Durban Str Taxi Rank, Uitenhage.
- 7.1.1.6. Uitenhage (Origin), Uitenhage (Destination) ecbrcwd380(3100L93100L900045818)From Durban Str Taxi rank into Durban Str into Gibon Str into Kamesh Rd then turn into 24th Ave into Maduna Rd into 20th Ave, Tambo Village, then join 24th Ave and return via the same route.
- 7.1.1.7. Uitenhage (Origin), Despatch (Destination) ecbrcwd381(3100L931004700045819)From Durban Str taxi rank proceed into Algoa Rd pass Goodyear and Volkswagen factories pass the bridge and turn into Botha Rd into Main Rd, Despatch proceed across the robot into Azalia Park and turn back into Main Rd, Despatch proceed until turn into Handel Str into Berg Str into Bergsig Str proceed to Daleview pass Resevoir Hills proceed and turn into Lorrie Rd pass Kayamnandi Cemetary into Thobil Busakwe Str down to 4-way stop proceed into Fort Calata Str proceed pass Nomathamsanqa School into Nonthinga Str proceed to J Moroko Str join Busakwe Str into Chief Albert Luthuli Rd into Voortrekker Str into Botha Str proceed into Durban Str to Durban str taxi rank, Uitenhage.
- 7.1.1.8. Uitenhage (Origin), Uitenhage (Destination) ecbrcwd382(3100L93100L900045820)From Durban Str taxi rank into Caledon Str proceed into Market Str into Birds Str into John Str (pick up and drop off) proceed into Cuyler Str cross bridge to join Rocklands Rd (pick up and drop off) to Rocklands turn into Wide Horizon Rd and to all farms surroundings or proceed straight to Rocklands garage (pick up & drop off), proceed via Thornhill and all surroundings farms and via Fairview (pick up and drop off) proceed to St. Albans (pick up & drop off) and return via the same route.
- 7.1.1.9. Uitenhage (Origin), Umtata (Destination) ecbrcwd383(3100L93100L110045821)From Durban Str Taxi Rank, Uitenhage into Durban Str into Drostdy Rd into Caledon Str to Riebeeck Hoogte into Daniel Pienaar Rd into Addo Rd into Coega Rd join the N2 via Beaufort str taxi rank, Grahamstown (pick up & drop off) via Peddie (pick up & drop off) via Walker str taxi rank, King William's Town (pick up & drop off) via Main str, Bisho (pick up & drop off) via Butterworth via Main str, Komga

(pick up & drop off) via Main str, Idutywa (pick up & drop off) straight into Mandela Dr into the taxi rank at York Rd, Umtata (pick up & drop off)and return via the same route.

- 7.1.1.1 Uitenhage (Origin), Graaff-Reinet (Destination) ecbrcwd384(3100L931006B10045822)From Durban Str Taxi Rank, Uitenhage into Durban Str into Market Str into Caledon Str into Church Str join Graaff-Reinet Rd onto the R75 via Bricks Field str, Jansenville (pick up & drop off) to Goedhals Square, Graaff-Reinet (pick up & drop off) and return via the same route.
- 1) AOECWDLB1361 2) M MDANYANA 5808265751082 00
- 4) not available New OL
- 6) Uitenhage and District Taxi Association PO Box 1330, Uitenhage , Uitenhage , 6230
- 3) 62 CARELSE STREET, ROWALLAN PARK, PORT ELIZABETH, 6025 Uitenhage and District Taxi Association
 5) 1 x 13 (Seating)
- Gazette Number: GGECWD265 (12 Aug 2017)

- 7.1.) Proposed List of Routes
- 7.1.1.) Minibus taxi-type service
- 7.1.1.1. Uitenhage (Origin), Umtata (Destination) ecbrcwd383(3100L93100L110045821)From Durban Str Taxi Rank, Uitenhage into Durban Str into Drostdy Rd into Caledon Str to Riebeeck Hoogte into Daniel Pienaar Rd into Addo Rd into Coega Rd join the N2 via Beaufort str taxi rank, Grahamstown (pick up & drop off) via Peddie (pick up & drop off) via Walker str taxi rank, King William's Town (pick up & drop off) via Main str, Bisho (pick up & drop off) via Butterworth via Main str, Komga (pick up & drop off) via Main str, Idutywa (pick up & drop off) straight into Mandela Dr into the taxi rank at York Rd, Umtata (pick up & drop off)and return via the same route.
- 7.1.1.2. Uitenhage (Origin), Graaff-Reinet (Destination) ecbrcwd384(3100L931006B10045822)From Durban Str Taxi Rank, Uitenhage into Durban Str into Market Str into Caledon Str into Church Str join Graaff-Reinet Rd onto the R75 via Bricks Field str, Jansenville (pick up & drop off) to Goedhals Square, Graaff-Reinet (pick up & drop off) and return via the same route.
- 7.1.1.3. Uitenhage (Origin), Despatch (Destination) ecbrcwd381(3100L931004700045819)From Durban Str taxi rank proceed into Algoa Rd pass Goodyear and Volkswagen factories pass the bridge and turn into Botha Rd into Main Rd, Despatch proceed across the robot into Azalia Park and turn back into Main Rd, Despatch proceed until turn into Handel Str into Berg Str into Bergsig Str proceed to Daleview pass Resevoir Hills proceed and turn into Lorrie Rd pass Kayamnandi Cemetary into Thobil Busakwe Str down to 4-way stop proceed into Fort Calata Str proceed pass Nomathamsanqa School into Nonthinga Str proceed to J Moroko Str join Busakwe Str into Chief Albert Luthuli Rd into Voortrekker Str into Botha Str proceed into Durban Str taxi rank, Uitenhage.
- 7.1.1.4. Uitenhage (Origin), Uitenhage (Destination) ecbrcwd382(3100L93100L900045820)From Durban Str taxi rank into Caledon Str proceed into Market Str into Birds Str into John Str (pick up and drop off) proceed into Cuyler Str cross bridge to join Rocklands Rd (pick up and drop off) to Rocklands turn into Wide Horizon Rd and to all farms surroundings or proceed straight to Rocklands garage (pick up & drop off), proceed via Thornhill and all surroundings farms and via Fairview (pick up and drop off) proceed to St. Albans (pick up & drop off) and return via the same route.
- 7.1.1.5. Uitenhage (Origin), Njoli Square (Nelson Mandela Rural) (Destination) ecbrcwd379(3100L93209UO00045817)From Durban Str Taxi Rank, Uitenhage into Durban Str into Algoa Rd via Despatch, join R75 into Ralo then into Koyana then into Njoli Square taxi rank and return via Daku Rd, Struandale Rd, Koyana Str and join R75 back to Durban Str Taxi Rank, Uitenhage.
- 7.1.1.6. Uitenhage (Origin), Uitenhage (Destination) ecbrcwd380(3100L93100L900045818)From Durban Str Taxi rank into Durban Str into Gibon Str into Kamesh Rd then turn into 24th Ave into Maduna Rd into 20th Ave, Tambo Village, then join 24th Ave and return via the same route.
- 7.1.1.7. Uitenhage (Origin), Kirkwood (Destination) ecbrcwd377(3100L931009Q10045815)From Durban Str Taxi Rank, Uitenhage into lower Drostdy join Caledon into Church Str then Graaff-Reinet Rd, turn onto R75 to Moses Mabida taxi rank, Kirkwood (pick up & drop off) and return via the same route. Or alternatively via Addo taxi rank.
- 7.1.1.8. Uitenhage (Origin), Port Elizabeth (Destination) ecbrcwd378(3100L93100NP00045816)From Durban Str Taxi Rank, Uitenhage into Durban Str into Algoa Rd via Despatch join R75 then into Uitenhage Road via Kwamagxaki and Kwadwesi then into Govan Mbeki ave into Holland Str into Strand Str Taxi Rank, Port Elizabeth and return via the same route.
- 7.1.1.9. Uitenhage (Origin), Uitenhage (Destination) ecbrcwd375(3100L93100L900045813)a) From Durban Str Taxi Rank into Durban Str into Magennis Str into MelBrookes Ave cross the bridge into Matanzima Rd into Ponana Tini Rd into Zinto Str cross Pityana Str into Mondile Rd, join Ponana Tini Rd again and return via the same route.

b) From Durban Str Taxi Rank into Durban Str into Magennis Str into MelBrookes Ave cross the bridge into Matanzima Rd into Ponana Tini Rd into Mondile rd into Pilani Ntsiko Rd into Ngeyakhe Str into 1st Ave into Pilani Ntsiko

Rd into Lawrence Vinqi Rd into Ponana Tini Rd and return via the same route.

c) From Durban Str Taxi Rank into Durban Str into Magennis Str into MelBrookes Ave cross the bridge into Matanzima Rd into Ponana Tini Rd into Mbengo Rd into Pilani Ntsiko Rd into Lawrence Vinqi into Ponana Tini Rd and return via the same route.

d) From Durban Str Taxi Rank into Durban Str into Magennis Str into MelBrooks Ave cross the bridge into Matanzima Rd into Ponana Tini Rd into Mondile str into Makapa Str into Dlala Str into Ponana Tini Rd and return via the same route or

From Makapa Str into Nyanda Str into Nxarane Str cross Pityana Str into Ponana Tini Rd and return to Durban Str Taxi Rank.

7.1.1.1 Uitenhage (Origin), Uitenhage (Destination) - ecbrcwd376(3100L93100L900045814)a) From Durban Str Taxi Rank into Durban Str into Magennis Rd into MelBrooks Rd into Matanzima Rd into Kama Str into Ngangelizwe into Ndlambe into Potao Str into Tshiwo Str into Phalo Str into Khozi into Hlungulu into Hintsa into Phalo Str into Matanzima Rd into Nkulu Str into Siwasa Str into Siwani into Tyhulu Str into Rayi Str into Relu Str joining Bucwa Str into Kwinana Str into Lindani Cresc then into Mabandla Square and return via the same route.

b) From Durban Str Taxi Rank into Durban Str into Magennis Rd into Melbrooks Rd into Matanzima Rd into Mabandla Rd into Bantom Str cross Bucwa Str then cross Nkohli Str then cross Zolile Nogcazi Str down into Bantom to the end of Tyok's ville, then into Helen Joseph into Philemon Kona into Fundam into Bucwa into Kwinana into Lindani Cresc into Mabandla Square and return via the same route.

3) 113 NGOLOSA STREET NU 9, MOTHERWELL, PORT

ELIZABETH, 6211 PORT ELIZABETH AND

Gazette Number: GGECWD265 (12 Aug 2017)

DISTRICTS TAXI ASSOCIATION

5) 1 x 15 (Seating)

1) AOECWDLB1361 2) VUYANI HAMILTON MABENGEZA 02 6601315576081

- not available New OL
- 6) PORT ELIZABETH AND DISTRICTS TAXI ASSOCIATION 801 CORNER HOUSE, MAIN STREET, PORT ELIZABETH, 6001
- 7.1.) Proposed List of Routes
- 7.1.1.) Minibus taxi-type service
- 7.1.1.1. NJOLI (Kwazakhele) (Origin), Engcobo (Destination) ecbrcwd058(332GEE31005D10045362)From Singlemen's Quarters taxi rank, Njoli rd, Kwazakhele into Ntshekisa Str into Ferguson Rd into old Grahamstown Rdn into Baxter Rd into Burman Rd onto N2 via Nanaga via Grahamstown, via Fort Beaufort via Seymour via Whittlesea via Queenstown via Cofimvaba to Engcobo High str taxi rank (pick up & drop off) and return via the same route.
- 7.1.1.2. NGONYAMA (Motherwell) (Origin), Uitenhage (Destination) ecbrcwd059(332KSP3100L900045363)From Ngxungxu taxi rank, NU1, Ngonyama str, Motherwell along Ngoyama str into Maku rd into Addo rd onto M20 onto M6 Despatch rd into Durban rd taxi rank, Uitenhage (pick up & drop off) and return via the same route.
- 7.1.1.3. Griffin Street Taxi Rank (Port Elizabeth) (Origin), Humansdorp (Destination) ecbrcwd062(320AG931008810045366)From Griffin Str taxi rank Holland Str into Govan Mbeki Ave onto Settlers Freeway, onto N2 via R330 to Hankey Main Rd taxi rank (pick up & drop off) proceed R330 to Meerblock taxi rank, Jeffreys Bay (pick up & drop off) back onto R330 onto R102 to Humansdorp taxi rank (pick up & drop off) and return via R102 onto N2 to Griffen Str taxi rank, Port Elizabeth.
- 7.1.1.4. Njoli Square (Nelson Mandela Rural) (Origin), Griffin Street Taxi Rank (Port Elizabeth) (Destination) ecbrcwd021(3209UO320AG900045298)From Njoli Square, Kwazakhele along Njoli Rd into Ntshekisa Str into Commercial Rd, Govan Mbeki Ave to Griffen Str Taxi Rank and return via Holland Str into Govan Mbeki Ave onto Settlers Freeway into Burman Road into Old Grahamstown Rd into Ferguson via Mendi Rd into Ngesi str into Ntshekisa Rd into Njoli Road to Njoli Square,Kwazakhele.
- 7.1.1.5. MKWENKWE (KwaDwesi) (Origin), DURBAN (Korsten) (Destination) ecbrcwd047(332EVB332AQQ00045350)From Mkwenkwe str taxi rank, Kwadwesi along Mkwenkwe str cross Uitenhage rd into Ralo str into Bethelsdorp rd into Uitenhage rd into Chase str into Keeton str into Lindsay rd into Standford rd into Durban rd taxi rank, Korsten and return via the same route.
- 7.1.1.6. NU6 Motherwell (Nelson Mandela Rural) (Origin), Griffin Street Taxi Rank (Port Elizabeth) (Destination) ecbrcwd038(3209UR320AG900045315)From NU6 taxi rank, Weza Str, Motherwell into Nzunga Str onto M17 into old Grahamstown Rd through Swartkops, onto N2 freeway through to Griffen Str taxi rank and return via M17 into Nzunga Str into Weza Str into Nyara str into Kaulela Str into Tyityaba Str into Nkcembe Str to Xhama str taxi rank, N12, Motherwell.
- 7.1.1.7. XHAMA (Motherwell) (Origin), Griffin Street Taxi Rank (Port Elizabeth) (Destination) -

ecbrcwd040(3328W2320AG900045340)From Xhama Str taxi rank, NU12, Motherwell into Nkcembe str into Ngedle str into Addo rd onto N2 Freeway (Settlers) via Russell rd to Griffen str taxi rank and return via the same route.

- 7.1.1.8. Griffin Street Taxi Rank (Port Elizabeth) (Origin), Mount Pleasant B(Urban) (Nelson Mandela Rural) (Destination) ecbrcwd044(320AG93209US00045347)From Griffen Str taxi rank, Holland Str into Govan Mbeki Ave onto Settlers freeway into Walmer Boulevard into 5th Ave into Villiers Rd into 6th Ave into Main Road (Walmer) into William Moffat Str into Harold Str (Charlo) into Walter Rd into Buffelsfontein Rd (Mount Pleasant) into Athlone Str into Cyrill Str taxi rank and return via High Str same route or Buffelsfontein, Walmer Boulevard, onto Settlers freeway, Strand Str to Griffen Str taxi rank.
- 1) AOECWDLB1361 2) Moyisi Sidwell Gwicana 57090854940873) 8978 MAVAVANA STREET, KwaZakhele, Port 04 Elizabeth, 6205 PORT ELIZABETH AND DISTRICTS
- 4) not available New OL

Elizabeth, 6205 PORT ELIZABETH AND DISTRIC TAXI ASSOCIATION 5) 1 x 15 (Seating) Gazette Number: GGECWD265 (12 Aug 2017)

- 6) PORT ELIZABETH AND DISTRICTS TAXI ASSOCIATION 801 CORNER HOUSE, MAIN STREET, PORT ELIZABETH, 6001
- 7.1.) Proposed List of Routes
- 7.1.1.) Minibus taxi-type service
- 7.1.1.1. NJOLI (Kwazakhele) (Origin), Siwalala Taxi Rank (Destination) ecbrcwd057(332GEE30014I10045360)From Singlemen's Quarters taxi rank, Njoli Rd, Kwazakhele into Ntshekisa Str into Ferguson Rd into old Grahamstown rd onto N2 via Nanaga via Grahamstown via Peddie via King William's Town via Komga via Butterworth (drop off) via Idutywa (drop off), via Umtata Main rank, York rd (pick up & drop off) and return via the same route.
- 7.1.1.2. NJOLI (Kwazakhele) (Origin), Engcobo (Destination) ecbrcwd058(332GEE31005D10045362)From Singlemen's Quarters taxi rank, Njoli rd, Kwazakhele into Ntshekisa Str into Ferguson Rd into old Grahamstown Rdn into Baxter Rd into Burman Rd onto N2 via Nanaga via Grahamstown, via Fort Beaufort via Seymour via Whittlesea via Queenstown via Cofimvaba to Engcobo High str taxi rank (pick up & drop off) and return via the same route.
- 7.1.1.3. Njoli Square (Nelson Mandela Rural) (Origin), Griffin Street Taxi Rank (Port Elizabeth) (Destination) ecbrcwd021(3209UO320AG900045298)From Njoli Square, Kwazakhele along Njoli Rd into Ntshekisa Str into Commercial Rd, Govan Mbeki Ave to Griffen Str Taxi Rank and return via Holland Str into Govan Mbeki Ave onto Settlers Freeway into Burman Road into Old Grahamstown Rd into Ferguson via Mendi Rd into Ngesi str into Ntshekisa Rd into Njoli Road to Njoli Square,Kwazakhele.
- 7.1.1.4. NU6 Motherwell (Nelson Mandela Rural) (Origin), Griffin Street Taxi Rank (Port Elizabeth) (Destination) ecbrcwd038(3209UR320AG900045315)From NU6 taxi rank, Weza Str, Motherwell into Nzunga Str onto M17 into old Grahamstown Rd through Swartkops, onto N2 freeway through to Griffen Str taxi rank and return via M17 into Nzunga Str into Weza Str into Nyara str into Kaulela Str into Tyityaba Str into Nkcembe Str to Xhama str taxi rank, N12, Motherwell.
- 7.1.1.5. Seyisi Square (Nelson Mandela Rural) (Origin), Griffin Street Taxi Rank (Port Elizabeth) (Destination) ecbrcwd023(3209UP320AG900045300)From Seyisi Square taxi rank, Kwazakhele along Seyisi Str into Maqanda Str into Moduka Str into Ntshekisa Str into Commercial Rd into Govan Mbeki Ave to Griffin Str taxi rank and return via Holland Str into Govan Mbeki Ave onto Settlers Freeway into Burman Road into Old Grahamstown Rd into Ferguson Rd into Ave A into Tshangana Str into Maqanda Str into Seyisi Square taxi rank.
- 7.1.1.6. Seyisi Square (Nelson Mandela Rural) (Origin), DURBAN (Korsten) (Destination) ecbrcwd024(3209UP332AQQ00045301)From Seyisi Square taxi rank, Kwazakhele along Seyisi Str into Maqanda Str into Moduka Str into Ntshekisa Str into Chase Str into Keeton Str into Rd into Standford Rd into Durban Road taxi rank, Korsten and return via the same route.
- 7.1.1.7. Veeplaas (Nelson Mandela Rural) (Origin), Griffin Street Taxi Rank (Port Elizabeth) (Destination) ecbrcwd030(32007X320AG900045308)From Crown taxi rank, Koyana Str, Veeplaas along Koyana Str into Njoli Rd into Ntshekisa str into Commercial Rd into Govan Mbeki Ave into Griffen Str taxi rank And return via the same route or via Settlers freeway into Commercial Rd into Uitenhage Rd into Spondo Str into Soweto Square into Mbane str into Koyana Str to Crown taxi rank, Koyana Str.
- 7.1.1.8. Griffin Street Taxi Rank (Port Elizabeth) (Origin), Humansdorp (Destination) ecbrcwd062(320AG931008810045366)From Griffin Str taxi rank Holland Str into Govan Mbeki Ave onto Settlers Freeway, onto N2 via R330 to Hankey Main Rd taxi rank (pick up & drop off) proceed R330 to Meerblock taxi rank, Jeffreys Bay (pick up & drop off) back onto R330 onto R102 to Humansdorp taxi rank (pick up & drop off) and return via R102 onto N2 to Griffen Str taxi rank, Port Elizabeth.

1) AOECWDLB1361 2) DALUBUHLE DIKO 8104085499087 21

New OL

- 4) not available
- 6)

3) 20 TACOMA PLACE, FOREST HILL, PORT ELIZABETH, 6001 5) 1 x 4 (Seating) Gazette Number: GGECWD265 (12 Aug 2017)

3) 2 HENRY STREET, VOSLOODAL, SOMERSET EAST,

5850 PORT ELIZABETH UNCEDO SERVICE TAXI

7.1.) Proposed List of Routes

7.1.1.) Metered taxi

- 7.1.1.1. Area of Operation FROM POINTS SITUATED WITHIN THE NELSON MANDELA METROPOLITAN AREA OF PORT ELIZABETH TO POINTS SITUATED WITHIN THE PROVINCE OF THE EASTERN CAPE AND RETURN. ECBRCWDMCAB002(ECECBRCWDMCAB0128722)FROM POINTS SITUATED WITHIN THE NELSON MANDELA METROPOLITAN AREA OF PORT ELIZABETH TO POINTS SITUATED WITHIN THE PROVINCE OF THE EASTERN CAPE AND RETURN.
- 1) AOECWDLB1361 2) S.A. SEPTEMBER 5702025006087 22
- 4) not available New OL
- 6) PORT ELIZABETH UNCEDO SERVICE TAXI ASSOCIATION Gazette Number: GGECWD265 (12 Aug 2017) P.O. Box 145, Main street, Port Elizabeth, 6001

7.1.) Proposed List of Routes

- 7.1.1.) Minibus taxi-type service
- 7.1.1.1. Somerset East (Origin), Somerset East (Destination) ecbrcwd449(3100JI3100JI00045906)From Uncedo taxi rank, Glen Avon rd into Glen Avon rd into Nojoli str proceed until Suurberg rd. At Aeroville entrance turn into Coetzee dr, turn into 2nd rd into Perseverance way and into Grace Crescent into Hope str into Bird ave into Carnation str and return via the same route.

ASSOCIATION

5) 1 x 21 (Seating)

- 7.1.1.2. Somerset East (Origin), Somerset East (Destination) ecbrcwd450(3100JI3100JI00045907)From Uncedo taxi rank, Glen Avon rd into Glen Avon rd into Francis str into 8th ave and return via the same route.
- 7.1.1.3. Somerset East (Origin), Somerset East (Destination) ecbrcwd451(3100JI3100JI00045908)From Uncedo taxi rank, Glen Avon rd into Glen Avon rd into 1st ave, New Brighton into Mjadu str and return via the same route.
- 7.1.1.4. Somerset East (Origin), Somerset East (Destination) ecbrcwd452(3100JI3100JI00045909)From Uncedo taxi rank, Glen Avon rd into Glen Avon rd into Francis str proceed to T-junction turn into Belgravia rd into Primrose str into Protea str and return via the same route.
- 7.1.1.5. Somerset East (Origin), Njoli Square (Nelson Mandela Rural) (Destination) ecbrcwd453(3100JI3209UO10045910)From Uncedo taxi rank, Glen Avon rd into Glen Avon rd into Worchester str into Caries str onto R63 via Cookhouse taxi rank (pick up & drop off) onto N10 via Golden Valley bus shelters (pick up & drop off) via Middleton bus shelters (pick up & drop off) via Kommadagga bus shelters (pick up & drop off) via Paterson bus shelters (pick up & drop off) via Colchester bus shelters (pick up & drop off) onto N2 proceed to Uncedo taxi rank at Njoli Square, Port Elizabeth (pick up & drop off) and return via the same route.
- 7.1.1.6. Somerset East (Origin), Cape Town CBD (City of Cape Town) (Destination) ecbrcwd454(3100JI4209SS10045912)From Uncedo taxi rank, Glen Avon rd into Glen Avon rd into Worchester str into Nojoli str onto R63 via Nelsig bus shelters, Pearston (pick up & drop off) onto R75 via Graaff-Reinet Uncedo taxi rank (pick up & drop off) proceed until N9 via Aberdeen taxi rank (pick up & drop off) proceed then onto R61 via Beaufort West taxi rank (pick up & drop off) proceed onto N1 via Leeu Gamka taxi rank (pick up & drop off) via Worcester railway station (pick up & drop off) proceed to Station Deck taxi rank, Cape Town (pick up & drop off) and return via the same route.
- 7.1.1.7. Somerset East (Origin), Bloemfontein (Destination) ecbrcwd456(3100JI71001G10045914)From Uncedo taxi rank, Glen Avon rd into Glen Avon rd into Worchester str into Charles str onto R63 via Cookhouse taxi rank (pick up & drop off) onto N10 via Cradock taxi rank (pick up & drop off) onto N9 proceed via Middelburg taxi rank (pick up & drop off) via Noupoort taxi rank (pick up & drop off) via Colesburg taxi rank (pick up & drop off) proceed onto N1 via Trompsburg taxi rank (pick up & drop off) via Edenburg taxi rank (pick up & drop off) proceed to Bloemfontein railway station (pick up & drop off) and return via the same route.

1) AOECWDLB1361	2) ZUKO WHITEY HALMET	80070159120839 9420 MVELIS	O STREET, WELLS ESTATE, PORT
39		ELIZABETH,	6211
not available	New OL	5) 1 x 4 (Seating)
6)		Gazette Number	GGECWD265 (12 Aug 2017)

6)

7.1.) Proposed List of Routes

7.1.1.) Metered taxi

7.1.1.1. Area of Operation - FROM POINTS SITUATED WITHIN THE NELSON MANDELA METROPOLITAN AREA OF PORT ELIZABETH TO POINTS SITUATED WITHIN THE PROVINCE OF THE EASTERN CAPE AND RETURN. -ECBRCWDMCAB002(ECECBRCWDMCAB0128722)FROM POINTS SITUATED WITHIN THE NELSON MANDELA METROPOLITAN AREA OF PORT ELIZABETH TO POINTS SITUATED WITHIN THE PROVINCE OF THE EASTERN CAPE AND RETURN.

1) AOECWDLB1361 50	2) Marilyn Carol Dace 6409260195083	3) 24A ALTERREA ELIZABETH, 60	AL STREET, PARSONSVLEI, PORT 01
not available	New OL	5) 1 x 7 (Seating)	
6)		Gazette Number:	GGECWD265 (12 Aug 2017)
7.1.) Proposed List of	of Routes		
7.1.1.) Metered taxi			
 ELIZABETH ECBRCWD		OVINCE OF THE EAR ROM POINTS SITUA	STERN CAPE AND RETURN
1) AOECWDLB1361 52	2) ZM Dala 6106155736084		ide, Port Elizabeth, 601 PORT D DISTRICTS TAXI ASSOCIATION
not available	New OL	5) 1 x 15 (Seating)	
/	H AND DISTRICTS TAXI ASSOCIATION USE, MAIN STREET, PORT ELIZABETH,	Gazette Number:	GGECWD265 (12 Aug 2017)

7.1.) Proposed List of Routes

6001

- 7.1.1.) Minibus taxi-type service
- 7.1.1.1. NJOLI (Kwazakhele) (Origin), Durban Metro (Destination) ecbrcwd056(332GEE21004R10045359)From Singlemen's Quarters taxi rank, Njoli Rd, Kwazakhele into Ntshekisa Str into Ferguson Rd into old Grahamstown rd onto N2 via Nanaga via Grahamstown via Peddie via King William's Town via Komga via Butterworth (drop off) via Idutywa (drop off), via Umtata Main rank, York rd (drop off & pick up) via Qumbu (drop off) via Mount Frere via Mount Ayliff via Kokstad via Hardin via Port Shepstone via Empangeni to Beria Str taxi rank, Durban (pick up & drop off) and return via the same route.
- 7.1.1.2. Griffin Street Taxi Rank (Port Elizabeth) (Origin), Humansdorp (Destination) ecbrcwd062(320AG931008810045366)From Griffin Str taxi rank Holland Str into Govan Mbeki Ave onto Settlers Freeway, onto N2 via R330 to Hankey Main Rd taxi rank (pick up & drop off) proceed R330 to Meerblock taxi rank, Jeffreys Bay (pick up & drop off) back onto R330 onto R102 to Humansdorp taxi rank (pick up & drop off) and return via R102 onto N2 to Griffen Str taxi rank, Port Elizabeth.
- 7.1.1.3. NGONYAMA (Motherwell) (Origin), Uitenhage (Destination) ecbrcwd059(332KSP3100L900045363)From Ngxungxu taxi rank, NU1, Ngonyama str, Motherwell along Ngoyama str into Maku rd into Addo rd onto M20 onto M6 Despatch rd into Durban rd taxi rank, Uitenhage (pick up & drop off) and return via the same route.
- 7.1.1.4. Njoli Square (Nelson Mandela Rural) (Origin), Griffin Street Taxi Rank (Port Elizabeth) (Destination) ecbrcwd021(3209UO320AG900045298)From Njoli Square, Kwazakhele along Njoli Rd into Ntshekisa Str into Commercial Rd, Govan Mbeki Ave to Griffen Str Taxi Rank and return via Holland Str into Govan Mbeki Ave onto Settlers Freeway into Burman Road into Old Grahamstown Rd into Ferguson via Mendi Rd into Ngesi str into Ntshekisa Rd into Njoli Road to Njoli Square,Kwazakhele.
- 7.1.1.5. Veeplaas (Nelson Mandela Rural) (Origin), Cleary Park (Nelson Mandela Rural) (Destination) ecbrcwd028(32007X3209PK00045306)From Crown taxi rank, Koyana Str, Veeplaas along Koyana str into Johnson Rd cross Uitenhage Rd into Main Road, Missionvale into Standford Road into Cleary Park taxi rank and return via the same route.
- 7.1.1.6. NU6 Motherwell (Nelson Mandela Rural) (Origin), Griffin Street Taxi Rank (Port Elizabeth) (Destination) ecbrcwd038(3209UR320AG900045315)From NU6 taxi rank, Weza Str, Motherwell into Nzunga Str onto M17 into old Grahamstown Rd through Swartkops, onto N2 freeway through to Griffen Str taxi rank and return via M17 into Nzunga Str into Weza Str into Nyara str into Kaulela Str into Tyityaba Str into Nkcembe Str to Xhama str taxi rank, N12, Motherwell.
- 7.1.1.7. GOVAN MBEKI (PE-Central) (Origin), UPE (Urban) (Nelson Mandela Rural) (Destination) -

ecbrcwd042(332AG83209UN00045342)From Griffen str taxi rank, Holland Str into Govan Mbeki Ave onto Settlers freeway into Humewood Dr into 2nd Ave into College Campus, into 3rd Ave into Erasmus dr into Admirelity Dr into University Drive and turn at UPE Entrance and return via the same route.

- 7.1.1.8. Griffin Street Taxi Rank (Port Elizabeth) (Origin), Mount Pleasant B(Urban) (Nelson Mandela Rural) (Destination) ecbrcwd044(320AG93209US00045347)From Griffen Str taxi rank, Holland Str into Govan Mbeki Ave onto Settlers freeway into Walmer Boulevard into 5th Ave into Villiers Rd into 6th Ave into Main Road (Walmer) into William Moffat Str into Harold Str (Charlo) into Walter Rd into Buffelsfontein Rd (Mount Pleasant) into Athlone Str into Cyrill Str taxi rank and return via High Str same route or Buffelsfontein, Walmer Boulevard, onto Settlers freeway, Strand Str to Griffen Str taxi rank.
- 1) AOECWDLB1361 2) ZM Dala 6106155736084 53

- 6) PORT ELIZABETH AND DISTRICTS TAXI ASSOCIATION 801 CORNER HOUSE, MAIN STREET, PORT ELIZABETH, 6001
- 5) 1 x 15 (Seating) IATION Gazette Number: GGECWD265 (12 Aug 2017) ZABETH.

3) 34 Magi Str, Zwide, Port Elizabeth, 601 PORT

ELIZABETH AND DISTRICTS TAXI ASSOCIATION

- 7.1.) Proposed List of Routes
- 7.1.1.) Minibus taxi-type service
- 7.1.1.1. Griffin Street Taxi Rank (Port Elizabeth) (Origin), Mount Pleasant B(Urban) (Nelson Mandela Rural) (Destination) ecbrcwd044(320AG93209US00045347)From Griffen Str taxi rank, Holland Str into Govan Mbeki Ave onto Settlers freeway into Walmer Boulevard into 5th Ave into Villiers Rd into 6th Ave into Main Road (Walmer) into William Moffat Str into Harold Str (Charlo) into Walter Rd into Buffelsfontein Rd (Mount Pleasant) into Athlone Str into Cyrill Str taxi rank and return via High Str same route or Buffelsfontein, Walmer Boulevard, onto Settlers freeway, Strand Str to Griffen Str taxi rank.
- 7.1.1.2. NU6 Motherwell (Nelson Mandela Rural) (Origin), Griffin Street Taxi Rank (Port Elizabeth) (Destination) ecbrcwd038(3209UR320AG900045315)From NU6 taxi rank, Weza Str, Motherwell into Nzunga Str onto M17 into old Grahamstown Rd through Swartkops, onto N2 freeway through to Griffen Str taxi rank and return via M17 into Nzunga Str into Weza Str into Nyara str into Kaulela Str into Tyityaba Str into Nkcembe Str to Xhama str taxi rank, N12, Motherwell.
- 7.1.1.3. Veeplaas (Nelson Mandela Rural) (Origin), Cleary Park (Nelson Mandela Rural) (Destination) ecbrcwd028(32007X3209PK00045306)From Crown taxi rank, Koyana Str, Veeplaas along Koyana str into Johnson Rd cross Uitenhage Rd into Main Road, Missionvale into Standford Road into Cleary Park taxi rank and return via the same route.
- 7.1.1.4. Njoli Square (Nelson Mandela Rural) (Origin), Griffin Street Taxi Rank (Port Elizabeth) (Destination) ecbrcwd021(3209UO320AG900045298)From Njoli Square, Kwazakhele along Njoli Rd into Ntshekisa Str into Commercial Rd, Govan Mbeki Ave to Griffen Str Taxi Rank and return via Holland Str into Govan Mbeki Ave onto Settlers Freeway into Burman Road into Old Grahamstown Rd into Ferguson via Mendi Rd into Ngesi str into Ntshekisa Rd into Njoli Road to Njoli Square,Kwazakhele.
- 7.1.1.5. NGONYAMA (Motherwell) (Origin), Uitenhage (Destination) ecbrcwd059(332KSP3100L900045363)From Ngxungxu taxi rank, NU1, Ngonyama str, Motherwell along Ngoyama str into Maku rd into Addo rd onto M20 onto M6 Despatch rd into Durban rd taxi rank, Uitenhage (pick up & drop off) and return via the same route.
- 7.1.1.6. Griffin Street Taxi Rank (Port Elizabeth) (Origin), Humansdorp (Destination) ecbrcwd062(320AG931008810045366)From Griffin Str taxi rank Holland Str into Govan Mbeki Ave onto Settlers Freeway, onto N2 via R330 to Hankey Main Rd taxi rank (pick up & drop off) proceed R330 to Meerblock taxi rank, Jeffreys Bay (pick up & drop off) back onto R330 onto R102 to Humansdorp taxi rank (pick up & drop off) and return via R102 onto N2 to Griffen Str taxi rank, Port Elizabeth.
- 7.1.1.7. NJOLI (Kwazakhele) (Origin), Durban Metro (Destination) ecbrcwd056(332GEE21004R10045359)From Singlemen's Quarters taxi rank, Njoli Rd, Kwazakhele into Ntshekisa Str into Ferguson Rd into old Grahamstown rd onto N2 via Nanaga via Grahamstown via Peddie via King William's Town via Komga via Butterworth (drop off) via Idutywa (drop off), via Umtata Main rank, York rd (drop off & pick up) via Qumbu (drop off) via Mount Frere via Mount Ayliff via Kokstad via Hardin via Port Shepstone via Empangeni to Beria Str taxi rank, Durban (pick up & drop off) and return via the same route.
- 7.1.1.8. MKWENKWE (KwaDwesi) (Origin), Griffin Street Taxi Rank (Port Elizabeth) (Destination) ecbrcwd046(332EVB320AG900045349)From Mkwenkwe str taxi rank, Kwadwesi along Mkwenkwe str cross Uitenhage rd into Ralo str into Bethelsdorp rd into Uitenhage rd into Commercial rd into Govan Mbeki Ave into Griffen str taxi rank and return via the same route.

⁴⁾ not available New OL

- AOECWDLB1361 2) Nokuzola Mercy Tembeni 5607120995089 6 V Street, Tantyi Location, Grahamstown, 6139 GRAHAMSTOWN UNCEDO SERVICE TAXI ASSOCIATION
 not available New OL 5) 1 x 9 (Seating)
 GRAHAMSTOWN UNCEDO SERVICE TAXI ASSOCIATION Gazette Number: GGECWD265 (12 Aug 2017) P O BOX 140, GRAHAMSTOWN, GRAHAMSTOWN, 6140
 7.1.) Proposed List of Routes
 7.1.1. Grahamstown (Origin), Grahamstown (Destination) - ecbrcwd422(31006E31006E00045869)1. From Extension 6, 8 and 9 loza Township taxi ranks via Sonny Str into Vellem Str. Nompondo Str down Mandela Str into Albert Str down
 - and 9 Joza Township taxi ranks via Sonny Str into Vellem Str, Nompondo Str down Mandela Str into Albert Str down Raglan and Beaufort Str into Hill Str or Bathurst Str into High Str into Somerset Str – up Cradock Rd to upside Army Base and back down Cradock Rd through Howick Str into Constitution and up Milner Str to Settlers Hospital and back into Bathurst Str into Baufort Str into Raglan Rd up N2 into Ncame Str into Sonny Str to Extension 6, 8 and 9 Joza Township taxi rank. Or

From Extension 6, 8 and 9 Joza Township taxi rank via Sonny Str into Vellem,

Nompondo Str through Mandela and Albert Str into Raglan Road through Beaufort into Hill Str or Bathurst Str into High into Somerset Str via Constitution Str into Milner Str via Settlers Hospital and back up Ilchester down Taunton Rd and back down Templeton Drive into Park Rd into Caldicott into Albany Road into Fitchat Str via Mandela to Joza route and return via the same route.

2. From OK-Checkers taxi rank in High Str via Bathurst or Hill Str down Beaufort Str, Raglan Rd into Albert Str up Mandela Str down Ncame Str to Extension 7, 8 and 9 Joza Township taxi ranks and return via the same route.

 From Shoprite Taxi rank into Market Str into York Str down Beaufort Str joining Raglan Rd through Mandela Str and Sonny via Extension 5 to Extension 7, 8 and 9 Joza Township taxi rank and return via the same route. Or

From Shoprite Taxi rank down Market Str into York Str down Beaufort Str – Raglan Road into Albert Str up Victoria Road to Hlalani Location pass Lombo Str into Mandela Str via Xolani Location and return into "O" Str through Mandela Str to Shoprite Taxi rank and return.

4. From Queen Str Sheltered Taxi rank into Link Str though Beaufort Str and up Raglan Rd through N2 National Road into Ncame Str into Sonny Str via Extension 5 to Extension 6 and return via the same route.

- 7.1.1.2. Grahamstown (Origin), Khayelitsha (Khayelitsha) (Destination) ecbrcwd423(31006E4200P910045870)From Uncedo Taxi rank, upper Raglan Rd down Raglan Rd then straight up Beaufort Str and then turn onto N2 then turn via Motherwell or down Daku Rd taxi rank, Port Elizabeth (drop off & pick up) again up Daku Rd then turn Struandale Rd then turn Ntshekisa Rd then turn Uitenhage Rd then turn right Cape Rd then onto the N2 via Humansdorp to Skosana Taxi rank, Plettenberg Bay (pick up & drop off) via Nelson Str, Knysna to Cradock Str Taxi Rank, George (drop off & pick up) to taxi rank in Bill Jeffrey Drive, Mosselbay (pick up & drop off) via Riversdale, River Sonderend, via Swellendam, Caledon, Grabouw, Somerset West then to Khayelitsha taxi rank, Cape Town (pick up & drop off) and return via the same route.
- 7.1.1.3. Grahamstown (Origin), Durban Metro (Destination) ecbrcwd424(31006E21004R10045871)From Uncedo Taxi Rank upper Raglan Rd up Raglan Rd then M2 via Peddie Taxi rank (drop off & pick up) via King William's Town Market Square taxi rank (drop off & pick up) via Komga via Butterworth, Grubb Street taxi rank (drop off & pick up) then via Idutywa then to Umtata, Eagle Str taxi rank (drop off & pick up) then to Qumba via Mount Frere, via Mount Ayliff via Kokstad, via Hardin Port Shepstone to Swintin Str taxi rank next to Walmer Hostel, Durban (drop off & pick up) and return via the same route.
- 7.1.1.4. Grahamstown (Origin), Kwazakhele (Nelson Mandela Rural) (Destination) ecbrcwd425(31006E3200DA10045872)From Uncedo taxi rank upper Raglan Rd, down Raglan Rd joining Beaufort Str via Shoprite Local Taxi rank (pick up) up George Str onto N2 via Bathurst Taxi Rank (George Str) (drop off & pick up) via Port Alfred Taxi rank (drop off & pick up) and onto R72 via Kenton on Sea taxi rank (drop off & pick up) then onto R72 then turn left via Ncanara onto N2, then down Daku Rd to Njoli Square taxi rank, Kwazakhele, Port Elizabeth (drop off & pick up) and return via the same route.
- 7.1.1.5. Grahamstown (Origin), Queenstown (Destination) ecbrcwd426(31006E3100HT10045873)From Uncedo taxi rank, upper Raglan Rd, onto N2, onto R67, onto R63 via Fort Beaufort, Camble Str taxi rank (drop off & pick up) and turn Camble Str and onto R67 Alice Taxi rank (drop off & pick up) and return through R67 then Camble Str then onto R67 via Seymour Taxi Rank (drop off & pick up) via Whittlesea Taxi Rank (drop off & pick up) to Victoria Rd Taxi Rank, Queenstown (drop off & pick up) and return via the same route.

7.1.1.6. Grahamstown (Origin), Johannesburg Other (Johannesburg South) (Destination) ecbrcwd427(31006E12059J10045874)From Uncedo Taxi Rank upper Raglan Rd, then onto N2 onto R67, onto R63 via Fort Beaufort Camble Str taxi rank (drop off & pick up) turn Camble Str, onto R67 to Alice Taxi rank (drop off & pick up) and return through R67 then Camble Str, join R67 via Seymour Taxi Rank (drop off & pick up) and via Whittlesea Taxi rank (drop off & pick up) to Queenstown turn onto N6 via Aliwal North via Boxville via Smithfield via Reddersburg then via Bloemfontein via Kroonstad via Ventersburg to Johannesburg Park Station Taxi Rank (drop off & pick up) and return via the same route.

- 1) AOECWDLB1361 2) FEZILE MAJOLA 8001105859086 58
- 4) not available New OL

- 3) 9026 MAVAVANA STREET, KWAZAKHELE, PORT ELIZABETH, 6205 PORT ELIZABETH UNCEDO SERVICE TAXI ASSOCIATION
- 5) 1 x 15 (Seating)
- 6) PORT ELIZABETH UNCEDO SERVICE TAXI ASSOCIATION Gazette Number: GGECWD265 (12 Aug 2017) P.O. Box 145, Main street, Port Elizabeth, 6001

7.1.) Proposed List of Routes

- 7.1.1.) Minibus taxi-type service
- 7.1.1.1. Port Elizabeth (Origin), Port Elizabeth (Destination) ecbrcwd428(3100NP3100NP00045875)From NU2 taxi rank, Motherwell turn into Ngonyama Rd, then into Maku Rd into Addo Rd into NU2, turn left to city off ramp M4 to Sidon Str into Darling Str into Govan Mbeki Ave, turn into Cawood Str, North End and return via the same route.
- 7.1.1.2. Port Elizabeth (Origin), Uitenhage (Destination) ecbrcwd429(3100NP3100L900045876)From Njoli Square taxi rank, Kwazakhele up Daku Rd, into Struandale Rd into Spondo Str into Uitenhage Rd via Despatch then join Algoa Rd turn into Drostdy Str into Constitution Rd taxi rank, Uitenhage and return via Kwamagxaki Ralo Str then Koyana Str into Njoli Rd to Njoli Square taxi rank.
- 7.1.1.3. Port Elizabeth (Origin), Port Elizabeth (Destination) ecbrcwd433(3100NP3100NP00045881)From Ngonyama taxi rank, Motherwell into Ngonyama Rd into Maku Rd into Addo Rd onto the N2 turn left to Kempston Rd off ramp up CJ Langenhoven Rd into Cape Rd into William Moffett Rd into Buffelsfontein Rd proceed till end of the Road at the Chinese Shop (Mount Pleasant) and return via the same route.
- 7.1.1.4. Port Elizabeth (Origin), Port Elizabeth (Destination) ecbrcwd434(3100NP3100NP00045883)From Ngonyama taxi rank, Motherwell into Ngonyama Rd into Maku Rd into Addo Rd onto the N2 turn left to city off ramp M4 turn left to Humewood then into University Rd proceed to UPE Entrance, Summerstrand (drop off only) and return via the same route.
- 7.1.1.5. Port Elizabeth (Origin), Port Elizabeth (Destination) ecbrcwd435(3100NP3100NP00045884)From Ngonyama taxi rank, Motherwell into Ngonyama Rd into Maku Rd into Addo Rd onto the N2 turn left to Kempston Rd off ramp up CJ Langenhoven Rd turn left to Greenacres Shopping Complex taxi rank and return via the same Route
- 7.1.1.6. Njoli Square (Nelson Mandela Rural) (Origin), Khayelitsha (Khayelitsha) (Destination) ecbrcwd443(3209UO4200P910045899)From Njoli taxi rank, Kwazakhele alond Daku Rd, into Struandale Rd, into Ntshekisa Rd, into Uitenhage Rd onto the N2, via Humansdorp, via Plettenberg Bay, Skosana taxi rank, (drop off & pick up) via Knysna, Nelson Str taxi rank (drop off & pick up) via George, Cradock Str taxi rank (drop off & pick up) via Mosselbay, Bill Jeffrey Dr taxi rank (drop off & pick up) via Riversdale, via Riviersonderend, via Swellendam, via Caledon, via Grabouw via Somerset West proceed to the Khayelitsha taxi rank, Cape Town (drop off & pick up) and return via the same route.
- 7.1.1.7. Njoli Square (Nelson Mandela Rural) (Origin), Johannesburg Other (Johannesburg South) (Destination) ecbrcwd444(3209UO12059J10045901)From Njoli taxi rank, Kwazakhele down Daku Rd then onto the M17 into Addo Rd onto the N2 Freeway, then onto the R67 via Whittlesea taxi rank (drop off & pick up) via Queenstown, turn onto the N6 via Aliwal North, via Rouxville, via Smithfield, via Reddersburg, via Bloemfontein, via Kroonstad, via Ventersburg then proceed to the Park Station taxi rank, Johannesburg (drop off & pick up) and return via Colesburg, onto the N9, via Noupoort, via Middelburg, via Cradock then onto the N10 via Cookhouse, via Paterson, onto the N2, into Addo Rd, onto M17 then into Daku Rd to Njoli taxi rank, Kwazakhele, Port Elizabeth.
- 7.1.1.8. Njoli Square (Nelson Mandela Rural) (Origin), East London (Destination) ecbrcwd445(3209UO31004U10045902)From Njoli taxi rank, Kwazakhele down Daku Rd then onto the M17 into Addo Rd onto the N2 via Ncanaha onto the R72 via Alexandria taxi rank (drop off & pick up) via Kenton-on-sea taxi rank (drop off & pick up) via Port Alfred taxi rank (drop off & pick up) proceed to North Str taxi rank, East London (drop off & pick up) and return via the same route.
- 7.1.1.9. Njoli Square (Nelson Mandela Rural) (Origin), Umtata (Destination) ecbrcwd448(3209UO3100L110045905)From Njoli taxi rank, Kwazakhele down Daku Rd then onto the M17 into Addo Rd onto the N2 via Grahamstown, Raglan Str taxi rank (drop off & pick up) via Peddie taxi rank (drop off & pick up) via King William's Town, Market Square taxi rank (drop off & pick up) via Komga via Butterworth, Grubb Str taxi rank (drop off & pick up) then via Idutywa to Eagle Str taxi rank, Umtata (drop off & pick up) and return via the same route.

1) AOECWDLB136	1 2) NOLUFEFE GWANYA 760210105408	34 3) 9 MVUSELELO STREET, JOE SLOVO, PORT
61		ELIZABETH, 6211 PORT ELIZABETH AND
		DISTRICTS TAXI ASSOCIATION
 not available 	New OL	5) 1 x 15 (Seating)

6) PORT ELIZABETH AND DISTRICTS TAXI ASSOCIATION 801 CORNER HOUSE MAIN STREET PORT ELIZABETH 5) 1 x 15 (Seating) Gazette Number: GGECWD265 (12 Aug 2017) 6001

7.1.) Proposed List of Routes

- 7.1.1.) Minibus taxi-type service
- 7.1.1.1. MKWENKWE (KwaDwesi) (Origin), Griffin Street Taxi Rank (Port Elizabeth) (Destination) ecbrcwd046(332EVB320AG900045349)From Mkwenkwe str taxi rank, Kwadwesi along Mkwenkwe str cross Uitenhage rd into Ralo str into Bethelsdorp rd into Uitenhage rd into Commercial rd into Govan Mbeki Ave into Griffen str taxi rank and return via the same route.
- 7.1.1.2. NJOLI (Kwazakhele) (Origin), Engcobo (Destination) ecbrcwd058(332GEE31005D10045362)From Singlemen's Quarters taxi rank, Njoli rd, Kwazakhele into Ntshekisa Str into Ferguson Rd into old Grahamstown Rdn into Baxter Rd into Burman Rd onto N2 via Nanaga via Grahamstown, via Fort Beaufort via Seymour via Whittlesea via Queenstown via Cofimvaba to Engcobo High str taxi rank (pick up & drop off) and return via the same route.
- 7.1.1.3. MKWENKWE (KwaDwesi) (Origin), DURBAN (Korsten) (Destination) ecbrcwd047(332EVB332AQQ00045350)From Mkwenkwe str taxi rank, Kwadwesi along Mkwenkwe str cross Uitenhage rd into Ralo str into Bethelsdorp rd into Uitenhage rd into Chase str into Keeton str into Lindsay rd into Standford rd into Durban rd taxi rank, Korsten and return via the same route.
- 7.1.1.4. NGONYAMA (Motherwell) (Origin), Uitenhage (Destination) ecbrcwd059(332KSP3100L900045363)From Ngxungxu taxi rank, NU1, Ngonyama str, Motherwell along Ngoyama str into Maku rd into Addo rd onto M20 onto M6 Despatch rd into Durban rd taxi rank, Uitenhage (pick up & drop off) and return via the same route.
- 7.1.1.5. Griffin Street Taxi Rank (Port Elizabeth) (Origin), Humansdorp (Destination) ecbrcwd062(320AG931008810045366)From Griffin Str taxi rank Holland Str into Govan Mbeki Ave onto Settlers Freeway, onto N2 via R330 to Hankey Main Rd taxi rank (pick up & drop off) proceed R330 to Meerblock taxi rank, Jeffreys Bay (pick up & drop off) back onto R330 onto R102 to Humansdorp taxi rank (pick up & drop off) and return via R102 onto N2 to Griffen Str taxi rank, Port Elizabeth.
- 7.1.1.6. KwaNoxolo (Nelson Mandela Rural) (Origin), Griffin Street Taxi Rank (Port Elizabeth) (Destination) ecbrcwd032(320079320AG900045309)From KwaNoxolo Township taxi rank into old Uitenhage Rd through Kleinskool, Main Rd, Missionvale into Uitenhage Rd into Commercial Rd, into Govan Mbeki Ave into Griffen Str taxi rank and return via Holland str onto Settlers Freeway into Commercial Rd into Uitenhage Rd, Main Rd, Missionvale, Kleinskool to KwaNoxolo taxi rank.
- 7.1.1.7. NU6 Motherwell (Nelson Mandela Rural) (Origin), Griffin Street Taxi Rank (Port Elizabeth) (Destination) ecbrcwd038(3209UR320AG900045315)From NU6 taxi rank, Weza Str, Motherwell into Nzunga Str onto M17 into old Grahamstown Rd through Swartkops, onto N2 freeway through to Griffen Str taxi rank and return via M17 into Nzunga Str into Weza Str into Nyara str into Kaulela Str into Tyityaba Str into Nkcembe Str to Xhama str taxi rank, N12, Motherwell.
- 7.1.1.8. Griffin Street Taxi Rank (Port Elizabeth) (Origin), Mount Pleasant B(Urban) (Nelson Mandela Rural) (Destination) ecbrcwd044(320AG93209US00045347)From Griffen Str taxi rank, Holland Str into Govan Mbeki Ave onto Settlers freeway into Walmer Boulevard into 5th Ave into Villiers Rd into 6th Ave into Main Road (Walmer) into William Moffat Str into Harold Str (Charlo) into Walter Rd into Buffelsfontein Rd (Mount Pleasant) into Athlone Str into Cyrill Str taxi rank and return via High Str same route or Buffelsfontein, Walmer Boulevard, onto Settlers freeway, Strand Str to Griffen Str taxi rank.

1) AOECWDLB1361 2) NOLUFEFE GWANYA 7602101054084 62	3) 9 MVUSELELO STREET, JOE SLOVO, PORT ELIZABETH, 6211 PORT ELIZABETH AND DISTRICTS TAXI ASSOCIATION
4) not available New OL	5) 1 x 15 (Seating)
 PORT ELIZABETH AND DISTRICTS TAXI ASSOCIATION 801 CORNER HOUSE, MAIN STREET, PORT ELIZABETH, 6001 	Gazette Number: GGECWD265 (12 Aug 2017)
7.1.) Proposed List of Routes	
7.1.1.) Minibus taxi-type service	
	taxi rank, Holland Str into Govan Mbeki Ave onto Settlers ampus, into 3rd Ave into Erasmus dr into Admirelity Dr into

7.1.1.2. KwaNoxolo (Nelson Mandela Rural) (Origin), Griffin Street Taxi Rank (Port Elizabeth) (Destination) ecbrcwd032(320079320AG900045309)From KwaNoxolo Township taxi rank into old Uitenhage Rd through Kleinskool, Main Rd, Missionvale into Uitenhage Rd into Commercial Rd, into Govan Mbeki Ave into Griffen Str taxi rank and return via Holland str onto Settlers Freeway into Commercial Rd into Uitenhage Rd, Main Rd, Missionvale, Kleinskool to KwaNoxolo taxi rank.

- 7.1.1.3. NU6 Motherwell (Nelson Mandela Rural) (Origin), Griffin Street Taxi Rank (Port Elizabeth) (Destination) ecbrcwd038(3209UR320AG900045315)From NU6 taxi rank, Weza Str, Motherwell into Nzunga Str onto M17 into old Grahamstown Rd through Swartkops, onto N2 freeway through to Griffen Str taxi rank and return via M17 into Nzunga Str into Weza Str into Nyara str into Kaulela Str into Tyityaba Str into Nkcembe Str to Xhama str taxi rank, N12, Motherwell.
- 7.1.1.4. Griffin Street Taxi Rank (Port Elizabeth) (Origin), Humansdorp (Destination) ecbrcwd062(320AG931008810045366)From Griffin Str taxi rank Holland Str into Govan Mbeki Ave onto Settlers Freeway, onto N2 via R330 to Hankey Main Rd taxi rank (pick up & drop off) proceed R330 to Meerblock taxi rank, Jeffreys Bay (pick up & drop off) back onto R330 onto R102 to Humansdorp taxi rank (pick up & drop off) and return via R102 onto N2 to Griffen Str taxi rank, Port Elizabeth.
- 7.1.1.5. NGONYAMA (Motherwell) (Origin), Uitenhage (Destination) ecbrcwd059(332KSP3100L900045363)From Ngxungxu taxi rank, NU1, Ngonyama str, Motherwell along Ngoyama str into Maku rd into Addo rd onto M20 onto M6 Despatch rd into Durban rd taxi rank, Uitenhage (pick up & drop off) and return via the same route.
- 7.1.1.6. NJOLI (Kwazakhele) (Origin), Engcobo (Destination) ecbrcwd058(332GEE31005D10045362)From Singlemen's Quarters taxi rank, Njoli rd, Kwazakhele into Ntshekisa Str into Ferguson Rd into old Grahamstown Rdn into Baxter Rd into Burman Rd onto N2 via Nanaga via Grahamstown, via Fort Beaufort via Seymour via Whittlesea via Queenstown via Cofimvaba to Engcobo High str taxi rank (pick up & drop off) and return via the same route.
- 7.1.1.7. MKWENKWE (KwaDwesi) (Origin), Griffin Street Taxi Rank (Port Elizabeth) (Destination) ecbrcwd046(332EVB320AG900045349)From Mkwenkwe str taxi rank, Kwadwesi along Mkwenkwe str cross Uitenhage rd into Ralo str into Bethelsdorp rd into Uitenhage rd into Commercial rd into Govan Mbeki Ave into Griffen str taxi rank and return via the same route.
- 7.1.1.8. MKWENKWE (KwaDwesi) (Origin), DURBAN (Korsten) (Destination) ecbrcwd047(332EVB332AQQ00045350)From Mkwenkwe str taxi rank, Kwadwesi along Mkwenkwe str cross Uitenhage rd into Ralo str into Bethelsdorp rd into Uitenhage rd into Chase str into Keeton str into Lindsay rd into Standford rd into Durban rd taxi rank, Korsten and return via the same route.
- 1) AOECWDLB1361 2) N Ntantiso 6910115743084 63
- 4) not available New OL
- 6) Uitenhage and District Taxi Association PO Box 1330, Uitenhage , Uitenhage , 6230
- 3) 15 CROCUS STREET, FAIRBRIDGE HEIGHTS, UITENHAGE, 6120 Uitenhage and District Taxi Association
 5) 1 x 15 (Seating)
 Gazette Number: GGECWD265 (12 Aug 2017)

- 7.1.) Proposed List of Routes
- 7.1.1.) Minibus taxi-type service
- 7.1.1.1. Uitenhage (Origin), Uitenhage (Destination) ecbrcwd375(3100L93100L900045813)a) From Durban Str Taxi Rank into Durban Str into Magennis Str into MelBrookes Ave cross the bridge into Matanzima Rd into Ponana Tini Rd into Zinto Str cross Pityana Str into Mondile Rd, join Ponana Tini Rd again and return via the same route.

b) From Durban Str Taxi Rank into Durban Str into Magennis Str into MelBrookes Ave cross the bridge into Matanzima Rd into Ponana Tini Rd into Mondile rd into Pilani Ntsiko Rd into Ngeyakhe Str into 1st Ave into Pilani Ntsiko Rd into Lawrence Vinqi Rd into Ponana Tini Rd and return via the same route.

c) From Durban Str Taxi Rank into Durban Str into Magennis Str into MelBrookes Ave cross the bridge into Matanzima Rd into Ponana Tini Rd into Mbengo Rd into Pilani Ntsiko Rd into Lawrence Vinqi into Ponana Tini Rd and return via the same route.

d) From Durban Str Taxi Rank into Durban Str into Magennis Str into MelBrooks Ave cross the bridge into Matanzima Rd into Ponana Tini Rd into Mondile str into Makapa Str into Dlala Str into Ponana Tini Rd and return via the same route or

From Makapa Str into Nyanda Str into Nxarane Str cross Pityana Str into Ponana Tini Rd and return to Durban Str Taxi Rank.

- 7.1.1.2. Uitenhage (Origin), Uitenhage (Destination) ecbrcwd376(3100L93100L900045814)a) From Durban Str Taxi Rank into Durban Str into Magennis Rd into MelBrooks Rd into Matanzima Rd into Kama Str into Ngangelizwe into Ndlambe into Potao Str into Tshiwo Str into Phalo Str into Khozi into Hlungulu into Hintsa into Phalo Str into Matanzima Rd into Nkulu Str into Siwasa Str into Siwani into Tyhulu Str into Rayi Str into Relu Str joining Bucwa Str into Kwinana Str into Lindani Cresc then into Mabandla Square and return via the same route.
 - b) From Durban Str Taxi Rank into Durban Str into Magennis Rd into Melbrooks Rd into Matanzima Rd into

Mabandla Rd into Bantom Str cross Bucwa Str then cross Nkohli Str then cross Zolile Nogcazi Str down into Bantom to the end of Tyok's ville, then into Helen Joseph into Philemon Kona into Fundam into Bucwa into Kwinana into Lindani Cresc into Mabandla Square and return via the same route.

- 7.1.1.3. Uitenhage (Origin), Umtata (Destination) ecbrcwd383(3100L93100L110045821)From Durban Str Taxi Rank, Uitenhage into Durban Str into Drostdy Rd into Caledon Str to Riebeeck Hoogte into Daniel Pienaar Rd into Addo Rd into Coega Rd join the N2 via Beaufort str taxi rank, Grahamstown (pick up & drop off) via Peddie (pick up & drop off) via Walker str taxi rank, King William's Town (pick up & drop off) via Main str, Bisho (pick up & drop off) via Butterworth via Main str, Komga (pick up & drop off) via Main str, Idutywa (pick up & drop off) straight into Mandela Dr into the taxi rank at York Rd, Umtata (pick up & drop off)and return via the same route.
- 7.1.1.4. Uitenhage (Origin), Graaff-Reinet (Destination) ecbrcwd384(3100L931006B10045822)From Durban Str Taxi Rank, Uitenhage into Durban Str into Market Str into Caledon Str into Church Str join Graaff-Reinet Rd onto the R75 via Bricks Field str, Jansenville (pick up & drop off) to Goedhals Square, Graaff-Reinet (pick up & drop off) and return via the same route.
- 7.1.1.5. Uitenhage (Origin), Kirkwood (Destination) ecbrcwd377(3100L931009Q10045815)From Durban Str Taxi Rank, Uitenhage into lower Drostdy join Caledon into Church Str then Graaff-Reinet Rd, turn onto R75 to Moses Mabida taxi rank, Kirkwood (pick up & drop off) and return via the same route. Or alternatively via Addo taxi rank.
- 7.1.1.6. Uitenhage (Origin), Njoli Square (Nelson Mandela Rural) (Destination) ecbrcwd379(3100L93209UO00045817)From Durban Str Taxi Rank, Uitenhage into Durban Str into Algoa Rd via Despatch, join R75 into Ralo then into Koyana then into Njoli Square taxi rank and return via Daku Rd, Struandale Rd, Koyana Str and join R75 back to Durban Str Taxi Rank, Uitenhage.
- 7.1.1.7. Uitenhage (Origin), Port Elizabeth (Destination) ecbrcwd378(3100L93100NP00045816)From Durban Str Taxi Rank, Uitenhage into Durban Str into Algoa Rd via Despatch join R75 then into Uitenhage Road via Kwamagxaki and Kwadwesi then into Govan Mbeki ave into Holland Str into Strand Str Taxi Rank, Port Elizabeth and return via the same route.
- 7.1.1.8. Uitenhage (Origin), Despatch (Destination) ecbrcwd381(3100L931004700045819)From Durban Str taxi rank proceed into Algoa Rd pass Goodyear and Volkswagen factories pass the bridge and turn into Botha Rd into Main Rd, Despatch proceed across the robot into Azalia Park and turn back into Main Rd, Despatch proceed until turn into Handel Str into Berg Str into Bergsig Str proceed to Daleview pass Resevoir Hills proceed and turn into Lorrie Rd pass Kayamnandi Cemetary into Thobil Busakwe Str down to 4-way stop proceed into Fort Calata Str proceed pass Nomathamsanqa School into Nonthinga Str proceed to J Moroko Str join Busakwe Str into Chief Albert Luthuli Rd into Voortrekker Str into Botha Str proceed into Durban Str to Durban str taxi rank, Uitenhage.
- 7.1.1.9. Uitenhage (Origin), Uitenhage (Destination) ecbrcwd382(3100L93100L900045820)From Durban Str taxi rank into Caledon Str proceed into Market Str into Birds Str into John Str (pick up and drop off) proceed into Cuyler Str cross bridge to join Rocklands Rd (pick up and drop off) to Rocklands turn into Wide Horizon Rd and to all farms surroundings or proceed straight to Rocklands garage (pick up & drop off), proceed via Thornhill and all surroundings farms and via Fairview (pick up and drop off) proceed to St. Albans (pick up & drop off) and return via the same route.
- 1) AOECWDLB1361 2) M.J. MBOTYA 5403255689086 64

- 6) Uitenhage and District Taxi Association PO Box 1330, Uitenhage , Uitenhage , 6230
- 7.1.) Proposed List of Routes
- 7.1.1.) Minibus taxi-type service

6230 Uitenhage and District Taxi Association 5) 1 x 13 (Seating) Gazette Number: GGECWD265 (12 Aug 2017)

3) 10 NKWILI STREET, KWANOBUHLE, UITENHAGE,

- 7.1.1.1. Uitenhage (Origin), Port Elizabeth (Destination) ecbrcwd378(3100L93100NP00045816)From Durban Str Taxi Rank, Uitenhage into Durban Str into Algoa Rd via Despatch join R75 then into Uitenhage Road via Kwamagxaki and Kwadwesi then into Govan Mbeki ave into Holland Str into Strand Str Taxi Rank, Port Elizabeth and return via the same route.
- 7.1.1.2. Uitenhage (Origin), Despatch (Destination) ecbrcwd381(3100L931004700045819)From Durban Str taxi rank proceed into Algoa Rd pass Goodyear and Volkswagen factories pass the bridge and turn into Botha Rd into Main Rd, Despatch proceed across the robot into Azalia Park and turn back into Main Rd, Despatch proceed until turn into Handel Str into Berg Str into Bergsig Str proceed to Daleview pass Resevoir Hills proceed and turn into Lorrie Rd pass Kayamnandi Cemetary into Thobil Busakwe Str down to 4-way stop proceed into Fort Calata Str proceed pass Nomathamsanqa School into Nonthinga Str proceed to J Moroko Str join Busakwe Str into Chief Albert Luthuli Rd into Voortrekker Str into Botha Str proceed into Durban Str to Durban str taxi rank, Uitenhage.
- 7.1.1.3. Uitenhage (Origin), Njoli Square (Nelson Mandela Rural) (Destination) ecbrcwd379(3100L93209UO00045817)From Durban Str Taxi Rank, Uitenhage into Durban Str into Algoa Rd via Despatch, join R75 into Ralo then into Koyana then into Njoli Square taxi rank and return via Daku Rd, Struandale Rd, Koyana Str and join R75 back to Durban Str Taxi

⁴⁾ not available New OL

Rank, Uitenhage.

- 7.1.1.4. Uitenhage (Origin), Kirkwood (Destination) ecbrcwd377(3100L931009Q10045815)From Durban Str Taxi Rank, Uitenhage into lower Drostdy join Caledon into Church Str then Graaff-Reinet Rd, turn onto R75 to Moses Mabida taxi rank, Kirkwood (pick up & drop off) and return via the same route. Or alternatively via Addo taxi rank.
- 7.1.1.5. Uitenhage (Origin), Graaff-Reinet (Destination) ecbrcwd384(3100L931006B10045822)From Durban Str Taxi Rank, Uitenhage into Durban Str into Market Str into Caledon Str into Church Str join Graaff-Reinet Rd onto the R75 via Bricks Field str, Jansenville (pick up & drop off) to Goedhals Square, Graaff-Reinet (pick up & drop off) and return via the same route.
- 7.1.1.6. Uitenhage (Origin), Uitenhage (Destination) ecbrcwd376(3100L93100L900045814)a) From Durban Str Taxi Rank into Durban Str into Magennis Rd into MelBrooks Rd into Matanzima Rd into Kama Str into Ngangelizwe into Ndlambe into Potao Str into Tshiwo Str into Phalo Str into Khozi into Hlungulu into Hintsa into Phalo Str into Matanzima Rd into Nkulu Str into Siwasa Str into Siwani into Tyhulu Str into Rayi Str into Relu Str joining Bucwa Str into Kwinana Str into Lindani Cresc then into Mabandla Square and return via the same route.

b) From Durban Str Taxi Rank into Durban Str into Magennis Rd into Melbrooks Rd into Matanzima Rd into Mabandla Rd into Bantom Str cross Bucwa Str then cross Nkohli Str then cross Zolile Nogcazi Str down into Bantom to the end of Tyok's ville, then into Helen Joseph into Philemon Kona into Fundam into Bucwa into Kwinana into Lindani Cresc into Mabandla Square and return via the same route.

7.1.1.7. Uitenhage (Origin), Uitenhage (Destination) - ecbrcwd375(3100L93100L900045813)a) From Durban Str Taxi Rank into Durban Str into Magennis Str into MelBrookes Ave cross the bridge into Matanzima Rd into Ponana Tini Rd into Zinto Str cross Pityana Str into Mondile Rd, join Ponana Tini Rd again and return via the same route.

b) From Durban Str Taxi Rank into Durban Str into Magennis Str into MelBrookes Ave cross the bridge into Matanzima Rd into Ponana Tini Rd into Mondile rd into Pilani Ntsiko Rd into Ngeyakhe Str into 1st Ave into Pilani Ntsiko Rd into Lawrence Vingi Rd into Ponana Tini Rd and return via the same route.

c) From Durban Str Taxi Rank into Durban Str into Magennis Str into MelBrookes Ave cross the bridge into Matanzima Rd into Ponana Tini Rd into Mbengo Rd into Pilani Ntsiko Rd into Lawrence Vinqi into Ponana Tini Rd and return via the same route.

d) From Durban Str Taxi Rank into Durban Str into Magennis Str into MelBrooks Ave cross the bridge into Matanzima Rd into Ponana Tini Rd into Mondile str into Makapa Str into Dlala Str into Ponana Tini Rd and return via the same route or

From Makapa Str into Nyanda Str into Nxarane Str cross Pityana Str into Ponana Tini Rd and return to Durban Str Taxi Rank.

7.1.1.8. Uitenhage (Origin), Umtata (Destination) - ecbrcwd383(3100L93100L110045821)From Durban Str Taxi Rank, Uitenhage into Durban Str into Drostdy Rd into Caledon Str to Riebeeck Hoogte into Daniel Pienaar Rd into Addo Rd into Coega Rd join the N2 via Beaufort str taxi rank, Grahamstown (pick up & drop off) via Peddie (pick up & drop off) via Walker str taxi rank, King William's Town (pick up & drop off) via Main str, Bisho (pick up & drop off) via Butterworth via Main str, Komga (pick up & drop off) via Main str, Idutywa (pick up & drop off) straight into Mandela Dr into the taxi rank at York Rd, Umtata (pick up & drop off)and return via the same route.

1) AOECWDLB1361 65	2) E.M. MATSHAKA 5506260886081	 3) 12 NJOMBA STREET, KWANOBUHLE, UITENHAGE, 6242 Uitenhage and District Taxi Association 	
not available	New OL	5) 1 x 13 (Seating)	
 6) Uitenhage and Di Uitenhage , Uiten 	strict Taxi Association PO Box 1330, hage , 6230	Gazette Number: GGECWD265 (12 Aug 2017)	
7.1.) Proposed List	of Routes		

7.1.1.) Minibus taxi-type service

7.1.1.1. Uitenhage (Origin), Uitenhage (Destination) - ecbrcwd375(3100L93100L900045813)a) From Durban Str Taxi Rank into Durban Str into Magennis Str into MelBrookes Ave cross the bridge into Matanzima Rd into Ponana Tini Rd into Zinto Str cross Pityana Str into Mondile Rd, join Ponana Tini Rd again and return via the same route.

b) From Durban Str Taxi Rank into Durban Str into Magennis Str into MelBrookes Ave cross the bridge into Matanzima Rd into Ponana Tini Rd into Mondile rd into Pilani Ntsiko Rd into Ngeyakhe Str into 1st Ave into Pilani Ntsiko Rd into Lawrence Vinqi Rd into Ponana Tini Rd and return via the same route.

c) From Durban Str Taxi Rank into Durban Str into Magennis Str into MelBrookes Ave cross the bridge into Matanzima Rd into Ponana Tini Rd into Mbengo Rd into Pilani Ntsiko Rd into Lawrence Vinqi into Ponana Tini Rd and

return via the same route.

d) From Durban Str Taxi Rank into Durban Str into Magennis Str into MelBrooks Ave cross the bridge into Matanzima Rd into Ponana Tini Rd into Mondile str into Makapa Str into Dlala Str into Ponana Tini Rd and return via the same route or

From Makapa Str into Nyanda Str into Nxarane Str cross Pityana Str into Ponana Tini Rd and return to Durban Str Taxi Rank.

7.1.1.2. Uitenhage (Origin), Uitenhage (Destination) - ecbrcwd376(3100L93100L900045814)a) From Durban Str Taxi Rank into Durban Str into Magennis Rd into MelBrooks Rd into Matanzima Rd into Kama Str into Ngangelizwe into Ndlambe into Potao Str into Tshiwo Str into Phalo Str into Khozi into Hlungulu into Hintsa into Phalo Str into Matanzima Rd into Nkulu Str into Siwasa Str into Siwani into Tyhulu Str into Rayi Str into Relu Str joining Bucwa Str into Kwinana Str into Lindani Cresc then into Mabandla Square and return via the same route.

b) From Durban Str Taxi Rank into Durban Str into Magennis Rd into Melbrooks Rd into Matanzima Rd into Mabandla Rd into Bantom Str cross Bucwa Str then cross Nkohli Str then cross Zolile Nogcazi Str down into Bantom to the end of Tyok's ville, then into Helen Joseph into Philemon Kona into Fundam into Bucwa into Kwinana into Lindani Cresc into Mabandla Square and return via the same route.

- 7.1.1.3. Uitenhage (Origin), Graaff-Reinet (Destination) ecbrcwd384(3100L931006B10045822)From Durban Str Taxi Rank, Uitenhage into Durban Str into Market Str into Caledon Str into Church Str join Graaff-Reinet Rd onto the R75 via Bricks Field str, Jansenville (pick up & drop off) to Goedhals Square, Graaff-Reinet (pick up & drop off) and return via the same route.
- 7.1.1.4. Uitenhage (Origin), Kirkwood (Destination) ecbrcwd377(3100L931009Q10045815)From Durban Str Taxi Rank, Uitenhage into lower Drostdy join Caledon into Church Str then Graaff-Reinet Rd, turn onto R75 to Moses Mabida taxi rank, Kirkwood (pick up & drop off) and return via the same route. Or alternatively via Addo taxi rank.
- 7.1.1.5. Uitenhage (Origin), Port Elizabeth (Destination) ecbrcwd378(3100L93100NP00045816)From Durban Str Taxi Rank, Uitenhage into Durban Str into Algoa Rd via Despatch join R75 then into Uitenhage Road via Kwamagxaki and Kwadwesi then into Govan Mbeki ave into Holland Str into Strand Str Taxi Rank, Port Elizabeth and return via the same route.
- 7.1.1.6. Uitenhage (Origin), Njoli Square (Nelson Mandela Rural) (Destination) ecbrcwd379(3100L93209UO00045817)From Durban Str Taxi Rank, Uitenhage into Durban Str into Algoa Rd via Despatch, join R75 into Ralo then into Koyana then into Njoli Square taxi rank and return via Daku Rd, Struandale Rd, Koyana Str and join R75 back to Durban Str Taxi Rank, Uitenhage.
- 7.1.1.7. Uitenhage (Origin), Despatch (Destination) ecbrcwd381(3100L931004700045819)From Durban Str taxi rank proceed into Algoa Rd pass Goodyear and Volkswagen factories pass the bridge and turn into Botha Rd into Main Rd, Despatch proceed across the robot into Azalia Park and turn back into Main Rd, Despatch proceed until turn into Handel Str into Berg Str into Bergsig Str proceed to Daleview pass Resevoir Hills proceed and turn into Lorrie Rd pass Kayamnandi Cemetary into Thobil Busakwe Str down to 4-way stop proceed into Fort Calata Str proceed pass Nomathamsanqa School into Nonthinga Str proceed to J Moroko Str join Busakwe Str into Chief Albert Luthuli Rd into Voortrekker Str into Botha Str proceed into Durban Str taxi rank, Uitenhage.
- 7.1.1.8. Uitenhage (Origin), Uitenhage (Destination) ecbrcwd382(3100L93100L900045820)From Durban Str taxi rank into Caledon Str proceed into Market Str into Birds Str into John Str (pick up and drop off) proceed into Cuyler Str cross bridge to join Rocklands Rd (pick up and drop off) to Rocklands turn into Wide Horizon Rd and to all farms surroundings or proceed straight to Rocklands garage (pick up & drop off), proceed via Thornhill and all surroundings farms and via Fairview (pick up and drop off) proceed to St. Albans (pick up & drop off) and return via the same route.
- 7.1.1.9. Uitenhage (Origin), Umtata (Destination) ecbrcwd383(3100L93100L110045821)From Durban Str Taxi Rank, Uitenhage into Durban Str into Drostdy Rd into Caledon Str to Riebeeck Hoogte into Daniel Pienaar Rd into Addo Rd into Coega Rd join the N2 via Beaufort str taxi rank, Grahamstown (pick up & drop off) via Peddie (pick up & drop off) via Walker str taxi rank, King William's Town (pick up & drop off) via Main str, Bisho (pick up & drop off) via Butterworth via Main str, Komga (pick up & drop off) via Main str, Idutywa (pick up & drop off) straight into Mandela Dr into the taxi rank at York Rd, Umtata (pick up & drop off)and return via the same route.

- 4) not available New OL
- 6) Uitenhage and District Taxi Association PO Box 1330, Uitenhage , Uitenhage , 6230
- 7.1.) Proposed List of Routes
- 7.1.1.) Minibus taxi-type service

 12 FUNDAM STREET, KWANOBUHLE, UITENHAGE, 6242 Uitenhage and District Taxi Association
 1 x 13 (Seating)
 Gazette Number: GGECWD265 (12 Aug 2017)

24

- 7.1.1.1. Uitenhage (Origin), Despatch (Destination) ecbrcwd381(3100L931004700045819)From Durban Str taxi rank proceed into Algoa Rd pass Goodyear and Volkswagen factories pass the bridge and turn into Botha Rd into Main Rd, Despatch proceed across the robot into Azalia Park and turn back into Main Rd, Despatch proceed until turn into Handel Str into Berg Str into Bergsig Str proceed to Daleview pass Resevoir Hills proceed and turn into Lorrie Rd pass Kayamnandi Cemetary into Thobil Busakwe Str down to 4-way stop proceed into Fort Calata Str proceed pass Nomathamsanqa School into Nonthinga Str proceed to J Moroko Str join Busakwe Str into Chief Albert Luthuli Rd into Voortrekker Str into Botha Str proceed into Durban Str taxi rank, Uitenhage.
- 7.1.1.2. Uitenhage (Origin), Uitenhage (Destination) ecbrcwd382(3100L93100L900045820)From Durban Str taxi rank into Caledon Str proceed into Market Str into Birds Str into John Str (pick up and drop off) proceed into Cuyler Str cross bridge to join Rocklands Rd (pick up and drop off) to Rocklands turn into Wide Horizon Rd and to all farms surroundings or proceed straight to Rocklands garage (pick up & drop off), proceed via Thornhill and all surroundings farms and via Fairview (pick up and drop off) proceed to St. Albans (pick up & drop off) and return via the same route.
- 7.1.1.3. Uitenhage (Origin), Port Elizabeth (Destination) ecbrcwd378(3100L93100NP00045816)From Durban Str Taxi Rank, Uitenhage into Durban Str into Algoa Rd via Despatch join R75 then into Uitenhage Road via Kwamagxaki and Kwadwesi then into Govan Mbeki ave into Holland Str into Strand Str Taxi Rank, Port Elizabeth and return via the same route.
- 7.1.1.4. Uitenhage (Origin), Njoli Square (Nelson Mandela Rural) (Destination) ecbrcwd379(3100L93209UO00045817)From Durban Str Taxi Rank, Uitenhage into Durban Str into Algoa Rd via Despatch, join R75 into Ralo then into Koyana then into Njoli Square taxi rank and return via Daku Rd, Struandale Rd, Koyana Str and join R75 back to Durban Str Taxi Rank, Uitenhage.
- 7.1.1.5. Uitenhage (Origin), Umtata (Destination) ecbrcwd383(3100L93100L110045821)From Durban Str Taxi Rank, Uitenhage into Durban Str into Drostdy Rd into Caledon Str to Riebeeck Hoogte into Daniel Pienaar Rd into Addo Rd into Coega Rd join the N2 via Beaufort str taxi rank, Grahamstown (pick up & drop off) via Peddie (pick up & drop off) via Walker str taxi rank, King William's Town (pick up & drop off) via Main str, Bisho (pick up & drop off) via Butterworth via Main str, Komga (pick up & drop off) via Main str, Idutywa (pick up & drop off) straight into Mandela Dr into the taxi rank at York Rd, Umtata (pick up & drop off)and return via the same route.
- 7.1.1.6. Uitenhage (Origin), Graaff-Reinet (Destination) ecbrcwd384(3100L931006B10045822)From Durban Str Taxi Rank, Uitenhage into Durban Str into Market Str into Caledon Str into Church Str join Graaff-Reinet Rd onto the R75 via Bricks Field str, Jansenville (pick up & drop off) to Goedhals Square, Graaff-Reinet (pick up & drop off) and return via the same route.
- 7.1.1.7. Uitenhage (Origin), Uitenhage (Destination) ecbrcwd375(3100L93100L900045813)a) From Durban Str Taxi Rank into Durban Str into Magennis Str into MelBrookes Ave cross the bridge into Matanzima Rd into Ponana Tini Rd into Zinto Str cross Pityana Str into Mondile Rd, join Ponana Tini Rd again and return via the same route.

b) From Durban Str Taxi Rank into Durban Str into Magennis Str into MelBrookes Ave cross the bridge into Matanzima Rd into Ponana Tini Rd into Mondile rd into Pilani Ntsiko Rd into Ngeyakhe Str into 1st Ave into Pilani Ntsiko Rd into Lawrence Vingi Rd into Ponana Tini Rd and return via the same route.

c) From Durban Str Taxi Rank into Durban Str into Magennis Str into MelBrookes Ave cross the bridge into Matanzima Rd into Ponana Tini Rd into Mbengo Rd into Pilani Ntsiko Rd into Lawrence Vinqi into Ponana Tini Rd and return via the same route.

d) From Durban Str Taxi Rank into Durban Str into Magennis Str into MelBrooks Ave cross the bridge into Matanzima Rd into Ponana Tini Rd into Mondile str into Makapa Str into Dlala Str into Ponana Tini Rd and return via the same route

or

From Makapa Str into Nyanda Str into Nxarane Str cross Pityana Str into Ponana Tini Rd and return to Durban Str Taxi Rank.

7.1.1.8. Uitenhage (Origin), Uitenhage (Destination) - ecbrcwd376(3100L93100L900045814)a) From Durban Str Taxi Rank into Durban Str into Magennis Rd into MelBrooks Rd into Matanzima Rd into Kama Str into Ngangelizwe into Ndlambe into Potao Str into Tshiwo Str into Phalo Str into Khozi into Hlungulu into Hintsa into Phalo Str into Matanzima Rd into Nkulu Str into Siwasa Str into Siwani into Tyhulu Str into Rayi Str into Relu Str joining Bucwa Str into Kwinana Str into Lindani Cresc then into Mabandla Square and return via the same route.

b) From Durban Str Taxi Rank into Durban Str into Magennis Rd into Melbrooks Rd into Matanzima Rd into Mabandla Rd into Bantom Str cross Bucwa Str then cross Nkohli Str then cross Zolile Nogcazi Str down into Bantom to the end of Tyok's ville, then into Helen Joseph into Philemon Kona into Fundam into Bucwa into Kwinana into Lindani Cresc into Mabandla Square and return via the same route.

7.1.1.9. Uitenhage (Origin), Kirkwood (Destination) - ecbrcwd377(3100L931009Q10045815)From Durban Str Taxi Rank, Uitenhage into lower Drostdy join Caledon into Church Str then Graaff-Reinet Rd, turn onto R75 to Moses Mabida taxi rank, Kirkwood (pick up & drop off) and return via the same route. Or alternatively via Addo taxi rank.

- 1) AOECWDLB1362 2) WG Mzomba 6011125969080 39
- 4) not available New OL
- 6) PORT ELIZABETH AND DISTRICTS TAXI ASSOCIATION 801 CORNER HOUSE, MAIN STREET, PORT ELIZABETH, 6001
- 7.1.) Proposed List of Routes
- 7.1.1.) Minibus taxi-type service

- 3) 30 Makangiso Str, Swartkops Valley, Port Elizabeth, 6210 PORT ELIZABETH AND DISTRICTS TAXI ASSOCIATION
- 5) 1 x 15 (Seating)

Gazette Number: GGECWD265 (12 Aug 2017)

3) 6 BRUTUS STREET, GELVANDALE, PORT

Gazette Number: GGECWD265 (12 Aug 2017)

ELIZABETH, 6020 5) 1 x 4 (Seating)

- 7.1.1.1. Griffin Street Taxi Rank (Port Elizabeth) (Origin), Humansdorp (Destination) ecbrcwd062(320AG931008810045366)From Griffin Str taxi rank Holland Str into Govan Mbeki Ave onto Settlers Freeway, onto N2 via R330 to Hankey Main Rd taxi rank (pick up & drop off) proceed R330 to Meerblock taxi rank, Jeffreys Bay (pick up & drop off) back onto R330 onto R102 to Humansdorp taxi rank (pick up & drop off) and return via R102 onto N2 to Griffen Str taxi rank, Port Elizabeth.
- 7.1.1.2. NGONYAMA (Motherwell) (Origin), Uitenhage (Destination) ecbrcwd059(332KSP3100L900045363)From Ngxungxu taxi rank, NU1, Ngonyama str, Motherwell along Ngoyama str into Maku rd into Addo rd onto M20 onto M6 Despatch rd into Durban rd taxi rank, Uitenhage (pick up & drop off) and return via the same route.
- 7.1.1.3. NJOLI (Kwazakhele) (Origin), Engcobo (Destination) ecbrcwd058(332GEE31005D10045362)From Singlemen's Quarters taxi rank, Njoli rd, Kwazakhele into Ntshekisa Str into Ferguson Rd into old Grahamstown Rdn into Baxter Rd into Burman Rd onto N2 via Nanaga via Grahamstown, via Fort Beaufort via Seymour via Whittlesea via Queenstown via Cofimvaba to Engcobo High str taxi rank (pick up & drop off) and return via the same route.
- 7.1.1.4. NU6 Motherwell (Nelson Mandela Rural) (Origin), Griffin Street Taxi Rank (Port Elizabeth) (Destination) ecbrcwd038(3209UR320AG900045315)From NU6 taxi rank, Weza Str, Motherwell into Nzunga Str onto M17 into old Grahamstown Rd through Swartkops, onto N2 freeway through to Griffen Str taxi rank and return via M17 into Nzunga Str into Weza Str into Nyara str into Kaulela Str into Tyityaba Str into Nkcembe Str to Xhama str taxi rank, N12, Motherwell.
- 7.1.1.5. Motherwell (Nelson Mandela Rural) (Origin), DURBAN (Korsten) (Destination) ecbrcwd039(3200JS332AQQ00045316)From NU1 taxi rank, Motherwell along Ngonyama str into Maku rd into Addo rd onto N2 Freeway into Kempston rd into Durban rd taxi rank, Korsten and return via Kempston rd, N2, Addo rd, onto M17 into Tyinirha str into Ngonyama str to NU6 taxi rank.
- 7.1.1.6. XHAMA (Motherwell) (Origin), Griffin Street Taxi Rank (Port Elizabeth) (Destination) ecbrcwd040(3328W2320AG900045340)From Xhama Str taxi rank, NU12, Motherwell into Nkcembe str into Ngedle str into Addo rd onto N2 Freeway (Settlers) via Russell rd to Griffen str taxi rank and return via the same route.
- 7.1.1.7. GOVAN MBEKI (PE-Central) (Origin), UPE (Urban) (Nelson Mandela Rural) (Destination) ecbrcwd042(332AG83209UN00045342)From Griffen str taxi rank, Holland Str into Govan Mbeki Ave onto Settlers freeway into Humewood Dr into 2nd Ave into College Campus, into 3rd Ave into Erasmus dr into Admirelity Dr into University Drive and turn at UPE Entrance and return via the same route.
- 7.1.1.8. Griffin Street Taxi Rank (Port Elizabeth) (Origin), Mount Pleasant B(Urban) (Nelson Mandela Rural) (Destination) ecbrcwd044(320AG93209US00045347)From Griffen Str taxi rank, Holland Str into Govan Mbeki Ave onto Settlers freeway into Walmer Boulevard into 5th Ave into Villiers Rd into 6th Ave into Main Road (Walmer) into William Moffat Str into Harold Str (Charlo) into Walter Rd into Buffelsfontein Rd (Mount Pleasant) into Athlone Str into Cyrill Str taxi rank and return via High Str same route or Buffelsfontein, Walmer Boulevard, onto Settlers freeway, Strand Str to Griffen Str taxi rank.

	2) ANGUS EMANUAL ALLISON
47	8112295077080
4) not available	New OL

6)

7.1.) Proposed List of Routes

7.1.1.) Metered taxi

7.1.1.1. Area of Operation - FROM POINTS SITUATED WITHIN THE NELSON MANDELA METROPOLITAN AREA OF PORT ELIZABETH TO POINTS SITUATED WITHIN THE PROVINCE OF THE EASTERN CAPE AND RETURN. -ECBRCWDMCAB002(ECECBRCWDMCAB0128722)FROM POINTS SITUATED WITHIN THE NELSON MANDELA METROPOLITAN AREA OF PORT ELIZABETH TO POINTS SITUATED WITHIN THE PROVINCE OF THE EASTERN CAPE AND RETURN.

- 1) AOECWDLB1362 2) NOMBONISO CHARITY HANI 51 7706040443082
- 4) not available New OL
- 6) PORT ELIZABETH AND DISTRICTS TAXI ASSOCIATION 801 CORNER HOUSE, MAIN STREET, PORT ELIZABETH, 6001
- 7.1.) Proposed List of Routes
- 7.1.1.) Minibus taxi-type service

- 3) 200 DEVON ROAD, SHERWOOD, PORT ELIZABETH, 6000 PORT ELIZABETH AND DISTRICTS TAXI ASSOCIATION
 5) 1 x 15 (Seating)
- Gazette Number: GGECWD265 (12 Aug 2017)
- 7.1.1.1. MKWENKWE (KwaDwesi) (Origin), DURBAN (Korsten) (Destination) ecbrcwd047(332EVB332AQQ00045350)From Mkwenkwe str taxi rank, Kwadwesi along Mkwenkwe str cross Uitenhage rd into Ralo str into Bethelsdorp rd into Uitenhage rd into Chase str into Keeton str into Lindsay rd into Standford rd into Durban rd taxi rank, Korsten and return via the same route.
- 7.1.1.2. NGONYAMA (Motherwell) (Origin), Uitenhage (Destination) ecbrcwd059(332KSP3100L900045363)From Ngxungxu taxi rank, NU1, Ngonyama str, Motherwell along Ngoyama str into Maku rd into Addo rd onto M20 onto M6 Despatch rd into Durban rd taxi rank, Uitenhage (pick up & drop off) and return via the same route.
- 7.1.1.3. NJOLI (Kwazakhele) (Origin), Engcobo (Destination) ecbrcwd058(332GEE31005D10045362)From Singlemen's Quarters taxi rank, Njoli rd, Kwazakhele into Ntshekisa Str into Ferguson Rd into old Grahamstown Rdn into Baxter Rd into Burman Rd onto N2 via Nanaga via Grahamstown, via Fort Beaufort via Seymour via Whittlesea via Queenstown via Cofimvaba to Engcobo High str taxi rank (pick up & drop off) and return via the same route.
- 7.1.1.4. Griffin Street Taxi Rank (Port Elizabeth) (Origin), Humansdorp (Destination) ecbrcwd062(320AG931008810045366)From Griffin Str taxi rank Holland Str into Govan Mbeki Ave onto Settlers Freeway, onto N2 via R330 to Hankey Main Rd taxi rank (pick up & drop off) proceed R330 to Meerblock taxi rank, Jeffreys Bay (pick up & drop off) back onto R330 onto R102 to Humansdorp taxi rank (pick up & drop off) and return via R102 onto N2 to Griffen Str taxi rank, Port Elizabeth.
- 7.1.1.5. Soweto-on-Sea (Nelson Mandela Rural) (Origin), DURBAN (Korsten) (Destination) ecbrcwd026(3200D9332AQQ00045304)From Soweto taxi rank, Johnson Rd, Zwide along Johnson Road into Koyana Str into Spondo Str into Uitenhage Rd into Chase Str into Keeton Str into Lindsay Rd into Standford Rd into Durban Rd taxi rank, Korsten and return via the same route.
- 7.1.1.6. Njoli Square (Nelson Mandela Rural) (Origin), Griffin Street Taxi Rank (Port Elizabeth) (Destination) ecbrcwd021(3209UO320AG900045298)From Njoli Square, Kwazakhele along Njoli Rd into Ntshekisa Str into Commercial Rd, Govan Mbeki Ave to Griffen Str Taxi Rank and return via Holland Str into Govan Mbeki Ave onto Settlers Freeway into Burman Road into Old Grahamstown Rd into Ferguson via Mendi Rd into Ngesi str into Ntshekisa Rd into Njoli Road to Njoli Square,Kwazakhele.
- 7.1.1.7. Veeplaas (Nelson Mandela Rural) (Origin), Griffin Street Taxi Rank (Port Elizabeth) (Destination) ecbrcwd030(32007X320AG900045308)From Crown taxi rank, Koyana Str, Veeplaas along Koyana Str into Njoli Rd into Ntshekisa str into Commercial Rd into Govan Mbeki Ave into Griffen Str taxi rank And return via the same route or via Settlers freeway into Commercial Rd into Uitenhage Rd into Spondo Str into Soweto Square into Mbane str into Koyana Str to Crown taxi rank, Koyana Str.
- 7.1.1.8. Njoli Square (Nelson Mandela Rural) (Origin), Korsten (Nelson Mandela Rural) (Destination) ecbrcwd022(3209UO3200CY00045299)From Njoli Square, Kwazakhele along Njoli Rd into Ntshekisa Str into Chase Str into Keeton Str into Lindsay Rd into Standford Rd into Durban Rd taxi rank, Korsten and return via the same route.

1) AOECWDLB1362 2) 54	Mabhelandile Mjekula 7512225335089			PORT ELIZABETH AND DISTRICTS
4) not available Ne	ew OL	5)	1 x 15 (Seating)	
6) PORT ELIZABETH AN	ND DISTRICTS TAXI ASSOCIATION E, MAIN STREET, PORT ELIZABETH,		(0/	GGECWD265 (12 Aug 2017)

7.1.) Proposed List of Routes

7.1.1.) Minibus taxi-type service

7.1.1.1. Seyisi Square (Nelson Mandela Rural) (Origin), Griffin Street Taxi Rank (Port Elizabeth) (Destination) ecbrcwd023(3209UP320AG900045300)From Seyisi Square taxi rank, Kwazakhele along Seyisi Str into Maqanda Str into Moduka Str into Ntshekisa Str into Commercial Rd into Govan Mbeki Ave to Griffin Str taxi rank and return via Holland Str into Govan Mbeki Ave onto Settlers Freeway into Burman Road into Old Grahamstown Rd into Ferguson Rd into Ave A into Tshangana Str into Maqanda Str into Seyisi Square taxi rank.

- 7.1.1.2. Seyisi Square (Nelson Mandela Rural) (Origin), DURBAN (Korsten) (Destination) ecbrcwd024(3209UP332AQQ00045301)From Seyisi Square taxi rank, Kwazakhele along Seyisi Str into Maqanda Str into Moduka Str into Ntshekisa Str into Chase Str into Keeton Str into Rd into Standford Rd into Durban Road taxi rank, Korsten and return via the same route.
- 7.1.1.3. Soweto-on-Sea (Nelson Mandela Rural) (Origin), Griffin Street Taxi Rank (Port Elizabeth) (Destination) ecbrcwd025(3200D9320AG900045302)From Soweto taxi rank, Johnson Rd, Zwide along Johnson Rd into Koyana Str through Spondo Str into Uitenhage Rd into Commercial Rd into Govan Mbeki Ave into Griffen Str taxi rank and return via Settlers freeway, turn into Commercial Road into Uitenhage Ro into Spondo Str into Koyana Str into Johnson Road or return via the same route.
- 7.1.1.4. Soweto-on-Sea (Nelson Mandela Rural) (Origin), DURBAN (Korsten) (Destination) ecbrcwd026(3200D9332AQQ00045304)From Soweto taxi rank, Johnson Rd, Zwide along Johnson Road into Koyana Str into Spondo Str into Uitenhage Rd into Chase Str into Keeton Str into Lindsay Rd into Standford Rd into Durban Rd taxi rank, Korsten and return via the same route.
- 7.1.1.5. NU6 Motherwell (Nelson Mandela Rural) (Origin), Griffin Street Taxi Rank (Port Elizabeth) (Destination) ecbrcwd038(3209UR320AG900045315)From NU6 taxi rank, Weza Str, Motherwell into Nzunga Str onto M17 into old Grahamstown Rd through Swartkops, onto N2 freeway through to Griffen Str taxi rank and return via M17 into Nzunga Str into Weza Str into Nyara str into Kaulela Str into Tyityaba Str into Nkcembe Str to Xhama str taxi rank, N12, Motherwell.
- 7.1.1.6. Griffin Street Taxi Rank (Port Elizabeth) (Origin), Humansdorp (Destination) ecbrcwd062(320AG931008810045366)From Griffin Str taxi rank Holland Str into Govan Mbeki Ave onto Settlers Freeway, onto N2 via R330 to Hankey Main Rd taxi rank (pick up & drop off) proceed R330 to Meerblock taxi rank, Jeffreys Bay (pick up & drop off) back onto R330 onto R102 to Humansdorp taxi rank (pick up & drop off) and return via R102 onto N2 to Griffen Str taxi rank, Port Elizabeth.
- 7.1.1.7. NJOLI (Kwazakhele) (Origin), Engcobo (Destination) ecbrcwd058(332GEE31005D10045362)From Singlemen's Quarters taxi rank, Njoli rd, Kwazakhele into Ntshekisa Str into Ferguson Rd into old Grahamstown Rdn into Baxter Rd into Burman Rd onto N2 via Nanaga via Grahamstown, via Fort Beaufort via Seymour via Whittlesea via Queenstown via Cofimvaba to Engcobo High str taxi rank (pick up & drop off) and return via the same route.
- 7.1.1.8. NGONYAMA (Motherwell) (Origin), Uitenhage (Destination) ecbrcwd059(332KSP3100L900045363)From Ngxungxu taxi rank, NU1, Ngonyama str, Motherwell along Ngoyama str into Maku rd into Addo rd onto M20 onto M6 Despatch rd into Durban rd taxi rank, Uitenhage (pick up & drop off) and return via the same route.

56	2) SHAFIEK ABRAHAMS 68030451880	84 3) 3 GRADWELL STI ELIZABETH, 6055	
4) not available	New OL	5) 1 x 4 (Seating)	
6)		Gazette Number: G	GGECWD265 (12 Aug 2017)
7.1.) Proposed List	of Routes		
7.1.1.) Metered taxi			
ELIZABETH ECBRCWD	eration - FROM POINTS SITUATED WITH I TO POINTS SITUATED WITHIN THE PF MCAB002(ECECBRCWDMCAB0128722) LITAN AREA OF PORT ELIZABETH TO P RETURN.	ROVINCE OF THE EAST FROM POINTS SITUATI	ERN CAPE AND RETURN ED WITHIN THE NELSON MANDELA
	2) BUNTU ODOLO 9201145473083	3) 31 MTUMATHELA	STREET, ZWIDE, PORT
1) AOECWDLB1362 60		ELIZABETH, 6017	7
60	New OL	ELIZABETH, 6017 5) 1 x 4 (Seating)	,
60 4) not available	New OL	5) 1 x 4 (Seating)	, GGECWD265 (12 Aug 2017)
60 4) not available 6)		5) 1 x 4 (Seating)	
60	of Routes	5) 1 x 4 (Seating)	

- 1) AOECWDLB1362 2) Adam Stephanus Rhode 6007175222083) 14 MILNER STREET, CANNONHILL, UITENHAGE, 61 6230
- 4) not available New OL

6)

- 7.1.) Proposed List of Routes
- 7.1.1.) Educational Transport
- 7.1.1.1. Kwanobuhle (Uitenhage) (Origin), Gerald Smith (Uitenhage) (Destination) -ECBRCWDEDU229(1209PH12001Q00255323)FROM KWANOBUHLE, LOVE LIFE YOUTH CENTRE, CORNERS TIZE AND PONANA TINI STREET TO JUBILEE PARK PRIMARY SCHOOL, GERALD SMITH, UITENHAGE AND RETURN VIA THE SAME ROUTE.

5) 1 x 21 (Seating)

Gazette Number: GGECWD265 (12 Aug 2017)

- 7.1.1.2. Kwanobuhle (Uitenhage) (Origin), Gerald Smith (Uitenhage) (Destination) -ECBRCWDEDU230(1209PH12001Q00255324)FROM KWANOBUHLE, LOVE LIFE YOUTH CENTRE, CORNERS TIZE AND PONANA TINI STREET TO ST. JOSEPH PRIMARY SCHOOL, GERALD SMITH, UITENHAGE AND RETURN VIA THE SAME ROUTE.
- 7.1.1.3. Joe Slovo Extension B(Urban) (Nelson Mandela Rural) (Origin), Despatch (Despatch) (Destination) -ECBRCWDEDU231(1209UQ1200JR10255325)FROM JOE SLOVO WEST PRIMARY SCHOOL, JOE SLOVO WEST TO ZANOLWAZI SENIOR SECONDARY SCHOOL, DESPATCH AND RETURN VIA THE SAME ROUTE.
- 7.1.1.4. Booysens Park (Nelson Mandela Rural) (Origin), Despatch (Despatch) (Destination) -ECBRCWDEDU232(1200761200JR10255326)FROM MULTISAVE SUPERMARKET, POLAR PARK, BOOYSEN PARK TO ZANOLWAZI SENIOR SECONDARY SCHOOL, DESPATCH AND RETURN VIA THE SAME ROUTE.
- 7.1.2.) Charter service
- 7.1.2.1. Uitenhage (Origin), Uitenhage (Destination) ECBRCWDCHART004(3100L93100L900128177)FROM POINTS SITUATED WITHIN THE NELSON MANDELA METROPOLITAN AREA OF UITENHAGE TO POINTS SITUATED WITHIN THE REPUBLIC OF SOUTH AFRICA AND RETURN.

1) AOECWDLB1362 65	2) VE MAKASI 7601055441081	/	A STREET, NU 9 MOTHERWELL, TH, 6211 PORT ELIZABETH UNCEDO ASSOCIATION
4) not available	New OL	5) 1 x 15 (Seating)	
6) PORT ELIZABETH	UNCEDO SERVICE TAXI ASSOCIATION	Gazette Number:	GGECWD265 (12 Aug 2017)

- P.O. Box 145, Main street, Port Elizabeth, 6001 7.1.) Proposed List of Routes
- 7.1.1.) Minibus taxi-type service
- 7.1.1.1. Njoli Square (Nelson Mandela Rural) (Origin), East London (Destination) ecbrcwd445(3209UO31004U10045902)From Njoli taxi rank, Kwazakhele down Daku Rd then onto the M17 into Addo Rd onto the N2 via Ncanaha onto the R72 via Alexandria taxi rank (drop off & pick up) via Kenton-on-sea taxi rank (drop off & pick up) via Port Alfred taxi rank (drop off & pick up) proceed to North Str taxi rank, East London (drop off & pick up) and return via the same route.
- 7.1.1.2. Njoli Square (Nelson Mandela Rural) (Origin), Johannesburg Other (Johannesburg South) (Destination) ecbrcwd444(3209UO12059J10045901)From Njoli taxi rank, Kwazakhele down Daku Rd then onto the M17 into Addo Rd onto the N2 Freeway, then onto the R67 via Whittlesea taxi rank (drop off & pick up) via Queenstown, turn onto the N6 via Aliwal North, via Rouxville, via Smithfield, via Reddersburg, via Bloemfontein, via Kroonstad, via Ventersburg then proceed to the Park Station taxi rank, Johannesburg (drop off & pick up) and return via Colesburg, onto the N9, via Noupoort, via Middelburg, via Cradock then onto the N10 via Cookhouse, via Paterson, onto the N2, into Addo Rd, onto M17 then into Daku Rd to Njoli taxi rank, Kwazakhele, Port Elizabeth.
- 7.1.1.3. Njoli Square (Nelson Mandela Rural) (Origin), Umtata (Destination) ecbrcwd448(3209UO3100L10045905)From Njoli taxi rank, Kwazakhele down Daku Rd then onto the M17 into Addo Rd onto the N2 via Grahamstown, Raglan Str taxi rank (drop off & pick up) via Peddie taxi rank (drop off & pick up) via King William's Town, Market Square taxi rank (drop off & pick up) via Komga via Butterworth, Grubb Str taxi rank (drop off & pick up) then via Idutywa to Eagle Str taxi rank, Umtata (drop off & pick up) and return via the same route.
- 7.1.1.4. Port Elizabeth (Origin), Port Elizabeth (Destination) ecbrcwd435(3100NP3100NP00045884)From Ngonyama taxi rank, Motherwell into Ngonyama Rd into Maku Rd into Addo Rd onto the N2 turn left to Kempston Rd off ramp up CJ Langenhoven Rd turn left to Greenacres Shopping Complex taxi rank and return via the same Route

- 7.1.1.5. Njoli Square (Nelson Mandela Rural) (Origin), Khayelitsha (Khayelitsha) (Destination)
 - ecbrcwd443(3209UO4200P910045899)From Njoli taxi rank, Kwazakhele alond Daku Rd, into Struandale Rd, into Ntshekisa Rd, into Uitenhage Rd onto the N2, via Humansdorp, via Plettenberg Bay, Skosana taxi rank, (drop off & pick up) via Knysna, Nelson Str taxi rank (drop off & pick up) via George, Cradock Str taxi rank (drop off & pick up) via Mosselbay, Bill Jeffrey Dr taxi rank (drop off & pick up) via Riversdale, via Riviersonderend, via Swellendam, via Caledon, via Grabouw via Somerset West proceed to the Khayelitsha taxi rank, Cape Town (drop off & pick up) and return via the same route.
- 7.1.1.6. Port Elizabeth (Origin), Port Elizabeth (Destination) ecbrcwd433(3100NP3100NP00045881)From Ngonyama taxi rank, Motherwell into Ngonyama Rd into Maku Rd into Addo Rd onto the N2 turn left to Kempston Rd off ramp up CJ Langenhoven Rd into Cape Rd into William Moffett Rd into Buffelsfontein Rd proceed till end of the Road at the Chinese Shop (Mount Pleasant) and return via the same route.
- 7.1.1.7. Port Elizabeth (Origin), Port Elizabeth (Destination) ecbrcwd434(3100NP3100NP00045883)From Ngonyama taxi rank, Motherwell into Ngonyama Rd into Maku Rd into Addo Rd onto the N2 turn left to city off ramp M4 turn left to Humewood then into University Rd proceed to UPE Entrance, Summerstrand (drop off only) and return via the same route.
- 7.1.1.8. Port Elizabeth (Origin), Port Elizabeth (Destination) ecbrcwd428(3100NP3100NP00045875)From NU2 taxi rank, Motherwell turn into Ngonyama Rd, then into Maku Rd into Addo Rd into NU2, turn left to city off ramp M4 to Sidon Str into Darling Str into Govan Mbeki Ave, turn into Cawood Str, North End and return via the same route.
- 7.1.1.9. Port Elizabeth (Origin), Uitenhage (Destination) ecbrcwd429(3100NP3100L900045876)From Njoli Square taxi rank, Kwazakhele up Daku Rd, into Struandale Rd into Spondo Str into Uitenhage Rd via Despatch then join Algoa Rd turn into Drostdy Str into Constitution Rd taxi rank, Uitenhage and return via Kwamagxaki Ralo Str then Koyana Str into Njoli Rd to Njoli Square taxi rank.

Gazette Number:

GGECWD265 (12 Aug 2017)

1) AOECWDLB1362 2) WILLIAM RAMONTSHONYANA MASIKB) 19 MORESBY LANDINGS, MICHELLE STREET, 6811045644089 SOUTH END, 6001 75 5) 1 x 4 (Seating)

4) not available New OL

6)

7.1.) Proposed List of Routes

7.1.1.) Metered taxi

7.1.1.1. Area of Operation - FROM POINTS SITUATED WITHIN THE NELSON MANDELA METROPOLITAN AREA OF PORT ELIZABETH TO POINTS SITUATED WITHIN THE PROVINCE OF THE EASTERN CAPE AND RETURN. -ECBRCWDMCAB002(ECECBRCWDMCAB0128722)FROM POINTS SITUATED WITHIN THE NELSON MANDELA METROPOLITAN AREA OF PORT ELIZABETH TO POINTS SITUATED WITHIN THE PROVINCE OF THE EASTERN CAPE AND RETURN.

1) AOECWDLB1362	2) RONELLE CANDICE MUNIZ	3) 14 DAHLIA STF	REET, MALABAR, PORT ELIZABETH,
79	7411090091085	6020	
 4) not available 6) 	New OL	5) 1 x 4 (Seating) Gazette Number:	GGECWD265 (12 Aug 2017)

7.1.) Proposed List of Routes

7.1.1.) Metered taxi

7.1.1.1. Area of Operation - FROM POINTS SITUATED WITHIN THE NELSON MANDELA METROPOLITAN AREA OF PORT ELIZABETH TO POINTS SITUATED WITHIN THE PROVINCE OF THE EASTERN CAPE AND RETURN. -ECBRCWDMCAB002(ECECBRCWDMCAB0128722)FROM POINTS SITUATED WITHIN THE NELSON MANDELA METROPOLITAN AREA OF PORT ELIZABETH TO POINTS SITUATED WITHIN THE PROVINCE OF THE EASTERN CAPE AND RETURN.

1) AOECWDLB1362	2) KHOMOTJO MARRY TJEGE	 21 SOBUZA STREET, NU2 MOTHERWELL, PORT
88	8611130597087	ELIZABETH, 6211
 4) not available 6) 	New OL	5) 1 x 4 (Seating) Gazette Number: GGECWD265 (12 Aug 2017)

7.1.) Proposed List of Routes

7.1.1.) Metered taxi

7.1.1.1. Area of Operation - FROM POINTS SITUATED WITHIN THE NELSON MANDELA METROPOLITAN AREA OF PORT ELIZABETH TO POINTS SITUATED WITHIN THE PROVINCE OF THE EASTERN CAPE AND RETURN. -

30

ECBRCWDMCAB002(ECECBRCWDMCAB0128722)FROM POINTS SITUATED WITHIN THE NELSON MANDELA METROPOLITAN AREA OF PORT ELIZABETH TO POINTS SITUATED WITHIN THE PROVINCE OF THE EASTERN CAPE AND RETURN.

1) AOECWDLB1362 91	2) Favourite Mabandla 9201316053086	3) UNIT 22 OMAC LORRAINE, 600	SERRAR, 1 TREVOR ROAD, 10
4) not available	New OL	5) 1 x 4 (Seating)	
6)		Gazette Number:	GGECWD265 (12 Aug 2017)
7.1.) Proposed List o 7.1.1.) Metered taxi	f Routes		
ELIZABETH ECBRCWDI	ration - FROM POINTS SITUATED WITHIN TO POINTS SITUATED WITHIN THE PRC MCAB002(ECECBRCWDMCAB0128722)FF .ITAN AREA OF PORT ELIZABETH TO PO RETURN.	VINCE OF THE EAS ROM POINTS SITUA	STERN CAPE AND RETURN TED WITHIN THE NELSON MANDELA
1) AOECWDLB1362	2) ARETHA ALEXIA WHITEBOOI	3) 39A REGINALD	ROAD, GELVANDALE, PORT
93	7311100223084	ELIZABETH, 60	
 4) not available 6) 	New OL	5) 1 x 14 (Seating) Gazette Number:	GGECWD265 (12 Aug 2017)
0)		Gazelle Number.	GGECWD203 (12 Aug 2017)
7.1.) Proposed List o 7.1.1.) Charter servio			
ECBRCWD		VI POINTS SITUATE	
1) AOECWDLB1362 99	2) MLAMULI STEVEN NDABANDABA 8204095258083	3) 8 ARUSHA, CN AVENUE, HUM	R HUMEWOOD RD, OCEAN
4) not available	New OL	5) 1 x 4 (Seating)	EWOOD, 8001
6)		Gazette Number:	GGECWD265 (12 Aug 2017)
7.1.) Proposed List o	f Routes		
7.1.1.) Metered taxi			
7.1.1.1. Area of Ope ELIZABETH ECBRCWDI	ration - FROM POINTS SITUATED WITHIN TO POINTS SITUATED WITHIN THE PRC MCAB002(ECECBRCWDMCAB0128722)FF .ITAN AREA OF PORT ELIZABETH TO PO RETURN.	VINCE OF THE EAS ROM POINTS SITUA	STERN CAPE AND RETURN TED WITHIN THE NELSON MANDELA
1) AOECWDLB1363 01	2) BULELWA AMANDA XAKAXA 8307290736082	3) 20 QUZA STRE	ET, ZWIDE, PORT ELIZABETH, 6201
4) not available	New OL	5) 1 x 4 (Seating)	
6)		Gazette Number:	GGECWD265 (12 Aug 2017)
7.1.) Proposed List o 7.1.1.) Metered taxi	f Routes		
ELIZABETH ECBRCWDI	ration - FROM POINTS SITUATED WITHIN TO POINTS SITUATED WITHIN THE PRC MCAB002(ECECBRCWDMCAB0128722)FF .ITAN AREA OF PORT ELIZABETH TO PO RETURN.	VINCE OF THE EAS ROM POINTS SITUA	STERN CAPE AND RETURN TED WITHIN THE NELSON MANDELA

1) AOECWDLB1363 2) Mark Elgin Such 6410195121087

3) 23 Van Vuuren Street, Bethelsdorp, Port Elizabeth,

02

- 4) not available New OL
- 6) Algoa Taxi Association PO Box 82, Cleary Estate, Port Elizabeth, 6059

6059 Algoa Taxi Association 5) 1 x 15 (Seating) Gazette Number: GGECWD265 (12 Aug 2017)

- 7.1.) Proposed List of Routes
- 7.1.1.) Minibus taxi-type service
- 7.1.1.1. Cleary Park (Nelson Mandela Rural) (Origin), STRAND(S/B) (PE-Central) (Destination) ecbrcwd008(3209PK332F7Y00045282)a) From Cleary Park taxi rank into University rd into Standford rd into Gail rd into Kobus rd into Beetlestone rd into Standford rd into Ablett str into Highfield rd into Cottrell str into Standford rd across into Harrower rd into Fettes rd left at Traffic circle to Hennens and into Govan Mbeki ave proceed until Russell rd and then into Strand str until rank and return via the same route.

b) From Cleary Park taxi rank into University rd into Standford rd proceed until Bridge turn left on N2 and proceed to town into Strand str until taxi rank and return via Govan Mbeki into Harrower rd across into Standford rd proceed into University rd into Cleary Park taxi rank.

7.1.1.2. Cleary Park (Nelson Mandela Rural) (Origin), Bloemendal (Nelson Mandela Rural) (Destination) ecbrcwd010(3209PK32007P00045284)a) From Cleary Park taxi rank into Norman Middleton into Standford rd proceed until Heathcote rd and into William Slammert and proceed to corner of William Slammert & Lawrence Erasmus dr and return via the same route.

b) From Cleary Park taxi rank into Norman Middleton across into Rensburg str into Soudien rd into William Slammert into Kroonenberg then into William Slammert and return via the same route.

7.1.1.3. Cleary Park (Nelson Mandela Rural) (Origin), Booysens Park (Nelson Mandela Rural) (Destination) ecbrcwd011(3209PK32007600045286)(a) From Cleary Park taxi rank into Norman Middleton into Standford rd into Booysens Park dr until the 4th stop. Turn into William Slammert dr proceed to Ext 3 & 4 and return via the same route to Booysens Park dr then into Coriander str into Sapphire Cresc into Coral rd to the corner of Coral & Booysens Park dr and turn to new area Ext 3 & 4 and return along the same route.

(b) From Cleary Park taxi rank into Norman Middleton into Standford Rd into Booysens Park drive until Booysens Park Shopping Centre taxi rank and return via the same route

- 7.1.1.4. Cleary Park (Nelson Mandela Rural) (Origin), Greenacres (Nelson Mandela Rural) (Destination) ecbrcwd014(3209PK3209PF00045289)From Cleary Park taxi rank into Standford rd into Kempston rd into Langenhoven dr into Ring rd into taxi rank at Checkers at Greenacres and return via the same route.
- 7.1.1.5. Kleinskool (Nelson Mandela Rural) (Origin), STRAND(S/B) (PE-Central) (Destination) ecbrcwd018(32007T332F7Y00045295)From Lee Samuels/Landon str, Ext 36, Kleinskool into Kleinskool Main rd through Missionvale Main rd turning into Algoa Park, Dyke rd into Young Park via Lindsay rd through Hope str or Commercial rd to Berry's Corner through Uitenhage rd into Govan Mbeki ave to Strand str until taxi rank and return via the same route.
- 1) AOECWDLB1363 2) Mark Elgin Such 6410195121087 03
- 4) not available New OL
- 6) Algoa Taxi Association PO Box 82, Cleary Estate, Port Elizabeth, 6059
- 3) 23 Van Vuuren Street, Bethelsdorp, Port Elizabeth, 6059 Algoa Taxi Association
- 5) 1 x 15 (Seating)
- Gazette Number: GGECWD265 (12 Aug 2017)

- 7.1.) Proposed List of Routes
- 7.1.1.) Minibus taxi-type service
- 7.1.1.1. Kleinskool (Nelson Mandela Rural) (Origin), STRAND(S/B) (PE-Central) (Destination) ecbrcwd018(32007T332F7Y00045295)From Lee Samuels/Landon str, Ext 36, Kleinskool into Kleinskool Main rd through Missionvale Main rd turning into Algoa Park, Dyke rd into Young Park via Lindsay rd through Hope str or Commercial rd to Berry's Corner through Uitenhage rd into Govan Mbeki ave to Strand str until taxi rank and return via the same route.
- 7.1.1.2. Cleary Park (Nelson Mandela Rural) (Origin), Booysens Park (Nelson Mandela Rural) (Destination) ecbrcwd011(3209PK32007600045286)(a) From Cleary Park taxi rank into Norman Middleton into Standford rd into Booysens Park dr until the 4th stop. Turn into William Slammert dr proceed to Ext 3 & 4 and return via the same route to Booysens Park dr then into Coriander str into Sapphire Cresc into Coral rd to the corner of Coral & Booysens Park dr and turn to new area Ext 3 & 4 and return along the same route.

(b) From Cleary Park taxi rank into Norman Middleton into Standford Rd into Booysens Park drive until Booysens Park Shopping Centre taxi rank and return via the same route

7.1.1.3. Cleary Park (Nelson Mandela Rural) (Origin), STRAND(S/B) (PE-Central) (Destination) -

ecbrcwd008(3209PK332F7Y00045282)a) From Cleary Park taxi rank into University rd into Standford rd into Gail rd into Kobus rd into Beetlestone rd into Standford rd into Ablett str into Highfield rd into Cottrell str into Standford rd across into Harrower rd into Fettes rd left at Traffic circle to Hennens and into Govan Mbeki ave proceed until Russell rd and then into Strand str until rank and return via the same route.

b) From Cleary Park taxi rank into University rd into Standford rd proceed until Bridge turn left on N2 and proceed to town into Strand str until taxi rank and return via Govan Mbeki into Harrower rd across into Standford rd proceed into University rd into Cleary Park taxi rank.

7.1.1.4. Cleary Park (Nelson Mandela Rural) (Origin), Bloemendal (Nelson Mandela Rural) (Destination) ecbrcwd010(3209PK32007P00045284)a) From Cleary Park taxi rank into Norman Middleton into Standford rd proceed until Heathcote rd and into William Slammert and proceed to corner of William Slammert & Lawrence Erasmus dr and return via the same route.

b) From Cleary Park taxi rank into Norman Middleton across into Rensburg str into Soudien rd into William Slammert into Kroonenberg then into William Slammert and return via the same route.

7.1.1.5. Cleary Park (Nelson Mandela Rural) (Origin), Greenacres (Nelson Mandela Rural) (Destination) ecbrcwd014(3209PK3209PF00045289)From Cleary Park taxi rank into Standford rd into Kempston rd into Langenhoven dr into

Ring rd into taxi rank at Checkers at Greenacres and return via the same route.

1) AOECWDLB1363 2) WA Nxusa 6912125980086 08

4) not available New OL

3) 218 Ngoma Street, NU9, Motherwell, Port Elizabeth, 6211 PORT ELIZABETH UNCEDO SERVICE TAXI ASSOCIATION
5) 1 x 15 (Seating)

 PORT ELIZABETH UNCEDO SERVICE TAXI ASSOCIATION Gazette Number: GGECWD265 (12 Aug 2017) P.O. Box 145, Main street, Port Elizabeth, 6001

7.1.) Proposed List of Routes

7.1.1.) Minibus taxi-type service

- 7.1.1.1. Njoli Square (Nelson Mandela Rural) (Origin), Johannesburg Other (Johannesburg South) (Destination) ecbrcwd444(3209UO12059J10045901)From Njoli taxi rank, Kwazakhele down Daku Rd then onto the M17 into Addo Rd onto the N2 Freeway, then onto the R67 via Whittlesea taxi rank (drop off & pick up) via Queenstown, turn onto the N6 via Aliwal North, via Rouxville, via Smithfield, via Reddersburg, via Bloemfontein, via Kroonstad, via Ventersburg then proceed to the Park Station taxi rank, Johannesburg (drop off & pick up) and return via Colesburg, onto the N9, via Noupoort, via Middelburg, via Cradock then onto the N10 via Cookhouse, via Paterson, onto the N2, into Addo Rd, onto M17 then into Daku Rd to Njoli taxi rank, Kwazakhele, Port Elizabeth.
- 7.1.1.2. Njoli Square (Nelson Mandela Rural) (Origin), Umtata (Destination) ecbrcwd448(3209UO3100L10045905)From Njoli taxi rank, Kwazakhele down Daku Rd then onto the M17 into Addo Rd onto the N2 via Grahamstown, Raglan Str taxi rank (drop off & pick up) via Peddie taxi rank (drop off & pick up) via King William's Town, Market Square taxi rank (drop off & pick up) via Komga via Butterworth, Grubb Str taxi rank (drop off & pick up) then via Idutywa to Eagle Str taxi rank, Umtata (drop off & pick up) and return via the same route.
- 7.1.1.3. Njoli Square (Nelson Mandela Rural) (Origin), East London (Destination) ecbrcwd445(3209UO31004U10045902)From Njoli taxi rank, Kwazakhele down Daku Rd then onto the M17 into Addo Rd onto the N2 via Ncanaha onto the R72 via Alexandria taxi rank (drop off & pick up) via Kenton-on-sea taxi rank (drop off & pick up) via Port Alfred taxi rank (drop off & pick up) proceed to North Str taxi rank, East London (drop off & pick up) and return via the same route.
- 7.1.1.4. Port Elizabeth (Origin), Port Elizabeth (Destination) ecbrcwd435(3100NP3100NP00045884)From Ngonyama taxi rank, Motherwell into Ngonyama Rd into Maku Rd into Addo Rd onto the N2 turn left to Kempston Rd off ramp up CJ Langenhoven Rd turn left to Greenacres Shopping Complex taxi rank and return via the same Route
- 7.1.1.5. Njoli Square (Nelson Mandela Rural) (Origin), Khayelitsha (Khayelitsha) (Destination) ecbrcwd443(3209UO4200P910045899)From Njoli taxi rank, Kwazakhele alond Daku Rd, into Struandale Rd, into Ntshekisa Rd, into Uitenhage Rd onto the N2, via Humansdorp, via Plettenberg Bay, Skosana taxi rank, (drop off & pick up) via Knysna, Nelson Str taxi rank (drop off & pick up) via George, Cradock Str taxi rank (drop off & pick up) via Mosselbay, Bill Jeffrey Dr taxi rank (drop off & pick up) via Riversdale, via Riviersonderend, via Swellendam, via Caledon, via Grabouw via Somerset West proceed to the Khayelitsha taxi rank, Cape Town (drop off & pick up) and return via the same route.
- 7.1.1.6. Port Elizabeth (Origin), Port Elizabeth (Destination) ecbrcwd428(3100NP3100NP00045875)From NU2 taxi rank, Motherwell turn into Ngonyama Rd, then into Maku Rd into Addo Rd into NU2, turn left to city off ramp M4 to Sidon Str into Darling Str into Govan Mbeki Ave, turn into Cawood Str, North End and return via the same route.
- 7.1.1.7. Port Elizabeth (Origin), Uitenhage (Destination) ecbrcwd429(3100NP3100L900045876)From Njoli Square taxi rank,

Kwazakhele up Daku Rd, into Struandale Rd into Spondo Str into Uitenhage Rd via Despatch then join Algoa Rd turn into Drostdy Str into Constitution Rd taxi rank, Uitenhage and return via Kwamagxaki Ralo Str then Koyana Str into Njoli Rd to Njoli Square taxi rank.

- 7.1.1.8. Port Elizabeth (Origin), Port Elizabeth (Destination) ecbrcwd433(3100NP3100NP00045881)From Ngonyama taxi rank, Motherwell into Ngonyama Rd into Maku Rd into Addo Rd onto the N2 turn left to Kempston Rd off ramp up CJ Langenhoven Rd into Cape Rd into William Moffett Rd into Buffelsfontein Rd proceed till end of the Road at the Chinese Shop (Mount Pleasant) and return via the same route.
- 7.1.1.9. Port Elizabeth (Origin), Port Elizabeth (Destination) ecbrcwd434(3100NP3100NP00045883)From Ngonyama taxi rank, Motherwell into Ngonyama Rd into Maku Rd into Addo Rd onto the N2 turn left to city off ramp M4 turn left to Humewood then into University Rd proceed to UPE Entrance, Summerstrand (drop off only) and return via the same route.

 1) AOECWDLB1363 16	2) SUN VALLEY TRANSPORT CC 200003479323	3) P.O. BOX 431, KI	RWOOD, 6120	
4) not available	New OL	5) 1 x 59 (Seating)		
6)		Gazette Number: 0	GGECWD265 (12 Aug 2017)	
7.1.) Proposed List o	of Routes			
7.1.1.) Unscheduled	service			
EMPLOYME	Drigin), Kirkwood (Destination) - ECBRCWDU ENT OF VARIOUS CITRUS PACKHOUSES ILAND TO VARIOUS CITRUS PACKHOUS	AND FARMS FROM I	PLACES OF RESIDENCE IN KIRI	KWOOD,
7.1.2.) Charter servi	ce			
SITUATED	Drigin), Kirkwood (Destination) - ECBRCWD(WITHIN THE SUNDAYS RIVER VALLEY M E REPUBLIC OF SOUTH AFRICA AND RE	UNICIPAL AREA OF I		ED
	2) ANELE GWAYI 8901255498082	,	EET, NEW BRIGHTON, PORT	
22 4) not available	New OL	ELIZABETH, 6200 5) 1 x 4 (Seating)	U	
6)	New OL	, (0,	GGECWD265 (12 Aug 2017)	
0)			0020112200 (12 / dg 20 / /)	
7.1.) Proposed List o7.1.1.) Metered taxi	f Routes			
ELIZABETH ECBRCWDI	ration - FROM POINTS SITUATED WITHIN I TO POINTS SITUATED WITHIN THE PRO MCAB002(ECECBRCWDMCAB0128722)FF LITAN AREA OF PORT ELIZABETH TO PO RETURN.	VINCE OF THE EAST ROM POINTS SITUAT	TERN CAPE AND RETURN ED WITHIN THE NELSON MAND	ELA
 1) AOECWDLB1363 25	2) ONKE MXOLI 9407305434084	3) 59 PRESWICK C PORT ELIZABET	RESCENT, GREENSHIELDS PA H, 6070	RK,
4) not available	New OL	5) 1 x 4 (Seating)		
6)		Gazette Number: 0	GGECWD265 (12 Aug 2017)	
7.1.) Proposed List o 7.1.1.) Metered taxi	of Routes			
ELIZABETH ECBRCWDI	ration - FROM POINTS SITUATED WITHIN I TO POINTS SITUATED WITHIN THE PRO MCAB002(ECECBRCWDMCAB0128722)FF LITAN AREA OF PORT ELIZABETH TO PO RETURN.	VINCE OF THE EAST ROM POINTS SITUAT	TERN CAPE AND RETURN ED WITHIN THE NELSON MAND	ELA
 33	2) F Padayachee 5103060102081	Algoa Taxi Associ	alabar, PORT ELIZABETH, 6001 iation	
4) not available	New OL	5) 1 x 15 (Seating)		
				34

6) Algoa Taxi Association PO Box 82, Cleary Estate, Port Elizabeth, 6059 Gazette Number: GGECWD265 (12 Aug 2017)

7.1.1.) Minibus taxi-type service

7.1.1.1. Cleary Park (Nelson Mandela Rural) (Origin), STRAND(S/B) (PE-Central) (Destination) ecbrcwd008(3209PK332F7Y00045282)a) From Cleary Park taxi rank into University rd into Standford rd into Gail rd into Kobus rd into Beetlestone rd into Standford rd into Ablett str into Highfield rd into Cottrell str into Standford rd across into Harrower rd into Fettes rd left at Traffic circle to Hennens and into Govan Mbeki ave proceed until Russell rd and then into Strand str until rank and return via the same route.

b) From Cleary Park taxi rank into University rd into Standford rd proceed until Bridge turn left on N2 and proceed to town into Strand str until taxi rank and return via Govan Mbeki into Harrower rd across into Standford rd proceed into University rd into Cleary Park taxi rank.

7.1.1.2. Cleary Park (Nelson Mandela Rural) (Origin), COMMERCIAL (Korsten) (Destination) ecbrcwd009(3209PK332GZ600045283)From Cleary Park taxi rank into University rd into Standford rd into Bethelsdorp rd into Uitenhage rd until taxi rank in Commercial rd and return via the same route or alternatively from Cleary Park taxi rank into Uitenhage rd into Standford rd into Berry's

Corner into Whiteleaf dr through Algoa Park then right at Uitenhage rd into taxi rank at Commercial rd and return along the same route.

7.1.1.3. Cleary Park (Nelson Mandela Rural) (Origin), Booysens Park (Nelson Mandela Rural) (Destination) ecbrcwd011(3209PK32007600045286)(a) From Cleary Park taxi rank into Norman Middleton into Standford rd into Booysens Park dr until the 4th stop. Turn into William Slammert dr proceed to Ext 3 & 4 and return via the same route to Booysens Park dr then into Coriander str into Sapphire Cresc into Coral rd to the corner of Coral & Booysens Park dr and turn to new area Ext 3 & 4 and return along the same route.

(b) From Cleary Park taxi rank into Norman Middleton into Standford Rd into Booysens Park drive until Booysens Park Shopping Centre taxi rank and return via the same route

7.1.1.4. Cleary Park (Nelson Mandela Rural) (Origin), Greenacres (Nelson Mandela Rural) (Destination) ecbrcwd014(3209PK3209PF00045289)From Cleary Park taxi rank into Standford rd into Kempston rd into Langenhoven dr into

Ring rd into taxi rank at Checkers at Greenacres and return via the same route.

1) AOECWDLB1363 2) DANTOBLC 44	X (PTY) LTD 20164032300 3) 93 CAWOOD STREET, NORTH END, PORT ELIZABETH, 6001
4) not available New OL	5) 1 x 4 (Seating)
6)	Gazette Number: GGECWD265 (12 Aug 2017)
7.1.) Proposed List of Routes 7.1.1.) Charter service	
ECBRCWDCHART001(3100	n area (Origin), Nelson Mandela Metropolitan area (Destination) - P03100P000128167)FROM POINTS SITUATED WITHIN THE NELSON MANDELA PORT ELIZABETH TO POINTS SITUATED WITHIN THE REPUBLIC OF SOUTH AFRICA
, , ,	X (PTY) LTD 201640323007) 93 CAWOOD STREET, NORTH END, PORT
45 (1) pot ovoilable Now Ol	ELIZABETH, 6001
4) not available New OL	5) 1 x 4 (Seating)
6)	Gazette Number: GGECWD265 (12 Aug 2017)
7.1.) Proposed List of Routes 7.1.1.) Charter service	

7.1.1.1. Nelson Mandela Metropolitan area (Origin), Nelson Mandela Metropolitan area (Destination) -ECBRCWDCHART001(3100P03100P000128167)FROM POINTS SITUATED WITHIN THE NELSON MANDELA METROPOLITAN AREA OF PORT ELIZABETH TO POINTS SITUATED WITHIN THE REPUBLIC OF SOUTH AFRICA AND RETURN.

- 1) AOECWDLB1363 2) DANTOBLOX (PTY) LTD 201640323003) 93 CAWOOD STREET, NORTH END, PORT ELIZABETH, 6001 46

4) not available 6)

5) 1 x 4 (Seating)

5) 1 x 6 (Seating)

Gazette Number: GGECWD265 (12 Aug 2017)

7.1.) Proposed List of Routes

New OL

7.1.1.) Charter service

- 7.1.1.1. Nelson Mandela Metropolitan area (Origin), Nelson Mandela Metropolitan area (Destination) -ECBRCWDCHART001(3100P03100P000128167)FROM POINTS SITUATED WITHIN THE NELSON MANDELA METROPOLITAN AREA OF PORT ELIZABETH TO POINTS SITUATED WITHIN THE REPUBLIC OF SOUTH AFRICA AND RETURN.
- 1) AOECWDLB1363 2) THANDUXOLO INNOCENT NWEBANI 3) 7386 GRIFFITS MXENGE STREET, OCEAN VIEW, 7805085666084 51 JEFFREY'S BAY, 6330 Humansdorp Taxi Association

New OL 4) not available

6) Humansdorp Taxi Association P.O Box 1359, Humansdorp, Gazette Number: GGECWD265 (12 Aug 2017) Humansdorp, 6300

7.1.) Proposed List of Routes

- 7.1.1.) Minibus taxi-type service
- 7.1.1.1. Jeffrey's Bay (Origin), Humansdorp (Destination) ecbrcwd149(31008Y31008800045524) From the Friendly Grocer taxi rank, Jeffreys Bay onto R102 to Humansdorp taxi rank (pick up & drop off) and return via the same route.
- 7.1.1.2. Jeffrey's Bay (Origin), Patensie (Destination) ecbrcwd150(31008Y3100GK00045525)From the Friendly Grocer taxi rank, Jeffreys Bay onto R102 to Humansdorp taxi rank (pick up & drop off) onto R330 via Hankey taxi rank (pick up & drop off) to Patensie taxi rank (pick up & drop off) and return via the same route.
- 7.1.1.3. Jeffrey's Bay (Origin), Griffin Street Taxi Rank (Port Elizabeth) (Destination) ecbrcwd151(31008Y320AG910045526)From the Friendly Grocer taxi rank, Jeffreys Bay via Thornhill station (pick up & drop off) onto the N2 to Port Elizabeth onto Stanford Road with stops at Cleary Park taxi rank (pick up & drop off), Livingstone Hospital (pick up & drop off), Mercantile Hospital (pick up & drop off) to Griffen Str taxi rank (pick up & drop off) and return via the same route.
- 7.1.1.4. Jeffrey's Bay (Origin), Mosselbay (Destination) ecbrcwd153(31008Y4100EE10045529)From the Friendly Grocer taxi rank, Jeffreys Bay onto R102 via Humansdorp taxi rank (pick up & drop off) via Clarkson shelters (pick up & drop off) onto N2 via Stormsriver Post Office (pick up & drop off), via Kwanokuthula taxk rank, Plettenberg Bay (drop off)via Thembalethu taxi rank, George (drop off) to Kwanongaba taxi rank, Mossel Bay (drop off) and return via the same route.
- 7.1.1.5. Jeffrey's Bay (Origin), King Williams Town (Destination) ecbrcwd154(31008Y31009P10045530)From the Friendly Grocer taxi rank, Jeffreys Bay onto the N2 via Port Elizabeth via Grahamstown via Peddie to the Forum taxi rank, King William,s Town (pick up & drop off) and return via the same route.
- 7.1.1.6. Jeffrey's Bay (Origin), Queenstown (Destination) ecbrcwd155(31008Y3100HT10045531)From the Friendly Grocer taxi rank, Jeffreys Bay onto the N2 via Port Elizabeth via Grahamstown onto R67 via Fort Beaufort to the Corner House, Queenstown (pick up & drop off) and return via the same route.
- 7.1.1.7. Jeffrey's Bay (Origin), Pietersburg (Destination) ecbrcwd157(31008Y5100H410045533)From Jeffrey's Bay taxi rank onto the N2 via Port Elizabeth via Grahamstown via Fort Beaufort onto N5 via Queenstown via Aliwal North (pick up & drop off) via Bloemfontein onto N1 via Kroonstad via, Pretoria (pick up & drop off) proceed to Moria taxi rank, Pietersburg (pick up & drop off) and return via the same route.
- 7.1.1.8. Jeffrey's Bay (Origin), Port Shepstone (Destination) ecbrcwd158(31008Y2100HE10045534)From Jeffreys Bay taxi rank onto the R102 onto the N2 via Port Elizabeth via Grahamstown via Bisho via Butterworth via Umtata via Mount Frere via Bizana to Sgodini taxi rank, Port Shepstone (pick up & drop off) and return via the same route.

1) AOECWDLB1363 2) LM TITI SHUTTLE SERVICES (PTY)LTB) PO BOX 557, PORT ELIZABETH, 6000 201205510407 97 v OL

4)	not available	New
6)		

5) 1 x 13 (Seating) Gazette Number: GGECWD265 (12 Aug 2017)

7.1.) Proposed List of Routes

7.1.1.) Charter service

7.1.1.1. Nelson Mandela Metropolitan area (Origin), Nelson Mandela Metropolitan area (Destination) -

ECBRCWDCHART001(3100P03100P000128167)FROM POINTS SITUATED WITHIN THE NELSON MANDELA METROPOLITAN AREA OF PORT ELIZABETH TO POINTS SITUATED WITHIN THE REPUBLIC OF SOUTH AFRICA AND RETURN.

1) AOEC 98 4) not av		2) SIPHIWO GIBSON NJENJE 5806225751085 New OL	3) GOEDE HOOP DESPATCH, 625) 1 x 4 (Seating)	STREET, WINDSOR PARK, 20
6)			Gazette Number:	GGECWD265 (12 Aug 2017)
,	oposed List o Vetered taxi	f Routes		
	DESPATCH ECBRCWDI	ration - FROM POINTS SITUATED WITHIN TO POINTS SITUATED WITHIN THE REF MCAB005(ECECBRCWDMCAB0128725)FI .ITAN AREA OF DESPATCH TO POINTS S	PUBLIC OF SOUTH A	AFRICA AND RETURN ATED WITHIN THE NELSON MANDELA
1) AOEC 00	WDLB1364	2) M.V. MABINDISA 8302135256081	ELIZABETH, 60	EET, KWAMAGXAKI, PORT 01 PORT ELIZABETH AND XI ASSOCIATION
4) not av	vailable	New OL	5) 1 x 15 (Seating)	
		HAND DISTRICTS TAXI ASSOCIATION USE, MAIN STREET, PORT ELIZABETH,		GGECWD265 (12 Aug 2017)
,	oposed List o Vinibus taxi-t			
7111		/E (KwaDwesi) (Origin), Griffin Street Taxi R	ank (Dort Elizaboth)	(Destination)
	ecbrcwd046 rd into Ralo		ve str taxi rank, Kwa	wesi along Mkwenkwe str cross Uitenhage
	Mkwenkwe		r cross Uitenhage rd	
	ecbrcwd055 Freeway, N2 off) to Catho	t Taxi Rank (Port Elizabeth) (Origin), East L (320AG931004U10045358)From Griffen St 2 north via Colchester, via Grahamstown, v art Str taxi rank, King William's Town (pick ast London (pick up & drop off) and return vi	r taxi rank Holland Ś ia Beaufort Street ta: up & drop off) procee	tr into Govan Mbeki Avenue onto Settlers
	Quarters tax Nanaga via via Umtata N		Str into Ferguson R Town via Komga via umbu (drop off) via I	d into old Grahamstown rd onto N2 via a Butterworth (drop off) via Idutywa (drop off), Aount Frere via Mount Ayliff via Kokstad via
	ecbrcwd062 Freeway, or Jeffreys Bay	t Taxi Rank (Port Elizabeth) (Origin), Huma (320AG931008810045366)From Griffin Str to N2 via R330 to Hankey Main Rd taxi ran / (pick up & drop off) back onto R330 onto F I2 to Griffen Str taxi rank, Port Elizabeth.	taxi rank Holland Str k (pick up & drop off)	into Govan Mbeki Ave onto Settlers
	ecbrcwd030 Ntshekisa st Settlers free	r into Commercial Rd into Govan Mbeki Ave	ki rank, Koyana Str, N e into Griffen Str taxi	/eeplaas along Koyana Str into Njoli Rd into
		(Nelson Mandela Rural) (Origin), Griffin Stre (320079320AG900045309)From KwaNoxol		

Main Rd, Missionvale into Uitenhage Rd into Commercial Rd, into Govan Mbeki Ave into Griffen Str taxi rank and return via Holland str onto Settlers Freeway into Commercial Rd into Uitenhage Rd, Main Rd, Missionvale, Kleinskool to KwaNoxolo taxi rank.

- 7.1.1.8. Njoli Square (Nelson Mandela Rural) (Origin), Griffin Street Taxi Rank (Port Elizabeth) (Destination) ecbrcwd021(3209UO320AG900045298)From Njoli Square, Kwazakhele along Njoli Rd into Ntshekisa Str into Commercial Rd, Govan Mbeki Ave to Griffen Str Taxi Rank and return via Holland Str into Govan Mbeki Ave onto Settlers Freeway into Burman Road into Old Grahamstown Rd into Ferguson via Mendi Rd into Ngesi str into Ntshekisa Rd into Njoli Road to Njoli Square Kwazakhele.
- 1) AOECWDLB1364 2) CLIFFORD JOSEPH 6701185168082 3) 9 Bydel Avenue, Bloemendal, Port Eizabeth, 6059 02 Algoa Taxi Association 4) not available New OI 5) 1 x 13 (Seating)
- 6) Algoa Taxi Association PO Box 82, Cleary Estate, Port Elizabeth, 6059
- Gazette Number: GGECWD265 (12 Aug 2017)

- 7.1.) Proposed List of Routes
- 7.1.1.) Minibus taxi-type service
- 7.1.1.1. Cleary Park (Nelson Mandela Rural) (Origin), Bloemendal (Nelson Mandela Rural) (Destination) ecbrcwd013(3209PK32007P00045288)a) From Cleary Park taxi rank into Norman Middleton over Standford into Rensburg str into Soudien rd through William Slammert over Lawrence Erasmus dr into Kroonenberg str into Kayser str into William Slammert dr then into Lingelelie into Mputho str to Jacksonville and return via the same route.

From Cleary Park taxi rank into Norman Middleton into Standford rd into Lawrence Erasmus dr into William b) Slammert and across until in Timothy Valley and return via the same route.

7.1.1.2. Cleary Park (Nelson Mandela Rural) (Origin), Bloemendal (Nelson Mandela Rural) (Destination) ecbrcwd010(3209PK32007P00045284)a) From Cleary Park taxi rank into Norman Middleton into Standford rd proceed until Heathcote rd and into William Slammert and proceed to corner of William Slammert & Lawrence Erasmus dr and return via the same route.

b) From Cleary Park taxi rank into Norman Middleton across into Rensburg str into Soudien rd into William Slammert into Kroonenberg then into William Slammert and return via the same route.

7.1.1.3. Cleary Park (Nelson Mandela Rural) (Origin), STRAND(S/B) (PE-Central) (Destination) -

ecbrcwd008(3209PK332F7Y00045282)a) From Cleary Park taxi rank into University rd into Standford rd into Gail rd into Kobus rd into Beetlestone rd into Standford rd into Ablett str into Highfield rd into Cottrell str into Standford rd across into Harrower rd into Fettes rd left at Traffic circle to Hennens and into Govan Mbeki ave proceed until Russell rd and then into Strand str until rank and return via the same route.

From Cleary Park taxi rank into University rd into Standford rd proceed until Bridge turn left on N2 and proceed to b) town into Strand str until taxi rank and return via Govan Mbeki into Harrower rd across into Standford rd proceed into University rd into Cleary Park taxi rank.

7.1.1.4. Cleary Park (Nelson Mandela Rural) (Origin), Booysens Park (Nelson Mandela Rural) (Destination) ecbrcwd011(3209PK32007600045286)(a) From Cleary Park taxi rank into Norman Middleton into Standford rd into Booysens Park dr until the 4th stop. Turn into William Slammert dr proceed to Ext 3 & 4 and return via the same route to Booysens Park dr then into Coriander str into Sapphire Cresc into Coral rd to the corner of Coral & Booysens Park dr and turn to new area Ext 3 & 4 and return along the same route.

From Cleary Park taxi rank into Norman Middleton into Standford Rd into Booysens Park drive until Booysens (b) Park Shopping Centre taxi rank and return via the same route

- 7.1.1.5. Kleinskool (Nelson Mandela Rural) (Origin), STRAND(S/B) (PE-Central) (Destination) ecbrcwd018(32007T332F7Y00045295) From Lee Samuels/Landon str, Ext 36, Kleinskool into Kleinskool Main rd through Missionvale Main rd turning into Algoa Park, Dyke rd into Young Park via Lindsay rd through Hope str or Commercial rd to Berry's Corner through Uitenhage rd into Govan Mbeki ave to Strand str until taxi rank and return via the same route.
- 1) AOECWDLB1364 2) HLEKANI PATIENCE NDHAMBI 6710150635082
- 13 4) not available New OL
- 6)
- 7.1.) Proposed List of Routes

3) 62 LOXLEY PLACE, LANCING ROAD, PORT ELIZABETH, 6025 5) 1 x 4 (Seating) Gazette Number: GGECWD265 (12 Aug 2017) 7.1.1.) Metered taxi

- 7.1.1.1. Area of Operation FROM POINTS SITUATED WITHIN THE NELSON MANDELA METROPOLITAN AREA OF PORT ELIZABETH TO POINTS SITUATED WITHIN THE PROVINCE OF THE EASTERN CAPE AND RETURN. -ECBRCWDMCAB002(ECECBRCWDMCAB0128722)FROM POINTS SITUATED WITHIN THE NELSON MANDELA METROPOLITAN AREA OF PORT ELIZABETH TO POINTS SITUATED WITHIN THE PROVINCE OF THE EASTERN CAPE AND RETURN.
- 1) AOECWDLB1364 2) V Songongo 5806015733087 19
- 3) 57 Mpanza Street, NU7 Swartkops Valley, Port Elizabeth, 6211 PORT ELIZABETH UNCEDO SERVICE TAXI ASSOCIATION

4) not available New OL

- 5) 1 x 15 (Seating)
- 6) PORT ELIZABETH UNCEDO SERVICE TAXI ASSOCIATION Gazette Number: GGECWD265 (12 Aug 2017) P.O. Box 145, Main street, Port Elizabeth, 6001

7.1.1.) Minibus taxi-type service

- 7.1.1.1. Port Elizabeth (Origin), Port Elizabeth (Destination) ecbrcwd433(3100NP3100NP00045881)From Ngonyama taxi rank, Motherwell into Ngonyama Rd into Maku Rd into Addo Rd onto the N2 turn left to Kempston Rd off ramp up CJ Langenhoven Rd into Cape Rd into William Moffett Rd into Buffelsfontein Rd proceed till end of the Road at the Chinese Shop (Mount Pleasant) and return via the same route.
- 7.1.1.2. Port Elizabeth (Origin), Port Elizabeth (Destination) ecbrcwd434(3100NP3100NP00045883)From Ngonyama taxi rank, Motherwell into Ngonyama Rd into Maku Rd into Addo Rd onto the N2 turn left to city off ramp M4 turn left to Humewood then into University Rd proceed to UPE Entrance, Summerstrand (drop off only) and return via the same route.
- 7.1.1.3. Port Elizabeth (Origin), Port Elizabeth (Destination) ecbrcwd428(3100NP3100NP00045875)From NU2 taxi rank, Motherwell turn into Ngonyama Rd, then into Maku Rd into Addo Rd into NU2, turn left to city off ramp M4 to Sidon Str into Darling Str into Govan Mbeki Ave, turn into Cawood Str, North End and return via the same route.
- 7.1.1.4. Port Elizabeth (Origin), Uitenhage (Destination) ecbrcwd429(3100NP3100L900045876)From Njoli Square taxi rank, Kwazakhele up Daku Rd, into Struandale Rd into Spondo Str into Uitenhage Rd via Despatch then join Algoa Rd turn into Drostdy Str into Constitution Rd taxi rank, Uitenhage and return via Kwamagxaki Ralo Str then Koyana Str into Njoli Rd to Njoli Square taxi rank.
- 7.1.1.5. Port Elizabeth (Origin), Port Elizabeth (Destination) ecbrcwd435(3100NP3100NP00045884)From Ngonyama taxi rank, Motherwell into Ngonyama Rd into Maku Rd into Addo Rd onto the N2 turn left to Kempston Rd off ramp up CJ Langenhoven Rd turn left to Greenacres Shopping Complex taxi rank and return via the same Route
- 7.1.1.6. Njoli Square (Nelson Mandela Rural) (Origin), Khayelitsha (Khayelitsha) (Destination) ecbrcwd443(3209UO4200P910045899)From Njoli taxi rank, Kwazakhele alond Daku Rd, into Struandale Rd, into Ntshekisa Rd, into Uitenhage Rd onto the N2, via Humansdorp, via Plettenberg Bay, Skosana taxi rank, (drop off & pick up) via Knysna, Nelson Str taxi rank (drop off & pick up) via George, Cradock Str taxi rank (drop off & pick up) via Mosselbay, Bill Jeffrey Dr taxi rank (drop off & pick up) via Riversdale, via Riviersonderend, via Swellendam, via Caledon, via Grabouw via Somerset West proceed to the Khayelitsha taxi rank, Cape Town (drop off & pick up) and return via the same route.
- 7.1.1.7. Njoli Square (Nelson Mandela Rural) (Origin), Johannesburg Other (Johannesburg South) (Destination) ecbrcwd444(3209UO12059J10045901)From Njoli taxi rank, Kwazakhele down Daku Rd then onto the M17 into Addo Rd onto the N2 Freeway, then onto the R67 via Whittlesea taxi rank (drop off & pick up) via Queenstown, turn onto the N6 via Aliwal North, via Rouxville, via Smithfield, via Reddersburg, via Bloemfontein, via Kroonstad, via Ventersburg then proceed to the Park Station taxi rank, Johannesburg (drop off & pick up) and return via Colesburg, onto the N9, via Noupoort, via Middelburg, via Cradock then onto the N10 via Cookhouse, via Paterson, onto the N2, into Addo Rd, onto M17 then into Daku Rd to Njoli taxi rank, Kwazakhele, Port Elizabeth.
- 7.1.1.8. Njoli Square (Nelson Mandela Rural) (Origin), East London (Destination) ecbrcwd445(3209UO31004U10045902)From Njoli taxi rank, Kwazakhele down Daku Rd then onto the M17 into Addo Rd onto the N2 via Ncanaha onto the R72 via Alexandria taxi rank (drop off & pick up) via Kenton-on-sea taxi rank (drop off & pick up) via Port Alfred taxi rank (drop off & pick up) proceed to North Str taxi rank, East London (drop off & pick up) and return via the same route.
- 7.1.1.9. Njoli Square (Nelson Mandela Rural) (Origin), Umtata (Destination) ecbrcwd448(3209UO3100L110045905)From Njoli taxi rank, Kwazakhele down Daku Rd then onto the M17 into Addo Rd onto the N2 via Grahamstown, Raglan Str taxi rank (drop off & pick up) via Peddie taxi rank (drop off & pick up) via King William's Town, Market Square taxi rank (drop off & pick up) via Komga via Butterworth, Grubb Str taxi rank (drop off & pick up) then via Idutywa to Eagle Str taxi rank, Umtata (drop off & pick up) and return via the same route.

^{7.1.)} Proposed List of Routes

- 1) AOECWDLB1364 2) V C SALAZE 7601115669085 39
- 3) 512 COTANI STREET, BONGWENI LOCATION, COOKHOUSE, 5820 PORT ELIZABETH UNCEDO SERVICE TAXI ASSOCIATION

4) not available New OL

- 5) 1 x 15 (Seating)
- 6) PORT ELIZABETH UNCEDO SERVICE TAXI ASSOCIATION Gazette Number: GGECWD265 (12 Aug 2017) P.O. Box 145, Main street, Port Elizabeth, 6001
- 7.1.) Proposed List of Routes
- 7.1.1.) Minibus taxi-type service
- 7.1.1.1. Somerset East (Origin), Somerset East (Destination) ecbrcwd449(3100JI3100JI00045906)From Uncedo taxi rank, Glen Avon rd into Glen Avon rd into Nojoli str proceed until Suurberg rd. At Aeroville entrance turn into Coetzee dr, turn into 2nd rd into Perseverance way and into Grace Crescent into Hope str into Bird ave into Carnation str and return via the same route.
- 7.1.1.2. Somerset East (Origin), Somerset East (Destination) ecbrcwd450(3100JI3100JI00045907)From Uncedo taxi rank, Glen Avon rd into Glen Avon rd into Francis str into 8th ave and return via the same route.
- 7.1.1.3. Somerset East (Origin), Somerset East (Destination) ecbrcwd451(3100JI3100JI00045908)From Uncedo taxi rank, Glen Avon rd into Glen Avon rd into 1st ave, New Brighton into Mjadu str and return via the same route.
- 7.1.1.4. Somerset East (Origin), Somerset East (Destination) ecbrcwd452(3100JI3100JI00045909)From Uncedo taxi rank, Glen Avon rd into Glen Avon rd into Francis str proceed to T-junction turn into Belgravia rd into Primrose str into Protea str and return via the same route.
- 7.1.1.5. Somerset East (Origin), Njoli Square (Nelson Mandela Rural) (Destination) ecbrcwd453(3100JI3209UO10045910)From Uncedo taxi rank, Glen Avon rd into Glen Avon rd into Worchester str into Caries str onto R63 via Cookhouse taxi rank (pick up & drop off) onto N10 via Golden Valley bus shelters (pick up & drop off) via Middleton bus shelters (pick up & drop off) via Kommadagga bus shelters (pick up & drop off) via Paterson bus shelters (pick up & drop off) via Colchester bus shelters (pick up & drop off) onto N2 proceed to Uncedo taxi rank at Njoli Square, Port Elizabeth (pick up & drop off) and return via the same route.
- 7.1.1.6. Somerset East (Origin), Cape Town CBD (City of Cape Town) (Destination) ecbrcwd454(3100JI4209SS10045912)From Uncedo taxi rank, Glen Avon rd into Glen Avon rd into Worchester str into Nojoli str onto R63 via Nelsig bus shelters, Pearston (pick up & drop off) onto R75 via Graaff-Reinet Uncedo taxi rank (pick up & drop off) proceed until N9 via Aberdeen taxi rank (pick up & drop off) proceed then onto R61 via Beaufort West taxi rank (pick up & drop off) proceed onto N1 via Leeu Gamka taxi rank (pick up & drop off) via Worcester railway station (pick up & drop off) proceed to Station Deck taxi rank, Cape Town (pick up & drop off) and return via the same route.
- 7.1.1.7. Somerset East (Origin), East London (Destination) ecbrcwd455(3100JI31004U10045913)From Uncedo taxi rank, Glen Avon rd into Glen Avon rd into Worchester str into Charles str onto R63 via Cookhouse taxi rank (pick up & drop off) onto N10 right again onto R63 via Bedford Uncedo taxi rank (pick up & drop off) via Adelaide Uncedo taxi rank (pick up & drop off) via Fort Beaufort Uncedo taxi rank (pick up & drop off) via Alice taxi rank (pick up & drop off) via King Williams Town Uncedo taxi rank (pick up & drop off) proceed to East London High Way taxi rank, East London (pick up & drop off) and return via the same route.
- 7.1.1.8. Somerset East (Origin), Bloemfontein (Destination) ecbrcwd456(3100JI71001G10045914)From Uncedo taxi rank, Glen Avon rd into Glen Avon rd into Worchester str into Charles str onto R63 via Cookhouse taxi rank (pick up & drop off) onto N10 via Cradock taxi rank (pick up & drop off) onto N9 proceed via Middelburg taxi rank (pick up & drop off) via Noupoort taxi rank (pick up & drop off) via Colesburg taxi rank (pick up & drop off) proceed onto N1 via Trompsburg taxi rank (pick up & drop off) and return via the same route.
- AOECWDLB1364 2) H MACK 5907215082083 40
 AOECWDLB1364 2) H MACK 5907215082083 40
 ADECWDLB1364 2) H MACK 5907215082083 40
 ADECWDLB1364 2) H MACK 5907215082083 40
 ADECWDLB1364 2) H MACK 5907215082083 EAST, 5820 PORT ELIZABETH UNCEDO SERVICE TAXI ASSOCIATION
 ADECWDLB1364 2) H MACK 5907215082083 40
 ADECWDLB1364 2) H MACK 5907215082083 5) 12 3RD AVENUE, OLD LOCATION, SOMERSET EAST, 5820 PORT ELIZABETH UNCEDO SERVICE TAXI ASSOCIATION 5) 1 x 6 (Seating)
 ADECWDLB1364 2) H MACK 5907215082083 5) 1 x 6 (Seating)
 ADECWDLB1364 2) H MACK 5907215082083 5) 1 x 6 (Seating)
 ADECWDLB1364 2) H MACK 5907215082083 5) 1 x 6 (Seating)
 ADECWDLB1364 2) H MACK 5907215082083 5) 1 x 6 (Seating)
 ADECWDLB1364 2) H MACK 590721508208 5) 1 x 6 (Seating)
 ADECWDLB1364 2) H MACK 590721508 5) 1 x 6 (Seating)
 ADECWDLB1364 2) H MACK 590721508 5) 1 x 6 (Seating)
 ADECWDLB1364 2) H MACK 590721508 5) 1 x 6 (Seating)
 ADECWDLB1364 2) H MACK 590721508 5) 1 x 6 (Seating)
 ADECWDLB1364 2) H MACK 590721508 5) 1 x 6 (Seating)
 ADECWDLB1364 2) H MACK 590721508 5) 1 x 6 (Seating)
 ADECWDLB1364 2)
- 7.1.1.) Minibus taxi-type service
- 7.1.1.1. Somerset East (Origin), East London (Destination) ecbrcwd455(3100JI31004U10045913)From Uncedo taxi rank, Glen Avon rd into Glen Avon rd into Worchester str into Charles str onto R63 via Cookhouse taxi rank (pick up & drop off) onto N10 right again onto R63 via Bedford Uncedo taxi rank (pick up & drop off) via Adelaide Uncedo taxi rank (pick up & drop off) via Fort Beaufort Uncedo taxi rank (pick up & drop off) via Alice taxi rank (pick up & drop off) via King Williams Town Uncedo taxi rank (pick up & drop off) proceed to East London High Way taxi rank, East London (pick up & drop off) and return via the same route.

- 7.1.1.2. Somerset East (Origin), Bloemfontein (Destination) ecbrcwd456(3100JI71001G10045914)From Uncedo taxi rank, Glen Avon rd into Glen Avon rd into Worchester str into Charles str onto R63 via Cookhouse taxi rank (pick up & drop off) onto N10 via Cradock taxi rank (pick up & drop off) onto N9 proceed via Middelburg taxi rank (pick up & drop off) via Noupoort taxi rank (pick up & drop off) via Colesburg taxi rank (pick up & drop off) proceed onto N1 via Trompsburg taxi rank (pick up & drop off) via Arop off) via Colesburg taxi rank (pick up & drop off) proceed to Bloemfontein railway station (pick up & drop off) and return via the same route.
- 7.1.1.3. Somerset East (Origin), Njoli Square (Nelson Mandela Rural) (Destination) ecbrcwd453(3100JI3209UO10045910)From Uncedo taxi rank, Glen Avon rd into Glen Avon rd into Worchester str into Caries str onto R63 via Cookhouse taxi rank (pick up & drop off) onto N10 via Golden Valley bus shelters (pick up & drop off) via Middleton bus shelters (pick up & drop off) via Kommadagga bus shelters (pick up & drop off) via Paterson bus shelters (pick up & drop off) via Colchester bus shelters (pick up & drop off) onto N2 proceed to Uncedo taxi rank at Njoli Square, Port Elizabeth (pick up & drop off) and return via the same route.
- 7.1.1.4. Somerset East (Origin), Cape Town CBD (City of Cape Town) (Destination) ecbrcwd454(3100JI4209SS10045912)From Uncedo taxi rank, Glen Avon rd into Glen Avon rd into Worchester str into Nojoli str onto R63 via Nelsig bus shelters, Pearston (pick up & drop off) onto R75 via Graaff-Reinet Uncedo taxi rank (pick up & drop off) proceed until N9 via Aberdeen taxi rank (pick up & drop off) proceed then onto R61 via Beaufort West taxi rank (pick up & drop off) proceed onto N1 via Leeu Gamka taxi rank (pick up & drop off) via Worcester railway station (pick up & drop off) proceed to Station Deck taxi rank, Cape Town (pick up & drop off) and return via the same route.
- 7.1.1.5. Somerset East (Origin), Somerset East (Destination) ecbrcwd451(3100JI3100JI00045908)From Uncedo taxi rank, Glen Avon rd into Glen Avon rd into 1st ave, New Brighton into Mjadu str and return via the same route.
- 7.1.1.6. Somerset East (Origin), Somerset East (Destination) ecbrcwd452(3100JI3100JI00045909)From Uncedo taxi rank, Glen Avon rd into Glen Avon rd into Francis str proceed to T-junction turn into Belgravia rd into Primrose str into Protea str and return via the same route.
- 7.1.1.7. Somerset East (Origin), Somerset East (Destination) ecbrcwd449(3100JI3100JI00045906)From Uncedo taxi rank, Glen Avon rd into Glen Avon rd into Nojoli str proceed until Suurberg rd. At Aeroville entrance turn into Coetzee dr, turn into 2nd rd into Perseverance way and into Grace Crescent into Hope str into Bird ave into Carnation str and return via the same route.
- 7.1.1.8. Somerset East (Origin), Somerset East (Destination) ecbrcwd450(3100JI3100JI00045907)From Uncedo taxi rank, Glen Avon rd into Glen Avon rd into Francis str into 8th ave and return via the same route.
- 1) AOECWDLB1364 2) R HORNE 8610105124083 41
- 3) 17 PARSONAGE STREET, SOMERSET EAST, SOMERSET EAST, 5850 PORT ELIZABETH UNCEDO SERVICE TAXI ASSOCIATION
 5) 1 x 6 (Seating)

- 4) not available New OL
- 6) PORT ELIZABETH UNCEDO SERVICE TAXI ASSOCIATION Gazette Number: GGECWD265 (12 Aug 2017) P.O. Box 145, Main street, Port Elizabeth, 6001
- 7.1.) Proposed List of Routes
- 7.1.1.) Minibus taxi-type service
- 7.1.1.1. Somerset East (Origin), Somerset East (Destination) ecbrcwd449(3100JI3100JI00045906)From Uncedo taxi rank, Glen Avon rd into Glen Avon rd into Nojoli str proceed until Suurberg rd. At Aeroville entrance turn into Coetzee dr, turn into 2nd rd into Perseverance way and into Grace Crescent into Hope str into Bird ave into Carnation str and return via the same route.
- 7.1.1.2. Somerset East (Origin), Somerset East (Destination) ecbrcwd450(3100JI3100JI00045907)From Uncedo taxi rank, Glen Avon rd into Glen Avon rd into Francis str into 8th ave and return via the same route.
- 7.1.1.3. Somerset East (Origin), Somerset East (Destination) ecbrcwd451(3100JI3100JI00045908)From Uncedo taxi rank, Glen Avon rd into Glen Avon rd into 1st ave, New Brighton into Mjadu str and return via the same route.
- 7.1.1.4. Somerset East (Origin), Somerset East (Destination) ecbrcwd452(3100JI3100JI00045909)From Uncedo taxi rank, Glen Avon rd into Glen Avon rd into Francis str proceed to T-junction turn into Belgravia rd into Primrose str into Protea str and return via the same route.
- 7.1.1.5. Somerset East (Origin), Njoli Square (Nelson Mandela Rural) (Destination) ecbrcwd453(3100JI3209UO10045910)From Uncedo taxi rank, Glen Avon rd into Glen Avon rd into Worchester str into Caries str onto R63 via Cookhouse taxi rank (pick up & drop off) onto N10 via Golden Valley bus shelters (pick up & drop off) via Middleton bus shelters (pick up & drop off) via Kommadagga bus shelters (pick up & drop off) via Paterson bus shelters (pick up & drop off) via Colchester bus shelters (pick up & drop off) onto N2 proceed to Uncedo taxi rank at Njoli Square, Port Elizabeth (pick up & drop off) and return via the same route.

- 7.1.1.6. Somerset East (Origin), Cape Town CBD (City of Cape Town) (Destination) ecbrcwd454(3100JI4209SS10045912)From Uncedo taxi rank, Glen Avon rd into Glen Avon rd into Worchester str into Nojoli str onto R63 via Nelsig bus shelters, Pearston (pick up & drop off) onto R75 via Graaff-Reinet Uncedo taxi rank (pick up & drop off) proceed until N9 via Aberdeen taxi rank (pick up & drop off) proceed then onto R61 via Beaufort West taxi rank (pick up & drop off) proceed onto N1 via Leeu Gamka taxi rank (pick up & drop off) via Worcester railway station (pick up & drop off) proceed to Station Deck taxi rank, Cape Town (pick up & drop off) and return via the same route.
- 7.1.1.7. Somerset East (Origin), East London (Destination) ecbrcwd455(3100JI31004U10045913)From Uncedo taxi rank, Glen Avon rd into Glen Avon rd into Worchester str into Charles str onto R63 via Cookhouse taxi rank (pick up & drop off) onto N10 right again onto R63 via Bedford Uncedo taxi rank (pick up & drop off) via Adelaide Uncedo taxi rank (pick up & drop off) via Fort Beaufort Uncedo taxi rank (pick up & drop off) via Alice taxi rank (pick up & drop off) via King Williams Town Uncedo taxi rank (pick up & drop off) proceed to East London High Way taxi rank, East London (pick up & drop off) and return via the same route.
- 7.1.1.8. Somerset East (Origin), Bloemfontein (Destination) ecbrcwd456(3100JI71001G10045914)From Uncedo taxi rank, Glen Avon rd into Glen Avon rd into Worchester str into Charles str onto R63 via Cookhouse taxi rank (pick up & drop off) onto N10 via Cradock taxi rank (pick up & drop off) onto N9 proceed via Middelburg taxi rank (pick up & drop off) via Noupoort taxi rank (pick up & drop off) via Colesburg taxi rank (pick up & drop off) proceed onto N1 via Trompsburg taxi rank (pick up & drop off) via Arop off) via Colesburg taxi rank (pick up & drop off) via Colesburg taxi rank (pick up & drop off) via Colesburg taxi rank (pick up & drop off) proceed onto N1 via Trompsburg taxi rank (pick up & drop off) via Arop off) via Arop off) via Colesburg taxi rank (pick up & drop off) proceed to Bloemfontein railway station (pick up & drop off) and return via the same route.

1) AOECWDLB1364	2)	SONWABO NICHOLAS QAWU
42		8602115367083

 3) 53574 SANTANTA STREET, SOWETO ON SEA, PORT ELIZABETH, 6205 PORT ELIZABETH UNCEDO SERVICE TAXI ASSOCIATION
 5) 1 x 13 (Seating)

- 4) not available New OL
- 6) PORT ELIZABETH UNCEDO SERVICE TAXI ASSOCIATION Gazette Number: GGECWD265 (12 Aug 2017) P.O. Box 145, Main street, Port Elizabeth, 6001

7.1.) Proposed List of Routes

7.1.1.) Minibus taxi-type service

- 7.1.1.1. Njoli Square (Nelson Mandela Rural) (Origin), Khayelitsha (Khayelitsha) (Destination) ecbrcwd443(3209UO4200P910045899)From Njoli taxi rank, Kwazakhele alond Daku Rd, into Struandale Rd, into Ntshekisa Rd, into Uitenhage Rd onto the N2, via Humansdorp, via Plettenberg Bay, Skosana taxi rank, (drop off & pick up) via Knysna, Nelson Str taxi rank (drop off & pick up) via George, Cradock Str taxi rank (drop off & pick up) via Mosselbay, Bill Jeffrey Dr taxi rank (drop off & pick up) via Riversdale, via Riviersonderend, via Swellendam, via Caledon, via Grabouw via Somerset West proceed to the Khayelitsha taxi rank, Cape Town (drop off & pick up) and return via the same route.
- 7.1.1.2. Njoli Square (Nelson Mandela Rural) (Origin), Johannesburg Other (Johannesburg South) (Destination) ecbrcwd444(3209UO12059J10045901)From Njoli taxi rank, Kwazakhele down Daku Rd then onto the M17 into Addo Rd onto the N2 Freeway, then onto the R67 via Whittlesea taxi rank (drop off & pick up) via Queenstown, turn onto the N6 via Aliwal North, via Rouxville, via Smithfield, via Reddersburg, via Bloemfontein, via Kroonstad, via Ventersburg then proceed to the Park Station taxi rank, Johannesburg (drop off & pick up) and return via Colesburg, onto the N9, via Noupoort, via Middelburg, via Cradock then onto the N10 via Cookhouse, via Paterson, onto the N2, into Addo Rd, onto M17 then into Daku Rd to Njoli taxi rank, Kwazakhele, Port Elizabeth.
- 7.1.1.3. Njoli Square (Nelson Mandela Rural) (Origin), East London (Destination) ecbrcwd445(3209UO31004U10045902)From Njoli taxi rank, Kwazakhele down Daku Rd then onto the M17 into Addo Rd onto the N2 via Ncanaha onto the R72 via Alexandria taxi rank (drop off & pick up) via Kenton-on-sea taxi rank (drop off & pick up) via Port Alfred taxi rank (drop off & pick up) proceed to North Str taxi rank, East London (drop off & pick up) and return via the same route.
- 7.1.1.4. Njoli Square (Nelson Mandela Rural) (Origin), Umtata (Destination) ecbrcwd448(3209UO3100L10045905)From Njoli taxi rank, Kwazakhele down Daku Rd then onto the M17 into Addo Rd onto the N2 via Grahamstown, Raglan Str taxi rank (drop off & pick up) via Peddie taxi rank (drop off & pick up) via King William's Town, Market Square taxi rank (drop off & pick up) via Komga via Butterworth, Grubb Str taxi rank (drop off & pick up) then via Idutywa to Eagle Str taxi rank, Umtata (drop off & pick up) and return via the same route.
- 7.1.1.5. Port Elizabeth (Origin), Port Elizabeth (Destination) ecbrcwd428(3100NP3100NP00045875)From NU2 taxi rank, Motherwell turn into Ngonyama Rd, then into Maku Rd into Addo Rd into NU2, turn left to city off ramp M4 to Sidon Str into Darling Str into Govan Mbeki Ave, turn into Cawood Str, North End and return via the same route.
- 7.1.1.6. Port Elizabeth (Origin), Uitenhage (Destination) ecbrcwd429(3100NP3100L900045876)From Njoli Square taxi rank, Kwazakhele up Daku Rd, into Struandale Rd into Spondo Str into Uitenhage Rd via Despatch then join Algoa Rd turn into Drostdy Str into Constitution Rd taxi rank, Uitenhage and return via Kwamagxaki Ralo Str then Koyana Str into Njoli Rd to Njoli Square taxi rank.
- 7.1.1.7. Port Elizabeth (Origin), Port Elizabeth (Destination) ecbrcwd433(3100NP3100NP00045881)From Ngonyama taxi rank,

42

Motherwell into Ngonyama Rd into Maku Rd into Addo Rd onto the N2 turn left to Kempston Rd off ramp up CJ Langenhoven Rd into Cape Rd into William Moffett Rd into Buffelsfontein Rd proceed till end of the Road at the Chinese Shop (Mount Pleasant) and return via the same route.

- 7.1.1.8. Port Elizabeth (Origin), Port Elizabeth (Destination) ecbrcwd434(3100NP3100NP00045883)From Ngonyama taxi rank, Motherwell into Ngonyama Rd into Maku Rd into Addo Rd onto the N2 turn left to city off ramp M4 turn left to Humewood then into University Rd proceed to UPE Entrance, Summerstrand (drop off only) and return via the same route.
- 7.1.1.9. Port Elizabeth (Origin), Port Elizabeth (Destination) ecbrcwd435(3100NP3100NP00045884)From Ngonyama taxi rank, Motherwell into Ngonyama Rd into Maku Rd into Addo Rd onto the N2 turn left to Kempston Rd off ramp up CJ Langenhoven Rd turn left to Greenacres Shopping Complex taxi rank and return via the same Route

1) AOECWDLB1364 61	2) SIBUSISO NTONGA 8312025508087	3) 8 WESTACRES PORT ELIZABE	
 4) not available 6) 	New OL	5) 1 x 4 (Seating) Gazette Number:	GGECWD265 (12 Aug 2017)

7.1.) Proposed List of Routes

7.1.1.) Metered taxi

- 7.1.1.1. Area of Operation FROM POINTS SITUATED WITHIN THE NELSON MANDELA METROPOLITAN AREA OF PORT ELIZABETH TO POINTS SITUATED WITHIN THE PROVINCE OF THE EASTERN CAPE AND RETURN. -ECBRCWDMCAB002(ECECBRCWDMCAB0128722)FROM POINTS SITUATED WITHIN THE NELSON MANDELA METROPOLITAN AREA OF PORT ELIZABETH TO POINTS SITUATED WITHIN THE PROVINCE OF THE EASTERN CAPE AND RETURN.
- 1) AOECWDLB1364 2) MM Mzizana 6004285882086 69
- 3) 177 Hintsa Street, NU2, Motherwell, PORT ELIZABETH, 6211 PORT ELIZABETH UNCEDO SERVICE TAXI ASSOCIATION
 5) 1 x 14 (Seating)

- 4) not available New OL
- 6) PORT ELIZABETH UNCEDO SERVICE TAXI ASSOCIATION Gazette Number: GGECWD265 (12 Aug 2017) P.O. Box 145, Main street, Port Elizabeth, 6001
- 7.1.) Proposed List of Routes
- 7.1.1.) Minibus taxi-type service
- 7.1.1.1. Njoli Square (Nelson Mandela Rural) (Origin), East London (Destination) ecbrcwd445(3209UO31004U10045902)From Njoli taxi rank, Kwazakhele down Daku Rd then onto the M17 into Addo Rd onto the N2 via Ncanaha onto the R72 via Alexandria taxi rank (drop off & pick up) via Kenton-on-sea taxi rank (drop off & pick up) via Port Alfred taxi rank (drop off & pick up) proceed to North Str taxi rank, East London (drop off & pick up) and return via the same route.
- 7.1.1.2. Njoli Square (Nelson Mandela Rural) (Origin), Umtata (Destination) ecbrcwd448(3209UO3100L110045905)From Njoli taxi rank, Kwazakhele down Daku Rd then onto the M17 into Addo Rd onto the N2 via Grahamstown, Raglan Str taxi rank (drop off & pick up) via Peddie taxi rank (drop off & pick up) via King William's Town, Market Square taxi rank (drop off & pick up) via Komga via Butterworth, Grubb Str taxi rank (drop off & pick up) then via Idutywa to Eagle Str taxi rank, Umtata (drop off & pick up) and return via the same route.
- 7.1.1.3. Njoli Square (Nelson Mandela Rural) (Origin), Khayelitsha (Khayelitsha) (Destination) ecbrcwd443(3209UO4200P910045899)From Njoli taxi rank, Kwazakhele alond Daku Rd, into Struandale Rd, into Ntshekisa Rd, into Uitenhage Rd onto the N2, via Humansdorp, via Plettenberg Bay, Skosana taxi rank, (drop off & pick up) via Knysna, Nelson Str taxi rank (drop off & pick up) via George, Cradock Str taxi rank (drop off & pick up) via Mosselbay, Bill Jeffrey Dr taxi rank (drop off & pick up) via Riversdale, via Riviersonderend, via Swellendam, via Caledon, via Grabouw via Somerset West proceed to the Khayelitsha taxi rank, Cape Town (drop off & pick up) and return via the same route.
- 7.1.1.4. Port Elizabeth (Origin), Port Elizabeth (Destination) ecbrcwd435(3100NP3100NP00045884)From Ngonyama taxi rank, Motherwell into Ngonyama Rd into Maku Rd into Addo Rd onto the N2 turn left to Kempston Rd off ramp up CJ Langenhoven Rd turn left to Greenacres Shopping Complex taxi rank and return via the same Route
- 7.1.1.5. Njoli Square (Nelson Mandela Rural) (Origin), Johannesburg Other (Johannesburg South) (Destination) ecbrcwd444(3209UO12059J10045901)From Njoli taxi rank, Kwazakhele down Daku Rd then onto the M17 into Addo Rd onto the N2 Freeway, then onto the R67 via Whittlesea taxi rank (drop off & pick up) via Queenstown, turn onto the N6 via Aliwal North, via Rouxville, via Smithfield, via Reddersburg, via Bloemfontein, via Kroonstad, via Ventersburg then proceed to the Park Station taxi rank, Johannesburg (drop off & pick up) and return via Colesburg, onto the N9, via Noupoort, via Middelburg, via Cradock then onto the N10 via Cookhouse, via Paterson, onto the N2, into Addo Rd, onto M17 then into Daku Rd to Njoli taxi rank, Kwazakhele, Port Elizabeth.

- 7.1.1.6. Port Elizabeth (Origin), Port Elizabeth (Destination) ecbrcwd434(3100NP3100NP00045883)From Ngonyama taxi rank, Motherwell into Ngonyama Rd into Maku Rd into Addo Rd onto the N2 turn left to city off ramp M4 turn left to Humewood then into University Rd proceed to UPE Entrance, Summerstrand (drop off only) and return via the same route.
- 7.1.1.7. Port Elizabeth (Origin), Uitenhage (Destination) ecbrcwd429(3100NP3100L900045876)From Njoli Square taxi rank, Kwazakhele up Daku Rd, into Struandale Rd into Spondo Str into Uitenhage Rd via Despatch then join Algoa Rd turn into Drostdy Str into Constitution Rd taxi rank, Uitenhage and return via Kwamagxaki Ralo Str then Koyana Str into Njoli Rd to Njoli Square taxi rank.
- 7.1.1.8. Port Elizabeth (Origin), Port Elizabeth (Destination) ecbrcwd428(3100NP3100NP00045875)From NU2 taxi rank, Motherwell turn into Ngonyama Rd, then into Maku Rd into Addo Rd into NU2, turn left to city off ramp M4 to Sidon Str into Darling Str into Govan Mbeki Ave, turn into Cawood Str, North End and return via the same route.
- 7.1.1.9. Port Elizabeth (Origin), Port Elizabeth (Destination) ecbrcwd433(3100NP3100NP00045881)From Ngonyama taxi rank, Motherwell into Ngonyama Rd into Maku Rd into Addo Rd onto the N2 turn left to Kempston Rd off ramp up CJ Langenhoven Rd into Cape Rd into William Moffett Rd into Buffelsfontein Rd proceed till end of the Road at the Chinese Shop (Mount Pleasant) and return via the same route.
- 1) AOECWDLB1364 2) MG ROOIBAARD 8201255939080 70
- 4) not available New OL
- 6) Uitenhage and District Taxi Association PO Box 1330, Uitenhage , Uitenhage , 6230

7.1.1.) Minibus taxi-type service

3) PO BOX 95, KIRKWOOD, 6120 Uitenhage and District Taxi Association
5) 1 x 9 (Seating)
Gazette Number: GGECWD265 (12 Aug 2017)

- 7.1.1.1. Kirkwood (Origin), Kirkwood (Destination) ecbrcwd385(31009Q31009Q00045824)From taxi rank in Ghetto Str, Moses Mabida Location via Police squatter camp proceed and join Enon Rd into Sonop Str into Main Str to Main Str taxi rank, Kirkwood and return via the same route.
- 7.1.1.2. Kirkwood (Origin), Kirkwood (Destination) ecbrcwd386(31009Q31009Q00045825)From taxi rank in Main Str, Kirkwood into Main Str into Sonop Str into Kanaal Rd into Bergsig Location into Aarens Str proceed untill the end of Aarens Str and return via the same route.
- 7.1.1.3. Kirkwood (Origin), Kirkwood (Destination) ecbrcwd387(31009Q31009Q00045826)From taxi rank in Ghetto Str, Moses Mabida Location via Police squatter camp proceed and join Enon Rd proceed over bridge at the end of Tar rd into gravel rd proceed to Enon turn into New Brighton Rd at Bercheba Village and return same route but into Y-junction and turn into Sylvia Farm back to Enon into Sonop Str to taxi rank in Main Str, Kirkwood.
- 7.1.1.4. Kirkwood (Origin), Kirkwood (Destination) ecbrcwd388(31009Q31009Q00045827)From taxi rank in Main Str, Kirkwood proceed via Kirkwood via A & S Malmason Cash Store into Cross Rd into J.C. Stein Prison and return until Cross Rd over P.J. Northies bridge proced via Strus Rand Estate Land Farm via Prehlers Philleng Farm proceed via Streginald R.C. Primary School via J.N. Venter farm via John Erasmus farm proceed into Main Str to taxi rank in Main Str, Kirkwood.
- 7.1.1.5. Kirkwood (Origin), Uitenhage (Destination) ecbrcwd389(31009Q3100L910045828)From taxi rank in Ghetto Str, Moses Mabida Location via Police squatter camp proceed into Cross Rd proceed cross railway crossing line over bridge turn into road that lead to Graaff-Reinet Rd proceed to Uitenhage via Caledon Str into Market Str into Durban Str into Lower Drostdy Str into Durban str taxi rank, Uitenhage and return via the same route.
- 7.1.1.6. Kirkwood (Origin), Umtata (Destination) ecbrcwd390(31009Q3100L110045829)From taxi rank in Ghetto Str, Moses Mabida Location via Police squatter camp proceed into Cross Rd proceed cross railway crossing line over bridge turn into road that lead to Graaff-Reinet Rd proceed to Uitenhage via Caledon Str into Market Str into Durban Str into Lower Drostdy Str into Durban str taxi rank, Uitenhage (pick up & drop off) then proceed back into Durban Str into Drostdy Rd into Caledon Str to Riebeeck Hoogte into Daniel Pienaar Rd into Addo Rd into Coega Rd join the N2 via Beaufort str taxi rank, Grahamstown (pick up & drop off) via Peddie (pick up & drop off) via Walker str taxi rank, King William's Town (pick up & drop off) via Main str, Bisho (pick up & drop off) via Butterworth via Main str, Komga (pick up & drop off) via Main str, Idutywa (pick up & drop off) straight into Mandela Dr into the taxi rank at York Rd, Umtata (pick up & drop off)and return via the same route.

1) AOECWDLB1364 2) NV APRIL 6411110760082 71

4) not available New OL

6) Uitenhage and District Taxi Association PO Box 1330, Uitenhage, Uitenhage, 6230 3) PO BOX 1037, MOSES MABIDA, KIRKWOOD, 6210 Uitenhage and District Taxi Association
5) 1 x 9 (Seating)
Gazette Number: GGECWD265 (12 Aug 2017)

^{7.1.)} Proposed List of Routes

- 7.1.) Proposed List of Routes
- 7.1.1.) Minibus taxi-type service
- 7.1.1.1. Uitenhage (Origin), Umtata (Destination) ecbrcwd383(3100L93100L110045821)From Durban Str Taxi Rank, Uitenhage into Durban Str into Drostdy Rd into Caledon Str to Riebeeck Hoogte into Daniel Pienaar Rd into Addo Rd into Coega Rd join the N2 via Beaufort str taxi rank, Grahamstown (pick up & drop off) via Peddie (pick up & drop off) via Walker str taxi rank, King William's Town (pick up & drop off) via Main str, Bisho (pick up & drop off) via Butterworth via Main str, Komga (pick up & drop off) via Main str, Idutywa (pick up & drop off) straight into Mandela Dr into the taxi rank at York Rd, Umtata (pick up & drop off)and return via the same route.
- 7.1.1.2. Uitenhage (Origin), Graaff-Reinet (Destination) ecbrcwd384(3100L931006B10045822)From Durban Str Taxi Rank, Uitenhage into Durban Str into Market Str into Caledon Str into Church Str join Graaff-Reinet Rd onto the R75 via Bricks Field str, Jansenville (pick up & drop off) to Goedhals Square, Graaff-Reinet (pick up & drop off) and return via the same route.
- 7.1.1.3. Kirkwood (Origin), Kirkwood (Destination) ecbrcwd385(31009Q31009Q00045824)From taxi rank in Ghetto Str, Moses Mabida Location via Police squatter camp proceed and join Enon Rd into Sonop Str into Main Str to Main Str taxi rank, Kirkwood and return via the same route.
- 7.1.1.4. Kirkwood (Origin), Kirkwood (Destination) ecbrcwd386(31009Q31009Q00045825)From taxi rank in Main Str, Kirkwood into Main Str into Sonop Str into Kanaal Rd into Bergsig Location into Aarens Str proceed untill the end of Aarens Str and return via the same route.
- 7.1.1.5. Kirkwood (Origin), Kirkwood (Destination) ecbrcwd387(31009Q31009Q00045826)From taxi rank in Ghetto Str, Moses Mabida Location via Police squatter camp proceed and join Enon Rd proceed over bridge at the end of Tar rd into gravel rd proceed to Enon turn into New Brighton Rd at Bercheba Village and return same route but into Y-junction and turn into Sylvia Farm back to Enon into Sonop Str to taxi rank in Main Str, Kirkwood.
- 7.1.1.6. Kirkwood (Origin), Kirkwood (Destination) ecbrcwd388(31009Q31009Q00045827)From taxi rank in Main Str, Kirkwood proceed via Kirkwood via A & S Malmason Cash Store into Cross Rd into J.C. Stein Prison and return until Cross Rd over P.J. Northies bridge proced via Strus Rand Estate Land Farm via Prehlers Philleng Farm proceed via Streginald R.C. Primary School via J.N. Venter farm via John Erasmus farm proceed into Main Str to taxi rank in Main Str, Kirkwood.
- 7.1.1.7. Kirkwood (Origin), Uitenhage (Destination) ecbrcwd389(31009Q3100L910045828)From taxi rank in Ghetto Str, Moses Mabida Location via Police squatter camp proceed into Cross Rd proceed cross railway crossing line over bridge turn into road that lead to Graaff-Reinet Rd proceed to Uitenhage via Caledon Str into Market Str into Durban Str into Lower Drostdy Str into Durban str taxi rank, Uitenhage and return via the same route.

1) AOECWDLB1364 2) NS SITATU 7603020396085	3) PO BOX 95, KIRKWOOD, 6220 Uitenhage and District
72	Taxi Association
4) not available New OL	5) 1 x 15 (Seating)
6) Uitenhage and District Taxi Association PO Box 1330,	Gazette Number: GGECWD265 (12 Aug 2017)
Uitenhage, Uitenhage, 6230	

7.1.) Proposed List of Routes

- 7.1.1.1. Kirkwood (Origin), Uitenhage (Destination) ecbrcwd389(31009Q3100L910045828)From taxi rank in Ghetto Str, Moses Mabida Location via Police squatter camp proceed into Cross Rd proceed cross railway crossing line over bridge turn into road that lead to Graaff-Reinet Rd proceed to Uitenhage via Caledon Str into Market Str into Durban Str into Lower Drostdy Str into Durban str taxi rank, Uitenhage and return via the same route.
- 7.1.1.2. Kirkwood (Origin), Kirkwood (Destination) ecbrcwd387(31009Q31009Q00045826)From taxi rank in Ghetto Str, Moses Mabida Location via Police squatter camp proceed and join Enon Rd proceed over bridge at the end of Tar rd into gravel rd proceed to Enon turn into New Brighton Rd at Bercheba Village and return same route but into Y-junction and turn into Sylvia Farm back to Enon into Sonop Str to taxi rank in Main Str, Kirkwood.
- 7.1.1.3. Kirkwood (Origin), Kirkwood (Destination) ecbrcwd388(31009Q31009Q00045827)From taxi rank in Main Str, Kirkwood proceed via Kirkwood via A & S Malmason Cash Store into Cross Rd into J.C. Stein Prison and return until Cross Rd over P.J. Northies bridge proced via Strus Rand Estate Land Farm via Prehlers Philleng Farm proceed via Streginald R.C. Primary School via J.N. Venter farm via John Erasmus farm proceed into Main Str to taxi rank in Main Str, Kirkwood.
- 7.1.1.4. Kirkwood (Origin), Kirkwood (Destination) ecbrcwd385(31009Q31009Q00045824)From taxi rank in Ghetto Str, Moses Mabida Location via Police squatter camp proceed and join Enon Rd into Sonop Str into Main Str to Main Str taxi rank, Kirkwood and return via the same route.
- 7.1.1.5. Kirkwood (Origin), Kirkwood (Destination) ecbrcwd386(31009Q31009Q00045825)From taxi rank in Main Str, Kirkwood into Main Str into Sonop Str into Kanaal Rd into Bergsig Location into Aarens Str proceed untill the end of Aarens Str and

^{7.1.1.)} Minibus taxi-type service

return via the same route.

- 7.1.1.6. Uitenhage (Origin), Umtata (Destination) ecbrcwd383(3100L93100L110045821)From Durban Str Taxi Rank, Uitenhage into Durban Str into Drostdy Rd into Caledon Str to Riebeeck Hoogte into Daniel Pienaar Rd into Addo Rd into Coega Rd join the N2 via Beaufort str taxi rank, Grahamstown (pick up & drop off) via Peddie (pick up & drop off) via Walker str taxi rank, King William's Town (pick up & drop off) via Main str, Bisho (pick up & drop off) via Butterworth via Main str, Komga (pick up & drop off) via Main str, Idutywa (pick up & drop off) straight into Mandela Dr into the taxi rank at York Rd, Umtata (pick up & drop off)and return via the same route.
- 7.1.1.7. Uitenhage (Origin), Graaff-Reinet (Destination) ecbrcwd384(3100L931006B10045822)From Durban Str Taxi Rank, Uitenhage into Durban Str into Market Str into Caledon Str into Church Str join Graaff-Reinet Rd onto the R75 via Bricks Field str, Jansenville (pick up & drop off) to Goedhals Square, Graaff-Reinet (pick up & drop off) and return via the same route.

Gazette Number: GGECWD265 (12 Aug 2017)

- 1) AOECWDLB13642) Thembinkosi Khahla 7510285327087
783) 10 Masoka Str, Zwide, Port Elizabeth, 6001 PORT
ELIZABETH AND DISTRICTS TAXI ASSOCIATION4) not availableNew OL5) 1 x 12 (Seating)
- 6) PORT ELIZABETH AND DISTRICTS TAXI ASSOCIATION 801 CORNER HOUSE, MAIN STREET, PORT ELIZABETH, 6001
- 7.1.) Proposed List of Routes
- 7.1.1.) Minibus taxi-type service
- 7.1.1.1. GOVAN MBEKI (PE-Central) (Origin), UPE (Urban) (Nelson Mandela Rural) (Destination) ecbrcwd042(332AG83209UN00045342)From Griffen str taxi rank, Holland Str into Govan Mbeki Ave onto Settlers freeway into Humewood Dr into 2nd Ave into College Campus, into 3rd Ave into Erasmus dr into Admirelity Dr into University Drive and turn at UPE Entrance and return via the same route.
- 7.1.1.2. MKWENKWE (KwaDwesi) (Origin), Griffin Street Taxi Rank (Port Elizabeth) (Destination) ecbrcwd046(332EVB320AG900045349)From Mkwenkwe str taxi rank, Kwadwesi along Mkwenkwe str cross Uitenhage rd into Ralo str into Bethelsdorp rd into Uitenhage rd into Commercial rd into Govan Mbeki Ave into Griffen str taxi rank and return via the same route.
- 7.1.1.3. NJOLI (Kwazakhele) (Origin), Engcobo (Destination) ecbrcwd058(332GEE31005D10045362)From Singlemen's Quarters taxi rank, Njoli rd, Kwazakhele into Ntshekisa Str into Ferguson Rd into old Grahamstown Rdn into Baxter Rd into Burman Rd onto N2 via Nanaga via Grahamstown, via Fort Beaufort via Seymour via Whittlesea via Queenstown via Cofimvaba to Engcobo High str taxi rank (pick up & drop off) and return via the same route.
- 7.1.1.4. NGONYAMA (Motherwell) (Origin), Uitenhage (Destination) ecbrcwd059(332KSP3100L900045363)From Ngxungxu taxi rank, NU1, Ngonyama str, Motherwell along Ngoyama str into Maku rd into Addo rd onto M20 onto M6 Despatch rd into Durban rd taxi rank, Uitenhage (pick up & drop off) and return via the same route.
- 7.1.1.5. Griffin Street Taxi Rank (Port Elizabeth) (Origin), Humansdorp (Destination) ecbrcwd062(320AG931008810045366)From Griffin Str taxi rank Holland Str into Govan Mbeki Ave onto Settlers Freeway, onto N2 via R330 to Hankey Main Rd taxi rank (pick up & drop off) proceed R330 to Meerblock taxi rank, Jeffreys Bay (pick up & drop off) back onto R330 onto R102 to Humansdorp taxi rank (pick up & drop off) and return via R102 onto N2 to Griffen Str taxi rank, Port Elizabeth.
- 7.1.1.6. Njoli Square (Nelson Mandela Rural) (Origin), Griffin Street Taxi Rank (Port Elizabeth) (Destination) ecbrcwd021(3209UO320AG900045298)From Njoli Square, Kwazakhele along Njoli Rd into Ntshekisa Str into Commercial Rd, Govan Mbeki Ave to Griffen Str Taxi Rank and return via Holland Str into Govan Mbeki Ave onto Settlers Freeway into Burman Road into Old Grahamstown Rd into Ferguson via Mendi Rd into Ngesi str into Ntshekisa Rd into Njoli Road to Njoli Square,Kwazakhele.
- 7.1.1.7. Njoli Square (Nelson Mandela Rural) (Origin), Korsten (Nelson Mandela Rural) (Destination) ecbrcwd022(3209UO3200CY00045299)From Njoli Square, Kwazakhele along Njoli Rd into Ntshekisa Str into Chase Str into Keeton Str into Lindsay Rd into Standford Rd into Durban Rd taxi rank, Korsten and return via the same route.
- 7.1.1.8. Veeplaas (Nelson Mandela Rural) (Origin), Griffin Street Taxi Rank (Port Elizabeth) (Destination) ecbrcwd030(32007X320AG900045308)From Crown taxi rank, Koyana Str, Veeplaas along Koyana Str into Njoli Rd into Ntshekisa str into Commercial Rd into Govan Mbeki Ave into Griffen Str taxi rank And return via the same route or via Settlers freeway into Commercial Rd into Uitenhage Rd into Spondo Str into Soweto Square into Mbane str into Koyana Str to Crown taxi rank, Koyana Str.

5) 1 x 15 (Seating)

3) 97 Kruisman Street, Zwide, Port Elizabeth, 6200 PORT

ELIZABETH AND DISTRICTS TAXI ASSOCIATION

Gazette Number: GGECWD265 (12 Aug 2017)

- 1) AOECWDLB1364 2) Hlalisile Duruwe 5610245748083 93
- 4) not available New OL
- 6) PORT ELIZABETH AND DISTRICTS TAXI ASSOCIATION 801 CORNER HOUSE, MAIN STREET, PORT ELIZABETH, 6001
- 7.1.) Proposed List of Routes
- 7.1.1.) Minibus taxi-type service
- 7.1.1.1. NU6 Motherwell (Nelson Mandela Rural) (Origin), Griffin Street Taxi Rank (Port Elizabeth) (Destination) ecbrcwd038(3209UR320AG900045315)From NU6 taxi rank, Weza Str, Motherwell into Nzunga Str onto M17 into old Grahamstown Rd through Swartkops, onto N2 freeway through to Griffen Str taxi rank and return via M17 into Nzunga Str into Weza Str into Nyara str into Kaulela Str into Tyityaba Str into Nkcembe Str to Xhama str taxi rank, N12, Motherwell.
- 7.1.1.2. KwaNoxolo (Nelson Mandela Rural) (Origin), Griffin Street Taxi Rank (Port Elizabeth) (Destination) ecbrcwd032(320079320AG900045309)From KwaNoxolo Township taxi rank into old Uitenhage Rd through Kleinskool, Main Rd, Missionvale into Uitenhage Rd into Commercial Rd, into Govan Mbeki Ave into Griffen Str taxi rank and return via Holland str onto Settlers Freeway into Commercial Rd into Uitenhage Rd, Main Rd, Missionvale, Kleinskool to KwaNoxolo taxi rank.
- 7.1.1.3. Veeplaas (Nelson Mandela Rural) (Origin), DURBAN (Korsten) (Destination) ecbrcwd029(32007X332AQQ00045307)From Crown taxi rank, Koyana Str, Veeplaas along Koyana Str into Spondo Str into Uitenhage Rd into Chase Str into Keeton Str into Lindsay Rd into Standford Rd into Durban Rd taxi rank, Korsten and return via the same route.
- 7.1.1.4. Veeplaas (Nelson Mandela Rural) (Origin), Griffin Street Taxi Rank (Port Elizabeth) (Destination) ecbrcwd030(32007X320AG900045308)From Crown taxi rank, Koyana Str, Veeplaas along Koyana Str into Njoli Rd into Ntshekisa str into Commercial Rd into Govan Mbeki Ave into Griffen Str taxi rank And return via the same route or via Settlers freeway into Commercial Rd into Uitenhage Rd into Spondo Str into Soweto Square into Mbane str into Koyana Str to Crown taxi rank, Koyana Str.
- 7.1.1.5. Njoli Square (Nelson Mandela Rural) (Origin), Griffin Street Taxi Rank (Port Elizabeth) (Destination) ecbrcwd021(3209UO320AG900045298)From Njoli Square, Kwazakhele along Njoli Rd into Ntshekisa Str into Commercial Rd. Govan Mbeki Ave to Griffen Str Taxi Rank and return via Holland Str into Govan Mbeki Ave onto Settlers Freeway into Burman Road into Old Grahamstown Rd into Ferguson via Mendi Rd into Ngesi str into Ntshekisa Rd into Njoli Road to Njoli Square Kwazakhele.
- 7.1.1.6. Griffin Street Taxi Rank (Port Elizabeth) (Origin), Humansdorp (Destination) ecbrcwd062(320AG931008810045366)From Griffin Str taxi rank Holland Str into Govan Mbeki Ave onto Settlers Freeway, onto N2 via R330 to Hankey Main Rd taxi rank (pick up & drop off) proceed R330 to Meerblock taxi rank, Jeffreys Bay (pick up & drop off) back onto R330 onto R102 to Humansdorp taxi rank (pick up & drop off) and return via R102 onto N2 to Griffen Str taxi rank, Port Elizabeth.
- 7.1.1.7. NJOLI (Kwazakhele) (Origin), Siwalala Taxi Rank (Destination) ecbrcwd057(332GEE30014I10045360)From Singlemen's Quarters taxi rank, Njoli Rd, Kwazakhele into Ntshekisa Str into Ferguson Rd into old Grahamstown rd onto N2 via Nanaga via Grahamstown via Peddie via King William's Town via Komga via Butterworth (drop off) via Idutywa (drop off), via Umtata Main rank, York rd (pick up & drop off) and return via the same route.
- 7.1.1.8. NJOLI (Kwazakhele) (Origin), Engcobo (Destination) ecbrcwd058(332GEE31005D10045362)From Singlemen's Quarters taxi rank, Njoli rd, Kwazakhele into Ntshekisa Str into Ferguson Rd into old Grahamstown Rdn into Baxter Rd into Burman Rd onto N2 via Nanaga via Grahamstown, via Fort Beaufort via Seymour via Whittlesea via Queenstown via Cofimvaba to Engcobo High str taxi rank (pick up & drop off) and return via the same route.

1) AOECWDLB1364	2)	GOODMAN NGQALISILE MARANJANA	3)	139 NDLOVENI	STREET, WALMER LOCATION,
	94		6901135593088		PORT ELIZABET	ГН, 6070
4) not available	Ne	ew OL	5)	1 x 15 (Seating)	
6)			Ga	azette Number:	GGECWD265 (12 Aug 2017)

6)

7.1.) Proposed List of Routes

7.1.1.) Charter service

7.1.1.1. Nelson Mandela Metropolitan area (Origin), Nelson Mandela Metropolitan area (Destination) -ECBRCWDCHART001(3100P03100P000128167)FROM POINTS SITUATED WITHIN THE NELSON MANDELA METROPOLITAN AREA OF PORT ELIZABETH TO POINTS SITUATED WITHIN THE REPUBLIC OF SOUTH AFRICA AND RETURN.

- 1) AOECWDLB1364 2) R.G. WINDVOGEL 6205135179082 98
- 4) not available New OL
- 6) Algoa Taxi Association PO Box 82, Cleary Estate, Port Elizabeth, 6059
- 7.1.) Proposed List of Routes
- 7.1.1.) Minibus taxi-type service

- 3) 5 VON BUCHENRODER ROAD, CLEARY ESTATE, PORT ELIZABETH, 6059 Algoa Taxi Association
 5) 1 x 15 (Seating)
 Gazette Number: GGECWD265 (12 Aug 2017)
- 7.1.1.1. Cleary Park (Nelson Mandela Rural) (Origin), Booysens Park (Nelson Mandela Rural) (Destination) ecbrcwd011(3209PK32007600045286)(a) From Cleary Park taxi rank into Norman Middleton into Standford rd into Booysens Park dr until the 4th stop. Turn into William Slammert dr proceed to Ext 3 & 4 and return via the same route to Booysens Park dr then into Coriander str into Sapphire Cresc into Coral rd to the corner of Coral & Booysens Park dr and turn to new area Ext 3 & 4 and return along the same route.

(b) From Cleary Park taxi rank into Norman Middleton into Standford Rd into Booysens Park drive until Booysens Park Shopping Centre taxi rank and return via the same route

- 7.1.1.2. Cleary Park (Nelson Mandela Rural) (Origin), EXT 31 (Port Elizabeth) (Destination) ecbrcwd012(3209PK320AG800045287)From Cleary Park taxi rank into Norman Middleton into Rensburg str into Soudien rd into Ackeer into Lawrence Erasmus dr into Rensbug str into Barberry around into Strelitzia into Barberry into Pinchusion into Rensburg str into Butterlilly then into Barberry into Rensburg str into Lawrence Erasmus into Ackeer into Soudien rd into Rensburg str into Norman Middleton back into Cleary Park taxi rank.
- 7.1.1.3. Cleary Park (Nelson Mandela Rural) (Origin), Bloemendal (Nelson Mandela Rural) (Destination) ecbrcwd013(3209PK32007P00045288)a) From Cleary Park taxi rank into Norman Middleton over Standford into Rensburg str into Soudien rd through William Slammert over Lawrence Erasmus dr into Kroonenberg str into Kayser str into William Slammert dr then into Lingelelie into Mputho str to Jacksonville and return via the same route.

b) From Cleary Park taxi rank into Norman Middleton into Standford rd into Lawrence Erasmus dr into William Slammert and across until in Timothy Valley and return via the same route.

7.1.1.4. Cleary Park (Nelson Mandela Rural) (Origin), STRAND(S/B) (PE-Central) (Destination) -

ecbrcwd008(3209PK332F7Y00045282)a) From Cleary Park taxi rank into University rd into Standford rd into Gail rd into Kobus rd into Beetlestone rd into Standford rd into Ablett str into Highfield rd into Cottrell str into Standford rd across into Harrower rd into Fettes rd left at Traffic circle to Hennens and into Govan Mbeki ave proceed until Russell rd and then into Strand str until rank and return via the same route.

b) From Cleary Park taxi rank into University rd into Standford rd proceed until Bridge turn left on N2 and proceed to town into Strand str until taxi rank and return via Govan Mbeki into Harrower rd across into Standford rd proceed into University rd into Cleary Park taxi rank.

7.1.1.5. Cleary Park (Nelson Mandela Rural) (Origin), Greenacres (Nelson Mandela Rural) (Destination) ecbrcwd014(3209PK3209PF00045289)From Cleary Park taxi rank into Standford rd into Kempston rd into Langenhoven dr into

Ring rd into taxi rank at Checkers at Greenacres and return via the same route.

1) AOECWDLB1365 2) RM Masoka 510908545 31	55081 3) 62 Msengana Street, Zwide Township, Port Elizabeth, 6201 Western Suburbs Taxi Association
4) not available New OL	5) 1 x 15 (Seating)
 Western Suburbs Taxi Association Highfield I Kempstone Motors, Port Elizabeth , Port Elizab 	

7.1.) Proposed List of Routes

7.1.1.) Minibus taxi-type service

- 7.1.1.1. COTTERELL (Korsten) (Origin), THORNHILL (Mount Croix) (Destination) ecbrcwd006(332I7O3329YE00045275)From taxi rank on the corner of Cottrell Str and Highfield Rd, Korsten into Cottrell Str into Durban Rd into Kempston Rd into Burt Dr into Disa Ave onto Freeway (N2) into Old Cape Rd, (or from taxi rank into Highfield Rd into Ablett Str into Standford Rd onto N2 Freeway into Old Cape Rd no pick up) via Linton Grange, Kabega Park, Rowallan Park to Kuyga taxi rank, Greenbushes proceed to St. Albans, to Witteklip(Woodridge School) proceed to Thornhill station (pick up & drop off) and return via the same route.
- 7.1.1.2. Greenbushes (Nelson Mandela Rural) (Origin), Korsten (Nelson Mandela Rural) (Destination) ecbrcwd001(3209U33200CY00045270)From Kuyga taxi rank, Greenbushes into Old Cape Rd onto Freeway (N2), into Disa Ave into Burt Dr into Kempston Rd into Durban Rd, into Cottrell Str into taxi rank on the corner of Cottrell Str and

Highfield Rd, Korsten and return via the same route.

7.1.1.3. Korsten (Nelson Mandela Rural) (Origin), Korsten (Nelson Mandela Rural) (Destination) -

ecbrcwd002(3200CY3200CY00045271) From taxi rank on the corner of Cottrell Str and Highfield Rd, Korsten into Cottrell Str into Durban Rd into Kempston Rd into Burt Dr into Disa Ave into Warbler Str (or from taxi rank into Highfield Rd into Ablett Str into Standford Rd onto N2 in Warbler Str - no pick up) to Westering area and return via Boshoff Str onto the Freeway (N2) into Disa Ave into Burt Drive into Kempston Rd into Durban Rd into Cottrell Str into the taxi rank on the corner of Cottrell Str and Highfield Road, Korsten.

7.1.1.4. COTTERELL (Korsten) (Origin). Draaifontein (Nelson Mandela Rural) (Destination) -

ecbrcwd003(332I363209U800045272)From taxi rank on the corner of Cottrell Str and Highfield Rd, Korsten into Cottrell Str into Durban Rd into Kempston Rd into Burt Dr into Disa Ave onto Freeway (N2), (or from taxi rank into Highfield Rd into Ablett Str into Standford Rd onto N2 Freeway - no pick up) left at turn-off to Kragga Kamma Rd, via Sunridge Park, Lorraine, Theescombe, Richmond, Lakeside, Colleen Glen to Seaview and Draaifontein area and return via the same route

or

Return via Colleen Glen, Lakeside, Richmond, Theescombe, Lorraine, Sunridge Park into Kragga Kamma Rd onto Old Cape Road via Newton Park, Greenacres, down Langenhoven Dr into Kempston Rd into Durban Rd into Cottrell Str into taxi rank on the corner of Cottrell Str and Highfield Rd, Korsten.

7.1.1.5. COTTERELL (Korsten) (Origin), Kabega Park (Nelson Mandela Rural) (Destination) -

ecbrcwd004(332I7O3200E000045273)From taxi rank on the corner of Cottrell Str and Highfield Rd, Korsten into Cottrell Str into Durban Rd into Kempston Rd into Burt Dr into Disa Ave onto Freeway (N2), (or from taxi rank into Highfield Rd into Ablett Str into Standford Rd onto N2 Freeway - no pick up) into second turn-off into Samantha Rd into Frikkie Kotze Dr into Walker Dr (Sherwood area) into Devon Rd into Caledon Str into Headingley Rd into Penridge Rd into Delt Str into Avondale Rd, Kabega Park into Northumberland Ave into Old Cape Rd onto Freeway (N2) into Disa Ave into Burt Drive into Kempston Rd into Durban Rd into Cottrell Str into taxi rank on the corner of Cottrell Str and Highfield Road, Korsten.

7.1.1.6. COTTERELL (Korsten) (Origin), Lorraine (Nelson Mandela Rural) (Destination) -

ecbrcwd005(332I7O3200E100045274)From taxi rank on the corner of Cottrell Str and Highfield Rd into Cottrell Str into Durban Rd into Kempston Rd into Burt Dr into Disa Ave onto Freeway (N2), (or from taxi rank into Highfield Rd into Ablett Str into Standford Rd onto N2 Freeway – no pick up), left turn-off to Kragga Kamma turn at robot in Čircular dr into Van Eck Str into Luneville Rd into Kragga Kamma Rd onto Freeway (N2), into Disa Ave into Burt Dr into Kempston Rd into Durban Rd to taxi rank at the corner of Cottrell Str and Highfield rd, Korsten or

Return from Luneville Rd into Van Eck Str into Pine Ave into William Moffett Expressway to Old Cape Rd into Langenhoven Dr into Kempston Rd into Gately Rd into Cottrell Str into taxi rank at the corner of Cottrell Str and Highfield Rd, Korsten.

1) AOECWDLB1365 2) M R APIE 6810115985083 54

3) 10903 SKEFILE STREET, KWAZAKHELE, PORT ELIZABETH, 6205 PORT ELIZABETH UNCEDO SERVICE TAXI ASSOCIATION

4) not available New OI

5) 1 x 14 (Seating) 6) PORT ELIZABETH UNCEDO SERVICE TAXI ASSOCIATION Gazette Number: GGECWD265 (12 Aug 2017)

- P.O. Box 145, Main street, Port Elizabeth, 6001
- 7.1.) Proposed List of Routes
- 7.1.1.) Minibus taxi-type service
- 7.1.1.1. Njoli Square (Nelson Mandela Rural) (Origin), Khayelitsha (Khayelitsha) (Destination) -
- ecbrcwd443(3209UO4200P910045899)From Njoli taxi rank, Kwazakhele alond Daku Rd, into Struandale Rd, into Ntshekisa Rd. into Uitenhage Rd onto the N2. via Humansdorp, via Plettenberg Bay, Skosana taxi rank, (drop off & pick up) via Knysna, Nelson Str taxi rank (drop off & pick up) via George, Cradock Str taxi rank (drop off & pick up) via Mosselbay, Bill Jeffrey Dr taxi rank (drop off & pick up) via Riversdale, via Riviersonderend, via Swellendam, via Caledon, via Grabouw via Somerset West proceed to the Khayelitsha taxi rank, Cape Town (drop off & pick up) and return via the same route.
- 7.1.1.2. Njoli Square (Nelson Mandela Rural) (Origin), Johannesburg Other (Johannesburg South) (Destination) ecbrcwd444(3209UO12059J10045901)From Njoli taxi rank, Kwazakhele down Daku Rd then onto the M17 into Addo Rd onto the N2 Freeway, then onto the R67 via Whittlesea taxi rank (drop off & pick up) via Queenstown, turn onto the N6 via Aliwal North, via Rouxville, via Smithfield, via Reddersburg, via Bloemfontein, via Kroonstad, via Ventersburg then proceed to the Park Station taxi rank, Johannesburg (drop off & pick up) and return via Colesburg, onto the N9, via Noupoort, via Middelburg, via Cradock then onto the N10 via Cookhouse, via Paterson, onto the N2, into Addo Rd, onto M17 then into Daku Rd to Njoli taxi rank, Kwazakhele, Port Elizabeth.
- 7.1.1.3. Njoli Square (Nelson Mandela Rural) (Origin), East London (Destination) ecbrcwd445(3209UO31004U10045902)From Nioli taxi rank. Kwazakhele down Daku Rd then onto the M17 into Addo Rd onto the N2 via Ncanaha onto the R72 via Alexandria taxi rank (drop off & pick up) via Kenton-on-sea taxi rank (drop off & pick up) via Port Alfred taxi rank (drop off

& pick up) proceed to North Str taxi rank, East London (drop off & pick up) and return via the same route.

- 7.1.1.4. Njoli Square (Nelson Mandela Rural) (Origin), Umtata (Destination) ecbrcwd448(3209UO3100L110045905)From Njoli taxi rank, Kwazakhele down Daku Rd then onto the M17 into Addo Rd onto the N2 via Grahamstown, Raglan Str taxi rank (drop off & pick up) via Peddie taxi rank (drop off & pick up) via King William's Town, Market Square taxi rank (drop off & pick up) via Komga via Butterworth, Grubb Str taxi rank (drop off & pick up) then via Idutywa to Eagle Str taxi rank, Umtata (drop off & pick up) and return via the same route.
- 7.1.1.5. Port Elizabeth (Origin), Uitenhage (Destination) ecbrcwd429(3100NP3100L900045876)From Njoli Square taxi rank, Kwazakhele up Daku Rd, into Struandale Rd into Spondo Str into Uitenhage Rd via Despatch then join Algoa Rd turn into Drostdy Str into Constitution Rd taxi rank, Uitenhage and return via Kwamagxaki Ralo Str then Koyana Str into Njoli Rd to Njoli Square taxi rank.
- 7.1.1.6. Port Elizabeth (Origin), Port Elizabeth (Destination) ecbrcwd433(3100NP3100NP00045881)From Ngonyama taxi rank, Motherwell into Ngonyama Rd into Maku Rd into Addo Rd onto the N2 turn left to Kempston Rd off ramp up CJ Langenhoven Rd into Cape Rd into William Moffett Rd into Buffelsfontein Rd proceed till end of the Road at the Chinese Shop (Mount Pleasant) and return via the same route.
- 7.1.1.7. Port Elizabeth (Origin), Port Elizabeth (Destination) ecbrcwd434(3100NP3100NP00045883)From Ngonyama taxi rank, Motherwell into Ngonyama Rd into Maku Rd into Addo Rd onto the N2 turn left to city off ramp M4 turn left to Humewood then into University Rd proceed to UPE Entrance, Summerstrand (drop off only) and return via the same route.
- 7.1.1.8. Port Elizabeth (Origin), Port Elizabeth (Destination) ecbrcwd435(3100NP3100NP00045884)From Ngonyama taxi rank, Motherwell into Ngonyama Rd into Maku Rd into Addo Rd onto the N2 turn left to Kempston Rd off ramp up CJ Langenhoven Rd turn left to Greenacres Shopping Complex taxi rank and return via the same Route
- 7.1.1.9. Port Elizabeth (Origin), Port Elizabeth (Destination) ecbrcwd428(3100NP3100NP00045875)From NU2 taxi rank, Motherwell turn into Ngonyama Rd, then into Maku Rd into Addo Rd into NU2, turn left to city off ramp M4 to Sidon Str into Darling Str into Govan Mbeki Ave, turn into Cawood Str, North End and return via the same route.
- 1) AOECWDLB1365
 2) M PAUL 7303285180080
 3) 30 ARMSTRONG STREET, MALABAR, PORT ELIZABETH, 6001

 4) not available
 New OL
 5) 1 x 14 (Seating)

 6)
 Gazette Number:
 GGECWD265 (12 Aug 2017)

 7.1.) Proposed List of Routes
 7.1.1.) Charter service

 7.1.1. Nelson Mandela Metropolitan area (Origin), Nelson Mandela Metropolitan area (Destination) ECBRCWDCHART001(3100P03100P000128167)FROM POINTS SITUATED WITHIN THE NELSON MANDELA METROPOLITAN AREA OF PORT ELIZABETH TO POINTS SITUATED WITHIN THE REPUBLIC OF SOUTH AFRICA AND RETURN.

1) AOECWDLB1365 2) MZONANA ALFRED NOBHUDLELA 57 6608155769080	3) 108 NKOYI STREET, KWAZAKHELE, PORT ELIZABETH, 6205 PORT ELIZABETH AND DISTRICTS TAXI ASSOCIATION
4) not available New OL	5) 1 x 15 (Seating)
6) PORT ELIZABETH AND DISTRICTS TAXI ASSOCIATION 801 CORNER HOUSE, MAIN STREET, PORT ELIZABETH, 6001	Gazette Number: GGECWD265 (12 Aug 2017)

- 7.1.) Proposed List of Routes
- 7.1.1.) Minibus taxi-type service
- 7.1.1.1. XHAMA (Motherwell) (Origin), Griffin Street Taxi Rank (Port Elizabeth) (Destination) ecbrcwd040(3328W2320AG900045340)From Xhama Str taxi rank, NU12, Motherwell into Nkcembe str into Ngedle str into Addo rd onto N2 Freeway (Settlers) via Russell rd to Griffen str taxi rank and return via the same route.
- 7.1.1.2. GOVAN MBEKI (PE-Central) (Origin), UPE (Urban) (Nelson Mandela Rural) (Destination) ecbrcwd042(332AG83209UN00045342)From Griffen str taxi rank, Holland Str into Govan Mbeki Ave onto Settlers freeway into Humewood Dr into 2nd Ave into College Campus, into 3rd Ave into Erasmus dr into Admirelity Dr into University Drive and turn at UPE Entrance and return via the same route.
- 7.1.1.3. Griffin Street Taxi Rank (Port Elizabeth) (Origin), Mount Pleasant B(Urban) (Nelson Mandela Rural) (Destination) ecbrcwd044(320AG93209US00045347)From Griffen Str taxi rank, Holland Str into Govan Mbeki Ave onto Settlers freeway into Walmer Boulevard into 5th Ave into Villiers Rd into 6th Ave into Main Road (Walmer) into William Moffat Str

into Harold Str (Charlo) into Walter Rd into Buffelsfontein Rd (Mount Pleasant) into Athlone Str into Cyrill Str taxi rank and return via High Str same route or Buffelsfontein, Walmer Boulevard, onto Settlers freeway, Strand Str to Griffen Str taxi rank.

- 7.1.1.4. Griffin Street Taxi Rank (Port Elizabeth) (Origin), Walmer (Nelson Mandela Rural) (Destination) ecbrcwd045(320AG93200CH00045348)From Griffen Str taxi rank, Holland Str into Govan Mbeki Ave into Russell Rd via Cape Rd into Target Kloof Str into River Rd into 8th Ave into Main Road (Walmer) into 9th Ave cross Heugh Rd into Fountain Str to Fountain Str taxi rank and return via the same route, or via Heugh Rd into 6th Ave into Target Kloof, into Cape Rd, Russell Rd to Griffen Str taxi rank.
- 7.1.1.5. MKWENKWE (KwaDwesi) (Origin), Griffin Street Taxi Rank (Port Elizabeth) (Destination) ecbrcwd046(332EVB320AG900045349)From Mkwenkwe str taxi rank, Kwadwesi along Mkwenkwe str cross Uitenhage rd into Ralo str into Bethelsdorp rd into Uitenhage rd into Commercial rd into Govan Mbeki Ave into Griffen str taxi rank and return via the same route.
- 7.1.1.6. Griffin Street Taxi Rank (Port Elizabeth) (Origin), East London (Destination) ecbrcwd055(320AG931004U10045358)From Griffen Str taxi rank Holland Str into Govan Mbeki Avenue onto Settlers Freeway, N2 north via Colchester, via Grahamstown, via Beaufort Street taxi rank (drop off) via Peddie taxi rank (drop off) to Cathcart Str taxi rank, King William's Town (pick up & drop off) proceed onto N2 to Mdantsane, Qumza High Way taxi rank, East London (pick up & drop off) and return via the same route.
- 7.1.1.7. NJOLI (Kwazakhele) (Origin), Durban Metro (Destination) ecbrcwd056(332GEE21004R10045359)From Singlemen's Quarters taxi rank, Njoli Rd, Kwazakhele into Ntshekisa Str into Ferguson Rd into old Grahamstown rd onto N2 via Nanaga via Grahamstown via Peddie via King William's Town via Komga via Butterworth (drop off) via Idutywa (drop off), via Umtata Main rank, York rd (drop off & pick up) via Qumbu (drop off) via Mount Frere via Mount Ayliff via Kokstad via Hardin via Port Shepstone via Empangeni to Beria Str taxi rank, Durban (pick up & drop off) and return via the same route.
- 7.1.1.8. Griffin Street Taxi Rank (Port Elizabeth) (Origin), Humansdorp (Destination) ecbrcwd062(320AG931008810045366)From Griffin Str taxi rank Holland Str into Govan Mbeki Ave onto Settlers Freeway, onto N2 via R330 to Hankey Main Rd taxi rank (pick up & drop off) proceed R330 to Meerblock taxi rank, Jeffreys Bay (pick up & drop off) back onto R330 onto R102 to Humansdorp taxi rank (pick up & drop off) and return via R102 onto N2 to Griffen Str taxi rank, Port Elizabeth.

1) AOECWDLB1365 2) Xolela Nigel Sitole 6204046189082 67	 33 BHUDA STREET, KWANOBUHLE, Uitenhage, 6242 Uitenhage and District Taxi Association
4) not available New OL	5) 1 x 15 (Seating)
 6) Uitenhage and District Taxi Association PO Box 1330, Uitenhage, Uitenhage, 6230 	Gazette Number: GGECWD265 (12 Aug 2017)

7.1.) Proposed List of Routes

7.1.1.) Minibus taxi-type service

- 7.1.1.1. Uitenhage (Origin), Umtata (Destination) ecbrcwd383(3100L93100L110045821)From Durban Str Taxi Rank, Uitenhage into Durban Str into Drostdy Rd into Caledon Str to Riebeeck Hoogte into Daniel Pienaar Rd into Addo Rd into Coega Rd join the N2 via Beaufort str taxi rank, Grahamstown (pick up & drop off) via Peddie (pick up & drop off) via Walker str taxi rank, King William's Town (pick up & drop off) via Main str, Bisho (pick up & drop off) via Butterworth via Main str, Komga (pick up & drop off) via Main str, Idutywa (pick up & drop off) straight into Mandela Dr into the taxi rank at York Rd, Umtata (pick up & drop off)and return via the same route.
- 7.1.1.2. Uitenhage (Origin), Graaff-Reinet (Destination) ecbrcwd384(3100L931006B10045822)From Durban Str Taxi Rank, Uitenhage into Durban Str into Market Str into Caledon Str into Church Str join Graaff-Reinet Rd onto the R75 via Bricks Field str, Jansenville (pick up & drop off) to Goedhals Square, Graaff-Reinet (pick up & drop off) and return via the same route.
- 7.1.1.3. Uitenhage (Origin), Uitenhage (Destination) ecbrcwd375(3100L93100L900045813)a) From Durban Str Taxi Rank into Durban Str into Magennis Str into MelBrookes Ave cross the bridge into Matanzima Rd into Ponana Tini Rd into Zinto Str cross Pityana Str into Mondile Rd, join Ponana Tini Rd again and return via the same route.

b) From Durban Str Taxi Rank into Durban Str into Magennis Str into MelBrookes Ave cross the bridge into Matanzima Rd into Ponana Tini Rd into Mondile rd into Pilani Ntsiko Rd into Ngeyakhe Str into 1st Ave into Pilani Ntsiko Rd into Lawrence Vinqi Rd into Ponana Tini Rd and return via the same route.

c) From Durban Str Taxi Rank into Durban Str into Magennis Str into MelBrookes Ave cross the bridge into Matanzima Rd into Ponana Tini Rd into Mbengo Rd into Pilani Ntsiko Rd into Lawrence Vinqi into Ponana Tini Rd and return via the same route.

d) From Durban Str Taxi Rank into Durban Str into Magennis Str into MelBrooks Ave cross the bridge into

Matanzima Rd into Ponana Tini Rd into Mondile str into Makapa Str into Dlala Str into Ponana Tini Rd and return via the same route or

From Makapa Str into Nyanda Str into Nxarane Str cross Pityana Str into Ponana Tini Rd and return to Durban Str Taxi Rank.

- 7.1.1.4. Uitenhage (Origin), Despatch (Destination) ecbrcwd381(3100L931004700045819)From Durban Str taxi rank proceed into Algoa Rd pass Goodyear and Volkswagen factories pass the bridge and turn into Botha Rd into Main Rd, Despatch proceed across the robot into Azalia Park and turn back into Main Rd, Despatch proceed until turn into Handel Str into Berg Str into Bergsig Str proceed to Daleview pass Resevoir Hills proceed and turn into Lorrie Rd pass Kayamnandi Cemetary into Thobil Busakwe Str down to 4-way stop proceed into Fort Calata Str proceed pass Nomathamsanqa School into Nonthinga Str proceed to J Moroko Str join Busakwe Str into Chief Albert Luthuli Rd into Voortrekker Str into Botha Str proceed into Durban Str to Durban str taxi rank, Uitenhage.
- 7.1.1.5. Uitenhage (Origin), Kirkwood (Destination) ecbrcwd377(3100L931009Q10045815)From Durban Str Taxi Rank, Uitenhage into lower Drostdy join Caledon into Church Str then Graaff-Reinet Rd, turn onto R75 to Moses Mabida taxi rank, Kirkwood (pick up & drop off) and return via the same route. Or alternatively via Addo taxi rank.
- 7.1.1.6. Uitenhage (Origin), Njoli Square (Nelson Mandela Rural) (Destination) ecbrcwd379(3100L93209UO00045817)From Durban Str Taxi Rank, Uitenhage into Durban Str into Algoa Rd via Despatch, join R75 into Ralo then into Koyana then into Njoli Square taxi rank and return via Daku Rd, Struandale Rd, Koyana Str and join R75 back to Durban Str Taxi Rank, Uitenhage.
- 7.1.1.7. Uitenhage (Origin), Port Elizabeth (Destination) ecbrcwd378(3100L93100NP00045816)From Durban Str Taxi Rank, Uitenhage into Durban Str into Algoa Rd via Despatch join R75 then into Uitenhage Road via Kwamagxaki and Kwadwesi then into Govan Mbeki ave into Holland Str into Strand Str Taxi Rank, Port Elizabeth and return via the same route.

3) 39 NKUMANDA, KWANOBUHLE, UITENHAGE, 6242

Uitenhage and District Taxi Association

Gazette Number: GGECWD265 (12 Aug 2017)

1) AOECWDLB1365 2) M.A. Gaika 7406015850086 68

- O) Uitenhage and District Taxi Association PO Box 1330, Uitenhage , Uitenhage , 6230
- 7.1.) Proposed List of Routes
- 7.1.1.) Minibus taxi-type service
- 7.1.1.1 Withinda tax-type service
 7.1.1.1 Uitenhage (Origin), Port Elizabeth (Destination) ecbrcwd378(3100L93100NP00045816)From Durban Str Taxi Rank, Uitenhage into Durban Str into Algoa Rd via Despatch join R75 then into Uitenhage Road via Kwamagxaki and Kwadwesi then into Govan Mbeki ave into Holland Str into Strand Str Taxi Rank, Port Elizabeth and return via the same route.

5) 1 x 15 (Seating)

- 7.1.1.2. Uitenhage (Origin), Njoli Square (Nelson Mandela Rural) (Destination) ecbrcwd379(3100L93209UO00045817)From Durban Str Taxi Rank, Uitenhage into Durban Str into Algoa Rd via Despatch, join R75 into Ralo then into Koyana then into Njoli Square taxi rank and return via Daku Rd, Struandale Rd, Koyana Str and join R75 back to Durban Str Taxi Rank, Uitenhage.
- 7.1.1.3. Uitenhage (Origin), Uitenhage (Destination) ecbrcwd376(3100L93100L900045814)a) From Durban Str Taxi Rank into Durban Str into Magennis Rd into MelBrooks Rd into Matanzima Rd into Kama Str into Ngangelizwe into Ndlambe into Potao Str into Tshiwo Str into Phalo Str into Khozi into Hlungulu into Hintsa into Phalo Str into Matanzima Rd into Nkulu Str into Siwasa Str into Siwani into Tyhulu Str into Rayi Str into Relu Str joining Bucwa Str into Kwinana Str into Lindani Cresc then into Mabandla Square and return via the same route.

b) From Durban Str Taxi Rank into Durban Str into Magennis Rd into Melbrooks Rd into Matanzima Rd into Mabandla Rd into Bantom Str cross Bucwa Str then cross Nkohli Str then cross Zolile Nogcazi Str down into Bantom to the end of Tyok's ville, then into Helen Joseph into Philemon Kona into Fundam into Bucwa into Kwinana into Lindani Cresc into Mabandla Square and return via the same route.

- 7.1.1.4. Uitenhage (Origin), Kirkwood (Destination) ecbrcwd377(3100L931009Q10045815)From Durban Str Taxi Rank, Uitenhage into lower Drostdy join Caledon into Church Str then Graaff-Reinet Rd, turn onto R75 to Moses Mabida taxi rank, Kirkwood (pick up & drop off) and return via the same route. Or alternatively via Addo taxi rank.
- 7.1.1.5. Uitenhage (Origin), Uitenhage (Destination) ecbrcwd382(3100L93100L900045820)From Durban Str taxi rank into Caledon Str proceed into Market Str into Birds Str into John Str (pick up and drop off) proceed into Cuyler Str cross bridge to join Rocklands Rd (pick up and drop off) to Rocklands turn into Wide Horizon Rd and to all farms surroundings or proceed straight to Rocklands garage (pick up & drop off), proceed via Thornhill and all surroundings farms and via Fairview (pick up and drop off) proceed to St. Albans (pick up & drop off) and return via the same route.

⁴⁾ not available New OL

7.1.1.6. Uitenhage (Origin), Uitenhage (Destination) - ecbrcwd375(3100L93100L900045813)a) From Durban Str Taxi Rank into Durban Str into Magennis Str into MelBrookes Ave cross the bridge into Matanzima Rd into Ponana Tini Rd into Zinto Str cross Pityana Str into Mondile Rd, join Ponana Tini Rd again and return via the same route.

b) From Durban Str Taxi Rank into Durban Str into Magennis Str into MelBrookes Ave cross the bridge into Matanzima Rd into Ponana Tini Rd into Mondile rd into Pilani Ntsiko Rd into Ngeyakhe Str into 1st Ave into Pilani Ntsiko Rd into Lawrence Vinqi Rd into Ponana Tini Rd and return via the same route.

c) From Durban Str Taxi Rank into Durban Str into Magennis Str into MelBrookes Ave cross the bridge into Matanzima Rd into Ponana Tini Rd into Mbengo Rd into Pilani Ntsiko Rd into Lawrence Vinqi into Ponana Tini Rd and return via the same route.

d) From Durban Str Taxi Rank into Durban Str into Magennis Str into MelBrooks Ave cross the bridge into Matanzima Rd into Ponana Tini Rd into Mondile str into Makapa Str into Dala Str into Ponana Tini Rd and return via the same route or

From Makapa Str into Nyanda Str into Nxarane Str cross Pityana Str into Ponana Tini Rd and return to Durban Str Taxi Rank.

- 7.1.1.7. Uitenhage (Origin), Graaff-Reinet (Destination) ecbrcwd384(3100L931006B10045822)From Durban Str Taxi Rank, Uitenhage into Durban Str into Market Str into Caledon Str into Church Str join Graaff-Reinet Rd onto the R75 via Bricks Field str, Jansenville (pick up & drop off) to Goedhals Square, Graaff-Reinet (pick up & drop off) and return via the same route.
- 7.1.1.8. Uitenhage (Origin), Umtata (Destination) ecbrcwd383(3100L93100L110045821)From Durban Str Taxi Rank, Uitenhage into Durban Str into Drostdy Rd into Caledon Str to Riebeeck Hoogte into Daniel Pienaar Rd into Addo Rd into Coega Rd join the N2 via Beaufort str taxi rank, Grahamstown (pick up & drop off) via Peddie (pick up & drop off) via Walker str taxi rank, King William's Town (pick up & drop off) via Main str, Bisho (pick up & drop off) via Butterworth via Main str, Komga (pick up & drop off) via Main str, Idutywa (pick up & drop off) straight into Mandela Dr into the taxi rank at York Rd, Umtata (pick up & drop off)and return via the same route.
- 1) AOECWDLB1365 2) MPHUTUMI MESHACK KLAAS 69 6407245568085
- 4) not available New OL
- 6) Uitenhage and District Taxi Association PO Box 1330, Uitenhage , Uitenhage , 6230

3) 25 CELITAFA STREET, KWANOBUHLE, UITENHAGE, 6242 Uitenhage and District Taxi Association
5) 1 x 11 (Seating)
Gazette Number: GGECWD265 (12 Aug 2017)

- 7.1.) Proposed List of Routes
- 7.1.1.) Minibus taxi-type service
- 7.1.1.1. Uitenhage (Origin), Umtata (Destination) ecbrcwd383(3100L93100L110045821)From Durban Str Taxi Rank, Uitenhage into Durban Str into Drostdy Rd into Caledon Str to Riebeeck Hoogte into Daniel Pienaar Rd into Addo Rd into Coega Rd join the N2 via Beaufort str taxi rank, Grahamstown (pick up & drop off) via Peddie (pick up & drop off) via Walker str taxi rank, King William's Town (pick up & drop off) via Main str, Bisho (pick up & drop off) via Butterworth via Main str, Komga (pick up & drop off) via Main str, Idutywa (pick up & drop off) straight into Mandela Dr into the taxi rank at York Rd, Umtata (pick up & drop off)and return via the same route.
- 7.1.1.2. Uitenhage (Origin), Graaff-Reinet (Destination) ecbrcwd384(3100L931006B10045822)From Durban Str Taxi Rank, Uitenhage into Durban Str into Market Str into Caledon Str into Church Str join Graaff-Reinet Rd onto the R75 via Bricks Field str, Jansenville (pick up & drop off) to Goedhals Square, Graaff-Reinet (pick up & drop off) and return via the same route.
- 7.1.1.3. Uitenhage (Origin), Uitenhage (Destination) ecbrcwd376(3100L93100L900045814)a) From Durban Str Taxi Rank into Durban Str into Magennis Rd into MelBrooks Rd into Matanzima Rd into Kama Str into Ngangelizwe into Ndlambe into Potao Str into Tshiwo Str into Phalo Str into Khozi into Hlungulu into Hintsa into Phalo Str into Matanzima Rd into Nkulu Str into Siwasa Str into Siwani into Tyhulu Str into Rayi Str into Relu Str joining Bucwa Str into Kwinana Str into Lindani Cresc then into Mabandla Square and return via the same route.

b) From Durban Str Taxi Rank into Durban Str into Magennis Rd into Melbrooks Rd into Matanzima Rd into Mabandla Rd into Bantom Str cross Bucwa Str then cross Nkohli Str then cross Zolile Nogcazi Str down into Bantom to the end of Tyok's ville, then into Helen Joseph into Philemon Kona into Fundam into Bucwa into Kwinana into Lindani Cresc into Mabandla Square and return via the same route.

7.1.1.4. Uitenhage (Origin), Uitenhage (Destination) - ecbrcwd382(3100L93100L900045820)From Durban Str taxi rank into Caledon Str proceed into Market Str into Birds Str into John Str (pick up and drop off) proceed into Cuyler Str cross bridge to join Rocklands Rd (pick up and drop off) to Rocklands turn into Wide Horizon Rd and to all farms surroundings or proceed straight to Rocklands garage (pick up & drop off), proceed via Thornhill and all surroundings farms and via Fairview (pick up and drop off) proceed to St. Albans (pick up & drop off) and return via the same route.

- 7.1.1.5. Uitenhage (Origin), Despatch (Destination) ecbrcwd381(3100L931004700045819)From Durban Str taxi rank proceed into Algoa Rd pass Goodyear and Volkswagen factories pass the bridge and turn into Botha Rd into Main Rd, Despatch proceed across the robot into Azalia Park and turn back into Main Rd, Despatch proceed until turn into Handel Str into Berg Str into Bergsig Str proceed to Daleview pass Resevoir Hills proceed and turn into Lorrie Rd pass Kayamnandi Cemetary into Thobil Busakwe Str down to 4-way stop proceed into Fort Calata Str proceed pass Nomathamsanqa School into Nonthinga Str proceed to J Moroko Str join Busakwe Str into Chief Albert Luthuli Rd into Voortrekker Str into Botha Str proceed into Durban Str to Durban str taxi rank, Uitenhage.
- 7.1.1.6. Uitenhage (Origin), Port Elizabeth (Destination) ecbrcwd378(3100L93100NP00045816)From Durban Str Taxi Rank, Uitenhage into Durban Str into Algoa Rd via Despatch join R75 then into Uitenhage Road via Kwamagxaki and Kwadwesi then into Govan Mbeki ave into Holland Str into Strand Str Taxi Rank, Port Elizabeth and return via the same route.
- 7.1.1.7. Uitenhage (Origin), Njoli Square (Nelson Mandela Rural) (Destination) ecbrcwd379(3100L93209UO00045817)From Durban Str Taxi Rank, Uitenhage into Durban Str into Algoa Rd via Despatch, join R75 into Ralo then into Koyana then into Njoli Square taxi rank and return via Daku Rd, Struandale Rd, Koyana Str and join R75 back to Durban Str Taxi Rank, Uitenhage.
- 1) AOECWDLB1365 2) I K PLAATJIE 7205315319085 70
- 4) not available New OL
- 6) Uitenhage and District Taxi Association PO Box 1330, Uitenhage , Uitenhage , 6230
- 7.1.) Proposed List of Routes
- 7.1.1.) Minibus taxi-type service

- 3) 01 HASHE STREET, KWANOBUHLE, UITENHAGE, 6242 Uitenhage and District Taxi Association
 5) 1 x 13 (Seating)
 Gazette Number: GGECWD265 (12 Aug 2017)
- 7.1.1.1. Uitenhage (Origin), Njoli Square (Nelson Mandela Rural) (Destination) ecbrcwd379(3100L93209UO00045817)From Durban Str Taxi Rank, Uitenhage into Durban Str into Algoa Rd via Despatch, join R75 into Ralo then into Koyana then into Njoli Square taxi rank and return via Daku Rd, Struandale Rd, Koyana Str and join R75 back to Durban Str Taxi Rank, Uitenhage.
- 7.1.1.2. Uitenhage (Origin), Port Elizabeth (Destination) ecbrcwd378(3100L93100NP00045816)From Durban Str Taxi Rank, Uitenhage into Durban Str into Algoa Rd via Despatch join R75 then into Uitenhage Road via Kwamagxaki and Kwadwesi then into Govan Mbeki ave into Holland Str into Strand Str Taxi Rank, Port Elizabeth and return via the same route.
- 7.1.1.3. Uitenhage (Origin), Kirkwood (Destination) ecbrcwd377(3100L931009Q10045815)From Durban Str Taxi Rank, Uitenhage into lower Drostdy join Caledon into Church Str then Graaff-Reinet Rd, turn onto R75 to Moses Mabida taxi rank, Kirkwood (pick up & drop off) and return via the same route. Or alternatively via Addo taxi rank.
- 7.1.1.4. Uitenhage (Origin), Despatch (Destination) ecbrcwd381(3100L931004700045819)From Durban Str taxi rank proceed into Algoa Rd pass Goodyear and Volkswagen factories pass the bridge and turn into Botha Rd into Main Rd, Despatch proceed across the robot into Azalia Park and turn back into Main Rd, Despatch proceed until turn into Handel Str into Berg Str into Bergsig Str proceed to Daleview pass Resevoir Hills proceed and turn into Lorrie Rd pass Kayamnandi Cemetary into Thobil Busakwe Str down to 4-way stop proceed into Fort Calata Str proceed pass Nomathamsanqa School into Nonthinga Str proceed to J Moroko Str join Busakwe Str into Chief Albert Luthuli Rd into Voortrekker Str into Botha Str proceed into Durban Str to Durban str taxi rank, Uitenhage.
- 7.1.1.5. Uitenhage (Origin), Uitenhage (Destination) ecbrcwd382(3100L93100L900045820)From Durban Str taxi rank into Caledon Str proceed into Market Str into Birds Str into John Str (pick up and drop off) proceed into Cuyler Str cross bridge to join Rocklands Rd (pick up and drop off) to Rocklands turn into Wide Horizon Rd and to all farms surroundings or proceed straight to Rocklands garage (pick up & drop off), proceed via Thornhill and all surroundings farms and via Fairview (pick up and drop off) proceed to St. Albans (pick up & drop off) and return via the same route.
- 7.1.1.6. Uitenhage (Origin), Uitenhage (Destination) ecbrcwd376(3100L93100L900045814)a) From Durban Str Taxi Rank into Durban Str into Magennis Rd into MelBrooks Rd into Matanzima Rd into Kama Str into Ngangelizwe into Ndlambe into Potao Str into Tshiwo Str into Phalo Str into Khozi into Hlungulu into Hintsa into Phalo Str into Matanzima Rd into Nkulu Str into Siwasa Str into Siwani into Tyhulu Str into Rayi Str into Relu Str joining Bucwa Str into Kwinana Str into Lindani Cresc then into Mabandla Square and return via the same route.

b) From Durban Str Taxi Rank into Durban Str into Magennis Rd into Melbrooks Rd into Matanzima Rd into Mabandla Rd into Bantom Str cross Bucwa Str then cross Nkohli Str then cross Zolile Nogcazi Str down into Bantom to the end of Tyok's ville, then into Helen Joseph into Philemon Kona into Fundam into Bucwa into Kwinana into Lindani Cresc into Mabandla Square and return via the same route.

7.1.1.7. Uitenhage (Origin), Uitenhage (Destination) - ecbrcwd375(3100L93100L900045813)a) From Durban Str Taxi Rank into Durban Str into Magennis Str into MelBrookes Ave cross the bridge into Matanzima Rd into Ponana Tini Rd into Zinto Str cross Pityana Str into Mondile Rd, join Ponana Tini Rd again and return via the same route.

b) From Durban Str Taxi Rank into Durban Str into Magennis Str into MelBrookes Ave cross the bridge into Matanzima Rd into Ponana Tini Rd into Mondile rd into Pilani Ntsiko Rd into Ngeyakhe Str into 1st Ave into Pilani Ntsiko Rd into Lawrence Vinqi Rd into Ponana Tini Rd and return via the same route.

c) From Durban Str Taxi Rank into Durban Str into Magennis Str into MelBrookes Ave cross the bridge into Matanzima Rd into Ponana Tini Rd into Mbengo Rd into Pilani Ntsiko Rd into Lawrence Vinqi into Ponana Tini Rd and return via the same route.

d) From Durban Str Taxi Rank into Durban Str into Magennis Str into MelBrooks Ave cross the bridge into Matanzima Rd into Ponana Tini Rd into Mondile str into Makapa Str into Dlala Str into Ponana Tini Rd and return via the same route or

From Makapa Str into Nyanda Str into Nxarane Str cross Pityana Str into Ponana Tini Rd and return to Durban Str Taxi Rank.

- 7.1.1.8. Uitenhage (Origin), Graaff-Reinet (Destination) ecbrcwd384(3100L931006B10045822)From Durban Str Taxi Rank, Uitenhage into Durban Str into Market Str into Caledon Str into Church Str join Graaff-Reinet Rd onto the R75 via Bricks Field str, Jansenville (pick up & drop off) to Goedhals Square, Graaff-Reinet (pick up & drop off) and return via the same route.
- 7.1.1.9. Uitenhage (Origin), Umtata (Destination) ecbrcwd383(3100L93100L110045821)From Durban Str Taxi Rank, Uitenhage into Durban Str into Drostdy Rd into Caledon Str to Riebeeck Hoogte into Daniel Pienaar Rd into Addo Rd into Coega Rd join the N2 via Beaufort str taxi rank, Grahamstown (pick up & drop off) via Peddie (pick up & drop off) via Walker str taxi rank, King William's Town (pick up & drop off) via Main str, Bisho (pick up & drop off) via Butterworth via Main str, Komga (pick up & drop off) via Main str, Idutywa (pick up & drop off) straight into Mandela Dr into the taxi rank at York Rd, Umtata (pick up & drop off)and return via the same route.
- 1) AOECWDLB1365 2) V.E. BANGISA 6911185790088 71

- 6) Uitenhage and District Taxi Association PO Box 1330, Uitenhage , Uitenhage , 6230
- 3) 34 VUBA CRESCENT, KWANOBUHLE, UITENHAGE, 6242 Uitenhage and District Taxi Association
 5) 1 x 15 (Seating)
 Gazette Number: GGECWD265 (12 Aug 2017)

- 7.1.) Proposed List of Routes
- 7.1.1.) Minibus taxi-type service
- 7.1.1.1. Uitenhage (Origin), Graaff-Reinet (Destination) ecbrcwd384(3100L931006B10045822)From Durban Str Taxi Rank, Uitenhage into Durban Str into Market Str into Caledon Str into Church Str join Graaff-Reinet Rd onto the R75 via Bricks Field str, Jansenville (pick up & drop off) to Goedhals Square, Graaff-Reinet (pick up & drop off) and return via the same route.
- 7.1.1.2. Uitenhage (Origin), Uitenhage (Destination) ecbrcwd375(3100L93100L900045813)a) From Durban Str Taxi Rank into Durban Str into Magennis Str into MelBrookes Ave cross the bridge into Matanzima Rd into Ponana Tini Rd into Zinto Str cross Pityana Str into Mondile Rd, join Ponana Tini Rd again and return via the same route.

b) From Durban Str Taxi Rank into Durban Str into Magennis Str into MelBrookes Ave cross the bridge into Matanzima Rd into Ponana Tini Rd into Mondile rd into Pilani Ntsiko Rd into Ngeyakhe Str into 1st Ave into Pilani Ntsiko Rd into Lawrence Vingi Rd into Ponana Tini Rd and return via the same route.

c) From Durban Str Taxi Rank into Durban Str into Magennis Str into MelBrookes Ave cross the bridge into Matanzima Rd into Ponana Tini Rd into Mbengo Rd into Pilani Ntsiko Rd into Lawrence Vinqi into Ponana Tini Rd and return via the same route.

d) From Durban Str Taxi Rank into Durban Str into Magennis Str into MelBrooks Ave cross the bridge into Matanzima Rd into Ponana Tini Rd into Mondile str into Makapa Str into Dala Str into Ponana Tini Rd and return via the same route or

From Makapa Str into Nyanda Str into Nxarane Str cross Pityana Str into Ponana Tini Rd and return to Durban Str Taxi Rank.

- 7.1.1.3. Uitenhage (Origin), Uitenhage (Destination) ecbrcwd382(3100L93100L900045820)From Durban Str taxi rank into Caledon Str proceed into Market Str into Birds Str into John Str (pick up and drop off) proceed into Cuyler Str cross bridge to join Rocklands Rd (pick up and drop off) to Rocklands turn into Wide Horizon Rd and to all farms surroundings or proceed straight to Rocklands garage (pick up & drop off), proceed via Thornhill and all surroundings farms and via Fairview (pick up and drop off) proceed to St. Albans (pick up & drop off) and return via the same route.
- 7.1.1.4. Uitenhage (Origin), Despatch (Destination) ecbrcwd381(3100L931004700045819)From Durban Str taxi rank proceed

55

⁴⁾ not available New OL

into Algoa Rd pass Goodyear and Volkswagen factories pass the bridge and turn into Botha Rd into Main Rd, Despatch proceed across the robot into Azalia Park and turn back into Main Rd, Despatch proceed until turn into Handel Str into Berg Str into Bergsig Str proceed to Daleview pass Resevoir Hills prceed and turn into Lorrie Rd pass Kayamnandi Cemetary into Thobil Busakwe Str down to 4-way stop proceed into Fort Calata Str proceed pass Nomathamsanqa School into Nonthinga Str proceed to J Moroko Str join Busakwe Str into Chief Albert Luthuli Rd into Voortrekker Str into Botha Str proceed into Durban Str to Durban str taxi rank, Uitenhage.

- 7.1.1.5. Uitenhage (Origin), Umtata (Destination) ecbrcwd383(3100L93100L110045821)From Durban Str Taxi Rank, Uitenhage into Durban Str into Drostdy Rd into Caledon Str to Riebeeck Hoogte into Daniel Pienaar Rd into Addo Rd into Coega Rd join the N2 via Beaufort str taxi rank, Grahamstown (pick up & drop off) via Peddie (pick up & drop off) via Walker str taxi rank, King William's Town (pick up & drop off) via Main str, Bisho (pick up & drop off) via Butterworth via Main str, Komga (pick up & drop off) via Main str, Idutywa (pick up & drop off) straight into Mandela Dr into the taxi rank at York Rd, Umtata (pick up & drop off)and return via the same route.
- 7.1.1.6. Uitenhage (Origin), Kirkwood (Destination) ecbrcwd377(3100L931009Q10045815)From Durban Str Taxi Rank, Uitenhage into lower Drostdy join Caledon into Church Str then Graaff-Reinet Rd, turn onto R75 to Moses Mabida taxi rank, Kirkwood (pick up & drop off) and return via the same route. Or alternatively via Addo taxi rank.
- 7.1.1.7. Uitenhage (Origin), Port Elizabeth (Destination) ecbrcwd378(3100L93100NP00045816)From Durban Str Taxi Rank, Uitenhage into Durban Str into Algoa Rd via Despatch join R75 then into Uitenhage Road via Kwamagxaki and Kwadwesi then into Govan Mbeki ave into Holland Str into Strand Str Taxi Rank, Port Elizabeth and return via the same route.
- 7.1.1.8. Uitenhage (Origin), Njoli Square (Nelson Mandela Rural) (Destination) ecbrcwd379(3100L93209UO00045817)From Durban Str Taxi Rank, Uitenhage into Durban Str into Algoa Rd via Despatch, join R75 into Ralo then into Koyana then into Njoli Square taxi rank and return via Daku Rd, Struandale Rd, Koyana Str and join R75 back to Durban Str Taxi Rank, Uitenhage.
- 1) AOECWDLB1365 2) F MATANZIMA 6310155516088 72

- O) Uitenhage and District Taxi Association PO Box 1330, Uitenhage , Uitenhage , 6230
- 3) 1 CACADU STREET, KWANOBUHLE, UITENHAGE, 6242 Uitenhage and District Taxi Association
 5) 1 x 14 (Seating)
 Gazette Number: GGECWD265 (12 Aug 2017)

- 7.1.) Proposed List of Routes
- 7.1.1.) Minibus taxi-type service
- 7.1.1.1. Uitenhage (Origin), Graaff-Reinet (Destination) ecbrcwd384(3100L931006B10045822)From Durban Str Taxi Rank, Uitenhage into Durban Str into Market Str into Caledon Str into Church Str join Graaff-Reinet Rd onto the R75 via Bricks Field str, Jansenville (pick up & drop off) to Goedhals Square, Graaff-Reinet (pick up & drop off) and return via the same route.
- 7.1.1.2. Uitenhage (Origin), Njoli Square (Nelson Mandela Rural) (Destination) ecbrcwd379(3100L93209UO00045817)From Durban Str Taxi Rank, Uitenhage into Durban Str into Algoa Rd via Despatch, join R75 into Ralo then into Koyana then into Njoli Square taxi rank and return via Daku Rd, Struandale Rd, Koyana Str and join R75 back to Durban Str Taxi Rank, Uitenhage.
- 7.1.1.3. Uitenhage (Origin), Uitenhage (Destination) ecbrcwd380(3100L93100L900045818)From Durban Str Taxi rank into Durban Str into Gibon Str into Kamesh Rd then turn into 24th Ave into Maduna Rd into 20th Ave, Tambo Village, then join 24th Ave and return via the same route.
- 7.1.1.4. Uitenhage (Origin), Umtata (Destination) ecbrcwd383(3100L93100L110045821)From Durban Str Taxi Rank, Uitenhage into Durban Str into Drostdy Rd into Caledon Str to Riebeeck Hoogte into Daniel Pienaar Rd into Addo Rd into Coega Rd join the N2 via Beaufort str taxi rank, Grahamstown (pick up & drop off) via Peddie (pick up & drop off) via Walker str taxi rank, King William's Town (pick up & drop off) via Main str, Bisho (pick up & drop off) via Butterworth via Main str, Komga (pick up & drop off) via Main str, Idutywa (pick up & drop off) straight into Mandela Dr into the taxi rank at York Rd, Umtata (pick up & drop off)and return via the same route.
- 7.1.1.5. Uitenhage (Origin), Uitenhage (Destination) ecbrcwd375(3100L93100L930045813)a) From Durban Str Taxi Rank into Durban Str into Magennis Str into MelBrookes Ave cross the bridge into Matanzima Rd into Ponana Tini Rd into Zinto Str cross Pityana Str into Mondile Rd, join Ponana Tini Rd again and return via the same route.

b) From Durban Str Taxi Rank into Durban Str into Magennis Str into MelBrookes Ave cross the bridge into Matanzima Rd into Ponana Tini Rd into Mondile rd into Pilani Ntsiko Rd into Ngeyakhe Str into 1st Ave into Pilani Ntsiko Rd into Lawrence Vingi Rd into Ponana Tini Rd and return via the same route.

c) From Durban Str Taxi Rank into Durban Str into Magennis Str into MelBrookes Ave cross the bridge into Matanzima Rd into Ponana Tini Rd into Mbengo Rd into Pilani Ntsiko Rd into Lawrence Vinqi into Ponana Tini Rd and

not available New OL

return via the same route.

d) From Durban Str Taxi Rank into Durban Str into Magennis Str into MelBrooks Ave cross the bridge into Matanzima Rd into Ponana Tini Rd into Mondile str into Makapa Str into Dlala Str into Ponana Tini Rd and return via the same route or

From Makapa Str into Nyanda Str into Nxarane Str cross Pityana Str into Ponana Tini Rd and return to Durban Str Taxi Rank.

- 7.1.1.6. Uitenhage (Origin), Kirkwood (Destination) ecbrcwd377(3100L931009Q10045815)From Durban Str Taxi Rank, Uitenhage into lower Drostdy join Caledon into Church Str then Graaff-Reinet Rd, turn onto R75 to Moses Mabida taxi rank, Kirkwood (pick up & drop off) and return via the same route. Or alternatively via Addo taxi rank.
- 7.1.1.7. Uitenhage (Origin), Port Elizabeth (Destination) ecbrcwd378(3100L93100NP00045816)From Durban Str Taxi Rank, Uitenhage into Durban Str into Algoa Rd via Despatch join R75 then into Uitenhage Road via Kwamagxaki and Kwadwesi then into Govan Mbeki ave into Holland Str into Strand Str Taxi Rank, Port Elizabeth and return via the same route.
- 1) AOECWDLB1365 2) B.J Speelman 8106066554087 73
- 4) not available New OL
- 6) Uitenhage and District Taxi Association PO Box 1330, Uitenhage , Uitenhage , 6230
- 7.1.) Proposed List of Routes
- 7.1.1.) Minibus taxi-type service

 7 HLABA CRESCENT, GREENFIELD, LANGA LOCATION, UITENHAGE, 6230 Uitenhage and District Taxi Association
 1 x 14 (Seating)
 Gazette Number: GGECWD265 (12 Aug 2017)

- 7.1.1.1. Uitenhage (Origin), Uitenhage (Destination) ecbrcwd380(3100L93100L900045818)From Durban Str Taxi rank into Durban Str into Gibon Str into Kamesh Rd then turn into 24th Ave into Maduna Rd into 20th Ave, Tambo Village, then join 24th Ave and return via the same route.
- 7.1.1.2. Uitenhage (Origin), Despatch (Destination) ecbrcwd381(3100L931004700045819)From Durban Str taxi rank proceed into Algoa Rd pass Goodyear and Volkswagen factories pass the bridge and turn into Botha Rd into Main Rd, Despatch proceed across the robot into Azalia Park and turn back into Main Rd, Despatch proceed until turn into Handel Str into Berg Str into Bergsig Str proceed to Daleview pass Resevoir Hills proceed and turn into Lorrie Rd pass Kayamnandi Cemetary into Thobil Busakwe Str down to 4-way stop proceed into Fort Calata Str proceed pass Nomathamsanqa School into Nonthinga Str proceed to J Moroko Str join Busakwe Str into Chief Albert Luthuli Rd into Voortrekker Str into Botha Str proceed into Durban Str to Durban str taxi rank, Uitenhage.
- 7.1.1.3. Uitenhage (Origin), Njoli Square (Nelson Mandela Rural) (Destination) ecbrcwd379(3100L93209UO00045817)From Durban Str Taxi Rank, Uitenhage into Durban Str into Algoa Rd via Despatch, join R75 into Ralo then into Koyana then into Njoli Square taxi rank and return via Daku Rd, Struandale Rd, Koyana Str and join R75 back to Durban Str Taxi Rank, Uitenhage.
- 7.1.1.4. Uitenhage (Origin), Port Elizabeth (Destination) ecbrcwd378(3100L93100NP00045816)From Durban Str Taxi Rank, Uitenhage into Durban Str into Algoa Rd via Despatch join R75 then into Uitenhage Road via Kwamagxaki and Kwadwesi then into Govan Mbeki ave into Holland Str into Strand Str Taxi Rank, Port Elizabeth and return via the same route.
- 7.1.1.5. Uitenhage (Origin), Uitenhage (Destination) ecbrcwd382(3100L93100L900045820)From Durban Str taxi rank into Caledon Str proceed into Market Str into Birds Str into John Str (pick up and drop off) proceed into Cuyler Str cross bridge to join Rocklands Rd (pick up and drop off) to Rocklands turn into Wide Horizon Rd and to all farms surroundings or proceed straight to Rocklands garage (pick up & drop off), proceed via Thornhill and all surroundings farms and via Fairview (pick up and drop off) proceed to St. Albans (pick up & drop off) and return via the same route.
- 7.1.1.6. Uitenhage (Origin), Umtata (Destination) ecbrcwd383(3100L93100L110045821)From Durban Str Taxi Rank, Uitenhage into Durban Str into Drostdy Rd into Caledon Str to Riebeeck Hoogte into Daniel Pienaar Rd into Addo Rd into Coega Rd join the N2 via Beaufort str taxi rank, Grahamstown (pick up & drop off) via Peddie (pick up & drop off) via Walker str taxi rank, King William's Town (pick up & drop off) via Main str, Bisho (pick up & drop off) via Butterworth via Main str, Komga (pick up & drop off) via Main str, Idutywa (pick up & drop off) straight into Mandela Dr into the taxi rank at York Rd, Umtata (pick up & drop off)and return via the same route.
- 7.1.1.7. Uitenhage (Origin), Uitenhage (Destination) ecbrcwd376(3100L93100L900045814)a) From Durban Str Taxi Rank into Durban Str into Magennis Rd into MelBrooks Rd into Matanzima Rd into Kama Str into Ngangelizwe into Ndlambe into Potao Str into Tshiwo Str into Phalo Str into Khozi into Hlungulu into Hintsa into Phalo Str into Matanzima Rd into Nkulu Str into Siwasa Str into Siwani into Tyhulu Str into Rayi Str into Relu Str joining Bucwa Str into Kwinana Str into Lindani Cresc then into Mabandla Square and return via the same route.

b) From Durban Str Taxi Rank into Durban Str into Magennis Rd into Melbrooks Rd into Matanzima Rd into Mabandla Rd into Bantom Str cross Bucwa Str then cross Nkohli Str then cross Zolile Nogcazi Str down into Bantom to the end of Tyok's ville, then into Helen Joseph into Philemon Kona into Fundam into Bucwa into Kwinana into Lindani Cresc into Mabandla Square and return via the same route.

7.1.1.8. Uitenhage (Origin), Graaff-Reinet (Destination) - ecbrcwd384(3100L931006B10045822)From Durban Str Taxi Rank, Uitenhage into Durban Str into Market Str into Caledon Str into Church Str join Graaff-Reinet Rd onto the R75 via Bricks Field str, Jansenville (pick up & drop off) to Goedhals Square, Graaff-Reinet (pick up & drop off) and return via the same route.

1) AOECWDLB136	5 2) SIPHOSETHU MARTIN	IS 93091660290838) 78 PEARSON S	STREET, CENTRAL, PORT
74		ELIZABETH, 60	001
not available	New OL	5) 1 x 4 (Seating)	
6)		Gazette Number:	GGECWD265 (12 Aug 2017)

7.1.) Proposed List of Routes

7.1.1.) Metered taxi

- 7.1.1.1. Area of Operation FROM POINTS SITUATED WITHIN THE NELSON MANDELA METROPOLITAN AREA OF PORT ELIZABETH TO POINTS SITUATED WITHIN THE PROVINCE OF THE EASTERN CAPE AND RETURN. -ECBRCWDMCAB002(ECECBRCWDMCAB0128722)FROM POINTS SITUATED WITHIN THE NELSON MANDELA METROPOLITAN AREA OF PORT ELIZABETH TO POINTS SITUATED WITHIN THE PROVINCE OF THE EASTERN CAPE AND RETURN.
- 1) AOECWDLB1365 2) ESMERELDA MABELLA 7611270160083) 20 PAFFET STREET, NEW KABAH, UITENHAGE, 77 6230 UITENHAGE UNCEDO SERVICE TAXI ASSOCIATION 4) not available New OL 5) 1 x 15 (Seating)
- 6) UITENHAGE UNCEDO SERVICE TAXI ASSOCIATION PO BOX 1384, UITENHAGE, UITENHAGE, 6230

7.1.) Proposed List of Routes

- 7.1.1.) Minibus taxi-type service
- 7.1.1.1. Uitenhage (Origin), Khayelitsha (Khayelitsha) (Destination) ecbrcwd469(3100L94200P910045930)From Kwamboya taxi rank, Kwanobuhle into Mabandla Rd into Matanzima Rd into Melbrookes Ave into Magennis Str into Durban Str into Cuyler Str onto Old Cape Rd via Rocklands via JeffreysBay via Hankey via Boskor past Humansdorp (N2) via Plettenberg Bay via Knysna (N2) via Thembalethu taxi rank, George (pick up & drop off) via Mossel Bay via Riversdale via Heidelberg (N2) via Swellendam via Riviersonderend via Caledon via Grabouw (N2) via Somerset West via Strand to Site "C" taxi rank, Khayelitsha, Cape Town (drop off & pick up) and return via the same route.

Gazette Number:

GGECWD265 (12 Aug 2017)

- 7.1.1.2. Uitenhage (Origin), Graaff-Reinet (Destination) ecbrcwd470(3100L931006B10045931)From Constitution Str taxi rank, Uitenhage into Drostdy Str, into Constitution Str into Market Str into Caledon Str, into Church Str onto Graaff-Reinet Rd, right onto R75 via Kleinpoort, Wolwefontein, Jansenville onto Graaff-Reinet Uncedo taxi rank at Goedals Square (drop off & pick up) and return via the same route.
- 7.1.1.3. Uitenhage (Origin), Steytlerville (Destination) ecbrcwd471(3100L93100K510045933)From Constitution Str taxi rank, Uitenhage into Drostdy Str into Constitution Str into Market Str, into Caledon Str, into Church Str onto Graaff-Reinet Rd, onto R75 via Kleinpoort via Wolwefontein onto R329 via Baroe into Mandela Rd Taxi Rank, Piet Retief Str Steytlerville (drop off & pick up) and return via the same route.
- 7.1.1.4. Uitenhage (Origin), Uitenhage (Destination) ecbrcwd460(3100L93100L900045918)From Constitution Str taxi rank, into Drostdy Str into Durban Str turn into Gibbon Str turn to Dover Ave into Van Rooyen Str into Carl Vianey Str into McCarthy Str into Bloekom Str into Chestnut Str onto Acacia Str into Pappegaai Str into Patrys Str into Muscovey Str into Lovebird Str left into Kamesh Rd, into Lapland into Tuna Str into Kamesh Rd and return via the same route. OR

Return from Tuna Str Circle, straight into Kamesh Str, into Lanner Str turn into Acacia Str, into Tired Rd, into Malad Str into Seagull Str into Plover Str into Rosedale Dr, into Acacia Str into Kamesh Str, straight into Caledon Str, turn into Bird Str into Johan Cronje Square through Rich Str and return to Constitution Str taxi rank.

7.1.1.5. Uitenhage (Origin), Uitenhage (Destination) - ecbrcwd461(3100L93100L900045919)From Constitution Str taxi rank, turn left into Upper Drostdy Str into Constitution Str, into Chase Str, into Caledon Str, straight into Kamesh Str, into Bloekom Str, into Chestnut Str, into Acacia Str, into Pappegaai Str, into Patrys Str, into Muscovey Str, on to Lovebird Str, into Kamesh Str, over the bridge into Lapland, into Tuna Str and stop at Tuna Circle and return via the same route to Constitution Str taxi rank.

- 7.1.1.6. Uitenhage (Origin), Mdantsane (East London) (Destination) ecbrcwd465(3100L93204IW10045925)From Kwamboya taxi rank, Kwanobuhle, into Mabandla Rd into Matanzima Rd, into Melbrookes Ave into Coega Rd onto N2 to Makanas Kop Taxi rank, Raglan Rd, Grahamstown (pick up & drop off), via Peddie to Cathcart Str taxi rank, King William's Town (drop off), via Berlin, Fort Jackson to Uncedo Highway Taxi Rank, Mdantsane, East London (pick up & drop off) and return via the same route.
- 7.1.1.7. Uitenhage (Origin), Queenstown (Destination) ecbrcwd466(3100L93100HT10045927)From Kwamboya taxi rank, Kwanobuhle, into Mabandla Rd into Matanzima Rd, into Melbrookes Ave into Coega Rd onto N2 through Patterson, via Zuurberg, via Kommadagga, via Rippon, via Somerset-East, via Cookhouse (Shell Garage)(pick up & drop off) proceed to Uncedo Taxi Rank, Bedford (pick up & drop off), to Uncedo Taxi Rank, Queen Str, Adelaide (pick up & drop off) onto Uncedo Taxi Rank, Campbell Str, Fort Beaufort (pick up & drop off), via Balfour, via Seymour, to Whittle Sea Taxi Rank, (pick up & drop off) to Uncedo Taxi Rank, Somerset Str, Queenstown (drop off) and return via the same route.
- 7.1.1.8. Uitenhage (Origin), Johannesburg Other (Johannesburg South) (Destination) ecbrcwd467(3100L912059J10045928)ROUTE 1 From Constitution Rd taxi rank, Uitenhage via Paterson via Cookhouse via Bedford via Adelaide via Fort Beaufort proceed to Seymour to Whittlesea proceed to Queenstown and proceed to Aliwal North to Bloemfontein, proceed with N1 to Kokstad and to Park Station, Johannesburg (drop off) and return via the same route.

From Constitution Rd taxi rank, Uitenhage via Jansenville via Graaff-Reinet via Middelburg via Noupoort via Colesburg via Springfontein via Bloemfontein to Kroonstad and to Park Station, Johannesburg (drop off) and return via the same route.

ASSOCIATION

5) 1 x 15 (Seating)

Gazette Number:

6242 UITENHAGE UNCEDO SERVICE TAXI

GGECWD265 (12 Aug 2017)

- 7.1.1.9. Uitenhage (Origin), Durban Metro (Destination) ecbrcwd468(3100L921004R10045929)From Constitution Rd taxi rank. Uitenhage via Grahamstown via Peddie via King William's Town via Komga to Butterworth via Umtata go pass Qumbu pass Mount Ayliff via Kokstad via Port Shepstone and to Walmer Hostel, Durban (drop off) and return via the same route.
- 1) AOECWDLB1365 2) DM Mdekazi 5202045311088 3) 20 DANO STREET, KWA-NOBUHLE, UITENHAGE, 79
- 4) not available New OL
- 6) UITENHAGE UNCEDO SERVICE TAXI ASSOCIATION PO BOX 1384, UITENHAGE, UITENHAGE, 6230
- 7.1.) Proposed List of Routes
- 7.1.1.) Minibus taxi-type service
- 7.1.1.1. Uitenhage (Origin), Johannesburg Other (Johannesburg South) (Destination) ecbrcwd467(3100L912059J10045928)ROUTE 1 From Constitution Rd taxi rank, Uitenhage via Paterson via Cookhouse via Bedford via Adelaide via Fort Beaufort proceed to Seymour to Whittlesea proceed to Queenstown and proceed to Aliwal North to Bloemfontein, proceed with N1 to Kokstad and to Park Station, Johannesburg (drop off) and return via the same route.

ROUTE 2

From Constitution Rd taxi rank, Uitenhage via Jansenville via Graaff-Reinet via Middelburg via Noupoort via Colesburg via Springfontein via Bloemfontein to Kroonstad and to Park Station, Johannesburg (drop off) and return via the same route

- 7.1.1.2. Uitenhage (Origin), Durban Metro (Destination) ecbrcwd468(3100L921004R10045929)From Constitution Rd taxi rank, Uitenhage via Grahamstown via Peddie via King William's Town via Komga to Butterworth via Umtata go pass Qumbu pass Mount Avliff via Kokstad via Port Shepstone and to Walmer Hostel. Durban (drop off) and return via the same route.
- 7.1.1.3. Uitenhage (Origin), Korsten (Nelson Mandela Rural) (Destination) ecbrcwd462(3100L93200CY00045921)ROUTE 1 From Constitution Str taxi rank, Uitenhage into upper Drostdy Str, into Caledon Str, proceed to Union Rd and join Old Uitenhage Rd, into Algoa Rd into Commercial Rd into upper Kempston Rd into Stanford Rd into Berg Str Square taxi rank, Korsten (pick up & drop off)and return past Livingstone Hospital, right into Chase Str into Algoa Rd and into old Uitenhage Rd to Constitution Str taxi rank, Uitenhage.

ROUTE 2

From Constitution Str taxi rank, Uitenhage into upper Drostdy Str into Caledon Str proceed to Union Rd and join old Uitenhage Rd into Algoa Rd into Chase Rd, into Keeton Str, into Lindsay Rd, into Stanford Rd, into Jackson Str, into Durban Rd, down Cottrell Str into Stanford Rd and turn into Berg Str Square taxi rank, Korsten (pick up & drop off) and return via Kempston Rd into Commercial Rd onto Uitenhage Rd, into Despatch Main Rd into Durban Rd into Drostdy and proceed to Constitution Str taxi rank, Uitenhage.

ROUTE 3

From Constitution Str taxi rank, Uitenhage into Ralo Str (Kwamagxaki) into Koyana Str turn left at Njoli Square and

proceed with upper Daku Rd into Struandale Rd proceed into Spondo Str, into Algoa Rd down Chase Str into Stanford Rd proceed and turn into Newell Str into Durban Rd down Cottrell Str into Stanford Rd to Berg Str Square taxi rank, Korsten (pick up & drop off) and return via the same route.

7.1.1.4. Uitenhage (Origin), Addo (Sunday's River Valley Rural) (Destination) - ecbrcwd464(3100L932006B10045923)ROUTE 1 From Constitution Str Taxi Rank, Uitenhage into Constitution Rd, into Chase Str into Caldedon Str, into Van Der Stel Str, into Daniel Pienaar, into Amanzi Estate, back to Coega Rd, into Addo Rd, into Maku Rd, into Ngonyama Rd, into Nomathamsanqa Rd to Addo Taxi Rank, Addo (pick up & drop off) and return via the same route.

ROUTE 2

From Constitution Str Taxi Rank, Uitenhage into Constitution Rd, into Upper Drostdy, into Caledon Str down Union to R333 into R20, into Coega Rd, into Addo Rd into Maku Rd, into Ngonyama Rd into Nomathamsanqa Rd, to Addo Taxi Rank, Addo (pick up & drop off) and return via the same route.

- 7.1.1.5. Uitenhage (Origin), Mdantsane (East London) (Destination) ecbrcwd465(3100L93204IW10045925)From Kwamboya taxi rank, Kwanobuhle, into Mabandla Rd into Matanzima Rd, into Melbrookes Ave into Coega Rd onto N2 to Makanas Kop Taxi rank, Raglan Rd, Grahamstown (pick up & drop off), via Peddie to Cathcart Str taxi rank, King William's Town (drop off), via Berlin, Fort Jackson to Uncedo Highway Taxi Rank, Mdantsane, East London (pick up & drop off) and return via the same route.
- 7.1.1.6. Uitenhage (Origin), Uitenhage (Destination) ecbrcwd458(3100L93100L900045916)From Constitution Str taxi rank, into Drostdy Str across Durban Str into Magennis Str into Melbrookes Str into Matanzima Rd, into Ponana Tini Rd, into Pityana Str into Dlala Str into Mtyingizane Str into Kinikini Str into Mondile Str into Philani Ntsika Str into Ngeyakhe Str into 1st Ave into 2nd Ave, into Ngeyakhe Str into Philani Ntsika Str, right into Lawrence Vinqi Str and return via the same route.
- 7.1.1.7. Uitenhage (Origin), Umtata (Destination) ecbrcwd474(3100L93100L110045937)From Kwamboya taxi rank, Kwanobuhle, down Mabandla Rd, into Matanzima Rd to Melbrookes Ave, into Coega Rd, onto N2 through Grahamstown, via Fort Brown, via Fort Beaufort, via Alice, via Middeldrift to Cathcart Str taxi rank, King William's Town, via Komga to Station Str taxi rank, Butterworth via Idutywa, Mqanduli Main Rd Taxi rank, via Engcobo, via Tsolo to York Rd taxi rank, Umtata (drop off & pick up) and return via the same route.
- 7.1.1.8. Uitenhage (Origin), Khayelitsha (Khayelitsha) (Destination) ecbrcwd469(3100L94200P910045930)From Kwamboya taxi rank, Kwanobuhle into Mabandla Rd into Matanzima Rd into Melbrookes Ave into Magennis Str into Durban Str into Cuyler Str onto Old Cape Rd via Rocklands via JeffreysBay via Hankey via Boskor past Humansdorp (N2) via Plettenberg Bay via Knysna (N2) via Thembalethu taxi rank, George (pick up & drop off) via Mossel Bay via Riversdale via Heidelberg (N2) via Swellendam via Riviersonderend via Caledon via Grabouw (N2) via Somerset West via Strand to Site "C" taxi rank, Khayelitsha, Cape Town (drop off & pick up) and return via the same route.
- 7.1.1.9. Uitenhage (Origin), Graaff-Reinet (Destination) ecbrcwd470(3100L931006B10045931)From Constitution Str taxi rank, Uitenhage into Drostdy Str, into Constitution Str into Market Str into Caledon Str, into Church Str onto Graaff-Reinet Rd, right onto R75 via Kleinpoort, Wolwefontein, Jansenville onto Graaff-Reinet Uncedo taxi rank at Goedals Square (drop off & pick up) and return via the same route.
- 1) AOECWDLB1365 2) X.J. MBOLEGWA 6603095235086 80
- 4) not available New OL
- 6) UITENHAGE UNCEDO SERVICE TAXI ASSOCIATION PO BOX 1384, UITENHAGE, UITENHAGE, 6230
- 3) 21 FORT CALATA STREET, KHAYAMNANDI, DESPATCH, 6220 UITENHAGE UNCEDO SERVICE TAXI ASSOCIATION
 5) 1 x 13 (Seating) Gazette Number: GGECWD265 (12 Aug 2017)

- 7.1.) Proposed List of Routes
- 7.1.1.) Minibus taxi-type service
- 7.1.1.1. Uitenhage (Origin), Durban Metro (Destination) ecbrcwd468(3100L921004R10045929)From Constitution Rd taxi rank, Uitenhage via Grahamstown via Peddie via King William's Town via Komga to Butterworth via Umtata go pass Qumbu pass Mount Ayliff via Kokstad via Port Shepstone and to Walmer Hostel, Durban (drop off) and return via the same route.
- 7.1.1.2. Uitenhage (Origin), Khayelitsha (Khayelitsha) (Destination) ecbrcwd469(3100L94200P910045930)From Kwamboya taxi rank, Kwanobuhle into Mabandla Rd into Matanzima Rd into Melbrookes Ave into Magennis Str into Durban Str into Cuyler Str onto Old Cape Rd via Rocklands via JeffreysBay via Hankey via Boskor past Humansdorp (N2) via Plettenberg Bay via Knysna (N2) via Thembalethu taxi rank, George (pick up & drop off) via Mossel Bay via Riversdale via Heidelberg (N2) via Swellendam via Riviersonderend via Caledon via Grabouw (N2) via Somerset West via Strand to Site "C" taxi rank, Khayelitsha, Cape Town (drop off & pick up) and return via the same route.
- 7.1.1.3. Uitenhage (Origin), Umtata (Destination) ecbrcwd474(3100L93100LI10045937)From Kwamboya taxi rank, Kwanobuhle, down Mabandla Rd, into Matanzima Rd to Melbrookes Ave, into Coega Rd, onto N2 through Grahamstown, via Fort Brown, via Fort Beaufort, via Alice, via Middeldrift to Cathcart Str taxi rank, King William's Town, via Komga to Station Str

taxi rank, Butterworth via Idutywa, Mqanduli Main Rd Taxi rank, via Engcobo, via Tsolo to York Rd taxi rank, Umtata (drop off & pick up) and return via the same route.

- 7.1.1.4. Uitenhage (Origin), Uitenhage (Destination) ecbrcwd458(3100L93100L900045916)From Constitution Str taxi rank, into Drostdy Str across Durban Str into Magennis Str into Melbrookes Str into Matanzima Rd, into Ponana Tini Rd, into Pityana Str into Dlala Str into Mtyingizane Str into Kinikini Str into Mondile Str into Philani Ntsika Str into Ngeyakhe Str into 1st Ave into 2nd Ave, into Ngeyakhe Str into Philani Ntsika Str, right into Lawrence Vinqi Str and return via the same route.
- 7.1.1.5. Uitenhage (Origin), Motherwell (Nelson Mandela Rural) (Destination) ecbrcwd463(3100L93200JS00045922)ROUTE 1 From Constitution Taxi Rank, Uitenhage into Constitution Rd, into Chase Str, into Caledon Str, into Van der Stel Str, into Daniel Pienaar, into Amanzi Estate, back to Coega Rd, into Addo Rd, into Maku Rd, into Ngonyama Rd, straight to Edolweni taxi rank, Motherwell (pick up & drop off) and return via the same route.

ROUTE 2

From Constitution Taxi Rank, Uitenhage into Constitution Rd, into Upper Drostdy, into Caledon Str, down Union to R333, into R20, into Coega Rd, into Addo Rd, into Maku Rd, into Ngonyama Rd, straight to Edolweni taxi rank, Motherwell (pick up & drop off) and return via the same route.

7.1.1.6. Uitenhage (Origin), Addo (Sunday's River Valley Rural) (Destination) - ecbrcwd464(3100L932006B10045923)ROUTE 1 From Constitution Str Taxi Rank, Uitenhage into Constitution Rd, into Chase Str into Caldedon Str, into Van Der Stel Str, into Daniel Pienaar, into Amanzi Estate, back to Coega Rd, into Addo Rd, into Maku Rd, into Ngonyama Rd, into Nomathamsanqa Rd to Addo Taxi Rank, Addo (pick up & drop off) and return via the same route.

ROUTE 2

From Constitution Str Taxi Rank, Uitenhage into Constitution Rd, into Upper Drostdy, into Caledon Str down Union to R333 into R20, into Coega Rd, into Addo Rd into Maku Rd, into Ngonyama Rd into Nomathamsanqa Rd, to Addo Taxi Rank, Addo (pick up & drop off) and return via the same route.

7.1.1.7. Uitenhage (Origin), Korsten (Nelson Mandela Rural) (Destination) - ecbrcwd462(3100L93200CY00045921)ROUTE 1 From Constitution Str taxi rank, Uitenhage into upper Drostdy Str, into Caledon Str, proceed to Union Rd and join Old Uitenhage Rd, into Algoa Rd into Commercial Rd into upper Kempston Rd into Stanford Rd into Berg Str Square taxi rank, Korsten (pick up & drop off)and return past Livingstone Hospital, right into Chase Str into Algoa Rd and into old Uitenhage Rd to Constitution Str taxi rank, Uitenhage.

ROUTE 2

From Constitution Str taxi rank, Uitenhage into upper Drostdy Str into Caledon Str proceed to Union Rd and join old Uitenhage Rd into Algoa Rd into Chase Rd, into Keeton Str, into Lindsay Rd, into Stanford Rd, into Jackson Str, into Durban Rd, down Cottrell Str into Stanford Rd and turn into Berg Str Square taxi rank, Korsten (pick up & drop off) and return via Kempston Rd into Commercial Rd onto Uitenhage Rd, into Despatch Main Rd into Durban Rd into Drostdy and proceed to Constitution Str taxi rank, Uitenhage.

ROUTE 3

From Constitution Str taxi rank, Uitenhage into Ralo Str (Kwamagxaki) into Koyana Str turn left at Njoli Square and proceed with upper Daku Rd into Struandale Rd proceed into Spondo Str, into Algoa Rd down Chase Str into Stanford Rd proceed and turn into Newell Str into Durban Rd down Cottrell Str into Stanford Rd to Berg Str Square taxi rank, Korsten (pick up & drop off) and return via the same route.

7.1.1.8. Uitenhage (Origin), Queenstown (Destination) - ecbrcwd466(3100L93100HT10045927)From Kwamboya taxi rank, Kwanobuhle, into Mabandla Rd into Matanzima Rd, into Melbrookes Ave into Coega Rd onto N2 through Patterson, via Zuurberg, via Kommadagga, via Rippon, via Somerset-East, via Cookhouse (Shell Garage)(pick up & drop off) proceed to Uncedo Taxi Rank, Bedford (pick up & drop off), to Uncedo Taxi Rank, Queen Str, Adelaide (pick up & drop off) onto Uncedo Taxi Rank, Campbell Str, Fort Beaufort (pick up & drop off), via Balfour, via Seymour, to Whittle Sea Taxi Rank, (pick up & drop off) to Uncedo Taxi Rank, Somerset Str, Queenstown (drop off) and return via the same route.

7.1.1.9. Uitenhage (Origin), Johannesburg Other (Johannesburg South) (Destination) ecbrcwd467(3100L912059J10045928)ROUTE 1 From Constitution Rd taxi rank, Uitenhage via Paterson via Cookhouse via Bedford via Adelaide via Fort Beaufort proceed to Seymour to Whittlesea proceed to Queenstown and proceed to Aliwal North to Bloemfontein, proceed with N1 to Kokstad and to Park Station, Johannesburg (drop off) and return via the same route.

ROUTE 2

From Constitution Rd taxi rank, Uitenhage via Jansenville via Graaff-Reinet via Middelburg via Noupoort via Colesburg via Springfontein via Bloemfontein to Kroonstad and to Park Station, Johannesburg (drop off) and return via the same route.

1) AOECWDLB1365 2) TP Jafta 4707215537081 81 2 Mgibe Street, Kwa-Nobuhle T/Ship, Uitenhage, 6242 UITENHAGE UNCEDO SERVICE TAXI ASSOCIATION 4) not available New OL

5) 1 x 14 (Seating)

6) UITENHAGE UNCEDO SERVICE TAXI ASSOCIATION PO BOX 1384, UITENHAGE, UITENHAGE, 6230

Gazette Number: GGECWD265 (12 Aug 2017)

- 7.1.) Proposed List of Routes
- 7.1.1.) Minibus taxi-type service
- 7.1.1.1. Uitenhage (Origin), Johannesburg Other (Johannesburg South) (Destination) -

ecbrcwd467(3100L912059J10045928)ROUTE 1 From Constitution Rd taxi rank, Uitenhage via Paterson via Cookhouse via Bedford via Adelaide via Fort Beaufort proceed to Seymour to Whittlesea proceed to Queenstown and proceed to Aliwal North to Bloemfontein, proceed with N1 to Kokstad and to Park Station, Johannesburg (drop off) and return via the same route.

ROUTE 2

From Constitution Rd taxi rank, Uitenhage via Jansenville via Graaff-Reinet via Middelburg via Noupoort via Colesburg via Springfontein via Bloemfontein to Kroonstad and to Park Station, Johannesburg (drop off) and return via the same route.

- 7.1.1.2. Uitenhage (Origin), Queenstown (Destination) ecbrcwd466(3100L93100HT10045927)From Kwamboya taxi rank, Kwanobuhle, into Mabandla Rd into Matanzima Rd, into Melbrookes Ave into Coega Rd onto N2 through Patterson, via Zuurberg, via Kommadagga, via Rippon, via Somerset-East, via Cookhouse (Shell Garage)(pick up & drop off) proceed to Uncedo Taxi Rank, Bedford (pick up & drop off), to Uncedo Taxi Rank, Queen Str, Adelaide (pick up & drop off) onto Uncedo Taxi Rank, Campbell Str, Fort Beaufort (pick up & drop off), via Balfour, via Seymour, to Whittle Sea Taxi Rank, (pick up & drop off) to Uncedo Taxi Rank, Somerset Str, Queenstown (drop off) and return via the same route.
- 7.1.1.3. Uitenhage (Origin), Durban Metro (Destination) ecbrcwd468(3100L921004R10045929)From Constitution Rd taxi rank, Uitenhage via Grahamstown via Peddie via King William's Town via Komga to Butterworth via Umtata go pass Qumbu pass Mount Ayliff via Kokstad via Port Shepstone and to Walmer Hostel, Durban (drop off) and return via the same route.
- 7.1.1.4. Uitenhage (Origin), Korsten (Nelson Mandela Rural) (Destination) ecbrcwd462(3100L93200CY00045921)ROUTE 1 From Constitution Str taxi rank, Uitenhage into upper Drostdy Str, into Caledon Str, proceed to Union Rd and join Old Uitenhage Rd, into Algoa Rd into Commercial Rd into upper Kempston Rd into Stanford Rd into Berg Str Square taxi rank, Korsten (pick up & drop off)and return past Livingstone Hospital, right into Chase Str into Algoa Rd and into old Uitenhage Rd to Constitution Str taxi rank, Uitenhage.

ROUTE 2

From Constitution Str taxi rank, Uitenhage into upper Drostdy Str into Caledon Str proceed to Union Rd and join old Uitenhage Rd into Algoa Rd into Chase Rd, into Keeton Str, into Lindsay Rd, into Stanford Rd, into Jackson Str, into Durban Rd, down Cottrell Str into Stanford Rd and turn into Berg Str Square taxi rank, Korsten (pick up & drop off) and return via Kempston Rd into Commercial Rd onto Uitenhage Rd, into Despatch Main Rd into Durban Rd into Drostdy and proceed to Constitution Str taxi rank, Uitenhage.

ROUTE 3

From Constitution Str taxi rank, Uitenhage into Ralo Str (Kwamagxaki) into Koyana Str turn left at Njoli Square and proceed with upper Daku Rd into Struandale Rd proceed into Spondo Str, into Algoa Rd down Chase Str into Stanford Rd proceed and turn into Newell Str into Durban Rd down Cottrell Str into Stanford Rd to Berg Str Square taxi rank, Korsten (pick up & drop off) and return via the same route.

7.1.1.5. Uitenhage (Origin), Addo (Sunday's River Valley Rural) (Destination) - ecbrcwd464(3100L932006B10045923)ROUTE 1 From Constitution Str Taxi Rank, Uitenhage into Constitution Rd, into Chase Str into Caldedon Str, into Van Der Stel Str, into Daniel Pienaar, into Amanzi Estate, back to Coega Rd, into Addo Rd, into Maku Rd, into Ngonyama Rd, into Nomathamsanqa Rd to Addo Taxi Rank, Addo (pick up & drop off) and return via the same route.

ROUTE 2

From Constitution Str Taxi Rank, Uitenhage into Constitution Rd, into Upper Drostdy, into Caledon Str down Union to R333 into R20, into Coega Rd, into Addo Rd into Maku Rd, into Ngonyama Rd into Nomathamsanqa Rd, to Addo Taxi Rank, Addo (pick up & drop off) and return via the same route.

- 7.1.1.6. Uitenhage (Origin), Khayelitsha (Khayelitsha) (Destination) ecbrcwd469(3100L94200P910045930)From Kwamboya taxi rank, Kwanobuhle into Mabandla Rd into Matanzima Rd into Melbrookes Ave into Magennis Str into Durban Str into Cuyler Str onto Old Cape Rd via Rocklands via JeffreysBay via Hankey via Boskor past Humansdorp (N2) via Plettenberg Bay via Knysna (N2) via Thembalethu taxi rank, George (pick up & drop off) via Mossel Bay via Riversdale via Heidelberg (N2) via Swellendam via Riviersonderend via Caledon via Grabouw (N2) via Somerset West via Strand to Site "C" taxi rank, Khayelitsha, Cape Town (drop off & pick up) and return via the same route.
- 7.1.1.7. Uitenhage (Origin), Umtata (Destination) ecbrcwd474(3100L93100L110045937)From Kwamboya taxi rank, Kwanobuhle, down Mabandla Rd, into Matanzima Rd to Melbrookes Ave, into Coega Rd, onto N2 through Grahamstown, via Fort Brown, via Fort Beaufort, via Alice, via Middeldrift to Cathcart Str taxi rank, King William's Town, via Komga to Station Str taxi rank, Butterworth via Idutywa, Mqanduli Main Rd Taxi rank, via Engcobo, via Tsolo to York Rd taxi rank, Umtata (drop off & pick up) and return via the same route.

- 7.1.1.8. Uitenhage (Origin), Graaff-Reinet (Destination) ecbrcwd470(3100L931006B10045931)From Constitution Str taxi rank, Uitenhage into Drostdy Str, into Constitution Str into Market Str into Caledon Str, into Church Str onto Graaff-Reinet Rd, right onto R75 via Kleinpoort, Wolwefontein, Jansenville onto Graaff-Reinet Uncedo taxi rank at Goedals Square (drop off & pick up) and return via the same route.
- 7.1.1.9. Uitenhage (Origin), Steytlerville (Destination) ecbrcwd471(3100L93100K510045933)From Constitution Str taxi rank, Uitenhage into Drostdy Str into Constitution Str into Market Str, into Caledon Str, into Church Str onto Graaff-Reinet Rd, onto R75 via Kleinpoort via Wolwefontein onto R329 via Baroe into Mandela Rd Taxi Rank, Piet Retief Str Steytlerville (drop off & pick up) and return via the same route.
- 1) AOECWDLB1365
 2) Jongikhaya Mpofana 7910205635082
 3) 47 Khaile Street, Motherwell, Port Elizabeth, 6211

 4) not available
 New OL
 5) 1 x 15 (Seating)

 6)
 Gazette Number:
 GGECWD265 (12 Aug 2017)

 7.1.) Proposed List of Routes
 7.1.1.) Charter service
 - 7.1.1.1. Nelson Mandela Metropolitan area (Origin), Nelson Mandela Metropolitan area (Destination) -ECBRCWDCHART001(3100P03100P000128167)FROM POINTS SITUATED WITHIN THE NELSON MANDELA METROPOLITAN AREA OF PORT ELIZABETH TO POINTS SITUATED WITHIN THE REPUBLIC OF SOUTH AFRICA AND RETURN.
 - 1) AOECWDLB1366
 2) N.E. Magaqa 7110075514083
 3) 7 NZOTOYI DRIVE, GREENBUSHES, PORT

 06
 Build State
 State

 4) not available
 New OL
 S) 1 x 15 (Seating)

 6) Western Suburbs Taxi Association
 Highfield Road
 Gazette Number:

 GGECWD265 (12 Aug 2017)
 Gazette Number:
 GGECWD265 (12 Aug 2017)
 - 7.1.) Proposed List of Routes
 - 7.1.1.) Minibus taxi-type service
 - 7.1.1.1. COTTERELL (Korsten) (Origin), Lorraine (Nelson Mandela Rural) (Destination) -

ecbrcwd005(332I7O3200E100045274)From taxi rank on the corner of Cottrell Str and Highfield Rd into Cottrell Str into Durban Rd into Kempston Rd into Burt Dr into Disa Ave onto Freeway (N2), (or from taxi rank into Highfield Rd into Ablett Str into Standford Rd onto N2 Freeway – no pick up), left turn-off to Kragga Kamma turn at robot in Circular dr into Van Eck Str into Luneville Rd into Kragga Kamma Rd onto Freeway (N2), into Disa Ave into Burt Dr into Kempston Rd into Durban Rd to taxi rank at the corner of Cottrell Str and Highfield rd, Korsten or

Return from Luneville Rd into Van Eck Str into Pine Ave into William Moffett Expressway to Old Cape Rd into Langenhoven Dr into Kempston Rd into Gately Rd into Cottrell Str into taxi rank at the corner of Cottrell Str and Highfield Rd, Korsten.

7.1.1.2. Korsten (Nelson Mandela Rural) (Origin), Korsten (Nelson Mandela Rural) (Destination) -

ecbrcwd002(3200CY3200CY00045271)From taxi rank on the corner of Cottrell Str and Highfield Rd, Korsten into Cottrell Str into Durban Rd into Kempston Rd into Burt Dr into Disa Ave into Warbler Str (or from taxi rank into Highfield Rd into Ablett Str into Standford Rd onto N2 in Warbler Str – no pick up) to Westering area and return via Boshoff Str onto the Freeway (N2) into Disa Ave into Burt Drive into Kempston Rd into Durban Rd into Cottrell Str into the taxi rank on the corner of Cottrell Str and Highfield Road, Korsten.

7.1.1.3. COTTERELL (Korsten) (Origin), Kabega Park (Nelson Mandela Rural) (Destination) -

ecbrcwd004(332I7O3200E000045273)From taxi rank on the corner of Cottrell Str and Highfield Rd, Korsten into Cottrell Str into Durban Rd into Kempston Rd into Burt Dr into Disa Ave onto Freeway (N2), (or from taxi rank into Highfield Rd into Ablett Str into Standford Rd onto N2 Freeway – no pick up) into second turn-off into Samantha Rd into Frikkie Kotze Dr into Walker Dr (Sherwood area) into Devon Rd into Caledon Str into Headingley Rd into Penridge Rd into Delt Str into Avondale Rd, Kabega Park into Northumberland Ave into Old Cape Rd onto Freeway (N2) into Disa Ave into Burt Drive into Kempston Rd into Durban Rd into Cottrell Str into taxi rank on the corner of Cottrell Str and Highfield Road, Korsten.

7.1.1.4. COTTERELL (Korsten) (Origin), Draaifontein (Nelson Mandela Rural) (Destination) -

ecbrcwd003(332I363209U800045272)From taxi rank on the corner of Cottrell Str and Highfield Rd, Korsten into Cottrell Str into Durban Rd into Kempston Rd into Burt Dr into Disa Ave onto Freeway (N2), (or from taxi rank into Highfield Rd into Ablett Str into Standford Rd onto N2 Freeway – no pick up) left at turn-off to Kragga Kamma Rd, via Sunridge Park, Lorraine, Theescombe, Richmond, Lakeside, Colleen Glen to Seaview and Draaifontein area and return via the same route

Return via Colleen Glen, Lakeside, Richmond, Theescombe, Lorraine, Sunridge Park into Kragga Kamma Rd onto Old

Cape Road via Newton Park, Greenacres, down Langenhoven Dr into Kempston Rd into Durban Rd into Cottrell Str into taxi rank on the corner of Cottrell Str and Highfield Rd, Korsten.

- 7.1.1.5. Greenbushes (Nelson Mandela Rural) (Origin), Korsten (Nelson Mandela Rural) (Destination) ecbrcwd001(3209U33200CY00045270)From Kuyga taxi rank, Greenbushes into Old Cape Rd onto Freeway (N2), into Disa Ave into Burt Dr into Kempston Rd into Durban Rd, into Cottrell Str into taxi rank on the corner of Cottrell Str and Highfield Rd, Korsten and return via the same route.
- 7.1.1.6. COTTERELL (Korsten) (Origin), THORNHILL (Mount Croix) (Destination) ecbrcwd006(332I7O3329YE00045275)From taxi rank on the corner of Cottrell Str and Highfield Rd, Korsten into Cottrell Str into Durban Rd into Kempston Rd into Burt Dr into Disa Ave onto Freeway (N2) into Old Cape Rd, (or from taxi rank into Highfield Rd into Ablett Str into Standford Rd onto N2 Freeway into Old Cape Rd no pick up) via Linton Grange, Kabega Park, Rowallan Park to Kuyga taxi rank, Greenbushes proceed to St. Albans, to Witteklip(Woodridge School) proceed to Thornhill station (pick up & drop off) and return via the same route.
- 1) AOECWDLB1366 2) N.E. Magaqa 7110075514083 07
- 4) not available New OL
- 6) Western Suburbs Taxi Association Highfield Road Kempstone Motors, Port Elizabeth , Port Elizabeth , 6001
- 7.1.) Proposed List of Routes

route

7.1.1.) Minibus taxi-type service

- 3) 7 NZOTOYI DRIVE, GREENBUSHES, PORT ELIZABETH, 6001 Western Suburbs Taxi Association
 5) 1 x 15 (Seating)
 Gazette Number: GGECWD265 (12 Aug 2017)
- 7.1.1.1. Greenbushes (Nelson Mandela Rural) (Origin), Korsten (Nelson Mandela Rural) (Destination) ecbrcwd001(3209U33200CY00045270)From Kuyga taxi rank, Greenbushes into Old Cape Rd onto Freeway (N2), into Disa Ave into Burt Dr into Kempston Rd into Durban Rd, into Cottrell Str into taxi rank on the corner of Cottrell Str and Highfield Rd, Korsten and return via the same route.
- 7.1.1.2. Korsten (Nelson Mandela Rural) (Origin), Korsten (Nelson Mandela Rural) (Destination) ecbrcwd002(3200CY3200CY00045271)From taxi rank on the corner of Cottrell Str and Highfield Rd, Korsten into Cottrell Str into Durban Rd into Kempston Rd into Burt Dr into Disa Ave into Warbler Str (or from taxi rank into Highfield Rd into Ablett Str into Standford Rd onto N2 in Warbler Str – no pick up) to Westering area and return via Boshoff Str onto the
- Freeway (N2) into Disa Ave into Burt Drive into Kempston Rd into Durban Rd into Cottrell Str into the taxi rank on the corner of Cottrell Str and Highfield Road, Korsten.
 7.1.1.3. COTTERELL (Korsten) (Origin), Draaifontein (Nelson Mandela Rural) (Destination) ecbrcwd003(332I363209U800045272)From taxi rank on the corner of Cottrell Str and Highfield Rd, Korsten into Cottrell Str into Durban Rd into Kempston Rd into Burt Dr into Disa Ave onto Freeway (N2), (or from taxi rank into Highfield Rd into Ablett Str into Standford Rd onto N2 Freeway no pick up) left at turn-off to Kragga Kamma Rd, via Sunridge Park,
 - or Return via Colleen Glen, Lakeside, Richmond, Theescombe, Lorraine, Sunridge Park into Kragga Kamma Rd onto Old Cape Road via Newton Park, Greenacres, down Langenhoven Dr into Kempston Rd into Durban Rd into Cottrell Str into taxi rank on the corner of Cottrell Str and Highfield Rd, Korsten.

Lorraine, Theescombe, Richmond, Lakeside, Colleen Glen to Seaview and Draaifontein area and return via the same

- 7.1.1.4. COTTERELL (Korsten) (Origin), Kabega Park (Nelson Mandela Rural) (Destination)
 - ecbrcwd004(33217O3200E000045273)From taxi rank on the corner of Cottrell Str and Highfield Rd, Korsten into Cottrell Str into Durban Rd into Kempston Rd into Burt Dr into Disa Ave onto Freeway (N2), (or from taxi rank into Highfield Rd into Ablett Str into Standford Rd onto N2 Freeway – no pick up) into second turn-off into Samantha Rd into Frikkie Kotze Dr into Walker Dr (Sherwood area) into Devon Rd into Caledon Str into Headingley Rd into Penridge Rd into Delt Str into Avondale Rd, Kabega Park into Northumberland Ave into Old Cape Rd onto Freeway (N2) into Disa Ave into Burt Drive into Kempston Rd into Durban Rd into Cottrell Str into taxi rank on the corner of Cottrell Str and Highfield Road, Korsten.
- 7.1.1.5. COTTERELL (Korsten) (Origin), Lorraine (Nelson Mandela Rural) (Destination) ecbrcwd005(332I7O3200E100045274)From taxi rank on the corner of Cottrell Str and Highfield Rd into Cottrell Str into Durban Rd into Kempston Rd into Burt Dr into Disa Ave onto Freeway (N2), (or from taxi rank into Highfield Rd into Ablett Str into Standford Rd onto N2 Freeway – no pick up), left turn-off to Kragga Kamma turn at robot in Circular dr into Van Eck Str into Luneville Rd into Kragga Kamma Rd onto Freeway (N2), into Disa Ave into Burt Dr into Kempston Rd into Durban Rd to taxi rank at the corner of Cottrell Str and Highfield rd, Korsten or

Return from Luneville Rd into Van Eck Str into Pine Ave into William Moffett Expressway to Old Cape Rd into Langenhoven Dr into Kempston Rd into Gately Rd into Cottrell Str into taxi rank at the corner of Cottrell Str and Highfield Rd, Korsten.

7.1.1.6. COTTERELL (Korsten) (Origin), THORNHILL (Mount Croix) (Destination) - ecbrcwd006(332I7O3329YE00045275)From taxi rank on the corner of Cottrell Str and Highfield Rd, Korsten into Cottrell Str into Durban Rd into Kempston Rd into

Burt Dr into Disa Ave onto Freeway (N2) into Old Cape Rd, (or from taxi rank into Highfield Rd into Ablett Str into Standford Rd onto N2 Freeway into Old Cape Rd – no pick up) via Linton Grange, Kabega Park, Rowallan Park to Kuyga taxi rank, Greenbushes proceed to St. Albans, to Witteklip(Woodridge School) proceed to Thornhill station (pick up & drop off) and return via the same route.

1) AOECWDLB 37	1366 2) MKHOBENI MEHLOMAKHULU 5011195672086	3) 16 DELAREY STREET, WESTERING, PORT ELIZABETH, 6025	
4) not available	New OL	5) 1 x 4 (Seating)	
6)		Gazette Number: GGECWD265 (12 Aug 2017)	
7.1.) Proposed	List of Routes		
7.1.1.) Metered	l taxi		
ELIZAE ECBRO METRO	BETH TO POINTS SITUATED WITHIN THE PRO CWDMCAB002(ECECBRCWDMCAB0128722)FF	THE NELSON MANDELA METROPOLITAN AREA OF PORT VINCE OF THE EASTERN CAPE AND RETURN ROM POINTS SITUATED WITHIN THE NELSON MANDELA INTS SITUATED WITHIN THE PROVINCE OF THE EASTERN	
	1366 2) L Sikani 8011285767082	3) PO BOX 6140, GRAHAMSTOWN, 6140	
65	1300 2) L Sikali 6011263707062	GRAHAMSTOWN UNCEDO SERVICE TAXI	
		ASSOCIATION	
4) not available6) GRAHAMSTO	New OL OWN UNCEDO SERVICE TAXI ASSOCIATION	5) 1 x 9 (Seating) Gazette Number: GGECWD265 (12 Aug 2017)	
	0, GRAHAMSTOWN, GRAHAMSTOWN, 6140	Gazette Humber. GGEGWD203 (12 Aug 2017)	
7.1.) Proposed	List of Routes		
7.1.1.) Minibus	taxi-type service		
and 9 J Raglan and ba Bathurs taxi ran Or Fror Non High in and ba	.1.1.1. Grahamstown (Origin), Grahamstown (Destination) - ecbrcwd422(31006E31006E00045869)1. From Extension 6, 8 and 9 Joza Township taxi ranks via Sonny Str into Vellem Str, Nompondo Str down Mandela Str into Albert Str down Raglan and Beaufort Str into Hill Str or Bathurst Str into High Str into Somerset Str – up Cradock Rd to upside Army Base and back down Cradock Rd through Howick Str into Constitution and up Milner Str to Settlers Hospital and back into Bathurst Str into Baufort Str into Raglan Rd up N2 into Ncame Str into Sonny Str to Extension 6, 8 and 9 Joza Township taxi rank. Or From Extension 6, 8 and 9 Joza Township taxi rank via Sonny Str into Vellem, Nompondo Str through Mandela and Albert Str into Raglan Road through Beaufort into Hill Str or Bathurst Str into High into Somerset Str via Constitution Str into Milner Str via Settlers Hospital and back up Ilchester down Taunton Rd and back down Templeton Drive into Park Rd into Caldicott into Albany Road into Fitchat Str via Mandela to Joza route and return via the same route.		
2. Fr	 From OK-Checkers taxi rank in High Str via Bathurst or Hill Str down Beaufort Str, Raglan Rd into Albert Str up Mandela Str down Ncame Str to Extension 7, 8 and 9 Joza Township taxi ranks and return via the same route. 		
	and Sonny via Extension 5 to Extension 7, 8 and 9 Joza Township taxi rank and return via the same route.		
From S to Hlala	Shoprite Taxi rank down Market Str into York Str ani Location pass Lombo Str into Mandela Str via æ Taxi rank and return.	down Beaufort Str – Raglan Road into Albert Str up Victoria Road Xolani Location and return into "O" Str through Mandela Str to	
	om Queen Str Sheltered Taxi rank into Link Str tl nto Ncame Str into Sonny Str via Extension 5 to B	hough Beaufort Str and up Raglan Rd through N2 National Extension 6 and return via the same route.	
Taxi ra or dowi Ntshek Pletten rank in	nk, upper Ragian Rd down Ragian Rd then straig n Daku Rd taxi rank, Port Elizabeth (drop off & pi isa Rd then turn Uitenhage Rd then turn right Ca berg Bay (pick up & drop off) via Nelson Str, Kny Bill Jeffrey Drive, Mosselbay (pick up & drop off)	hation) - ecbrcwd423(31006E4200P910045870)From Uncedo ht up Beaufort Str and then turn onto N2 then turn via Motherwell ck up) again up Daku Rd then turn Struandale Rd then turn be Rd then onto the N2 via Humansdorp to Skosana Taxi rank, sna to Cradock Str Taxi Rank, George (drop off & pick up) to taxi via Riversdale, River Sonderend, via Swellendam, Caledon, Cape Town (pick up & drop off) and return via the same route.	
7113 Grahan	nstown (Origin), Durban Metro (Destination), ect	ncwd424/31006E21004R10045871)Erom Uncedo Tavi Rank	

7.1.1.3. Grahamstown (Origin), Durban Metro (Destination) - ecbrcwd424(31006E21004R10045871)From Uncedo Taxi Rank upper Raglan Rd up Raglan Rd then M2 via Peddie Taxi rank (drop off & pick up) via King William's Town Market Square taxi rank (drop off & pick up) via Komga via Butterworth, Grubb Street taxi rank (drop off & pick up) then via Idutywa then to Umtata, Eagle Str taxi rank (drop off & pick up) then to Qumba via Mount Frere, via Mount Ayliff via Kokstad, via Hardin Port Shepstone to Swintin Str taxi rank next to Walmer Hostel, Durban (drop off & pick up) and return via the same route.

- 7.1.1.4. Grahamstown (Origin), Kwazakhele (Nelson Mandela Rural) (Destination) ecbrcwd425(31006E3200DA10045872)From Uncedo taxi rank upper Raglan Rd, down Raglan Rd joining Beaufort Str via Shoprite Local Taxi rank (pick up) up George Str onto N2 via Bathurst Taxi Rank (George Str) (drop off & pick up) via Port Alfred Taxi rank (drop off & pick up) and onto R72 via Kenton on Sea taxi rank (drop off & pick up) then onto R72 then turn left via Ncanara onto N2, then down Daku Rd to Njoli Square taxi rank, Kwazakhele, Port Elizabeth (drop off & pick up) and return via the same route.
- 7.1.1.5. Grahamstown (Origin), Queenstown (Destination) ecbrcwd426(31006E3100HT10045873)From Uncedo taxi rank, upper Raglan Rd, onto N2, onto R67, onto R63 via Fort Beaufort, Camble Str taxi rank (drop off & pick up) and turn Camble Str and onto R67 Alice Taxi rank (drop off & pick up) and return through R67 then Camble Str then onto R67 via Seymour Taxi Rank (drop off & pick up) via Whittlesea Taxi Rank (drop off & pick up) to Victoria Rd Taxi Rank, Queenstown (drop off & pick up) and return via the same route.
- 7.1.1.6. Grahamstown (Origin), Johannesburg Other (Johannesburg South) (Destination) ecbrcwd427(31006E12059J10045874)From Uncedo Taxi Rank upper Raglan Rd, then onto N2 onto R67, onto R63 via Fort Beaufort Camble Str taxi rank (drop off & pick up) turn Camble Str, onto R67 to Alice Taxi rank (drop off & pick up) and return through R67 then Camble Str, join R67 via Seymour Taxi Rank (drop off & pick up) and via Whittlesea Taxi rank (drop off & pick up) to Queenstown turn onto N6 via Aliwal North via Boxville via Smithfield via Reddersburg then via Bloemfontein via Kroonstad via Ventersburg to Johannesburg Park Station Taxi Rank (drop off & pick up) and return via the same route.

3) 6 PHENDLA STREET, NEW BRIGHTON, PORT

ELIZABETH, 6200 PORT ELIZABETH AND

Gazette Number: GGECWD265 (12 Aug 2017)

DISTRICTS TAXI ASSOCIATION

5) 1 x 14 (Seating)

- 1) AOECWDLB1366 2) CHUMANI MATE 8210026340080 67
- 4) not available New OL
- 6) PORT ELIZABETH AND DISTRICTS TAXI ASSOCIATION 801 CORNER HOUSE, MAIN STREET, PORT ELIZABETH, 6001
- 7.1.) Proposed List of Routes
- 7.1.1.) Minibus taxi-type service
- 7.1.1.1. NJOLI (Kwazakhele) (Origin), Engcobo (Destination) ecbrcwd058(332GEE31005D10045362)From Singlemen's Quarters taxi rank, Njoli rd, Kwazakhele into Ntshekisa Str into Ferguson Rd into old Grahamstown Rdn into Baxter Rd into Burman Rd onto N2 via Nanaga via Grahamstown, via Fort Beaufort via Seymour via Whittlesea via Queenstown via Cofimvaba to Engcobo High str taxi rank (pick up & drop off) and return via the same route.
- 7.1.1.2. NJOLI (Kwazakhele) (Origin), Durban Metro (Destination) ecbrcwd056(332GEE21004R10045359)From Singlemen's Quarters taxi rank, Njoli Rd, Kwazakhele into Ntshekisa Str into Ferguson Rd into old Grahamstown rd onto N2 via Nanaga via Grahamstown via Peddie via King William's Town via Komga via Butterworth (drop off) via Idutywa (drop off), via Umtata Main rank, York rd (drop off & pick up) via Qumbu (drop off) via Mount Frere via Mount Ayliff via Kokstad via Hardin via Port Shepstone via Empangeni to Beria Str taxi rank, Durban (pick up & drop off) and return via the same route.
- 7.1.1.3. MBEKI (New Brighton) (Origin), DURBAN (Korsten) (Destination) ecbrcwd050(332GQT332AQQ00045353)From Zinyoka taxi rank, Mbeki rd along Mbeki rd into Gxilishe str into old Uitenhage rd through Missionvale into Main rd, Algoa Park into Chase str into Standford rd into Durban Rd taxi rank, Korsten and return via the same route.
- 7.1.1.4. Griffin Street Taxi Rank (Port Elizabeth) (Origin), East London (Destination) ecbrcwd055(320AG931004U10045358)From Griffen Str taxi rank Holland Str into Govan Mbeki Avenue onto Settlers Freeway, N2 north via Colchester, via Grahamstown, via Beaufort Street taxi rank (drop off) via Peddie taxi rank (drop off) to Cathcart Str taxi rank, King William's Town (pick up & drop off) proceed onto N2 to Mdantsane, Qumza High Way taxi rank, East London (pick up & drop off) and return via the same route.
- 7.1.1.5. Njoli Square (Nelson Mandela Rural) (Origin), Korsten (Nelson Mandela Rural) (Destination) ecbrcwd022(3209UO3200CY00045299)From Njoli Square, Kwazakhele along Njoli Rd into Ntshekisa Str into Chase Str into Keeton Str into Lindsay Rd into Standford Rd into Durban Rd taxi rank, Korsten and return via the same route.
- 7.1.1.6. Seyisi Square (Nelson Mandela Rural) (Origin), DURBAN (Korsten) (Destination) ecbrcwd024(3209UP332AQQ00045301)From Seyisi Square taxi rank, Kwazakhele along Seyisi Str into Maqanda Str into Moduka Str into Ntshekisa Str into Chase Str into Keeton Str into Rd into Standford Rd into Durban Road taxi rank, Korsten and return via the same route.
- 7.1.1.7. GUNGULUZA (New Brighton) (Origin), DURBAN (Korsten) (Destination) ecbrcwd036(332IXY332AQQ00045313)From Gunguluza Str taxi rank, New Brighton along Tshangane Str into Moduka Str into Ntshekisa Str into Chase Str into

Keeton Str into Lindsay Rd into Standford Rd into Durban Rd taxi rank, Korsten and return via the same route.

7.1.1.8. GUNGULUZA (New Brighton) (Origin), Griffin Street Taxi Rank (Port Elizabeth) (Destination) ecbrcwd037(332IXY320AG900045314)From Gunguluza Str taxi rank, New Brighton along Tshangan Str into Moduka Str into Ntshekisa Str into Commercial Rd, into Govan Mbeki Ave into Griffen Str taxi rank and return via the Settlers freeway, via Burman Rd into old Grahamstown Rd into Ferguson Rd into Avenue A to Guguluza Street taxi rank.

> 3) 4798 EXT 7, JOZA LOCATION, GRAHAMSTOWN, 6140 GRAHAMSTOWN TAXI ASSOCIATION

> > GGECWD265 (12 Aug 2017)

1) AOECWDLB1366	2)	T KWETANE 7209265355081
68		

- 4) not available New OL
- 6) GRAHAMSTOWN TAXI ASSOCIATION 7 LINK STREET, GRAHAMSTOWN, GRAHAMSTOWN, 6140

7.1.1.1. Grahamstown (Origin), Grahamstown (Destination) - ecbrcwd086(31006E31006E00045447)1. From Queen Str taxi rank into Chapel Str into Beaufort Str and Raglan Rd into Albert Rd into "A" Street into Kenya into "B" Street into "D" Street then into Newtown Extension into Raglan Rd and return via the same route.

2. From Queen Str taxi rank into Chapel Str into Beaufort Str and Raglan Rd into Albert Rd into Mandela Rd - Tantyi, turn into Ncame Str, Joza into Sani Str, Extension 5, 6, 7 and 8, then turn into Vellem Str into Nompondo and return via the same route.

5) 1 x 15 (Seating)

Gazette Number:

3. From Queen Str taxi rank into Chapel Str into Beaufort Str and Raglan Rd into Albert Rd into "B" Street into "D" Street then into Newtown Extension into Raglan Rd and return via the same route.

- 7.1.1.2. Grahamstown (Origin), Motherwell (Nelson Mandela Rural) (Destination) ecbrcwd087(31006E3200JS10045448)From taxi rank, Link str, Grahamstown into Beaufort str onto N2 freeway via Colchester to Ngxungxu taxi rank, Ngonyama str, Motherwell, Port Elizabeth (pick up & drop off) and return via the same route.
- 7.1.1.3. Grahamstown (Origin), Khayelitsha (Khayelitsha) (Destination) ecbrcwd088(31006E4200P910045449)From taxi rank, Link str, Grahamstown into Beaufort str onto N2 freeway via Colchester via Port Elizabeth via Hankey via Humansdorp via N2 Freeway via Kwanothula taxi rank, Plettenberg Bay (pick up & drop off) via taxi rank into Nielson Str, Knysna (pick up & drop off) via Thembalethu taxi rank, George (pick up & drop off) via Kwanonqaba taxi rank, Mossel Bay (pick up & drop off) proceed to Khayelitsha taxi rank, Cape Town (pick up & drop off) and return via the same route.
- 7.1.1.4. Grahamstown (Origin), King Williams Town Taxi Rank (Destination) ecbrcwd089(31006E30012U10045450)From taxi rank, Link str, Grahamstown via Beaufort str via Raglan rd onto N2 freeway via Peddie to King taxi rank, Tyler str, King William's Town (pick up & drop off) and return via the same route.
- 7.1.1.5. Grahamstown (Origin), Humansdorp (Destination) ecbrcwd092(31006E31008810045454)From taxi rank, Link str, Grahamstown via Beaufort str via Raglan Rd onto N2 freeway via Colchester via Port Elizabeth proceed to Humansdorp taxi rank (pick up & drop off) and return via the same route.
- 7.1.1.6. Grahamstown (Origin), Alice (Destination) ecbrcwd093(31006E31000B10045455)From taxi rank, Link str, Grahamstown via Beaufort str via Raglan Rd onto N2 freeway via Fort Beaufort to Alice taxi rank (pick up & drop off) and return via the same route.
- 7.1.1.7. Grahamstown (Origin), Umtata (Destination) ecbrcwd094(31006E3100LI10045456)From taxi rank, Link str, Grahamstown via Beaufort str via Raglan rd onto N2 freeway via Peddie via King taxi rank, Tyler str, King William's Town (pick up & drop off) via Kei rd via Butterworth via Idutywa proceed to Golden Egg taxi rank, Umtata (pick up & drop off) and return via the same route.
- 7.1.1.8. Grahamstown (Origin), Uitenhage (Destination) ecbrcwd095(31006E3100L910045457)From taxi rank, Link str, Grahamstown via Beaufort str via Raglan rd onto N2 freeway via Colchester via Ngxungxu taxi rank, Ngonyama str, Motherwell, Port Elizabeth (pick up & drop off) proceed to Durban rd taxi rank, Uitenhage (pick up & drop off) and return via the same route.
- 7.1.1.9. Grahamstown (Origin), Johannesburg Taxi Rank (Destination) ecbrcwd096(31006E1000Z310045458)From taxi rank, Link str, Grahamstown via Beaufort str via Raglan rd onto N2 freeway via Fort Beaufort via Seymore via Whittlesea, Queenstown via Jamestown via Aliwal North via Rouxville, via Bloemfontein proceed to Park Station taxi rank, Johannesburg (pick up & drop off) and return via the same route.

1) AOECWDLB1366 2) N MADLOLO 6309220852080 90 3) P.O BOX 6140, GRAHAMSTOWN, 6140 GRAHAMSTOWN UNCEDO SERVICE TAXI

^{7.1.)} Proposed List of Routes

^{7.1.1.)} Minibus taxi-type service

4) not available New OL

ASSOCIATION

5) 1 x 15 (Seating)

- 6) GRAHAMSTOWN UNCEDO SERVICE TAXI ASSOCIATION Gazette Number: GGECWD265 (12 Aug 2017) P O BOX 140, GRAHAMSTOWN, GRAHAMSTOWN, 6140
- 7.1.) Proposed List of Routes
- 7.1.1.) Minibus taxi-type service
- 7.1.1.1. Grahamstown (Origin), Grahamstown (Destination) ecbrcwd422(31006E31006E00045869)1. From Extension 6, 8 and 9 Joza Township taxi ranks via Sonny Str into Vellem Str, Nompondo Str down Mandela Str into Albert Str down Raglan and Beaufort Str into Hill Str or Bathurst Str into High Str into Somerset Str - up Cradock Rd to upside Army Base and back down Cradock Rd through Howick Str into Constitution and up Milner Str to Settlers Hospital and back into Bathurst Str into Baufort Str into Raglan Rd up N2 into Ncame Str into Sonny Str to Extension 6, 8 and 9 Joza Township taxi rank.

Or

From Extension 6, 8 and 9 Joza Township taxi rank via Sonny Str into Vellem,

Nompondo Str through Mandela and Albert Str into Raglan Road through Beaufort into Hill Str or Bathurst Str into High into Somerset Str via Constitution Str into Milner Str via Settlers Hospital and back up Ilchester down Taunton Rd and back down Templeton Drive into Park Rd into Caldicott into Albany Road into Fitchat Str via Mandela to Joza route and return via the same route.

From OK-Checkers taxi rank in High Str via Bathurst or Hill Str down Beaufort Str, Raglan Rd into Albert Str up 2. Mandela Str down Ncame Str to Extension 7, 8 and 9 Joza Township taxi ranks and return via the same route.

3. From Shoprite Taxi rank into Market Str into York Str down Beaufort Str joining Raglan Rd through Mandela Str and Sonny via Extension 5 to Extension 7, 8 and 9 Joza Township taxi rank and return via the same route. Or

From Shoprite Taxi rank down Market Str into York Str down Beaufort Str - Raglan Road into Albert Str up Victoria Road to Hlalani Location pass Lombo Str into Mandela Str via Xolani Location and return into "O" Str through Mandela Str to Shoprite Taxi rank and return.

From Queen Str Sheltered Taxi rank into Link Str though Beaufort Str and up Raglan Rd through N2 National 4 Road into Ncame Str into Sonny Str via Extension 5 to Extension 6 and return via the same route.

- 7.1.1.2. Grahamstown (Origin), Johannesburg Other (Johannesburg South) (Destination)
 - ecbrcwd427(31006E12059J10045874)From Uncedo Taxi Rank upper Raglan Rd, then onto N2 onto R67, onto R63 via Fort Beaufort Camble Str taxi rank (drop off & pick up) turn Camble Str, onto R67 to Alice Taxi rank (drop off & pick up) and return through R67 then Camble Str, join R67 via Seymour Taxi Rank (drop off & pick up) and via Whittlesea Taxi rank (drop off & pick up) to Queenstown turn onto N6 via Aliwal North via Boxville via Smithfield via Reddersburg then via Bloemfontein via Kroonstad via Ventersburg to Johannesburg Park Station Taxi Rank (drop off & pick up) and return via the same route.
- 7.1.1.3. Grahamstown (Origin), Khayelitsha (Khayelitsha) (Destination) ecbrcwd423(31006E4200P910045870)From Uncedo Taxi rank, upper Ragian Rd down Ragian Rd then straight up Beaufort Str and then turn onto N2 then turn via Motherwell or down Daku Rd taxi rank, Port Elizabeth (drop off & pick up) again up Daku Rd then turn Struandale Rd then turn Ntshekisa Rd then turn Uitenhage Rd then turn right Cape Rd then onto the N2 via Humansdorp to Skosana Taxi rank, Plettenberg Bay (pick up & drop off) via Nelson Str, Knysna to Cradock Str Taxi Rank, George (drop off & pick up) to taxi rank in Bill Jeffrey Drive, Mosselbay (pick up & drop off) via Riversdale, River Sonderend, via Swellendam, Caledon, Grabouw, Somerset West then to Khayelitsha taxi rank, Cape Town (pick up & drop off) and return via the same route.
- 7.1.1.4. Grahamstown (Origin), Durban Metro (Destination) ecbrcwd424(31006E21004R10045871)From Uncedo Taxi Rank upper Raglan Rd up Raglan Rd then M2 via Peddie Taxi rank (drop off & pick up) via King William's Town Market Square taxi rank (drop off & pick up) via Komga via Butterworth, Grubb Street taxi rank (drop off & pick up) then via Idutywa then to Umtata, Eagle Str taxi rank (drop off & pick up) then to Qumba via Mount Frere, via Mount Ayliff via Kokstad, via Hardin Port Shepstone to Swintin Str taxi rank next to Walmer Hostel, Durban (drop off & pick up) and return via the same route.
- 7.1.1.5. Grahamstown (Origin), Kwazakhele (Nelson Mandela Rural) (Destination) ecbrcwd425(31006E3200DA10045872)From Uncedo taxi rank upper Raglan Rd, down Raglan Rd joining Beaufort Str via Shoprite Local Taxi rank (pick up) up George Str onto N2 via Bathurst Taxi Rank (George Str) (drop off & pick up) via Port Alfred Taxi rank (drop off & pick up) and onto R72 via Kenton on Sea taxi rank (drop off & pick up) then onto R72 then turn left via Ncanara onto N2, then down Daku Rd to Njoli Square taxi rank, Kwazakhele, Port Elizabeth (drop off & pick up) and return via the same route.
- 7.1.1.6. Grahamstown (Origin), Queenstown (Destination) ecbrcwd426(31006E3100HT10045873)From Uncedo taxi rank, upper Raglan Rd, onto N2, onto R67, onto R63 via Fort Beaufort, Camble Str taxi rank (drop off & pick up) and turn Camble Str and onto R67 Alice Taxi rank (drop off & pick up) and return through R67 then Camble Str then onto R67 via Seymour Taxi Rank (drop off & pick up) via Whittlesea Taxi Rank (drop off & pick up) to Victoria Rd Taxi Rank, Queenstown (drop off & pick up) and return via the same route.

GGECWD265 (12 Aug 2017)

1)	AOECWDLB1366	2) THONTHON ERIC PAPU 641210539708	4239 EXT.7, JOZA LOCATION, GRAHAMSTOWN,
,	91		6139 GRAHAMSTOWN TAXI ASSOCIATION
4)	not available	New OL) 1 x 9 (Seating)

- 4) not available New OL
- 6) GRAHAMSTOWN TAXI ASSOCIATION 7 LINK STREET, GRAHAMSTOWN, GRAHAMSTOWN, 6140
- 7.1.) Proposed List of Routes
- 7.1.1.) Minibus taxi-type service
- 7.1.1.1. Grahamstown (Origin), Grahamstown (Destination) ecbrcwd086(31006E31006E00045447)1. From Queen Str taxi rank into Chapel Str into Beaufort Str and Raglan Rd into Albert Rd into "A" Street into Kenya into "B" Street into "D" Street then into Newtown Extension into Raglan Rd and return via the same route.

From Queen Str taxi rank into Chapel Str into Beaufort Str and Raglan Rd into Albert Rd into Mandela Rd -2 Tantyi, turn into Ncame Str, Joza into Sani Str, Extension 5, 6, 7 and 8, then turn into Vellem Str into Nompondo and return via the same route.

Gazette Number:

From Queen Str taxi rank into Chapel Str into Beaufort Str and Raglan Rd into Albert Rd into "B" Street into "D" 3 Street then into Newtown Extension into Raglan Rd and return via the same route.

- 7.1.1.2. Grahamstown (Origin), Motherwell (Nelson Mandela Rural) (Destination) ecbrcwd087(31006E3200JS10045448)From taxi rank, Link str, Grahamstown into Beaufort str onto N2 freeway via Colchester to Ngxungxu taxi rank, Ngonyama str, Motherwell, Port Elizabeth (pick up & drop off) and return via the same route.
- 7.1.1.3. Grahamstown (Origin), Khavelitsha (Khavelitsha) (Destination) ecbrcwd088(31006E4200P910045449)From taxi rank. Link str, Grahamstown into Beaufort str onto N2 freeway via Colchester via Port Elizabeth via Hankey via Humansdorp via N2 Freeway via Kwanothula taxi rank, Plettenberg Bay (pick up & drop off) via taxi rank into Nielson Str, Knysna (pick up & drop off) via Thembalethu taxi rank, George (pick up & drop off) via Kwanonqaba taxi rank, Mossel Bay (pick up & drop off) proceed to Khayelitsha taxi rank, Cape Town (pick up & drop off) and return via the same route.
- 7.1.1.4. Grahamstown (Origin), Umtata (Destination) ecbrcwd094(31006E3100LI10045456)From taxi rank, Link str, Grahamstown via Beaufort str via Raglan rd onto N2 freeway via Peddie via King taxi rank. Tyler str. King William's Town (pick up & drop off) via Kei rd via Butterworth via Idutywa proceed to Golden Egg taxi rank, Umtata (pick up & drop off) and return via the same route.
- 7.1.1.5. Grahamstown (Origin), Johannesburg Taxi Rank (Destination) ecbrcwd096(31006E1000Z310045458)From taxi rank, Link str, Grahamstown via Beaufort str via Raglan rd onto N2 freeway via Fort Beaufort via Seymore via Whittlesea, Queenstown via Jamestown via Aliwal North via Rouxville, via Bloemfontein proceed to Park Station taxi rank, Johannesburg (pick up & drop off) and return via the same route.
- 7.1.1.6. Grahamstown (Origin), Grahamstown (Grahamstown) (Destination) ecbrcwd0985(31006E32008300201545)From Queen Street Taxi Rank, join High Street, Elliff Street, via Hoegenoeg, Extension 10 and return on the same route.
- 7.1.1.7. Grahamstown (Origin), Grahamstown (Grahamstown) (Destination) ecbrcwd0986(31006E32008300201546)From Queens Street, join Beaufort Street, Raglan Road via Vukani Location, Kenya, "B" Street, "D" Street, Newtown Extension join Raglan Road and return on the same route.
- 7.1.1.8. Grahamstown (Origin), Durban Taxi Rank (Destination) ecbrcwd0988(31006E20018410205273)From Grahamstown Taxi Rank, Link Street, join Beaufort Street via Raglan Road, join N2 via Peddie, King William's Town, Butterworth, Idutywa, Umtata, Kokstad, Port Sheptone to Durban Taxi Rank (drop off and pick up) and return via the same route.

1)	AOECWDLB1366 92	2) MS Dyakala 7504145346080	Ć		6, Grahamstown, Grahamstown, 6139 /N UNCEDO SERVICE TAXI
4) not available	New OL	5) 1	1 x 9 (Seating)	
6		UNCEDO SERVICE TAXI ASSOCIATION AHAMSTOWN, GRAHAMSTOWN, 6140	Gaz	zette Number:	GGECWD265 (12 Aug 2017)
_					

7.1.) Proposed List of Routes

7.1.1.) Minibus taxi-type service

7.1.1.1. Grahamstown (Origin), Grahamstown (Destination) - ecbrcwd422(31006E31006E00045869)1. From Extension 6, 8 and 9 Joza Township taxi ranks via Sonny Str into Vellem Str, Nompondo Str down Mandela Str into Albert Str down Raglan and Beaufort Str into Hill Str or Bathurst Str into High Str into Somerset Str - up Cradock Rd to upside Army Base and back down Cradock Rd through Howick Str into Constitution and up Milner Str to Settlers Hospital and back into Bathurst Str into Baufort Str into Raglan Rd up N2 into Ncame Str into Sonny Str to Extension 6, 8 and 9 Joza Township taxi rank.

From Extension 6, 8 and 9 Joza Township taxi rank via Sonny Str into Vellem,

Nompondo Str through Mandela and Albert Str into Raglan Road through Beaufort into Hill Str or Bathurst Str into High into Somerset Str via Constitution Str into Milner Str via Settlers Hospital and back up Ilchester down Taunton Rd and back down Templeton Drive into Park Rd into Caldicott into Albany Road into Fitchat Str via Mandela to Joza route and return via the same route.

2. From OK-Checkers taxi rank in High Str via Bathurst or Hill Str down Beaufort Str, Raglan Rd into Albert Str up Mandela Str down Ncame Str to Extension 7, 8 and 9 Joza Township taxi ranks and return via the same route.

 From Shoprite Taxi rank into Market Str into York Str down Beaufort Str joining Raglan Rd through Mandela Str and Sonny via Extension 5 to Extension 7, 8 and 9 Joza Township taxi rank and return via the same route. Or

From Shoprite Taxi rank down Market Str into York Str down Beaufort Str – Raglan Road into Albert Str up Victoria Road to Hlalani Location pass Lombo Str into Mandela Str via Xolani Location and return into "O" Str through Mandela Str to Shoprite Taxi rank and return.

4. From Queen Str Sheltered Taxi rank into Link Str though Beaufort Str and up Raglan Rd through N2 National Road into Ncame Str into Sonny Str via Extension 5 to Extension 6 and return via the same route.

- 7.1.1.2. Grahamstown (Origin), Durban Metro (Destination) ecbrcwd424(31006E21004R10045871)From Uncedo Taxi Rank upper Raglan Rd up Raglan Rd then M2 via Peddie Taxi rank (drop off & pick up) via King William's Town Market Square taxi rank (drop off & pick up) via Komga via Butterworth, Grubb Street taxi rank (drop off & pick up) then via Idutywa then to Umtata, Eagle Str taxi rank (drop off & pick up) then to Qumba via Mount Frere, via Mount Ayliff via Kokstad, via Hardin Port Shepstone to Swintin Str taxi rank next to Walmer Hostel, Durban (drop off & pick up) and return via the same route.
- 7.1.1.3. Grahamstown (Origin), Kwazakhele (Nelson Mandela Rural) (Destination) ecbrcwd425(31006E3200DA10045872)From Uncedo taxi rank upper Raglan Rd, down Raglan Rd joining Beaufort Str via Shoprite Local Taxi rank (pick up) up George Str onto N2 via Bathurst Taxi Rank (George Str) (drop off & pick up) via Port Alfred Taxi rank (drop off & pick up) and onto R72 via Kenton on Sea taxi rank (drop off & pick up) then onto R72 then turn left via Ncanara onto N2, then down Daku Rd to Njoli Square taxi rank, Kwazakhele, Port Elizabeth (drop off & pick up) and return via the same route.
- 7.1.1.4. Grahamstown (Origin), Khayelitsha (Khayelitsha) (Destination) ecbrcwd423(31006E4200P910045870)From Uncedo Taxi rank, upper Raglan Rd down Raglan Rd then straight up Beaufort Str and then turn onto N2 then turn via Motherwell or down Daku Rd taxi rank, Port Elizabeth (drop off & pick up) again up Daku Rd then turn Struandale Rd then turn Ntshekisa Rd then turn Uitenhage Rd then turn right Cape Rd then onto the N2 via Humansdorp to Skosana Taxi rank, Plettenberg Bay (pick up & drop off) via Nelson Str, Knysna to Cradock Str Taxi Rank, George (drop off & pick up) to taxi rank in Bill Jeffrey Drive, Mosselbay (pick up & drop off) via Riversdale, River Sonderend, via Swellendam, Caledon, Grabouw, Somerset West then to Khayelitsha taxi rank, Cape Town (pick up & drop off) and return via the same route.
- 7.1.1.5. Grahamstown (Origin), Queenstown (Destination) ecbrcwd426(31006E3100HT10045873)From Uncedo taxi rank, upper Raglan Rd, onto N2, onto R67, onto R63 via Fort Beaufort, Camble Str taxi rank (drop off & pick up) and turn Camble Str and onto R67 Alice Taxi rank (drop off & pick up) and return through R67 then Camble Str then onto R67 via Seymour Taxi Rank (drop off & pick up) via Whittlesea Taxi Rank (drop off & pick up) to Victoria Rd Taxi Rank, Queenstown (drop off & pick up) and return via the same route.
- 7.1.1.6. Grahamstown (Origin), Johannesburg Other (Johannesburg South) (Destination) ecbrcwd427(31006E12059J10045874)From Uncedo Taxi Rank upper Raglan Rd, then onto N2 onto R67, onto R63 via Fort Beaufort Camble Str taxi rank (drop off & pick up) turn Camble Str, onto R67 to Alice Taxi rank (drop off & pick up) and return through R67 then Camble Str, join R67 via Seymour Taxi Rank (drop off & pick up) and via Whittlesea Taxi rank (drop off & pick up) to Queenstown turn onto N6 via Aliwal North via Boxville via Smithfield via Reddersburg then via Bloemfontein via Kroonstad via Ventersburg to Johannesburg Park Station Taxi Rank (drop off & pick up) and return via the same route.

 1) AOECWDLB1366
 2) WANDISILE TEMBANI 8302015384086
 3) 46 EXT.4, GRAHAMSTOWN, 6139 GRAHAMSTOWN TAXI ASSOCIATION

 4) not available
 New OL
 5) 1 x 11 (Seating)

 6) GRAHAMSTOWN TAXI ASSOCIATION 7 LINK STREET, GRAHAMSTOWN, GRAHAMSTOWN, 6140
 Gazette Number:
 GGECWD265 (12 Aug 2017)

7.1.) Proposed List of Routes

7.1.1.) Minibus taxi-type service

7.1.1.1. Grahamstown (Origin), Umtata (Destination) - ecbrcwd094(31006E3100LI10045456)From taxi rank, Link str, Grahamstown via Beaufort str via Raglan rd onto N2 freeway via Peddie via King taxi rank, Tyler str, King William's Town (pick up & drop off) via Kei rd via Butterworth via Idutywa proceed to Golden Egg taxi rank, Umtata (pick up & drop off) and return via the same route.

- 7.1.1.2. Grahamstown (Origin), Johannesburg Taxi Rank (Destination) ecbrcwd096(31006E1000Z310045458)From taxi rank, Link str, Grahamstown via Beaufort str via Raglan rd onto N2 freeway via Fort Beaufort via Seymore via Whittlesea, Queenstown via Jamestown via Aliwal North via Rouxville, via Bloemfontein proceed to Park Station taxi rank, Johannesburg (pick up & drop off) and return via the same route.
- 7.1.1.3. Grahamstown (Origin), Motherwell (Nelson Mandela Rural) (Destination) ecbrcwd087(31006E3200JS10045448)From taxi rank, Link str, Grahamstown into Beaufort str onto N2 freeway via Colchester to Ngxungxu taxi rank, Ngonyama str, Motherwell, Port Elizabeth (pick up & drop off) and return via the same route.
- 7.1.1.4. Grahamstown (Origin). Khavelitsha (Khavelitsha) (Destination) ecbrcwd088(31006E4200P910045449)From taxi rank. Link str, Grahamstown into Beaufort str onto N2 freeway via Colchester via Port Elizabeth via Hankey via Humansdorp via N2 Freeway via Kwanothula taxi rank, Plettenberg Bay (pick up & drop off) via taxi rank into Nielson Str, Knysna (pick up & drop off) via Thembalethu taxi rank, George (pick up & drop off) via Kwanonqaba taxi rank, Mossel Bay (pick up & drop off) proceed to Khayelitsha taxi rank, Cape Town (pick up & drop off) and return via the same route.
- 7.1.1.5. Grahamstown (Origin), Grahamstown (Destination) ecbrcwd086(31006E31006E00045447)1. From Queen Str taxi rank into Chapel Str into Beaufort Str and Raglan Rd into Albert Rd into "A" Street into Kenya into "B" Street into "D" Street then into Newtown Extension into Ragian Rd and return via the same route.

From Queen Str taxi rank into Chapel Str into Beaufort Str and Raglan Rd into Albert Rd into Mandela Rd -2 Tantyi, turn into Ncame Str, Joza into Sani Str, Extension 5, 6, 7 and 8, then turn into Vellem Str into Nompondo and return via the same route.

From Queen Str taxi rank into Chapel Str into Beaufort Str and Raglan Rd into Albert Rd into "B" Street into "D" Street then into Newtown Extension into Raglan Rd and return via the same route.

- 7.1.1.6. Grahamstown (Origin), Grahamstown (Grahamstown) (Destination) ecbrcwd0985(31006E32008300201545)From Queen Street Taxi Rank, join High Street, Elliff Street, via Hoegenoeg, Extension 10 and return on the same route.
- 7.1.1.7. Grahamstown (Origin), Grahamstown (Grahamstown) (Destination) ecbrcwd0986(31006E32008300201546)From Queens Street, join Beaufort Street, Raglan Road via Vukani Location, Kenya, "B" Street, "D" Street, Newtown Extension join Raglan Road and return on the same route.
- 7.1.1.8. Grahamstown (Origin), Durban Taxi Rank (Destination) ecbrcwd0988(31006E20018410205273)From Grahamstown Taxi Rank, Link Street, join Beaufort Street via Raglan Road, join N2 via Peddie, King William's Town, Butterworth, Idutywa, Umtata, Kokstad, Port Sheptone to Durban Taxi Rank (drop off and pick up) and return via the same route.

3) 28 ext 3, JOZA LOCATION, GRAHAMSTOWN, 6139

GRAHAMSTOWN TAXI ASSOCIATION

Gazette Number: GGECWD265 (12 Aug 2017)

5) 1 x 10 (Seating)

1)	AOECWDLB1366	2)	XOLILE ANTHONY BOMBOTA
	96		6605245613088

- 4) not available New OI
- 6) GRAHAMSTOWN TAXI ASSOCIATION 7 LINK STREET, GRAHAMSTOWN, GRAHAMSTOWN, 6140

7.1.) Proposed List of Routes

7.1.1.) Minibus taxi-type service

7.1.1.1. Grahamstown (Origin), Grahamstown (Destination) - ecbrcwd086(31006E31006E00045447)1. From Queen Str taxi rank into Chapel Str into Beaufort Str and Raglan Rd into Albert Rd into "A" Street into Kenya into "B" Street into "D" Street then into Newtown Extension into Raglan Rd and return via the same route.

From Queen Str taxi rank into Chapel Str into Beaufort Str and Raglan Rd into Albert Rd into Mandela Rd -Tantyi, turn into Ncame Str, Joza into Sani Str, Extension 5, 6, 7 and 8, then turn into Vellem Str into Nompondo and return via the same route.

3 From Queen Str taxi rank into Chapel Str into Beaufort Str and Raglan Rd into Albert Rd into "B" Street into "D" Street then into Newtown Extension into Raglan Rd and return via the same route.

- 7.1.1.2. Grahamstown (Origin), Mdantsane (East London) (Destination) ecbrcwd098(31006E3204IW10045461)From taxi rank, Link str, Grahamstown via Beaufort str via Raglan rd onto N2 freeway via Peddie via King William's Town proceed to Highway taxi rank, Mdantsane, East London (pick up & drop off) and return via the same route.
- 7.1.1.3. Grahamstown (Origin), Umtata (Destination) ecbrcwd094(31006E3100LI10045456)From taxi rank, Link str, Grahamstown via Beaufort str via Raglan rd onto N2 freeway via Peddie via King taxi rank, Tyler str, King William's Town (pick up & drop off) via Kei rd via Butterworth via Idutywa proceed to Golden Egg taxi rank, Umtata (pick up & drop off) and return via the same route.
- 7.1.1.4. Grahamstown (Origin), Johannesburg Taxi Rank (Destination) ecbrcwd096(31006E1000Z310045458)From taxi rank, Link str, Grahamstown via Beaufort str via Raglan rd onto N2 freeway via Fort Beaufort via Seymore via Whittlesea,

Queenstown via Jamestown via Aliwal North via Rouxville, via Bloemfontein proceed to Park Station taxi rank, Johannesburg (pick up & drop off) and return via the same route.

- 7.1.1.5. Grahamstown (Origin), Khayelitsha (Khayelitsha) (Destination) ecbrcwd088(31006E4200P910045449)From taxi rank, Link str, Grahamstown into Beaufort str onto N2 freeway via Colchester via Port Elizabeth via Hankey via Humansdorp via N2 Freeway via Kwanothula taxi rank, Plettenberg Bay (pick up & drop off) via taxi rank into Nielson Str, Knysna (pick up & drop off) via Thembalethu taxi rank, George (pick up & drop off) via Kwanonqaba taxi rank, Mossel Bay (pick up & drop off) proceed to Khayelitsha taxi rank, Cape Town (pick up & drop off) and return via the same route.
- 7.1.1.6. Grahamstown (Origin), Graaff-Reinet (Destination) ecbrcwd091(31006E31006B10045452)From taxi rank, Link str, Grahamstown via Beaufort str into Somerset str via Riebeeck East via Kommadagga, via Cradock via Somerset East taxi rank (pick up & drop off) proceed to Goedhals Square taxi rank, Graaff-Reinet (pick up & drop off) and return via the same route.
- 7.1.1.7. Grahamstown (Origin), Durban Taxi Rank (Destination) ecbrcwd0988(31006E20018410205273)From Grahamstown Taxi Rank, Link Street, join Beaufort Street via Raglan Road, join N2 via Peddie, King William's Town, Butterworth, Idutywa, Umtata, Kokstad, Port Sheptone to Durban Taxi Rank (drop off and pick up) and return via the same route.

1) AOECWDLB1366	2) XOLILE ANTHONY BOMBOTA
97	6605245613088
AN A 11 1 1	N 01

not available New OL

- 6) GRAHAMSTOWN TAXI ASSOCIATION 7 LINK STREET, GRAHAMSTOWN, GRAHAMSTOWN, 6140
- 7.1.) Proposed List of Routes
- 7.1.1.) Minibus taxi-type service

3) 28 ext 3, JOZA LOCATION, GRAHAMSTOWN, 6139 GRAHAMSTOWN TAXI ASSOCIATION
5) 1 x 15 (Seating)
Gazette Number: GGECWD265 (12 Aug 2017)

- 7.1.1.1. Grahamstown (Origin), Graaff-Reinet (Destination) ecbrcwd091(31006E31006B10045452)From taxi rank, Link str, Grahamstown via Beaufort str into Somerset str via Riebeeck East via Kommadagga, via Cradock via Somerset East taxi rank (pick up & drop off) proceed to Goedhals Square taxi rank, Graaff-Reinet (pick up & drop off) and return via the same route.
- 7.1.1.2. Grahamstown (Origin), Umtata (Destination) ecbrcwd094(31006E3100LI10045456)From taxi rank, Link str, Grahamstown via Beaufort str via Raglan rd onto N2 freeway via Peddie via King taxi rank, Tyler str, King William's Town (pick up & drop off) via Kei rd via Butterworth via Idutywa proceed to Golden Egg taxi rank, Umtata (pick up & drop off) and return via the same route.
- 7.1.1.3. Grahamstown (Origin), Johannesburg Taxi Rank (Destination) ecbrcwd096(31006E1000Z310045458)From taxi rank, Link str, Grahamstown via Beaufort str via Raglan rd onto N2 freeway via Fort Beaufort via Seymore via Whittlesea, Queenstown via Jamestown via Aliwal North via Rouxville, via Bloemfontein proceed to Park Station taxi rank, Johannesburg (pick up & drop off) and return via the same route.
- 7.1.1.4. Grahamstown (Origin), Mdantsane (East London) (Destination) ecbrcwd098(31006E3204IW10045461)From taxi rank, Link str, Grahamstown via Beaufort str via Raglan rd onto N2 freeway via Peddie via King William's Town proceed to Highway taxi rank, Mdantsane, East London (pick up & drop off) and return via the same route.
- 7.1.1.5. Grahamstown (Origin), Grahamstown (Destination) ecbrcwd086(31006E31006E00045447)1. From Queen Str taxi rank into Chapel Str into Beaufort Str and Raglan Rd into Albert Rd into "A" Street into Kenya into "B" Street into "D" Street then into Newtown Extension into Raglan Rd and return via the same route.

2. From Queen Str taxi rank into Chapel Str into Beaufort Str and Raglan Rd into Albert Rd into Mandela Rd - Tantyi, turn into Ncame Str, Joza into Sani Str, Extension 5, 6, 7 and 8, then turn into Vellem Str into Nompondo and return via the same route.

3. From Queen Str taxi rank into Chapel Str into Beaufort Str and Raglan Rd into Albert Rd into "B" Street into "D" Street then into Newtown Extension into Raglan Rd and return via the same route.

- 7.1.1.6. Grahamstown (Origin), Khayelitsha (Khayelitsha) (Destination) ecbrcwd088(31006E4200P910045449)From taxi rank, Link str, Grahamstown into Beaufort str onto N2 freeway via Colchester via Port Elizabeth via Hankey via Humansdorp via N2 Freeway via Kwanothula taxi rank, Plettenberg Bay (pick up & drop off) via taxi rank into Nielson Str, Knysna (pick up & drop off) via Thembalethu taxi rank, George (pick up & drop off) via Kwanonqaba taxi rank, Mossel Bay (pick up & drop off) proceed to Khayelitsha taxi rank, Cape Town (pick up & drop off) and return via the same route.
- 7.1.1.7. Grahamstown (Origin), Durban Taxi Rank (Destination) ecbrcwd0988(31006E20018410205273)From Grahamstown Taxi Rank, Link Street, join Beaufort Street via Raglan Road, join N2 via Peddie, King William's Town, Butterworth, Idutywa, Umtata, Kokstad, Port Sheptone to Durban Taxi Rank (drop off and pick up) and return via the same route.

- 1) AOECWDLB1367 2) M Ngxafane 5402025528087 01
- 4) not available New OL
- 6) PORT ELIZABETH AND DISTRICTS TAXI ASSOCIATION 801 CORNER HOUSE, MAIN STREET, PORT ELIZABETH, 6001
- 7.1.) Proposed List of Routes
- 7.1.1.) Minibus taxi-type service

3) 106 Sobuza Street, NU 2 Motherwell, Port Elizabeth, 6211 PORT ELIZABETH AND DISTRICTS TAXI ASSOCIATION

3) 7 NORVAL STREET, EXT 29, BETHELSDORP, 6059

GGECWD265 (12 Aug 2017)

5) 1 x 11 (Seating)

Gazette Number: GGECWD265 (12 Aug 2017)

- 7.1.1.1. NJOLI (Kwazakhele) (Origin), Engcobo (Destination) ecbrcwd058(332GEE31005D10045362)From Singlemen's Quarters taxi rank, Njoli rd, Kwazakhele into Ntshekisa Str into Ferguson Rd into old Grahamstown Rdn into Baxter Rd into Burman Rd onto N2 via Nanaga via Grahamstown, via Fort Beaufort via Seymour via Whittlesea via Queenstown via Cofimvaba to Engcobo High str taxi rank (pick up & drop off) and return via the same route.
- 7.1.1.2. NGONYAMA (Motherwell) (Origin), Uitenhage (Destination) ecbrcwd059(332KSP3100L900045363)From Ngxungxu taxi rank, NU1, Ngonyama str, Motherwell along Ngoyama str into Maku rd into Addo rd onto M20 onto M6 Despatch rd into Durban rd taxi rank, Uitenhage (pick up & drop off) and return via the same route.
- 7.1.1.3. Griffin Street Taxi Rank (Port Elizabeth) (Origin), Humansdorp (Destination) ecbrcwd062(320AG931008810045366)From Griffin Str taxi rank Holland Str into Govan Mbeki Ave onto Settlers Freeway, onto N2 via R330 to Hankey Main Rd taxi rank (pick up & drop off) proceed R330 to Meerblock taxi rank, Jeffreys Bay (pick up & drop off) back onto R330 onto R102 to Humansdorp taxi rank (pick up & drop off) and return via R102 onto N2 to Griffen Str taxi rank, Port Elizabeth.
- 7.1.1.4. GOVAN MBEKI (PE-Central) (Origin), UPE (Urban) (Nelson Mandela Rural) (Destination) ecbrcwd042(332AG83209UN00045342)From Griffen str taxi rank, Holland Str into Govan Mbeki Ave onto Settlers freeway into Humewood Dr into 2nd Ave into College Campus, into 3rd Ave into Erasmus dr into Admirelity Dr into University Drive and turn at UPE Entrance and return via the same route.
- 7.1.1.5. Griffin Street Taxi Rank (Port Elizabeth) (Origin), Mount Pleasant B(Urban) (Nelson Mandela Rural) (Destination) ecbrcwd044(320AG93209US00045347)From Griffen Str taxi rank, Holland Str into Govan Mbeki Ave onto Settlers freeway into Walmer Boulevard into 5th Ave into Villiers Rd into 6th Ave into Main Road (Walmer) into William Moffat Str into Harold Str (Charlo) into Walter Rd into Buffelsfontein Rd (Mount Pleasant) into Athlone Str into Cyrill Str taxi rank and return via High Str same route or Buffelsfontein, Walmer Boulevard, onto Settlers freeway, Strand Str to Griffen Str taxi rank.
- 7.1.1.6. GUNGULUZA (New Brighton) (Origin), Griffin Street Taxi Rank (Port Elizabeth) (Destination) ecbrcwd037(332IXY320AG900045314)From Gunguluza Str taxi rank, New Brighton along Tshangan Str into Moduka Str into Ntshekisa Str into Commercial Rd, into Govan Mbeki Ave into Griffen Str taxi rank and return via the Settlers freeway, via Burman Rd into old Grahamstown Rd into Ferguson Rd into Avenue A to Guguluza Street taxi rank.
- 7.1.1.7. NU6 Motherwell (Nelson Mandela Rural) (Origin), Griffin Street Taxi Rank (Port Elizabeth) (Destination) ecbrcwd038(3209UR320AG900045315)From NU6 taxi rank, Weza Str, Motherwell into Nzunga Str onto M17 into old Grahamstown Rd through Swartkops, onto N2 freeway through to Griffen Str taxi rank and return via M17 into Nzunga Str into Weza Str into Nyara str into Kaulela Str into Tyityaba Str into Nkcembe Str to Xhama str taxi rank, N12, Motherwell.
- 7.1.1.8. Njoli Square (Nelson Mandela Rural) (Origin), Griffin Street Taxi Rank (Port Elizabeth) (Destination) ecbrcwd021(3209UO320AG900045298)From Njoli Square, Kwazakhele along Njoli Rd into Ntshekisa Str into Commercial Rd, Govan Mbeki Ave to Griffen Str Taxi Rank and return via Holland Str into Govan Mbeki Ave onto Settlers Freeway into Burman Road into Old Grahamstown Rd into Ferguson via Mendi Rd into Ngesi str into Ntshekisa Rd into Njoli Road to Njoli Square,Kwazakhele.

1) AOECWDLB1367	2) DEON THEUNIS MIGGELS
05	7009235082082
	-

4) not available New OL

6)

7.1.) Proposed List of Routes

7.1.1.) Metered taxi

7.1.1.1. Area of Operation - FROM POINTS SITUATED WITHIN THE NELSON MANDELA METROPOLITAN AREA OF PORT ELIZABETH TO POINTS SITUATED WITHIN THE PROVINCE OF THE EASTERN CAPE AND RETURN. -ECBRCWDMCAB002(ECECBRCWDMCAB0128722)FROM POINTS SITUATED WITHIN THE NELSON MANDELA METROPOLITAN AREA OF PORT ELIZABETH TO POINTS SITUATED WITHIN THE PROVINCE OF THE EASTERN CAPE AND RETURN.

5) 1 x 4 (Seating)

Gazette Number:

- 1) AOECWDLB1367 2) LUCRETIA, BERNICE NEL 07 6307140037089
- 4) LECWDLB7483 Transfer of OL
- Algoa Taxi Association PO Box 82, Cleary Estate, Port Elizabeth. 6059

7.1.) Proposed List of Routes

7.1.1.) Minibus taxi-type service

- 3) 15 GONDOLA CRESCENT, PALMRIDGE, PORT ELIZABETH, 6059 Algoa Taxi Association
 5) 1 x 15 (Seating)
 Gazette Number: GGECWD265 (12 Aug 2017)
- 7.1.1.1. Cleary Park (Nelson Mandela Rural) (Origin), Booysens Park (Nelson Mandela Rural) (Destination) ecbrcwd011(3209PK32007600045286)(a) From Cleary Park taxi rank into Norman Middleton into Standford rd into Booysens Park dr until the 4th stop. Turn into William Slammert dr proceed to Ext 3 & 4 and return via the same route to Booysens Park dr then into Coriander str into Sapphire Cresc into Coral rd to the corner of Coral & Booysens Park dr and turn to new area Ext 3 & 4 and return along the same route.

(b) From Cleary Park taxi rank into Norman Middleton into Standford Rd into Booysens Park drive until Booysens Park Shopping Centre taxi rank and return via the same route

7.1.1.2. Cleary Park (Nelson Mandela Rural) (Origin), Bloemendal (Nelson Mandela Rural) (Destination) ecbrcwd013(3209PK32007P00045288)a) From Cleary Park taxi rank into Norman Middleton over Standford into Rensburg str into Soudien rd through William Slammert over Lawrence Erasmus dr into Kroonenberg str into Kayser str into William Slammert dr then into Lingelelie into Mputho str to Jacksonville and return via the same route.

b) From Cleary Park taxi rank into Norman Middleton into Standford rd into Lawrence Erasmus dr into William Slammert and across until in Timothy Valley and return via the same route.

- 7.1.1.3. Kleinskool (Nelson Mandela Rural) (Origin), Cleary Park (Nelson Mandela Rural) (Destination) ecbrcwd017(32007T3209PK00045292)From Lee Samuels/Landon str, Ext 36, Kleinskool into Kleinskool Main rd into Bethelsdorp rd serving Ext 27, 28, 29 and then into Rensburg str via Arcadia to Cleary Park taxi rank and return via the same route.
- 7.1.1.4. Kleinskool (Nelson Mandela Rural) (Origin), STRAND(S/B) (PE-Central) (Destination) ecbrcwd018(32007T332F7Y00045295)From Lee Samuels/Landon str, Ext 36, Kleinskool into Kleinskool Main rd through Missionvale Main rd turning into Algoa Park, Dyke rd into Young Park via Lindsay rd through Hope str or Commercial rd to Berry's Corner through Uitenhage rd into Govan Mbeki ave to Strand str until taxi rank and return via the same route.
- 7.1.1.5. Cleary Park (Nelson Mandela Rural) (Origin), STRAND(S/B) (PE-Central) (Destination) ecbrcwd008(3209PK332F7Y00045282)a) From Cleary Park taxi rank into University rd into Standford rd into Gail rd into Kobus rd into Beetlestone rd into Standford rd into Ablett str into Highfield rd into Cottrell str into Standford rd across into Harrower rd into Fettes rd left at Traffic circle to Hennens and into Govan Mbeki ave proceed until Russell rd and then into Strand str until rank and return via the same route.

b) From Cleary Park taxi rank into University rd into Standford rd proceed until Bridge turn left on N2 and proceed to town into Strand str until taxi rank and return via Govan Mbeki into Harrower rd across into Standford rd proceed into University rd into Cleary Park taxi rank.

- AOECWDLB1367 2) M. Mgqobele 5405115272086 55
 PO BOX 6140, GRAHAMSTOWN, GRAHAMSTOWN, 6139 GRAHAMSTOWN UNCEDO SERVICE TAXI ASSOCIATION
 not available New OL
 GRAHAMSTOWN UNCEDO SERVICE TAXI ASSOCIATION P O BOX 140, GRAHAMSTOWN, GRAHAMSTOWN, 6140
 1 x 9 (Seating)
 Gazette Number: GGECWD265 (12 Aug 2017)
 Proposed List of Routes
 T.1.) Minibus taxi-type service
- 7.1.1.1. Grahamstown (Origin), Grahamstown (Destination) ecbrcwd422(31006E31006E00045869)1. From Extension 6, 8 and 9 Joza Township taxi ranks via Sonny Str into Vellem Str, Nompondo Str down Mandela Str into Albert Str down Raglan and Beaufort Str into Hill Str or Bathurst Str into High Str into Somerset Str up Cradock Rd to upside Army Base and back down Cradock Rd through Howick Str into Constitution and up Milner Str to Settlers Hospital and back into Bathurst Str into Raglan Rd up N2 into Ncame Str into Sonny Str to Extension 6, 8 and 9 Joza Township taxi rank.

From Extension 6, 8 and 9 Joza Township taxi rank via Sonny Str into Vellem,

Nompondo Str through Mandela and Albert Str into Raglan Road through Beaufort into Hill Str or Bathurst Str into High into Somerset Str via Constitution Str into Milner Str via Settlers Hospital and back up Ilchester down Taunton Rd

and back down Templeton Drive into Park Rd into Caldicott into Albany Road into Fitchat Str via Mandela to Joza route and return via the same route.

2. From OK-Checkers taxi rank in High Str via Bathurst or Hill Str down Beaufort Str, Raglan Rd into Albert Str up Mandela Str down Ncame Str to Extension 7, 8 and 9 Joza Township taxi ranks and return via the same route.

 From Shoprite Taxi rank into Market Str into York Str down Beaufort Str joining Raglan Rd through Mandela Str and Sonny via Extension 5 to Extension 7, 8 and 9 Joza Township taxi rank and return via the same route. Or

From Shoprite Taxi rank down Market Str into York Str down Beaufort Str – Raglan Road into Albert Str up Victoria Road to Hlalani Location pass Lombo Str into Mandela Str via Xolani Location and return into "O" Str through Mandela Str to Shoprite Taxi rank and return.

4. From Queen Str Sheltered Taxi rank into Link Str though Beaufort Str and up Raglan Rd through N2 National Road into Ncame Str into Sonny Str via Extension 5 to Extension 6 and return via the same route.

- 7.1.1.2. Grahamstown (Origin), Johannesburg Other (Johannesburg South) (Destination) ecbrcwd427(31006E12059J10045874)From Uncedo Taxi Rank upper Raglan Rd, then onto N2 onto R67, onto R63 via Fort Beaufort Camble Str taxi rank (drop off & pick up) turn Camble Str, onto R67 to Alice Taxi rank (drop off & pick up) and return through R67 then Camble Str, join R67 via Seymour Taxi Rank (drop off & pick up) and via Whittlesea Taxi rank (drop off & pick up) to Queenstown turn onto N6 via Aliwal North via Boxville via Smithfield via Reddersburg then via Bloemfontein via Kroonstad via Ventersburg to Johannesburg Park Station Taxi Rank (drop off & pick up) and return via the same route.
- 7.1.1.3. Grahamstown (Origin), Khayelitsha (Khayelitsha) (Destination) ecbrcwd423(31006E4200P910045870)From Uncedo Taxi rank, upper Raglan Rd down Raglan Rd then straight up Beaufort Str and then turn onto N2 then turn via Motherwell or down Daku Rd taxi rank, Port Elizabeth (drop off & pick up) again up Daku Rd then turn Struandale Rd then turn Ntshekisa Rd then turn Uitenhage Rd then turn right Cape Rd then onto the N2 via Humansdorp to Skosana Taxi rank, Plettenberg Bay (pick up & drop off) via Nelson Str, Knysna to Cradock Str Taxi Rank, George (drop off & pick up) to taxi rank in Bill Jeffrey Drive, Mosselbay (pick up & drop off) via Riversdale, River Sonderend, via Swellendam, Caledon, Grabouw, Somerset West then to Khayelitsha taxi rank, Cape Town (pick up & drop off) and return via the same route.
- 7.1.1.4. Grahamstown (Origin), Durban Metro (Destination) ecbrcwd424(31006E21004R10045871)From Uncedo Taxi Rank upper Raglan Rd up Raglan Rd then M2 via Peddie Taxi rank (drop off & pick up) via King William's Town Market Square taxi rank (drop off & pick up) via Komga via Butterworth, Grubb Street taxi rank (drop off & pick up) then via Idutywa then to Umtata, Eagle Str taxi rank (drop off & pick up) then to Qumba via Mount Frere, via Mount Ayliff via Kokstad, via Hardin Port Shepstone to Swintin Str taxi rank next to Walmer Hostel, Durban (drop off & pick up) and return via the same route.
- 7.1.1.5. Grahamstown (Origin), Kwazakhele (Nelson Mandela Rural) (Destination) ecbrcwd425(31006E3200DA10045872)From Uncedo taxi rank upper Raglan Rd, down Raglan Rd joining Beaufort Str via Shoprite Local Taxi rank (pick up) up George Str onto N2 via Bathurst Taxi Rank (George Str) (drop off & pick up) via Port Alfred Taxi rank (drop off & pick up) and onto R72 via Kenton on Sea taxi rank (drop off & pick up) then onto R72 then turn left via Ncanara onto N2, then down Daku Rd to Njoli Square taxi rank, Kwazakhele, Port Elizabeth (drop off & pick up) and return via the same route.
- 7.1.1.6. Grahamstown (Origin), Queenstown (Destination) ecbrcwd426(31006E3100HT10045873)From Uncedo taxi rank, upper Raglan Rd, onto N2, onto R67, onto R63 via Fort Beaufort, Camble Str taxi rank (drop off & pick up) and turn Camble Str and onto R67 Alice Taxi rank (drop off & pick up) and return through R67 then Camble Str then onto R67 via Seymour Taxi Rank (drop off & pick up) via Whittlesea Taxi Rank (drop off & pick up) to Victoria Rd Taxi Rank, Queenstown (drop off & pick up) and return via the same route.

1) AOECWDLB136 67	7 2) BABALO SIKEFILE 8404115782084	3) 26 AVONDALE ELIZABETH, 60	VILLAGE, KABEGA PARK, PORT)00
not available	New OL	5) 1 x 4 (Seating)	
6)		Gazette Number:	GGECWD265 (12 Aug 2017)
ELIZABET ECBRCWI	i eration - FROM POINTS SITUATED WITHI H TO POINTS SITUATED WITHIN THE PR DMCAB002(ECECBRCWDMCAB0128722)F DLITAN AREA OF PORT ELIZABETH TO P(OVINCE OF THE EA	STERN CAPE AND RETURN

1) AOECWDLB1367 2) M D MBONDA 5201095672084

3) 17 MTIYA STREET, NEW BRIGHTON, PORT

ELIZABETH, 6205 PORT ELIZABETH AND

Gazette Number: GGECWD265 (12 Aug 2017)

DISTRICTS TAXI ASSOCIATION

5) 1 x 15 (Seating)

69

- 4) not available New OL
- 6) PORT ELIZABETH AND DISTRICTS TAXI ASSOCIATION 801 CORNER HOUSE, MAIN STREET, PORT ELIZABETH, 6001
- 7.1.) Proposed List of Routes
- 7.1.1.) Minibus taxi-type service
- 7.1.1.1. Seyisi Square (Nelson Mandela Rural) (Origin), Griffin Street Taxi Rank (Port Elizabeth) (Destination) ecbrcwd023(3209UP320AG900045300)From Seyisi Square taxi rank, Kwazakhele along Seyisi Str into Maqanda Str into Moduka Str into Ntshekisa Str into Commercial Rd into Govan Mbeki Ave to Griffin Str taxi rank and return via Holland Str into Govan Mbeki Ave onto Settlers Freeway into Burman Road into Old Grahamstown Rd into Ferguson Rd into Ave A into Tshangana Str into Maganda Str into Seyisi Square taxi rank.
- 7.1.1.2. Seyisi Square (Nelson Mandela Rural) (Origin), DURBAN (Korsten) (Destination) ecbrcwd024(3209UP332AQQ00045301)From Seyisi Square taxi rank, Kwazakhele along Seyisi Str into Maganda Str into Moduka Str into Ntshekisa Str into Chase Str into Keeton Str into Rd into Standford Rd into Durban Road taxi rank, Korsten and return via the same route.
- 7.1.1.3. Soweto-on-Sea (Nelson Mandela Rural) (Origin), Griffin Street Taxi Rank (Port Elizabeth) (Destination) ecbrcwd025(3200D9320AG900045302)From Soweto taxi rank, Johnson Rd, Zwide along Johnson Rd into Koyana Str through Spondo Str into Uitenhage Rd into Commercial Rd into Govan Mbeki Ave into Griffen Str taxi rank and return via Settlers freeway, turn into Commercial Road into Uitenhage Ro into Spondo Str into Koyana Str into Johnson Road or return via the same route.
- 7.1.1.4. Soweto-on-Sea (Nelson Mandela Rural) (Origin), DURBAN (Korsten) (Destination) ecbrcwd026(3200D9332AQQ00045304)From Soweto taxi rank, Johnson Rd, Zwide along Johnson Road into Koyana Str into Spondo Str into Uitenhage Rd into Chase Str into Keeton Str into Lindsay Rd into Standford Rd into Durban Rd taxi rank, Korsten and return via the same route.
- 7.1.1.5. NU6 Motherwell (Nelson Mandela Rural) (Origin), Griffin Street Taxi Rank (Port Elizabeth) (Destination) ecbrcwd038(3209UR320AG900045315)From NU6 taxi rank, Weza Str, Motherwell into Nzunga Str onto M17 into old Grahamstown Rd through Swartkops, onto N2 freeway through to Griffen Str taxi rank and return via M17 into Nzunga Str into Weza Str into Nyara str into Kaulela Str into Tyityaba Str into Nkcembe Str to Xhama str taxi rank, N12, Motherwell.
- 7.1.1.6. Griffin Street Taxi Rank (Port Elizabeth) (Origin), Humansdorp (Destination) ecbrcwd062(320AG931008810045366)From Griffin Str taxi rank Holland Str into Govan Mbeki Ave onto Settlers Freeway, onto N2 via R330 to Hankey Main Rd taxi rank (pick up & drop off) proceed R330 to Meerblock taxi rank, Jeffreys Bay (pick up & drop off) back onto R330 onto R102 to Humansdorp taxi rank (pick up & drop off) and return via R102 onto N2 to Griffen Str taxi rank, Port Elizabeth.
- 7.1.1.7. NJOLI (Kwazakhele) (Origin), Engcobo (Destination) ecbrcwd058(332GEE31005D10045362)From Singlemen's Quarters taxi rank, Njoli rd, Kwazakhele into Ntshekisa Str into Ferguson Rd into old Grahamstown Rdn into Baxter Rd into Burman Rd onto N2 via Nanaga via Grahamstown, via Fort Beaufort via Seymour via Whittlesea via Queenstown via Cofimvaba to Engcobo High str taxi rank (pick up & drop off) and return via the same route.
- 7.1.1.8. Griffin Street Taxi Rank (Port Elizabeth) (Origin), East London (Destination) ecbrcwd055(320AG931004U10045358)From Griffen Str taxi rank Holland Str into Govan Mbeki Avenue onto Settlers Freeway, N2 north via Colchester, via Grahamstown, via Beaufort Street taxi rank (drop off) via Peddie taxi rank (drop off) to Cathcart Str taxi rank, King William's Town (pick up & drop off) proceed onto N2 to Mdantsane, Qumza High Way taxi rank, East London (pick up & drop off) and return via the same route.

1) AOECWDLB1367 2) PHUMZILE NDABULA 8402095748083 3) 2970 MYALI STREET, KWAZAKHELE, PORT ELIZABETH, 6205 PORT ELIZABETH UNCEDO 72 SERVICE TAXI ASSOCIATION

4) not available New OL

- 5) 1 x 15 (Seating) 6) PORT ELIZABETH UNCEDO SERVICE TAXI ASSOCIATION Gazette Number: GGECWD265 (12 Aug 2017) P.O. Box 145, Main street, Port Elizabeth, 6001
- 7.1.) Proposed List of Routes
- 7.1.1.) Minibus taxi-type service
- 7.1.1.1. Port Elizabeth (Origin), Port Elizabeth (Destination) ecbrcwd435(3100NP3100NP00045884)From Ngonyama taxi rank, Motherwell into Ngonyama Rd into Maku Rd into Addo Rd onto the N2 turn left to Kempston Rd off ramp up CJ Langenhoven Rd turn left to Greenacres Shopping Complex taxi rank and return via the same Route

- 7.1.1.2. Njoli Square (Nelson Mandela Rural) (Origin), Khayelitsha (Khayelitsha) (Destination) ecbrcwd443(3209UO4200P910045899)From Njoli taxi rank, Kwazakhele alond Daku Rd, into Struandale Rd, into Ntshekisa Rd, into Uitenhage Rd onto the N2, via Humansdorp, via Plettenberg Bay, Skosana taxi rank, (drop off & pick up) via Knysna, Nelson Str taxi rank (drop off & pick up) via George, Cradock Str taxi rank (drop off & pick up) via Mosselbay, Bill Jeffrey Dr taxi rank (drop off & pick up) via Riversdale, via Riviersonderend, via Swellendam, via Caledon, via Grabouw via Somerset West proceed to the Khayelitsha taxi rank, Cape Town (drop off & pick up) and return via the same route.
- 7.1.1.3. Njoli Square (Nelson Mandela Rural) (Origin), Johannesburg Other (Johannesburg South) (Destination) ecbrcwd444(3209UO12059J10045901)From Njoli taxi rank, Kwazakhele down Daku Rd then onto the M17 into Addo Rd onto the N2 Freeway, then onto the R67 via Whittlesea taxi rank (drop off & pick up) via Queenstown, turn onto the N6 via Aliwal North, via Rouxville, via Smithfield, via Reddersburg, via Bloemfontein, via Kroonstad, via Ventersburg then proceed to the Park Station taxi rank, Johannesburg (drop off & pick up) and return via Colesburg, onto the N9, via Noupoort, via Middelburg, via Cradock then onto the N10 via Cookhouse, via Paterson, onto the N2, into Addo Rd, onto M17 then into Daku Rd to Njoli taxi rank, Kwazakhele, Port Elizabeth.
- 7.1.1.4. Port Elizabeth (Origin), Port Elizabeth (Destination) ecbrcwd428(3100NP3100NP00045875)From NU2 taxi rank, Motherwell turn into Ngonyama Rd, then into Maku Rd into Addo Rd into NU2, turn left to city off ramp M4 to Sidon Str into Darling Str into Govan Mbeki Ave, turn into Cawood Str, North End and return via the same route.
- 7.1.1.5. Port Elizabeth (Origin), Port Elizabeth (Destination) ecbrcwd433(3100NP3100NP00045881)From Ngonyama taxi rank, Motherwell into Ngonyama Rd into Maku Rd into Addo Rd onto the N2 turn left to Kempston Rd off ramp up CJ Langenhoven Rd into Cape Rd into William Moffett Rd into Buffelsfontein Rd proceed till end of the Road at the Chinese Shop (Mount Pleasant) and return via the same route.
- 7.1.1.6. Port Elizabeth (Origin), Uitenhage (Destination) ecbrcwd429(3100NP3100L900045876)From Njoli Square taxi rank, Kwazakhele up Daku Rd, into Struandale Rd into Spondo Str into Uitenhage Rd via Despatch then join Algoa Rd turn into Drostdy Str into Constitution Rd taxi rank, Uitenhage and return via Kwamagxaki Ralo Str then Koyana Str into Njoli Rd to Njoli Square taxi rank.
- 7.1.1.7. Port Elizabeth (Origin), Port Elizabeth (Destination) ecbrcwd434(3100NP3100NP00045883)From Ngonyama taxi rank, Motherwell into Ngonyama Rd into Maku Rd into Addo Rd onto the N2 turn left to city off ramp M4 turn left to Humewood then into University Rd proceed to UPE Entrance, Summerstrand (drop off only) and return via the same route.

1) AOECWDLB1367	7 2) GRANT ANGUS HENDRICKS	3) 112 3RD EVENUE, HILLSIDE, BETHELSDORP, 5069
73	8307315094087	
not available	New OL	5) 1 x 4 (Seating)

- 6)
- 7.1.) Proposed List of Routes

7.1.1.) Metered taxi

7.1.1.1. Area of Operation - FROM POINTS SITUATED WITHIN THE NELSON MANDELA METROPOLITAN AREA OF PORT ELIZABETH TO POINTS SITUATED WITHIN THE PROVINCE OF THE EASTERN CAPE AND RETURN. -ECBRCWDMCAB002(ECECBRCWDMCAB0128722)FROM POINTS SITUATED WITHIN THE NELSON MANDELA METROPOLITAN AREA OF PORT ELIZABETH TO POINTS SITUATED WITHIN THE PROVINCE OF THE EASTERN CAPE AND RETURN.

Gazette Number:

- 1) AOECWDLB1367 2) Lungelwa H Selem 6605220475081 74
- 4) not available New OL
- 6) PORT ELIZABETH AND DISTRICTS TAXI ASSOCIATION 801 CORNER HOUSE, MAIN STREET, PORT ELIZABETH, 6001
- 6005 PORT ELIZABETH AND DISTRICTS TAXI ASSOCIATION
 5) 1 x 15 (Seating)
 Gazette Number: GGECWD265 (12 Aug 2017)

3) 5 Gratton Street, New Brighton, PORT ELIZABETH,

GGECWD265 (12 Aug 2017)

- 7.1.) Proposed List of Routes
- 7.1.1.) Minibus taxi-type service
- 7.1.1.1. NJOLI (Kwazakhele) (Origin), Durban Metro (Destination) ecbrcwd056(332GEE21004R10045359)From Singlemen's Quarters taxi rank, Njoli Rd, Kwazakhele into Ntshekisa Str into Ferguson Rd into old Grahamstown rd onto N2 via Nanaga via Grahamstown via Peddie via King William's Town via Komga via Butterworth (drop off) via Idutywa (drop off), via Umtata Main rank, York rd (drop off & pick up) via Qumbu (drop off) via Mount Frere via Mount Ayliff via Kokstad via Hardin via Port Shepstone via Empangeni to Beria Str taxi rank, Durban (pick up & drop off) and return via the same route.

- 7.1.1.2. Griffin Street Taxi Rank (Port Elizabeth) (Origin), East London (Destination) ecbrcwd055(320AG931004U10045358)From Griffen Str taxi rank Holland Str into Govan Mbeki Avenue onto Settlers Freeway, N2 north via Colchester, via Grahamstown, via Beaufort Street taxi rank (drop off) via Peddie taxi rank (drop off) to Cathcart Str taxi rank, King William's Town (pick up & drop off) proceed onto N2 to Mdantsane, Qumza High Way taxi rank, East London (pick up & drop off) and return via the same route.
- 7.1.1.3. Griffin Street Taxi Rank (Port Elizabeth) (Origin), Walmer (Nelson Mandela Rural) (Destination) ecbrcwd045(320AG93200CH00045348)From Griffen Str taxi rank, Holland Str into Govan Mbeki Ave into Russell Rd via Cape Rd into Target Kloof Str into River Rd into 8th Ave into Main Road (Walmer) into 9th Ave cross Heugh Rd into Fountain Str to Fountain Str taxi rank and return via the same route, or via Heugh Rd into 6th Ave into Target Kloof, into Cape Rd, Russell Rd to Griffen Str taxi rank.
- 7.1.1.4. NGONYAMA (Motherwell) (Origin), Uitenhage (Destination) ecbrcwd059(332KSP3100L900045363)From Ngxungxu taxi rank, NU1, Ngonyama str, Motherwell along Ngoyama str into Maku rd into Addo rd onto M20 onto M6 Despatch rd into Durban rd taxi rank, Uitenhage (pick up & drop off) and return via the same route.
- 7.1.1.5. GUNGULUZA (New Brighton) (Origin), Griffin Street Taxi Rank (Port Elizabeth) (Destination) ecbrcwd037(332IXY320AG900045314)From Gunguluza Str taxi rank, New Brighton along Tshangan Str into Moduka Str into Ntshekisa Str into Commercial Rd, into Govan Mbeki Ave into Griffen Str taxi rank and return via the Settlers freeway, via Burman Rd into old Grahamstown Rd into Ferguson Rd into Avenue A to Guguluza Street taxi rank.
- 7.1.1.6. Soweto-on-Sea (Nelson Mandela Rural) (Origin), Griffin Street Taxi Rank (Port Elizabeth) (Destination) ecbrcwd025(3200D9320AG900045302)From Soweto taxi rank, Johnson Rd, Zwide along Johnson Rd into Koyana Str through Spondo Str into Uitenhage Rd into Commercial Rd into Govan Mbeki Ave into Griffen Str taxi rank and return via Settlers freeway, turn into Commercial Road into Uitenhage Ro into Spondo Str into Koyana Str into Johnson Road or return via the same route.
- 7.1.1.7. Njoli Square (Nelson Mandela Rural) (Origin), Griffin Street Taxi Rank (Port Elizabeth) (Destination) ecbrcwd021(3209UO320AG900045298)From Njoli Square, Kwazakhele along Njoli Rd into Ntshekisa Str into Commercial Rd, Govan Mbeki Ave to Griffen Str Taxi Rank and return via Holland Str into Govan Mbeki Ave onto Settlers Freeway into Burman Road into Old Grahamstown Rd into Ferguson via Mendi Rd into Ngesi str into Ntshekisa Rd into Njoli Road to Njoli Square,Kwazakhele.
- 7.1.1.8. Seyisi Square (Nelson Mandela Rural) (Origin), Griffin Street Taxi Rank (Port Elizabeth) (Destination) ecbrcwd023(3209UP320AG900045300)From Seyisi Square taxi rank, Kwazakhele along Seyisi Str into Maqanda Str into Moduka Str into Ntshekisa Str into Commercial Rd into Govan Mbeki Ave to Griffin Str taxi rank and return via Holland Str into Govan Mbeki Ave onto Settlers Freeway into Burman Road into Old Grahamstown Rd into Ferguson Rd into Ave A into Tshangana Str into Maqanda Str into Seyisi Square taxi rank.

 AOECWDLB1367 2) CHUMILE HOLDINGS (PTY) LTD 81 201214886207 4) not available New OL 6) 	 CHUMILE HOLDINGS, 27 UNION ROAD, WALMER, PORT ELIZABETH, 6070 1 x 22 (Seating) Gazette Number: GGECWD265 (12 Aug 2017)
7.1.) Proposed List of Routes7.1.1.) Charter service	
	andela Metropolitan area (Destination) - OM POINTS SITUATED WITHIN THE NELSON MANDELA POINTS SITUATED WITHIN THE REPUBLIC OF SOUTH AFRICA
 AOECWDLB1367 2) JONATHAN NZANZU KAVESE 88 9505125047083 4) not available New OL 6) 	 3) 28 CAMELOT PLACE, GREENWAYS AVENUE, LOVEMORE HEIGHTS, 6070 5) 1 x 4 (Seating) Gazette Number: GGECWD265 (12 Aug 2017)
7.1.) Proposed List of Routes7.1.1.) Metered taxi	
ELIZABETH TO POINTS SITUATED WITHIN THE PF ECBRCWDMCAB002(ECECBRCWDMCAB0128722)	IN THE NELSON MANDELA METROPOLITAN AREA OF PORT ROVINCE OF THE EASTERN CAPE AND RETURN FROM POINTS SITUATED WITHIN THE NELSON MANDELA POINTS SITUATED WITHIN THE PROVINCE OF THE EASTERN
	78

- 1) AOECWDLB1367 2) M MDANYANA 5808265751082 96
- 4) not available New OL
- 6) Uitenhage and District Taxi Association PO Box 1330, Uitenhage , Uitenhage , 6230
- 7.1.) Proposed List of Routes
- 7.1.1.) Minibus taxi-type service
- 7.1.1.1. Uitenhage (Origin), Kirkwood (Destination) ecbrcwd377(3100L931009Q10045815)From Durban Str Taxi Rank, Uitenhage into lower Drostdy join Caledon into Church Str then Graaff-Reinet Rd, turn onto R75 to Moses Mabida taxi rank, Kirkwood (pick up & drop off) and return via the same route. Or alternatively via Addo taxi rank.
- 7.1.1.2. Uitenhage (Origin), Port Elizabeth (Destination) ecbrcwd378(3100L93100NP00045816)From Durban Str Taxi Rank, Uitenhage into Durban Str into Algoa Rd via Despatch join R75 then into Uitenhage Road via Kwamagxaki and Kwadwesi then into Govan Mbeki ave into Holland Str into Strand Str Taxi Rank, Port Elizabeth and return via the same route.
- 7.1.1.3. Uitenhage (Origin), Uitenhage (Destination) ecbrcwd375(3100L93100L900045813)a) From Durban Str Taxi Rank into Durban Str into Magennis Str into MelBrookes Ave cross the bridge into Matanzima Rd into Ponana Tini Rd into Zinto Str cross Pityana Str into Mondile Rd, join Ponana Tini Rd again and return via the same route.

b) From Durban Str Taxi Rank into Durban Str into Magennis Str into MelBrookes Ave cross the bridge into Matanzima Rd into Ponana Tini Rd into Mondile rd into Pilani Ntsiko Rd into Ngeyakhe Str into 1st Ave into Pilani Ntsiko Rd into Lawrence Vingi Rd into Ponana Tini Rd and return via the same route.

c) From Durban Str Taxi Rank into Durban Str into Magennis Str into MelBrookes Ave cross the bridge into Matanzima Rd into Ponana Tini Rd into Mbengo Rd into Pilani Ntsiko Rd into Lawrence Vinqi into Ponana Tini Rd and return via the same route.

d) From Durban Str Taxi Rank into Durban Str into Magennis Str into MelBrooks Ave cross the bridge into Matanzima Rd into Ponana Tini Rd into Mondile str into Makapa Str into Dlala Str into Ponana Tini Rd and return via the same route or

From Makapa Str into Nyanda Str into Nxarane Str cross Pityana Str into Ponana Tini Rd and return to Durban Str Taxi Rank.

- 7.1.1.4. Uitenhage (Origin), Despatch (Destination) ecbrcwd381(3100L931004700045819)From Durban Str taxi rank proceed into Algoa Rd pass Goodyear and Volkswagen factories pass the bridge and turn into Botha Rd into Main Rd, Despatch proceed across the robot into Azalia Park and turn back into Main Rd, Despatch proceed until turn into Handel Str into Berg Str into Bergsig Str proceed to Daleview pass Resevoir Hills proceed and turn into Lorrie Rd pass Kayamnandi Cemetary into Thobil Busakwe Str down to 4-way stop proceed into Fort Calata Str proceed pass Nomathamsanqa School into Nonthinga Str proceed to J Moroko Str join Busakwe Str into Chief Albert Luthuli Rd into Voortrekker Str into Botha Str proceed into Durban Str to Durban str taxi rank, Uitenhage.
- 7.1.1.5. Uitenhage (Origin), Njoli Square (Nelson Mandela Rural) (Destination) ecbrcwd379(3100L93209UO00045817)From Durban Str Taxi Rank, Uitenhage into Durban Str into Algoa Rd via Despatch, join R75 into Ralo then into Koyana then into Njoli Square taxi rank and return via Daku Rd, Struandale Rd, Koyana Str and join R75 back to Durban Str Taxi Rank, Uitenhage.

1) AOECWDLB1368 07	2) DO IT BETTER TRADING (PTY) LTD 201542072307	3) 27 DRAFTFORE TOWN, 7441	D, MILNERTON, PARKLANDS, CAPE
4) not available	New OL	5) 1 x 15 (Seating)	
6)		Gazette Number:	GGECWD265 (12 Aug 2017)
7.1.) Proposed List o 7.1.1.) Unscheduled			
 7.1.1.1. Port Elizabeth (Blue Horizon Bay) (Origin), Port Elizabeth (Destination) - ECBRCWDUNSCHED004(32001H3100NP00142642)SHUTTLE SERVICE FOR PASSENGERS ON PRE-ARRANGED TRIPS FROM PORT ELIZABETH AIRPORT TO POINTS SITUATED WITHIN THE PROVINCE OF THE EASTERN CAPE AND RETURN. 			

3) 62 CARELSE STREET, ROWALLAN PARK, PORT ELIZABETH, 6025 Uitenhage and District Taxi Association
5) 1 x 6 (Seating)

Gazette Number: GGECWD265 (12 Aug 2017)

878 No. 41034 1) AOECWDLB1368 2) Nosipo Pamela Briekwa 55071402020853) 1848 PETUNIA STREET, MILLENIUM PARK, PEARSTON, 5860 15 5) 1 x 6 (Seating) 4) not available New OL Gazette Number: GGECWD265 (12 Aug 2017) 6) 7.1.) Proposed List of Routes 7.1.1.) Charter service 7.1.1.1. Pearston (Origin), Pearston (Destination) - ECBRCWDCHART047(3100GO3100GO00128394)FROM POINTS SITUATED WITHIN THE BLUE CRANE MUNICIPAL AREA OF PEARSTON TO POINTS SITUATED WITHIN THE REPUBLIC OF SOUTH AFRICA AND RETURN. 1) AOECWDLB1368 2) U M Stallenberg 7201045040083 3) 34 SALFORD ROAD, COTSWOLD, PORT 21 ELIZABETH. 6000 NORTHERN AREAS TAXI ASSOCIATION 4) not available 5) 1 x 15 (Seating) New OL 6) NORTHERN AREAS TAXI ASSOCIATION 64 De Grass Gazette Number: GGECWD265 (12 Aug 2017) street, Bethelsdorp ext 21, Port Elizabeth, 6051 7.1.) Proposed List of Routes 7.1.1.) Minibus taxi-type service 7.1.1.1. Port Elizabeth (Origin), Humansdorp (Destination) - ecbrcwd312(3100NP31008810045727)From Strand Str Taxi Terminus into Govan Mbeki Ave onto the N2 Freeway into Old Cape Rd via Thornhill Railway Station (pick up & drop off), via Block Terminus, Jeffreys Bay (pick up & drop off) and then proceed to Humansdorp Taxi Rank (drop off only) and return via the same route. or return via Thornhill cross the N2 Freeway to Loerie taxi rank (drop off & pick up) and then proceed to Hankey and Patensie taxi ranks (pick up & drop off) and return via the same route. 7.1.1.2. Port Elizabeth (Origin), Port Elizabeth (Destination) - ecbrcwd308(3100NP3100NP00045723)From Bloemendal Extensions 21, 23, 27, 28, 31, 32 into William Slammert Str into Soudien Rd into Rensburg Str proceed to Stanford Rd, Salt Lake taxi rank, via Windvogel terminus via Baatjies Str to Gelvan Terminus, Kobus Rd into Springbok Str into Beetlestone Rd into Stanford Rd into Ablett Str taxi rank, Korsten then into Highfield Rd into Cottrell Str into Stanford Rd into Harrower Rd into Govan Mbeki Ave into Strand Str taxi rank or from Harrower Rd into Fettes Rd into Theale Str then into Govan Mbeki ave into Strand Str taxi rank return via the same route or return via Strand str into Govan Mbeki Ave into Uitenhage Rd in Kempston Rd into Standford Rd. 7.1.1.3. Port Elizabeth (Origin), Port Elizabeth (Destination) - ecbrcwd309(3100NP3100NP00045724)From Kleinskool Main Rd (Café) into Rensburg Str into Soudien Rd into Rensburg Str proceed to Stanford Rd, Salt Lake taxi rank, via Windvogel terminus via Baatjies Str to Gelvan Terminus, Kobus Rd into Springbok Str into Beetlestone Rd into Stanford Rd into Ablett Str taxi rank, Korsten then into Highfield Rd into Cottrell Str into Stanford Rd into Harrower Rd into Govan Mbeki Ave into Strand Str taxi rank or from Harrower Rd into Fettes Rd into Theale Str then into Govan Mbeki ave into Strand Str taxi rank return via the same route or return via Strand str into Govan Mbeki Ave into Uitenhage Rd in Kempston Rd into Standford Rd. 7.1.1.4. Port Elizabeth (Origin), Port Elizabeth (Destination) - ecbrcwd310(3100NP3100NP00045725)From Booysens Park Shopping Centre, Booysens Park Dr into Stanford Rd, Salt Lake taxi rank, via Windvogel terminus via Baatjies Str to Gelvan Terminus, Kobus Rd into Springbok Str into Beetlestone Rd into Stanford Rd into Ablett Str taxi rank, Korsten then into Highfield Rd into Cottrell Str into Stanford Rd into Harrower Rd into Govan Mbeki Ave into Strand Str taxi rank or from Harrower Rd into Fettes Rd into Theale Str then into Govan Mbeki ave into Strand Str taxi rank return via the same route

or return via Strand str into Govan Mbeki Ave into Uitenhage Rd in Kempston Rd into Standford Rd.

7.1.1.5. Port Elizabeth (Origin), Port Elizabeth (Destination) - ecbrcwd311(3100NP3100NP00045726)From Vista University, Old Uitenhage Rd into Bethelsdorp Rd, into Dyke Rd into St Leonards Dr into Rottingdean Str into Ditchling into Chase str into Ablett Str taxi rank, Korsten then into Highfield Rd into Cottrell Str into Stanford Rd into Harrower Rd into Govan Mbeki Ave into Strand Str taxi rank or

from Harrower Rd into Fettes Rd into Theale Str then into Govan Mbeki ave into Strand Str taxi rank return via the same route

or return via Strand str into Govan Mbeki Ave into Uitenhage Rd in Kempston Rd into Standford Rd.

- 1) AOECWDLB1368 2) HB MEYER 7002155196081 26
- 4) not available New OL
- 6) Algoa Taxi Association PO Box 82, Cleary Estate, Port Elizabeth, 6059
- 7.1.) Proposed List of Routes
- 7.1.1.) Minibus taxi-type service

- 3) 5 HARMONY CLOSE, CLEARY ESTATE, PORT ELIZABETH, 6059 Algoa Taxi Association
 5) 1 x 15 (Seating)
 Gazette Number: GGECWD265 (12 Aug 2017)
- 7.1.1.1. Cleary Park (Nelson Mandela Rural) (Origin), Booysens Park (Nelson Mandela Rural) (Destination) ecbrcwd011(3209PK32007600045286)(a) From Cleary Park taxi rank into Norman Middleton into Standford rd into Booysens Park dr until the 4th stop. Turn into William Slammert dr proceed to Ext 3 & 4 and return via the same route to Booysens Park dr then into Coriander str into Sapphire Cresc into Coral rd to the corner of Coral & Booysens Park dr and turn to new area Ext 3 & 4 and return along the same route.

(b) From Cleary Park taxi rank into Norman Middleton into Standford Rd into Booysens Park drive until Booysens Park Shopping Centre taxi rank and return via the same route

7.1.1.2. Cleary Park (Nelson Mandela Rural) (Origin), Bloemendal (Nelson Mandela Rural) (Destination) ecbrcwd013(3209PK32007P00045288)a) From Cleary Park taxi rank into Norman Middleton over Standford into Rensburg str into Soudien rd through William Slammert over Lawrence Erasmus dr into Kroonenberg str into Kayser str into William Slammert dr then into Lingelelie into Mputho str to Jacksonville and return via the same route.

b) From Cleary Park taxi rank into Norman Middleton into Standford rd into Lawrence Erasmus dr into William Slammert and across until in Timothy Valley and return via the same route.

- 7.1.1.3. Cleary Park (Nelson Mandela Rural) (Origin), COMMERCIAL (Korsten) (Destination) ecbrcwd009(3209PK332GZ600045283)From Cleary Park taxi rank into University rd into Standford rd into Bethelsdorp rd into Uitenhage rd until taxi rank in Commercial rd and return via the same route or alternatively from Cleary Park taxi rank into Uitenhage rd into Standford rd into Berry's Corner into Whiteleaf dr through Algoa Park then right at Uitenhage rd into taxi rank at Commercial rd and return along the same route.
- 7.1.1.4. Cleary Park (Nelson Mandela Rural) (Origin), Bloemendal (Nelson Mandela Rural) (Destination) ecbrcwd010(3209PK32007P00045284)a) From Cleary Park taxi rank into Norman Middleton into Standford rd proceed until Heathcote rd and into William Slammert and proceed to corner of William Slammert & Lawrence Erasmus dr and return via the same route.

b) From Cleary Park taxi rank into Norman Middleton across into Rensburg str into Soudien rd into William Slammert into Kroonenberg then into William Slammert and return via the same route.

7.1.1.5. Cleary Park (Nelson Mandela Rural) (Origin), STRAND(S/B) (PE-Central) (Destination) -

ecbrcwd008(3209PK332F7Y00045282)a) From Cleary Park taxi rank into University rd into Standford rd into Gail rd into Kobus rd into Beetlestone rd into Standford rd into Ablett str into Highfield rd into Cottrell str into Standford rd across into Harrower rd into Fettes rd left at Traffic circle to Hennens and into Govan Mbeki ave proceed until Russell rd and then into Strand str until rank and return via the same route.

b) From Cleary Park taxi rank into University rd into Standford rd proceed until Bridge turn left on N2 and proceed to town into Strand str until taxi rank and return via Govan Mbeki into Harrower rd across into Standford rd proceed into University rd into Cleary Park taxi rank.

1) AOECWDLB136	8 2) REMBULUWANI ISAAC MAPHEBA	3) 8 PERCY OWEN CLOSE, SUMMERSTRAND, PORT
27	9110115783084	ELIZABETH, 6001
not available	New OL	5) 1 x 4 (Seating)
6)		Gazette Number: GGECWD265 (12 Aug 2017)

7.1.) Proposed List of Routes

7.1.1.) Metered taxi

7.1.1.1. Area of Operation - FROM POINTS SITUATED WITHIN THE NELSON MANDELA METROPOLITAN AREA OF PORT ELIZABETH TO POINTS SITUATED WITHIN THE PROVINCE OF THE EASTERN CAPE AND RETURN. -ECBRCWDMCAB002(ECECBRCWDMCAB0128722)FROM POINTS SITUATED WITHIN THE NELSON MANDELA METROPOLITAN AREA OF PORT ELIZABETH TO POINTS SITUATED WITHIN THE PROVINCE OF THE EASTERN CAPE AND RETURN.

3) 120 MGODELA STREET, KWANOBUHLE,

UITENHAGE, 6242 Uitenhage and District Taxi

GGECWD265 (12 Aug 2017)

1) AOECWDLB1368 2) ZUKILE TERRENCE MBOYA 28 7410145435081

- 4) not available New OL
- 6) Uitenhage and District Taxi Association PO Box 1330, Uitenhage, Uitenhage, 6230
- 7.1.) Proposed List of Routes

or

- 7.1.1.) Minibus taxi-type service
- 7.1.1.1. Uitenhage (Origin), Uitenhage (Destination) ecbrcwd375(3100L93100L900045813)a) From Durban Str Taxi Rank into Durban Str into Magennis Str into MelBrookes Ave cross the bridge into Matanzima Rd into Ponana Tini Rd into Zinto Str cross Pityana Str into Mondile Rd, join Ponana Tini Rd again and return via the same route.

b) From Durban Str Taxi Rank into Durban Str into Magennis Str into MelBrookes Ave cross the bridge into Matanzima Rd into Ponana Tini Rd into Mondile rd into Pilani Ntsiko Rd into Ngeyakhe Str into 1st Ave into Pilani Ntsiko Rd into Lawrence Vinqi Rd into Ponana Tini Rd and return via the same route.

Association

5) 1 x 6 (Seating)

Gazette Number:

c) From Durban Str Taxi Rank into Durban Str into Magennis Str into MelBrookes Ave cross the bridge into Matanzima Rd into Ponana Tini Rd into Mbengo Rd into Pilani Ntsiko Rd into Lawrence Vinqi into Ponana Tini Rd and return via the same route.

d) From Durban Str Taxi Rank into Durban Str into Magennis Str into MelBrooks Ave cross the bridge into Matanzima Rd into Ponana Tini Rd into Mondile str into Makapa Str into Dlala Str into Ponana Tini Rd and return via the same route

From Makapa Str into Nyanda Str into Nxarane Str cross Pityana Str into Ponana Tini Rd and return to Durban Str Taxi Rank.

- 7.1.1.2. Uitenhage (Origin), Port Elizabeth (Destination) ecbrcwd378(3100L93100NP00045816)From Durban Str Taxi Rank, Uitenhage into Durban Str into Algoa Rd via Despatch join R75 then into Uitenhage Road via Kwamagxaki and Kwadwesi then into Govan Mbeki ave into Holland Str into Strand Str Taxi Rank, Port Elizabeth and return via the same route.
- 7.1.1.3. Uitenhage (Origin), Uitenhage (Destination) ecbrcwd376(3100L93100L900045814)a) From Durban Str Taxi Rank into Durban Str into Magennis Rd into MelBrooks Rd into Matanzima Rd into Kama Str into Ngangelizwe into Ndlambe into Potao Str into Tshiwo Str into Phalo Str into Khozi into Hlungulu into Hintsa into Phalo Str into Matanzima Rd into Nkulu Str into Siwasa Str into Siwani into Tyhulu Str into Rayi Str into Relu Str joining Bucwa Str into Kwinana Str into Lindani Cresc then into Mabandla Square and return via the same route.

b) From Durban Str Taxi Rank into Durban Str into Magennis Rd into Melbrooks Rd into Matanzima Rd into Mabandla Rd into Bantom Str cross Bucwa Str then cross Nkohli Str then cross Zolile Nogcazi Str down into Bantom to the end of Tyok's ville, then into Helen Joseph into Philemon Kona into Fundam into Bucwa into Kwinana into Lindani Cresc into Mabandla Square and return via the same route.

- 7.1.1.4. Uitenhage (Origin), Kirkwood (Destination) ecbrcwd377(3100L931009Q10045815)From Durban Str Taxi Rank, Uitenhage into lower Drostdy join Caledon into Church Str then Graaff-Reinet Rd, turn onto R75 to Moses Mabida taxi rank, Kirkwood (pick up & drop off) and return via the same route. Or alternatively via Addo taxi rank.
- 7.1.1.5. Uitenhage (Origin), Njoli Square (Nelson Mandela Rural) (Destination) ecbrcwd379(3100L93209UO00045817)From Durban Str Taxi Rank, Uitenhage into Durban Str into Algoa Rd via Despatch, join R75 into Ralo then into Koyana then into Njoli Square taxi rank and return via Daku Rd, Struandale Rd, Koyana Str and join R75 back to Durban Str Taxi Rank, Uitenhage.
- 7.1.1.6. Uitenhage (Origin), Umtata (Destination) ecbrcwd383(3100L93100L110045821)From Durban Str Taxi Rank, Uitenhage into Durban Str into Drostdy Rd into Caledon Str to Riebeeck Hoogte into Daniel Pienaar Rd into Addo Rd into Coega Rd join the N2 via Beaufort str taxi rank, Grahamstown (pick up & drop off) via Peddie (pick up & drop off) via Walker str taxi rank, King William's Town (pick up & drop off) via Main str, Bisho (pick up & drop off) via Butterworth via Main str, Komga (pick up & drop off) via Main str, Idutywa (pick up & drop off) straight into Mandela Dr into the taxi rank at York Rd, Umtata (pick up & drop off)and return via the same route.
- 7.1.1.7. Uitenhage (Origin), Uitenhage (Destination) ecbrcwd382(3100L93100L900045820)From Durban Str taxi rank into Caledon Str proceed into Market Str into Birds Str into John Str (pick up and drop off) proceed into Cuyler Str cross bridge to join Rocklands Rd (pick up and drop off) to Rocklands turn into Wide Horizon Rd and to all farms surroundings or proceed straight to Rocklands garage (pick up & drop off), proceed via Thornhill and all surroundings farms and via Fairview (pick up and drop off) proceed to St. Albans (pick up & drop off) and return via the same route.
- 7.1.1.8. Uitenhage (Origin), Graaff-Reinet (Destination) ecbrcwd384(3100L931006B10045822)From Durban Str Taxi Rank, Uitenhage into Durban Str into Market Str into Caledon Str into Church Str join Graaff-Reinet Rd onto the R75 via Bricks Field str, Jansenville (pick up & drop off) to Goedhals Square, Graaff-Reinet (pick up & drop off) and return via the same

route.

- 1) AOECWDLB1368 2) ZUKILE TERRENCE MBOYA 29 7410145435081
- 4) not available New OL
- 6) Uitenhage and District Taxi Association PO Box 1330, Uitenhage , Uitenhage , 6230
- 7.1.) Proposed List of Routes
- 7.1.1.) Minibus taxi-type service

3) 120 MGODELA STREET, KWANOBUHLE, UITENHAGE, 6242 Uitenhage and District Taxi Association
5) 1 x 15 (Seating)

Gazette Number: GGECWD265 (12 Aug 2017)

- 7.1.1.1. Uitenhage (Origin), Port Elizabeth (Destination) ecbrcwd378(3100L93100NP00045816)From Durban Str Taxi Rank, Uitenhage into Durban Str into Algoa Rd via Despatch join R75 then into Uitenhage Road via Kwamagxaki and Kwadwesi then into Govan Mbeki ave into Holland Str into Strand Str Taxi Rank, Port Elizabeth and return via the same route.
- 7.1.1.2. Uitenhage (Origin), Graaff-Reinet (Destination) ecbrcwd384(3100L931006B10045822)From Durban Str Taxi Rank, Uitenhage into Durban Str into Market Str into Caledon Str into Church Str join Graaff-Reinet Rd onto the R75 via Bricks Field str, Jansenville (pick up & drop off) to Goedhals Square, Graaff-Reinet (pick up & drop off) and return via the same route.
- 7.1.1.3. Uitenhage (Origin), Uitenhage (Destination) ecbrcwd382(3100L93100L900045820)From Durban Str taxi rank into Caledon Str proceed into Market Str into Birds Str into John Str (pick up and drop off) proceed into Cuyler Str cross bridge to join Rocklands Rd (pick up and drop off) to Rocklands turn into Wide Horizon Rd and to all farms surroundings or proceed straight to Rocklands garage (pick up & drop off), proceed via Thornhill and all surroundings farms and via Fairview (pick up and drop off) proceed to St. Albans (pick up & drop off) and return via the same route.
- 7.1.1.4. Uitenhage (Origin), Umtata (Destination) ecbrcwd383(3100L93100L110045821)From Durban Str Taxi Rank, Uitenhage into Durban Str into Drostdy Rd into Caledon Str to Riebeeck Hoogte into Daniel Pienaar Rd into Addo Rd into Coega Rd join the N2 via Beaufort str taxi rank, Grahamstown (pick up & drop off) via Peddie (pick up & drop off) via Walker str taxi rank, King William's Town (pick up & drop off) via Main str, Bisho (pick up & drop off) via Butterworth via Main str, Komga (pick up & drop off) via Main str, Idutywa (pick up & drop off) straight into Mandela Dr into the taxi rank at York Rd, Umtata (pick up & drop off)and return via the same route.
- 7.1.1.5. Uitenhage (Origin), Njoli Square (Nelson Mandela Rural) (Destination) ecbrcwd379(3100L93209UO00045817)From Durban Str Taxi Rank, Uitenhage into Durban Str into Algoa Rd via Despatch, join R75 into Ralo then into Koyana then into Njoli Square taxi rank and return via Daku Rd, Struandale Rd, Koyana Str and join R75 back to Durban Str Taxi Rank, Uitenhage.
- 7.1.1.6. Uitenhage (Origin), Uitenhage (Destination) ecbrcwd376(3100L93100L900045814)a) From Durban Str Taxi Rank into Durban Str into Magennis Rd into MelBrooks Rd into Matanzima Rd into Kama Str into Ngangelizwe into Ndlambe into Potao Str into Tshiwo Str into Phalo Str into Khozi into Hlungulu into Hintsa into Phalo Str into Matanzima Rd into Nkulu Str into Siwasa Str into Siwani into Tyhulu Str into Rayi Str into Relu Str joining Bucwa Str into Kwinana Str into Lindani Cresc then into Mabandla Square and return via the same route.

b) From Durban Str Taxi Rank into Durban Str into Magennis Rd into Melbrooks Rd into Matanzima Rd into Mabandla Rd into Bantom Str cross Bucwa Str then cross Nkohli Str then cross Zolile Nogcazi Str down into Bantom to the end of Tyok's ville, then into Helen Joseph into Philemon Kona into Fundam into Bucwa into Kwinana into Lindani Cresc into Mabandla Square and return via the same route.

- 7.1.1.7. Uitenhage (Origin), Kirkwood (Destination) ecbrcwd377(3100L931009Q10045815)From Durban Str Taxi Rank, Uitenhage into lower Drostdy join Caledon into Church Str then Graaff-Reinet Rd, turn onto R75 to Moses Mabida taxi rank, Kirkwood (pick up & drop off) and return via the same route. Or alternatively via Addo taxi rank.
- 7.1.1.8. Uitenhage (Origin), Uitenhage (Destination) ecbrcwd375(3100L93100L900045813)a) From Durban Str Taxi Rank into Durban Str into Magennis Str into MelBrookes Ave cross the bridge into Matanzima Rd into Ponana Tini Rd into Zinto Str cross Pityana Str into Mondile Rd, join Ponana Tini Rd again and return via the same route.

b) From Durban Str Taxi Rank into Durban Str into Magennis Str into MelBrookes Ave cross the bridge into Matanzima Rd into Ponana Tini Rd into Mondile rd into Pilani Ntsiko Rd into Ngeyakhe Str into 1st Ave into Pilani Ntsiko Rd into Lawrence Vinqi Rd into Ponana Tini Rd and return via the same route.

c) From Durban Str Taxi Rank into Durban Str into Magennis Str into MelBrookes Ave cross the bridge into Matanzima Rd into Ponana Tini Rd into Mbengo Rd into Pilani Ntsiko Rd into Lawrence Vinqi into Ponana Tini Rd and return via the same route.

d) From Durban Str Taxi Rank into Durban Str into Magennis Str into MelBrooks Ave cross the bridge into

Matanzima Rd into Ponana Tini Rd into Mondile str into Makapa Str into Dlala Str into Ponana Tini Rd and return via the same route or

From Makapa Str into Nyanda Str into Nxarane Str cross Pityana Str into Ponana Tini Rd and return to Durban Str Taxi Rank.

1) AOECWDLB1368 2) L Ndoni 8512115542082 30

6) Uitenhage and District Taxi Association PO Box 1330, Uitenhage , Uitenhage , 6230

7.1.) Proposed List of Routes

7.1.1.) Minibus taxi-type service

 PO BOX 1785, MOSES MABIDA, KIRKWOOD, 6120 Uitenhage and District Taxi Association
 1 x 14 (Seating)
 Gazette Number: GGECWD265 (12 Aug 2017)

7.1.1.1. Uitenhage (Origin), Uitenhage (Destination) - ecbrcwd375(3100L93100L900045813)a) From Durban Str Taxi Rank into Durban Str into Magennis Str into MelBrookes Ave cross the bridge into Matanzima Rd into Ponana Tini Rd into Zinto Str cross Pityana Str into Mondile Rd, join Ponana Tini Rd again and return via the same route.

b) From Durban Str Taxi Rank into Durban Str into Magennis Str into MelBrookes Ave cross the bridge into Matanzima Rd into Ponana Tini Rd into Mondile rd into Pilani Ntsiko Rd into Ngeyakhe Str into 1st Ave into Pilani Ntsiko Rd into Lawrence Vingi Rd into Ponana Tini Rd and return via the same route.

c) From Durban Str Taxi Rank into Durban Str into Magennis Str into MelBrookes Ave cross the bridge into Matanzima Rd into Ponana Tini Rd into Mbengo Rd into Pilani Ntsiko Rd into Lawrence Vinqi into Ponana Tini Rd and return via the same route.

d) From Durban Str Taxi Rank into Durban Str into Magennis Str into MelBrooks Ave cross the bridge into Matanzima Rd into Ponana Tini Rd into Mondile str into Makapa Str into Dlala Str into Ponana Tini Rd and return via the same route or

From Makapa Str into Nyanda Str into Nxarane Str cross Pityana Str into Ponana Tini Rd and return to Durban Str Taxi Rank.

- 7.1.1.2. Uitenhage (Origin), Port Elizabeth (Destination) ecbrcwd378(3100L93100NP00045816)From Durban Str Taxi Rank, Uitenhage into Durban Str into Algoa Rd via Despatch join R75 then into Uitenhage Road via Kwamagxaki and Kwadwesi then into Govan Mbeki ave into Holland Str into Strand Str Taxi Rank, Port Elizabeth and return via the same route.
- 7.1.1.3. Uitenhage (Origin), Njoli Square (Nelson Mandela Rural) (Destination) ecbrcwd379(3100L93209UO00045817)From Durban Str Taxi Rank, Uitenhage into Durban Str into Algoa Rd via Despatch, join R75 into Ralo then into Koyana then into Njoli Square taxi rank and return via Daku Rd, Struandale Rd, Koyana Str and join R75 back to Durban Str Taxi Rank, Uitenhage.
- 7.1.1.4. Uitenhage (Origin), Uitenhage (Destination) ecbrcwd376(3100L93100L900045814)a) From Durban Str Taxi Rank into Durban Str into Magennis Rd into MelBrooks Rd into Matanzima Rd into Kama Str into Ngangelizwe into Ndlambe into Potao Str into Tshiwo Str into Phalo Str into Khozi into Hlungulu into Hintsa into Phalo Str into Matanzima Rd into Nkulu Str into Siwasa Str into Siwani into Tyhulu Str into Rayi Str into Relu Str joining Bucwa Str into Kwinana Str into Lindani Cresc then into Mabandla Square and return via the same route.

b) From Durban Str Taxi Rank into Durban Str into Magennis Rd into Melbrooks Rd into Matanzima Rd into Mabandla Rd into Bantom Str cross Bucwa Str then cross Nkohli Str then cross Zolile Nogcazi Str down into Bantom to the end of Tyok's ville, then into Helen Joseph into Philemon Kona into Fundam into Bucwa into Kwinana into Lindani Cresc into Mabandla Square and return via the same route.

- 7.1.1.5. Uitenhage (Origin), Kirkwood (Destination) ecbrcwd377(3100L931009Q10045815)From Durban Str Taxi Rank, Uitenhage into lower Drostdy join Caledon into Church Str then Graaff-Reinet Rd, turn onto R75 to Moses Mabida taxi rank, Kirkwood (pick up & drop off) and return via the same route. Or alternatively via Addo taxi rank.
- 7.1.1.6. Uitenhage (Origin), Uitenhage (Destination) ecbrcwd382(3100L93100L900045820)From Durban Str taxi rank into Caledon Str proceed into Market Str into Birds Str into John Str (pick up and drop off) proceed into Cuyler Str cross bridge to join Rocklands Rd (pick up and drop off) to Rocklands turn into Wide Horizon Rd and to all farms surroundings or proceed straight to Rocklands garage (pick up & drop off), proceed via Thornhill and all surroundings farms and via Fairview (pick up and drop off) proceed to St. Albans (pick up & drop off) and return via the same route.
- 7.1.1.7. Uitenhage (Origin), Umtata (Destination) ecbrcwd383(3100L93100L110045821)From Durban Str Taxi Rank, Uitenhage into Durban Str into Drostdy Rd into Caledon Str to Riebeeck Hoogte into Daniel Pienaar Rd into Addo Rd into Coega Rd join the N2 via Beaufort str taxi rank, Grahamstown (pick up & drop off) via Peddie (pick up & drop off) via Walker str taxi

⁴⁾ not available New OL

rank, King William's Town (pick up & drop off) via Main str, Bisho (pick up & drop off) via Butterworth via Main str, Komga (pick up & drop off) via Main str, Idutywa (pick up & drop off) straight into Mandela Dr into the taxi rank at York Rd, Umtata (pick up & drop off)and return via the same route.

7.1.1.8. Uitenhage (Origin), Graaff-Reinet (Destination) - ecbrcwd384(3100L931006B10045822)From Durban Str Taxi Rank, Uitenhage into Durban Str into Market Str into Caledon Str into Church Str join Graaff-Reinet Rd onto the R75 via Bricks Field str, Jansenville (pick up & drop off) to Goedhals Square, Graaff-Reinet (pick up & drop off) and return via the same route.

1) AOECWDLB1368 2) L Ndoni 8512115542082 31

- 4) not available New OL
- 6) Uitenhage and District Taxi Association PO Box 1330, Uitenhage , Uitenhage , 6230

3) PO BOX 1785, MOSES MABIDA, KIRKWOOD, 6120 Uitenhage and District Taxi Association
5) 1 x 14 (Seating)

Gazette Number: GGECWD265 (12 Aug 2017)

- 7.1.) Proposed List of Routes
- 7.1.1.) Minibus taxi-type service
- 7.1.1.1. Uitenhage (Origin), Graaff-Reinet (Destination) ecbrcwd384(3100L931006B10045822)From Durban Str Taxi Rank, Uitenhage into Durban Str into Market Str into Caledon Str into Church Str join Graaff-Reinet Rd onto the R75 via Bricks Field str, Jansenville (pick up & drop off) to Goedhals Square, Graaff-Reinet (pick up & drop off) and return via the same route.
- 7.1.1.2. Uitenhage (Origin), Umtata (Destination) ecbrcwd383(3100L93100L110045821)From Durban Str Taxi Rank, Uitenhage into Durban Str into Drostdy Rd into Caledon Str to Riebeeck Hoogte into Daniel Pienaar Rd into Addo Rd into Coega Rd join the N2 via Beaufort str taxi rank, Grahamstown (pick up & drop off) via Peddie (pick up & drop off) via Walker str taxi rank, King William's Town (pick up & drop off) via Main str, Bisho (pick up & drop off) via Butterworth via Main str, Komga (pick up & drop off) via Main str, Idutywa (pick up & drop off) straight into Mandela Dr into the taxi rank at York Rd, Umtata (pick up & drop off)and return via the same route.
- 7.1.1.3. Uitenhage (Origin), Njoli Square (Nelson Mandela Rural) (Destination) ecbrcwd379(3100L93209UO00045817)From Durban Str Taxi Rank, Uitenhage into Durban Str into Algoa Rd via Despatch, join R75 into Ralo then into Koyana then into Njoli Square taxi rank and return via Daku Rd, Struandale Rd, Koyana Str and join R75 back to Durban Str Taxi Rank, Uitenhage.
- 7.1.1.4. Uitenhage (Origin), Uitenhage (Destination) ecbrcwd382(3100L93100L900045820)From Durban Str taxi rank into Caledon Str proceed into Market Str into Birds Str into John Str (pick up and drop off) proceed into Cuyler Str cross bridge to join Rocklands Rd (pick up and drop off) to Rocklands turn into Wide Horizon Rd and to all farms surroundings or proceed straight to Rocklands garage (pick up & drop off), proceed via Thornhill and all surroundings farms and via Fairview (pick up and drop off) proceed to St. Albans (pick up & drop off) and return via the same route.
- 7.1.1.5. Uitenhage (Origin), Kirkwood (Destination) ecbrcwd377(3100L931009Q10045815)From Durban Str Taxi Rank, Uitenhage into lower Drostdy join Caledon into Church Str then Graaff-Reinet Rd, turn onto R75 to Moses Mabida taxi rank, Kirkwood (pick up & drop off) and return via the same route. Or alternatively via Addo taxi rank.
- 7.1.1.6. Uitenhage (Origin), Uitenhage (Destination) ecbrcwd376(3100L93100L900045814)a) From Durban Str Taxi Rank into Durban Str into Magennis Rd into MelBrooks Rd into Matanzima Rd into Kama Str into Ngangelizwe into Ndlambe into Potao Str into Tshiwo Str into Phalo Str into Khozi into Hlungulu into Hintsa into Phalo Str into Matanzima Rd into Nkulu Str into Siwasa Str into Siwani into Tyhulu Str into Rayi Str into Relu Str joining Bucwa Str into Kwinana Str into Lindani Cresc then into Mabandla Square and return via the same route.

b) From Durban Str Taxi Rank into Durban Str into Magennis Rd into Melbrooks Rd into Matanzima Rd into Mabandla Rd into Bantom Str cross Bucwa Str then cross Nkohli Str then cross Zolile Nogcazi Str down into Bantom to the end of Tyok's ville, then into Helen Joseph into Philemon Kona into Fundam into Bucwa into Kwinana into Lindani Cresc into Mabandla Square and return via the same route.

- 7.1.1.7. Uitenhage (Origin), Port Elizabeth (Destination) ecbrcwd378(3100L93100NP00045816)From Durban Str Taxi Rank, Uitenhage into Durban Str into Algoa Rd via Despatch join R75 then into Uitenhage Road via Kwamagxaki and Kwadwesi then into Govan Mbeki ave into Holland Str into Strand Str Taxi Rank, Port Elizabeth and return via the same route.
- 7.1.1.8. Uitenhage (Origin), Uitenhage (Destination) ecbrcwd375(3100L93100L900045813)a) From Durban Str Taxi Rank into Durban Str into Magennis Str into MelBrookes Ave cross the bridge into Matanzima Rd into Ponana Tini Rd into Zinto Str cross Pityana Str into Mondile Rd, join Ponana Tini Rd again and return via the same route.

b) From Durban Str Taxi Rank into Durban Str into Magennis Str into MelBrookes Ave cross the bridge into Matanzima Rd into Ponana Tini Rd into Mondile rd into Pilani Ntsiko Rd into Ngeyakhe Str into 1st Ave into Pilani Ntsiko Rd into Lawrence Vinqi Rd into Ponana Tini Rd and return via the same route.

From Durban Str Taxi Rank into Durban Str into Magennis Str into MelBrookes Ave cross the bridge into C) Matanzima Rd into Ponana Tini Rd into Mbengo Rd into Pilani Ntsiko Rd into Lawrence Vingi into Ponana Tini Rd and return via the same route.

From Durban Str Taxi Rank into Durban Str into Magennis Str into MelBrooks Ave cross the bridge into d) Matanzima Rd into Ponana Tini Rd into Mondile str into Makapa Str into Dlala Str into Ponana Tini Rd and return via the same route or

From Makapa Str into Nyanda Str into Nxarane Str cross Pityana Str into Ponana Tini Rd and return to Durban Str Taxi Rank

5) 1 x 15 (Seating)

ELIZABETH, 6201 PORT ELIZABETH AND

Gazette Number: GGECWD265 (12 Aug 2017)

DISTRICTS TAXI ASSOCIATION

- 1) AOECWDLB1368 2) NONO THOZAMILE MFIHLO 3) 27309 MNENGE STREET, SOWETO, PORT 6510265544082 55
- 4) not available New OL
- 6) PORT ELIZABETH AND DISTRICTS TAXI ASSOCIATION 801 CORNER HOUSE, MAIN STREET, PORT ELIZABETH, 6001
- 7.1.) Proposed List of Routes
- 7.1.1.) Minibus taxi-type service
- 7.1.1.1. Veeplaas (Nelson Mandela Rural) (Origin), Griffin Street Taxi Rank (Port Elizabeth) (Destination) ecbrcwd030(32007X320AG900045308)From Crown taxi rank, Koyana Str, Veeplaas along Koyana Str into Njoli Rd into Ntshekisa str into Commercial Rd into Govan Mbeki Ave into Griffen Str taxi rank And return via the same route or via Settlers freeway into Commercial Rd into Uitenhage Rd into Spondo Str into Soweto Square into Mbane str into Koyana Str to Crown taxi rank, Koyana Str.
- 7.1.1.2. KwaNoxolo (Nelson Mandela Rural) (Origin), Griffin Street Taxi Rank (Port Elizabeth) (Destination) ecbrcwd032(320079320AG900045309)From KwaNoxolo Township taxi rank into old Uitenhage Rd through Kleinskool, Main Rd, Missionvale into Uitenhage Rd into Commercial Rd, into Govan Mbeki Ave into Griffen Str taxi rank and return via Holland str onto Settlers Freeway into Commercial Rd into Uitenhage Rd, Main Rd, Missionvale, Kleinskool to KwaNoxolo taxi rank.
- 7.1.1.3. GOVAN MBEKI (PE-Central) (Origin), UPE (Urban) (Nelson Mandela Rural) (Destination) ecbrcwd042(332AG83209UN00045342)From Griffen str taxi rank, Holland Str into Govan Mbeki Ave onto Settlers freeway into Humewood Dr into 2nd Ave into College Campus, into 3rd Ave into Erasmus dr into Admirelity Dr into University Drive and turn at UPE Entrance and return via the same route.
- 7.1.1.4. Griffin Street Taxi Rank (Port Elizabeth) (Origin), Humansdorp (Destination) ecbrcwd062(320AG931008810045366)From Griffin Str taxi rank Holland Str into Govan Mbeki Ave onto Settlers Freeway, onto N2 via R330 to Hankey Main Rd taxi rank (pick up & drop off) proceed R330 to Meerblock taxi rank, Jeffreys Bay (pick up & drop off) back onto R330 onto R102 to Humansdorp taxi rank (pick up & drop off) and return via R102 onto N2 to Griffen Str taxi rank, Port Elizabeth.
- 7.1.1.5. MKWENKWE (KwaDwesi) (Origin), Griffin Street Taxi Rank (Port Elizabeth) (Destination) ecbrcwd046(332EVB320AG900045349)From Mkwenkwe str taxi rank, Kwadwesi along Mkwenkwe str cross Uitenhage rd into Ralo str into Bethelsdorp rd into Uitenhage rd into Commercial rd into Govan Mbeki Ave into Griffen str taxi rank and return via the same route.
- 7.1.1.6. MKWENKWE (KwaDwesi) (Origin), DURBAN (Korsten) (Destination) ecbrcwd047(332EVB332AQQ00045350)From Mkwenkwe str taxi rank, Kwadwesi along Mkwenkwe str cross Uitenhage rd into Ralo str into Bethelsdorp rd into Uitenhage rd into Chase str into Keeton str into Lindsay rd into Standford rd into Durban rd taxi rank, Korsten and return via the same route.
- 7.1.1.7. Griffin Street Taxi Rank (Port Elizabeth) (Origin), East London (Destination) ecbrcwd055(320AG931004U10045358)From Griffen Str taxi rank Holland Str into Govan Mbeki Avenue onto Settlers Freeway, N2 north via Colchester, via Grahamstown, via Beaufort Street taxi rank (drop off) via Peddie taxi rank (drop off) to Cathcart Str taxi rank, King William's Town (pick up & drop off) proceed onto N2 to Mdantsane, Qumza High Way taxi rank, East London (pick up & drop off) and return via the same route.
- 7.1.1.8. NJOLI (Kwazakhele) (Origin), Durban Metro (Destination) ecbrcwd056(332GEE21004R10045359)From Singlemen's Quarters taxi rank, Njoli Rd, Kwazakhele into Ntshekisa Str into Ferguson Rd into old Grahamstown rd onto N2 via Nanaga via Grahamstown via Peddie via King William's Town via Komga via Butterworth (drop off) via Idutywa (drop off), via Umtata Main rank, York rd (drop off & pick up) via Qumbu (drop off) via Mount Frere via Mount Ayliff via Kokstad via Hardin via Port Shepstone via Empangeni to Beria Str taxi rank, Durban (pick up & drop off) and return via the same route.

- 1) AOECWDLB1368 2) P M Dyafta 5210175687086 57
- 3) 53 VANDERKEMP STREET, ZWIDE, PORT ELIZABETH, 6201 PORT ELIZABETH UNCEDO SERVICE TAXI ASSOCIATION

- 4) not available New OL
- 5) 1 x 15 (Seating)
- 6) PORT ELIZABETH UNCEDO SERVICE TAXI ASSOCIATION Gazette Number: GGECWD265 (12 Aug 2017) P.O. Box 145, Main street, Port Elizabeth, 6001
- 7.1.) Proposed List of Routes
- 7.1.1.) Minibus taxi-type service
- 7.1.1.1. Njoli Square (Nelson Mandela Rural) (Origin), Khayelitsha (Khayelitsha) (Destination) ecbrcwd443(3209UO4200P910045899)From Njoli taxi rank, Kwazakhele alond Daku Rd, into Struandale Rd, into Ntshekisa Rd, into Uitenhage Rd onto the N2, via Humansdorp, via Plettenberg Bay, Skosana taxi rank, (drop off & pick up) via Knysna, Nelson Str taxi rank (drop off & pick up) via George, Cradock Str taxi rank (drop off & pick up) via Mosselbay, Bill Jeffrey Dr taxi rank (drop off & pick up) via Riversdale, via Riviersonderend, via Swellendam, via Caledon, via Grabouw via Somerset West proceed to the Khayelitsha taxi rank, Cape Town (drop off & pick up) and return via the same route.
- 7.1.1.2. Njoli Square (Nelson Mandela Rural) (Origin), Johannesburg Other (Johannesburg South) (Destination) ecbrcwd444(3209UO12059J10045901)From Njoli taxi rank, Kwazakhele down Daku Rd then onto the M17 into Addo Rd onto the N2 Freeway, then onto the R67 via Whittlesea taxi rank (drop off & pick up) via Queenstown, turn onto the N6 via Aliwal North, via Rouxville, via Smithfield, via Reddersburg, via Bloemfontein, via Kroonstad, via Ventersburg then proceed to the Park Station taxi rank, Johannesburg (drop off & pick up) and return via Colesburg, onto the N9, via Noupoort, via Middelburg, via Cradock then onto the N10 via Cookhouse, via Paterson, onto the N2, into Addo Rd, onto M17 then into Daku Rd to Njoli taxi rank, Kwazakhele, Port Elizabeth.
- 7.1.1.3. Njoli Square (Nelson Mandela Rural) (Origin), East London (Destination) ecbrcwd445(3209UO31004U10045902)From Njoli taxi rank, Kwazakhele down Daku Rd then onto the M17 into Addo Rd onto the N2 via Ncanaha onto the R72 via Alexandria taxi rank (drop off & pick up) via Kenton-on-sea taxi rank (drop off & pick up) via Port Alfred taxi rank (drop off & pick up) proceed to North Str taxi rank, East London (drop off & pick up) and return via the same route.
- 7.1.1.4. Njoli Square (Nelson Mandela Rural) (Origin), Umtata (Destination) ecbrcwd448(3209UO3100L110045905)From Njoli taxi rank, Kwazakhele down Daku Rd then onto the M17 into Addo Rd onto the N2 via Grahamstown, Raglan Str taxi rank (drop off & pick up) via Peddie taxi rank (drop off & pick up) via King William's Town, Market Square taxi rank (drop off & pick up) via Komga via Butterworth, Grubb Str taxi rank (drop off & pick up) then via Idutywa to Eagle Str taxi rank, Umtata (drop off & pick up) and return via the same route.
- 7.1.1.5. Port Elizabeth (Origin), Port Elizabeth (Destination) ecbrcwd434(3100NP3100NP00045883)From Ngonyama taxi rank, Motherwell into Ngonyama Rd into Maku Rd into Addo Rd onto the N2 turn left to city off ramp M4 turn left to Humewood then into University Rd proceed to UPE Entrance, Summerstrand (drop off only) and return via the same route.
- 7.1.1.6. Port Elizabeth (Origin), Port Elizabeth (Destination) ecbrcwd435(3100NP3100NP00045884)From Ngonyama taxi rank, Motherwell into Ngonyama Rd into Maku Rd into Addo Rd onto the N2 turn left to Kempston Rd off ramp up CJ Langenhoven Rd turn left to Greenacres Shopping Complex taxi rank and return via the same Route
- 7.1.1.7. Port Elizabeth (Origin), Port Elizabeth (Destination) ecbrcwd433(3100NP3100NP00045881)From Ngonyama taxi rank, Motherwell into Ngonyama Rd into Maku Rd into Addo Rd onto the N2 turn left to Kempston Rd off ramp up CJ Langenhoven Rd into Cape Rd into William Moffett Rd into Buffelsfontein Rd proceed till end of the Road at the Chinese Shop (Mount Pleasant) and return via the same route.
- 7.1.1.8. Port Elizabeth (Origin), Port Elizabeth (Destination) ecbrcwd428(3100NP3100NP00045875)From NU2 taxi rank, Motherwell turn into Ngonyama Rd, then into Maku Rd into Addo Rd into NU2, turn left to city off ramp M4 to Sidon Str into Darling Str into Govan Mbeki Ave, turn into Cawood Str, North End and return via the same route.
- 7.1.1.9. Port Elizabeth (Origin), Uitenhage (Destination) ecbrcwd429(3100NP3100L900045876)From Njoli Square taxi rank, Kwazakhele up Daku Rd, into Struandale Rd into Spondo Str into Uitenhage Rd via Despatch then join Algoa Rd turn into Drostdy Str into Constitution Rd taxi rank, Uitenhage and return via Kwamagxaki Ralo Str then Koyana Str into Njoli Rd to Njoli Square taxi rank.
- 1) AOECWDLB1368 2) SHUAIB ABADER 8201195236084 63
- 4) not available New OL
- 6)
- 7.1.) Proposed List of Routes

3) 19 AMELIA STREET, GELVANDALE, PORT ELIZABETH, 6020
5) 1 x 4 (Seating)
Gazette Number: GGECWD265 (12 Aug 2017)

7.1.1.) Metered taxi

7.1.1.1. Area of Operation - FROM POINTS SITUATED WITHIN THE NELSON MANDELA METROPOLITAN AREA OF PORT ELIZABETH TO POINTS SITUATED WITHIN THE PROVINCE OF THE EASTERN CAPE AND RETURN. -ECBRCWDMCAB002(ECECBRCWDMCAB0128722)FROM POINTS SITUATED WITHIN THE NELSON MANDELA METROPOLITAN AREA OF PORT ELIZABETH TO POINTS SITUATED WITHIN THE PROVINCE OF THE EASTERN CAPE AND RETURN.

3) 19 AMELIA STREET, GELVANDALE, PORT

GGECWD265 (12 Aug 2017)

ELIZABETH, 6020

5) 1 x 4 (Seating)

Gazette Number:

1) AOECWDLB1368 2) SHUAIB ABADER 8201195236084 64

- 4) not available New OL
- 6)

7.1.) Proposed List of Routes

- 7.1.1.) Metered taxi
- 7.1.1.1. Area of Operation FROM POINTS SITUATED WITHIN THE NELSON MANDELA METROPOLITAN AREA OF PORT ELIZABETH TO POINTS SITUATED WITHIN THE PROVINCE OF THE EASTERN CAPE AND RETURN. -ECBRCWDMCAB002(ECECBRCWDMCAB0128722)FROM POINTS SITUATED WITHIN THE NELSON MANDELA METROPOLITAN AREA OF PORT ELIZABETH TO POINTS SITUATED WITHIN THE PROVINCE OF THE EASTERN CAPE AND RETURN.

1) AOECWDLB1368 2) AW HANSE 8203045446087 87	3) 9 BYRON ROAD, KENSINGTON, PORT ELIZABETH, 6001 NORTHERN AREAS TAXI ASSOCIATION
4) not available New OL	5) 1 x 15 (Seating)
6) NORTHERN AREAS TAXI ASSOCIATION 64 De Grass street Bethelsdorn ext 21 Port Elizabeth 6051	Gazette Number: GGECWD265 (12 Aug 2017)

7.1.) Proposed List of Routes

or

- 7.1.1.) Minibus taxi-type service
- 7.1.1.1. Port Elizabeth (Origin), Port Elizabeth (Destination) ecbrcwd308(3100NP3100NP00045723)From Bloemendal Extensions 21, 23, 27, 28, 31, 32 into William Slammert Str into Soudien Rd into Rensburg Str proceed to Stanford Rd, Salt Lake taxi rank, via Windvogel terminus via Baatjies Str to Gelvan Terminus, Kobus Rd into Springbok Str into Beetlestone Rd into Stanford Rd into Ablett Str taxi rank, Korsten then into Highfield Rd into Cottrell Str into Stanford Rd into Harrower Rd into Govan Mbeki Ave into Strand Str taxi rank or

from Harrower Rd into Fettes Rd into Theale Str then into Govan Mbeki ave into Strand Str taxi rank return via the same route

or return via Strand str into Govan Mbeki Ave into Uitenhage Rd in Kempston Rd into Standford Rd.

7.1.1.2. Port Elizabeth (Origin), Port Elizabeth (Destination) - ecbrcwd311(3100NP3100NP00045726)From Vista University, Old Uitenhage Rd into Bethelsdorp Rd, into Dyke Rd into St Leonards Dr into Rottingdean Str into Ditchling into Chase str into Ablett Str taxi rank, Korsten then into Highfield Rd into Cottrell Str into Stanford Rd into Harrower Rd into Govan Mbeki Ave into Strand Str taxi rank

from Harrower Rd into Fettes Rd into Theale Str then into Govan Mbeki ave into Strand Str taxi rank return via the same route

or return via Strand str into Govan Mbeki Ave into Uitenhage Rd in Kempston Rd into Standford Rd.

7.1.1.3. Port Elizabeth (Origin), Humansdorp (Destination) - ecbrcwd312(3100NP31008810045727)From Strand Str Taxi Terminus into Govan Mbeki Ave onto the N2 Freeway into Old Cape Rd via Thornhill Railway Station (pick up & drop off), via Block Terminus, Jeffreys Bay (pick up & drop off) and then proceed to Humansdorp Taxi Rank (drop off only) and return via the same route. or

return via Thornhill cross the N2 Freeway to Loerie taxi rank (drop off & pick up) and then proceed to Hankey and Patensie taxi ranks (pick up & drop off) and return via the same route.

7.1.1.4. Port Elizabeth (Origin), Port Elizabeth (Destination) - ecbrcwd309(3100NP3100NP00045724)From Kleinskool Main Rd (Café) into Rensburg Str into Soudien Rd into Rensburg Str proceed to Stanford Rd, Salt Lake taxi rank, via Windvogel terminus via Baatjies Str to Gelvan Terminus, Kobus Rd into Springbok Str into Beetlestone Rd into Stanford Rd into Ablett Str taxi rank, Korsten then into Highfield Rd into Cottrell Str into Stanford Rd into Harrower Rd into Govan Mbeki Ave into Strand Str taxi rank or

from Harrower Rd into Fettes Rd into Theale Str then into Govan Mbeki ave into Strand Str taxi rank return via the same route

or return via Strand str into Govan Mbeki Ave into Uitenhage Rd in Kempston Rd into Standford Rd.

7.1.1.5. Port Elizabeth (Origin), Port Elizabeth (Destination) - ecbrcwd310(3100NP3100NP00045725)From Booysens Park Shopping Centre, Booysens Park Dr into Stanford Rd, Salt Lake taxi rank, via Windvogel terminus via Baatjies Str to Gelvan Terminus, Kobus Rd into Springbok Str into Beetlestone Rd into Stanford Rd into Ablett Str taxi rank, Korsten then into Highfield Rd into Cottrell Str into Stanford Rd into Harrower Rd into Govan Mbeki Ave into Strand Str taxi rank or

from Harrower Rd into Fettes Rd into Theale Str then into Govan Mbeki ave into Strand Str taxi rank return via the same route

ASSOCIATION

5) 1 x 15 (Seating)

3) 24 MBOLEKWA STREET, ZWIDE, PORT ELIZABETH, 6201 PORT ELIZABETH AND DISTRICTS TAXI

Gazette Number: GGECWD265 (12 Aug 2017)

or return via Strand str into Govan Mbeki Ave into Uitenhage Rd in Kempston Rd into Standford Rd.

1) AOECWDLB1369 2) XW Geleba 6606205827080 10

- 4) not available New OL
- PORT ELIZABETH AND DISTRICTS TAXI ASSOCIATION 801 CORNER HOUSE, MAIN STREET, PORT ELIZABETH, 6001
- 7.1.) Proposed List of Routes
- 7.1.1) Minibus taxi tuna sanuisa
- 7.1.1.) Minibus taxi-type service
- 7.1.1.1. NJOLI (Kwazakhele) (Origin), Engcobo (Destination) ecbrcwd058(332GEE31005D10045362)From Singlemen's Quarters taxi rank, Njoli rd, Kwazakhele into Ntshekisa Str into Ferguson Rd into old Grahamstown Rdn into Baxter Rd into Burman Rd onto N2 via Nanaga via Grahamstown, via Fort Beaufort via Seymour via Whittlesea via Queenstown via Cofimvaba to Engcobo High str taxi rank (pick up & drop off) and return via the same route.
- 7.1.1.2. NJOLI (Kwazakhele) (Origin), Durban Metro (Destination) ecbrcwd056(332GEE21004R10045359)From Singlemen's Quarters taxi rank, Njoli Rd, Kwazakhele into Ntshekisa Str into Ferguson Rd into old Grahamstown rd onto N2 via Nanaga via Grahamstown via Peddie via King William's Town via Komga via Butterworth (drop off) via Idutywa (drop off), via Umtata Main rank, York rd (drop off & pick up) via Qumbu (drop off) via Mount Frere via Mount Ayliff via Kokstad via Hardin via Port Shepstone via Empangeni to Beria Str taxi rank, Durban (pick up & drop off) and return via the same route.
- 7.1.1.3. Griffin Street Taxi Rank (Port Elizabeth) (Origin), East London (Destination) ecbrcwd055(320AG931004U10045358)From Griffen Str taxi rank Holland Str into Govan Mbeki Avenue onto Settlers Freeway, N2 north via Colchester, via Grahamstown, via Beaufort Street taxi rank (drop off) via Peddie taxi rank (drop off) to Cathcart Str taxi rank, King William's Town (pick up & drop off) proceed onto N2 to Mdantsane, Qumza High Way taxi rank, East London (pick up & drop off) and return via the same route.
- 7.1.1.4. KwaNoxolo (Nelson Mandela Rural) (Origin), Griffin Street Taxi Rank (Port Elizabeth) (Destination) ecbrcwd032(320079320AG900045309)From KwaNoxolo Township taxi rank into old Uitenhage Rd through Kleinskool, Main Rd, Missionvale into Uitenhage Rd into Commercial Rd, into Govan Mbeki Ave into Griffen Str taxi rank and return via Holland str onto Settlers Freeway into Commercial Rd into Uitenhage Rd, Main Rd, Missionvale, Kleinskool to KwaNoxolo taxi rank.
- 7.1.1.5. Veeplaas (Nelson Mandela Rural) (Origin), Griffin Street Taxi Rank (Port Elizabeth) (Destination) ecbrcwd030(32007X320AG900045308)From Crown taxi rank, Koyana Str, Veeplaas along Koyana Str into Njoli Rd into Ntshekisa str into Commercial Rd into Govan Mbeki Ave into Griffen Str taxi rank And return via the same route or via Settlers freeway into Commercial Rd into Uitenhage Rd into Spondo Str into Soweto Square into Mbane str into Koyana Str to Crown taxi rank, Koyana Str.
- 7.1.1.6. NU6 Motherwell (Nelson Mandela Rural) (Origin), Griffin Street Taxi Rank (Port Elizabeth) (Destination) ecbrcwd038(3209UR320AG900045315)From NU6 taxi rank, Weza Str, Motherwell into Nzunga Str onto M17 into old Grahamstown Rd through Swartkops, onto N2 freeway through to Griffen Str taxi rank and return via M17 into Nzunga Str into Weza Str into Nyara str into Kaulela Str into Tyityaba Str into Nkcembe Str to Xhama str taxi rank, N12, Motherwell.
- 7.1.1.7. Njoli Square (Nelson Mandela Rural) (Origin), Griffin Street Taxi Rank (Port Elizabeth) (Destination) ecbrcwd021(3209UO320AG900045298)From Njoli Square, Kwazakhele along Njoli Rd into Ntshekisa Str into
 Commercial Rd,
 Govan Mbeki Ave to Griffen Str Taxi Rank and return via Holland Str into Govan Mbeki
 Ave onto Settlers Freeway into Burman Road into Old Grahamstown Rd into Ferguson
 via Mendi Rd into Ngesi str into Ntshekisa Rd into Njoli Road to Njoli Square,Kwazakhele.
- 7.1.1.8. Soweto-on-Sea (Nelson Mandela Rural) (Origin), DURBAN (Korsten) (Destination) ecbrcwd026(3200D9332AQQ00045304)From Soweto taxi rank, Johnson Rd, Zwide along Johnson Road into Koyana Str into Spondo Str into Uitenhage Rd into Chase Str into Keeton Str into Lindsay Rd into Standford Rd into Durban Rd taxi rank, Korsten and return via the same route.

 49 Chalumna Street, NU 5 SWARTKOPS VALLEY, PORT ELIZABETH, 6210 PORT ELIZABETH AND

Gazette Number: GGECWD265 (12 Aug 2017)

DISTRICTS TAXI ASSOCIATION

5) 1 x 15 (Seating)

- 1) AOECWDLB1369 2) PZ VICE 6406305655089 31
- 4) not available New OL
- 6) PORT ELIZABETH AND DISTRICTS TAXI ASSOCIATION 801 CORNER HOUSE, MAIN STREET, PORT ELIZABETH, 6001
- 7.1.) Proposed List of Routes
- 7.1.1.) Minibus taxi-type service
- 7.1.1.1. Veeplaas (Nelson Mandela Rural) (Origin), DURBAN (Korsten) (Destination) ecbrcwd029(32007X332AQQ00045307)From Crown taxi rank, Koyana Str, Veeplaas along Koyana Str into Spondo Str into Uitenhage Rd into Chase Str into Keeton Str into Lindsay Rd into Standford Rd into Durban Rd taxi rank, Korsten and return via the same route.
- 7.1.1.2. NU6 Motherwell (Nelson Mandela Rural) (Origin), Griffin Street Taxi Rank (Port Elizabeth) (Destination) ecbrcwd038(3209UR320AG900045315)From NU6 taxi rank, Weza Str, Motherwell into Nzunga Str onto M17 into old Grahamstown Rd through Swartkops, onto N2 freeway through to Griffen Str taxi rank and return via M17 into Nzunga Str into Weza Str into Nyara str into Kaulela Str into Tyityaba Str into Nkcembe Str to Xhama str taxi rank, N12, Motherwell.
- 7.1.1.3. Griffin Street Taxi Rank (Port Elizabeth) (Origin), Mount Pleasant B(Urban) (Nelson Mandela Rural) (Destination) ecbrcwd044(320AG93209US00045347)From Griffen Str taxi rank, Holland Str into Govan Mbeki Ave onto Settlers freeway into Walmer Boulevard into 5th Ave into Villiers Rd into 6th Ave into Main Road (Walmer) into William Moffat Str into Harold Str (Charlo) into Walter Rd into Buffelsfontein Rd (Mount Pleasant) into Athlone Str into Cyrill Str taxi rank and return via High Str same route or Buffelsfontein, Walmer Boulevard, onto Settlers freeway, Strand Str to Griffen Str taxi rank.
- 7.1.1.4. GOVAN MBEKI (PE-Central) (Origin), UPE (Urban) (Nelson Mandela Rural) (Destination) ecbrcwd042(332AG83209UN00045342)From Griffen str taxi rank, Holland Str into Govan Mbeki Ave onto Settlers freeway into Humewood Dr into 2nd Ave into College Campus, into 3rd Ave into Erasmus dr into Admirelity Dr into University Drive and turn at UPE Entrance and return via the same route.
- 7.1.1.5. Griffin Street Taxi Rank (Port Elizabeth) (Origin), Walmer (Nelson Mandela Rural) (Destination) ecbrcwd045(320AG93200CH00045348)From Griffen Str taxi rank, Holland Str into Govan Mbeki Ave into Russell Rd via Cape Rd into Target Kloof Str into River Rd into 8th Ave into Main Road (Walmer) into 9th Ave cross Heugh Rd into Fountain Str to Fountain Str taxi rank and return via the same route, or via Heugh Rd into 6th Ave into Target Kloof, into Cape Rd, Russell Rd to Griffen Str taxi rank.
- 7.1.1.6. Griffin Street Taxi Rank (Port Elizabeth) (Origin), East London (Destination) ecbrcwd055(320AG931004U10045358)From Griffen Str taxi rank Holland Str into Govan Mbeki Avenue onto Settlers Freeway, N2 north via Colchester, via Grahamstown, via Beaufort Street taxi rank (drop off) via Peddie taxi rank (drop off) to Cathcart Str taxi rank, King William's Town (pick up & drop off) proceed onto N2 to Mdantsane, Qumza High Way taxi rank, East London (pick up & drop off) and return via the same route.
- 7.1.1.7. NJOLI (Kwazakhele) (Origin), Engcobo (Destination) ecbrcwd058(332GEE31005D10045362)From Singlemen's Quarters taxi rank, Njoli rd, Kwazakhele into Ntshekisa Str into Ferguson Rd into old Grahamstown Rdn into Baxter Rd into Burman Rd onto N2 via Nanaga via Grahamstown, via Fort Beaufort via Seymour via Whittlesea via Queenstown via Cofimvaba to Engcobo High str taxi rank (pick up & drop off) and return via the same route.
- 7.1.1.8. Griffin Street Taxi Rank (Port Elizabeth) (Origin), Humansdorp (Destination) ecbrcwd062(320AG931008810045366)From Griffin Str taxi rank Holland Str into Govan Mbeki Ave onto Settlers Freeway, onto N2 via R330 to Hankey Main Rd taxi rank (pick up & drop off) proceed R330 to Meerblock taxi rank, Jeffreys Bay (pick up & drop off) back onto R330 onto R102 to Humansdorp taxi rank (pick up & drop off) and return via R102 onto N2 to Griffen Str taxi rank, Port Elizabeth.

1) AOECWDLB1369 2 33	2) EMMANUEL HAPPY-BOY SHEZI 6812155377080	3) 7 AVALON, PIER	R STREET, SOUTH END, 6000	
4) not available	New OL	5) 1 x 4 (Seating)		
6)		Gazette Number:	GGECWD265 (12 Aug 2017)	
7.1.) Proposed List of Routes				
7.1.1.) Metered taxi				

7.1.1.1. Area of Operation - FROM POINTS SITUATED WITHIN THE NELSON MANDELA METROPOLITAN AREA OF PORT ELIZABETH TO POINTS SITUATED WITHIN THE PROVINCE OF THE EASTERN CAPE AND RETURN. -

ECBRCWDMCAB002(ECECBRCWDMCAB0128722)FROM POINTS SITUATED WITHIN THE NELSON MANDELA METROPOLITAN AREA OF PORT ELIZABETH TO POINTS SITUATED WITHIN THE PROVINCE OF THE EASTERN CAPE AND RETURN.

- 1) AOECWDLB13692) Gareth Brian Moses 8008235062085
403) 10 Gumpert Street, Schauderville, Port Elizabeth, 6020
NORWICH LONG DISTANCE TAXI ASSOCIATION4) LECWDLB75290Additional Authority5) 1 x 15 (Seating)
- 6) NORWICH LONG DISTANCE TAXI ASSOCIATION PO BOX Gazette Number: GGECWD265 (12 Aug 2017) 22078, MAIN STREET, PORT ELIZABETH, 6001
- 7.1.) Proposed List of Routes

- 7.1.1.1. Norwich (Nelson Mandela Rural) (Origin), Upington (Destination) ecbrcwd206(3209UM9100LS10045598)From Norwich Taxi Rank into Strand Str into Victoria Quay into Manchester Str, into Govan Mbeki Ave, to Uitenhage Rd into Despatch then via Constitution taxi rank, Uitenhage, via Springbok str, Jansenville (R75)(pick up & drop off), via taxi rank on corner of Narsing & Snowdrop Str, Graaff-Reinet (R63), via Middelburg station(N9) via De Aar station (N10), via Britstown (N10), via Prieska (N10), to Good Hope taxi rank, Upington (pick up & drop off) and return via the same route.
- 7.1.1.2. Norwich (Nelson Mandela Rural) (Origin), Cradock (Destination) ecbrcwd203(3209UM31003H10045594)From Norwich Taxi Rank into Strand Str into Victoria Quay into Manchester Str, into Govan Mbeki Ave onto N2 via Colchester, via Paterson rank (pick up & drop off), via Cookhouse Station (pick up & drop off) via Norwich Long Distance Taxi Rank, Francis Str, Somerset East (pick up & drop off) to Beeren Str taxi rank, Cradock (pick up & drop off) and return via the same route.
- 7.1.1.3. Norwich (Nelson Mandela Rural) (Origin), East London Taxi City Rank (Destination) ecbrcwd204(3209UM30013F10045595)From Norwich Taxi Rank into Strand Str into Victoria Quay into Manchester Str, into Govan Mbeki Ave, onto N2 north via Colchester, Grahamstown, Peddie, King William's Town to East London City Taxi Rank (drop off only) and return via the same route.
- 7.1.1.4. Norwich (Nelson Mandela Rural) (Origin), Cape Town CBD (City of Cape Town) (Destination) ecbrcwd200(3209UM4209SS10045590)From Norwich taxi rank into Strand Str into Victoria Quay, into Manchester Str, into Govan Mbeki Ave into Mount Rd, onto the N2 via Kareedouw (pick up & drop off) via Canvada Str bus shelters, Joubertina (pick up & drop off) via Krakeel via Louterwater (pick up & drop off) via Misgund (pick up & drop off) via Haarlem (pick up & drop off) via Avontuur (pick up & drop off) via Uniondale (R62) (pick up & drop off) via Dysselsdorp (N12) via Springbok Avenue Circle, Oudtshoorn (pick up & drop off) via Calitzdorp (R62) via Ladismith via Barrydale via Montagu via Ashton (N15) via Robertson via Worcester (N1) via Paarl to Belhar taxi rank on the corner of Alabama & Hanover Str, Cape Town (pick up & drop off) and return via the same route.
- 7.1.1.5. Norwich (Nelson Mandela Rural) (Origin), Middelburg EC (Destination) ecbrcwd202(3209UM3100DM10045592)From Norwich Taxi Rank into Strand Str into Victoria Quay into Manchester Str, into Govan Mbeki Ave via Uitenhage Rd to Despatch, Constitution taxi rank, Uitenhage (pick up & drop off), Glenconnor (R75), via Springbok Str, Jansenville (pick up & drop off) via taxi rank on corner of Narsing & Snowdrop Str, Graaff-Reinet (pick up & drop off) onto N9 to Middelburg Station (pick up & drop off) and return via the same route.
- 7.1.1.6. Norwich (Nelson Mandela Rural) (Origin), Missionvale (Nelson Mandela Rural) (Destination) ecbrcwd196(3209UM32007W00045584)From Norwich rank along Strand Str into Russell Rd into Govan Mbeki Ave into Uitenhage Rd into Commercial Rd into Uitenhage Rd into Dyke Rd into Rottingdean Rd into St. Leonards Rd into Dyke Road into Old Bethelsdorp Rd into Old Uitenhage Rd (Missionvale) to bus shelters at Vista University and return via the same route.
- 7.1.1.7. Norwich (Nelson Mandela Rural) (Origin), Seaview (Seaview) (Destination) ecbrcwd195(3209UM32001J00045583)From Norwich rank along Strand Str into M9 into Walmer Boulevard into Fifth Ave, into Villiers Rd into Sixth Ave into Main Rd (Walmer) into 17th Ave into Harold Str (Charlo) into Walter Rd into Buffelsfontein Rd (Mount Pleasant) into Seaview Rd into Old Seaview Road Bus shelters and return via the same route.
- 7.1.1.8. Norwich (Nelson Mandela Rural) (Origin), Cape Town CBD (City of Cape Town) (Destination) ecbrcwd199(3209UM4209SS10045588)From Norwich Taxi Rank into Strand Str into Victoria Quay, into Manchester Str, into Govan Mbeki Ave into Mount Rd onto the N2, via Humansdorp Taxi Rank (drop off & pick up) via the New Horizons taxi rank, Plettenberg Bay (drop off & pick up) via Knysna Taxi Rank in Nelson Street (drop off & pick up) via Norwich Taxi Rank, St. Marks Square, George (pick up & drop off) via Mossel Bay Taxi rank in Bill Jeffrey Dr (pick up & drop off) to Belhar taxi rank on the corner of Alabama & Hanover Str, Cape Town (pick up & drop off) and return via the same route.
- 7.1.1.9. Norwich (Nelson Mandela Rural) (Origin), Uitenhage (Destination) ecbrcwd194(3209UM3100L900045581)From Norwich rank along Strand Street into Russell Rd, into Govan Mbeki Ave, Along Commercial Rd, into Uitenhage Rd, into Dyke Rd, into Old Uitenhage Rd, into Constitution rank, Uitenhage and return via the same route.

^{7.1.1.)} Minibus taxi-type service

7.2.) Current List of Routes

7.2.1.) Minibus taxi-type service

- 7.2.1.1. Norwich (Nelson Mandela Rural) (Origin), Uitenhage (Destination) ecbrcwd194(3209UM3100L900045581)From Norwich rank along Strand Street into Russell Rd. into Govan Mbeki Ave. Along Commercial Rd. into Uitenhage Rd. into Dyke Rd, into Old Uitenhage Rd, into Constitution rank, Uitenhage and return via the same route.
- 7.2.1.2. Norwich (Nelson Mandela Rural) (Origin), Seaview (Seaview) (Destination) ecbrcwd195(3209UM32001J00045583)From Norwich rank along Strand Str into M9 into Walmer Boulevard into Fifth Ave, into Villiers Rd into Sixth Ave into Main Rd (Walmer) into 17th Ave into Harold Str (Charlo) into Walter Rd into Buffelsfontein Rd (Mount Pleasant) into Seaview Rd into Old Seaview Road Bus shelters and return via the same route.
- 7.2.1.3. Norwich (Nelson Mandela Rural) (Origin), Cape Town CBD (City of Cape Town) (Destination) ecbrcwd199(3209UM4209SS10045588)From Norwich Taxi Rank into Strand Str into Victoria Quay, into Manchester Str. into Govan Mbeki Ave into Mount Rd onto the N2, via Humansdorp Taxi Rank (drop off & pick up) via the New Horizons taxi rank, Plettenberg Bay (drop off & pick up) via Knysna Taxi Rank in Nelson Street (drop off & pick up) via Norwich Taxi Rank, St. Marks Square, George (pick up & drop off) via Mossel Bay Taxi rank in Bill Jeffrey Dr (pick up & drop off) to Belhar taxi rank on the corner of Alabama & Hanover Str, Cape Town (pick up & drop off) and return via the same route.
- 7.2.1.4. Norwich (Nelson Mandela Rural) (Origin), Cape Town CBD (City of Cape Town) (Destination) ecbrcwd200(3209UM4209SS10045590)From Norwich taxi rank into Strand Str into Victoria Quay, into Manchester Str. into Govan Mbeki Ave into Mount Rd, onto the N2 via Kareedouw (pick up & drop off) via Canvada Str bus shelters, Joubertina (pick up & drop off) via Krakeel via Louterwater (pick up & drop off) via Misgund (pick up & drop off) via Haarlem (pick up & drop off) via Avontuur (pick up & drop off) via Uniondale (R62) (pick up & drop off) via De Rust (R339) (pick up & drop off) via Dysselsdorp (N12) via Springbok Avenue Circle, Oudtshoorn (pick up & drop off) via Calitzdorp (R62) via Ladismith via Barrydale via Montagu via Ashton (N15) via Robertson via Worcester (N1) via Paarl to Belhar taxi rank on the corner of Alabama & Hanover Str, Cape Town (pick up & drop off) and return via the same route.
- 7.2.1.5. Norwich (Nelson Mandela Rural) (Origin), Missionvale (Nelson Mandela Rural) (Destination) ecbrcwd196(3209UM32007W00045584)From Norwich rank along Strand Str into Russell Rd into Govan Mbeki Ave into Uitenhage Rd into Commercial Rd into Uitenhage Rd into Dyke Rd into Rottingdean Rd into St. Leonards Rd into Dyke Road into Old Bethelsdorp Rd into Old Uitenhage Rd (Missionvale) to bus shelters at Vista University and return via the same route.
- 7.2.1.6. Norwich (Nelson Mandela Rural) (Origin), Middelburg EC (Destination) ecbrcwd202(3209UM3100DM10045592)From Norwich Taxi Rank into Strand Str into Victoria Quay into Manchester Str, into Govan Mbeki Ave via Uitenhage Rd to Despatch, Constitution taxi rank, Uitenhage (pick up & drop off), Glenconnor (R75), via Springbok Str. Jansenville (pick up & drop off) via taxi rank on corner of Narsing & Snowdrop Str, Graaff-Reinet (pick up & drop off) onto N9 to Middelburg Station (pick up & drop off) and return via the same route.
- 7.2.1.7. Norwich (Nelson Mandela Rural) (Origin), Cradock (Destination) ecbrcwd203(3209UM31003H10045594)From Norwich Taxi Rank into Strand Str into Victoria Quay into Manchester Str, into Govan Mbeki Ave onto N2 via Colchester, via Paterson rank (pick up & drop off), via Cookhouse Station (pick up & drop off) via Norwich Long Distance Taxi Rank, Francis Str, Somerset East (pick up & drop off) to Beeren Str taxi rank, Cradock (pick up & drop off) and return via the same route.
- 3) 10 Gumpert Street, Schauderville, Port Elizabeth, 6020 1) AOECWDLB1369 2) Gareth Brian Moses 8008235062085 41
- 4) not available New OL

NORWICH LONG DISTANCE TAXI ASSOCIATION 5) 1 x 15 (Seating)

GGECWD265 (12 Aug 2017)

6) NORWICH LONG DISTANCE TAXI ASSOCIATION PO BOX Gazette Number: 22078, MAIN STREET, PORT ELIZABETH, 6001

- 7.1.1.) Minibus taxi-type service
- 7.1.1.1. Norwich (Nelson Mandela Rural) (Origin), Cape Town CBD (City of Cape Town) (Destination) ecbrcwd200(3209UM4209SS10045590)From Norwich taxi rank into Strand Str into Victoria Quay, into Manchester Str, into Govan Mbeki Ave into Mount Rd, onto the N2 via Kareedouw (pick up & drop off) via Canvada Str bus shelters, Joubertina (pick up & drop off) via Krakeel via Louterwater (pick up & drop off) via Misgund (pick up & drop off) via Haarlem (pick up & drop off) via Avontuur (pick up & drop off) via Uniondale (R62) (pick up & drop off) via De Rust (R339) (pick up & drop off) via Dysselsdorp (N12) via Springbok Avenue Circle, Oudtshoorn (pick up & drop off) via Calitzdorp (R62) via Ladismith via Barrydale via Montagu via Ashton (N15) via Robertson via Worcester (N1) via Paarl to Belhar taxi rank on the corner of Alabama & Hanover Str, Cape Town (pick up & drop off) and return via the same route.
- 7.1.1.2. Norwich (Nelson Mandela Rural) (Origin), East London Taxi City Rank (Destination) ecbrcwd204(3209UM30013F10045595)From Norwich Taxi Rank into Strand Str into Victoria Quay into Manchester Str,

^{7.1.)} Proposed List of Routes

into Govan Mbeki Ave, onto N2 north via Colchester, Grahamstown, Peddie, King William's Town to East London City Taxi Rank (drop off only) and return via the same route.

- 7.1.1.3. Norwich (Nelson Mandela Rural) (Origin), Greenacres (Nelson Mandela Rural) (Destination) ecbrcwd197(3209UM3209PF00045585)From Norwich rank along Strand Str into Baakens str into Whites str into Rink str into Cape rd into Hospitaal str into Buckingham str into Mount rd into Cape rd into Greyville str into Rink str to Greenacres taxi rank and return via the same route.
- 7.1.1.4. Norwich (Nelson Mandela Rural) (Origin), Cape Town CBD (City of Cape Town) (Destination) ecbrcwd199(3209UM4209SS10045588)From Norwich Taxi Rank into Strand Str into Victoria Quay, into Manchester Str, into Govan Mbeki Ave into Mount Rd onto the N2, via Humansdorp Taxi Rank (drop off & pick up) via the New Horizons taxi rank, Plettenberg Bay (drop off & pick up) via Knysna Taxi Rank in Nelson Street (drop off & pick up) via Norwich Taxi Rank, St. Marks Square, George (pick up & drop off) via Mossel Bay Taxi rank in Bill Jeffrey Dr (pick up & drop off) to Belhar taxi rank on the corner of Alabama & Hanover Str, Cape Town (pick up & drop off) and return via the same route.
- 7.1.1.5. Norwich (Nelson Mandela Rural) (Origin), Seaview (Seaview) (Destination) ecbrcwd195(3209UM32001J00045583)From Norwich rank along Strand Str into M9 into Walmer Boulevard into Fifth Ave, into Villiers Rd into Sixth Ave into Main Rd (Walmer) into 17th Ave into Harold Str (Charlo) into Walter Rd into Buffelsfontein Rd (Mount Pleasant) into Seaview Rd into Old Seaview Road Bus shelters and return via the same route.
- 7.1.1.6. Norwich (Nelson Mandela Rural) (Origin), Missionvale (Nelson Mandela Rural) (Destination) ecbrcwd196(3209UM32007W00045584)From Norwich rank along Strand Str into Russell Rd into Govan Mbeki Ave into Uitenhage Rd into Commercial Rd into Uitenhage Rd into Dyke Rd into Rottingdean Rd into St. Leonards Rd into Dyke Road into Old Bethelsdorp Rd into Old Uitenhage Rd (Missionvale) to bus shelters at Vista University and return via the same route.
- 7.1.1.7. Norwich (Nelson Mandela Rural) (Origin), UPE (Urban) (Nelson Mandela Rural) (Destination) ecbrcwd191(3209UM3209UN00045578)From Norwich rank along Strand Str into Humewood Dr into Admirelity Dr into University dr and turn into rank at UPE and return via the same route.
- 7.1.1.8. Norwich (Nelson Mandela Rural) (Origin), UPE (Urban) (Nelson Mandela Rural) (Destination) ecbrcwd192(3209UM3209UN00045579)From Norwich rank along Strand Str into Humewood Dr right on 2nd Avenue, into College Campus into 3rd Avenue, into Erasmus Dr into Admirelity Dr into University Dr turn into rank at UPE and return via the same route.
- 7.1.1.9. Norwich (Nelson Mandela Rural) (Origin), Uitenhage (Destination) ecbrcwd194(3209UM3100L900045581)From Norwich rank along Strand Street into Russell Rd, into Govan Mbeki Ave, Along Commercial Rd, into Uitenhage Rd, into Dyke Rd, into Old Uitenhage Rd, into Constitution rank, Uitenhage and return via the same route.

1) AOECWDLB1369 2) NTUTHUKO BRIAN DLAMINI	3) 69 ROBINS PLACE, PROSPECT ROAD, WALMER,
61 9506045166086	PORT ELIZABETH, 6070
4) not available New OL	5) 1 x 4 (Seating)
6)	Gazette Number: GGECWD265 (12 Aug 2017)

7.1.) Proposed List of Routes

7.1.1.) Metered taxi

7.1.1.1. Area of Operation - FROM POINTS SITUATED WITHIN THE NELSON MANDELA METROPOLITAN AREA OF PORT ELIZABETH TO POINTS SITUATED WITHIN THE PROVINCE OF THE EASTERN CAPE AND RETURN. -ECBRCWDMCAB002(ECECBRCWDMCAB0128722)FROM POINTS SITUATED WITHIN THE NELSON MANDELA METROPOLITAN AREA OF PORT ELIZABETH TO POINTS SITUATED WITHIN THE PROVINCE OF THE EASTERN CAPE AND RETURN.

- 1) AOECWDLB1369 2) M.J. MATUTU 7806165521082 89
- 3) 5603 TONJENI STREET, KWAZAKHELE, PORT ELIZABETH, 6205 PORT ELIZABETH UNCEDO SERVICE TAXI ASSOCIATION

4) not available New OL

5) 1 x 15 (Seating)

6) PORT ELIZABETH UNCEDO SERVICE TAXI ASSOCIATION Gazette Number: GGECWD265 (12 Aug 2017) P.O. Box 145, Main street, Port Elizabeth, 6001

7.1.) Proposed List of Routes

7.1.1.) Minibus taxi-type service

7.1.1.1. Njoli Square (Nelson Mandela Rural) (Origin), Umtata (Destination) - ecbrcwd448(3209UO3100LI10045905)From Njoli taxi rank, Kwazakhele down Daku Rd then onto the M17 into Addo Rd onto the N2 via Grahamstown, Raglan Str taxi

rank (drop off & pick up) via Peddie taxi rank (drop off & pick up) via King William's Town, Market Square taxi rank (drop off & pick up) via Komga via Butterworth, Grubb Str taxi rank (drop off & pick up) then via Idutywa to Eagle Str taxi rank, Umtata (drop off & pick up) and return via the same route.

- 7.1.1.2. Port Elizabeth (Origin), Uitenhage (Destination) ecbrcwd429(3100NP3100L900045876)From Njoli Square taxi rank, Kwazakhele up Daku Rd, into Struandale Rd into Spondo Str into Uitenhage Rd via Despatch then join Algoa Rd turn into Drostdy Str into Constitution Rd taxi rank, Uitenhage and return via Kwamagxaki Ralo Str then Koyana Str into Njoli Rd to Njoli Square taxi rank.
- 7.1.1.3. Port Elizabeth (Origin). Port Elizabeth (Destination) ecbrcwd431(3100NP3100NP00045879)From Kwalamani taxi rank. Kwazakhele into Koyana Str through to Spondo Str into Uitenhage Rd into Govan Mbeki Ave into Holland Str into Victoria Quay to Cawood Str taxi rank, North End and return via the same route.
- 7.1.1.4. Port Elizabeth (Origin), Port Elizabeth (Destination) ecbrcwd435(3100NP3100NP00045884)From Ngonyama taxi rank, Motherwell into Ngonyama Rd into Maku Rd into Addo Rd onto the N2 turn left to Kempston Rd off ramp up CJ Langenhoven Rd turn left to Greenacres Shopping Complex taxi rank and return via the same Route
- 7.1.1.5. Port Elizabeth (Origin), Port Elizabeth (Destination) ecbrcwd436(3100NP3100NP00045885)From Salamntu taxi rank, Kwazakhele into Daku Rd into Seyisi Str into Matomela through to Maganda Str into Tshangana Str through to Ave A into Ferguson Rd into old Grahamstown Rd into Baxter Rd into Burman Rd through to M4 to Govan Mbeki Ave to Cawood Str taxi rank, North End and return via the same route.
- 7.1.1.6. Port Elizabeth (Origin), Port Elizabeth (Destination) ecbrcwd438(3100NP3100NP00045887)From Daku taxi rank, Kwazakhele into Daku Rd into Nioli Rd into Ntshekisa Rd into Mati Rd into Commercial Rd into Uitenhage Rd to Govan Mbeki Ave into Holland Str into Victoria Quay to Cawood Str taxi rank, North End and return via the same route.
- 7.1.1.7. Njoli Square (Nelson Mandela Rural) (Origin), Queenstown (Destination) ecbrcwd442(3209UO3100HT10045898)From Njoli taxi rank, Kwazakhele down Daku Rd then onto the M17 into Addo Rd onto the N2 via Grahamstown, Raglan Str taxi rank (drop off & pick up) turn back onto the N2, and join the R67, onto the R63 via Fort Beaufort, Camble Str taxi rank (drop off & pick up) via Seymore taxi rank (drop off & pick up) via Whittlesea taxi rank (drop off & pick up) proceed to the Victoria Rd city taxi rank, Queenstown (drop off & pick up) and return via the same route.
- 7.1.1.8. Njoli Square (Nelson Mandela Rural) (Origin), Khayelitsha (Khayelitsha) (Destination) ecbrcwd443(3209UO4200P910045899)From Njoli taxi rank, Kwazakhele alond Daku Rd, into Struandale Rd, into Ntshekisa Rd, into Uitenhage Rd onto the N2, via Humansdorp, via Plettenberg Bay, Skosana taxi rank, (drop off & pick up) via Knysna, Nelson Str taxi rank (drop off & pick up) via George, Cradock Str taxi rank (drop off & pick up) via Mosselbay, Bill Jeffrey Dr taxi rank (drop off & pick up) via Riversdale, via Riviersonderend, via Swellendam, via Caledon, via Grabouw via Somerset West proceed to the Khayelitsha taxi rank, Cape Town (drop off & pick up) and return via the same route.
- 1) AOECWDLB1370 2) LAURENCE SIMNIKIWE GWANISHENI 3) 30B BENSCHOEMAN AVENUE, PINE LANDS, PORT 8203155764089 ELIZABETH, 6000 09 New OL

4) not available

5) 1 x 4 (Seating) Gazette Number: GGECWD265 (12 Aug 2017)

3) S1542 NOBEBE STREET, VEEPLAAS, PORT

ELIZABETH, 6001 Uitenhage and District Taxi

GGECWD265 (12 Aug 2017)

6)

- 7.1.) Proposed List of Routes
- 7.1.1.) Metered taxi
- 7.1.1.1. Area of Operation FROM POINTS SITUATED WITHIN THE NELSON MANDELA METROPOLITAN AREA OF PORT ELIZABETH TO POINTS SITUATED WITHIN THE PROVINCE OF THE EASTERN CAPE AND RETURN. ECBRCWDMCAB002(ECECBRCWDMCAB0128722)FROM POINTS SITUATED WITHIN THE NELSON MANDELA METROPOLITAN AREA OF PORT ELIZABETH TO POINTS SITUATED WITHIN THE PROVINCE OF THE EASTERN CAPE AND RETURN.
- 1) AOECWDLB1370 2) Morris Mzwamandla Mzileni 20 6303155780085

6) Uitenhage and District Taxi Association PO Box 1330, Uitenhage, Uitenhage, 6230

7.1.) Proposed List of Routes

- 7.1.1.) Minibus taxi-type service
- 7.1.1.1. Uitenhage (Origin), Uitenhage (Destination) ecbrcwd375(3100L93100L900045813)a) From Durban Str Taxi Rank

Association

Gazette Number:

5) 1 x 13 (Seating)

into Durban Str into Magennis Str into MelBrookes Ave cross the bridge into Matanzima Rd into Ponana Tini Rd into Zinto

⁴⁾ not available New OL

Str cross Pityana Str into Mondile Rd, join Ponana Tini Rd again and return via the same route.

or

b) From Durban Str Taxi Rank into Durban Str into Magennis Str into MelBrookes Ave cross the bridge into Matanzima Rd into Ponana Tini Rd into Mondile rd into Pilani Ntsiko Rd into Ngeyakhe Str into 1st Ave into Pilani Ntsiko Rd into Lawrence Vinqi Rd into Ponana Tini Rd and return via the same route.

c) From Durban Str Taxi Rank into Durban Str into Magennis Str into MelBrookes Ave cross the bridge into Matanzima Rd into Ponana Tini Rd into Mbengo Rd into Pilani Ntsiko Rd into Lawrence Vinqi into Ponana Tini Rd and return via the same route.

d) From Durban Str Taxi Rank into Durban Str into Magennis Str into MelBrooks Ave cross the bridge into Matanzima Rd into Ponana Tini Rd into Mondile str into Makapa Str into Dlala Str into Ponana Tini Rd and return via the same route

From Makapa Str into Nyanda Str into Nxarane Str cross Pityana Str into Ponana Tini Rd and return to Durban Str Taxi Rank.

- 7.1.1.2. Uitenhage (Origin), Kirkwood (Destination) ecbrcwd377(3100L931009Q10045815)From Durban Str Taxi Rank, Uitenhage into lower Drostdy join Caledon into Church Str then Graaff-Reinet Rd, turn onto R75 to Moses Mabida taxi rank, Kirkwood (pick up & drop off) and return via the same route. Or alternatively via Addo taxi rank.
- 7.1.1.3. Uitenhage (Origin), Port Elizabeth (Destination) ecbrcwd378(3100L93100NP00045816)From Durban Str Taxi Rank, Uitenhage into Durban Str into Algoa Rd via Despatch join R75 then into Uitenhage Road via Kwamagxaki and Kwadwesi then into Govan Mbeki ave into Holland Str into Strand Str Taxi Rank, Port Elizabeth and return via the same route.
- 7.1.1.4. Uitenhage (Origin), Uitenhage (Destination) ecbrcwd376(3100L93100L900045814)a) From Durban Str Taxi Rank into Durban Str into Magennis Rd into MelBrooks Rd into Matanzima Rd into Kama Str into Ngangelizwe into Ndlambe into Potao Str into Tshiwo Str into Phalo Str into Khozi into Hlungulu into Hintsa into Phalo Str into Matanzima Rd into Nkulu Str into Siwasa Str into Siwani into Tyhulu Str into Rayi Str into Relu Str joining Bucwa Str into Kwinana Str into Lindani Cresc then into Mabandla Square and return via the same route.

b) From Durban Str Taxi Rank into Durban Str into Magennis Rd into Melbrooks Rd into Matanzima Rd into Mabandla Rd into Bantom Str cross Bucwa Str then cross Nkohli Str then cross Zolile Nogcazi Str down into Bantom to the end of Tyok's ville, then into Helen Joseph into Philemon Kona into Fundam into Bucwa into Kwinana into Lindani Cresc into Mabandla Square and return via the same route.

- 7.1.1.5. Uitenhage (Origin), Despatch (Destination) ecbrcwd381(3100L931004700045819)From Durban Str taxi rank proceed into Algoa Rd pass Goodyear and Volkswagen factories pass the bridge and turn into Botha Rd into Main Rd, Despatch proceed across the robot into Azalia Park and turn back into Main Rd, Despatch proceed until turn into Handel Str into Berg Str into Bergsig Str proceed to Daleview pass Resevoir Hills proceed and turn into Lorrie Rd pass Kayamnandi Cemetary into Thobil Busakwe Str down to 4-way stop proceed into Fort Calata Str proceed pass Nomathamsanqa School into Nonthinga Str proceed to J Moroko Str join Busakwe Str into Chief Albert Luthuli Rd into Voortrekker Str into Botha Str proceed into Durban Str to Durban str taxi rank, Uitenhage.
- 7.1.1.6. Uitenhage (Origin), Njoli Square (Nelson Mandela Rural) (Destination) ecbrcwd379(3100L93209UO00045817)From Durban Str Taxi Rank, Uitenhage into Durban Str into Algoa Rd via Despatch, join R75 into Ralo then into Koyana then into Njoli Square taxi rank and return via Daku Rd, Struandale Rd, Koyana Str and join R75 back to Durban Str Taxi Rank, Uitenhage.
- 7.1.1.7. Uitenhage (Origin), Uitenhage (Destination) ecbrcwd382(3100L93100L900045820)From Durban Str taxi rank into Caledon Str proceed into Market Str into Birds Str into John Str (pick up and drop off) proceed into Cuyler Str cross bridge to join Rocklands Rd (pick up and drop off) to Rocklands turn into Wide Horizon Rd and to all farms surroundings or proceed straight to Rocklands garage (pick up & drop off), proceed via Thornhill and all surroundings farms and via Fairview (pick up and drop off) proceed to St. Albans (pick up & drop off) and return via the same route.
- 7.1.1.8. Uitenhage (Origin), Umtata (Destination) ecbrcwd383(3100L93100L110045821)From Durban Str Taxi Rank, Uitenhage into Durban Str into Drostdy Rd into Caledon Str to Riebeeck Hoogte into Daniel Pienaar Rd into Addo Rd into Coega Rd join the N2 via Beaufort str taxi rank, Grahamstown (pick up & drop off) via Peddie (pick up & drop off) via Walker str taxi rank, King William's Town (pick up & drop off) via Main str, Bisho (pick up & drop off) via Butterworth via Main str, Komga (pick up & drop off) via Main str, Idutywa (pick up & drop off) straight into Mandela Dr into the taxi rank at York Rd, Umtata (pick up & drop off)and return via the same route.
- 7.1.1.9. Uitenhage (Origin), Graaff-Reinet (Destination) ecbrcwd384(3100L931006B10045822)From Durban Str Taxi Rank, Uitenhage into Durban Str into Market Str into Caledon Str into Church Str join Graaff-Reinet Rd onto the R75 via Bricks Field str, Jansenville (pick up & drop off) to Goedhals Square, Graaff-Reinet (pick up & drop off) and return via the same route.

5) 1 x 22 (Seating)

Gazette Number: GGECWD265 (12 Aug 2017)

Gazette Number: GGECWD265 (12 Aug 2017)

1) AOECWDLB1370 2) MEITIE SHEILA XEPULA 5106230197089 8374 BOXONGO STREER, KWAZAKHELE, PORT 22 ELIZABETH, 6205

4) not available

6)

7.1.) Proposed List of Routes

7.1.1.) Charter service

7.1.1.1. Nelson Mandela Metropolitan area (Origin), Nelson Mandela Metropolitan area (Destination) -ECBRCWDCHART001(3100P03100P000128167)FROM POINTS SITUATED WITHIN THE NELSON MANDELA METROPOLITAN AREA OF PORT ELIZABETH TO POINTS SITUATED WITHIN THE REPUBLIC OF SOUTH AFRICA AND RETURN.

1) AOECWDLB1370 2) Peter Jacobus January 5803015234083 3) 149 Third Avenue, Hillside, Port Elizabeth, 6059 Algoa Taxi Association 31 5) 1 x 13 (Seating)

4) not available New OI

6) Algoa Taxi Association PO Box 82, Cleary Estate, Port Elizabeth, 6059

New OL

7.1.) Proposed List of Routes

7.1.1.) Minibus taxi-type service

7.1.1.1. Cleary Park (Nelson Mandela Rural) (Origin), Bloemendal (Nelson Mandela Rural) (Destination) ecbrcwd010(3209PK32007P00045284)a) From Cleary Park taxi rank into Norman Middleton into Standford rd proceed until Heathcote rd and into William Slammert and proceed to corner of William Slammert & Lawrence Erasmus dr and return via the same route.

From Cleary Park taxi rank into Norman Middleton across into Rensburg str into Soudien rd into William b) Slammert into Kroonenberg then into William Slammert and return via the same route.

7.1.1.2. Cleary Park (Nelson Mandela Rural) (Origin), Booysens Park (Nelson Mandela Rural) (Destination) ecbrcwd011(3209PK32007600045286)(a) From Cleary Park taxi rank into Norman Middleton into Standford rd into Booysens Park dr until the 4th stop. Turn into William Slammert dr proceed to Ext 3 & 4 and return via the same route to Booysens Park dr then into Coriander str into Sapphire Cresc into Coral rd to the corner of Coral & Booysens Park dr and turn to new area Ext 3 & 4 and return along the same route.

From Cleary Park taxi rank into Norman Middleton into Standford Rd into Booysens Park drive until Booysens (b) Park Shopping Centre taxi rank and return via the same route

7.1.1.3. Cleary Park (Nelson Mandela Rural) (Origin), STRAND(S/B) (PE-Central) (Destination) -

ecbrcwd008(3209PK332F7Y00045282)a) From Cleary Park taxi rank into University rd into Standford rd into Gail rd into Kobus rd into Beetlestone rd into Standford rd into Ablett str into Highfield rd into Cottrell str into Standford rd across into Harrower rd into Fettes rd left at Traffic circle to Hennens and into Govan Mbeki ave proceed until Russell rd and then into Strand str until rank and return via the same route.

b) From Cleary Park taxi rank into University rd into Standford rd proceed until Bridge turn left on N2 and proceed to town into Strand str until taxi rank and return via Govan Mbeki into Harrower rd across into Standford rd proceed into University rd into Cleary Park taxi rank.

1) AOECWDLB1370 2) Mayibongwe Sheleni 7206175517081 48	3) 624 Ndaba Street, KwaZakhele, Port Elizabeth, 6205 PORT ELIZABETH AND DISTRICTS TAXI ASSOCIATION
4) not available New OL	5) 1 x 15 (Seating)
6) PORT ELIZABETH AND DISTRICTS TAXI ASSOCIATION 801 CORNER HOUSE, MAIN STREET, PORT ELIZABETH, 6001	Gazette Number: GGECWD265 (12 Aug 2017)

7.1.) Proposed List of Routes

7.1.1.) Minibus taxi-type service

7.1.1.1. Griffin Street Taxi Rank (Port Elizabeth) (Origin), Mount Pleasant B(Urban) (Nelson Mandela Rural) (Destination) ecbrcwd044(320AG93209US00045347)From Griffen Str taxi rank, Holland Str into Govan Mbeki Ave onto Settlers freeway into Walmer Boulevard into 5th Ave into Villiers Rd into 6th Ave into Main Road (Walmer) into William Moffat Str into Harold Str (Charlo) into Walter Rd into Buffelsfontein Rd (Mount Pleasant) into Athlone Str into Cyrill Str taxi rank and return via High Str same route or Buffelsfontein, Walmer Boulevard, onto Settlers freeway, Strand Str to Griffen Str taxi rank.

- 7.1.1.2. Griffin Street Taxi Rank (Port Elizabeth) (Origin), Walmer (Nelson Mandela Rural) (Destination) ecbrcwd045(320AG93200CH00045348)From Griffen Str taxi rank, Holland Str into Govan Mbeki Ave into Russell Rd via Cape Rd into Target Kloof Str into River Rd into 8th Ave into Main Road (Walmer) into 9th Ave cross Heugh Rd into Fountain Str to Fountain Str taxi rank and return via the same route, or via Heugh Rd into 6th Ave into Target Kloof, into Cape Rd, Russell Rd to Griffen Str taxi rank.
- 7.1.1.3. NU6 Motherwell (Nelson Mandela Rural) (Origin), Griffin Street Taxi Rank (Port Elizabeth) (Destination) ecbrcwd038(3209UR320AG900045315)From NU6 taxi rank, Weza Str, Motherwell into Nzunga Str onto M17 into old Grahamstown Rd through Swartkops, onto N2 freeway through to Griffen Str taxi rank and return via M17 into Nzunga Str into Weza Str into Nyara str into Kaulela Str into Tyityaba Str into Nkcembe Str to Xhama str taxi rank, N12, Motherwell.
- 7.1.1.4. Veeplaas (Nelson Mandela Rural) (Origin), DURBAN (Korsten) (Destination) ecbrcwd029(32007X332AQQ00045307)From Crown taxi rank, Koyana Str, Veeplaas along Koyana Str into Spondo Str into Uitenhage Rd into Chase Str into Keeton Str into Lindsay Rd into Standford Rd into Durban Rd taxi rank, Korsten and return via the same route.
- 7.1.1.5. Griffin Street Taxi Rank (Port Elizabeth) (Origin), Humansdorp (Destination) ecbrcwd062(320AG931008810045366)From Griffin Str taxi rank Holland Str into Govan Mbeki Ave onto Settlers Freeway, onto N2 via R330 to Hankey Main Rd taxi rank (pick up & drop off) proceed R330 to Meerblock taxi rank, Jeffreys Bay (pick up & drop off) back onto R330 onto R102 to Humansdorp taxi rank (pick up & drop off) and return via R102 onto N2 to Griffen Str taxi rank, Port Elizabeth.
- 7.1.1.6. Griffin Street Taxi Rank (Port Elizabeth) (Origin), East London (Destination) ecbrcwd055(320AG931004U10045358)From Griffen Str taxi rank Holland Str into Govan Mbeki Avenue onto Settlers Freeway, N2 north via Colchester, via Grahamstown, via Beaufort Street taxi rank (drop off) via Peddie taxi rank (drop off) to Cathcart Str taxi rank, King William's Town (pick up & drop off) proceed onto N2 to Mdantsane, Qumza High Way taxi rank, East London (pick up & drop off) and return via the same route.
- 7.1.1.7. MKWENKWE (KwaDwesi) (Origin), Griffin Street Taxi Rank (Port Elizabeth) (Destination) ecbrcwd046(332EVB320AG900045349)From Mkwenkwe str taxi rank, Kwadwesi along Mkwenkwe str cross Uitenhage rd into Ralo str into Bethelsdorp rd into Uitenhage rd into Commercial rd into Govan Mbeki Ave into Griffen str taxi rank and return via the same route.

896 No. 41034

Printed by and obtainable from the Government Printer, Bosman Street, Private Bag X85, Pretoria, 0001 Contact Centre Tel: 012-748 6200. eMail: info.egazette@gpw.gov.za Publications: Tel: (012) 748 6053, 748 6061, 748 6065