

# **IMPORTANT NOTICE:**

THE GOVERNMENT PRINTING WORKS WILL NOT BE HELD RESPONSIBLE FOR ANY ERRORS THAT MIGHT OCCUR DUE TO THE SUBMISSION OF INCOMPLETE / INCORRECT / ILLEGIBLE COPY.

NO FUTURE QUERIES WILL BE HANDLED IN CONNECTION WITH THE ABOVE.

#### Contents

	Page
	No.
Fransport, Department of	
Cross-Border Road Transport Agency: Applications for Permits	
Menlyn	3
Applications concerning Operating Licences	
East London – G201708	9
East London – G201708 other	51
Goodwood	56
Mahikeng – NWNATGAZ00004	
Port Elizabeth – GGECWD270	
Pretoria – ACCREDITATION AS A TOURIST TRANSPORT OPERATORS	
Pretoria – ACCREDITATION AS A TOURIST TRANSPORT OPERATORS	

### CROSS-BORDER ROAD TRANSPORT AGENCY

# APPLICATIONS FOR PERMITS

Particulars in respect of applications for permits as submitted to the Cross-Border Road Transport Agency, indicating, firstly, the reference number, and then-

- (i) the name of the applicant and the name of the applicant's representative, if applicable;
- (ii) the country of departure, destination and, where applicable, transit;
- (iii) the applicant's postal address or, in the case of a representative applying on behalf of the applicant, the representative's postal address;
- (iv) the number and type of vehicles, including the carrying capacity of each vehicle; and
- (v) a full route description

Particulars concerning any existing authorization of the applicant must be available for scrutiny at the offices of the Agency.

In terms of the regulation 3 of the Cross-Border Road Transport Regulations, 1998, if any interested party wants to object to an application being granted, he or she has to do so by putting the reasons therefor in writing and handing over five copies thereof personally, or by posting them by registered post, to the Regulatory Committee, and so handing over or posting one copy thereof to the applicant or his or her representative, within 21 days of the publication in the Gazette.

\_\_\_\_\_

#### MENLYN

Address to which representations must be submitted:

The Chief Executive Officer, PO Box 560, Menlyn, 0063 and the respective applicant.

Full particulars in respect of each applicant are open to inspection at the Regulatory Committee, Glen Manor Office Block, Building No 3, Frikkie de Beer Street, Menlyn, Pretoria, 0063.

**O.P. 892069**(2) MEUYANE A S I.N. 6509275400087(3) Regions: Republic of South Africa/Mozambique (4) C/O MEOMBELA CROSS-BORDER ASSOCIATION PO BOX 5763 NELSPRUIT 1200(5) **New Permit**(6) 1 x 15 passenger Micro bus(7) Taxi Passengers and their personal effects from Nelspruit Plaza Taxi Rank into Henshall Street onto the N4 Highway pass Kaapmuiden, Malelane, Hectorspruit, and Komatipoort to the RSA/Mozambique Border at the Lebombo/Ressano Garcia Border Post, onto the EN4 pass Moamba Tollgate and Matola Tollgate, Maputo onto the EN1 pass Macia to Xai-Xai Taxi Rank. Return via the same route in reverse. Subject to the condition that on the forward journey passengers may be picked up only from Nelspruit Plaza Taxi Rank and set down at Xai-Xai Taxi Rank in Mozambique and that on the return journey passengers may be picked up from Xai-Xai Taxi Rank in Mozambique and set down at Nelspruit Plaza Taxi Rank. No intermediate passengers may be conveyed on the route.

**O.P. 902378**(2) TIVANE S M I.N. 4156006220003(3) Regions: Republic of South Africa/Mozambique (4) C/O SIZWE INTERNATIONAL TRANSPORT ASSOCIATION P O BOX 3440 BRITS 0250(5) **New Permit**(6) 1 x 14 passenger Micro bus(7) Taxi passengers and their personal effects from Wonderkop Taxi Rank onto Sun City Road, onto the Bakwena Platinum highway pass Pretoria onto the N1 onto the N4 pass Bronkhorstspruit, Witbank, Middleburg, Waterval Boven, Ngodwana, Nelspruit, Kaapmuiden, Malelane, Hectorspruit and Komatipoort to the RSA/Mozambique Border at Lebombo/ Ressano Garcia Border Post, onto the EN4 pass Moamba Tollgate and Matola Tollgate, Maputo, onto EN1 to Macia, turn left to Chokwe Taxi Rank. Return via the same route in reverse. Subject to the condition that on the forward journey passengers may be picked up from Wonderkop Taxi Rank and set down at Chokwe Taxi Rank and that on the return journey passengers may be picked up from wonderkop Taxi Rank and set down at Chokwe Taxi Rank and that on the return journey passengers may be picked up from be picked up from the route.

**O.P. 902615**(2) MAFUNE L I.N. 8408215745081(3) Regions: Republic of South Africa/Zimbabwe (4) C/O NANCEFIELD TAXI ASSOCIATION BOX 499 MUSINA 0900(5) New Permit(6) 1 x 15 passenger Micro bus(7) Taxi passengers and their personal effects from Musina Taxi Rank onto N1, onto R10, turn left and turn left into Nancefield Location with Ralph Small Street into Elias Ramuthivheli Street and turn right into Pontdrift Road, onto R572 to the to the RSA/Zimbabwe Border at Beit Bridge Border Post, onto the A4, proceed and pass Bubi, Mwenezi, and Ngundu to Masvingo Taxi Rank. Return via the same route in reverse. Subject to the condition that on the forward journey passengers may only be picked up from Musina Taxi Rank and set down at Masvingo, Zimbabwe and set down at the Musina Taxi Rank. No intermediate passengers may be conveyed on the route.

**O.P. 903057**(2) TSHIKOSI F G I.N. 6702281096086(3) Regions: Republic of South Africa/Zimbabwe (4) C/O NANCEFIELD TAXI ASSOCIATION BOX 499 MUSINA 0900(5) **New Permit**(6) 1 x 16 passenger Micro bus(7) Taxi passengers and their personal effects from Musina Taxi Rank onto the N1, onto the R10, into Nancefield Location with Ralph Small Street into Elias Ramuthivheli Street and turn right into Pontdrift Road, onto the R572 to the to the RSA/Zimbabwe Border at Beit Bridge Border Post, onto the A6, pass West Nicholson, Gwanda, and Esigodini to Bulawayo. Return via the same route in reverse. Subject to the condition that on the forward journey passengers may only be picked up from Musina Taxi Rank and set down at Entumbane District Commercial Centre Bus Terminus in Bulawayo, Zimbabwe and that on the return journey passengers may only be picked up from Entumbane District Commercial Centre Bus Terminus in Bulawayo, Zimbabwe and set down at the Musina Taxi Rank. No intermediate passengers may be conveyed on the route.

O.P. 903316(2) MASHININI MD I.N. 7702125349088 T/A WILLA TOURS(3) Regions: Tourism Transit (4) 381 KGUBETSWANA KGUBETSWANA CLARENS 9707(5) New Permit(6) 1 x 16 passenger Micro bus(7) SOUTH AFRICA-SWAZILAND: Tourists and their personal effects from points within South Africa to points within Swaziland through the RSA/Swaziland border at (see list below); and/or tourists from points within Swaziland to points within South Africa through the Swaziland/RSA border at border post list below): South Africa/Swaziland: Mananga Border Gate; Jeppe's (see Reef/Matsamo; Josefsdal/Bulembu; Oshoek/Ngwenya; Waverley/Lunatsi; Nerston/Sandlane; Houtkop; Bothashoop/Gege; Onverwacht/Salitje; Mahamba; Emahlathini/Sicunusa; Golela/Lavumisa. SWAZILAND - MOZAMBIQUE: Tourists and their personal effects from points within Swaziland to points within Mozambique through the Swaziland/Mozambique border at border post (see list below); and/or tourists and their personal effects from points within Mozambique to points within Swaziland through the Mozambique/Swaziland border at (see border post list below): Swaziland/Mozambique: Lomahasha/Namaacha; Mhlumeni/Goba Fronteira. MOZAMBIQUE-MALAWI: Tourists and their personal effects from points within Mozambique to points within Malawi through the Mozambique/Malawi border at (see border post list below); and/or tourists and their personal effects from points within Malawi to points within Mozambique through the Malawi/Mozambique border at (see border post list below): Mozambique/Malawi: Ulongwe/Dedza; Zobue/Mwanza; Milange/Mulanje; Mandimba/Chiponde. MOZAMBIQUE-ZIMBABWE: Tourists and their personal effects from points within Mozambique to points within Zimbabwe through the Mozambique/Zimbabwe border at (see border post list below); and/or tourists and their personal effects from points within Zimbabwe to points within Mozambique through the Mozambique/Zimbabwe border at: (see border post list below): Mozambique/Zimbabwe: Chicualacuala/Sango; Espungabera/Mount Selinda; Machipanda/Forbes-Mutare; Rotanda/Cashel; Cochemane/Nyamapanda; Mukumbura/Mukumbura; Zomba/Kanyemba. **SOUTH AFRICA-MOZAMBIQUE**: Tourists and their personal effects from points within South Africa to points within Mozambique through the RSA/Mozambique border at (see border post list below); and/or tourists and their personal effects from points within Mozambique to points within South Africa through the Mozambique/RSA border at (see border post

No. 41174 5

list below): South Africa/Mozambique: Lebombo/Ressano Garcia; Kosi Bay (Tourist use only); Giriyondo (Tourist use only); Pafuri (Tourist use only). SOUTH AFRICA-ZIMBABWE: Tourists and their personal effects from points within South Africa to points within Zimbabwe through the RSA/Zimbabwe border at (see border post list below); and/or tourists and their personal effects from points within Zimbabwe to points within South Africa through the Zimbabwe/RSA border at (see border post list below): South Africa/Zimbabwe: Beit Bridge/Beit Bridge. ZIMBABWE-ZAMBIA: Tourists and their personal effects from points within Zimbabwe to points within Zambia through the Zimbabwe/Zambia border at (see border post list below); and/or tourists and their personal effects from points within Zambia to points within Zimbabwe through the Zambia/Zimbabwe border at (see border post list below): Zimbabwe/Zambia: Victoria Falls/Livingstone; Kariba; Chirundu. ZAMBIA-MALAWI: Tourists and their personal effects from points within Zambia to points within Malawi through the Zambia/Malawi border at (see border post list below); and/or tourists and their personal effects from points within Malawi to points within Zambia through the Malawi/Zambia border at (see border post list below): Zambia/Malawi: Chipata/Mchinji: Chitipa/Nyika Plateau. **ZIMBABWE-BOTSWANA**: Tourists and their personal effects from points within Zimbabwe to points within Botswana through the Zimbabwe/Botswana border at (see border post list below); and/or tourists and their personal effects from points within Botswana to points within Zimbabwe through the Botswana/Zimbabwe border at (see border post list below): Zimbabwe/Botswana: Kazungula/Kazungula Road; Pandamatenga; Plumtree/Ramokawebana. SOUTH AFRICA-BOTSWANA: Tourists and their personal effects from points within South Africa to points within Botswana through the RSA/Botswana border at (see border post list below); and/or tourists and their personal effects from points within Botswana to points within South Africa through the Botswana/RSA border at (see border post list below): South Africa/Botswana: Boshoek; Bray; Derdepoort/Sikwane; Gemsbok; Groblersbrug/Martin's Drift; Kopfontein/Tlokweng; Makgobistad; McCarthysrust; Middelputs; Makopong; Platjan/Baine's Drift; Pontdrift/Mashatu; Ramatlabama; Skilpadshek/Pioneer Gate; Stockpoort/Parr's Halt; Swartkoppiesfontein/Ramotswa; Zanzibar. BOTSWANA-ZAMBIA: Tourists and their personal effects from points within Botswana to points within Zambia through the Botswana/Zambia border at (see border post list below); and/or tourists and their personal effects from points within Zambia to points within Botswana through the Zambia/Botswana border at (see border post list below): Botswana/ Zambia: Kazungula Ferry/Kazungula Ferry; Ferry/Kazungula Ferry. BOTSWANA-NAMIBIA: Tourists and their personal effects from points within Botswana to points within Namibia through the Botswana/Namibia border at (see border post list below); and/or tourists and their personal effects from points within Namibia to points within Botswana through the Namibia/Botswana border at (see border post list below): Botswana/Namibia: Ngoma Bridge/Ngoma; Shakawe/Muhembo; Buitepos/Mamuno. NAMIBIA-ZAMBIA: Tourists and their personal effects from points within Namibia to points within Zambia through the Namibia/Zambia border at (see border post list below); and/or tourists and their personal effects from points within Zambia to points within Namibia through the Zambia/Namibia border at (see border post list below): Namibia/Zambia: Katima Mulilo/Sesheke. SOUTH AFRICA-NAMIBIA: Tourists and their personal effects from points within South Africa to points within Namibia through the RSA/Namibia border at: (see border post list below); and/or tourists and their personal effects from points within Namibia to points within South Africa through the Namibia/RSA border at (see border post list below): South Africa/Namibia: Klein Menasse/Rietfontein; Nakop/Ariamsvlei; Noenieput; Onseepkans/Velloorsdrift; Vioolsdrift/Noordoewer; Mata-Mata (Tourist use only); Welverdiend; Sendelingsdrif (Tourist use only). SOUTH AFRICA-LESOTHO: Tourists and their personal effects from points within South Africa to points within Lesotho through the RSA/Lesotho border at: (see border post list below); and/or tourists and their personal effects from points within Lesotho to points within South Africa through the Lesotho/RSA border at (see border post list below): South Africa/Lesotho: Caledonspoort; Ficksburg Bridge/Maputsoe; Makhaleen Bridge; Maseru Bridge; Monantsa's Pass; Ongeluksnek; Peka Bridge; Qacha's Nek; Ramatseliso's Gate; Sani Pass; Sepapu's Gate; Bushman's Nek/Nkonkoana; Tele Bridge; Van Rooyen's Gate/Mafeteng. General Condition: Any tour conducted in terms of this permit and route description must start and/or end within the Republic of South Africa.

**O.P. 903362**(2) NKWANE M M I.N. 5910090207080(3) Regions: Republic of South Africa/Botswana (4) C/O NORTHAM TAXI ASSOCIATION P O BOX 187 NORTHAM 0360(5) **New Permit** (6) 1 x 15 passenger Micro bus (7) Taxi passengers and their personal effects from Northam Taxi Rank through Thabazimbi pass Lephalale to the RSA/Botswana border at Martins Drift border post to Gaborone Taxi Rank in Botswana. Return via the same route in reverse. Subject to the condition that on the forward journey passengers may be picked up only from Northam Taxi Rank and set down at Gaborone Taxi Rank and that on the return journey passengers may be picked up from Gaborone Taxi Rank and set down at the Northam Taxi Rank. No intermediate passengers may be conveyed on the route.

**O.P. 903365**(2) NTSHEGANG BA I.N. 5501215597081(3) Regions: Republic of South Africa/Botswana (4) C/O NORTHAM TAXI ASSOCIATION P O BOX 187 NORTHAM 0360(5) New Permit (6) 1 x 16 passenger Micro bus (7) Taxi passengers and their personal effects from Northam Taxi Rank through Thabazimbi pass Lephalale to the RSA/Botswana border at Martins Drift border post to Gaborone Taxi Rank in Botswana. Return via the same route in reverse. Subject to the condition that on the forward journey passengers may be picked up only from Northam Taxi Rank and set down at Gaborone Taxi Rank and that on the return journey passengers may be picked up from Gaborone Taxi Rank and set down at the Northam Taxi Rank. No intermediate passengers may be conveyed on the route.

**O.P. 903367**(2) SEPADILE L A I.N. 7303255321086(3) Regions: Republic of South Africa/Botswana (4) C/O NORTHAM TAXI ASSOCIATION P O BOX 187 NORTHAM 0360(5) **New Permit**(6) 1 x 16 passenger Micro bus(7) Taxi passengers and their personal effects from Northam Taxi Rank through Thabazimbi pass Lephalale to the RSA/Botswana border at Martins Drift border post to Gaborone Taxi Rank in Botswana. Return via the same route in reverse. Subject to the condition that on the forward journey passengers may be picked up only from Northam Taxi Rank and set down at Gaborone Taxi Rank and that on the return journey passengers may be picked up from Gaborone Taxi Rank and set down at the Northam Taxi Rank. No intermediate passengers may be conveyed on the route.

**O.P. 903867**(2) USSICO V A I.N. 7411255982185(3) Regions: Republic of South Africa/Mozambique (4) C/O BOKSBURG CROSS BORDER TAXI ASSOCIATION KIMAX BUILDING 69 MARKET STREET 1ST FLOOR 2 BOKSBURG 1460(5) **New Permit**(6)1 x 14 passenger Micro bus(7) Taxi passengers and their personal effects from the Market Street Taxi Rank, Boksburg onto the R21, onto the N12 pass Benoni, Springs, Delmas, Ogies, onto the N4 at Witbank, pass Middleburg, Belfast, Machadodorp, Waterval Boven, Ngodwana, Nelspruit, Kaapmuiden, Malelane, Hectospriut and Komatipoort to the RSA/Mozambique Border at Lebombo/Ressano Garcia Border Post onto the EN4 pass Moamba Tollgate and Matola Tollgate, Maputo onto the EN1 pass Macia, Xai-Xai, Inharrime, and Maxixe to Massinga Taxi Rank in Mozambique. Return via the same route in reverse. Subject to the condition that on the forward journey passengers may only be picked up from Market Taxi Rank, Boksburg and set down at Massinga Taxi Rank, Mozambique and that on the return journey passengers may only be picked up from at Market Street Taxi Rank, Boksburg and set down at Massinga Taxi Rank, Mozambique and set down at Market Street Taxi Rank, Mozambique and set down at Market Street Taxi Rank, Mozambique and set down at Market Street Taxi Rank, boksburg. No intermediate passengers may be conveyed on the route.

**O.P. 903885**(2) FATI B I.N. 6806067368088(3) Regions: Republic of South Africa/Zimbabwe (4) C/O BOKSBURG CROSS BORDER TAXI ASSOCIATION KIMAX BUILDING 69 MARKET STREET 1ST FLOOR 2 BOKSBURG 1460(5) **New Permit**(6) 1 x 16 passenger Micro bus(7) Taxi Passengers and their personal effects from Market Street Taxi Rank in Boksburg onto the R21, onto the N1 pass Pretoria, Hammanskraal, Modimolle, Mookgophong and Polokwane, onto the N1 pass Makhado and Musina to the RSA/Zimbabwe Border at Beit Bridge border post pass onto the A6, pass West Nicholson, Gwanda, Esigodini to Bulawayo Taxi Rank in Zimbabwe Return via the same route in reverse. Subject to the condition that on the forward journey passengers will only be picked up from Market Street Taxi Rank in Boksburg and set down at Bulawayo Taxi Rank and that on the return journey passengers will only be picked up from Bulawayo Taxi Rank and set down at Market Street Taxi Rank in Boksburg. No intermediate passengers may be conveyed on route.

**O.P. 903924**(2) MAHITE HA I.N. 6804185809182(3) Regions: Republic of South Africa/Mozambique (4) C/O GREATER KRUGERSDORP TAXI ASSOCIATION P O BOX 157 KAGISO 2 1754(5) **New Permit**(6) 1 x 14 passenger Micro bus(7) Taxi Passengers and their personal effects from Mogale City Leratong Taxi Rank Adcock Street, onto the R41, onto the M2, onto the N12 pass Benoni and Boksburg, onto the N4 pass Middelburg and Machadodorp, into Louis Trichardt Street Nelspruit, onto the N4 pass Kaapmuiden, Malelane, Hectorspruit, Komatipoort to the RSA/Mozambique Border at Lebombo/Ressano Garcia Border Post, onto the EN4 pass Moamba Tollgate and Matola Tollgate, Maputo, onto the EN1 pass Macia, Xai-Xai, Inharrime and Maxixe to Massinga Taxi Rank in Mozambique. Return via the same route in reverse. Subject to the condition that on the forward journey passengers may only be picked up from Leratong Taxi Rank in Mogale City and set down at Leratong Taxi Rank in Mozambique and that on the return journey passengers may only be picked up from the route.

### APPLICATIONS CONCERNING OPERATING LICENCES

Particulars in respect of applications concerning operating licences and permits (as submitted to the respective Provincial Regulatory Entities/Operating Licensing Boards or the National Public Transport Regulator) indicating, firstly, the reference number, and then—

- (a) the name of the applicant;
- (b) the place where the applicant conducts his/her/its business or wishes to conduct such business, as well as his/her/its postal address;
- (c) the nature of the application, that is whether it is an application for-
  - (i) the granting of an operating licence;
  - (ii) the granting of additional authority;
  - (iii) the amendment of a route;
  - (iv) the amendment of a time-table;
  - (v) the amendment of tariffs;
  - (vi) the transfer of an operating licence or permit;
  - (vii) the change of the name of the undertaking concerned;
  - (viii) an additional vehicle with existing authorisation; or,
  - (ix) the conversion of a permit to an operating licence (conversion from radius/area based permit to route specific operating licence in case of a minibus taxi-type or scheduled service);

as well as, in the case of an application contemplated in (ii) to (ix)-

- (x) the number of the operating licence or permit concerned.
- (d) the number and type of the vehicle or vehicles, including the passenger carrying capacity of the vehicle or vehicles involved in the application;
- (e) the nature of the public transport or proposed public transport; and
- (f) the points between or the route or routes along or the area or areas within which the public transport is conducted or the proposed public transport is to be conducted,

where any of (a) to (f) above are applicable, are published below in terms of section 59 of the National Land Transport Act, 2009 (Act No. 5 of 2009).

In terms of regulation 17 (4) of the National Land Transport Regulations, 2009, written representations supporting or opposing these applications must be lodged by hand with, or sent by registered post, electronic mail (e-mail) or fax to, the Provincial Regulatory Entity/Operating Licensing Board concerned/Public Transport Regulatory Entity, in quadruplicate and lodged by hand with, or sent by registered post, e-mail or fax to, the applicant at his/her/its advertised address [see (b) above], in single copy, within 21 (twenty-one) days from the date of this publication.

#### AANSOEKE AANGAANDE BEDRYFSLISENSIES

Besonderhede ten opsigte van aansoeke om bedryfslisensies en permitte (soos by die onderskeie Provinsiale Reguleringsentiteite/Bedryfslisensierade of die Nasionale Openbare Vervoerreguleerder), met aanduiding van, eerstens die verwysingsnommer, en dan-

- (a) die naam van die aansoeker;
- (b) die plek waar die aansoeker sy/haar besigheid dryf of wil dryf, asook sy/haar posadres;
- (c) die aard van die aansoek, dit wil sê of dit 'n aansoek is om-
  - (i) die toestaan van 'n bedryfslisensie;
  - (ii) die toestaan van bykomende magtiging;
  - (iii) die wysiging van 'n roete;
  - (iv) die wysiging van 'n tydtafel;
  - (v) die wysiging van tariewe;
  - (vi) die oordrag van 'n bedryfslisensie of permit;
  - (vii) die verandering van die naam van die betrokke onderneming;
  - (viii) 'n bykomende voertuig met bestaande magtiging; of
  - (ix) die omskakeling van 'n permit in 'n bedryfslisensie (omskakeling van radius/gebiedgebaseerde permit na roetespesifieke bedryfslisensie in die geval van 'n minibus taxitipe of geskeduleerde diens);

asook in die geval van 'n aansoek in (ii) tot (ix) bedoel-

- (x) die nommer van die betrokke bedryfslisensie of permit;
- (d) die getal en tipe voertuig of voertuie, met inbegrip van die passasierdravermoë van die voertuig of voertuie wat by die aansoek betrokke is;
- (e) die aard van die openbare vervoer of voorgenome openbare vervoer; en,
- (f) die punte waartussen, die roete of roetes waaroor, of die gebied of geiede waarbinne die openbare vervoer of voorgestelde openbare vervoer onderneem word of staan te word,

waar enige van (a) tot (f) hierbo van toepassing is, word ingevolge artikel 59 van die Wet op Nasionale Landvervoer, 2009 (Wet No. 5 van 2009), hieronder gepubliseer.

Ingevolge regulasie 17 (4) van die Nasionale Landvervoerregulasies, 2009, moet skriftelike vertoë ter ondersteuning of bestryding van hierdie aansoeke, binne 21 (een-en-twintig) dae vanaf die datum van hierdie publikasie, in viervoud, óf per hand ingedien word by, óf per geregistreerde pos gestuur word aan, die betrokke Provinsiale Reguleringsentiteit/Bedryfslisensieraad of die Nasionale Openbare Vervoerreguleerder en in enkelvoud óf per hand ingedien word óf per geregistreerde pos gestuur word aan die aansoeker by sy gepubliseerde adres [kyk (b) hierbo].

#### **EAST LONDON • OOS-LONDEN**

Address to which representations must be submitted: The Secretary, Local Road Transportation Board, Private Bag X9009, East London, 5200, and the respective applicant.

Adres waarheen vertoë gerig moet word: Die Sekretaris, Plaaslike Padvervoerraad, Privaat Sak X9009, Oos-Londen, 5200, en die betrokke applikant.

Full particulars in respect of each application are open to inspection at the Local Road Transportation Board's office.

Volle besonderhede ten opsigte van elke aansoek lê ter insae by die Plaaslike Padvervoerraad se kantoor.

# G201708

# **ANNEXURE BIKITA**

- King Williams Town (Origin), King Williams Town (Destination) ecbrcad198(31009P31009P00045028)From authorized King Williams Town Rank to any designated Taxi Stop/Rank within King Williams Town and return.
- 2. King Williams Town (Origin), King Williams Town (Destination) ecbrcad199(31009P31009P00045029)From authorized King Williams Town Rank to Ndakana, Peelton, Skobeni, Rhamyiba, Luphondweni, Cwengcwe, Kwamxhalanga, Mxhalanga, Zinyoka, Kwanyande, Balazi, Ethembeni, Liefeld, Nkqantosi, Debe Nek, Gubevu, Bulembu, Kwaqwele, Mamata, Handasi, Masingata, Pirrie, Modaka, Zigodlo, Bonke, Godidi, Kwajubisa, Zimbaba, Mtyolo, Kwalini, Rhayi, Noncampa, Gwaba, Gxwalane, Bhele, Qaga, Masele, Qugqwala, Tyata, Kalana, Tamarha, Dolomba, Zalarha, Mtati, Dubu, Zwelitsha, Machibini, Mimosa Park, Welcome Wood, Gwili-Gwili, Qongqotha, Gwethu, Twecu, Mlakalaka, Phakamisa, Breidbach, Mount Coke and Ndileka return.
- 3. King Williams Town (Origin), Berlin (East London) (Destination) ecbrcad200(31009P3204K500045030)From authorized King Williams Town Rank, along N2 to Berlin Rank and return.
- King Williams Town (Origin), Border Technikon (East London) (Destination) ecbrcad201(31009P320AFK00045031)From authorized King Williams Town Rank, along N2 to Border Technikon, Berlin and return.
- King Williams Town (Origin), Mdantsane (East London) (Destination) ecbrcad203(31009P3204IW00045033)From authorized King Williams Town Rank, along R102 to authorized Mdantsane Rank and return.
- King Williams Town (Origin), East London Taxi Rank (Destination) ecbrcad204(31009P30012M00045034)From authorized King Williams Town Rank along N2 to authorized East London Rank and return.
- 7. King Williams Town (Origin), Bisho (Destination) ecbrcad206(31009P3100NQ00045037)From authorized King Williams Town Rank, along Maitland Road into R63 to authorized Bisho Rank and return.
- 8. King Williams Town (Origin), Stutterheim (Destination) ecbrcad210(31009P3100KA10045042)From authorized King Williams Town Rank, along R346 to join N6, continue to authorized Stutterheim Rank and return.
- King Williams Town (Origin), Whittlesea/Sada (Destination) ecbrcad211(31009P3100MO10045044)From authorized King Williams Town Rank, along R346 to join N6, continue via Stutterheim and Cathcart, turn left into R345 to authorized Whittlesea Rank and return.
- King Williams Town (Origin), Queenstown Taxi Rank (Destination) ecbrcad213(31009P30012K10045046)From authorized King Williams Town Rank, along R346 to join N6, continue via Stutterheim and Cathcart to authorized Queenstown Rank and return.
- King Williams Town (Origin), Queenstown Taxi Rank (Destination) ecbrcad214(31009P30012K10045048)From authorized King Williams Town Rank, along R346 to join N6, continue via Stutterheim and Cathcart, turn left into R345 to Whittlesea, along R67 to authorized Queenstown Rank and return.
- 12. King Williams Town (Origin), Butterworth (Destination) ecbrcad215(31009P31002F10045049)From authorized King Williams Town Rank, along R63 to Komga, along N2 to authorized Butterworth Rank and return.
- King Williams Town (Origin), Keiskammahoek (Amahlati Rural) (Destination) ecbrcad216(31009P3203WN10045050)From authorized King Williams Town Rank, along R63, turn off to authorized Keiskammahoek Rank and return.
- 14. King Williams Town (Origin), Alice (Destination) ecbrcad217(31009P31000B10045051)From authorized King Williams Town Rank, along R63 to authorized Alice Rank and return.
- King Williams Town (Origin), Middeldrift (Middeldrift) (Destination) ecbrcad219(31009P3204EF10045053)From authorized King Williams Town Rank, along R63 to Middledrift and return.
- King Williams Town (Origin), Peddie (Destination) ecbrcad220(31009P3100GP10045055)From authorized King Williams Town Rank, along N2 to authorized Peddie Rank and return.
- 17. King Williams Town (Origin), Port Elizabeth (Destination) ecbrcad222(31009P3100NP10045057)From authorized King Williams Town Rank, along N2 via Grahamstown to authorized Port Elizabeth Rank and return.
- King Williams Town (Origin), Cape Town Taxi Rank(Cape Town) (Destination) ecbrcad223(31009P4000WB10045058)From authorized King Williams Town Rank, along N2 via Port Elizabeth, George, Riversdale and Somerset West to authorized Cape Town Rank and return.
- King Williams Town (Origin), Cape Town Taxi Rank(Cape Town) (Destination) ecbrcad224(31009P4000WB10045059)From authorized King Williams Town Rank, join R63, continue along R63 via Fort Beaufort, Cookhouse and Somerset East to N9, along N9 to Aberdeen, along R61 to Beaufort West, along N1 through Laingsburg and Paarl to authorized Cape Town Rank and return.
- King Williams Town (Origin), Welkom (Destination) ecbrcad226(31009P7100MF10045061)From authorized King Williams Town Rank, along R346 to join N6, along the N6 to Bloemfontein, join R30 to authorized Welkom Rank and return.
- 21. King Williams Town (Origin), Carletonville (Destination) ecbrcad228(31009P11002P10045063)From authorized King Williams Town Rank, along R346 to join N6, along the N6 to Bloemfontein, join R30 to Klerksdorp, join N12 to

Potchefstroom, turn right to authorized Carletonville Rank and return.

- 22. King Williams Town (Origin), Johannesburg Taxi Rank (Destination) ecbrcad231(31009P1000Z310045066)From authorized King Williams Town Rank, along R346 to join N6, along the N6 to Bloemfontein, join R30 to Klerksdorp, join N12 to Potchefstroom, turn right to Carletonville, then right to authorized Johannesburg Rank and return.
- King Williams Town (Origin), Johannesburg Taxi Rank (Destination) ecbrcad233(31009P1000Z310045068)From authorized King Williams Town Rank, along R346 to Stutterheim, along N6 to Bloemfontein, join N1 via Kroonstad to authorized Johannesburg Rank and return.
- 24. King Williams Town (Origin), Durban Taxi Rank (Destination) ecbrcad237(31009P20018410045072)From authorized King Williams Town Rank, along R63 via Komga to join N2, along N2 authorized Durban Rank and return.
- 25. King Williams Town (Origin), Secunda (Highveld Ridge) (Destination) ecbrcad229(31009P12059J10047709)From authorized King Williams Town Rank, along R346 to join N6, along the N6 to Bloemfontein, join R30 to Klerksdorp, join N12 to Potchefstroom, turn right to Carletonville and Johannesburg, join N3 to authorized Secunda Rank and return.
- 26. King Williams Town Taxi Rank (Origin), Standerton NU (Lekwa Rural) (Destination) ecbrcad580(30012U8203DL10148567)From authorized King William's Town along R346 towards Stutterheim, join N6 towards Queenstown, Jamestown, Alwal North, Rouxville turn right towards Zastron, Wepennar, turn right towards Hobhouse, turn right towards Ladybrandt, Forriesburg, Chlocolan, Bethlehem, join N3 towards Wadden, Vrede, Standarton to Secunda authorised rank and return the same direction (off-loading without loading en route both directions).

1) AOECALB139743 2) IRENE NONGWANE KWATSHA 6703290605081 3) 2855 ZONE 10, ZWELITSHA, KING WILLIAM'S TOWN, 5608 Bisho King Taxi Association 4) New OL 5) 1 x 15 (Seating) 6) Gazette Number: G201708 7.1.) Proposed List of Routes – ANNEXURE BIKITA 7.1.1.) Minibus taxi-type service

1) AOECALB139744 2) NKOSAZANA VITSHIMA 9101250987085 3) P.O. BOX 2287, NDILEKA LOCATION, KING WILLIAM'S TOWN, 5600 Bisho King Taxi Association 4) New OL 5) 1 x 14 (Seating) 6) Gazette Number: G201708 7.1.) Proposed List of Routes – ANNEXURE BIKITA 7.1.1.) Minibus taxi-type service

1) AOECALB139745 2) NKOSAZANA VITSHIMA 9101250987085 3) P.O. BOX 2287, NDILEKA LOCATION, KING WILLIAM'S TOWN, 5600 Bisho King Taxi Association 4) New OL 5) 1 x 13 (Seating) 6) Gazette Number: G201708 7.1.) Proposed List of Routes – ANNEXURE BIKITA

7.1.1.) Minibus taxi-type service

1) AOECALB139740 2) ME NGXOWA 6410095060088 3) PO BOX 344, BISHO, BISHO, 5605 Bisho King Taxi Association 4) New OL 5) 1 x 9 (Seating) 6) Gazette Number: G201708

7.1.) Proposed List of Routes - ANNEXURE BIKITA

7.1.1.) Minibus taxi-type service

1) AOECALB139632 2) T GOMBA 7202146073080 3) p.o. Box 676, Aliwal North, Aliwal North, 9750 Bisho King Taxi Association 4) New OL 5) 1 x 15 (Seating) 6) Bisho King Taxi Association Box 2035, King Williams Town, 5600 Gazette Number: G201708 7.1.) Proposed List of Routes – ANNEXURE BIKITA

7.1.1.) Minibus taxi-type service

1) AOECALB139624 2) WM HOZA 5704035790080 3) P.O. Box 3335, KING WILLIAMS TOWN, 5600 Bisho King Taxi Association 4) New OL 5) 1 x 13 (Seating) 6) Bisho King Taxi Association Box 2035, King Williams Town, 5600 Gazette Number: G201708 7.1.) Proposed List of Routes – ANNEXURE BIKITA

7.1.1.) Minibus taxi-type service

1) AOECALB139591 2) Albert Malo 2204165152089 3) P.O. Box 2035, KING WILLIAM'S TOWN, 5600 Bisho King Taxi Association 4) New OL 5) 1 x 11 (Seating) 6) Bisho King Taxi Association Box 2035, King Williams Town, 5600 Gazette Number: G201708 7.1.) Proposed List of Routes – ANNEXURE BIKITA

7.1.1.) Minibus taxi-type service

1) AOECALB139397 2) NONTSIKELELO MAKU 63111409240803) P.O. BOX 589, KING WILLIAM'S TOWN, 5600 Bisho King Taxi Association 4) New OL 5) 1 x 15 (Seating) 6) Bisho King Taxi Association Box 2035, King Williams Town, 5600 Gazette Number: G201708 7.1.) Proposed List of Routes – ANNEXURE BIKITA 7.1.) Williams Town, 5600 Gazette Number: G201708

7.1.1.) Minibus taxi-type service

1) AOECALB139168 2) Andile Crosby Mhamhi 6608205781085 3) 427 Zone 3, Zwelitsha, Zwelitsha, 5608 Bisho King Taxi Association 4) New OL 5) 1 x 15 (Seating) 6) Bisho King Taxi Association Box 2035, King Williams Town, 5600 Gazette Number: G201708 7.1.) Proposed List of Routes – ANNEXURE BIKITA

7.1.1.) Minibus taxi-type service

1) AOECALB139173 2) SIBONGILE TERRENCE NKONYENI 7103236176082 3) 674 Phakamisa Township, Phakamisa, King Williams Town, 5620 Bisho King Taxi Association 4) New OL 5) 1 x 15 (Seating) 6) Bisho King Taxi Association Box 2035, King Williams Town, 5600 Gazette Number: G201708

7.1.) Proposed List of Routes – ANNEXURE BIKITA

7.1.1.) Minibus taxi-type service

1) AOECALB139161 2) M.E Taka 6209025999088 3) P.O. Box 48, KEI ROAD, 4920 Bisho King Taxi Association

4) New OL 5) 1 x 13 (Seating) 6) Gazette Number: G201708

7.1.) Proposed List of Routes - ANNEXURE BIKITA

7.1.1.) Minibus taxi-type service

1) AOECALB138952 2) VUYOLWETU KOYANA 68050159810833) P.O. Box 1761, KING WILLIAMS TOWN, 5600 Bisho King Taxi Association 4) New OL 5) 1 x 14 (Seating) 6) Bisho King Taxi Association Box 2035, King Williams Town, 5600 Gazette Number: G201708

7.1.) Proposed List of Routes - ANNEXURE BIKITA

7.1.1.) Minibus taxi-type service

1) AOECALB138953 2) VUYOLWETU KOYANA 68050159810833) P.O. Box 1761, KING WILLIAMS TOWN, 5600 Bisho King Taxi Association 4) New OL 5) 1 x 13 (Seating) 6) Bisho King Taxi Association Box 2035, King Williams Town, 5600 Gazette Number: G201708 7.1.) Proposed List of Routes – ANNEXURE BIKITA

7.1.1.) Minibus taxi-type service

1) AOECALB138847 2) Watiti Zenani 5309065302085 3) P.O. Box 422, King William's Town, 5600 Bisho King Taxi Association 4) New OL 5) 1 x 15 (Seating) 6) Bisho King Taxi Association Box 2035, King Williams Town, 5600 Gazette Number: G201708 7.1.) Proposed List of Routes – ANNEXURE BIKITA

7.1.1.) Minibus taxi-type service

1) AOECALB138848 2) Watiti Zenani 5309065302085 3) P.O. Box 422, King William's Town, 5600 Bisho King Taxi Association 4) New OL 5) 1 x 14 (Seating) 6) Bisho King Taxi Association Box 2035, King Williams Town, 5600 Gazette Number: G201708 7.1.) Proposed List of Routes – ANNEXURE BIKITA

7.1.1.) Minibus taxi-type service

1) AOECALB138737 2) M MKOSANA 7910015394086 3) P.O. Box 1760, PEELTON, KING WILLIAMS TOWN, 5600 Bisho King Taxi Association 4) New OL 5) 1 x 15 (Seating) 6) Bisho King Taxi Association Box 2035, King Williams Town, 5600 Gazette Number: G201708 7.1.) Proposed List of Routes - ANNEXURE BIKITA

7.1.1.) Minibus taxi-type service

1) AOECALB138806 2) FUNDILE NAKUPI 8608185493089 3) P.O. BOX 1656, KING WILLIAM'S TOWN, 5600 Bisho King Taxi Association 4) New OL 5) 1 x 15 (Seating) 6) Bisho King Taxi Association Box 2035, King Williams Town, 5600 Gazette Number: G201708 7.1.) Proposed List of Routes – ANNEXURE BIKITA

7.1.1.) Minibus taxi-type service

1) AOECALB138615 2) MTHETHO MAKAPELA 79070955720863) 305 ZONE 2, ZWELITSHA, ZWELITSHA, 5608 Bisho King Taxi Association 4) New OL 5) 1 x 13 (Seating) 6) Gazette Number: G201708

7.1.) Proposed List of Routes - ANNEXURE BIKITA

7.1.1.) Minibus taxi-type service

### **ANNEXURE BTTA**

- 1. Butterworth (Origin), Siwalala Taxi Rank (Destination) ecbrcad098(31002F30014I10044839)From authorized Butterworth Rank, along N2 to authorized Umtata Rank and return.
- Butterworth (Origin), Ngqeleni (Destination) ecbrcad099(31002F3100F710044840)From authorized Butterworth Rank, along N2 to Umtata, along R61, turn right to Ngqeleni and return.
- 3. Butterworth (Origin), Nqamakwe (Destination) ecbrcad094(31002F3100FQ00044831)From authorized Butterworth Rank, along N2, join R409 to Nqamakwe and return.
- 4. Butterworth (Origin), Mazeppa Bay (Destination) ecbrcad095(31002F3100NR00044836)From authorized Butterworth Rank, along N2, turn right at Ibika Junction via Tafalofefe to Mazeppa Bay and return.
- 5. Butterworth (Origin), Durban Taxi Rank (Destination) ecbrcad0928(31002F20018410207953)From Butterworth taxi rank via Idutywa join N2 proceed to Umtata drop and pickup, Tsolo, Qumbu, Mt.Frere drop and pickup, proceed to Mt Ayliff, Kokstad, drop and pickup, proceed to Harding, PortSherpstone, drop and pickup or along R61 via Port St. Johns, Lusikisiki, Flagstaff, Bizana, drop and pickup proceed to Port Edward, or along R56 via Umzimkhulu, Ixopo, Richmond, drop and pickup, proceed to Pietermaritzburg, drop and pickup, join N3 to Durban and return on the same route
- 6. Butterworth (Origin), Johannesburg Taxi Rank (Destination) ecbrcad0929(31002F1000Z310207956)From Butterworth taxi rank via Idutywa join R408 towards Engcobo join R61 via Cofimvaba, Queenstown drop and pickup proceed to N6 via Jamestown, aliwal North, drop and pickup proceed to Rouxville, Smithfield, Reddensburg,Bloemfonterin drop and pickup join N1 via Kroonstad or join R30 via Bramfort, Theunissen, Virginia, Welkom, drop and pickup proceed to
- 7. Odendaalsrus, Bothaville, Orkney, Klerksdorp drop and pickup proceed to Ventersdorp drop and pickup proceed to Derby, Rustenburg, drop and pickup proceed to join R510 towards Northham join N12 Potchstroom take R26 via Zastron, Wepener, Hobhouse, join N8 towards LadyBrand via Bethlehem join N8 towards Ladybrand, via Bethlehem join R417 towards Warden along N3 join R103 towards Vrede join R546 via Standerton, Secunda join N17 or along N2 via Umtata, Mt.Frere, Kokstad, join R617 via Franklin, Underberg, Bulweni join N3 via Howick, Mooi Rver, Escourt, Van Reneen, Harrismith, Warden, villiers, or joinR393 towards Elliot via Barkly east alon R58 turn off R392 towards Sterkspruit join R726 towards Sterkspruit join R726 towards N1 join N5 via Winburg ,Senekal to Johannesburg and return on the same route.
- 8. Butterworth (Origin), Kentani (Destination) ecbrcad093(31002F31009G00044830)From authorized Butterworth Rank, along unmarked road to Kentani Rank and return.
- 9. Butterworth (Origin), Tsomo (Destination) ecbrcad100(31002F3100L210044842)From authorized Butterworth Rank, along N2, join R409 via Nqamakwe to Tsomo and return.

- Butterworth (Origin), Engcobo (Destination) ecbrcad101(31002F31005D10044843)From Butterworth Rank, along N2, right along R409 via Ngqamakwe, Tsomo, join R61 to Engcobo and return.
- Butterworth (Origin), King Williams Town Taxi Rank (Destination) ecbrcad103(31002F30012U10044846)From authorized Butterworth Rank, along N2 to Komga, along R63 via Kei Road to authorized King Williams Town Rank and return.
- 12. Butterworth (Origin), East London Taxi Rank (Destination) ecbrcad104(31002F30012M10044848)From authorized Butterworth Rank, along N2, join Northeast Expressway to authorized East London Rank and return.
- 13. Butterworth (Origin), Port Elizabeth (Destination) ecbrcad105(31002F3100NP10044850)From authorized Butterworth Rank, along N2 to East London, join R72 via Port Alfred, join N2 to authorized Port Elizabeth Rank and return.
- 14. Butterworth (Origin), Port Elizabeth (Destination) ecbrcad106(31002F3100NP10044851)From authorized Butterworth Rank, along N2 to Komga, join R63 to King Williams Town, join N2 to authorized Port Elizabeth Rank and return.
- Butterworth (Origin), Graaff-Reinet (Destination) ecbrcad107(31002F31006B10044853)From authorized Butterworth Rank, along N2 to Komga, join R63 via King Williams Town Somerset East, join R75 to N9, along N9 to authorized Graaff-Reinet Rank and return.
- Butterworth (Origin), Cape Town Taxi Rank(Cape Town) (Destination) ecbrcad108(31002F4000WB10044854)From authorized Butterworth Rank, along N2 to East London, join R72 via Port Alfred, join N2 via Port Elizabeth and Somerset West to authorized Cape Town Rank and return.
- Butterworth (Origin), Cape Town Taxi Rank(Cape Town) (Destination) ecbrcad109(31002F4000WB10044855)From authorized Butterworth Rank, along N2 to Komga, join R63 via King Williams Town and Somerset East, join R75 to N9, along N9 to Aberdeen, along R61 to Beaufort West, along N1 through Laingsburg and Paarl to authorized Cape Town Rank and return.
- Butterworth (Origin), Bloemfontein (Destination) ecbrcad110(31002F71001G10044856)From Butterworth Rank, along N2, right along R409 via Nqamakwe, join R61 to Engcobo, along R50 to Elliot, along R58 via Barkly East, right along R392, R393, then R726 via Zastron, join R26 and R702 via Dewetsdorp to authorized Bloemfontein Rank and return.
- Butterworth (Origin), Johannesburg Taxi Rank (Destination) ecbrcad114(31002F1000Z310044864)From authorized Butterworth Rank, join R409 via Nqamakwe to R61, along R61, join N6 via Queenstown, join N1 bypassing Bloemfontein via Kroonstad to authorized Johannesburg Rank and return.
- Butterworth (Origin), Johannesburg Taxi Rank (Destination) ecbrcad115(31002F1000Z310044866)From authorized Butterworth Rank, join R409 via Nqamakwe to R61, along R61, join N6 to Bloemfontein, join R30 to Klerksdorp, join N12 to Potchefstroom, turn right to Carletonville, then right to authorized Johannesburg Rank and return.
- Butterworth (Origin), Johannesburg Taxi Rank (Destination) ecbrcad116(31002F1000Z310044872)From authorized Butterworth Rank, along N2 through Mount Frere, join R56 to Kokstad, then along R617 via Franklin and Edendale towards Pietermaritzburg, join N3 via Howick, join R34, then R26 via Frankfort to Heilbron, along R57 via Sasolburg to authorized Johannesburg Rank and return.
- 22. Butterworth (Origin), Port St. Johns (Destination) ecbrcad117(31002F3100NS10044878)From authorized Butterworth Rank, along N2 to Umtata, along R61 to Libode and Port St Johns and return.
- Butterworth (Origin), Durban Taxi Rank (Destination) ecbrcad118(31002F20018410044879)From authorized Butterworth Rank, along N2 to authorized Durban Rank and return.
- Butterworth (Origin), Durban Taxi Rank (Destination) ecbrcad119(31002F20018410044881)From authorized Butterworth Rank, along N2 through Mount Frere, join R56 to Kokstad, turn back to N2, join R56 via Umzimkulu and Richmond to Pietermaritzburg, join N3 to authorized Durban Rank and return.
- Butterworth (Origin), Mnquma Rural (Destination) ecbrcad092a(31002F3100DZ00162693)From authorized Butterworth Rank to Locations within 15 km, as well as to Msobomvu, Cuba, Ibika, Ndabakazi, Mission Location and Zagwityi and return.
- 26. Butterworth (Origin), Cape Town Taxi Rank(Cape Town) (Destination) ecbrcad0924(31002F4000WB10201454)From Butterworth Taxi Rank join N2 via East London, join R72 via Port Alfred, Alendria, or take R63 via Komga, Bisho, King William's Town, Peddie, Grahamstown, Port Elizabeth, Humansdorp, Plettenbergbay, Knysna, Wilderness, George, Mosselbay, Albertina, Riversdale, Heidelberg, Swellendam, Riversonderend, Caledon, Botrivier, Grabouw, Strand, Somerset West, Khayelitsha, or via Hermanus along R320 or along N2 join R60 via Ashton, Robertson, Worcester, or along R43 via Villersdorp, or towards Alice, Fort Beautfort, Adelaide, Bedford, Cookhouse, Somerset East, Pearston, Graaff-Reinet, join N9 towards Aberdeen, join R61 via Beaufort West, join N1 via Laingsburg, Touws River, Worcester, Paarl, Bellville, or towards Ndabakazi Junction, join R409 via Ngqamakwe, Tsomo, join R61 via Queenstown, Tarkastad, Cradock, join N10 take R61 and join N9 towards Graaff-Reinet to Cape Town and return either way on the same route.
- 27. Butterworth (Origin), Durban Taxi Rank (Destination) ecbrcad0925(31002F20018410201455)From Butterworth Taxi Rank via Idutywa join N2 via Mthatha, Tsolo, Qumbu, Mount Frere, Mount Ayliff, Kokstad, Harding, Port Shepstone, or along R61 via Port st Johns, Lusikisiki, Flagstaff, Bizana, Port Edward, or along R56 via UMzimkhulu, Ixopo, Richmond, Pietermaritzburg, join N3 to Durban and return either way on the same route.
- Butterworth (Origin), Johannesburg Taxi Rank (Destination) ecbrcad0926(31002F1000Z310201456)From Butterworth Taxi Rank via Idutywa, join R408 towards Ngcobo, join R61 via Cofimvaba, Queenstown, join N6 via Jamestown, Aliwal North, Rouxville, Smithfield, Reddersburg, Bloemfontein, join N1 via Kroonstad, or join R30 via Braamfort, Theunissen, Virginia, Welkom, Odendaalsrus, Bothaville, Orkney, Klerksdorp, Ventersdorp, Derby, Rustenburg, join R510 towards,

Northam, join N12 or via Potchefstroom, take R26 via Zastron, Wepener, Hobhouse, join N8 towards Ladybrand, via Bethlehem, join R714 towards Warden, along N3 join R103 towards Vrede, join R546 via Standerton, Secunda, join N17 or along N2 via Mthatha, Mount Frere, Kokstad, join R617 via Franklin, Underberg, Bulwer, join N3 via Howick, Mooi River, Escourt, Van Renen, Harrismith, Warden, Villiers, or join R393 towards Elliot, via Barkly East, Along R58 turn off R392 towards Sterkspruit, join R726 towards N1 join N5 via Winburg, Senekal to Johannesburg and return either on the same route

29. Butterworth (Origin), Bellville taxi rank (Destination) - ecbrcad0927(31002F4000S610207952)From Butterworth taxi rank join N2 via East London drop and pickup, proceed and join R72 via Port Alfred drop and pickup proceed to Alexandria or take R63 via Komga, Bisho, King Williamstown, Peddie, Grahamstown, drop and pickup proceed to Port Elizabeth drop and pickup proceed to Humansdorp, Plettenburgbay drop and pickup proceed to Knysna, Wilderness, George drop and pickup, Mosselbay drop and pickup proceed to Albertina, Riversondered, Caledon, Botrivier, Grabowdrp[ and [ocli [rpceed to Strand ,Somerset West,Khayelitsha drop and pickup via Hermanus along R320 or along N2 join R60 via Ashton,Robertson,Worcester, or alongR43 via Villiersdorp, or towards Alice, FortBeaufort,Adelaide Bedford, Cookhouse, Somerset East, drop and pickup proceed to Pearson, GraafReinet drop and pickup, proceed or join N9 towards Aberdeen, join R61 via Beaufort West, join N1 via Lainsburg, TouwsRiver, Worcester, Paarl drop and pickup, proceed to Belville drop and pickup and return on the same route

1) AOECALB139265 2) Mandla Welkom Solombela 5512075438084 3) P.O. Box 963, Butterworth, 4960 Butterworth Taxi Association 4) New OL 5) 1 x 14 (Seating) 6) Gazette Number: G201708

7.1.) Proposed List of Routes - ANNEXURE BTTA

7.1.1.) Minibus taxi-type service

1) AOECALB138733 2) NGANGASIVA MAHLANGENI 6810315610085 3) Private Bag X1320, IDUTYWA, 5000 Butterworth Taxi Association 4) New OL 5) 1 x 15 (Seating) 6) Butterworth Taxi Association Box 190, Butterworth, 4960 Gazette Number: G201708 7.1.) Proposed List of Routes –ANNEXURE BTTA 7.1.1.) Minibus taxi-type service

# **ANNEXURE BTUTA**

- Butterworth (Origin), Mnquma Rural (Destination) ecbrcad092a(31002F3100DZ00162693)From authorized Butterworth 1. Rank to Locations within 15 km, as well as to Msobomvu, Cuba, Ibika, Ndabakazi, Mission Location and Zagwityi and return
- Butterworth (Origin), Cape Town Taxi Rank(Cape Town) (Destination) ecbrcad0920(31002F4000WB10201448)From 2. Butterworth Taxi Rank join N2 via East London, join R72 via Port Alfred, Alexandria, or take R63 via Komga, Bisho join N2 via Port King William's Town, Peddie, Grahamstown, Port Elizabeth, Humansdorp, Plettenbergbay, Knysna, Wilderness, George, Mosselbay, Albertina, Riversdale, Heidelberg, Swellendam, Riversonderend, Caledon, Botrivier, Grabouw, Strand, Somerset West, Khayelitsha, or via Hermanus along R320 or along N2 join R60 via Ashton, Robertson, Worcester, or along R43 via Villersdorp, or towards Alice, Fort Beautfort, Adelaide, Bedford, Cookhouse, Somerset East, Pearston, Graaff-Reinet, join N9 towards Aberdeen, join R61 towards Beaufort West, join N1 via Laingsburg, Touws River, Worcester, Paarl, Bellville, or along N2 via Peddie, Grahamstown, or at Ndabakazi Junction, join R409 via Ngqamakhwe, Tsomo, join R61 via Queenstown, Tarkastard, Cradock, join N10 take R61 and join N9 towards Graaff-Reinet to Cape Town Taxi Rank and return either way on the same routes.
- Butterworth (Origin), Durban Taxi Rank (Destination) ecbrcad0922(31002F20018410201452)From Butterworth Taxi Rank via Idutywa join N2 via Umtata, Tsolo, Qumbu, Mount Frere, Mount Aliff, Kokstad, Harding, Port Shepstone, or along R61 via Port st Johns, Lusikisiki, Flagstaff, Bizana, Port Edward, or along via, Umzikhulu, Ixopo, Richmond, Pietermaritzburg, join N3 to Durban and either way on the same way.
- Butterworth (Origin), Johannesburg Taxi Rank (Destination) ecbrcad0923(31002F1000Z310201453)From Butterworth 4 Taxi Rank via Idutywa, join R408 towards Ngcobo, join R61 via Cofimvaba, Queenstown, join N6 via Jamestown, Aliwal North, Rouxville, Smithfield, Reddersburg, Bloemfontein, join N1 via Kronstad, or join R721 via Parys, join R500 via Fouchville, Carletonville, join N12 or join R30 via Bramfort, Theunnissen, Virginia, Welkom, Odendaalsrus, Bothaville, Orkney, Klerksdorp, Ventersdorp, Derby, Rustenburg, join R510 towards Northam, join N12 or via Potchefstroom or via Rouxville along R26 via Zastron, Wepener, Hobhouse, join N8 towards Ladybrand, via Bethlehem, join R714 towards Warden, along N3 join R103 towards Vrede, join R546 via Standerton, Secunda, join N17 or along N2 via Mthatha, Mount Frere, Kokstad, join R617 via Franklin, Underberg, Bulwer, join N3 via Howick, Mooi River, Escourt, Van Renen, Harrismith, Warden, Villiers, or join R393 towards, Elliot, via Barkly East, along R58 turn off R392 towards Sterkspruit, join R726 towards N1 join N5 via Winburg, Senekal to Johannesburg and return either way on the same route.
- Butterworth (Origin), Kentani (Destination) ecbrcad093(31002F31009G00044830)From authorized Butterworth Rank, 5. along unmarked road to Kentani Rank and return.
- 6. Butterworth (Origin), Ngamakwe (Destination) - ecbrcad094(31002F3100FQ00044831)From authorized Butterworth Rank, along N2, join R409 to Ngamakwe and return.
- Butterworth (Origin), Idutywa (Destination) ecbrcad096(31002F31008B10044837)From authorized Butterworth Rank, 7 along N2 to Idutywa Rank and return.
- Butterworth (Origin), Willowvale (Destination) ecbrcad097(31002F3100MS10044838)From authorized Butterworth 8. Rank, along N2 to Idutywa, along unmarked road Willowvale Rank and return.
- Butterworth (Origin), Siwalala Taxi Rank (Destination) ecbrcad098(31002F30014I10044839)From authorized 9. Butterworth Rank, along N2 to authorized Umtata Rank and return.

No. 41174 15

- 10. Butterworth (Origin), Tsomo (Destination) ecbrcad100(31002F3100L210044842)From authorized Butterworth Rank, along N2, join R409 via Nqamakwe to Tsomo and return.
- 11. Butterworth (Origin), Queenstown Taxi Rank (Destination) ecbrcad102(31002F30012K10044845)From Butterworth Rank, along N2, join R409 via Tsomo, join R61, join N6 to authorized Queenstown Rank and return.
- Butterworth (Origin), King Williams Town Taxi Rank (Destination) ecbrcad103(31002F30012U10044846)From authorized Butterworth Rank, along N2 to Komga, along R63 via Kei Road to authorized King Williams Town Rank and return.
- 13. Butterworth (Origin), East London Taxi Rank (Destination) ecbrcad104(31002F30012M10044848)From authorized Butterworth Rank, along N2, join Northeast Expressway to authorized East London Rank and return.
- 14. Butterworth (Origin), Port Elizabeth (Destination) ecbrcad105(31002F3100NP10044850)From authorized Butterworth Rank, along N2 to East London, join R72 via Port Alfred, join N2 to authorized Port Elizabeth Rank and return.
- 15. Butterworth (Origin), Port Elizabeth (Destination) ecbrcad106(31002F3100NP10044851)From authorized Butterworth Rank, along N2 to Komga, join R63 to King Williams Town, join N2 to authorized Port Elizabeth Rank and return.
- Butterworth (Origin), Cape Town Taxi Rank(Cape Town) (Destination) ecbrcad108(31002F4000WB10044854)From authorized Butterworth Rank, along N2 to East London, join R72 via Port Alfred, join N2 via Port Elizabeth and Somerset West to authorized Cape Town Rank and return.
- 17. Butterworth (Origin), Cape Town Taxi Rank(Cape Town) (Destination) ecbrcad109(31002F4000WB10044855)From authorized Butterworth Rank, along N2 to Komga, join R63 via King Williams Town and Somerset East, join R75 to N9, along N9 to Aberdeen, along R61 to Beaufort West, along N1 through Laingsburg and Paarl to authorized Cape Town Rank and return.
- 18. Butterworth (Origin), Welkom (Destination) ecbrcad111(31002F7100MF10044858)From authorized Butterworth Rank, join R409 via Nqamakwe to R61, along R61, join N6 to Bloemfontein, join R30 to authorized Welkom Rank and return.
- Butterworth (Origin), Klerksdorp Taxi Rank(Klerksdorp) (Destination) ecbrcad112(31002F6000XZ10044860)From authorized Butterworth Rank, join R409 via Nqamakwe R61, along R61, join N6 to Bloemfontein, join R30 to authorized Klerksdorp Rank and return.
- Butterworth (Origin), Carletonville (Destination) ecbrcad113(31002F11002P10044863)From authorized Butterworth Rank, join R409 via Nqamakwe to R61, along R61, join N6 to Bloemfontein, join R30 to Klerksdorp, along N12 via Potchefstroom to authorized Carletonville Rank and return.
- 21. Butterworth (Origin), Johannesburg Taxi Rank (Destination) ecbrcad114(31002F1000Z310044864)From authorized Butterworth Rank, join R409 via Nqamakwe to R61, along R61, join N6 via Queenstown, join N1 bypassing Bloemfontein via Kroonstad to authorized Johannesburg Rank and return.
- 22. Butterworth (Origin), Johannesburg Taxi Rank (Destination) ecbrcad115(31002F1000Z310044866)From authorized Butterworth Rank, join R409 via Nqamakwe to R61, along R61, join N6 to Bloemfontein, join R30 to Klerksdorp, join N12 to Potchefstroom, turn right to Carletonville, then right to authorized Johannesburg Rank and return.
- 23. Butterworth (Origin), Durban Taxi Rank (Destination) ecbrcad118(31002F20018410044879)From authorized Butterworth Rank, along N2 to authorized Durban Rank and return.

1) AOECALB139739 2) TS MKHETO 5903180208084 3) 2204 CUBA, BUTTERWORTH, BUTTERWORTH, 4960 Butterworth Uncedo Service Taxi Association 4) New OL 5) 1 x 15 (Seating) 6) Butterworth Uncedo Service Taxi Association P.O. Box 355, Butterworth, 4960 Gazette Number: G201708

7.1.) Proposed List of Routes – ANNEXURE BTUTA

7.1.1.) Minibus taxi-type service

1) AOECALB139318 2) N PONI 5404125771088 3) 6384 Ext 24, Butterworth, 4960 Butterworth Uncedo Service Taxi Association 4) LECOLBEC10225 Additional Authority 5) 1 x 15 (Seating) 6) Butterworth Uncedo Service Taxi Association P.O. Box 355, Butterworth, 4960 Gazette Number: G201708

7.1.) Proposed List of Routes – ANNEXURE BTUTA

7.1.1.) Minibus taxi-type service

7.2.) Current List of Routes

7.2.1.) Minibus taxi-type service

Butterworth (Origin), Willowvale (Destination) - ecbrcad097(31002F3100MS10044838)From authorized Butterworth

Rank, along N2 to Idutywa, along unmarked road Willowvale Rank and return. 7.2.1.1. Butterworth (Origin), Idutywa (Destination) - ecbrcad096(31002F31008B10044837)From authorized Butterworth Rank,

along N2 to Idutywa Rank and return.

7.2.1.2. Butterworth (Origin), Siwalala Taxi Rank (Destination) - ecbrcad098(31002F30014I10044839)From authorized Butterworth Rank, along N2 to authorized Umtata Rank and return.

7.2.1.3. Butterworth (Origin), Tsomo (Destination) - ecbrcad100(31002F3100L210044842)From authorized Butterworth Rank, along N2, join R409 via Ngamakwe to Tsomo and return.

7.2.1.4. Butterworth (Origin), King Williams Town Taxi Rank (Destination) - ecbrcad103(31002F30012U10044846)From authorized Butterworth Rank, along N2 to Komga, along R63 via Kei Road to authorized King Williams Town Rank and return.

7.2.1.5. Butterworth (Origin), Port Elizabeth (Destination) - ecbrcad105(31002F3100NP10044850)From authorized Butterworth Rank, along N2 to East London, join R72 via Port Alfred, join N2 to authorized Port Elizabeth Rank and return.

7.2.1.6. Butterworth (Origin), Queenstown Taxi Rank (Destination) - ecbrcad102(31002F30012K10044845)From Butterworth Rank, along N2, join R409 via Tsomo, join R61, join N6 to authorized Queenstown Rank and return.

7.2.1.7.Butterworth (Origin), East London Taxi Rank (Destination) - ecbrcad104(31002F30012M10044848)From authorized

Butterworth Rank, along N2, join Northeast Expressway to authorized East London Rank and return.

7.2.1.8. Butterworth (Origin), Port Elizabeth (Destination) - ecbrcad106(31002F3100NP10044851)From authorized Butterworth Rank, along N2 to Komga, join R63 to King Williams Town, join N2 to authorized Port Elizabeth Rank and return.

7.2.1.9. Butterworth (Origin), Durban Taxi Rank (Destination) - ecbrcad118(31002F20018410044879)From authorized Butterworth Rank, along N2 to authorized Durban Rank and return.

7.2.1.1 Area of Operation - From authorized Butterworth Rank to Locations within 15 km, as well as to Msobomvu, Cuba, Ibika, Ndabakazi, Mission Location and Zagwityi and return. - ecbrcad092(EC0ecbrcad0920044828)From authorized Butterworth Rank to Locations within 15 km, as well as to Msobomvu, Cuba, Ibika, Ndabakazi, Mission Location and Zagwityi and return.

7.2.1.1 Butterworth (Origin), Kentani (Destination) - ecbrcad093(31002F31009G00044830)From authorized Butterworth Rank, along unmarked road to Kentani Rank and return.

7.2.1.1 Butterworth (Origin), Nqamakwe (Destination) - ecbrcad094(31002F3100FQ00044831)From authorized Butterworth Rank, along N2, join R409 to Nqamakwe and return.

1) AOECALB139319 2) N PONI 5404125771088 3) 6384 Ext 24, Butterworth, 4960 Butterworth Uncedo Service Taxi Association 4) New OL 5) 1 x 13 (Seating) 6) Butterworth Uncedo Service Taxi Association P.O. Box 355, Butterworth, 4960 Gazette Number: G201708 7.1.) Proposed List of Routes – ANNEXURE BTUTA

7.1.1.) Minibus taxi-type service

1) AOECALB138696 2) MICHAEL KOLANI NGXAKAZA 6208115724083 3) PO Box 413, BUTTERWORTH, BUTTERWORTH, 4960 Butterworth Uncedo Service Taxi Association 4) New OL 5) 1 x 15 (Seating) 6) Gazette Number: G201708 7.1.) Proposed List of Routes – ANNEXURE BTUTA 7.1.1) Michine to the construction of the service of t

7.1.1.) Minibus taxi-type service

1) AOECALB138551 2) SOLOMON GALELIMALI 6409285839087 3) 6299 EXT. 23, BUTTERWORTH, BUTTERWORTH, 4960 Butterworth Uncedo Service Taxi Association 4) New OL 5) 1 x 13 (Seating) 6) Butterworth Uncedo Service Taxi Association P.O. Box 355, Butterworth, 4960 Gazette Number: G201708

7.1.) Proposed List of Routes – ANNEXURE BTUTA

7.1.1.) Minibus taxi-type service

# ANNEXURE ELDISTA

- East London Taxi Rank (Origin), East London (Stopping Point 1), East London (Destination) ecbrcad001(30012M31004U00042984)From authorized East London Rank to any designated Taxi Stops within East London and return.
- 2. East London Taxi Rank (Origin), East London (Destination) ecbrcad008(30012M31004U00043002)From East London Rank, along Western Ave, Grenville Road and N2 to Berlin and return.
- 3. East London Taxi Rank (Origin), East London Taxi Rank (Destination) ecbrcad009(30012M30012M00043003)From authorized East London Rank, along N2 to authorized King Williams Town Rank and return.
- 4. East London Taxi Rank (Origin), COMMERCIAL (Quigney) (Via Point 1), North East Expressway (East London) (Via Point 2), N2 (East London) (Via Point 3), Butterworth (Destination) ecbrcad013(30012M31002F10043027)From authorized East London Rank, along Commercial Road, join Northeast Expressway, along N2 to Butterworth Taxi Rank and return
- East London Taxi Rank (Origin), Queenstown Taxi Rank (Destination) ecbrcad016(30012M30012K10043031)From authorized East London Rank to Commercial Road, left onto the North East Expressway, left at the Traffic Circle, along the N6 to authorized Queenstown Rank and return.
- East London Taxi Rank (Origin), Queenstown Taxi Rank (Destination) ecbrcad017(30012M30012K10043032)From authorized East London Rank to Western Ave, left into Grenville Road, right onto the N2 to King Williams Town, along R346 to join N6, continue via Stutterheim and Cathcart, turn left into R345 to Whittlesea, along R67 to authorized Queenstown Rank and return.
- 7. East London Taxi Rank (Origin), Port Elizabeth (Destination) ecbrcad024(30012M3100NP10043046)From authorized East London Rank, along R72 via Port Alfred, then along N2 to authorized Port Elizabeth Rank and return.
- East London Taxi Rank (Origin), Port Elizabeth (Destination) ecbrcad025(30012M3100NP10043047)From authorized East London Rank to Western Ave, left into Grenville Road, right onto the N2 to authorized Port Elizabeth Rank and return.
- East London Taxi Rank (Origin), Siwalala Taxi Rank (Destination) ecbrcad029(30012M30014l10043051)From authorized East London Rank to Commercial Road, left into North East Expressway, right onto the N2 to authorized Umtata Rank and return.

1) AOECALB139589 2) J.A. SWARTS 8302165132087 3) 35 Sonneblom Street, Parkridge, EAST LONDON, 5209 East London District Taxi Association 4) New OL 5) 1 x 15 (Seating)6) East London District Taxi Association 60 Dunoon Road, Buffalo Flats, East London, 5206 Gazette Number: G201708

7.1.) Proposed List of Routes – ANNEXURE ELDISTA

7.1.1.) Minibus taxi-type service

1) AOECALB139590 2) J.A. SWARTS 8302165132087 3) 35 Sonneblom Street, Parkridge, EAST LONDON, 5209 East London District Taxi Association 4) New OL 5) 1 x 15 (Seating) 6) East London District Taxi Association 60 Dunoon Road, Buffalo Flats, East London, 5206 Gazette Number: G201708 (11 Oct 2017) 7.1.) Proposed List of Routes – ANNEXURE ELDISTA

7.1.1.) Minibus taxi-type service

### **ANNEXURE ELTA**

- 1. East London Taxi Rank (Origin), Mooiplaas (Great Kei Rural) (Destination) ecbrcad011(30012M3204DA10043045)From authorized East London Rank, along Northeast Expressway, join N2 to Mooiplaas and return.
- 2. East London Taxi Rank (Origin), Port Elizabeth (Destination) ecbrcad024(30012M3100NP10043046)From authorized East London Rank, along R72 via Port Alfred, then along N2 to authorized Port Elizabeth Rank and return.
- East London Taxi Rank (Origin), Port Elizabeth (Destination) ecbrcad025(30012M3100NP10043047)From authorized East London Rank to Western Ave, left into Grenville Road, right onto the N2 to authorized Port Elizabeth Rank and return.
- 4. East London Taxi Rank (Origin), Cape Town Taxi Rank(Cape Town) (Destination) ecbrcad026(30012M4000WB10043048)From authorized East London Rank, along R72 via Port Alfred, then along N2 via Port Elizabeth and Somerset West to authorized Cape Town Rank and return.
- East London Taxi Rank (Origin), Siwalala Taxi Rank (Destination) ecbrcad029(30012M30014I10043051)From authorized East London Rank to Commercial Road, left into North East Expressway, right onto the N2 to authorized Umtata Rank and return.
- East London Taxi Rank (Origin), Cape Town Taxi Rank(Cape Town) (Destination) ecbrcad027(30012M4000WB10043049)From authorized East London Rank to Western Ave, left into Grenville Road, right onto the N2 via King Williams Town and Somerset West to authorized Cape Town Rank and return.
- 7. East London Taxi Rank (Origin), Durban Taxi Rank (Destination) ecbrcad030(30012M20018410043052)From authorized East London Rank to Commercial Road, left into North East Expressway, right onto the N2 to authorized Durban Rank and return.
- East London Taxi Rank (Origin), Bloemfontein (Destination) ecbrcad031(30012M71001G10043053)From authorized East London Rank to Commercial Road, left onto the North East Expressway, left at the Traffic Circle, along the N6 to authorized Bloemfontein Rank and return.
- East London Taxi Rank (Origin), Bloemfontein (Destination) ecbrcad032(30012M71001G10043054)From authorized East London Rank to Western Ave, left into Grenville Road, right onto the N2 to King Williams Town, along R346 to join N6, continue via Stutterheim to authorized Bloemfontein Rank and return.
- 10. East London Taxi Rank (Origin), Johannesburg Taxi Rank (Destination) ecbrcad034(30012M1000Z310043056)From authorized East London Rank to Commercial Road, left onto the North East Expressway, left at the Traffic Circle, along the N6 towards Bloemfontein, join N1 and bypass Bloemfontein to authorized Johannesburg Rank and return.
- 11. East London Taxi Rank (Origin), Johannesburg Taxi Rank (Destination) ecbrcad035(30012M1000Z310043057)From authorized East London Rank to Commercial Road, left onto the North East Expressway, left at the Traffic Circle, along the N6 to Bloemfontein, join R30 through Welkom to Klerksdorp, join N12 via Potchefstroom, turn right to Carletonville, then right to authorized Johannesburg Rank and return.
- East London (Origin), Buffalo City Rural (Destination) ECBRCAD002a(31004U31002A00162660)From authorized East London Rank any Location/Squater Camp within 20 km of East London, incl. Kwelera, Esanthini, Kwetyana, Grey Hospital, Needs Camp, Mount Coke and Newlands and return.
- East London Taxi Rank (Origin), East London (Stopping Point 1), East London (Destination) ecbrcad001(30012M31004U00042984)From authorized East London Rank to any designated Taxi Stops within East London and return.
- East London Taxi Rank (Origin), East London (Via Point 1), East London (Destination) ecbrcad003(30012M31004U00042997)From authorized East London Rank, along Northeast Expressway, join N2 and Old Transkei Road to Gonubie and return.
- 15. East London Taxi Rank (Origin), East London (Destination) ecbrcad005(30012M31004U00042999)From authorized East London Rank, along Mdantsane Access Road to Mdantsane Rank and return.
- 16. East London Taxi Rank (Origin), East London Taxi Rank (Destination) ecbrcad006(30012M30012M00043000)From authorized East London Rank, along Ziphunzana Bypass to Mdantsane Rank and return
- 17. East London Taxi Rank (Origin), East London (Destination) ecbrcad008(30012M31004U00043002)From East London Rank, along Western Ave, Grenville Road and N2 to Berlin and return.
- 18. East London Taxi Rank (Origin), East London Taxi Rank (Destination) ecbrcad009(30012M30012M00043003)From authorized East London Rank, along N2 to authorized King Williams Town Rank and return.

- 19. East London Taxi Rank (Origin), North East Expressway (East London) (Via Point 1), N2 (East London) (Via Point 2), Cintsa (East London) (Stopping Point 1), East London Taxi Rank (Destination) ecbrcad010(30012M30012M00043012)From authorized East London Rank, along Northeast Expressway, join N2 and East Coast Resorts Road to Cintsa and return.
- East London Taxi Rank (Origin), COMMERCIAL (Quigney) (Via Point 1), North East Expressway (East London) (Via Point 2), N2 (East London) (Via Point 3), Butterworth (Destination) ecbrcad013(30012M31002F10043027)From authorized East London Rank, along Commercial Road, join Northeast Expressway, along N2 to Butterworth Taxi Rank and return
- 21. East London Taxi Rank (Origin), Queenstown Taxi Rank (Destination) ecbrcad016(30012M30012K10043031)From authorized East London Rank to Commercial Road, left onto the North East Expressway, left at the Traffic Circle, along the N6 to authorized Queenstown Rank and return.
- 22. East London Taxi Rank (Origin), Queenstown Taxi Rank (Destination) ecbrcad017(30012M30012K10043032)From authorized East London Rank to Western Ave, left into Grenville Road, right onto the N2 to King Williams Town, along R346 to join N6, continue via Stutterheim and Cathcart, turn left into R345 to Whittlesea, along R67 to authorized Queenstown Rank and return.
- 23. East London Taxi Rank (Origin), Queenstown Taxi Rank (Destination) ecbrcad018(30012M30012K10043033)From authorized East London Rank to Western Ave, left into Grenville Road, right onto the N2 to King Williams Town, along R346 to join N6, continue via Stutterheim and Cathcart to authorized Queenstown Rank and return.
- 24. East London Taxi Rank (Origin), Port Alfred (Destination) ecbrcad019(30012M3100HC10043034)From authorized East London Rank, along R72 to authorized Port Alfred Rank and return

1) AOECALB139866 2) MZOLI TWANI 7712125311087 3) 110315 Belekumntwana Location, MOOIPLAAS, 5288 East London Taxi Association 4) New OL 5) 1 x 13 (Seating) 6) Gazette Number: G201708

7.1.) Proposed List of Routes - ANNEXURE ELTA

7.1.1.) Minibus taxi-type service

1) AOECALB139867 2) MZOLI TWANI 7712125311087 3) 110315 Belekumntwana Location, MOOIPLAAS, 5288 East London Taxi Association 4) New OL 5) 1 x 15 (Seating) 6) Gazette Number: G201708 7.1.) Proposed List of Routes - ANNEXURE ELTA

7.1.1.) Minibus taxi-type service

1) AOECALB139825 2) MANGALISO MPOLONGWANA 7403095751086 3) 179 ARPHEN ROAD, VERGENOEG, EAST LONDON, 5201 East London Taxi Association 4) New OL 5) 1 x 6 (Seating) 6) East London Taxi Association P OBOX 847, EAST LONDON, 5200 Gazette Number: G201708

7.1.) Proposed List of Routes - ANNEXURE ELTA

7.1.1.) Minibus taxi-type service

1) AOECALB139746 2) Stanford Prins 6208165178081 3) 10 Uxbridge Road, Morningside, East London, 5247 East London Taxi Association 4) New OL 5) 1 x 15 (Seating) 6) Gazette Number: G201708

7.1.) Proposed List of Routes - ANNEXURE ELTA

7.1.1.) Minibus taxi-type service

1) AOECALB139096 2) Thanduxolo Pampila 7707095905082 3) 1320C Section, Duncan Village, East London, 5209 East London Taxi Association 4) New OL 5) 1 x 15 (Seating) 6) East London Taxi Association P OBOX 847, EAST LONDON, 5200 Gazette Number: G201708 7.1.) Proposed List of Routes - ANNEXURE ELTA

7.1.1.) Minibus taxi-type service

1) AOECALB138950 2) Veron Antonio Weimers 82050950740813) 83 Catto Road, Buffalo Flats, East London, 5209 East London Taxi Association 4) New OL 5) 1 x 14 (Seating) 6) East London Taxi Association P OBOX 847, EAST LONDON, 5200 Gazette Number: G201708 7.1.) Proposed List of Routes – ANNEXURE ELTA

7.1.1.) Minibus taxi-type service

1) AOECALB138880 2) ZWELIDUMILE KAJI 7105195431085 3) 37 SAPHERE ROAD, EGOLI T/S, EAST LONDON, 5219 East London Taxi Association 4) New OL 5) 1 x 6 (Seating) 6) Gazette Number: G201708 7.1.) Proposed List of Routes – ANNEXURE ELTA

7.1.1.) Minibus taxi-type service

1) AOECALB138705 2) AKHONA WILLIAMS 8710205448083 3) 49 ANDRIES CRESCENT, BUFFALO FLATS, EAST LONDON, 5209 East London Taxi Association 4) New OL 5) 1 x 15 (Seating) 6) Gazette Number: G201708 7.1.) Proposed List of Routes – ANNEXURE ELTA

7.1.1.) Minibus taxi-type service

# ANNEXURE FBUTA

- Fort Beaufort (Origin), Humansdorp (Destination) ecbrcad145(31005Q31008810044920)From authorized Fort Beaufort Rank, along R67, join N2 to authorized Humansdorp Rank and return.
- 2. Fort Beaufort (Origin), Cape Town Taxi Rank(Cape Town) (Destination) - ecbrcad146(31005Q4000WB10044921)From authorized Fort Beaufort Rank, along R67, join N2 via Port Elizabeth and Somerset West to authorized Cape Town Rank and return.

- 3. Fort Beaufort (Origin), Cape Town Taxi Rank(Cape Town) (Destination) ecbrcad147(31005Q4000WB10044922)From authorized Fort Beaufort Rank, along R63 via Somerset East, right into the R75 to Graaff Reinet, along N9 to Aberdeen, along R61 to Beaufort West, along N1 via Paarl to authorized Cape Town Rank and return.
- 4. Fort Beaufort (Origin), Johannesburg Taxi Rank (Destination) ecbrcad148(31005Q1000Z310044923)From authorized Fort Beaufort Rank, along R67 via Whittlesea, join R61 to Queenstown, along N6 via Aliwal North, join N1 bypassing Bloemfontein via Kroonstad and Vanderbijlpark to authorized Johannesburg Rank and return.
- Fort Beaufort (Origin), Johannesburg Taxi Rank (Destination) ecbrcad149(31005Q1000Z310044924)From authorized Fort Beaufort Rank, along R63, along N10 via Cradock, along N9, along N1 via Edenburg to authorized Johannesburg Rank and return.
- Fort Beaufort (Origin), Kokstad (Destination) ecbrcad150(31005Q21009Z10044925)From authorized Fort Beaufort Rank, along R63, join N2 to King Williams Town, along R63 via Kei Road to Komga, along N2 via Mount Frere, join R56 to authorized Kokstad Rank and return.
- Fort Beaufort (Origin), Durban Taxi Rank (Destination) ecbrcad151(31005Q20018410044926)From authorized Fort Beaufort Rank, along R63, join N2 to King Williams Town, along R63 via Kei Road to Komga, along N2 to authorized Durban Rank and return.
- Fort Beaufort (Origin), Nkonkobe Rural (Destination) ecbrcad134a(31005Q3100Fl00162783)From authorized Fort Beaufort Rank to Cape College, Thubalethu, Healdtown Villages, Tinis, Zwide, Dorrington and Newtown and return.
- 9. Fort Beaufort (Origin), Alice (Destination) ecbrcad135(31005Q31000B00044907)From authorized Fort Beaufort Rank, along R63 to Alice Rank and return.
- Fort Beaufort (Origin), Adelaide (Destination) ecbrcad136(31005Q31000310044908)From authorized Fort Beaufort Rank, along R63 to Adelaide Rank and return.
- 11. Fort Beaufort (Origin), Seymore (Destination) ecbrcad137(31005Q3100JE00044909)From authorized Fort Beaufort Rank, along R67 to Seymour Rank and return.
- 12. Fort Beaufort (Origin), King Williams Town (Destination) ecbrcad138(31005Q31009P10044910)From authorized Fort Beaufort Rank, along R63, join N2 to authorized King Williams Town Rank and return.
- Fort Beaufort (Origin), Whittlesea/Sada (Destination) ecbrcad139(31005Q3100MO10044911)From authorized Fort Beaufort Rank, along R67 to authorized Whittlesea Rank and return.
- 14. Fort Beaufort (Origin), Queenstown (Destination) ecbrcad140(31005Q3100HT10044913)From authorized Fort Beaufort Rank, along R67 via Whittlesea, join R61 to authorized Queenstown Rank and return.
- Fort Beaufort (Origin), Cradock (Destination) ecbrcad141(31005Q31003H10044914)From authorized Fort Beaufort Rank, along R63, join N10 to authorized Cradock Rank and return.
- 16. Fort Beaufort (Origin), Somerset East (Destination) ecbrcad142(31005Q3100JI10044916)From authorized Fort Beaufort Rank, along R63, join N10 to Cookhouse, along R63 to authorized Somerset East Rank and return.
- 17. Fort Beaufort (Origin), Grahamstown (Destination) ecbrcad143(31005Q31006E10044917)From authorized Fort Beaufort Rank, along R67, join N2 to authorized Grahamstown Rank and return.
- Fort Beaufort (Origin), Port Elizabeth (Destination) ecbrcad144(31005Q3100NP10044918)From authorized Fort Beaufort Rank, along R67, join N2 to authorized Port Elizabeth Rank and return.

1) AOECALB139737 2) MZIMKULU CHRISTOPHER OYISI 5611205526089 3) P.O. BOX 31, BALFOUR, 5740 Fort Beaufort Uncedo Service Taxi Association 4) New OL 5) 1 x 13 (Seating) 6) Gazette Number: G201708 7.1.) Proposed List of Routes – ANNEXURE FBUTA 7.1.1.) Minibus taxi-type service

# **ANNEXURE GITA**

- 1. King Williams Town (Origin), Berlin (East London) (Destination) ecbrcad200(31009P3204K500045030)From authorized King Williams Town Rank, along N2 to Berlin Rank and return.
- King Williams Town (Origin), Border Technikon (East London) (Destination) ecbrcad201(31009P320AFK00045031)From authorized King Williams Town Rank, along N2 to Border Technikon, Berlin and return.
- King Williams Town (Origin), Ilitha Township (Buffalo City Rural) (Destination) ecbrcad202(31009P3204K400045032)From authorized King Williams Town Rank, along N2 to Ilitha-Ndevana and return.
- 4. King Williams Town (Origin), Mdantsane (East London) (Destination) ecbrcad203(31009P3204IW00045033)From authorized King Williams Town Rank, along R102 to authorized Mdantsane Rank and return.
- King Williams Town (Origin), King Williams Town (Destination) ecbrcad199(31009P31009P00045029)From authorized King Williams Town Rank to Ndakana, Peelton, Skobeni, Rhamyiba, Luphondweni, Cwengcwe, Kwamxhalanga, Mxhalanga, Zinyoka, Kwanyande, Balazi, Ethembeni, Liefeld, Nkqantosi, Debe Nek, Gubevu, Bulembu, Kwaqwele,

Mamata, Handasi, Masingata, Pirrie, Modaka, Zigodlo, Bonke, Godidi, Kwajubisa, Zimbaba, Mtyolo, Kwalini, Rhayi, Noncampa, Gwaba, Gxwalane, Bhele, Qaga, Masele, Qugqwala, Tyata, Kalana, Tamarha, Dolomba, Zalarha, Mtati, Dubu, Zwelitsha, Machibini, Mimosa Park, Welcome Wood, Gwili-Gwili, Qongqotha, Gwethu, Twecu, Mlakalaka, Phakamisa, Breidbach, Mount Coke and Ndileka return.

- King Williams Town (Origin), East London Taxi Rank (Destination) ecbrcad204(31009P30012M00045034)From authorized King Williams Town Rank along N2 to authorized East London Rank and return.
- 7. King Williams Town (Origin), East London Taxi Rank (Destination) ecbrcad205(31009P30012M00045035)From authorized King Williams Town Rank, along N2 to Berlin, then proceed along N2 to authorized East London Rank and return.
- 8. Bisho (Origin), Mdantsane (East London) (Destination) ecbrcad083(3100NQ3204IW00044809)From authorized Bisho Rank, along N2 and R102 to authorized Mdantsane Rank and return.
- 9. Bisho (Origin), Berlin (East London) (Destination) ecbrcad084(3100NQ3204K500044810)From authorized Bisho Rank, along N2 to authorized Berlin Rank and return.
- Bisho (Origin), Border Technikon (Buffalo City Rural) (Destination) ecbrcad085(3100NQ3204KD00044812)From authorized Bisho Rank, along N2 to Border Technikon, Berlin and return.
- 11. King Williams Town (Origin), King Williams Town (Destination) ecbrcad198(31009P31009P00045028)From authorized King Williams Town Rank to any designated Taxi Stop/Rank within King Williams Town and return.
- King Williams Town (Origin), Whittlesea/Sada (Destination) ecbrcad211(31009P3100MO10045044)From authorized King Williams Town Rank, along R346 to join N6, continue via Stutterheim and Cathcart, turn left into R345 to authorized Whittlesea Rank and return.
- King Williams Town (Origin), Whittlesea (Whittlesea/Sada) (Destination) ecbrcad212(31009P3203ZP10045045)From authorized King Williams Town Rank, along R63 to Fort Beaufort, along R67 to authorized Whittlesea Rank and return.
- King Williams Town (Origin), Queenstown Taxi Rank (Destination) ecbrcad213(31009P30012K10045046)From authorized King Williams Town Rank, along R346 to join N6, continue via Stutterheim and Cathcart to authorized Queenstown Rank and return.
- 15. King Williams Town (Origin), Bisho (Destination) ecbrcad206(31009P3100NQ00045037)From authorized King Williams Town Rank, along Maitland Road into R63 to authorized Bisho Rank and return.
- 16. King Williams Town (Origin), Bisho (Destination) ecbrcad207(31009P3100NQ00045038)From authorized King Williams Town Rank, along R63 to Skobeni-B, join R63 to authorized Bisho Rank and return.
- 17. King Williams Town (Origin), Butterworth (Destination) ecbrcad215(31009P31002F10045049)From authorized King Williams Town Rank, along R63 to Komga, along N2 to authorized Butterworth Rank and return.
- King Williams Town (Origin), Keiskammahoek (Amahlati Rural) (Destination) ecbrcad216(31009P3203WN10045050)From authorized King Williams Town Rank, along R63, turn off to authorized Keiskammahoek Rank and return.
- 19. King Williams Town (Origin), Alice (Destination) ecbrcad217(31009P31000B10045051)From authorized King Williams Town Rank, along R63 to authorized Alice Rank and return.
- King Williams Town (Origin), Middeldrift (Middeldrift) (Destination) ecbrcad219(31009P3204EF10045053)From authorized King Williams Town Rank, along R63 to Middledrift and return.
- King Williams Town (Origin), Dimbaza (Buffalo City Rural) (Destination) ecbrcad208(31009P3203T400045040)From authorized King Williams Town Rank, along R63 to Dimbaza Rank and return.
- 22. King Williams Town (Origin), Ginsberg (King Williams Town) (Destination) ecbrcad209(31009P3204BE00045041)From authorized King Williams Town Rank, along N2, join Wodehouse Street to Ginsberg and return.
- King Williams Town (Origin), Peddie (Destination) ecbrcad220(31009P3100GP10045055)From authorized King Williams Town Rank, along N2 to authorized Peddie Rank and return.
- 24. King Williams Town (Origin), Port Elizabeth (Destination) ecbrcad222(31009P3100NP10045057)From authorized King Williams Town Rank, along N2 via Grahamstown to authorized Port Elizabeth Rank and return.
- 25. King Williams Town (Origin), Cape Town Taxi Rank(Cape Town) (Destination) ecbrcad223(31009P4000WB10045058)From authorized King Williams Town Rank, along N2 via Port Elizabeth, George, Riversdale and Somerset West to authorized Cape Town Rank and return.
- King Williams Town (Origin), Cape Town Taxi Rank(Cape Town) (Destination) ecbrcad224(31009P4000WB10045059)From authorized King Williams Town Rank, join R63, continue along R63 via Fort Beaufort, Cookhouse and Somerset East to N9, along N9 to Aberdeen, along R61 to Beaufort West, along N1 through Laingsburg and Paarl to authorized Cape Town Rank and return.
- 27. King Williams Town (Origin), Welkom (Destination) ecbrcad226(31009P7100MF10045061)From authorized King Williams Town Rank, along R346 to join N6, along the N6 to Bloemfontein, join R30 to authorized Welkom Rank and return.

- King Williams Town (Origin), Carletonville (Destination) ecbrcad228(31009P11002P10045063)From authorized King Williams Town Rank, along R346 to join N6, along the N6 to Bloemfontein, join R30 to Klerksdorp, join N12 to Potchefstroom, turn right to authorized Carletonville Rank and return.
- King Williams Town (Origin), Johannesburg Taxi Rank (Destination) ecbrcad231(31009P1000Z310045066)From authorized King Williams Town Rank, along R346 to join N6, along the N6 to Bloemfontein, join R30 to Klerksdorp, join N12 to Potchefstroom, turn right to Carletonville, then right to authorized Johannesburg Rank and return.
- King Williams Town (Origin), Stutterheim (Destination) ecbrcad210(31009P3100KA10045042)From authorized King Williams Town Rank, along R346 to join N6, continue to authorized Stutterheim Rank and return.
- 31. King Williams Town (Origin), Johannesburg Taxi Rank (Destination) ecbrcad233(31009P1000Z310045068)From authorized King Williams Town Rank, along R346 to Stutterheim, along N6 to Bloemfontein, join N1 via Kroonstad to authorized Johannesburg Rank and return.
- 32. King Williams Town (Origin), Secunda (Highveld Ridge) (Destination) ecbrcad229(31009P12059J10047709)From authorized King Williams Town Rank, along R346 to join N6, along the N6 to Bloemfontein, join R30 to Klerksdorp, join N12 to Potchefstroom, turn right to Carletonville and Johannesburg, join N3 to authorized Secunda Rank and return.
- 33. King Williams Town (Origin), Durban Taxi Rank (Destination) ecbrcad237(31009P20018410045072)From authorized King Williams Town Rank, along R63 via Komga to join N2, along N2 authorized Durban Rank and return.

1) AOECALB139325 2) M NZIMELA 4711165563089 3) 2380 Ext 5, Ginsberg, KING WILLIAMS TOWN, 5601 GINSBERG TAXI ASSOCIATION 4) New OL 5) 1 x 9 (Seating) 6) GINSBERG TAXI ASSOCIATION 343 ZAULA STREET , GINSBERG TOWN SHIP, KING WILLIAMS TOWN, 5601 Gazette Number: G201708 7.1.) Proposed List of Routes – ANNEXURE GITA 7.1.1.) Minibus taxi-type service

1) AOECALB138699 2) SS Kampa 5607315764081 3) 2380 Ext 5, Ginsberg, King Williams Town, 5600 GINSBERG TAXI ASSOCIATION 4) New OL 5) 1 x 9 (Seating) 6) Gazette Number: G201708 7.1.) Proposed List of Routes – ANNEXURE GITA 7.1.1 Proposed List of Routes – ANNEXURE GITA

7.1.1.) Minibus taxi-type service

1) AOECALB138698 2) AN BONGOBI 6012105839087 3) 2380 Ext 5, Ginsberg, KING WILLIAMS TOWN, 5600 GINSBERG TAXI ASSOCIATION 4) New OL 5) 1 x 13 (Seating) 6) Gazette Number: G201708 7.1.) Proposed List of Routes – ANNEXURE GITA 7.1.1 Winking the provided of the service of the ser

7.1.1.) Minibus taxi-type service

### **ANNEXURE IDTA**

- Idutywa (Origin), Cape Town Taxi Rank(Cape Town) (Destination) ecbrcad163(31008B4000WB10044979)From authorized Idutywa Rank, along N2 to East London, join R72 via Port Alfred, join N2 via Port Elizabeth, Plettenberg Bay,Knysna,by-pass George, Mossel Bay, and Somerset West to Cape Town Taxi Rank and return.
- Idutywa (Origin), Cape Town Taxi Rank(Cape Town) (Destination) ecbrcad164(31008B4000WB10044981)From Idutywa Taxi Rank, join N2 towards Butterworth, turn right at Ndabakazi at the junction towards Ngqamakwe, pass Tsomo, join R61 towards Queenstown, along R61 towards Tarkastad, Cradock, Graaf-Reinet, Aberdeen,join N1 at Beaufort West, pass through Laingsburg, Worcester, Paarl to Cape Town Taxi Rank and return the same route.
- 3. Idutywa (Origin), Cape Town Taxi Rank(Cape Town) (Destination) ECBRCAD01667(31008B4000WB10192694)From Dutywa Taxi Rank join N2 via Butterworth, East London, join R72 via Port Alfred, Alexandria, join N2 via Port Elizabeth, Humansdorp, Plettenberg Bay, Knysna, George, Mossel Bay, Albertinia, Riversdale, Heidelberg, Swellendam, Riviersonderend, Caledon, Botrivier, Grabouw, Strand, Somerset West, Khayelitsha, or via Hermanus along R320 or along N2 join R60 via Ashton, Robertson, Worceter, or along R43 via Villisdorp, or along N2 join R63 via Komga, King William's Town, Alice, Fort Beautfort, Adelaide, Bedford, Cookhouse, Somerset East, Pearston, Graaff-Reinet, join N9 towards Aberdeen, join R61 towards Beaufort West, join N1 via Lainsburg, Touws Rivier, Worcester, Paarl, Bellville, or along N2 via Peddie, Grahamstown or at Ndabakazi Junction join R409 via Ngqamakhwe, Tsomo, join R61 via Queenstown, Tarkastad, Cradock, join N10, take R61 and join N9 towards Graaff-Reinet to Cape Town Taxi Rank and return either way on the same routes.
- 4. Idutywa (Origin), Durban Taxi Rank (Destination) ECBRCAD01668(31008B20018410192695)From Dutywa Taxi Rank join N2 via Mthatha, Tsolo, Qumbu, Mount Frere, Mount Ayliff, Kokstad, Harding, Port Shepstone, or along R61 via Port St. Johns, Lusikisiki, Flagstaff, Bizana, Port Edward, or along R56 via Umzimkhulu, Ixopo, Richmond, Pietermaritzburg, join N3 to Durban and return either way on the same routes
- Idutywa (Origin), Elliotdale (Destination) ECBRCAD01669(31008B31005500192697)From Dutywa Taxi Rank join N2 via Viedgesville, Mqanduli, or along N2 turn right at Bityi Junction to Elliotdale Taxi Rank and return either way on the same route.
- 6. Idutywa (Origin), JOHANNESBURG PARK CITY MAIN TAXI RANK (Destination) -ECBRCAD01700(31008B1001S010192698)From Dutywa Taxi Rank join R408 towards Ngcobo, join R61 via Cofimvaba, Queenstown, join N6 via Jamestown, Aliwal North, Rouxville, Smithvield, Reddersburg, Bloemfontein, join N1 via Kroonstad, or join R721 via Parys, join R500 via Fochville, Carletonville, join N12 or jon R30 via Braandfort, Theunissen, Virginia, Welkom, Odendaalsrus, Bothaville, Orkney, Klerksdorp, Ventersdorp, Derby, Rustenburg, join R510 towards Northam, join N12 or via Klerksdorp, join N12 via Pochefstroom, or via Rouxville along R26 via Zastron, Wepener, Hobhouse, join N8 towards Ladybrand via Bethlehem, join R714 towards Warden along N3 join R103 towards Vrede join R546 via Standerton, Seccunda, join N17 or along N2 via Mthatha, Mount Frere, Kokstad, join R617 via Franklin,

Underberg, Bulwer, join N3 via Howick, Mooi River, Escourt, Van Reenen, Harrismith, Warden, Villiers, or join R393 towards Elliot via Barkly East along R58 turn off R392 towards Sterkspruit, join R726 towards Zastron or along N1 join N5 via Winburg, Senekal, Bethlehem to Johannesburg Taxi Rank and return either way on the same routes.

- Idutywa AA (Idutywa) (Origin), Idutywa (Destination) ECBRCAD01701(3203Y131008B00192700)From Doti, Colosa, Govan Mbeki, Timane, Xhomo, Mazwayi, Candu, Mtentu, Chizele, Collywobles or via Goodhope, Sofute, Ngcingwana, Malingatshoni, Taleni, Bobeni, or via Ggxakaxa, Wakeni, Emgcwe, Qhorha, or via Mputi, Zingcuka, Mapipa, Xeni, Sinqumeni, Hlobo, Mbewuleni, Ziwundwana, Kukhethi, Sikhobeni, Kumlindini, Mqonci, Ngonyama, Tshazibana, Gwadana, Dadamba, Clarkebury to Dutywa and return.
- 8. Idutywa (Origin), Idutywa (Destination) ecbrcad153(31008B31008B00044928)From authorized Idutywa Rank to any point within Idutywa and return.
- 9. Idutywa (Origin), Willowvale AA (Willowvale) (Destination) ecbrcad155(31008B3203XT00044930)From authorized Idutywa Rank, along unmarked road to Willowvale Rank and return.
- 10. Idutywa (Origin), East London Taxi Rank (Destination) ecbrcad158(31008B30012M10044933)From authorized Idutywa Rank, along N2, join Northeast Expressway to authorized East London Rank and return.
- 11. Idutywa (Origin), Siwalala Taxi Rank (Destination) ecbrcad159(31008B30014I10044934)From authorized Idutywa Rank, along N2 to authorized Umtata Rank and return.
- 12. Idutywa (Origin), Butterworth (Destination) ecbrcad156(31008B31002F10044931)From authorized Idutywa Rank, along N2 to Butterworth Rank and return.
- Idutywa (Origin), Engcobo (Destination) ecbrcad160(31008B31005D10044935)From Idutywa Rank, along N2, right along R409 via Ngqamakwe to R61, along R61 to Engcobo Rank and return.
- 14. Idutywa (Origin), Johannesburg Taxi Rank (Destination) ecbrcad165(31008B1000Z310044982)From authorized Idutywa Rank, turn-off via Nqamakwe and Tsomo to R61, along R61, join N6 via Queenstown, join N1 bypassing Bloemfontein via Kroonstad to authorized Johannesburg Rank and return.
- 15. Idutywa (Origin), Durban Taxi Rank (Destination) ecbrcad166(31008B20018410044984)From authorized Idutywa Rank, along N2 to authorized Durban Rank and return.
- 16. Idutywa (Origin), Mbhashe Rural (Destination) ecbrcad154a(31008B3100DA00162690)From authorized Idutywa Rank to Locations within 15 km, as well as to Xhora(Elliotdale),Coughlan, Weza, Gwadana, Cizele and Mputi and return.

1) AOECALB139818 2) HM MHLAWULI 5503215820083 3) P.O. Box 349, Esikhobeni Admin Area, DUTYWA, 5000 Idutywa Taxi Association 4) New OL 5) 1 x 15 (Seating) 6) Gazette Number: G201708

7.1.) Proposed List of Routes - ANNEXURE IDTA

7.1.1.) Minibus taxi-type service

1) AOECALB139269 2) Sinethemba Gobinamba 71101067180833) P. O. Box 1821, DUTYWA, 5000 Idutywa Taxi Association 4) New OL 5) 1 x 13 (Seating) 6) Idutywa Taxi Association PO Box 114, Idutywa, 5001 Gazette Number: G201708 7.1.) Proposed List of Routes – ANNEXURE IDTA

7.1.1.) Minibus taxi-type service

# ANNEXURE IDUTA

- 1. Idutywa (Origin), Port Elizabeth (Destination) ecbrcad161(31008B3100NP10044977)From authorized Idutywa Rank, along N2 to East London, join R72 via Port Alfred, join N2 to authorized Port Elizabeth Rank and return.
- 2. Idutywa (Origin), Port Elizabeth (Destination) ecbrcad162(31008B3100NP10044978)From authorized Idutywa Rank, along N2 to Komga, join R63 via King Williams Town, along N2 to authorized Port Elizabeth Rank and return.
- Idutywa (Origin), Cape Town Taxi Rank(Cape Town) (Destination) ecbrcad163(31008B4000WB10044979)From authorized Idutywa Rank, along N2 to East London, join R72 via Port Alfred, join N2 via Port Elizabeth, Plettenberg Bay,Knysna,by-pass George, Mossel Bay, and Somerset West to Cape Town Taxi Rank and return.
- 4. Idutywa (Origin), Idutywa AA (Idutywa) (Destination) ecbrcad0173(31008B3203Y100209225) From Idutywa taxi rank to Doti,Colosa, Govan Mbeki,drop and pickup, Timane,Xhomo, Mazwai,Candy,Mthentu drop and pickup, chizele, Collywobbles or towards Goodhope, Sofute,Ngcingwana drop and pickup, Malingatshoni,Taleni,Bobenior towards Ngxakaxa, Wakeni Emgcwe, Sinqumeni,Hlobo, Mbewuleni Ziwundwane drop and pickup, Khethu,Sikhobeni,Lindini,Mqonci drop and pickup,Ngonyama, Tshazibana, Khothana,Gwadana drop and pickup Dodamba, Clarkbury or towards Bende,Fort Malan,Auckland, Lubomvini drop and pickup and return on the same route
- 5. Idutywa (Origin), Klerksdorp (Destination) ecbrcad0169(31008B61009S10209218)From Idutywa taxi rank along R408to Engcobo and joinR393 to Elliot take R58 to Barkly East, proceed to Aliwal North join N6 to Rouxville,Smithfield,Reddersburg to Bloemfontein drop and pickup, join N1 and take R30 to Brandfort,Thennissen,Virginia to Welkom proceed to Odendaalsrus along R30 to Orkney proceed to R30 to Klerksdorp pick and drop and return at the same route.
- 6. Idutywa (Origin), Rustenburg (Destination) ecbrcad0165(31008B6100IN10209213)From Idutywa taxi rank along R408 to Engcobo join R393 at Cala junction to Elliot,take R58 to Barkly East proceed to Aliwal North, join N6 to Rouxville,Smithfield,Reddersburg,to Bloemfontein drop and pickup take N1 by-pass join R30 to Karee, Brandfort,Thennissen,Virginia to Virginia to Welkom,take R70 to Reebeckstad,proceed to R30 to Odendaalsrus,Bothaville along R30 to Orkney to Klerksdorp proceed to R30 to Brakspruit,bypass N14 to Ventersdorp,Swartplaas, Derby cross R509 to Rustenburg, join R510 to Northam drop and pickup and return on the same route

- 7. Idutywa (Origin), Johannesburg South (Destination) ecbrcad0168(31008B11008Z10209217)From Idutywa taxi rank along R408 to Engcobo, proceed to Cala junction join R58 to Elliot, proceed to R508 tp Barkly East,Aliwal North, join N6 to Rouxville,Smithfiels, Reddrsburg to Bloemfontein join R30 tp Brandford, Thennissen, Virginia, proceed to R30 Welkom, Reenecstad and join R721 to Vredefort and join R59 to Parys and join R500 to Foschville and join N12 to Johannesburg drop and pickup and return on the same route. Or From Idutywa taxi along N2 to Butterworth join R409 to Nqamakwe, Tsomo join R61 to Cofimvaba join N6 to Queenstown proceed to N6 Jamestown,Aliwal North Rouxville,Smithfield, Redderburg to Bloemfontein and join Ventersburg,Kroonstad to Johannesburg drop and pickup and return on the same route
- 8. Idutywa (Origin), Carletonville (Destination) ecbrcad0167(31008B11002P10209215)From Idutywa taxi rank along r408 to Engcobo proceed to r393 at Cala join r56 tp Elliot. Take R58 to Barkly East proceed to Aliwal North join N6 to Rouxville,Smithfield,Reddersburg to Bloemfontein take N1 by-passing join R30 tp Karee,Brandfort Thennissen, Virginia to Kroonstad join r721 to Vredefort join R59 to Parys.take R500 tp Foschivlle to Carletonville drop and pickup and return on the same route
- 9. Idutywa (Origin), Johannesburg Taxi Rank (Destination) ecbrcad0156(31008B1000Z310186185)From Dutywa Taxi Rank along R408 towards Ngcobo and join R61 via Cofimvaba, Queenstown, join N6 via Jamestown, Aliwal North, Rouxbille, Smithfield, Reddersburg, Bloemfontein, join N1 via Kroonstad or join R721 via Parys, join R500 via Fochville, Carletonville, join N12 or join R30 via Brandfort, Theunissen, Virginia, Welkom, Odendaalsrus, Bothaville, Orkney, Klerksdorp, Ventersdorp, Derby, Rustenburg, join R510 via Northam, join N12 via Klerksdorp, Potchefstroom or via Rouxville along R26 via Zastron, Wepenaar, Hobhouse, join N8 towards Ladybrand, via Bethlehem, join R714 towards Warden, along N3 join R103 towards Vrede join R546 via Standerton, Secuunda, join N17 or along N2 via Mthatha, Mount Frere, Kokstad, join R617,via Franklin, Underberg, Bulwer, join R58 and turn off along R392 towards Sterkspruit, join R726 towards Zastron or along N1, join N5 via Winburg, Senekal, Bethlehem to Johannesburg Taxi Rank and return either way on the same routes.
- Idutywa (Origin), Durban Taxi Rank (Destination) ecbrcad0155(31008B20018410186184)From Dutywa Taxi Rank along N2 via Mthatha, Tsolo, Qumbu, Mount Frere, Mount Ayliff, Kokstad, Harding, Port Shepstone or along R61 via Port st. Johns, Lusikisiki, Flagstaff, Bizana, Port Edward or along R56 via Umzimkhulu, Ixopo, Richmond, Pietermaritzburg, join N3 to Durban and return either way on the same routes.
- 11. Idutywa (Origin), Willowvale (Destination) ecbrcad0157(31008B3100MS00209127)From Dutywa Taxi Rank along unmarked road to Willowvale Taxi Rank and return the same route.
- 12. Idutywa (Origin), East London (Destination) ecbrcad0159(31008B31004U10209196)From Idutywa taxi along N2 to Butterworth join North East Expres to East London drop and pick up and return on the same route.
- Idutywa (Origin), Elliotdale (Destination) ecbrcad0158(31008B31005500209128)From Dutywa Taxi Rank join N2 via Viedgesville, Mqanduli or turn right at Bityi Junction to Elliotdale Taxi Rank, drop off and pick up and return either way on the same routes.
- 14. Idutywa (Origin), Durban Metro (Destination) ecbrcad0161(31008B21004R10209201)from Idutywa taxi rank along N2 to Umtata,Tsolo Qumbu,Mt.Frere,Mt.Ayliff,Kokstad Harding, Port Shepstone or along R1 tp Port St. Johns, Lusikisiki,Flagstaff,Bizana, Port Edward or along R56 to Mzimkhulu,Ixopo,Richmond,Pietermaritzburg,join N3 to Durban drop and pickup and return on the same route
- Idutywa (Origin), Port Elizabeth (Destination) ecbrcad0163(31008B3100NP10209210)From Idutywa taxi rank along N2 to Butterworth,East London join N2 at Ncanara,Colchester,Cogega to Port Elizabeth drop and pick up and return on the same route
- Idutywa (Origin), Port Elizabeth (Destination) ecbrcad0164(31008B3100NP10209211)From Idutywa taxi rank along N2 to Butterworth, join R63 to Komga, Bisho, King Williamstown, join N2 to Peddie, Grahamstown, Colchester, Coega to Port Elizabeth drop and pickup and return on the same route
- 17. Idutywa (Origin), King Williams Town (Destination) ecbrcad0162(31008B31009P10209209)From Idutywa taxi rank along N2 to Butterworth turn off R63 to Komga, King Williamstown drop and pickup and return on the same route
- Idutywa (Origin), Elliotdale (Destination) ecbrcad0160(31008B31005500209197)From Idutywa taxi rand along N2 to by passing to Elliotdale drop and pickup and return on the same route
- 19. Idutywa (Origin), Mbhashe Rural (Destination) ecbrcad154a(31008B3100DA00162690)From authorized Idutywa Rank to Locations within 15 km, as well as to Xhora(Elliotdale),Coughlan, Weza, Gwadana, Cizele and Mputi and return.
- 20. Idutywa (Origin), Cape Town Taxi Rank(Cape Town) (Destination) ecbrcad164(31008B4000WB10044981)From Idutywa Taxi Rank, join N2 towards Butterworth, turn right at Ndabakazi at the junction towards Ngqamakwe, pass Tsomo, join R61 towards Queenstown, along R61 towards Tarkastad, Cradock, Graaf-Reinet, Aberdeen, join N1 at Beaufort West, pass through Laingsburg, Worcester, Paarl to Cape Town Taxi Rank and return the same route.
- Idutywa (Origin), Johannesburg Taxi Rank (Destination) ecbrcad165(31008B1000Z310044982)From authorized Idutywa Rank, turn-off via Nqamakwe and Tsomo to R61, along R61, join N6 via Queenstown, join N1 bypassing Bloemfontein via Kroonstad to authorized Johannesburg Rank and return.
- 22. Idutywa AA (Idutywa) (Origin), Idutywa (Destination) ecbrcad0153(3203Y131008B00186182)From Doti,Colosa, Govan Mbeki, Timane, Xhomo, Mazwayi, Candu, Mtentu, Chizele, Collywobles or towards Good Hope, Sofute, Ngcingwana, Malingatshoni, Taleni, Bobeni, or towards Ngxakaxa, Wakeni, emgcwe, Sinqumeni, Hlobo, Mbewuleni, Ziwundwana, Kukhethi, Sikhobeni, Kulindini, Mqonci, Ngonyama, Tshazibana, Khothana, Gwadand, Dadamba, Clarkebury, or towards Bende, Fort Malan, Dakland, Lubomvini to Dutywa Taxi Rank and return either way on the same routes.

- 23. Idutywa (Origin), Cape Town Taxi Rank(Cape Town) (Destination) ecbrcad0154(31008B4000WB10186183)From Dutywa Taxi Rank along N2 via Butterworth, East London, join R72 via Port Alfred, Alexandria, join N2 via Port Elizabeth, Humansdorp, Plettenberg Bay, Knysna, George, Mossel Bay, Albertinia, Riversdale, Heidelberg, Swellendam, Riverssonderend, Caledon, Botrivier, Grabouw, Strand, Somerset West, Khayelitsha or via Hermanus along R320 or alond N2 join R60 via Ashton, Robertson, Worceter, or along R43 via Villiesdorp or along N2 jon R63 via Komga, King William's Town, Alice, Fort Beautfort, Adelaide, Bedford, Cookhouse, Somerset East, Pearston, Graaff-Reinet, join N9 towards Aberdee, join R61 towards Beaufort West, join N1 via Lainsburg, Touws Rivier, Worcetter, Paarl, Bellville, or along N2 via Peddie, Grahamstown or towards Ndabakazi Junction join R409 via Ngqamakhwe, Tsomo, join R61 via Queenstown, Tarkastad, Cradock, join N10 and take R61 and join N9 to Cape Town Taxi Rank and return either way on the same routes.
- 24. Idutywa (Origin), Durban Taxi Rank (Destination) ecbrcad166(31008B20018410044984) From authorized Idutywa Rank, along N2 to authorized Durban Rank and return.
- 25. Idutywa (Origin), Engcobo (Destination) ecbrcad0170(31008B31005D10209219)From Idutywa taxi rank along R61 to Engcobo drop and pick up and return on the same route
- 26. Idutywa (Origin), Secunda Taxi Rank(Secunda) (Destination) ecbrcad0172(31008B8000RL10209224)From Idutywa taxi rank take R408 to Engcobo and proceed to join R393 to Elliot, take R58 t[ Barkly East, Aliwal North, Take N6 to Rouxville, take r26 and join N8 to Ladybrand proceed along R26 to Ficksburg, Fourisburg to Bethelehem take R714 to Kransfontein proceed to Warden join R103 and proceed to Vrede, take R546 to Mayorville, Standerton, Charlescillirs to Secunda drop and pickup and return on the same route. Or From Idutywa taxi rank take r408 to Engcobo proceed along R408 and join R393 to Elliot From Elliot take R58 tp Barkly East and proceed Lady Grey, Hersche, Blue Gums, Sterkspruit, proceed to R726 to Zastron, join R26 to Vanstandensrus Wepener, Hobhouse proceed along R26 join N8 to Ladybrand, proceed along R26 to Ficksburg, Fourisburg to Bethlehem take R471 to Bethlehem, take R741 to Kransfontein proceed to Warden along N3 from WardenjoinR103 and turn to Vrede, take R546 to Mayorville, Standerton, Charlescillirs to Secunda drop and pickup and return on the same route
- 27. Idutywa (Origin), Willowvale (Destination) ecbrcad0171(31008B3100MS00209220)From Idutywa taxi rank along unmarked road to Willowvale drop and pickup and return on the same route.
- 28. Idutywa (Origin), Idutywa (Destination) ecbrcad153(31008B31008B00044928)From authorized Idutywa Rank to any point within Idutywa and return.
- 29. Idutywa (Origin), Willowvale AA (Willowvale) (Destination) ecbrcad155(31008B3203XT00044930)From authorized Idutywa Rank, along unmarked road to Willowvale Rank and return.
- 30. Idutywa (Origin), Butterworth (Destination) ecbrcad156(31008B31002F10044931)From authorized Idutywa Rank, along N2 to Butterworth Rank and return.
- 31. Idutywa (Origin), King Williams Town (Destination) ecbrcad157(31008B31009P10044932)From authorized Idutywa Rank, along N2 to Komga, along R63 via Kei Road to authorized King Williams Town Rank and return.
- 32. Idutywa (Origin), East London Taxi Rank (Destination) ecbrcad158(31008B30012M10044933)From authorized Idutywa Rank, along N2, join Northeast Expressway to authorized East London Rank and return.
- 33. Idutywa (Origin), Siwalala Taxi Rank (Destination) ecbrcad159(31008B30014I10044934)From authorized Idutywa Rank, along N2 to authorized Umtata Rank and return.
- 34. Idutywa (Origin), Engcobo (Destination) ecbrcad160(31008B31005D10044935)From Idutywa Rank, along N2, right along R409 via Ngqamakwe to R61, along R61 to Engcobo Rank and return.

1) AOECALB139820 2) J. FUTSHANE 6601056322083 3) P.O. BOX 203, DOTI LOCATION, IDUTYWA, 5000 IDUTYWA Uncedo Service Taxi Association 4) New OL 5) 1 x 6 (Seating) 6) Gazette Number: G201708 7.1.) Proposed List of Routes – ANNEXURE IDUTA 7.1.1.) Minibus taxi-type service

1) AOECALB139408 2) MONDE MNGWETA 8308125969088 3) P.O. BOX 163, IDUTYWA, IDUTYWA, 5000 IDUTYWA Uncedo Service Taxi Association 4) New OL 5) 1 x 15 (Seating) 6) IDUTYWA Uncedo Service Taxi Association P.O Box 125, Idutywa, 5000 Gazette Number: 201708

7.1.) Proposed List of Routes – ANNEXURE IDUTA

7.1.1.) Minibus taxi-type service

1) AOECALB139328 2) BABALWA NGWENZE 7402281337080 3) P.O.BOX 1846, IDUTYWA, 5000 IDUTYWA Uncedo Service Taxi Association 4) New OL 5) 1 x 15 (Seating) 6) Gazette Number: G201708 7.1.) Proposed List of Routes – ANNEXURE IDUTA

7.1.1.) Minibus taxi-type service

1) AOECALB139331 2) BW MTSOLONGO 7102095637085 3) P.O. BOX 2483, IDUTYWA, 5000 IDUTYWA Uncedo Service Taxi Association 4) New OL 5) 1 x 22 (Seating) 6) IDUTYWA Uncedo Service Taxi Association P.O Box 125, Idutywa, 5000 Gazette Number: G201708 7.1.) Proposed List of Routes - ANNEXURE IDUTA

7.1.1.) Minibus taxi-type service

1) AOECALB138849 2) YANDISA SIGIDI 9409096142082 3) P.O. BOX 107, DUTYWA, DUTYWA, 5000 IDUTYWA Uncedo Service Taxi Association 4) New OL 5) 1 x 15 (Seating) 6) IDUTYWA Uncedo Service Taxi Association P.O Box 125, Idutywa, 5000 Gazette Number: G201708

7.1.) Proposed List of Routes – ANNEXURE IDUTA

7.1.1.) Minibus taxi-type service

1) AOECALB138679 2) PHAPHAMA ALLINGTON NOMBOLA 7302225851081 3) P.O.BOX 2440, Dutywa, 5000 IDUTYWA Uncedo Service Taxi Association 4) New OL 5) 1 x 9 (Seating) 6) IDUTYWA Uncedo Service Taxi Association P.O Box 125, Idutywa, 5000 Gazette Number: G201708 7.1.) Proposed List of Routes – ANNEXURE IDUTA

7.1.1.) Minibus taxi-type service

# **ANNEXURE IVTA**

- King Williams Town (Origin), Carletonville (Destination) ecbrcad228(31009P11002P10045063)From authorized King Williams Town Rank, along R346 to join N6, along the N6 to Bloemfontein, join R30 to Klerksdorp, join N12 to Potchefstroom, turn right to authorized Carletonville Rank and return.
- King Williams Town (Origin), Johannesburg Taxi Rank (Destination) ecbrcad231(31009P1000Z310045066)From authorized King Williams Town Rank, along R346 to join N6, along the N6 to Bloemfontein, join R30 to Klerksdorp, join N12 to Potchefstroom, turn right to Carletonville, then right to authorized Johannesburg Rank and return.
- King Williams Town (Origin), Johannesburg Taxi Rank (Destination) ecbrcad233(31009P1000Z310045068)From authorized King Williams Town Rank, along R346 to Stutterheim, along N6 to Bloemfontein, join N1 via Kroonstad to authorized Johannesburg Rank and return.
- 4. King Williams Town (Origin), Pretorius & Van Der Waldt (Pretorius & Van Der Waldt) (Destination) ecbrcad234(31009P1000L810045069)From authorized King Williams Town Rank, along R346 to join N6, along the N6 to Bloemfontein, join R30 to Klerksdorp, join N12 to Potchefstroom, turn right to Carletonville and Johannesburg, along N1 to authorized Pretoria Rank and return.
- 5. King Williams Town (Origin), Pietersburg (Destination) ecbrcad235(31009P5100H410045070)From authorized King Williams Town Rank, along R346 to join N6, along the N6 to Bloemfontein, join R30 to Klerksdorp, join N12 to Potchefstroom, turn right to Carletonville and Johannesburg, along N1 via Pretoria and Potgietersrus to authorized Pietersburg Rank and return.
- 6. King Williams Town (Origin), Siwalala Taxi Rank (Destination) ecbrcad236(31009P30014I10045071)From authorized King Williams Town Rank, along R63 via Komga to join N2, along N2 authorized Umtata Rank and return.
- 7. King Williams Town (Origin), Durban Taxi Rank (Destination) ecbrcad237(31009P20018410045072)From authorized King Williams Town Rank, along R63 via Komga to join N2, along N2 authorized Durban Rank and return.
- 8. Berlin (East London) (Origin), Buffalo City Rural (Destination) ecbrcad077a(3204K531002A00162682)From Berlin Rank to locations along R102, incl. Dongwe, Nkqonkqweni, Mncotsho and Pakamisa and return.
- 9. Border Technikon (East London) (Origin), Buffalo City Rural (Destination) ecbrcad086a(320AFK31002A00162687)From Border Technikon to locations along R102, incl. Dongwe, Nkqonkqweni, Mncotsho and Pakamisa and return.
- King Williams Town (Origin), Mdantsane (East London) (Destination) ecbrcad203(31009P3204IW00045033)From authorized King Williams Town Rank, along R102 to authorized Mdantsane Rank and return.
- Ilitha Township (Buffalo City Rural) (Origin), Mdantsane (East London) (Destination) ecbrcad172(3204K43204IW00044990)From authorized Ilitha-Ndevana Rank, along R102 to authorized Mdantsane Rank and return.
- Ilitha Township (Buffalo City Rural) (Origin), King Williams Town (Destination) ecbrcad171(3204K431009P00044989)From authorized Ilitha-Ndevana Rank, along R346, along Buffalo Road to authorized King Williams Town Rank and return.
- Ilitha Township (Buffalo City Rural) (Origin), East London Taxi Rank (Destination) ecbrcad170(3204K430012M00044988)From authorized Ilitha-Ndevana Rank, along N2 and Western Ave to authorized East London Rank and return.
- Ilitha Township (Buffalo City Rural) (Origin), Berlin (East London) (Destination) ecbrcad169(3204K43204K500044987)From authorized Ilitha-Ndevana Rank, along R346, along N2 up to Berlin.
- Ilitha Township (Buffalo City Rural) (Origin), Phakamisa (Buffalo City Rural) (Destination) ecbrcad168(3204K43204DU00044986)From authorized Ilitha-Ndevana Rank to Tshabo, Mncotsho, Fort Maree and along R346 to Phakamisa and return.
- Ilitha Township (Buffalo City Rural) (Origin), Ilitha Township (Buffalo City Rural) (Destination) ecbrcad167(3204K43204K400044985)From authorized Ilitha-Ndevana Rank to any point within Ilitha-Ndevana and return.
- 17. Border Technikon (Buffalo City Rural) (Origin), Bisho (Destination) ecbrcad091(3204KD3100NQ00044824)From Border Technikon, along N2 and R63 to authorized Bisho Rank and return.
- Border Technikon (Buffalo City Rural) (Origin), King Williams Town (Destination) ecbrcad090(3204KD31009P00044822)From Border Techikon, along N2 to authorized King Williams Town Rank and return.

- Border Technikon (Buffalo City Rural) (Origin), East London Taxi Rank (Destination) ecbrcad089(3204KD30012M00044821)From Border Technikon, along N2 and Western Ave to authorized East London Rank and return.
- Border Technikon (Buffalo City Rural) (Origin), Mdantsane (East London) (Destination) ecbrcad088(3204KD3204IW00044820)From Border Technikon, along N2 to authorized Mdantsane Rank and return.
- Border Technikon (Buffalo City Rural) (Origin), Potsdam (East London) (Destination) ecbrcad087(3204KD320AFC00044815)From Border Technikon, along R102 to Potsdam and return.
- 22. Berlin (East London) (Origin), Bisho (Destination) ecbrcad082(3204K53100NQ00044807)From authorized Berlin Rank, along N2 and R63 to authorized Bisho Rank and return.
- Berlin (East London) (Origin), King Williams Town Taxi Rank (Destination) ecbrcad081(3204K530012U00044806)From authorized Berlin Rank, along N2 to authorized King Williams Town Rank and return.
- 24. Berlin (East London) (Origin), East London Taxi Rank (Destination) ecbrcad080(3204K530012M00044805)From authorized Berlin Rank, along N2 and Western Ave to authorized East London Rank and return.
- 25. Berlin (East London) (Origin), Mdantsane Taxi Rank (Destination) ecbrcad079(3204K530014X00044804)From authorized Berlin Rank, along N2 to authorized Mdantsane Rank and return.
- 26. Berlin (East London) (Origin), Potsdam (East London) (Destination) ecbrcad078(3204K5320AFC00044802)From Berlin Rank, along R102 to Potsdam and return.
- King Williams Town (Origin), East London Taxi Rank (Destination) ecbrcad204(31009P30012M00045034)From authorized King Williams Town Rank along N2 to authorized East London Rank and return.
- King Williams Town (Origin), East London Taxi Rank (Destination) ecbrcad205(31009P30012M00045035)From authorized King Williams Town Rank, along N2 to Berlin, then proceed along N2 to authorized East London Rank and return.
- 29. King Williams Town (Origin), Stutterheim (Destination) ecbrcad210(31009P3100KA10045042)From authorized King Williams Town Rank, along R346 to join N6, continue to authorized Stutterheim Rank and return.
- King Williams Town (Origin), Queenstown Taxi Rank (Destination) ecbrcad213(31009P30012K10045046)From authorized King Williams Town Rank, along R346 to join N6, continue via Stutterheim and Cathcart to authorized Queenstown Rank and return.
- 31. King Williams Town (Origin), Queenstown Taxi Rank (Destination) ecbrcad214(31009P30012K10045048)From authorized King Williams Town Rank, along R346 to join N6, continue via Stutterheim and Cathcart, turn left into R345 to Whittlesea, along R67 to authorized Queenstown Rank and return.
- 32. King Williams Town (Origin), Butterworth (Destination) ecbrcad215(31009P31002F10045049)From authorized King Williams Town Rank, along R63 to Komga, along N2 to authorized Butterworth Rank and return.
- 33. King Williams Town (Origin), Port Elizabeth (Destination) ecbrcad222(31009P3100NP10045057)From authorized King Williams Town Rank, along N2 via Grahamstown to authorized Port Elizabeth Rank and return.
- 34. King Williams Town (Origin), Cape Town Taxi Rank(Cape Town) (Destination) ecbrcad223(31009P4000WB10045058)From authorized King Williams Town Rank, along N2 via Port Elizabeth, George, Riversdale and Somerset West to authorized Cape Town Rank and return.
- 35. King Williams Town (Origin), Cape Town Taxi Rank(Cape Town) (Destination) ecbrcad224(31009P4000WB10045059)From authorized King Williams Town Rank, join R63, continue along R63 via Fort Beaufort, Cookhouse and Somerset East to N9, along N9 to Aberdeen, along R61 to Beaufort West, along N1 through Laingsburg and Paarl to authorized Cape Town Rank and return.
- King Williams Town (Origin), Bloemfontein (Destination) ecbrcad225(31009P71001G10045060)From authorized King Williams Town Rank, along R346 to join N6, along the N6 to authorized Bloemfontein Rank and return.
- King Williams Town (Origin), Welkom (Destination) ecbrcad226(31009P7100MF10045061)From authorized King Williams Town Rank, along R346 to join N6, along the N6 to Bloemfontein, join R30 to authorized Welkom Rank and return.

1) AOECALB139697 2) SIYAVUYA KWETANI 7401305496088 3) P.O. Box 1772, BERLIN, 5660 ILITHA NDEVANA TAXI ASSOCIATION 4) New OL 5) 1 x 15 (Seating) 6) Gazette Number: G201708

7.1.) Proposed List of Routes - ANNEXURE IVTA

7.1.1.) Minibus taxi-type service

# **ANNEXURE KHTA**

- Keiskammahoek (Origin), Keiskammahoek (Destination) ecbrcad173(31009D31009D00044993)From Keiskammahoek 1. Rank to Gxulu, Mnyamneni, Cata, Mgukwana, Kom, Mthwaku, Gwili Gwili, Zingcuka, Nggumeya, Zanyokwe, Lenye Burnshill, Tshoxa, Rabula, Magcumeni and Gongqo.
- Keiskammahoek (Origin), Queenstown Taxi Rank (Destination) ecbrcad174(31009D30012K10044995)From 2. Keiskammahoek Rank, along R352 to Stutterheim, join N6 to authorized Queenstown Rank and return.
- 3. Keiskammahoek (Origin), Queenstown Taxi Rank (Destination) - ecbrcad175(31009D30012K10044997)From authorized Keiskammahoek Rank, along R352, along R63 to King Williams Town, where passengers may be picked up, along R346, join N6 to authorized Queenstown Rank and return.
- Keiskammahoek (Origin), King Williams Town (Destination) ecbrcad176(31009D31009P10044998)From 4. Keiskammahoek Rank, along R352, join R63 to authorized King Williams Town Rank and return.
- 5. Keiskammahoek (Origin), Port Elizabeth (Destination) - ecbrcad177(31009D3100NP10045000)From authorized Keiskammahoek (Ongin), For Elizabeth (Destination) - ecoloration (Forozof Forozof Forozof Forozof Forozof Forozof Keiskammahoek Rank, along R352, along R63 to authorized King Williams Town Rank, where more passengers may be picked up (no drop offs), then along N2 via Grahamstown to authorized Port Elizabeth Rank and return.
- Keiskammahoek (Origin), Cape Town Taxi Rank(Cape Town) (Destination) ecbrcad178(31009D4000WB10045001)From authorized 6. Keiskammahoek Rank, along R352, along R63 to authorized King Williams Town Rank, where more passengers may be picked up (no drop offs), then along N2 via Port Elizabeth and Somerset West to authorized Cape Town Rank and return.
- Keiskammahoek (Origin), Cape Town Taxi Rank(Cape Town) (Destination) ecbrcad179(31009D4000WB10045002)From authorized Keiskammahoek Rank, along R352, along R63 to via Cookhouse and Pearston to Graaff-Reinet, along N9 to Aberdeen, along R61 to Beaufort West, along N1 through Laingsburg and Paarl to authorized Cape Town and Rank and return. 7.
- Keiskammahoek (Origin), Johannesburg Taxi Rank (Destination) ecbrcad180(31009D1000Z310045003)From 8 authorized Keiskammahoek Rank, along R352, along R63 to authorized King Williams Town Rank, where more passengers may be picked up (no drop offs), then along R346, join N6 via Queenstown and Aliwal North, join N1 and bypass Bloemfontein via Kroonstad to authorized Johannesburg Rank and return.

1) AOECALB138881 2) MTHUTHUZELI GLADMAN FIGLAN 8110075546084 3) P.O. BOX 112, BURNSHILL, MIDDLEDRIFT, 5685 KEISKAMMAHOEK TAXI ASSOCIATION 4) New OL 5) 1 x 14 (Seating)6) Gazette Number: G201708 7.1.) Proposed List of Routes - ANNEXURE KHTA

7.1.1.) Minibus taxi-type service

# ANNEXURE KTUTA

- Kentane Taxi Rank (Origin), Durban Taxi Rank (Destination) ecbrcad0372(3001BZ20018410192933)From authorized 1. Kentane Taxi Rank to Durban join N2 towards mthatha, join R61 towards Libode, Port st Johns, Lusikisiki, Flagstaff, via Emagusheni Junction towards Bizana, Mzamba, Margate, Port Edward, or N2 towards Qumbu, Mt Frere, Mt Ayliff, Kokstad, Umzimkhulu, IXopo, Richmond, Pietermaritzburg, Pine Town to Durban Taxi Rank and return either way.
- Kentane Taxi Rank (Origin), Cape Town Taxi Rank(Cape Town) (Destination) -2 ecbrcad0371(3001BZ4000WB10192932)From authorized Kentane Taxi Rank to Cape Town towards Butterworth, join N2 towrds East London, join R72 towards Port Alfred, Alexandria, or towards Komga, King William's Town, Peddie, Grahamstown, Port elizabeth, Humansdorp, Storms River, Plettenburg Bay, Knysna, George, or towards Alice, Fort Beautfort, Bedford, Adealaide, Somerset East, or towards Ngqamakwe, Tsomo, Cofimvaba, Queenstown, Tarkastad, Cradock, Graaf Reinet, Aberdeen, Pearston, Mosselbay, Riversdale, Swellendam, Somerset West or Leinsburg, Worceter, Robertson, Paarl, Stellenbosch, Belville, Khayelitsha, Nyanga, Phillipi, Langa, to Cape Town and return either way.
- Kentane Taxi Rank (Origin), Rustenburg Taxi Rank(Rustenburg) (Destination) ecbrcad0370(3001BZ6000YJ10192930)From authorized Kentane Taxi Rank to Rustenburg along T34 towards 3. Butterworth turn left join N2 towards Dutywa, turn left towards Engcobo, join R50 via Elliot, Barkly East, Sterkspruit, Zastron, Wepenaar, Lady Brand, Clocolan, Marquad, or towards Ngqamakwe, Tsomo, Cofimvaba, Queenstown, along N6 towards Jamestown, Aliwal North, Rouxville, Smithfield, Reddersburg, Bloemfontein via Kroonstad, Heidelberg, Nigel, Germiston, Springs, Johannesburg, Krugersdorp, or towrds Brandfort, Theunessen, Virginia, Welkom, Odendaalrus, Bothaville, Wolmaranstad, Orkney, Klerksdorp, Stilfontein, Potchefstroom, Ventersdorp to Rustenburg mines and return either way
- Kentani (Origin), Kentani (Destination) ecbrcad0361(31009G31009G00192929)From Wavecrest, Nguzele, Ncirhana, 4. Nombanjana, Qolora, Cebe, Tafalofefe, Qombolo, Qina, Teko-Fihla, Nkondwana, Xobani, Fama, Feni, Mazeppa, Rwantsana, Teko-Springs, Qobo-Qobo, Gobe, Ngunduza, Centule, Holela, Gqunge, Msintsana, Himile, Teko-Kona to authorized Kentane Taxi Rank and return.
- Kentani (Origin), Butterworth (Via Point 1), Umtata (Via Point 2), Port Shepstone (Via Point 3), Durban Taxi Rank 5 (Destination) - ecbrcad371(31009G20018410048166)From Kentani Rank, along gravel road to Butterworth, along N2 via Umtata and Port Shepstone to authorized Durban Rank and return.

- 6. Kentani (Origin), Butterworth (Via Point 1), Tsomo (Via Point 2), Queenstown (Via Point 3), Kroonstad (Via Point 4), Johannesburg Taxi Rank (Destination) ecbrcad370(31009G1000Z310048165)From Kentani Rank, along gravel road to Butterworth, along N2, along R409 via Nqamakwe and Tsomo to R61, along R61, join N6 via Queenstown, join N1 bypassing Bloemfontein via Kroonstad to authorized Johannesburg Rank and return.
- 7. Kentani (Origin), Butterworth (Via Point 1), Tsomo (Via Point 2), Queenstown (Via Point 3), Aliwal North (Via Point 4), Bloemfontein (Via Point 5), Theunissen (Via Point 6), Welkom (Destination) ecbrcad369(31009G7100MF10048163)From Kentani Rank, along gravel road to Butterworth, along N2, along R409 via Nqamakwe and Tsomo to R61, along R61, along N6 via Queenstown and Aliwal North to Bloemfontein, join R30, continue through Theunissen to authorized Welkom Rank and return.
- Kentani (Origin), Komga (Via Point 1), King Williams Town (Via Point 2), Grahamstown (Via Point 3), Port Elizabeth (Destination) - ecbrcad368(31009G3100NP10048162)From Kentani Rank, along gravel road to Butterworth, along N2 to Komga, join R63 via King Williams Town, along N2 via Grahamstown to authorized Port Elizabeth Rank and return.
- 9. Kentani (Origin), East London (Destination) ecbrcad367(31009G31004U10048161)From Kentani Rank, along gravel road to Butterworth, along N2, join Northeast Expressway to authorized East London Rank and return.
- Kentani (Origin), Butterworth (Via Point 1), Komga (Via Point 2), King Williams Town (Destination) ecbrcad366(31009G31009P10048160)From Kentani Rank, along gravel road to Butterworth, along N2 to Komga, along R63 via Kei Road to authorized King Williams Town Rank and return.
- Kentani (Origin), Tsomo (Via Point 1), Queenstown (Destination) ecbrcad365(31009G3100HT10048159)From Kentani Rank, along gravel road to Butterworth, along N2, along R409 via Nqamakwe and Tsomo, along R61, along N6 to authorized Queenstown Rank and return.
- Kentani (Origin), Siwalala Taxi Rank (Destination) ecbrcad364(31009G30014I10048157)From Kentani Rank, along gravel road to Butterworth, along N2 to Umtata Rank and return.
- 13. Kentani (Origin), Idutywa (Destination) ecbrcad363(31009G31008B10048156)From Kentani Rank, along gravel road to Butterworth, along N2 to Idutywa Rank and return.
- 14. Kentani (Origin), Butterworth (Destination) ecbrcad362(31009G31002F00048155)From Kentani Rank, along unmarked gravel road to Butterworth Rank and return
- Kentani (Origin), Qobo-Qobo AA (Mnquma Rural) (Destination) ecbrcad361(31009G3204H000048154)From Kentani Rank, along unmarked gravel roads to Qolora, Ngcizele, Cere, Qombolo, Tafalofefe, Sigangala, Qina, Qobo-qobo or Teko Springs and return.

1) AOECALB139601 2) C WALTER 5103225556080 3) P.O. BOX 7, CENTANE, 4980 KENTANE UNCEDO SERVICE TAXI ASSOCIATION 4) LECALB96157 Additional Authority 5) 1 x 15 (Seating) 6) KENTANE UNCEDO SERVICE TAXI ASSOCIATION P O BOX 112, KENTANE, 4980 Gazette Number: G201708

7.1.) Proposed List of Routes – ANNEXURE KUTA

7.1.1.) Minibus taxi-type service

# **ANNEXURE KWUTA**

- 1. King Williams Town (Origin), King Williams Town (Destination) ecbrcad198(31009P31009P00045028)From authorized King Williams Town Rank to any designated Taxi Stop/Rank within King Williams Town and return.
- 2. King Williams Town (Origin), King Williams Town (Destination) ecbrcad199(31009P31009P00045029)From authorized King Williams Town Rank to Ndakana, Peelton, Skobeni, Rhamyiba, Luphondweni, Cwengcwe, Kwamxhalanga, Mxhalanga, Zinyoka, Kwanyande, Balazi, Ethembeni, Liefeld, Nkqantosi, Debe Nek, Gubevu, Bulembu, Kwaqwele, Mamata, Handasi, Masingata, Pirrie, Modaka, Zigodlo, Bonke, Godidi, Kwajubisa, Zimbaba, Mtyolo, Kwalini, Rhayi, Noncampa, Gwaba, Gxwalane, Bhele, Qaga, Masele, Qugqwala, Tyata, Kalana, Tamarha, Dolomba, Zalarha, Mtati, Dubu, Zwelitsha, Machibini, Mimosa Park, Welcome Wood, Gwili-Gwili, Qongqotha, Gwethu, Twecu, Mlakalaka, Phakamisa, Breidbach, Mount Coke and Ndileka return.
- King Williams Town (Origin), Berlin (East London) (Destination) ecbrcad200(31009P3204K500045030)From authorized King Williams Town Rank, along N2 to Berlin Rank and return.
- 4. King Williams Town (Origin), Border Technikon (East London) (Destination) ecbrcad201(31009P320AFK00045031)From authorized King Williams Town Rank, along N2 to Border Technikon, Berlin and return.
- King Williams Town (Origin), Mdantsane (East London) (Destination) ecbrcad203(31009P3204IW00045033)From authorized King Williams Town Rank, along R102 to authorized Mdantsane Rank and return.
- King Williams Town (Origin), East London Taxi Rank (Destination) ecbrcad204(31009P30012M00045034)From authorized King Williams Town Rank along N2 to authorized East London Rank and return.
- 7. King Williams Town (Origin), Bisho (Destination) ecbrcad206(31009P3100NQ00045037)From authorized King Williams Town Rank, along Maitland Road into R63 to authorized Bisho Rank and return.
- King Williams Town (Origin), Queenstown Taxi Rank (Destination) ecbrcad213(31009P30012K10045046)From authorized King Williams Town Rank, along R346 to join N6, continue via Stutterheim and Cathcart to authorized Queenstown Rank and return.

- King Williams Town (Origin), Butterworth (Destination) ecbrcad215(31009P31002F10045049)From authorized King Williams Town Rank, along R63 to Komga, along N2 to authorized Butterworth Rank and return.
- 10. King Williams Town Taxi Rank (Origin), Pietermaritzburg Taxi Rank (Destination) ecbrcad23318(30012U20018310207739)From KING WILLIAMSTOWN TAXI RANK R63 to Bisho pick and drop to Komga join N2 to Butterworth drop and pickup to Umtata drop and pickup to Tsolo drop and pickup Qumbu, drop and pickup Mt.Frere, drop and pickup Mt. Ayliff, drop and pickup Kokstad, drop and pickup Harding, drop and pickup PORT SHEPSTONE,drop and pickup AMANZIMTOTI,drop and pickup PORT EDWARD, drop and pickup DURBAN, drop and pickup STANGER,drop and pickup MPANGENI,drop and pickup and pickup and pickup and pickup and pickup and pickup AMANZIMTOTI, drop and pickup and pickup and pickup HLUHLUWE, drop and pickup BHAYELA, drop and pickup join R66 to LUNDI drop and pickup NONGOMA drop and pickup Vryheid join R33 and join N2 to PIET RETIEF, and back in the same route or from KOMGA TAXI RANK R63 join N2 to Butterworth Idutywa, Umtata, Qumbu, Tsolo, Mt. Frere, Mt.Ayliff,Kokstad,drop and pickup proceed to Harding, Port Shepstone,Durban,drop and pickup join r33 to Pietermaritzburg drop and pickup and return in the same route
- 11. Komga (Origin), Rustenburg (Destination) ecbrcad23319(3100A36100IN10207748)From KING WILLIAMS TOWN TAXI RANK,join R346 to Stutterheim drop and pickup to join N6 to Cathcart, drop and pickup to Queenstown, drop and pickup to Jamestown drop and pickup to AliwalNorth drop and pickup to ROUXVILLE, drop and pickup to SMITHFIELD drop and pickup to REDDERSBURG, drop and pickup to BLOEMFONTEIN drop and pickup to MANDELA DRIVE drop and pickup to join N1 to WINBURG, drop and pickup to VENTERSBURG,drop and pickup to KROONSTAD drop and pickup to SASOLBURG, drop and pickup to SOWETO, drop and pickup to VEREENIGING, drop and pickup to GERMISTON, drop and pickup to JOHANNESBURG PARK STATION, and back on the same route. or from the AUTHORISED RANK IN KOMGA R63,join N6 Stutterheim ,Cathcart, Queenstown, Jamestown, Aliwal North, Rouxville, Smithfield, Edenburg, Reddersburg, join N1 BLOEMFONTEIN, join church street drop and pick, proceed to M30 via Kroonstad, or join R30 via Brankford,Theussen, Virginia, WELKOM drop and pickup and pickup and pickup, Klerkstorp, VENTERSDORP drop and pickup to Derby, RUSTENBURG and return on the same route to Komga
- 12. Komga (Origin), Pretoria (Destination) ecbrcad23320(3100A31100HM10207750)From KOMGA TAXI RANK at R63 join N6 Stutterheim Cathcart, Queenstown Jamestown, Aliwal North, Rouxville, Smithfield, Edenburg, Reddensburg join N1 to BLOEMFONTEIN join church street drop and pickup proceed to M30 via Kroonstad join R30 via Brandfort, Theunissen, Virginia, WELKOM, drop and pickup proceed to Odensdaal, Bothaville, Orkney, Klerksdorp, VENTERSDORP drop and pickup in Derby, RUSTENBURG drop and pickup join N4 to PRETORIA and return on the same route
- 13. Komga (Origin), Ventersdorp (Destination) ecbrcad23321(3100A36100AM10207752)From KOMGA TAXI RANK at R63 join N6 Stutterheim Cathcart, Queenstown Jamestown, Aliwal North, Rouxville, Smithfield , Edenburg, Reddensburg join N1 to BLOEMFONTEIN join church street drop and pickup proceed to M30 via Kroonstad join R30 via Brandfort, Theunissen, Virginia, WELKOM, drop and pickup proceed to Odensdaal , Bothaville, Orkney, Klerksdorp, VENTERSDORP drop and pickup in Derby, RUSTENBURG drop and pickup join N4 to PRETORIA and return on the same route
- 14. Komga (Origin), Kei Mouth (Destination) ecbrcad23322(3100A331009A00207754)From KOMGA TAXI RANK r63 join N2 drop and pickup Else, drop and pickup Bullbent, drop and pick up Jou Haart, Ngwenkala,Pick Waterfalls, drop and pickup Seje, Mzwini, Makhazi,drop and pickup Ngxingxolo, Cefane,Slatsha, Magrangxeni, drop and pickup Nomacuntsu, Diphini, drop and pickup Lusizini, Nyara drop and pickup Nyara, Bola, Stungu, drop and pickup Sotho, Belekumntwana,drop and pickup Loyd,Lusasa, Mangqukela drop and pickup, Quko,Price,Maweleni,Gugura,drop and pickup Farndale, Morgana Bay, Haga-haga,drop and pickup Hartland,Ocean View, drop and pickup Mlimane, Kie Mouth and return in the same route
- 15. Komga (Origin), Umtata Main Rank (Destination) ecbrcad23323(3100A330014B10207755)From Komga taxi rank R63 join N2 drop and pickup in Crossway drop and pickup in Tyityaba drop and pickup in Kei bridge drop and pickup in Manqulo drop and pickup in Ndabakazi drop and pickup in Butterworth drop and pickup in Centane drop and pickup in Idutywa drop and pickup in Willowvale, drop and pickup in Viegsville drop and pickup in Mqanduli, drop and pickup in Umtata and back in the same route
- 16. Komga (Origin), Port Alfred (Destination) ecbrcad23324(3100A33100HC10207756)From Komga taxi rank R63 kpom N2 drop and pickup at Mooiplaas drop and pickup and Kwelera drop and pickup at Bulura, drop and pickup at Tsitolisi, drop and pickup at Niekerk drop and pickup at Byletts drop and pickup at Yempi drop and pickup at Ntushu drop and pickup at Nkwezana, drop and pickup at Sunrise, drop and pickup at Swines Mayeza, drop and pickup at Nondyalo,drop and pickup at Selibise, drop and pickup at Abbotsford drop and pickup at Nahoon drop and pickup in East London drop and pickup in Ncera drop and pickup in Tsholomqa, drop and pickup at Lovers Twist, drop and pickup at Fishriver drop and pickup at Port Alfred and return back in the same route. or from King Williams Town taxi rank join N2 to Peddie join R72 to Port Alfred drop and pickup and return in the same route
- 17. King Williams Town (Origin), Fort Beaufort (Destination) ecbrcad218(31009P31005Q10045052)From authorized King Williams Town Rank, along R63 via Alice to authorized Fort Beaufort Rank and return.
- King Williams Town (Origin), Middeldrift (Middeldrift) (Destination) ecbrcad219(31009P3204EF10045053)From authorized King Williams Town Rank, along R63 to Middledrift and return.
- King Williams Town (Origin), Grahamstown (Destination) ecbrcad221(31009P31006E10045056)From authorized King Williams Town Rank, along N2 via Peddie to authorized Grahamstown Rank and return.
- 20. King Williams Town (Origin), Port Elizabeth (Destination) ecbrcad222(31009P3100NP10045057)From authorized King Williams Town Rank, along N2 via Grahamstown to authorized Port Elizabeth Rank and return.
- King Williams Town (Origin), Cape Town Taxi Rank(Cape Town) (Destination) ecbrcad223(31009P4000WB10045058)From authorized King Williams Town Rank, along N2 via Port Elizabeth, George, Riversdale and Somerset West to authorized CAPE TOWN RANK and return.
- 22. King Williams Town (Origin), Cape Town Taxi Rank(Cape Town) (Destination) ecbrcad224(31009P4000WB10045059)From authorized King Williams Town Rank, join R63, continue along R63 via Fort Beaufort, Cookhouse and Somerset East to N9, along N9 to Aberdeen, along R61 to Beaufort West, along N1 through

Laingsburg and Paarl to authorized CAPE TOWN RANK and return.

- King Williams Town (Origin), Welkom (Destination) ecbrcad226(31009P7100MF10045061)From authorized King Williams Town Rank, along R346 to join N6, along the N6 to Bloemfontein, join R30 to authorized WELKOM RANK and return.
- King Williams Town (Origin), Klerksdorp Taxi Rank(Klerksdorp) (Destination) ecbrcad227(31009P6000XZ10045062)From authorized King Williams Town Rank, along R346 to join N6, along the N6 to Bloemfontein, join R30 to authorized KLERKSDORP RANK and return.
- 25. King Williams Town (Origin), Carletonville (Destination) ecbrcad228(31009P11002P10045063)From authorized King Williams Town Rank, along R346 to join N6, along the N6 to Bloemfontein, join R30 to Klerksdorp, join N12 to Potchefstroom, turn right to authorized CARLETONVILLE RANK and return.
- 26. King Williams Town (Origin), Johannesburg Taxi Rank (Destination) ecbrcad231(31009P1000Z310045066)From authorized King Williams Town Rank, along R346 to join N6, along the N6 to Bloemfontein, join R30 to Klerksdorp, join N12 to Potchefstroom, turn right to Carletonville, then right to authorized JOHANNESBURG RANK and return.
- King Williams Town (Origin), Johannesburg Taxi Rank (Destination) ecbrcad233(31009P1000Z310045068)From authorized King Williams Town Rank, along R346 to Stutterheim, along N6 to Bloemfontein, join N1 via Kroonstad to authorized JOHANNESBURG RANK and return.
- King Williams Town (Origin), Siwalala Taxi Rank (Destination) ecbrcad236(31009P30014I10045071)From authorized King Williams Town Rank, along R63 via Komga to join N2, along N2 authorized Umtata Rank and return.
- King Williams Town (Origin), Secunda (Highveld Ridge) (Destination) ecbrcad229(31009P12059J10047709)From authorized King Williams Town Rank, along R346 to join N6, along the N6 to Bloemfontein, join R30 to Klerksdorp, join N12 to Potchefstroom, turn right to Carletonville and Johannesburg, join N3 to authorized SECUNDA RANK and return.
- 30. King Williams Town (Origin), Bloemfontein (Destination) ecbrcad2334(31009P71001G10207587)From King Williamstown taxi rank join R346 to Stutterheim drop and pickup,join N6 to Cathcart drop and pickup, to Queenstown drop and pickup to Jamestown drop and pickup to Aliwal North drop and pickup to ROUXVILLE drop and pickup to REDDERSBURG drop and pickup to BLOEMFONTEIN drop and pickup and return on the same route.
- 31. King Williams Town Taxi Rank (Origin), Johannesburg CBD (Central Region) (Destination) ecbrcad2335(30012U1205GJ10207589)From King Williamstown taxi rank to join R346 to Stutterheim join N6 to Cathcart drop and pickup,proceed to Queenstown drop and pickup to Jamestown drop and pickup to Aliwal North drop and pickup to ROUXVILLE drop and pickup to SMITHFIELD drop and pickup to EDENBURG drop and pickup to BLOEMFONTEIN drop and pickup, then join R30 to BRANDFORT drop and pickup proceed to THEUNISSEN drop and pickup to VIRGINIA, drop and pickup to WELKOM drop and pickup to BOTHAVILE drop and pickup to ORKNEY drop and pickup to KLERKSDORP drop and pickup to join N12 to POTCHEFSTROOM drop and pickup to CARLETONVILLE drop and pickup to join N1 to JOHANNESBURG drop and pickup return to King Williams Town taxi rank.
- 32. King Williams Town Taxi Rank (Origin), Durban Metro (Destination) ecbrcad2336(30012U21004R10207608)From KingWilliamstown rank along R63 to Bisho drop and pickup to Komga drop and pickup to join N2 to Butterworth drop and pickup to Idutywa,drop and pickup to Umtata,drop and pickup to Qumbu drop and pickup to Mount Frere, drop and pickup to Mt.Ayliff, drop and pickup to Kokstad,drop and pickup to HARDING,drop and pickup to join R56 to MZIMKHULU drop and pickup to XOPO drop and pickup to QUEENSBURG,drop and pickup to PIETERSMARITZBURG, drop and pickup and join N3 to HOWICK,drop and pickup to MOOI RIVER drop and pickup to ESCOURT, drop and pickup to join N11 LADYSMITH, drop and pickup to GLENCOE, drop and pickup to NEWCASTLE,drop and pickup and join N3 to HARRISMITH drop and pickup and return back on the same route.
- 33. King Williams Town Taxi Rank (Origin), East London (Destination) ecbrcad2337(30012U31004U00207613)From KingWilliamstown taxi rank join N2 to Berlin drop and pickup to Posdam drop and pickup to Mdantsane drop and pickup to Cambridge drop and pickup to Vincent drop and pickup to East London and return back in the same route.
- 34. King Williams Town Taxi Rank (Origin), Uitenhage (Destination) ecbrcad2338(30012U3100L910207639)From KingWilliamstown taxi rank join N2 to Peddie drop and pickup to Grahamstown drop and pickup to Swartkops drop and pickup to Dispatch, drop and pickup to Nobuhle, drop and pickup to Uitenhage drop and pickup and return to the same route.
- 35. King Williams Town Taxi Rank (Origin), Port Elizabeth (Destination) ecbrcad2339(30012U3100NP10207640)From King Williams Town taxi rank join N2 to Peddie drop and pickup to Grahamstown drop and pickup to Swartkops drop and pickup to Motherwell, drop and pickup to Njoli,drop and pickup to Dwesi, drop and pickup to Magxaki, drop and pickup to Terminus taxi rank,drop and pickup to Port Elizabeth CBD drop and pickup and return to the same route in King Williamstown or Komga
- 36. King Williams Town Taxi Rank (Origin), Cape Town Taxi Rank(Cape Town) (Destination) ecbrcad23310(30012U4000WB10207644)From KING WILLIAMS TOWN TAXI RANK join N2 to Peddie drop and pickup to Grahamstown drop and pickup to Swartkops drop and pickup to Port Elizabeth drop and pickup to Motherwell drop and pickup to Njoli, drop and pickup to Devesi drop and pickup to Nagxaki drop and pickup to Terminus taaxi rank, drop and pickup to Jeffreysbay, drop and pickup to KNYSNA, drop and pickup to PLETTENBERG BAY, drop and pickup to MOSSELBAY, drop and pickup to RIVERSDALE drop and pickup to HIEDELBERG drop and pickup to SWELLENDAM,drop and pickup to RIVIERSONDEREND drop and pickup to CALEDON,drop and pickup to STRAND, drop and pickup to SOMERSET WEST,drop and pickup to LANGA,drop and pickup at STOCKROAD drop and pickup at STELLENBOSCH TAXI RANK, drop and pickup then join N7 to MALMESBURY,drop and pickup at KAMIESKROON drop and pickup at STRINGBOK and return at the same route.

Or

From the AUTHORISED RANK IN KOMGA join R63 to King Williamstown to Alice, drop and pickup,to FortBeaufort,drop and pickup,Adelaide drop and pickup, Bedford drop and pickup, Cookhouse, along R10 to Somerset East,Pearston join N9 to Graaf Reinet,Aberdeen, join R61 to Beaufort West,join N1 Prince Albert,via Langsburg,Touws River,Worcester,drop and pickup,in Bellville taxi rank to CAPE TOWN drop and pickup, to NYANGA, drop and pickup, to Langa drop and pickup,drop and pickup to STOCKROAD,drop and pickup to Crossroad drop and pickup at DELFT TAXI RANK,dropo and pickup at Khayelitsha taxi rank, drop and pickup at Lwandle drop and pickup at Stellenbosch, drop and pickup at Khayamnandi return to Komga or KingWilliamstown on the same route.

Komga R63,join N2 to East London, join Port Alfred R72,proceed to Grahamstown, join N2 Swartkops, drop and pickup at Njoli, proceed to Port Elizabeth, drop and pickup at Jeffreys Bay, PLETTENBURG BAY, KNYSNA, GEORGE, MOSSELBAY, RIVERSDALE, HEIDENBERG, SWELLENDAM, RIVERSONDEREND, CALEDON, BOTHERVILLE, GRABOU, LANGA TAXI RANK, drop and pickup, proceed to Strand, Somerset West to KHAYELITSHA drop and pickup , Hermanus along R320, along N2, join R60 via Ashton, Ronertson Worcester along R43 VILLERSDORP and return to Komga or King Williams Town on the same route

- 37. King Williams Town Taxi Rank (Origin), Thabazimbi (Destination) ecbrcad23311(30012U5100KO10207645)From King Williams Town taxi rank join R346 to Stutterheim drop and pickup join N6 to Cathcart drop and pickup to Queenstown drop and pickup to Jamestown drop and pickup to Aliwal North drop and pickup to ROUXVILLE drop and pickup to SMITHFIELD drop and pickup to EDENBURG drop and pickup to REDDERSBURG drop and pickup to BLOEMFONTEIN drop and pickup to join R30 to BRANDFORT drop and pickup to THEUNISSEN drop and pickup to WELKOM drop and pickup to BOTHAVILLE drop and pickup to ORKNEY drop and pickup to KLERKSDORP drop and pickup to VENTERSDORP drop and pickup to DERBY drop and pickup to join R24 to join N4 to RUSTENBURG drop and pickup to join R510 to NORTHAM drop and pickup to THABAZIMBI and return in the same route
- 38. King Williams Town Taxi Rank (Origin), Bloemfontein (Destination) ecbrcad23312(30012U71001G10207649)From King Williams Town taxi rank join R346 to Stutterheim drop and pickup to join N6 Cathcart drop and pickup to Queenstown drop and pickup to Jamestown drop and pickup to Aliwal Nort, drop and pickup to ROUXVILLE drop and pickup to SMITHFIELD, drop and pickup to REDDERSBURG, drop and pickup to BLOEMFONTEIN drop and pickup to join N8 to KIMBERLY drop and pickup join N12 to TAUNG along R49 join N18 to MAFIKENG and return in the same route
- 39. King Williams Town Taxi Rank (Origin), Nelspruit (Destination) ecbrcad23313(30012U8100F310207650)From KingWilliamstown taxi rank join R346 to Stutterheim, drop and pickup to Cathcart drop and picku to Queenstown drop and pickup to Jamestown, drop and pickup Rouxville, join R26 to WEPENER drop and pickup to HOBHOUSE drop and pickup to LADYBRAND drop and pickup to Fouriesburg join R70 then join N5 BETHLEHEM drop and pickup back to WARDEN, drop and pickup to Vrede, join R34 to STANDERTON drop and pickup to SECUNDA, drop and pickup to WITBANK drop and pickup to Middleburg, join N4 to NELSPRUIT drop and pickup and return in the same route.
- 40. King Williams Town Taxi Rank (Origin), Rustenburg (Destination) ecbrcad23314(30012U6100IN10207705)From King Williams Town taxi rank join R346 to Stutterheim drop and pickup join N6 to Cathcart drop and pickup to Aliwal North drop and pickup to Jamestown drop and pickup to SMITHFIELD drop and pickup REDDERSBERG drop and pickup join N1 to join R30 BRANDFORT drop and pickup to THEUNISSEN drop and pickup to WELKOM drop and pickup to BOTHAVILLE drop and pickup to ORKNEY drop and pickup to KLERKSDORP drop and pickup to VENTERSDORP, drop and pickup to DERBY drop and pickup to Jamestown drop and pickup to ZEERUS drop and pickup to Join N18 to MAFIKENG drop and pickup to VENTERSDORP, drop and pickup to DAFING drop and pickup to VENTERSDORP, drop and pickup to DAFING drop and pickup to VENTERSDORP, drop and pickup to DAFING drop and pickup to VENTERSDORP, drop and pickup to Join N18 to MAFIKENG drop and pickup to VENTERSDORP, drop and pickup to Join N18 to MAFIKENG drop and pickup to VENTERSDORP.
- 41. King Williams Town Taxi Rank (Origin), Queenstown Taxi Rank (Destination) ecbrcad23316(30012U30012K10207708)From King Williams Town Taxi Rank join R346 tp Stutterheim drop and pickup to Cathcart drop and pickup join N6 to Queenstown drop and pickup join N6 to Queenstown drop and pickup and back in the same route or join R63 drop and pickup at Siviwe township drop and pickup at Draaibosch or drop and pickup at Kei Road drop and pickup at Cathcart drop and pickup at Queenstown and return back to Komga
- 42. King Williams Town Taxi Rank (Origin), Upington (Destination) ecbrcad23317(30012U9100LS10207709)From King Williams Town taxi rank join R63 to Alice drop and pickup at Fort Beaufort drop and pickup at Bedford, drop and pickup join N10 to Cradock,drop and pickup in Middleburg drop and pickup join N9 to HANOVER drop and pickup join N10 to DE AAR, drop and pickup in PRIESKA drop and pickup in UITVLUG, drop and pickup in UPINGTON drop and pickup and return to the same route.

1) AOECALB139159 2) WV MTYIDA 5310015313081 3) Box 647, King Williams Town, King Williams Town, 5600 KING WILLIAMS TOWN UNCEDO TAXI ASSOCIATION 4) LECOLBEC9683 Additional Authority 5) 1 x 14 (Seating) 6) Gazette Number: G201708 7.1.) Proposed List of Routes – ANNEXURE KWUTA

7.1.1.) Minibus taxi-type service

7.2.) Current List of Routes

7.2.1.) Minibus taxi-type service

King Williams Town (Origin), Secunda (Highveld Ridge) (Destination) - ecbrcad229(31009P12059J10047709)From authorized King Williams Town Rank, along R346 to join N6, along the N6 to Bloemfontein, join R30 to Klerksdorp, join N12 to Potchefstroom, turn right to Carletonville and Johannesburg, join N3 to authorized Secunda Rank and return. 7.2.1.1. King Williams Town (Origin), Border Technikon (East London) (Destination) -

ecbrcad201(31009P320AFK00045031)From authorized King Williams Town Rank, along N2 to Border Technikon, Berlin and return.

7.2.1.2. King Williams Town (Origin), Mdantsane (East London) (Destination) - ecbrcad203(31009P3204IW00045033)From authorized King Williams Town Rank, along R102 to authorized Mdantsane Rank and return.

7.2.1.3. King Williams Town (Origin), Bisho (Destination) - ecbrcad206(31009P3100NQ00045037)From authorized King Williams Town Rank, along Maitland Road into R63 to authorized Bisho Rank and return.

7.2.1.4. King Williams Town (Origin), King Williams Town (Destination) - ecbrcad199(31009P31009P00045029)From authorized King Williams Town Rank to Ndakana, Peelton, Skobeni, Rhamyiba, Luphondweni, Cwengcwe, Kwamxhalanga,

Mxhalanga, Zinyoka, Kwanyande, Balazi, Ethembeni, Liefeld, Nkqantosi, Debe Nek, Gubevu, Bulembu, Kwaqwele,

7.2.1.5. Mamata, Handasi, Masingata, Pirrie, Modaka, Zigodlo, Bonke, Godidi, Kwajubisa, Zimbaba, Mtyolo, Kwalini, Rhayi, Noncampa, Gwaba, Gxwalane, Bhele, Qaga, Masele, Qugqwala, Tyata, Kalana, Tamarha, Dolomba, Zalarha, Mtati,

Dubu, Zwelitsha, Machibini, Mimosa Park, Welcome Wood, Gwili-Gwili, Qongqotha, Gwethu, Twecu, Mlakalaka, Phakamisa, Breidbach, Mount Coke and Ndileka return.

King Williams Town (Origin), Berlin (East London) (Destination) - ecbrcad200(31009P3204K500045030)From authorized King Williams Town Rank, along N2 to Berlin Rank and return.

7.2.1.6. King Williams Town (Origin), King Williams Town (Destination) - ecbrcad198(31009P31009P00045028)From authorized King Williams Town Rank to any designated Taxi Stop/Rank within King Williams Town and return.

7.2.1.7. King Williams Town (Origin), Šiwalala Taxi Rank (Destination) - ecbrcad236(31009P30014I10045071)From authorized King Williams Town Rank, along R63 via Komga to join N2, along N2 authorized Umtata Rank and return.

7.2.1.8. King Williams Town (Origin), Carletonville (Destination) - ecbrcad228(31009P11002P10045063)From authorized King Williams Town Rank, along R346 to join N6, along the N6 to Bloemfontein, join R30 to Klerksdorp, join N12 to Potchefstroom, turn right to authorized Carletonville Rank and return.

7.2.1.9. King Williams Town (Origin), Johannesburg Taxi Rank (Destination) - ecbrcad231(31009P1000Z310045066)From authorized King Williams Town Rank, along R346 to join N6, along the N6 to Bloemfontein, join R30 to Klerksdorp, join N12 to Potchefstroom, turn right to Carletonville, then right to authorized Johannesburg Rank and return.

7.2.1.1 King Williams Town (Origin), Cape Town Taxi Rank(Cape Town) (Destination) -

ecbrcad223(31009P4000WB10045058)From authorized King Williams Town Rank, along N2 via Port Elizabeth, George, Riversdale and Somerset West to authorized Cape Town Rank and return.

7.2.1.1 King Williams Town (Origin), Welkom (Destination) - ecbrcad226(31009P7100MF10045061)From authorized King Williams Town Rank, along R346 to join N6, along the N6 to Bloemfontein, join R30 to authorized Welkom Rank and return.

7.2.1.1 King Williams Town (Origin), Cape Town Taxi Rank(Cape Town) (Destination) -

ecbrcad224(31009P4000WB10045059)From authorized King Williams Town Rank, join R63, continue along R63 via Fort Beaufort, Cookhouse and Somerset East to N9, along N9 to Aberdeen, along R61 to Beaufort West, along N1 through Laingsburg and Paarl to authorized Cape Town Rank and return.

7.2.1.1 King Williams Town (Origin), Port Elizabeth (Destination) - ecbrcad222(31009P3100NP10045057)From authorized King Williams Town Rank, along N2 via Grahamstown to authorized Port Elizabeth Rank and return.

7.2.1.1 King Williams Town (Origin), Grahamstown (Destination) - ecbrcad221(31009P31006E10045056)From authorized King Williams Town Rank, along N2 via Peddie to authorized Grahamstown Rank and return.

7.2.1.1 King Williams Town (Origin), Middeldrift (Middeldrift) (Destination) - ecbrcad219(31009P3204EF10045053)From authorized King Williams Town Rank, along R63 to Middledrift and return.

7.2.1.1 King Williams Town (Origin), Butterworth (Destination) - ecbrcad215(31009P31002F10045049)From authorized King Williams Town Rank, along R63 to Komga, along N2 to authorized Butterworth Rank and return. 7.2.1.1 King Williams Town (Origin), Fort Beaufort (Destination) - ecbrcad218(31009P31005Q10045052)From authorized King

7.2.1.1 King Williams Town (Origin), Fort Beaufort (Destination) - ecbrcad218(31009P31005Q10045052)From authorized King Williams Town Rank, along R63 via Alice to authorized Fort Beaufort Rank and return.

7.2.1.1 King Williams Town (Origin), Queenstown Taxi Rank (Destination) - ecbrcad213(31009P30012K10045046)From authorized King Williams Town Rank, along R346 to join N6, continue via Stutterheim and Cathcart to authorized Queenstown Rank and return.

7.2.1.1 King Williams Town (Origin), East London Taxi Rank (Destination) - ecbrcad204(31009P30012M00045034)From authorized King Williams Town Rank along N2 to authorized East London Rank and return.

# **ANNEXURE MELTA**

- 1. East London Taxi Rank (Origin), Mooiplaas (Great Kei Rural) (Destination) ecbrcad011(30012M3204DA10043045)From authorized East London Rank, along Northeast Expressway, join N2 to Mooiplaas and return.
- 2. East London Taxi Rank (Origin), Peddie (Destination) ecbrcad022(30012M3100GP10043043)From authorized East London Rank, along R72 to Peddie Rank and return.
- East London Taxi Rank (Origin), Queenstown Taxi Rank (Destination) ecbrcad018(30012M30012K10043033)From authorized East London Rank to Western Ave, left into Grenville Road, right onto the N2 to King Williams Town, along R346 to join N6, continue via Stutterheim and Cathcart to authorized Queenstown Rank and return.
- 4. East London Taxi Rank (Origin), Idutywa (Destination) ecbrcad015(30012M31008B10043030)From authorized East London Rank, along Commercial Road, join Northeast Expressway, along N2 to Butterworth to Idutywa Rank and return.
- 5. East London Taxi Rank (Origin), East London Taxi Rank (Destination) ecbrcad009(30012M30012M00043003)From authorized East London Rank, along N2 to authorized King Williams Town Rank and return.
- East London Taxi Rank (Origin), N2 (East London) (Via Point 1), Kei Mouth (East London) (Destination) ecbrcad012(30012M320AEV00043023)From authorized East London Rank, along N2 to Kei Mouth and return.
- East London Taxi Rank (Origin), COMMERCIAL (Quigney) (Via Point 1), North East Expressway (East London) (Via Point 2), N2 (East London) (Via Point 3), Butterworth (Via Point 4), Kentani (Destination) ecbrcad014(30012M31009G10043029)From authorized East London Rank, along Commercial Road, join Northeast Expressway, along N2 to Butterworth, along Kentani Road to Kentani Rank and return.
- East London Taxi Rank (Origin), COMMERCIAL (Quigney) (Via Point 1), North East Expressway (East London) (Via Point 2), N2 (East London) (Via Point 3), Butterworth (Destination) - ecbrcad013(30012M31002F10043027)From authorized East London Rank, along Commercial Road, join Northeast Expressway, along N2 to Butterworth Taxi Rank and return
- 9. East London Taxi Rank (Origin), East London (Destination) ecbrcad004(30012M31004U00042998)From authorized East London Rank, along Settlersway and R72 to Ncera and/or Chalumna and return.
- 10. East London Taxi Rank (Origin), East London Taxi Rank (Destination) ecbrcad006(30012M30012M00043000)From authorized East London Rank, along Ziphunzana Bypass to Mdantsane Rank and return

- 11. East London Taxi Rank (Origin), East London (Destination) ecbrcad005(30012M31004U00042999)From authorized East London Rank, along Mdantsane Access Road to Mdantsane Rank and return.
- 12. East London Taxi Rank (Origin), East London Taxi Rank (Destination) ecbrcad007(30012M30012M00043001)From authorized East London Rank, along Amalinda Main Road and Voortrekker Road, join R102 to Mdantsane Rank and return.
- Mdantsane (East London) (Origin), Durban Taxi Rank (Destination) ecbrcad268(3204IW20018410045112)From Mdantsane Rank, along R102 to Voortrekker Road, along N2 to authorized Durban Rank and return.
- Mdantsane (East London) (Origin), Johannesburg Taxi Rank (Destination) ecbrcad269(3204IW1000Z310045113)From Mdantsane Rank, along N2 to King Williams Town, along R346 to Stutterheim, along N6 to Bloemfontein, join N1 to authorized Johannesburg Rank and return.
- East London (Origin), Buffalo City Rural (Destination) ECBRCAD002a(31004U31002A00162660)From authorized East London Rank any Location/Squater Camp within 20 km of East London, incl. Kwelera, Esanthini, Kwetyana, Grey Hospital, Needs Camp, Mount Coke and Newlands and return.
- 16. Berlin (East London) (Origin), Buffalo City Rural (Destination) ecbrcad077a(3204K531002A00162682)From Berlin Rank to locations along R102, incl. Dongwe, Nkqonkqweni, Mncotsho and Pakamisa and return.
- 17. Gonubie (East London) (Origin), Buffalo City Rural (Destination) ecbrcad152a(3204CX31002A00162689)From any designated Taxi Stop in Gonubie to locations/resorts within 20 km and return.
- 18. Border Technikon (East London) (Origin), Buffalo City Rural (Destination) ecbrcad086a(320AFK31002A00162687)From Border Technikon to locations along R102, incl. Dongwe, Nkqonkqweni, Mncotsho and Pakamisa and return.
- Mdantsane (East London) (Origin), Cape Town Taxi Rank(Cape Town) (Destination) ecbrcad266(3204IW4000WB10045110)From Mdantsane Rank, along N2 to King Williams Town, join R63 via Somerset East, along R75, join N9 to Aberdeen, along R61 to Beaufort West, along N1 through Paarl to authorized Taxi Rank in Cape Town and return.
- Mdantsane (East London) (Origin), Siwalala Taxi Rank (Destination) ecbrcad267(3204IW30014I10045111)From Mdantsane Rank, along R102 to Voortrekker Road, along N2 to Umtata Rank and return.
- Mdantsane (East London) (Origin), Cape Town Taxi Rank(Cape Town) (Destination) ecbrcad265(3204IW4000WB10045109)From Mdantsane Rank, along N2 via King Williams Town and Somerset West to authorized Taxi Rank in Cape Town and return.
- Mdantsane (East London) (Origin), Port Elizabeth (Destination) ecbrcad264(3204IW3100NP10045106)From Mdantsane Rank, along N2 to authorized Taxi Rank in Port Elizabeth and return.
- Mdantsane (East London) (Origin), Kentani (Destination) ecbrcad262(3204IW31009G10045104)From Mdantsane Rank, along R102 to Voortrekker Road, along N2 to Butterworth, along Kentani Road to Kentani Taxi Rank and return.
- Mdantsane (East London) (Origin), Idutywa (Destination) ecbrcad263(3204IW31008B10045105)From Mdantsane Rank, along R102 to Voortrekker Road, along N2 to Idutywa Taxi Rank and return.
- Mdantsane (East London) (Origin), Queenstown (Destination) ecbrcad260(3204IW3100HT10045102)From authorized Mdantsane Rank, along N2 to King Williams Town, along R346 to Stutterheim, along N6 to authorized Queenstown Rank and return.
- Mdantsane (East London) (Origin), Butterworth (Destination) ecbrcad261(3204IW31002F10045103)From Mdantsane Rank, along R102 to Voortrekker Road, along N2 to Butterworth Taxi Rank and return.
- Mdantsane (East London) (Origin), Ilitha Township (Buffalo City Rural) (Destination) ecbrcad256(3204IW3204K400045097)From authorized Mdantsane Rank, along R102 to Ilitha/Ndevana and return.
- Mdantsane (East London) (Origin), Berlin (East London) (Destination) ecbrcad257(3204IW3204K500045099)From authorized Mdantsane Rank, along N2 to Berlin Rank/Border Technikon and return.
- 29. Mdantsane (East London) (Origin), King Williams Town (Destination) ecbrcad259(3204IW31009P00045101)From authorized Mdantsane Rank, along R102 and N2 to authorized Taxi Rank in King Williams Town and return.
- East London Taxi Rank (Origin), Siwalala Taxi Rank (Destination) ecbrcad029(30012M30014l10043051)From authorized East London Rank to Commercial Road, left into North East Expressway, right onto the N2 to authorized Umtata Rank and return.
- East London Taxi Rank (Origin), Port Elizabeth (Destination) ecbrcad025(30012M3100NP10043047)From authorized East London Rank to Western Ave, left into Grenville Road, right onto the N2 to authorized Port Elizabeth Rank and return.
- East London Taxi Rank (Origin), East London (Stopping Point 1), East London (Destination) ecbrcad001(30012M31004U00042984)From authorized East London Rank to any designated Taxi Stops within East London and return.
- Mdantsane (East London) (Origin), Mdantsane (East London) (Destination) ecbrcad238(3204IW3204IW00045073)From authorized Mdantsane Rank to any point within Mdantsane and return.

- Mdantsane (East London) (Origin), Mdantsane (East London) (Destination) ecbrcad239(3204IW3204IW00045075)From 34. Mdantsane Rank to any location within 20 km, incl. Emncotsho, Noncedo, Liberty, Mount Ruth, Kewuti and Newlands.
- Mdantsane (East London) (Origin), East London (Destination) ecbrcad247(3204IW31004U00045084)From authorized 35. Mdantsane Rank, along Ziphunzana Bypass to any authorized Taxi Rank/Taxi Stop in East London and return.
- 36. Mdantsane (East London) (Origin), Mdantsane (East London) (Destination) ecbrcad246(3204IW3204IW00045083)From authorized Mdantsane Rank, along Mdantsane Access Road to any authorized Taxi Rank/Taxi Stop in East London and return
- 37. Mdantsane (East London) (Origin), East London (Destination) ecbrcad248(3204IW31004U00045085)From authorized Mdantsane Rank, along R102 to any authorized Taxi Rank/Taxi Stop in East London and return.
- 38 Mdantsane (East London) (Origin), Gonubie (East London) (Destination) - ecbrcad250(3204IW3204CX00045088)From authorized Mdantsane Rank, along R102. Western Ave. and N2 to Gonubie Main Road to authorized Taxi Rank/Taxi Stop in Gonubie and return.

1) AOECALB139738 2) BHETELE BENSON TYHENTYE 6404185439088 3) ZOZO LOCATION, KWELERHA, EAST LONDON, 5201 MDANTSANE EAST LONDON AND DISTRICTS TAXI ASSOCIATION 4) New OL 5) 1 x 15 (Seating) 6) MDANTSANE EAST LONDON AND DISTRICTS TAXI ASSOCIATION 117 OXFORD STREET, EAST LONDÓN, 5200 Gazette Number: G201708 7.1.) Proposed List of Routes - ANNEXURE MELTA

7.1.1.) Minibus taxi-type service

1) AOECALB139622 2) N.C. Matanga 4911200595084 3) 351 NU 15, Mdantsane, EAST LONDON, 5219 MDANTSANE EAST LONDON AND DISTRICTS TAXI ASSOCIATION 4) LECOLBEC12444 Additional Authority 5) 1 x 15 (Seating) 6) MDANTSANE EAST LONDON AND DISTRICTS TAXI ASSOCIATION 117 OXFORD STREET, EAST LONDON, 5200 Gazette Number: G201708 7.1.) Proposed List of Routes - ANNEXURE MELTA

7.1.1.) Minibus taxi-type service

7.2.) Current List of Routes

7.2.1.) Minibus taxi-type service

East London Taxi Rank (Origin), Port Elizabeth (Destination) - ecbrcad025(30012M3100NP10043047)From authorized East London Rank to Western Ave, left into Grenville Road, right onto the N2 to authorized Port Elizabeth Rank and return.

7.2.1.1. East London Taxi Rank (Origin), Queenstown Taxi Rank (Destination) - ecbrcad018(30012M30012K10043033)From authorized East London Rank to Western Ave, left into Grenville Road, right onto the N2 to King Williams Town, along R346 to join N6, continue via Stutterheim and Cathcart to authorized Queenstown Rank and return.

7.2.1.2. East London Taxi Rank (Origin), Mooiplaas (Great Kei Rural) (Destination) - ecbrcad011(30012M3204DA10043045)From authorized East London Rank, along Northeast Expressway, join N2 to Mooiplaas and return.

7.2.1.3. Area of Operation - From authorized East London Rank to any Location/Squater Camp within 20 km of East London, incl. Kwelera, Esanthini, Kwetyana, Grey Hospital, Needs Camp, Mount Coke and Newlands and return.

ecbrcad002(EC0ecbrcad0020042996)From authorized East London Rank to any Location/Squater Camp within 20 km of East London, incl. Kwelera, Esanthini, Kwetyana, Grey Hospital, Needs Camp, Mount Coke and Newlands and return. 7.2.1.4. East London Taxi Rank (Origin), East London (Destination) - ecbrcad004(30012M31004U00042998) From authorized

East London Rank, along Settlersway and R72 to Ncera and/or Chalumna and return.

7.2.1.5. East London Taxi Rank (Origin), East London (Stopping Point 1), East London (Destination) ecbrcad001(30012M31004U00042984)From authorized East London Rank to any designated Taxi Stops within East London and return.

7.2.1.6. East London Taxi Rank (Origin), East London (Destination) - ecbrcad005(30012M31004U00042999) From authorized East London Rank, along Mdantsane Access Road to Mdantsane Rank and return.

7.2.1.7. East London Taxi Rank (Origin), East London Taxi Rank (Destination) - ecbrcad006(30012M30012M00043000)From authorized East London Rank, along Ziphunzana Bypass to Mdantsane Rank and return

7.2.1.8. East London Taxi Rank (Origin), East London Taxi Rank (Destination) - ecbrcad007(30012M30012M00043001)From authorized East London Rank, along Amalinda Main Road and Voortrekker Road, join R102 to Mdantsane Rank and return.

7.2.1.9. East London Taxi Rank (Origin), N2 (East London) (Via Point 1), Kei Mouth (East London) (Destination)

ecbrcad012(30012M320AEV00043023)From authorized East London Rank, along N2 to Kei Mouth and return

7.2.1.1 East London Taxi Rank (Origin), East London Taxi Rank (Destination) - ecbrcad009(30012M30012M00043003)From authorized East London Rank, along N2 to authorized King Williams Town Rank and return.

7.2.1.1 7.2.1.1 Mdantsane (East London) (Origin), Port Elizabeth (Destination) - ecbrcad264(3204IW3100NP10045106)From Mdantsane

Rank, along N2 to authorized Taxi Rank in Port Elizabeth and return. Mdantsane (East London) (Origin), Queenstown (Destination) - ecbrcad260(3204IW3100HT10045102)From authorized Mdantsane Rank, along N2 to King Williams Town, along R346 to Stutterheim, along N6 to authorized Queenstown Rank

and return

7.2.1.1 Mdantsane (East London) (Origin), Ilitha Township (Buffalo City Rural) (Destination) -

ecbrcad256(3204IW3204K400045097)From authorized Mdantsane Rank, along R102 to Ilitha/Ndevana and return. 7.2.1.1 Mdantsane (East London) (Origin), King Williams Town (Destination) - ecbrcad259(3204IW31009P00045101)From authorized Mdantsane Rank, along R102 and N2 to authorized Taxi Rank in King Williams Town and return.

7.2.1.1 Mdantsane (East London) (Origin), Gonubie (East London) (Destination) - ecbrcad250(3204IW3204CX00045088)From authorized Mdantsane Rank, along R102, Western Ave. and N2 to Gonubie Main Road to authorized Taxi Rank/Taxi Stop in Gonubie and return.

7.2.1.1 Mdantsane (East London) (Origin), Mdantsane (East London) (Destination) - ecbrcad246(3204IW3204IW00045083)From authorized Mdantsane Rank, along Mdantsane Access Road to any authorized Taxi Rank/Taxi Stop in East London and return.

7.2.1.1 Mdantsane (East London) (Origin), East London (Destination) - ecbrcad247(3204IW31004U00045084) From authorized Mdantsane Rank, along Ziphunzana Bypass to any authorized Taxi Rank/Taxi Stop in East London and return.

7.2.1.1 Mdantsane (East London) (Origin), East London (Destination) - ecbrcad248(3204IW31004U00045085)From authorized Mdantsane Rank, along R102 to any authorized Taxi Rank/Taxi Stop in East London and return.

7.2.1.1 Mdantsane (East London) (Origin), Mdantsane (East London) (Destination) - ecbrcad239(3204IW3204IW00045075)From Mdantsane Rank to any location within 20 km, incl. Emncotsho, Noncedo, Liberty, Mount Ruth, Kewuti and Newlands.

7.2.1.2 Mdantsane (East London) (Origin), Mdantsane (East London) (Destination) - ecbrcad238(3204IW3204IW00045073)From authorized Mdantsane Rank to any point within Mdantsane and return. 7.2.1.2 Area of Operation - From Berlin Rank to locations along R102, incl. Dongwe, Nkqonkqweni, Mncotsho and Pakamisa and

return. - ecbrcad077(EC0ecbrcad0770044800)From Berlin Rank to locations along R102, incl. Dongwe, Nkqonkqweni, Mncotsho and Pakamisa and return.

7.2.1.2 Area of Operation - From any designated Taxi Stop in Gonubie to locations/resorts within 20 km and return. ecbrcad152(EC0ecbrcad1520044927)From any designated Taxi Stop in Gonubie to locations/resorts within 20 km and return.

7.2.1.2 Area of Operation - From Border Technikon to locations along R102, incl. Dongwe, Nkqonkqweni, Mncotsho and Pakamisa and return. - ecbrcad086(EC0ecbrcad0860044813)From Border Technikon to locations along R102, incl. Dongwe, Nkgonkgweni, Mncotsho and Pakamisa and return.

1) AOECALB139316 2) NONTSIKELELO MILLIA SHELENI 6103150687081 3) D 61125 KWETYANA, EAST LONDON, EAST LONDON, 5219 MDANTSANE EAST LONDON AND DISTRICTS TAXI ASSOCIATION 4) New OL 5) 1 x 15 (Seating) 6) MDANTSANE EAST LONDON AND DISTRICTS TAXI ASSOCIATION 117 OXFORD STREET, EAST LONDON, 5200 Gazette Number: G201708 7.1.) Proposed List of Routes - ANNEXURE MELTA

7.1.1.) Minibus taxi-type service

1) AOECALB139097 2) ME KILANI 6608155873080 3) 52736 Reeston Wils, Wilsonia, EAST LONDON, 5247 MDANTSANE EAST LONDON AND DISTRICTS TAXI ASSOCIATION 4) New OL 5) 1 x 6 (Seating) 4) New OL 5) 1 x 6 (Seating) 6) MDANTSANE EAST LONDON AND DISTRICTS TAXI ASSOCIATION 117 OXFORD STREET, EAST LONDON, 5200 Gazette Number: G201708 7.1.) Proposed List of Routes - ANNEXURE MELTA

7.1.1.) Minibus taxi-type service

1) AOECALB139156 2) KANYISO NATHANIEL JOE 8510025376088 3) G 44 FYNBOS SQUARTER CAMP, BUFFALO FLATS, EAST LONDON, 5201 MDANTSANE EAST LONDON AND DISTRICTS TAXI ASSOCIATION 4) New OL 5) 1 x 15 (Seating) 6) Gazette Number: G201708 7.1.) Proposed List of Routes – ANNEXURE MELTA

7.1.1.) Minibus taxi-type service

1) AOECALB138843 2) SITUSHULU CATHERINE JONI 5601290307081 3) 283 NU 11A, MDANTSANE, EAST LONDON, 5219 MDANTSANE EAST LONDON AND DISTRICTS TAXI ASSOCIATION 4) New OL 5) 1 x 15 (Seating) 6) MDANTSANE EAST LONDON AND DISTRICTS TAXI ASSOCIATION 117 OXFORD STREET, EAST LONDÓN, 5200 Gazette Number: G201708 7.1.) Proposed List of Routes - ANNEXURE MELTA

7.1.1.) Minibus taxi-type service

1) AOECALB138842 2) A JONI 8105285950084 3) 283 NU 11A, Hani Park, MDANTSANE, 5219 MDANTSANE EAST LONDON AND DISTRICTS TAXI ASSOCIATION 4) New OL 5) 1 x 15 (Seating) 6) MDANTSANE EAST LONDON AND DISTRICTS TAXI ASSOCIATION 117 OXFORD STREET, EAST LONDON, 5200 Gazette Number: G201708 7.1.) Proposed List of Routes - ANNEXURE MELTA

7.1.1.) Minibus taxi-type service

# ANNEXURE META

- East London Taxi Rank (Origin), Cape Town Taxi Rank(Cape Town) (Destination) ecbrcad026(30012M4000WB10043048)From authorized East London Rank, along R72 via Port Alfred, then along N2 via Port Elizabeth and Somerset West to authorized Cape Town Rank and return.
- 2. East London Taxi Rank (Origin), Cape Town Taxi Rank(Cape Town) (Destination) - ecbrcad027(30012M4000WB10043049)From authorized East London Rank to Western Ave, left into Grenville Road, right onto the N2 via King Williams Town and Somerset West to authorized Cape Town Rank and return.
- 3. East London Taxi Rank (Origin), Durban Taxi Rank (Destination) - ecbrcad030(30012M20018410043052)From authorized East London Rank to Commercial Road, left into North East Expressway, right onto the N2 to authorized Durban Rank and return.
- East London Taxi Rank (Origin), Bloemfontein (Destination) ecbrcad031(30012M71001G10043053)From authorized East London 4. Rank to Commercial Road, left onto the North East Expressway, left at the Traffic Circle, along the N6 to authorized Bloemfontein Rank and return.
- East London Taxi Rank (Origin), Johannesburg Taxi Rank (Destination) ecbrcad035(30012M1000Z310043057)From authorized East London Rank to Commercial Road, left onto the North East Expressway, left at the Traffic Circle, along the N6 to Bloemfontein, join R30 through Welkom to Klerksdorp, join N12 via Potchefstroom, turn right to Carletonville, then right to authorized Johannesburg Rank and return.
- Mdantsane (East London) (Origin), East London (Destination) ecbrcad248(3204IW31004U00045085)From authorized 6. Mdantsane Rank, along R102 to any authorized Taxi Rank/Taxi Stop in East London and return.
- 7 Berlin (East London) (Origin), Buffalo City Rural (Destination) - ecbrcad077a(3204K531002A00162682)From Berlin Rank to locations along R102, incl. Dongwe, Nkgonkgweni, Mncotsho and Pakamisa and return.
- Border Technikon (East London) (Origin), Buffalo City Rural (Destination) ecbrcad086a(320AFK31002A00162687)From 8. Border Technikon to locations along R102, incl. Dongwe, Nkgonkgweni, Mncotsho and Pakamisa and return.
- Gonubie (East London) (Origin), Buffalo City Rural (Destination) ecbrcad152a(3204CX31002A00162689)From any 9. designated Taxi Stop in Gonubie to locations/resorts within 20 km and return.

- East London Taxi Rank (Origin), COMMERCIAL (Quigney) (Via Point 1), North East Expressway (East London) (Via Point 2), N2 (East London) (Via Point 3), Butterworth (Destination) - ecbrcad013(30012M31002F10043027)From authorized East London Rank, along Commercial Road, join Northeast Expressway, along N2 to Butterworth Taxi Rank and return
- East London Taxi Rank (Origin), Queenstown Taxi Rank (Destination) ecbrcad016(30012M30012K10043031)From authorized East London Rank to Commercial Road, left onto the North East Expressway, left at the Traffic Circle, along the N6 to authorized Queenstown Rank and return.
- 12. East London Taxi Rank (Origin), Port Elizabeth (Destination) ecbrcad024(30012M3100NP10043046)From authorized East London Rank, along R72 via Port Alfred, then along N2 to authorized Port Elizabeth Rank and return.
- East London Taxi Rank (Origin), Port Elizabeth (Destination) ecbrcad025(30012M3100NP10043047)From authorized East London Rank to Western Ave, left into Grenville Road, right onto the N2 to authorized Port Elizabeth Rank and return.
- East London Taxi Rank (Origin), Siwalala Taxi Rank (Destination) ecbrcad029(30012M30014I10043051)From authorized East London Rank to Commercial Road, left into North East Expressway, right onto the N2 to authorized Umtata Rank and return.
- 15. return. ecbrcad077(EC0ecbrcad0770044800)From Berlin Rank to locations along R102, incl. Dongwe, Nkqonkqweni, Mncotsho and Pakamisa and return.
- Area of Operation From any designated Taxi Stop in Gonubie to locations/resorts within 20 km and return. ecbrcad152(EC0ecbrcad1520044927)From any designated Taxi Stop in Gonubie to locations/resorts within 20 km and return.
- 17. Mdantsane (East London) (Origin), Mdantsane (East London) (Destination) ecbrcad238(3204IW3204IW00045073)From authorized Mdantsane Rank to any point within Mdantsane and return.
- Mdantsane (East London) (Origin), Mdantsane (East London) (Destination) ecbrcad239(3204IW3204IW00045075)From Mdantsane Rank to any location within 20 km, incl. Emncotsho, Noncedo, Liberty, Mount Ruth, Kewuti and Newlands.
- Mdantsane (East London) (Origin), Mdantsane (East London) (Destination) ecbrcad240(3204IW3204IW00045076)From authorized Mdantsane Rank, along Mdantsane Access Road to East London, join Buffalo Street, Parkgates Road, Settlersway and R72 to Gulu, Kidds Beach, Charlton Kiwane Shelford, Sandile, Ncera, Tyushu, Bodiam, Hamburg, Openshaw, Xesi-B, Twecana, Mpongo, Tsaba, Twecu, Cwecweni-B, Thafeni, Altile, Hill, Gqala, Enkampini, Xhama, Zikhova, Ngqinisa, Mazikhanya, Dow, Dyam Dyam and KwaPhozi and return.
- Mdantsane (East London) (Origin), Potsdam (East London) (Destination) ecbrcad241(3204IW320AFC00045077)From Mdantsane Rank, along R102 to Potsdam and return.
- Mdantsane (East London) (Origin), Fort Jackson (East London) (Destination) ecbrcad242(3204IW3204IS00045078)From Mdantsane Rank, along R102 and N2 to Fort Jackson and return.
- Mdantsane (East London) (Origin), Da Gama (East London) (Destination) ecbrcad243(3204IW320AFX00045080)From Mdantsane Rank, along R102 to Da Gama and return.
- Mdantsane (East London) (Origin), Mouberg (East London) (Destination) ecbrcad244(3204IW320AFY00045081)From Mdantsane Rank, along R102 to Mouberg and return.
- Mdantsane (East London) (Origin), Embekweni (King Williams Town) (Destination) ecbrcad245(3204IW320AFZ00045082)From Mdantsane Rank, along N2 to King Williams Town, join R63 to Embekweni and return.
- 25. Mdantsane (East London) (Origin), Mdantsane (East London) (Destination) ecbrcad246(3204IW3204IW00045083)From authorized Mdantsane Rank, along Mdantsane Access Road to any authorized Taxi Rank/Taxi Stop in East London and return.
- 26. Mdantsane (East London) (Origin), East London (Destination) ecbrcad249(3204IW31004U00045086)From authorized Mdantsane Rank, along N2 to any authorized Taxi Rank/Taxi Stop in East London and return.
- Mdantsane (East London) (Origin), Gonubie (East London) (Destination) ecbrcad250(3204IW3204CX00045088)From authorized Mdantsane Rank, along R102, Western Ave. and N2 to Gonubie Main Road to authorized Taxi Rank/Taxi Stop in Gonubie and return.
- Mdantsane (East London) (Origin), Gonubie (East London) (Destination) ecbrcad251(3204IW3204CX00045089)From authorized Mdantsane Rank, along R102, Western Ave., N2, Northeast Expressway, Old Transkei Road, which becomes Gonubie Main Road to authorized Taxi Rank/Taxi Stop in Gonubie and return.
- Mdantsane (East London) (Origin), Chalumna (Buffalo City Rural) (Destination) ecbrcad252(3204IW32048L00045090)From authorized Mdantsane Rank, along Mdantsane Access Road to Settlersway, proceed to Chalumna and return.
- Mdantsane (East London) (Origin), Macleantown (Buffalo City Rural) (Destination) ecbrcad253(3204IW3204KJ00045093)From authorized Mdantsane Rank, along N6 to Macleantown/Kwetyana and return.
- 31. Mdantsane (East London) (Origin), Mooiplaas (Great Kei Rural) (Destination) -

ecbrcad254(3204IW3204DA10045095)From authorized Mdantsane Rank, along R102 and N2 to Mooiplaas and return.

- 32. Mdantsane (East London) (Origin), Mdantsane (East London) (Destination) ecbrcad255(3204IW3204IW00045096)From authorized Mdantsane Rank, along R102 and N2 to East Coast resorts/locations and return.
- 33. Mdantsane (East London) (Origin), Ilitha Township (Buffalo City Rural) (Destination) ecbrcad256(3204IW3204K400045097)From authorized Mdantsane Rank, along R102 to Ilitha/Ndevana and return.
- 34. Mdantsane (East London) (Origin), Berlin (East London) (Destination) ecbrcad257(3204IW3204K500045099)From authorized Mdantsane Rank, along N2 to Berlin Rank/Border Technikon and return.
- 35. Mdantsane (East London) (Origin), Berlin (East London) (Destination) ecbrcad258(3204IW3204K500045100)From authorized Mdantsane Rank, along R102 to Berlin Rank/Border Technikon and return.
- 36. Mdantsane (East London) (Origin), King Williams Town (Destination) ecbrcad259(3204IW31009P00045101)From authorized Mdantsane Rank, along R102 and N2 to authorized Taxi Rank in King Williams Town and return.

1) AOECALB139861 2) NKOSIPHENDULE NGOMTHI 8801216031081 3) 5555 NU 2, MDANTSANE, MDANTSANE, 5219 Mdantsane East London taxi Association 4) New OL 5) 1 x 15 (Seating) 6) Mdantsane East London taxi Association Enothole Building, Room 6 Mdantsane Highway, Mdantsane, 5219 Gazette Number: G201708 7.1.) Proposed List of Routes - ANNEXURE META

7.1.1.) Minibus taxi-type service

1) AOECALB139750 2) NOXOLO DORIS TSHAMBULUKA 7411120335080 3) KIWANE LOCATION, CHALUMNA, EAST LONDON, 5200 Mdantsane East London taxi Association 4) New OL 5) 1 x 15 (Seating) 6) Gazette Number: G201708 7.1.) Proposed List of Routes - ANNEXURE META

7.1.1.) Minibus taxi-type service

1) AOECALB139741 2) KHULULEKILE ANDERSON QWESHA 7903175660081 3) 52489 Dice, Reeston, EAST LONDON, 5247 Mdantsane East London taxi Association 4) New OL 5) 1 x 15 (Seating) 6) Mdantsane East London taxi Association Enothole Building, Room 6 Mdantsane Highway, Mdantsane, 5219 Gazette Number: G201708 7.1.) Proposed List of Routes - ANNEXURE META

7.1.1.) Minibus taxi-type service

1) AOECALB139736 2) FM MATONI 5712095782087 3) 1399 NU 10, MDANTSANE, EAST LONDON, 5219 Mdantsane East London taxi Association 4) LECALB101063 Additional Authority 5) 1 x 15 (Seating) 6) Mdantsane East London taxi Association Enothole Building, Room 6 Mdantsane Highway, Mdantsane, 5219 Gazette Number: G201708

7.1.) Proposed List of Routes - ANNEXURE META

7.1.1.) Minibus taxi-type service

7.2.) Current List of Routes

7.2.1.) Minibus taxi-type service

East London Taxi Rank (Origin), COMMERCIAL (Quigney) (Via Point 1), North East Expressway (East London) (Via Point 2), N2 (East London) (Via Point 3), Butterworth (Destination) - ecbrcad013(30012M31002F10043027)From authorized East London Rank, along Commercial Road, join Northeast Expressway, along N2 to Butterworth Taxi Rank and return

7.2.1.1. East London Taxi Rank (Origin), Queenstown Taxi Rank (Destination) - ecbrcad016(30012M30012K10043031)From authorized East London Rank to Commercial Road, left onto the North East Expressway, left at the Traffic Circle, along the N6 to authorized Queenstown Rank and return.

7.2.1.2. East London Taxi Rank (Origin), Port Elizabeth (Destination) - ecbrcad024(30012M3100NP10043046) From authorized East London Rank, along R72 via Port Alfred, then along N2 to authorized Port Elizabeth Rank and return.

7.2.1.3. East London Taxi Rank (Origin), Cape Town Taxi Rank(Cape Town) (Destination) -

ecbrcad027(30012M4000WB10043049) From authorized East London Rank to Western Ave, left into Grenville Road, 7.2.1.4. right onto the N2 via King Williams Town and Somerset West to authorized Cape Town Rank and return. East London Taxi Rank (Origin), Durban Taxi Rank (Destination) - ecbrcad030(30012M20018410043052)From authorized East London Rank to Commercial Road, left into North East Expressway, right onto the N2 to authorized Durban Rank and return.

7.2.1.5. East London Taxi Rank (Origin), Siwalala Taxi Rank (Destination) - ecbrcad029(30012M30014I10043051)From authorized East London Rank to Commercial Road, left into North East Expressway, right onto the N2 to authorized Umtata Rank and return.

7.2.1.6. East London Taxi Rank (Origin), Cape Town Taxi Rank(Cape Town) (Destination) -

ecbrcad026(30012M4000WB10043048)From authorized East London Rank, along R72 via Port Alfred, then along N2 via Port Elizabeth and Somerset West to authorized Cape Town Rank and return.

7.2.1.7. East London Taxi Rank (Origin), Port Elizabeth (Destination) - ecbrcad025(30012M3100NP10043047) From authorized East London Rank to Western Ave, left into Grenville Road, right onto the N2 to authorized Port Elizabeth Rank and return.

7.2.1.8. Berlin (East London) (Origin), Buffalo City Rural (Destination) - ecbrcad077a(3204K531002A00162682)From Berlin Rank to locations along R102, incl. Dongwe, Nkqonkqweni, Mncotsho and Pakamisa and return.

7.2.1.9. Border Technikon (East London) (Origin), Buffalo City Rural (Destination) - ecbrcad086a(320AFK31002A00162687)From Border Technikon to locations along R102, incl. Dongwe, Nkgonkgweni, Mncotsho and Pakamisa and return.

7.2.1.1 Gonubie (East London) (Origin), Buffalo City Rural (Destination) - ecbrcad152a(3204CX31002A00162689)From any designated Taxi Stop in Gonubie to locations/resorts within 20 km and return.

7.2.1.1 East London Taxi Rank (Origin), Johannesburg Taxi Rank (Destination) - ecbrcad035(30012M1000Z310043057)From authorized East London Rank to Commercial Road, left onto the North East Expressway, left at the Traffic Circle, along the N6 to Bloemfontein, join R30 through Welkom to Klerksdorp, join N12 via Potchefstroom, turn right to Carletonville, then right to authorized Johannesburg Rank and return.

7.2.1.1 Mdantsane (East London) (Origin), Mdantsane (East London) (Destination) - ecbrcad238(3204IW3204IW00045073)From authorized Mdantsane (East London) (Origin), Mdantsane and return. 7.2.1.1 Mdantsane (East London) (Origin), Mdantsane (East London) (Destination) - ecbrcad239(3204IW3204IW00045075)From

Mdantsane Rank to any location within 20 km, incl. Emncotsho, Noncedo, Liberty, Mount Ruth, Kewuti and Newlands.

7.2.1.1 Mdantsane (East London) (Origin), Mdantsane (East London) (Destination) - ecbrcad240(3204IW3204IW00045076)From authorized Mdantsane Rank, along Mdantsane Access Road to East London, join Buffalo Street, Parkgates Road,

Settlersway and R72 to Gulu, Kidds Beach, Charlton Kiwane Shelford, Sandile, Ncera, Tyushu, Bodiam, Hamburg, Openshaw, Xesi-B, Twecana, Mpongo, Tsaba, Twecu, Cwecweni-B, Thafeni, Altile, Hill, Gqala, Enkampini, Xhama, Zikhova, Ngqinisa, Mazikhanya, Dow, Dyam Dyam and KwaPhozi and return.

7.2.1.1 Mdantsane (East London) (Origin), Potsdam (East London) (Destination) - ecbrcad241(3204IW320AFC00045077)From Mdantsane Rank, along R102 to Potsdam and return.

7.2.1.1 Mdantsane (East London) (Origin), Mouberg (East London) (Destination) - ecbrcad244(3204IW320AFY00045081)From Mdantsane Rank, along R102 to Mouberg and return.

7.2.1.1 Mdantsane (East London) (Origin), Embekweni (King Williams Town) (Destination) -

ecbrcad245(3204IW320AFZ00045082)From Mdantsane Rank, along N2 to King Williams Town, join R63 to Embekweni

and return.

7.2.1.1 Mdantsane (East London) (Origin), Fort Jackson (East London) (Destination) -

ecbrcad242(3204IW3204IS00045078)From Mdantsane Rank, along R102 and N2 to Fort Jackson and return. 7.2.1.1 Mdantsane (East London) (Origin), Da Gama (East London) (Destination) - ecbrcad243(3204IW320AFX00045080)From

Mdantsane Rank, along R102 to Da Gama and return.

7.2.1.2 Mdantsane (East London) (Origin), East London (Destination) - ecbrcad248(3204IW31004U00045085)From authorized Mdantsane Rank, along R102 to any authorized Taxi Rank/Taxi Stop in East London and return.

7.2.1.2 Mdantsane (East London) (Origin), Mdantsane (East London) (Destination) - ecbrcad246(3204IW3204IW00045083)From authorized Mdantsane Rank, along Mdantsane Access Road to any authorized Taxi Rank/Taxi Stop in East London and return.

7.2.1.2 Mdantsane (East London) (Origin), East London (Destination) - ecbrcad249(3204IW31004U00045086) From authorized Mdantsane Rank, along N2 to any authorized Taxi Rank/Taxi Stop in East London and return.

7.2.1.2 Mdantsane (East London) (Origin), Gonubie (East London) (Destination) - ecbrcad251(3204IW3204CX00045089)From authorized Mdantsane Rank, along R102, Western Ave., N2, Northeast Expressway, Old Transkei Road, which becomes Gonubie Main Road to authorized Taxi Rank/Taxi Stop in Gonubie and return.

7.2.1.2 Mdantsane (East London) (Origin), Gonubie (East London) (Destination) - ecbrcad250(3204IW3204CX00045088)From authorized Mdantsane Rank, along R102, Western Ave. and N2 to Gonubie Main Road to authorized Taxi Rank/Taxi Stop in Gonubie and return.

7.2.1.2 Mdantsane (East London) (Origin), Berlin (East London) (Destination) - ecbrcad257(3204IW3204K500045099)From authorized Mdantsane Rank, along N2 to Berlin Rank/Border Technikon and return.

7.2.1.2 Mdantsane (East London) (Origin), Ilitha Township (Buffalo City Rural) (Destination) -

ecbrcad256(3204IW3204K400045097)From authorized Mdantsane Rank, along R102 to llitha/Ndevana and return. 7.2.1.2 Mdantsane (East London) (Origin), Berlin (East London) (Destination) - ecbrcad258(3204IW3204K500045100)From

authorized Mdantsane Rank, along R102 to Berlin Rank/Border Technikon and return.

ecbrcad254(3204IW3204DA10045095)From authorized Mdantsane Rank, along R102 and N2 to Mooiplaas and return. 7.2.1.3 Mdantsane (East London) (Origin), Mdantsane (East London) (Destination) - ecbrcad255(3204IW3204IW00045096)From authorized Mdantsane Rank, along R102 and N2 to East Coast resorts/locations and return. 7.2.1.3 Mdantsane (East London) (Origin), Chalumna (Buffalo City Rural) (Destination)

ecbrcad252(3204IW32048L00045090)From authorized Mdantsane Rank, along Mdantsane Access Road to Settlersway, proceed to Chalumna and return.

7.2.1.3 Mdantsane (East London) (Origin), Macleantown (Buffalo City Rural) (Destination) -

ecbrcad253(3204IW3204KJ00045093)From authorized Mdantsane Rank, along N6 to Macleantown/Kwetyana and return.

1) AOECALB139630 2) VA NONGOGO 5807315748080 3) 9057 NU4, MDANTSANE, 5219 Mdantsane East London taxi Association 4) New OL 5) 1 x 15 (Seating) 6) Mdantsane East London taxi Association Enothole Building, Room 6 Mdantsane Highway, Mdantsane, 5219 Gazette Number: G201708

7.1.) Proposed List of Routes - ANNEXURE META

7.1.1.) Minibus taxi-type service

1) AOECALB139626 2) A. KONZANI 8905135591081 3) 185 NU18, MDANTSANE, 5201 Mdantsane East London taxi Association 4) New OL 5) 1 x 13 (Seating) 6) Mdantsane East London taxi Association Enothole Building, Gazette Number: G201708

7.1.) Proposed List of Routes - ANNEXURE META

7.1.1.) Minibus taxi-type service

1) AOECALB139585 2) LINDA CROSBY VENA 73101657550893) MBIZANA LOCATION, MIDDLEDRIFT, 5685 Mdantsane East London taxi Association 4) New OL 5) 1 x 15 (Seating) 6) Gazette Number: G201708

7.1.) Proposed List of Routes - ANNEXURE META

7.1.1.) Minibus taxi-type service

1) AOECALB139334 2) M SOMPA 7401285852086 3) 1932 Nu 11A, Mdantsane, EAST LONDON, 5219 Mdantsane East London taxi Association 4) New OL 5) 1 x 15 (Seating) 6) Mdantsane East London taxi Association Enothole Building, Room 6 Mdantsane Highway, Mdantsane, 5219 Gazette Number: G201708

7.1.) Proposed List of Routes – ANNEXURE META

7.1.1.) Minibus taxi-type service

1) AOECALB138809 2) NP MYATAZA 5610060308088 3) 3944 NU 2, MDANTSANE, 5219 Mdantsane East London taxi Association 4) New OL 5) 1 x 13 (Seating) 6) Mdantsane East London taxi Association Enothole Building, Room 6 Mdantsane Highway, Mdantsane, 5219 Gazette Number: G201708

7.1.) Proposed List of Routes – ANNEXURE META

7.1.1.) Minibus taxi-type service

1) AOECALB138732 2) SIYABONGA FIDEL NTLAMA 7710085293089 3) 511 NU 17, MDANTSANE, MDANTSANE, 5219 Mdantsane East London taxi Association 4) New OL 5) 1 x 15 (Seating) 6) Mdantsane East London taxi Association Enothole Building, Room 6 Mdantsane Highway, Mdantsane, 5219 Gazette Number: G201708 7.1.) Proposed List of Routes – ANNEXURE META

7.1.1.) Minibus taxi-type service

# **ANNEXURE MUSTA**

- 1. East London (Origin), Cape Town CBD (City of Cape Town) (Destination) ecbrcad373(31004U4209SS10049924)From authorized East London Rank to Western Ave, left into Grenville Road, right onto the N2 via King Williams Town, Port Elizabeth, George, Riversdale and Somerset West to authorized Cape Town Rank and return.
- East London Taxi Rank (Origin), COMMERCIAL (Quigney) (Via Point 1), North East Expressway (East London) (Via Point 2), N2 (East London) (Via Point 3), Butterworth (Destination) - ecbrcad013(30012M31002F10043027)From authorized East London Rank, along Commercial Road, join Northeast Expressway, along N2 to Butterworth Taxi Rank and return
- East London (Origin), Cape Town CBD (City of Cape Town) (Destination) ecbrcad372(31004U4209SS10049923)From authorized East London Rank, along R72 via Port Alfred, then along N2 via Port Elizabeth, George, Riversdale and Somerset West to authorized Cape Town Rank and return.
- Mdantsane (East London) (Origin), Berlin (East London) (Destination) ecbrcad258(3204IW3204K500045100)From authorized Mdantsane Rank, along R102 to Berlin Rank/Border Technikon and return.
- 5. Mdantsane (East London) (Origin), King Williams Town (Destination) ecbrcad259(3204IW31009P00045101)From authorized Mdantsane Rank, along R102 and N2 to authorized Taxi Rank in King Williams Town and return.
- Mdantsane (East London) (Origin), Potsdam (East London) (Destination) ecbrcad241(3204IW320AFC00045077)From Mdantsane Rank, along R102 to Potsdam and return.
- Mdantsane (East London) (Origin), Fort Jackson (East London) (Destination) ecbrcad242(3204IW3204IS00045078)From Mdantsane Rank, along R102 and N2 to Fort Jackson and return.
- Mdantsane (East London) (Origin), Embekweni (King Williams Town) (Destination) ecbrcad245(3204IW320AFZ00045082)From Mdantsane Rank, along N2 to King Williams Town, join R63 to Embekweni and return.
- Mdantsane (East London) (Origin), Mdantsane (East London) (Destination) ecbrcad246(3204IW3204IW00045083)From authorized Mdantsane Rank, along Mdantsane Access Road to any authorized Taxi Rank/Taxi Stop in East London and return.
- Mdantsane (East London) (Origin), Ilitha Township (Buffalo City Rural) (Destination) ecbrcad256(3204IW3204K400045097)From authorized Mdantsane Rank, along R102 to Ilitha/Ndevana and return.
- 11. Mdantsane (East London) (Origin), Mdantsane (East London) (Destination) ecbrcad238(3204IW3204IW00045073)From authorized Mdantsane Rank to any point within Mdantsane and return.
- 12. Mdantsane (East London) (Origin), Mdantsane (East London) (Destination) ecbrcad239(3204IW3204IW00045075)From Mdantsane Rank to any location within 20 km, incl. Emncotsho, Noncedo, Liberty, Mount Ruth, Kewuti and Newlands.
- East London Taxi Rank (Origin), Johannesburg Taxi Rank (Destination) ecbrcad035(30012M1000Z310043057)From authorized East London Rank to Commercial Road, left onto the North East Expressway, left at the Traffic Circle, along the N6 to Bloemfontein, join R30 through Welkom to Klerksdorp, join N12 via Potchefstroom, turn right to Carletonville, then right to authorized Johannesburg Rank and return.
- 14. East London Taxi Rank (Origin), Fort Beaufort (Destination) ecbrcad020(30012M31005Q10043041)From authorized East London Rank to Western Ave, left into Grenville Road, right onto the N2 to King Williams Town, join R63 to authorized Fort Beaufort Rank and return.
- 15. East London Taxi Rank (Origin), Peddie (Destination) ecbrcad021(30012M3100GP10043042)From authorized East London Rank, along N2 to Peddie Rank and return.
- 16. East London Taxi Rank (Origin), Grahamstown (Destination) ecbrcad023(30012M31006E10043044)From authorized East London Rank to Western Ave, left into Grenville Road, right onto the N2 to authorized Grahamstown Rank and return.
- 17. East London Taxi Rank (Origin), Port Elizabeth (Destination) ecbrcad024(30012M3100NP10043046)From authorized East London Rank, along R72 via Port Alfred, then along N2 to authorized Port Elizabeth Rank and return.
- East London Taxi Rank (Origin), Port Elizabeth (Destination) ecbrcad025(30012M3100NP10043047)From authorized East London Rank to Western Ave, left into Grenville Road, right onto the N2 to authorized Port Elizabeth Rank and return.
- 19. East London Taxi Rank (Origin), Cape Town Taxi Rank(Cape Town) (Destination) ecbrcad028(30012M4000WB10043050)From authorized East London Rank to Western Ave, left into Grenville Road, right onto the N2 to King Williams Town, join R63 via Fort Beaufort and Somerset East to N9, along N9 to Aberdeen, along R61 to Beaufort West, along N1 through Laingsburg and Paarl to authorized Cape Town Rank and return.

- 20. East London Taxi Rank (Origin), Siwalala Taxi Rank (Destination) ecbrcad029(30012M30014l10043051)From authorized East London Rank to Commercial Road, left into North East Expressway, right onto the N2 to authorized Umtata Rank and return.
- 21. East London Taxi Rank (Origin), Durban Taxi Rank (Destination) ecbrcad030(30012M20018410043052)From authorized East London Rank to Commercial Road, left into North East Expressway, right onto the N2 to authorized Durban Rank and return
- 22. East London Taxi Rank (Origin), Bloemfontein (Destination) ecbrcad031(30012M71001G10043053)From authorized East London Rank to Commercial Road, left onto the North East Expressway, left at the Traffic Circle, along the N6 to authorized Bloemfontein Rank and return.
- 23. East London Taxi Rank (Origin), Bloemfontein (Destination) ecbrcad032(30012M71001G10043054)From authorized East London Rank to Western Ave, left into Grenville Road, right onto the N2 to King Williams Town, along R346 to join N6, continue via Stutterheim to authorized Bloemfontein Rank and return.
- 24. East London Taxi Rank (Origin), Welkom (Destination) ecbrcad033(30012M7100MF10043055)From authorized East London Rank to Commercial Road, left onto the North East Expressway, left at the Traffic Circle, along the N6 to Bloemfontein, join R30 through Theunissen to authorized Welkom Rank and return.
- 25. East London Taxi Rank (Origin), Idutywa (Destination) ecbrcad015(30012M31008B10043030)From authorized East London Rank, along Commercial Road, join Northeast Expressway, along N2 to Butterworth to Idutywa Rank and return.
- 26. East London Taxi Rank (Origin), Queenstown Taxi Rank (Destination) ecbrcad016(30012M30012K10043031)From authorized East London Rank to Commercial Road, left onto the North East Expressway, left at the Traffic Circle, along the N6 to authorized Queenstown Rank and return.
- 27. East London Taxi Rank (Origin), Queenstown Taxi Rank (Destination) ecbrcad017(30012M30012K10043032)From authorized East London Rank to Western Ave, left into Grenville Road, right onto the N2 to King Williams Town, along R346 to join N6, continue via Stutterheim and Cathcart, turn left into R345 to Whittlesea, along R67 to authorized Queenstown Rank and return.
- 28. East London Taxi Rank (Origin), Queenstown Taxi Rank (Destination) ecbrcad018(30012M30012K10043033)From authorized East London Rank to Western Ave, left into Grenville Road, right onto the N2 to King Williams Town, along R346 to join N6, continue via Stutterheim and Cathcart to authorized Queenstown Rank and return.
- 29. East London Taxi Rank (Origin), Port Alfred (Destination) ecbrcad019(30012M3100HC10043034) From authorized East London Rank, along R72 to authorized Port Alfred Rank and return.

1) AOECALB139748 2) NONTOBEKO NOWASE EUNICE MFANISO-NCAPAYI 5712250857088 3) 265 NU 17, MDANTSANE, 5219 MDANTSANE UNCEDO SERVICE TAXI ASSOCIATION 4) New OL 5) 1 x 6 (Seating) 6) Gazette Number: G201708 7.1.) Proposed List of Routes – ANNEXURE MUSTA 7.1.1.) Minibus taxi-type service

1) AOECALB139749 2) LOUIS VELI 7504155683083 3) NO.34 SOUTHERWOOD SQUARE, ST.GEORGES ROAD, SOUTHERNWOOD, EAST LONDON, 5201 MDANTSANE UNCEDO SERVICE TAXI ASSOCIATION 4) New OL 5) 1 x 6 (Seating) 6) Gazette Number: G201708 7.1.) Proposed List of Routes – ANNEXURE MUSTA

7.1.1.) Minibus taxi-type service

1) AOECALB139588 2) LUTHANDO NGEZANA 83042855550803) 37168 PHASE 1, SCENERY PARK, EAST LONDON, 5200 MDANTSANE UNCEDO SERVICE TÁXI ASSOCIATION 4) New OL 5) 1 x 6 (Seating) 6) MDANTSANE UNCEDO SERVICE TAXI ASSOCIATION ROOM I 4TH FLOOR, MDANTSANE, 5219 Gazette Number: G201708 7.1.) Proposed List of Routes - ANNEXURE MUSTA 7.1.1.) Minibus taxi-type service

1) AOECALB139164 2) N. FITSHANA 7008095695082 3) 37337 PHASE 1, SCENERY PARK, EAST LONDON, 5200 MDANTSANE UNCEDO SERVICE TAXI ASSOCIATION 4) New OL 5) 1 x 15 (Seating) 6) MDANTSANE UNCEDO SERVICE TAXI ASSOCIATION ROOM I 4TH FLOOR, MDANTSANE, 5219 Gazette Number: G201708 7.1.) Proposed List of Routes – ANNEXURE MUSTA 7.1.1.) Minibus taxi-type service

1) AOECALB138646 2) LUSANDA PATRICK BANZI 8705045603087 3) 405 NU10, MDANTSANE, 5219 MDANTSANE UNCEDO SERVICE TAXI ASSOCIATION 4) New OL 5) 1 x 21 (Seating) 6) Gazette Number: G201708 7.1.) Proposed List of Routes – ANNEXURE MUSTA 7.1.1.) Minibus taxi-type service

# **ANNEXURE PDTA**

- Peddie (Origin), Cape Town Taxi Rank(Cape Town) (Destination) ecbrcad302(3100GP4000WB10045185)From 1 authorized Peddie Rank, along N2 via Port Elizabeth and Somerset West to authorized Cape Town Rank and return.
- Peddie (Origin), Johannesburg Taxi Rank (Destination) ecbrcad309(3100GP1000Z310045193)From authorized Peddie 2. Rank, along N2 to King Williams Town Rank, along R346 to join N6 via Queenstown, join N1 bypassing Bloemfontein via Kroonstad to authorized Johannesburg Rank and return.

- Peddie (Origin), Johannesburg Taxi Rank (Destination) ecbrcad310(3100GP1000Z310045194)From authorized Peddie Rank, along N2 to King Williams Town, along R346, along N6 to Bloemfontein, join R30 to Klerksdorp, join N12 to Potchefstroom, turn right to Carletonville, then right to authorized Johannesburg Rank and return.
- 4. Peddie (Origin), Durban Taxi Rank (Destination) ecbrcad314(3100GP20018410045200)From authorized Peddie Rank, along N2 to King Williams Town Rank, along R63 via Komga, join N2 to authorized Durban Rank and return.
- Peddie (Origin), Cape Town Taxi Rank(Cape Town) (Destination) ecbrcad303(3100GP4000WB10045186)From authorized Peddie Rank, along N2, join R67 to Fort Beaufort, along R63 via Cookhouse and Somerset East, join N9 to Aberdeen, along R61 to Beaufort West, along N1 via Paarl to authorized Cape Town Rank and return.
- Peddie (Origin), King Williams Town (Destination) ecbrcad297(3100GP31009P10045178)From authorized Peddie Rank, along N2 to King Williams Town and return.
- 7. Peddie (Origin), Peddie (Destination) ecbrcad294(3100GP3100GP00045175)From authorized Peddie Rank to Jaman Village, Runlets, Hlosini, Mqwashu, Mankone, Horton, Rufa, Lubalele, Breadfast Vley, Qomnyena, Baltein, Gciniso, Lewiswood, Qeto, Lower, Gwalana, Mpeko, Mgebaba, Prudhoe, Sigingqini, Ngqowa, Nyeleni, Tuba, Benton, Soweto, Neer, Mahlubini, Dabane, Feni, Nompumelelo Hosp., Nobumba, Lewiswood, Woodlands, Pikoli, Ndalmbe, Ndweyana, Glenmore, Ntoloko, Moxhegweni, Ntshamanzi, Lujiko, Mission, Cisirha, Crossmana, Ngqwenerhana, NtsinekanaTuku and Wesley and return.

1) AOECALB139403 2) ML JONGWANA 4707015562081 3) P.O. BOX 279, PEDDIE, 5640 PEDDIE TAXI ASSOCIATION 4) New OL 5) 1 x 9 (Seating) 6) PEDDIE TAXI ASSOCIATION P O BOX 444, PEDDIE, 5640 Gazette Number: G201708 7.1.) Proposed List of Routes – ANNEXURE PDTA

7.1.1.) Minibus taxi-type service

## ANNEXURE PDUTA

- 1. Peddie (Origin), Cape Town Taxi Rank(Cape Town) (Destination) ecbrcad302(3100GP4000WB10045185)From authorized Peddie Rank, along N2 via Port Elizabeth and Somerset West to authorized Cape Town Rank and return.
- Peddie (Origin), Cape Town Taxi Rank(Cape Town) (Destination) ecbrcad303(3100GP4000WB10045186)From authorized Peddie Rank, along N2, join R67 to Fort Beaufort, along R63 via Cookhouse and Somerset East, join N9 to Aberdeen, along R61 to Beaufort West, along N1 via Paarl to authorized Cape Town Rank and return.
- 3. Peddie (Origin), Bloemfontein (Destination) ecbrcad304(3100GP71001G10045187)From authorized Peddie Rank, along N2 to King Williams Town Rank, along R346, along N6 to authorized Bloemfontein Rank and return.
- 4. Peddie (Origin), Bethlehem (Destination) ecbrcad305(3100GP71001B10045188)From authorized Peddie Rank, along N2 to King Williams Town, along R346 to join N6, along the N6 via Aliwal North, join N1 bypassing Bloemfontein as far as Winburg, join N5 to authorized Bethlehem Rank and return.
- 5. Peddie (Origin), Welkom (Destination) ecbrcad306(3100GP7100MF10045189)From authorized Peddie Rank, along N2 to King Williams Town Rank, along R346, along N6 to Bloemfontein, join R30 to authorized Welkom Rank and return.
- Peddie (Origin), Rustenburg (Destination) ecbrcad307(3100GP6100IN10045190)From authorized Peddie Rank, along N2 to King Williams Town, along R346, along to Bloemfontein, join R30 to Klerksdorp, join N12 to Potchefstroom to Johannesburg, along N1 to Pretoria, along N4 to authorized Rustenburg Rank and return.
- Peddie (Origin), Carletonville (Destination) ecbrcad308(3100GP11002P10045192)From authorized Peddie Rank, along N2 to King Williams Town Rank, along R346, along N6 to Bloemfontein, join R30 to Klerksdorp, along N12 via Potchefstroom to authorized Carletonville Rank and return.
- Peddie (Origin), Johannesburg Taxi Rank (Destination) ecbrcad309(3100GP1000Z310045193)From authorized Peddie Rank, along N2 to King Williams Town Rank, along R346 to join N6 via Queenstown, join N1 bypassing Bloemfontein via Kroonstad to authorized Johannesburg Rank and return.
- Peddie (Origin), Johannesburg Taxi Rank (Destination) ecbrcad310(3100GP1000Z310045194)From authorized Peddie Rank, along N2 to King Williams Town, along R346, along N6 to Bloemfontein, join R30 to Klerksdorp, join N12 to Potchefstroom, turn right to Carletonville, then right to authorized Johannesburg Rank and return.
- Peddie (Origin), Johannesburg Taxi Rank (Destination) ecbrcad311(3100GP1000Z310045196)From authorized Peddie Rank, along N2 to King Williams Town, along R346, along N6 to Bloemfontein, join R30 to Klerksdorp, join N12 to Potchefstroom to Johannesburg, along N1 to authorized Pretoria Rank and return.
- 11. Peddie (Origin), Siwalala Taxi Rank (Destination) ecbrcad313(3100GP30014I10045199)From authorized Peddie Rank, along N2 to King Williams Town Rank, along R63 via Komga, join N2 to authorized Umtata Rank and return.
- Peddie (Origin), Pietersburg (Destination) ecbrcad312(3100GP5100H410045198)From authorized Peddie Rank, along N2 to King Williams Town, along R346, along N6 to Bloemfontein, join R30 to Klerksdorp, join N12 to Potchefstroom to Johannesburg, along N1 via Pretoria and Potgietersrus to authorized Pietersburg Rank and return.
- 13. Peddie (Origin), Durban Taxi Rank (Destination) ecbrcad314(3100GP20018410045200)From authorized Peddie Rank, along N2 to King Williams Town Rank, along R63 via Komga, join N2 to authorized Durban Rank and return.

- Peddie (Origin), Pietermaritzburg Taxi Rank (Destination) ecbrcad315(3100GP20018310045201)From authorized Peddie Rank, along N2 to King Williams Town Rank, along R63 via Komga, join N2 to Durban, along N3 to authorized Pietermaritzburg Rank and return.
- Peddie (Origin), Newcastle (Destination) ecbrcad317(3100GP2100F510045203)From authorized Peddie Rank, along N2 to King Williams Town Rank, along R63 via Komga, join N2 via Mount Frere, join R56 to Pietermaritzburg, along N3 to N11, along N11 to authorized Newcastle Rank and return.
- Peddie (Origin), Fort Beaufort (Destination) ecbrcad344(3100GP31005Q10047263)From authorised Peddie rank, along N2, along R67 to authorised Fort Beaufort rank and return.
- 17. Peddie (Origin), Cradock (Destination) ecbrcad345(3100GP31003H10047265)From authorised Peddie Rank, along N2, along R67 fot Fort Beaufort, along R63 via Adelaide to N10, along N10 to authorised Cradock Rank and return
- Peddie (Origin), East London (Destination) ecbrcad346(3100GP31004U10047266)From authorised Peddie Rank, along R345, join R72 to authorised East London rank and return.
- Peddie (Origin), Pietermaritzburg Taxi Rank (Destination) ecbrcad316(3100GP20018310045202)From authorized Peddie Rank, along N2 to King Williams Town Rank, along R63 via Komga, join N2 via Mount Frere, join R56 via Richmond to authorized Pietermaritzburg Rank and return.
- Peddie (Origin), Butterworth (Destination) ecbrcad347(3100GP31002F10047267)From authorised Peddie rank, along N2 to King William's Town rank, along R63 via Komga, join N2 to authorised Butterworth rank and return.
- 21. Peddie (Origin), Peddie (Destination) ecbrcad293(3100GP3100GP00045174)From Peddie Rank to any point whithin Peddie, including Peddie Extension and return.
- 22. Peddie (Origin), Peddie (Destination) ecbrcad294(3100GP3100GP00045175)From authorized Peddie Rank to Jaman Village, Runlets, Hlosini, Mqwashu, Mankone, Horton, Rufa, Lubalele, Breadfast Vley, Qomnyena, Baltein, Gciniso, Lewiswood, Qeto, Lower, Gwalana, Mpeko, Mgebaba, Prudhoe, Sigingqini, Ngqowa, Nyeleni, Tuba, Benton, Soweto, Neer, Mahlubini, Dabane, Feni, Nompumelelo Hosp., Nobumba, Lewiswood, Woodlands, Pikoli, Ndalmbe, Ndweyana, Glenmore, Ntoloko, Moxhegweni, Ntshamanzi, Lujiko, Mission, Cisirha, Crossmana, Ngqwenerhana, NtsinekanaTuku and Wesley and return.
- Peddie (Origin), Hamburg (Destination) ecbrcad295(3100GP31007100045176)From authorized Peddie Rank, along R345 to Hamburg and return.
- 24. Peddie (Origin), Port Alfred (Destination) ecbrcad296(3100GP3100HC10045177)From authorized Peddie Rank, along N2, join R345 to R72, along R72 to authorized Port Alfred Rank and return.
- Peddie (Origin), Port Elizabeth (Destination) ecbrcad299(3100GP3100NP10045180)From authorized Peddie Rank, along N2 via Grahamstown to authorized Port Elizabeth Rank and return.
- Peddie (Origin), Queenstown Taxi Rank (Destination) ecbrcad300(3100GP30012K10045182)From authorized Peddie Rank, along N2 to King Williams Town Rank, along R346 to join N6 via Stutterheim to authorized Queenstown Rank and return.
- Peddie (Origin), Grahamstown (Destination) ecbrcad298(3100GP31006E10045179)From authorized Peddie Rank, along N2 to authorized Grahamstown Rank and return.
- 28. Peddie (Origin), George (Destination) ecbrcad301(3100GP41006410045184)From authorized Peddie Rank, along N2 via Grahamstown and Port Elizabeth to authorized George Rank and return.

1) AOECALB139625 2) NE Pinyana 5702025819083 3) P.O. Box 466, PEDDIE, 5640 Peddie Uncedo Service Taxi Association 4) New OL 5) 1 x 15 (Seating) 6) Peddie Uncedo Service Taxi Association PO Box 460, Peddie, 5640 Gazette Number: G201708 7.1.) Proposed List of Routes – ANNEXURE PDUTA 7.1.1.) Minibus taxi-type service

## **ANNEXURE SHTA**

- 1. Stutterheim (Origin), Stutterheim (Destination) ecbrcad318(3100KA3100KA30045204)From authorized Stutterheim Rank, Freshwater, Stanhope, Jersyvalle, Ezizeni, Ndlovini, Ndumangeni, Bamvana, Bongweni, Rawini, Ngqanda, Dohne, Heckel Villages, Joe Lentz Forest Products, Izidengu New Sites, Kubusie and Nothenga Villages and return.
- 2. Stutterheim (Origin), Cathcart (Destination) ecbrcad319(3100KA31002T00045206)From authorized Stutterheim Rank, along N6 to Cathcart Rank and return.
- Stutterheim (Origin), Queenstown Taxi Rank (Destination) ecbrcad320(3100KA30012K10045207)From authorized Stutterheim Rank, along N6 to authorized Queenstown Rank and return.
- 4. Stutterheim (Origin), King Williams Town (Destination) ecbrcad321(3100KA31009P10045208)From authorized Stutterheim Rank, along R346 to authorized King Williams Town Rank and return.
- 5. Stutterheim (Origin), East London Taxi Rank (Destination) ecbrcad322(3100KA30012M10045210)From authorized Stutterheim Rank, along N6, join Northeast Expressway to authorized East London Rank and return.

- Stutterheim (Origin), Grahamstown (Destination) ecbrcad323(3100KA31006E10045211)From authorized Stutterheim 6. Rank, along R346 to King Williams Town Rank, along N2 to authorized Grahamstown Rank and return.
- Stutterheim (Origin), Port Elizabeth (Destination) ecbrcad324(3100KA3100NP10045212)From authorized Stutterheim 7. Rank, along R346 to King Williams Town, along N2 to authorized Port Elizabeth Rank and return.
- 8. Stutterheim (Origin), George (Destination) - ecbrcad325(3100KA41006410045213)From authorized Stutterheim Rank, along R346 to King Williams Town, along N2 via Port Elizabeth to authorized George Rank and return.
- Stutterheim (Origin), Cape Town Taxi Rank(Cape Town) (Destination) ecbrcad326(3100KA4000WB10045215)From authorized Stutterheim Rank, along R346 to King Williams Town, along N2 via Port Elizabeth and Somerset West to 9 authorized Cape Town Rank and return.
- 10. Stutterheim (Origin), Aliwal North (Destination) ecbrcad327(3100KA31000D10045216)From authorized Stutterheim Rank, along N6 to authorized Aliwal North Rank and return.
- 11. Stutterheim (Origin), Bloemfontein (Destination) ecbrcad328(3100KA71001G10045217)From authorized Stutterheim Rank, along N6 to authorized Bloemfontein Rank and return.
- 12. Stutterheim (Origin), Welkom (Destination) ecbrcad329(3100KA7100MF10045218)From authorized Stutterheim Rank, along N6 via to Bloemfontein, join N1, along R30 to authorized Welkom Rank and return.
- 13. Stutterheim (Origin), Johannesburg Taxi Rank (Destination) ecbrcad330(3100KA1000Z310045220)From authorized Stutterheim Rank, along N6 towards Bloemfontein, join the N1 and bypass Bloemfontein, along N1 via Kroonstad and the Kroonval Toll Gate to authorized Johannesburg Rank and return.
- 14. Stutterheim (Origin), Johannesburg Taxi Rank (Destination) ECBRC1129(3100KA1000Z310207759)From Stutterheim taxi rank along N6 to Cathcart, Queenstown, Jamestown, Aliwal North, Rouxville, Smithfield, Reddensburg, via Bloemfontein drop and pickup join N1 to Kroonstad, Parys, Sasolburg drop and pickup, Klerksdorp, drop and pickup, Portchefstroom drop and pickup, Caltonville, drop and pickup, to Johannesburg Park Station, drop and pickup and return on the same route
- Stutterheim (Origin), Rustenburg Taxi Rank(Rustenburg) (Destination) ECBRC11221(3100KA6000YJ10207760)From 15. Stutterheim taxi rank join N6 to Cathcart, Queenstown, Jamestown Aliwal North, drop and pickup , Rouxville, Smithfield, Reddensburg, via Bloemfontein, Randfort, Theunissen, Welkom, Odendaalsrus, drop and pickup, Bothaville, Orkney, drop and pickup, Klerksdorp, Ventersdorp, drop and pickup, derby, join R24 to N4 to Rustenburg drop and pickup and return in the same route
- Stutterheim (Origin), Cape Town Taxi Rank(Cape Town) (Destination) ECBRC11222(3100KA4000WB10207761)From Stutterheim taxi rank join R346 to KingWilliamstown,join N2 to Peddie,Grahamstown,Port Elizabeth taxi rank,drop and pickup,Hermanus, JeffreysBay,Knysna, Plettenburg Bay drop and pickup,Mosselbay drop and pickup,Riversdale, Hieldeburg, Swellendam, Riviersonderend, Caledon drop and pickup, Strand, Somerset west, drop and pickup, to Cape Town taxi rank drop and pickup and return in the same route
- 17. Stutterheim (Origin), Durban Taxi Rank (Destination) ECBRC11223(3100KA20018410207762)From Stutterheim taxi rank join R63 to Komga join N2 to Butterworth, drop and pickup, Idutywa, Umtata, drop and pickup, Tsolo, Qumbu, drop and pickup, Mt.Frere, Mt.Ayliff,Kokstad drop and pickup,Harding, PortSherpston drop and pickup,Scottburg, drop and pickup, Amanzimtoti, drop and pickup, Port Edward, drop and pickup, to Durban taxi rank drop and pickup to Stanger, drop and pickup to Mpangeni drop and pickup to RichardsBay, drop and pickup to Hluhluwe, drop and pickup to Bhayela, drop and pickup join R66 to Lundi drop and pickup to Nongoma drop and pickup to Nongoma drop and pickup to Vryheid, drop and pickup to join R33 and join N2 to Piet Retief drop and pickup and return in the same route

1) AOECALB139674 2) NOMAKOSAZANA CALPURNIA NONGQAYI 6209290848085 3) p o Box 770, STUTTERHEIM, STUTTERHEIM, 4930 Stutterheim Taxi Association 4) LECALB87970 Transfer of OL 5) 1 x 15 (Seating) 6) Gazette Number: G201708 7.1.) Proposed List of Routes - AS PER EXISTING ROUTES OF SHTA 7.1.1.) Minibus taxi-type service

1) AOECALB139676 2) NOMAKOSAZANA CALPURNIA NONGQAYI 6209290848085 3) p o Box 770, STUTTERHEIM, 4930 Stutterheim Taxi Association 4) LECALB66676 Transfer of OL 5) 1 x 13 (Seating) 6) Gazette Number: G201708 7.1.) Proposed List of Routes - AS PER EXISTING ROUTES OF SHTA 7.1.1.) Minibus taxi-type service

1) AOECALB138811 2) XOLILE SIMON MAJOLA 74092353700833) P.O. BOX 131, STUTTERHEIM, 4930 Stutterheim Taxi Association 4) LECALB75841 Additional Authority 5) 1 x 14 (Seating) 6) Stutterheim Taxi Association P.O Box 249, Stutterheim, 4930 Gazette Number: G201708

7.1.) Proposed List of Routes - ANNEXURE SHTA

7.1.1.) Minibus taxi-type service

7.2.) Current List of Routes

7.2.1.) Minibus taxi-type service

Stutterheim (Origin), Bloemfontein (Destination) - ecbrcad328(3100KA71001G10045217)From authorized Stutterheim Rank, along N6 to authorized Bloemfontein Rank and return.

Rank, along No to authorized Bioemfontein Rank and return. Stutterheim (Origin), Welkom (Destination) - ecbrcad329(3100KA7100MF10045218)From authorized Stutterheim Rank, along N6 via to Bioemfontein, join N1, along R30 to authorized Welkom Rank and return. 7.2.1.2. Stutterheim (Origin), Johannesburg Taxi Rank (Destination) - ecbrcad330(3100KA1000Z310045220)From authorized Stutterheim Rank, along N6 towards Bioemfontein, join the N1 and bypass Bioemfontein, along N1 via Kroonstad and the Kroonval Toll Gate to authorized Johannesburg Rank and return.

7.2.1.3. Stutterheim (Origin), Cape Town Taxi Rank(Cape Town) (Destination) - ecbrcad326(3100KA4000WB10045215)From authorized Stutterheim Rank, along R346 to King Williams Town, along N2 via Port Elizabeth and Somerset West to authorized Cape Town Rank and return.

7.2.1.4. Stutterheim (Origin), Aliwal North (Destination) - ecbrcad327(3100KA31000D10045216)From authorized Stutterheim Rank, along N6 to authorized Aliwal North Rank and return.

7.2.1.5. Stutterheim (Origin), Grahamstown (Destination) - ecbrcad323(3100KA31006E10045211)From authorized Stutterheim Rank, along R346 to King Williams Town Rank, along N2 to authorized Grahamstown Rank and return.

7.2.1.6. Stutterheim (Origin), Port Elizabeth (Destination) - ecbrcad324(3100KA3100NP10045212)From authorized Stutterheim Rank, along R346 to King Williams Town, along N2 to authorized Port Elizabeth Rank and return.

7.2.1.7. Stutterheim (Origin), King Williams Town (Destination) - ecbrcad321(3100KA31009P10045208)From authorized Stutterheim Rank, along R346 to authorized King Williams Town Rank and return.

7.2.1.8. Stutterheim (Origin), East London Taxi Rank (Destination) - ecbrcad322(3100KA30012M10045210)From authorized Stutterheim Rank, along N6, join Northeast Expressway to authorized East London Rank and return.

7.2.1.9. Stutterheim (Origin), Cathcart (Destination) - ecbrcad319(3100KA31002T00045206)From authorized Stutterheim Rank, along N6 to Cathcart Rank and return.

7.2.1.1 Stutterheim (Origin), Queenstown Taxi Rank (Destination) - ecbrcad320(3100KA30012K10045207)From authorized Stutterheim Rank, along N6 to authorized Queenstown Rank and return.

7.2.1.1 Stutterheim (Origin), Stutterheim (Destination) - ecbrcad318(3100KA3100KA00045204)From authorized Stutterheim Rank, Freshwater, Stanhope, Jersyvalle, Ezizeni, Ndlovini, Ndumangeni, Bamvana, Bongweni, Rawini, Ngqanda, Dohne, Heckel Villages, Joe Lentz Forest Products, Izidengu New Sites, Kubusie and Nothenga Villages and return.

1) AOECALB138812 2) ZOLISWA MAJOLA 6801260550087 3) MAGWALI VILLAGE NO. 4, STUTTERHEIM, 4930 Stutterheim Taxi Association 4) New OL 5) 1 x 15 (Seating) 6) Gazette Number: G201708 7.1.) Proposed List of Routes – ANNEXURE SHTA

7.1.1.) Minibus taxi-type service

# **ANNEXURE VETA**

- 1. Alice (Origin), Alice (Destination) ecbrcad050(31000B31000B00044759)From Alice Rank to Tyali, Amakuze, Ntselamanzi, Ngqele, Gaga and Sheshegu and return.
- Alice (Origin), Fort Beaufort (Destination) ecbrcad051(31000B31005Q00044760)From Alice Rank, along R63 to authorized Fort Beaufort Rank and return.
- 3. Alice (Origin), Port Elizabeth (Destination) ecbrcad052(31000B3100NP10044771)From Victoria East Taxi Rank, Alice, along R63, join N10 via Cookhouse, join N2 to authorized Port Elizabeth Rank and return.
- 4. Alice (Origin), Port Elizabeth (Destination) ecbrcad053(31000B3100NP10044772)From Victoria East Taxi Rank, Alice, along R63 to Fort Beaufort Rank, along R67, join N2 via Grahamstown to authorized Port Elizabeth Rank and return.
- Alice (Origin), King Williams Town (Destination) ecbrcad054(31000B31009P10044773)From Alice Rank, along R63 to authorized King Williams Town Rank and return.
- Alice (Origin), Queenstown Taxi Rank (Destination) ecbrcad055(31000B30012K10044774)From Alice Rank, along R67 via Whittlesea, join R61 to authorized Queenstown Rank and return.
- Alice (Origin), Cape Town Taxi Rank(Cape Town) (Destination) ecbrcad056(31000B4000WB10044775)From Victoria East Taxi Rank, Alice, along R63 to Fort Beaufort, along R67, along N2 via Port Elizabeth and Somerset West to authorized Cape Town Rank and return.
- Alice (Origin), Cape Town Taxi Rank(Cape Town) (Destination) ecbrcad057(31000B4000WB10044776)From Victoria East Taxi Rank, Alice, along R63 via Somerset East, right into the R75 to Graaff Reinet, along N9 via Aberdeen and Uniondale, join N12 to George, along N2 via Somerset West to authorized Cape Town Rank and return.
- Alice (Origin), Cape Town Taxi Rank(Cape Town) (Destination) ecbrcad058(31000B4000WB10044777)From Victoria East Taxi Rank, Alice, along R63 via Somerset East, right into the R75 to Graaff Reinet, along N9 to Aberdeen, along R61 to Beaufort West, along N1 via Paarl to authorized Cape Town Rank and return.
- Alice (Origin), Johannesburg Taxi Rank (Destination) ecbrcad059(31000B1000Z310044778)From Victoria East Taxi Rank, Alice, along R67, join R61 to Queenstown, along N6, join N1 bypassing Bloemfontein via Kroonstad and Vanderbijlpark to authorized Johannesburg Rank and return.
- Alice (Origin), Johannesburg Taxi Rank (Destination) ecbrcad060(31000B1000Z310044779)From Victoria East Taxi Rank, Alice, along R67, join R61 to Queenstown, along N6 to Bloemfontein, join the R30 to Klerksdorp, along N12 via Potchefstroom to authorized Johannesburg Rank and return.
- 12. Alice (Origin), Cape Town Taxi Rank(Cape Town) (Destination) ecbrcad0560(31000B4000WB10200452)From Alice Taxi Rank join R63 via Fort Beaufort, take N10 via Adelaide, Bedford, Cookhouse, Somerset East, Aberdeen, Willowmore, Uniondale, De Rust, Oudtshoorn, or join R61 via Beafort West, or join N1 via Leew Gamka, Prince Albert, Laingsburg, Tows River, De Doorings, Worcester, Robertson, Paarl, Stellenbosch, Bellville, or via Middledrift, King William's Town, join N2 via Peddie, or via East London, Port Alfred, Alexandria, Grahamstown, Port Elizabeth, Humansdorp, Tsitsikama, Plettenberg, Swellandam, Riviersonderend, Caledon, Somerset West, Strand, Grabow, Khayelitsha, Nyanga, Phillipi, Langa to Cape Town and return either way.
- Alice (Origin), MESSINA TAXI RANK (Destination) ecbrcad0561(31000B5001CQ10200475)From Alice Taxi Rank via King William's Town towards Stutterheim, Cath Cart or join R67 via Seymour, Whittlesea, join N6 via Queenstown, Jamestown, Aliwal North, Rouxville, Smithfield, Redderburg, Kroonstad, or join R26 via Zastron, Wepener, join R707 via Dewetsdorp or join R26 via Hobhouse, Tweespruit, Senekal, Petrustein, Helbron, Vereeniging, Meyerton, Alberton, Germiston, Boksburg, Benoni, Brakpan, Springs, Kemptonpark, Tembisa, Sandton, Randburg, Krugersdorp, Randfontein,

Johannesburg or join R30 via Virginia, Welkom, Odendaalsrus, Bothaville, Theunissen, Orkney, Stilfontein, Klerksdorp,

Potchefstroom, Sasolburg, Sebokeng, Vanderbeilpark, Lichtenburg, Swartruggens, Pretoria, or join R26 via Hobhouse, Lady Brand, Ficksburg, Fouriesburg, Bethlehem, Harrismith, Vrede, Standerton, Emelo, join N17, via Bethal, Secunda, Middleburg, join N4 via Komatipoort, or join N2 towards Butterworth, Idutywa, Umtata, Qumbu, Mount Frere, Mount Ayliff, Kokstad, Harding, Port Shepstone, Umzimkulu, Umzinto, Amanzimtoti, Isipingo, Durban, Ixopo, take N3 via Pietermaritzburg, Howick, Mooi River, Escourt, Ladysmith, Newcastle, Volksrus, Standerton, Secunda, Ermelo, Bethal, Ogies, Witbank, or via Marikana, Brits, Ga-Rankuwa, Mabopane, Soshanguve, Temba, Bela-Bela, Modimolle, Mookgophong, Mokopane, Polokwane to Musina and return either way.

- 14. Alice (Origin), King Williams Town Taxi Rank (Destination) ecbrcad0562(31000B30012U10209492)Fom Alice taxi rank along R63 to Middledrift, Debe nek, Dimbaza to King Williamstown, drop and pickup and return on the same route.
- 15. Alice (Origin), Cape Town Taxi Rank(Cape Town) (Destination) ecbrcad0563(31000B4000WB10209493)From Alice taxi rank along R63 to Fort Beaufort, join R67 along N2,Port Elizabeth,Humansdorp,Tsitsikama,Plettenburg Bay,Knysna,drop and pickup,George drop and pickup, Mosselbay drop and pickup,Riversdale drop and pickup,Riversonder, Caledon, Somerset West, Strand drop and pickup, Grabouw drop and pickup, Khayelitsha, drop and pickup, Nyanga drop and pickup, Phillip drop and pickup, Gugulethu drop and pickup, Fishoek drop and pickup, Langa drop and pickup to Cape Town and return on the same route
- 16. Alice (Origin), Port Elizabeth (Destination) ecbracad0564(31000B3100NP10209494)From Alice taxi rank along R67 join R61 to Queenstown along N6 join N1 OR from Alice taxi rank along R63 to Adelaide, Bedfrot, Alicedale,then join N10 via Cookhouse, join N2 to Port Elizabeth taxi rank and return on the route.
- 17. Alice (Origin), Johannesburg Taxi Rank (Destination) ecbrcad0565(31000B1000Z310209495)From Victoria East taxi rank along R67 join R61 to Queenstown, Proceed to N6 to Jamestown, Aliwal, Reedersberg, Rouxville, to Bloemfontein taxi rank drop and pickup, then proceed to Klerksdorp, along N12 via Potcherstroom to authorised Johannesburg taxi rank drop and pickup and return on the same route.

1) AOECALB139823 2) A P Mbilini 6008215839082 3) P.O. Box 220, ALICE, 5700 Victoria East Taxi Association

4) LECOLBEC6110 Additional Authority 5) 1 x 15 (Seating) 6) Gazette Number: G201708

7.1.) Proposed List of Routes – ANNEXURE VETA

7.1.1.) Minibus taxi-type service

7.2.) Current List of Routes

7.2.1.) Minibus taxi-type service

Alice (Origin), Alice (Destination) - ecbrcad050(31000B31000B00044759)From Alice Rank to Tyali, Amakuze,

Ntselamanzi, Ngqele, Gaga and Sheshegu and return.

Alice (Origin), Fort Beaufort (Destination) - ecbrcad051(31000B31005Q00044760)From Alice Rank, along R63 to authorized Fort Beaufort Rank and return.

7.2.1.2. Alice (Origin), Port Elizabeth (Destination) - ecbrcad052(31000B3100NP10044771)From Victoria East Taxi Rank, Alice, along R63, join N10 via Cookhouse, join N2 to authorized Port Elizabeth Rank and return.

7.2.1.3. Alice (Origin), Queenstown Taxi Rank (Destination) - ecbrcad055(31000B30012K10044774)From Alice Rank, along R67 via Whittlesea, join R61 to authorized Queenstown Rank and return.

7.2.1.4. Alice (Órigin), Port Elizabeth (Destination) - ecbrcad053(31000B3100NP10044772)From Victoria East Taxi Rank, Alice, along R63 to Fort Beaufort Rank, along R67, join N2 via Grahamstown to authorized Port Elizabeth Rank and return.

7.2.1.5. Alice (Origin), King Williams Town (Destination) - ecbrcad054(31000B31009P10044773)From Alice Rank, along R63 to authorized King Williams Town Rank and return.

7.2.1.6. Alice (Origin), Johannesburg Taxi Rank (Destination) - ecbrcad060(31000B1000Z310044779)From Victoria East Taxi Rank, Alice, along R67, join R61 to Queenstown, along N6 to Bloemfontein, join the R30 to Klerksdorp, along N12 via Potchefstroom to authorized Johannesburg Rank and return.

7.2.1.7. Alice (Origin), Cape Town Taxi Rank(Cape Town) (Destination) - ecbrcad058(31000B4000WB10044777)From Victoria East Taxi Rank, Alice, along R63 via Somerset East, right into the R75 to Graaff Reinet, along N9 to Aberdeen, along R61 to Beaufort West, along N1 via Paarl to authorized Cape Town Rank and return.

7.2.1.8. Alice (Origin), Johannesburg Taxi Rank (Destination) - ecbrcad059(31000B1000Z310044778)From Victoria East Taxi Rank, Alice, along R67, join R61 to Queenstown, along N6, join N1 bypassing Bloemfontein via Kroonstad and Vanderbijlpark to authorized Johannesburg Rank and return.

7.2.1.9. Álice (Origin), Cape Town Taxi Rank(Cape Town) (Destination) - ecbrcad057(31000B4000WB10044776)From Victoria East Taxi Rank, Alice, along R63 via Somerset East, right into the R75 to Graaff Reinet, along N9 via Aberdeen and Uniondale, join N12 to George, along N2 via Somerset West to authorized Cape Town Rank and return.

7.2.1.1 Alice (Origin), Cape Town Taxi Rank(Cape Town) (Destination) - ecbrcad056(31000B4000WB10044775)From Victoria East Taxi Rank, Alice, along R63 to Fort Beaufort, along R67, along N2 via Port Elizabeth and Somerset West to authorized Cape Town Rank and return.

1) AOECALB139824 2) A P Mbilini 6008215839082 3) P.O. Box 220, ALICE, 5700 Victoria East Taxi Association 4) LECALB87898 Additional Authority 5) 1 x 13 (Seating) 6) Gazette Number: G201708

7.1.) Proposed List of Routes - ANNEXURE VETA

7.1.1.) Minibus taxi-type service

7.2.) Current List of Routes 7.2.1.) Minibus taxi-type service

Alice (Origin), Cape Town Taxi Rank(Cape Town) (Destination) - ecbrcad0563(31000B4000WB10209493)From Alice taxi rank along R63 to Fort Beaufort, join R67 along N2, Port Elizabeth, Humansdorp, Tsitsikama, Plettenburg Bay, Knysna, drop and pickup, George drop and pickup, Mosselbay drop and pickup, Riversdale drop and pickup, Riversonder,

Caledon, Somerset West, Strand drop and pickup, Grabouw drop and pickup, Khayelitsha, drop and pickup, Nyanga drop and pickup, Phillip drop and pickup, Gugulethu drop and pickup, Fishoek drop and pickup, Langa drop and pickup to Cape Town and return on the same route

Alice (Origin), Port Elizabeth (Destination) - ecbracad0564(31000B3100NP10209494)From Alice taxi rank along R67 join R61 to Queenstown along N6 join N1 OR from Alice taxi rank along R63 to Adelaide, Bedfrot, Alicedale, then join N10 via Cookhouse, join N2 to Port Elizabeth taxi rank and return on the route.

7.2.1.2. Alice (Origin), King Williams Town Taxi Rank (Destination) - ecbrcad0562(31000B30012U10209492)Fom Alice taxi rank along R63 to Middledrift, Debe nek, Dimbaza to King Williamstown, drop and pickup and return on the same route.

7.2.1.3. Alice (Origin), Cape Town Taxi Rank(Cape Town) (Destination) - ecbrcad0560(31000B4000WB10200452)From Alice Taxi Rank join R63 via Fort Beaufort, take N10 via Adelaide, Bedford, Cookhouse, Somerset East, Aberdeen, Willowmore, Uniondale, De Rust, Oudtshoorn, or join R61 via Beafort West, or join N1 via Leew Gamka. Prince Albert. Laingsburg, Tows River, De Doorings, Worcester, Robertson, Paarl, Stellenbosch, Bellville, or via Middledrift, King William's Town, join N2 via Peddie, or via East London, Port Alfred, Alexandria, Grahamstown, Port Elizabeth,

William's Town, join N2 via Peddie, or via East London, Port Alred, Alexandria, Granamstown, Port Elizabeth, Humansdorp, Tsitsikama, Plettenberg, Swellandam, Riviersonderend, Caledon, Somerset West, Strand, Grabow, Khayelitsha, Nyanga, Phillipi, Langa to Cape Town and return either way. 7.2.1.4. Alice (Origin), Cape Town Taxi Rank(Cape Town) (Destination) - ecbrcad057(31000B4000WB10044776)From Victoria East Taxi Rank, Alice, along R63 via Somerset East, right into the R75 to Graaff Reinet, along N9 via Aberdeen and Uniondale, join N12 to George, along N2 via Somerset West to authorized Cape Town Rank and return. 7.2.1.5. Alice (Origin), Cape Town Taxi Rank(Cape Town) (Destination) - ecbrcad056(31000B4000WB10044775)From Victoria East Taxi Rank, Alice, Dest East Return et al. 2000 (Destination) - ecbrcad056(31000B4000WB10044775)From Victoria

East Taxi Rank, Alice, along R63 to Fort Beaufort, along R67, along N2 via Port Elizabeth and Somerset West to authorized Cape Town Rank and return.

7.2.1.6. Alice (Origin), Cape Town Taxi Rank(Cape Town) (Destination) - ecbrcad058(31000B4000WB10044777)From Victoria East Taxi Rank, Alice, along R63 via Somerset East, right into the R75 to Graaff Reinet, along N9 to Aberdeen, along R61 to Beaufort West, along N1 via Paarl to authorized Cape Town Rank and return.

7.2.1.7. Alice (Origin), Queenstown Taxi Rank (Destination) - ecbrcad055(31000B30012K10044774)From Alice Rank, along R67 via Whittlesea, join R61 to authorized Queenstown Rank and return. 7.2.1.8. Alice (Origin), King Williams Town (Destination) - ecbrcad054(31000B31009P10044773)From Alice Rank, along R63 to

authorized King Williams Town Rank and return. 7.2.1.9. Alice (Origin), Port Elizabeth (Destination) - ecbrcad053(31000B3100NP10044772)From Victoria East Taxi Rank, Alice,

along R63 to Fort Beaufort Rank, along R67, join N2 via Grahamstown to authorized Port Elizabeth Rank and return. 7.2.1.1 Alice (Origin), Port Elizabeth (Destination) - ecbrcad052(31000B3100NP10044771)From Victoria East Taxi Rank, Alice,

along R63, join N10 via Cookhouse, join N2 to authorized Port Elizabeth Rank and return.

7.2.1.1 Alice (Origin), Fort Beaufort (Destination) - ecbrcad051(31000B31005Q00044760) From Alice Rank, along R63 to authorized Fort Beaufort Rank and return.

7.2.1.1 Alice (Origin), Alice (Destination) - ecbrcad050(31000B31000B00044759)From Alice Rank to Tyali, Amakuze, Ntselamanzi, Ngqele, Gaga and Sheshegu and return.

1) AOECALB139579 2) S S Sihluku 6310265256088 3) P.O. Box 1305, ALICE, 5700 Victoria East Taxi Association 4) New OL 5) 1 x 15 (Seating) 6) Gazette Number: G201708

7.1.) Proposed List of Routes – ANNEXURE VETA

7.1.1.) Minibus taxi-type service

AOECALB139580 2) S S Sihluku 6310265256088 3) P.O. Box 1305, ALICE, 5700 Victoria East Taxi Association 4) LECOLBEC6754 Additional Authority 5) 1 x 13 (Seating) 6) Gazette Number: G201708

7.1.) Proposed List of Routes - ANNEXURE VETA

7.1.1.) Minibus taxi-type service

7.2.) Current List of Routes

7.2.1.) Minibus taxi-type service

Alice (Origin), Johannesburg Taxi Rank (Destination) - ecbrcad059(31000B1000Z310044778)From Victoria East Taxi Rank, Alice, along R67, join R61 to Queenstown, along N6, join N1 bypassing Bloemfontein via Kroonstad and Vanderbijlpark to authorized Johannesburg Rank and return.

Alice (Origin), Johannesburg Taxi Rank (Destination) - ecbrcad060(31000B1000Z310044779)From Victoria East Taxi Rank, Alice, along R67, join R61 to Queenstown, along N6 to Bloemfontein, join the R30 to Klerksdorp, along N12 via Potchefstroom to authorized Johannesburg Rank and return.

7.2.1.2. Alice (Origin), Cape Town Taxi Rank(Cape Town) (Destination) - ecbrcad057(31000B4000WB10044776)From Victoria East Taxi Rank, Alice, along R63 via Somerset East, right into the R75 to Graaff Reinet, along N9 via Aberdeen and Uniondale, join N12 to George, along N2 via Somerset West to authorized Cape Town Rank and return.

7.2.1.3. Alice (Origin), Cape Town Taxi Rank(Cape Town) (Destination) - ecbrcad058(31000B4000WB10044777)From Victoria East Taxi Rank, Alice, along R63 via Somerset East, right into the R75 to Graaff Reinet, along N9 to Aberdeen, along R61 to Beaufort West, along N1 via Paarl to authorized Cape Town Rank and return.

7.2.1.4. Alice (Origin), Alice (Destination) - ecbrcad050(31000B31000B00044759)From Alice Rank to Tyali, Amakuze, Ntselamanzi, Ngqele, Gaga and Sheshegu and return.

7.2.1.5. Alice (Origin), Fort Beaufort (Destination) - ecbrcad051(31000B31005Q00044760)From Alice Rank, along R63 to authorized Fort Beaufort Rank and return.

7.2.1.6. Alice (Origin), Port Elizabeth (Destination) - ecbrcad052(31000B3100NP10044771)From Victoria East Taxi Rank, Alice, along R63, join N10 via Cookhouse, join N2 to authorized Port Elizabeth Rank and return.

7.2.1.7. Alice (Origin), King Williams Town (Destination) - ecbrcad054(31000B31009P10044773)From Alice Rank, along R63 to authorized King Williams Town Rank and return.

7.2.1.8. Alice (Origin), Port Elizabeth (Destination) - ecbrcad053(31000B3100NP10044772)From Victoria East Taxi Rank, Alice, along R63 to Fort Beaufort Rank, along R67, join N2 via Grahamstown to authorized Port Elizabeth Rank and return 7.2.1.9. Alice (Origin), Queenstown Taxi Rank (Destination) - ecbrcad055(31000B30012K10044774)From Alice Rank, along R67

via Whittlesea, join R61 to authorized Queenstown Rank and return.

7.2.1.1 Alice (Origin), Cape Town Taxi Rank(Cape Town) (Destination) - ecbrcad056(31000B4000WB10044775)From Victoria East Taxi Rank, Alice, along R63 to Fort Beaufort, along R67, along N2 via Port Elizabeth and Somerset West to authorized Cape Town Rank and return.

1) AOECALB139583 2) S S Sihluku 6310265256088 3) P.O. Box 1305, ALICE, 5700 Victoria East Taxi Association 4) LECALB66683 Additional Authority 5) 1 x 13 (Seating) 6) Gazette Number: G201708 7.1.) Proposed List of Routes – ANNEXURE VETA

7.1.1.) Minibus taxi-type service

7.2.) Current List of Routes

7.2.1.) Minibus taxi-type service

Alice (Origin), Johannesburg Taxi Rank (Destination) - ecbrcad059(31000B1000Z310044778)From Victoria East Taxi Rank, Alice, along R67, join R61 to Queenstown, along N6, join N1 bypassing Bloemfontein via Kroonstad and Vanderbijlpark to authorized Johannesburg Rank and return.

Alice (Origin), Johannesburg Taxi Rank (Destination) - ecbrcad060(31000B1000Z310044779)From Victoria East Taxi Rank, Alice, along R67, join R61 to Queenstown, along N6 to Bloemfontein, join the R30 to Klerksdorp, along N12 via Potchefstroom to authorized Johannesburg Rank and return.

7.2.1.2. Alice (Origin), Cape Town Taxi Rank(Cape Town) (Destination) - ecbrcad057(31000B4000WB10044776)From Victoria East Taxi Rank, Alice, along R63 via Somerset East, right into the R75 to Graaff Reinet, along N9 via Aberdeen and

Uniondale, join N12 to George, along N2 via Somerset West to authorized Cape Town Rank and return.

7.2.1.3. Alice (Origin), Cape Town Taxi Rank(Cape Town) (Destination) - ecbrcad058(31000B4000WB10044777)From Victoria East Taxi Rank, Alice, along R63 via Somerset East, right into the R75 to Graaff Reinet, along N9 to Aberdeen, along R61 to Beaufort West, along N1 via Paarl to authorized Cape Town Rank and return.

7.2.1.4. Alice (Origin), Alice (Destination) - ecbrcad050(31000B31000B00044759)From Alice Rank to Tyali, Amakuze, Ntselamanzi, Nggele, Gaga and Sheshegu and return.

7.2.1.5. Alice (Origin), Fort Beaufort (Destination) - ecbrcad051(31000B31005Q00044760)From Alice Rank, along R63 to authorized Fort Beaufort Rank and return.

7.2.1.6. Alice (Origin), Port Elizabeth (Destination) - ecbrcad052(31000B3100NP10044771)From Victoria East Taxi Rank, Alice, along R63, join N10 via Cookhouse, join N2 to authorized Port Elizabeth Rank and return.

7.2.1.7. Alice (Origin), King Williams Town (Destination) - ecbrcad054(31000B31009P10044773)From Alice Rank, along R63 to authorized King Williams Town Rank and return.

7.2.1.8. Alice (Origin), Port Elizabeth (Destination) - ecbrcad053(31000B3100NP10044772)From Victoria East Taxi Rank, Alice, along R63 to Fort Beaufort Rank, along R67, join N2 via Grahamstown to authorized Port Elizabeth Rank and return

7.2.1.9. Alice (Origin), Queenstown Taxi Rank (Destination) - ecbrcad055(31000B30012K10044774)From Alice Rank, along R67 via Whittlesea, join R61 to authorized Queenstown Rank and return.

7.2.1.1 Alice (Origin), Cape Town Taxi Rank(Cape Town) (Destination) - ecbrcad056(31000B4000WB10044775)From Victoria East Taxi Rank, Alice, along R63 to Fort Beaufort, along R67, along N2 via Port Elizabeth and Somerset West to authorized Cape Town Rank and return.

1) AOECALB139584 2) S S Sihluku 6310265256088 3) P.O. Box 1305, ALICE, 5700 Victoria East Taxi Association 4) LECALB66682 Additional Authority 5) 1 x 13 (Seating) 6) Gazette Number: G201708 7.1.) Proposed List of Routes – ANNEXURE VETA

7.1.1.) Minibus taxi-type service

7.2.) Current List of Routes

7.2.1.) Minibus taxi-type service

Alice (Origin), Johannesburg Taxi Rank (Destination) - ecbrcad060(31000B1000Z310044779)From Victoria East Taxi Rank, Alice, along R67, join R61 to Queenstown, along N6 to Bloemfontein, join the R30 to Klerksdorp, along N12 via Potchefstroom to authorized Johannesburg Rank and return.

Alice (Origin), Cape Town Taxi Rank(Cape Town) (Destination) - ecbrcad056(31000B4000WB10044775)From Victoria East Taxi Rank, Alice, along R63 to Fort Beaufort, along R67, along N2 via Port Elizabeth and Somerset West to authorized Cape Town Rank and return.

7.2.1.2. Alice (Origin), Cape Town Taxi Rank(Cape Town) (Destination) - ecbrcad057(31000B4000WB10044776)From Victoria East Taxi Rank, Alice, along R63 via Somerset East, right into the R75 to Graaff Reinet, along N9 via Aberdeen and Uniondale, join N12 to George, along N2 via Somerset West to authorized Cape Town Rank and return.

7.2.1.3. Alice (Origin), Johannesburg Taxi Rank (Destination) - ecbrcad059(31000B1000Z310044778)From Victoria East Taxi Rank, Alice, along R67, join R61 to Queenstown, along N6, join N1 bypassing Bloemfontein via Kroonstad and Vanderbijlpark to authorized Johannesburg Rank and return.

7.2.1.4. Alice (Origin), Cape Town Taxi Rank(Cape Town) (Destination) - ecbrcad058(31000B4000WB10044777)From Victoria East Taxi Rank, Alice, along R63 via Somerset East, right into the R75 to Graaff Reinet, along N9 to Aberdeen, along R61 to Beaufort West, along N1 via Paarl to authorized Cape Town Rank and return.

7.2.1.5. Alice (Origin), Fort Beaufort (Destination) - ecbrcad051(31000B31005Q00044760)From Alice Rank, along R63 to authorized Fort Beaufort Rank and return.

7.2.1.6. Alice (Origin), Alice (Destination) - ecbrcad050(31000B31000B00044759)From Alice Rank to Tyali, Amakuze, Ntselamanzi, Ngqele, Gaga and Sheshegu and return.

7.2.1.7. Alice (Origin), Port Elizabeth (Destination) - ecbrcad052(31000B3100NP10044771)From Victoria East Taxi Rank, Alice, along R63, join N10 via Cookhouse, join N2 to authorized Port Elizabeth Rank and return

7.2.1.8. Alice (Origin), King Williams Town (Destination) - ecbrcad054(31000B31009P10044773)From Alice Rank, along R63 to authorized King Williams Town Rank and return.

7.2.1.9. Alice (Origin), Port Elizabeth (Destination) - ecbrcad053(31000B3100NP10044772)From Victoria East Taxi Rank, Alice, along R63 to Fort Beaufort Rank, along R67, join N2 via Grahamstown to authorized Port Elizabeth Rank and return.

7.2.1.1 Alice (Origin), Queenstown Taxi Rank (Destination) - ecbrcad055(31000B30012K10044774)From Alice Rank, along R67 via Whittlesea, join R61 to authorized Queenstown Rank and return.

1) AOECALB139291 2) Siyabonga Jara 7509165677082 3) P. O. Box 467, Alice, Alice, 5700 Victoria East Taxi Association 4) LECOLBEC9468 Additional Authority 5) 1 x 13 (Seating) 6) Victoria East Taxi Association P O BOX 1111, ALICE, 5700 Gazette Number: G201708

7.1.) Proposed List of Routes - ANNEXURE VETA

7.1.1.) Minibus taxi-type service

7.2.) Current List of Routes

7.2.1.) Minibus taxi-type service

7.2.1.1. Alice (Origin), King Williams Town (Destination) - ecbrcad054(31000B31009P10044773)From Alice Rank, along R63 to authorized King Williams Town Rank and return.

Alice (Origin), Queenstown Taxi Rank (Destination) - ecbrcad055(31000B30012K10044774)From Alice Rank, along R67 via Whittlesea, join R61 to authorized Queenstown Rank and return.

7.2.1.2. Alice (Origin), Port Elizabeth (Destination) - ecbrcad053(31000B3100NP10044772)From Victoria East Taxi Rank, Alice, along R63 to Fort Beaufort Rank, along R67, join N2 via Grahamstown to authorized Port Élizabeth Rank and return.

7.2.1.3. Alice (Origin), Port Elizabeth (Destination) - ecbrcad052(31000B3100NP10044771)From Victoria East Taxi Rank, Alice, along R63, join N10 via Cookhouse, join N2 to authorized Port Elizabeth Rank and return.

7.2.1.4. Alice (Origin), Alice (Destination) - ecbrcad050(31000B31000B00044759)From Alice Rank to Tyali, Amakuze, Ntselamanzi, Ngqele, Gaga and Sheshegu and return.

7.2.1.5. Alice (Origin), Fort Beaufort (Destination) - ecbrcad051(31000B31005Q00044760)From Alice Rank, along R63 to authorized Fort Beaufort Rank and return.

7.2.1.6. Alice (Origin), Cape Town Taxi Rank(Cape Town) (Destination) - ecbrcad058(31000B4000WB10044777)From Victoria East Taxi Rank, Alice, along R63 via Somerset East, right into the R75 to Graaff Reinet, along N9 to Aberdeen, along R61 to Beaufort West, along N1 via Paarl to authorized Cape Town Rank and return.

7.2.1.7. Alice (Origin), Johannesburg Taxi Rank (Destination) - ecbrcad059(31000B1000Z310044778)From Victoria East Taxi Rank, Alice, along R67, join R61 to Queenstown, along N6, join N1 bypassing Bloemfontein via Kroonstad and Vanderbijlpark to authorized Johannesburg Rank and return.

7.2.1.8. Alice (Origin), Cape Town Taxi Rank(Cape Town) (Destination) - ecbrcad056(31000B4000WB10044775)From Victoria East Taxi Rank, Alice, along R63 to Fort Beaufort, along R67, along N2 via Port Elizabeth and Somerset West to authorized Cape Town Rank and return.

7.2.1.9. Alice (Origin), Cape Town Taxi Rank(Cape Town) (Destination) - ecbrcad057(31000B4000WB10044776)From Victoria East Taxi Rank, Alice, along R63 via Somerset East, right into the R75 to Graaff Reinet, along N9 via Aberdeen and Uniondale, join N12 to George, along N2 via Somerset West to authorized Cape Town Rank and return.

7.2.1.1 Alice (Origin), Johannesburg Taxi Rank (Destination) - ecbrcad060(31000B1000Z310044779)From Victoria East Taxi Rank, Alice, along R67, join R61 to Queenstown, along N6 to Bloemfontein, join the R30 to Klerksdorp, along N12 via

Potchefstroom to authorized Johannesburg Rank and return.

1) AOECALB138694 2) Lamla Xhinti 8002065449082 3) P.O. Box 72, Alice, 5700 Victoria East Taxi Association 4) New OL 5) 1 x 15 (Seating) 6) Gazette Number: G201708

7.1.) Proposed List of Routes - ANNEXURE VETA

7.1.1.) Minibus taxi-type service

1) AOECALB138695 2) Lamla Xhinti 8002065449082 3) P.O. Box 72, Alice, 5700 Victoria East Taxi Association 4) New OL 5) 1 x 15 (Seating) 6) Gazette Number: G201708

7.1.) Proposed List of Routes – ANNEXURE VETA

7.1.1.) Minibus taxi-type service

1) AOECALB138577 2) W T KOPI 4303115150082 3) 209 Msobomvu Location, ALICE, 5700 Victoria East Taxi Association

4) New OL 5) 1 x 13 (Seating) 6) Gazette Number: G201708

7.1.) Proposed List of Routes - ANNEXURE VETA

7.1.1.) Minibus taxi-type service

## **ANNEXURE WVUTA**

- Willowvale (Origin), Johannesburg Taxi Rank (Destination) ecbrcad341(3100MS1000Z310045232)From Willowvale Rank, along R408 to Idutywa, along N2 via Butterworth, along R409 via Nqamakwe, along R61 to Engcobo, along road via Cala Pass to Elliot, along R58 via Barkly East and Lady Grey, along R392 via Sterkspruit, along R726 via Zastron, along R26 via Wepener, Hobhouse, Lady Brand to Clocolan, along R708 to Marquard, along R707 to Senekal, along R720 via Steynsrus, along R34 to Heilbron, along R57 to authorized Johannesburg Rank and return.
- Idutywa (Origin), Pretorius & Van Der Waldt (Pretorius & Van Der Waldt) (Destination) ecbrcad342(31008B1000L810045233)From Willowvale Rank, along R408 to Idutywa, along N2 via Butterworth, right along R409 via Nqamakwe, along R61, along N6 via Queenstown, bypass Bloemfontein along N1 to Kroonstad, along R76 via Orkney to Klerksdorp, along N12 via Potchefstroom to Johannesburg, along N1 to authorized Pretoria Rank and return.
- Willowvale (Origin), Durban Taxi Rank (Destination) ecbrcad343(3100MS20018410045236)From Willowvale Rank, along R408 to Idutywa, along N2 via Mount Frere, along R56 via Richmond to Pietermaritzburg, along N3 to authorized Durban Rank and return.
- 4. Willowvale (Origin), Willowvale (Destination) ecbrcad331(3100MS3100MS00045221)From Willowvale Rank to any point within Willowvale and return.
- 5. Willowvale (Origin), Willowvale (Destination) ecbrcad332(3100MS3100MS00045222)From Willowvale Rank to Locations within the Mbashe/Mnquma Municipal area and return.
- Willowvale (Origin), Butterworth (Destination) ecbrcad333(3100MS31002F10045223)From Willowvale Rank, along R408 to Idutywa, along N2 to Butterworth Rank and return.
- Willowvale (Origin), Butterworth (Destination) ecbrcad334(3100MS31002F10045224)From Willowvale Rank, along unmarked roads via Weza, Ngadu, Quaninge, Cofutweni, Qora, Magalakengge and Bika to Butterowrth Rank and return.
- Willowvale (Origin), Port Elizabeth (Destination) ecbrcad337(3100MS3100NP10045227)From Willowvale Rank, along R408 to Idutywa, along N2 to Komga, join R63 via King Williams Town, along N2 to authorized Port Elizabeth Rank and return.
- Willowvale (Origin), Cape Town Taxi Rank(Cape Town) (Destination) ecbrcad338(3100MS4000WB10045228)From Willowvale Rank, along R408 to Idutywa, along N2 to Komga, along R63 to King Williams Town, along N2 via Port Elizabeth and Somerset West to authorized Cape Town Rank and return.
- 10. Willowvale (Origin), King Williams Town (Destination) ecbrcad336(3100MS31009P10045226)From Willowvale Rank, along R408 to Idutywa, along N2 to Komga, along R63 via Kei Road to authorized King Williams Town Rank and return.
- 11. Willowvale (Origin), Idutywa (Destination) ecbrcad335(3100MS31008B00045225)From Willowvale Rank, along R408 via Townships to Idutywa Rank and return.
- 12. Willowvale (Origin), Cape Town Taxi Rank(Cape Town) (Destination) ecbrcad339(3100MS4000WB10045229)From Willowvale Rank, along R408 to Idutywa, along N2 via Butterworth, right along R409 via Nqamakwe, along R61, along N6 to Queenstown, along R61 via Cradock, along N9 to Aberdeen, along R61 to Beaufort West, along N1 via Paarl to authorized Cape Town Rank and return.

13. Willowvale (Origin), Saldanha Taxi Rank(Saldanha Road) (Destination) - ecbrcad340(3100MS40014G10045231)From Willowvale Rank, along R408 to Idutywa, along N2 to Komga, along R63 to King Williams Town, along N2 via Port Elizabeth and Somerset West to Cape Town, along N7 to Malmesbury, along R45 to Vredenburg, along R27 to authorized Saldanha Bay Rank and return.

1) AOECALB139742 2) BANDILE BEBEZA 9204035998086 3) P.O. BOX 32, WILLOVALE, 5040 WILLOWVALE UNCEDO SERVICE TAXI ASSOCIATION 4) New OL 5) 1 x 15 (Seating) 6) Gazette Number: G201708 7.1.) Proposed List of Routes – ANNEXURE WVUTA 7.1.1.) Minibus taxi-type service

1) AOECALB139586 2) HLEZA NOMNKEBE 7101105986086 3) P.O. BOX 81, WILLOWVALE, 5040 WILLOWVALE UNCEDO SERVICE TAXI ASSOCIATION 4) New OL 5) 1 x 6 (Seating) 6) WILLOWVALE UNCEDO SERVICE TAXI ASSOCIATION PO BOX 19, WILLOWVALE, WILLOWVALE, 5040 Gazette Number: G201708 7.1.) Proposed List of Routes – ANNEXURE WVUTA

7.1.1.) Minibus taxi-type service

1) AOECALB138859 2) MONGEZI WILMOT TSHETU 7606255754084 3) P.O. BOX 72, WILLOWVALE, 5040 WILLOWVALE UNCEDO SERVICE TAXI ASSOCIATION 4) New OL 5) 1 x 15 (Seating) 6) Gazette Number: G201708 7.1.) Proposed List of Routes – ANNEXURE WVUTA 7.1.1) Minibut branching

7.1.1.) Minibus taxi-type service

1) AOECALB138703 2) X MARASI 5909015780080 3) PO Box 324, WILLOWVALLE, 5040 WILLOWVALE UNCEDO SERVICE TAXI ASSOCIATION 4) New OL 5) 1 x 15 (Seating) 6) Gazette Number: G201708 7.1.) Proposed List of Routes – ANNEXURE WVUTA

7.1.1.) Minibus taxi-type service

# **ANNEXURE XDTA**

- Middeldrift (Middeldrift) (Origin), Port Elizabeth (Destination) ecbrcad276(3204EF3100NP10045121)From Middeldrift Rank, along R63 to Fort Beaufort Rank, along R67, along N2 via Grahamstown to authorized Port Elizabeth Rank and return.
- Middeldrift (Middeldrift) (Origin), Queenstown Taxi Rank (Destination) ecbrcad273(3204EF30012K10045118)From Middeldrift Rank, along R63 to Fort Beaufort, along R67 via Whittlesea, along R61 to authorized Queenstown Rank and return.
- Middeldrift (Middeldrift) (Origin), Queenstown Taxi Rank (Destination) ecbrcad274(3204EF30012K10045119)From Middeldrift Rank, along R63 to King Williams Town, along R346 to Stutterheim, along N6 to authorized Queenstown Rank and return.
- 4. Middeldrift (Middeldrift) (Origin), Middeldrift (Middeldrift) (Destination) ecbrcad270(3204EF3204EF00045114)From Middeldrift Rank, along R63 and unmarked gravel roads to Cildara, Burnshill, Amatola Basin, Ngcabasa, Debe Marele, Gqadushe, Cwaru, Ngcwazi, Dikidikana and Saki Villages and return.
- Middeldrift (Middeldrift) (Origin), Alice (Destination) ecbrcad271(3204EF31000B00045115)From Middeldrift Rank, along R63 to Alice Rank and return.
- Middeldrift (Middeldrift) (Origin), King Williams Town (Destination) ecbrcad272(3204EF31009P10045116)From Middeldrift Rank, along R63 to authorized King Williams Town Rank and return.
- 7. Middeldrift (Middeldrift) (Origin), Durban Taxi Rank (Destination) ecbrcad281(3204EF20018410045129)From Middeldrift Rank, along R63 via King Williams Town and Kei Road to Komga, along N2 to authorized Durban Rank and return.
- 8. Middeldrift (Middeldrift) (Origin), Port Elizabeth (Destination) ecbrcad275(3204EF3100NP10045120)From Middeldrift Rank, along R63, along N10 via Cookhouse, along N2 to authorized Port Elizabeth Rank and return.
- Middeldrift (Middeldrift) (Origin), Cape Town Taxi Rank(Cape Town) (Destination) ecbrcad277(3204EF4000WB10045122)From Middeldrift Rank, along R63 to Fort Beaufort, along R67, along N2 via Grahamstown and Somerset West to authorized Cape Town Rank and return.
- Middeldrift (Middeldrift) (Origin), Cape Town Taxi Rank(Cape Town) (Destination) ecbrcad278(3204EF4000WB10045124)From Middeldrift Rank, along R63, along N10 via Cookhouse, along N2 via Port Elizabeth and Somerset West to authorized Cape Town Rank and return.
- Middeldrift (Middeldrift) (Origin), Johannesburg Taxi Rank (Destination) ecbrcad279(3204EF1000Z310045125)From Middeldrift Rank, R63 to Alice, along R67, along R61 to Queenstown, along N6 via Aliwal North, along N1 bypassing Bloemfontein via Kroonstad and Vanderbijlpark to authorized Johannesburg Rank and return.
- Middeldrift (Middeldrift) (Origin), Siwalala Taxi Rank (Destination) ecbrcad280(3204EF30014I10045128)From Middeldrift Rank, along R63 via King Williams Town to Komga, along N2 to authorized Umtata Rank and return.

7.1.) Proposed List of Routes - ANNEXURE XDTA

7.1.1.) Minibus taxi-type service

<sup>1)</sup> AOECALB139815 2) WINKIE NGWEYE 6308175868083 3) P.O. BOX 3694, King williams Town, 5600 XESI DEBE TAXI ASSOCIATION 4) New OL 5) 1 x 15 (Seating) 6) XESI DEBE TAXI ASSOCIATION MANGCONDE MAIN STREET, MIDDLEDRIFT, 5685 Gazette Number: G201708

1) AOECALB139629 2) NS BILLI 5306095712085 3) P.O. Box 89, MIDDLEDRIFT, 5685 XESI DEBE TAXI ASSOCIATION

4) LECOLBEC6136 Additional Authority 5) 1 x 15 (Seating) 6) Gazette Number: G201708

7.1.) Proposed List of Routes - ANNEXURE XDTA

7.1.1.) Minibus taxi-type service

7.2.) Current List of Routes

7.2.1.) Minibus taxi-type service

Middeldrift (Middeldrift) (Origin), Cape Town Taxi Rank(Cape Town) (Destination) -

ecbrcad277(3204EF4000WB10045122)From Middeldrift Rank, along R63 to Fort Beaufort, along R67, along N2 via Grahamstown and Somerset West to authorized Cape Town Rank and return.

Middeldrift (Middeldrift) (Origin), Cape Town Taxi Rank(Cape Town) (Destination) -

ecbrcad278(3204EF4000WB10045124)From Middeldrift Rank, along R63, along N10 via Cookhouse, along N2 via Port Elizabeth and Somerset West to authorized Cape Town Rank and return.

7.2.1.2.

Middeldrift (Middeldrift) (Origin), Port Elizabeth (Destination) - ecbrcad275(3204EF3100NP10045120)From Middeldrift Rank, along R63, along N10 via Cookhouse, along N2 to authorized Port Elizabeth Rank and return. 7.2.1.3. Middeldrift (Middeldrift) (Origin), Port Elizabeth (Destination) - ecbrcad276(3204EF3100NP10045121)From Middeldrift Rank, along R63 to Fort Beaufort Rank, along R67, along N2 via Grahamstown to authorized Port Elizabeth Rank and return.

7.2.1.4. Middeldrift (Middeldrift) (Origin), Queenstown Taxi Rank (Destination) - ecbrcad273(3204EF30012K10045118)From Middeldrift Rank, along R63 to Fort Beaufort, along R67 via Whittlesea, along R61 to authorized Queenstown Rank and return.

7.2.1.5. Middeldrift (Middeldrift) (Origin), Queenstown Taxi Rank (Destination) - ecbrcad274(3204EF30012K10045119)From Middeldrift Rank, along R63 to King Williams Town, along R346 to Stutterheim, along N6 to authorized Queenstown Rank and return.

7.2.1.6. Middeldrift (Middeldrift) (Origin), Alice (Destination) - ecbrcad271(3204EF31000B00045115)From Middeldrift Rank, along R63 to Alice Rank and return.

7.2.1.7. Middeldrift (Middeldrift) (Origin), King Williams Town (Destination) - ecbrcad272(3204EF31009P10045116)From Middeldrift Rank, along R63 to authorized King Williams Town Rank and return.

7.2.1.8. Middeldrift (Middeldrift) (Origin), Johannesburg Taxi Rank (Destination) - ecbrcad279(3204EF1000Z310045125)From Middeldrift Rank, R63 to Alice, along R67, along R61 to Queenstown, along N6 via Aliwal North, along N1 bypassing Bloemfontein via Kroonstad and Vanderbijlpark to authorized Johannesburg Rank and return.

7.2.1.9. Middeldrift (Middeldrift) (Origin), Siwalala Taxi Rank (Destination) - ecbrcad280(3204EF30014I10045128)From Middeldrift Rank, along R63 via King Williams Town to Komga, along N2 to authorized Umtata Rank and return. 7.2.1.1 Middeldrift (Middeldrift) (Origin), Middeldrift (Middeldrift) (Destination) - ecbrcad270(3204EF3204EF00045114)From Middeldrift Rank, along R63 and unmarked gravel roads to Cildara, Burnshill, Amatola Basin, Ngcabasa, Debe Marele, Gqadushe, Cwaru, Ngcwazi, Dikidikana and Saki Villages and return.

1) AOECALB138857 2) DUMISANI ANDERSON MAHANJANA 5703025451083 3) P.O. BOX 12005, Amalinda, East London, 5247 XESI DEBE TAXI ASSOCIATION 4) New OL 5) 1 x 13 (Seating) 6) Gazette Number: G201708 7.1.) Proposed List of Routes – ANNEXURE XDTA

7.1.1.) Minibus taxi-type service

1) AOECALB138697 2) MONGAMELI DOUGLAS KAVI 4808035339086 3) Nglamngeni Location, DEBE NEK, 5604 XESI DEBE TAXI ASSOCIATION 4) New OL 5) 1 x 15 (Seating) 6) Gazette Number: G201708

7.1.) Proposed List of Routes - ANNEXURE XDTA

7.1.1.) Minibus taxi-type service

## **EAST LONDON • OOS-LONDEN**

Address to which representations must be submitted: The Secretary, Local Road Transportation Board, Private Bag X9009, East London, 5200, and the respective applicant.

Adres waarheen vertoë gerig moet word: Die Sekretaris, Plaaslike Padvervoerraad, Privaat Sak X9009, Oos-Londen, 5200, en die betrokke applikant.

Full particulars in respect of each application are open to inspection at the Local Road Transportation Board's office.

Volle besonderhede ten opsigte van elke aansoek lê ter insae by die Plaaslike Padvervoerraad se kantoor.

## G201708 other

5) 1 x 22 (Seating)

3) 27 Korghaan Drive, Riegerton Park, GONUBIE, 5257

Gazette Number: G201708 other (09 Oct 2017)

- 1) AOECALB138858 2) Mlulami Gcwabe 7201275587084
- 4) not available New OL
- 6)
- 7.1.) Proposed List of Routes
- 7.1.1.) Scheduled service
- 7.1.1.1. Willowvale (Origin), Philippi (City of Cape Town) (Destination) ecbrcadbus152(1100MS1209J210258613)"Persons and their personal effects on a particular bus route from Willowvale Bus Rank along the R32 to Idutywa then along the N2 to Butterworth. From Butterworth proceed along unmarked road to Ngqamakwe and Tsomo, then onto the R352 to Cofimvaba then turn left onto the R61 towards Queenstown, passing through Mthatha and Braamnex, turn right onto the N6 to Queenstown Bus Rank in Cathcart Street. Turn right into Railway Street, proceed from Queenstown Bus Rank to Tarkastad on theR61 and proceed to Cradock and Graaf-Reinett to the N1 and proceed along the N1 to Beaufort West, Laingsburg and Worcester. Turn right into Stock Road and proceed to Joe Gqabi Terminus and turn via same route.
- 7.1.2.) Charter service
- 7.1.2.1. Willowvale (Origin), Willowvale (Destination) ecbrcadchar0004(3100MS3100MS00125196)The conveyence of persons and their personal effect on pre-arranged trips from Willowvale to points situated within the Republic of South Africa and return with the same persons, subject to specified conditions.

1) AOECALB138951 2) K Qabaka 5206235538087	3) P O BOX 341, ALICE, ALICE, 5700			
4) LECALB49122 Additional Authority	5) 1 x 21 (Seating)			
6)	Gazette Number: G201708 other (09 Oct 2017)			
7.1.) Proposed List of Routes				

7.1.1.) Scheduled service

- 7.1.1.1. Alice (Origin), Fort Beaufort (Via Point 1), Grahamstown (Via Point 2), Philippi (City of Cape Town) (Destination) ecbrcadbus0004(31000B4200OG10126630)From Alice via Fort Beaufort along R67 to Grahamstown, from Grahamstown along N2 to Cape Town to Joe Gqabi Bus Rank and return via the same route.
- 7.1.1.2. Alice (Origin), Johannesburg Other (Johannesburg South) (Destination) ecbrcadbus0012(31000B12059J10128515)Persons and their personal effects on a particular bus route from Alice via Fort Beaufort along R67 to Queenstown, from Queenstown go along N6 to Bloemfontein, at Bloemfontein turn onto N1, follow N1 to Johannesburg Park Station and return along the same route.
- 7.1.1.3. Alice (Alice) (Origin), Philippi (City of Cape Town) (Destination) ecbrcadbus0084(3203S54209J210154740)Persons and their personal effects on a particular bus route from Alice, along R63 through Fort Beaufort, Adelaide, Bedford, Somerset East, Graaff Reinet, then turn left onto the N9 to Aberdeen. At Aberdeen continue onto the R61 to Baufort West then proceed along the N1 to Paarl and proceed to the R300 freeway and continue to the Joe Gqabi Interchange in Stock Road, Phillippi. Return along the same route in the opposite direction.
- 7.1.2.) Charter service
- 7.1.2.1. Alice (Origin), Alice (Destination) ecbrcadchar0012(31000B31000B00126465)The conveyence of persons and their personal effect on pre-arranged trips from Alice to points situated within the Republic of South Africa and return with the same persons, subject to specified conditions.
- 7.2.) Current List of Routes
- 7.2.1.) Scheduled service
- 7.2.1.1. Alice (Origin), Fort Beaufort (Via Point 1), Grahamstown (Via Point 2), Philippi (City of Cape Town) (Destination) ecbrcadbus0004(31000B4200OG10126630)From Alice via Fort Beaufort along R67 to Grahamstown, from Grahamstown along N2 to Cape Town to Joe Gqabi Bus Rank and return via the same route.
- 7.2.1.2. Alice (Origin), Johannesburg Other (Johannesburg South) (Destination) ecbrcadbus0012(31000B12059J10128515)Persons and their personal effects on a particular bus route from Alice via Fort Beaufort along R67 to Queenstown, from Queenstown go along N6 to Bloemfontein, at Bloemfontein turn onto N1, follow N1 to Johannesburg Park Station and return along the same route.
- 7.2.1.3. Alice (Alice) (Origin), Philippi (City of Cape Town) (Destination) ecbrcadbus0084(3203S54209J210154740)Persons and their personal effects on a particular bus route from Alice, along R63 through Fort Beaufort, Adelaide, Bedford, Somerset East, Graaff Reinet, then turn left onto the N9 to Aberdeen. At Aberdeen continue onto the R61 to Baufort West then proceed along the N1 to Paarl and proceed to the R300 freeway and continue to the Joe Gqabi Interchange in Stock Road, Phillippi. Return along the same route in the opposite direction.

1

<ul> <li>a) not available New OL 5) 1 x 21 (Seating)</li> <li>Gazette Number: G201708 other (09 Oct 2017)</li> <li>7.1) Proposed List of Routes</li> <li>7.1.1. East London (Origin), East London (Destination) - ecbrcadchar0005(31004U30125825)The conveyence of persons and their personal effect on pre-arranged trips from East London to points situated within the Republic of South Africa and return with the same persons, subject to specified conditions.</li> <li>ADCCALB139160 2) ANTHONY JACOB DANIELS 3) 52 Elba Crescent, Buffalo Flats, EAST LONDON, 5209 61104125175087</li> <li>a) not available New OL 5) 1 x 13 (Seating)</li> <li>Gazette Number: G201708 other (09 Oct 2017)</li> <li>7.1) Proposed List of Routes</li> <li>7.1.1) Educational Transport</li> <li>7.1.1) Educational Transport</li> <li>7.1.2) Charter service</li> <li>7.1.2) Charter service</li> <li>7.1.2.1. East London (Origin), East London (Destination) - ecbrcadchar0005(31004U31004U00125825)The conveyence of persons and their personal effect on pre-arranged trips from East London to points situated within the Republic of South Africa and return with the same as per attached contract/agreement/s.</li> <li>7.1.2.1. East London (Origin), East London (Destination) - ecbrcadchar0005(31004U31004U00125825)The conveyence of persons and their personal effect on pre-arranged trips from East London to points situated within the Republic of South Africa and return with the same persons, subject to specified conditions.</li> <li>7.1.1.2. Charts revice</li> <li>7.1.1.3. Charter service</li> <li>7.1.1.4. East London (Origin), East London (Destination) - ecbrcadchar0005(31004U31004U00125825)The conveyence of persons and their personal effect on pre-arranged trips from East London to points situated within the Republic of South Africa and return with the same persons, subject to specified conditions.</li> <li>7.1.1.1. Detarter service</li> <li>7.1.1.1. Detarter service</li> <li>7.1.1.1. Detarter service</li> <li>7.1.1.2 Charter service</li> <li>7.1.1.3. Charter service<th></th><th>CALB139093</th><th>3 2) BOB MANYATI 6907055393086</th><th><ol> <li>41260 Khwezi Street, Santa - Greenfields, EAST LONDON, 5201</li> </ol></th></li></ul>		CALB139093	3 2) BOB MANYATI 6907055393086	<ol> <li>41260 Khwezi Street, Santa - Greenfields, EAST LONDON, 5201</li> </ol>
<ol> <li>Proposed List of Routes <ol> <li>Charter service</li> <li>Charter service</li> <li>Charter service</li> <li>Antica and return with the same persons, subject to specified conditions.</li> <li>AOECALB139160 2) ANTHONY JACOB DANIELS             <ol></ol></li></ol></li></ol>	4) not a	available	New OL	
<ul> <li>(1.1) Charter service</li> <li>(1.1. East London (Digin), East London (Destination) - ecbrcadchar0005(31004U31004U00125825)The conveyence of persons and their personal effect on pre-arranged trips from East London to points situated within the Republic of South Africa and return with the same persons, subject to specified conditions.</li> <li>(1) AOECALB139160 2) ANTHONY JACOB DANIELS (3) 52 Elba Crescent, Buffalo Flats, EAST LONDON, 5209 (104125175087 S) 1 x 13 (Seating) (5) (Carbor of persons) (Carbor of primary, Isaida Flats, EAST LONDON, 5209 (104125175087 S) 1 x 13 (Seating) (5) (Carbor of persons) (Carbor of primary, Isaida 58 Primary and Alphendale High School, Crew Primary School, Buffalo Flats, Esperenzy Primary School, Carbor Pry Primary, Isaida 58 Primary and Alphendale High School, Crew Primary School, Buffalo Flats, Esperenzy Primary School, Carbor Pry Primary, Isaida 58 Primary and Alphendale High School and return with the same as per attached contract/agreement/s.</li> <li>(1.2) Charter service</li> <li>(1.2.1) Charter service</li> <li>(1.2.1) Charter service</li> <li>(1.2.1) Charter service</li> <li>(1.1.1) Buffalo City (Digni), East London (Destination) - ecbrcadchar0005(31004U31004U00125825)The conveyence of persons and their personal effect on pre-arranged trips from East London to points situated within the Republic of South Africa and return with the same persons, subject to specified conditions.</li> <li>(1.1.1) Buffalo City (Origin), Buffalo City (Destination) - ecbrcadchar0093(3100/23100/20135520)The conveyence of persons and their personal effect on pre-arranged trips from East London (Digni) Statu Section pre-arranged trips from Buffalo City to points situated within the Republic of South Africa and return with the same persons, subject to specified conditions.</li> <li>(1.1.1) Buffalo City (Origin), Buffalo City (Destination) - ecbrcadchar0093(3100/23100/20135520)The conveyence of persons and their personal effect on pre-arranged trips from Buffalo City to points situated wi</li></ul>	6)			Gazette Number: G201708 other (09 Oct 2017)
Africa and return with the same persons, subject to specified conditions.      Africa and return with the same persons, subject to specified conditions.      Africa and return with the same persons, subject to specified conditions.      ADECALB139160 2) ANTHONY JACOB DANIELS     6104125175087     91 not available     New OL     91 Not availabl	,	•		
(a) New OL     (b) New OL     (c) Signalize (C) Signa	7.1.1.1.	persons and	d their personal effect on pre-arranged trip	os from East London to points situated within the Republic of South
Sector Number: G201708 other (09 Oct 2017) Gazette Number: G20170	) AOE	CALB139160		3) 52 Elba Crescent, Buffalo Flats, EAST LONDON, 5209
7.1.) Proposed List of Routes         7.1.1.) Educational Transport         7.1.1.1. Buffalo City (Origin), Buffalo City (Destination) - ecbrcadle316(1100OZ1100OZ00260366)Conveyance of Learners and their pressonnel effect sfrom points within Buffalo City to Cambridge High School. Crew Primary School, Buffalo Flats, Esparenza Primary School, Cranberry Primary, Isaiah 58 Primary and Alphendale High School and return with the same as per attached contract/agreement/s.         7.1.2.) Charter service	I) not a	available	New OL	
1.1.) Educational Transport         1.1.1. Buffalo City (Origin), Buffalo City (Destination) - ecbrcadle316(1100OZ1100OZ00260366)Conveyance of Learners and their presonnel effects from points within Buffalo City to Cambridge High School, Crew Primary School, Buffalo Flats, Esparenza Primary School, Cranberry Primary, Isaiah 58 Primary and Alphendale High School and return with the same as per attached contract/agreement/s.         1.2.1. East London (Origin), East London (Destination) - ecbrcadchar0005(31004U31004U00125825)The conveyence of persons and their personal effect on pre-arranged trips from East London to points situated within the Republic of South Africa and return with the same persons, subject to specified conditions.         1.2.0. Charter service       5) 1 x 22 (Seating)         1.0.0ECCALB139262 2) ARMSTRONG LANGA 6206055493081 3) P.O. Box 160, DIMBAZA, 5671         1.0.1.0ECCALB139262 2) ARMSTRONG LANGA 6206055493081 3) P.O. Box 160, DIMBAZA, 5671         1.0.1.1.1.0.1.1.1.1.1.1.1.1.1.1.1.1.1.1	i)			Gazette Number: G201708 other (09 Oct 2017)
<ul> <li>their personnel effects from points within Buffalo City to Cambridge High School, Crew Primary School, Buffalo Flats, Esparenza Primary School, Cranberry Primary, Isaiah 58 Primary and Alphendale High School and return with the same as per attached contract/agreement/s.</li> <li>Charter service</li> <li>Charter service</li> <li>ADECALB139262 2) ARMSTRONG LANGA 6206055493081 3) P.O. Box 160, DIMBAZA, 5671</li> <li>(a) AOECALB139262 2) ARMSTRONG LANGA 6206055493081 3) P.O. Box 160, DIMBAZA, 5671</li> <li>(b) not available New OL 5) 1 x 22 (Seating)</li> <li>(c) Charter service</li> <li>Charter service</li></ul>	,	•		
1.1. East London (Origin), East London (Destination) - ecbrcadchar0005(31004U31004U00125825)The conveyence of persons and their personal effect on pre-arranged trips from East London to points situated within the Republic of South Africa and return with the same persons, subject to specified conditions.         1) AOECALB139262 2) ARMSTRONG LANGA 6206055493081 3) P.O. Box 160, DIMBAZA, 5671         b) not available       New OL         c) AOECALB139262 2) ARMSTRONG LANGA 6206055493081 3) P.O. Box 160, DIMBAZA, 5671         c) not available       New OL         f) not available       New OL         f) not available       New OL         f) ADECALB139262 2) ARMSTRONG LANGA 6206055493081 3) P.O. Box 160, DIMBAZA, 5671         g) not available       New OL         f) ADECALB139262 2) ARMSTRONG LANGA 6206055493081 3) P.O. Box 160, DIMBAZA, 5671         g) ADECALB139262 2) SIVUYILE PHUKWANA 75082955080843) 156 Main Road, Amalinda, EAST LONDON, 5247         h) not available       New OL         f) AOECALB139268 2) SIVUYILE PHUKWANA 75082955080843) 156 Main Road, Amalinda, EAST LONDON, 5247         h) not available       New OL         f) AOECALB139268 2) SIVUYILE PHUKWANA 75082955080843) 156 Main Road, Amalinda, EAST LONDON, 5247         h) not available       New OL         f) AOECALB139263 2) SIVUYILE PHUKWANA 75082955080843) 156 Main Road, Amalinda, EAST LONDON, 5247         h) not available       New OL         f) 1 x 65 (Seating)	7.1.1.1.	their persor Esparenza	nel effects from points within Buffalo City Primary School, Cranberry Primary, Isaial	/ to Cambridge High School, Crew Primary School, Buffalo Flats,
persons and their personal effect on pre-arranged trips from East London to points situated within the Republic of South Africa and return with the same persons, subject to specified conditions.         1) AOECALB139262 2) ARMSTRONG LANGA 6206055493081 3) P.O. Box 160, DIMBAZA, 5671         4) not available       New OL         5) 1 x 22 (Seating)         6)       Gazette Number:         7.1.) Proposed List of Routes         7.1.1.       Buffalo City (Origin), Buffalo City (Destination) - ecbrcadchar0093(31000Z31000Z00135520)The conveyence of persons and their personal effect on pre-arranged trips from Buffalo City to points situated within the Republic of South Africa and return with the same persons, subject to specified conditions.         10) AOECALB139268 2) SIVUYILE PHUKWANA 75082955080843) 156 Main Road, Amalinda, EAST LONDON, 5247         4) not available       New OL         5)       1 x 6 (Seating)         6)       Gazette Number:         7.1.1.       East London (Origin), East London (Destination) - ecbrcadchar0016(31004U31004U00126560)The conveyence of persons and their personal effect on pre-arranged trips from East London to points situated within the Eastern Cape and return with the same persons, subject to specified conditions.         7.1.1.       East London (Origin), East London (Destination) - ecbrcadchar0016(31004U31004U00126560)The conveyence of persons and their personal effect on pre-arranged trips from East London to points situated within the Eastern Cape and return with the same persons, subject to specified conditions.         9)       AOECAL	'.1.2.)	Charter serv	ice	
<ul> <li>a) not available New OL 5) 1 x 22 (Seating) Gazette Number: G201708 other (09 Oct 2017)</li> <li>7.1.) Proposed List of Routes</li> <li>7.1.1. Charter service</li> <li>7.1.1.1. Buffalo City (Origin), Buffalo City (Destination) - ecbrcadchar0093(3100OZ3100OZ00135520)The conveyence of persons and their personal effect on pre-arranged trips from Buffalo City to points situated within the Republic of South Africa and return with the same persons, subject to specified conditions.</li> <li>1) AOECALB139268 2) SIVUYILE PHUKWANA 75082955080843) 156 Main Road, Amalinda, EAST LONDON, 5247</li> <li>4) not available New OL 5) 1 x 6 (Seating)</li> <li>5) Gazette Number: G201708 other (09 Oct 2017)</li> <li>7.1.) Proposed List of Routes</li> <li>7.1.1. East London (Origin), East London (Destination) - ecbrcadchar0016(31004U31004U00126560)The conveyence of persons and their personal effect on pre-arranged trips from East London to points situated within the Eastern Cape and return with the same persons, subject to specified conditions.</li> <li>11.1. East London (Origin), East London (Destination) - ecbrcadchar0016(31004U31004U00126560)The conveyence of persons and their personal effect on pre-arranged trips from East London to points situated within the Eastern Cape and return with the same persons, subject to specified conditions.</li> <li>11. AOECALB139330 2) NKQAYI TRANSPORT SERVICES 3) P.O. Box 2483, IDUTYWA, 5000 2008/072023/23</li> <li>4) not available New OL 5) 1 x 65 (Seating) Gazette Number: G201708 other (09 Oct 2017)</li> </ul>	7.1.2.1.	persons and	d their personal effect on pre-arranged trip	os from East London to points situated within the Republic of South
7.1.1.) Charter service         7.1.1.1. Buffalo City (Origin), Buffalo City (Destination) - ecbrcadchar0093(3100OZ3100OZ00135520)The conveyence of persons and their personal effect on pre-arranged trips from Buffalo City to points situated within the Republic of South Africa and return with the same persons, subject to specified conditions.         1) AOECALB139268 2) SIVUYILE PHUKWANA 75082955080843) 156 Main Road, Amalinda, EAST LONDON, 5247         4) not available       New OL         5)       1 x 6 (Seating)         6)       Gazette Number:         7.1.1.1.       Proposed List of Routes         7.1.1.1.       Charter service         7.1.1.1.       Last London (Origin), East London (Destination) - ecbrcadchar0016(31004U31004U00126560)The conveyence of persons and their personal effect on pre-arranged trips from East London to points situated within the Eastern Cape and return with the same persons, subject to specified conditions.         1) AOECALB139330 2)       NKQAYI TRANSPORT SERVICES 3)       P.O. Box 2483, IDUTYWA, 5000 2008/072023/23         4) not available       New OL       5) 1 x 65 (Seating) Gazette Number:       G201708 other (09 Oct 2017)	4) not a		,	5) 1 x 22 (Seating)
and their personal effect on pre-arranged trips from Buffalo City to points situated within the Republic of South Africa and return with the same persons, subject to specified conditions.  AOECALB139268 2) SIVUYILE PHUKWANA 75082955080843) 156 Main Road, Amalinda, EAST LONDON, 5247 b) not available New OL 5) 1 x 6 (Seating) c) Gazette Number: G201708 other (09 Oct 2017) C1.) Proposed List of Routes C1.1.1. East London (Origin), East London (Destination) - ecbrcadchar0016(31004U31004U00126560)The conveyence of persons and their personal effect on pre-arranged trips from East London to points situated within the Eastern Cape and return with the same persons, subject to specified conditions.  AOECALB139330 2) NKQAYI TRANSPORT SERVICES 3) P.O. Box 2483, IDUTYWA, 5000 C008/072023/23 b) not available New OL 5) 1 x 65 (Seating) Gazette Number: G201708 other (09 Oct 2017)	'	•		
(1) not available       New OL       5) 1 x 6 (Seating) Gazette Number:       G201708 other (09 Oct 2017)         (7.1.) Proposed List of Routes       (1.1.) Charter service       7.1.1.1. East London (Origin), East London (Destination) - ecbrcadchar0016(31004U31004U00126560)The conveyence of persons and their personal effect on pre-arranged trips from East London to points situated within the Eastern Cape and return with the same persons, subject to specified conditions.         (1) AOECALB139330 2) NKQAYI TRANSPORT SERVICES 2008/072023/23       3) P.O. Box 2483, IDUTYWA, 5000         (3) not available       New OL       5) 1 x 65 (Seating)         (3)       Gazette Number:       G201708 other (09 Oct 2017)	7.1.1.1.	and their pe	rsonal effect on pre-arranged trips from E	Buffalo City to points situated within the Republic of South Africa and
Gazette Number: G201708 other (09 Oct 2017) 7.1.) Proposed List of Routes 7.1.1.) Charter service 7.1.1.1. East London (Origin), East London (Destination) - ecbrcadchar0016(31004U31004U00126560)The conveyence of persons and their personal effect on pre-arranged trips from East London to points situated within the Eastern Cape and return with the same persons, subject to specified conditions. I) AOECALB139330 2) NKQAYI TRANSPORT SERVICES 3) P.O. Box 2483, IDUTYWA, 5000 2008/072023/23 4) not available New OL 5) 1 x 65 (Seating) Gazette Number: G201708 other (09 Oct 2017)				
7.1.1.) Charter service         7.1.1.1. East London (Origin), East London (Destination) - ecbrcadchar0016(31004U31004U00126560)The conveyence of persons and their personal effect on pre-arranged trips from East London to points situated within the Eastern Cape and return with the same persons, subject to specified conditions.         I) AOECALB139330 2) NKQAYI TRANSPORT SERVICES 2008/072023/23       3) P.O. Box 2483, IDUTYWA, 5000         4) not available       New OL       5) 1 x 65 (Seating)         6)       Gazette Number:       G201708 other (09 Oct 2017)	,			, ( ),
<ul> <li>A.1.1.1. East London (Origin), East London (Destination) - ecbrcadchar0016(31004U31004U00126560)The conveyence of persons and their personal effect on pre-arranged trips from East London to points situated within the Eastern Cape and return with the same persons, subject to specified conditions.</li> <li>AOECALB139330 2) NKQAYI TRANSPORT SERVICES 3) P.O. Box 2483, IDUTYWA, 5000 2008/072023/23</li> <li>A) not available New OL 5) 1 x 65 (Seating) Gazette Number: G201708 other (09 Oct 2017)</li> </ul>				
persons and their personal effect on pre-arranged trips from East London to points situated within the Eastern Cape and return with the same persons, subject to specified conditions.         1) AOECALB139330 2) NKQAYI TRANSPORT SERVICES 2008/072023/23       3) P.O. Box 2483, IDUTYWA, 5000         4) not available       New OL       5) 1 x 65 (Seating)         6)       Gazette Number:       G201708 other (09 Oct 2017)		Charter serv		
2008/072023/23         4) not available       New OL         5) 1 x 65 (Seating)         6)       Gazette Number:         G201708 other (09 Oct 2017)	7.1.1.)		n (Origin) East London (Destination) - ec	brcadchar0016(31004U31004U00126560)The conveyence of
4) not availableNew OL5) 1 x 65 (Seating)3)Gazette Number:G201708 other (09 Oct 2017)	7.1.1.)	East Londo persons and	d their personal effect on pre-arranged trip	os from East London to points situated within the Eastern Cape and
, , , , , , , , , , , , , , , , , , ,	7.1.1.) 7.1.1.1.	East Londo persons and return with t	d their personal effect on pre-arranged trip he same persons, subject to specified co 2) NKQAYI TRANSPORT SERVICES	os from East London to points situated within the Eastern Cape and nditions.
7.1.) Proposed List of Routes	7.1.1.) 7.1.1.1. 1) AOE 4) not a	East Londo persons and return with 1 CALB139330	d their personal effect on pre-arranged trip he same persons, subject to specified co 2) NKQAYI TRANSPORT SERVICES 2008/072023/23	<ul> <li>ps from East London to points situated within the Eastern Cape and nditions.</li> <li>3) P.O. Box 2483, IDUTYWA, 5000</li> <li>5) 1 x 65 (Seating)</li> </ul>
	7.1.1.) 7.1.1.1. 1) AOE 4) not a 5)	East Londo persons and return with t CALB139330 available	d their personal effect on pre-arranged trip he same persons, subject to specified co 0 2) NKQAYI TRANSPORT SERVICES 2008/072023/23 New OL	<ul> <li>ps from East London to points situated within the Eastern Cape and nditions.</li> <li>3) P.O. Box 2483, IDUTYWA, 5000</li> <li>5) 1 x 65 (Seating)</li> </ul>

7.1.1.) Scheduled service

7.1.1.1. Idutywa (Origin), Philippi (City of Cape Town) (Destination) - ecbrcadbus0027(31008B4209J210133942)Persons on a particular bus route and their personal effects from Idutywa Bus Rank, along N2 to Butterworth, along R68 to Nqamakwe, along R409 to Tsomo, continue and join R61 to Cofimbava, continue and join N6 to Queenstown, joining R61 via Cradock, join N9 via Graff-Reinett to Aberdeen, join R61 to Beaufort West, join N1 via Laingsburg towards Paarl, join R300 to Stock Road to Joe Gqabi Bus rank and return along the same route in the opposite direction.

7.1.2.) Charter service

7.1.2.1. Idutywa (Origin), Idutywa (Destination) - ecbrcadchar0015(31008B31008B00126497)The conveyence of persons and their personal effect on pre-arranged trip from Dutywa to points situated within the Republic of South Africa and return with the same persons, subject to specified conditions.

1) AOECALB139644 2) BULELANI 890311536		3) 1945 NU16, Mda	antsane, EAST LONDON, 5219	
4) not available New OL		5) 1 x 6 (Seating)		
6)		Gazette Number:	G201708 other (09 Oct 2017)	
7.1.) Proposed List of Routes				
7.1.1.) Charter service				
7.1.1.1. Mdantsane (East London) ( ecbrcadchar0210(3204IW3 within the Eastern Cape and	204IW00153412)Organise	d group and their perso	onal effects from Mdantsane to any point	
1) AOECALB139814 2) 1989 M K A15215182		3) P.O. Box 2483, I	DUTYWA, 5000	
4) not available New OL		5) 1 x 31 (Seating)		
6)		Gazette Number:	G201708 other (09 Oct 2017)	
7.1.) Proposed List of Routes				
7.1.1.) Scheduled service				
7.1.1.1. Idutywa (Origin), Philippi (City of Cape Town) (Destination) - ecbrcadbus0027(31008B4209J210133942)Persons on a particular bus route and their personal effects from Idutywa Bus Rank, along N2 to Butterworth, along R68 to Nqamakwe, along R409 to Tsomo, continue and join R61 to Cofimbava, continue and join N6 to Queenstown, joining R61 via Cradock, join N9 via Graff-Reinett to Aberdeen, join R61 to Beaufort West, join N1 via Laingsburg towards Paarl, join R300 to Stock Road to Joe Gqabi Bus rank and return along the same route in the opposite direction.				
7.1.2.) Charter service				
7.1.2.1. Idutywa (Origin), Idutywa (Destination) - ecbrcadchar0015(31008B31008B00126497)The conveyence of persons and their personal effect on pre-arranged trip from Dutywa to points situated within the Republic of South Africa and return with the same persons, subject to specified conditions.				
1) AOECALB139817 2) 1989 M K A15215182		3) P.O. Box 2483, I	DUTYWA, 5000	
4) not available New OL		5) 1 x 70 (Seating)		
6)		Gazette Number:	G201708 other (09 Oct 2017)	
7.1.) Proposed List of Routes 7.1.1) Scheduled service				
7.1.1.1. Idutywa (Origin), Philippi (City of Cape Town) (Destination) - ecbrcadbus0027(31008B4209J210133942)Persons on a particular bus route and their personal effects from Idutywa Bus Rank, along N2 to Butterworth, along R68 to Nqamakwe, along R409 to Tsomo, continue and join R61 to Cofimbava, continue and join N6 to Queenstown, joining R61 via Cradock, join N9 via Graff-Reinett to Aberdeen, join R61 to Beaufort West, join N1 via Laingsburg towards Paarl, join R300 to Stock Road to Joe Gqabi Bus rank and return along the same route in the opposite direction.				

7.1.2.) Charter service

7.1.2.1. Idutywa (Origin), Idutywa (Destination) - ecbrcadchar0015(31008B31008B00126497)The conveyence of persons and their personal effect on pre-arranged trip from Dutywa to points situated within the Republic of South Africa and return

3

with the same persons, subject to specified conditions.

## GOODWOOD

Address to which representations must be submitted: The Secretary, Local Road Transportation Board, Private Bag X8, Goodwood, 7460, and the respective applicant.

Adres waarheen vertoë gerig moet word: Die Sekretaris, Plaaslike Padvervoerraad, Privaat Sak X8, Goodwood, 7460, en die betrokke applikant.

Full particulars in respect of each application are open to inspection at the Local Road Transportation Board's Office, 5 Magnolia, Valencia Park, 1201.

Volle besonderhede ten opsigte van elke aansoek lê ter insae by die Plaaslike Padvervoerraad se Kantoor, Magnolia 5, Valencia Park, 1201.

FROM/VAN: 2017/10/13 FROM/VAN: 2017/10/13 TO/TOT: 2017/10/13 TO/TOT: 2017/10/13 OP.8340994. (2) MOERAT ABDUL HAZIES, ABDUL K, SIRAAJ ID NO 6608215052. (3) DISTRICT: GOODWOOD. POSTAL ADDRESS: 92 - 9TH AVENUE, KENSINGTON, 7405. (4) NEW APPLICATION. (5) 1 X 7 PASSENGERS. (6) THE CONVEYANCE OF OTHER. (7) AUTHORITY: CHARTER SERVICE

-----

FROM PLACES OF BUSINESS BEING 92 9TH AVENUE, KENSINGTON WITH THE PICK UP RADIUS OF 35 KILOMETRES WITHIN THE REPUBLIC OF SOUTH AFRICA AND RETURN. STAFF SERVICE

THE CONVEYANCE OF STAFF, THE JOURNEY OF WHICH WILL COMMENCE FROM APPLICANT'S PLACE OF BUSINESS WHICH IS SITUATED AT 92 9TH AVENUE, KENSINGTON, TO BE PICKED UP BETWEEN 06H00 TO 09H00 ONLY AND DROP OFF AGAIN BETWEEN 16H00 TO 18H00 ONLY AT BELLVILLE STATION, CNR OF CHARL MALAN AND DURBAN ROAD TO THEIR WORKPLACE NAMELY SANTAM, SANLAM AND METROPOLITAN LIFE IN BELLVILLE.

OP.8340996. (2) MOERAT ABDUL HAZIES, ABDUL K, SIRAAJ ID NO 6608215052. (3) DISTRICT: GOODWOOD. POSTAL ADDRESS: 92 - 9TH AVENUE, KENSINGTON, 7405. (4) NEW APPLICATION. (5) 1 X 33 PASSENGERS. (6) THE CONVEYANCE OF OTHER. (7) AUTHORITY: CHARTER SERVICE

FROM PLACES OF BUSINESS BEING 92 9TH AVENUE, KENSINGTON WITH THE PICK UP RADIUS OF 35 KILOMETRES WITHIN THE REPUBLIC OF SOUTH AFRICA AND RETURN. STAFF SERVICE

THE CONVEYANCE OF STAFF, THE JOURNEY OF WHICH WILL COMMENCE FROM APPLICANT'S PLACE OF BUSINESS WHICH IS SITUATED AT 92 9TH AVENUE, KENSINGTON, TO BE PICKED UP BETWEEN 06H00 TO 09H00 ONLY AND DROP OFF AGAIN BETWEEN 16H00 TO 18H00 ONLY AT BELLVILLE STATION, CNR OF CHARL MALAN AND DURBAN ROAD TO THEIR WORKPLACE NAMELY SANTAM, SANLAM AND METROPOLITAN LIFE IN BELLVILLE.

OP.8340997. (2) MOERAT ABDUL HAZIES, ABDUL K, SIRAAJ ID NO 6608215052. (3) DISTRICT: GOODWOOD. POSTAL ADDRESS: 92 - 9TH AVENUE, KENSINGTON, 7405. (4) NEW APPLICATION. (5) 1 X 65 PASSENGERS. (6) THE CONVEYANCE OF OTHER. (7) AUTHORITY: CHARTER SERVICE

FROM PLACES OF BUSINESS BEING 92 9TH AVENUE, KENSINGTON WITH THE PICK UP RADIUS OF 35 KILOMETRES WITHIN THE REPUBLIC OF SOUTH AFRICA AND RETURN. STAFF SERVICE

-----

THE CONVEYANCE OF STAFF, THE JOURNEY OF WHICH WILL COMMENCE FROM APPLICANT'S PLACE OF BUSINESS WHICH IS SITUATED AT 92 9TH AVENUE, KENSINGTON, TO BE PICKED UP BETWEEN 06H00 TO 09H00 ONLY AND DROP OFF AGAIN BETWEEN 16H00 TO 18H00 ONLY AT BELLVILLE STATION, CNR OF CHARL MALAN AND DURBAN ROAD TO THEIR WORKPLACE NAMELY SANTAM, SANLAM AND METROPOLITAN LIFE IN BELLVILLE.

OP.8340998. (2) MOERAT ABDUL HAZIES, ABDUL K, SIRAAJ ID NO 6608215052. (3) DISTRICT: GOODWOOD. POSTAL ADDRESS: 92 - 9TH AVENUE, KENSINGTON, 7405. (4) NEW APPLICATION. (5) 1 X 6 PASSENGERS. (6) THE CONVEYANCE OF OTHER. (7) AUTHORITY: CHARTER SERVICE

FROM PLACES OF BUSINESS BEING 92 9TH AVENUE, KENSINGTON WITH THE PICK UP RADIUS OF 35 KILOMETRES WITHIN THE REPUBLIC OF SOUTH AFRICA AND RETURN. STAFF SERVICE

THE CONVEYANCE OF STAFF, THE JOURNEY OF WHICH WILL COMMENCE FROM APPLICANT'S PLACE OF BUSINESS WHICH IS SITUATED AT 92 9TH AVENUE, KENSINGTON, TO BE PICKED UP BETWEEN 06H00 TO 09H00 ONLY AND DROP OFF AGAIN BETWEEN 16H00 TO 18H00 ONLY AT BELLVILLE STATION, CNR OF CHARL MALAN AND DURBAN ROAD TO THEIR WORKPLACE NAMELY SANTAM, SANLAM AND METROPOLITAN LIFE

### IN BELLVILLE.

OP.8340999. (2) MOERAT ABDUL HAZIES, ABDUL K, SIRAAJ ID NO 6608215052. (3) DISTRICT: GOODWOOD. POSTAL ADDRESS: 92 - 9TH AVENUE, KENSINGTON, 7405. (4) NEW APPLICATION. (5) 1 X 6 PASSENGERS. (6) THE CONVEYANCE OF OTHER. (7) AUTHORITY: CHARTER SERVICE

FROM PLACES OF BUSINESS BEING 92 9TH AVENUE, KENSINGTON WITH THE PICK UP RADIUS OF 35 KILOMETRES WITHIN THE REPUBLIC OF SOUTH AFRICA AND RETURN. STAFF SERVICE

THE CONVEYANCE OF STAFF, THE JOURNEY OF WHICH WILL COMMENCE FROM APPLICANT'S PLACE OF BUSINESS WHICH IS SITUATED AT 92 9TH AVENUE, KENSINGTON, TO BE PICKED UP BETWEEN 06H00 TO 09H00 ONLY AND DROP OFF AGAIN BETWEEN 16H00 TO 18H00 ONLY AT BELLVILLE STATION, CNR OF CHARL MALAN AND DURBAN ROAD TO THEIR WORKPLACE NAMELY SANTAM, SANLAM AND METROPOLITAN LIFE IN BELLVILLE.

OP.8341000. (2) MOERAT ABDUL HAZIES, ABDUL K, SIRAAJ ID NO 6608215052. (3) DISTRICT: GOODWOOD. POSTAL ADDRESS: 92 - 9TH AVENUE, KENSINGTON, 7405. (4) NEW APPLICATION. (5) 1 X 13 PASSENGERS. (6) THE CONVEYANCE OF OTHER. (7) AUTHORITY: CHARTER SERVICE

FROM PLACES OF BUSINESS BEING 92 9TH AVENUE, KENSINGTON WITH THE PICK UP RADIUS OF 35 KILOMETRES WITHIN THE REPUBLIC OF SOUTH AFRICA AND RETURN. STAFF SERVICE

THE CONVEYANCE OF STAFF, THE JOURNEY OF WHICH WILL COMMENCE FROM APPLICANT'S PLACE OF BUSINESS WHICH IS SITUATED AT 92 9TH AVENUE, KENSINGTON, TO BE PICKED UP BETWEEN 06H00 TO 09H00 ONLY AND DROP OFF AGAIN BETWEEN 16H00 TO 18H00 ONLY AT BELLVILLE STATION, CNR OF CHARL MALAN AND DURBAN ROAD TO THEIR WORKPLACE NAMELY SANTAM, SANLAM AND METROPOLITAN LIFE IN BELLVILLE.

OP.8378366. (2) MPAYIPHELI LENNOX FEZEKILE LF ID NO 6811065776084. (3) DISTRICT: CAPE TOWN. POSTAL ADDRESS: 3388 WITBOOI STREET, SIZAMILE TOWNSHIP, SEDGEFIELD, 6573. (4) ADDITIONAL AUTHORITY, PERMIT NO. 1813506/2 FROM MPAYIPHELI LENNOX FEZEKILE LF (15 X PASSENGERS, DISTRICT: CAPE TOWN). (5) 1 X 15 PASSENGERS. (6) THE CONVEYANCE OF TAXI PASSENGERS. (7) AUTHORITY:

Permit No. 1813506/2 MINIBUS TAXI SERVICE ADDITIONAL AUTHORITY

STAFF SERVICE

THE CONVEYANCE OF EMPLOYEES FROM THEIR PLACE OF RESIDENCE IN SEDGEFIELD TO THEIR PLACE OF EMPLOYMENT AT BAYWATER VILLAGE AND ENGEN GARAGE AND RETURN. TIME TABLE

MORNINGS - 07H20-08H30 AFTERNOONS - 16H30-17H20 U55 SEDGEFIELD - SEDGEFIELD

FROM SEDGEFIELD TAXI RANK TO POINTS WITHIN THE MUNICIPALITY AREA OF SEDGEFIELD AND RETURN.

OP.8380465. (2) SMITH VIOLA MARY VM ID NO 7011150086080. (3) DISTRICT: BELLVILLE. POSTAL ADDRESS: J6 BLOMVLEI ROAD, LANDSDOWNE, LANDSDOWNE, 7780. (4) NEW APPLICATION. (5) 1 X 62 PASSENGERS. (6) THE CONVEYANCE OF OTHER. (7) AUTHORITY: SCHOLAR SERVICE

THE CONVEYANCE OF LEARNERS FROM THEIR PLACE OF RESIDENCE SITUATED IN

No. 41174 59

KRAAIFONTEIN TO THEIR RESPECTIVE SCHOOL NAMELY LAWRENCIA PRIMARY SCHOOL AND RETURN TIME TABLE MORNINGS - 07H10-08H00 AFTERNOONS - 15H30-16H00 STAFF SERVICE THE CONVEYANCE OF EMPLOYEES FROM THEIR PLACE OF RESIDENCE IN BLOEKOMBOS. WALLACEDENE, KLIPHEUWEL, FISANTEKRAAL, SCOTTSDENE TO THEIR PLACE OF EMPLOYMENT AT DENNY MUSHROOMS AND RETURN. TIME TABLE MORNINGS - 05H00-06H00 AFTERNOONS - 16H00-17H00 OP.8380911. (2) MEVA MARIAM THANDEKA MT ID NO 5811070805085. (3) DISTRICT: GEORGE. POSTAL ADDRESS: P O BOX 3680, GEORGE INDUSTRIA, GEORGE, 6530. (4) ADDITIONAL AUTHORITY, PERMIT NO. 1882895/0 FROM MEVA MARIAM THANDEKA MT (15 X PASSENGERS, DISTRICT; GEORGE). (5) 1 X 15 PASSENGERS. (6) THE CONVEYANCE OF TAXI PASSENGERS. (7) AUTHORITY: Permit No. 1882895/0 ADDITIONAL AUTHORITY **188 GEORGE - OUDTSHOORN** VANAF CRADOCKSTRAAT TAXI STAANPLEK, LINKS IN CRADOCKSTRAAT, REGS IN MARKSTRAAT, REGS IN YORKSTRAAT, LINKS IN LANGENHOVENWEG, BEWEEG DEUR OUTENIKWAPAS, LINKS NA OUDTSHOORN, VANUIT LANGENHOVENWEG, REGS IN HOOGSTRAAT, REGS IN VOORTREKKERWEG, LINKS IN ADDERLEYSTRAAT TOT BY TAXI STAANPLEK EN TERUG. **189 GEORGE - MOSSELBAAI** VANAF TAXI STAANPLEK GELEË IN CRADOCKSTRAAT, LINKS IN CRADOCKSTRAAT, REGS IN MARKSTRAAT, LINKS IN YORKSTRAAT, REGS N2, LINKS IN LINKSWEG, REGS IN LOUIS FOURIEWEG, LINKS IN GEORGEWEG, REGS IN KERKSTRAAT, LINKS IN MARSHSTRAAT, REGS IN ZIETSMANSTRAAT TOT BY TAXI STAANPLEK EN TERUG. **190 GEORGE - BEAUFORT WEST** FROM CRADOCK TAXI RANK, LEFT INTO CRADOCK STREET, RIGHT INTO MARK STREET, RIGHT INTO YORK STREET, LEFT INTO LANGENHOVEN ROAD MOVE PASS OUTENIKWA PASS, LEFT TO OUDTSHOORN FROM LANGENHOVEN ROAD, RIGHT INTO BARON VAN RHEEDE STREET TO ROBOT STRAIGHT TO R62, RIGHT INTO N1 MOVE INTO DONKIN STREET TO TAXI RANK IN DONKIN STREET AND RETURN. M4 GEORGE - GRAAFF-REINETT FROM THEMBALETHU TAXI RANK, RIGHT INTO SANDKRAAL ROAD, CROSS TO ALBERT STREET, RIGHT INTO YORK STREET, LEFT INTO LANGENHOVEN ROAD CROSS TO N9 -UNIONDALE, VIA WILLOWMORE, VIA ABERDEEN, GRAAFF-REINET AND RETURN. M2 GEORGE - QUEENSTOWN FROM THEMBALETHU TAXI RANK, RIGHT INTO SANDKRAAL ROAD ACROSS TO ALBERT STREET, RIGHT INTO YORK STREET, LEFT INTO LANGENHOVEN ROAD ACROSS TO N9 -UNIONDALE, WILLOWMORE, ABERDEEN, GRAAFF-REINET, MIDDLEBURG, RIGHT AT N10 TO CRADOCK PROCEED TO R61 TO QUEENSTOWN AND RETURN. **M5 GEORGE - WHITTLESEA** FROM THEMBALETHU, RIGHT INTO SANDKRAAL ROAD, RIGHT AT N2 VIA KNYSNA, VIA PLETTENBERG BAY, VIA HUMANSDORP, VIA JEFFREYS BAY VIA PORT ELIZABETH VIA GRAHAMSTOWN VIA FORT BEAUFORT, VIA SEAMORE TO WHITTLESEA TAXI RANK AND RETURN. N61 GEORGE - UMTATA

FROM THEMBALETHU TAXI RANK TO SANDKRAAL ROAD, ONTO N2, VIA KNYSNA, VIA PLETTENBERG BAY, VIA HUMANSDORP, VIA PORT ELIZABETH, VIA GRAHAMSTOWN, VIA KING WILLIAMS TOWN, VIA KOMGA, VIA BUTTERWORTH TO UMTATA TAXI RANK AND RETURN VIA THE SAME ROUTE. N62 GEORGE - UMQANDULI

\_\_\_\_\_

FROM THEMBALETHU TAXI RANK, TO SANDKRAAL ROAD, ONTO N2 VIA KNYSNA, VIA PLETTENBERG BAY, VIA HUMANSDORP, VIA PORT ELIZABETH, VIA GRAHAMSTOWN, VIA KING WILLIAMS TOWN, VIA KOMGA, VIA BUTTERWORTH, VIA IDUTYWA TURN RIGHT TO UMQANDULI AND RETURN BACK VIA THE SAME ROUTE. N63 GEORGE - EAST LONDON

FROM THEMBALETHU TAXI RANK, TO SANDKRAAL ROAD, ONTO N2 VIA KNYSNA, VIA PLETTENBERG BAY, VIA HUMANSDORP, VIA PORT ELIZABETH, VIA PORT ALFRED PROCEED TO EAST LONDON ENTER BUFFALO STREET, TURN LEFT TO EMTHINI TAXI RANK IN EAST LONDON AND RETURN BACK VIA THE SAME ROUTE. P3 THEMBALETHU - ELLIOTDALE

FROM THEMBALETHU TAXI RANK TO SANDKRAAL ROAD, ONTO THE N2 VIA KNYSNA, VIA PLETTENBERG BAY, VIA HUMANSDORP, VIA PORT ELIZABETH, VIA GRAHAMSTOWN, VIA KING WILLIAM'S TOWN, VIA KOMGA, VIA BUTTERWORTH, VIA VIEGSVILLE, VIA UMQANDULI TO ELLIOTDALE TAXI RANK AND RETURN VIA SAME ROUTE. P5 THEMBALETHU - LADY FRERE

FROM THEMBALETHU TAXI RANK, TO SANDKRAAL ENTER ALBERT STREET TURN LEFT IN YORKS STREET VIA UNIONDALE, VIA WILLOWMORE, VIA ABERDEEN, VIA GRAAFF-REINET, VIA MIDDLEBERG, VIA CRADOCK, VIA TARKASTAD, VIA QUEENTOWNS TO LADY FRERE TAXI RANK AND RETURN BACK VIA SAME ROUTE. S57 THEMBALETHU - LUSIKISIKI

FROM THEMBALETHU TAXI RANK TO SANDKRAAL ROAD ONTO N2 VIA KNYSNA VIA PLETTENBERG BAY VIA HUMANSDORP VIA PORT ELIZABETH VIA GRAHAMSTOWN VIA KING WILLIAMS TOWN VIA KOMGA VIA BUTTERWORTH VIA UMTATA VIA MISTY MOUNT VIA NTLAZA, PORT ST JOHNS AND PROCEED TO LUSIKISIKI TAXI RANK OFF LOAD AND PICK UP AND RETURN VIA THE SAME ROUTE. M3 GEORGE - PORT ELIZABETH

FROM THEMBALETHU, RIGHT INTO SANDKRAAL ROAD, RIGHT AT N2 VIA KNYSNA, VIA PLETTENBERG BAY, VIA HUMANDORPS, VIA JEFFREYS BAY, VIA UITENHAGE ROAD TO NBEKISH ROAD TO STRUANDALE ROAD TO DEK ROAD AND TO NJOLI AT PORT ELIZABETH AND RETURN.

N64 GEORGE - WORCESTER

FROM THEMBALETHU TAXI RANK TO SANDKRAAL ROAD ENTER N2 VIA MOSSELBAY VIA SWELLENDAM VIA ASHTON VIA ROBERTSON PROCEED TO WORCESTER ALONG HIGH STREET, TURN RIGHT AT BARING STREET AND PROCEED TILL TULBAGH STREET, TURN RIGHT TO TAXI RANK IN TULBAGH STREET AND RETURN ALONG THE SAME ROUTE. O66 GEORGE TO CAPE TOWN / BELLVILLE

FROM THEMBALETHU TAXI RANK TURN RIGHT ONTO SANDKRAAL ROAD, TURN LEFT ON N2, TURN LEFT, VIA MOSSELBAY, VIA RIVERSDALE, VIA SWELLENDAM, VIA RIVIERSONDEREND, VIA GRABOUW, N2 ALONG ANDRIES PRETORIUS TO SOMERSET WEST RANK, DROP OFF ONLY, PROCEED ALONG N2, TURN INTO R300, TURN LEFT INTO STRAND (VOORTREKKER ROAD) AND PROCEED TO RANK TO BELLVILLE, DROP OFF AND PICK UP AND RETURN VIA THE SAME ROUTE. W63 GEORGE - KNYSNA

FROM CRADOCK TAXI RANK LEFT INTO CRADOCK STREET RIGHT INTO COURTENAY STREET LEFT INTO N2 VIA WILDERNESS VIA SEDGEFIELD TO KNYSNA TAXI RANK IN NELSON STREET AND RETURN. U50 GEORGE - JOHANNESBURG

\_\_\_\_\_

FROM THEMBALETHU TAXI RANK VIA OUDTSHOORN VIA BEAUFORT WEST VIA COLESBERG VIA KROONSTAD VIA GRASMEER PROCEED TO THE CORNER OF WANDEROUS STREET AND CORNER OF NORTH STREET TAXI RANK IN JOHANNESBURG DROP OFF AND PICK UP AT TAXI RANK AND RETURN ALONG THE SAME ROUTE. P4 THEMBALETHU - EAST LONDON

\_\_\_\_\_

FROM THEMBALETHU TAXI RANK, TO SANDKRAAL ROAD, ONTO N2 VIA KNYSNA, VIA PLETTENBERG BAY, VIA HUMANSDORP, VIA PORT ALFRED PROCEED TO EAST LONDON ENTER BUFFALO STREET TURN LEFT TO EMTHINI TAXI RANK IN EAST LONDON AND RETURN BACK VIA THE SAME ROUTE. 840 GEORGE - THEMBALETU

FROM TAXI RANK AT CRODOCK STREET GEORGE LEFT INTO CRADOCK STREET LEFT INTO ALBERT STREET INTO SANDKRAAL ROAD LEFT INTO NGAKANI STREET TILL SUBURB OF THEMBALETHU AND RETURN ALONG THE SAME ROUTE. S66 GEORGE - DURBAN

FROM THEMBALETHU TAXI RANK VIA N2 VIA KNYSNA VIA PLETTENBERG BAY VIA HUMANSDORP VIA PORT ELIZABETH VIA GRAHAMSTOWN VIA PEDDIE VIA KING WILLIAMS TOWN VIA KOMGA VIA BUTTERWORTH VIA IDUTYWA VIA UMTATA VIA QUMBA VIA MOUNT FRERE VIA MOUNT AYLIFF VIA KOKSTAD VIA HARDEN VIA PORT SHEPSTONE PROCEED TO SWINTINR STREET TAXI RANK TO WALMER HOSTEL DROP OFF AND PICK UP AND RETURN BACK VIA THE SAME ROUTE.

OP.8380996. (2) NGQAVU SOLANGE ALFRED SA ID NO 5407025474083. (3) DISTRICT: GEORGE. POSTAL ADDRESS: C/O UNCEDO SERVICE TAXI ASSO, P.O. BOX 3680, GEORGE, 6530. (4) NEW APPLICATION. (5) 1 X 15 PASSENGERS. (6) THE CONVEYANCE OF TAXI PASSENGERS. (7) AUTHORITY: MINIBUS TAXI-TYPE SERVICE

971 THEMBALETHU - GEORGE

FROM TAXI RANK IN THEMBALETHU VIA SANDKRAAL ROAD, INTO ALBERT STREET, RIGHT INTO CRADDOCK STREET TO TAXI RANK IN CRADDOCK STREET GEORGE AND RETURN ALONG THE SAME ROUTE. 752 THEMBALETHU - GEORGE

FROM SANDKRAAL ROAD THEMBALETHU INTO SANKRAAL ROAD, LEFT INTO N2, LEFT AT CROSSING TO PICK 'N PAY THEN TO CHECKERS COURTNAY STREET FORWARD TILL FRIENDLY GROCER, RIGHT INTO WELLINGTON STREET TILL PALLOT DENNE OORD AND RETURN INTO COURTNAY STREET, RIGHT INTO YORK STREET, LEFT AT THE COURT THEN TO DROP OFF AT GAME RETURN TO YORK STREET, RIGHT INTO VICTORIA STREET, LEFT INTO CRADOCK STREET TO GEORGE TAXI RANK GEORGE AND RETURN ALONG THE SAME ROUTE.

P3 THEMBALETHU - ELLIOTDALE

FROM THEMBALETHU TAXI RANK TO SANDKRAAL ROAD, ONTO THE N2 VIA KNYSNA, VIA PLETTENBERG BAY, VIA HUMANSDORP, VIA PORT ELIZABETH, VIA GRAHAMSTOWN, VIA KING WILLIAM'S TOWN, VIA KOMGA, VIA BUTTERWORTH, VIA VIEGSVILLE, VIA UMQANDULI TO ELLIOTDALE TAXI RANK AND RETURN VIA SAME ROUTE. P4 THEMBALETHU - EAST LONDON

FROM THEMBALETHU TAXI RANK, TO SANDKRAAL ROAD, ONTO N2 VIA KNYSNA, VIA PLETTENBERG BAY, VIA HUMANSDORP, VIA PORT ALFRED PROCEED TO EAST LONDON ENTER BUFFALO STREET TURN LEFT TO EMTHINI TAXI RANK IN EAST LONDON AND RETURN BACK VIA THE SAME ROUTE. P5 THEMBALETHU - LADY FRERE

FROM THEMBALETHU TAXI RANK, TO SANDKRAAL ENTER ALBERT STREET TURN LEFT IN YORKS STREET VIA UNIONDALE, VIA WILLOWMORE, VIA ABERDEEN, VIA GRAAFF-REINET, VIA MIDDLEBERG, VIA CRADOCK, VIA TARKASTAD, VIA QUEENTOWNS TO LADY FRERE TAXI RANK AND RETURN BACK VIA SAME ROUTE. N61 GEORGE - UMTATA FROM THEMBALETHU TAXI RANK TO SANDKRAAL ROAD, ONTO N2, VIA KNYSNA, VIA PLETTENBERG BAY, VIA HUMANSDORP, VIA PORT ELIZABETH, VIA GRAHAMSTOWN, VIA KING WILLIAMS TOWN, VIA KOMGA, VIA BUTTERWORTH TO UMTATA TAXI RANK AND RETURN VIA THE SAME ROUTE. M4 GEORGE - GRAAFF-REINETT

FROM THEMBALETHU TAXI RANK, RIGHT INTO SANDKRAAL ROAD, CROSS TO ALBERT STREET, RIGHT INTO YORK STREET, LEFT INTO LANGENHOVEN ROAD CROSS TO N9 -UNIONDALE, VIA WILLOWMORE, VIA ABERDEEN, GRAAFF-REINET AND RETURN. M5 GEORGE - WHITTLESEA

FROM THEMBALETHU, RIGHT INTO SANDKRAAL ROAD, RIGHT AT N2 VIA KNYSNA, VIA PLETTENBERG BAY, VIA HUMANSDORP, VIA JEFFREYS BAY VIA PORT ELIZABETH VIA GRAHAMSTOWN VIA FORT BEAUFORT, VIA SEAMORE TO WHITTLESEA TAXI RANK AND RETURN.

M2 GEORGE - QUEENSTOWN

FROM THEMBALETHU TAXI RANK, RIGHT INTO SANDKRAAL ROAD ACROSS TO ALBERT STREET, RIGHT INTO YORK STREET, LEFT INTO LANGENHOVEN ROAD ACROSS TO N9 -UNIONDALE, WILLOWMORE, ABERDEEN, GRAAFF-REINET, MIDDLEBURG, RIGHT AT N10 TO CRADOCK PROCEED TO R61 TO QUEENSTOWN AND RETURN. 066 GEORGE TO CAPE TOWN / BELLVILLE

FROM THEMBALETHU TAXI RANK TURN RIGHT ONTO SANDKRAAL ROAD, TURN LEFT ON N2, TURN LEFT, VIA MOSSELBAY, VIA RIVERSDALE, VIA SWELLENDAM, VIA RIVIERSONDEREND, VIA GRABOUW, N2 ALONG ANDRIES PRETORIUS TO SOMERSET WEST RANK, DROP OFF ONLY, PROCEED ALONG N2, TURN INTO R300, TURN LEFT INTO STRAND (VOORTREKKER ROAD) AND PROCEED TO RANK TO BELLVILLE, DROP OFF AND PICK UP AND RETURN VIA THE SAME ROUTE. M3 GEORGE - PORT ELIZABETH

FROM THEMBALETHU, RIGHT INTO SANDKRAAL ROAD, RIGHT AT N2 VIA KNYSNA, VIA PLETTENBERG BAY, VIA HUMANDORPS, VIA JEFFREYS BAY, VIA UITENHAGE ROAD TO NBEKISH ROAD TO STRUANDALE ROAD TO DEK ROAD AND TO NJOLI AT PORT ELIZABETH AND RETURN.

OP.8381181. (2) XOLANI NORMAN MJAMBA ID NO 7105115649089. (3) DISTRICT: KNYSNA. POSTAL ADDRESS: 48 PETER STREET, KHAYELETHU, KNYSNA, 6570. (4) ADDITIONAL AUTHORITY, PERMIT NO. 1805970/2 FROM XOLANI NORMAN MJAMBA (13 X PASSENGERS, DISTRICT: KNYSNA). (5) 1 X 13 PASSENGERS. (6) THE CONVEYANCE OF TAXI PASSENGERS. (7) AUTHORITY:

Permit No. 1805970/2 ADDITIONAL AUTHORITY

SCHOLAR SERVICE

THE CONVEYANCE OF LEARNERS FROM THEIR PLACE OF RESIDENCE SITUATED IN KNYSNA TO THEIR RESPECTIVE SCHOOL NAMELY FRAAISIG PRIMARY SCHOOL AND KNYSNA SECONDARY SCHOOL AND RETURN. TIME TABLE

MORNINGS - 07H00-08H00 AFTERNOONS - 12H00-15H30 P10 KNYSNA - GEORGE

\_\_\_\_\_

FROM THE RANK IN NELSON STREET ONTO THE N2 TOWARDS GEORGE ONTO COURTWAY STREET LEFT INTO MEADE STREET RIGHT INTO DONNERAILLE SQUARE, DROP OFF ONLY AND RETURN ALONG THE SAME ROUTE. P24 KNYSNA - PLETTENBERG BAY

FROM TAXI RANK IN NELSON STREET, KNYSNA ALONG THE N2 TO PLETTENBERG BAY, TURN OFF FOR KWANOKUTHULA, RIGHT TO SHUBA STREET DROP OFF IN KWANOKUTHULA

TAXI RANK AND RETURN TO KNYSNA WITH THE SAME ROUTE, NO PASSENGERS TO BE PICKED UP, ONLY DROP OFF AND RETURN ALONG THE SAME ROUTE. T88 KNYSNA - KHAYELITSHA, SITE B

FROM SANLAM TAXI RANK IN KNYSNA TURN LEFT JOIN N2 VIA SEDGEFIELD VIA WILDERNESS VIA GEORGE VIA MOSSELBAY VIA ALBERTINIA VIA RIVERSDALE VIA SWELLENDAM VIA RIVIERSONDEREND VIA SOMERSET WEST AND PROCEED TO KHAYALITSHA TAXI RANK, SITE B, DROP OFF AND RETURN. W42 KNYSNA - SEDGEFIELD

FROM KNYSNA TAXI RANK IN NELSON STREET ONTO N2 TO SEDGEFIELD TAXI RANK IN VINK STREET AND RETURN. N14 KNYSNA - KING WILLIAMS TOWN

FROM THE TAXI RANK TO NELSON STREET, TURN RIGHT AT THE ROBOT, TURN RIGHT AGAIN OUT OF TOWN, ON N2, VIA PLETTENBERGBAY, VIA HUMANSDORP, PORT ELIZABETH, GRAHAMSTOWN, PEDDIE AND KING WILLIAMS TOWN, DROP OFF AT THE RANK IN KING WILLIAMS TOWN, COME BACK TO PORT ELIZABETH, LOAD AT THE RANK AND RETURN TO KNYSNA.

P81 KNYSNA SANLAM TAXI RANK - EAST LONDON

FROM SANLAM TAXI RANK IN KNYSNA JOIN THE N2 VIA PLETTENEBRG BAY VIA HUMANSDORP VIA JEFFREYS BAY VIA PORT ELIZABETH VIA PORT ALFRED PROCEED TO EAST LONDON TAXI RANK DROP OFF. P82 KNYSNA SANLAM RANK - KEISKAMAHOEK

FROM SANLAM TAXI RANK IN KNYSNA JOIN THE N2 PASS PLETTENBERG BAY PASS HUMANSDORP PASS JEFFREYS BAY PASS PORT ELIZABETH PASS GRAHAMSTOWN PASS FORT BEAUFORT PASS ALICE PASS MIDDLEDRIFT PASS DEBENEK TURN LEFT PASS NTABAKANDODA AND PROCEED TO KEISKAMAHOEK TAXI RANK DROP OFF. P83 KNYSNA SANLAM TAXI RANK - QUEENSTOWN

FROM SANLAM TAXI RANK IN KNYSNA JOIN N2 PASS PLETTENBERG BAY PASS HUMANSDORP PASS JEFFREYS BAY PASS PORT ELIZABETH PASS GRAHAMSTOWN PASS FORT BEAUFORT PASS SEYMOUR PASS WHITTLESEA PROCEED TO QUEENSTOWN TAXI RANK DROPP OFF.

P84 SANLAM TAXI RANK TO LUSIKISIKI

\_\_\_\_\_

FROM SANLAM TAXI RANK IN KNYSNA TURN LEFT TO JOIN N2 VIA PLETTENBERG BAY VIA HUMANSDORP VIA JEFFREYS BAY VIA PORT ELIZABETH VIA GRAHAMSTOWN VIA PEDDIE VIA KING WILLIAMS TOWN VIA KOMGA VIA BUTTERWORTH VIA IDUTYWA VIA UMTATA VIA LIBODE VIA PORT ST. JOHNS PROCEED TO LUSIKISIKI TAXI RANK DROP OFF.

P85 KNYSNA SANLAM TAXI RANK - UMTATA

FROM SANLAM TAXI RANK IN KNYSNA TURN LEFT TO JOIN THE N2 PASS PLETTENBERG BAY PASS HUMANSDORP PASS JEFFREYS BAY PASS GRAHAMSTOWN PASS FORT BEAUFORT PASS CATHCART PASS COFIMVABA PASS ENGCOBO PROCEED TO UMTATA TAXI RANK DROP OFF.

P86 KNYSNA SANLAM TAXI RANK - PORT ELIZABETH

FROM SANLAM TAXI RANK IN KNYSNA TURN LEFT TO N2 VIA PLETTENBERG BAY VIA HUMANSDORP VIA JEFFREYS BAY PROCEED TO PORT ELIZABETH TURN LEFT TO STRUANDALE ROAD TO DAKU ROAD TO NJOLI SQUARE TAXI RANK DROP OFF. U46 SANLAM TAXI RANK - MATATIELE

FROM SANLAM TAXI RANK IN KNYSNA TURN LEFT JOIN N2 PASS PLETTENBERG BAY PASS HUMANSDORP PASS JEFFREYS BAY PASS PORT ELIZABETH PASS FORT BEAUFORT PASS SEYMOUR PASS WHITTLESEA PASS QUEENSTOWN PASS LADY FRERE PASS CALA PASS ELLIOT PASS UGIE PASS MACLEAR PASS MOUNT FLETCHER AND PROCEED TO MATATIELE DROP - OFF AND PICK- UP AND RETURN ALONG THE SAME ROUTE. U47 SANLAM TAXI RANK - QUMBU FROM SANLAM TAXI RANK IN KNYSNA TURN LEFT JOIN N2 PASS PLETTENBERG BAY PASS HUMANSDORP PASS JEFFREYS BAY PASS PORT ELIZABETH PASS GRAHAMSTOWN PASS PEDDIE PASS KING WILLIAMS TOWN PASS KOMGA PASS BUTTERWORTH PASS IDUTYWA PASS UMTATA PASS TSOLO PROCEED TO QUMBU DROP-OFF AND PICK- UP AND RETURNALONG THE SAME ROUTE. U48 SANLAM TAXI RANK - ELLIOT

### -----

FROM SANLAM TAXI RANK IN KNYSNA TURN RIGHT JOIN N2 PASS WILDERNESS PASS GEORGE PASS UNIONDALE PASS WILLOWMORE PASS ABERDEEN PASS GRAAF REINET PASS CRADOCK PASS TARKASTAD PASS QUEENSTOWN PASS LADY FRERE PASS CALA PROCEED TO ELLIOT DROP-OFF AND PICK-UP AND RETURN ALONG THE SAME ROUTE. V64 KNYSNA - JOHANNESBURG

FROM SANLAM TAXI RANK IN KNYSNA VIA SEDGEFIELD VIA GEORGE VIA OUDTSHOORN VIA DE RUST VIA BEAUFORT WEST VIA COLESBURG VIA BLOEMFONTEIN VIA WELKOM VIA KROONSTAD TO JOHANNESBURG PARK STATION TAXI RANK. DROP OFF AND PICK UP AND RETURN ALONG THE SAME ROUTE. 867 KNYSNA - KNYSNA

FROM TAXI RANK AT KNYSNA TO POINTS WITHIN THE MUNICIPAL AREA OF KNYSNA AND RETURN.

P80 KNYSNA SANLAM TAXI RANK - CAPE TOWN

FROM SANLAM TAXI RANK IN KNYSNA JOIN THE N2 VIA SEDGEFIELD VIA WILDERNESS VIA GEORGE VIA MOSSEL BAY VIA ALBERTINA VIA RIVERSDALE VIA SWELLENDAM VIA RIVIERSONDEREND VIA SOMERSET WEST PROCEED TO CAPE TOWN TAXI RANK DROP OFF, NYANGA TAXI RANK DROP OFF, KHAYELITHSA RANK DROP OFF AND BELLVILLE TAXI RANK DROP OFF AND COME BACK SAME ROUTE. U49 SANLAM TAXI RANK - LADY FRERE

FROM SANLAM TAXI RANK IN KNYSNA TURN RIGHT JOIN N2 PASS WILDERNESS PASS GEORGE PASS UNIONDALE PASS WILLOWMORE PASS ABERDEEN PASS GRAAFF-REINET PASS CRADOCK PASS TARKASTAD PASS QUEENSTOWN PROCEED TO LADY FRERE DROP-OFF AND PICK-UP AND RETURN ALONG THE SAME ROUTE.

OP.8381474. (2) MO NGUTYANA MO ID NO 6705051417085. (3) DISTRICT: MOSSELBAAI. POSTAL ADDRESS: 106 NDIBANISO STREET, ELANGENI KWANONQABA, MOSSEL BAY, 6500. (4) NEW APPLICATION. (5) 1 X 15 PASSENGERS. (6) THE CONVEYANCE OF TAXI PASSENGERS. (7) AUTHORITY: MINIBUS TAXI-TYPE SERVICE

## N1 MOSSEL BAY - STERKSPRUIT

FROM MOSSEL BAY TAXI RANK MAYIXHALE STREET, KWANONQABA RANK, LEFT IN LOUIS FOURIE ROAD, LEFT INTO LINK ROAD ONTO N2 OFF-RAMP, GEORGE AIRPORT (MR347), JOIN TR101 TO BLANCO AND PROCEED WITH N9, UNIONDALE, WILLOWMORE, ABERDEEN, GRAAFF-REINETTE, MIDDELBURG, TURN LEFT JOIN R61, TO STEYNBURG, PROCEED STRAIGHT AND TURN LEFT, BURGERSDORP, ALIWAL NORTH, TURN LEFT, LADY GREY, TURN LEFT TO STERKSPRUIT AND RETURN, SUBJECT TO THE CONDITION THAT NO PASSENGERS ARE TO BE PICKED UP AFTER LEAVING MOSSEL BAY AND ON THE RETURN JOURNEY THAT NO PASSENGERS ARE TO BE SET DOWN BEFORE REACHING MOSSEL BAY.

OP.8382261. (2) DAVIDS JOSEPH J ID NO 6405195180083. (3) DISTRICT: SWELLENDAM. POSTAL ADDRESS: COOPERSTRAAT 87, SWELLENDAM, 6740. (4) NEW APPLICATION. (5) 1 X 14 PASSENGERS. (6) THE CONVEYANCE OF OTHER. (7) AUTHORITY: CHARTER SERVICE

FROM PICK UP POINTS WITHIN A RADIUS OF 35 KILOMETRES FROM PLACE OF BUSINESS SITUATED AT 87 COOPER STREET, SWELLENDAM TO POINTS WITHIN THE REPUBLIC OF SOUTH AFRICA AND RETURN. MINIBUS SERVICE

-----

F62 SWELLENDAM - SWELLENDAM

FROM TAXI RANK AT VOORTREKKER STREET SWELLENDAM TO SURROUNDING SUBURBS IN SWELLENDAM AND RETURN. H80 SWELLENDAM - SWELLENDAM

------

VANAF HIGHSTRAAT 3, SWELLENDAM AF IN LEEUBEKKIESTRAAT, OP IN PRONKERTJIESTRAAT AF TOT IN AANDBLOMSTRAAT IN DIESELFDE RIGTING OP TOT IN SONNEBLOMSTRAAT WEER REGS TOT IN ANGELIERSTRAAT WEER REGS TOT AF IN VIJOOLTJIESSTRAAT AF IN VIJOOLTJIE OM TOT IN GOUSBLOMSTRAAT WEER OP MET LEEUBEKKIESTRAAT TOT IN ARONSKELKSTRAAT AF IN ARONSKELKSTRAAT, REGS IN ANGELIERSTRAAT, LINKS TOT IN VIJOOLTJIESTRAAT EN REGS IN PAKKERTJIESTRAAT OM TOT IN COSMOSSTRAAT WEER REGS IN DIE MIDDEL VAN COSMOSSTRAAT UIT MET KAPPERTJIESTRAAT TOT IN PETUNIASTRAAT AF IN PETUNIASTRAAT TOT LINKS IN VYGIELAANSTRAAT IN OP DIE EINDE VAN VYGIELAANSTRAAT. DAN WEER REGS TOT IN GAZANIASTRAAT, GAZANIASTRAAT AF REGS TOT IN EIRESIENKELSTRAAT OM IN EIRENSIENKELSTRAAT TOT LINKS IN LELIESTRAAT. LELIESTRAAT OP EN REGS TOT IN GAZANIASTRAAT WEER REGS IN PETUNIASTRAAT WEER REGS IN SONNEBLOM DAN LINKS TOT IN QUEENSTRAAT OM IN QUEENSTRAAT AF IN HIGHSTRAAT TOT IN DELPHINIUMSTRAAT AF IN DELPHINIUMSTRAAT TOT REGS IN ERIKSTRAAT, REGS OM TOT WEER REGS IN FREEZIASTRAAT UIT BY GAZIANASTRAAT TOT IN ANNEMOONSTRAAT WEER ANNEMOONSTRAAT OM TOT IN BONTEBOKSTRAAT WEER OP IN BONTEBOKSTRAAT, LINKS IN DELPHINIUMSTRAAT EN REGS TOT IN DALIASTRAAT OM IN DALIASTRAAT TOT IN DAFEDOLSTRAAT, DAFEDOLSTRAAT UIT TOT WEER IN DELPHINIUMSTRAAT, WEER REGS TOT IN BONTEBOKSTRAAT, DAN WEER BONTEBOKSTRAAT, LINKS TOT IN RINGSTRAAT WEER RINGSTRAAT TOT IN HOPPELIESTRAAT, DAN WEER HOPPELIESTRAAT OM REGS TOT IN PALMSTRAAT, WEER IN PALMSTRAAT UIT WEER IN RINGSTRAAT, REGS AF DAN WEER LINKS OP TOT IN NERINASTRAAT OP IN NERINA- EN ALWYNSTRAAT UIT TOT IN ROOSSTRAAT WEER ROOSSTRAAT UIT TOT IN PROTEALAANSTRAAT DAN WEER OP IN BOXELAAN OM TOT IN AKASILAANSTRAAT DAN WEER AF TOT LINKS IN DAISASTRAAT WEER DAISASTRAAT AF TOT IN BONTEBOKSTRAAT, LINKS DAN WEER REGS IN REISIEBAANSTRAAT, DAN LINKS IN TOT BY MAYSTRAAT WEER AF IN MAYSTRAAT TOT REGS IN SEPTEMBERSTRAAT, WEER AF TOT OM IN WILLIAMSTRAAT TOT WEER BO TOT IN MAYSTRAAT, WEER OP IN MAYSTRAAT TOT REGS IN SEPTEMBERSTRAAT, WEER REGS TOT IN MAYERSTRAAT, DAN WEER MAYERSTRAAT AF TOT IN RESIEBAANSTRAAT, WEER IN REISIEBAANSTRAAT TOT REGS EN LINKS IN BY SOUFOUTJIESTRAAT, DAN WEER LINKS ONDER TOT BY SIEGELAARSTRAAT, WEER UIT BY SIEGELAAR TOT REGS BY TREURSTRAAT IN EN WEER OP IN MAYSTRAAT, DAN REGS IN SEPTEMBERSTRAAT DAN WEER LINKS IN PEKEURSTRAAT TOT IN REISIEBAANSTRAAT, DAN LINKS BY THEUNNISEN TOT WEER IN REISIEBAANSTRAAT TOT IN STASIESTRAAT, LINKS TOT IN COOPERSTRAAT, WEER IN COOPERSTRAAT AF TOT IN VOORTREKKERSTRAAT TOT BY TOMLINSON, SPAR, SWELLENDAM EN TERUG. 861 SWELLENDAM - COOPER STRAAT SWELLENDAM

VANAF TAXI STAANPLEK TE SPAR IN HOOFSTRAAT SWELLENDAM, REGS IN VOORTREKSTRAAT, LINKS IN STASIESTRAAT, REGS IN COOPERSTRAAT SWELLENDAM EN TERUG OOR DIESELFDE ROETE. 990 SWELLENDAM - SUURBRAAK

VANAF STAANPLEK TE SPAR PRIVAATGROND VOORTREKKERSTRAAT SWELLENDAM, LANGS

VOORTREKKERSTRAAT NA N2 AANSLUITING TOT BY SUURBRAAK AFRIT, DRAAI IN SUURBRAAK PAD TOT BY HOOSTRAAT SUURBRAAK EN TERUG OOR DIESELFDE ROETE. L55 BUFFELSJAG RIVER - SWELLENDAM

VANAF DU TOITSRUS 174 ALAN THOMPSON STR. BUFFELSJAGRIVERRY STOUTSTRAAT OP EN KOM WEER IN SMITH STRAAT AF RY OP IN YOUNG STRAAT KOM WEER IN ALAN THOMPSON STRAAT RY IN UREN STRAAT KOM AF IN JANSEN STRAAT RY IN CECILE DU TOIT STRAAT KOM AF IN JONKERS STRAAT EN RY OP IN LUCKS STRAAT EN IN BUSCH STRAAT. DRAAI OM IN BUSH STRAAT EN RY WEER OP IN DU TOIT STRAAT. DRAAI AF IN PIETERSEN STRAAT EN RY WEER OP IN JONKER STRAAT, DRAAI OP IN JACOBS STRAAT RY IN DU TOIT STRAAT OP TOT IN TITUS STRAAT, DRAAI OM IN TITUS STRAAT EN RY DU TOITS STRAAT OP IN CECILE STRAAT DRAAI IN OLEDALE PAD EN RY TOT IN REV. C. MARRETT EN RY REV. RL. ARENDSE STRAAT AF EN WEER OP BISHOP D. DAMAND STRAAT EN DRAAI IN REV. AC. LLOYD STRAAT AF DRAAI OM IN REV.AC.

LLOYD STRAAT EN RY OP IN REV. RL. ARENDSE STRAAT DRAAI IN REV. C. MARRET STRAAT AF, DRAAI OP IN REV. JORDAAN STRAAT. DRAAI OM IN REV JORDAAN STRAAT EN RY TOT IN REV.C. MARRETT STRAAT DRAAI IN OLIVEDALE PAD IN. RY TOT IN N2 NA SWELLENDAM VOORTREKKERSTRAAT AF TOT BY SPAR SWELLENDAM EN WEER OP DIESELFDE ROETE TERUG.

OP.8383625. (2) HOFFMAN ZELDA Z ID NO 5712270119089. (3) DISTRICT: WELLINGTON. POSTAL ADDRESS: 1 SURING STREET, HILLCREST, WELLINGTON, 7655. (4) ADDITIONAL AUTHORITY, PERMIT NO. 1818360/1 FROM HOFFMAN ZELDA Z (13 X PASSENGERS, DISTRICT: WELLINGTON). (5) 1 X 13 PASSENGERS. (6) THE CONVEYANCE OF OTHER. (7) AUTHORITY:

Permit No. 1818360/1 ADDITIONAL AUTHORITY

CHARTER SERVICE

FROM PICK UP POINTS WITHIN A RADIUS OF 50 KILOMETRES FROM PLACE OF BUSINESS WHICH IS SITUATED AT NO 1 SURRING STREET WELLINGTON TO POINTS WITHIN THE REPUBLIC OF SOUTH AFRICA AND RETURN ALONG THE SAME ROUTE. STAFF SERVICE

THE CONVEYANCE OF STAFF FROM THEIR RESIDENCES WHICH IS SITUATED IN WELLINGTON AND PAARL TO THEIR RESPECTIVE PLACE OF EMPLOYMENT NAMELY LEBOMBO COMPANY, PAARL MALL, CLICKS PHARMACY AND CAPE JEWEL AND RETURN. TIME TABLE

MORNING 04H30 - 06H00 AFTERNOON 18H00 - 22H00 SCHOLAR SERVICE

-----

THE CONVEYANCE LEARNERS FROM THEIR RESIDENCES WHICH IS SITUATED IN MBEKWENI, PAARL, NEWTOWN, WELLINGTON TO THEIR RESPECTIVE SCHOOLS NAMELY HUGENOT HIGH SCHOOL AND HUGO RUST HIGH SCHOOL AND RETURN ALONG THE SAME ROUTE. TIME TABLE

------MORNING 05H30 - 08H00 AFTERNOON 15H00 - 17H00

OP.8383641. (2) MHLEBI ODWA O O ID NO 9007185528086. (3) DISTRICT: CAPE TOWN. POSTAL ADDRESS: 88 FAIRMOUNT VIEW, PUNTERS WAY, KENILWORTH, 7708. (4) NEW APPLICATION. (5) 1 X 13 PASSENGERS. (6) THE CONVEYANCE OF OTHER. (7) AUTHORITY: STAFF SERVICE

THE CONVEYANCE OF STAFF FROM THEIR RESIDENCES WHICH IS SITUATED IN SAMORA MACHEL, GUGULETHU, PHILLIPI, NYANGA EAST, KHAYELITSHA SITE B AND C TO THEIR RESPECTIVE PLACE OF EMPLOYMENT NAMELY H&O STAFF TRANSPORTATION DROP OFF LOCATION WILL VARY, IT WILL DEPEND ON THE LOCATION WHERE THE PROJECT IS LOCATED, BUT IT WILL BE WITHIN CAPE TOWN. SCHOLAR SERVICE

PICK UP STUDENTS AT SAMORA MACHEL & PHILLIPI MONDAYS TO FRIDAYS BETWEEN 15H30 20H30PM DROP THEM OFF AT CAPE TOWN (CPUT) FOR EVENING CLASSES PICK AND DROP OFF ON SATURDAYS BETWEEN 07H30AM - 11H30AM. THERE WILL BE INSTANCES WHERE A SPECIAL TRIP WILL REQUIRED FOR OPEN DAYS AT VARIOUS VARSITIES, UCT, CPUT, UWC AND STELLENBOSCH UNIVERSITY.

OP.8383686. (2) VAUGHAN WILLIAM STEPHEN WS ID NO 7505065283088. (3) DISTRICT: PAARL. POSTAL ADDRESS: SEDERBERG STREET 8, CATERVILLE, WELLINGTON, 7655. (4) NEW APPLICATION. (5) 1 X 15 PASSENGERS. (6) THE CONVEYANCE OF OTHER. (7) AUTHORITY:

### CHARTER SERVICE

FROM PICK UP POINTS WITHIN A RADIUS OF 50 KILOMETRES FROM PLACE OF BUSINESS WHICH IS SITUATED AT 8 SEDERBERG STREET CARTERVILLE, WELLINGTON 7655 TO POINTS WITHIN THE REPUBLIC OF SOUTH AFRICA AND RETURN ALONG THE SAME ROUTE. STAFF SERVICE

THE CONVEYANCE OF STAFF FROM THEIR RESIDENCES WHICH IS SITUATED IN WELLINGTON, NEWTOWN, FRANSCHOEK, PAARL, MBEKWENI TO THEIR PLACE OF EMPLOYMENT NAMELY RHODES FOOD GROUP, LEBOMBO CAPE PROPERTIES, VELO TANK MANUFACTURES, CAD AND RETURN. TIME TABLE

MORNING 04H00 - 06H00 AFTRENOON 19H00 - 23H00 SCHOLAR SERVICE

THE CONVEYANCE OF LEARNERS FROM THEIR RESIDENCES WHICH IS SITUATED IN MBEKWENI, WELLINGTON, NEWTOWN, PAARL TO THEIR RESPECTIVE SCHOOLS NAMELY WELLINGTON HIGH SCHOOL, VAN WYKSVLEI PRIMARY SCHOOL, PAUW GEDENK PRIMARY SCHOOL, WELLINGTON PRIMARY SCHOOL, ST. ALBANS PRIMARY SCHOOL, WELTEVREDE SECONDARY SCHOOL AND RETURN. TIME TABLE

\_\_\_\_\_

MORNING 05H00 - 08H00 AFTERNOON 15H00 - 17H00

OP.8383868. (2) JEMAINE AMBROSE JEROMIAS ID NO 7405195338086. (3) DISTRICT: MOSSELBAAI. POSTAL ADDRESS: 65 STARLING STREET, EXTENTION 22, MOSSEL BAY, 6500. (4) NEW APPLICATION. (5) 1 X 14 PASSENGERS. (6) THE CONVEYANCE OF OTHER. (7) AUTHORITY: CHARTER SERVICE

FROM PICKUP POINTS WITHIN THE RADIUS OF 35 KILOMETRES FROM PLACE OF BUSINESS SITUATED AT THE MUNICIPALITY AREA OF MOSSELBAY TO POINTS WITHIN THE REPUBLIC OF SOUTH AFRICA AND RETURN. I58 MOSSEL BAY - GEORGE

FROM MARLIN STREET LEFT INTO BILL JEFFREY AVENUE RIGHT LOUIS FOURIE ROAD RIGHT ONTO N2 PROCEED TO KLEIN BRAKRIVER PROCEED TO GROOT BRAKRIVER PROCEED TO BLANCO TO GEORGE TO PACALTSDORP AND ALONG THE SAME ROUTE TO MOSSEL BAY. J76 MOSSEL BAY - CAPE TOWN

-----

FROM MIKEVA LONG DISTANCE RANK, MOSSEL BAY RIGHT INTO BILL JEFFREY DRIVE PROCEED RIGHT TO MOSSEL STREET PROCEED RIGHT TO LOUIS FOURIE DRIVE ONGOING ONTO THE N2 RIGHT INTO STASIE STREET, ALBERTINIA SHELL GARAGE LEFT TO STRASIE STREET RIGHT ONTO N2, RIVERSDALE RIGHT ONTO MAIN ROAD AND PROCEED TO POST OFFICE AND RETURN BACK ONTO N2 RIGHT TO EKSTEEN STREET AT BP GARAGE AT HEIDELBERG RIGHT TO EKSTEEN RIGHT ONTO N2 LEFT TO VLEIDAM STATION AT SLANGRIVER AND LEFT ONTO N2 RIGHT ONTO MAIN ROAD SUURBRAAK AND PROCEED TO POLICE STATION AND RIGHT AND RETURN ONTO N2 LEFT TO BP GARAGE LEFT ONTO N2 RIGHT TO SWELLENGREBEK HOTEL AT SWELLENDAM MAIN ROAD AND RETURN ONTO N2 LEFT TO MAIN ROAD AT CALEDON POST OFFICE AND RETURN ONTO N2 LEFT TO BOTRIVER HOTEL AT MAIN ROAD RIGHT AND RETURN TO N2 LEFT TO TOYOTA GARAGE AT SOMERSET WEST LEFT AND RETURN ONTO N2 ONGOING LEFT INTO STRAND STREET RIGHT INTO DARLING STREET PROCEED TO NG TRANSPORT CAPE TOWN STATION AND RETURN ALONG THE SAME ROUTE.

### SCHOLAR SERVICES

-----

THE CONVEYANCE OF SCHOLARS FROM THE RESIDENCES SITUATED AT EXTENSION 13 TO EXTENSION 8, MOSSEL BAY TO THEIR RESPECTIVE SCHOOLS NAMELY HILLCREST SECONDARY SCHOOL AND ERICA PRIMARY SCHOOL AND RETURN.

TIMETABLE

MORNINGS: 06H30 - 07H30 AFTERNOONS:13H00 - 14H30

OP.8384080. (2) MALIVIWE MATHAMBO ID NO 7703045829084. (3) DISTRICT: MOSSELBAAI. POSTAL ADDRESS: 6126 JOHNSON STREET, ASLA PARK, MOSSEL BAY, 6506. (4) NEW APPLICATION. (5) 1 X 15 PASSENGERS. (6) THE CONVEYANCE OF TAXI PASSENGERS. (7) AUTHORITY: 858 MOSSEL BAY - MOSSEL BAY

FROM THE TAXI RANK IN MOSSEL BAY TO POINTS WITHIN THE MUNICIPAL AREA OF MOSSEL BAY AND RETURN.

OP.8384175. (2) BRYAN NOEL N ID NO 5612255077080. (3) DISTRICT: WYNBERG. POSTAL ADDRESS: 174 CORNFLOWER STREET, BRIDGETOWN, 7764. (4) NEW APPLICATION. (5) 1 X 9 PASSENGERS. (6) THE CONVEYANCE OF OTHER. (7) AUTHORITY: SCHOLAR SERVICE

THE CONVEYANCE OF LEARNERS FROM THEIR RESIDENCES WHICH IS SITUATED IN BRIDGETOWN, SILVERTOWN, KEWTOWN TO THEIR RESPECTIVE SCHOOLS NAMELY ALEXANDER SINTON HIGH SCHOOL AND BELGRAVIA HIGH SCHOOL AND RETURN. TIME TABLE

MORNING 06H00 - 15H00 AFTERNOON 07H50 - 16H30

OP.8384181. (2) HAMSA ALI ABDULAHI AA ID NO CTR00510904. POSTAL ADDRESS: 26 WAGTAIL ROAD, SUNBIRD PARK, KUILSRIVER, 7507 (4) REPLACEMENT OF VEHICLE, PERMIT NO. 1839026/0 FROM HAMSA ALI ABDULAHI AA (22 X PASSENGERS, DISTRICT: BELLVILLE).

Permit No. 1839026/0 LEARNERS SERVICES

THE CONVEYANCE OF LEARNERS FROM THEIR PLACE OF RESIDENCES SITAUTED IN BELLVILLE, BELLVILLE SOUTH AND BELHAR TO THEIR RESPECTIVE SCHOOLS NAMELY BELHAR ISLAM PRIMARY SCHOOL, GOEIE HOOP PRIMARY SCHOOL AND KASSELVLEI PRIMARY SCHOOL AND RETURN ALONG THE SAME ROUTE. TIME TABLE:

MORNING 06H30 - 08H00 AFTERNOON 12H30 - 16H00

OP.8384251. (2) THEMBISILE ERIC TE ID NO 8507035792080. (3) DISTRICT: MOSSELBAAI. POSTAL ADDRESS: 23 MAWAWASTREET, KWANONQABA, MOSSEL-BAY, 6506. (4) NEW APPLICATION. (5) 1 X 15 PASSENGERS. (6) THE CONVEYANCE OF TAXI PASSENGERS. (7) AUTHORITY: 858 MOSSEL BAY - MOSSEL BAY

FROM THE TAXI RANK IN MOSSEL BAY TO POINTS WITHIN THE MUNICIPAL AREA OF MOSSEL BAY AND RETURN.

OP.8384262. (2) DYOSI AMOS MACEBO AM ID NO 6612225716089. (3) DISTRICT: BELLVILLE. POSTAL ADDRESS: 1203 ANANWABISI STREET, NEW CROSS ROADS, NYANGA, 7755. (4) ADDITIONAL AUTHORITY, PERMIT NO. 1858329/1 FROM DYOSI AMOS MACEBO AM (15 X PASSENGERS, DISTRICT: BELLVILLE). (5) 1 X 15 PASSENGERS. (6) THE CONVEYANCE OF TAXI PASSENGERS. (7) AUTHORITY:

Permit No. 1858329/1 ADDITIONAL AUTHORITY

**4 BELLVILLE - MOWBRAY** 

FROM THE TAXI RANK AT BELLVILLE, RIGHT INTO CHARL MALAN STREET, RIGHT INTO BELRAIL ROAD, RIGHT INTO MODDERDAM ROAD WHICH BECOMES DUINEFONTEIN ROAD, RIGHT INTO KLIPFONTEIN ROAD, ALONG KLIPFONTEIN ROAD WHICH BECOMES DURBAN ROAD TO TAXI RANK AT MOWBRAY RAILWAY STATION AND RETURN ALONG THE SAME ROUTE. 40 BELLVILLE - WALLACEDENE

FROM TAXI RANK AT BELLVILLE RAILWAY STATION, RIGHT INTO CHARL MALAN STREET, RIGHT INTO VOORTREKKER ROAD, LEFT INTO OLD PAARL ROAD PAST BRACKENFELL, NORTHPINE, SCOTTSDENE TO WALLACEDENE TURN-OFF TO TAXI RANK WALLACEDENE AND RETURN ALONG THE SAME ROUTE. 405 BELLVILLE - BLOEKOMBOS

FROM BELLVILLE TAXI RANK BELLVILLE, INTO CHARL MALAN STREET, RIGHT INTO VOORTREKKER ROAD, LEFT INTO OLD PAARL ROAD, RIGHT INTO BOTFONTEIN ROAD, LEFT INTO BOESAK STREET, RIGHT INTO FIRST GATE AT WALLACEDENE, INTO SECOND GATE AT BLOEKOMBOS AND RETURN ALONG THE SAME ROUTE. 175 BELLVILLE - EVERSDAL

FROM TAXI RANK IN BELLVILLE, INTO CHARL MALAN STREET, RIGHT INTO VOORTREKKER ROAD, LEFT WITH OLD PAARL ROAD, LEFT INTO BILL BEZUDENHOUT AVE, RIGHT INTO SUIKERBOSSIE STREET, LEFT INTO OLD OAK ROAD, RIGHT INTO PANORAMA ROAD, LEFT INTO MOUNTAINVIEW, RIGHT INTO EDELWEIS STREET, RIGHT INTO KENDAL ROAD, RIGHT INTO SONDAL CROSS EVERSDAL ROAD INTO MOPANIE STREET, LEFT INTO BETHANIE STREET, RIGHT INTO VYEBOOM STREET, EVERSDAL AND RETURN AS FOLLOW: RIGHT INTO HEBRON STREET CROSS EVERSDAL ROAD, INTO CHANTELEUR CROSS MOUNTANVIEW INTO PANORAM ROAD CROSS OLD PAARL ROAD, INTO SONNEBLOM STREET, LEFT INTO BILL BEZUIDENHOUT, RIGHT INTO OLD PAARL ROAD, RIGHT INTO VOORTREKKER ROAD, LEFT INTO CHARL MALAN STREET TO TAXI RANK IN BELLVILLE RAILWAY STATION.

P56 BELLVILLE - VREDEKLOOF

FROM BELLVILLE PUBLIC TRANSPORT INTERCHANGE, BELLRAIL ROAD, LEFT MODDERDAM ROAD, RIGHT VOORTREKKER ROAD, LEFT INTO OLD PAARL, LEFT INTO BILL BEZUIDENHOUT, RIGHT INTO SUIKERBOSSIE ROAD, LEFT INTO OLD OAK, RIGHT INTO EVERSDAL/STELLENRYK, RIGHT INTO DE BRON, RIGHT INTO VREDEKLOOF, LEFT INTO BOULEVARD ROAD, RIGHT INTO DE BRON ROAD AND RETURN ALONG THE SAME ROUTE. **1 BELLVILLE - DURBANVILLE** 

FROM TAXI RANK AT BELLVILLE, LEFT INTO STATION ROAD, RIGHT INTO DURBAN ROAD WHICH BECOMES WILLIE VAN SCHOOR ROAD, LEFT INTO BILL BEZUIDENHOUT ROAD, RIGHT INTO TYGER VALLEY CENTRE, RIGHT INTO OLD OAK ROAD, LEFT INTO DURBANVILLE ROAD, RIGHT INTO WELLINGTON ROAD, LEFT INTO NEW STREET, RIGHT INTO DURBANVILLE TAXI RANK AND RETURN ALONG THE SAME ROUTE. 601 BELLVILLE - WELGEMOED

FROM TAXI RANK AT BELLVILLE, INTO STATION ROAD, RIGHT INTO DURBAN ROAD, LEFT INTO AJ WEST ROAD, LEFT INTO MARKET STREET, RIGHT INTO LANDROS STREET, LEFT INTO VOORTREKKER ROAD, RIGHT INTO LINCOLN AVENUE, LEFT INTO FRANS CONRADIE DRIVE, RIGHT INTO MIKE PIENAAR DRIVE, LEFT AT KARL BREMER TO DROP-OFF AND PICK-UP, LEFT INTO MIKE PIENAAR, INTO JIP DE JAGER DRIVE, RIGHT INTO VAN RIEBEECKHOF ROAD TO WELGEDACHT, WELGEMOED TO DROP-OFF AND PICK-UP ONLY AND RETURN ALONG THE SAME ROUTE. 602 BELLVILLE - WELGEMOED

FROM TAXI RANK AT BELLVILLE, INTO STATION ROAD, RIGHT INTO DURBAN ROAD, LEFT INTO AJ WEST ROAD, LEFT INTO MARKET STREET, RIGHT INTO LANDROS STREET, LEFT INTO VOORTREKKER ROAD, RIGHT INTO LINCOLN AVENUE, LEFT INTO HENDRIK VERVOED ROAD, RIGHT INTO JIP DE JAGER DRIVE, RIGHT INTO VAN RIEBEECKHOF ROAD TO WELGEDACHT, WELGEMOED TO DROP-OFF AND PICK-UP ONLY AND RETURN ALONG THE SAME ROUTE.

124 BELLVILLE - CAPE TOWN

FROM TAXI RANK IN SUID STREET BELLVILLE, RIGHT INTO CHARL MALAN STREET, LEFT INTO VOORTREKKER ROAD, ALONG VOORTREKKER ROAD THROUGH PAROW, GOODWOOD, MAITLAND AND SALT RIVER, INTO RUSSEL STREET, RIGHT INTO SIR LOWRY ROAD,

RIGHT INTO OSWALD PIROW STREET TO TOP DECK CAPE TOWN RAILWAY STATION CAPE TOWN AND RETURN ALONG THE SAME ROUTE. (DROP-OFF ONLY) F77 BELLVILLE - MITCHELLS PLAIN

FROM TAXI RANK IN BELLVILLE, INTO CHARL MALAN STREET, RIGHT INTO VOORTREKKER ROAD, RIGHT INTO R300, ALONG R300, LEFT INTO AZ BERMAN ROAD, RIGHT INTO IMPERIAL ROAD, RIGHT INTO FIRST AVENUE TO MITCHELLS PLAIN TAXI RANK MITCHELLS PLAIN AND RETURN ALONG THE SAME ROUTE. M42 BELLVILLE - EAST LONDON

FROM BELLVILLE VIA PAARL, WORCESTER, TOUWSRIVER, LAINGSBURG, LEEU GAMKA, BEAUFORT WEST, ABERDEEN, PEARSTON, SOMERSET EAST, COOKHOUSE, ADELAIDE, FORT BEAUFORT, ALICE, MIDDELDRIFT, KEISKAMMAHOEK, KING WILLIAM'S TOWN, BISHO TO EAST LONDON AND RETURN ALONG THE SAME ROUTE. G30 BELLVILLE - UMTATA

FROM TAXI RANK AT BELLVILLE IN CHARL MALAN STREET RIGHT INTO VOORTREKKER STREET LEFT ONTO R300 RIGHT ONTO N1 ALONG N1 PROCEED UNTIL BEAUFORT WEST RIGHT ONTO R61 ALONG R61 AND PROCEED UNTIL ABERDEEN LEFT ONTO R57 AND PROCEED UNTIL GRAAF-REINET RIGHT ONTO R62 ALONG R61 UNTIL TAXI RANK AT UMTATA AND RETURN ALONG THE SAME ROUTE. J23 BELLVILLE - EAST LONDON

FROM BELLVILLE TAXI RANK INTO CHARL MALAN, RIGHT VOORTREKKER ROAD, RIGHT R300, LEFT N2, PROCEED ON N2 PAST SOMERST WEST, GRABOUW, CALEDON, RIVIERSONDEREND, RIVERSDAL, MOSSEL BAY, GEORGE, KNYSNA, PLETTENBERG BAY, HUMANSDORP, PORT ELIZABETH, GRAHAMSTOWN ONTO R72, ALONG R72 TO TAXI RANK IN EAST LONDON AND RETURN ALONG THE SAME ROUTE. U59 BELLVILLE - MOORREESBURG

FROM BELLVILLE STATION TRANSPORT, LEFT INTO BELLRAIL ROAD, RIGHT CHARL MALAN, LEFT INTO VOORTREKKER ROAD, RIGHT INTO DURBAN ROAD, LEFT ONTO N1 OFF - RAMP ONTO N1 PROCEED STRAIGHT ALONG THE N1, RIGHT ONTO N7 OFF - RAMP ONTO THE N7 PROCEED STRAIGHT ALONG THE N7 TO MALMESBURY TO MOORREESBURG AND RETURN ALONG THE SAME ROUTE. K92 BELLVILLE - STELLENBOSCH

FROM BELLVILLE INTERCHANGE LEFT INTO MODDERDAM ROAD, RIGHT INTO VOORTREKKER ROAD, THAT BECOMES STRAND STREET, LEFT INTO LABELLA ROAD, RIGHT INTO BOTTELARY ROAD, RIGHT ONTO R304, JOINS BIRD ROAD, TO TAXI RANK AND RETURN ALONG THE SAME ROUTE. P51 BELLVILLE - LANGA

\_\_\_\_\_

FROM BELLVILLE TAXI RANK, CHARL MALAN STREET, LEFT VOORTREKKER ROAD, LEFT VANGUARD DRIVE, RIGHT TO LANGA TAXI RANK AND RETURN ALONG THE SAME ROUTE. K57 BELLVILLE - LOWER CROSS ROADS

FROM TAXI RANK AT BELLVILLE RIGHT INTO CHARL MALAN STREET RIGHT INTO BELLRAIL ROAD RIGHT INTO MODDERDAM ROAD LEFT INTO BORCHARDS QUARRY ROAD RIGHT INTO NY108 LEFT INTO OWEN ROAD LEFT ONTO M5 DRIVE PROCEED TO PHILLIPI NGULUBE ROAD LEFT SYMPHONY ROAD PROCEED RIGHT STOCK ROAD LEFT NGWEBEBA ROAD AND RETURN THE SAME ROUTE. Q56 BELLVILLE - LOWER CROSS ROADS

FROM BELLVILLE INTERCHANGE MODDERDAM ROAD LEFT STELLENBOSCH ROAD RIGHT TO M171 TO SYMPHONY WAY TURN LEFT NONDLWANA ROAD NTLOYIYA ROAD RIGHT QAQNZI STREET LEFT TO LOWER CROSS ROADS TAXI RANK. P72 BELLVILLE - SAMORA MACHELL

FROM BELLVILLE INTERCHANGE RIGHT INTO BELLRAIL ROAD, ROBERT SOBUKWE ROAD, LEFT INTO BORCHARDS QUARRY, RIGHT MILLER N5, RIGHT NY 6, LEFT NY 108, LEFT NY 1, RIGHT LANSDOWNE LEFT IN DUINEFONTEIN EXTENSION, LEFT INTO VANGUARD DRIVE, LEFT INTO OLIVER TAMBO DRIVE TO RANK AND RETURN ALONG THE SAME ROUTE. P73 BELLVILLE - GUGULETHU -------FROM BELLVILLE INTERCHANGE, RIGHT INTO BELLRAIL ROAD, MODDERDAM ROAD, LEFT

BORCHARDS QUARRY, RIGHT NY 5, NY 6, LEFT NY 108, LEFT NY 1 TO GUGULETHU TAXI RANK AND RETURN ALONG THE SAME ROUTE. P54 BELLVILLE - CAPE GATE MALL

FROM BELLVILLE PUBLIC TRANSPORT INTERCHANGE, RIGHT INTO CHARL MALAN LEFT VOORTREKKER RIGHT INTO DURBAN ROAD, RIGHT INTO N1, LEFT INTO OKAVANGO ROAD, RIGHT INTO CAPE GATE CENTRE AND RETURN ALONG THE SAME ROUTE. P55 BELLVILLE - TYGER VALLEY MALL VIA TYGER WATERFRONT

FROM BELLVILLE PUBLIC TRANSPORT INTERCHANGE, LEFT INTO BELLRAIL ROAD, RIGHT INTO CHARL MALAN, LEFT VOORTREKKER ROAD, RIGHT INTO DURBAN ROAD, LEFT INTO BILL BEZUIDENHOUT, RIGHT INTO FRANS CONRADIE, (DROP OFF ONLY AT WOODBRIDGE SHOPPING CENTRE AND TYGER WATERFRONT AREA, RIGHT INTO TYGER VALLEY MALL AND RETURN ALONG THE SAME ROUTE.

J33 BELLVILLE - CENTURY CITY VIA N1

FROM BELLVILLE TAXI RANK INTO SOUTH STREET, RIGHT INTO DURBAN ROAD, LEFT ONTO N1 FREEWAY, LEFT INTO SABLE ROAD, RIGHT INTO RATANGA ROAD AND RIGHT INTO CENTURY CITY TAXI RANK AND RETURN ALONG THE SAME ROUTE. F43 BELLVILLE - ATLANTIS

FROM TAXI RANK AT BELLVILLE RAILWAY STATION BELLVILLE, INTO SOUTH ROAD, RIGHT INTO DURBAN ROAD, ALONG DURBAN ROAD WHICH BECOMES WILLIE VAN SCHOOR ROAD, ALONG WILLIE VAN SCHOOR ROAD WHICH BECOMES DURBANVILLE ROAD, ALONG DURBANVILLE ROAD, AT CIRCLE IN DURBANVILLE INTO KOEBERG ROAD, INTO ADDERLEY STREET, INTO R304, ALONG R304 TO ATLANTIS, LEFT INTO REYGERSDAL ROAD, RIGHT INTO WESFLEUR CIRCLE, LEFT INTO TAXI RANK AT WESFLEUR ATLANTIS AND RETURN ALONG THE SAME ROUTE. Q74 BELLVILLE - CERES

QIT DELEVILLE - O

FROM BELLVILLE TAXI RANK CHARL MALAN ROAD, VOORTREKKER ROAD, R300, N1, KLAPMUTS ROAD TO WELLINGTON ROAD, R303 PAST HERMON, TULBAGH, WOLSELY TO CERES AND RETURN ALONG THE SAME ROUTE. DROP OFF ONLY. N73 BELLVILLE - DU NOON

FROM BELLVILLE TAXI RANK INTO CHARL MALAN LEFT INTO VOORTREKKER RIGHT INTO DURBAN ROAD INTO FRANS CONRADIE INTO MCINTYRE, INTO PLATTEKLOOF ROAD INTO POTSDAM INTO DU NOON TAXI RANK AND RETURN ALONG THE SAME ROUTE. R94 BELLVILLE - ROBERTSON

FROM BELLVILLE STATION TRANSPORT INTERCHANGE OFF BELLRAIL ROAD, LEFT INTO BELLRAIL ROAD, RIGHT INTO CHARL MALAN STREET, LEFT INTO VOORTREKKER ROAD, RIGHT INTO DURBAN ROAD (NO PICK UP & DROP OFFS) RIGHT ONTO N1 OFF-RAMP ONTO THE N1 VIA HOOG STREET, LEFT INTO HOOG STREET VIA WORCESTER VIA R60 RIGHT INTO ROBERTSON TAXI RANK AND RETURN ALONG THE SAME ROUTE. H56 BELLVILLE - HERMANUS

FROM TAXI RANK AT BELLVILLE CHARL MALAN STREET RIGHT INTO VOORTREKKER STREET RIGHT INTO R300 LEFT INTO N2 ALONG N2 TO SOMERSET WEST, GRABOUW, BOTRIVER LEFT INTO HAWSTON, ZWELIHLENA HERMANUS TAXI RANK AND RETURN ALONG THE SAME ROUTE. H57 BELLVILLE - WORCESTER

H57 BELLVILLE - WORGESTER

FROM TAXI RANK AT BELLVILLE LEFT INTO CHARL MALAN STREET RIGHT INTO VOORTREKKER STREET LEFT INTO R300 KUILSRIVER NATIONAL ROAD RIGHT N1 PASS PAARL TILL FIRST ROBOT TILL WORCESTER TURN RIGHT INTO BRANDWEG ROAD ALONG RABIE AVENUE LEFT INTO TULBACH STREET TILL TAXI RANK AT THE CORNER OF BARING AND TULBACH STREEET AT WORCESTER AND RETURN ALONG THE SAME ROUTE. K91 BELLVILLE - GEORGE

FROM BELLVILLE INTERCHANGE, RIGHT INTO VOORTREKKER ROAD, R300, N2, SOMERSET WEST, GRABOUW, CALEDON, HEIDELBERG, MOSSEL BAY TO GEORGE TAXI RANK AND RETURN ALONG THE SAME ROUTE. T7 BELLVILLE - STERKSPRUIT

FROM BELLVILLE STATION TRANSPORT INTERCHANGE OFF BELLRAIL ROAD, LEFT INTO BELLRAIL ROAD, RIGHT INTO CHARL MALAN STREET, LEFT INTO VOORTREKKER ROAD, RIGHT INTO DURBAN ROAD ( NO PICK UP AND DROP OFFS) RIGHT ONTO N1 OFF-RAMP ONTO THE N1, VIA PAARL, WORCESTER, LAINGSBURG, BEAUFORT WEST, THREE SISTERS, RICHMOND, HANOVER, VENTERSTAD, BURGERSDORP, ALIWAL NORTH TO STERKSPRUIT AND RETURN ALONG THE SAME ROUTE. T11 BELLVILLE - MATATIELE

FROM BELLVILLE STATION TRANSPORT INTERCHANGE OFF BELLRAIL ROAD, LEFT INTO BELLRAIL ROAD, RIGHT INTO CHARL MALAN STREET, LEFT INTO VOORTREKKER ROAD, RIGHT INTO DURBAN ROAD, (NO PICK UP AND DROP OFFS) RIGHT ONTO N1 OFF-RAMP ONTO N1, VIA PAARL, WORCESTER, LAINGSBURG, BEAUFORT WEST, THREE SISTERS, RICHMOND, HANOVER, MIDDELBURG, STEYNSBURG, MOLTENO, DORDRECHT, ELLIOT, UGIE, MACLEAR, MOUNT FLETCHER TO MATATIELE AND RETURN ALONG THE SAME ROUTE. T12 BELLVILLE - CALA

FROM BELLVILLE STATION TRANSPORT INTERCHANGE OFF BELLRAIL ROAD, LEFT INTO BELLRAIL ROAD, RIGHT INTO CHARL MALAN STREET, LEFT INTO VOORTREKKER ROAD, RIGHT INTO DURBAN ROAD, (NO PICK UP AND DROP OFFS) RIGHT ONTO N1 OFF-RAMP ONTO THE N1, VIA PAARL, WORCESTER, LAINGSBURG, BEAUFORT WEST, ABERDEEN, GRAAFF REINET, CRADOCK, TARKASTAD, QUEENSTOWN, LADY FRERE TO CALA AND RETURN ALONG THE SAME ROUTE.

T13 BELLVILLE - WILLOWVALE

FROM BELLVILLE STATIONTRANSPORT INTERCHANGE OFF BELLRAIL ROAD, LEFT INTO BELLRAIL ROAD, RIGHT INTO CHARL MALAN STREET, LEFT INTO VOORTREKKER ROAD, RIGHT INTO DURBAN ROAD, (NO PICK UP AND DROP OFFS) RIGHT ONTO N1 OFF-RAMP ONTO THE N1, VIA PAARL, WORCESTER, LAINGSBURG, BEAUFORT WEST, ABERDEEN, GRAAFF REINET, CRADOCK, TARKASTAD, QUEENSTOWN, COFIMVABA, TSOMO, NGQAMKWE, CENTANE TO WILLOWVALE AND RETURN ALONG THE SAME ROUTE. T3 BELLVILLE - MATATIELE

\_\_\_\_\_

FROM BELLVILLE STATION TRANSPORT INTERCHANGE OFF BELLRAIL ROAD, LEFT INTO BELLRAIL ROAD, RIGHT INTO CHARL MALAN STREET, LEFT INTO VOORTREKKER ROAD, RIGHT INTO DURBAN ROAD, (NO PICK UP AND DROP OFFS) RIGHT ONTO N1 OFF-RAMP ONTO THE N1 VIA PAARL, WORCESTER, LAINGSBURG, BEAUFORT WEST, ABERDEEN, GRAAFF REINET, MIDDELBURG, STEYNSBURG, MOLTENO,DORDRECHT, INDWE, ELLIOT, UGIE, MACLEAR, MOUNT FLETCHER TO MATATIELE AND RETURN ALONG THE SAME ROUTE. T4 BELLVILLE - MATATIELE

FROM BELLVILLE STATION TRANSPORT INTERCHANGE OFF BELLRAIL ROAD, LEFT INTO BELLRAIL ROAD, RIGHT INTO CHARL MALAN STREET, LEFT INTO VOORTREKKER ROAD, RIGHT INTO DURBAN ROAD, (NO PICK UP AND DROP OFFS) RIGHT ONTO N1 OFF-RAMP ONTO THE N1, VIA PAARL, WORCESTER, LAINGSBURG, BEAUFORT WEST, ABERDEEN, GRAAFF REINET, CRADOCK, TARKASTAD, QUEENSTOWN, LADY FRERE, CALA, ELLIOT, UGIE, MACLEAR, MOUNT FLETCHER TO MATATIELE AND RETURN ALONG THE SAME ROUTE. T5 BELLVILLE - UMTATA

FROM BELLVILLE STATION TRANSPORT INTERCHANGE OFF BELLRAIL ROAD, LEFT INTO BELLRAIL ROAD, RIGHT INTO CHARL MALAN STREET, LEFT INTO VOORTREKKER ROAD, RIGHT INTO DURBAN ROAD, (NO PICK UP AND DROP OFFS) RIGHT ONTO N1 OFF-RAMP ONTO THE N1, VIA PAARL, WORCESTER, LAINGSBURG, BEAUFORT WEST, ABERDEEN, GRAAFF REINET, MIDDELBURG, STEYNSBURG, CRADOCK, SADA, QUEENSTOWN, LADY FRERE, COFIMVABA, TSOMO, ENGCOBO, DORDRECHT, INDWE, UGIE, MACLEAR, TSOLO, QUMBU, MOUNT FRERE, MOUNT FLETCHER, MATATIELE, KOKSTAD, PEARSTON, ADELAIDE, FORT BEAUFORT, ALICE, PEDDIE, KING WILLIAMSTOWN, EAST LONDON, BUTTERWORTH, CENTANE, IDUTYWA, WILLOWVALE TO UMTATA AND RETURN ALONG THE SAME ROUTE. T6 BELLVILLE - KING WILLIAMS TOWN

#### \_\_\_\_\_

FROM BELLVILLE STATION TRANSPORT INTERCHANGE OFF BELLRAIL ROAD, LEFT INTO BELLRAIL ROAD, RIGHT INTO CHARL MALAN STREET, LEFT INTO VOORTREKKER ROAD, RIGHT INTO DURBAN ROAD, (NO PICK UP AND DROP OFFS) RIGHT ONTO N1 OFF-RAMP ONTO THE N1, VIA PAARL, WORCESTER, LAINGSBURG, BEAUFORT WEST, ABERDEEN, GRAAFF REINET, CRADOCK, TARKASTAD, QUEENSTOWN, CATHACART, STUTTERHEIM TO KING WILLIAMS TOWN AND RETURN ALONG THE SAME ROUTE. K90 BELLVILLE - KING WILLIAM'S TOWN

#### \_\_\_\_\_

FROM BELLVILLE - CHARL MALAN RIGHT VOORTREKKER ROAD LEFT R300 - RIGHT N1 PROCEED OVER N1 PAST PAARL, WORCESTER, DE DOORNS, TOUWSRIVER, LAINGSBURG, BEAUFORT WEST, RIGHT ONTO R61 PAST ABERDEEN, GRAAFF REINET, PROCEED PAST BEDFORD, ADELAIDE, FORT BEAUFORT, PROCEED OVER R63 TURN - LEFT HIGH STREET TO ALICE TAXI RANK. LEFT R63 TO KEISKAMMAHOEK TAXI RANK OPPOSITE POST OFFICE, PROCEED WITH R352 TO TANDALA, LEFT N2. PROCEED ALONG N2 RIGHT TO WELLINGTON STREET TO KING WILLIAM'S TOWN TAXI RANK AND RETURN ALONG THE SAME ROUTE.

**T8 BELLVILLE - LADY FRERE** 

FROM BELLVILLE SATION TRANSPORT INTERCHANGE OFF BELLRAIL ROAD, LEFT INTO BELLRAIL ROAD, RIGHT INTO CHARL MALAN STREET, LEFT INTO VOORTREKKER ROAD, RIGHT INTO DURBAN ROAD, (NO PICK UP AND DROP OFFS) RIGHT ONTO N1 OFF-RAMP ONTO THE N1, VIA PAARL, WORCESTER, LAINGSBURG, BEAUFORT WEST, ABERDEEN, GRAAFF REINET, CRADOCK, TARKASTAD, QUEENSTOWN TO LADY FRERE AND RETURN ALONG THE SAME ROUTE. T10 BELLVILLE - IDUTYWA

-----

FROM BELLVILLE STATION TRANSPORT INTERCHANGE OFF BELLRAIL ROAD, LEFT INTO BELLRAIL ROAD, RIGHT INTO CHARL MALAN STREET, LEFT INTO VOORTREKKER ROAD, RIGHT INTO DURBAN ROAD, (NO PICK UP AND DROP OFFS) RIGHT ONTO N1 OFF-RAMP ONTO THE N1, VIA PAARL, WORCESTER, LAINGSBURG, BEAUFORT WEST, ABERDEEN, GRAAFF REINET, CRADOCK, TARKASTAD, QUEENSTOWN, COFIMVABA, TSOMO, NGQAMAKWE, BUTTERWORTH TO IDUTYWA AND RETURN ALONG THE SAME ROUTE. V89 BELLVILLE - VREDENDAL

# FROM BELLVILLE STATION TRANSPORT INTERCHANGE OFF BELLRAIL ROAD, LEFT INTO BELLRAIL ROAD, RIGHT INTO CHARL MALAN STREET, LEFT INTO VOORTREKKER ROAD, RIGHT INTO DURBAN ROAD, (NO PICK UP & DROP OFFS) LEFT ONTO N1 OFF- RAMP ONTO THE N1, PROCEED ALONG THE N1 RIGHT ONTO N7 OFF-RAMP ONTO N7 PROCEED STRAIGHT ALONG THE N7 TOWARDS MALMESBURY, MOORREESBURG, PIKETBERG, CITRUSDAL, CLANWILLIAMS TOWN, KLAWER TO VREDENDAL AND RETURN ALONG THE SAME ROUTE.

**U61 BELLVILLE - BONNIEVALE** 

FROM BELLVILLE STATION TRANSPORT, LEFT INTO BELLRAIL ROAD, RIGHT CHARL MALAN, LEFT INTO VOORTREKKER ROAD, RIGHT INTO DURBAN ROAD, RIGHT ONTO N1 OFF - RAMP ONTO N1 PROCEED STRAIGHT ALONG THE N1 TO PAARL, WORCESTER, ROBERTSON PAST ASHTON TURN RIGHT TO BONNIEVALE AND RETURN ALONG THE SAME ROUTE.

**U64 BELLVILLE - DURBAN** 

## -----

FROM BELLVILLE STATION TRANSPORT, LEFT INTO BELLRAIL ROAD, RIGHT CHARL MALAN, LEFT INTO VOORTREKKER ROAD, RIGHT INTO DURBAN ROAD, RIGHT ONTO N1 OFF - RAMP ONTO N1 PROCEED STRAIGHT ALONG THE N1 TO PAARL, WORCESTER, LAINGSBURG, BEAUFORT WEST, RICHMOND, HANOVER, MIDDELBURG, STEYNSBURG, MOLTENO, DODRECHT, INDWE, ELLIOT, UGIE, MACLEAR, MOUNT FLETCHER, MATATIELE, KOKSTAD TO DURBAN AND RETURN ALONG THE SAME ROUTE. T16 BELLVILLE - PORT ELIZABETH FROM BELLVILLE STATION TRANSPORT INTERCHANGE OFF BELLRAIL ROAD, LEFT INTO BELLRAIL ROAD, RIGHT INTO CHARL MALAN STREET, LEFT INTO VOORTREKKER ROAD, RIGHT INTO DURBAN ROAD, ( NO PICK UP AND DROP OFFS ) RIGHT ONTO N1 OFF-RAMP ONTO THE N1, VIA PAARL, WORCESTER, ASHTON, SWELLENDAM, HEIDELBERG, GEORGE, KNYSNA, PLETTENBERG BAY TO PORT ELIZABETH AND RETURN ALONG THE SAME ROUTE. T14 BELLVILLE - UMTATA

FROM BELLVILLE STATION TRANSPORT INTERCHANGE OFF BELLRAIL ROAD, LEFT INTO BELLRAIL ROAD, RIGHT INTO CHARL MALAN STREET, LEFT INTO VOORTREKKER ROAD, RIGHT INTO DURBAN ROAD, ( NO PICK UP AND DROP OFFS) RIGHT ONTO N1 OFF-RAMP ONTO THE N1, VIA PAARL, WORCESTER, LAINGSBURG, BEAUFORT WEST, ABERDEEN, GRAAFF REINET, CRADOCK, TARKASTAD, QUEENSTOWN, COFIMVABA, TSOMO, NGQAMAKWE, CENTANE, WILLOWVALE, IDUTYWA, ELLIOTDALE, MQANDULI TO UMTATA AND RETURN ALONG THE SAME ROUTE.

N88 BELLVILLE - WORCESTER VIA ASHTON

FROM BELLVILLE INTERCHANGE, VOORTREKKER, RIGHT DURBAN ROAD VIA N1, PAARL, WORCESTER, ROBERTSON, MONTAGUE TO ASHTON TAXI RANK AND RETURN ALONG THE SAME ROUTE.

W96 BELLVILLE - NOMZAMO VIA N2 (R102)

FROM BELLVILLE PUBLIC TRANSPORT INTERCHANGE, RIGHT BELRAIL ROAD, PROCEED STRAIGHT ALONG BELRAIL ROAD, LEFT INTO DE LA HAYE AVENUE, RIGHT INTO STRAND ROAD (R102), WHICH BECOMES VAN RIEBEECK ROAD (R102), PROCEED STRAIGHT ALONG VAN RIEBEECK (R102), WHICH BECOMES OLD MAIN ROAD( 102), LEFT ONTO THE N2, PROCEED STRAIGHT ALONG THE N2, TURN RIGHT INTO HLATHI DRIVE, LEFT INTO MICHAEL STREET, PROCEED STRAIGHT ALONG MICHAEL STREET TO NOMZAMO PUBLIC TRANSPORT INTERCHANGE SITUATED C/O MICHAEL AND MANENGELE ROAD, INTERCHANGE AND RETURN ALONG THE SAME ROUTE, WITH CONDITION THAT NO PASSENGERS BE PICKED UP ALONG THE ROUTE. W97 BELLVILLE - NOMZAMO VIA N2, (R300)

FROM BELLVILLE PUBLIC TRANSPORT INTERCHANGE, RIGHT CHARL MALAN STREET, RIGHT INTO VOORTREKKER ROAD (R102), WHICH BECOME STRAND ROAD (R102), TURN RIGHT ONTO R300) OFF-RAMP ONTO KUILSRIVER ROAD (R300), PROCEED STRAIGHT ALONG KUILS RIVER ROAD (R300), LEFT ONTO THE N2, PROCEED STRAIGHT ALONG THE N2, TURN RIGHT INTO HLATHI DRIVE, LEFT INTO SOLOMON STREET. WHICH BECOMES MICHAEL STREET, PROCEED STRAIGHT ALONG MICHAEL STREET TO NOMZAMO PUBLIC TRANSPORT INTERCHANGE SITUATED C/O MICHAEL AND MANENGELE ROAD, INTERCHANGE AND RETURN ALONG THE SAME ROUTE.

OP.8384276. (2) TEMBELANI T ID NO 9007056272087. (3) DISTRICT: MOSSELBAAI. POSTAL ADDRESS: T94 NDANDA STREET, JOE SLOVO, MOSSEL-BAY, 6500. (4) NEW APPLICATION. (5) 1 X 7 PASSENGERS. (6) THE CONVEYANCE OF OTHER. (7) AUTHORITY: STAFF SERVICE

-----

THE CONVEYANCE OF EMPLOYEES FROM THEIR PLACE OF RESIDENCE IN KWA-NONQABA, LUTHULI TO THEIR PLACE OF EMPLOYMENT AT GARDEN ROUTE CASINO IN MOSSELBAY AND OK STORES IN MOSSELBAY AND RETURN. TIME TABLE

MORNINGS - 05H00-07H00 AFTERNOONS - 18H00-22H00 MINIBUS TAXI-TYPE SERVICE

X43 MOSSEL BAY - THEMBALETHU

FROM MOSSEL BAY LONG DISTANCE TAXI RANK RIGHT IN POWRIE STREET, RIGHT IN MONTAQUE STREET RIGHT IN CHURCH STREET LEFT IN GEORGE ROAD RIGHT IN LOUIS FOURIE ROAD LEFT IN LINK ROAD RIGHT ONTO THE N2 TO THEMBALETHU TAXI RANK AND RETURN ON THE SAME ROUTE.

# W84 MOSSEL BAY - PORT ELIZABETH (NORWICH RANK)

FROM MOSSEL BAY TAXI RANK JOIN N2 VIA GEORGE SMALL TOWNS AND VILLAGE / FARMS VIA WILDERNESS VIA SEDGEFIELD VIA KNYSNA VIA PLETTENBERG BAY VIA TSITSIKAMA VIA HUMANSDORP TO PORT ELIZABETH (NORWICH RANK) AND RETURN. X54 MOSSEL BAY - NJOLI

FROM MOSSEL BAY TAXI RANK INTO MARSH STREET TURN RIGHT INLOUIS FOURIE ROAD TURN LEFT IN LINK ROAD TURN RIGHT ONTO THE N2 VIA GEORGE, VIA WILDERNESS, VIA SEDGEFIELD, KNYSNA, VIA PLETTENBERG BAY VIA TSITSIKAMMA, VIA HUMANSDORP VIA JEFFREYS BAY, TO NJOLI TAXI RANK AND RETURN BACK ALONG THE SAME ROUTE. **X55 MOSSEL BAY - BEAUFORT WEST** 

FROM MOSSEL BAY TAXI RANK TURN RIGHT IN LOUIS FOURIE ROAD, JOIN THE R328 VIA BRANDWACHT VIA RUITER BOS VIA OUDTSHOORN, VIA DYSSEL DORP VIA DE RUST TO BEAUFORT WEST AND RETURN BACK ALONG THE SAME ROUTE. **U4 MOSSEL BAY - LADY FRERE** 

FROM MOSSEL BAY LONG DISTANCE TAXI RANK VIA N2, VIA GEORGE VIA UNIONDALE VIA WILLOWMORE VIA ABERDEEN VIA GRAAF REINETTE VIA CRADOCK VIA TARKASTAD VIA QUEENSTOWN TO LADY FRERE TAXI RANK AND RETURN ALONG THE SAME ROUTE. J9 MOSSELBAAI - OUDTSHOORN

FROM MOSSEL BAY TAXI RANK TURN RIGHT INTO MARSH STREET TURN RIGHT LOUIS FOURIE ROAD CROSS ROBINSEN PASS TURN RIGHT INTO VOORTREKKER STREET LEFT INTO ADDERLEY STREET LEFT INTO BOND STREET PROCEED UNTIL UNIE PLEIN TAXI RANK OUDTSHOORN AND RETURN ALONG THE SAME ROUTE. N2 MOSSEL BAY - UMTATA

FROM MOSSEL BAY TAXI RANK MAYIXHALE STREET, KWANONQABA RANK, LEFT IN LOUIS FOURIE ROAD, LEFT INTO LINK ROAD ONTO N2 OFF-RAMP, VIA GEORGE AIRPORT (MR347), JOIN TR101 TO BLANCO AND PROCEED WITH N9, UNIONDALE, WILLOWMORE, ABERDEEN, GRAAFF-REINETTE, TURN RIGHT TO CRADOCK, TARKASTAD, QUEENSTOWN, COFIMVABA, ENGCOBO, UMTATA AND RETURN SUBJECT TO THE CONDITION THAT NO PASSENGERS ARE TO BE PICKED UP AFTER LEAVING MOSSEL BAY AND ON THE RETURN JOURNEY THAT NO PASSENGERS TO BE SET DOWN BEFORE REACHING MOSSEL BAY. X48 MOSSEL BAY - ENGCOBO

FROM KWANONQABA TAXI RANK, MAYIXHALE STREET, LEFT IN LOUIS FOURIE ROAD, LEFT INTO LINK ROAD ONTO THE N2 OFF-RAMP, VIA GEORGE AIRPORT (MR347), JOIN TR101 TO BLANCO AND PROCEED WITH N9 VIA UNIONALE, VIA ABERDEEN VIA GRAAF -REINETTE TURN RIGHT TO CRADOCK VIA TARKASTAD VIA QEEUNSTOWN, COFIMVABA TO ENGCOBO AND RETURN WITH THE SAME ROUTE. V28 MOSSEL BAY - MITCHELL'S PLAIN

FROM MOSSEL BAY LONG DISTANCE TAXI RANK JOIN N2 VIA SWELLENDAM VIA HEIDELBERG VIA CALEDON VIA GRABOUW VIA SOMERSET WEST TO MITCHELL'S PLAIN LONG DISTANCE TAXI RANK AND RETURN ALONG THE SAME ROUTE. U11 MOSSEL BAY - KNYSNA

FROM MOSSEL BAY LONG DISTANCE TAXI RANK VIA GROOT BRAKRIVIER VIA GEORGE VIA WILDERNESS VIA SEDGEFIELD TO KNYSNA TAXI RANK AND RETURN ALONG THE SAME ROUTE. U10 MOSSEL BAY - UMTATA

FROM MOSSEL BAY LONG DISTANCE TAXI RANK VIA GEORGE VIA KNYSNA VIA PLETTENBERG BAY VIA HUMANSDORP VIA JEFFREY'S BAY VIA PORT ELIZABETH VIA GRAHAMS TOWN VIA PEDDIE VIA KING WILLIAMSTOWN VIA KOMGA VIA BUTTERWORTH TO UMTATA TAXI RANK AND RETURN ALONG THE SAME ROUTE.

## W86 MOSSEL BAY - KHAYELITSHA

FROM MOSSEL BAY VIA RIVERSDALE VIA HEIDELBERG, VIA SWELLENDAM TURN RIGHT TO ROBERTSON, VIA WORCESTER TURN LEFT TO N1 PAARL, VIA KRAAIFONTEIN, TURN LEFT TO R300 AND TURN LEFT TO N2, TO KHAYELITSHA AND RETURN. U52 MOSSEL BAY - LUSIKISIKI

FROM MOSSEL BAY LONG DISTANCE TAXI RANK VIA BLANCO, VIA UNIONDALE VIA ABERDEEN VIA GRAAF - REINET VIA CRADOCK VIA QUEENSTOWN VIA COMFIMVABA VIA ENGCOBO VIA UMTATA TO LUSIKISIKI TAXI RANK AND RETURN ALONG THE SAME ROUTE. O75 MOSSEL BAY - LUSIKISIKI

FROM MOSSEL BAY TAXI RANK VIA N2 VIA GEORGE VIA KNYSNA VIA PLETTENBERG BAY VIA HUMANSDORP VIA PORT ELIZABETH VIA KING WILLIAMS TOWN VIA UMTATA TO LUSIKISIKI LONG DISTANCE RANK AND RETURN ALONG THE SAME ROUTE. U40 MOSSEL BAY - NOUPOORT

FROM KWA NONQABA TAXI RANK IN MOSSEL BAY VIA N2 VIA GEORGE VIA UNIONDALE VIA WILLOWMORE VIA GRAAF - REINET VIA MIDDLEBURG CAPE TO NOUPOORT AND RETURN ALONG THE SAME ROUTE. MOSSELBAY - KIMBERLY

FROM MOSSEL BAY VIA OUDTSHOORN VIA BORFOUL WEST VIA VICTORIAL WEST VIA BRIZTOWN VIA STYDENBERG WEG VIA HOPE TOWN TO KIMBERLY AND RETURN BACK ALONG THE SAME ROUTE. N1 MOSSEL BAY - STERKSPRUIT

FROM MOSSEL BAY TAXI RANK MAYIXHALE STREET, KWANONQABA RANK, LEFT IN LOUIS FOURIE ROAD, LEFT INTO LINK ROAD ONTO N2 OFF-RAMP, GEORGE AIRPORT (MR347), JOIN TR101 TO BLANCO AND PROCEED WITH N9, UNIONDALE, WILLOWMORE, ABERDEEN, GRAAFF-REINETTE, MIDDELBURG, TURN LEFT JOIN R61, TO STEYNBURG, PROCEED STRAIGHT AND TURN LEFT, BURGERSDORP, ALIWAL NORTH, TURN LEFT, LADY GREY, TURN LEFT TO STERKSPRUIT AND RETURN, SUBJECT TO THE CONDITION THAT NO PASSENGERS ARE TO BE PICKED UP AFTER LEAVING MOSSEL BAY AND ON THE RETURN JOURNEY THAT NO PASSENGERS ARE TO BE SET DOWN BEFORE REACHING MOSSEL BAY.

OP.8384295. (2) MATSHIKIZA NOKAMANDA LUCIA NL ID NO 6505150932087. (3) DISTRICT: GEORGE. POSTAL ADDRESS: PO BOX 3680, GEORGE INDUSTRIA, GEORGE, 6530. (4) NEW APPLICATION. (5) 1 X 15 PASSENGERS. (6) THE CONVEYANCE OF TAXI PASSENGERS. (7) AUTHORITY: MINIBUS TAXI-TYPE SERVICE

880 THEMBALETHU - GEORGE

FROM POINTS WITHIN THE SUBURD OF THEMBALETHU ALONG SANDKRAAL ROAD, LEFT INTO NGAKANI STREET, RIGHT INTO SANDKRAAL ROAD, LEFT TO NEW EXTENSION WITHOUT STREET NAMES, LEFT INTO SANDKRAAL ROAD, INTO ALBERT STREET, RIGHT INTO CRADOCK STREET, RIGHT INTO TAXI RANK INTO CRADOCK STREET GEORGE AND RETURN ALONG THE SAME ROUTE SUBJECT TO CONDITION THAT NO PASSENGERS ARE PICK UP ALONG SANDKRAAL ROAD.

752 THEMBALETHU - GEORGE

FROM SANDKRAAL ROAD THEMBALETHU INTO SANKRAAL ROAD, LEFT INTO N2, LEFT AT CROSSING TO PICK 'N PAY THEN TO CHECKERS COURTNAY STREET FORWARD TILL FRIENDLY GROCER, RIGHT INTO WELLINGTON STREET TILL PALLOT DENNE OORD AND RETURN INTO COURTNAY STREET, RIGHT INTO YORK STREET, LEFT AT THE COURT THEN TO DROP OFF AT GAME RETURN TO YORK STREET, RIGHT INTO VICTORIA STREET, LEFT INTO CRADOCK STREET TO GEORGE TAXI RANK GEORGE AND RETURN ALONG THE SAME ROUTE.

M4 GEORGE - GRAAFF-REINETT

FROM THEMBALETHU TAXI RANK, RIGHT INTO SANDKRAAL ROAD, CROSS TO ALBERT

STREET, RIGHT INTO YORK STREET, LEFT INTO LANGENHOVEN ROAD CROSS TO N9 -UNIONDALE, VIA WILLOWMORE, VIA ABERDEEN, GRAAFF-REINET AND RETURN. P4 THEMBALETHU - EAST LONDON

FROM THEMBALETHU TAXI RANK, TO SANDKRAAL ROAD, ONTO N2 VIA KNYSNA, VIA PLETTENBERG BAY, VIA HUMANSDORP, VIA PORT ALFRED PROCEED TO EAST LONDON ENTER BUFFALO STREET TURN LEFT TO EMTHINI TAXI RANK IN EAST LONDON AND RETURN BACK VIA THE SAME ROUTE. P5 THEMBALETHU - LADY FRERE

FROM THEMBALETHU TAXI RANK, TO SANDKRAAL ENTER ALBERT STREET TURN LEFT IN YORKS STREET VIA UNIONDALE, VIA WILLOWMORE, VIA ABERDEEN, VIA GRAAFF-REINET, VIA MIDDLEBERG, VIA CRADOCK, VIA TARKASTAD, VIA QUEENTOWNS TO LADY FRERE TAXI RANK AND RETURN BACK VIA SAME ROUTE. P93 THEMBALETHU - GARDEN ROUTE MALL

FROM THEMBALETHU TAXI RANK TO SANDKRAAL ROAD, TURN RIGHT INTO SANDKRAAL ROAD, TURN RIGHT ONTO THE N2, TURN LEFT TO KNYSNA ROAD TURN LEFT INTO GARDEN ROUTE MALL DROP OFF AND PICK UP ONLY. S57 THEMBALETHU - LUSIKISIKI

FROM THEMBALETHU TAXI RANK TO SANDKRAAL ROAD ONTO N2 VIA KNYSNA VIA PLETTENBERG BAY VIA HUMANSDORP VIA PORT ELIZABETH VIA GRAHAMSTOWN VIA KING WILLIAMS TOWN VIA KOMGA VIA BUTTERWORTH VIA UMTATA VIA MISTY MOUNT VIA NTLAZA, PORT ST JOHNS AND PROCEED TO LUSIKISIKI TAXI RANK OFF LOAD AND PICK UP AND RETURN VIA THE SAME ROUTE. P3 THEMBALETHU - ELLIOTDALE

FROM THEMBALETHU TAXI RANK TO SANDKRAAL ROAD, ONTO THE N2 VIA KNYSNA, VIA PLETTENBERG BAY, VIA HUMANSDORP, VIA PORT ELIZABETH, VIA GRAHAMSTOWN, VIA KING WILLIAM'S TOWN, VIA KOMGA, VIA BUTTERWORTH, VIA VIEGSVILLE, VIA UMQANDULI TO ELLIOTDALE TAXI RANK AND RETURN VIA SAME ROUTE. N61 GEORGE - UMTATA

FROM THEMBALETHU TAXI RANK TO SANDKRAAL ROAD, ONTO N2, VIA KNYSNA, VIA PLETTENBERG BAY, VIA HUMANSDORP, VIA PORT ELIZABETH, VIA GRAHAMSTOWN, VIA KING WILLIAMS TOWN, VIA KOMGA, VIA BUTTERWORTH TO UMTATA TAXI RANK AND RETURN VIA THE SAME ROUTE. N62 GEORGE - UMQANDULI

## \_\_\_\_\_

FROM THEMBALETHU TAXI RANK, TO SANDKRAAL ROAD, ONTO N2 VIA KNYSNA, VIA PLETTENBERG BAY, VIA HUMANSDORP, VIA PORT ELIZABETH, VIA GRAHAMSTOWN, VIA KING WILLIAMS TOWN, VIA KOMGA, VIA BUTTERWORTH, VIA IDUTYWA TURN RIGHT TO UMQANDULI AND RETURN BACK VIA THE SAME ROUTE. N7 GEORGE - WILDERNESS

FROM TAXI RANK THEMBALETHU INTO SANDKRAAL ROAD, RIGHT INTO N2 VIA N2 TO HOLIDAY INN GARAGE WILDERNESS AND RETURN ALONG THE SAME ROUTE. N44 THEMBALETHU - OUBAAI GOLF CLUB

FROM THEMBALETHU TAXI RANK ONTO SANDKRAAL ROAD TURN RIGHT ONTO N2 VIA PACALTSDORP VIA AIRPORT TURN LEFT TO HEROLDSBAY EXT 1 & 2, PROCEED TO OUBAAI GOLF CLUB, DROP OFF AND PICK UP AND RETURN VIA THE SAME ROUTE. N45 THEMBALETHU - BLANCO

FROM THEMBALETHU TAXI RANK TO SANDKRAAL ROAD, ENTER ALBERT STREET, TURN RIGHT TO YORK STREET TURN LEFT ONTO LANGENHOVEN ROAD VIA GEORGE HOSPITAL, TURN LEFT TO BLANCO AND PROCEED TO LINKS DROP OFF, RETURN VIA THE SAME ROUTE.

M2 GEORGE - QUEENSTOWN

FROM THEMBALETHU TAXI RANK, RIGHT INTO SANDKRAAL ROAD ACROSS TO ALBERT

STREET, RIGHT INTO YORK STREET, LEFT INTO LANGENHOVEN ROAD ACROSS TO N9 -UNIONDALE, WILLOWMORE, ABERDEEN, GRAAFF-REINET, MIDDLEBURG, RIGHT AT N10 TO CRADOCK PROCEED TO R61 TO QUEENSTOWN AND RETURN. M3 GEORGE - PORT ELIZABETH

FROM THEMBALETHU, RIGHT INTO SANDKRAAL ROAD, RIGHT AT N2 VIA KNYSNA, VIA PLETTENBERG BAY, VIA HUMANDORPS, VIA JEFFREYS BAY, VIA UITENHAGE ROAD TO NBEKISH ROAD TO STRUANDALE ROAD TO DEK ROAD AND TO NJOLI AT PORT ELIZABETH AND RETURN.

S40 THEMBALETHU - KINGSWOOD

FROM THEMBALETHU TAXI RANK RIGHT INTO SANDKRAAL ROAD LEFT AT BINNE STREET RIGHT INTO RAND STREET STRAIGHT INTO UNION STREET PROCEED INTO PLATNER BOULEVARD TO KINGSWOOD DROP OFF AND RETURN. S41 THEMBALETHU - HEROLDS BAY

FROM THEMBALETHU TAXI RANK RIGHT INTO SANDKRAAL ROAD LEFT INTO N2 LEFT INTO R404 STRAIGHT INTO HEROLDS BAY DROP OFF AND PICK UP AND RETURN VIA THE SAME ROUTE.

OP.8384337. (2) XAKI NDODANA LIVINGSTONE NL ID NO 5703156050084. (3) DISTRICT: CAPE TOWN. POSTAL ADDRESS: J 3261, NYANGA EAST HOSTEL, NYANGA EAST, 7750 C/O CATA EYONA CORNER NY1 AND NY 135, GUGULETHU, 7785. (4) NEW APPLICATION. (5) 1 X 15 PASSENGERS. (6) THE CONVEYANCE OF TAXI PASSENGERS. (7) AUTHORITY: M74 GUGULETU - MOWBRAY

## MIT COCCELIC

FROM TAXI RANK AT EYONA, RIGHT INTO NY1, LEFT INTO KLIPFONTEIN ROAD, ALONG KLIPFONTEIN ROAD WHICH BECOMES DURBAN ROAD INTO PETERS ROAD AT THE EASTERN SIDE OF MOWBRAY AND RETURN. P65 GUGULETU - ATHLONE

-----

FROM GUGULETU EYONA TAXI RANK, RIGHT INTO NY1, LEFT INTO NY108, WHICH BECOMES KLIPFONTEIN ROAD, TURN RIGHT INTO DOBSON STREET, INTO ATHLONE AND RETURN THE SAME ROUTE. J80 GUGULETU - KILLARNEY VIA MELKBOSSTRAND

FROM EYONA RANK GUGULETU, RIGHT INTO NY1, LEFT INTO NY108, RIGHT INTO DUINEFONTEIN, LEFT INTO N2, RIGHT INTO VANGUARD DRIVE, LEFT INTO BOSMANSDAM ROAD, RIGHT INTO MONTAGUE DRIVE, RIGHT INTO KOEBERG ROAD, LEFT INTO BLAAUWBERG ROAD, RIGHT INTO MARINE DRIVE TO BLUE PETER HOTEL, BLAAUWBERG PROCEED ALONG MARINE DRIVE WHICH BECOMES OTTO DU PLESSIS DRIVE TO MELKBOSSTRAND, PROCEED OVER THE R27 WEST COAST ROAD TO N7, TURN RIGHT AT N7 ALONG N7 TO POTSDAM ROAD, RIGHT INTO POTSDAM ROAD TO TAXI RANK AT KILLARNEY AND RETURN ALONG THE SAME ROUTE. K36 GUGULETU - KILLARNEY

K30 GUGULETU - KILLARINE

FROM EYONA TAXI RANK, RIGHT INTO NY1, LEFT INTO KLIPFONTEIN ROAD, RIGHT INTO DUINEFONTEIN ROAD, LEFT INTO N2, RIGHT INTO VANGUARD DRIVE, RIGHT INTO VIKING WAY, LEFT INTO SHOWGROUND AVENUE AND DROP-OFF, BACK TO SHOWGROUND AVENUE, RIGHT INTO VIKING WAY, RIGHT INTO VANGUARD DRIVE, JOIN AND CONTINUE WITH N7, LEFT BOSMANSDAMWEG, LEFT INTO CENTURY AVENUE AND DROP-OFF AT RATANGA JUNCTION, RETURN BACK TO CENTURY AVENUE JOIN AND PROCEED WITH MONTAGUE DRIVE, RIGHT AT KOEBERG ROAD, LEFT INTO BLAAUWBERG, PROCEED ALONG MARINE DRIVE TO MELKBOSSTRAND, PROCEED OVER THE R27, WEST COAST ROAD TO N7, RIGHT INTO N7, ALONG N7 TO POTSDAM ROAD, RIGHT INTO POTSDAM ROAD, ALONG POTSDAM ROAD TO TAXI RANK AT KILLARNEY AND RETURN FROM KILLARNEY RIGHT KOEBERG ROAD, LEFT PLATTEKLOOF ROAD, RIGHT N7 CONTINUE AND JOIN VANGUARD DRIVE, LEFT N2, LEFT DUINEFONTEIN, RIGHT NY1, LEFT NY108, RIGHT NY6, LEFT NY5, RIGHT NY78, RIGHT INTO NY3A, RIGHT INTO NY1, RIGHT INTO EYONA RANK. D16 GUGULETU - CAPE TOWN

FROM TAXI RANK AT EYONA GUGULETU, RIGHT INTO NY1, LEFT INTO KLIPFONTEIN

ROAD, INTO DURBAN ROAD, INTO ST PETERS ROAD, RIGHT INTO MAIN ROAD MOWBRAY, ALONG MAIN ROAD WHICH BECOMES VICTORIA ROAD, WHICH BECOMES SIR LOWRY ROAD, RIGHT INTO OSWALD PIROW STREET, LEFT INTO TOP DECK CAPE TOWN RAILWAY STATION CAPE TOWN AND RETURN ALONG THE SAME ROUTE. C16 GUGULETU - CAPE TOWN

FROM EYONA TAXI RANK AT GUGULETU, RIGHT INTO NY1, LEFT INTO KLIPFONTEIN ROAD, RIGHT INTO DUINEFONTEIN ROAD, LEFT INTO N2 WHICH BECOMES SETTLERS WAY, ALONG EASTERN BOULEVARD, LEFT INTO OSWALD PIROW ROAD, RIGHT TO TOP DECK CAPE TOWN RAILWAY STATION AND RETURN ALONG THE SAME ROUTE. P28 GUGULETU - CENTURY CITY

FROM GUGULETU TAXI RANK, INTO NY1 LEFT INTO KLIPFONTEIN ROAD, RIGHT INTO DUINEFONTEIN ROAD, LEFT INTO N2, RIGHT INTO VANGUARD DRIVE, PROCEED TO N7, LEFT BOSMANSDAM, TURN LEFT INTO RATANGA ROAD, LEFT INTO CENTURY CITY RANK BACK TO RATANGA ROAD LEFT BOSMANSDAM TO N7 PROCEED TO VANGUARD DRIVE, LEFT DUINEFONTEIN ROAD RIGHT VALHALLA DRIVE, PROCEED TO NY1, LEFT INTO NY108 RIGHT NY6. LEFT NY5, RIGHT NY78, RIGHT INTO NY3A, RIGHT INTO NY1, RIGHT INTO EYONA RANK.

U74 GUGULETHU - UMTATA

FROM GUGULETHU EYONA PUBLIC INTERCHANGE, RIGHT INTO STEVE BIKO STREET, LEFT INTO KLIPFONTEIN ROAD, RIGHT INTO DUINEFONTEIN ROAD, RIGHT INTO N2 ALONG N2 TO TAXI RANK UMTATA AND RETURN ALONG THE SAME ROUTE. U75 GUGULETHU - QUEENSTOWN

FROM GUGULETHU EYONA PUBLIC INTERCHANGE, RIGHT INTO STEVE BIKO STREET, LEFT INTO KLIPFONTEIN ROAD, RIGHT INTO DUINEFONTEIN ROAD, RIGHT INTO N2 ALONG N2, LEFT ONTO R300 PROCEED STRAIGHT ALONG THE R300, RIGHT INTO N1, ALONG N1 TO BEAUFORT WEST, RIGHT INTO R61 ALONG R61 TO ABERDEEN, LEFT ONTO R57 TO GRAAFF - REINET RIGHT TO QUEENSTOWN, RIGHTONTO R61 TO QUEENSTOWN RIGHT INTO ROBINSON STREET, RIGHT INTO CALDEWOOD STREET TO TAXI RANK IN CALDERWOOD STREET, QUEENSTOWN AND RETURN ALONG THE SAME ROUTE. U76 GUGULETHU - TSOLO

FROM GUGULETHU EYONA PUBLIC INTERCHANGE, RIGHT INTO STEVE BIKO STREET, LEFT INTO KLIPFONTEIN ROAD, RIGHT INTO DUINEFONTEIN ROAD, RIGHT INTO N2 ALONG N2 LEFT ONTO R300 PROCEED STRAIGHT ALONG THE R300 RIGHT INTO N1 ALONG N1 TO BEAUFORT WEST RIGHT INTO R61, LEFT ONTO N9 TO GRAAFF - REINET ALONG N9 TO MIDDELBURG RIGHT AT R56 TO STEYNSBURG ALONG R56 TO INDWE VIA MACLEAR ALONG R56 TO TSOLO AND RETURN ALONG THE SAME ROUTE. U77 GUGULETHU - TSOLO

FROM GUGULETHU EYONA PUBLIC INTERCHANGE, RIGHT INTO STEVE BIKO STREET, LEFT INTO KLIPFONTEIN ROAD, RIGHT INTO DUINEFONTEIN ROAD, RIGHT INTO N2 ALONG N2 LEFT ONTO R300 PROCEED STRAIGHT ALONG THE R300 RIGHT INTO N1 ALONG N1 TO BEAUFORT WEST RIGHT INTO R61, LEFT ONTO N9 TO GRAAFF - REINET ALONG N9 TO MIDDELBURG LEFT INTO R56 TO STEYNBURG INTO MOLTENO, INTO DODRECHT INTO INDWE INTO UGIE INTO MACLEAR TO TSOLO AND RETURN ALONG THE SAME ROUTE. U78 GUGULETHU - MOUNT FLETCHER

FROM GUGULETHU EYONA PUBLIC INTERCHANGE, RIGHT INTO STEVE BIKO STREET, LEFT INTO KLIPFONTEIN ROAD, RIGHT INTO DUINEFONTEIN ROAD, RIGHT INTO N2 ALONG N2 LEFT ONTO R300 PROCEED STRAIGHT ALONG THE R300 RIGHT INTO N1 ALONG N1 TO BEAUFORT WEST RIGHT INTO R61, LEFT ONTO N9 TO GRAAFF - REINET, RIGHT INTO N10 TO CRADOCK, LEFT INTO R61 TO TARKASTAD, RIGHT INTO N6 TO QUEENSTOWN, RIGHT INTO ROBINSON STREET, RIGHT INTO CALDERWOOD STREET, INTO LADY FRERE INTO CALA RIGHT INTO R56 TO ELLIOT INTO MACLEAR, LEFT TO MOUNT FLETCHER AND RETURN ALONG THE SAME ROUTE. U79 GUGULETHU - KING WILLIAMS TOWN

FROM GUGULETHU EYONA PUBLIC INTERCHANGE, RIGHT INTO STEVE BIKO STREET, LEFT

INTO KLIPFONTEIN ROAD, RIGHT INTO DUINEFONTEIN ROAD, RIGHT INTO N2 ALONG N2 TO KING WILLIAMS TOWN AND RETURN ALONG THE SAME ROUTE. U80 GUGULETHU - LUSIKISIKI

FROM GUGULETHU EYONA PUBLIC INTERCHANGE, RIGHT INTO STEVE BIKO STREET, LEFT INTO KLIPFONTEIN ROAD, RIGHT INTO DUINEFONTEIN ROAD, RIGHT INTO N2 ALONG N2 LEFT ONTO R300 PROCEED STRAIGHT ALONG THE R300 RIGHT INTO N1 ALONG N1 TO BEAUFORT WEST, RIGHT INTO R61, LEFT ONTO N9 TO GRAAF-REINET, RIGHT INTO N10 TO CRADOCK, LEFT INTO R61 TO TARKASTAD, RIGHT INTO N6 TO QUEENSTWON INTO CATHCART RIGHT INTO COFIMVABA INTO ENGCOBO INTO UMTATA LEFT INTO N2 TO QUMBU INTO MOUNT AYLIFF, MOUNT FLETCHER INTO FLAGSTAFF TO LUSIKISIKI AND RETURN ALONG THE SAME ROUTE.

U81 GUGULETHU - PORT ST. JOHNS

FROM GUGULETHU EYONA PUBLIC INTERCHANGE, RIGHT INTO STEVE BIKO STREET, LEFT INTO KLIPFONTEIN ROAD, RIGHT INTO DUINEFONTEIN ROAD, RIGHT INTO N2 ALONG N2 LEFT ONTO R300 PROCEED STRAIGHT ALONG THE R300 RIGHT INTO N1 ALONG N1 TO BEAUFORT WEST RIGHT INTO R61, LEFT ONTO N9 TO GRAAFF - REINET RIGHT INTO N10 TO CRADOCK FROM N10 RIGHT INTO R61 TO TARKASTAD RIGHT INTO N6 TO QUEENSTOWN INTO CATHCART RIGHT INTO COFIMVABA INTO ENGCOBO INTO UMTATA RIGHT INTO BANDINGVILLE INTO LIBODE VIA NTLAZA TO PORT ST.JOHN AND RETURN ALONG THE SAME ROUTE. U82 GUGULETHU - COFFI BAY

-----

FROM GUGULETHU EYONA PUBLIC INTERCHANGE, RIGHT INTO STEVE BIKO STREET, LEFT INTO KLIPFONTEIN ROAD, RIGHT INTO DUINEFONTEIN ROAD, RIGHT INTO N2 ALONG N2 LEFT ONTO R300 PROCEED STRAIGHT ALONG THE R300 RIGHT INTO N1 ALONG N1 TO BEAUFORT WEST RIGHT INTO R61, LEFT ONTO N9 TO GRAAFF - REINET, RIGHT INTO N10 TO CRADOCK FROM N10 RIGHT INTO R61 TO TARKASTAD, RIGHT INTO N6 TO QUEENSTOWN INTO CATHCART RIGHT INTO COFIMVABA INTO ENGCOBO INTO UMTATA RIGHT INTO N2 LEFT INTO VIEDGERSVILLE ROAD TO COFFI BAY AND RETURN ALONG THE SAME ROUTE.

U83 GUGULETHU - LADY FRERE

FROM GUGULETHU EYONA PUBLIC INTERCHANGE, RIGHT INTO STEVE BIKO STREET, LEFT INTO KLIPFONTEIN ROAD, RIGHT INTO DUINEFONTEIN ROAD, RIGHT INTO N2 ALONG N2 LEFT ONTO R300 PROCEED STRAIGHT ALONG THE R300 RIGHT INTO N1 ALONG N1 TO BEAUFORT WEST RIGHT INTO R61 TO ABERDEEN, LEFT ONTO R57 TO GRAAF REINET RIGHT ONTO R61 TO QUEENSTOWN INTO CALDERWOOD STREET TO TAXI RANK IN CALDERWOOD STREET, QUEENSTOWN RIGHT INTO CATHCART STREET ALONG R61 TO TAXI RANK IN LADY FRERE AND RETURN ALONG THE SAME ROUTE. U84 GUGULETHU - BHIZANA

FROM GUGULETHU EYONA PUBLIC INTERCHANGE, RIGHT INTO STEVE BIKO STREET, LEFT INTO KLIPFONTEIN ROAD, RIGHT INTO DUINEFONTEIN ROAD, RIGHT INTO N2 ALONG N2 LEFT ONTO R300 PROCEED STRAIGHT ALONG THE R300 RIGHT INTO N1 ALONG N1 TO BEAUFORT WEST RIGHT INTO R61, LEFT ONTO N9 TO GRAAFF - REINET RIGHT INTO N10 TO CRADOCK FROM N10 RIGHT INTO R61 TO TARKASTAD RIGHT INTO N6 TO QUEENSTOWN INTO CATHCART RIGHT INTO COFIMVABA INTO ENGCOBO INTO UMTATA LEFT INTO N2 TO MOUNT AYLIFF RIGHT INTO R61 TO BHIZANA AND RETURN ALONG THE SAME ROUTE.

U85 GUGULETHU - ELLIOTDALE (XHORHA)

FROM GUGULETHU EYONA PUBLIC INTERCHANGE, RIGHT INTO STEVE BIKO STREET, LEFT INTO KLIPFONTEIN ROAD, RIGHT INTO DUINEFONTEIN ROAD, RIGHT INTO N2 ALONG N2 LEFT ONTO R300 PROCEED STRAIGHT ALONG THE R300 RIGHT INTO N1 ALONG N1 TO BEAUFORT WEST RIGHT INTO R61, LEFT ONTO N9 TO GRAAFF - REINET RIGHT INTO N10 TO CRADOCK FROM N10 RIGHT INTO R61 TO TARKASTAD RIGHT INTO N6 TO QUEENSTOWN INTO CATHCART RIGHT INTO R61 TO COFIMVABA RIGHT TO TSOMO INTO NGQAMAKHWE TO NDABAKAZI LEFT INTO N2 TO BUTTERWORTH INTO IDUTYWA ALONG N2 RIGHT INTO VIEDGERSVILLE INTO MQANDULI TO ELLIOTDALE AND RETURN ALONG THE SAME ROUTE.

# **U86 GUGULETHU - MDANTSANE**

FROM GUGULETHU EYONA PUBLIC INTERCHANGE, RIGHT INTO STEVE BIKO STREET, LEFT INTO KLIPFONTEIN ROAD, RIGHT INTO DUINEFONTEIN ROAD, RIGHT INTO N2 ALONG N2 LTO MDANTSANE AND RETURN ALONG THE SAME ROUTE. U87 GUGULETHU - MDANTSANE

FROM GUGULETHU EYONA PUBLIC INTERCHANGE, RIGHT INTO STEVE BIKO STREET, LEFT INTO KLIPFONTEIN ROAD, RIGHT INTO DUINEFONTEIN ROAD, RIGHT INTO N2 ALONG N2 LEFT ONTO R300 PROCEED STRAIGHT ALONG THE R300 RIGHT INTO N1 ALONG N1 TO BEAUFORT WEST RIGHT INTO R61, RIGHT INTO R61 TO ABERDEEN RIGHT ONTO R63 TO KEISKAMMAHOEK PROCEED ALONG R352 TO TANDALA LEFT INTO N2 TO KING WILLIAMS TOWN, MDANTSANE AND RETURN ALONG THE SAME ROUTE. U88 GUGULETHU MATATIELE

-----

FROM GUGULETHU EYONA PUBLIC INTERCHANGE, RIGHT INTO STEVE BIKO STREET, LEFT INTO KLIPFONTEIN ROAD, RIGHT INTO DUINEFONTEIN ROAD, RIGHT INTO N2 ALONG N2 LEFT ONTO R300 PROCEED STRAIGHT ALONG THE R300 RIGHT INTO N1 ALONG N1 TO BEAUFORT WEST RIGHT INTO R61, LEFT ONTO N9 TO GRAAFF - REINET ALONG N9 TO MIDDELBURG LEFT INTO R56 TO STEYNBURG INTO MOLTENO INTO DODRECHT INTO INDWE INTO UGIE INTO MACLEAR LEFT INTO R410 TO MOUNT FLETCHER TO MATATIELE AND RETURN ALONG THE SAME ROUTE. U89 GUGULETHU - TELLE BRIDGE

\_\_\_\_\_

FROM GUGULETHU EYONA PUBLIC INTERCHANGE, RIGHT INTO STEVE BIKO STREET, LEFT INTO KLIPFONTEIN ROAD, RIGHT INTO DUINEFONTEIN ROAD, RIGHT INTO N2 ALONG N2 LEFT ONTO R300 PROCEED STRAIGHT ALONG THE R300 RIGHT INTO N1 ALONG N1 TO BEAUFORT WEST, THREE SISTERS, RICHMOND, COLESBERG, VENTERSTAD, BURGERSDORP, ALIWAL NORTH, LADY GREY RIGHT ONTO R393 TO STERKSPRUIT, PALMIET TO TELLE BRIDGE AND RETURN ALONG THE SAME ROUTE. U91 GUGULETHU - DURBAN

\_\_\_\_\_

FROM GUGULETHU EYONA PUBLIC INTERCHANGE, RIGHT INTO STEVE BIKO STREET, LEFT INTO KLIPFONTEIN ROAD, RIGHT INTO DUINEFONTEIN ROAD, RIGHT INTO N2 ALONG N2 LEFT ONTO R300 PROCEED STRAIGHT ALONG THE R300 RIGHT INTO N1 ALONG N1 TO BEAUFORT WEST INTO COLESBURG TO BLOEMFONTEIN INTO KOPIES INTO PARYS INTO VILLIERS INTO SPRINGS INTO N3 INTO HARRISMITH ALONG N3 TO PIETERMARITZBURG INTO N3 VIA ETHEKWINI TO DURBAN AND RETURN ALONG THE SAME ROUTE. U92 GUGULETHU - DURBAN

-----

FROM GUGULETHU EYONA PUBLIC INTERCHANGE, RIGHT INTO STEVE BIKO STREET, LEFT INTO KLIPFONTEIN ROAD, RIGHT INTO DUINEFONTEIN ROAD, RIGHT INTO N2 ALONG N2 LEFT ONTO R300 PROCEED STRAIGHT ALONG THE R300 RIGHT INTO N1 ALONG N1 TO BEAUFORT WEST RIGHT INTO R61 ALONG R61 TO UMTATA LEFT INTO N2 TO KOKSTAD INTO PORT SHEPSTONE ALONG N2 VIA XOPO INTO PIETERMARITZBURG TO DURBAN AND RETURN ALONG THE SAME ROUTE. U90 GUGULETHU - JOHANNESBURG

COO COCOLETTIO - CONA

FROM GUGULETHU EYONA PUBLIC INTERCHANGE, RIGHT INTO STEVE BIKO STREET, LEFT INTO KLIPFONTEIN ROAD, RIGHT INTO DUINEFONTEIN ROAD, RIGHT INTO N2 ALONG N2 LEFT ONTO R300 PROCEED STRAIGHT ALONG THE R300 RIGHT INTO N1 ALONG N1 TO BEAUFORT WEST, THREE SISTERS LEFT N12 VICTORIA WEST, BRITSTOWN, HOPE TOWN, KIMBERLEY, WARENTON, BLOEMHOF, VENTERSDORP, POTCHEFSTROOM, JOHANNESBURG STRAIGHT TO PRETORIA AND RETURN ALONG THE SAME ROUTE.

OP.8384339. (2) XAKI NDODANA LIVINGSTONE NL ID NO 5703156050084. (3) DISTRICT: WYNBERG. POSTAL ADDRESS: J 3261, NYANGA EAST HOSTEL, NYANGA EAST, 7750 C/O CATA EYONA CORNER NY1 AND NY 135, GUGULETHU, 7785. (4) NEW APPLICATION. (5) 1 X 15 PASSENGERS. (6) THE CONVEYANCE OF TAXI PASSENGERS. (7) AUTHORITY: E43 SAMORA MACHEL - CAPE TOWN

E43 SAMORA MACHEL - CAPE TOWN

FROM SAMORA MACHEL, INTO CHRIS HANI CRESCENT, RIGHT INTO OLIVER THAMBO

DRIVE, RIGHT INTO VANGUARD DRIVE, LEFT ONTO N2, ALONG N2 WHICH BECOMES SETTLERS WAY, WHICH BECOMES EASTERN BOULEVARD, LEFT INTO OSWALD PIROW STREET, RIGHT ONTO TOP DECK CAPE TOWN RAILWAY STATION CAPE TOWN AND RETURN ALONG THE SAME ROUTE SUBJECT TO THE CONDITION THAT ON THE FORWARD JOURNEY NO PASSENGERS ARE PICKED -UP AFTER LEAVING SAMORA MACHEL AND ON THE RETURN JOURNEY NO PASSENGERS ARE DROPPED -OFF BEFORE REACHING SAMORA MACHEL. 125 SAMORA MACHEL - MELKBOSSTRAND - KILLARNEY

FROM SAMORA MACHEL TAXI RANK INITO CHRIS HANI CRESCENT, RIGHT INTO OLIVER DRIVE, RIGHT INTO VANGUARD DRIVE, LEFT ONTO N2, RIGHT INTO VANGUARD DRIVE, LEFT AT OFF-RAMP TO BOSMANSDAM ROAD, PROCEED ALONG BOSMANSDAM ROAD, RIGHT INTO MONTAGU DRIVE, RIGHT AT KOEBERG ROAD, LEFT INTO BLAAUWBERG ROAD, RIGHT INTO MARINE DRIVE TO BLUE PETER HOTEL, PROCEED ALONG OTTO DU PLESSIS DRIVE TO MELKBOSSTRAND AND PROCEED OVER THE R27, WEST COAST ROAD TO N7, RIGHT INTO N7 ALONG N7 TO POTSDAM ROAD, RIGHT INTO POTSDAM ROAD ALONG POTSDAM ROAD TO TAXI RANK AT KILLARNEY AND RETURN ALONG THE SAME ROUTE SUBJECT TO THE CONDITION ONCE THE VEHICLE LE AVENUES SAMORA MACHEL NO PASSENGERS ARE PICKED UP AND ON RETURN JOURNEY NO PASSENGERS SET DOWN BEFORE SAMORA MACHEL IS REACHED.

OP.8384340. (2) HLATI VUKILE V ID NO 6503115727080. (3) DISTRICT: WYNBERG. POSTAL ADDRESS: 19436 GOOGOOTA CRESENT, BROWNS FARM, PHILLIPI, 7750 C/O CATA EYONA CORNER NY1 AND NY 135, GUGULETHU, 7785. (4) ADDITIONAL AUTHORITY, PERMIT NO. 1876999/0 FROM HLATI VUKILE V (15 X PASSENGERS, DISTRICT: WYNBERG). (5) 1 X 15 PASSENGERS. (6) THE CONVEYANCE OF TAXI PASSENGERS. (7) AUTHORITY:

Permit No. 1876999/0 ADDITIONAL AUTHORITY

P65 GUGULETU - ATHLONE

FROM GUGULETU EYONA TAXI RANK, RIGHT INTO NY1, LEFT INTO NY108, WHICH BECOMES KLIPFONTEIN ROAD, TURN RIGHT INTO DOBSON STREET, INTO ATHLONE AND RETURN THE SAME ROUTE. M74 GUGULETU - MOWBRAY

FROM TAXI RANK AT EYONA, RIGHT INTO NY1, LEFT INTO KLIPFONTEIN ROAD, ALONG KLIPFONTEIN ROAD WHICH BECOMES DURBAN ROAD INTO PETERS ROAD AT THE EASTERN SIDE OF MOWBRAY AND RETURN.

J80 GUGULETU - KILLARNEY VIA MELKBOSSTRAND

FROM EYONA RANK GUGULETU, RIGHT INTO NY1, LEFT INTO NY108, RIGHT INTO DUINEFONTEIN, LEFT INTO N2, RIGHT INTO VANGUARD DRIVE, LEFT INTO BOSMANSDAM ROAD, RIGHT INTO MONTAGUE DRIVE, RIGHT INTO KOEBERG ROAD, LEFT INTO BLAAUWBERG ROAD, RIGHT INTO MARINE DRIVE TO BLUE PETER HOTEL, BLAAUWBERG PROCEED ALONG MARINE DRIVE WHICH BECOMES OTTO DU PLESSIS DRIVE TO MELKBOSSTRAND, PROCEED OVER THE R27 WEST COAST ROAD TO N7, TURN RIGHT AT N7 ALONG N7 TO POTSDAM ROAD, RIGHT INTO POTSDAM ROAD TO TAXI RANK AT KILLARNEY AND RETURN ALONG THE SAME ROUTE. K36 GUGULETU - KILLARNEY

K30 GOGOLETO - KILLAKNET

FROM EYONA TAXI RANK, RIGHT INTO NY1, LEFT INTO KLIPFONTEIN ROAD, RIGHT INTO DUINEFONTEIN ROAD, LEFT INTO N2, RIGHT INTO VANGUARD DRIVE, RIGHT INTO VIKING WAY, LEFT INTO SHOWGROUND AVENUE AND DROP-OFF, BACK TO SHOWGROUND AVENUE, RIGHT INTO VIKING WAY, RIGHT INTO VANGUARD DRIVE, JOIN AND CONTINUE WITH N7, LEFT BOSMANSDAMWEG, LEFT INTO CENTURY AVENUE AND DROP-OFF AT RATANGA JUNCTION, RETURN BACK TO CENTURY AVENUE JOIN AND PROCEED WITH MONTAGUE DRIVE, RIGHT AT KOEBERG ROAD, LEFT INTO BLAAUWBERG, PROCEED ALONG MARINE DRIVE TO MELKBOSSTRAND, PROCEED OVER THE R27, WEST COAST ROAD TO N7, RIGHT INTO N7, ALONG N7 TO POTSDAM ROAD, RIGHT INTO POTSDAM ROAD, ALONG POTSDAM ROAD

TO TAXI RANK AT KILLARNEY AND RETURN FROM KILLARNEY RIGHT KOEBERG ROAD, LEFT PLATTEKLOOF ROAD, RIGHT N7 CONTINUE AND JOIN VANGUARD DRIVE, LEFT N2, LEFT DUINEFONTEIN, RIGHT NY1, LEFT NY108, RIGHT NY6, LEFT NY5, RIGHT NY78, RIGHT INTO NY3A, RIGHT INTO NY1, RIGHT INTO EYONA RANK.

OP.8384341. (2) HOFFMAN WILLIAM W ID NO 7509305334081. (3) DISTRICT: CAPE TOWN. POSTAL ADDRESS: 10 LE ROUX LN, CONSTANTIA, STRAWBERRY HILL, 7806. (4) NEW APPLICATION. (5) 1 X 16 PASSENGERS. (6) THE CONVEYANCE OF TAXI PASSENGERS. (7) AUTHORITY: K72 WYNBERG - CENTURY CITY

FROM TAXI RANK IN WYNBERG RAILWAY STATION WYNBERG, INTO CHURCH STREET, RIGHT INTO EGHAM ROAD, RIGHT INTO WETTON ROAD, RIGHT INTO ROSMEAD AVENUE, LEFT INTO OTTERY ROAD, LEFT INTO THE M5, ALONG THE M5, RIGHT INTO THE N1, ALONG THE N1, LEFT INTO SABLE ROAD, LEFT INTO RATANGA ROAD, RIGHT INTO CENTURY CITY TRANSPORT INTERCHANGE AND RETURN ALONG THE SAME ROUTE. K73 WYNBERG - CENTURY CITY

FROM THE TAXI RANK AT WYNBERG RAILWAY STATION WYNBERG, LEFT INTO CHURCH STREET, RIGHT INTO EGHAM ROAD, LEFT INTO WETTON ROAD, RIGHT INTO MAIN ROAD ALONG MAIN ROAD, RIGHT INTO STATION ROAD CLAREMONT TO CLAREMONT PUBLIC TRANSPORT INTERCHANGE TO DROP-OFF AND PICK UP PASSENGERS, LEFT INTO STANHOPE ROAD, ACROSS KLIPFONTEIN ROAD, RIGHT INTO RAAPENBERG ROAD WHICH BECOMES FOREST DRIVE, LEFT INTO JAN SMUTS DRIVE, RIGHT INTO MUTUAL ROAD TO MUTUAL RAILWAY STATION, LEFT INTO JAN SMUTS DRIVE, LEFT INTO VIKING WAY, LEFT INTO VANGUARD DRIVE WHICH BECOMES N7, LEFT INTO THE N1, LEFT INTO CENTURY CITY OFF RAMP, INTO RATANGA ROAD, RIGHT INTO CENTURY CITY TRANSPORT INTERCHANGE AND RETURN ALONG THE SAME ROUTE PICKING UP AND DROPPING OFF PASSENGERS ALONG THE SAME ROUTE. K74 WYNBERG - CENTURY CITY

FROM THE TAXI RANK AT WYNBERG RAILWAY STATION WYNBERG, RIGHT INTO EGHAM ROAD, RIGHT INTO WETTON ROAD, LEFT INTO ROSMEAD AVENUE WHICH BECOMES BELVEDERE ROAD WHICH BECOMES MILNER ROAD, ACROSS KLIPFONTEIN ROAD, RIGHT INTO RAAPENBERG ROAD, WHICH BECOMES FOREST DRIVE, LEFT INTO JAN SMUTS DRIVE, RIGHT INTO MUTUAL TO MUTUAL RAILWAY STATION, LEFT INTO JAN SMUTS DRIVE, LEFT INTO VIKING WAY, LEFT INTO VANGUARD DRIVE WHICH BECOMES THE N7, LEFT INTO THE N1, LEFT INTO CENTURY CITY ON RAMP, INTO RATANGA ROAD, RIGHT INTO CENTURY CITY TRANSPORT INTERCHANGE AND RETURN ALONG THE SAME ROUTE PICKING UP AND DROPPING OFF PASSENGERS ALONG THE SAME ROUTE. K75 WYNBERG - CENTURY CITY

\_\_\_\_\_

FROM THE TAXI RANK AT WYNBERG RAILWAY STATION, WYNBERG, RIGHT INTO MAIN ROAD WYNBERG THROUGH CLAREMONT, NEWLANDS, RONDEBOSCH, ROSEBANK, RIGHT INTO VICTORIA ROAD, MOWBRAY TO MOWBRAY PUBLIC TRANSPORT INTERCHANGE, RIGHT INTO MAIN ROAD, RIGHT INTO MOWBRAY OFF RAMP, INTO SETTLERS WAY, LEFT INTO PINELANDS OFF RAMP, INTO FOREST DRIVE, RIGHT INTO JAN SMUTS DRIVE, LEFT INTO VIKING WAY, LEFT INTO VANGUARD DRIVE, WHICH BECOMES THE N7, LEFT INTO THE N1, LEFT INTO CENTURY CITY OFF RAMP, INTO RATANGA ROAD, RIGHT INTO CENTURY CITY TRANSPORT INTERCHANGE AND RETURN ALONG THE SAME ROUTE PICKING UP AND DROPPING OFF PASSENGERS ALONG THE ROUTE.

OP.8384342. (2) HOFFMAN WILLIAM W ID NO 7509305334081. (3) DISTRICT: CAPE TOWN. POSTAL ADDRESS: 10 LE ROUX LN, CONSTANTIA, STRAWBERRY HILL, 7806. (4) NEW APPLICATION. (5) 1 X 16 PASSENGERS. (6) THE CONVEYANCE OF TAXI PASSENGERS. (7) AUTHORITY: K72 WYNBERG - CENTURY CITY

FROM TAXI RANK IN WYNBERG RAILWAY STATION WYNBERG, INTO CHURCH STREET, RIGHT INTO EGHAM ROAD, RIGHT INTO WETTON ROAD, RIGHT INTO ROSMEAD AVENUE, LEFT INTO OTTERY ROAD, LEFT INTO THE M5, ALONG THE M5, RIGHT INTO THE N1, ALONG THE N1, LEFT INTO SABLE ROAD, LEFT INTO RATANGA ROAD, RIGHT INTO CENTURY CITY TRANSPORT INTERCHANGE AND RETURN ALONG THE SAME ROUTE. K73 WYNBERG - CENTURY CITY

FROM THE TAXI RANK AT WYNBERG RAILWAY STATION WYNBERG, LEFT INTO CHURCH

STREET, RIGHT INTO EGHAM ROAD, LEFT INTO WETTON ROAD, RIGHT INTO MAIN ROAD ALONG MAIN ROAD, RIGHT INTO STATION ROAD CLAREMONT TO CLAREMONT PUBLIC TRANSPORT INTERCHANGE TO DROP-OFF AND PICK UP PASSENGERS, LEFT INTO STANHOPE ROAD, ACROSS KLIPFONTEIN ROAD, RIGHT INTO RAAPENBERG ROAD WHICH BECOMES FOREST DRIVE, LEFT INTO JAN SMUTS DRIVE, RIGHT INTO MUTUAL ROAD TO MUTUAL RAILWAY STATION, LEFT INTO JAN SMUTS DRIVE, LEFT INTO VIKING WAY, LEFT INTO VANGUARD DRIVE WHICH BECOMES N7, LEFT INTO THE N1, LEFT INTO CENTURY CITY OFF RAMP, INTO RATANGA ROAD, RIGHT INTO CENTURY CITY TRANSPORT INTERCHANGE AND RETURN ALONG THE SAME ROUTE PICKING UP AND DROPPING OFF PASSENGERS ALONG THE SAME ROUTE. K74 WYNBERG - CENTURY CITY

FROM THE TAXI RANK AT WYNBERG RAILWAY STATION WYNBERG, RIGHT INTO EGHAM ROAD, RIGHT INTO WETTON ROAD, LEFT INTO ROSMEAD AVENUE WHICH BECOMES BELVEDERE ROAD WHICH BECOMES MILNER ROAD, ACROSS KLIPFONTEIN ROAD, RIGHT INTO RAAPENBERG ROAD, WHICH BECOMES FOREST DRIVE, LEFT INTO JAN SMUTS DRIVE, RIGHT INTO MUTUAL TO MUTUAL RAILWAY STATION, LEFT INTO JAN SMUTS DRIVE, LEFT INTO VIKING WAY, LEFT INTO VANGUARD DRIVE WHICH BECOMES THE N7, LEFT INTO THE N1, LEFT INTO CENTURY CITY ON RAMP, INTO RATANGA ROAD, RIGHT INTO CENTURY CITY TRANSPORT INTERCHANGE AND RETURN ALONG THE SAME ROUTE PICKING UP AND DROPPING OFF PASSENGERS ALONG THE SAME ROUTE. K75 WYNBERG - CENTURY CITY

FROM THE TAXI RANK AT WYNBERG RAILWAY STATION, WYNBERG, RIGHT INTO MAIN ROAD WYNBERG THROUGH CLAREMONT, NEWLANDS, RONDEBOSCH, ROSEBANK, RIGHT INTO VICTORIA ROAD, MOWBRAY TO MOWBRAY PUBLIC TRANSPORT INTERCHANGE, RIGHT INTO MAIN ROAD, RIGHT INTO MOWBRAY OFF RAMP, INTO SETTLERS WAY, LEFT INTO PINELANDS OFF RAMP, INTO FOREST DRIVE, RIGHT INTO JAN SMUTS DRIVE, LEFT INTO VIKING WAY, LEFT INTO VANGUARD DRIVE, WHICH BECOMES THE N7, LEFT INTO THE N1, LEFT INTO CENTURY CITY OFF RAMP, INTO RATANGA ROAD, RIGHT INTO CENTURY CITY TRANSPORT INTERCHANGE AND RETURN ALONG THE SAME ROUTE PICKING UP AND DROPPING OFF PASSENGERS ALONG THE ROUTE.

OP.8384359. (2) SOPAZI THOBELA T T ID NO 8910175918087. (3) DISTRICT: WYNBERG. POSTAL ADDRESS: 54 BRINGTON STREET, LANGA, LANGA, 7455. (4) NEW APPLICATION. (5) 1 X 15 PASSENGERS. (6) THE CONVEYANCE OF OTHER. (7) AUTHORITY: SCHOLAR SERVICE

-----

THE CONVEYANCE OF LEARNERS FROM THEIR RESIDENCES WHICH IS SITUATED IN LANGA TO THEIR RESPECTIVE SCHOOL NAMELY MOSHESH PRIMARY SCHOOL AND RETURN ALONG THE SAME ROUTE. TIME TABLE

MORNING 06H00 - 08H00 AFTERNOON 12H00 - 16H00

OP.8384368. (2) BULELANI B ID NO 8109035940080. (3) DISTRICT: MOSSELBAAI. POSTAL ADDRESS: 5315 BAMBATHA STREET, ASLA PARK, MOSSEL-BAY, 6500. (4) NEW APPLICATION. (5) 1 X 15 PASSENGERS. (6) THE CONVEYANCE OF TAXI PASSENGERS. (7) AUTHORITY: X43 MOSSEL BAY TO THEMBALETHU

FROM MOSSEL BAY LONG DISTANCE TAXI RANK, RIGHT IN POWRIE STREET, RIGHT IN MONTAQUE STREET, RIGHT IN CHURCH STREET, LEFT IN GEORGE ROAD, RIGHT IN LOUIS FOURIE ROAD, LEFT IN LINK ROAD, RIGHT ONTO THE N2 TO THEMBALETHU TAXI RANK AND RETURN ON THE SAME ROUTE. W84 MOSSEL BAY - PORT ELIZABETH (NORWICH RANK)

FROM MOSSEL BAY TAXI RANK JOIN N2 VIA GEORGE SMALL TOWNS AND VILLAGE / FARMS VIA WILDERNESS VIA SEDGEFIELD VIA KNYSNA VIA PLETTENBERG BAY VIA TSITSIKAMA VIA HUMANSDORP TO PORT ELIZABETH (NORWICH RANK) AND RETURN. N1 MOSSEL BAY - STERKSPRUIT FROM MOSSEL BAY TAXI RANK MAYIXHALE STREET, KWANONQABA RANK, LEFT IN LOUIS FOURIE ROAD, LEFT INTO LINK ROAD ONTO N2 OFF-RAMP, GEORGE AIRPORT (MR347), JOIN TR101 TO BLANCO AND PROCEED WITH N9, UNIONDALE, WILLOWMORE, ABERDEEN, GRAAFF-REINETTE, MIDDELBURG, TURN LEFT JOIN R61, TO STEYNBURG, PROCEED STRAIGHT AND TURN LEFT, BURGERSDORP, ALIWAL NORTH, TURN LEFT, LADY GREY, TURN LEFT TO STERKSPRUIT AND RETURN, SUBJECT TO THE CONDITION THAT NO PASSENGERS ARE TO BE PICKED UP AFTER LEAVING MOSSEL BAY AND ON THE RETURN JOURNEY THAT NO PASSENGERS ARE TO BE SET DOWN BEFORE REACHING MOSSEL BAY. X54 MOSSEL BAY - NJOLI

FROM MOSSEL BAY TAXI RANK INTO MARSH STREET TURN RIGHT INLOUIS FOURIE ROAD TURN LEFT IN LINK ROAD TURN RIGHT ONTO THE N2 VIA GEORGE, VIA WILDERNESS, VIA SEDGEFIELD, KNYSNA, VIA PLETTENBERG BAY VIA TSITSIKAMMA, VIA HUMANSDORP VIA JEFFREYS BAY, TO NJOLI TAXI RANK AND RETURN BACK ALONG THE SAME ROUTE. X55 MOSSEL BAY - BEAUFORT WEST

FROM MOSSEL BAY TAXI RANK TURN RIGHT IN LOUIS FOURIE ROAD, JOIN THE R328 VIA BRANDWACHT VIA RUITER BOS VIA OUDTSHOORN, VIA DYSSEL DORP VIA DE RUST TO BEAUFORT WEST AND RETURN BACK ALONG THE SAME ROUTE. U4 MOSSEL BAY - LADY FRERE

#### -----

FROM MOSSEL BAY LONG DISTANCE TAXI RANK VIA N2, VIA GEORGE VIA UNIONDALE VIA WILLOWMORE VIA ABERDEEN VIA GRAAF REINETTE VIA CRADOCK VIA TARKASTAD VIA QUEENSTOWN TO LADY FRERE TAXI RANK AND RETURN ALONG THE SAME ROUTE. J9 MOSSELBAY - OUDTSHOORN

FROM MOSSEL BAY TAXI RANK TURN RIGHT INTO MARSH STREET TURN RIGHT LOUIS FOURIE ROAD CROSS ROBINSEN PASS TURN RIGHT INTO VOORTREKKER STREET LEFT INTO ADDERLEY STREET LEFT INTO BOND STREET PROCEED UNTIL UNIE PLEIN TAXI RANK OUDTSHOORN AND RETURN ALONG THE SAME ROUTE. N2 MOSSEL BAY - UMTATA

-----

FROM MOSSEL BAY TAXI RANK MAYIXHALE STREET, KWANONQABA RANK, LEFT IN LOUIS FOURIE ROAD, LEFT INTO LINK ROAD ONTO N2 OFF-RAMP, VIA GEORGE AIRPORT (MR347), JOIN TR101 TO BLANCO AND PROCEED WITH N9, UNIONDALE, WILLOWMORE, ABERDEEN, GRAAFF-REINETTE, TURN RIGHT TO CRADOCK, TARKASTAD, QUEENSTOWN, COFIMVABA, ENGCOBO, UMTATA AND RETURN SUBJECT TO THE CONDITION THAT NO PASSENGERS ARE TO BE PICKED UP AFTER LEAVING MOSSEL BAY AND ON THE RETURN JOURNEY THAT NO PASSENGERS TO BE SET DOWN BEFORE REACHING MOSSEL BAY. X48 MOSSEL BAY - ENGCOBO

-----

FROM KWANONQABA TAXI RANK, MAYIXHALE STREET, LEFT IN LOUIS FOURIE ROAD, LEFT INTO LINK ROAD ONTO THE N2 OFFRAMP, VIA GEORGE AIRPORT (MR347), JOIN TR101 TO BLANCO AND PROCEED WITH N9 VIA UNIONALE, VIA ABERDEEN VIA GRAAF-REINETTE TURN RIGHT TO CRADOCK VIA TARKASTAD VIA QEEUNSTOWN, COFIMVABA TO ENGCOBO AND RETURN WITH THE SAME ROUTE. V28 MOSSEL BAY - MITCHELL'S PLAIN

FROM MOSSEL BAY LONG DISTANCE TAXI RANK JOIN N2 VIA SWELLENDAM VIA HEIDELBERG VIA CALEDON VIA GRABOUW VIA SOMERSET WEST TO MITCHELL'S PLAIN LONG DISTANCE TAXI RANK AND RETURN ALONG THE SAME ROUTE. U11 MOSSEL BAY - KNYSNA

FROM MOSSEL BAY LONG DISTANCE TAXI RANK VIA GROOT BRAKRIVIER VIA GEORGE VIA WILDERNESS VIA SEDGEFIELD TO KNYSNA TAXI RANK AND RETURN ALONG THE SAME ROUTE.

U10 MOSSEL BAY - UMTATA

FROM MOSSEL BAY LONG DISTANCE TAXI RANK VIA GEORGE VIA KNYSNA VIA PLETTENBERG BAY VIA HUMANSDORP VIA JEFFREY'S BAY VIA PORT ELIZABETH VIA GRAHAMS TOWN VIA PEDDIE VIA KING WILLIAMSTOWN VIA KOMGA VIA BUTTERWORTH TO UMTATA TAXI RANK AND RETURN ALONG THE SAME ROUTE. T62 MOSSEL BAY - KHAYELITSHA SITE C LONG DISTANCE

FROM MOSSEL BAY TAXI RANK VIA N2 VIA RIVERSDALE VIA SWELLENDAM VIA HEIDELBERG VIA RIVIERSONDEREND VIA CALEDON VIA GRABOUW VIA SOMERSET WEST TO KHAYELITSHA LONG DISTANCE TAXI RANK (KUWAIT) AND RETURN. W86 MOSSEL BAY - KHAYELITSHA

FROM MOSSEL BAY VIA RIVERSDALE VIA HEIDELBERG, VIA SWELLENDAM TURN RIGHT TO ROBERTSON, VIA WORCESTER TURN LEFT TO N1 PAARL, VIA KRAAIFONTEIN, TURN LEFT TO R300 AND TURN LEFT TO N2, TO KHAYELITSHA AND RETURN. U52 MOSSEL BAY - LUSIKISIKI

FROM MOSSEL BAY LONG DISTANCE TAXI RANK VIA BLANCO, VIA UNIONDALE VIA ABERDEEN VIA GRAAF - REINET VIA CRADOCK VIA QUEENSTOWN VIA COMFIMVABA VIA ENGCOBO VIA UMTATA TO LUSIKISIKI TAXI RANK AND RETURN ALONG THE SAME ROUTE. O75 MOSSEL BAY - LUSIKISIKI

FROM MOSSEL BAY TAXI RANK VIA N2 VIA GEORGE VIA KNYSNA VIA PLETTENBERG BAY VIA HUMANSDORP VIA PORT ELIZABETH VIA KING WILLIAMS TOWN VIA UMTATA TO LUSIKISIKI LONG DISTANCE RANK AND RETURN ALONG THE SAME ROUTE. U40 MOSSEL BAY - NOUPOORT

FROM KWA NONQABA TAXI RANK IN MOSSEL BAY VIA N2 VIA GEORGE VIA UNIONDALE VIA WILLOWMORE VIA GRAAF - REINET VIA MIDDLEBURG CAPE TO NOUPOORT AND RETURN ALONG THE SAME ROUTE. MOSSEL BAY - KIMBERLEY

FROM MOSSEL BAY, VIA OUDSHOORN VIA BEAUFORTH WEST VIA VICTORIA WEST VIS BRITZTOWN VIS STRYDENBERG WEG VIA HOPE TOWN TO KIMBERLY AND RETURN BACK ALONG THE SAME ROUTE.

OP.8384385. (2) OLIPHANT KIEWIET PETRUS KP ID NO 5612145016082. (3) DISTRICT: WORCESTER. POSTAL ADDRESS: LELIESINGEL 912, TOUWSRIVIER, 6880. (4) NEW APPLICATION. (5) 1 X 65 PASSENGERS. (6) THE CONVEYANCE OF OTHER. (7) AUTHORITY: CHARTER SERVICE

FROM PICK UP POINTS WITHIN A RADIUS OF 80 KILOMETRES FROM PLACE OF BUSINESS WHICH IS SITUATED AT 912 LELIESINGEL TOUWSRIVIER TO POINTS WITHIN THE REPUBLIC OF SOUTH AFRICA AND RETURN ALONG THE SAME ROUTE.

OP.8384402. (2) LAKEY COLIN MICHAEL CM CM ID NO 5909095287089. (3) DISTRICT: KUILSRIVIER. POSTAL ADDRESS: 47 LOHR CRESCENT, SILVERSANDS, KUILSRIVWER, 7580. (4) NEW APPLICATION. (5) 1 X 14 PASSENGERS. (6) THE CONVEYANCE OF OTHER. (7) AUTHORITY: CHARTER SERVICE

FROM PICK UP POINTS WITHIN A RADIUS OF 40 KILOMETRES FROM PLACE OF BUSINESS WHICH IS SITUATED AT 47 LOHR CRESENT SILVERSANDS KUILSRIVER TO POINTS WITHIN THE WESTERN CAPE PROVINCE AND RETURN ALONG THE SAME ROUTE.

SITUATED AT 3240 ZONE 7, THEMBALETHU, GEORGE TO POINTS WITHIN THE REPUBLIC OF SOUTH AFRICA AND RETURN. MINIBUS SERVICE

880 THEMBALETHU - GEORGE

-----

No. 41174 87

FROM POINTS WITHIN THE SUBURD OF THEMBALETHU ALONG SANDKRAAL ROAD, LEFT INTO NGAKANI STREET, RIGHT INTO SANDKRAAL ROAD, LEFT TO NEW EXTENSION WITHOUT STREET NAMES, LEFT INTO SANDKRAAL ROAD, INTO ALBERT STREET, RIGHT INTO CRADOCK STREET, RIGHT INTO TAXI RANK INTO CRADOCK STREET GEORGE AND RETURN ALONG THE SAME ROUTE SUBJECT TO CONDITION THAT NO PASSENGERS ARE PICK UP ALONG SANDKRAAL ROAD.

OP.8384428. (2) RADIJEJE MONDE M ID NO 6702275594088. (3) DISTRICT: MOSSELBAAI. POSTAL ADDRESS: PO BOX 806, DA-GAMASKOP, MOSSEL BAY, 6501. (4) NEW APPLICATION. (5) 1 X 16 PASSENGERS. (6) THE CONVEYANCE OF TAXI PASSENGERS. (7) AUTHORITY: 858 MOSSEL BAY - MOSSEL BAY

FROM THE TAXI RANK IN MOSSEL BAY TO POINTS WITHIN THE MUNICIPAL AREA OF MOSSEL BAY AND RETURN. N2 MOSSEL BAY - UMTATA

FROM MOSSEL BAY TAXI RANK MAYIXHALE STREET, KWANONQABA RANK, LEFT IN LOUIS FOURIE ROAD, LEFT INTO LINK ROAD ONTO N2 OFF-RAMP, VIA GEORGE AIRPORT (MR347), JOIN TR101 TO BLANCO AND PROCEED WITH N9, UNIONDALE, WILLOWMORE, ABERDEEN, GRAAFF-REINETTE, TURN RIGHT TO CRADOCK, TARKASTAD, QUEENSTOWN, COFIMVABA, ENGCOBO, UMTATA AND RETURN SUBJECT TO THE CONDITION THAT NO PASSENGERS ARE TO BE PICKED UP AFTER LEAVING MOSSEL BAY AND ON THE RETURN JOURNEY THAT NO PASSENGERS TO BE SET DOWN BEFORE REACHING MOSSEL BAY. N1 MOSSEL BAY - STERKSPRUIT

FROM MOSSEL BAY TAXI RANK MAYIXHALE STREET, KWANONQABA RANK, LEFT IN LOUIS FOURIE ROAD, LEFT INTO LINK ROAD ONTO N2 OFF-RAMP, GEORGE AIRPORT (MR347), JOIN TR101 TO BLANCO AND PROCEED WITH N9, UNIONDALE, WILLOWMORE, ABERDEEN, GRAAFF-REINETTE, MIDDELBURG, TURN LEFT JOIN R61, TO STEYNBURG, PROCEED STRAIGHT AND TURN LEFT, BURGERSDORP, ALIWAL NORTH, TURN LEFT, LADY GREY, TURN LEFT TO STERKSPRUIT AND RETURN, SUBJECT TO THE CONDITION THAT NO PASSENGERS ARE TO BE PICKED UP AFTER LEAVING MOSSEL BAY AND ON THE RETURN JOURNEY THAT NO PASSENGERS ARE TO BE SET DOWN BEFORE REACHING MOSSEL BAY. X48 MOSSEL BAY - ENGCOBO

FROM KWANONQABA TAXI RANK, MAYIXHALE STREET, LEFT IN LOUIS FOURIE ROAD, LEFT INTO LINK ROAD ONTO THE N2 OFFRAMP, VIA GEORGE AIRPORT (MR347), JOIN TR101 TO BLANCO AND PROCEED WITH N9 VIA UNIONALE, VIA ABERDEEN VIA GRAAF-REINETTE TURN RIGHT TO CRADOCK VIA TARKASTAD VIA QEEUNSTOWN, COFIMVABA TO ENGCOBO AND RETURN WITH THE SAME ROUTE. P79 MOSSEL BAY - LUSIKISIKI

-----

FROM MOSSEL BAY VIA N2, GEORGE, KNYSNA, PLETTENEBRG BAY, TSITSIKAMA, PORT ELIZABETH, UITENHAGE, COLCHESTER, CRADOCK, PORT ALFRED, GRAHAMSTOWN, PEDDIE, KING WILLIAMS TOWN, BISHO, KOMGA, BUTTERWORTH, IDUTYWA, UMTATA TO LUSIKISIKI AND RETURN.

J9 MOSSELBAAI - OUDTSHOORN

FROM MOSSEL BAY TAXI RANK TURN RIGHT INTO MARSH STREET TURN RIGHT LOUIS FOURIE ROAD CROSS ROBINSEN PASS TURN RIGHT INTO VOORTREKKER STREET LEFT INTO ADDERLEY STREET LEFT INTO BOND STREET PROCEED UNTIL UNIE PLEIN TAXI RANK OUDTSHOORN AND RETURN ALONG THE SAME ROUTE. V28 MOSSEL BAY - MITCHELL'S PLAIN

FROM MOSSEL BAY LONG DISTANCE TAXI RANK JOIN N2 VIA SWELLENDAM VIA HEIDELBERG VIA CALEDON VIA GRABOUW VIA SOMERSET WEST TO MITCHELL'S PLAIN LONG DISTANCE TAXI RANK AND RETURN ALONG THE SAME ROUTE. W84 MOSSEL BAY - PORT ELIZABETH (NORWICH RANK)

FROM MOSSEL BAY TAXI RANK JOIN N2 VIA GEORGE SMALL TOWNS AND VILLAGE / FARMS VIA WILDERNESS VIA SEDGEFIELD VIA KNYSNA VIA PLETTENBERG BAY VIA TSITSIKAMA VIA HUMANSDORP TO PORT ELIZABETH (NORWICH RANK) AND RETURN. OP.8384430. (2) MOKOENA PATRICK EZEKIEL HESHE PEH ID NO 5803065943088. (3) DISTRICT: CAPE TOWN. POSTAL ADDRESS: PO BOX 275, EPPING INDUSTRY, CAPE TOWN, 7475. (4) NEW APPLICATION. (5) 1 X 23 PASSENGERS. (6) THE CONVEYANCE OF OTHER. (7) AUTHORITY: Z02 STOCK ROAD, PHILLIPI - JOHANNESBURG VIA N1

FROM JOE GQABI LONG DISTANCE FACILITY, RIGHT INTO TERMINUS ROAD, AT INTERSECTION TURN RIGHT INTO MARKET ROAD. AT INTERSECTION TURN RIGHT INTO STOCK ROAD (M36). TURN LEFT ONTO R300 ONRAMP AT STOCK ROAD / AZ BERMAN INTERSECTION. CARRY ON ALONG R300. TAKE N1 (PAARL) OFF RAMP TO THE RIGHT AT R300 / N1 INTERCHANGE AND CONTINUE ALONG N1. ALONG N1 TO BEAUFORT WEST, THREE SISTERS, RICHMOND, HANOVER, COLESBURG, TROMPSBURG, BLOEMFONTEIN, WINBURG, VENTERSBURG, BRANDFORT, THEUNISSEN, WELKOM, KROONSTAD, KOPPIES, VREDEFORT, PARYS, SASOLBURG, VEREENIGING, VANERBIJLPARK, SEBONKENG, EVATON, ORANGE FARM, MEYERTON, LENASIA, SOWETO TO JOHANNESBURG AND RETURN ALONG THE SAME ROUTE.

Z03 STOCK ROAD, PHILLIPI - JOHANNESBUR VIA N12

FROM JOE GQABI LONG DISTANCE FACILITY, RIGHT INTO TERMINUS ROAD, AT INTERSECTION TURN RIGHT INTO MARKET ROAD. AT INTERSECTION TURN RIGHT INTO STOCK ROAD (M36). TURN LEFT ONTO R300 ONRAMP AT STOCK ROAD /AZ BERMAN INTERSECTION. CARRY ON ALONG R300. TAKE N1 (PAARL) OFF RAMP TO THE RIGHT AT R300 / N1 INTERCHANGE AND CONTINUE ALONG N1. ALONG N1 TO BEAUFORT WEST, THREE SISTERS, LEFT ONTO N12 TO VICTORIA WEST, BRITSTOWN, STRYDEDBURG, HOPETOWN, INTO KIMBERLY, TO WARRENTON, CHRISTIANA, BLOEMHOF, WOLMARANSTAD, KLERKSDORP, POTCHEFSTROOM, CARLTONVILLE, RANDOFNTEIN, KRUGERSDORP, ROODEPOORT, BOSKBURG, BENONI, SPRINGS, GERMISTON TO JOHANNESBURG AND RETURN THE SAME ROUTE.

Z04 STOCK ROAD, PHILLIPI - RICHARDS BAY

FROM JOE GQABI LONG DISTANCE FACILITY, RIGHT INTO TERMINUS ROAD, AT INTERSECTION TURN RIGHT INTO MARKET ROAD. AT INTERSECTION TURN RIGHT INTO STOCK ROAD (M36). TURN LEFT ONTO R300 ON RAMP AT STOCK ROAD / AZ BERMAN INTERSECTION. CARRY ON ALONG R300. TAKE N1 (PAARL) OFF RAMP TO THE RIGHT AT R300 / N1 INTERCHANGE AND CONTINUE ALONG N1. ALONG N1 TO BEAUFORT WEST, RIGHT INTO R61, ALONG TO UMTATA, LEFT INTO N2 TO KOKSTAD, INTO PORT SHEPSTONE ALONG N2 VIA IXOPO INTO PIETERMARITZBURG, TO DURBAN, ALONG N2 TO UMDLOTI, TO TONGAAT, KWA DUKUZA, TUGELA MOUTH, MTUNZINI, LEFT TO EMPANGENI AND RIGHT TO RICHARDS BAY AND RETURN ALONG THE SAME ROUTE. Z05 STOCK ROAD, PHILLIPI - DURBAN VIA BLOEMFONTEIN

FROM JOE GQABI LONG DISTANCE FACILITY, RIGHT INTO TERMINUS ROAD, AT INTERSECTION TURN RIGHT INTO MARKET ROAD. AT INTERSECTION TURN RIGHT INTO STOCK ROAD (M36). TURN LEFT ONTO R300 ON RAMP AT STOCK ROAD /AZ BERMAN INTERSECTION. CARRY ON ALONG R300. TAKE N1 (PAARL) OFF RAMP TO THE RIGHT AT R300 / N1 INTERCHANGE AND CONTINUE ALONG N1. ALONG N1 TO BEAUFORT WEST, THREE SISTERS, RICHMOND, HANOVER, COLESBURG, TROMPSBURG, BLOEMFONTEIN, WINBURG, SENEKAL, BETHLEHEM, HARRISMITH, RIHT INTO N3 TO ESTCORT, HOWICK TO PIETERMARITZBURG, CAMPER DOWN, CATO RIDGE, HILLCREST, PINETOWN TO DURBAN AND RETURN ALONG THE SAME ROUTE.

Z06 STOCK ROAD, PHILLIPI - DURBAN VIA EASTERN CAPE

FROM JOE GQABI LONG DISTANCE FACILITY, RIGHT INTO TERMINUS ROAD, AT INTERSECTION TURN RIGHT INTO MARKET ROAD. AT INTERSECTION TURN RIGHT INTO STOCK ROAD (M36). TURN LEFT ONTO R300 ON RAMP AT STOCK ROAD / AZ BERMAN INTERSECTION. CARRY ON ALONG R300. TAKE N1 (PAARL) OFF RAMP TO THE RIGHT AT R300 / N1 INTERCHANGE AND CONTINUE ALONG N1. ALONG N1 TO BEAUFORT WEST, RIGHT INTO R61, ALONG R61 TO ABERDEEN, GRAAFF REINET, CRADOCK, TARKASTAD, QUEENSTOWN, COFIMVABA, ENGCOBO TO UMTATA, LEFT INTO N2 QUMBU, MOUNT AYLIFF, TO KOKSTAD, HARDING, PADDOCK, PORT SHEPSTONE, TO UMKOMAAS, UMGABABA, AMANZIMTOTI, UMLAZI, CHATSWORTH TO DURBAN AND RETURN ALONG THE SAME ROUTE. Z07 STOCK ROAD, PHILLIPI - PORT ELIZABETH FROM JOE GQABI LONG DISTANCE FACILITY, RIGHT INTO TERMINUS ROAD, AT INTERSECTION TURN RIGHT INTO MARKET ROAD. AT INTERSECTION TURN RIGHT INTO STOCK ROAD (M36). TURN LEFT ONTO R300 ON RAMP AT STOCK ROAD / AZ BERMAN INTERSECTION. CARRY ON ALONG R300. TAKE N1 OFF RAMP TO THE RIGHT AND CONTINUE ALONG N1, TAKE N2 (SOMERSET WEST) OFF RAMP TO THE RIGHT AT R300 / N2 INTERCHANGE. ALONG N2 TO VIA GRABOUW, VIA CALEDON, ALONG N2 TO RIVIERSONDEREND, STORMSVLEI, TO SWELLENDAM, VIA RIVERSDALE, TO MOSSEL BAY, BACK TO N2, VIA GEORGE, KNYSNA, TO PLETTENBERG BAY, BACK TO N2 VIA TSITSIKAMA, INTO HUMANDSDORP, VIA JEFFREYS BAY, BACK TO N2, VIA UITENHAGE, TO PORT ELIZABETH AND RETURN ALONG THE SAME ROUTE.

OP.8384478. (2) SOMDAKA NOBALA N ID NO 7001017731085. (3) DISTRICT: KUILSRIVIER. POSTAL ADDRESS: 77 BABA STREET, EXT.4, MFULENI, 7100 C/O KHOLIWE NXHOWA J7 NALEDI CRESCENT, MFULENI. (4) NEW APPLICATION. (5) 1 X 22 PASSENGERS. (6) THE CONVEYANCE OF TAXI PASSENGERS. (7) AUTHORITY:

408 MFULENI - BELLVILLE

FROM TAXI RANK IN MAIN ROAD MFULENI, LEFT INTO EERSTE RIVER WAY, LEFT INTO ROTTERDAM ROAD, LEFT INTO HINDLE ROAD, RIGHT INTO SILVERSAND, LEFT INTO NELSON MANDELA DRIVE, RIGHT ONTO OFF-RAMP R300, ONTO R300, LEFT INTO STRAND ROAD WHICH BECOMES VOORTREKKER ROAD, LEFT INTO BELLRAIL ROAD AT STIKLAND, ALONG BELLRAIL ROAD OVER MODDERDAM ROAD INTO BELLVILLE TAXI RANK BELLVILLE AND RETURN ALONG THE SAME ROUTE. M17 MFULENI - STELLENBOSCH

FROM MFULENI TAXI RANK IN MAIN ROAD, RIGHT INTO EERSTE RIVER WAY, LEFT INTO OLD FAURE ROAD, LEFT INTO BADEN POWELL DRIVE, ONTO R310 ALONG RIGHT IN R44, LEFT WITH BILL STREET, LEFT INTO BIRD STREET AT TAXI RANK AND RETURN ALONG THE SAME ROUTE.

M18 MFULENI - SOMERSET WEST

FROM TAXI RANK MAIN ROAD, MFULENI, TURN RIGHT INTO EERSTE RIVER WAY, TURN LEFT INTO OLD FAURE ROAD, TURN RIGHT ALONG BADEN POWELL DRIVE, TURN LEFT INTO N2, TURN LEFT INTO VICTORIA ROAD, TURN RIGHT INTO ANDRIES PRETORIUS STREET, TURN LEFT INTO CHURCH STREET INTO OK BAZAAR TAXI RANK, SOMERSET WEST AND RETURN VIA THE SAME ROUTE. D89 MFULENI - EAST LONDON

FROM TAXI RANK IN MAIN ROAD MFULENI, INTO MAIN ROAD, LEFT INTO EERSTE RIVER WAY, LEFT INTO ROTTERDAM ROAD, LEFT INTO HINDLE ROAD, RIGHT ONTO R300, ONTO N1, ALONG N1 TO BEAUFORT WEST, RIGHT INTO R61, ALONG R61 TO EAST LONDON AND RETURN ALONG THE SAME ROUTE. E55 MFULENI - UMTATA

LOS INTOLLINI - OMITA

FROM TAXI RANK IN MFULENI, INTO MAIN ROAD, LEFT INTO EERSTE RIVER WAY, LEFT INTO ROTTERDAM ROAD, LEFT INTO HINDLE ROAD, RIGHT ONTO R300, ONTO N1, ALONG N1 TO BEAUFORT WEST, RIGHT INTO R61, ALONG R61 TO UMTATA WHICH BECOMES MAIN ROAD UMTATA, TO TAXI RANK IN MAIN ROAD UMTATA AND RETURN ALONG THE SAME ROUTE.

E56 MFULENI - MACLEAR

FROM TAXI RANK IN MFULENI, INTO MAIN ROAD, LEFT INTO EERSTE RIVER WAY, LEFT INTO ROTTERDAM ROAD, LEFT INTO HINDLE ROAD, RIGHT ONTO R300, ONTO N1, ALONG N1 TO HANOVER, RIGHT INTO R56, ALONG R56 TO TAXI RANK IN MACLEAR AND RETURN ALONG THE SAME ROUTE. Q78 MFULENI - IDUTYWA

FROM MFULENI TAXI RANK IN MAIN ROAD LEFT INTO EERSTERIVER WAY LEFT INTO ROTTERDAM ROAD LEFT INTO MIDDLE ROAD RIGHT INTO R300 ONTO N1 ALONG INTO BEUAFORT WEST RIGHT INTO R61, COFIMVABA TURN RIGHT TO TSOMO, MGQAMAKWE, BUTTERWORTH, IDUTYWA AND RETURN ALONG THE SAME ROUTE.

## Q79 MFULENI - GATYANE - WILLOWVALLE

FROM MFULENI TAXI RANK IN MAIN ROAD LEFT INTO EERSTERIVER WAY LEFT INTO ROTTERDAN ROAD LEFT INTO MIDDLE ROAD RIGHT INTO R300 ONTO N1 ALONG INTO BEAUFORT WEST RIGHT INTO R61, COFIMVABA TURN RIGHT INTO TSOMO, NGQAMAKWE, BUTTERWORTH, IDUTYWA TURN RIGHT R410, GATYANE SUNSHINE RAND, WILLOWVALE AND RETURN.

OP.8384479. (2) ADONIS MICHAEL M ID NO 5911085165085. (3) DISTRICT: BELLVILLE. POSTAL ADDRESS: 7 FELECIA STREET, VOORBRUG, DELFT, 7100 C/O MR G J SPEELMAN P O BOX 328, ELSIES RIVER, 7490. (4) NEW APPLICATION. (5) 1 X 9 PASSENGERS. (6) THE CONVEYANCE OF OTHER. (7) AUTHORITY: SCHOLAR SERVICE

-----

THE CONVEYANCE OF LEARNERS FROM THEIR RESIDENCES WHICH IS SITUATED IN DELFT TO THEIR RESPECTIVE SCHOOLS NAMELY BELHAR PRIMARY SCHOOL AND ST. AUGUSTINE PRIMARY SCHOOL AND RETURN ALONG THE SAME ROUTE. TIME TABLE

MORNING 06H00 - 07H50 AFTERNOON 13H00 - 15H00

OP.8384516. (2) MARTHA M ID NO 6707180481081. (3) DISTRICT: KNYSNA. POSTAL ADDRESS: 72 EURILA STREET, KRANSHOEK, PLETTENBERG-BAY, 6600. (4) NEW APPLICATION. (5) 1 X 15 PASSENGERS. (6) THE CONVEYANCE OF TAXI PASSENGERS. (7) AUTHORITY: MINIBUS SERVICE

777 KWANONKUTHULA - PLETTENBERG BAY

FROM TAXI RANK AT CORNER OF SKOSANA AND SISHUBU STREETS KWANONKUTHULA, INTO SISHUBA STREET, RIGHT ONTO THE N2, ALONG N2, RIGHT INTO MARINE DRIVE, LEFT INTO SEAWITCH AVENUE TO THE TAXI RANK IN PLETTENBERG BAY AND RETURN ALONG THE SAME ROUTE.

826 PLETTENBERG BAY - KNYSNA

FROM TAXI RANK AT PLETTENBERG BAY INTO HOOG STREET RIGHT INTO MARINE ROAD LEFT INTO N2 LINK TO MAIN STREET KNYSNA LEFT INTO GREY STREET LEFT INTO NELSON STREET TO TAXI RANK AT KNYSNA AND RETURN ALONG THE SAME ROUTE. X31 KWANOKUTHULA - KEURBOOMS

FROM KWANOKUTHULA TAXI RANK INTO SISHUBA STREET, RIGHT ONTO N2 RIGHT TO KEURBOOMS STAND AND RETURN ALONG THE SAME ROUTE. X41 KWANOKUTHULA - MARKETSQUARE

FROM THE TAXI RANK AT THE CORNER OF SKOSANA AND SISHUBA STREET, KWANOKUTHULA, INTO SISHUBA STREET, RIGHT INTO N2, ALONG N2, RIGHT INTO MARINE DRIVE, LEFT INTO SEAWITCH AVENUE, TO TAXI RANK IN PLETTENBERG BAY, FROM PLETTENBERG BAY TAXI RANK, LEFT INTO HIGH STREET, LEFT TO BEACON WAY, THROUGH INTO MARKET SQUARE AND RETURN ALONG THE SAME ROUTE. X40 PLETTENBERG BAY - MOSSELBAY

FROM PLETTENBERG BAY TAXI RANK, TURN RIGHT INTO MARINE DRIVE, LEFT ONTO N2, PROCEED VIA KNYSNA, VIA SEDGEFIELD, VIA WILDERNESS, VIA GEORGE, LEFT OFF N2 TO LANGEBERG MALL, TURN RIGHT AND PROCEED TO MOSSELBAY TAXI RANK AND RETURN ALONG THE SAME ROUTE. X39 PLETTENBERG BAY - GEORGE

FROM PLETTENBERG BAY TAXI RANK INTO MARINE DRIVE, LEFT ONTO N2 VIA KNYSNA, VIA SEDGEFIELD, VIA WILDERNESS, PROCEED TO GEORGE AND RETURN ALONG THE SAME ROUTE. O88 KWANOKUTHULA - KHAYELITSHA

FROM KWANOKUTHULATAXI RANK TURN LEFT INTO SKOSANA STREET THEN RIGHT INTO

SISHUBA STREET, PROCEED TO THE N2 AND TURN LEFT AT THE N2, PROCEED ON THE N2 VIA KNYSNA, VIA TEMBALETHU, VIA MOSSELBAY, PASS RIVERSDALE, PASS SWELLENDAM, PASS RIVIERSONDEREND, PASS GRABOUW VIA SOMERSET WEST, PROCEED TO KHAYELITSHA RANK, DROP OFF AND PICK UP AND RETURN VIA SAME ROUTE. 089 KWANOKUTHULA - EAST LONDON

### -----

FROM KWANOKUTHULA TAXI RANK TURN LEFT INTO SKOSANA STREET THEN RIGHT INTO SISHUBA STREET PROCEED TOWARDS N2 AND TURN RIGHT AT THE N2, PROCEED ON N2 VIA HUMANSDORP VIA NJOLI SQUARE, THROUGH GRAHAMSTOWN, VIA PEDDIE THROUGH KING WILLIAM'S TOWN, PROCEED PAST BERLIN AND PROCEED TO EMTHINI TAXI RANK IN EAST LONDON AND RETURN VIA SAME ROUTE. 090 KWANOKUTHULA - UMTHATHA

-----

FROM KWANOKUTHULA TAXI RANK, LEFT INTO SKOSANA STREET, RIGHT INTO SISHUBA STREET, RIGHT AT N2, PROCEED VIA HUMANSDORP VIA NJOLI SQUARE, VIA GRAHAMSTOWN, VIA PEDDIE, THROUGH KING WILLIAM'S TOWN, THROUGH KOMGA, VIA BUTTERWORTH TAXI RANK, VIA IDUTYWA, PROCEED TO UMTHATHA TAXI RANK AND RETURN BY THE SAME ROUTE. 091 KWANOKUTHULA - QUEENSTOWN

FROM KWANOKUTHULA TAXI RANK, LEFT INTO SKOSANA STREET, RIGHT INTO SISHUBA STREET, RIGHT INTO N2, PROCEED VIA HUMANSDORP, VIA NJOLI SQUARE, VIA GRAHAMSTOWN, VIA FORT BEAUFORT, VIA SEYMORE, VIA WHITTLESEA AND PROCEED TO QUEENSTOWN TAXI RANK, DROP OFF AND PICK UP AND RETURN VIA SAME ROUTE. 092 KWANOKUTHULA - MIDDLEBURG CAPE

FROM KWANOKUTHULA TAXI RANK, LEFT INTO SKOSANA STREET, RIGHT INTO SKOSANA STREET LEFT AT N2, PASS KNYSNA VIA GEORGE, PASS WILLOWMORE, PASS ABERDEEN, PASS GRAAFF REINET AND PROCEED TO MIDDELBURG CAPE TAXI RANK AND RETURN BY THE SAME ROUTE.

**O93 KWANOKUTHULA - LADY FRERE** 

FROM KWANOKUTHULA TAXI RANK, LEFT INTO SKOSANA STREET, RIGHT INTO SISHUBA STREET, RIGHT AT N2, PASS HUMANSDORP VIA NJOLI SQUARE, VIA GRAHAMSTOWN, VIA FORT BEAUFORT, VIA SADA / WHITTLESEA VIA QUEENSTOWN PROCEED TO LADY FRERE AND RETURN VIA SAME ROUTE. 094 KWANOKUTHULA - LUSIKISIKI

\_\_\_\_\_

FROM KWANOKUTHULA TAXI RANK, LEFT INTO SKOSANA STREET, RIGHT INTO SISHUBA STREET, RIGHT ON THE N2, PROCEED PAST HUMANSDORP, VIA NJOLI SQUARE, VIA GRAHAMSTOWN, VIA PEDDIE, THROUGH KING WILLIAM'S TOWN, PASS KOMGA, THROUGH BUTTERWORTH, VIA IDUTYWA, THROUGH PASS THROUGH UMTATA, LIBODE AND PORT ST JOHNS, PROCEED TO LUSIKISIKI TAXI RANK AND RETURN VIA SAME ROUTE. 095 PLETTENBERG BAY - OUDTSHOORN

FROM PLETTENBERG BAY TAXI RANK VIA KNYSNA VIA MOSSELBAY PROCEED TO OUDTSHOORN TAXI RANK AND RETURN VIA THE SAME ROUTE. 096 KWANOKUTHULA - EAST LONDON

FROM KWANOKUTHULA TAXI RANK, LEFT INTO SKOSANA STREET, RIGHT INTO SISHUBA STREET, RIGHT ON N2, PROCEED VIA HUMANSDORP, VIA NJOLI SQUARE, PROCEED TO ALEXANDRIA PASS THROUGH ALEXANDRIA PROCEED TOWARDS PORT ALFRED, PROCEED TO EAST LONDON, TURN LEFT AT BUFFOLO STREET AND AGAIN LEFT TO EMTHINI TAXI RANK IN EAST LONDON AND RETURN ALONG THE SAME ROUTE. 097 KWANOKUTHULA - MDANTSANE

FROM KWANOKUTHULA TAXI RANK, LEFT INTO SKOSANA STREET, RIGHT INTO SKOSANA RIGHT ON N2, PROCEED VIA HUMANSDORP, VIA NJOLI SQUARE, VIA GRAHAMSTOWN, VIA PEDDIE, THROUGH KING WILLIAM'S TOWN, PASS BERLIN PROCEED TO MDANTSANE TAXI RANK AND RETURN ALONG THE SAME ROUTE. OP.8384518. (2) NELISEKA N ID NO 8707250712082. (3) DISTRICT: KNYSNA. POSTAL ADDRESS: 7342 BACELA STREET, KWANOKUTHULA, PLETTENBERG-BAY, 6600. (4) NEW APPLICATION. (5) 1 X 16 PASSENGERS. (6) THE CONVEYANCE OF OTHER. (7) AUTHORITY: CHARTER SERVICE FROM POINTS WITHIN PLETTENBERG BAY TO POINTS WITHIN THE REPUBLIC OF SOUTH AFRICA AND RETURN. MINIBUS SERVICE 777 KWANONKUTHULA - PLETTENBERG BAY FROM TAXI RANK AT CORNER OF SKOSANA AND SISHUBU STREETS KWANONKUTHULA, INTO SISHUBA STREET, RIGHT ONTO THE N2, ALONG N2, RIGHT INTO MARINE DRIVE, LEFT INTO SEAWITCH AVENUE TO THE TAXI RANK IN PLETTENBERG BAY AND RETURN ALONG THE SAME ROUTE. 826 PLETTENBERG BAY - KNYSNA FROM TAXI RANK AT PLETTENBERG BAY INTO HOOG STREET RIGHT INTO MARINE ROAD LEFT INTO N2 LINK TO MAIN STREET KNYSNA LEFT INTO GREY STREET LEFT INTO NELSON STREET TO TAXI RANK AT KNYSNA AND RETURN ALONG THE SAME ROUTE. X31 KWANOKUTHULA - KEURBOOMS FROM KWANOKUTHULA TAXI RANK INTO SISHUBA STREET, RIGHT ONTO N2 RIGHT TO KEURBOOMS STAND AND RETURN ALONG THE SAME ROUTE. X41 KWANOKUTHULA - MARKETSQUARE FROM THE TAXI RANK AT THE CORNER OF SKOSANA AND SISHUBA STREET. KWANOKUTHULA, INTO SISHUBA STREET, RIGHT INTO N2, ALONG N2, RIGHT INTO MARINE DRIVE, LEFT INTO SEAWITCH AVENUE, TO TAXI RANK IN PLETTENBERG BAY, FROM PLETTENBERG BAY TAXI RANK, LEFT INTO HIGH STREET, LEFT TO BEACON WAY, THROUGH INTO MARKET SQUARE AND RETURN ALONG THE SAME ROUTE. X40 PLETTENBERG BAY - MOSSELBAY FROM PLETTENBERG BAY TAXI RANK, TURN RIGHT INTO MARINE DRIVE, LEFT ONTO N2, PROCEED VIA KNYSNA, VIA SEDGEFIELD, VIA WILDERNESS, VIA GEORGE, LEFT OFF N2 TO LANGEBERG MALL, TURN RIGHT AND PROCEED TO MOSSELBAY TAXI RANK AND RETURN ALONG THE SAME ROUTE. X39 PLETTENBERG BAY - GEORGE FROM PLETTENBERG BAY TAXI RANK INTO MARINE DRIVE, LEFT ONTO N2 VIA KNYSNA, VIA SEDGEFIELD, VIA WILDERNESS, PROCEED TO GEORGE AND RETURN ALONG THE SAME ROUTE. **O88 KWANOKUTHULA - KHAYELITSHA** FROM KWANOKUTHULATAXI RANK TURN LEFT INTO SKOSANA STREET THEN RIGHT INTO SISHUBA STREET, PROCEED TO THE N2 AND TURN LEFT AT THE N2, PROCEED ON THE N2 VIA KNYSNA, VIA TEMBALETHU, VIA MOSSELBAY, PASS RIVERSDALE, PASS SWELLENDAM, PASS RIVIERSONDEREND, PASS GRABOUW VIA SOMERSET WEST, PROCEED TO KHAYELITSHA RANK, DROP OFF AND PICK UP AND RETURN VIA SAME ROUTE. **O89 KWANOKUTHULA - EAST LONDON** FROM KWANOKUTHULA TAXI RANK TURN LEFT INTO SKOSANA STREET THEN RIGHT INTO SISHUBA STREET PROCEED TOWARDS N2 AND TURN RIGHT AT THE N2, PROCEED ON N2 VIA HUMANSDORP VIA NJOLI SQUARE, THROUGH GRAHAMSTOWN, VIA PEDDIE THROUGH KING WILLIAM'S TOWN, PROCEED PAST BERLIN AND PROCEED TO EMTHINI TAXI RANK IN EAST LONDON AND RETURN VIA SAME ROUTE. **O90 KWANOKUTHULA - UMTHATHA** FROM KWANOKUTHULA TAXI RANK, LEFT INTO SKOSANA STREET, RIGHT INTO SISHUBA STREET, RIGHT AT N2, PROCEED VIA HUMANSDORP VIA NJOLI SQUARE, VIA GRAHAMSTOWN, VIA PEDDIE, THROUGH KING WILLIAM'S TOWN, THROUGH KOMGA, VIA

BUTTERWORTH TAXI RANK, VIA IDUTYWA, PROCEED TO UMTHATHA TAXI RANK AND

RETURN BY THE SAME ROUTE. 091 KWANOKUTHULA - QUEENSTOWN

FROM KWANOKUTHULA TAXI RANK, LEFT INTO SKOSANA STREET, RIGHT INTO SISHUBA STREET, RIGHT INTO N2, PROCEED VIA HUMANSDORP, VIA NJOLI SQUARE, VIA GRAHAMSTOWN, VIA FORT BEAUFORT, VIA SEYMORE, VIA WHITTLESEA AND PROCEED TO QUEENSTOWN TAXI RANK, DROP OFF AND PICK UP AND RETURN VIA SAME ROUTE. 092 KWANOKUTHULA - MIDDLEBURG CAPE

FROM KWANOKUTHULA TAXI RANK, LEFT INTO SKOSANA STREET, RIGHT INTO SKOSANA STREET LEFT AT N2, PASS KNYSNA VIA GEORGE, PASS WILLOWMORE, PASS ABERDEEN, PASS GRAAFF REINET AND PROCEED TO MIDDELBURG CAPE TAXI RANK AND RETURN BY THE SAME ROUTE.

**O93 KWANOKUTHULA - LADY FRERE** 

FROM KWANOKUTHULA TAXI RANK, LEFT INTO SKOSANA STREET, RIGHT INTO SISHUBA STREET, RIGHT AT N2, PASS HUMANSDORP VIA NJOLI SQUARE, VIA GRAHAMSTOWN, VIA FORT BEAUFORT, VIA SADA / WHITTLESEA VIA QUEENSTOWN PROCEED TO LADY FRERE AND RETURN VIA SAME ROUTE. 094 KWANOKUTHULA - LUSIKISIKI

FROM KWANOKUTHULA TAXI RANK, LEFT INTO SKOSANA STREET, RIGHT INTO SISHUBA STREET, RIGHT ON THE N2, PROCEED PAST HUMANSDORP, VIA NJOLI SQUARE, VIA GRAHAMSTOWN, VIA PEDDIE, THROUGH KING WILLIAM'S TOWN, PASS KOMGA, THROUGH BUTTERWORTH, VIA IDUTYWA, THROUGH PASS THROUGH UMTATA, LIBODE AND PORT ST JOHNS, PROCEED TO LUSIKISIKI TAXI RANK AND RETURN VIA SAME ROUTE. 095 PLETTENBERG BAY - OUDTSHOORN

FROM PLETTENBERG BAY TAXI RANK VIA KNYSNA VIA MOSSELBAY PROCEED TO OUDTSHOORN TAXI RANK AND RETURN VIA THE SAME ROUTE. 096 KWANOKUTHULA - EAST LONDON

FROM KWANOKUTHULA TAXI RANK, LEFT INTO SKOSANA STREET, RIGHT INTO SISHUBA STREET, RIGHT ON N2, PROCEED VIA HUMANSDORP, VIA NJOLI SQUARE, PROCEED TO ALEXANDRIA PASS THROUGH ALEXANDRIA PROCEED TOWARDS PORT ALFRED, PROCEED TO EAST LONDON, TURN LEFT AT BUFFOLO STREET AND AGAIN LEFT TO EMTHINI TAXI RANK IN EAST LONDON AND RETURN ALONG THE SAME ROUTE. 097 KWANOKUTHULA - MDANTSANE

FROM KWANOKUTHULA TAXI RANK, LEFT INTO SKOSANA STREET, RIGHT INTO SKOSANA RIGHT ON N2, PROCEED VIA HUMANSDORP, VIA NJOLI SQUARE, VIA GRAHAMSTOWN, VIA PEDDIE, THROUGH KING WILLIAM'S TOWN, PASS BERLIN PROCEED TO MDANTSANE TAXI RANK AND RETURN ALONG THE SAME ROUTE.

OP.8384521. (2) MATADINWANE MATSOSO ABEL MA ID NO 7406055505087. (3) DISTRICT: KNYSNA. POSTAL ADDRESS: 90 CUBA STREET, KWANOKUTHULA, PLETTENBERG BAY, 6600. (4) NEW APPLICATION. (5) 1 X 13 PASSENGERS. (6) THE CONVEYANCE OF TAXI PASSENGERS. (7) AUTHORITY: 777 KWANONKUTHULA - PLETTENBERG BAY

FROM TAXI RANK AT CORNER OF SKOSANA AND SISHUBU STREETS KWANONKUTHULA, INTO SISHUBA STREET, RIGHT ONTO THE N2, ALONG N2, RIGHT INTO MARINE DRIVE, LEFT INTO SEAWITCH AVENUE TO THE TAXI RANK IN PLETTENBERG BAY AND RETURN ALONG THE SAME ROUTE.

OP.8384526. (2) MAKELENI MANDIBANDIBA M ID NO 6503045961080. (3) DISTRICT: KNYSNA. POSTAL ADDRESS: 22 EYETHU STREET, KWANOKUTHULA, PLETTENBERG BAY, 6600. (4) NEW APPLICATION. (5) 1 X 15 PASSENGERS. (6) THE CONVEYANCE OF TAXI PASSENGERS. (7) AUTHORITY: MINIBUS TAXI SERVICE

777 KWANONKUTHULA - PLETTENBERG BAY

FROM TAXI RANK AT CORNER OF SKOSANA AND SISHUBU STREETS KWANONKUTHULA, INTO

SISHUBA STREET, RIGHT ONTO THE N2, ALONG N2, RIGHT INTO MARINE DRIVE, LEFT INTO SEAWITCH AVENUE TO THE TAXI RANK IN PLETTENBERG BAY AND RETURN ALONG THE SAME ROUTE.

826 PLETTENBERG BAY - KNYSNA

FROM TAXI RANK AT PLETTENBERG BAY INTO HOOG STREET RIGHT INTO MARINE ROAD LEFT INTO N2 LINK TO MAIN STREET KNYSNA LEFT INTO GREY STREET LEFT INTO NELSON STREET TO TAXI RANK AT KNYSNA DROP OFF ONLY AND RETURN ALONG THE SAME ROUTE.

X31 KWANOKUTHULA - KEURBOOMS

FROM KWANOKUTHULA TAXI RANK INTO SISHUBA STREET, RIGHT ONTO N2 RIGHT TO KEURBOOMSTRAND AND RETURN ALONG THE SAME ROUTE. X41 KWANOKUTHULA - MARKETSQUARE

FROM KWANOKUTHULA TAXI RANK AT CORNER OF SKOSANA AND SISHUBA STREET, KWANOKUTHULA, INTO SISHUBA STREET, RIGHT INTO N2 ALONG N2, RIGHT INTO MARINE DRIVE, LEFT INTO SEAWITCH AVENUE TO TAXI RANK IN PLETTENBERG BAY, FROM PLETTENBERG BAY TAXI RANK LEFT INTO HIGH STREET, LEFT TO BEACON WAY THROUGH INTO MARKET SQUARE AND RETURN ALONG THE SAME ROUTE. O88 KWANOKUTHULA - KHAYELITSHA

#### \_\_\_\_\_

FROM KWANOKUTHULA TAXI RANK RANK TURN LEFT INTO SKOSANA STREET THEN RIGHT INTO SISHUBA STREET.PROCEED ON THE N2 AND TURN LEFT AT THE N2, PROCEED ON THE N2 VIA KNYSNA, VIA THEMBALETHU, VIA MOSSEL BAY, PASS RIVERSDALE, PASS SWELLENDAM, PASS RIVIERSONDEREND, PASS GRABOUW, VIA SOMERSET WEST, PROCEED TO KHAYELITSHA RANK, DROP OFF AND PICK UP AND RETURN VIA SAME ROUTE. 089 KWANOKUTHULA - EAST LONDON

FROM KWANOKUTHULA TAXI RANK TURN LEFT INTO SKOSANA STREET THEN RIGHT INTO SISHUBA STREET PROCEED TOWARDS N2 AND TURN RIGHT AT THE N2, PROCEED ON N2 VIA HUMANSDORP VIA NJOLI SQUARE, THROUGH GRAHAMSTOWN, VIA PEDDIE THROUGH KING WILLIAM'S TOWN, PROCEED PAST BERLIN AND PROCEED TO EMTHINI TAXI RANK IN EAST LONDON AND RETURN VIA SAME ROUTE. 090 KWANOKUTHULA - UMTHATHA

FROM KWANOKUTHULA TAXI RANK, LEFT INTO SKOSANA STREET, RIGHT INTO SISHUBA STREET, RIGHT AT N2, PROCEED VIA HUMANSDORP VIA NJOLI SQUARE, VIA GRAHAMSTOWN, VIA PEDDIE, THROUGH KING WILLIAM'S TOWN, THROUGH KOMGA, VIA BUTTERWORTH TAXI RANK, VIA IDUTYWA, PROCEED TO UMTHATHA TAXI RANK AND RETURN BY THE SAME ROUTE. 091 KWANOKUTHULA - QUEENSTOWN

FROM KWANOKUTHULA TAXI RANK, LEFT INTO SKOSANA STREET, RIGHT INTO SISHUBA STREET, RIGHT INTO N2, PROCEED VIA HUMANSDORP, VIA NJOLI SQUARE, VIA GRAHAMSTOWN, VIA FORT BEAUFORT, VIA SEYMORE, VIA WHITTLESEA AND PROCEED TO QUEENSTOWN TAXI RANK, DROP OFF AND PICK UP AND RETURN VIA SAME ROUTE. 092 KWANOKUTHULA - MIDDLEBURG CAPE

FROM KWANOKUTHULA TAXI RANK, LEFT INTO SKOSANA STREET, RIGHT INTO SKOSANA STREET LEFT AT N2, PASS KNYSNA VIA GEORGE, PASS WILLOWMORE, PASS ABERDEEN, PASS GRAAFF REINET AND PROCEED TO MIDDELBURG CAPE TAXI RANK AND RETURN BY THE SAME ROUTE.

**O93 KWANOKUTHULA - LADY FRERE** 

FROM KWANOKUTHULA TAXI RANK, LEFT INTO SKOSANA STREET, RIGHT INTO SISHUBA STREET, RIGHT AT N2, PASS HUMANSDORP VIA NJOLI SQUARE, VIA GRAHAMSTOWN, VIA FORT BEAUFORT, VIA SADA / WHITTLESEA VIA QUEENSTOWN PROCEED TO LADY FRERE AND RETURN VIA SAME ROUTE. 094 KWANOKUTHULA - LUSIKISIKI

FROM KWANOKUTHULA TAXI RANK, LEFT INTO SKOSANA STREET, RIGHT INTO SISHUBA

STREET, RIGHT ON THE N2, PROCEED PAST HUMANSDORP, VIA NJOLI SQUARE, VIA GRAHAMSTOWN, VIA PEDDIE, THROUGH KING WILLIAM'S TOWN, PASS KOMGA, THROUGH BUTTERWORTH, VIA IDUTYWA, THROUGH PASS THROUGH UMTATA, LIBODE AND PORT ST JOHNS, PROCEED TO LUSIKISIKI TAXI RANK AND RETURN VIA SAME ROUTE. 095 PLETTENBERG BAY - OUDTSHOORN

FROM PLETTENBERG BAY TAXI RANK VIA KNYSNA VIA MOSSELBAY PROCEED TO OUDTSHOORN TAXI RANK AND RETURN VIA THE SAME ROUTE. 096 KWANOKUTHULA - EAST LONDON

FROM KWANOKUTHULA TAXI RANK, LEFT INTO SKOSANA STREET, RIGHT INTO SISHUBA STREET, RIGHT ON N2, PROCEED VIA HUMANSDORP, VIA NJOLI SQUARE, PROCEED TO ALEXANDRIA PASS THROUGH ALEXANDRIA PROCEED TOWARDS PORT ALFRED, PROCEED TO EAST LONDON, TURN LEFT AT BUFFOLO STREET AND AGAIN LEFT TO EMTHINI TAXI RANK IN EAST LONDON AND RETURN ALONG THE SAME ROUTE. 097 KWANOKUTHULA - MDANTSANE

TFROM KWANOKUTHULA TAXI RANK, LEFT INTO SKOSANA STREET, RIGHT INTO SKOSANA RIGHT ON N2, PROCEED VIA HUMANSDORP, VIA NJOLI SQUARE, VIA GRAHAMSTOWN, VIA PEDDIE, THROUGH KING WILLIAM'S TOWN, PASS BERLIN PROCEED TO MDANTSANE TAXI RANK AND RETURN ALONG THE SAME ROUTE. X39 PLETTENBERG BAY TO GEORGE

FROM PLETTENBERG BAY TAXI RANK INTO MARINE DRIVE LEFT ON N2 VIA KNYSNA, VIA SEDGEFIELD VIA WILDERNESS PROCEED TO GEORGE AND RETURN VIA THE SAME ROUTE. X40 PLETTENBERG BAY TO MOSSEL BAY

FROM PLETTENBERG BAY TAXI RANK TURN RIGHT INTO MARINE DRIVE LEFT ON THE N2 PROCEED VIA KNYSNA, VIA SEDGEFIELD, WILDERNESS,VIA GEORGE TURN LEFT OFF N2 TO LANGEBERG MALL TURN RIGHT AND PROCEED TO MOSSEL BAY TAXI RANK AND RETURN VIA SAME ROUTE. CHARTER SERVICE

-----

FROM PICK UP POINTS IN PLETTENBERG BAY TO POINTS WITHIN THE REPUBLIC OF SOUTH AFRICA AND RETURN.

OP.8384529. (2) MAKELENI MANDIBANDIBA M ID NO 6503045961080. (3) DISTRICT: KNYSNA. POSTAL ADDRESS: 22 EYETHU STREET, KWANOKUTHULA, PLETTENBERG BAY, 6600. (4) NEW APPLICATION. (5) 1 X 16 PASSENGERS. (6) THE CONVEYANCE OF TAXI PASSENGERS. (7) AUTHORITY: 777 KWANONKUTHULA - PLETTENBERG BAY

FROM TAXI RANK AT CORNER OF SKOSANA AND SISHUBU STREETS KWANONKUTHULA, INTO SISHUBA STREET, RIGHT ONTO THE N2, ALONG N2, RIGHT INTO MARINE DRIVE, LEFT INTO SEAWITCH AVENUE TO THE TAXI RANK IN PLETTENBERG BAY AND RETURN ALONG THE SAME ROUTE.

OP.8384531. (2) STUURMAN MZOLELWA M ID NO 7907045783080. (3) DISTRICT: KNYSNA. POSTAL ADDRESS: 201 BLOEMKOM STREET, THE CRAGS, PLETTENBERG BAY, 6602. (4) NEW APPLICATION. (5) 1 X 13 PASSENGERS. (6) THE CONVEYANCE OF TAXI PASSENGERS. (7) AUTHORITY: MINIBUS SERVICE

**O88 KWANOKUTHULA - KHAYELITSHA** 

FROM KWANOKUTHULATAXI RANK TURN LEFT INTO SKOSANA STREET THEN RIGHT INTO SISHUBA STREET, PROCEED TO THE N2 AND TURN LEFT AT THE N2, PROCEED ON THE N2 VIA KNYSNA, VIA TEMBALETHU, VIA MOSSELBAY, PASS RIVERSDALE, PASS SWELLENDAM, PASS RIVIERSONDEREND, PASS GRABOUW VIA SOMERSET WEST, PROCEED TO KHAYELITSHA RANK, DROP OFF AND PICK UP AND RETURN VIA SAME ROUTE. 089 KWANOKUTHULA - EAST LONDON

FROM KWANOKUTHULA TAXI RANK TURN LEFT INTO SKOSANA STREET THEN RIGHT INTO SISHUBA STREET PROCEED TOWARDS N2 AND TURN RIGHT AT THE N2, PROCEED ON N2

VIA HUMANSDORP VIA NJOLI SQUARE, THROUGH GRAHAMSTOWN, VIA PEDDIE THROUGH KING WILLIAM'S TOWN, PROCEED PAST BERLIN AND PROCEED TO EMTHINI TAXI RANK IN EAST LONDON AND RETURN VIA SAME ROUTE. **O90 KWANOKUTHULA - UMTHATHA** 

FROM KWANOKUTHULA TAXI RANK, LEFT INTO SKOSANA STREET, RIGHT INTO SISHUBA STREET, RIGHT AT N2, PROCEED VIA HUMANSDORP VIA NJOLI SQUARE, VIA GRAHAMSTOWN, VIA PEDDIE, THROUGH KING WILLIAM'S TOWN, THROUGH KOMGA, VIA BUTTERWORTH TAXI RANK, VIA IDUTYWA, PROCEED TO UMTHATHA TAXI RANK AND RETURN BY THE SAME ROUTE. **091 KWANOKUTHULA - QUEENSTOWN** 

FROM KWANOKUTHULA TAXI RANK, LEFT INTO SKOSANA STREET, RIGHT INTO SISHUBA STREET, RIGHT INTO N2, PROCEED VIA HUMANSDORP, VIA NJOLI SQUARE, VIA GRAHAMSTOWN, VIA FORT BEAUFORT, VIA SEYMORE, VIA WHITTLESEA AND PROCEED TO QUEENSTOWN TAXI RANK, DROP OFF AND PICK UP AND RETURN VIA SAME ROUTE. **092 KWANOKUTHULA - MIDDLEBURG CAPE** 

FROM KWANOKUTHULA TAXI RANK, LEFT INTO SKOSANA STREET, RIGHT INTO SKOSANA STREET LEFT AT N2, PASS KNYSNA VIA GEORGE, PASS WILLOWMORE, PASS ABERDEEN, PASS GRAAFF REINET AND PROCEED TO MIDDELBURG CAPE TAXI RANK AND RETURN BY THE SAME ROUTE.

**093 KWANOKUTHULA - LADY FRERE** 

FROM KWANOKUTHULA TAXI RANK, LEFT INTO SKOSANA STREET, RIGHT INTO SISHUBA STREET, RIGHT AT N2, PASS HUMANSDORP VIA NJOLI SQUARE, VIA GRAHAMSTOWN, VIA FORT BEAUFORT, VIA SADA / WHITTLESEA VIA QUEENSTOWN PROCEED TO LADY FRERE AND RETURN VIA SAME ROUTE. **094 KWANOKUTHULA - LUSIKISIKI** 

FROM KWANOKUTHULA TAXI RANK, LEFT INTO SKOSANA STREET, RIGHT INTO SISHUBA STREET, RIGHT ON THE N2, PROCEED PAST HUMANSDORP, VIA NJOLI SQUARE, VIA GRAHAMSTOWN, VIA PEDDIE, THROUGH KING WILLIAM'S TOWN, PASS KOMGA, THROUGH BUTTERWORTH, VIA IDUTYWA, THROUGH PASS THROUGH UMTATA, LIBODE AND PORT ST JOHNS, PROCEED TO LUSIKISIKI TAXI RANK AND RETURN VIA SAME ROUTE. **095 PLETTENBERG BAY - OUDTSHOORN** 

FROM PLETTENBERG BAY TAXI RANK VIA KNYSNA VIA MOSSELBAY PROCEED TO OUDTSHOORN TAXI RANK AND RETURN VIA THE SAME ROUTE. **096 KWANOKUTHULA - EAST LONDON** 

FROM KWANOKUTHULA TAXI RANK, LEFT INTO SKOSANA STREET, RIGHT INTO SISHUBA STREET, RIGHT ON N2, PROCEED VIA HUMANSDORP, VIA NJOLI SQUARE, PROCEED TO ALEXANDRIA PASS THROUGH ALEXANDRIA PROCEED TOWARDS PORT ALFRED, PROCEED TO EAST LONDON, TURN LEFT AT BUFFOLO STREET AND AGAIN LEFT TO EMTHINI TAXI RANK IN EAST LONDON AND RETURN ALONG THE SAME ROUTE. **097 KWANOKUTHULA - MDANTSANE** 

FROM KWANOKUTHULA TAXI RANK, LEFT INTO SKOSANA STREET, RIGHT INTO SKOSANA RIGHT ON N2, PROCEED VIA HUMANSDORP, VIA NJOLI SQUARE, VIA GRAHAMSTOWN, VIA PEDDIE, THROUGH KING WILLIAM'S TOWN, PASS BERLIN PROCEED TO MDANTSANE TAXI RANK AND RETURN ALONG THE SAME ROUTE. 777 KWANONKUTHULA - PLETTENBERG BAY

FROM TAXI RANK AT CORNER OF SKOSANA AND SISHUBU STREETS KWANONKUTHULA. INTO SISHUBA STREET, RIGHT ONTO THE N2, ALONG N2, RIGHT INTO MARINE DRIVE, LEFT INTO SEAWITCH AVENUE TO THE TAXI RANK IN PLETTENBERG BAY AND RETURN ALONG THE SAME ROUTE. 826 PLETTENBERG BAY - KNYSNA

FROM TAXI RANK AT PLETTENBERG BAY INTO HOOG STREET RIGHT INTO MARINE ROAD LEFT INTO N2 LINK TO MAIN STREET KNYSNA LEFT INTO GREY STREET LEFT INTO

X31 KWANOKUTHULA - KEURBOOMS FROM KWANOKUTHULA TAXI RANK INTO SISHUBA STREET, RIGHT ONTO N2 RIGHT TO KEURBOOMS STAND AND RETURN ALONG THE SAME ROUTE. X39 PLETTENBERG BAY - GEORGE FROM PLETTENBERG BAY TAXI RANK INTO MARINE DRIVE, LEFT ONTO N2 VIA KNYSNA, VIA SEDGEFIELD, VIA WILDERNESS, PROCEED TO GEORGE AND RETURN ALONG THE SAME ROUTE. X40 PLETTENBERG BAY - MOSSELBAY FROM PLETTENBERG BAY TAXI RANK, TURN RIGHT INTO MARINE DRIVE, LEFT ONTO N2, PROCEED VIA KNYSNA, VIA SEDGEFIELD, VIA WILDERNESS, VIA GEORGE, LEFT OFF N2 TO LANGEBERG MALL, TURN RIGHT AND PROCEED TO MOSSELBAY TAXI RANK AND RETURN ALONG THE SAME ROUTE. X41 KWANOKUTHULA - MARKETSQUARE FROM THE TAXI RANK AT THE CORNER OF SKOSANA AND SISHUBA STREET. KWANOKUTHULA, INTO SISHUBA STREET, RIGHT INTO N2, ALONG N2, RIGHT INTO MARINE DRIVE, LEFT INTO SEAWITCH AVENUE, TO TAXI RANK IN PLETTENBERG BAY, FROM PLETTENBERG BAY TAXI RANK, LEFT INTO HIGH STREET, LEFT TO BEACON WAY, THROUGH INTO MARKET SQUARE AND RETURN ALONG THE SAME ROUTE. OP.8384571. (2) LUCAS ALTON JOSEF AJ ID NO 7308305059081. (3) DISTRICT: OUDTSHOORN. POSTAL ADDRESS: 112 ZEBRA ROAD, BRIDGTON, OUDTSHOORN, 6620. (4) NEW APPLICATION. (5) 1 X 6 PASSENGERS. (6) THE CONVEYANCE OF OTHER. (7) AUTHORITY: STAFF SERVICE THE CONVEYANCE OF EMPLOYEES FROM THEIR PLACE OF RESIDENCE IN OUDTSHOORN TO THEIR PLACE OF EMPLOYMENT AT HELEN BELLINGANHOF AND RETURN. TIME TABLE MORNINGS - 06H00-07H30 AFTERNOONS - 16H00-21H00 CHARTER SERVICE FROM PICKUP POINTS WITHIN THE RADIUS OF 35 KILOMETRES FROM PLACE OF BUSINESS SITUATED AT 112 ZEBRA ROAD, BRIDGTON, OUDTSHOORN TO POINTS WITHIN

NELSON STREET TO TAXI RANK AT KNYSNA AND RETURN ALONG THE SAME ROUTE.

TIME TABLE

MORNINGS - 06H00-08H00 AFTERNOONS - 12H00-17H00

OP.8384612. (2) KHOBOCWANA SIZWE S ID NO 6805225724083. (3) DISTRICT: WYNBERG. POSTAL ADDRESS: 33232 FUKUTHA STREET, MACASSAR, 7784. (4) ADDITIONAL AUTHORITY, PERMIT NO. 1527861/10 FROM KHOBOCWANA SIZWE S (15 X PASSENGERS, DISTRICT: WYNBERG). (5) 1 X 15 PASSENGERS. (6) THE CONVEYANCE OF TAXI PASSENGERS. (7) AUTHORITY:

Permit No. 1527861/10 ADDITIONAL AUTHORITY

J6 KHAYELITSHA - FISH HOEK

\_\_\_\_\_

FROM SITE C TAXI RANK, TURN LEFT INTO LANSDOWNE ROAD, RIGHT INTO STEVE BIKO ROAD, LEFT TO SWARTKLIP ROAD, RIGHT TO BADEN POWELL DRIVE AROUND TRAFFIC

CIRCLE AT PRINCE GEORGE DRIVE, INTO ROYAL ROAD, INTO BEACH ROAD INTO ATLANTIC ROAD MUIZENBERG, LEFT INTO MAIN ROAD TO FISH HOEK MAIN ROAD, LEFT INTO SURRAY, INTO BEACH ROAD, LEFT INTO TAXI RANK AT FISH HOEK STATION AND RETURN FROM TAXI RANK FISH HOEK STATION, RIGHT INTO STATION ROAD AND RIGHT INTO MAIN ROAD TO KHAYELITSHA TRANS VERSING THE SAME ROUTE ON THE RETURN JOURNEY SUBJECT TO THE FOLLOWING CONDITION: NO PICKING UP OF PASSENGERS AFTER LEAVING THE TAXI RANK ON THE F RANKING

131 KHAYELITSHA - CLAREMONT

\_\_\_\_\_

FROM TAXI RANK AT KHAYELITSHA, LEFT INTO LANSDOWNE ROAD, ALONG LANSDOWNE ROAD, RIGHT INTO JAN SMUTS DRIVE, LEFT INTO TURFHALL ROAD, RIGHT INTO PRINCE ARTHUR ROAD, LEFT INTO LANSDOWNE ROAD WHICH BECOMES STANHOPE ROAD, RIGHT INTO STATION ROAD TO TAXI RANK AT CLAREMONT RAILWAY STATION AND RETURN ALONG THE SAME ROUTE. X56 KHAYELITSHA - FISH HOEK VIA BLUEROUTE MALL

FROM SITE C TRANSPORT INTERCHANGE SITUATED IN KHAYELITSHA, TURN LEFT INTO GOVAN MBEKI ROAD, RIGHT INTO STEVE BIKO ROAD, LEFT TO SWARTKLIP ROAD, RIGHT TO BADEN POWELL DRIVE AROUND TRAFFIC CIRCLE AT PRINCE GEORGE DRIVE, INTO ROYAL ROAD, INTO BEACH ROAD, INTO ATLANTIC ROAD MUIZENBERG, RIGHT INTO MAIN ROAD, LEFT INTO STEENBERG ROAD, LEFT ONTO SIMON VAN DER STEL (M3), LEFT INTO TOKAI OFF-RAMP, RIGHT INTO TOKAI ROAD TO EMBAYMENT IN TOKAI ROAD, RIGHT INTO MAIN ROAD TO FISH HOEK MAIN ROAD, LEFT INTO BEACH ROAD, LEFT INTO TAXI RANK AT FISH HOEK STATION AND RETURN FROM TAXI RANK FISH HOEK STATION, RIGHT INTO STATION ROAD AND RIGHT INTO MAIN ROAD Y85: KHAYELITSHA SITE C - WYNBERG VIA PLANTATION ROAD

FROM TAXI RANK IN KHAYELITSHA SITE C OFF SOLOMON TSHUKU VENUE, LEFT INTO JEFF MASEMOLE ROAD, LEFT INTO MEW WAY, LEFT ONTO N2 FREEWAY, LEFT ONTO R300 FREEWA, RIGHT ONTO JAKES GERWEL DRIVE, LEFT INTO GOVAN MBEKI ROAD, INTO WETTON ROAD, LEFT INTO PLANTATION ROAD, LEFT INTO FERNESS ROAD, LEFT INTO OTTERY ROAD, RIGHT INTO ROSMEAD AVENUE, LEFT INTO WETTON ROAD, LEFT INTO MOROM RAOD TO TAXI RANK AT WYNBERG STATION AND RETURN ALONG WETTON ROAD TO GOVAN MBEKI ROAD, RIGHT INTO DUINEFONTEIN ROAD, LEFT ONTO JAKES GERWEL DRIVE, LEFT INTO R300 CAPE FLATS FREEWAY, RIGHT ONTO N2 FREEWAY, LEFT ONTO MEW WAY OFF-RAMP, RIGHT ONTO MEW WAY, RIGHT INTO JEFF MASEMOLA ROAD, RIGHT INTO SOLOMON TSHUKU AVENUE TO TAXI RANK IN SITE C KHAYELITSHA. Y86: KHAYELITSHA SITE C - CLAIREMONT VIA JAN SMUTS DRIVER

\_\_\_\_\_

FROM TAXI RANK IN KHAYELITSHA SITE C OFF SOLOMON TSHUKU AVENUE, LEFT INTO JEFF MASEMOLE ROAD, LEFT INTO MEW WAY, LEFT ONTO N2 FREEWAY, LEFT ONTO R300 FREEWAY, RIGHT INTO JAKES GERWEL DRIVE, LEFT INTO GOVAN MBEKI ROAD, RIGHT INTO JAN SMUTS STREET, LEFT INTO TURFHALL ROAD, RIGHT INTO PRINCE ARTHUR ROAD, LEFT INTO IMAM HARON ROAD, LEFT INTO STANHOP, RIGHT INTO STATION ROAD TO TAXI RANK IN CLAREMONT AND RETURN ALONG THE SAME ROUTE.

OP.8384624. (2) AAN DIE VOET VD SWARTBERG BK ID NO 984450223. (3) DISTRICT: OUDTSHOORN. POSTAL ADDRESS: 7 MEYERSTRAAT, OUDTSHOORN, OUDTSHOORN, 6620. (4) NEW APPLICATION. (5) 1 X 17 PASSENGERS. (6) THE CONVEYANCE OF OTHER. (7) AUTHORITY: CHARTER SERVICE

FROM PICK UP POINTS IN OUDTSHOORN TO POINTS WITHIN THE REPUBLIC OF SOUTH AFRICA AND RETURN.

OP.8384627. (2) LANDU SIPHIWO AMOS SA ID NO 6502065378183. (3) DISTRICT: KNYSNA. POSTAL ADDRESS: 59 CUBA STREET, HILLVIEW, KWANOKUTULA, 6600. (4) NEW APPLICATION. (5) 1 X 13 PASSENGERS. (6) THE CONVEYANCE OF OTHER. (7) AUTHORITY: MINIBUS SERVICE

777 KWANONKUTHULA - PLETTENBERG BAY

FROM TAXI RANK AT CORNER OF SKOSANA AND SISHUBU STREETS KWANONKUTHULA, INTO SISHUBA STREET, RIGHT ONTO THE N2, ALONG N2, RIGHT INTO MARINE DRIVE, LEFT INTO SEAWITCH AVENUE TO THE TAXI RANK IN PLETTENBERG BAY AND RETURN ALONG THE SAME ROUTE.

826 PLETTENBERG BAY - KNYSNA

FROM TAXI RANK AT PLETTENBERG BAY INTO HOOG STREET RIGHT INTO MARINE ROAD LEFT INTO N2 LINK TO MAIN STREET KNYSNA LEFT INTO GREY STREET LEFT INTO NELSON STREET TO TAXI RANK AT KNYSNA AND RETURN ALONG THE SAME ROUTE. X31 KWANOKUTHULA - KEURBOOMS

FROM KWANOKUTHULA TAXI RANK INTO SISHUBA STREET, RIGHT ONTO N2 RIGHT TO KEURBOOMS STAND AND RETURN ALONG THE SAME ROUTE. X39 PLETTENBERG BAY - GEORGE

FROM PLETTENBERG BAY TAXI RANK INTO MARINE DRIVE, LEFT ONTO N2 VIA KNYSNA, VIA SEDGEFIELD, VIA WILDERNESS, PROCEED TO GEORGE AND RETURN ALONG THE SAME ROUTE.

X40 PLETTENBERG BAY - MOSSELBAY

FROM PLETTENBERG BAY TAXI RANK, TURN RIGHT INTO MARINE DRIVE, LEFT ONTO N2, PROCEED VIA KNYSNA, VIA SEDGEFIELD, VIA WILDERNESS, VIA GEORGE, LEFT OFF N2 TO LANGEBERG MALL, TURN RIGHT AND PROCEED TO MOSSELBAY TAXI RANK AND RETURN ALONG THE SAME ROUTE. X41 KWANOKUTHULA - MARKETSQUARE

FROM THE TAXI RANK AT THE CORNER OF SKOSANA AND SISHUBA STREET, KWANOKUTHULA, INTO SISHUBA STREET, RIGHT INTO N2, ALONG N2, RIGHT INTO MARINE DRIVE, LEFT INTO SEAWITCH AVENUE, TO TAXI RANK IN PLETTENBERG BAY,

MARINE DRIVE, LEFT INTO SEAWITCH AVENUE, TO TAXI RANK IN PLETTENBERG BAY, FROM PLETTENBERG BAY TAXI RANK, LEFT INTO HIGH STREET, LEFT TO BEACON WAY, THROUGH INTO MARKET SQUARE AND RETURN ALONG THE SAME ROUTE. O88 KWANOKUTHULA - KHAYELITSHA

-----

FROM KWANOKUTHULATAXI RANK TURN LEFT INTO SKOSANA STREET THEN RIGHT INTO SISHUBA STREET, PROCEED TO THE N2 AND TURN LEFT AT THE N2, PROCEED ON THE N2 VIA KNYSNA, VIA TEMBALETHU, VIA MOSSELBAY, PASS RIVERSDALE, PASS SWELLENDAM, PASS RIVIERSONDEREND, PASS GRABOUW VIA SOMERSET WEST, PROCEED TO KHAYELITSHA RANK, DROP OFF AND PICK UP AND RETURN VIA SAME ROUTE. 089 KWANOKUTHULA - EAST LONDON

\_\_\_\_\_

FROM KWANOKUTHULA TAXI RANK TURN LEFT INTO SKOSANA STREET THEN RIGHT INTO SISHUBA STREET PROCEED TOWARDS N2 AND TURN RIGHT AT THE N2, PROCEED ON N2 VIA HUMANSDORP VIA NJOLI SQUARE, THROUGH GRAHAMSTOWN, VIA PEDDIE THROUGH KING WILLIAM'S TOWN, PROCEED PAST BERLIN AND PROCEED TO EMTHINI TAXI RANK IN EAST LONDON AND RETURN VIA SAME ROUTE. 090 KWANOKUTHULA - UMTHATHA

-----

FROM KWANOKUTHULA TAXI RANK, LEFT INTO SKOSANA STREET, RIGHT INTO SISHUBA STREET, RIGHT AT N2, PROCEED VIA HUMANSDORP VIA NJOLI SQUARE, VIA GRAHAMSTOWN, VIA PEDDIE, THROUGH KING WILLIAM'S TOWN, THROUGH KOMGA, VIA BUTTERWORTH TAXI RANK, VIA IDUTYWA, PROCEED TO UMTHATHA TAXI RANK AND RETURN BY THE SAME ROUTE.

**O91 KWANOKUTHULA - QUEENSTOWN** 

FROM KWANOKUTHULA TAXI RANK, LEFT INTO SKOSANA STREET, RIGHT INTO SISHUBA STREET, RIGHT INTO N2, PROCEED VIA HUMANSDORP, VIA NJOLI SQUARE, VIA GRAHAMSTOWN, VIA FORT BEAUFORT, VIA SEYMORE, VIA WHITTLESEA AND PROCEED TO QUEENSTOWN TAXI RANK, DROP OFF AND PICK UP AND RETURN VIA SAME ROUTE. 092 KWANOKUTHULA - MIDDLEBURG CAPE

FROM KWANOKUTHULA TAXI RANK, LEFT INTO SKOSANA STREET, RIGHT INTO SKOSANA STREET LEFT AT N2, PASS KNYSNA VIA GEORGE, PASS WILLOWMORE, PASS ABERDEEN,

PASS GRAAFF REINET AND PROCEED TO MIDDELBURG CAPE TAXI RANK AND RETURN BY THE SAME ROUTE. 093 KWANOKUTHULA - LADY FRERE

095 RWANORO IIIOLA - LA

FROM KWANOKUTHULA TAXI RANK, LEFT INTO SKOSANA STREET, RIGHT INTO SISHUBA STREET, RIGHT AT N2, PASS HUMANSDORP VIA NJOLI SQUARE, VIA GRAHAMSTOWN, VIA FORT BEAUFORT, VIA SADA / WHITTLESEA VIA QUEENSTOWN PROCEED TO LADY FRERE AND RETURN VIA SAME ROUTE. 094 KWANOKUTHULA - LUSIKISIKI

FROM KWANOKUTHULA TAXI RANK, LEFT INTO SKOSANA STREET, RIGHT INTO SISHUBA STREET, RIGHT ON THE N2, PROCEED PAST HUMANSDORP, VIA NJOLI SQUARE, VIA GRAHAMSTOWN, VIA PEDDIE, THROUGH KING WILLIAM'S TOWN, PASS KOMGA, THROUGH BUTTERWORTH, VIA IDUTYWA, THROUGH PASS THROUGH UMTATA, LIBODE AND PORT ST JOHNS, PROCEED TO LUSIKISIKI TAXI RANK AND RETURN VIA SAME ROUTE. 095 PLETTENBERG BAY - OUDTSHOORN

FROM PLETTENBERG BAY TAXI RANK VIA KNYSNA VIA MOSSELBAY PROCEED TO OUDTSHOORN TAXI RANK AND RETURN VIA THE SAME ROUTE. 096 KWANOKUTHULA - EAST LONDON

FROM KWANOKUTHULA TAXI RANK, LEFT INTO SKOSANA STREET, RIGHT INTO SISHUBA STREET, RIGHT ON N2, PROCEED VIA HUMANSDORP, VIA NJOLI SQUARE, PROCEED TO ALEXANDRIA PASS THROUGH ALEXANDRIA PROCEED TOWARDS PORT ALFRED, PROCEED TO EAST LONDON, TURN LEFT AT BUFFOLO STREET AND AGAIN LEFT TO EMTHINI TAXI RANK IN EAST LONDON AND RETURN ALONG THE SAME ROUTE. 097 KWANOKUTHULA - MDANTSANE

FROM KWANOKUTHULA TAXI RANK, LEFT INTO SKOSANA STREET, RIGHT INTO SKOSANA RIGHT ON N2, PROCEED VIA HUMANSDORP, VIA NJOLI SQUARE, VIA GRAHAMSTOWN, VIA PEDDIE, THROUGH KING WILLIAM'S TOWN, PASS BERLIN PROCEED TO MDANTSANE TAXI RANK AND RETURN ALONG THE SAME ROUTE. SCHOLAR SERVICE

THE CONVEYANCE OF LEARNERS FROM THEIR PLACE OF RESIDENCES IN PLETTENBERG BAY, BOSSIEGIF, PINETREES AND WELKOM SETTLEMENT, NEW HORIZON AND QOLWENI TO THEIR SCHOOLS NAMELY GREENWOOD BAY COLLEGE, KWANOKUTHULA PRIMARY, MURRAY HIGH, PHAKAMISANI PRIMARY SCHOOL AND RETURN. TIMETABLE

MORNINGS: 07H00 - 08H00 AFTERNOONS: 12H00 - 16H00

OP.8384629. (2) NOCEZO MELIKHAYA ELVIS ME ID NO 7702225694086. (3) DISTRICT: KNYSNA. POSTAL ADDRESS: 35 ANGOLA STREET, KWANOKUTHULA, PLETTENBERG BAY, 6600. (4) NEW APPLICATION. (5) 1 X 14 PASSENGERS. (6) THE CONVEYANCE OF TAXI PASSENGERS. (7) AUTHORITY: MINIBUS TAXI SERVICE

826 PLETTENBERG BAY - KNYSNA

FROM TAXI RANK AT PLETTENBERG BAY INTO HOOG STREET RIGHT INTO MARINE ROAD LEFT INTO N2 LINK TO MAIN STREET KNYSNA LEFT INTO GREY STREET LEFT INTO NELSON STREET TO TAXI RANK AT KNYSNA DROP OFF ONLY AND RETURN ALONG THE SAME ROUTE.

777 KWANONKUTHULA - PLETTENBERG BAY

FROM TAXI RANK AT CORNER OF SKOSANA AND SISHUBU STREETS KWANONKUTHULA, INTO SISHUBA STREET, RIGHT ONTO THE N2, ALONG N2, RIGHT INTO MARINE DRIVE, LEFT INTO SEAWITCH AVENUE TO THE TAXI RANK IN PLETTENBERG BAY AND RETURN ALONG THE SAME ROUTE. CHARTER SERVICE

WITH PICK UP IN PLETTENBERG BAY TO POINTS WITHIN THE REPUBLIC OF SOUTH AFRICA AND RETURN. N4 NEW HORIZON - MARKET SQUARE

FROM NEW HORIZON TAXI RANK LEFT INTO KEURBOOMS ROAD RIGHT INTO SARINGA ROAD, LEFT ONTO N2 RIGHT INTO BEACON ROAD RIGHT AND PROCEED TO MARKET SQUARE AND RETURN ALONG THE SAME ROUTE. 088 KWANOKUTHULA - KHAYALITSHA ( CAPE TOWN)

FROM KWANOKUTHULA TAXI RANK TURN LEFT INTO SKOSANA STREET THEN RIGHT INTO SISUBA STREET, PROCEED TO THE N2 AND TURN LEFT AT THE N2 PROCEED ON THE N2 VIA KNYSNA, VIA THEMBALETHU, VIA MOSSEL BAY, PASS RIVERSDALE, PASS SWELLENDAM, PASS GRABOUW VIA SOMERSET WEST, PROCEED TO KUWAIT RANK, DROP OFF AND PICK UP AND RETURN. 089 KWANOKUTHULA - EAST LONDON

FROM KWANOKUTHULA TAXI RANK TURN LEFT INTO SKOSANA STREET THEN RIGHT INTO SISHUBA STREET PROCEED TOWARDS N2 AND TURN RIGHT AT THE N2, PROCEED ON N2 VIA HUMANSDORP VIA NJOLI SQUARE, THROUGH GRAHAMSTOWN, VIA PEDDIE THROUGH KING WILLIAM'S TOWN, PROCEED PAST BERLIN AND PROCEED TO EMTHINI TAXI RANK IN EAST LONDON AND RETURN VIA SAME ROUTE. 090 KWANOKUTHULA - UMTHATHA

FROM KWANOKUTHULA TAXI RANK, LEFT INTO SKOSANA STREET, RIGHT INTO SISHUBA STREET, RIGHT AT N2, PROCEED VIA HUMANSDORP VIA NJOLI SQUARE, VIA GRAHAMSTOWN, VIA PEDDIE, THROUGH KING WILLIAM'S TOWN, THROUGH KOMGA, VIA BUTTERWORTH TAXI RANK, VIA IDUTYWA, PROCEED TO UMTHATHA TAXI RANK AND RETURN BY THE SAME ROUTE.

**091 KWANOKUTHULA - QUEENSTOWN** 

FROM KWANOKUTHULA TAXI RANK, LEFT INTO SKOSANA STREET, RIGHT INTO SISHUBA STREET, RIGHT INTO N2, PROCEED VIA HUMANSDORP, VIA NJOLI SQUARE, VIA GRAHAMSTOWN, VIA FORT BEAUFORT, VIA SEYMORE, VIA WHITTLESEA AND PROCEED TO QUEENSTOWN TAXI RANK, DROP OFF AND PICK UP AND RETURN VIA SAME ROUTE. 092 KWANOKUTHULA - MIDDLEBURG CAPE

FROM KWANOKUTHULA TAXI RANK, LEFT INTO SKOSANA STREET, RIGHT INTO SKOSANA STREET LEFT AT N2, PASS KNYSNA VIA GEORGE, PASS WILLOWMORE, PASS ABERDEEN, PASS GRAAFF REINET AND PROCEED TO MIDDELBURG CAPE TAXI RANK AND RETURN BY THE SAME ROUTE.

**O93 KWANOKUTHULA - LADY FRERE** 

FROM KWANOKUTHULA TAXI RANK, LEFT INTO SKOSANA STREET, RIGHT INTO SISHUBA STREET, RIGHT AT N2, PASS HUMANSDORP VIA NJOLI SQUARE, VIA GRAHAMSTOWN, VIA FORT BEAUFORT, VIA SADA / WHITTLESEA VIA QUEENSTOWN PROCEED TO LADY FRERE AND RETURN VIA SAME ROUTE.

**094 KWANOKUTHULA - LUSIKISIKI** 

FROM KWANOKUTHULA TAXI RANK, LEFT INTO SKOSANA STREET, RIGHT INTO SISHUBA STREET, RIGHT ON THE N2, PROCEED PAST HUMANSDORP, VIA NJOLI SQUARE, VIA GRAHAMSTOWN, VIA PEDDIE, THROUGH KING WILLIAM'S TOWN, PASS KOMGA, THROUGH BUTTERWORTH, VIA IDUTYWA, THROUGH PASS THROUGH UMTATA, LIBODE AND PORT ST JOHNS, PROCEED TO LUSIKISIKI TAXI RANK AND RETURN VIA SAME ROUTE.

OP.8384656. (2) STEMELA ZAMIWONGA EDWARD ZE ID NO 7907315503085. (3) DISTRICT: MOSSELBAAI. POSTAL ADDRESS: 28 LONWABA STREET, KWA-NONQABA, MOSSEL BAY, 6500. (4) NEW APPLICATION. (5) 1 X 14 PASSENGERS. (6) THE CONVEYANCE OF TAXI PASSENGERS. (7) AUTHORITY: MINIBUS TAXI SERVICES

858 MOSSEL BAY - MOSSEL BAY

FROM THE TAXI RANK IN MOSSEL BAY TO POINTS WITHIN THE MUNICIPAL AREA OF

MOSSEL BAY AND RETURN. J9 MOSSEL BAY - OUDTSHOORN

FROM MOSSEL BAY TAXI RANK TURN RIGHT INTO MARSH STREET TURN RIGHT LOUIS FOURIE ROAD CROSS ROBINSON PASS TURN RIGHT INTO VOORTREKKER STREET LEFT INTO ADDERLEY STREET LEFT INTO BOND STREET PROCEED UNTIL UNION SQUARE TAXI RANK OUDTSHOORN AND RETURN ALONG THE SAME ROUTE. P79 MOSSEL BAY - LUSIKISIKI

FROM MOSSEL BAY TAXI RANK VIA N2, GEORGE, KNYSNA, PLETTENEBRG BAY, TSITSIKAMA, PORT ELIZABETH, UITENHAGE, COLCHESTER, CRADOCK, PORT ALFRED, GRAHAMSTOWN, PEDDIE, KING WILLIAMS TOWN, BISHO, KOMGA, BUTTERWORTH, IDUTYWA, UMTATA TO LUSIKISIKI AND RETURN. N10 MOSSEL BAY - PLETTENBERG BAY

FROM TAXI RANK AT ERNEST ROBERTSON STREET RIGHT INTO MONTAGU STREET RIGHT INTO KERK STREET LEFT INTO GEORGE ROAD RIGHT INTO FOURIE ROAD LEFT INTO LINK ROAD RIGHT ONTO N2 PROCEED TO PLETTENBERG BAY RIGHT INTO MARINE DRIVE LEFT INTO SEAWICH STREET RIGHT AND PROCEED TO TAXI RANK AT PLETTENBERG BAY SUBJECT TO THE CONDITION THAT NO PASSENGERS MAY BE PICKED UP AFTER DEPARTING FROM MOSSEL BAY AND ON THE RETURN JOURNEY THAT NO PASSENGERS MAY BE DROPPED OFF AFTER DEPARTING MOSSEL BAY. N1 MOSSEL BAY - STERKSPRUIT

FROM MOSSEL BAY TAXI RANK MAYIXHALE STREET, KWANONQABA RANK, LEFT IN LOUIS FOURIE ROAD, LEFT INTO LINK ROAD ONTO N2 OFF-RAMP, GEORGE AIRPORT (MR347), JOIN TR101 TO BLANCO AND PROCEED WITH N9, UNIONDALE, WILLOWMORE, ABERDEEN, GRAAFF-REINETTE, MIDDELBURG, TURN LEFT JOIN R61, TO STEYNBURG, PROCEED STRAIGHT AND TURN LEFT, BURGERSDORP, ALIWAL NORTH, TURN LEFT, LADY GREY, TURN LEFT TO STERKSPRUIT LONG DISTANCE RANK AND RETURN, SUBJECT TO THE CONDITION THAT NO PASSENGERS ARE TO BE PICKED UP AFTER LEAVING MOSSEL BAY AND ON THE RETURN JOURNEY THAT NO PASSENGERS ARE TO BE SET DOWN BEFORE REACHING MOSSEL BAY.

T62 MOSSEL BAY - KHAYELITSHA SITE C LONG DISTANCE

FROM MOSSEL BAY TAXI RANK VIA N2 VIA RIVERSDALE VIA SWELLENDAM VIA HEIDELBERG VIA RIVIERSONDEREND VIA CALEDON VIA GRABOUW VIA SOMERSET WEST TO KHAYELITSHA LONG DISTANCE TAXI RANK (KUWAIT) AND RETURN ON CONDITION THAT NO PASSENGERS SHOULD BE LOADED/OFF LOADED AFTER THE VEHICLE HAS LEFT MOSSEL BAY UNTIL THE VEHICLE HAS REACHED ITS FINAL DESTINATION. U52 MOSSEL BAY - LUSIKISIKI

FROM MOSSEL BAY LONG DISTANCE RANK VIA BLANCO, UNIONDALE, ABERDEEN, GRAAFF-REINET, CRADOCK, QUEENSTOWN, COMFIMVABA, ENGOBO, UMTATA TO LUSIKISIKI AND RETURN. U9 MOSSEL BAY - NOUPOORT

FROM MOSSEL BAY LONG DISTANCE TAXI RANK VIA N2, GEORGE VIA UNIONDALE VIA WILLOWMORE VIA GRAAFF - REINET VIA MIDDELBURG TO NOUPOORT TAXI RANK AND RETURN ALONG THE SAME ROUTE. U11 MOSSEL BAY - KNYSNA

FROM MOSSEL BAY LONG DISTANCE TAXI RANK VIA GROOT BRAKRIVIER VIA GEORGE VIA WILDERNESS VIA SEDGEFIELD TO KNYSNA TAXI RANK AND RETURN ALONG THE SAME ROUTE SUBJECT TO THE CONDITION THAT NO PASSENGERS SHOULD BE LOADED/OFF LOADED AFTER THE VEHICLE HAS LEFT MOSSEL BAY UNTIL THE VEHICLE HAS REACHED ITS FINAL DESTINATION.

OP.8384668. (2) JAN BOSHOFF VAN ZYL ID NO 6002175014083. (3) DISTRICT: GEORGE. POSTAL ADDRESS: 9 PLUM STREET, HEATHER PARK, GEORGE, 6529. (4) NEW APPLICATION. (5) 1 X 22 PASSENGERS. (6) THE CONVEYANCE OF OTHER. (7) AUTHORITY: CHARTER SERVICE

FROM PICK UP POINTS WITHIN A RADIUS OF 35 KILOMETRES FROM PLACE OF BUSINESS SITUATED AT 9 PLUM STREET, HEATHER PARK, GEORGE TO POINTS WITHIN THE REPUBLIC OF SOUTH AFRICA AND RETURN. SCHOLAR SERVICE THE CONVEYANCE OF LEARNERS FROM THEIR PLACE OF RESIDENCE SITUATED AT GEORGE, RIVERSDALE, PLETTENBERG BAY, KNYSNA, MOSSEL BAY AND OUDTSHOORN TO THEIR SCHOOL NAMELY OAKDALE AGRICULTURAL HIGH SCHOOL AND RETURN. OP.8384669. (2) JAN BOSHOFF VAN ZYL ID NO 6002175014083. (3) DISTRICT: GEORGE. POSTAL ADDRESS: 9 PLUM STREET, HEATHER PARK, GEORGE, 6529. (4) NEW APPLICATION. (5) 1 X 22 PASSENGERS. (6) THE CONVEYANCE OF OTHER. (7) AUTHORITY: CHARTER SERVICE FROM PICK UP POINTS WITHIN A RADIUS OF 35 KILOMETRES FROM PLACE OF BUSINESS SITUATED AT 9 PLUM STREET, HEATHER PARK, GEORGE TO POINTS WITHIN THE REPUBLIC OF SOUTH AFRICA AND RETURN. SCHOLAR SERVICE THE CONVEYANCE OF LEARNERS FROM THEIR PLACE OF RESIDENCE SITUATED AT GEORGE, RIVERSDALE, PLETTENBERG BAY, KNYSNA, MOSSEL BAY AND OUDTSHOORN TO THEIR SCHOOL NAMELY OAKDALE AGRICULTURAL HIGH SCHOOL AND RETURN. OP.8384708. (2) MESI GALELEKILE G ID NO 6811225357080. (3) DISTRICT: KNYSNA. POSTAL ADDRESS: 3 DAHLIA STREET, FRAAISIG, KNYSNA, 6570. (4) NEW APPLICATION. (5) 1 X 15 PASSENGERS. (6) THE CONVEYANCE OF TAXI PASSENGERS. (7) AUTHORITY: 996 KNYSNA - HORNLEE FROM TAXI RANK AT NELSON STREET KNYSNA RIGHT INTO GEORGE STREET LEFT INTO MARKET STREET RIGHT INTO MAIN STREET PROCEED TO INTERSECTION WITH N2 RIGHT WITH TURN OFF TO HORNLEE LEFT INTO SUNRIDGE STREET LEFT INTO DAVIDSON STREET HORNLEE AND RETURN ALONG THE SAME ROUTE 997 KNYSNA - NEKKIES FROM TAXI RANK AT NELSON STREET KNYSNA RIGHT INTO GEORGE STREET LEFT INTO MARKET STREET RIGHT INTO MAIN STREET TO INTERSECTION WITH N2 ALONG THE N2 LEFT WITH TURN OFF TO NEKKIES LEFT INTO UNION ROAD TILL DROP OFF POINT INTO NEKKIES AND RETURN ALONG THE SAME ROUTE. 998 KNYSNA - CONCORDIA (KNYSNA) FROM TAXI RANK AT NELSON STREET KNYSNA RIGHT INTO GEORGE STREET RIGHT INTO GREY STREET STRAIGHT PASS WHITE INFORMAL SETTLEMENT TO CONCARDIA (KNYSNA) AND RETURN ALONG THE SAME ROUTE. 999 KNYSNA - KEURHOEK FROM TAXI RANK AT NELSON STREET KNYSNA RIGHT INTO GEORGE STREET RIGHT INTO GREY STREET LEFT INTO INTERSECTION WITH N2 ALONG N2 FOR 8KM TILL TURN OFF TO KEURHOEK SUBURB AND RETURN ALONG THE SAME ROUTE. T88 KNYSNA - KHAYELITSHA, SITE B FROM SANLAM TAXI RANK IN KNYSNA TURN LEFT JOIN N2 VIA SEDGEFIELD VIA WILDERNESS VIA GEORGE VIA MOSSELBAY VIA ALBERTINIA VIA RIVERSDALE VIA SWELLENDAM VIA RIVIERSONDEREND VIA SOMERSET WEST AND PROCEED TO KHAYALITSHA TAXI RANK, SITE B, DROP OFF AND RETURN. LONG DISTANCE SERVICES P81 KNYSNA SANLAM TAXI RANK - EAST LONDON FROM SANLAM TAXI RANK IN KNYSNA JOIN THE N2 VIA PLETTENBERG BAY VIA HUMANSDORP VIA JEFFREYS BAY VIA PORT ELIZABETH VIA PORT ALFRED PROCEED TO EAST LONDON TAXI RANK DROP OFF.

P82 KNYSNA SANLAM RANK - KEISKAMAHOEK

FROM SANLAM TAXI RANK IN KNYSNA JOIN THE N2 PASS PLETTENBERG BAY PASS HUMANSDORP PASS JEFFREYS BAY PASS PORT ELIZABETH PASS GRAHAMSTOWN PASS FORT BEAUFORT PASS ALICE PASS MIDDLEDRIFT PASS DEBENEK TURN LEFT PASS NTABAKANDODA AND PROCEED TO KEISKAMAHOEK TAXI RANK DROP OFF. P83 KNYSNA SANLAM TAXI RANK - QUEENSTOWN

FROM SANLAM TAXI RANK IN KNYSNA JOIN N2 PASS PLETTENBERG BAY PASS HUMANSDORP PASS JEFFREYS BAY PASS PORT ELIZABETH PASS GRAHAMSTOWN PASS FORT BEAUFORT PASS SEYMOUR PASS WHITTLESEA PROCEED TO QUEENSTOWN TAXI RANK DROP OFF.

P84 SANLAM TAXI RANK TO LUSIKISIKI

FROM SANLAM TAXI RANK IN KNYSNA TURN LEFT TO JOIN N2 VIA PLETTENBERG BAY VIA HUMANSDORP VIA JEFFREYS BAY VIA PORT ELIZABETH VIA GRAHAMSTOWN VIA PEDDIE VIA KING WILLIAMS TOWN VIA KOMGA VIA BUTTERWORTH VIA IDUTYWA VIA UMTATA VIA LIBODE VIA PORT ST. JOHNS PROCEED TO LUSIKISIKI TAXI RANK DROP OFF.

P85 KNYSNA SANLAM TAXI RANK - UMTATA

FROM SANLAM TAXI RANK IN KNYSNA TURN LEFT TO JOIN THE N2 PASS PLETTENBERG BAY PASS HUMANSDORP PASS JEFFREYS BAY PASS GRAHAMSTOWN PASS FORT BEAUFORT PASS CATHCART PASS COFIMVABA PASS ENGCOBO PROCEED TO UMTATA TAXI RANK DROP OFF.

P86 KNYSNA SANLAM TAXI RANK - PORT ELIZABETH

FROM SANLAM TAXI RANK IN KNYSNA TURN LEFT TO N2 VIA PLETTENBERG BAY VIA HUMANSDORP VIA JEFFREYS BAY PROCEED TO PORT ELIZABETH TURN LEFT TO STRUANDALE ROAD TO DAKU ROAD TO NJOLI SQUARE TAXI RANK DROP OFF.

OP.8384776. (2) THANDWA LWAZI L ID NO 8909105830081. (3) DISTRICT: KUILSRIVIER. POSTAL ADDRESS: 18 SAHARA STREET, SYMPHONY VILLAGE, DELFT, 7100. (4) NEW APPLICATION. (5) 1 X 16 PASSENGERS. (6) THE CONVEYANCE OF OTHER. (7) AUTHORITY: CHARTER SERVICE

FROM PICKUP POINTS WITHIN THE RADIUS OF 50 KILOMETRES FROM PLACE OF BUSINESS SITUATED AT NUMBER 18 SAHARA STREET, DELFT TO POINTS WITHIN THE REPUBLIC OF SOUTH AFRICA AND RETURN. SCHOLAR SERVICE

-----

THE CONVEYANCE OF LEARNERS FROM THEIR PLACE OF RESIDENCE SITUATED IN NYANGA, DELFT, PHILLIPI TO THEIR RESPECTIVE SCHOOL NAMELY HAZENDAL PRIMARY SCHOOL AND RETURN. TIME TABLE

MORNINGS - 05H00-08H00 AFTERNOONS - 14H30-19H00

OP.8384790. (2) SKOSANA ZWELITSHA ISAAC ZI ID NO 5107035590080. (3) DISTRICT: CAPE TOWN. POSTAL ADDRESS: POSBUS 2208, PLETTENBERGBAAI, 6600. (4) ADDITIONAL AUTHORITY, PERMIT NO. 1864193/0 FROM SKOSANA ZWELITSHA ISAAC ZI (13 X PASSENGERS, DISTRICT: CAPE TOWN). (5) 1 X 13 PASSENGERS. (6) THE CONVEYANCE OF TAXI PASSENGERS. (7) AUTHORITY:

Permit No. 1864193/0 ADDITIONAL AUTHORITY

SCHOLAR SERVICE

\_\_\_\_\_

THE CONVEYANCE OF LEARNERS FROM THEIR PLACE OF REWSIDENCES IN BOSSIEGIF AND QOLWENI TO THEIR SCHOOLS NAMELY KWANOKUTHULA PRIMARY, PHAKAMISANI PRIMARY AND MURRAY HIGH SCHOOL AND RETURN. TIMETABLE MORNINGS: 07H00 - 08H30 AFTERNOONS: 15H30 - 16H30 MINIBUS SERVICE

X31 KWANOKUTHULA - KEURBOOMS

FROM KWANOKUTHULA TAXI RANK INTO SISHUBA STREET, RIGHT ONTO N2 RIGHT TO KEURBOOMS STAND AND RETURN ALONG THE SAME ROUTE. X39 PLETTENBERG BAY - GEORGE

FROM PLETTENBERG BAY TAXI RANK INTO MARINE DRIVE, LEFT ONTO N2 VIA KNYSNA, VIA SEDGEFIELD, VIA WILDERNESS, PROCEED TO GEORGE AND RETURN ALONG THE SAME ROUTE.

X40 PLETTENBERG BAY - MOSSELBAY

FROM PLETTENBERG BAY TAXI RANK, TURN RIGHT INTO MARINE DRIVE, LEFT ONTO N2, PROCEED VIA KNYSNA, VIA SEDGEFIELD, VIA WILDERNESS, VIA GEORGE, LEFT OFF N2 TO LANGEBERG MALL, TURN RIGHT AND PROCEED TO MOSSELBAY TAXI RANK AND RETURN ALONG THE SAME ROUTE. X41 KWANOKUTHULA - MARKETSQUARE

\_\_\_\_\_

FROM THE TAXI RANK AT THE CORNER OF SKOSANA AND SISHUBA STREET, KWANOKUTHULA, INTO SISHUBA STREET, RIGHT INTO N2, ALONG N2, RIGHT INTO MARINE DRIVE, LEFT INTO SEAWITCH AVENUE, TO TAXI RANK IN PLETTENBERG BAY, FROM PLETTENBERG BAY TAXI RANK, LEFT INTO HIGH STREET, LEFT TO BEACON WAY, THROUGH INTO MARKET SQUARE AND RETURN ALONG THE SAME ROUTE.

OP.8384828. (2) MSINDO MZUVELILE ABEL MA ID NO 5803156045082. (3) DISTRICT: KNYSNA. POSTAL ADDRESS: P.O. BOX 2653, KNYSNA, 6570. (4) NEW APPLICATION. (5) 1 X 15 PASSENGERS. (6) THE CONVEYANCE OF TAXI PASSENGERS. (7) AUTHORITY: MINIBUS SERVICE

-----

996 KNYSNA - HORNLEE

VANAF TAXI STAANPLEK IN NELSONSTRAAT KNYSNA, REGS IN ST GEORGESSTRAAT, LINKS IN MARKETSTRAAT, REGS IN HOOFSTRAAT, WAT AANSLUIT MET N2, REGS MET AFRIT NA HORNLEE, LINKS IN SUNRIDGESTRAAT, LINKS IN DAVIDSONSTRAAT HORNLEE EN TERUG OOR DIESELFDE ROETE. 997 KNYSNA - NEKKIES

\_\_\_\_\_

VANAF TAXI STAANPLEK IN NELSONSTRAAT KNYSNA, REGS IN ST GEORGESSTRAAT, LINKS IN MARKETSTRAAT, REGS IN HOOFSTRAAT, WAT AANSLUIT MET N2, LINKS MET N2, LINKS MET AFRIT NA NEKKIES, LINKS IN UNIONWEG, TOT BY AFLAAI PUNT IN NEKKIES EN TERUG OOR DIESELFDE ROETE. 998 KNYSNA - CONCORDIA (KNYSNA)

VANAF TAXI STAANPLEK TE NELSONSTRAAT KNYSNA, REGS IN ST GEORGESSTRAAT, REGS IN GREYSTRAAT, REGOP VERBY WITLOKASIE NA CONCORDIA (KNYSNA) EN TERUG OOR DIESELFDE ROETE. 999 KNYSNA - KEURHOEK

333 KNI SNA - KEUKI

VANAF TAXI STAANPLEK IN NELSONSTRAAT KNYSNA, REGS IN ST GEORGESSTRAAT, REGS IN GREYSTRAAT, LINKS IN AANSLUITING MET N2, LANGS N2 VIR 8 KM TOT AFRIT NA KEURHOEK WOONGEBIED EN TERUG OOR DIESELFDE ROETE. P84 SANLAM TAXI RANK TO LUSIKISIKI

FROM SANLAM TAXI RANK IN KNYSNA TURN LEFT TO JOIN N2 VIA PLETTENBERG BAY VIA HUMANSDORP VIA JEFFREYS BAY VIA PORT ELIZABETH VIA GRAHAMSTOWN VIA PEDDIE VIA KING WILLIAMS TOWN VIA KOMGA VIA BUTTERWORTH VIA IDUTYWA VIA UMTATA VIA LIBODE VIA PORT ST. JOHNS PROCEED TO LUSIKISIKI TAXI RANK DROP OFF. P85 KNYSNA SANLAM TAXI RANK - UMTATA

FROM SANLAM TAXI RANK IN KNYSNA TURN LEFT TO JOIN THE N2 PASS PLETTENBERG BAY PASS HUMANSDORP PASS JEFFREYS BAY PASS GRAHAMSTOWN PASS FORT BEAUFORT PASS CATHCART PASS COFIMVABA PASS ENGCOBO PROCEED TO UMTATA TAXI RANK DROP OFF.

P86 KNYSNA SANLAM TAXI RANK - PORT ELIZABETH

FROM SANLAM TAXI RANK IN KNYSNA TURN LEFT TO N2 VIA PLETTENBERG BAY VIA HUMANSDORP VIA JEFFREYS BAY PROCEED TO PORT ELIZABETH TURN LEFT TO STRUANDALE ROAD TO DAKU ROAD TO NJOLI SQUARE TAXI RANK DROP OFF.

OP.8384862. (2) SOLOMONS JEROME KEITH JK ID NO 7009105075083. (3) DISTRICT: UNIONDALE. POSTAL ADDRESS: 13 KLIP STREET, UNIONDALE, UNIONDALE, 6460. (4) NEW APPLICATION. (5) 1 X 13 PASSENGERS. (6) THE CONVEYANCE OF OTHER. (7) AUTHORITY: CHARTER SERVICE

FROM PICK UP POINTS IN UNIONDALE TO POINTS WITHIN THE REPUBLIC OF SOUTH AFRICA AND RETURN.

OP.8384897. (2) WAYNE EDUARD FRANS ID NO 8010205142087. (3) DISTRICT: RIVERSDALE. POSTAL ADDRESS: OKER STREET 53, ALBERTINIA, ALBERTINIA, 6695. (4) NEW APPLICATION. (5) 1 X 16 PASSENGERS. (6) THE CONVEYANCE OF TAXI PASSENGERS. (7) AUTHORITY: MINIBUS SERVICE

**D2 ALBERTINIA - ALBERTINIA** 

VANAF TAXI STAANPLEK TE HOOFSTRAAT ALBERTINIA NA PUNTE GELEE BINNE DIE MUNISIPALE GEBIED VAN ALBERTINIA EN TERUG OOR DIESELFDE ROETE. W87 ALBERTINIA - RIVERSDALE

FROM VRIESSTRAAT IN ALBERTINIA, RIGHT INTO MAIN STREET, RIGHT INTO STATION STREET, RIGHT ONTO N2 TOWARDS RIVERSDALE, RIGHT INTO HEIDELBERG WAY RIVERSDALE, LEFT IN VAN DEN BERG STREET, RIGHT INTO MITCHELL STREET TO TAXI RANK AND RETURN ALONG THE SAME ROUTE. CHARTER SERVICE

FROM PICK UP POINTS FROM PLACE OF BUSINESS SITUATED AT 53 OKER WAY, ALBERTINIA TO POINTS WITHIN THE REPUBLIC OF SOUTH AFRICA AND RETURN.

OP.8384898. (2) WAYNE EDUARD FRANS ID NO 8010205142087. (3) DISTRICT: RIVERSDALE. POSTAL ADDRESS: OKER STREET 53, ALBERTINIA, ALBERTINIA, 6695. (4) NEW APPLICATION. (5) 1 X 16 PASSENGERS. (6) THE CONVEYANCE OF OTHER. (7) AUTHORITY: CHARTER SERVICE

FROM PICK UP POINTS FROM PLACE OF BUSINESS SITUATED AT 53 OKER WAY, ALBERTINIA TO POINTS WITHIN THE REPUBLIC OF SOUTH AFRICA AND RETURN. MINIBUS SERVICE

D2 ALBERTINIA - ALBERTINIA

VANAF TAXI STAANPLEK TE HOOFSTRAAT ALBERTINIA NA PUNTE GELEE BINNE DIE MUNISIPALE GEBIED VAN ALBERTINIA EN TERUG OOR DIESELFDE ROETE. W87 ALBERTINIA - RIVERSDALE

FROM VRIESSTRAAT IN ALBERTINIA, RIGHT INTO MAIN STREET, RIGHT INTO STATION STREET, RIGHT ONTO N2 TOWARDS RIVERSDALE, RIGHT INTO HEIDELBERG WAY RIVERSDALE, LEFT IN VAN DEN BERG STREET, RIGHT INTO MITCHELL STREET TO TAXI RANK AND RETURN ALONG THE SAME ROUTE. OP.8385009. (2) NGCOKO GEORGE XOLILE GX ID NO 4906065762084. (3) DISTRICT: GEORGE. POSTAL ADDRESS: BOX 368, GEORGE INDUSTRIA, GEORGE, 6530. (4) NEW APPLICATION. (5) 1 X 14 PASSENGERS. (6) THE CONVEYANCE OF TAXI PASSENGERS. (7) AUTHORITY: 6 MONTH OPERATIONAL SUSPENSION DUE TO CONFLICT GPTIN HEARING OF SECT 79

-----

880 THEMBALETHU - GEORGE

FROM POINTS WITHIN THE SUBURD OF THEMBALETHU ALONG SANDKRAAL ROAD, LEFT INTO NGAKANI STREET, RIGHT INTO SANDKRAAL ROAD, LEFT TO NEW EXTENSION WITHOUT STREET NAMES, LEFT INTO SANDKRAAL ROAD, INTO ALBERT STREET, RIGHT INTO CRADOCK STREET, RIGHT INTO TAXI RANK INTO CRADOCK STREET GEORGE AND RETURN ALONG THE SAME ROUTE SUBJECT TO CONDITION THAT NO PASSENGERS ARE PICK UP ALONG SANDKRAAL ROAD. I88 GEORGE - OUDTSHOORN

\_\_\_\_\_

VANAF CRADOCKSTRAAT TAXI STAANPLEK, LINKS IN CRADOCKSTRAAT, REGS IN MARKSTRAAT, REGS IN YORKSTRAAT, LINKS IN LANGENHOVENWEG, BEWEEG DEUR OUTENIKWAPAS, LINKS NA OUDTSHOORN, VANUIT LANGENHOVENWEG, REGS IN HOOGSTRAAT, REGS IN VOORTREKKERWEG, LINKS IN ADDERLEYSTRAAT TOT BY TAXI STAANPLEK EN TERUG. 189 GEORGE - MOSSELBAAI

\_\_\_\_\_

VANAF TAXI STAANPLEK GELEË IN CRADOCKSTRAAT, LINKS IN CRADOCKSTRAAT, REGS IN MARKSTRAAT, LINKS IN YORKSTRAAT, REGS N2, LINKS IN LINKSWEG, REGS IN LOUIS FOURIEWEG, LINKS IN GEORGEWEG, REGS IN KERKSTRAAT, LINKS IN MARSHSTRAAT, REGS IN ZIETSMANSTRAAT TOT BY TAXI STAANPLEK EN TERUG. 190 GEORGE - BEAUFORT WEST

FROM CRADOCK TAXI RANK, LEFT INTO CRADOCK STREET, RIGHT INTO MARK STREET, RIGHT INTO YORK STREET, LEFT INTO LANGENHOVEN ROAD MOVE PASS OUTENIKWA PASS, LEFT TO OUDTSHOORN FROM LANGENHOVEN ROAD, RIGHT INTO BARON VAN RHEEDE STREET TO ROBOT STRAIGHT TO R62, RIGHT INTO N1 MOVE INTO DONKIN STREET TO TAXI RANK IN DONKIN STREET AND RETURN. 191 GEORGE - LADISMITH

FROM CRADOCK STREET GEORGE, JOIN WILLINGTON STREET, TURN LEFT TO HIBERNIA STREET, STRAIGHT TO R62 TO LANGHOVEN STREET AND RETURN RIGHT TO HIGH STREET AND TURN RIGHT AGAIN TO REGION STREET TO TAXI RANK AT OUDTSHOORN, JOIN R62 TO CALITZDORP TO RUITERS PADKAFEE IN ZOAR TO TAXI RANK IN KING STREET LADISMITH AND RETURN. M4 GEORGE - GRAAFF-REINETT

-----

FROM THEMBALETHU TAXI RANK, RIGHT INTO SANDKRAAL ROAD, CROSS TO ALBERT STREET, RIGHT INTO YORK STREET, LEFT INTO LANGENHOVEN ROAD CROSS TO N9 -UNIONDALE, VIA WILLOWMORE, VIA ABERDEEN, GRAAFF-REINET AND RETURN. M5 GEORGE - WHITTLESEA

FROM THEMBALETHU, RIGHT INTO SANDKRAAL ROAD, RIGHT AT N2 VIA KNYSNA, VIA PLETTENBERG BAY, VIA HUMANSDORP, VIA JEFFREYS BAY VIA PORT ELIZABETH VIA GRAHAMSTOWN VIA FORT BEAUFORT, VIA SEAMORE TO WHITTLESEA TAXI RANK AND RETURN.

M2 GEORGE - QUEENSTOWN

FROM THEMBALETHU TAXI RANK, RIGHT INTO SANDKRAAL ROAD ACROSS TO ALBERT STREET, RIGHT INTO YORK STREET, LEFT INTO LANGENHOVEN ROAD ACROSS TO N9 -UNIONDALE, WILLOWMORE, ABERDEEN, GRAAFF-REINET, MIDDLEBURG, RIGHT AT N10 TO CRADOCK PROCEED TO R61 TO QUEENSTOWN AND RETURN. 066 GEORGE TO CAPE TOWN / BELLVILLE

FROM THEMBALETHU TAXI RANK TURN RIGHT ONTO SANDKRAAL ROAD, TURN LEFT ON N2, TURN LEFT, VIA MOSSELBAY, VIA RIVERSDALE, VIA SWELLENDAM, VIA RIVIERSONDEREND, VIA GRABOUW, N2 ALONG ANDRIES PRETORIUS TO SOMERSET WEST RANK, DROP OFF ONLY, PROCEED ALONG N2, TURN INTO R300, TURN LEFT INTO STRAND (VOORTREKKER ROAD) AND PROCEED TO RANK TO BELLVILLE, DROP OFF AND PICK UP AND RETURN VIA THE SAME ROUTE. M3 GEORGE - PORT ELIZABETH

FROM THEMBALETHU, RIGHT INTO SANDKRAAL ROAD, RIGHT AT N2 VIA KNYSNA, VIA PLETTENBERG BAY, VIA HUMANDORPS, VIA JEFFREYS BAY, VIA UITENHAGE ROAD TO NBEKISH ROAD TO STRUANDALE ROAD TO DEK ROAD AND TO NJOLI AT PORT ELIZABETH AND RETURN. N61 GEORGE - UMTATA

FROM THEMBALETHU TAXI RANK TO SANDKRAAL ROAD, ONTO N2, VIA KNYSNA, VIA PLETTENBERG BAY, VIA HUMANSDORP, VIA PORT ELIZABETH, VIA GRAHAMSTOWN, VIA KING WILLIAMS TOWN, VIA KOMGA, VIA BUTTERWORTH TO UMTATA TAXI RANK AND RETURN VIA THE SAME ROUTE.

OP.8385027. (2) ANELE MTIRARA ID NO 8107295617083. (3) DISTRICT: MOSSELBAAI. POSTAL ADDRESS: 6752 FIKILE STREET, ASLA PARK, MOSSEL BAY, 6500. (4) ADDITIONAL AUTHORITY, PERMIT NO. 1880074/0 FROM ANELE MTIRARA (13 X PASSENGERS, DISTRICT: MOSSELBAAI). (5) 1 X 13 PASSENGERS. (6) THE CONVEYANCE OF TAXI PASSENGERS. (7) AUTHORITY:

Permit No. 1880074/0 ADDITIONAL AUTHORITY

X43 MOSSEL BAY TO THEMBALETHU

FROM MOSSEL BAY LONG DISTANCE TAXI RANK, RIGHT IN POWRIE STREET, RIGHT IN MONTAQUE STREET, RIGHT IN CHURCH STREET, LEFT IN GEORGE ROAD, RIGHT IN LOUIS FOURIE ROAD, LEFT IN LINK ROAD, RIGHT ONTO THE N2 TO THEMBALETHU TAXI RANK AND RETURN ON THE SAME ROUTE. W84 MOSSEL BAY - PORT ELIZABETH (NORWICH RANK)

FROM MOSSEL BAY TAXI RANK JOIN N2 VIA GEORGE SMALL TOWNS AND VILLAGE / FARMS VIA WILDERNESS VIA SEDGEFIELD VIA KNYSNA VIA PLETTENBERG BAY VIA TSITSIKAMA VIA HUMANSDORP TO PORT ELIZABETH (NORWICH RANK) AND RETURN. N1 MOSSEL BAY - STERKSPRUIT

FROM MOSSEL BAY TAXI RANK MAYIXHALE STREET, KWANONQABA RANK, LEFT IN LOUIS FOURIE ROAD, LEFT INTO LINK ROAD ONTO N2 OFF-RAMP, GEORGE AIRPORT (MR347), JOIN TR101 TO BLANCO AND PROCEED WITH N9, UNIONDALE, WILLOWMORE, ABERDEEN, GRAAFF-REINETTE, MIDDELBURG, TURN LEFT JOIN R61, TO STEYNBURG, PROCEED STRAIGHT AND TURN LEFT, BURGERSDORP, ALIWAL NORTH, TURN LEFT, LADY GREY, TURN LEFT TO STERKSPRUIT AND RETURN, SUBJECT TO THE CONDITION THAT NO PASSENGERS ARE TO BE PICKED UP AFTER LEAVING MOSSEL BAY AND ON THE RETURN JOURNEY THAT NO PASSENGERS ARE TO BE SET DOWN BEFORE REACHING MOSSEL BAY. X54 MOSSEL BAY - NJOLI

FROM MOSSEL BAY TAXI RANK INTO MARSH STREET TURN RIGHT INLOUIS FOURIE ROAD TURN LEFT IN LINK ROAD TURN RIGHT ONTO THE N2 VIA GEORGE, VIA WILDERNESS, VIA SEDGEFIELD, KNYSNA, VIA PLETTENBERG BAY VIA TSITSIKAMMA, VIA HUMANSDORP VIA JEFFREYS BAY, TO NJOLI TAXI RANK AND RETURN BACK ALONG THE SAME ROUTE. X55 MOSSEL BAY - BEAUFORT WEST

FROM MOSSEL BAY TAXI RANK TURN RIGHT IN LOUIS FOURIE ROAD, JOIN THE R328 VIA BRANDWACHT VIA RUITER BOS VIA OUDTSHOORN, VIA DYSSEL DORP VIA DE RUST TO BEAUFORT WEST AND RETURN BACK ALONG THE SAME ROUTE. **U4 MOSSEL BAY - LADY FRERE** 

FROM MOSSEL BAY LONG DISTANCE TAXI RANK VIA N2, VIA GEORGE VIA UNIONDALE VIA WILLOWMORE VIA ABERDEEN VIA GRAAF REINETTE VIA CRADOCK VIA TARKASTAD VIA QUEENSTOWN TO LADY FRERE TAXI RANK AND RETURN ALONG THE SAME ROUTE. J9 MOSSELBAY - OUDTSHOORN

FROM MOSSEL BAY TAXI RANK TURN RIGHT INTO MARSH STREET TURN RIGHT LOUIS FOURIE ROAD CROSS ROBINSEN PASS TURN RIGHT INTO VOORTREKKER STREET LEFT INTO ADDERLEY STREET LEFT INTO BOND STREET PROCEED UNTIL UNIE PLEIN TAXI RANK OUDTSHOORN AND RETURN ALONG THE SAME ROUTE. N2 MOSSEL BAY - UMTATA

FROM MOSSEL BAY TAXI RANK MAYIXHALE STREET, KWANONQABA RANK, LEFT IN LOUIS FOURIE ROAD, LEFT INTO LINK ROAD ONTO N2 OFF-RAMP, VIA GEORGE AIRPORT (MR347), JOIN TR101 TO BLANCO AND PROCEED WITH N9, UNIONDALE, WILLOWMORE, ABERDEEN, GRAAFF-REINETTE, TURN RIGHT TO CRADOCK, TARKASTAD, QUEENSTOWN, COFIMVABA, ENGCOBO, UMTATA AND RETURN SUBJECT TO THE CONDITION THAT NO PASSENGERS ARE TO BE PICKED UP AFTER LEAVING MOSSEL BAY AND ON THE RETURN JOURNEY THAT NO PASSENGERS TO BE SET DOWN BEFORE REACHING MOSSEL BAY. X48 MOSSEL BAY - ENGCOBO

FROM KWANONQABA TAXI RANK, MAYIXHALE STREET, LEFT IN LOUIS FOURIE ROAD, LEFT INTO LINK ROAD ONTO THE N2 OFFRAMP, VIA GEORGE AIRPORT (MR347), JOIN TR101 TO BLANCO AND PROCEED WITH N9 VIA UNIONALE, VIA ABERDEEN VIA GRAAF-REINETTE TURN RIGHT TO CRADOCK VIA TARKASTAD VIA QEEUNSTOWN, COFIMVABA TO ENGCOBO AND RETURN WITH THE SAME ROUTE. V28 MOSSEL BAY - MITCHELL'S PLAIN

FROM MOSSEL BAY LONG DISTANCE TAXI RANK JOIN N2 VIA SWELLENDAM VIA HEIDELBERG VIA CALEDON VIA GRABOUW VIA SOMERSET WEST TO MITCHELL'S PLAIN LONG DISTANCE TAXI RANK AND RETURN ALONG THE SAME ROUTE. U11 MOSSEL BAY - KNYSNA

FROM MOSSEL BAY LONG DISTANCE TAXI RANK VIA GROOT BRAKRIVIER VIA GEORGE VIA WILDERNESS VIA SEDGEFIELD TO KNYSNA TAXI RANK AND RETURN ALONG THE SAME ROUTE.

U10 MOSSEL BAY - UMTATA

-----

FROM MOSSEL BAY LONG DISTANCE TAXI RANK VIA GEORGE VIA KNYSNA VIA PLETTENBERG BAY VIA HUMANSDORP VIA JEFFREY'S BAY VIA PORT ELIZABETH VIA GRAHAMS TOWN VIA PEDDIE VIA KING WILLIAMSTOWN VIA KOMGA VIA BUTTERWORTH TO UMTATA TAXI RANK AND RETURN ALONG THE SAME ROUTE. T62 MOSSEL BAY - KHAYELITSHA SITE C LONG DISTANCE

FROM MOSSEL BAY TAXI RANK VIA N2 VIA RIVERSDALE VIA SWELLENDAM VIA HEIDELBERG VIA RIVIERSONDEREND VIA CALEDON VIA GRABOUW VIA SOMERSET WEST TO KHAYELITSHA LONG DISTANCE TAXI RANK (KUWAIT) AND RETURN. W86 MOSSEL BAY - KHAYELITSHA

FROM MOSSEL BAY VIA RIVERSDALE VIA HEIDELBERG, VIA SWELLENDAM TURN RIGHT TO ROBERTSON, VIA WORCESTER TURN LEFT TO N1 PAARL, VIA KRAAIFONTEIN, TURN LEFT TO R300 AND TURN LEFT TO N2, TO KHAYELITSHA AND RETURN. U52 MOSSEL BAY - LUSIKISIKI

FROM MOSSEL BAY LONG DISTANCE TAXI RANK VIA BLANCO, VIA UNIONDALE VIA ABERDEEN VIA GRAAF - REINET VIA CRADOCK VIA QUEENSTOWN VIA COMFIMVABA VIA ENGCOBO VIA UMTATA TO LUSIKISIKI TAXI RANK AND RETURN ALONG THE SAME ROUTE. 075 MOSSEL BAY - LUSIKISIKI

FROM MOSSEL BAY TAXI RANK VIA N2 VIA GEORGE VIA KNYSNA VIA PLETTENBERG BAY VIA HUMANSDORP VIA PORT ELIZABETH VIA KING WILLIAMS TOWN VIA UMTATA TO LUSIKISIKI LONG DISTANCE RANK AND RETURN ALONG THE SAME ROUTE. U40 MOSSEL BAY - NOUPOORT

FROM KWA NONQABA TAXI RANK IN MOSSEL BAY VIA N2 VIA GEORGE VIA UNIONDALE VIA WILLOWMORE VIA GRAAF - REINET VIA MIDDLEBURG CAPE TO NOUPOORT AND RETURN ALONG THE SAME ROUTE.

#### MOSSEL BAY - KIMBERLEY

FROM MOSSEL BAY, VIA N2, VIA GEORGE, VIA UNIONDALE, VIA WILLOWMORE, VIA GRAFF -REINETTE, VIA MIDDLEBURG TO NOUPOORT RETURN ALONG THE SAME ROUTE.

OP.8385097. (2) JADEZWENI NKOSINATHI N ID NO 7706165659082. (3) DISTRICT: WYNBERG. POSTAL ADDRESS: NO.4703 REGGIE HADEBE STREET, SAMORA MACHEL, MITCHELL'S PLAIN, 7785 C/O CATA EYONA CORNER NY1 AND NY 135, GUGULETHU, 7785. (4) ADDITIONAL AUTHORITY, PERMIT NO. 1619380/7 FROM JADEZWENI NKOSINATHI N (15 X PASSENGERS, DISTRICT: WYNBERG). (5) 1 X 15 PASSENGERS. (6) THE CONVEYANCE OF TAXI PASSENGERS. (7) AUTHORITY: Permit No. 1619380/7

ADDITIONAL AUTHORITY

P65 GUGULETU - ATHLONE

FROM GUGULETU EYONA TAXI RANK, RIGHT INTO NY1, LEFT INTO NY108, WHICH BECOMES KLIPFONTEIN ROAD, TURN RIGHT INTO DOBSON STREET, INTO ATHLONE AND RETURN THE SAME ROUTE. K36 GUGULETU - KILLARNEY

FROM EYONA TAXI RANK, RIGHT INTO NY1, LEFT INTO KLIPFONTEIN ROAD, RIGHT INTO DUINEFONTEIN ROAD, LEFT INTO N2, RIGHT INTO VANGUARD DRIVE, RIGHT INTO VIKING WAY, LEFT INTO SHOWGROUND AVENUE AND DROP-OFF, BACK TO SHOWGROUND AVENUE, RIGHT INTO VIKING WAY, RIGHT INTO VANGUARD DRIVE, JOIN AND CONTINUE WITH N7, LEFT BOSMANSDAMWEG, LEFT INTO CENTURY AVENUE AND DROP-OFF AT RATANGA JUNCTION, RETURN BACK TO CENTURY AVENUE JOIN AND PROCEED WITH MONTAGUE DRIVE, RIGHT AT KOEBERG ROAD, LEFT INTO BLAAUWBERG, PROCEED ALONG MARINE DRIVE TO MELKBOSSTRAND, PROCEED OVER THE R27, WEST COAST ROAD TO N7, RIGHT INTO N7, ALONG N7 TO POTSDAM ROAD, RIGHT INTO POTSDAM ROAD, ALONG POTSDAM

ROAD TO TAXI RANK AT KILLARNEY AND RETURN FROM KILLARNEY RIGHT KOEBERG ROAD, LEFT PLATTEKLOOF ROAD, RIGHT N7 CONTINUE AND JOIN VANGUARD DRIVE, LEFT N2, LEFT DUINEFONTEIN, RIGHT NY1, LEFT NY108, RIGHT NY6, LEFT NY5, RIGHT NY78, RIGHT INTO NY3A, RIGHT INTO NY1, RIGHT INTO EYONA RANK. C16 GUGULETU - CAPE TOWN

FROM EYONA TAXI RANK AT GUGULETU, RIGHT INTO NY1, LEFT INTO KLIPFONTEIN ROAD, RIGHT INTO DUINEFONTEIN ROAD, LEFT INTO N2 WHICH BECOMES SETTLERS WAY, ALONG EASTERN BOULEVARD, LEFT INTO OSWALD PIROW ROAD, RIGHT TO TOP DECK CAPE TOWN RAILWAY STATION AND RETURN ALONG THE SAME ROUTE.

OP.8385098. (2) LIFIJO MHLANA M ID NO 5203045583080. (3) DISTRICT: WYNBERG. POSTAL ADDRESS: J1740, BUSH ROAD, NYANGA, 7750 C/O CATA EYONA CORNER NY1 AND NY 135, GUGULETHU, 7785. (4) ADDITIONAL AUTHORITY, PERMIT NO. 1780761/2 FROM LIFIJO MHLANA M (15 X PASSENGERS, DISTRICT: WYNBERG). (5) 1 X 15 PASSENGERS. (6) THE CONVEYANCE OF TAXI PASSENGERS. (7) AUTHORITY: Permit No. 1780761/2

ADDITIONAL AUTHORITY

\_\_\_\_\_

### U74 GUGULETHU - UMTATA

FROM GUGULETHU EYONA PUBLIC INTERCHANGE, RIGHT INTO STEVE BIKO STREET, LEFT INTO KLIPFONTEIN ROAD, RIGHT INTO DUINEFONTEIN ROAD, RIGHT INTO N2 ALONG N2 TO TAXI RANK UMTATA AND RETURN ALONG THE SAME ROUTE. U75 GUGULETHU - QUEENSTOWN

FROM GUGULETHU EYONA PUBLIC INTERCHANGE, RIGHT INTO STEVE BIKO STREET, LEFT INTO KLIPFONTEIN ROAD, RIGHT INTO DUINEFONTEIN ROAD, RIGHT INTO N2 ALONG N2, LEFT ONTO R300 PROCEED STRAIGHT ALONG THE R300, RIGHT INTO N1, ALONG N1 TO BEAUFORT WEST, RIGHT INTO R61 ALONG R61 TO ABERDEEN, LEFT ONTO R57 TO GRAAFF - REINET RIGHT TO QUEENSTOWN, RIGHT ONTO R61 TO QUEENSTOWN RIGHT INTO ROBINSON STREET, RIGHT INTO CALDEWOOD STREET TO TAXI RANK IN CALDERWOOD STREET, QUEENSTOWN AND RETURN ALONG THE SAME ROUTE.

#### U76 GUGULETHU - TSOLO

FROM GUGULETHU EYONA PUBLIC INTERCHANGE, RIGHT INTO STEVE BIKO STREET, LEFT INTO KLIPFONTEIN ROAD, RIGHT INTO DUINEFONTEIN ROAD, RIGHT INTO N2 ALONG N2 LEFT ONTO R300 PROCEED STRAIGHT ALONG THE R300 RIGHT INTO N1 ALONG N1 TO BEAUFORT WEST RIGHT INTO R61, LEFT ONTO N9 TO GRAAFF - REINET ALONG N9 TO MIDDELBURG RIGHT AT R56 TO STEYNSBURG ALONG R56 TO INDWE VIA MACLEAR ALONG R56 TO TSOLO AND RETURN ALONG THE SAME ROUTE. U77 GUGULETHU - TSOLO

FROM GUGULETHU EYONA PUBLIC INTERCHANGE, RIGHT INTO STEVE BIKO STREET, LEFT INTO KLIPFONTEIN ROAD, RIGHT INTO DUINEFONTEIN ROAD, RIGHT INTO N2 ALONG N2 LEFT ONTO R300 PROCEED STRAIGHT ALONG THE R300 RIGHT INTO N1 ALONG N1 TO BEAUFORT WEST RIGHT INTO R61, LEFT ONTO N9 TO GRAAFF - REINET ALONG N9 TO MIDDELBURG LEFT INTO R56 TO STEYNBURG INTO MOLTENO, INTO DODRECHT INTO INDWE INTO UGIE INTO MACLEAR TO TSOLO AND RETURN ALONG THE SAME ROUTE. **U78 GUGULETHU - MOUNT FLETCHER** 

FROM GUGULETHU EYONA PUBLIC INTERCHANGE, RIGHT INTO STEVE BIKO STREET, LEFT INTO KLIPFONTEIN ROAD, RIGHT INTO DUINEFONTEIN ROAD, RIGHT INTO N2 ALONG N2 LEFT ONTO R300 PROCEED STRAIGHT ALONG THE R300 RIGHT INTO N1 ALONG N1 TO BEAUFORT WEST RIGHT INTO R61, LEFT ONTO N9 TO GRAAFF - REINET, RIGHT INTO N10 TO CRADOCK, LEFT INTO R61 TO TARKASTAD, RIGHT INTO N6 TO QUEENSTOWN, RIGHT INTO ROBINSON STREET, RIGHT INTO CALDERWOOD STREET, INTO LADY FRERE INTO CALA RIGHT INTO R56 TO ELLIOT INTO MACLEAR, LEFT TO MOUNT FLETCHER AND RETURN ALONG THE SAME ROUTE. **U79 GUGULETHU - KING WILLIAMS TOWN** 

FROM GUGULETHU EYONA PUBLIC INTERCHANGE, RIGHT INTO STEVE BIKO STREET, LEFT INTO KLIPFONTEIN ROAD, RIGHT INTO DUINEFONTEIN ROAD, RIGHT INTO N2 ALONG N2 TO KING WILLIAMS TOWN AND RETURN ALONG THE SAME ROUTE. U80 GUGULETHU - LUSIKISIKI

FROM GUGULETHU EYONA PUBLIC INTERCHANGE, RIGHT INTO STEVE BIKO STREET, LEFT INTO KLIPFONTEIN ROAD, RIGHT INTO DUINEFONTEIN ROAD, RIGHT INTO N2 ALONG N2 LEFT ONTO R300 PROCEED STRAIGHT ALONG THE R300 RIGHT INTO N1 ALONG N1 TO BEAUFORT WEST, RIGHT INTO R61, LEFT ONTO N9 TO GRAAF-REINET, RIGHT INTO N10 TO CRADOCK, LEFT INTO R61 TO TARKASTAD, RIGHT INTO N6 TO QUEENSTWON INTO CATHCART RIGHT INTO COFIMVABA INTO ENGCOBO INTO UMTATA LEFT INTO N2 TO QUMBU INTO MOUNT AYLIFF, MOUNT FLETCHER INTO FLAGSTAFF TO LUSIKISIKI AND RETURN ALONG THE SAME ROUTE. U81 GUGULETHU - PORT ST JOHNS

FROM GUGULETHU EYONA PUBLIC INTERCHANGE, RIGHT INTO STEVE BIKO STREET, LEFT INTO KLIPFONTEIN ROAD, RIGHT INTO DUINEFONTEIN ROAD, RIGHT INTO N2 ALONG N2 LEFT ONTO R300 PROCEED STRAIGHT ALONG THE R300 RIGHT INTO N1 ALONG N1 TO BEAUFORT WEST RIGHT INTO R61, LEFT ONTO N9 TO GRAAFF - REINET RIGHT INTO N10 TO CRADOCK FROM N10 RIGHT INTO R61 TO TARKASTAD RIGHT INTO N6 TO QUEENSTOWN INTO CATHCART RIGHT INTO COFIMVABA INTO ENGCOBO INTO UMTATA RIGHT INTO BANDINGVILLE INTO LIBODE VIA NTLAZA TO PORT ST.JOHN AND RETURN ALONG THE SAME ROUTE. **U82 GUGULETHU - COFFI BAY** 

FROM GUGULETHU EYONA PUBLIC INTERCHANGE, RIGHT INTO STEVE BIKO STREET, LEFT INTO KLIPFONTEIN ROAD, RIGHT INTO DUINEFONTEIN ROAD, RIGHT INTO N2 ALONG N2 LEFT ONTO R300 PROCEED STRAIGHT ALONG THE R300 RIGHT INTO N1 ALONG N1 TO BEAUFORT WEST RIGHT INTO R61, LEFT ONTO N9 TO GRAAFF - REINET, RIGHT INTO N10 TO CRADOCK FROM N10 RIGHT INTO R61 TO TARKASTAD, RIGHT INTO N6 TO QUEENSTOWN INTO CATHCART RIGHT INTO COFIMVABA INTO ENGCOBO INTO UMTATA RIGHT INTO N2 LEFT INTO VIEDGERSVILLE ROAD TO COFFI BAY AND RETURN ALONG THE SAME ROUTE.

**U83 GUGULETHU - LADY FRERE** 

FROM GUGULETHU EYONA PUBLIC INTERCHANGE, RIGHT INTO STEVE BIKO STREET, LEFT INTO KLIPFONTEIN ROAD, RIGHT INTO DUINEFONTEIN ROAD, RIGHT INTO N2 ALONG N2 LEFT ONTO R300 PROCEED STRAIGHT ALONG THE R300 RIGHT INTO N1 ALONG N1 TO BEAUFORT WEST RIGHT INTO R61 TO ABERDEEN, LEFT ONTO R57 TO GRAAF REINET RIGHT ONTO R61 TO QUEENSTOWN INTO CALDERWOOD STREET TO TAXI RANK IN CALDERWOOD STREET, QUEENSTOWN RIGHT INTO CATHCART STREET ALONG R61 TO TAXI RANK IN LADY FRERE AND RETURN ALONG THE SAME ROUTE. U84 GUGULETHU - BHIZANA

FROM GUGULETHU EYONA PUBLIC INTERCHANGE, RIGHT INTO STEVE BIKO STREET, LEFT INTO KLIPFONTEIN ROAD, RIGHT INTO DUINEFONTEIN ROAD, RIGHT INTO N2 ALONG N2 LEFT ONTO R300 PROCEED STRAIGHT ALONG THE R300 RIGHT INTO N1 ALONG N1 TO BEAUFORT WEST RIGHT INTO R61, LEFT ONTO N9 TO GRAAFF - REINET RIGHT INTO N10 TO CRADOCK FROM N10 RIGHT INTO R61 TO TARKASTAD RIGHT INTO N6 TO QUEENSTOWN INTO CATHCART RIGHT INTO COFIMVABA INTO ENGCOBO INTO UMTATA LEFT INTO N2 TO MOUNT AYLIFF RIGHT INTO R61 TO BHIZANA AND RETURN ALONG THE SAME ROUTE.

U85 GUGULETHU - ELLIOTDALE (XHORHA)

FROM GUGULETHU EYONA PUBLIC INTERCHANGE, RIGHT INTO STEVE BIKO STREET, LEFT INTO KLIPFONTEIN ROAD, RIGHT INTO DUINEFONTEIN ROAD, RIGHT INTO N2 ALONG N2 LEFT ONTO R300 PROCEED STRAIGHT ALONG THE R300 RIGHT INTO N1 ALONG N1 TO BEAUFORT WEST RIGHT INTO R61, LEFT ONTO N9 TO GRAAFF - REINET RIGHT INTO N10 TO CRADOCK FROM N10 RIGHT INTO R61 TO TARKASTAD RIGHT INTO N6 TO QUEENSTOWN INTO CATHCART RIGHT INTO R61 TO COFIMVABA RIGHT TO TSOMO INTO NGQAMAKHWE TO NDABAKAZI LEFT INTO N2 TO BUTTERWORTH INTO IDUTYWA ALONG N2 RIGHT INTO VIEDGERSVILLE INTO MQANDULI TO ELLIOTDALE AND RETURN ALONG THE SAME ROUTE.

**U86 GUGULETHU - MDANTSANE** 

FROM GUGULETHU EYONA PUBLIC INTERCHANGE, RIGHT INTO STEVE BIKO STREET, LEFT INTO KLIPFONTEIN ROAD, RIGHT INTO DUINEFONTEIN ROAD, RIGHT INTO N2 ALONG N2 LTO MDANTSANE AND RETURN ALONG THE SAME ROUTE. U87 GUGULETHU - MDANTSANE

FROM GUGULETHU EYONA PUBLIC INTERCHANGE, RIGHT INTO STEVE BIKO STREET, LEFT INTO KLIPFONTEIN ROAD, RIGHT INTO DUINEFONTEIN ROAD, RIGHT INTO N2 ALONG N2 LEFT ONTO R300 PROCEED STRAIGHT ALONG THE R300 RIGHT INTO N1 ALONG N1 TO BEAUFORT WEST RIGHT INTO R61, RIGHT INTO R61 TO ABERDEEN RIGHT ONTO R63 TO KEISKAMMAHOEK PROCEED ALONG R352 TO TANDALA LEFT INTO N2 TO KING WILLIAMS TOWN, MDANTSANE AND RETURN ALONG THE SAME ROUTE. U88 GUGULETHU - MATATIELE

FROM GUGULETHU EYONA PUBLIC INTERCHANGE, RIGHT INTO STEVE BIKO STREET, LEFT INTO KLIPFONTEIN ROAD, RIGHT INTO DUINEFONTEIN ROAD, RIGHT INTO N2 ALONG N2 LEFT ONTO R300 PROCEED STRAIGHT ALONG THE R300 RIGHT INTO N1 ALONG N1 TO BEAUFORT WEST RIGHT INTO R61, LEFT ONTO N9 TO GRAAFF - REINET ALONG N9 TO MIDDELBURG LEFT INTO R56 TO STEYNBURG INTO MOLTENO INTO DODRECHT INTO INDWE INTO UGIE INTO MACLEAR LEFT INTO R410 TO MOUNT FLETCHER TO MATATIELE AND RETURN ALONG THE SAME ROUTE. U89 GUGULETHU - TELLE BRIDGE

FROM GUGULETHU EYONA PUBLIC INTERCHANGE, RIGHT INTO STEVE BIKO STREET, LEFT INTO KLIPFONTEIN ROAD, RIGHT INTO DUINEFONTEIN ROAD, RIGHT INTO N2 ALONG N2 LEFT ONTO R300 PROCEED STRAIGHT ALONG THE R300 RIGHT INTO N1 ALONG N1 TO BEAUFORT WEST, THREE SISTERS, RICHMOND, COLESBERG, VENTERSTAD, BURGERSDORP, ALIWAL NORTH, LADY GREY RIGHT ONTO R393 TO STERKSPRUIT, PALMIET TO TELLE BRIDGE AND RETURN ALONG THE SAME ROUTE. U90 GUGULETHU - JOHANNESBURG

FROM GUGULETHU EYONA PUBLIC INTERCHANGE, RIGHT INTO STEVE BIKO STREET, LEFT

# U91 GUGULETHU - DURBAN

FROM GUGULETHU EYONA PUBLIC INTERCHANGE, RIGHT INTO STEVE BIKO STREET, LEFT INTO KLIPFONTEIN ROAD, RIGHT INTO DUINEFONTEIN ROAD, RIGHT INTO N2 ALONG N2 LEFT ONTO R300 PROCEED STRAIGHT ALONG THE R300 RIGHT INTO N1 ALONG N1 TO BEAUFORT WEST INTO COLESBURG TO BLOEMFONTEIN INTO KOPIES INTO PARYS INTO VILLIERS INTO SPRINGS INTO N3 INTO HARRISMITH ALONG N3 TO PIETERMARITZBURG INTO N3 VIA ETHEKWINI TO DURBAN AND RETURN ALONG THE SAME ROUTE. U92 GUGULETHU - DURBAN

-----

FROM GUGULETHU EYONA PUBLIC INTERCHANGE, RIGHT INTO STEVE BIKO STREET, LEFT INTO KLIPFONTEIN ROAD, RIGHT INTO DUINEFONTEIN ROAD, RIGHT INTO N2 ALONG N2 LEFT ONTO R300 PROCEED STRAIGHT ALONG THE R300 RIGHT INTO N1 ALONG N1 TO BEAUFORT WEST RIGHT INTO R61 ALONG R61 TO UMTATA LEFT INTO N2 TO KOKSTAD INTO PORT SHEPSTONE ALONG N2 VIA XOPO INTO PIETERMARITZBURG TO DURBAN AND RETURN ALONG THE SAME ROUTE.

OP.8385102. (2) STEVENS HEINRICH EMMANUEL HE HE ID NO 6412195082087. (3) DISTRICT: VREDENDAL. POSTAL ADDRESS: 16 LANG STRAAT, VREDENDAL, 8160. (4) ADDITIONAL AUTHORITY, PERMIT NO. 1880079/0 FROM STEVENS HEINRICH EMMANUEL HE HE (13 X PASSENGERS, DISTRICT: VREDENDAL). (5) 1 X 13 PASSENGERS. (6) THE CONVEYANCE OF OTHER. (7) AUTHORITY:

Permit No. 1880079/0 ADDITIONAL AUTHORITY

#### Y81 VREDENDAL - VREDENDAL

VANAF TAXI STAANPLEK WATERKANSTRAAT VREDENDAL, DRAAI REGS NA RIVIERSTRAAT, DRAAI LINKS NA VOORTREKKERSTRAAT, DRAAI REGS IN R27, OP EN AFLAAIPUNT VOOR SUPA QUICK, DRAAI LINKS IN BULTWEG TOT BY TAXI STAANPLEK IN BULTWEG, DRAAI LINKS IN HOOGSTRAAT, DRAAI LINKS TOT BY TAXI STAANPLEK, DRAAI REGS IN CRECHESTRAAT, DRAAI LINKS IN HOOGSTRAAT, DRAAI LINKS IN ULTRASTRAAT TOT BY OP EN AFLAAIPUNT, DRAAI IN HOOGSTRAAT, DRAAI LINKS IN GEGUNDSTRAAT TOT BY

TAXI STAANPLEK, DRAAI LINKS NA MANGAUNG TAXI STAANPLEK IN OLIVER TAMBO STRAAT, DRAAI REGS IN BUITEKANSTRAAT TOT BY OP EN AFLAAI STAANPLEK H/V DAVID WEBSTER, DRAAI LINKS IN AAS LE FLEUR TOT BY "

DROP AND GO" STAANPLEK VOOR 8 TILL 8, DRAAI LINKS NA CRECHESTRAAT TOT BY OP EN AFLAAI STAANPLEK VOOR ADDIS SHOP, NA HOOGSTRAAT, REGOOR STOP, DRAAI LINKS NA TAXI STAANPLEK, DRAAI REGS IN HOOGSTRAAT TOT IN BULTWEG, DRAAI BY STOP LINKS IN VAN RHYNSTRAAT, DRAAI REGS TOT BY OP EN AFLAAI STAANPLEK BY PARKIE IN PANORAMASINGEL, DRAAI REGS IN VALLEISTRAAT TO BY OP EN AFLAAI STAANPLEK OP H/V PANORAMASINGEL, DRAAI LINKS IN VAN RHYNSTRAAT, DRAAI LINKS IN BULTWEG TOT BY TAXI STAANPLEK, DRAAI REGS IN R27 TOT BY OP EN AFLAAIPUNT BY AFDAK BY VALLEI MOTORS, DRAAI LINKS IN VOORTREKKERWEG, DRAAI LINKS IN LOOPSTRAAT TOT BY OP EN AFLAAIPUNT BY WATERKANSTRAAT TAXI STAANPLEK, DRAAI LINKS SENTRAALSTRAAT, DRAAI REGS IN BY NICOR TAXI STAANPLEK VOOR NICOR SENTRUM, DRAAI LINKS IN KERKSTRAAT TOT BY TAXI STAANPLEK BY VREDENDAL MALL EN WEER TERUG OP DIESELFDE ROETE TOT BY WATERNAKSTRAAT TAXI STAANPLEK.

OP.8385104. (2) VAN SCHALKWYK AMORETTE MAY AM ID NO 6012090121087. (3) DISTRICT: KUILSRIVIER. POSTAL ADDRESS: 31 OMEGA STREET, BRACKENFELL, 7560. (4) NEW APPLICATION. (5) 1 X 8 PASSENGERS. (6) THE CONVEYANCE OF OTHER. (7) AUTHORITY: CHARTER SERVICE

FROM PICK UP POINTS WITHIN A RADIUS OF 30 KILOMETRES FROM PLACE OF BUSINESS WHICH IS SITUATED AT 31 OMEGA STREET, BRACKENFELL TO POINTS WITHIN THE REPUBLIC OF SOUTH AFRICA AND RETURN ALONG THE SAME ROUTE.

OP.8385118. (2) DE VILLIERS LLOYD SHAUN LS ID NO 8101205131087. (3) DISTRICT: CAPE TOWN. POSTAL ADDRESS: 59 SHAW CRESCENT, TAFELSIG, MITCHELL'S PLAIN, 7784 C/O CLIVE ADAMS 59 LE ROUX AVENUE, GRASSY PARK, 7941. (4) NEW APPLICATION. (5) 1 X 6 PASSENGERS. (6) THE CONVEYANCE OF OTHER. (7) AUTHORITY: METER TAXI SERVICE FROM RANK AT VICTORIA WHARF AT WATERFRONT TO POINTS WITHIN A RADIUS OF 35 KILOMETERS AND RETURN. START (FLAG FALL) - R2.00 RATE PER KILOMETRE - R10.00 WAITING RATE PER HOUR - R48.00 (ONLY TO BE CHARGED WHERE THE PASSENGER REQUESTS THE DRIVER/OPERATOR TO WAIT) LUGGAGE - NO CHARGE FOR THE FIRST 25 KILOGRAMS. THEREAFTER R1.00 EVERY ADDITIONAL 25 KILOGRAMS OR PART THEREOF. OP.8385119. (2) ADAMS CLIVE MARK CM ID NO 7003085299086. (3) DISTRICT: CAPE TOWN. POSTAL ADDRESS: 1 WENTZEL ROAD, STEENBERG, 7945 C/O CLIVE ADAMS 59 LE ROUX AVENUE, GRASSY PARK, 7941. (4) NEW APPLICATION. (5) 1 X 4 PASSENGERS. (6) THE CONVEYANCE OF OTHER. (7) AUTHORITY: METER TAXI SERVICE FROM RANK AT VICTORIA WHARF AT WATERFRONT TO POINTS WITHIN A 35 KILOMETRES AND RETURN. THE FOLLOWING PRESCRIBED TARIFFS AS APPROVED BY THE WESTERN CAPE PROVINCIAL ENTITY MUST BE STRICTLY ADHERED TO BY THE HOLDER OF THIS OPERATING LICENCE: START (FLAG FALL) -R2.00 RATE PER KILOMETRE -R10.00 WAITING RATE PER HOUR -R48.00 (ONLY TO BE CHARGED WHERE THE PASSENGER REQUESTS THE DRIVER/OPERATOR TO WAIT) LUGGAGE -NO CHARGE FOR THE FIRST 25 KILOGRAMS. THEREAFTER R1.00 FOR EVERY ADDITIONAL 25 KILOGRAMS OR PART THEREOF. OP.8385120. (2) AFFORD-A-TAXI CAB ID NO 200706988623. (3) DISTRICT: CAPE TOWN. POSTAL ADDRESS: 59 LE ROUX AVENUE, GRASSY PARK, 7945 C/O CLIVE ADAMS 59 LE ROUX AVENUE, GRASSY PARK, 7941. (4) NEW APPLICATION. (5) 1 X 6 PASSENGERS. (6) THE CONVEYANCE OF OTHER. (7) AUTHORITY: METERED SEDAN TAXI FROM PICK UP POINTS WITHIN RADIUS OF 5 KILOMETERS FROM PLACE OF BUSINESS SITUATED AT 17 MARAIS ROAD, SEA POINT TO POINTS WITHIN A 35 KILOMETER RADIUS AND RETURN. TARIFF: START (FLAG FALL) .....R2,00 FOR EACH KILOMETRE.....R10, 00 WAITING TIME: FOR EVERY HOUR WAITING TIME .....R48,00 (ONLY TO BE CHARGED WHEN THE HIRER REQUEST THE TAXI TO WAIT) LUGGAGE: FOR THE FIRST 25 KILOGRAMS ......NO CHARGE OP.8385121. (2) CAMPBELL BRADLEY DONALD BD ID NO 6811215254081. (3) DISTRICT: CAPE TOWN. POSTAL ADDRESS: 14 LAKERS COURT, LAKE ROAD, GRASSY PARK, 7941 C/O CLIVE ADAMS 59 LE ROUX AVENUE, GRASSY PARK, 7941. (4) NEW APPLICATION. (5) 1 X 4 PASSENGERS. (6) THE CONVEYANCE OF OTHER. (7) AUTHORITY: METERED TAXI SERVICE THE PROVISION OF BASE METERED TAXI SERVICES BY MEANS OF HAILING WHILE ROAMING, BY TELEPHONE (CALL CENTRE) OR OTHERWISE: FROM POINTS WITHIN ARADIUS OF 5KM FROM GRAND CENTRAL, CAPE TOWN TO POINTS WITHIN A RADIUS OF 35 KM FROM GRAND CENTRAL, CAPE TOWN AND RETURN. TARIFF INFORMATION FLAG FALL R2.00 RATE PER KILOMETRE : R10.00

WAITING TIME PER HOUR : R48.00 WAITING TIME: FOR EVERY HOUR WAITING TIME.......R48,00 (ONLY TO BE CHARGED WHEN THE HIRER REQUESTED THE TAXI TO WAIT) LUGGAGE: FOR THE FIRST 25 KILOGRAM NO CHARGE FOR EVERY EXTRA 25 KILOGRAM OR PART THEREOF :R0,30C TIME-BASED TARIFFS OR ANY TYPE / FORM OF SURCHARGING ARE STRICTLY PROHIBITED.

OP.8385123. (2) MONWABISI CEZULA M ID NO 7312265797086. (3) DISTRICT: CAPE TOWN. POSTAL ADDRESS: ERF 29470, 33 TULIP STREET, DU NOON, MILNERTON, 7441 C/O MR P MLOTYWA P O BOX 12, MAIN ROAD, MFULENI, 7100. (4) NEW APPLICATION. (5) 1 X 16 PASSENGERS. (6) THE CONVEYANCE OF OTHER. (7) AUTHORITY: CHARTER SERVICE

\_\_\_\_\_

FROM PICK UP POINTS WITHIN A RADIUS OF 35 KILOMETRES FROM PLACE OF BUSINESS WHICH IS SITUATED AT 33 TULIP STREET DU NOON TO POINTS WITHIN THE REPUBLIC OF SOUTH AFRICA AND RETURN ALONG THE SAME ROUTE.

OP.8385124. (2) NCAMISO CHRISTOPHER THEMBALANI CT ID NO 8702115858089. (3) DISTRICT: CAPE TOWN. POSTAL ADDRESS: 21 HEMDRIVE STREET, JOE SLOVO, CAPE TOWN, 7764 C/O MR P MLOTYWA P O BOX 12, MAIN ROAD, MFULENI, 7100. (4) NEW APPLICATION. (5) 1 X 16 PASSENGERS. (6) THE CONVEYANCE OF OTHER. (7) AUTHORITY: CHARTER SERVICE

FROM PICK UP POINTS WITHIN A RADIUS OF 30 KILOMETRES FROM PLACE OF BUSINESS WHICH IS SITUATED AT 21 HEM STREET JE SLOVO PARK MILNERTON TO POINTS WITHIN THE REPUBLIC OF SOUTH AFRICA AND RETURN ALONG THE SAME ROUTE.

OP.8385125. (2) NTONTELA ODWA O ID NO 8102026401089. (3) DISTRICT: WYNBERG. POSTAL ADDRESS: R 437 SITE B, KHAYELITSHA, KHAYELITSHA, 7784 C/O MR P MLOTYWA P O BOX 12, MAIN ROAD, MFULENI, 7100. (4) NEW APPLICATION. (5) 1 X 16 PASSENGERS. (6) THE CONVEYANCE OF OTHER. (7) AUTHORITY: CHARTER SERVICE

FROM PICK UP POINTS WITHIN A RADIUS OF 35 KILOMETRES FROM PLACE OF BUSINESS WHICH IS SITUATED AT R434 SITE B KHAYELITSHA TO POINTS WITHIN THE REPUBLIC OF SOUTH AFRICA AND RETURN ALONG THE SAME ROUTE.

OP.8385126. (2) NTONTELA ODWA O ID NO 8102026401089. (3) DISTRICT: WYNBERG. POSTAL ADDRESS: R 437 SITE B, KHAYELITSHA, KHAYELITSHA, 7784 C/O MR P MLOTYWA P O BOX 12, MAIN ROAD, MFULENI, 7100. (4) NEW APPLICATION. (5) 1 X 16 PASSENGERS. (6) THE CONVEYANCE OF OTHER. (7) AUTHORITY: CHARTER SERVICE

FROM PICK UP POINTS WITHIN A RADIUS OF 35 KILOMETRES FROM PLACE OF BUSINESS WHICH IS SITUATED AT R437 SITE B KHAYELITSHA TO POINTS WITHIN THE REPUBLIC OF SOUTH AFRICA AND RETURN ALONG THE SAME ROUTE.

OP.8385129. (2) MZIWENKOSI M ID NO 8610185808084. (3) DISTRICT: MOSSELBAAI. POSTAL ADDRESS: 6805 MUTILE STREET, ASLA PARK, MOSSEL-BAY, 6506. (4) NEW APPLICATION. (5) 1 X 16 PASSENGERS. (6) THE CONVEYANCE OF TAXI PASSENGERS. (7) AUTHORITY: MINIBUS SERVICE

X43 MOSSEL BAY TO THEMBALETHU

FROM MOSSEL BAY LONG DISTANCE TAXI RANK, RIGHT IN POWRIE STREET, RIGHT IN MONTAQUE STREET, RIGHT IN CHURCH STREET, LEFT IN GEORGE ROAD, RIGHT IN LOUIS FOURIE ROAD, LEFT IN LINK ROAD, RIGHT ONTO THE N2 TO THEMBALETHU TAXI RANK AND RETURN ON THE SAME ROUTE. W84 MOSSEL BAY - PORT ELIZABETH (NORWICH RANK)

FROM MOSSEL BAY TAXI RANK JOIN N2 VIA GEORGE SMALL TOWNS AND VILLAGE /

FARMS VIA WILDERNESS VIA SEDGEFIELD VIA KNYSNA VIA PLETTENBERG BAY VIA TSITSIKAMA VIA HUMANSDORP TO PORT ELIZABETH (NORWICH RANK) AND RETURN. N1 MOSSEL BAY - STERKSPRUIT

FROM MOSSEL BAY TAXI RANK MAYIXHALE STREET, KWANONQABA RANK, LEFT IN LOUIS FOURIE ROAD, LEFT INTO LINK ROAD ONTO N2 OFF-RAMP, GEORGE AIRPORT (MR347), JOIN TR101 TO BLANCO AND PROCEED WITH N9, UNIONDALE, WILLOWMORE, ABERDEEN, GRAAFF-REINETTE, MIDDELBURG, TURN LEFT JOIN R61, TO STEYNBURG, PROCEED STRAIGHT AND TURN LEFT, BURGERSDORP, ALIWAL NORTH, TURN LEFT, LADY GREY, TURN LEFT TO STERKSPRUIT AND RETURN, SUBJECT TO THE CONDITION THAT NO PASSENGERS ARE TO BE PICKED UP AFTER LEAVING MOSSEL BAY AND ON THE RETURN JOURNEY THAT NO PASSENGERS ARE TO BE SET DOWN BEFORE REACHING MOSSEL BAY. X54 MOSSEL BAY - NJOLI

FROM MOSSEL BAY TAXI RANK INTO MARSH STREET TURN RIGHT INLOUIS FOURIE ROAD TURN LEFT IN LINK ROAD TURN RIGHT ONTO THE N2 VIA GEORGE, VIA WILDERNESS, VIA SEDGEFIELD, KNYSNA, VIA PLETTENBERG BAY VIA TSITSIKAMMA, VIA HUMANSDORP VIA JEFFREYS BAY, TO NJOLI TAXI RANK AND RETURN BACK ALONG THE SAME ROUTE.

X55 MOSSEL BAY - BEAUFORT WEST

FROM MOSSEL BAY TAXI RANK TURN RIGHT IN LOUIS FOURIE ROAD, JOIN THE R328 VIA BRANDWACHT VIA RUITER BOS VIA OUDTSHOORN, VIA DYSSEL DORP VIA DE RUST TO BEAUFORT WEST AND RETURN BACK ALONG THE SAME ROUTE. U4 MOSSEL BAY - LADY FRERE

FROM MOSSEL BAY LONG DISTANCE TAXI RANK VIA N2, VIA GEORGE VIA UNIONDALE VIA WILLOWMORE VIA ABERDEEN VIA GRAAF REINETTE VIA CRADOCK VIA TARKASTAD VIA QUEENSTOWN TO LADY FRERE TAXI RANK AND RETURN ALONG THE SAME ROUTE. J9 MOSSELBAAI - OUDTSHOORN

FROM MOSSEL BAY TAXI RANK TURN RIGHT INTO MARSH STREET TURN RIGHT LOUIS FOURIE ROAD CROSS ROBINSEN PASS TURN RIGHT INTO VOORTREKKER STREET LEFT INTO ADDERLEY STREET LEFT INTO BOND STREET PROCEED UNTIL UNIE PLEIN TAXI RANK OUDTSHOORN AND RETURN ALONG THE SAME ROUTE. 858 MOSSEL BAY - MOSSEL BAY

FROM THE TAXI RANK IN MOSSEL BAY TO POINTS WITHIN THE MUNICIPAL AREA OF MOSSEL BAY AND RETURN. N2 MOSSEL BAY - UMTATA

-----

FROM MOSSEL BAY TAXI RANK MAYIXHALE STREET, KWANONQABA RANK, LEFT IN LOUIS FOURIE ROAD, LEFT INTO LINK ROAD ONTO N2 OFF-RAMP, VIA GEORGE AIRPORT (MR347), JOIN TR101 TO BLANCO AND PROCEED WITH N9, UNIONDALE, WILLOWMORE, ABERDEEN, GRAAFF-REINETTE, TURN RIGHT TO CRADOCK, TARKASTAD, QUEENSTOWN, COFIMVABA, ENGCOBO, UMTATA AND RETURN SUBJECT TO THE CONDITION THAT NO PASSENGERS ARE TO BE PICKED UP AFTER LEAVING MOSSEL BAY AND ON THE RETURN JOURNEY THAT NO PASSENGERS TO BE SET DOWN BEFORE REACHING MOSSEL BAY. X48 MOSSEL BAY - ENGCOBO

FROM KWANONQABA TAXI RANK, MAYIXHALE STREET, LEFT IN LOUIS FOURIE ROAD, LEFT INTO LINK ROAD ONTO THE N2 OFFRAMP, VIA GEORGE AIRPORT (MR347), JOIN TR101 TO BLANCO AND PROCEED WITH N9 VIA UNIONALE, VIA ABERDEEN VIA GRAAF-REINETTE TURN RIGHT TO CRADOCK VIA TARKASTAD VIA QEEUNSTOWN, COFIMVABA TO ENGCOBO AND RETURN WITH THE SAME ROUTE. V28 MOSSEL BAY - MITCHELL'S PLAIN

FROM MOSSEL BAY LONG DISTANCE TAXI RANK JOIN N2 VIA SWELLENDAM VIA HEIDELBERG VIA CALEDON VIA GRABOUW VIA SOMERSET WEST TO MITCHELL'S PLAIN LONG DISTANCE TAXI RANK AND RETURN ALONG THE SAME ROUTE. U11 MOSSEL BAY - KNYSNA

\_\_\_\_\_

FROM MOSSEL BAY LONG DISTANCE TAXI RANK VIA GROOT BRAKRIVIER VIA GEORGE VIA WILDERNESS VIA SEDGEFIELD TO KNYSNA TAXI RANK AND RETURN ALONG THE SAME ROUTE.

U10 MOSSEL BAY - UMTATA

FROM MOSSEL BAY LONG DISTANCE TAXI RANK VIA GEORGE VIA KNYSNA VIA PLETTENBERG BAY VIA HUMANSDORP VIA JEFFREY'S BAY VIA PORT ELIZABETH VIA GRAHAMS TOWN VIA PEDDIE VIA KING WILLIAMSTOWN VIA KOMGA VIA BUTTERWORTH TO UMTATA TAXI RANK AND RETURN ALONG THE SAME ROUTE. W86 MOSSEL BAY - KHAYELITSHA

FROM MOSSEL BAY VIA RIVERSDALE VIA HEIDELBERG, VIA SWELLENDAM TURN RIGHT TO ROBERTSON, VIA WORCESTER TURN LEFT TO N1 PAARL, VIA KRAAIFONTEIN, TURN LEFT TO R300 AND TURN LEFT TO N2, TO KHAYELITSHA AND RETURN. U52 MOSSEL BAY - LUSIKISIKI

FROM MOSSEL BAY LONG DISTANCE TAXI RANK VIA BLANCO, VIA UNIONDALE VIA ABERDEEN VIA GRAAF - REINET VIA CRADOCK VIA QUEENSTOWN VIA COMFIMVABA VIA ENGCOBO VIA UMTATA TO LUSIKISIKI TAXI RANK AND RETURN ALONG THE SAME ROUTE. O75 MOSSEL BAY - LUSIKISIKI

FROM MOSSEL BAY TAXI RANK VIA N2 VIA GEORGE VIA KNYSNA VIA PLETTENBERG BAY VIA HUMANSDORP VIA PORT ELIZABETH VIA KING WILLIAMS TOWN VIA UMTATA TO LUSIKISIKI LONG DISTANCE RANK AND RETURN ALONG THE SAME ROUTE. U40 MOSSEL BAY - NOUPOORT

FROM KWA NONQABA TAXI RANK IN MOSSEL BAY VIA N2 VIA GEORGE VIA UNIONDALE VIA WILLOWMORE VIA GRAAF - REINET VIA MIDDLEBURG CAPE TO NOUPOORT AND RETURN ALONG THE SAME ROUTE. MOOSEL BAY - KIMBERLEY

\_\_\_\_\_

FROM MOSEL BAY VIA OUDTSHOORN VIA BEAUFORT WEST VIA VICTORIA WEST VIA BRITZTOWN VIA STYDENBERG WEG VIA HOPETOWN TO KIMBERLEY AND RETURN ALONG THE SAME ROUTE.

OP.8385131. (2) MANDISI ABONGILE MAJIJA MA ID NO 9002286262081. (3) DISTRICT: MOSSELBAAI. POSTAL ADDRESS: 81 MALI STREET, ELANGENI, MOSSEL BAY, 6500. (4) NEW APPLICATION. (5) 1 X 15 PASSENGERS. (6) THE CONVEYANCE OF TAXI PASSENGERS. (7) AUTHORITY: X43 MOSSEL BAY TO THEMBALETHU

-----

FROM MOSSEL BAY LONG DISTANCE TAXI RANK, RIGHT IN POWRIE STREET, RIGHT IN MONTAQUE STREET, RIGHT IN CHURCH STREET, LEFT IN GEORGE ROAD, RIGHT IN LOUIS FOURIE ROAD, LEFT IN LINK ROAD, RIGHT ONTO THE N2 TO THEMBALETHU TAXI RANK AND RETURN ON THE SAME ROUTE. W84 MOSSEL BAY - PORT ELIZABETH (NORWICH RANK)

FROM MOSSEL BAY TAXI RANK JOIN N2 VIA GEORGE SMALL TOWNS AND VILLAGE / FARMS VIA WILDERNESS VIA SEDGEFIELD VIA KNYSNA VIA PLETTENBERG BAY VIA TSITSIKAMA VIA HUMANSDORP TO PORT ELIZABETH (NORWICH RANK) AND RETURN. N1 MOSSEL BAY - STERKSPRUIT

FROM MOSSEL BAY TAXI RANK MAYIXHALE STREET, KWANONQABA RANK, LEFT IN LOUIS FOURIE ROAD, LEFT INTO LINK ROAD ONTO N2 OFF-RAMP, GEORGE AIRPORT (MR347), JOIN TR101 TO BLANCO AND PROCEED WITH N9, UNIONDALE, WILLOWMORE, ABERDEEN, GRAAFF-REINETTE, MIDDELBURG, TURN LEFT JOIN R61, TO STEYNBURG, PROCEED STRAIGHT AND TURN LEFT, BURGERSDORP, ALIWAL NORTH, TURN LEFT, LADY GREY, TURN LEFT TO STERKSPRUIT AND RETURN, SUBJECT TO THE CONDITION THAT NO PASSENGERS ARE TO BE PICKED UP AFTER LEAVING MOSSEL BAY AND ON THE RETURN JOURNEY THAT NO PASSENGERS ARE TO BE SET DOWN BEFORE REACHING MOSSEL BAY. X54 MOSSEL BAY - NJOLI

FROM MOSSEL BAY TAXI RANK INTO MARSH STREET TURN RIGHT INLOUIS FOURIE ROAD

TURN LEFT IN LINK ROAD TURN RIGHT ONTO THE N2 VIA GEORGE, VIA WILDERNESS, VIA SEDGEFIELD, KNYSNA, VIA PLETTENBERG BAY VIA TSITSIKAMMA, VIA HUMANSDORP VIA JEFFREYS BAY, TO NJOLI TAXI RANK AND RETURN BACK ALONG THE SAME ROUTE. X55 MOSSEL BAY - BEAUFORT WEST

FROM MOSSEL BAY TAXI RANK TURN RIGHT IN LOUIS FOURIE ROAD, JOIN THE R328 VIA BRANDWACHT VIA RUITER BOS VIA OUDTSHOORN, VIA DYSSEL DORP VIA DE RUST TO BEAUFORT WEST AND RETURN BACK ALONG THE SAME ROUTE. U4 MOSSEL BAY - LADY FRERE

FROM MOSSEL BAY LONG DISTANCE TAXI RANK VIA N2, VIA GEORGE VIA UNIONDALE VIA WILLOWMORE VIA ABERDEEN VIA GRAAF REINETTE VIA CRADOCK VIA TARKASTAD VIA QUEENSTOWN TO LADY FRERE TAXI RANK AND RETURN ALONG THE SAME ROUTE. J9 MOSSELBAY - OUDTSHOORN

FROM MOSSEL BAY TAXI RANK TURN RIGHT INTO MARSH STREET TURN RIGHT LOUIS FOURIE ROAD CROSS ROBINSEN PASS TURN RIGHT INTO VOORTREKKER STREET LEFT INTO ADDERLEY STREET LEFT INTO BOND STREET PROCEED UNTIL UNIE PLEIN TAXI RANK OUDTSHOORN AND RETURN ALONG THE SAME ROUTE. N2 MOSSEL BAY - UMTATA

#### \_\_\_\_\_

FROM MOSSEL BAY TAXI RANK MAYIXHALE STREET, KWANONQABA RANK, LEFT IN LOUIS FOURIE ROAD, LEFT INTO LINK ROAD ONTO N2 OFF-RAMP, VIA GEORGE AIRPORT (MR347), JOIN TR101 TO BLANCO AND PROCEED WITH N9, UNIONDALE, WILLOWMORE, ABERDEEN, GRAAFF-REINETTE, TURN RIGHT TO CRADOCK, TARKASTAD, QUEENSTOWN, COFIMVABA, ENGCOBO, UMTATA AND RETURN SUBJECT TO THE CONDITION THAT NO PASSENGERS ARE TO BE PICKED UP AFTER LEAVING MOSSEL BAY AND ON THE RETURN JOURNEY THAT NO PASSENGERS TO BE SET DOWN BEFORE REACHING MOSSEL BAY. X48 MOSSEL BAY - ENGCOBO

FROM KWANONQABA TAXI RANK, MAYIXHALE STREET, LEFT IN LOUIS FOURIE ROAD, LEFT INTO LINK ROAD ONTO THE N2 OFFRAMP, VIA GEORGE AIRPORT (MR347), JOIN TR101 TO BLANCO AND PROCEED WITH N9 VIA UNIONALE, VIA ABERDEEN VIA GRAAF-REINETTE TURN RIGHT TO CRADOCK VIA TARKASTAD VIA QEEUNSTOWN, COFIMVABA TO ENGCOBO AND RETURN WITH THE SAME ROUTE. V28 MOSSEL BAY - MITCHELL'S PLAIN

\_\_\_\_\_

FROM MOSSEL BAY LONG DISTANCE TAXI RANK JOIN N2 VIA SWELLENDAM VIA HEIDELBERG VIA CALEDON VIA GRABOUW VIA SOMERSET WEST TO MITCHELL'S PLAIN LONG DISTANCE TAXI RANK AND RETURN ALONG THE SAME ROUTE. U11 MOSSEL BAY - KNYSNA

FROM MOSSEL BAY LONG DISTANCE TAXI RANK VIA GROOT BRAKRIVIER VIA GEORGE VIA WILDERNESS VIA SEDGEFIELD TO KNYSNA TAXI RANK AND RETURN ALONG THE SAME ROUTE.

U10 MOSSEL BAY - UMTATA

FROM MOSSEL BAY LONG DISTANCE TAXI RANK VIA GEORGE VIA KNYSNA VIA PLETTENBERG BAY VIA HUMANSDORP VIA JEFFREY'S BAY VIA PORT ELIZABETH VIA GRAHAMS TOWN VIA PEDDIE VIA KING WILLIAMSTOWN VIA KOMGA VIA BUTTERWORTH TO UMTATA TAXI RANK AND RETURN ALONG THE SAME ROUTE. T62 MOSSEL BAY - KHAYELITSHA SITE C LONG DISTANCE

FROM MOSSEL BAY TAXI RANK VIA N2 VIA RIVERSDALE VIA SWELLENDAM VIA HEIDELBERG VIA RIVIERSONDEREND VIA CALEDON VIA GRABOUW VIA SOMERSET WEST TO KHAYELITSHA LONG DISTANCE TAXI RANK (KUWAIT) AND RETURN. W86 MOSSEL BAY - KHAYELITSHA

FROM MOSSEL BAY VIA RIVERSDALE VIA HEIDELBERG, VIA SWELLENDAM TURN RIGHT TO ROBERTSON, VIA WORCESTER TURN LEFT TO N1 PAARL, VIA KRAAIFONTEIN, TURN LEFT TO R300 AND TURN LEFT TO N2, TO KHAYELITSHA AND RETURN.

**U52 MOSSEL BAY - LUSIKISIKI** 

FROM MOSSEL BAY LONG DISTANCE TAXI RANK VIA BLANCO, VIA UNIONDALE VIA ABERDEEN VIA GRAAF - REINET VIA CRADOCK VIA QUEENSTOWN VIA COMFIMVABA VIA ENGCOBO VIA UMTATA TO LUSIKISIKI TAXI RANK AND RETURN ALONG THE SAME ROUTE. O75 MOSSEL BAY - LUSIKISIKI

FROM MOSSEL BAY TAXI RANK VIA N2 VIA GEORGE VIA KNYSNA VIA PLETTENBERG BAY VIA HUMANSDORP VIA PORT ELIZABETH VIA KING WILLIAMS TOWN VIA UMTATA TO LUSIKISIKI LONG DISTANCE RANK AND RETURN ALONG THE SAME ROUTE. U40 MOSSEL BAY - NOUPOORT

FROM KWA NONQABA TAXI RANK IN MOSSEL BAY VIA N2 VIA GEORGE VIA UNIONDALE VIA WILLOWMORE VIA GRAAF - REINET VIA MIDDLEBURG CAPE TO NOUPOORT AND RETURN ALONG THE SAME ROUTE. MOSSEL BAY - KIMBERLEY

FROM MOSSEL BAY, VIA N2, VIA GEORGE, VIA UNIONDALE, VIA WILLOWMORE, VIA GRAFF -REINETTE, VIA MIDDLEBURG TO NOUPOORT RETURN ALONG THE SAME ROUTE.

OP.8385145. (2) STEVENS DANFRED LANDRU DL DL ID NO 7702135176083. (3) DISTRICT: VREDENDAL. POSTAL ADDRESS: 3 JANUARIE STREET, DORINGBAAI, 8151. (4) NEW APPLICATION. (5) 1 X 14 PASSENGERS. (6) THE CONVEYANCE OF OTHER. (7) AUTHORITY: X50 DORINGBAAI - VREDENDAL

FROM OPEN FIELD AT THE CORNER OF KERKSTRAAT AND VERCUILSTRAAT DORINGBAAI, RIGHT INTO KERKSTRAAT, WHICH BECOMES R362, RIGHT INTO R363, WHICH BECOMES KERKSTRAAT VREDENDAL, LEFT INTO WATERKANTSTRAAT, RIGHT INTO VREDENDAL TAXI RANK AND RETURN ALONG THE SAME ROUTE. CHARTER SERVICE

\_\_\_\_\_

FROM PICK UP POINTS SITUATED IN DORINGBAAI TO POINTS WITHIN THE REPUBLIC OF SOUTH AFRICA AND RETURN ALONG THE SAME ROUTE.

OP.8385151. (2) FREDERICKS ABRAHAM A ID NO 7103015244085. (3) DISTRICT: GANYESA. POSTAL ADDRESS: 18 BETTY STREET, AVONWOOD, ELSIES RIVER, 7490. (4) NEW APPLICATION. (5) 1 X 17 PASSENGERS. (6) THE CONVEYANCE OF OTHER. (7) AUTHORITY: CHARTER SERVICE

FROM PICK UP POINTS WITHIN A RADIUS OF 35 KILOMETRES FROM PLACE OF BUSINESS WHICH IS SITUATED AT 18 BETTY STREET ELSIES RIVER TO POINTS WITHIN THE REPUBLIC OF SOUTH AFRICA AND RETURN ALONG THE SAME ROUTE.

OP.8385152. (2) SWARTS LENDL JEAN LJ LJ ID NO 8411075206087. (3) DISTRICT: VREDENDAL. POSTAL ADDRESS: BINNESINGEL 29, VREDENDAL NOORD, 8160. (4) NEW APPLICATION. (5) 1 X 7 PASSENGERS. (6) THE CONVEYANCE OF OTHER. (7) AUTHORITY: D83 VREDENDAL - SPUITDRIFT PAD VREDENDAL

VANAF TAXI STAANPLEK TE WATERKANTSTRAAT VREDENDAL, IN LOOPSTRAAT, LINKS IN VOORTREKKERSTRAAT, LINKS IN KERKSTRAAT, LANGS KERKSTRAAT WAT R363 WORD, LANGS R363, IN BY PLASE TOT BY PLAAS KAPEL GELEË OP DIE SPRUITDRIFT PAD TE VREDENDAL EN TERUG OOR DIESELFDE ROETE. D84 VREDENDAL - LUTZVILLE ROAD VREDENDAL

FROM TAXI RANK AT WATERKANT STREET VREDENDAL,INTO LOOP STREET, LEFT INTO VOORTREKKER ROAD, RIGHT INTO KERK STREET, ALONG KERK STREET WHICH BECOMES R363, ALONG R363 TO THE FARMS TO BAKLEI FARM SITUATED ON THE LUTZVILLE ROAD TO VREDENDAL AND RETURN ALONG THE SAME ROUTE. D85 VREDENDAL - HOLRIVIER ROAD VREDENDAL

FROM TAXI RANK AT WATERKANT STREET, VREDENDAL PROCEED INTO LOOP STREET RIGHT INTO VOORTREKKER STREET ALONG VOORTREKKER STREET WHICH BECOMES THE R362 (HOLRIVIER ROAD) PROCEED TO FARMS UNTIL LIEBENDAL FARM WHICH IS SITUATED AT VREDENDAL AND RETURN ALONG THE SAME ROUTE. X37 VREDENDAL - UNIONSKRAAL

FROM VREDENDAL, ONTO THE R27 TO VANRHYNSDORP, RIGHT INTO KORTSTRAAT, LEFT INTO VOORTREKKER STREET TO UNIONSKRAAL AND RETURN ALONG THE SAME ROUTE. W94 VREDENDAL - TRAWAL

VANAF TAXT RANK TE WATERKANTSTRAAT VREDENDAL, LINKS WATERKANTSTRAAT, REGS IN RIVIERSTRAAT, REGS IN VOORTREKKERSTRAAT, VERDER AAN MET R27, REGS IN R362 TOT BY T-AANSLUITING BY N7, REGS IN N7 TOT BY TRAWAL PLASE EN WEER TERUG OOR DIESESELFDE ROETE. CHARTER SERVICE

•••••

FROM PLACE OF BUSINESS WHICH IS SITUATED AT 29 BINNESINGEL VREDENDDAL IN THE MATZIKAMA AREA WITHIN A RADIUS OF 50 KILOMETRES TO POINTS WITHIN THE REPUBLIC OF SOUTH AFRICA AND RETURN ALONG THE SAME ROUTE. SCHOLAR SERVICE

THE CONVEYANCE OF LEARNERS FROM THEIR RESIDENCES WHICH IS SITUATED IN VANRHYNSDORP AND KLAWER TO THEIR RESPECTIVE SCHOOL NAMELY VREDENDAL WESKUS COLLEGE AND RETURN ALONG THE SAME ROUTE. TIME TABLE

MORNING 07H00 - 08H30 AFTERNOON 13H00 - 16H30

OP.8385153. (2) KOCK TAXIS K ID NO 5405065197085. (3) DISTRICT: VREDENDAL. POSTAL ADDRESS: BLOEKOMSTRAAT 105, LUTZVILLE, POSBUS 139, 8165. (4) NEW APPLICATION. (5) 1 X 7 PASSENGERS. (6) THE CONVEYANCE OF TAXI PASSENGERS. (7) AUTHORITY: O72 LUTZVILLE NA VREDENDAL

VANAF TAXISTAANPLEK: UITKYK TE LUTZVILLE, MET OPTELPUNTE TE STASIEWEG, LINKS IN R363 MET OPTELPUNTE NA VREDENDAL, IN KERKSTRAAT, LINKS IN VOORTREKKERWEG, REGS IN LOOPSTRAAT TOT TAXIRANK TE WATERKANTSTRAAT, EN TERUG OOR DIESELFDE ROETE. D87 VREDENDAL - VREDENDAL-NORTH

-----

FROM TAXI RANK AT WATERKANT STREET VREDENDAL INTO LOOP STREET RIGHT INTO VOORTREKKER STREET ALONG VOORTREKKER STREET WHICH BECOMES R27 PROCEED ALONG R27 LEFT INTO BULT ROAD VREDENDAL NORTH LEFT INTO HOOG STREET LEFT INTO BUITEKANT STREET LEFT INTO HOERSKOOL STREET LEFT INTO CHRECHE STREET VREDENDAL NORTH AND RETURN ALONG THE SAME ROUTE.

OP.8385155. (2) DANIELS BRONWEN BRAIN BB ID NO 7908185173082. (3) DISTRICT: BELLVILLE. POSTAL ADDRESS: 62 NEETHLING STREET, BELLVILLE SOUTH, BELLVILLE, 7530. (4) NEW APPLICATION. (5) 1 X 15 PASSENGERS. (6) THE CONVEYANCE OF OTHER. (7) AUTHORITY: SCHOLAR SERVICE

THE CONVEYANCE OF LEARNERS FROM THEIR RESIDENCES WHICH IS SITUATED IN BELLVILLE SOUTH TO THEIR RESPECTIVE SCHOOL NAMELY GOEIE HOOP PRIMARY SCHOOL AND KASSELSVLEI PRIMARY SCHOOL AND RETURN ALONG THE SAME ROUTE. TIME TABLE

MORNING 06H00 - 08H00 AFTERNOON 13H00 - 15H00

OP.8385156. (2) DANIELS SHANE S ID NO 9205295041087. (3) DISTRICT: BELLVILLE. POSTAL ADDRESS: 57 MIMOSA STREET, BELLVILLE, BELLVILLE SOUTH, 7530. (4) NEW APPLICATION. (5) 1 X 13 PASSENGERS. (6) THE CONVEYANCE OF OTHER. (7) AUTHORITY: SCHOLAR SERVICE THE CONVEYANCE OF LEARNERS FROM THEIR RESIDENCES WHICH IS SITUATED IN BELLVILLE SOUTH TO THEIR RESPECTIVE SCHOOLS NAMELY BELLVILLE TECHNICAL HIGH SCHOOL AND LABIANCE PRIMARY SCHOOL AND RETURN ALONG THE SAME ROUTE. TIME TABLE MORNING 06H00 - 08H00 AFTERNOON 13H00 - 15H30 OP.8385162. (2) SMITH DRAGHOENDER D ID NO 5307125161087. (3) DISTRICT: VREDENDAL. POSTAL ADDRESS: 179 ULTRASINGEL, VREDENDAL NOORD, 8160. (4) NEW APPLICATION. (5) 1 X 16 PASSENGERS. (6) THE CONVEYANCE OF OTHER. (7) AUTHORITY: CHARTER SERVICE FROM PLACE OF BUSINESS WHICH IS SITUATED AT 179 ULTRASINGEL, VREDENDAL NOORD WITH A PICK UP RADIUS OF 50 KILOMETRES WITHIN THE REPUBLIC OF SOUTH AFRICA AND RETURN ALONG THE SAME ROUTE. OP.8385169. (2) PETROS LAWRENCE SIYABULELA LS ID NO 7002055888084. (3) DISTRICT: WYNBERG. POSTAL ADDRESS: 3450 GOOLOMA STREET, ENTOKOZWENI, OLD CROSSROADS, 7750 C/O XOLISWA LAMANI NO 53 GREAT DUTCH STR, NYANGA, 7755. (4) NEW APPLICATION. (5) 1 X 7 PASSENGERS. (6) THE CONVEYANCE OF OTHER. (7) AUTHORITY: CHARTER SERVICE FROM PICK UP POINTS WITHIN A RADIUS OF 35 KILOMETRES FROM PLACE OF BUSINESS WHICH IS SITUATED AT 3450 GQOLOMA STREET ENTOKWENI OLD CROSS ROAD NYANGA EAST TO POINTS WITHIN THE REPUBLIC OF SOUTH AFRICA AND RETURN ALONG THE SAME ROUTE. OP.8385180. (2) OPPELT JOHN WILLIAM JW ID NO 4911035097082. (3) DISTRICT: KUILSRIVIER. POSTAL ADDRESS: 25 OXFORD ROAD, HYDE PARK, WELTEVREDEN VALLEY, 7785. (4) NEW APPLICATION. (5) 1 X 14 PASSENGERS. (6) THE CONVEYANCE OF TAXI PASSENGERS. (7) AUTHORITY: F40 DELFT SOUTH - MITCHELLS PLAIN FROM TAXI RANK IN MANGO STREET DELFT SOUTH, LEFT INTO DELFT MAIN ROAD, LEFT INTO SYMPHONY ROAD, LEFT INTO A Z BERMAN DRIVE, RIGHT INTO 10TH AVENUE, LEFT INTO 7TH AVENUE, ALONG 7TH AVENUE TO TAXI RANK ON OPEN GROUND OPPOSITE TOWN CENTRE MITCHELLS PLAIN AND RETURN ALONG THE SAME ROUTE. OP.8385181. (2) DIM LINDA CHINYEKE LC ID NO 7408221000084. (3) DISTRICT: CAPE TOWN. POSTAL ADDRESS: 17 JENNY LANE, BLOUBERGSTRAND, WEST BEACH, 7441. (4) NEW APPLICATION. (5) 1 X 4 PASSENGERS. (6) THE CONVEYANCE OF OTHER. (7) AUTHORITY: METERED TAXI SERVICES THE PROVISION OF BASE METERED TAXI SERVICES BY MEANS OF HAILING WHILE ROAMING, BY TELEPHONE (CALL CENTRE) OR OTHERWISE; WITH PICK UP RADIUS OF 30KM FROM PLACE OF BUSINESS SITUATED AT 17 JENNY LANE, BLOUBERGSTRAND, TABLE VIEW TO POINTS SITUATED WITHIN A RADIUS OF 35 KILOMETRES AND RETURN. TARIFF INFORMATION: FLAG FALL : R2.00 RATE PER KILOMETRE : R10.00 WAITING TIME PER HOUR : R48.00 WAITING TIME: FOR EVERY HOUR WAITING TIME .......R48,00 (ONLY TO BE CHARGED WHEN THE HIRER REQUESTED THE TAXI TO WAIT) LUGGAGE: FOR THE FIRST 25 KILOGRAM NO CHARGE FOR EVERY EXTRA 25 KILOGRAM OR PART THEREOF :30 CENTS

TIME-BASED TARIFFS OR ANY TYPE / FORM OF SURCHARGING ARE STRICTLY PROHIBITED.

OP.8385182. (2) OPPELT MELTON M ID NO 7009025109087. (3) DISTRICT: KUILSRIVIER. POSTAL ADDRESS: 25 OXFORD STREET, WESTGATE MALL, MITCHELL'S PLAIN, 7785. (4) NEW APPLICATION. (5) 1 X 15 PASSENGERS. (6) THE CONVEYANCE OF TAXI PASSENGERS. (7) AUTHORITY: M26 LEIDEN DELFT - MITHCELL'S PLAIN

FROM VOORBRUG DELFT, DOWN VOORBRUG AVENUE, AROUND THE TRAFFIC CIRCLE INTO LEIDEN AVENUE, ALONG LEIDEN AVENUE. RIGHT AROUND THE TRAFFIC CIRCLE INTO DELFT MAIN ROAD, ALONG DELFT MAIN ROAD, AROUND THE TRAFFIC CIRCLE INTO HINDLE ROAD, RIGHT INTO R300, ALONG R300, LEFT INTO A-Z BERMAN DRIVE TO MITCHELL'S PLAIN TRANSPORT INTERCHANGE AND RETURN ALONG THE SAME ROUTE.

OP.8385184. (2) DIM LINDA CHINYEKE LC ID NO 7408221000084. (3) DISTRICT: CAPE TOWN. POSTAL ADDRESS: 17 JENNY LANE, BLOUBERGSTRAND, WEST BEACH, 7441. (4) NEW APPLICATION. (5) 1 X 4 PASSENGERS. (6) THE CONVEYANCE OF OTHER. (7) AUTHORITY: METER TAXI SERVICE:

WITH PICK UP RADIUS OF 30KM FROM PLACE OF BUSINESS SITUATED AT 17 JENNY LANE, BLOUBERGSTRAND, TABLE VIEW TO POINTS SITUATED WITHIN A RADIUS OF 35 KM AND RETURN. THE FOLLOWING PRESCRIBED TARIFFS AS APPROVED BY THE WESTERN CAPE PROVINCIAL REGULATORY ENTITY MUST BE STRICTLY ADHERED TO BY THE HOLDER OF THIS OPERATING LICENCE:

START (FLAG FALL) ......R2.00 RATE PER KILOMETRE......R10.00 WAITING RATE PER HOUR ......R48.00 (ONLY TO BE CHARGED WHERE THE PASSENGER REQUESTS THE DRIVER/OPERATOR TO WAIT) LUGGAGE: NO CHARGE FOR THE FIRST 25 KILOGRAMS. THEREAFTER R30C FOR EVERY ADDITIONAL 25 KILOGRAMS OR PART THEREOF.

OP.8385187. (2) PETRUS SHARON S ID NO 6602040216084. (3) DISTRICT: KUILSRIVIER. POSTAL ADDRESS: 27 OXFORD STREET, HYDE PARK, MITCHELPLAIN, 7785. (4) NEW APPLICATION. (5) 1 X 15 PASSENGERS. (6) THE CONVEYANCE OF TAXI PASSENGERS. (7) AUTHORITY: 399 EINDHOVEN DELFT - MITCHELLS PLAIN

FROM TAXI RANK IN EINDHOVEN DELFT, RIGHT INTO EIDHOVEN AVENUE, LEFT INTO DELFT MAIN ROAD, AROUND TRAFFIC CIRCLE INTO HINDLE ROAD, RIGHT INTO R300, ALONG R300, LEFT INTO A Z BERMAN DRIVE, RIGHT INTO CHARLES ROAD, LEFT INTO 3RD AVENUE, RIGHT INTO 7TH AVENUE TO OPEN SPACE OPPOSITE THE BUS TERMINUS TOWN CENTRE MITCHELLS PLAIN AND RETURN ALONG THE SAME ROUTE. F78 EINDHOVEN - MITCHELLS PLAIN

FROM TAXI RANK IN EINDHOVEN, LEFT INTO DELFT MAIN ROAD, LEFT INTO SYMPHONY, LEFT INTO AZ BERMAN ROAD, RIGHT INTO CHARLIE STREET, LEFT INTO THIRD AVENUE TO TAXI RANK AT TOWN CENTRE MITCHELLS PLAIN AND RETURN ALONG THE SAME ROUTE.

OP.8385188. (2) OPPELT BEATRICE B ID NO 5110040100085. (3) DISTRICT: KUILSRIVIER. POSTAL ADDRESS: 2 OXFORD STREET, HYDE PARK, MITCHELL'S PLAIN, 7785. (4) NEW APPLICATION. (5) 1 X 13 PASSENGERS. (6) THE CONVEYANCE OF TAXI PASSENGERS. (7) AUTHORITY: M23 LEIDEN DELFT - MITCHELL'S PLAIN

FROM VOORBRUG DELFT, DOWN VOORBRUG AVENUE, AROUND THE TRAFFIC CIRCLE INTO LEIDEN AVENUE, ALONG LEIDEN AVENUE. RIGHT AROUND THE TRAFFIC CIRCLE INTO DELFT MAIN ROAD, ALONG DELFT MAIN ROAD, ALONG DELFT MAIN ROAD, AROUND THE TRAFFIC CIRCLE INTO HINDLE ROAD, RIGHT INTO R300, ALONG R300, LEFT INTO A-Z BERMAN DRIVE TO MITCHELL'S PLAIN TRANSPORT INTERCHANGE AND RETURN ALONG THE SAME ROUTE. OP.8385189. (2) STEVENS ZIPHATELE Z ID NO 8001105657084. (3) DISTRICT: BELLVILLE. POSTAL ADDRESS: 192 MARIKIE DIE KLERK STREET, FISANTEKRAAL, DURBANVILLE, 7550 C/O KHAYA KENQA CATA LANGA MOMBRAY, 34 JUNGLE WALK, LANGA, 7455. (4) NEW APPLICATION. (5) 1 X 16 PASSENGERS. (6) THE CONVEYANCE OF OTHER. (7) AUTHORITY: CHARTER SERVICE

FROM PICK UP POINTS WITHIN A RADIUS OF 50 KILOMETRES FROM PLACE OF BUSINESS WHICH IS SITUATED AT NO 192 MARIKIE DE KLERK FISANTEKRAAL TO POINTS WITHIN THE REPUBLIC OF SOUTH AFRICA AND RETURN ALONG THE SAME ROUTE. SCHOLAR SERVICE

THE CONVEYANCE OF LEARNERS FROM THEIR RESIDENCES WHICH IS SITUATED IN FISANTEKRAAL, DU NOON TO THEIR RESPECTIVE SCHOOL NAMELY WINGFIELD PRIMARY SCHOOL AND RETURN. TIME TABLE

MORNING 05H00 - 07H30 AFTERNOON 14H30 - 17H30

OP.8385226. (2) S & F CHRISTIANS COACH & MINIBUS ID NO 200106008423. (3) DISTRICT: WYNBERG. POSTAL ADDRESS: 114 ELEVENTH AVENUE, RETREAT, 7945. (4) NEW APPLICATION. (5) 1 X 62 PASSENGERS. (6) THE CONVEYANCE OF OTHER. (7) AUTHORITY: CHARTER SERVICE

-----

FROM PICK UP POINTS WITHIN A RADIUS OF 50 KILOMETRES FROM PLACE OF BUSINESS SITUATED AT 114 ELEVENTH AVENUE, RETREAT TO POINTS WITHIN THE REPUBLIC OF SOUTH AFRICA AND RETURN. SCHOLAR SERVICE

# WCED

#### WOLL

CONTRACT NO.B/WCED 1713/10: ROUTE NO.181: TRANSPORTATION OF 394 LEARNERS OVER A RETURN DISTANCE OF 72.8 KILOMETRES FROM CHATSWORTH, RIVERLANDS, RAINBOW FARMS/SCHAAPKRAAL, N7 CROSSING/BORDEAUX AND FROM TIERFONTEIN 11, DIE LAPA, SHALOM, HILLCREST/DENNELAAN/TIERFONTEIN 1, TYDSTROOM AND BOKOMO FACTORY(OPPOSITE TOTAL GARAGE) TO SWARTLAND HIGH SCHOOL(LEARNERS DIEMBARK AND EMBARK AT BOKOMO FACTORY), LEIBENBERG PRIMARY SCHOOL AND WESBANK AND SCHOONSPRUIT SECONDARY SCHOOLS AND NAPHAKADE COMBINES SCHOOL. WCED

\_\_\_\_\_

SUBJECT: EXTENTION OF CONTRACT B/WCED 1721/10- ROUTE 023: TRANSPORTATION OF 389 LEARNERS OVER ARETURN DISTANCE OF 75.8 KILOMETRES DELECTUS, PPC RESIDENTIAL AREA, GROENRIVIER, RIEBEECK-WEST RESIDENTIAL AREA TURN OFF, GOEDKOOP CAFE( RIEBEECK WEST RESIDENTIAL AREA) AND MORESON TO LIEBENBERG PRIMARY SCHOOL, WESBANK AND SCHOONSPRUIT SECONDARY SCHOOLS AND NAPHAKADE COMBINED SCHOOL.

WCED

SUBJECT: EXTENTION OF CONTRACT B/WCED 1370/10 - ROUTE 487: TRANSPORTATION OF 498 LEARNERS OVER A RETURN DISTANCE OF 41.6 KILOMETRES FROM KALBASKRAAL, RUSTENBURG, KLEIN AMOSKUIL AND ABOOTSDALE TO WESBANK SECONDARY SCHOOL, NAPHAKADE COMBINED SCHOOL AND SCHOONSPRUIT SECONDARY SCHOOL.

OP.8385227. (2) S & F CHRISTIANS COACH & MINIBUS ID NO 200106008423. (3) DISTRICT: WYNBERG. POSTAL ADDRESS: 114 ELEVENTH AVENUE, RETREAT, 7945. (4) NEW APPLICATION. (5) 1 X 66 PASSENGERS. (6) THE CONVEYANCE OF OTHER. (7) AUTHORITY: CHARTER SERVICE

FROM PICK UP POINTS WITHIN A RADIUS OF 50 KILOMETRES FROM PLACE OF BUSINESS SITUATED AT 114 ELEVENTH AVENUE, RETREAT TO POINTS WITHIN THE REPUBLIC OF SOUTH AFRICA AND RETURN.

#### SCHOLAR SERVICE

#### WCED

CONTRACT NO.B/WCED 1713/10: ROUTE NO.181: TRANSPORTATION OF 394 LEARNERS OVER A RETURN DISTANCE OF 72.8 KILOMETRES FROM CHATSWORTH, RIVERLANDS, RAINBOW FARMS/SCHAAPKRAAL, N7 CROSSING/BORDEAUX AND FROM TIERFONTEIN 11, DIE LAPA, SHALOM, HILLCREST/DENNELAAN/TIERFONTEIN 1, TYDSTROOM AND BOKOMO FACTORY(OPPOSITE TOTAL GARAGE) TO SWARTLAND HIGH SCHOOL(LEARNERS DIEMBARK AND EMBARK AT BOKOMO FACTORY), LEIBENBERG PRIMARY SCHOOL AND WESBANK AND SCHOONSPRUIT SECONDARY SCHOOLS AND NAPHAKADE COMBINES SCHOOL. WCED

#### -----

SUBJECT: EXTENTION OF CONTRACT B/WCED 1721/10- ROUTE 023: TRANSPORTATION OF 389 LEARNERS OVER ARETURN DISTANCE OF 75.8 KILOMETRES DELECTUS, PPC RESIDENTIAL AREA, GROENRIVIER, RIEBEECK-WEST RESIDENTIAL AREA TURN OFF, GOEDKOOP CAFE( RIEBEECK WEST RESIDENTIAL AREA) AND MORESON TO LIEBENBERG PRIMARY SCHOOL, WESBANK AND SCHOONSPRUIT SECONDARY SCHOOLS AND NAPHAKADE COMBINED SCHOOL.

## WCED

SUBJECT: EXTENTION OF CONTRACT B/WCED 1370/10 - ROUTE 487: TRANSPORTATION OF 498 LEARNERS OVER A RETURN DISTANCE OF 41.6 KILOMETRES FROM KALBASKRAAL, RUSTENBURG, KLEIN AMOSKUIL AND ABOOTSDALE TO WESBANK SECONDARY SCHOOL, NAPHAKADE COMBINED SCHOOL AND SCHOONSPRUIT SECONDARY SCHOOL.

OP.8385228. (2) S & F CHRISTIANS COACH & MINIBUS ID NO 200106008423. (3) DISTRICT: WYNBERG. POSTAL ADDRESS: 114 ELEVENTH AVENUE, RETREAT, 7945. (4) NEW APPLICATION. (5) 1 X 66 PASSENGERS. (6) THE CONVEYANCE OF OTHER. (7) AUTHORITY: CHARTER SERVICE

FROM PICK UP POINTS WITHIN A RADIUS OF 50 KILOMETRES FROM PLACE OF BUSINESS SITUATED AT 114 ELEVENTH AVENUE, RETREAT TO POINTS WITHIN THE REPUBLIC OF SOUTH AFRICA AND RETURN. SCHOLAR SERVICE

### WCED

CONTRACT NO.B/WCED 1713/10: ROUTE NO.181: TRANSPORTATION OF 394 LEARNERS

OVER A RETURN DISTANCE OF 72.8 KILOMETRES FROM CHATSWORTH, RIVERLANDS, RAINBOW FARMS/SCHAAPKRAAL, N7 CROSSING/BORDEAUX AND FROM TIERFONTEIN 11, DIE LAPA, SHALOM, HILLCREST/DENNELAAN/TIERFONTEIN 1, TYDSTROOM AND BOKOMO FACTORY(OPPOSITE TOTAL GARAGE) TO SWARTLAND HIGH SCHOOL(LEARNERS DIEMBARK AND EMBARK AT BOKOMO FACTORY), LEIBENBERG PRIMARY SCHOOL AND WESBANK AND SCHOONSPRUIT SECONDARY SCHOOLS AND NAPHAKADE COMBINES SCHOOL. WCED

SUBJECT: EXTENTION OF CONTRACT B/WCED 1721/10- ROUTE 023: TRANSPORTATION OF 389 LEARNERS OVER ARETURN DISTANCE OF 75.8 KILOMETRES DELECTUS, PPC RESIDENTIAL AREA, GROENRIVIER, RIEBEECK-WEST RESIDENTIAL AREA TURN OFF, GOEDKOOP CAFE( RIEBEECK WEST RESIDENTIAL AREA) AND MORESON TO LIEBENBERG PRIMARY SCHOOL, WESBANK AND SCHOONSPRUIT SECONDARY SCHOOLS AND NAPHAKADE COMBINED SCHOOL. WCED

#### WOL

SUBJECT: EXTENTION OF CONTRACT B/WCED 1370/10 - ROUTE 487: TRANSPORTATION OF 498 LEARNERS OVER A RETURN DISTANCE OF 41.6 KILOMETRES FROM KALBASKRAAL, RUSTENBURG, KLEIN AMOSKUIL AND ABOOTSDALE TO WESBANK SECONDARY SCHOOL, NAPHAKADE COMBINED SCHOOL AND SCHOONSPRUIT SECONDARY SCHOOL. OP.8385230. (2) S & F CHRISTIANS COACH & MINIBUS ID NO 200106008423. (3) DISTRICT: WYNBERG. POSTAL ADDRESS: 114 ELEVENTH AVENUE, RETREAT, 7945. (4) NEW APPLICATION. (5) 1 X 66 PASSENGERS. (6) THE CONVEYANCE OF OTHER. (7) AUTHORITY: CHARTER SERVICE

FROM PICK UP POINTS WITHIN A RADIUS OF 50 KILOMETRES FROM PLACE OF BUSINESS SITUATED AT 114 ELEVENTH AVENUE, RETREAT TO POINTS WITHIN THE REPUBLIC OF SOUTH AFRICA AND RETURN. SCHOLAR SERVICE

#### WCED

\_\_\_\_\_

CONTRACT NO.B/WCED 1713/10: ROUTE NO.181: TRANSPORTATION OF 394 LEARNERS OVER A RETURN DISTANCE OF 72.8 KILOMETRES FROM CHATSWORTH, RIVERLANDS, RAINBOW FARMS/SCHAAPKRAAL, N7 CROSSING/BORDEAUX AND FROM TIERFONTEIN 11, DIE LAPA, SHALOM, HILLCREST/DENNELAAN/TIERFONTEIN 1, TYDSTROOM AND BOKOMO FACTORY(OPPOSITE TOTAL GARAGE) TO SWARTLAND HIGH SCHOOL(LEARNERS DIEMBARK AND EMBARK AT BOKOMO FACTORY), LEIBENBERG PRIMARY SCHOOL AND WESBANK AND SCHOONSPRUIT SECONDARY SCHOOLS AND NAPHAKADE COMBINES SCHOOL. WCED

SUBJECT: EXTENTION OF CONTRACT B/WCED 1721/10- ROUTE 023: TRANSPORTATION OF 389 LEARNERS OVER ARETURN DISTANCE OF 75.8 KILOMETRES DELECTUS, PPC RESIDENTIAL AREA, GROENRIVIER, RIEBEECK-WEST RESIDENTIAL AREA TURN OFF, GOEDKOOP CAFE( RIEBEECK WEST RESIDENTIAL AREA) AND MORESON TO LIEBENBERG PRIMARY SCHOOL, WESBANK AND SCHOONSPRUIT SECONDARY SCHOOLS AND NAPHAKADE COMBINED SCHOOL. WCED

VVOLL

SUBJECT: EXTENTION OF CONTRACT B/WCED 1370/10 - ROUTE 487: TRANSPORTATION OF 498 LEARNERS OVER A RETURN DISTANCE OF 41.6 KILOMETRES FROM KALBASKRAAL, RUSTENBURG, KLEIN AMOSKUIL AND ABOOTSDALE TO WESBANK SECONDARY SCHOOL, NAPHAKADE COMBINED SCHOOL AND SCHOONSPRUIT SECONDARY SCHOOL.

OP.8385365. (2) BRIESIES KELVIN K ID NO 6107095128085. (3) DISTRICT: MOSSELBAAI. POSTAL ADDRESS: POSBUS 2037, MOSSELBAAI, 6500. (4) ADDITIONAL AUTHORITY, PERMIT NO. 1717923/12 FROM BRIESIES KELVIN K (65 X PASSENGERS, DISTRICT: MOSSELBAAI). (5) 1 X 65 PASSENGERS. (6) THE CONVEYANCE OF PERSONS ON A PARTICULAR BUS ROUTE. (7) AUTHORITY:

Permit No. 1717923/12 ADDITIONAL AUTHORITY

#### \_\_\_\_\_

LEARNER TRANSPORT

FROM JCC CAMP RESIDENTIAL AREA TO THEMBALETHU SINETHEMBA EDUCARE CENTRE, INDWE SECONDARY SCHOOL BETWEEN THE PERIOD OF 1 APRIL 2016 TO 31 MARCH 2018 AND RETURN ON THE SAME ROUTE.

OP.8385440. (2) ALLISTAIR JUAN BOWIE ID NO 7903235177084. POSTAL ADDRESS: 15452 BONGANI VALLEY, CONCORDIA, KNYSNA, 6570 (4) REPLACEMENT OF VEHICLE, PERMIT NO. 1864989/0 FROM ALLISTAIR JUAN BOWIE (8 X PASSENGERS, DISTRICT: KNYSNA). Permit No. 1864989/0

#### CHARTER

FROM PICK UP POINTS IN KNYSNA TO POINTS WITHIN THE WESTERN CAPE AND EASTERN CAPE AND RETURN.

OP.8385479. (2) ZENZILE BONGANI B ID NO 7406125716086. (3) DISTRICT: MOSSELBAAI. POSTAL ADDRESS: 20T NDANDA STREET, JOE SLOVO, MOSSEL BAY, 6501. (4) ADDITIONAL AUTHORITY, PERMIT NO. 1885532/0 FROM ZENZILE BONGANI B (15 X PASSENGERS, DISTRICT: MOSSELBAAI). (5) 1 X 15 PASSENGERS. (6) THE CONVEYANCE OF TAXI PASSENGERS. (7) AUTHORITY:

Permit No. 1885532/0 ADDITIONAL AUTHORITY X43 MOSSEL BAY - THEMBALETHU

FROM MOSSEL BAY LONG DISTANCE TAXI RANK RIGHT IN POWRIE STREET, RIGHT IN MONTAQUE STREET RIGHT IN CHURCH STREET LEFT IN GEORGE ROAD RIGHT IN LOUIS FOURIE ROAD LEFT IN LINK ROAD RIGHT ONTO THE N2 TO THEMBALETHU TAXI RANK AND RETURN ON THE SAME ROUTE. W84 MOSSEL BAY - PORT ELIZABETH (NORWICH RANK)

FROM MOSSEL BAY TAXI RANK JOIN N2 VIA GEORGE SMALL TOWNS AND VILLAGE / FARMS VIA WILDERNESS VIA SEDGEFIELD VIA KNYSNA VIA PLETTENBERG BAY VIA TSITSIKAMA VIA HUMANSDORP TO PORT ELIZABETH (NORWICH RANK) AND RETURN. P96 MOSSEL BAY - STERKSPRUIT

FROM MOSSEL BAY TAXI RANK STAND JOIN N2 PROCEED STRAIGHT TURN LEFT TO JOIN N9 PROCEED STRAIGHT UNIONDALE, WILLOWMORE, ABERDEEN, GRAAFF REINET, MIDDELBURG, TURN LEFT JOIN R61 TO STEYNSBURG PROCEED STRAIGHT AND TURN LEFT BURGERSDORP, ALIWAL NORTH, TURN LEFT LADY GREY TURN LEFT TO STERKSPRUIT AND RETURN ALONG THE SAME ROUTE. X54 MOSSEL BAY - NJOLI

\_\_\_\_\_

FROM MOSSEL BAY TAXI RANK INTO MARSH STREET TURN RIGHT INLOUIS FOURIE ROAD TURN LEFT IN LINK ROAD TURN RIGHT ONTO THE N2 VIA GEORGE, VIA WILDERNESS, VIA SEDGEFIELD, KNYSNA, VIA PLETTENBERG BAY VIA TSITSIKAMMA, VIA HUMANSDORP VIA JEFFREYS BAY, TO NJOLI TAXI RANK AND RETURN BACK ALONG THE SAME ROUTE.

X55 MOSSEL BAY - BEAUFORT WEST

FROM MOSSEL BAY TAXI RANK TURN RIGHT IN LOUIS FOURIE ROAD, JOIN THE R328 VIA BRANDWACHT VIA RUITER BOS VIA OUDTSHOORN, VIA DYSSEL DORP VIA DE RUST TO BEAUFORT WEST AND RETURN BACK ALONG THE SAME ROUTE. U35 MOSSEL BAY - LADY FRERE

FROM KWA NONQABA TAXI RANK IN MOSSEL BAY VIA N2 VIA GEORGE VIA UNIONDALE VIA WILLOWMORE VIA ABERDEEN VIA GRAAF - REINET VIA CRADOCK VIA TARKASTAD VIA QUEENSTOWN TO LADY FRERE AND RETURN ALONG THE SAME ROUTE. J9 MOSSELBAAI - OUDTSHOORN

FROM MOSSEL BAY TAXI RANK TURN RIGHT INTO MARSH STREET TURN RIGHT LOUIS FOURIE ROAD CROSS ROBINSEN PASS TURN RIGHT INTO VOORTREKKER STREET LEFT INTO ADDERLEY STREET LEFT INTO BOND STREET PROCEED UNTIL UNIE PLEIN TAXI RANK OUDTSHOORN AND RETURN ALONG THE SAME ROUTE. N2 MOSSEL BAY - UMTATA

FROM MOSSEL BAY TAXI RANK MAYIXHALE STREET, KWANONQABA RANK, LEFT IN LOUIS FOURIE ROAD, LEFT INTO LINK ROAD ONTO N2 OFF-RAMP, VIA GEORGE AIRPORT (MR347), JOIN TR101 TO BLANCO AND PROCEED WITH N9, UNIONDALE, WILLOWMORE, ABERDEEN, GRAAFF-REINETTE, TURN RIGHT TO CRADOCK, TARKASTAD, QUEENSTOWN, COFIMVABA, ENGCOBO, UMTATA AND RETURN SUBJECT TO THE CONDITION THAT NO PASSENGERS ARE TO BE PICKED UP AFTER LEAVING MOSSEL BAY AND ON THE RETURN JOURNEY THAT NO PASSENGERS TO BE SET DOWN BEFORE REACHING MOSSEL BAY. X48 MOSSEL BAY - ENGCOBO

FROM KWANONQABA TAXI RANK, MAYIXHALE STREET, LEFT IN LOUIS FOURIE ROAD, LEFT INTO LINK ROAD ONTO THE N2 OFF-RAMP, VIA GEORGE AIRPORT (MR347), JOIN TR101 TO BLANCO AND PROCEED WITH N9 VIA UNIONALE, VIA ABERDEEN VIA GRAAF -REINETTE TURN RIGHT TO CRADOCK VIA TARKASTAD VIA QEEUNSTOWN, COFIMVABA TO ENGCOBO AND RETURN WITH THE SAME ROUTE. V28 MOSSEL BAY - MITCHELL'S PLAIN

FROM MOSSEL BAY LONG DISTANCE TAXI RANK JOIN N2 VIA SWELLENDAM VIA

HEIDELBERG VIA CALEDON VIA GRABOUW VIA SOMERSET WEST TO MITCHELL'S PLAIN LONG DISTANCE TAXI RANK AND RETURN ALONG THE SAME ROUTE. U11 MOSSEL BAY - KNYSNA

FROM MOSSEL BAY LONG DISTANCE TAXI RANK VIA GROOT BRAKRIVIER VIA GEORGE VIA WILDERNESS VIA SEDGEFIELD TO KNYSNA TAXI RANK AND RETURN ALONG THE SAME ROUTE.

U10 MOSSEL BAY - UMTATA

FROM MOSSEL BAY LONG DISTANCE TAXI RANK VIA GEORGE VIA KNYSNA VIA PLETTENBERG BAY VIA HUMANSDORP VIA JEFFREY'S BAY VIA PORT ELIZABETH VIA GRAHAMS TOWN VIA PEDDIE VIA KING WILLIAMSTOWN VIA KOMGA VIA BUTTERWORTH TO UMTATA TAXI RANK AND RETURN ALONG THE SAME ROUTE. W86 MOSSEL BAY - KHAYELITSHA

FROM MOSSEL BAY VIA RIVERSDALE VIA HEIDELBERG, VIA SWELLENDAM TURN RIGHT TO ROBERTSON, VIA WORCESTER TURN LEFT TO N1 PAARL, VIA KRAAIFONTEIN, TURN LEFT TO R300 AND TURN LEFT TO N2, TO KHAYELITSHA AND RETURN. U52 MOSSEL BAY - LUSIKISIKI

FROM MOSSEL BAY LONG DISTANCE TAXI RANK VIA BLANCO, VIA UNIONDALE VIA ABERDEEN VIA GRAAF - REINET VIA CRADOCK VIA QUEENSTOWN VIA COMFIMVABA VIA ENGCOBO VIA UMTATA TO LUSIKISIKI TAXI RANK AND RETURN ALONG THE SAME ROUTE. O75 MOSSEL BAY - LUSIKISIKI

FROM MOSSEL BAY TAXI RANK VIA N2 VIA GEORGE VIA KNYSNA VIA PLETTENBERG BAY VIA HUMANSDORP VIA PORT ELIZABETH VIA KING WILLIAMS TOWN VIA UMTATA TO LUSIKISIKI LONG DISTANCE RANK AND RETURN ALONG THE SAME ROUTE. U40 MOSSEL BAY - NOUPOORT

FROM KWA NONQABA TAXI RANK IN MOSSEL BAY VIA N2 VIA GEORGE VIA UNIONDALE VIA WILLOWMORE VIA GRAAF - REINET VIA MIDDLEBURG CAPE TO NOUPOORT AND RETURN ALONG THE SAME ROUTE. MOSSEL BAY - KIMBERLY

FROM MOSSEL BAY VIA OUDTSHOORN VIS BEAUFORT WEST VIA VICTORIA WEST VIS BRITZTOWN VIA STYDENBERG WEG VIA HOPETOWN TO KIMBERLY AND RETURN BACK ALONG THE SAME ROUTE.

OP.8385581. (2) MORRIE CEAZAR JAMES WILLIE CJW ID NO 7306265175087. (3) DISTRICT: PAARL. POSTAL ADDRESS: EIKELAAN 16, NEW ORLEANS, PAARL, 7646. (4) ADDITIONAL AUTHORITY, PERMIT NO. 507801/11 FROM MORRIE CEAZAR JAMES WILLIE CJW (15 X PASSENGERS, DISTRICT: PAARL). (5) 1 X 15 PASSENGERS. (6) THE CONVEYANCE OF TAXI PASSENGERS. (7) AUTHORITY: Permit No. 507801/11

ADDITIONAL AUTHORITY

STAFF SERVICE

\_\_\_\_\_

THE CONVEYANCE OF STAFF OR EMPLOYEES FROM THEIR RESIDENCES SITUATED IN BOLAND AREA, FRANSCHHOEK, PNIEL, LANQUEDOC, KYLEMORE, AMSTEHOF, LANTANA, KLEIN NEDERBURG, CHICAGO, NEW ORLEANS, GROENHEUWEL, MBEKWENI AND WELLINGTON TO THEIR PLACE OF EMPLOYMENT AT CAPE FRUIT PROCESSORS AND RETURN. TIMETABLE


MONDAY - SUNDAY : BETWEEN 05H00 - 21H00

OP.8385584. (2) VAN HARTE JAMIEL J ID NO 5205305128084. (3) DISTRICT: PAARL. POSTAL ADDRESS: 5 MAGNOLIA STREET, KLEIN NEDERBERG, PAARL, 7620. (4) ADDITIONAL AUTHORITY, PERMIT NO. 502910/10 FROM VAN HARTE JAMIEL J (15 X PASSENGERS, DISTRICT: PAARL). (5) 1 X 15 PASSENGERS. (6) THE CONVEYANCE OF TAXI PASSENGERS. (7) AUTHORITY:

Permit No. 502910/10 ADDITIONAL AUTHORITY

# **CONTINUES ON PAGE 130 - PART 2**

This gazette is also available free online at www.gpwonline.co.za



#### STAFF SERVICE

THE CONVEYANCE OF STAFF OR EMPLOYEES FROM THEIR PLACE OF RESIDENCES SITUATED IN BOLAND AREA, FRANSCHHOEK, PNIEL, LANQUEDOC, KYLEMORE, AMSTELHOF, LANTANA, KLEIN NEDERBURG, CHICAGO, NEW ORLEANS, GROENHEUWEL, MBEKWENI AND WELLINGTON TO THEIR PLACE OF EMPLOYMENT AT CAPE FRUIT PROCESSORS AND RETURN. TIMETABLE MONDAY - SUNDAT: BETWEEN 05H00 - 21H00 SCHOLAR SERVICE THE CONVEYANCE OF LEARNERS FROM THEIR PLACE OF RESIDENCES SITUATED IN PAARL, NEW ORLEANS, CHICAGO, AMSTELHOF, KLEIN NEDERBURG AND GROENHEUWEL TO THEIR SCHOOLS NAMELY PAARL GIMNASIUM HIGH, WA JOUBERT PRIMARY, PAARL GIMNASIUM PRIMARY, LABORI HIGH, LA ROCHELLE GIRLS PRIMARY AND LA ROCHELLE GIRLS HIGH SCHOOL AND RETURN. TIMETABLE MORNINGS: 06H00 - 08H00 AFTERNOONS: 13H00 - 15H30 OP.8385591. (2) JEZILE ZAMILE Z ID NO 6410106255081. (3) DISTRICT: BELLVILLE. POSTAL ADDRESS: NY 63, ROOM 10, GUGULETU, 7750. (4) ADDITIONAL AUTHORITY, PERMIT NO. 1790894/5 FROM JEZILE ZAMILE Z (15 X PASSENGERS, DISTRICT: BELLVILLE). (5) 1 X 15 PASSENGERS. (6) THE CONVEYANCE OF TAXI PASSENGERS. (7) AUTHORITY: Permit No. 1790894/5

ADDITIONAL AUTHORITY

1 BELLVILLE - DURBANVILLE

FROM TAXI RANK AT BELLVILLE, LEFT INTO STATION ROAD, RIGHT INTO DURBAN ROAD WHICH BECOMES WILLIE VAN SCHOOR ROAD, LEFT INTO BILL BEZUIDENHOUT ROAD, RIGHT INTO TYGER VALLEY CENTRE, RIGHT INTO OLD OAK ROAD, LEFT INTO DURBANVILLE ROAD, RIGHT INTO WELLINGTON ROAD, LEFT INTO NEW STREET, RIGHT INTO DURBANVILLE TAXI RANK AND RETURN ALONG THE SAME ROUTE. 601 BELLVILLE - WELGEMOED

-----

FROM TAXI RANK AT BELLVILLE, INTO STATION ROAD, RIGHT INTO DURBAN ROAD, LEFT INTO AJ WEST ROAD, LEFT INTO MARKET STREET, RIGHT INTO LANDROS STREET, LEFT INTO VOORTREKKER ROAD, RIGHT INTO LINCOLN AVENUE, LEFT INTO FRANS CONRADIE DRIVE, RIGHT INTO MIKE PIENAAR DRIVE, LEFT AT KARL BREMER TO DROP-OFF AND PICK-UP, LEFT INTO MIKE PIENAAR, INTO JIP DE JAGER DRIVE, RIGHT INTO VAN RIEBEECKHOF ROAD TO WELGEDACHT, WELGEMOED TO DROP-OFF AND PICK-UP ONLY AND RETURN ALONG THE SAME ROUTE. 602 BELLVILLE - WELGEMOED

FROM TAXI RANK AT BELLVILLE, INTO STATION ROAD, RIGHT INTO DURBAN ROAD, LEFT INTO AJ WEST ROAD, LEFT INTO MARKET STREET, RIGHT INTO LANDROS STREET, LEFT INTO VOORTREKKER ROAD, RIGHT INTO LINCOLN AVENUE, LEFT INTO HENDRIK VERVOED ROAD, RIGHT INTO JIP DE JAGER DRIVE, RIGHT INTO VAN RIEBEECKHOF ROAD TO WELGEDACHT, WELGEMOED TO DROP-OFF AND PICK-UP ONLY AND RETURN ALONG THE SAME ROUTE.

124 BELLVILLE - CAPE TOWN

FROM TAXI RANK IN SUID STREET BELLVILLE, RIGHT INTO CHARL MALAN STREET, LEFT INTO VOORTREKKER ROAD, ALONG VOORTREKKER ROAD THROUGH PAROW, GOODWOOD, MAITLAND AND SALT RIVER, INTO RUSSEL STREET, RIGHT INTO SIR LOWRY ROAD, RIGHT INTO OSWALD PIROW STREET TO TOP DECK CAPE TOWN RAILWAY STATION CAPE TOWN AND RETURN ALONG THE SAME ROUTE. (DROP-OFF ONLY) F77 BELLVILLE - MITCHELLS PLAIN FROM TAXI RANK IN BELLVILLE, INTO CHARL MALAN STREET, RIGHT INTO VOORTREKKER ROAD, RIGHT INTO R300, ALONG R300, LEFT INTO AZ BERMAN ROAD, RIGHT INTO IMPERIAL ROAD, RIGHT INTO FIRST AVENUE TO MITCHELLS PLAIN TAXI RANK MITCHELLS PLAIN AND RETURN ALONG THE SAME ROUTE. M42 BELLVILLE - EAST LONDON

FROM BELLVILLE VIA PAARL, WORCESTER, TOUWSRIVER, LAINGSBURG, LEEU GAMKA, BEAUFORT WEST, ABERDEEN, PEARSTON, SOMERSET EAST, COOKHOUSE, ADELAIDE, FORT BEAUFORT, ALICE, MIDDELDRIFT, KEISKAMMAHOEK, KING WILLIAM'S TOWN, BISHO TO EAST LONDON AND RETURN ALONG THE SAME ROUTE. G30 BELLVILLE - UMTATA

FROM TAXI RANK AT BELLVILLE IN CHARL MALAN STREET RIGHT INTO VOORTREKKER STREET LEFT ONTO R300 RIGHT ONTO N1 ALONG N1 PROCEED UNTIL BEAUFORT WEST RIGHT ONTO R61 ALONG R61 AND PROCEED UNTIL ABERDEEN LEFT ONTO R57 AND PROCEED UNTIL GRAAF-REINET RIGHT ONTO R62 ALONG R61 UNTIL TAXI RANK AT UMTATA AND RETURN ALONG THE SAME ROUTE. J23 BELLVILLE - EAST LONDON

FROM BELLVILLE TAXI RANK INTO CHARL MALAN, RIGHT VOORTREKKER ROAD, RIGHT R300, LEFT N2, PROCEED ON N2 PAST SOMERST WEST, GRABOUW, CALEDON, RIVIERSONDEREND, RIVERSDAL, MOSSEL BAY, GEORGE, KNYSNA, PLETTENBERG BAY, HUMANSDORP, PORT ELIZABETH, GRAHAMSTOWN ONTO R72, ALONG R72 TO TAXI RANK IN EAST LONDON AND RETURN ALONG THE SAME ROUTE. U59 BELLVILLE - MOORREESBURG

FROM BELLVILLE STATION TRANSPORT, LEFT INTO BELLRAIL ROAD, RIGHT CHARL MALAN, LEFT INTO VOORTREKKER ROAD, RIGHT INTO DURBAN ROAD, LEFT ONTO N1 OFF - RAMP ONTO N1 PROCEED STRAIGHT ALONG THE N1, RIGHT ONTO N7 OFF - RAMP ONTO THE N7 PROCEED STRAIGHT ALONG THE N7 TO MALMESBURY TO MOORREESBURG AND RETURN ALONG THE SAME ROUTE. K92 BELLVILLE - STELLENBOSCH

FROM BELLVILLE INTERCHANGE LEFT INTO MODDERDAM ROAD, RIGHT INTO VOORTREKKER ROAD, THAT BECOMES STRAND STREET, LEFT INTO LABELLA ROAD, RIGHT INTO BOTTELARY ROAD, RIGHT ONTO R304, JOINS BIRD ROAD, TO TAXI RANK AND RETURN ALONG THE SAME ROUTE. P51 BELLVILLE - LANGA

\_\_\_\_\_

FROM BELLVILLE TAXI RANK, CHARL MALAN STREET, LEFT VOORTREKKER ROAD, LEFT VANGUARD DRIVE, RIGHT TO LANGA TAXI RANK AND RETURN ALONG THE SAME ROUTE. K57 BELLVILLE - LOWER CROSS ROADS

FROM TAXI RANK AT BELLVILLE RIGHT INTO CHARL MALAN STREET RIGHT INTO BELLRAIL ROAD RIGHT INTO MODDERDAM ROAD LEFT INTO BORCHARDS QUARRY ROAD RIGHT INTO NY108 LEFT INTO OWEN ROAD LEFT ONTO M5 DRIVE PROCEED TO PHILLIPI NGULUBE ROAD LEFT SYMPHONY ROAD PROCEED RIGHT STOCK ROAD LEFT NGWEBEBA ROAD AND RETURN THE SAME ROUTE. Q56 BELLVILLE - LOWER CROSS ROADS

FROM BELLVILLE INTERCHANGE MODDERDAM ROAD LEFT STELLENBOSCH ROAD RIGHT TO M171 TO SYMPHONY WAY TURN LEFT NONDLWANA ROAD NTLOYIYA ROAD RIGHT QAQNZI STREET LEFT TO LOWER CROSS ROADS TAXI RANK. P72 BELLVILLE - SAMORA MACHELL

FROM BELLVILLE INTERCHANGE RIGHT INTO BELLRAIL ROAD, ROBERT SOBUKWE ROAD, LEFT INTO BORCHARDS QUARRY, RIGHT MILLER N5, RIGHT NY 6, LEFT NY 108, LEFT NY 1, RIGHT LANSDOWNE LEFT IN DUINEFONTEIN EXTENSION, LEFT INTO VANGUARD DRIVE, LEFT INTO OLIVER TAMBO DRIVE TO RANK AND RETURN ALONG THE SAME ROUTE.

P73 BELLVILLE - GUGULETHU

FROM BELLVILLE INTERCHANGE, RIGHT INTO BELLRAIL ROAD, MODDERDAM ROAD, LEFT BORCHARDS QUARRY, RIGHT NY 5, NY 6, LEFT NY 108, LEFT NY 1 TO GUGULETHU TAXI RANK AND RETURN ALONG THE SAME ROUTE. P54 BELLVILLE - CAPE GATE MALL

FROM BELLVILLE PUBLIC TRANSPORT INTERCHANGE, RIGHT INTO CHARL MALAN LEFT VOORTREKKER RIGHT INTO DURBAN ROAD, RIGHT INTO N1, LEFT INTO OKAVANGO ROAD, RIGHT INTO CAPE GATE CENTRE AND RETURN ALONG THE SAME ROUTE. P55 BELLVILLE - TYGER VALLEY MALL VIA TYGER WATERFRONT

FROM BELLVILLE PUBLIC TRANSPORT INTERCHANGE, LEFT INTO BELLRAIL ROAD, RIGHT INTO CHARL MALAN, LEFT VOORTREKKER ROAD, RIGHT INTO DURBAN ROAD, LEFT INTO BILL BEZUIDENHOUT, RIGHT INTO FRANS CONRADIE, (DROP OFF ONLY AT WOODBRIDGE SHOPPING CENTRE AND TYGER WATERFRONT AREA, RIGHT INTO TYGER VALLEY MALL AND RETURN ALONG THE SAME ROUTE. J33 BELLVILLE - CENTURY CITY VIA N1

FROM BELLVILLE TAXI RANK INTO SOUTH STREET, RIGHT INTO DURBAN ROAD, LEFT ONTO N1 FREEWAY, LEFT INTO SABLE ROAD, RIGHT INTO RATANGA ROAD AND RIGHT INTO CENTURY CITY TAXI RANK AND RETURN ALONG THE SAME ROUTE. F43 BELLVILLE - ATLANTIS

FROM TAXI RANK AT BELLVILLE RAILWAY STATION BELLVILLE, INTO SOUTH ROAD, RIGHT INTO DURBAN ROAD, ALONG DURBAN ROAD WHICH BECOMES WILLIE VAN SCHOOR ROAD, ALONG WILLIE VAN SCHOOR ROAD WHICH BECOMES DURBANVILLE ROAD, ALONG DURBANVILLE ROAD, AT CIRCLE IN DURBANVILLE INTO KOEBERG ROAD, INTO ADDERLEY STREET, INTO R304, ALONG R304 TO ATLANTIS, LEFT INTO REYGERSDAL ROAD, RIGHT INTO WESFLEUR CIRCLE, LEFT INTO TAXI RANK AT WESFLEUR ATLANTIS AND RETURN ALONG THE SAME ROUTE. Q74 BELLVILLE - CERES

\_\_\_\_\_

FROM BELLVILLE TAXI RANK CHARL MALAN ROAD, VOORTREKKER ROAD, R300, N1, KLAPMUTS ROAD TO WELLINGTON ROAD, R303 PAST HERMON, TULBAGH, WOLSELY TO CERES AND RETURN ALONG THE SAME ROUTE. DROP OFF ONLY. N73 BELLVILLE - DU NOON

FROM BELLVILLE TAXI RANK INTO CHARL MALAN LEFT INTO VOORTREKKER RIGHT INTO DURBAN ROAD INTO FRANS CONRADIE INTO MCINTYRE, INTO PLATTEKLOOF ROAD INTO POTSDAM INTO DU NOON TAXI RANK AND RETURN ALONG THE SAME ROUTE. R94 BELLVILLE - ROBERTSON

\_\_\_\_\_

FROM BELLVILLE STATION TRANSPORT INTERCHANGE OFF BELLRAIL ROAD, LEFT INTO BELLRAIL ROAD, RIGHT INTO CHARL MALAN STREET, LEFT INTO VOORTREKKER ROAD, RIGHT INTO DURBAN ROAD (NO PICK UP & DROP OFFS) RIGHT ONTO N1 OFF-RAMP ONTO THE N1 VIA HOOG STREET, LEFT INTO HOOG STREET VIA WORCESTER VIA R60 RIGHT INTO ROBERTSON TAXI RANK AND RETURN ALONG THE SAME ROUTE. H56 BELLVILLE - HERMANUS

FROM TAXI RANK AT BELLVILLE CHARL MALAN STREET RIGHT INTO VOORTREKKER STREET RIGHT INTO R300 LEFT INTO N2 ALONG N2 TO SOMERSET WEST, GRABOUW, BOTRIVER LEFT INTO HAWSTON, ZWELIHLENA HERMANUS TAXI RANK AND RETURN ALONG THE SAME ROUTE.

H57 BELLVILLE - WORCESTER

FROM TAXI RANK AT BELLVILLE LEFT INTO CHARL MALAN STREET RIGHT INTO VOORTREKKER STREET LEFT INTO R300 KUILSRIVER NATIONAL ROAD RIGHT N1 PASS PAARL TILL FIRST ROBOT TILL WORCESTER TURN RIGHT INTO BRANDWEG ROAD ALONG RABIE AVENUE LEFT INTO TULBACH STREET TILL TAXI RANK AT THE CORNER OF BARING AND TULBACH STREET AT WORCESTER AND RETURN ALONG THE SAME ROUTE. K91 BELLVILLE - GEORGE

\_\_\_\_\_

FROM BELLVILLE INTERCHANGE, RIGHT INTO VOORTREKKER ROAD, R300, N2, SOMERSET WEST, GRABOUW, CALEDON, HEIDELBERG, MOSSEL BAY TO GEORGE TAXI RANK AND RETURN ALONG THE SAME ROUTE. T7 BELLVILLE - STERKSPRUIT

FROM BELLVILLE STATION TRANSPORT INTERCHANGE OFF BELLRAIL ROAD, LEFT INTO BELLRAIL ROAD, RIGHT INTO CHARL MALAN STREET, LEFT INTO VOORTREKKER ROAD, RIGHT INTO DURBAN ROAD ( NO PICK UP AND DROP OFFS) RIGHT ONTO N1 OFF-RAMP ONTO THE N1, VIA PAARL, WORCESTER, LAINGSBURG, BEAUFORT WEST, THREE SISTERS, RICHMOND, HANOVER, VENTERSTAD, BURGERSDORP, ALIWAL NORTH TO STERKSPRUIT AND RETURN ALONG THE SAME ROUTE. T11 BELLVILLE - MATATIELE

\_\_\_\_\_

FROM BELLVILLE STATION TRANSPORT INTERCHANGE OFF BELLRAIL ROAD, LEFT INTO BELLRAIL ROAD, RIGHT INTO CHARL MALAN STREET, LEFT INTO VOORTREKKER ROAD, RIGHT INTO DURBAN ROAD, ( NO PICK UP AND DROP OFFS) RIGHT ONTO N1 OFF-RAMP ONTO N1, VIA PAARL, WORCESTER, LAINGSBURG, BEAUFORT WEST, THREE SISTERS, RICHMOND, HANOVER, MIDDELBURG, STEYNSBURG, MOLTENO, DORDRECHT, ELLIOT, UGIE, MACLEAR, MOUNT FLETCHER TO MATATIELE AND RETURN ALONG THE SAME ROUTE. T12 BELLVILLE - CALA

FROM BELLVILLE STATION TRANSPORT INTERCHANGE OFF BELLRAIL ROAD, LEFT INTO BELLRAIL ROAD, RIGHT INTO CHARL MALAN STREET, LEFT INTO VOORTREKKER ROAD, RIGHT INTO DURBAN ROAD, (NO PICK UP AND DROP OFFS) RIGHT ONTO N1 OFF-RAMP ONTO THE N1, VIA PAARL, WORCESTER, LAINGSBURG, BEAUFORT WEST, ABERDEEN, GRAAFF REINET, CRADOCK, TARKASTAD, QUEENSTOWN, LADY FRERE TO CALA AND RETURN ALONG THE SAME ROUTE. T13 BELLVILLE - WILLOWVALE

FROM BELLVILLE STATIONTRANSPORT INTERCHANGE OFF BELLRAIL ROAD, LEFT INTO BELLRAIL ROAD, RIGHT INTO CHARL MALAN STREET, LEFT INTO VOORTREKKER ROAD, RIGHT INTO DURBAN ROAD, (NO PICK UP AND DROP OFFS) RIGHT ONTO N1 OFF-RAMP ONTO THE N1, VIA PAARL, WORCESTER, LAINGSBURG, BEAUFORT WEST, ABERDEEN, GRAAFF REINET, CRADOCK, TARKASTAD, QUEENSTOWN, COFIMVABA, TSOMO, NGQAMKWE, CENTANE TO WILLOWVALE AND RETURN ALONG THE SAME ROUTE.

T3 BELLVILLE - MATATIELE

FROM BELLVILLE STATION TRANSPORT INTERCHANGE OFF BELLRAIL ROAD, LEFT INTO BELLRAIL ROAD, RIGHT INTO CHARL MALAN STREET, LEFT INTO VOORTREKKER ROAD, RIGHT INTO DURBAN ROAD, (NO PICK UP AND DROP OFFS) RIGHT ONTO N1 OFF-RAMP ONTO THE N1 VIA PAARL, WORCESTER, LAINGSBURG, BEAUFORT WEST, ABERDEEN, GRAAFF REINET, MIDDELBURG, STEYNSBURG, MOLTENO,DORDRECHT, INDWE, ELLIOT, UGIE, MACLEAR, MOUNT FLETCHER TO MATATIELE AND RETURN ALONG THE SAME ROUTE. T4 BELLVILLE - MATATIELE

FROM BELLVILLE STATION TRANSPORT INTERCHANGE OFF BELLRAIL ROAD, LEFT INTO BELLRAIL ROAD, RIGHT INTO CHARL MALAN STREET, LEFT INTO VOORTREKKER ROAD, RIGHT INTO DURBAN ROAD, (NO PICK UP AND DROP OFFS) RIGHT ONTO N1 OFF-RAMP ONTO THE N1, VIA PAARL, WORCESTER, LAINGSBURG, BEAUFORT WEST, ABERDEEN, GRAAFF REINET, CRADOCK, TARKASTAD, QUEENSTOWN, LADY FRERE, CALA, ELLIOT, UGIE, MACLEAR, MOUNT FLETCHER TO MATATIELE AND RETURN ALONG THE SAME ROUTE. T5 BELLVILLE - UMTATA

FROM BELLVILLE STATION TRANSPORT INTERCHANGE OFF BELLRAIL ROAD, LEFT INTO BELLRAIL ROAD, RIGHT INTO CHARL MALAN STREET, LEFT INTO VOORTREKKER ROAD, RIGHT INTO DURBAN ROAD, ( NO PICK UP AND DROP OFFS) RIGHT ONTO N1 OFF-RAMP ONTO THE N1, VIA PAARL, WORCESTER, LAINGSBURG, BEAUFORT WEST, ABERDEEN, GRAAFF REINET, MIDDELBURG, STEYNSBURG, CRADOCK, SADA, QUEENSTOWN, LADY FRERE, COFIMVABA, TSOMO, ENGCOBO, DORDRECHT, INDWE, UGIE, MACLEAR, TSOLO, QUMBU, MOUNT FRERE, MOUNT FLETCHER, MATATIELE, KOKSTAD, PEARSTON, ADELAIDE, FORT BEAUFORT, ALICE, PEDDIE, KING WILLIAMSTOWN, EAST LONDON, BUTTERWORTH, CENTANE, IDUTYWA, WILLOWVALE TO UMTATA AND RETURN ALONG THE SAME ROUTE.

#### **T6 BELLVILLE - KING WILLIAMS TOWN**

FROM BELLVILLE STATION TRANSPORT INTERCHANGE OFF BELLRAIL ROAD, LEFT INTO BELLRAIL ROAD, RIGHT INTO CHARL MALAN STREET, LEFT INTO VOORTREKKER ROAD, RIGHT INTO DURBAN ROAD, (NO PICK UP AND DROP OFFS) RIGHT ONTO N1 OFF-RAMP ONTO THE N1, VIA PAARL, WORCESTER, LAINGSBURG, BEAUFORT WEST, ABERDEEN, GRAAFF REINET, CRADOCK, TARKASTAD, QUEENSTOWN, CATHACART, STUTTERHEIM TO KING WILLIAMS TOWN AND RETURN ALONG THE SAME ROUTE. K90 BELLVILLE - KING WILLIAM'S TOWN

FROM BELLVILLE - CHARL MALAN RIGHT VOORTREKKER ROAD LEFT R300 - RIGHT N1 PROCEED OVER N1 PAST PAARL, WORCESTER, DE DOORNS, TOUWSRIVER, LAINGSBURG, BEAUFORT WEST, RIGHT ONTO R61 PAST ABERDEEN, GRAAFF REINET, PROCEED PAST BEDFORD, ADELAIDE, FORT BEAUFORT, PROCEED OVER R63 TURN - LEFT HIGH STREET TO ALICE TAXI RANK. LEFT R63 TO KEISKAMMAHOEK TAXI RANK OPPOSITE POST OFFICE, PROCEED WITH R352 TO TANDALA, LEFT N2. PROCEED ALONG N2 RIGHT TO WELLINGTON STREET TO KING WILLIAM'S TOWN TAXI RANK AND RETURN ALONG THE SAME ROUTE.

**T8 BELLVILLE - LADY FRERE** 

FROM BELLVILLE SATION TRANSPORT INTERCHANGE OFF BELLRAIL ROAD, LEFT INTO BELLRAIL ROAD, RIGHT INTO CHARL MALAN STREET, LEFT INTO VOORTREKKER ROAD, RIGHT INTO DURBAN ROAD, (NO PICK UP AND DROP OFFS) RIGHT ONTO N1 OFF-RAMP ONTO THE N1, VIA PAARL, WORCESTER, LAINGSBURG, BEAUFORT WEST, ABERDEEN, GRAAFF REINET, CRADOCK, TARKASTAD, QUEENSTOWN TO LADY FRERE AND RETURN ALONG THE SAME ROUTE. T10 BELLVILLE - IDUTYWA

FROM BELLVILLE STATION TRANSPORT INTERCHANGE OFF BELLRAIL ROAD, LEFT INTO BELLRAIL ROAD, RIGHT INTO CHARL MALAN STREET, LEFT INTO VOORTREKKER ROAD, RIGHT INTO DURBAN ROAD, (NO PICK UP AND DROP OFFS) RIGHT ONTO N1 OFF-RAMP ONTO THE N1, VIA PAARL, WORCESTER, LAINGSBURG, BEAUFORT WEST, ABERDEEN, GRAAFF REINET, CRADOCK, TARKASTAD, QUEENSTOWN, COFIMVABA, TSOMO, NGQAMAKWE, BUTTERWORTH TO IDUTYWA AND RETURN ALONG THE SAME ROUTE. V89 BELLVILLE - VREDENDAL

FROM BELLVILLE STATION TRANSPORT INTERCHANGE OFF BELLRAIL ROAD, LEFT INTO BELLRAIL ROAD, RIGHT INTO CHARL MALAN STREET, LEFT INTO VOORTREKKER ROAD, RIGHT INTO DURBAN ROAD, (NO PICK UP & DROP OFFS) LEFT ONTO N1 OFF- RAMP ONTO THE N1, PROCEED ALONG THE N1 RIGHT ONTO N7 OFF-RAMP ONTO N7 PROCEED STRAIGHT ALONG THE N7 TOWARDS MALMESBURY, MOORREESBURG, PIKETBERG, CITRUSDAL, CLANWILLIAMS TOWN, KLAWER TO VREDENDAL AND RETURN ALONG THE SAME ROUTE.

U61 BELLVILLE - BONNIEVALE

FROM BELLVILLE STATION TRANSPORT, LEFT INTO BELLRAIL ROAD, RIGHT CHARL MALAN, LEFT INTO VOORTREKKER ROAD, RIGHT INTO DURBAN ROAD, RIGHT ONTO N1 OFF - RAMP ONTO N1 PROCEED STRAIGHT ALONG THE N1 TO PAARL, WORCESTER, ROBERTSON PAST ASHTON TURN RIGHT TO BONNIEVALE AND RETURN ALONG THE SAME ROUTE.

U64 BELLVILLE - DURBAN

FROM BELLVILLE STATION TRANSPORT, LEFT INTO BELLRAIL ROAD, RIGHT CHARL MALAN, LEFT INTO VOORTREKKER ROAD, RIGHT INTO DURBAN ROAD, RIGHT ONTO N1 OFF - RAMP ONTO N1 PROCEED STRAIGHT ALONG THE N1 TO PAARL, WORCESTER, LAINGSBURG, BEAUFORT WEST, RICHMOND, HANOVER, MIDDELBURG, STEYNSBURG, MOLTENO, DODRECHT, INDWE, ELLIOT, UGIE, MACLEAR, MOUNT FLETCHER, MATATIELE, KOKSTAD TO DURBAN AND RETURN ALONG THE SAME ROUTE. T16 BELLVILLE - PORT ELIZABETH

FROM BELLVILLE STATION TRANSPORT INTERCHANGE OFF BELLRAIL ROAD, LEFT INTO BELLRAIL ROAD, RIGHT INTO CHARL MALAN STREET, LEFT INTO VOORTREKKER ROAD,

RIGHT INTO DURBAN ROAD, ( NO PICK UP AND DROP OFFS ) RIGHT ONTO N1 OFF-RAMP ONTO THE N1, VIA PAARL, WORCESTER, ASHTON, SWELLENDAM, HEIDELBERG, GEORGE, KNYSNA, PLETTENBERG BAY TO PORT ELIZABETH AND RETURN ALONG THE SAME ROUTE. T14 BELLVILLE - UMTATA

#### -----

FROM BELLVILLE STATION TRANSPORT INTERCHANGE OFF BELLRAIL ROAD, LEFT INTO BELLRAIL ROAD, RIGHT INTO CHARL MALAN STREET, LEFT INTO VOORTREKKER ROAD, RIGHT INTO DURBAN ROAD, ( NO PICK UP AND DROP OFFS) RIGHT ONTO N1 OFF-RAMP ONTO THE N1, VIA PAARL, WORCESTER, LAINGSBURG, BEAUFORT WEST, ABERDEEN, GRAAFF REINET, CRADOCK, TARKASTAD, QUEENSTOWN, COFIMVABA, TSOMO, NGQAMAKWE, CENTANE, WILLOWVALE, IDUTYWA, ELLIOTDALE, MQANDULI TO UMTATA AND RETURN ALONG THE SAME ROUTE.

N88 BELLVILLE - WORCESTER VIA ASHTON

FROM BELLVILLE INTERCHANGE, VOORTREKKER, RIGHT DURBAN ROAD VIA N1, PAARL, WORCESTER, ROBERTSON, MONTAGUE TO ASHTON TAXI RANK AND RETURN ALONG THE SAME ROUTE.

W96 BELLVILLE - NOMZAMO VIA N2 (R102)

FROM BELLVILLE PUBLIC TRANSPORT INTERCHANGE, RIGHT BELRAIL ROAD, PROCEED STRAIGHT ALONG BELRAIL ROAD, LEFT INTO DE LA HAYE AVENUE, RIGHT INTO STRAND ROAD (R102), WHICH BECOMES VAN RIEBEECK ROAD (R102), PROCEED STRAIGHT ALONG VAN RIEBEECK (R102), WHICH BECOMES OLD MAIN ROAD( 102), LEFT ONTO THE N2, PROCEED STRAIGHT ALONG THE N2, TURN RIGHT INTO HLATHI DRIVE, LEFT INTO MICHAEL STREET, PROCEED STRAIGHT ALONG MICHAEL STREET TO NOMZAMO PUBLIC TRANSPORT INTERCHANGE SITUATED C/O MICHAEL AND MANENGELE ROAD, INTERCHANGE AND RETURN ALONG THE SAME ROUTE, WITH CONDITION THAT NO PASSENGERS BE PICKED UP ALONG THE ROUTE. W97 BELLVILLE - NOMZAMO VIA N2, (R300)

FROM BELLVILLE PUBLIC TRANSPORT INTERCHANGE, RIGHT CHARL MALAN STREET, RIGHT INTO VOORTREKKER ROAD (R102), WHICH BECOME STRAND ROAD (R102), TURN RIGHT ONTO R300) OFF-RAMP ONTO KUILSRIVER ROAD (R300), PROCEED STRAIGHT ALONG KUILS RIVER ROAD (R300), LEFT ONTO THE N2, PROCEED STRAIGHT ALONG THE N2, TURN RIGHT INTO HLATHI DRIVE, LEFT INTO SOLOMON STREET. WHICH BECOMES MICHAEL STREET, PROCEED STRAIGHT ALONG MICHAEL STREET TO NOMZAMO PUBLIC TRANSPORT INTERCHANGE SITUATED C/O MICHAEL AND MANENGELE ROAD, INTERCHANGE AND RETURN ALONG THE SAME ROUTE.

OP.8385602. (2) SANGUINE SHUTTLE SERVICES S ID NO 201536997007. (3) DISTRICT: BELLVILLE. POSTAL ADDRESS: 49 TENNYSON STREET, WINDSOR PARK, KRAAIFONTEIN, 7570 C/O MR G J SPEELMAN P O BOX 328, ELSIES RIVER, 7490. (4) NEW APPLICATION. (5) 1 X 7 PASSENGERS. (6) THE CONVEYANCE OF OTHER. (7) AUTHORITY: CHARTER SERVICE

FROM PICK UP POINTS WITHIN A RADIUS OF 30 KILOMETRES FROM PLACE OF BUSINESS SITUATED AT 49 TENNYSON STREET, WINDSOR PARK, KRAAIFONTEIN TO POINTS WITHIN THE REPUBLIC OF SOUTH AFRICA AND RETURN.

STAFF SERVICE

THE CONVEYANCE OF STAFF OR EMPLOYEES FROM THEIR RESIDENCES IN KRAAIFONTEIN, BRACKENFELL AND DURBANVILLE TO THEIR PLACE OF EMPLOYMENT NETCARE IN KUILSRIVER AND RETURN. TIMETABLE

MORNINGS: 05H00 - 06H30 NIGHT : 19H00 - 21H30

OP.8385603. (2) SANGUINE SHUTTLE SERVICES S ID NO 201536997007. (3) DISTRICT: BELLVILLE. POSTAL ADDRESS: 49 TENNYSON STREET, WINDSOR PARK, KRAAIFONTEIN, 7570 C/O MR G J SPEELMAN P O BOX 328, ELSIES RIVER, 7490. (4) NEW APPLICATION. (5) 1 X 16 PASSENGERS. (6) THE CONVEYANCE OF OTHER. (7) AUTHORITY:

#### CHARTER SERVICE

FROM PICK UP POINTS WITHIN A RADIUS OF 30 KILOMETRES FROM PLACE OF BUSINESS SITUATED AT 49 TENNYSON STREET, WINDSOR PARK, KRAAIFONTEIN TO POINTS WITHIN THE REPUBLIC OF SOUTH AFRICA AND RETURN. STAFF SERVICE

THE CONVEYANCE OF STAFF OR EMPLOYEES FROM THEIR RESIDENCES IN KRAAIFONTEIN, BRACKENFELL AND DURBANVILLE TO THEIR PLACE OF EMPLOYMENT NETCARE IN KUILSRIVER AND RETURN. TIMETABLE

MORNINGS: 05H00 - 06H30 NIGHT : 19H00 - 21H30

OP.8385611. (2) MEHLO PILISWA P ID NO 7308200675080. (3) DISTRICT: BELLVILLE. POSTAL ADDRESS: 14182 LEBOHEM STREET, WALLACEDENE, KRAAIFONTEIN, 7570. (4) NEW APPLICATION. (5) 1 X 16 PASSENGERS. (6) THE CONVEYANCE OF TAXI PASSENGERS. (7) AUTHORITY: 601 BELLVILLE - WELGEMOED

FROM TAXI RANK AT BELLVILLE, INTO STATION ROAD, RIGHT INTO DURBAN ROAD, LEFT INTO AJ WEST ROAD, LEFT INTO MARKET STREET, RIGHT INTO LANDROS STREET, LEFT INTO VOORTREKKER ROAD, RIGHT INTO LINCOLN AVENUE, LEFT INTO FRANS CONRADIE DRIVE, RIGHT INTO MIKE PIENAAR DRIVE, LEFT AT KARL BREMER TO DROP-OFF AND PICK-UP, LEFT INTO MIKE PIENAAR, INTO JIP DE JAGER DRIVE, RIGHT INTO VAN RIEBEECKHOF ROAD TO WELGEDACHT, WELGEMOED TO DROP-OFF AND PICK-UP ONLY AND RETURN ALONG THE SAME ROUTE. 602 BELLVILLE - WELGEMOED

FROM TAXI RANK AT BELLVILLE, INTO STATION ROAD, RIGHT INTO DURBAN ROAD, LEFT INTO AJ WEST ROAD, LEFT INTO MARKET STREET, RIGHT INTO LANDROS STREET, LEFT INTO VOORTREKKER ROAD, RIGHT INTO LINCOLN AVENUE, LEFT INTO HENDRIK VERVOED ROAD, RIGHT INTO JIP DE JAGER DRIVE, RIGHT INTO VAN RIEBEECKHOF ROAD TO WELGEDACHT, WELGEMOED TO DROP-OFF AND PICK-UP ONLY AND RETURN ALONG THE SAME ROUTE. 175 BELLVILLE - EVERSDAL

FROM TAXI RANK IN BELLVILLE, INTO CHARL MALAN STREET, RIGHT INTO VOORTREKKER ROAD, LEFT WITH OLD PAARL ROAD, LEFT INTO BILL BEZUDENHOUT AVENUE, RIGHT INTO SUIKERBOSSIE STREET, LEFT INTO OLD OAK ROAD, RIGHT INTO PANORAMA ROAD, LEFT INTO MOUNTAINVIEW, RIGHT INTO EDELWEIS STREET, RIGHT INTO KENDAL ROAD, RIGHT INTO SONDAL CROSS EVERSDAL ROAD INTO MOPANIE STREET, LEFT INTO BETHANIE STREET, RIGHT INTO VYEBOOM STREET, EVERSDAL AND RETURN AS FOLLOW: RIGHT INTO HEBRON STREET CROSS EVERSDAL ROAD, INTO CHANTELEUR CROSS MOUNTANVIEW INTO PANORAM ROAD CROSS OLD PAARL ROAD, INTO SONNEBLOM STREET, LEFT INTO BILL BEZUIDENHOUT, RIGHT INTO OLD PAARL ROAD, RIGHT INTO VOORTREKKER ROAD, LEFT INTO CHARL MALAN STREET TO TAXI RANK IN BELLVILLE RAILWAY STATION. F77 BELLVILLE - MITCHELLS PLAIN

FROM TAXI RANK IN BELLVILLE, INTO CHARL MALAN STREET, RIGHT INTO VOORTREKKER ROAD, RIGHT INTO R300, ALONG R300, LEFT INTO AZ BERMAN ROAD, RIGHT INTO IMPERIAL ROAD, RIGHT INTO FIRST AVENUE TO MITCHELLS PLAIN TAXI RANK MITCHELLS PLAIN AND RETURN ALONG THE SAME ROUTE. 40 BELLVILLE - WALLACEDENE

FROM TAXI RANK AT BELLVILLE RAILWAY STATION, RIGHT INTO CHARL MALAN STREET, RIGHT INTO VOORTREKKER ROAD, LEFT INTO OLD PAARL ROAD PAST BRACKENFELL, NORTHPINE, SCOTTSDENE TO WALLACEDENE TURN-OFF TO TAXI RANK WALLACEDENE AND RETURN ALONG THE SAME ROUTE. 405 BELLVILLE - BLOEKOMBOS

\_\_\_\_\_

FROM BELLVILLE TAXI RANK BELLVILLE, INTO CHARL MALAN STREET, RIGHT INTO VOORTREKKER ROAD, LEFT INTO OLD PAARL ROAD, RIGHT INTO BOTFONTEIN ROAD, LEFT INTO BOESAK STREET, RIGHT INTO FIRST GATE AT WALLACEDENE, INTO SECOND GATE AT BLOEKOMBOS AND RETURN ALONG THE SAME ROUTE. 1 BELLVILLE - DURBANVILLE

\_\_\_\_\_

FROM TAXI RANK AT BELLVILLE, LEFT INTO STATION ROAD, RIGHT INTO DURBAN ROAD WHICH BECOMES WILLIE VAN SCHOOR ROAD, LEFT INTO BILL BEZUIDENHOUT ROAD, RIGHT INTO TYGER VALLEY CENTRE, RIGHT INTO OLD OAK ROAD, LEFT INTO DURBANVILLE ROAD, RIGHT INTO WELLINGTON ROAD, LEFT INTO NEW STREET, RIGHT INTO DURBANVILLE TAXI RANK AND RETURN ALONG THE SAME ROUTE. 4 BELLVILLE - MOWBRAY

-----

FROM THE TAXI RANK AT BELLVILLE, RIGHT INTO CHARL MALAN STREET, RIGHT INTO BELLRAIL ROAD, RIGHT INTO MODDERDAM ROAD WHICH BECOMES DUINEFONTEIN ROAD, RIGHT INTO KLIPFONTEIN ROAD, ALONG KLIPFONTEIN ROAD WHICH BECOMES DURBAN ROAD TO TAXI RANK AT MOWBRAY RAILWAY STATION AND RETURN ALONG THE SAME ROUTE.

P54 BELLVILLE - CAPE GATE MALL

FROM BELLVILLE PUBLIC TRANSPORT INTERCHANGE, RIGHT INTO CHARL MALAN LEFT VOORTREKKER RIGHT INTO DURBAN ROAD, RIGHT INTO N1, LEFT INTO OKAVANGO ROAD, RIGHT INTO CAPE GATE CENTRE AND RETURN ALONG THE SAME ROUTE. H56 BELLVILLE - HERMANUS

FROM TAXI RANK AT BELLVILLE CHARL MALAN STREET RIGHT INTO VOORTREKKER STREET RIGHT INTO R300 LEFT INTO N2 ALONG N2 TO SOMERSET WEST, GRABOUW, BOTRIVER LEFT INTO HAWSTON, ZWELIHLENA HERMANUS TAXI RANK AND RETURN ALONG THE SAME ROUTE. H57 BELLVILLE - WORCESTER

HOT DELEVILLE - WO

FROM TAXI RANK AT BELLVILLE LEFT INTO CHARL MALAN STREET RIGHT INTO VOORTREKKER STREET LEFT INTO R300 KUILSRIVER NATIONAL ROAD RIGHT N1 PASS PAARL TILL FIRST ROBOT TILL WORCESTER TURN RIGHT INTO BRANDWEG ROAD ALONG RABIE AVENUE LEFT INTO TULBACH STREET TILL TAXI RANK AT THE CORNER OF BARING AND TULBACH STREET AT WORCESTER AND RETURN ALONG THE SAME ROUTE.

OP.8385620. (2) KALA LEWIS L ID NO 5806266064083. (3) DISTRICT: WYNBERG. POSTAL ADDRESS: W584 SITE B, KHAYELITSHA, 7784. (4) ADDITIONAL AUTHORITY, PERMIT NO. 1708264/5 FROM KALA LEWIS L (14 X PASSENGERS, DISTRICT: WYNBERG). (5) 1 X 14 PASSENGERS. (6) THE CONVEYANCE OF TAXI PASSENGERS. (7) AUTHORITY:

Permit No. 1708264/5 ADDITIONAL AUTHORITY

E8 KHAYELITSHA - EAST LONDON

FROM TAXI RANK AT THE TREK GARAGE IN KHAYELITSHA, INTO LANSDOWNE ROAD, LEFT INTO MEW WAY, RIGHT ONTO N2, ALONG N2 TO PORT ELIZABETH, INTO R72, ALONG R72 TO TAXI RANK IN EAST LONDON AND RETURN ALONG THE SAME ROUTE. M39 KHAYELITSHA - EAST LONDON

FROM KHAYELITSHA VIA SOMERSET WEST, SWELLENDAM, RIVERSDALE, GEORGE, KNYSNA, HUMANSDORP, PORT ELIZABETH, GRAHAMSTOWN, PEDDIE, KING WILLIAM'S TOWN TO EAST LONDON AND RETURN SUBJECT TO THE CONDITION THAT NO PERSONS MAY BE PICKED UP ON THE FORWARD JOURNEY AFTER LEAVING KHAYELITSHA AND ON THE RETURN JOURNEY NO PERSONS TO BE PICKED UP AFTER LEAVING EAST LONDON AND NOT SET DOWN BEFORE REACHING KHAYELITSHA. 064 KHAYELITSHA - EAST LONDON

FROM KHAYELITSHA, LEFT INTO MEW WAY, RIGHT ONTO N2, PAST SOMERSET WEST, GRABOUW, CALEDON, SWELLENDAM, RIVERSDALE, GEORGE, KNYSNA, HUMANSDORP, PORT ELIZABETH, GRAHAMSTOWN, FORT BEAUFORT, ALICE, KING WILLIAMS TOWN, MDANTSANE TO EAST LONDON AND RETURN THE SAME ROUTE. M41 KHAYELITSHA - EAST LONDON

FROM KHAYELITSHA VIA PAARL, WORCESTER, TOUWSRIVER, LAINGSBURG, LEEU GAMKA, BEAUFORT WEST, ABERDEEN, PEARSTON, SOMERSET EAST, COOKHOUSE, ADELAIDE, FORT BEAUFORT TO MDALA AND FROM TANDALA TO EAST LONDON VIA KING WILLIAM'S TOWN AND RETURN. SUBJECT TO THE CONDITION THAT NO PERSONS MAY BE PICKED UP ON THE FORWARD JOURNEY AFTER LEAVING KHAYELITSHA AND ON THE RETURN JOURNEY NO PERSONS MAY BE SET DOWN BEFORE REACHING KHAYELITSHA. 536 KHAYELITSHA - UMTATA

FROM THE TREK GARAGE IN LANSDOWNE ROAD KHAYELITSHA, LEFT INTO MEW WAY, LEFT ONTO N2, LEFT ONTO R300, ONTO N1, ALONG N1 UNTIL BEAUFORT WEST, RIGHT INTO R61, ALONG R61 UNTIL UMTATA, R61 BECOMES MAIN ROAD UMTATA TO TAXI RANK IN MAIN ROAD UMTATA AND RETURN ALONG THE SAME ROUTE. 537 KHAYELITSHA - EAST LONDON

FROM THE TREK GARAGE IN LANSDOWNE ROAD KHAYELITSHA, LEFT INTO MEW WAY, LEFT ONTO N2, LEFT ONTO R300, ONTO N1, ALONG N1 UNTIL BEAUFORT WEST, RIGHT INTO R61, ALONG R61 TOWARDS GRAAFF REINETTE, TURN RIGHT TO PORT ELIZABETH, THROUGH JANSENVILLE, SOMERSET EAST, ADELAIDE, FORT BEAUFORT, MADALA, ALICE, KING WILLIAMS TOWN TO EAST LONDON AND RETURN ALONG THE SAME ROUTE. L80 KHAYELITSHA - WILLOWVALE

FROM TAXI RANK AT THE TREK GARAGE IN LANSDOWNE ROAD KHAYELITSHA, LEFT INTO MEW WAY, LEFT ONTO R300, ONTO N1 ALONG N1 TO BEAUFORT WEST, INTO DONKIN STREET, RIGHT INTO VOORTREKKER STREET, INTO R61, ALONG R61 TO ABERDEEN, LEFT ONTO R57 TO GRAAFF REINET, THEN ALONG THE R61 TO QUEENSTOWN, COFIMVABA, TSOMO, NGQAMAKHWE, BUTTERWORTH, IDUTYWA STRAIGHT TO WILLOWVALE AND RETURN.

M44 KHAYELITSHA - MATATIELE

FROM THE TAXI RANK AT THE TREK GARAGE IN LANSDOWNE ROAD KHAYELITSHA, LEFT INTO MEW WAY, LEFT ONTO R300, ONTO N1 ALONG N1 TO BEAUFORT WEST, INTO DONKIN STREET, RIGHT INTO VOORTREKKER STREET, ONTO R61 TO ABERDEEN, LEFT ONTO R57 TO GRAAF REINETT, LEFT ONTO N10 TO MIDDELBURG, LEFT ONTO R58 TO STEYNSBURG, MOLTENO, DORDRECHT, ELLIOT, INDWE, MACLEAR, MOUNT FLETCHER STRAIGHT TO MATATIELE AND RETURN THE SAME ROUTE. O60 KHAYELITSHA - MDANTSANE

\_\_\_\_\_

FROM KHAYELITSHA LEFT INTO MEW WAY, LEFT ONTO R300, RIGHT ONTO N1 ALONG N1 TO BEAUFORT WEST RIGHT ONTO R61 TO ABERDEEN, RIGHT ONTO R63 TO KEISKAMMAHOEK, PROCEED ALONG R352 TO TANDALA, LEFT ONTO N2 TO KING WILLIAMS TOWN, RIGHT INTO WELLINGTON STREET TO TAXI RANK IN KING WILLIAMS TOWN, MDANTSANE AND RETURN THE SAME ROUTE. O61 KHAYELITSHA - MDANTSANE

\_\_\_\_\_

FROM KHAYELITSHA LEFT INTO MEW WAY, RIGHT ONTO N2, PAST SOMERSET WEST, GRABOUW, CALEDON, SWELLENDAM, RIVERSDALE, GEORGE, KNYSNA, HUMANSDORP, PORT ELIZABETH, GRAHAMSTOWN TO FISH RIVER NEAR PEDDIE AND RAY TO KING WILLIAMS TOWN MDANTSANE AND RETURN THE SAME ROUTE. 062 KHAYELITSHA - UMTATA

FROM KHAYELITSHA, LEFT ONTO R300, ONTO N1 ALONG N1 TO BEAUFORT WEST, RIGHT ONTO R61 TOWARDS GRAAF REINET, PEARSTON, THROUGH JANSENVILLE, SOMERSET EAST, ADELAIDE, FORT BEAUFORT, MADALA, ALICE, KING WILLIAMS TOWN, BISHO, KOMGA, BUTTERWORTH, IDUTYWA, UMTATA AND RETURN THE SAME ROUTE. 063 KHAYELITSHA - QUEENSTOWN

FROM KHAYELITSHA, LEFT ONTO R300 ONTO N1, ALONG N1 TO BEAUFORT WEST, RIGHT INTO R61 TOWARDS GRAAF REINET, PEARSTON THROUGH JANSENVILLE, SOMERSET EAST, ADELAIDE, FORT BEAUFORT, TURN LEFT SEYMOUR, SADA, WHITTLESEA, CATHCART, QUEENSTOWN AND RETURN THE SAME ROUTE. F44 KHAYELITSHA - IDUTYWA

FROM TAXI RANK AT TREK GARAGE IN LANSDOWNE ROAD KHAYELITSHA, LEFT INTO MEW WAY, LEFT ONTO N2, ALONG N2 TO R300, ONTO R300 TO N1, ONTO N1 TO WORCESTER, RIGHT ONTO R60 THROUGH ROBERTSON AND ASHTON, RIGHT TO SWELLENDAM, LEFT ONTO N2, ALONG N2 TO COLCHESTER, RIGHT INTO R72 TO EAST LONDON, LEFT ONTO N2 TO IDUTYWA AND RETURN ALONG THE SAME ROUTE. S52 KHAYELITSHA - EAST LONDON

FROM KHAYELITSHA, LEFT INTO LANSDOWNE ROAD, LEFT INTO MEW WAY, LEFT ONTO N2 OFF-RAMP TO THE R300, ONTO THE N1 PROCERED ALONG THE N1 TO BEAYFORT WEST, RIGHT INTO R61 TOWARDS GRAAF REINET, PEARSTON THROUGH JANSENVILLE, SOMERSET EAST, ADELAIDE, ALICE, FORT BEAUFORT, MADALA, KING WILLIAMS TOWN, BISHO, MDANTSANE, EAST LONDON AND RETURN ALONG THE SAME ROUTE.

S74 KHAYELITSHA - TELLE BRIDGE

FROM KHAYELITSHA, LEFT INTO LANSDOWNE ROAD, LEFT INTO MEW WAY, LEFT ONTO N2 OFF-RAMP TO THE R300, ONTO THE N1 PROCEED ALONG THE N1 TO BEAUFORT WEST, THREE SISTERS, RICHMOND, HANOVER, COLESBURG, VENTERSTAD, BURGERSDORP, ALIWAL NORTH, LADY GREY, RIGHT ONTO R393 TO STERKSPRUIT, PALMIET AT TELLE BRIDGE AND RETURN.

W25 KHAYELITSHA - UMTATA

FROM KHAYELITSHA SITE C LONG DISTANCE MINIBUS TAXI RANK, SITUATED OFF SOLOMON TSHUKU AVENUE, LEFT INTO SOLOMON TSHUKU, LEFT INTO JEPHTA K MASEMOLA ROAD, LEFT ONTO MEW WAY, LEFT ONTO N2 OFF-RAMP ONTO THE N2, PROCEED STRAIGHT ALONG THE N2, RIGHT ONTO R300 OFF-RAMP STRAIGHT ONTO THE R300, RIGHT ONTO N1 OFF RAMP, PROCEED STRAIGHT ONTO THE N1 TOWARDS BEAUFORT WEST, ABERDEEN, GRAAFF-REINET, CRADOCK, SADA, QUEENSTOWN, COFIMVABA, TSOMO, BUTTERWORTH, IDUTYWA, CENTANE, WILLOWVALE TO UMTATA AND RETURN ALONG THE SAME ROUTE. W24 KHAYELITSHA - UMTATA

FROM KHAYELITSHA SITE C LONG DISTANCE MINIBUS TAXI RANK, SITUATED OFF SOLOMON TSHUKU AVENUE, LEFT INTO SOLOMON TSHUKU, LEFT INTO JEPHTA K MOSEMELA ROAD, LEFT ONTO MEW WAY, LEFT ONTO N2 OFF-RAMP ONTO THE N2, PROCEED STRAIGHT ALONG THE N2, RIGHT ONTO R300 OFF-RAMP STRAIGHT ONTO THE R300, RIGHT ONTO N1 OFF RAMP, PROCEED STRAIGHT ONTO THE N1 0FF-RAMP, PROCEED STRAIGHT ONTO THE N1 TOWARDS BEAUFORT WEST, ABERDEEN, GRAAFF-REINET, CRADOCK, SADA, QUEENSTOWN, COFIMVABA, ENGCOBO TO UMTATA AND RETURN ALONG THE SAME ROUTE. R30 KHAYELITSHA - UMTATA

FROM KHAYELITHSA LEFT INTO LANSDOWNE ROAD LEFT INTO MEW WAY LEFT ONTO N2 OFF RAMP TO THE R300 ONTO N1 TO BEAUFORT WEST RIGHT ONTO R61 TOWARDS GRAAF REINET, PEARSTON THROUGH JANSENVILLE, SOMERSET EAST, ADELAIDE, ALICE, FORT BEAUFORT, MADALA, KING WILLIAMS TOWN, BISHO, MDANTSANE, EAST LONDON AND RETURN ALONG THE SAME ROUTE. R28 KHAYELITSHA - TSOLO

FROM KHAYELITHSA LEFT INTO LANSDOWNE ROAD LEFT INTO MEW WAY LEFT ONTO N2 OFF RAMP TO THE R300 ONTO N1 TO BEAUFORT WEST RIGHT ONTO R61 TOWARDS GRAAF REINET, PEARSTON THROUGH JANSENVILLE, SOMERSET EAST, ADELAIDE, ALICE, FORT BEAUFORT, MADALA, KING WILLIAMS TOWN, BISHO, MDANTSANE, EAST LONDON AND RETURN ALONG THE SAME ROUTE. S75 KHAYELITSHA - UMTATA

------

FROM KHAYELITSHA, LEFT INTO LANSDOWNE ROAD, LEFT INTO MEW WAY, LEFT ONTO N2 OFF-RAMP TO THE R300, ONTO N1 TO BEAUFORT WEST INTO DONKIN STREET, RIGHT

INTO VOORTREKKER ROAD INTO R61 ALONG R61 TO ABERDEEN, LEFT ONTO R57 TO GRAAFF REINET THEN ALONG THE R61 TO QUEENSTOWN, COFIMVABA, ENGCOBO STRAIGHT TO UMTATA AND RETURN. S39 KHAYELITSHA - UMTATA

FROM KHAYELITSHA, LEFT INTO LANSDOWNE ROAD, LEFT INTO MEW WAY, LEFT ONTO N2 OFFRAMP TO THE R300, ONTO N1 TO BEAUFORT WEST INTO DONKIN STREET, RIGHT INTO VOORTREKKER ROAD INTO R61 ALONG R61 TO ABERDEEN, LEFT ONTO R57 TO GRAAF REINET THEN ALONG THE R61 TO QUEENSTOWN, COFIMVABA, ENGCOBO STRAIGHT TO UMTATA AND RETURN.

J6 KHAYELITSHA - FISH HOEK

FROM SITE C TAXI RANK, TURN LEFT INTO LANSDOWNE ROAD, RIGHT INTO STEVE BIKO ROAD, LEFT TO SWARTKLIP ROAD, RIGHT TO BADEN POWELL DRIVE AROUND TRAFFIC CIRCLE AT PRINCE GEORGE DRIVE, INTO ROYAL ROAD, INTO BEACH ROAD INTO ATLANTIC ROAD MUIZENBERG, LEFT INTO MAIN ROAD TO FISH HOEK MAIN ROAD, LEFT INTO SURRAY, INTO BEACH ROAD, LEFT INTO TAXI RANK AT FISH HOEK STATION AND RETURN FROM TAXI RANK FISH HOEK STATION, RIGHT INTO STATION ROAD AND RIGHT INTO MAIN ROAD TO KHAYELITSHA TRANS VERSING THE SAME ROUTE ON THE RETURN JOURNEY SUBJECT TO THE FOLLOWING CONDITION: NO PICKING UP OF PASSENGERS AFTER LEAVING THE TAXI RANK ON THE FORWARD AND RETURN JOURNEY AND NO RANKING.

E79 KUWAIT - HARARE

FROM TAXI RANK IN SITE C KUWAIT, LEFT INTO SOLOMON TSHUKU STREET, LEFT INTO MAPHONGWANA AVENUE, RIGHT INTO LANSDOWNE ROAD, INTO LUZUKO AND DRIFTSAND, INTO OLD FAURE ROAD, BACK INTO LANSDOWNE ROAD, RIGHT INTO MEW WAY, LEFT INTO PAMA ROAD, RIGHT INTO KUSANA ROAD, RIGHT INTO MAKABENI ROAD, LEFT INTO SPINE ROAD, LEFT INTO NTLAZANE ROAD, RIGHT INTO STEVE BIKO ROAD, LEFT INTO BUKWAYO ROAD, RIGHT INTO NCUMO ROAD, RIGHT INTO FUNZA STREET, INTO KUYASA, INTO WALTER SISULU ROAD, INTO MAKAYA OSCAR MPETHA, INTO TAMBO ROAD, INTO BATANDWA NDONDO ROAD TO HARARE AND RETURN ALONG THE SAME ROUTE. E80 KUWAIT - MAKAZA

FROM TAXI RANK IN SITE C KUWAIT, LEFT INTO SOLOMON TSHUKU STREET, LEFT INTO MAPHONGWANA AVENUE, RIGHT INTO LANSDOWNE ROAD, INTO LUZUKO AND DRIFTSAND, INTO OLD FAURE ROAD, BACK INTO LANSDOWNE ROAD, RIGHT INTO MEW WAY, LEFT INTO PAMA ROAD, RIGHT INTO KUSANA ROAD, RIGHT INTO MAKABENI ROAD, LEFT INTO SPINE ROAD, INTO LWANDLE DRIVE, INTO ALBERTINA SISULU, INTO MONGEZI ROAD, INTO LAWULO, RIGHT INTO LANSDOWNE ROAD, INTO TUTU AVENUE, RIGHT INTO LINDELA ROAD TO MAKAZA AND RETURN ALONG THE SAME ROUTE. E81 KUWAIT - MACASSAR

FROM TAXI RANK IN SITE C KUWAIT, RIGHT INTO SOLOMON TSHUKU STREET, LEFT INTO LANSDOWNE ROAD, RIGHT INTO MEW WAY, LEFT INTO PAMA ROAD, LEFT INTO BONGA DRIVE (M45), INTO SULANI DRIVE, INTO NYATHI AVENUE, INTO LANSDOWNE ROAD, RIGHT INTO FUKUTHA ROAD, INTO CEKECHA ROAD TO MACASSAR AND RETURN ALONG THE SAME ROUTE.

X56 KHAYELITSHA - FISH HOEK VIA BLUEROUTE MALL

FROM SITE C TRANSPORT INTERCHANGE SITUATED IN KHAYELITSHA, TURN LEFT INTO GOVAN MBEKI ROAD, RIGHT INTO STEVE BIKO ROAD, LEFT TO SWARTKLIP ROAD, RIGHT TO BADEN POWELL DRIVE AROUND TRAFFIC CIRCLE AT PRINCE GEORGE DRIVE, INTO ROYAL ROAD, INTO BEACH ROAD, INTO ATLANTIC ROAD MUIZENBERG, RIGHT INTO MAIN ROAD, LEFT INTO STEENBERG ROAD, LEFT ONTO SIMON VAN DER STEL (M3), LEFT INTO TOKAI OFF-RAMP, RIGHT INTO TOKAI ROAD TO EMBAYMENT IN TOKAI ROAD, RIGHT INTO MAIN ROAD TO FISH HOEK MAIN ROAD, LEFT INTO BEACH ROAD, LEFT INTO TAXI RANK AT FISH HOEK STATION AND RETURN FROM TAXI RANK FISH HOEK STATION, RIGHT INTO STATION ROAD AND RIGHT INTO MAIN ROAD. OP.8385629. (2) DUITSJAN CAREL ANN CA CA ID NO 6812250175082. (3) DISTRICT: MOSSELBAAI. POSTAL ADDRESS: 45 LAERJET STREET, HIGH WAY PARK, MOSSEL BAY, 6506. (4) NEW APPLICATION. (5) 1 X 4 PASSENGERS. (6) THE CONVEYANCE OF OTHER. (7) AUTHORITY: STAFF SERVICE

THE CONVEYANCE OF STAFF FROM THEIR RESIDENCES SITUATED IN MOSSEL BAY, ASIA, ACIVIC PARK, EXT 8, KWANONQABA, DA NOVA, GARDEN HILL, HEIEDRAND TO THEIR PLACE OF WORK NAMELY GARDEN ROUTE CASINO, ESKOM AND DANA BAY AND RETURN AS PER TIMETABLE. TIMETABLE

24 HOURS PER DAY.

OP.8385630. (2) DONKLAAN MICHAEL M ID NO 7303066380081. (3) DISTRICT: WYNBERG. POSTAL ADDRESS: 9599 INGWE STREET, LOWER CROSSROARDS, PHILLIPI EAST, 7785. (4) ADDITIONAL AUTHORITY, PERMIT NO. 1814349/3 FROM DONKLAAN MICHAEL M (15 X PASSENGERS, DISTRICT: WYNBERG). (5) 1 X 15 PASSENGERS. (6) THE CONVEYANCE OF TAXI PASSENGERS. (7) AUTHORITY: Permit No. 1814349/3

ADDITIONAL AUTHORITY

420 LANGA - KHAYELITSHA

FROM TAXI RANK IN LANGA, RIGHT INTO WASHINGTON ROAD, RIGHT INTO VANGUARD DRIVE, LEFT INTO SETTLERS WAY FREE WAY, LEFT INTO BORCHARDS QUARRY ROAD, LEFT INTO NY108, LEFT INTO LANSDOWNE ROAD TO TAXI RANK AT KHAYELITSHA AND RETURN ALONG THE SAME ROUTE.

A94 LANGA - NYANGA FROM TAXI RANK IN LANGA, INTO WASHINGTON ROAD, RIGHT INTO VANGUARD DRIVE,

LEFT ONTO N2, LEFT ONTO MODDERDAM ROAD, RIGHT INTO NY1, LEFT INTO NY3A, NY3A BECOMES KOORNHOF ROAD, LEFT INTO EMMS DRIVE TO TAXI RANK AT NYANGA AND RETURN ALONG THE SAME ROUTE. J14 LANGA - NYANGA

FROM TAXI RANK IN WASHINGTON STREET, LANGA, TURN LEFT TO WASHINGTON ROAD, JOIN THE CIRCLE GO STRAIGHT TO THE TRAFFIC LIGHTS AND TURN RIGHT TO VANGUARD DRIVE, CROSS THE TRAFFIC LIGHTS AND TURN LEFT TO JOINT N2, TURN LEFT TO MODDERDAM ROAD REACH THE TRAFFIC LIGHTS, TURN RIGHT TO VALHALLA DRIVE, DRIVE OVER THE BRIDGE AND JOIN NY1. GO ALONG NY1 AND REACH THE FIRST ROBOTS, FROM THE ROBOTS TURN LEFT TO NY108 AND TURN RIGHT TO NY6 AND TURN LEFT TO NY5 AND TURN RIGHT TO NY78, TURN LEFT TO THE ROBOTS THEN TO TERMINUS ROAD, TURN RIGHT TO EMMS DRIVE TURN TURN LEFT TO THE NYANGA TAXI RANK AND RETURN.

D90 LANGA - NYANGA

FROM TAXI RANK AT WASHINGTON STREET LANGA, INTO WASHINGTON STREET, RIGHT INTO VANGUARD DRIVE, LEFT ONTO N2, ALONG N2, LEFT INTO MODDERDAM ROAD, RIGHT INTO VALHALLA DRIVE, INTO NY1, ALONG NY1, LEFT INTO NY3A, INTO KORNHOFF ROAD, LEFT INTO EMMS DRIVE, RIGHT INTO NYANGA TAXI RANK. F19 LANGA - GUGULETU

FROM TAXI RANK IN WASHINGTON STREET LANGA, LEFT INTO WASHINGTON STREET, RIGHT INTO VANGUARD DRIVE, LEFT ONTO N2, ALONG N2, LEFT INTO MODDERDAM ROAD, RIGHT INTO VALHALLA DRIVE, INTO NY1, LEFT INTO NY3A, INTO KOORNHOF ROAD, LEFT INTO EMMS DRIVE TO TAXI RANK IN NYANGA AND RETURN ALONG THE SAME ROUTE. E4 LANGA - HARARI

FROM TAXI RANK IN WASHINGTON STREET LANGA, INTO WASHINGTON STREET, RIGHT INTO VANGUARD DRIVE, LEFT ONTO N2, ALONG N2, RIGHT INTO BORCHARDS QUARRY ROAD, LEFT INTO KLIPFONTEIN ROAD, INTO MAHOVE DRIVE, LEFT INTO LANSDOWNE ROAD, RIGHT INTO SWARTKLIP ROAD, LEFT INTO PAMA ROAD, RIGHT INTO MAKABENI

ROAD, RIGHT INTO NCWADI CRESENT, LEFT INTO SPINE ROAD, LEFT INTO LWANDLE ROAD, RIGHT INTO MONDISI ROAD, TURN AROUND IN MONDISI ROAD, INTO LWANDLE ROAD, RIGHT INTO HLONELA STREET, RIGHT INTO FUNZA STREET, LEFT INTO NCUMO ROAD, LEFT INTO BUKWAYO ROAD HARARI AND RETURN ALONG THE SAME ROUTE. E5 LANGA - MAKHASA

FROM TAXI RANK IN WASHINGTON STREET LANGA, INTO WASHINGTON STREET, RIGHT INTO VANGUARD DRIVE, LEFT ONTO N2, ALONG N2, LEFT INTO OFF-RAMP TO MEW WAY, ALONG MEW WAY, INTO SWARTKLIP ROAD, LEFT INTO PAMA ROAD, LEFT INTO LANSDOWNE ROAD, ALONG LANSDOWNE ROAD, RIGHT INTO HLIKA ROAD, LEFT INTO SISULU ROAD MAKHASA AND RETURN ALONG THE SAME ROUTE. J64 LANGA - DELFT

-----

FROM LANGA TO WASHINGTON, TURN RIGHT TO VANGUARD DRIVE, OVER THE TRAFFIC LIGHT AND TURN LEFT TO JOIN SETTLERS WAY, TURN LEFT TO BORCHARDS QUARRY, TURN RIGHT ALONG BORCHARDS QUARRY DRIVE AND TURN LEFT TO KLIPFONTEIN ROAD TO LANSDOWNE ROAD AND TURN LEFT TO SYMPHONY WAY DRIVE OVER THE BRIDGE JOIN DELFT MAIN ROAD TO THE RANK AND RETURN THE SAME ROUTE. H4 LANGA - KING WILLIAMSTOWN

FROM TAXI RANK LANGA, ALONG WASHINGTON STREET, TURN LEFT ONTO VANGAURD DRIVE, GOODWOOD, N7, TURN LEFT ONTO N1, ALONG N1 TO BEAUFORT WEST, RIGHT ONTO R61, ALONG R61 TO ABERDEEN, LEFT ONTO R57 TO GRAAFF-REINET, RIGHT ONTO R63 TO KEISKAMMAHOEK, PROCEED ALONG R352 TO TANDALA, LEFT ONTO N2 TO KING WILLIAMSTOWN, RIGHT INTO WELLINGTON STREET TO TAXI RANK IN KING WILLIAMSTOWN AND RETURN ALONG THE SAME ROUTE. L64 LANGA - UMTATA

FROM TAXI RANK IN LANGA ALONG WASHINGTON STREET, LEFT INTO VANGUARD DRIVE, LEFT ONTO OFF - RAMP ONTO N1 TOWARDS PAARL, ALONG N1 TO BEAUFORT WEST IN DONKIN STREET, RIGHT INTO VOORTEKKER ROAD ONTO R61 ALONG R61 TO ABERDEEN, LEFT ONTO R57 TO GRAAFF REINET, THEN ALONG R61 TO CRADOCK ALONG R61 TO QUEENSTOWN ALONG R61 THROUGH ST MARKS LEFT INTO MAHALA ROAD INTO COFIMVABA STREET, RIGHT TURN TO TSOMO, NQAMAKWE RIGHT ONTO N2, BUTTERWORTH THROUGH ITDUTYWA TO UMTATA TAXI RANK AND RETURN. C49 LANGA - UMTATA

FROM TAXI RANK IN LANGA, RIGHT INTO WASHINGTON STREET, LEFT INTO VANGUARD DRIVE, LEFT ONTO OFF-RAMP ONTO N1 TOWARD PAARL, ALONG N1 TO BEAUFORT WEST, IN DONKIN STREET, RIGHT INTO VOORTEKKER STREET, INTO R61, ALONG R61 TO ABERDEEN, LEFT ONTO R57 TO GRAAFF REINET, THEN ALONG THE R61 TO CRADOCK, ALONG R61 TO QUEENSTOWN, ALONG R61 THROUGH ST MARKS, LEFT INTO MAHALA ROAD, INTO COFIMVABA STREET, INTO R61 TO UMTATA, LEFT INTO MADELA STREET TO TAXI RANK IN UMTATA AND RETURN ALONG THE SAME ROUTE. C50 LANGA - EAST LONDON

FROM TAXI RANK IN LANGA, RIGHT INTO WASHINGTON STREET, RIGHT INTO VANGUARD DRIVE, LEFT ONTO N2, ALONG N2 TO PORT ELIZABETH, LEFT INTO COMMERCIAL STREET, INTO MATI STREET, RIGHT INTO NTSHENGISA STREET, LEFT INTO NJOLI STREET, INTO TAXI RANK IN NJOLI STREET, BACK INTO N2, ALONG N2 UNTIL M4 TURN-OFF PAST BERLIN, LEFT ONTO M4, INTO MDANTSANE ACCESS, LEFT INTO WOOLWASH STREET, RIGHT ONTO M4 MAIN ROAD WHICH BECOMES AMALINDA STREET, RIGHT INTO M1 WHICH BECOMES OXFORD STREET, ALONG OXFORD STREET TO TAXI RANK IN EAST LONDON AND RETURN ALONG THE SAME ROUTE. D19 LANGA - QUEENSTOWN

-----

FROM TAXI RANK IN LANGA, RIGHT INTO WASHINGTON STREET, LEFT INTO VANGUARD DRIVE, LEFT ONTO OFF-RAMP ONTO N1 TOWARDS PAARL, ALONG N1 TO BEAUFORT WEST, IN DONKIN STREET, RIGHT INTO VOORTEKKER STREET, INTO R61, ALONG R61 TO ABERDEEN, LEFT ONTO R57 TO GRAAFF REINET, THEN ALONG THE R61 TO CRADOCK, ALONG R61 TO QUEENSTOWN, RIGHT INTO ROBERTSON ROAD, RIGHT INTO CALDER STREET TO TAXI RANK IN QUEENSTOWN AND RETURN ALONG THE SAME ROUTE.

#### V58 LANGA - KING WILLIAMS TOWN

FROM LANGA PUBLIC TRANSPORT INTERCHANGE SITUATED OFF WASHINGTON STREET, LEFT INTO WASHINGTON STREET, RIGHT INTO WASHINGTON STREET, WHICH BECOMES WASHINGTON DRIVE, LEFT INTO JAKE GERWELL DRIVE, PROCEED STRAIGHT ALONG JAKE GERWELL DRIVE, LEFT ONTO N1 OFF-RAMP ONTO N1 TO WORCESTER, LAINGSBURG, BEAUFORT WEST RIGHT ONTO R61, ABERDEEN, GRAAFF-REINET, PEARSTON, SOMERSET EAST, COOKHOUSE, BEDFORD, ADELAIDE, BOFOLO, ALICE, MIDDLEDRIFT, DEBENEK, DIMBAZA LEFT TURN TO KEISKAMMAHOEK (DROP OFF ONLY) AT KEISKAMMAHOEK AND RETURN THE SAME ROUTE TO DIMBAZA PROCEED STRAIGHT TO KING WILLIAMS TOWN, RIGHT INTO WELLINGTON STREET TO TAXI RANK IN KING WILLIAMS TOWN AND RETURN ALONG THE SAME ROUTE.

V59 LANGA - JOHANNESBURG

FROM LANGA PUBLIC TRANSPORT INTERCHANGE SITUATED OFF WASHINGTON STREET, LEFT INTO WASHINGTON STREET, RIGHT INTO WASHINGTON STREET, WHICH BECOMES WASHINGTON DRIVE, LEFT INTO JAKE GERWELL DRIVE, PROCEED STRAIGHT ALONG JAKE GERWELL DRIVE, LEFT ONTO N1 OFF-RAMP ONTO N1 TO LAINGSBURG, BEAUFORT WEST STRAIGHT TO THREE SISTERS, N12, VICTORIA WEST, BRITS TOWN, HOPE TOWN, BLOEMHOF, KIMBERLEY, WARRENTON, HOPESTAD, VENTERSDORP, COLESBERG, BLOEMFONTEIN, R29, BRANFORD, TENNISON, VIRGINIA, WELKOM, RUSTENBURG, ODENDAALSRUS, N1 TO KROONSTAD, POTCHEFSTROOM AND STRAIGHT TO JOHANNESBURG AND RETURN ALONG THE SAME ROUTE. V60 LANGA - UMTATA

FROM LANGA PUBLIC TRANSPORT INTERCHANGE SITUATED OFF WASHINGTON STREET, LEFT INTO WASHINGTON STREET, RIGHT INTO WASHINGTON STREET, WHICH BECOMES WASHINGTON DRIVE, LEFT INTO JAKE GERWELL DRIVE, PROCEED STRAIGHT ALONG JAKE GERWELL DRIVE, LEFT ONTO N1 OFF-RAMP ONTO N1 TO BEAUFORT WEST, ABERDEEN, GRAAFF- REINET, CRADOCK, QUEENSTOWN, COFIMVABA, ENGCOBO, TSOMO, NQAMAKWE, BUTTERWORTH, CENTANE, IDUTYWA, WILLOWVALE, ELLIOTSDALE, MQANDULI, PEARSTON, COOKHOUSE, SOMERSET EAST, BEDFORD, ADELAIDE, FORT BEAUFORT, ALICE, MIDDLEDRIFT, KEISKAMMAHOEK, KING WILLIAMS TOWN, EAST LONDON, KOMGA TO UMTATA AND RETURN ALONG THE SAME ROUTE. V61 LANGA - KOKSTAD

FROM LANGA PUBLIC TRANSPORT INTERCHANGE SITUATED OFF WASHINGTON STREET, LEFT INTO WASHINGTON STREET, RIGHT INTO WASHINGTON STREET, WHICH BECOMES WASHINGTON DRIVE, LEFT INTO JAKE GERWELL DRIVE, PROCEED STRAIGHT ALONG JAKE GERWELL DRIVE, LEFT ONTO N1 OFF-RAMP ONTO N1 TO BEAUFORT WEST, MIDDLEBURG, STEYNSBURG, BURGERSDORP, MOLTENO, DORDRECHT, INDWE, ELLIOT, CALA, UGIE, MACLEAR, TSOLO, QUMBU, MOUNT FRERE, MOUNT FLETCHER, UMZIMKHULU, MATATIELE TO KOKSTAD AND RETURN ALONG THE SAME ROUTE. V62 LANGA - MDANTSANE

FROM LANGA PUBLIC TRANSPORT INTERCHANGE SITUATED OFF WASHINGTON STREET, LEFT INTO WASHINGTON STREET, RIGHT INTO WASHINGTON STREET, WHICH BECOMES WASHINGTON DRIVE, RIGHT INTO JAKE GERWELL DRIVE, PROCEED STRAIGHT ALONG JAKE GERWELL DRIVE, LEFT ONTO N2 OFF-RAMP ONTO N2 TO SOMERSET WEST, GRABOUW, CALEDON, SWELLENDAM, RIVERSDALE, GEORGE, KNYSNA, HUMANSDORP, PORT ELIZABETH, GRAHAMSTOWN TO FISH RIVER NEAR PEDDIE AND RAY, KING WILLIAMS TOWN TO MDANTSANE AND RETURN ALONG THE SAME ROUTE.

OP.8385635. (2) SETLOBOKO TSEPISO ISAAC TI ID NO 6912256231085. (3) DISTRICT: BELLVILLE. POSTAL ADDRESS: 18 DULLAR OMAR STREET, FISANTEKRAAL, DURBANVILLE, 7550. (4) ADDITIONAL AUTHORITY, PERMIT NO. 1879451/0 FROM SETLOBOKO TSEPISO ISAAC TI (15 X PASSENGERS, DISTRICT: BELLVILLE). (5) 1 X 15 PASSENGERS. (6) THE CONVEYANCE OF TAXI PASSENGERS. (7) AUTHORITY: Permit No. 1879451/0

ADDITIONAL AUTHORITY

Q74 BELLVILLE - CERES

FROM BELLVILLE TAXI RANK CHARL MALAN ROAD, VOORTREKKER ROAD, R300, N1, KLAPMUTS ROAD TO WELLINGTON ROAD, R303 PAST HERMON, TULBAGH, WOLSELY TO CERES AND RETURN ALONG THE SAME ROUTE. DROP OFF ONLY. R94 BELLVILLE - ROBERTSON

#### \_\_\_\_\_

FROM BELLVILLE STATION TRANSPORT INTERCHANGE OFF BELLRAIL ROAD, LEFT INTO BELLRAIL ROAD, RIGHT INTO CHARL MALAN STREET, LEFT INTO VOORTREKKER ROAD, RIGHT INTO DURBAN ROAD (NO PICK UP & DROP OFFS) RIGHT ONTO N1 OFF-RAMP ONTO THE N1 VIA HOOG STREET, LEFT INTO HOOG STREET VIA WORCESTER VIA R60 RIGHT INTO ROBERTSON TAXI RANK AND RETURN ALONG THE SAME ROUTE. H56 BELLVILLE - HERMANUS

FROM TAXI RANK AT BELLVILLE CHARL MALAN STREET RIGHT INTO VOORTREKKER STREET RIGHT INTO R300 LEFT INTO N2 ALONG N2 TO SOMERSET WEST, GRABOUW, BOTRIVER LEFT INTO HAWSTON, ZWELIHLENA HERMANUS TAXI RANK AND RETURN ALONG THE SAME ROUTE.

H57 BELLVILLE - WORCESTER

FROM TAXI RANK AT BELLVILLE LEFT INTO CHARL MALAN STREET RIGHT INTO VOORTREKKER STREET LEFT INTO R300 KUILSRIVER NATIONAL ROAD RIGHT N1 PASS PAARL TILL FIRST ROBOT TILL WORCESTER TURN RIGHT INTO BRANDWEG ROAD ALONG RABIE AVENUE LEFT INTO TULBACH STREET TILL TAXI RANK AT THE CORNER OF BARING AND TULBACH STREET AT WORCESTER AND RETURN ALONG THE SAME ROUTE. N88 BELLVILLE - WORCESTER VIA ASHTON

FROM BELLVILLE INTERCHANGE, VOORTREKKER, RIGHT DURBAN ROAD VIA N1, PAARL, WORCESTER, ROBERTSON, MONTAGUE TO ASHTON TAXI RANK AND RETURN ALONG THE SAME ROUTE.

K91 BELLVILLE - GEORGE

FROM BELLVILLE INTERCHANGE, RIGHT INTO VOORTREKKER ROAD, R300, N2, SOMERSET WEST, GRABOUW, CALEDON, HEIDELBERG, MOSSEL BAY TO GEORGE TAXI RANK AND RETURN ALONG THE SAME ROUTE. V89 BELLVILLE - VREDENDAL

FROM BELLVILLE STATION TRANSPORT INTERCHANGE OFF BELLRAIL ROAD, LEFT INTO BELLRAIL ROAD, RIGHT INTO CHARL MALAN STREET, LEFT INTO VOORTREKKER ROAD, RIGHT INTO DURBAN ROAD, (NO PICK UP & DROP OFFS) LEFT ONTO N1 OFF- RAMP ONTO THE N1, PROCEED ALONG THE N1 RIGHT ONTO N7 OFF-RAMP ONTO N7 PROCEED STRAIGHT ALONG THE N7 TOWARDS MALMESBURY, MOORREESBURG, PIKETBERG, CITRUSDAL, CLANWILLIAMS TOWN, KLAWER TO VREDENDAL AND RETURN ALONG THE SAME ROUTE.

**R93 BELLVILLE - MALMESBURY** 

FROM BELLVILLE STATION TRANSPORT INTERCHANGE OFF BELLRAIL ROAD, LEFT INTO BELLRAIL ROAD, RIGHT INTO CHARL MALAN STREET LEFT INTO VOORTREKKER ROAD, RIGHT INTO DURBAN ROAD (NO PICK AND DROP OFFS) LEFT ONTO N1 OFF-RAMP ONTO THE N1 PROCEED ALONG THE N1 RIGHT ONTO N7 OFF-RAMP PROCEED STRAIGHT ALONG THE N7 TOWARDS MALMESBURY TAXI RANK AND RETURN ALONG THE SAME ROUTE. U61 BELLVILLE - BONNIEVALE

FROM BELLVILLE STATION TRANSPORT, LEFT INTO BELLRAIL ROAD, RIGHT CHARL MALAN, LEFT INTO VOORTREKKER ROAD, RIGHT INTO DURBAN ROAD, RIGHT ONTO N1 OFF - RAMP ONTO N1 PROCEED STRAIGHT ALONG THE N1 TO PAARL, WORCESTER, ROBERTSON PAST ASHTON TURN RIGHT TO BONNIEVALE AND RETURN ALONG THE SAME ROUTE.

J23 BELLVILLE - EAST LONDON

FROM BELLVILLE TAXI RANK INTO CHARL MALAN, RIGHT VOORTREKKER ROAD, RIGHT R300, LEFT N2, PROCEED ON N2 PAST SOMERST WEST, GRABOUW, CALEDON, RIVIERSONDEREND, RIVERSDAL, MOSSEL BAY, GEORGE, KNYSNA, PLETTENBERG BAY, HUMANSDORP, PORT ELIZABETH, GRAHAMSTOWN ONTO R72, ALONG R72 TO TAXI RANK IN EAST LONDON AND RETURN ALONG THE SAME ROUTE. G30 BELLVILLE - UMTATA

FROM TAXI RANK AT BELLVILLE IN CHARL MALAN STREET RIGHT INTO VOORTREKKER STREET LEFT ONTO R300 RIGHT ONTO N1 ALONG N1 PROCEED UNTIL BEAUFORT WEST RIGHT ONTO R61 ALONG R61 AND PROCEED UNTIL ABERDEEN LEFT ONTO R57 AND PROCEED UNTIL GRAAF-REINET RIGHT ONTO R62 ALONG R61 UNTIL TAXI RANK AT UMTATA AND RETURN ALONG THE SAME ROUTE. M42 BELLVILLE - EAST LONDON

FROM BELLVILLE VIA PAARL, WORCESTER, TOUWSRIVER, LAINGSBURG, LEEU GAMKA, BEAUFORT WEST, ABERDEEN, PEARSTON, SOMERSET EAST, COOKHOUSE, ADELAIDE, FORT BEAUFORT, ALICE, MIDDELDRIFT, KEISKAMMAHOEK, KING WILLIAM'S TOWN, BISHO TO EAST LONDON AND RETURN ALONG THE SAME ROUTE. T7 BELLVILLE - STERKSPRUIT

FROM BELLVILLE STATION TRANSPORT INTERCHANGE OFF BELLRAIL ROAD, LEFT INTO BELLRAIL ROAD, RIGHT INTO CHARL MALAN STREET, LEFT INTO VOORTREKKER ROAD, RIGHT INTO DURBAN ROAD ( NO PICK UP AND DROP OFFS) RIGHT ONTO N1 OFF-RAMP ONTO THE N1, VIA PAARL, WORCESTER, LAINGSBURG, BEAUFORT WEST, THREE SISTERS, RICHMOND, HANOVER, VENTERSTAD, BURGERSDORP, ALIWAL NORTH TO STERKSPRUIT AND RETURN ALONG THE SAME ROUTE. T11 BELLVILLE - MATATIELE

FROM BELLVILLE STATION TRANSPORT INTERCHANGE OFF BELLRAIL ROAD, LEFT INTO BELLRAIL ROAD, RIGHT INTO CHARL MALAN STREET, LEFT INTO VOORTREKKER ROAD, RIGHT INTO DURBAN ROAD, (NO PICK UP AND DROP OFFS) RIGHT ONTO N1 OFF-RAMP ONTO N1, VIA PAARL, WORCESTER, LAINGSBURG, BEAUFORT WEST, THREE SISTERS, RICHMOND, HANOVER, MIDDELBURG, STEYNSBURG, MOLTENO, DORDRECHT, ELLIOT, UGIE, MACLEAR, MOUNT FLETCHER TO MATATIELE AND RETURN ALONG THE SAME ROUTE. T12 BELLVILLE - CALA

FROM BELLVILLE STATION TRANSPORT INTERCHANGE OFF BELLRAIL ROAD, LEFT INTO BELLRAIL ROAD, RIGHT INTO CHARL MALAN STREET, LEFT INTO VOORTREKKER ROAD, RIGHT INTO DURBAN ROAD, (NO PICK UP AND DROP OFFS) RIGHT ONTO N1 OFF-RAMP ONTO THE N1, VIA PAARL, WORCESTER, LAINGSBURG, BEAUFORT WEST, ABERDEEN, GRAAFF REINET, CRADOCK, TARKASTAD, QUEENSTOWN, LADY FRERE TO CALA AND RETURN ALONG THE SAME ROUTE. T13 BELLVILLE - WILLOWVALE

#### ....

FROM BELLVILLE STATIONTRANSPORT INTERCHANGE OFF BELLRAIL ROAD, LEFT INTO BELLRAIL ROAD, RIGHT INTO CHARL MALAN STREET, LEFT INTO VOORTREKKER ROAD, RIGHT INTO DURBAN ROAD, (NO PICK UP AND DROP OFFS) RIGHT ONTO N1 OFF-RAMP ONTO THE N1, VIA PAARL, WORCESTER, LAINGSBURG, BEAUFORT WEST, ABERDEEN, GRAAFF REINET, CRADOCK, TARKASTAD, QUEENSTOWN, COFIMVABA, TSOMO, NGQAMKWE, CENTANE TO WILLOWVALE AND RETURN ALONG THE SAME ROUTE. T3 BELLVILLE - MATATIELE

FROM BELLVILLE STATION TRANSPORT INTERCHANGE OFF BELLRAIL ROAD, LEFT INTO BELLRAIL ROAD, RIGHT INTO CHARL MALAN STREET, LEFT INTO VOORTREKKER ROAD, RIGHT INTO DURBAN ROAD, (NO PICK UP AND DROP OFFS) RIGHT ONTO N1 OFF-RAMP ONTO THE N1 VIA PAARL, WORCESTER, LAINGSBURG, BEAUFORT WEST, ABERDEEN, GRAAFF REINET, MIDDELBURG, STEYNSBURG, MOLTENO,DORDRECHT, INDWE, ELLIOT, UGIE, MACLEAR, MOUNT FLETCHER TO MATATIELE AND RETURN ALONG THE SAME ROUTE. T4 BELLVILLE - MATATIELE

FROM BELLVILLE STATION TRANSPORT INTERCHANGE OFF BELLRAIL ROAD, LEFT INTO BELLRAIL ROAD, RIGHT INTO CHARL MALAN STREET, LEFT INTO VOORTREKKER ROAD, RIGHT INTO DURBAN ROAD, (NO PICK UP AND DROP OFFS) RIGHT ONTO N1 OFF-RAMP ONTO THE N1, VIA PAARL, WORCESTER, LAINGSBURG, BEAUFORT WEST, ABERDEEN, GRAAFF REINET, CRADOCK, TARKASTAD, QUEENSTOWN, LADY FRERE, CALA, ELLIOT, UGIE, MACLEAR, MOUNT FLETCHER TO MATATIELE AND RETURN ALONG THE SAME ROUTE.

## **T5 BELLVILLE - UMTATA**

FROM BELLVILLE STATION TRANSPORT INTERCHANGE OFF BELLRAIL ROAD, LEFT INTO BELLRAIL ROAD, RIGHT INTO CHARL MALAN STREET, LEFT INTO VOORTREKKER ROAD, RIGHT INTO DURBAN ROAD, ( NO PICK UP AND DROP OFFS) RIGHT ONTO N1 OFF-RAMP ONTO THE N1, VIA PAARL, WORCESTER, LAINGSBURG, BEAUFORT WEST, ABERDEEN, GRAAFF REINET, MIDDELBURG, STEYNSBURG, CRADOCK, SADA, QUEENSTOWN, LADY FRERE, COFIMVABA, TSOMO, ENGCOBO, DORDRECHT, INDWE, UGIE, MACLEAR, TSOLO, QUMBU, MOUNT FRERE, MOUNT FLETCHER, MATATIELE, KOKSTAD, PEARSTON, ADELAIDE, FORT BEAUFORT, ALICE, PEDDIE, KING WILLIAMSTOWN, EAST LONDON, BUTTERWORTH, CENTANE, IDUTYWA, WILLOWVALE TO UMTATA AND RETURN ALONG THE SAME ROUTE. T6 BELLVILLE - KING WILLIAMS TOWN

FROM BELLVILLE STATION TRANSPORT INTERCHANGE OFF BELLRAIL ROAD, LEFT INTO BELLRAIL ROAD, RIGHT INTO CHARL MALAN STREET, LEFT INTO VOORTREKKER ROAD, RIGHT INTO DURBAN ROAD, (NO PICK UP AND DROP OFFS) RIGHT ONTO N1 OFF-RAMP ONTO THE N1, VIA PAARL, WORCESTER, LAINGSBURG, BEAUFORT WEST, ABERDEEN, GRAAFF REINET, CRADOCK, TARKASTAD, QUEENSTOWN, CATHACART, STUTTERHEIM TO KING WILLIAMS TOWN AND RETURN ALONG THE SAME ROUTE. T8 BELLVILLE - LADY FRERE

FROM BELLVILLE SATION TRANSPORT INTERCHANGE OFF BELLRAIL ROAD, LEFT INTO BELLRAIL ROAD, RIGHT INTO CHARL MALAN STREET, LEFT INTO VOORTREKKER ROAD, RIGHT INTO DURBAN ROAD, (NO PICK UP AND DROP OFFS) RIGHT ONTO N1 OFF-RAMP ONTO THE N1, VIA PAARL, WORCESTER, LAINGSBURG, BEAUFORT WEST, ABERDEEN, GRAAFF REINET, CRADOCK, TARKASTAD, QUEENSTOWN TO LADY FRERE AND RETURN ALONG THE SAME ROUTE. T10 BELLVILLE - IDUTYWA

-----

FROM BELLVILLE STATION TRANSPORT INTERCHANGE OFF BELLRAIL ROAD, LEFT INTO BELLRAIL ROAD, RIGHT INTO CHARL MALAN STREET, LEFT INTO VOORTREKKER ROAD, RIGHT INTO DURBAN ROAD, (NO PICK UP AND DROP OFFS) RIGHT ONTO N1 OFF-RAMP ONTO THE N1, VIA PAARL, WORCESTER, LAINGSBURG, BEAUFORT WEST, ABERDEEN, GRAAFF REINET, CRADOCK, TARKASTAD, QUEENSTOWN, COFIMVABA, TSOMO, NGQAMAKWE, BUTTERWORTH TO IDUTYWA AND RETURN ALONG THE SAME ROUTE. T16 BELLVILLE - PORT ELIZABETH

FROM BELLVILLE STATION TRANSPORT INTERCHANGE OFF BELLRAIL ROAD, LEFT INTO BELLRAIL ROAD, RIGHT INTO CHARL MALAN STREET, LEFT INTO VOORTREKKER ROAD, RIGHT INTO DURBAN ROAD, ( NO PICK UP AND DROP OFFS ) RIGHT ONTO N1 OFF-RAMP ONTO THE N1, VIA PAARL, WORCESTER, ASHTON, SWELLENDAM, HEIDELBERG, GEORGE, KNYSNA, PLETTENBERG BAY TO PORT ELIZABETH AND RETURN ALONG THE SAME ROUTE. T14 BELLVILLE - UMTATA

FROM BELLVILLE STATION TRANSPORT INTERCHANGE OFF BELLRAIL ROAD, LEFT INTO BELLRAIL ROAD, RIGHT INTO CHARL MALAN STREET, LEFT INTO VOORTREKKER ROAD, RIGHT INTO DURBAN ROAD, ( NO PICK UP AND DROP OFFS) RIGHT ONTO N1 OFF-RAMP ONTO THE N1, VIA PAARL, WORCESTER, LAINGSBURG, BEAUFORT WEST, ABERDEEN, GRAAFF REINET, CRADOCK, TARKASTAD, QUEENSTOWN, COFIMVABA, TSOMO, NGQAMAKWE, CENTANE, WILLOWVALE, IDUTYWA, ELLIOTDALE, MQANDULI TO UMTATA AND RETURN ALONG THE SAME ROUTE. T13 BELLVILLE - WILLOWVALE

FROM BELLVILLE STATIONTRANSPORT INTERCHANGE OFF BELLRAIL ROAD, LEFT INTO BELLRAIL ROAD, RIGHT INTO CHARL MALAN STREET, LEFT INTO VOORTREKKER ROAD, RIGHT INTO DURBAN ROAD, (NO PICK UP AND DROP OFFS) RIGHT ONTO N1 OFF-RAMP ONTO THE N1, VIA PAARL, WORCESTER, LAINGSBURG, BEAUFORT WEST, ABERDEEN, GRAAFF REINET, CRADOCK, TARKASTAD, QUEENSTOWN, COFIMVABA, TSOMO, NGQAMKWE, CENTANE TO WILLOWVALE AND RETURN ALONG THE SAME ROUTE. OP.8385662. (2) TIWANE ZUKILE Z ID NO 7609056010086. (3) DISTRICT: MOSSELBAAI. POSTAL ADDRESS: 4880 SNEWBERRY STREET, ASLA PARK, MOSSEL BAY, 6500. (4) NEW APPLICATION. (5) 1 X 15 PASSENGERS. (6) THE CONVEYANCE OF OTHER. (7) AUTHORITY: X43 MOSSEL BAY - THEMBALETHU

FROM MOSSEL BAY LONG DISTANCE TAXI RANK RIGHT IN POWRIE STREET, RIGHT IN MONTAQUE STREET RIGHT IN CHURCH STREET LEFT IN GEORGE ROAD RIGHT IN LOUIS FOURIE ROAD LEFT IN LINK ROAD RIGHT ONTO THE N2 TO THEMBALETHU TAXI RANK AND RETURN ON THE SAME ROUTE. W84 MOSSEL BAY - PORT ELIZABETH (NORWICH RANK)

FROM MOSSEL BAY TAXI RANK JOIN N2 VIA GEORGE SMALL TOWNS AND VILLAGE / FARMS VIA WILDERNESS VIA SEDGEFIELD VIA KNYSNA VIA PLETTENBERG BAY VIA TSITSIKAMA VIA HUMANSDORP TO PORT ELIZABETH (NORWICH RANK) AND RETURN. P96 MOSSEL BAY - STERKSPRUIT

I SO MODDEL BAT - C

FROM MOSSEL BAY TAXI RANK STAND JOIN N2 PROCEED STRAIGHT TURN LEFT TO JOIN N9 PROCEED STRAIGHT UNIONDALE, WILLOWMORE, ABERDEEN, GRAAFF REINET, MIDDELBURG, TURN LEFT JOIN R61 TO STEYNSBURG PROCEED STRAIGHT AND TURN LEFT BURGERSDORP, ALIWAL NORTH, TURN LEFT LADY GREY TURN LEFT TO STERKSPRUIT AND RETURN ALONG THE SAME ROUTE. X54 MOSSEL BAY - NJOLI

\_\_\_\_\_

FROM MOSSEL BAY TAXI RANK INTO MARSH STREET TURN RIGHT INLOUIS FOURIE ROAD TURN LEFT IN LINK ROAD TURN RIGHT ONTO THE N2 VIA GEORGE, VIA WILDERNESS, VIA SEDGEFIELD, KNYSNA, VIA PLETTENBERG BAY VIA TSITSIKAMMA, VIA HUMANSDORP VIA JEFFREYS BAY, TO NJOLI TAXI RANK AND RETURN BACK ALONG THE SAME ROUTE. X55 MOSSEL BAY - BEAUFORT WEST

X33 MOSSEL DAT - DEF

FROM MOSSEL BAY TAXI RANK TURN RIGHT IN LOUIS FOURIE ROAD, JOIN THE R328 VIA BRANDWACHT VIA RUITER BOS VIA OUDTSHOORN, VIA DYSSEL DORP VIA DE RUST TO BEAUFORT WEST AND RETURN BACK ALONG THE SAME ROUTE. U35 MOSSEL BAY - LADY FRERE

FROM KWA NONQABA TAXI RANK IN MOSSEL BAY VIA N2 VIA GEORGE VIA UNIONDALE VIA WILLOWMORE VIA ABERDEEN VIA GRAAF - REINET VIA CRADOCK VIA TARKASTAD VIA QUEENSTOWN TO LADY FRERE AND RETURN ALONG THE SAME ROUTE. J9 MOSSELBAAI - OUDTSHOORN

FROM MOSSEL BAY TAXI RANK TURN RIGHT INTO MARSH STREET TURN RIGHT LOUIS FOURIE ROAD CROSS ROBINSEN PASS TURN RIGHT INTO VOORTREKKER STREET LEFT INTO ADDERLEY STREET LEFT INTO BOND STREET PROCEED UNTIL UNIE PLEIN TAXI RANK OUDTSHOORN AND RETURN ALONG THE SAME ROUTE. I58 MOSSELBAAI - GEORGE

\_\_\_\_\_

FROM MARLIN STREET LEFT INTO BILL JEFFREY AVENUE RIGHT LOUIS FOURIE ROAD RIGHT ONTO N2 PROCEED TO KLEIN BRAKRIVER PROCEED TO GROOT BRAKRIVER PROCEED TO BLANCO TO GEORGE TO PACALTSDORP AND ALONG THE SAME ROUTE TO MOSSEL BAY. N2 MOSSEL BAY - UMTATA

FROM MOSSEL BAY TAXI RANK MAYIXHALE STREET, KWANONQABA RANK, LEFT IN LOUIS FOURIE ROAD, LEFT INTO LINK ROAD ONTO N2 OFF-RAMP, VIA GEORGE AIRPORT (MR347), JOIN TR101 TO BLANCO AND PROCEED WITH N9, UNIONDALE, WILLOWMORE, ABERDEEN, GRAAFF-REINETTE, TURN RIGHT TO CRADOCK, TARKASTAD, QUEENSTOWN, COFIMVABA, ENGCOBO, UMTATA AND RETURN SUBJECT TO THE CONDITION THAT NO PASSENGERS ARE TO BE PICKED UP AFTER LEAVING MOSSEL BAY AND ON THE RETURN JOURNEY THAT NO PASSENGERS TO BE SET DOWN BEFORE REACHING MOSSEL BAY. X48 MOSSEL BAY - ENGCOBO

FROM KWANONQABA TAXI RANK, MAYIXHALE STREET, LEFT IN LOUIS FOURIE ROAD,

LEFT INTO LINK ROAD ONTO THE N2 OFF-RAMP, VIA GEORGE AIRPORT (MR347), JOIN TR101 TO BLANCO AND PROCEED WITH N9 VIA UNIONALE, VIA ABERDEEN VIA GRAAF -REINETTE TURN RIGHT TO CRADOCK VIA TARKASTAD VIA QEEUNSTOWN, COFIMVABA TO ENGCOBO AND RETURN WITH THE SAME ROUTE. V28 MOSSEL BAY - MITCHELL'S PLAIN

FROM MOSSEL BAY LONG DISTANCE TAXI RANK JOIN N2 VIA SWELLENDAM VIA HEIDELBERG VIA CALEDON VIA GRABOUW VIA SOMERSET WEST TO MITCHELL'S PLAIN LONG DISTANCE TAXI RANK AND RETURN ALONG THE SAME ROUTE. T62 MOSSEL BAY - KHAYELITSHA SITE C LONG DISTANCE

FROM MOSSEL BAY TAXI RANK VIA N2 VIA RIVERSDALE VIA SWELLENDAM VIA HEIDELBERG VIA RIVIERSONDEREND VIA CALEDON VIA GRABOUW VIA SOMERSET WEST TO KHAYELITSHA LONG DISTANCE TAXI RANK (KUWAIT) AND RETURN. U11 MOSSEL BAY - KNYSNA

FROM MOSSEL BAY LONG DISTANCE TAXI RANK VIA GROOT BRAKRIVIER VIA GEORGE VIA WILDERNESS VIA SEDGEFIELD TO KNYSNA TAXI RANK AND RETURN ALONG THE SAME ROUTE.

U10 MOSSEL BAY - UMTATA

FROM MOSSEL BAY LONG DISTANCE TAXI RANK VIA GEORGE VIA KNYSNA VIA PLETTENBERG BAY VIA HUMANSDORP VIA JEFFREY'S BAY VIA PORT ELIZABETH VIA GRAHAMS TOWN VIA PEDDIE VIA KING WILLIAMSTOWN VIA KOMGA VIA BUTTERWORTH TO UMTATA TAXI RANK AND RETURN ALONG THE SAME ROUTE. W86 MOSSEL BAY - KHAYELITSHA

FROM MOSSEL BAY VIA RIVERSDALE VIA HEIDELBERG, VIA SWELLENDAM TURN RIGHT TO ROBERTSON, VIA WORCESTER TURN LEFT TO N1 PAARL, VIA KRAAIFONTEIN, TURN LEFT TO R300 AND TURN LEFT TO N2, TO KHAYELITSHA AND RETURN. U52 MOSSEL BAY - LUSIKISIKI

FROM MOSSEL BAY LONG DISTANCE TAXI RANK VIA BLANCO, VIA UNIONDALE VIA ABERDEEN VIA GRAAF - REINET VIA CRADOCK VIA QUEENSTOWN VIA COMFIMVABA VIA ENGCOBO VIA UMTATA TO LUSIKISIKI TAXI RANK AND RETURN ALONG THE SAME ROUTE. O75 MOSSEL BAY - LUSIKISIKI

FROM MOSSEL BAY TAXI RANK VIA N2 VIA GEORGE VIA KNYSNA VIA PLETTENBERG BAY VIA HUMANSDORP VIA PORT ELIZABETH VIA KING WILLIAMS TOWN VIA UMTATA TO LUSIKISIKI LONG DISTANCE RANK AND RETURN ALONG THE SAME ROUTE. U40 MOSSEL BAY - NOUPOORT

-----

FROM KWA NONQABA TAXI RANK IN MOSSEL BAY VIA N2 VIA GEORGE VIA UNIONDALE VIA WILLOWMORE VIA GRAAF - REINET VIA MIDDLEBURG CAPE TO NOUPOORT AND RETURN ALONG THE SAME ROUTE. MOSSEL BAY - KIMBERLY

\_\_\_\_\_

FROM MOSSEL BAY VIA OUDTSHOORN VIS BEAUFORT WEST VIA VICTORIA WEST VIA BRITZTOWN VIA STYDENBERG WEG VIA HOPETOWN TO KIMBERLY AND RETURN BACK ALONG THE SAME ROUTE.

OP.8385665. (2) MFEKETHO KHAYALETHU K ID NO 8606046020083. (3) DISTRICT: MOSSELBAAI. POSTAL ADDRESS: 5015 GUBAYO STREET, ASLA PARK, MOSSEL BAY, 6500. (4) NEW APPLICATION. (5) 1 X 15 PASSENGERS. (6) THE CONVEYANCE OF OTHER. (7) AUTHORITY: 858 MOSSEL BAY - MOSSEL BAY

FROM THE TAXI RANK IN MOSSEL BAY TO POINTS WITHIN THE MUNICIPAL AREA OF MOSSEL BAY AND RETURN. X43 MOSSEL BAY - THEMBALETHU

FROM MOSSEL BAY LONG DISTANCE TAXI RANK RIGHT IN POWRIE STREET, RIGHT IN MONTAQUE STREET RIGHT IN CHURCH STREET LEFT IN GEORGE ROAD RIGHT IN LOUIS

FOURIE ROAD LEFT IN LINK ROAD RIGHT ONTO THE N2 TO THEMBALETHU TAXI RANK AND RETURN ON THE SAME ROUTE. W84 MOSSEL BAY - PORT ELIZABETH (NORWICH RANK)

FROM MOSSEL BAY TAXI RANK JOIN N2 VIA GEORGE SMALL TOWNS AND VILLAGE / FARMS VIA WILDERNESS VIA SEDGEFIELD VIA KNYSNA VIA PLETTENBERG BAY VIA TSITSIKAMA VIA HUMANSDORP TO PORT ELIZABETH (NORWICH RANK) AND RETURN. P96 MOSSEL BAY - STERKSPRUIT

P90 MUSSEL BAT - STERP

FROM MOSSEL BAY TAXI RANK STAND JOIN N2 PROCEED STRAIGHT TURN LEFT TO JOIN N9 PROCEED STRAIGHT UNIONDALE, WILLOWMORE, ABERDEEN, GRAAFF REINET, MIDDELBURG, TURN LEFT JOIN R61 TO STEYNSBURG PROCEED STRAIGHT AND TURN LEFT BURGERSDORP, ALIWAL NORTH, TURN LEFT LADY GREY TURN LEFT TO STERKSPRUIT AND RETURN ALONG THE SAME ROUTE. X54 MOSSEL BAY - NJOLI

AG4 MOOGEL BAT

FROM MOSSEL BAY TAXI RANK INTO MARSH STREET TURN RIGHT INLOUIS FOURIE ROAD TURN LEFT IN LINK ROAD TURN RIGHT ONTO THE N2 VIA GEORGE, VIA WILDERNESS, VIA SEDGEFIELD, KNYSNA, VIA PLETTENBERG BAY VIA TSITSIKAMMA, VIA HUMANSDORP VIA JEFFREYS BAY, TO NJOLI TAXI RANK AND RETURN BACK ALONG THE SAME ROUTE.

X55 MOSSEL BAY - BEAUFORT WEST

FROM MOSSEL BAY TAXI RANK TURN RIGHT IN LOUIS FOURIE ROAD, JOIN THE R328 VIA BRANDWACHT VIA RUITER BOS VIA OUDTSHOORN, VIA DYSSEL DORP VIA DE RUST TO BEAUFORT WEST AND RETURN BACK ALONG THE SAME ROUTE. U35 MOSSEL BAY - LADY FRERE

FROM KWA NONQABA TAXI RANK IN MOSSEL BAY VIA N2 VIA GEORGE VIA UNIONDALE VIA WILLOWMORE VIA ABERDEEN VIA GRAAF - REINET VIA CRADOCK VIA TARKASTAD VIA QUEENSTOWN TO LADY FRERE AND RETURN ALONG THE SAME ROUTE. J9 MOSSELBAAI - OUDTSHOORN

FROM MOSSEL BAY TAXI RANK TURN RIGHT INTO MARSH STREET TURN RIGHT LOUIS FOURIE ROAD CROSS ROBINSEN PASS TURN RIGHT INTO VOORTREKKER STREET LEFT INTO ADDERLEY STREET LEFT INTO BOND STREET PROCEED UNTIL UNIE PLEIN TAXI RANK OUDTSHOORN AND RETURN ALONG THE SAME ROUTE. I58 MOSSELBAAI - GEORGE

FROM MARLIN STREET LEFT INTO BILL JEFFREY AVENUE RIGHT LOUIS FOURIE ROAD RIGHT ONTO N2 PROCEED TO KLEIN BRAKRIVER PROCEED TO GROOT BRAKRIVER PROCEED TO BLANCO TO GEORGE TO PACALTSDORP AND ALONG THE SAME ROUTE TO MOSSEL BAY. N2 MOSSEL BAY - UMTATA

FROM MOSSEL BAY TAXI RANK MAYIXHALE STREET, KWANONQABA RANK, LEFT IN LOUIS FOURIE ROAD, LEFT INTO LINK ROAD ONTO N2 OFF-RAMP, VIA GEORGE AIRPORT (MR347), JOIN TR101 TO BLANCO AND PROCEED WITH N9, UNIONDALE, WILLOWMORE, ABERDEEN, GRAAFF-REINETTE, TURN RIGHT TO CRADOCK, TARKASTAD, QUEENSTOWN, COFIMVABA, ENGCOBO, UMTATA AND RETURN SUBJECT TO THE CONDITION THAT NO PASSENGERS ARE TO BE PICKED UP AFTER LEAVING MOSSEL BAY AND ON THE RETURN JOURNEY THAT NO PASSENGERS TO BE SET DOWN BEFORE REACHING MOSSEL BAY. X48 MOSSEL BAY - ENGCOBO

FROM KWANONQABA TAXI RANK, MAYIXHALE STREET, LEFT IN LOUIS FOURIE ROAD, LEFT INTO LINK ROAD ONTO THE N2 OFF-RAMP, VIA GEORGE AIRPORT (MR347), JOIN TR101 TO BLANCO AND PROCEED WITH N9 VIA UNIONALE, VIA ABERDEEN VIA GRAAF -REINETTE TURN RIGHT TO CRADOCK VIA TARKASTAD VIA QEEUNSTOWN, COFIMVABA TO ENGCOBO AND RETURN WITH THE SAME ROUTE. V28 MOSSEL BAY - MITCHELL'S PLAIN

FROM MOSSEL BAY LONG DISTANCE TAXI RANK JOIN N2 VIA SWELLENDAM VIA

HEIDELBERG VIA CALEDON VIA GRABOUW VIA SOMERSET WEST TO MITCHELL'S PLAIN LONG DISTANCE TAXI RANK AND RETURN ALONG THE SAME ROUTE. T62 MOSSEL BAY - KHAYELITSHA SITE C LONG DISTANCE

FROM MOSSEL BAY TAXI RANK VIA N2 VIA RIVERSDALE VIA SWELLENDAM VIA HEIDELBERG VIA RIVIERSONDEREND VIA CALEDON VIA GRABOUW VIA SOMERSET WEST TO KHAYELITSHA LONG DISTANCE TAXI RANK (KUWAIT) AND RETURN. U11 MOSSEL BAY - KNYSNA

FROM MOSSEL BAY LONG DISTANCE TAXI RANK VIA GROOT BRAKRIVIER VIA GEORGE VIA WILDERNESS VIA SEDGEFIELD TO KNYSNA TAXI RANK AND RETURN ALONG THE SAME ROUTE.

U10 MOSSEL BAY - UMTATA

FROM MOSSEL BAY LONG DISTANCE TAXI RANK VIA GEORGE VIA KNYSNA VIA PLETTENBERG BAY VIA HUMANSDORP VIA JEFFREY'S BAY VIA PORT ELIZABETH VIA GRAHAMS TOWN VIA PEDDIE VIA KING WILLIAMSTOWN VIA KOMGA VIA BUTTERWORTH TO UMTATA TAXI RANK AND RETURN ALONG THE SAME ROUTE. W86 MOSSEL BAY - KHAYELITSHA

FROM MOSSEL BAY VIA RIVERSDALE VIA HEIDELBERG, VIA SWELLENDAM TURN RIGHT TO ROBERTSON, VIA WORCESTER TURN LEFT TO N1 PAARL, VIA KRAAIFONTEIN, TURN LEFT TO R300 AND TURN LEFT TO N2, TO KHAYELITSHA AND RETURN. U52 MOSSEL BAY - LUSIKISIKI

FROM MOSSEL BAY LONG DISTANCE TAXI RANK VIA BLANCO, VIA UNIONDALE VIA ABERDEEN VIA GRAAF - REINET VIA CRADOCK VIA QUEENSTOWN VIA COMFIMVABA VIA ENGCOBO VIA UMTATA TO LUSIKISIKI TAXI RANK AND RETURN ALONG THE SAME ROUTE. O75 MOSSEL BAY - LUSIKISIKI

FROM MOSSEL BAY TAXI RANK VIA N2 VIA GEORGE VIA KNYSNA VIA PLETTENBERG BAY VIA HUMANSDORP VIA PORT ELIZABETH VIA KING WILLIAMS TOWN VIA UMTATA TO LUSIKISIKI LONG DISTANCE RANK AND RETURN ALONG THE SAME ROUTE. U40 MOSSEL BAY - NOUPOORT

FROM KWA NONQABA TAXI RANK IN MOSSEL BAY VIA N2 VIA GEORGE VIA UNIONDALE VIA WILLOWMORE VIA GRAAF - REINET VIA MIDDLEBURG CAPE TO NOUPOORT AND RETURN ALONG THE SAME ROUTE.

OP.8385687. (2) FUNISELO MTHANDABUZO M ID NO 4707125549085. (3) DISTRICT: WYNBERG. POSTAL ADDRESS: 2247 MNYAMANZI STREET, PHILIPPI, 7750. (4) NEW APPLICATION. (5) 1 X 16 PASSENGERS. (6) THE CONVEYANCE OF TAXI PASSENGERS. (7) AUTHORITY: J81 LOWER CROSS ROADS - TOP DECK CAPE TOWN RAILWAY STATION, CAPE TOWN

FROM LOWER CROSS ROADS, LUZUKO DRIVE INTO MGXWANGI DRIVE, TURN RIGHT INTO NO NAME ROAD, TURN LEFT INTO SYMPHONY WAY, TURN RIGHT INTO HAZELDENE ROAD, TURN LEFT INTO LANSDOWNE ROAD, TURN RIGHT INTO DUINEFONTEIN ROAD, TURN LEFT INTO KLIPFONTEIN ROAD, TURN RIGHT INTO MAIN ROAD MOWBRAY, OBSERVATORY, SALT RIVER, TURN RIGHT INTO OSWALD PIROW, TURN LEFT INTO TOP DECK TAXI RANK, CAPE TOWN RAILWAY STATION, CAPE TOWN AND RETURN ALONG THE SAME ROUTE. DEFINITION

THE NATIONAL LAND TRANSPORT ACT (ACT NO.5 OF 2009) CONTAINS THE FOLLOWING DEFINITION OF A "MINIBUS-TAXI TYPE SERVICE" MEANS AN UNSCHEDULED PUBLIC TRANSPORT SERVICE OPERATED ON A SPECIFIC ROUTE OR ROUTES, OR WHERE APPLICABLE, WITHIN A PARTICULAR AREA, BY MEANS OF A MOTOR CAR, MINIBUS OR MIDIBUS.

V78 NYANGA - EAST LONDON

FROM NYANGA CENTRAL MINIBUS TAXI TERMINUS SITUATED AT THE CORNER OF EMMS DRIVE, RIGHT INTO EMMS DRIVE, LEFT INTO TERMINUS ROAD, LEFT INTO GREAT DUTCH STREET, WHICH BECOMES NTLANGANO CRESCENT STRAIGHT INTO BORCHERDS QUARRY ROAD, RIGHT ONTO THE N2 PROCEED STRAIGHT ALONG THE N2 TO GRABOUW, CALEDON, SWELLENDAM, RIVIERSONDEREND, MOSSEL BAY, GEORGE, KNYSNA, PORT ELIZABETH, PORT ALFRED, GRAHAMSTOWN, PEDDIE TO EAST LONDON AND RETURN ALONG THE SAME ROUTE.

V79 NYANGA - EAST LONDON

FROM NYANGA CENTRAL MINIBUS TAXI TERMINUS SITUATED AT THE CORNER OF EMMS DRIVE, RIGHT INTO EMMS DRIVE, LEFT INTO TERMINUS ROAD, LEFT INTO GREAT DUTCH STREET, WHICH BECOMES NTLANGANO CRESCENT STRAIGHT INTO BORCHERDS QUARRY ROAD, RIGHT ONTO THE N2 TURN LEFT INTO R300 PROCEED STRAIGHT ALONG THE R300, RIGHT ONTO N1 OFF-RAMP ONTO THE N1 TOWARDS PAARL, WORCESTER, ASHTON, SWELLENDAM, HEIDELBERG, GEORGE, KNYSNA, PLETTENBERG BAY,PORT ELIZABETH, PORT ALFRED TO EAST LONDON AND RETURN ALONG THE SAME ROUTE. V80 NYANGA - MATATIELE

FROM NYANGA CENTRAL MINIBUS TAXI TERMINUS SITUATED AT THE CORNER OF EMMS DRIVE, RIGHT INTO EMMS DRIVE, LEFT INTO TERMINUS ROAD, LEFT INTO GREAT DUTCH STREET, WHICH BECOMES NTLANGANO CRESCENT STRAIGHT INTO BORCHERDS QUARRY ROAD, RIGHT ONTO THE N2 TURN LEFT INTO R300 PROCEED STRAIGHT ALONG THE R300, RIGHT ONTO N1 OFF-RAMP ONTO THE N1 TOWARDS PAARL, WORCESTER, LAINGSBURG, BEAUFORT WEST, ABERDEEN, GRAAFF-REINET, MIDDLEBURG, STEYNSBERG, MOLTENO, DORDRECHT, INDWE, ELLIOT, UGIE, MACLEAR, MOUNT FLETCHER TO MATATIELE AND RETURN ALONG THE SAME ROUTE. V81 NYANGA - MATATIELE

FROM NYANGA CENTRAL MINIBUS TAXI TERMINUS SITUATED AT THE CORNER OF EMMS DRIVE, RIGHT INTO EMMS DRIVE, LEFT INTO TERMINUS ROAD, LEFT INTO GREAT DUTCH STREET, WHICH BECOMES NTLANGANO CRESCENT STRAIGHT INTO BORCHERDS QUARRY ROAD, RIGHT ONTO THE N2 TURN LEFT INTO R300 PROCEED STRAIGHT ALONG THE R300, RIGHT ONTO N1 OFF-RAMP ONTO THE N1 TOWARDS PAARL, WORCESTER, LAINGSBURG, BEAUFORT WEST, ABERDEEN, GRAAFF-REINET, CRADOCK, TARKASTAD, QUEENSTOWN, LADY FRERE, CALLA, ELLIOT, UGIE, MACLEAR, MOUNT FLETCHER TO MATATIELE AND RETURN ALONG THE SAME ROUTE. V82 NYANGA - KEISKAMMAHOEK

FROM NYANGA CENTRAL MINIBUS TAXI TERMINUS SITUATED AT THE CORNER OF EMMS DRIVE, RIGHT INTO EMMS DRIVE, LEFT INTO TERMINUS ROAD, LEFT INTO GREAT DUTCH STREET, WHICH BECOMES NTLANGANO CRESCENT STRAIGHT INTO BORCHERDS QUARRY ROAD, RIGHT ONTO THE N2 TURN LEFT INTO R300 PROCEED STRAIGHT ALONG THE R300, RIGHT ONTO N1 OFF-RAMP ONTO THE N1 TOWARDS PAARL, WORCESTER, LAINGSBURG, BEAUFORT WEST, ABERDEEN, GRAAFF-REINET, PEARSTON, COOKHOUSE, FORT BEAUFORT, ALICE, PEDDIE TO KEISKAMMAHOEK AND RETURN ALONG THE SAME ROUTE.

V83 NYANGA - CALA

FROM NYANGA CENTRAL MINIBUS TAXI TERMINUS SITUATED AT THE CORNER OF EMMS DRIVE, RIGHT INTO EMMS DRIVE, LEFT INTO TERMINUS ROAD, LEFT INTO GREAT DUTCH STREET, WHICH BECOMES NTLANGANO CRESCENT STRAIGHT INTO BORCHERDS QUARRY ROAD, RIGHT ONTO THE N2 TURN LEFT INTO R300 PROCEED STRAIGHT ALONG THE R300, RIGHT ONTO N1 OFF-RAMP ONTO THE N1 TOWARDS PAARL, WORCESTER, LAINGSBURG, BEAUFORT WEST, ABERDEEN, GRAAFF-REINET, CRADOCK, TARKASTAD, QUEENSTOWN, LADY FRERE TO CALA AND RETURN ALONG THE SAME ROUTE. V84 NYANGA - UMTATA

FROM NYANGA CENTRAL MINIBUS TAXI TERMINUS SITUATED AT THE CORNER OF EMMS DRIVE, RIGHT INTO EMMS DRIVE, LEFT INTO TERMINUS ROAD, LEFT INTO GREAT DUTCH STREET, WHICH BECOMES NTLANGANO CRESCENT STRAIGHT INTO BORCHERDS QUARRY ROAD, RIGHT ONTO THE N2 TURN LEFT INTO R300 PROCEED STRAIGHT ALONG THE R300, RIGHT ONTO N1 OFF-RAMP ONTO THE N1 TOWARDS PAARL, WORCESTER, LAINGSBURG, BEAUFORT WEST, ABERDEEN, GRAAFF-REINET, CRADOCK, TARKASTAD, QUEENSTOWN, COFIMVABA, TSOMO, NGQAMAKWE, BUTTERWORTH, CENTANE, IDUTYWA, ELLIOTSDALE, MQANDULI TO UMTATA AND RETURN ALONG THE SAME ROUTE.

# V85 NYANGA - WILLOWVALE

FROM NYANGA CENTRAL MINIBUS TAXI TERMINUS SITUATED AT THE CORNER OF EMMS DRIVE, RIGHT INTO EMMS DRIVE, LEFT INTO TERMINUS ROAD, LEFT INTO GREAT DUTCH STREET, WHICH BECOMES NTLANGANO CRESCENT STRAIGHT INTO BORCHERDS QUARRY ROAD, RIGHT ONTO THE N2 TURN LEFT INTO R300 PROCEED STRAIGHT ALONG THE R300, RIGHT ONTO N1 OFF-RAMP ONTO THE N1 TOWARDS PAARL, WORCESTER, LAINGSBURG, BEAUFORT WEST, ABERDEEN, GRAAFF-REINET, CRADOCK, TARKASTAD, QUEENSTOWN, COFIMVABA, TSOMO, NGQAMAKWE, BUTTERWORTH, CENTANE TO WILLOWVALE AND RETURN ALONG THE SAME ROUTE. V86 NYANGA - UMTATA

FROM NYANGA CENTRAL MINIBUS TAXI TERMINUS SITUATED AT THE CORNER OF EMMS DRIVE, RIGHT INTO EMMS DRIVE, LEFT INTO TERMINUS ROAD, LEFT INTO GREAT DUTCH STREET, WHICH BECOMES NTLANGANO CRESCENT STRAIGHT INTO BORCHERDS QUARRY ROAD, RIGHT ONTO THE N2 TURN LEFT INTO R300 PROCEED STRAIGHT ALONG THE R300, RIGHT ONTO N1 OFF-RAMP ONTO THE N1 TOWARDS PAARL, WORCESTER, LAINGSBURG, BEAUFORT WEST, ABERDEEN, GRAAFF-REINET, MIDDLEBURG, STEYNSBURG, THREE SISTERS, HANOVER, COLESBURG, BURGERSDORP, ALIWAL NORTH, STERKSPRUIT, CRADOCK, SADA, QUEENSTOWN, LADY FRERE, COFIMVABA, TSOMO, ENGCOBO, DORDRECHT, INDWE, UGIE, MACLEAR, TSOLO, QUMBU, MOUNT FRERE, MOUNT FLETCHER, MATATIELE, KOKSTAD, PEARSTON, ADELAIDE, FORT BEAUFORT, ALICE, PEDDIE, KING WILLIAMS TOWN, EAST LONDON, BUTTERWORTH, CENTANE, IDUTYWA, WILLOWVALE TO UMTATA AND RETURN ALONG THE SAME ROUTE.

CENTANE, IDUTYWA, WILLOWVALE TO UMTATA AND RETURN ALONG THE SAME ROUTE. V87 NYANGA - TELLE BRIDGE

FROM NYANGA CENTRAL MINIBUS TAXI TERMINUS SITUATED AT THE CORNER OF EMMS DRIVE, RIGHT INTO EMMS DRIVE, LEFT INTO TERMINUS ROAD, LEFT INTO GREAT DUTCH STREET, WHICH BECOMES NTLANGANO CRESCENT STRAIGHT INTO BORCHERDS QUARRY ROAD, RIGHT ONTO THE N2 TURN LEFT INTO R300 PROCEED STRAIGHT ALONG THE R300, RIGHT ONTO N1 OFF-RAMP ONTO THE N1 TOWARDS PAARL, WORCESTER, LAINGSBURG, BEAUFORT WEST, THREE SISTERS, RICHMOND, HANOVER, COLESBURG, VENTERSTAD, BURGERSDORP, ALIWAL NORTH, STERKSPRUIT TO TELLE BRIDGE AND RETURN ALONG THE SAME ROUTE. V88 NYANGA - BHIZANA

FROM NYANGA CENTRAL MINIBUS TAXI TERMINUS SITUATED AT THE CORNER OF EMMS DRIVE, RIGHT INTO EMMS DRIVE, LEFT INTO TERMINUS ROAD, LEFT INTO GREAT DUTCH STREET, WHICH BECOMES NTLANGANO CRESCENT STRAIGHT INTO BORCHERDS QUARRY ROAD, RIGHT ONTO THE N2 TURN LEFT INTO R300 PROCEED STRAIGHT ALONG THE R300, RIGHT ONTO N1 OFF-RAMP ONTO THE N1 TOWARDS PAARL, WORCESTER, LAINGSBURG, BEAUFORT WEST, ABERDEEN, GRAAFF-REINET, CRADOCK, TARKASTAD, QUEENSTOWN, COFIMVABA, ENGCOBO, UMTATA, QUMBU, MOUNT FRERE, MOUNT FLETCHER, MOUNT AYLIFF TO BHIZANA AND RETURN ALONG THE SAME ROUTE. V51 NYANGA - PORT ELIZABETH

FROM NYANGA CENTRAL MINIBUS TAXI TERMINUS SITUATED AT THE CORNER OF EMMS DRIVE, RIGHT INTO EMMS DRIVE, LEFT INTO TERMINUS ROAD, LEFT INTO GREAT DUTCH STREET, WHICH BECOMES NTLANGANO CRESCENT STRAIGHT INTO BORCHERDS QUARRY ROAD, RIGHT ONTO THE N2 PROCEED STRAIGHT ALONG THE N2 TO RIVIERSONDEREND, SWELLENDAM, HEIDELBERG, RIVERSDALE, GEORGE, KNYSNA, PLETTENBERG BAY TO PORT ELIZABETH AND RETURN ALONG THE SAME ROUTE. C60 NYANGA - MATATIELE

FROM THE TAXI RANK IN NYANGA, INTO SITHANDDATU DRIVE, LEFT INTO ZWELITSHA DRIVE, LEFT INTO MILLER ROAD, RIGHT INTO OWEN ROAD, RIGHT INTO KLIPFONTEIN ROAD, LEFT INTO QUARRY ROAD, RIGHT INTO SETTLERS WAY (N2), LEFT ONTO R300, RIGHT ONTO N1, ALONG N1 TO HANOVER, LEFT ONTO N10 TO MIDDELBURG, LEFT ONTO R58 TO MATATIELE AND RETURN ALONG THE SAME ROUTE. S91 NYANGA - TSOLO

FROM THE TAXI RANK IN NYANGA, INTO SITHANDATHU AVENUE, LEFT INTO ZWELITSHA

DRIVE, LEFT INTO MILLER ROAD, RIGHT INTO OWEN ROAD, RIGHT INTO KLIPFONTEIN ROAD, LEFT INTO BORCHERDS QUARRY ROAD LEFT INTO SETTLERS WAY ONTO N2, LEFT ONTO R300 RIGHT ONTO N1 ALONG THE N1 TO BEAUFORT WEST, RIGHT ONTO R61 LEFT ONTO N9 TO GRAAFF REINET ALONG N9 TO MIDDELBURG RIGHT AT R56 TO STEYNSBURG ALONG R56 TO INDWE VIA MACLEAR ALONG R56 TO TSOLO AND RETURN ALONG THE SAME ROUTE.

A53 NYANGA - UMTATA

FROM THE TAXI RANK IN NYANGA, INTO SITHANDDATU DRIVE, LEFT INTO ZWELITSHA DRIVE, LEFT INTO MILLER ROAD, RIGHT INTO OWEN ROAD, RIGHT INTO KLIPFONTEIN ROAD, LEFT INTO QUARRY ROAD, RIGHT INTO SETTLERS WAY (N2), LEFT ONTO R300, RIGHT ONTO N1, ALONG N1 TO BEAUFORT WEST, RIGHT ONTO R61, ALONG R61 TO ABERDEEN, LEFT ONTO R57 TO GRAAF-REINET, RIGHT ONTO R61 TO TAXI RANK IN UMTATA AND RETURN ALONG THE SAME ROUTE. A54 NYANGA - TELLE BRIDGE

FROM THE TAXI RANK IN NYANGA, INTO SITHANDDATU DRIVE, LEFT INTO ZWELITSHA DRIVE, LEFT INTO MILLER ROAD, RIGHT INTO OWEN ROAD, RIGHT INTO KLIPFONTEIN ROAD, LEFT INTO QUARRY ROAD, RIGHT INTO SETTLERS WAY (N2), LEFT ONTO R300, RIGHT ONTO N1, ALONG N1 TO COLESBERG, RIGHT ONTO R58 TO LADY GREY, RIGHT ONTO R393 TO STERKSPRUIT ONTO PALMIET AT TELLE BRIDGE AND RETURN ALONG THE SAME ROUTE.

T34 NYANGA - EAST LONDON

FROM THE TAXI RANK IN NYANGA, INTO SITHANDATHU AVENUE, LEFT INTO NLANGANO CRESCENT, INTO BORCHERDS QUARRY ROAD, RIGHT INTO SETTLERS WAY (N2) ALONG N2 TO PORT ELIZABETH INTO GRAHAMSTOWN, SETTLERS WAY, BACK TO N2 ALONG N2 INTO PEDDIE IN KING WILLIAMS TOWN INTO MDANTSANE INTO EAST LONDON AND RETURN ALONG THE SAME ROUTE.

T33 NYANGA - PORT ELIZABETH

FROM THE TAXI RANK IN NYANGA, INTO SITHANDATHU AVENUE, LEFT INTO NTLANGANO CRESCENT, INTO BORCHERDS QUARRY ROAD, RIGHT INTO SETTLERS WAY (N2) VIA GRABOUW VIA CALEDON ALONG N2 INTO RIVIERSENDEREND INTO SWELLENDAM INTO RIVERSDALE VIA MOSSEL BAY BACK TO N2 VIA GEORGE BACK TO N2 INTO UITENHAGE TO PORT ELIZABETH AND RETURN ALONG THE SAME ROUTE T32 NYANGA - ELLIOTDALE (XHORHA)

\_\_\_\_\_

FROM THE TAXI RANK IN NYANGA, INTO SITHANDATHU AVENUE, LEFT INTO NTLANGANO CRESCENT, INTO BORCHERDS QUARRY ROAD, RIGHT INTO SETTLERS WAY, LEFT ONTO N2, LEFT ONTO R300, RIGHT ONTO N1 ALONG N1 TO BEAUFORT WEST, RIGHT ONTO R61, LEFT ONTO N9 TO GRAAFF - REINET, RIGHT ONTO N10 TO CRADOCK, FROM N10 RIGHT ONTO R61 TO TARKASTAD RIGHT ONTO N6 TO QUEENSTOWN INTO CATHCART ROAD, RIGHT INTO R61 TO COFIMVABA RIGHT TO TSOMO INTO NGQAMAKHWE TO NDABAKAZI LEFT ONTO N2 TO B UTTERWORTH INTO IDUTYWA ALONG N2 RIGHT INTO VIEDGESVILLE INTO MQUANDULI TO ELLIOTDALE AND RETURN ALONG THE SAME ROUTE T31 NYANGA - BHIZANA

\_\_\_\_\_

FROM THE TAXI RANK IN NYANGA, INTO SITHANDATHU AVENUE, LEFT INTO NTLANGANO CRESCENT, INTO BORCHERDS QUARRY ROAD, RIGHT INTO SETTLERS WAY, LEFT ONTO N2, LEFT ONTO R300, RIGHT ONTO N1 ALONG N1 TO BEAUFORT WEST, RIGHT ONTO R61, LEFT ONTO N9 GRAAFF - REINET, RIGHT ONTO N10 TO CRADOCK, FROM N10 RIGHT ONTO R61 TO UMTATA, LEFT ONTO N2 TO MOUNT AYLIFF RIGHT ONTO R61 TO BHIZANA AND RETURN ALONG THE SAME ROUTE. T27 NYANGA - TSOLO

-----

FROM THE TAXI RANK NYANGA, INTO SITHANDATHU AVENUE, LEFT INTO NTLANGANO CRESCENT, INTO BORCHERDS QUARRY ROAD, RIGHT INTO SETTLERS WAY, LEFT ONTO N2, LEFT ONTO R300, RIGHT ONTO N1 ALONG N1 TO BEAUFORT WEST, RIGHT INTO R61, LEFT ONTO N9 TO GRAAFF - REINET ALONG N9 ONTO R56 TO STEYNSBURG INTO MOLTENO, INTO DODRECHT, INTO INDWE, INTO UGIE INTO MCLEAR TO TSOLO AND RETURN ALONG THE SAME ROUTE.

## **T28 NYANGA - LUSIKISIKI**

FROM THE TAXI RANK IN NYANGA, INTO SITHANDATHU AVENUE, LEFT INTO NTLANGANO CRESCENT, INTO BORCHERDS QUARRY ROAD, RIGHT INTO SETTLERS WAY, LEFT ONTO N2, LEFT ONTO R300, RIGHT ONTO N1 ALONG N1 TO BEAUFORT WEST, RIGHT ONTO R61, LEFT ONTO N9 TO GRAAFF - REINET, RIGHT ONTO N10 TO CRADOCK, FROM N10 RIGHT ONTO R61 TO TARKASTAD RIGHT ONTO N6 TO QUEENSTOWN INTO CATHCART RIGHT INTO COFIMVABE INTO ENGCOBO INTO UMTATA, LEFT INTO N2 TO QUMBU, INTO MOUNT FLETCHER, INTO FLAGSTAFF TO LUSISKISIKI AND RETURN ALONG THE SAME ROUTE. T29 NYANGA - PORT ST. JOHNS

FROM THE TAXI RANK IN NYANGA, INTO SITHANDATHU AVENUE, LEFT INTO NTLANGANO CRESCENT, INTO BORCHERDS QUARRY ROAD, RIGHT INTO SETTLERS WAY, LEFT INTO R300, RIGHT ONTO N1 ALONG N1 TO BEAUFORT WEST, RIGHT INTO R61, LEFT ONTO N9 TO GRAAF - REINET, RIGHT INTO N10 TO CRADOCK, FROM N10 RIGHT INTO R61 TO TARKASTAD RIGHT ONTO N6 TO QUEENSTOWN INTO CATHCART ROAD, RIGHT INTO R61 TO COFIMVABA INTO ENGCOBO INTO UMTATA INTO BANDINGVILLE INTO LIBODE VIA NTLAZA TO PORT ST.JOHNS AND RETURN ALONG THE SAME ROUTE. T30 NYANGA - COFFI BAY

FROM THE TAXI RANK IN NYANGA, INTO SITHANDU AVENUE, LEFT INTO NTLANGANO CRESCENT, INTO BORCHERDS QUARRY ROAD, RIGHT INTO SETTLERS WAY, LEFT ONTO N2, LEFT ONTO R300, RIGHT ONTO N1 ALONG N1 TO BEAUFORT WEST, RIGHT INTO R61 LEFT ONTO N9 TO GRAAFF - REINET, RIGHT ONTO N10 TO CRADOCK, FROM N10 RIGHT INTO R61 TO TARKASTAD RIGHT ONTO N6 TO QUEENSTOWN INTO CATHCART ROAD, RIGHT INTO COFIMVABA, INTO ENGCOBO INTO UMTATA LEFT INTO N2 LEFT INTO VIEDGERSVILLE ROAD TO MQUANDULI TO COFFI BAY AND RETURN ALONG THE SAME ROUTE.

A56 NYANGA - EAST LONDON

FROM THE TAXI RANK IN NYANGA, INTO SITHANDDATU DRIVE, LEFT INTO ZWELITSHA DRIVE, LEFT INTO MILLER ROAD, RIGHT INTO OWEN ROAD, RIGHT INTO KLIPFONTEIN ROAD, LEFT INTO QUARRY ROAD, RIGHT INTO SETTLERS WAY (N2), ALONG N2 TO EAST LONDON AND RETURN ALONG THE SAME ROUTE. A55 NYANGA - KING WILLIAMSTOWN

FROM THE TAXI RANK IN NYANGA, INTO SITHANDDATU DRIVE, LEFT INTO ZWELITSHA DRIVE, LEFT INTO MILLER ROAD, RIGHT INTO OWEN ROAD, RIGHT INTO KLIPFONTEIN ROAD, LEFT INTO QUARRY ROAD, RIGHT INTO SETTLERS WAY (N2), LEFT ONTO R300, RIGHT ONTO N1, ALONG N1 TO BEAUFORT WEST, RIGHT ONTO R61, ALONG R61 TO ABERDEEN, LEFT ONTO R57 TO GRAAF-REINET, RIGHT ONTO R63 TO KEISKAMMAHOEK, PROCEED ALONG R352 TO TANDALA, LEFT ONTO N2 TO KING WILLIAMS TOWN, RIGHT INTO WELLINGTON STREET TO TAXI RANK IN KING WILLIAMS TOWN AND RETURN ALONG THE SAME ROUTE.

OP.8385688. (2) FUNISELO MTHANDABUZO M ID NO 4707125549085. (3) DISTRICT: KUILSRIVIER. POSTAL ADDRESS: 2247 MNYAMANZI STREET, PHILIPPI, 7750. (4) NEW APPLICATION. (5) 1 X 16 PASSENGERS. (6) THE CONVEYANCE OF TAXI PASSENGERS. (7) AUTHORITY: L68 SUBURBAN BLISS - ATHLONE

FROM TAXI RANK SITUATED AT SUBURBAN BLISS, LEFT INTO SYMPHONY ROAD, RIGHT INTO HINDLE ROAD, RIGHT ONTO R300, RIGHT ONTO N2 ALONG N2, LEFT INTO BORCHARDS QUARRY ROAD, RIGHT INTO NY108, INTO KLIPFONTEIN ROAD, LEFT INTO OLD KLIPFONTEIN ROAD TO INTERCHANGE ALONG THE RAILWAY STATION ATHLONE AND RETURN ALONG THE ROUTE SUBJECT TO THE CONDITION THAT NO PASSENGERS ARE LOADED IN DELFT & MAIN ROAD AFTER THE VEHICLE LEAVES SUBURBAN BLISS RANK. L69 SUBURBAN BLISS - MOWBRAY

FROM TAXI RANK SITUATED AT SUBURBAN BLISS, LEFT INTO SYMPHONY ROAD, RIGHT INTO HINDLE ROAD, RIGHT ONTO R300, RIGHT ONTO N2, ALONG N2, LEFT INTO BORCHARDS QUARRY ROAD, RIGHT INTO NY108, INTO KLIPFONTEIN ROAD ALONG KLIPFONTEIN ROAD WHICH BECOMES DURBAN ROAD, INTO PETERS ROAD, MOWBRAY AND RETURN ALONG THE SAME ROUTE SUBJECT TO THE CONDITION THAT NO PASSENGERS ARE LOADED IN DELFT & MAIN ROAD AFTER THE VEHICLE LEAVES SUBURBAN BLISS RANK. L70 SUBURBAN BLISS - CAPE TOWN

FROM TAXI RANK SITUATED AT SUBURBAN BLISS, LEFT INTO SYMPHONY ROAD, RIGHT INTO HINDLE ROAD, RIGHT ONTO R300, RIGHT ONTO N2 ALL ALONG N2, LEFT INTO BORCHARDS QUARRY ROAD, RIGHT INTO NY108, INTO KLIPFONTEIN ROAD ALONG KLIPFONTEIN ROAD WHIVH BECOMES DURBAN ROAD, MOWBRAY, RIGHT INTO MAIN ROAD WHICH BECOMES VICTORIA ROAD ALONG VICTORIA ROAD WHICH BECOMES SIR LOWRY ROAD, RIGHT INTO OSWALD PIROW ROAD, LEFT ONTO THE CAPE TOWN STATION DECK DROP OFF AND RETUTN ALONG THE SAME ROUTE SUBJECT TO THE CONDITION THAT NO PASSENGERS ARE LOADED IN DELFT & MAIN ROAD AFTER THE VEHICLE LEAVES SUBURBAN BLISS RANK.

L71 SUBURBAN BLISS - CAPE TOWN

\_\_\_\_\_

FROM TAXI RANK SITUATED AT SUBURBAN BLISS, LEFT INTO SYMPHONY ROAD, RIGHT INTO HINDLE ROAD, RIGHT INTO R300, RIGHT ONTO N2 WHICH BECOMES SETTLERS WAY, EASTERN BOULEVARD, LEFT INTO OSWALD PIROW ROAD, RIGHT ONTO THE CAPE TOWN STATION DECK AND RETURN ALONG THE SAME ROUTE SUBJECT TO THE CONDITION THAT NO PASSENGERS ARE LOADED IN DELFT AND MAIN ROAD AFTER THE VECHICLE LEAVES SURBURBAN BLISS RANK.

K76 SUBURBAN BLISS - KILLARNEY

FROM TAXI RANK AT SUBURBAN BLISS, LEFT INTO SYMPHONY ROAD, RIGHT INTO HINDLE ROAD, RIGHT INTO R300, RIGHT INTO N2, RIGHT INTO VANGUARD DRIVE, LEFT AT OFF RAMP INTO BOSMANSDAM ROAD, PROCEED ALONG BOSMANSDAM ROAD, RIGHT INTO MARINE TO BLUE PETER HOTEL, BLAAUWBERG, PROCEED ALONG MARINE DRIVE TO MELKBOSSTRAND, PROCEED OVER THE R27, WEST COAST ROAD TO N7, RIGHT INTO N7 TO POTSDAM ROAD TO TAXI RANK AT KILLARNEY AND RETURN ALONG THE SAME ROUTE. DEFINITION

THE NATIONAL LAND TRANSPORT ACT (ACT NO.5 OF 2009) CONTAINS THE FOLLOWING DEFINITION OF A "MINIBUS-TAXI TYPE SERVICE" MEANS AN UNSCHEDULED PUBLIC TRANSPORT SERVICE OPERATED ON A SPECIFIC ROUTE OR ROUTES, OR WHERE APPLICABLE, WITHIN A PARTICULAR AREA, BY MEANS OF A MOTOR CAR, MINIBUS OR MIDIBUS.

V78 NYANGA - EAST LONDON

\_\_\_\_\_

FROM NYANGA CENTRAL MINIBUS TAXI TERMINUS SITUATED AT THE CORNER OF EMMS DRIVE, RIGHT INTO EMMS DRIVE, LEFT INTO TERMINUS ROAD, LEFT INTO GREAT DUTCH STREET, WHICH BECOMES NTLANGANO CRESCENT STRAIGHT INTO BORCHERDS QUARRY ROAD, RIGHT ONTO THE N2 PROCEED STRAIGHT ALONG THE N2 TO GRABOUW, CALEDON, SWELLENDAM, RIVIERSONDEREND, MOSSEL BAY, GEORGE, KNYSNA, PORT ELIZABETH, PORT ALFRED, GRAHAMSTOWN, PEDDIE TO EAST LONDON AND RETURN ALONG THE SAME ROUTE.

V79 NYANGA - EAST LONDON

FROM NYANGA CENTRAL MINIBUS TAXI TERMINUS SITUATED AT THE CORNER OF EMMS DRIVE, RIGHT INTO EMMS DRIVE, LEFT INTO TERMINUS ROAD, LEFT INTO GREAT DUTCH STREET, WHICH BECOMES NTLANGANO CRESCENT STRAIGHT INTO BORCHERDS QUARRY ROAD, RIGHT ONTO THE N2 TURN LEFT INTO R300 PROCEED STRAIGHT ALONG THE R300, RIGHT ONTO N1 OFF-RAMP ONTO THE N1 TOWARDS PAARL, WORCESTER, ASHTON, SWELLENDAM, HEIDELBERG, GEORGE, KNYSNA, PLETTENBERG BAY,PORT ELIZABETH, PORT ALFRED TO EAST LONDON AND RETURN ALONG THE SAME ROUTE. V80 NYANGA - MATATIELE

FROM NYANGA CENTRAL MINIBUS TAXI TERMINUS SITUATED AT THE CORNER OF EMMS DRIVE, RIGHT INTO EMMS DRIVE, LEFT INTO TERMINUS ROAD, LEFT INTO GREAT DUTCH STREET, WHICH BECOMES NTLANGANO CRESCENT STRAIGHT INTO BORCHERDS QUARRY ROAD, RIGHT ONTO THE N2 TURN LEFT INTO R300 PROCEED STRAIGHT ALONG THE R300, RIGHT ONTO N1 OFF-RAMP ONTO THE N1 TOWARDS PAARL, WORCESTER, LAINGSBURG, BEAUFORT WEST, ABERDEEN, GRAAFF-REINET, MIDDLEBURG, STEYNSBERG, MOLTENO, DORDRECHT, INDWE, ELLIOT, UGIE, MACLEAR, MOUNT FLETCHER TO MATATIELE AND RETURN ALONG THE SAME ROUTE. V81 NYANGA - MATATIELE

FROM NYANGA CENTRAL MINIBUS TAXI TERMINUS SITUATED AT THE CORNER OF EMMS DRIVE, RIGHT INTO EMMS DRIVE, LEFT INTO TERMINUS ROAD, LEFT INTO GREAT DUTCH STREET, WHICH BECOMES NTLANGANO CRESCENT STRAIGHT INTO BORCHERDS QUARRY ROAD, RIGHT ONTO THE N2 TURN LEFT INTO R300 PROCEED STRAIGHT ALONG THE R300, RIGHT ONTO N1 OFF-RAMP ONTO THE N1 TOWARDS PAARL, WORCESTER, LAINGSBURG, BEAUFORT WEST, ABERDEEN, GRAAFF-REINET, CRADOCK, TARKASTAD, QUEENSTOWN, LADY FRERE, CALLA, ELLIOT, UGIE, MACLEAR, MOUNT FLETCHER TO MATATIELE AND RETURN ALONG THE SAME ROUTE. V82 NYANGA - KEISKAMMAHOEK

FROM NYANGA CENTRAL MINIBUS TAXI TERMINUS SITUATED AT THE CORNER OF EMMS DRIVE, RIGHT INTO EMMS DRIVE, LEFT INTO TERMINUS ROAD, LEFT INTO GREAT DUTCH STREET, WHICH BECOMES NTLANGANO CRESCENT STRAIGHT INTO BORCHERDS QUARRY ROAD, RIGHT ONTO THE N2 TURN LEFT INTO R300 PROCEED STRAIGHT ALONG THE R300, RIGHT ONTO N1 OFF-RAMP ONTO THE N1 TOWARDS PAARL, WORCESTER, LAINGSBURG, BEAUFORT WEST, ABERDEEN, GRAAFF-REINET, PEARSTON, COOKHOUSE, FORT BEAUFORT, ALICE, PEDDIE TO KEISKAMMAHOEK AND RETURN ALONG THE SAME ROUTE.

V83 NYANGA - CALA

FROM NYANGA CENTRAL MINIBUS TAXI TERMINUS SITUATED AT THE CORNER OF EMMS. DRIVE, RIGHT INTO EMMS DRIVE, LEFT INTO TERMINUS ROAD, LEFT INTO GREAT DUTCH STREET, WHICH BECOMES NTLANGANO CRESCENT STRAIGHT INTO BORCHERDS QUARRY ROAD, RIGHT ONTO THE N2 TURN LEFT INTO R300 PROCEED STRAIGHT ALONG THE R300, RIGHT ONTO N1 OFF-RAMP ONTO THE N1 TOWARDS PAARL, WORCESTER, LAINGSBURG, BEAUFORT WEST, ABERDEEN, GRAAFF-REINET, CRADOCK, TARKASTAD, QUEENSTOWN, LADY FRERE TO CALA AND RETURN ALONG THE SAME ROUTE. V84 NYANGA - UMTATA

FROM NYANGA CENTRAL MINIBUS TAXI TERMINUS SITUATED AT THE CORNER OF EMMS DRIVE, RIGHT INTO EMMS DRIVE, LEFT INTO TERMINUS ROAD, LEFT INTO GREAT DUTCH STREET, WHICH BECOMES NTLANGANO CRESCENT STRAIGHT INTO BORCHERDS QUARRY ROAD, RIGHT ONTO THE N2 TURN LEFT INTO R300 PROCEED STRAIGHT ALONG THE R300, RIGHT ONTO N1 OFF-RAMP ONTO THE N1 TOWARDS PAARL, WORCESTER, LAINGSBURG, BEAUFORT WEST, ABERDEEN, GRAAFF-REINET, CRADOCK, TARKASTAD, QUEENSTOWN, COFIMVABA, TSOMO, NGQAMAKWE, BUTTERWORTH, CENTANE, IDUTYWA, ELLIOTSDALE, MQANDULI TO UMTATA AND RETURN ALONG THE SAME ROUTE. V85 NYANGA - WILLOWVALE

FROM NYANGA CENTRAL MINIBUS TAXI TERMINUS SITUATED AT THE CORNER OF EMMS DRIVE, RIGHT INTO EMMS DRIVE, LEFT INTO TERMINUS ROAD, LEFT INTO GREAT DUTCH STREET, WHICH BECOMES NTLANGANO CRESCENT STRAIGHT INTO BORCHERDS QUARRY ROAD, RIGHT ONTO THE N2 TURN LEFT INTO R300 PROCEED STRAIGHT ALONG THE R300, RIGHT ONTO N1 OFF-RAMP ONTO THE N1 TOWARDS PAARL, WORCESTER, LAINGSBURG, BEAUFORT WEST, ABERDEEN, GRAAFF-REINET, CRADOCK, TARKASTAD, QUEENSTOWN, COFIMVABA, TSOMO, NGQAMAKWE, BUTTERWORTH, CENTANE TO WILLOWVALE AND RETURN ALONG THE SAME ROUTE. V86 NYANGA - UMTATA

FROM NYANGA CENTRAL MINIBUS TAXI TERMINUS SITUATED AT THE CORNER OF EMMS DRIVE, RIGHT INTO EMMS DRIVE, LEFT INTO TERMINUS ROAD, LEFT INTO GREAT DUTCH STREET, WHICH BECOMES NTLANGANO CRESCENT STRAIGHT INTO BORCHERDS QUARRY ROAD. RIGHT ONTO THE N2 TURN LEFT INTO R300 PROCEED STRAIGHT ALONG THE R300, RIGHT ONTO N1 OFF-RAMP ONTO THE N1 TOWARDS PAARL, WORCESTER, LAINGSBURG, BEAUFORT WEST, ABERDEEN, GRAAFF-REINET, MIDDLEBURG, STEYNSBURG, THREE SISTERS, HANOVER, COLESBURG, BURGERSDORP, ALIWAL NORTH, STERKSPRUIT, CRADOCK, SADA, QUEENSTOWN, LADY FRERE, COFIMVABA, TSOMO, ENGCOBO, DORDRECHT, INDWE, UGIE, MACLEAR, TSOLO, QUMBU, MOUNT FRERE, MOUNT FLETCHER,

MATATIELE, KOKSTAD, PEARSTON, ADELAIDE, FORT BEAUFORT, ALICE, PEDDIE, KING WILLIAMS TOWN, EAST LONDON, BUTTERWORTH, CENTANE, IDUTYWA, WILLOWVALE TO UMTATA AND RETURN ALONG THE SAME ROUTE. V87 NYANGA - TELLE BRIDGE

#### \_\_\_\_\_

FROM NYANGA CENTRAL MINIBUS TAXI TERMINUS SITUATED AT THE CORNER OF EMMS DRIVE, RIGHT INTO EMMS DRIVE, LEFT INTO TERMINUS ROAD, LEFT INTO GREAT DUTCH STREET, WHICH BECOMES NTLANGANO CRESCENT STRAIGHT INTO BORCHERDS QUARRY ROAD, RIGHT ONTO THE N2 TURN LEFT INTO R300 PROCEED STRAIGHT ALONG THE R300, RIGHT ONTO N1 OFF-RAMP ONTO THE N1 TOWARDS PAARL, WORCESTER, LAINGSBURG, BEAUFORT WEST, THREE SISTERS, RICHMOND, HANOVER, COLESBURG, VENTERSTAD, BURGERSDORP, ALIWAL NORTH, STERKSPRUIT TO TELLE BRIDGE AND RETURN ALONG THE SAME ROUTE. V88 NYANGA - BHIZANA

- - -

FROM NYANGA CENTRAL MINIBUS TAXI TERMINUS SITUATED AT THE CORNER OF EMMS DRIVE, RIGHT INTO EMMS DRIVE, LEFT INTO TERMINUS ROAD, LEFT INTO GREAT DUTCH STREET, WHICH BECOMES NTLANGANO CRESCENT STRAIGHT INTO BORCHERDS QUARRY ROAD, RIGHT ONTO THE N2 TURN LEFT INTO R300 PROCEED STRAIGHT ALONG THE R300, RIGHT ONTO N1 OFF-RAMP ONTO THE N1 TOWARDS PAARL, WORCESTER, LAINGSBURG, BEAUFORT WEST, ABERDEEN, GRAAFF-REINET, CRADOCK, TARKASTAD, QUEENSTOWN, COFIMVABA, ENGCOBO, UMTATA, QUMBU, MOUNT FRERE, MOUNT FLETCHER, MOUNT AYLIFF TO BHIZANA AND RETURN ALONG THE SAME ROUTE. V51 NYANGA - PORT ELIZABETH

FROM NYANGA CENTRAL MINIBUS TAXI TERMINUS SITUATED AT THE CORNER OF EMMS DRIVE, RIGHT INTO EMMS DRIVE, LEFT INTO TERMINUS ROAD, LEFT INTO GREAT DUTCH STREET, WHICH BECOMES NTLANGANO CRESCENT STRAIGHT INTO BORCHERDS QUARRY ROAD, RIGHT ONTO THE N2 PROCEED STRAIGHT ALONG THE N2 TO RIVIERSONDEREND, SWELLENDAM, HEIDELBERG, RIVERSDALE, GEORGE, KNYSNA, PLETTENBERG BAY TO PORT ELIZABETH AND RETURN ALONG THE SAME ROUTE. C60 NYANGA - MATATIELE

-----

FROM THE TAXI RANK IN NYANGA, INTO SITHANDDATU DRIVE, LEFT INTO ZWELITSHA DRIVE, LEFT INTO MILLER ROAD, RIGHT INTO OWEN ROAD, RIGHT INTO KLIPFONTEIN ROAD, LEFT INTO QUARRY ROAD, RIGHT INTO SETTLERS WAY (N2), LEFT ONTO R300, RIGHT ONTO N1, ALONG N1 TO HANOVER, LEFT ONTO N10 TO MIDDELBURG, LEFT ONTO R58 TO MATATIELE AND RETURN ALONG THE SAME ROUTE. S91 NYANGA - TSOLO

-----

FROM THE TAXI RANK IN NYANGA, INTO SITHANDATHU AVENUE, LEFT INTO ZWELITSHA DRIVE, LEFT INTO MILLER ROAD, RIGHT INTO OWEN ROAD, RIGHT INTO KLIPFONTEIN ROAD, LEFT INTO BORCHERDS QUARRY ROAD LEFT INTO SETTLERS WAY ONTO N2, LEFT ONTO R300 RIGHT ONTO N1 ALONG THE N1 TO BEAUFORT WEST, RIGHT ONTO R61 LEFT ONTO N9 TO GRAAFF REINET ALONG N9 TO MIDDELBURG RIGHT AT R56 TO STEYNSBURG ALONG R56 TO INDWE VIA MACLEAR ALONG R56 TO TSOLO AND RETURN ALONG THE SAME ROUTE.

A53 NYANGA - UMTATA

FROM THE TAXI RANK IN NYANGA, INTO SITHANDDATU DRIVE, LEFT INTO ZWELITSHA DRIVE, LEFT INTO MILLER ROAD, RIGHT INTO OWEN ROAD, RIGHT INTO KLIPFONTEIN ROAD, LEFT INTO QUARRY ROAD, RIGHT INTO SETTLERS WAY (N2), LEFT ONTO R300, RIGHT ONTO N1, ALONG N1 TO BEAUFORT WEST, RIGHT ONTO R61, ALONG R61 TO ABERDEEN, LEFT ONTO R57 TO GRAAF-REINET, RIGHT ONTO R61 TO TAXI RANK IN UMTATA AND RETURN ALONG THE SAME ROUTE. A54 NYANGA - TELLE BRIDGE

FROM THE TAXI RANK IN NYANGA, INTO SITHANDDATU DRIVE, LEFT INTO ZWELITSHA DRIVE, LEFT INTO MILLER ROAD, RIGHT INTO OWEN ROAD, RIGHT INTO KLIPFONTEIN ROAD, LEFT INTO QUARRY ROAD, RIGHT INTO SETTLERS WAY (N2), LEFT ONTO R300, RIGHT ONTO N1, ALONG N1 TO COLESBERG, RIGHT ONTO R58 TO LADY GREY, RIGHT ONTO R393 TO STERKSPRUIT ONTO PALMIET AT TELLE BRIDGE AND RETURN ALONG THE SAME ROUTE. T34 NYANGA - EAST LONDON

FROM THE TAXI RANK IN NYANGA, INTO SITHANDATHU AVENUE, LEFT INTO NTLANGANO CRESCENT, INTO BORCHERDS QUARRY ROAD, RIGHT INTO SETTLERS WAY (N2) ALONG N2 TO PORT ELIZABETH INTO GRAHAMSTOWN SETTLERS WAY, BACK TO N2 ALONG N2 INTO PEDDIE INTO KING WILLIAMS TOWN INTO MDANTSANE INTO EAST LONDON AND RETURN ALONG THE SAME ROUTE. T33 NYANGA - PORT ELIZABETH

133 NTANGA - POINT LLI

FROM THE TAXI RANK IN NYANGA, INTO SITHADATHU AVENUE, LEFT INTO NTLANGANO CRESCENT, INTO BORCHERDS QUARRY ROAD, RIGHT INTO SETTLERS WAY (N2) VIA GRABOUW VIA CALEDON ALONG N2 INTO RIVIERSONDEREND INTO SWELLENDAM INTO RIVERSDALE VIA MOSSEL BAY BACK TO N2 VIA GEORGE BACK TO N2 INTO UITENHAGE TO PORT ELIZABETH AND RETURN ALONG THE SAME ROUTE. T32 NYANGA - ELLIOTDALE (XHORHA)

FROM THE TAXI RANK IN NYANGA, INTO SITHANDATHU AVENUE, LEFT INTO NTLANGANO CRESCENT, INTO BORCHERDS QUARRY ROAD, RIGHT INTO SETTLERS WAY, LEFT INTO N2, LEFT INTO R300, RIGHT INTO N1 ALONG N1 TO BEAUFORT WEST, RIGHT INTO R61, LEFT INTO N9 TO GRAAFF-REINET, RIGHT INTO N10 TO CRADOCK, FROM N10 RIGHT INTO R61 TO TARKASTAD RIGHT INTO N6 TO QUEENSTOWN INTO CATHCART ROAD, RIGHT INTO R61 TO COFIMVABA RIGHT TO TSOMO INTO NGQAMKHWE TO NDABAKAZI LEFT INTO N2 TO BUTTERWORTH INTO IDUTYWA ALONG N2 RIGHT INTO VIEDGESVILLE INTO MQUANDULI TO ELLIOTDALE AND RETURN ALONG THE SAME ROUTE. T31 NYANGA - BHIZANA

FROM THE TAXI RANK IN NYANGA, INTO SITHANDATHU AVENUE, LEFT INTO NTLANGANO CRESCENT, INTO BORCHERDS QUARRY ROAD, RIGHT INTO SETTLERS WAY, LEFT INTO N2, LEFT INTO R300, RIGHT INTO N1 ALONG N1 TO BEAUFORT WEST, RIGHT INTO R61, LEFT INTO N9 TO GRAAFF-REINET, RIGHT INTO N10 TO CRADOCK, FROM N10 RIGHT INTO R61 TO TARKASTAD RIGHT INTO N6 TO QUEENSTOWN INTO CATHCART ROAD, RIGHT INTO R61, ALONG R61 TO UMTATA, LEFT INTO N2 TO MOUNT AYLIFF RIGHT INTO R61 TO BHIZANA AND RETURN ALONG THE SAME ROUTE. T27 NYANGA - TSOLO

FROM THE TAXI RANK IN NYANGA, INTO SITHANDATHU AVENUE, LEFT INTO NTLANGANO CRESCENT, INTO BORCHERDS QUARRY ROAD, RIGHT INTO SETTLERS WAY, LEFT INTO N2, LEFT INTO R300, RIGHT INTO N1 ALONG N1 TO BEAUFORT WEST, RIGHT INTO R61, LEFT INTO N9 TO GRAAFF - REINET ALONG N9 TO MIDDLEBURG, LEFT INTO R56 TO STEYNSBURG INTO MOLTENO, INTO DODRECHT, INTO INDWE INTO UGIE INTO MCLEAR TO TSOLO AND RETURN ALONG THE SAME ROUTE. T28 NYANGA - LUSIKISIKI

FROM THE TAXI RANK IN NYANGA, INTO SITHANDATHU AVENUE, LEFT INTO NTLANGANO CRESCENT, INTO BORCHERDS QUARRY ROAD, RIGHT INTO SETTLERS WAY, LEFT INTO N2, LEFT INTO R300, RIGHT INTO N1 ALONG N1 TO BEAUFORT WEST, RIGHT INTO R61, LEFT INTO N9 TO GRAAFF - REINET, RIGHT INTO N10 TO CRADOCK, FROM N10 RIGHT INTO R61 TO TARKASTAD RIGHT INTO N6 TO QUEENSTOWN INTO CATHCART RIGHT INTO COFIMVABA INTO ENGCOBO INTO UMTATA, LEFT INTO N2 TO QUMBU, INTO MOUNT AYLIFF, MOUNT FLETCHER INTO FLAGSTAFF TO LUSIKISIKI AND RETURN ALONG THE SAME ROUTE.

T29 NYANGA - PORT ST. JOHNS

FROM THE TAXI RANK IN NYANGA, INTO SITHANDATHU AVENUE, LEFT INTO NTLANGANO CRESCENT, INTO BORCHERDS QUARRY ROAD, RIGHT INTO SETTLERS WAY, LEFT INTO N2, LEFT INTO R300, RIGHT INTO N1 ALONG N1 TO BEAUFORT WEST, RIGHT INTO R61, LEFT INTO N9 TO GRAAFF - REINET, RIGHT INTO N10 TO CRADOCK, FROM N10 RIGHT INTO R61 TO TARKASTAD RIGHT INTO N6 TO QUEENSTOWN INTO CATHCART ROAD, RIGHT INTO R61 TO COFIMVABA INTO ENGCOBO INTO UMTATA INTO BANDINGVILLE INTO LIBODE VIA NTLAZA TO PORT ST. JOHNS AND RETURN ALONG THE SAME ROUTE. T30 NYANGA - COFFEE BAY FROM THE TAXI RANK IN NYANGA, INTO SITHANDATHU AVENUE, LEFT INTO NTLANGANO CRESCENT, INTO BORCHERDS QUARRY ROAD, RIGHT INTO SETTLERS WAY, LEFT INTO N2, LEFT INTO R300, RIGHT INTO N1 ALONG N1 TO BEAUFORT WEST, RIGHT INTO R61, LEFT INTO N9 TO GRAAFF - REINET, RIGHT INTO N10 TO CRADOCK, FROM N10 RIGHT INTO R61 TO TARKASTAD RIGHT INTO N6 TO QUEENSTOWN INTO CATHCART ROAD, RIGHT INTO COFIMVABA, INTO ENGCOBO INTO UMTATA LEFT INTO N2 LEFT INTO VIEDGERSVILLE ROAD TO MQUANDULI TO COFFI BAY AND RETURN ALONG THE SAME ROUTE.

A56 NYANGA - EAST LONDON

FROM THE TAXI RANK IN NYANGA, INTO SITHANDDATU DRIVE, LEFT INTO ZWELITSHA DRIVE, LEFT INTO MILLER ROAD, RIGHT INTO OWEN ROAD, RIGHT INTO KLIPFONTEIN ROAD, LEFT INTO QUARRY ROAD, RIGHT INTO SETTLERS WAY (N2), ALONG N2 TO EAST LONDON AND RETURN ALONG THE SAME ROUTE. A55 NYANGA - KING WILLIAMSTOWN

FROM THE TAXI RANK IN NYANGA, INTO SITHANDDATU DRIVE, LEFT INTO ZWELITSHA DRIVE, LEFT INTO MILLER ROAD, RIGHT INTO OWEN ROAD, RIGHT INTO KLIPFONTEIN ROAD, LEFT INTO QUARRY ROAD, RIGHT INTO SETTLERS WAY (N2), LEFT ONTO R300, RIGHT ONTO N1, ALONG N1 TO BEAUFORT WEST, RIGHT ONTO R61, ALONG R61 TO ABERDEEN, LEFT ONTO R57 TO GRAAF-REINET, RIGHT ONTO R63 TO KEISKAMMAHOEK, PROCEED ALONG R352 TO TANDALA, LEFT ONTO N2 TO KING WILLIAMS TOWN, RIGHT INTO WELLINGTON STREET TO TAXI RANK IN KING WILLIAMS TOWN AND RETURN ALONG THE SAME ROUTE.

OP.8385713. (2) TITUS ISAAC I I ID NO 7101035172088. (3) DISTRICT: MALMESBURY. POSTAL ADDRESS: 9 OAK ROAD, PELLA, ATLANTIS, 7348. (4) NEW APPLICATION. (5) 1 X 15 PASSENGERS. (6) THE CONVEYANCE OF OTHER. (7) AUTHORITY: CHARTER SERVICE

FROM PICK UP POINTS WITHIN A RADIUS OF 50 KILOMETRES FROM PLACE OF BUSINESS SITUATED AT 9 OAK STREET, PELLA, ATLANTIS TO POINTS WITHIN THE REPUBLIC OF SOUTH AFRICA AND RETURN. SCHOLAR SERVICE

THE CONVEYANCE OF LEARNERS FROM THEIR PLACE OF RESIDENCE SITUATED IN ATLANTIS TO THEIR RESPECTIVE SCHOOLS NAMELY AVONDALE PRIMARY, GROSVENOR PRIMARY AND WESTFLEUR PRIMARY SCHOOL AND RETURN. TIMETABLE

MORNINGS: 06H00 - 08H30 AFTERNOONS: 13H00 - 16H00

OP.8385719. (2) LWANDA MQWEBA ID NO 8804105395088. (3) DISTRICT: MOSSELBAAI. POSTAL ADDRESS: 9 LONWABO STREET, KWANONQABA, MOSSEL BAY, 6506. (4) NEW APPLICATION. (5) 1 X 15 PASSENGERS. (6) THE CONVEYANCE OF TAXI PASSENGERS. (7) AUTHORITY: 858 MOSSEL BAY - MOSSEL BAY

FROM THE TAXI RANK IN MOSSEL BAY TO POINTS WITHIN THE MUNICIPAL AREA OF MOSSEL BAY AND RETURN.

OP.8385739. (2) NGQAZA DIDEKILE D ID NO 5306075784088. (3) DISTRICT: MOSSELBAAI. POSTAL ADDRESS: 21 LONWABO STREET, KWANONQABA, MOSSEL BAY, 6500. (4) NEW APPLICATION. (5) 1 X 15 PASSENGERS. (6) THE CONVEYANCE OF TAXI PASSENGERS. (7) AUTHORITY: 858 MOSSEL BAY - MOSSEL BAY

FROM THE TAXI RANK IN MOSSEL BAY TO POINTS WITHIN THE MUNICIPAL AREA OF MOSSEL BAY AND RETURN.

OP.8385758. (2) JUVENTUS TAVERN AND TRANSPORT ID NO 201533028007. (3) DISTRICT: MOSSELBAAI. POSTAL ADDRESS: 20 MPETSHWA STREET, JOE SLOVO, MOSSEL BAY, 6501. (4) NEW APPLICATION. (5) 1 X 15 PASSENGERS. (6) THE CONVEYANCE OF TAXI PASSENGERS. (7) AUTHORITY: 858 MOSSEL BAY - MOSSEL BAY

FROM THE TAXI RANK IN MOSSEL BAY TO POINTS WITHIN THE MUNICIPAL AREA OF MOSSEL BAY AND RETURN.

OP.8385760. (2) DELPORT DOROTHEA D D ID NO 6009160073081. (3) DISTRICT: BELLVILLE. POSTAL ADDRESS: 2 MADELIEFIE STREET, GOEDEMOED, DURBANVILLE, 7550. (4) NEW APPLICATION. (5) 1 X 5 PASSENGERS. (6) THE CONVEYANCE OF OTHER. (7) AUTHORITY: SCHOLAR SERVICE

THE CONVEYANCE OF LEARNERS FROM THEIR PLACE OF RESIDENCE IN DURBANVILLE, KUILSRIVER, TYGERVALLEY AND LOEVENSTEIN TO THEIR SCHOOLS NAMELY WELGEMOED PRIMARY AND CLEVER KIDS LEARNING HUB AND RETURN. TIMETABLE

MORNINGS: 06H00 - 09H30

OP.8385762. (2) MZAYIYA SIYABULELA S ID NO 7501056649080. (3) DISTRICT: MOSSELBAAI. POSTAL ADDRESS: 32 FAKU STREET, KHAYELITSHA KWANONQABA, MOSSELBAY, 6500. (4) NEW APPLICATION. (5) 1 X 14 PASSENGERS. (6) THE CONVEYANCE OF TAXI PASSENGERS. (7) AUTHORITY: 858 MOSSEL BAY - MOSSEL BAY

FROM THE TAXI RANK IN MOSSEL BAY TO POINTS WITHIN THE MUNICIPAL AREA OF MOSSEL BAY AND RETURN.

OP.8385783. (2) WINDVOEL GEELBOOI G ID NO 7107215881083. (3) DISTRICT: KNYSNA. POSTAL ADDRESS: 456 OUPAD NEKKIES, KNYSNA, KNYSNA, 6570. (4) ADDITIONAL AUTHORITY, PERMIT NO. 1876595/1 FROM WINDVOEL GEELBOOI G (15 X PASSENGERS, DISTRICT: KNYSNA). (5) 1 X 15 PASSENGERS. (6) THE CONVEYANCE OF TAXI PASSENGERS. (7) AUTHORITY:

Permit No. 1876595/1 ADDITIONAL AUTHORITY

\_\_\_\_\_

MINIBUS TAXI SERVICE

867 KNYSNA - KNYSNA

FROM TAXI RANK AT KNYSNA TO POINTS WITHIN THE MUNICIPAL AREA OF KNYSNA AND

RETURN. 974 KNYSNA - DAMSEBOS

FROM TAXI RANK IN NELSON STREET KNYSNA, RIGHT INTO GEORGE STREET, LEFT INTO MARKET STREET, RIGHT INTO MAIN ROAD, STRAIGHT ONTO THE N2 PROCEED TO TURN-OFF FOR DAMSEBOS TO DAMSEBOS AND RETURN ALONG THE SAME ROUTE. H81 KNYSNA - WITLOKASIE

FROM TAXI RANK AT NELSON STREET, KNYSNA RIGHT INTO ST. GEORGE STREET RIGHT INTO RAWSON STREET RIGHT INTO GRAY STREET WHICH BECOMES CONDORDIA ROAD AND PROCEED TO THE FINAL DROP OF POINT WHICH A TURN POINT IS STRAIGHT OPPOSITE THE MUNICIPAL SUB FIRE STATION, WITLOKASIE AND RETURN ALONG THE SAME ROUTE. P10 KNYSNA - GEORGE

FROM THE RANK IN NELSON STREET ONTO THE N2 TOWARDS GEORGE ONTO COURTWAY STREET LEFT INTO MEADE STREET RIGHT INTO DONNERAILLE SQUARE, DROP OFF ONLY AND RETURN ALONG THE SAME ROUTE. P24 KNYSNA - PLETTENBERG BAY

FROM TAXI RANK STAND STAND IN NELSON STREET, KNYSNA ALONG THE N2 TO PLETTENBERG BAY, TURN OFF FOR KWANOKUTHULA, RIGHT TO SHUBA STREET DROP OFF

IN KWANOKUTHULA TAXI RANK STAND AND RETURN TO KNYSNA WITH THE SAME ROUTE NO PASSENGERS TO BE PICKED UP, ONLY DROP OFF AND RETURN BACK. P80 KNYSNA SAMLAM TAXI RANK STAND - CAPE TOWN

FROM SANLAM TAXI RANK STAND IN KNYSNA JOIN THE N2 VIA SEDGEFIELD VIA WILDERNESS VIA GEORGE VIA MOSSEL BAY VIA ALBERTINIA VIA RIVERSDALE VIA SWELLENDAM VIA RIVIERSONDEREND VIA SOMERSET WEST PROCEED TO CAPE TOWN TAXI RANK STAND DROP OFF, NYANGA TAXI RANK STAND DROP OFF, KHAYELITSHA RANK DROP OFF, AND BELLVILLE TAXI RANK STAND DROP OFF AND RETURN ALONG THE SAME ROUTE. P88 GEORGE - SEDGEFIELD FROM SEDGEFIELD TAXI RANK STAND TO N2 VIA KLEINKRANS VIA WILDERNESS PROCEED TO CRADOCK STREET, GEORGE TAXI RANK STAND DROP OFF AND PICK UP AND RETURN VIA THE SAME ROUTE. T88 KNYSNA - KHAYELITSHA, SITE B FROM SANLAM TAXI RANK IN KNYSNA TURN LEFT JOIN N2 VIA SEDGEFIELD VIA WILDERNESS VIA GEORGE VIA MOSSELBAY VIA ALBERTINIA VIA RIVERSDALE VIA SWELLENDAM VIA RIVIERSONDEREND VIA SOMERSET WEST AND PROCEED TO KHAYALITSHA TAXI RANK, SITE B, DROP OFF AND RETURN. W42 KNYSNA - SEDGEFIELD FROM KNYSNA TAXI RANK IN NELSON STREET ONTO N2 TO SEDGEFIELD TAXI RANK IN VINK STREET AND RETURN. X25 KNYSNA - MOSSELBAY FROM SANLAN TAXI RANK VIA KNYSNA TOWN, SEDGEFIELD, WILDERNESS, GEORGE TO LONG DISTANCE TAXI RANK KWANONQUABA AND MIKEVA LONG DISTANCE TAXI RANK AND RETURN VIA SAME ROUTE. Y4 KNYSNA - OUDTSHOORN FROM SANLAM TAXI RANK IN KNYSNA, ONTO N2, VIA WILDERNESS, VIA GEORGE, OVER OUTENIQUA PASS, PROCEED TO UNION SQUARE OUDTSHOORN TAXI RANK AND RETURN ALONG THE SAME ROUTE. N14 KNYSNA - KING WILLIAMS TOWN FROM THE TAXI RANK TO NELSON STREET, TURN RIGHT AT THE ROBOT, TURN RIGHT AGAIN OUT OF TOWN, ON N2, VIA PLETTENBERGBAY, VIA HUMANSDORP, PORT ELIZABETH, GRAHAMSTOWN, PEDDIE AND KING WILLIAMS TOWN, DROP OFF AT THE RANK IN KING WILLIAMS TOWN, COME BACK TO PORT ELIZABETH, LOAD AT THE RANK AND RETURN TO KNYSNA. P81 KNYSNA SANLAM TAXI RANK STAND - EAST LONDON FROM SANLAM TAXI RANK STAND IN KNYSNA JOIN THE N2 VIA PLETTENBERG BAY VIA HUMANSDORP VIA JEFFREYS BAY VIA PORT ELIZABETH VIA PORT ALFRED PROCEED TO EAST LONDON TAXI RANK STAND DROP OFF. P82 KNYSNA SANLAM RANK - KEISKAMAHOEK FROM SANLAM TAXI RANK STAND IN KNYSNA JOIN THE N2 PASS PLETTENBERG BAY PASS HUMANSDORP PASS JEFFREYS BAY PASS PORT ELIZABETH PASS GRAHAMSTOWN PASS FORT BEAUFORT PASS ALICE PASS MIDDLEDRIFT PASS DEBENEK TURN LEFT PASS NTABAKANDODA AND PROCEED TO KEISKAMAHOEK TAXI RANK STAND DROP OFF.

P83 KNYSNA SANLAM TAXI RANK STAND - QUEENSTOWN

FROM SANLAM TAXI RANK STAND IN KNYSNA JOIN N2 PASS PLETTENBERG BAY PASS HUMANSDORP PASS JEFFREYS BAY PASS PORT ELIZABETH PASS GRAHAMSTOWN PASS FORT BEAUFORT PASS SEYMOUR PASS WHITTLESEA PROCEED TO QUEENSTOWN TAXI RANK STAND DROPP OFF

P84 KNYSNA SANLAM TAXI RANK STAND - LUSIKISIKI

FROM SANLAM TAXI RANK STAND IN KNYSNA TURN LEFT TO JOIN N2 VIA PLETTENBERG

BAY VIA HUMANSDORP VIA JEFFREYS BAY VIA PORT ELIZABETH VIA GRAHAMSTOWN VIA PEDDIE VIA KING WILLIAMS TOWN VIA KOMGA VIA BUTTERWORTH VIA IDUTYWA VIA UMTATA VIA LIBODE VIA PORT ST. JOHNS PROCEED TO LUSIKISIKI TAXI RANK STAND DROP OFF.

P85 KNYSNA SANLAM TAXI RANK STAND - UMTATA

FROM SANLAM TAXI RANK STAND IN KNYSNA TURN LEFT TO JOIN THE N2 PASS PLETTENBERG BAY PASS HUMANSDORP PASS JEFFREYS BAY PASS GRAHAMSTOWN PASS FORT BEAUFORT PASS CATHCART PASS COFIMVABA PASS ENGCOBO PROCEED TO UMTATA TAXI RANK STAND DROP OFF.

P86 KNYSNA SANLAM TAXI RANK STAND - PORT ELIZABETH

FROM SANLAM TAXI RANK STAND IN KNYSNA TURN LEFT TO N2 VIA PLETTENBERG BAY VIA HUMANSDORP VIA JEFFREYS BAY PROCEED TO PORT ELIZABETH TURN LEFT TO STRUANDALE ROAD TO DAKU ROAD TO NJOLI SQUARE TAXI RANK STAND DROP OFF. U46 SANLAM TAXI RANK - MATATIELE

FROM SANLAM TAXI RANK IN KNYSNA TURN LEFT JOIN N2 PASS PLETTENBERG BAY PASS HUMANSDORP PASS JEFFREYS BAY PASS PORT ELIZABETH PASS FORT BEAUFORT PASS SEYMOUR PASS WHITTLESEA PASS QUEENSTOWN PASS LADY FRERE PASS CALA PASS ELLIOT PASS UGIE PASS MACLEAR PASS MOUNT FLETCHER AND PROCEED TO MATATIELE DROP - OFF AND PICK- UP AND RETURN ALONG THE SAME ROUTE. U47 SANLAM TAXI RANK - QUMBU

\_\_\_\_\_

FROM SANLAM TAXI RANK IN KNYSNA TURN LEFT JOIN N2 PASS PLETTENBERG BAY PASS HUMANSDORP PASS JEFFREYS BAY PASS PORT ELIZABETH PASS GRAHAMSTOWN PASS PEDDIE PASS KING WILLIAMS TOWN PASS KOMGA PASS BUTTERWORTH PASS IDUTYWA PASS UMTATA PASS TSOLO PROCEED TO QUMBU DROP-OFF AND PICK- UP AND RETURN ALONG THE SAME ROUTE. U48 SANLAM TAXI RANK - ELLIOT

FROM SANLAM TAXI RANK IN KNYSNA TURN RIGHT JOIN N2 PASS WILDERNESS PASS GEORGE PASS UNIONDALE PASS WILLOWMORE PASS ABERDEEN PASS GRAAF REINET PASS CRADOCK PASS TARKASTAD PASS QUEENSTOWN PASS LADY FRERE PASS CALA PROCEED TO ELLIOT DROP-OFF AND PICK-UP AND RETURN ALONG THE SAME ROUTE. U49 SANLAM TAXI RANK - LADY FRERE

FROM SANLAM TAXI RANK IN KNYSNA TURN RIGHT JOIN N2 PASS WILDERNESS PASS GEORGE PASS UNIONDALE PASS WILLOWMORE PASS ABERDEEN PASS GRAAFF-REINET PASS CRADOCK PASS TARKASTAD PASS QUEENSTOWN PROCEED TO LADY FRERE DROP-OFF AND PICK-UP AND RETURN ALONG THE SAME ROUTE.

OP.8385839. (2) MASICOTOZE ZANEMVULA Z ID NO 5811225939086. (3) DISTRICT: KNYSNA. POSTAL ADDRESS: P.O BOX 3189, HILLVIEW, PLETTENBERG BAY, 6600. (4) NEW APPLICATION. (5) 1 X 7 PASSENGERS. (6) THE CONVEYANCE OF OTHER. (7) AUTHORITY: CHARTER SERVICE

-----

FROM PICK UP POINTS FROM PLACE OF BUSINESS SITUATED AT 8960 SISHUBA STREET,PHASE 3, KWANOKUTHULA, PLETTENBERG BAY TO POINTS WITHIN THE REPUBLIC OF SOUTH AFRICA AND RETURN. MINIBUS TAXI-TYPE SERVICE

777 KWANONKUTHULA - PLETTENBERG BAY

FROM TAXI RANK AT CORNER OF SKOSANA AND SISHUBU STREETS KWANONKUTHULA, INTO SISHUBA STREET, RIGHT ONTO THE N2, ALONG N2, RIGHT INTO MARINE DRIVE, LEFT INTO SEAWITCH AVENUE TO THE TAXI RANK IN PLETTENBERG BAY AND RETURN ALONG THE SAME ROUTE. 826 PLETTENBERG BAY - KNYSNA

FROM TAXI RANK AT PLETTENBERG BAY INTO HOOG STREET RIGHT INTO MARINE ROAD LEFT INTO N2 LINK TO MAIN STREET KNYSNA LEFT INTO GREY STREET LEFT INTO

NELSON STREET TO TAXI RANK AT KNYSNA AND RETURN ALONG THE SAME ROUTE. X31 KWANOKUTHULA - KEURBOOMS

FROM KWANOKUTHULA TAXI RANK INTO SISHUBA STREET, RIGHT ONTO N2 RIGHT TO KEURBOOMS STAND AND RETURN ALONG THE SAME ROUTE. X41 KWANOKUTHULA - MARKETSQUARE

FROM THE TAXI RANK AT THE CORNER OF SKOSANA AND SISHUBA STREET, KWANOKUTHULA, INTO SISHUBA STREET, RIGHT INTO N2, ALONG N2, RIGHT INTO MARINE DRIVE, LEFT INTO SEAWITCH AVENUE, TO TAXI RANK IN PLETTENBERG BAY, FROM PLETTENBERG BAY TAXI RANK, LEFT INTO HIGH STREET, LEFT TO BEACON WAY, THROUGH INTO MARKET SQUARE AND RETURN ALONG THE SAME ROUTE. **O88 KWANOKUTHULA - KHAYELITSHA** 

FROM KWANOKUTHULA TAXI RANK TURN LEFT INTO SKOSANA STREET THEN RIGHT INTO SISHUBA STREET, PROCEED TO THE N2 AND TURN LEFT AT THE N2, PROCEED ON THE N2 VIA KNYSNA, VIA TEMBALETHU, VIA MOSSELBAY, PASS RIVERSDALE, PASS SWELLENDAM, PASS RIVIERSONDEREND, PASS GRABOUW VIA SOMERSET WEST, PROCEED TO KHAYELITSHA RANK, DROP OFF AND PICK UP AND RETURN VIA SAME ROUTE. **O89 KWANOKUTHULA - EAST LONDON** 

FROM KWANOKUTHULA TAXI RANK TURN LEFT INTO SKOSANA STREET THEN RIGHT INTO SISHUBA STREET PROCEED TOWARDS N2 AND TURN RIGHT AT THE N2, PROCEED ON N2 VIA HUMANSDORP VIA NJOLI SQUARE, THROUGH GRAHAMSTOWN, VIA PEDDIE THROUGH KING WILLIAM'S TOWN, PROCEED PAST BERLIN AND PROCEED TO EMTHINI TAXI RANK IN EAST LONDON AND RETURN VIA SAME ROUTE. **O90 KWANOKUTHULA - UMTHATHA** 

FROM KWANOKUTHULA TAXI RANK, LEFT INTO SKOSANA STREET, RIGHT INTO SISHUBA STREET, RIGHT AT N2, PROCEED VIA HUMANSDORP VIA NJOLI SQUARE, VIA GRAHAMSTOWN, VIA PEDDIE, THROUGH KING WILLIAM'S TOWN, THROUGH KOMGA, VIA BUTTERWORTH TAXI RANK, VIA IDUTYWA, PROCEED TO UMTHATHA TAXI RANK AND RETURN BY THE SAME ROUTE.

**O91 KWANOKUTHULA - QUEENSTOWN** 

FROM KWANOKUTHULA TAXI RANK, LEFT INTO SKOSANA STREET, RIGHT INTO SISHUBA STREET, RIGHT INTO N2, PROCEED VIA HUMANSDORP, VIA NJOLI SQUARE, VIA GRAHAMSTOWN, VIA FORT BEAUFORT, VIA SEYMORE, VIA WHITTLESEA AND PROCEED TO QUEENSTOWN TAXI RANK, DROP OFF AND PICK UP AND RETURN VIA SAME ROUTE. **O92 KWANOKUTHULA - MIDDLEBURG CAPE** 

FROM KWANOKUTHULA TAXI RANK, LEFT INTO SKOSANA STREET, RIGHT INTO SKOSANA STREET LEFT AT N2, PASS KNYSNA VIA GEORGE, PASS WILLOWMORE, PASS ABERDEEN, PASS GRAAFF REINET AND PROCEED TO MIDDELBURG CAPE TAXI RANK AND RETURN BY THE SAME ROUTE.

**O93 KWANOKUTHULA - LADY FRERE** 

FROM KWANOKUTHULA TAXI RANK, LEFT INTO SKOSANA STREET, RIGHT INTO SISHUBA STREET, RIGHT AT N2, PASS HUMANSDORP VIA NJOLI SQUARE, VIA GRAHAMSTOWN, VIA FORT BEAUFORT, VIA SADA / WHITTLESEA VIA QUEENSTOWN PROCEED TO LADY FRERE AND RETURN VIA SAME ROUTE. **094 KWANOKUTHULA - LUSIKISIKI** 

FROM KWANOKUTHULA TAXI RANK, LEFT INTO SKOSANA STREET, RIGHT INTO SISHUBA STREET, RIGHT ON THE N2, PROCEED PAST HUMANSDORP, VIA NJOLI SQUARE, VIA GRAHAMSTOWN, VIA PEDDIE, THROUGH KING WILLIAM'S TOWN, PASS KOMGA, THROUGH BUTTERWORTH, VIA IDUTYWA, THROUGH PASS THROUGH UMTATA, LIBODE AND PORT ST JOHNS, PROCEED TO LUSIKISIKI TAXI RANK AND RETURN VIA SAME ROUTE. **095 PLETTENBERG BAY - OUDTSHOORN** 

FROM PLETTENBERG BAY TAXI RANK VIA KNYSNA VIA MOSSELBAY PROCEED TO OUDTSHOORN TAXI RANK AND RETURN VIA THE SAME ROUTE.

#### **096 KWANOKUTHULA - EAST LONDON**

FROM KWANOKUTHULA TAXI RANK, LEFT INTO SKOSANA STREET, RIGHT INTO SISHUBA STREET, RIGHT ON N2, PROCEED VIA HUMANSDORP, VIA NJOLI SQUARE, PROCEED TO ALEXANDRIA PASS THROUGH ALEXANDRIA PROCEED TOWARDS PORT ALFRED, PROCEED TO EAST LONDON, TURN LEFT AT BUFFOLO STREET AND AGAIN LEFT TO EMTHINI TAXI RANK IN EAST LONDON AND RETURN ALONG THE SAME ROUTE. 097 KWANOKUTHULA - MDANTSANE

FROM KWANOKUTHULA TAXI RANK, LEFT INTO SKOSANA STREET, RIGHT INTO SKOSANA RIGHT ON N2, PROCEED VIA HUMANSDORP, VIA NJOLI SQUARE, VIA GRAHAMSTOWN, VIA PEDDIE, THROUGH KING WILLIAM'S TOWN, PASS BERLIN PROCEED TO MDANTSANE TAXI RANK AND RETURN ALONG THE SAME ROUTE. X39 PLETTENBERG BAY - GEORGE

\_\_\_\_\_

FROM PLETTENBERG BAY TAXI RANK INTO MARINE DRIVE, LEFT ONTO N2 VIA KNYSNA, VIA SEDGEFIELD, VIA WILDERNESS, PROCEED TO GEORGE AND RETURN ALONG THE SAME ROUTE.

X40 PLETTENBERG BAY - MOSSELBAY

FROM PLETTENBERG BAY TAXI RANK, TURN RIGHT INTO MARINE DRIVE, LEFT ONTO N2, PROCEED VIA KNYSNA, VIA SEDGEFIELD, VIA WILDERNESS, VIA GEORGE, LEFT OFF N2 TO LANGEBERG MALL, TURN RIGHT AND PROCEED TO MOSSELBAY TAXI RANK AND RETURN ALONG THE SAME ROUTE. SCHOLAR SERVICE

\_\_\_\_\_

THE CONVEYANCE OF LEARNERS FROM THEIR PLACES OF REISDENCES SITUATED AT KWANOKUTHULA TO THEIR RESPECTIVE SCHOOL NAMLEY PERCY MDALA HIGH SCHOOL SITUATED IN KNYSNA AND RETURN. TIME TABLE

MORNINGS : 07H00 - 08H00 AFTERNOONS: 14H30 - 15H30

OP.8385845. (2) NCAMA JAMES LINDILE JL ID NO 7008235070089. (3) DISTRICT: KNYSNA. POSTAL ADDRESS: NO 6061 PHASE, KWANOKUTHULA, PLETTENBERG BAY, 6600. (4) NEW APPLICATION. (5) 1 X 15 PASSENGERS. (6) THE CONVEYANCE OF TAXI PASSENGERS. (7) AUTHORITY: MINIBUS TAXI SERVICE

777 KWANONKUTHULA - PLETTENBERG BAY

FROM TAXI RANK AT CORNER OF SKOSANA AND SISHUBU STREETS KWANONKUTHULA, INTO SISHUBA STREET, RIGHT ONTO THE N2, ALONG N2, RIGHT INTO MARINE DRIVE, LEFT INTO SEAWITCH AVENUE TO THE TAXI RANK IN PLETTENBERG BAY AND RETURN ALONG THE SAME ROUTE. 826 PLETTENBERG BAY - KNYSNA

\_\_\_\_\_

FROM TAXI RANK AT PLETTENBERG BAY INTO HOOG STREET RIGHT INTO MARINE ROAD LEFT INTO N2 LINK TO MAIN STREET KNYSNA LEFT INTO GREY STREET LEFT INTO NELSON STREET TO TAXI RANK AT KNYSNA AND RETURN ALONG THE SAME ROUTE. X41 KWANOKUTHULA - MARKETSQUARE

FROM THE TAXI RANK AT THE CORNER OF SKOSANA AND SISHUBA STREET, KWANOKUTHULA, INTO SISHUBA STREET, RIGHT INTO N2, ALONG N2, RIGHT INTO MARINE DRIVE, LEFT INTO SEAWITCH AVENUE, TO TAXI RANK IN PLETTENBERG BAY, FROM PLETTENBERG BAY TAXI RANK, LEFT INTO HIGH STREET, LEFT TO BEACON WAY, THROUGH INTO MARKET SQUARE AND RETURN ALONG THE SAME ROUTE. 090 KWANOKUTHULA - UMTHATHA

FROM KWANOKUTHULA TAXI RANK, LEFT INTO SKOSANA STREET, RIGHT INTO SISHUBA STREET, RIGHT AT N2, PROCEED VIA HUMANSDORP VIA NJOLI SQUARE, VIA GRAHAMSTOWN, VIA PEDDIE, THROUGH KING WILLIAM'S TOWN, THROUGH KOMGA, VIA BUTTERWORTH TAXI RANK, VIA IDUTYWA, PROCEED TO UMTHATHA TAXI RANK AND RETURN BY THE SAME ROUTE. **095 PLETTENBERG BAY - OUDTSHOORN** 

FROM PLETTENBERG BAY TAXI RANK VIA KNYSNA VIA MOSSELBAY PROCEED TO OUDTSHOORN TAXI RANK AND RETURN VIA THE SAME ROUTE. X39 PLETTENBERG BAY - GEORGE

FROM PLETTENBERG BAY TAXI RANK INTO MARINE DRIVE, LEFT ONTO N2 VIA KNYSNA, VIA SEDGEFIELD, VIA WILDERNESS, PROCEED TO GEORGE AND RETURN ALONG THE SAME ROUTE.

X40 PLETTENBERG BAY - MOSSELBAY

FROM PLETTENBERG BAY TAXI RANK, TURN RIGHT INTO MARINE DRIVE, LEFT ONTO N2, PROCEED VIA KNYSNA, VIA SEDGEFIELD, VIA WILDERNESS, VIA GEORGE, LEFT OFF N2 TO LANGEBERG MALL, TURN RIGHT AND PROCEED TO MOSSELBAY TAXI RANK AND RETURN ALONG THE SAME ROUTE. **O88 KWANOKUTHULA - KHAYELITSHA** 

FROM KWANOKUTHULA TAXI RANK TURN LEFT INTO SKOSANA STREET THEN RIGHT INTO SISHUBA STREET, PROCEED TO THE N2 AND TURN LEFT AT THE N2, PROCEED ON THE N2 VIA KNYSNA, VIA TEMBALETHU, VIA MOSSELBAY, PASS RIVERSDALE, PASS SWELLENDAM, PASS RIVIERSONDEREND, PASS GRABOUW VIA SOMERSET WEST, PROCEED TO KHAYELITSHA RANK, DROP OFF AND PICK UP AND RETURN VIA THE SAME ROUTE. **096 KWANOKUTHULA - EAST LONDON** 

FROM KWANOKUTHULA TAXI RANK, LEFT INTO SKOSANA STREET, RIGHT INTO SISHUBA STREET, RIGHT ON N2, PROCEED VIA HUMANSDORP, VIA NJOLI SQUARE, PROCEED TO ALEXANDRIA, PASS THROUGH ALEXANDRIA PROCEED TOWARDS PORT ALFRED, PROCEED TO EAST LONDON TURN LEFT AT BUFFOLO STREET AND AGAIN LEFT TO EMTHINI TAXI RANK IN EAST LONDON.

**O91 KWANOKUTHULA - QUEENSTOWN** 

FROM KWANOKUTHULA TAXI RANK, LEFT INTO SKOSANA STREET, RIGHT INTO SISHUBA STREET, RIGHT INTO N2, PROCEED VIA HUMANSDORP, VIA NJOLI SQUARE, VIA GRAHAMSTOWN VIA FORT BEAUFORT VIA SEYMORE VIA WHITTLESEA AND PROCEED TO QUEENSTOWN TAXI RANK DROP OFF AND PICK UP AND RETURN VIA THE SAME ROUTE. **092 KWANOKUTHULA - MIDDLEBURG CAPE** 

FROM KWANOKUTHULA TAXI RANK LEFT INTO SKOSANA STREET, RIGHT INTO SKOSANA STREET LEFT AT N2, PASS KNYSNA VIA GEORGE, PASS WILLOWMORE, PASS ABERDEEN, PASS GRAAFF REINET AND PROCEED TO MIDDELBURG CAPE TOWN TAXI RANK AND RETURN BY THE SAME ROUTE.

**O93 KWANOKUTHULA - LADY FRERE** 

FROM KWANOKUTHULA TAXI RANK LEFT INTO SKOSANA STREET, RIGHT INTO SISHUBA STREET, RIGHT AT N2, PASS HUMANSDORP VIA NJOLI SQUARE, VIA GRAHAMSTOWN, VIA FORT BEAUFORT, VIA SADA/WHITTLESEA VIA QUEENSTOWN PROCEED TO LADY FRERE AND RETURN VIA THE SAME ROUTE. **094 KWANOKUTHULA - LUSIKISIKI** 

FROM KWANOKUTHULA TAXI RANK LEFT INTO SKOSANA STREET, RIGHT INTO SISHUBA STREET, RIGHT ON THE N2, PROCEED PAST HUMASDORP, VIA NJOLI SQUARE, VIA GRAHAMSTOWN, VIA PEDDIE, THROUGH KING WILLIAMS TOWN, PASS KOMGA, THROUGH BUTTERWORTH. VIA IDUTYWA THROUGH PASS THROUGH UMTATA. LIBODE AND PORT ST JOHNS, PROCEED TO LUSIKISIKI TAXI RANK AND RETURN VIA THE SAME ROUTE. **089 KWANOKUTHULA - EAST LONDON** 

FROM KWANOKUTHULA TAXI RANK TURN LEFT INTO SKOSANA STREET THEN RIGHT INTO SISHUBA STREET, PROCEED TOWARDS N2 AND TURN RIGHT AT THE N2, PROCEED ON N2 VIA HUMANSDORP VIA NJOLI SQUARE, THROUGH GRAHAMSTOWN, VIA PEDDIE, THROUGH KING WILLIAMS TOWN PROCEED PAST BERLIN AND PROCEED TO EMTHINI TAXI RANK IN

EAST LONDON AND RETURN VIA THE SAME ROUTE. 097 KWANOKUTHULA - MDANTSANA

FROM KWANOKUTHULA TAXI RANK, LEFT INTO SKOSANA STREET, RIGHT INTO SKOSANA RIGHT ON N2, PROCEED VIA HUMANSDORP, VIA NJOLI SQUARE VIA GRAHAMSTOWN VIA PEDDIE, THROUGH KING WILLIAMS TOWN, PASS BERLIN, PROCEED TO MDANTSANA TAXI RANK.

OP.8385849. (2) CELE JUNE JERRY JJ ID NO 7106275378089. (3) DISTRICT: KNYSNA. POSTAL ADDRESS: 6472 CUBA STREET PHASE 2, KWANOKUTHULA, PLETTENBERG BAY, 6600. (4) NEW APPLICATION. (5) 1 X 7 PASSENGERS. (6) THE CONVEYANCE OF TAXI PASSENGERS. (7) AUTHORITY: MINIBUS TAXI SERVICE

777 KWANONKUTHULA - PLETTENBERG BAY

FROM TAXI RANK AT CORNER OF SKOSANA AND SISHUBU STREETS KWANONKUTHULA, INTO SISHUBA STREET, RIGHT ONTO THE N2, ALONG N2, RIGHT INTO MARINE DRIVE, LEFT INTO SEAWITCH AVENUE TO THE TAXI RANK IN PLETTENBERG BAY AND RETURN ALONG THE SAME ROUTE.

826 PLETTENBERG BAY - KNYSNA

FROM TAXI RANK AT PLETTENBERG BAY INTO HOOG STREET RIGHT INTO MARINE ROAD LEFT INTO N2 LINK TO MAIN STREET KNYSNA LEFT INTO GREY STREET LEFT INTO NELSON STREET TO TAXI RANK AT KNYSNA DROP OFF ONLY AND RETURN ALONG THE SAME ROUTE.

X31 KWANOKUTHULA - KEURBOOMS

FROM KWANOKUTHULA TAXI RANK INTO SISHUBA STREET, RIGHT ONTO N2 RIGHT TO KEURBOOMSTRAND AND RETURN ALONG THE SAME ROUTE. X41 KWANOKUTHULA - MARKETSQUARE

FROM KWANOKUTHULA TAXI RANK AT CORNER OF SKOSANA AND SISHUBA STREET, KWANOKUTHULA, INTO SISHUBA STREET, RIGHT INTO N2 ALONG N2, RIGHT INTO MARINE DRIVE, LEFT INTO SEAWITCH AVENUE TO TAXI RANK IN PLETTENBERG BAY, FROM PLETTENBERG BAY TAXI RANK LEFT INTO HIGH STREET, LEFT TO BEACON WAY THROUGH INTO MARKET SQUARE AND RETURN ALONG THE SAME ROUTE. CHARTER SERVICE

-----

FROM PICK UP POINTS FROM PLACE OF BUSINESS SITUATED AT 8960 SISHUBA STREET, PHASE 3, KWANOKUTHULA, PLETTENBERG BAY TO POINTS WITHIN THE REPUBLIC OF SOUTH AFRICA AND RETURN.

O88 KWANOKUTHULA - KHAYELITSHA

FROM KWANOKUTHULA TAXI RANK RANK TURN LEFT INTO SKOSANA STREET THEN RIGHT INTO SISHUBA STREET.PROCEED ON THE N2 AND TURN LEFT AT THE N2, PROCEED ON THE N2 VIA KNYSNA, VIA THEMBALETHU, VIA MOSSEL BAY, PASS RIVERSDALE, PASS SWELLENDAM, PASS RIVIERSONDEREND, PASS GRABOUW, VIA SOMERSET WEST, PROCEED TO KHAYELITSHA RANK, DROP OFF AND PICK UP AND RETURN VIA SAME ROUTE. 089 KWANOKUTHULA - EAST LONDON

FROM KWANOKUTHULA TAXI RANK TURN LEFT INTO SKOSANA STREET THEN RIGHT INTO SISHUBA STREET PROCEED TOWARDS N2 AND TURN RIGHT AT THE N2, PROCEED ON N2 VIA HUMANSDORP VIA NJOLI SQUARE, THROUGH GRAHAMSTOWN, VIA PEDDIE THROUGH KING WILLIAM'S TOWN, PROCEED PAST BERLIN AND PROCEED TO EMTHINI TAXI RANK IN EAST LONDON AND RETURN VIA SAME ROUTE. 090 KWANOKUTHULA - UMTHATHA

FROM KWANOKUTHULA TAXI RANK, LEFT INTO SKOSANA STREET, RIGHT INTO SISHUBA STREET, RIGHT AT N2, PROCEED VIA HUMANSDORP VIA NJOLI SQUARE, VIA GRAHAMSTOWN, VIA PEDDIE, THROUGH KING WILLIAM'S TOWN, THROUGH KOMGA, VIA BUTTERWORTH TAXI RANK, VIA IDUTYWA, PROCEED TO UMTHATHA TAXI RANK AND RETURN BY THE SAME ROUTE. **O91 KWANOKUTHULA - QUEENSTOWN** 

FROM KWANOKUTHULA TAXI RANK, LEFT INTO SKOSANA STREET, RIGHT INTO SISHUBA STREET, RIGHT INTO N2, PROCEED VIA HUMANSDORP, VIA NJOLI SQUARE, VIA GRAHAMSTOWN, VIA FORT BEAUFORT, VIA SEYMORE, VIA WHITTLESEA AND PROCEED TO QUEENSTOWN TAXI RANK, DROP OFF AND PICK UP AND RETURN VIA SAME ROUTE. **092 KWANOKUTHULA - MIDDLEBURG CAPE** 

FROM KWANOKUTHULA TAXI RANK, LEFT INTO SKOSANA STREET, RIGHT INTO SKOSANA STREET LEFT AT N2, PASS KNYSNA VIA GEORGE, PASS WILLOWMORE, PASS ABERDEEN, PASS GRAAFF REINET AND PROCEED TO MIDDELBURG CAPE TAXI RANK AND RETURN BY THE SAME ROUTE.

**093 KWANOKUTHULA - LADY FRERE** 

FROM KWANOKUTHULA TAXI RANK, LEFT INTO SKOSANA STREET, RIGHT INTO SISHUBA STREET, RIGHT AT N2, PASS HUMANSDORP VIA NJOLI SQUARE, VIA GRAHAMSTOWN, VIA FORT BEAUFORT, VIA SADA / WHITTLESEA VIA QUEENSTOWN PROCEED TO LADY FRERE AND RETURN VIA SAME ROUTE. **094 KWANOKUTHULA - LUSIKISIKI** 

FROM KWANOKUTHULA TAXI RANK, LEFT INTO SKOSANA STREET, RIGHT INTO SISHUBA STREET, RIGHT ON THE N2, PROCEED PAST HUMANSDORP, VIA NJOLI SQUARE, VIA GRAHAMSTOWN, VIA PEDDIE, THROUGH KING WILLIAM'S TOWN, PASS KOMGA, THROUGH BUTTERWORTH, VIA IDUTYWA, THROUGH PASS THROUGH UMTATA, LIBODE AND PORT ST JOHNS, PROCEED TO LUSIKISIKI TAXI RANK AND RETURN VIA SAME ROUTE. **095 PLETTENBERG BAY - OUDTSHOORN** 

FROM PLETTENBERG BAY TAXI RANK VIA KNYSNA VIA MOSSELBAY PROCEED TO OUDTSHOORN TAXI RANK AND RETURN VIA THE SAME ROUTE. **096 KWANOKUTHULA - EAST LONDON** 

FROM KWANOKUTHULA TAXI RANK, LEFT INTO SKOSANA STREET, RIGHT INTO SISHUBA STREET, RIGHT ON N2, PROCEED VIA HUMANSDORP, VIA NJOLI SQUARE, PROCEED TO ALEXANDRIA PASS THROUGH ALEXANDRIA PROCEED TOWARDS PORT ALFRED, PROCEED TO EAST LONDON, TURN LEFT AT BUFFOLO STREET AND AGAIN LEFT TO EMTHINI TAXI RANK IN EAST LONDON AND RETURN ALONG THE SAME ROUTE. **097 KWANOKUTHULA - MDANTSANE** 

FROM KWANOKUTHULA TAXI RANK, LEFT INTO SKOSANA STREET, RIGHT INTO SKOSANA RIGHT ON N2, PROCEED VIA HUMANSDORP, VIA NJOLI SQUARE, VIA GRAHAMSTOWN, VIA PEDDIE, THROUGH KING WILLIAM'S TOWN, PASS BERLIN PROCEED TO MDANTSANE TAXI RANK AND RETURN ALONG THE SAME ROUTE. X39 PLETTENBERG BAY TO GEORGE

FROM PLETTENBERG BAY TAXI RANK INTO MARINE DRIVE LEFT ON N2 VIA KNYSNA. VIA SEDGEFIELD VIA WILDERNESS PROCEED TO GEORGE AND RETURN VIA THE SAME ROUTE. X40 PLETTENBERG BAY TO MOSSEL BAY

FROM PLETTENBERG BAY TAXI RANK TURN RIGHT INTO MARINE DRIVE LEFT ON THE N2 PROCEED VIA KNYSNA, VIA SEDGEFIELD, WILDERNESS, VIA GEORGE TURN LEFT OFF N2 TO LANGEBERG MALL TURN RIGHT AND PROCEED TO MOSSEL BAY TAXI RANK AND RETURN VIA SAME ROUTE. SCHOLAR SERVICE

THE CONVEYANCE OF LEARNERS FROM THEIR PLACES OF REISDENCES SITUATED AT KWANOKUTHULA TO THEIR RESPECTIVE SCHOOL NAMLEY PERCY MDALA HIGH SCHOOL SITUATED IN KNYSNA AND RETURN. TIME TABLE

MORNINGS : 07H00 - 08H00 AFTERNOONS: 14H30 - 15H30 OP.8385854. (2) SINGATA VUKILE WELLINGTON VW ID NO 6410255428083. (3) DISTRICT: KNYSNA. POSTAL ADDRESS: P.O. BOX 719, PLETTENBERG BAY, 6600. (4) ADDITIONAL AUTHORITY, PERMIT NO. 1790639/2 FROM SINGATA VUKILE WELLINGTON VW (13 X PASSENGERS, DISTRICT: KNYSNA). (5) 1 X 13 PASSENGERS. (6) THE CONVEYANCE OF TAXI PASSENGERS. (7) AUTHORITY:

Permit No. 1790639/2

ADDITIONAL AUTHORITY

MINIBUS TAXI-TYPE SERVICE

KWANOKUTHULA TO DUINE

FROM KWANOKUTHULA TAXI RANK INTO SISHUBA STREET, RIGHT IN N2, LEFT IN PIESANG ROAD, RIGHT TO ROBBERG ROAD, LONGSHIPS DRIVE AND BACK SAME ROUTE. X31 KWANOKUTHULA - KEURBOOMS

FROM KWANOKUTHULA TAXI RANK INTO SISHUBA STREET, RIGHT ONTO N2 RIGHT TO KEURBOOMS STAND AND RETURN ALONG THE SAME ROUTE. X41 KWANOKUTHULA - MARKETSQUARE

FROM THE TAXI RANK AT THE CORNER OF SKOSANA AND SISHUBA STREET, KWANOKUTHULA, INTO SISHUBA STREET, RIGHT INTO N2, ALONG N2, RIGHT INTO MARINE DRIVE, LEFT INTO SEAWITCH AVENUE, TO TAXI RANK IN PLETTENBERG BAY. FROM PLETTENBERG BAY TAXI RANK, LEFT INTO HIGH STREET, LEFT TO BEACON WAY, THROUGH INTO MARKET SQUARE AND RETURN ALONG THE SAME ROUTE. **O90 KWANOKUTHULA - UMTHATHA** 

FROM KWANOKUTHULA TAXI RANK, LEFT INTO SKOSANA STREET, RIGHT INTO SISHUBA STREET, RIGHT AT N2, PROCEED VIA HUMANSDORP VIA NJOLI SQUARE, VIA GRAHAMSTOWN, VIA PEDDIE, THROUGH KING WILLIAM'S TOWN, THROUGH KOMGA, VIA BUTTERWORTH TAXI RANK, VIA IDUTYWA, PROCEED TO UMTHATHA TAXI RANK AND RETURN BY THE SAME ROUTE. **095 PLETTENBERG BAY - OUDTSHOORN** 

FROM PLETTENBERG BAY TAXI RANK VIA KNYSNA VIA MOSSELBAY PROCEED TO OUDTSHOORN TAXI RANK AND RETURN VIA THE SAME ROUTE. X39 PLETTENBERG BAY - GEORGE

FROM PLETTENBERG BAY TAXI RANK INTO MARINE DRIVE, LEFT ONTO N2 VIA KNYSNA, VIA SEDGEFIELD, VIA WILDERNESS, PROCEED TO GEORGE AND RETURN ALONG THE SAME ROUTE.

X40 PLETTENBERG BAY - MOSSELBAY

FROM PLETTENBERG BAY TAXI RANK, TURN RIGHT INTO MARINE DRIVE, LEFT ONTO N2, PROCEED VIA KNYSNA, VIA SEDGEFIELD, VIA WILDERNESS, VIA GEORGE, LEFT OFF N2 TO LANGEBERG MALL, TURN RIGHT AND PROCEED TO MOSSELBAY TAXI RANK AND RETURN ALONG THE SAME ROUTE.

OP.8385869. (2) TEMBELANI T ID NO 9007056272087. (3) DISTRICT: MOSSELBAAI. POSTAL ADDRESS: T94 NDANDA STREET, JOE SLOVO, MOSSEL-BAY, 6500. (4) NEW APPLICATION. (5) 1 X 15 PASSENGERS. (6) THE CONVEYANCE OF TAXI PASSENGERS. (7) AUTHORITY: MINIBUS TAXI SERVICE

858 MOSSEL BAY - MOSSEL BAY

FROM THE TAXI RANK IN MOSSEL BAY TO POINTS WITHIN THE MUNICIPAL AREA OF MOSSEL BAY AND RETURN.

OP.8385879. (2) MBALA JAMES MZWANDILE JM ID NO 5205045666088. (3) DISTRICT: KNYSNA. POSTAL ADDRESS: PO BOX 1019, PLETTENBERG BAY, PLETTENBERG BAY, 6600. (4) NEW APPLICATION. (5) 1 X 7 PASSENGERS. (6) THE CONVEYANCE OF TAXI PASSENGERS. (7) AUTHORITY: MINIBUS TAXI SERVICE

This gazette is also available free online at www.gpwonline.co.za

777 KWANONKUTHULA - PLETTENBERG BAY

FROM TAXI RANK AT CORNER OF SKOSANA AND SISHUBU STREETS KWANONKUTHULA, INTO SISHUBA STREET, RIGHT ONTO THE N2, ALONG N2, RIGHT INTO MARINE DRIVE, LEFT INTO SEAWITCH AVENUE TO THE TAXI RANK IN PLETTENBERG BAY AND RETURN ALONG THE SAME ROUTE.

826 PLETTENBERG BAY - KNYSNA

FROM TAXI RANK AT PLETTENBERG BAY INTO HOOG STREET RIGHT INTO MARINE ROAD LEFT INTO N2 LINK TO MAIN STREET KNYSNA LEFT INTO GREY STREET LEFT INTO NELSON STREET TO TAXI RANK AT KNYSNA AND RETURN ALONG THE SAME ROUTE. X41 KWANOKUTHULA - MARKETSQUARE

FROM THE TAXI RANK AT THE CORNER OF SKOSANA AND SISHUBA STREET, KWANOKUTHULA, INTO SISHUBA STREET, RIGHT INTO N2, ALONG N2, RIGHT INTO MARINE DRIVE, LEFT INTO SEAWITCH AVENUE, TO TAXI RANK IN PLETTENBERG BAY, FROM PLETTENBERG BAY TAXI RANK, LEFT INTO HIGH STREET, LEFT TO BEACON WAY, THROUGH INTO MARKET SQUARE AND RETURN ALONG THE SAME ROUTE. **O90 KWANOKUTHULA - UMTHATHA** 

FROM KWANOKUTHULA TAXI RANK, LEFT INTO SKOSANA STREET, RIGHT INTO SISHUBA STREET, RIGHT AT N2, PROCEED VIA HUMANSDORP VIA NJOLI SQUARE, VIA GRAHAMSTOWN, VIA PEDDIE, THROUGH KING WILLIAM'S TOWN, THROUGH KOMGA, VIA BUTTERWORTH TAXI RANK, VIA IDUTYWA, PROCEED TO UMTHATHA TAXI RANK AND RETURN BY THE SAME ROUTE. **095 PLETTENBERG BAY - OUDTSHOORN** 

FROM PLETTENBERG BAY TAXI RANK VIA KNYSNA VIA MOSSELBAY PROCEED TO OUDTSHOORN TAXI RANK AND RETURN VIA THE SAME ROUTE. X39 PLETTENBERG BAY - GEORGE

FROM PLETTENBERG BAY TAXI RANK INTO MARINE DRIVE, LEFT ONTO N2 VIA KNYSNA, VIA SEDGEFIELD, VIA WILDERNESS, PROCEED TO GEORGE AND RETURN ALONG THE SAME ROUTE.

X40 PLETTENBERG BAY - MOSSELBAY

FROM PLETTENBERG BAY TAXI RANK, TURN RIGHT INTO MARINE DRIVE, LEFT ONTO N2, PROCEED VIA KNYSNA, VIA SEDGEFIELD, VIA WILDERNESS, VIA GEORGE, LEFT OFF N2 TO LANGEBERG MALL, TURN RIGHT AND PROCEED TO MOSSELBAY TAXI RANK AND RETURN ALONG THE SAME ROUTE. **O88 KWANOKUTHULA - KHAYELITSHA** 

FROM KWANOKUTHULA TAXI RANK TURN LEFT INTO SKOSANA STREET THEN RIGHT INTO SISHUBA STREET, PROCEED TO THE N2 AND TURN LEFT AT THE N2, PROCEED ON THE N2 VIA KNYSNA, VIA TEMBALETHU, VIA MOSSELBAY, PASS RIVERSDALE, PASS SWELLENDAM, PASS RIVIERSONDEREND, PASS GRABOUW VIA SOMERSET WEST, PROCEED TO KHAYELITSHA RANK. DROP OFF AND PICK UP AND RETURN VIA THE SAME ROUTE. **096 KWANOKUTHULA - EAST LONDON** 

FROM KWANOKUTHULA TAXI RANK, LEFT INTO SKOSANA STREET, RIGHT INTO SISHUBA STREET, RIGHT ON N2, PROCEED VIA HUMANSDORP, VIA NJOLI SQUARE, PROCEED TO ALEXANDRIA, PASS THROUGH ALEXANDRIA PROCEED TOWARDS PORT ALFRED, PROCEED TO EAST LONDON TURN LEFT AT BUFFOLO STREET AND AGAIN LEFT TO EMTHINI TAXI RANK IN EAST LONDON.

**091 KWANOKUTHULA - QUEENSTOWN** 

FROM KWANOKUTHULA TAXI RANK. LEFT INTO SKOSANA STREET. RIGHT INTO SISHUBA STREET, RIGHT INTO N2, PROCEED VIA HUMANSDORP, VIA NJOLI SQUARE, VIA GRAHAMSTOWN VIA FORT BEAUFORT VIA SEYMORE VIA WHITTLESEA AND PROCEED TO QUEENSTOWN TAXI RANK DROP OFF AND PICK UP AND RETURN VIA THE SAME ROUTE. **092 KWANOKUTHULA - MIDDLEBURG CAPE** 

FROM KWANOKUTHULA TAXI RANK LEFT INTO SKOSANA STREET, RIGHT INTO SKOSANA STREET LEFT AT N2, PASS KNYSNA VIA GEORGE, PASS WILLOWMORE, PASS ABERDEEN, PASS GRAAFF REINET AND PROCEED TO MIDDELBURG CAPE TOWN TAXI RANK AND RETURN BY THE SAME ROUTE.

**O93 KWANOKUTHULA - LADY FRERE** 

FROM KWANOKUTHULA TAXI RANK LEFT INTO SKOSANA STREET, RIGHT INTO SISHUBA STREET, RIGHT AT N2, PASS HUMANSDORP VIA NJOLI SQUARE, VIA GRAHAMSTOWN, VIA FORT BEAUFORT, VIA SADA/WHITTLESEA VIA QUEENSTOWN PROCEED TO LADY FRERE AND RETURN VIA THE SAME ROUTE. 094 KWANOKUTHULA - LUSIKISIKI

-----

FROM KWANOKUTHULA TAXI RANK LEFT INTO SKOSANA STREET, RIGHT INTO SISHUBA STREET, RIGHT ON THE N2, PROCEED PAST HUMASDORP, VIA NJOLI SQUARE, VIA GRAHAMSTOWN, VIA PEDDIE, THROUGH KING WILLIAMS TOWN, PASS KOMGA, THROUGH BUTTERWORTH, VIA IDUTYWA THROUGH PASS THROUGH UMTATA, LIBODE AND PORT ST JOHNS, PROCEED TO LUSIKISIKI TAXI RANK AND RETURN VIA THE SAME ROUTE. 089 KWANOKUTHULA - EAST LONDON

FROM KWANOKUTHULA TAXI RANK TURN LEFT INTO SKOSANA STREET THEN RIGHT INTO SISHUBA STREET, PROCEED TOWARDS N2 AND TURN RIGHT AT THE N2, PROCEED ON N2 VIA HUMANSDORP VIA NJOLI SQUARE, THROUGH GRAHAMSTOWN, VIA PEDDIE, THROUGH KING WILLIAMS TOWN PROCEED PAST BERLIN AND PROCEED TO EMTHINI TAXI RANK IN EAST LONDON AND RETURN VIA THE SAME ROUTE. 097 KWANOKUTHULA - MDANTSANA

FROM KWANOKUTHULA TAXI RANK, LEFT INTO SKOSANA STREET, RIGHT INTO SKOSANA RIGHT ON N2, PROCEED VIA HUMANSDORP, VIA NJOLI SQUARE VIA GRAHAMSTOWN VIA PEDDIE, THROUGH KING WILLIAMS TOWN, PASS BERLIN, PROCEED TO MDANTSANA TAXI RANK.

X31 KWANOKUTHULA - KEURBOOMS

FROM KWANOKUTHULA TAXI RANK INTO SISHUBA STREET, RIGHT ONTO N2 RIGHT TO KEURBOOMS STAND AND RETURN ALONG THE SAME ROUTE.

OP.8385892. (2) MXOLISI NKEBE ID NO 8109166050089. (3) DISTRICT: MOSSELBAAI. POSTAL ADDRESS: 5415 NAUDE STREET, KWANONQABA, MOSSEL BAY, 6506. (4) ADDITIONAL AUTHROITY, PERMIT NO. 1882737/0 FROM MXOLISI NKEBE (13 X PASSENGERS, DISTRICT: MOSSELBAAI). (5) 1 X 13 PASSENGERS. (6) THE CONVEYANCE OF TAXI PASSENGERS. (7) AUTHORITY:

Permit No. 1882737/0 ADDITIONAL AUTHORITY

N2 MOSSELBAY - UMTATA

FROM MOSSELBAY TAXI RANK MAYIXHALE STREET, KWANONQABA RANK, LEFT IN LOUIS FOURIE ROAD, LEFT IN LINK ROAD ON N2 OFFRAMP, VIA GEORGE AIRPORT (MR347), JOIN TR101 TO BLANCO AND PROCEED WITH N9, UNIONDALE, WILLOWMORE, ABERDEEN, GRAAF-REINETTE, TURN RIGHT TO CRADOCK, TARKASTAD, QUEENSTOWN, COFIMVABA, ENGCOBO, UMTATA AND RETURN SUBJECT TO THE CONDITION THAT NO PASSENGERS ARE TO BE PICKED UP AFTER LEAVING MOSSELBAY AND ON THE RETURN JOURNEY THAT NO PASSENGERS TO BE SET DOWN BEFORE REACHING MOSSELBAY. X48 MOSSEL BAY - ENGCOBO

FROM KWANONQABA TAXI RANK, MAYIXHALE STREET, LEFT IN LOUIS FOURIE ROAD, LEFT INTO LINK ROAD ONTO THE N2 OFF-RAMP, VIA GEORGE AIRPORT (MR347), JOIN TR101 TO BLANCO AND PROCEED WITH N9 VIA UNIONALE, VIA ABERDEEN VIA GRAAF -REINETTE TURN RIGHT TO CRADOCK VIA TARKASTAD VIA QEEUNSTOWN, COFIMVABA TO ENGCOBO AND RETURN WITH THE SAME ROUTE. N1 MOSSELBAY - STERKSPRUIT

FROM MOSSELBAY TAXI RANK MAYIXHALE STREET, KWANONQABA RANK, LEFT IN LOUIS FOURIE ROAD, LEFT IN LINK ROAD ON N2 OFF-RAMP, GEORGE AIRPORT (MR347), JOIN

TR101 TO BLANCO AND PROCEED WITH N9, UNIONDALE, WILLOWMORE, ABERDEEN, GRAAF-REINETTE, MIDDELBURG, TURN LEFT JOIN R61, TO STEYNBURG, PROCEED STRAIGHT AND TURN LEFT, BURGERSDORP, ALIWAL NORTH, TURN LEFT, LADY GREY, TURN LEFT TO STERKSPRUIT AND RETURN, SUBJECT TO THE CONDITION THAT NO PASSENGERS ARE TO BE PICKED UP AFTER LEAVING MOSSELBAY AND ON THE RETURN JOURNEY THAT NO PASSENGERS ARE TO BE SET DOWN BEFORE REACHING MOSSELBAY. P79 MOSSEL BAY - LUSIKISIKI

FROM MOSSEL BAY VIA N2, GEORGE, KNYSNA, PLETTENEBRG BAY, TSITSIKAMA, PORT ELIZABETH, UITENHAGE, COLCHESTER, CRADOCK, PORT ALFRED, GRAHAMSTOWN, PEDDIE, KING WILLIAMS TOWN, BISHO, KOMGA, BUTTERWORTH, IDUTYWA, UMTATA TO LUSIKISIKI AND RETURN.

J9 MOSSELBAAI - OUDTSHOORN

FROM MOSSEL BAY TAXI RANK TURN RIGHT INTO MARSH STREET TURN RIGHT LOUIS FOURIE ROAD CROSS ROBINSEN PASS TURN RIGHT INTO VOORTREKKER STREET LEFT INTO ADDERLEY STREET LEFT INTO BOND STREET PROCEED UNTIL UNIE PLEIN TAXI RANK OUDTSHOORN AND RETURN ALONG THE SAME ROUTE. V28 MOSSEL BAY - MITCHELL'S PLAIN

FROM MOSSEL BAY LONG DISTANCE TAXI RANK JOIN N2 VIA SWELLENDAM VIA HEIDELBERG VIA CALEDON VIA GRABOUW VIA SOMERSET WEST TO MITCHELL'S PLAIN LONG DISTANCE TAXI RANK AND RETURN ALONG THE SAME ROUTE. W84 MOSSEL BAY - PORT ELIZABETH (NORWICH RANK)

FROM MOSSEL BAY TAXI RANK JOIN N2 VIA GEORGE SMALL TOWNS AND VILLAGE / FARMS VIA WILDERNESS VIA SEDGEFIELD VIA KNYSNA VIA PLETTENBERG BAY VIA TSITSIKAMA VIA HUMANSDORP TO PORT ELIZABETH (NORWICH RANK) AND RETURN. T62 MOSSEL BAY - KHAYELITSHA SITE C LONG DISTANCE

FROM MOSSEL BAY TAXI RANK VIA N2 VIA RIVERSDALE VIA SWELLENDAM VIA HEIDELBERG VIA RIVIERSONDEREND VIA CALEDON VIA GRABOUW VIA SOMERSET WEST TO KHAYELITSHA LONG DISTANCE TAXI RANK (KUWAIT) AND RETURN. U11 MOSSEL BAY - KNYSNA

FROM MOSSEL BAY LONG DISTANCE TAXI RANK VIA GROOT BRAKRIVIER VIA GEORGE VIA WILDERNESS VIA SEDGEFIELD TO KNYSNA TAXI RANK AND RETURN ALONG THE SAME ROUTE.

X43 MOSSEL BAY TO THEMBALETHU

FROM MOSSEL BAY LONG DISTANCE TAXI RANK, RIGHT IN POWRIE STREET, RIGHT IN MONTAQUE STREET, RIGHT IN CHURCH STREET, LEFT IN GEORGE ROAD, RIGHT IN LOUIS FOURIE ROAD, LEFT IN LINK ROAD, RIGHT ONTO THE N2 TO THEMBALETHU TAXI RANK AND RETURN ON THE SAME ROUTE.

OP.8385919. (2) NDUDE MONWABISI M ID NO 6802125789084. (3) DISTRICT: WYNBERG. POSTAL ADDRESS: 3623 NGCIKIZA STREET, OLD CROSS ROADS, NYANGA, 7750. (4) NEW APPLICATION. (5) 1 X 16 PASSENGERS. (6) THE CONVEYANCE OF TAXI PASSENGERS. (7) AUTHORITY: N65 PHILIPPI - ATHLONE STATION

PHILLIPI STATION TAXI RANK: LEFT INTO INGULUBE STREET, LEFT INTO LANSDOWNE ROAD, RIGHT INTO DUINEFONTEIN ROAD, LEFT INTO KLIPFONTEIN ROAD, ALONG KLIPFONTEIN ROAD, UNTIL LEFT INTO OLD KLIPFONTEIN ROAD TO THE TAXI RANK IN ATHLONE AND RETURN ALONG THE SAME ROUTE. N66 PHILIPPI - MOWBRAY

PHILLIPI STATION TAXI RANK: LEFT INTO INGULUBE STREET, LEFT INTO LANSDOWNE ROAD, RIGHT INTO DUINEFONTEIN ROAD, LEFT INTO KLIPFONTEIN ROAD, ALONG KLIPFONTEIN ROAD UNTIL IT BECOMES DURBAN ROAD TO TAXI RANK AT THE EASTERN SIDE OF MOWBRAY RAILWAY STATION MOWBRAY AND RETURN ALONG THE SAME ROUTE. N67 PHILIPPI - CAPE TOWN

PHILLIPI STATION TAXI RANK: LEFT INTO INGULUBE STREET, LEFT INTO LANSDOWNE ROAD, RIGHT INTO DUINEFONTEIN ROAD, LEFT N2 ALONG N2 SETTLERS WAY LEFT INTO OSWALD PIROW ROAD, RIGHT INTO TOP DECK CAPE TOWN RAILWAY STATION AND RETURN ALONG THE SAME ROUTE. LONG DISTANCE SERVICES

A53 NYANGA - UMTATA

FROM THE TAXI RANK IN NYANGA, INTO SITHANDDATU DRIVE, LEFT INTO ZWELITSHA DRIVE, LEFT INTO MILLER ROAD, RIGHT INTO OWEN ROAD, RIGHT INTO KLIPFONTEIN ROAD, LEFT INTO QUARRY ROAD, RIGHT INTO SETTLERS WAY (N2), LEFT ONTO R300, RIGHT ONTO N1, ALONG N1 TO BEAUFORT WEST, RIGHT ONTO R61, ALONG R61 TO ABERDEEN, LEFT ONTO R57 TO GRAAF-REINET, RIGHT ONTO R61 TO TAXI RANK IN UMTATA AND RETURN ALONG THE SAME ROUTE. A54 NYANGA - TELLE BRIDGE

FROM THE TAXI RANK IN NYANGA, INTO SITHANDDATU DRIVE, LEFT INTO ZWELITSHA DRIVE, LEFT INTO MILLER ROAD, RIGHT INTO OWEN ROAD, RIGHT INTO KLIPFONTEIN ROAD, LEFT INTO QUARRY ROAD, RIGHT INTO SETTLERS WAY (N2), LEFT ONTO R300, RIGHT ONTO N1, ALONG N1 TO COLESBERG, RIGHT ONTO R58 TO LADY GREY, RIGHT ONTO R393 TO STERKSPRUIT ONTO PALMIET AT TELLE BRIDGE AND RETURN ALONG THE SAME ROUTE.

A55 NYANGA - KING WILLIAMSTOWN

FROM THE TAXI RANK IN NYANGA, INTO SITHANDDATU DRIVE, LEFT INTO ZWELITSHA DRIVE, LEFT INTO MILLER ROAD, RIGHT INTO OWEN ROAD, RIGHT INTO KLIPFONTEIN ROAD, LEFT INTO QUARRY ROAD, RIGHT INTO SETTLERS WAY (N2), LEFT ONTO R300, RIGHT ONTO N1, ALONG N1 TO BEAUFORT WEST, RIGHT ONTO R61, ALONG R61 TO ABERDEEN, LEFT ONTO R57 TO GRAAF-REINET, RIGHT ONTO R63 TO KEISKAMMAHOEK, PROCEED ALONG R352 TO TANDALA, LEFT ONTO N2 TO KING WILLIAMS TOWN, RIGHT INTO WELLINGTON STREET TO TAXI RANK IN KING WILLIAMS TOWN AND RETURN ALONG THE SAME ROUTE.

A56 NYANGA - EAST LONDON

FROM THE TAXI RANK IN NYANGA, INTO SITHANDDATU DRIVE, LEFT INTO ZWELITSHA DRIVE, LEFT INTO MILLER ROAD, RIGHT INTO OWEN ROAD, RIGHT INTO KLIPFONTEIN ROAD, LEFT INTO QUARRY ROAD, RIGHT INTO SETTLERS WAY (N2), ALONG N2 TO EAST LONDON AND RETURN ALONG THE SAME ROUTE. C60 NYANGA - MATATIELE

FROM THE TAXI RANK IN NYANGA, INTO SITHANDDATU DRIVE, LEFT INTO ZWELITSHA DRIVE, LEFT INTO MILLER ROAD, RIGHT INTO OWEN ROAD, RIGHT INTO KLIPFONTEIN ROAD, LEFT INTO QUARRY ROAD, RIGHT INTO SETTLERS WAY (N2), LEFT ONTO R300, RIGHT ONTO N1, ALONG N1 TO HANOVER, LEFT ONTO N10 TO MIDDELBURG, LEFT ONTO R58 TO MATATIELE AND RETURN ALONG THE SAME ROUTE. S91 NYANGA - TSOLO

FROM THE TAXI RANK IN NYANGA, INTO SITHANDATHU AVENUE, LEFT INTO ZWELITSHA DRIVE, LEFT INTO MILLER ROAD, RIGHT INTO OWEN ROAD, RIGHT INTO KLIPFONTEIN ROAD, LEFT INTO BORCHERDS QUARRY ROAD LEFT INTO SETTLERS WAY ONTO N2, LEFT ONTO R300 RIGHT ONTO N1 ALONG THE N1 TO BEAUFORT WEST, RIGHT ONTO R61 LEFT ONTO N9 TO GRAAFF REINET ALONG N9 TO MIDDELBURG RIGHT AT R56 TO STEYNSBURG ALONG R56 TO INDWE VIA MACLEAR ALONG R56 TO TSOLO AND RETURN ALONG THE SAME ROUTE.

T27 - NYANGA - TSOLO

FROM THE TAXI RANK NYANGA, INTO SITHANDATHU AVENUE, LEFT INTO NTLANGANO CRESCENT, INTO BORCHERDS QUARRY ROAD, RIGHT INTO SETTLERS WAY, LEFT ONTO N2, LEFT ONTO R300, RIGHT ONTO N1 ALONG N1 TO BEAUFORT WEST, RIGHT INTO R61, LEFT ONTO N9 TO GRAAFF - REINET ALONG N9 ONTO R56 TO STEYNSBURG INTO MOLTENO, INTO DODRECHT, INTO INDWE, INTO UGIE INTO MCLEAR TO TSOLO AND

RETURN ALONG THE SAME ROUTE. **T28 NYANGA - LUSIKISIKI** 

FROM THE TAXI RANK IN NYANGA, INTO SITHANDATHU AVENUE, LEFT INTO NTLANGANO CRESCENT, INTO BORCHERDS QUARRY ROAD, RIGHT INTO SETTLERS WAY, LEFT ONTO N2, LEFT ONTO R300, RIGHT ONTO N1 ALONG N1 TO BEAUFORT WEST, RIGHT ONTO R61, LEFT ONTO N9 TO GRAAFF - REINET, RIGHT ONTO N10 TO CRADOCK, FROM N10 RIGHT ONTO R61 TO TARKASTAD RIGHT ONTO N6 TO QUEENSTOWN INTO CATHCART RIGHT INTO COFIMVABE INTO ENGCOBO INTO UMTATA, LEFT INTO N2 TO QUMBU, INTO MOUNT FLETCHER, INTO FLAGSTAFF TO LUSISKISIKI AND RETURN ALONG THE SAME ROUTE. T29 NYANGA - PORT ST. JOHNS

FROM THE TAXI RANK IN NYANGA, INTO SITHANDATHU AVENUE, LEFT INTO NTLANGANO CRESCENT, INTO BORCHERDS QUARRY ROAD, RIGHT INTO SETTLERS WAY, LEFT INTO R300, RIGHT ONTO N1 ALONG N1 TO BEAUFORT WEST, RIGHT INTO R61, LEFT ONTO N9 TO GRAAF - REINET, RIGHT INTO N10 TO CRADOCK, FROM N10 RIGHT INTO R61 TO TARKASTAD RIGHT ONTO N6 TO QUEENSTOWN INTO CATHCART ROAD, RIGHT INTO R61 TO COFIMVABA INTO ENGCOBO INTO UMTATA INTO BANDINGVILLE INTO LIBODE VIA NTLAZA TO PORT ST. JOHNS AND RETURN ALONG THE SAME ROUTE. T30 NYANGA - COFFI BAY

FROM THE TAXI RANK IN NYANGA, INTO SITHANDU AVENUE, LEFT INTO NTLANGANO CRESCENT, INTO BORCHERDS QUARRY ROAD, RIGHT INTO SETTLERS WAY, LEFT ONTO N2, LEFT ONTO R300, RIGHT ONTO N1 ALONG N1 TO BEAUFORT WEST, RIGHT INTO R61 LEFT ONTO N9 TO GRAAFF - REINET, RIGHT ONTO N10 TO CRADOCK, FROM N10 RIGHT INTO R61 TO TARKASTAD RIGHT ONTO N6 TO QUEENSTOWN INTO CATHCART ROAD, RIGHT INTO COFIMVABA, INTO ENGCOBO INTO UMTATA LEFT INTO N2 LEFT INTO VIEDGERSVILLE ROAD TO MQUANDULI TO COFFI BAY AND RETURN ALONG THE SAME ROUTE.

T31 NYANGA - BHIZANA

FROM THE TAXI RANK IN NYANGA, INTO SITHANDATHU AVENUE, LEFT INTO NTLANGANO CRESCENT, INTO BORCHERDS QUARRY ROAD, RIGHT INTO SETTLERS WAY, LEFT ONTO N2, LEFT ONTO R300, RIGHT ONTO N1 ALONG N1 TO BEAUFORT WEST, RIGHT ONTO R61, LEFT ONTO N9 GRAAFF - REINET, RIGHT ONTO N10 TO CRADOCK, FROM N10 RIGHT ONTO R61 TO UMTATA, LEFT ONTO N2 TO MOUNT AYLIFF RIGHT ONTO R61 TO BHIZANA AND RETURN ALONG THE SAME ROUTE. T32 NYANGA - ELLIOTDALE (XHORHA)

FROM THE TAXI RANK IN NYANGA, INTO SITHANDATHU AVENUE, LEFT INTO NTLANGANO CRESCENT, INTO BORCHERDS QUARRY ROAD, RIGHT INTO SETTLERS WAY, LEFT ONTO N2, LEFT ONTO R300, RIGHT ONTO N1 ALONG N1 TO BEAUFORT WEST, RIGHT ONTO R61, LEFT ONTO N9 TO GRAAFF - REINET, RIGHT ONTO N10 TO CRADOCK, FROM N10 RIGHT ONTO R61 TO TARKASTAD RIGHT ONTO N6 TO QUEENSTOWN INTO CATHCART ROAD, RIGHT INTO R61 TO COFIMVABA RIGHT TO TSOMO INTO NGQAMAKHWE TO NDABAKAZI LEFT ONTO N2 TO B UTTERWORTH INTO IDUTYWA ALONG N2 RIGHT INTO VIEDGESVILLE INTO MQUANDULI TO ELLIOTDALE AND RETURN ALONG THE SAME ROUTE T33 NYANGA - PORT ELIZABETH

FROM THE TAXI RANK IN NYANGA, INTO SITHANDATHU AVENUE, LEFT INTO NTLANGANO CRESCENT, INTO BORCHERDS QUARRY ROAD, RIGHT INTO SETTLERS WAY (N2) VIA GRABOUW VIA CALEDON ALONG N2 INTO RIVIERSENDEREND INTO SWELLENDAM INTO RIVERSDALE VIA MOSSEL BAY BACK TO N2 VIA GEORGE BACK TO N2 INTO UITENHAGE TO PORT ELIZABETH AND RETURN ALONG THE SAME ROUTE T34 NYANGA - EAST LONDON

FROM THE TAXI RANK IN NYANGA. INTO SITHANDATHU AVENUE. LEFT INTO NLANGANO CRESCENT, INTO BORCHERDS QUARRY ROAD, RIGHT INTO SETTLERS WAY (N2) ALONG N2 TO PORT ELIZABETH INTO GRAHAMSTOWN, SETTLERS WAY, BACK TO N2 ALONG N2 INTO PEDDIE IN KING WILLIAMS TOWN INTO MDANTSANE INTO EAST LONDON AND RETURN ALONG THE SAME ROUTE.

V51 NYANGA - PORT ELIZABETH

FROM NYANGA CENTRAL MINIBUS TAXI TERMINUS SITUATED AT THE CORNER OF EMMS DRIVE, RIGHT INTO EMMS DRIVE, LEFT INTO TERMINUS ROAD, LEFT INTO GREAT DUTCH STREET, WHICH BECOMES NTLANGANO CRESCENT STRAIGHT INTO BORCHERDS QUARRY ROAD, RIGHT ONTO THE N2 PROCEED STRAIGHT ALONG THE N2 TO RIVIERSONDEREND, SWELLENDAM, HEIDELBERG, RIVERSDALE, GEORGE, KNYSNA, PLETTENBERG BAY TO PORT ELIZABETH AND RETURN ALONG THE SAME ROUTE. V78 NYANGA - EAST LONDON

FROM NYANGA CENTRAL MINIBUS TAXI TERMINUS SITUATED AT THE CORNER OF EMMS DRIVE, RIGHT INTO EMMS DRIVE, LEFT INTO TERMINUS ROAD, LEFT INTO GREAT DUTCH STREET, WHICH BECOMES NTLANGANO CRESCENT STRAIGHT INTO BORCHERDS QUARRY ROAD, RIGHT ONTO THE N2 PROCEED STRAIGHT ALONG THE N2 TO GRABOUW, CALEDON, SWELLENDAM, RIVIERSONDEREND, MOSSEL BAY, GEORGE, KNYSNA, PORT ELIZABETH, PORT ALFRED, GRAHAMSTOWN, PEDDIE TO EAST LONDON AND RETURN ALONG THE SAME ROUTE.

V79 NYANGA - EAST LONDON

FROM NYANGA CENTRAL MINIBUS TAXI TERMINUS SITUATED AT THE CORNER OF EMMS DRIVE, RIGHT INTO EMMS DRIVE, LEFT INTO TERMINUS ROAD, LEFT INTO GREAT DUTCH STREET, WHICH BECOMES NTLANGANO CRESCENT STRAIGHT INTO BORCHERDS QUARRY ROAD, RIGHT ONTO THE N2 TURN LEFT INTO R300 PROCEED STRAIGHT ALONG THE R300, RIGHT ONTO N1 OFF-RAMP ONTO THE N1 TOWARDS PAARL, WORCESTER, ASHTON, SWELLENDAM, HEIDELBERG, GEORGE, KNYSNA, PLETTENBERG BAY,PORT ELIZABETH, PORT ALFRED TO EAST LONDON AND RETURN ALONG THE SAME ROUTE. V80 NYANGA - MATATIELE

FROM NYANGA CENTRAL MINIBUS TAXI TERMINUS SITUATED AT THE CORNER OF EMMS DRIVE, RIGHT INTO EMMS DRIVE, LEFT INTO TERMINUS ROAD, LEFT INTO GREAT DUTCH STREET, WHICH BECOMES NTLANGANO CRESCENT STRAIGHT INTO BORCHERDS QUARRY ROAD, RIGHT ONTO THE N2 TURN LEFT INTO R300 PROCEED STRAIGHT ALONG THE R300, RIGHT ONTO N1 OFF-RAMP ONTO THE N1 TOWARDS PAARL, WORCESTER, LAINGSBURG, BEAUFORT WEST, ABERDEEN, GRAAFF-REINET, MIDDLEBURG, STEYNSBERG, MOLTENO, DORDRECHT, INDWE, ELLIOT, UGIE, MACLEAR, MOUNT FLETCHER TO MATATIELE AND RETURN ALONG THE SAME ROUTE. V81 NYANGA - MATATIELE

FROM NYANGA CENTRAL MINIBUS TAXI TERMINUS SITUATED AT THE CORNER OF EMMS DRIVE, RIGHT INTO EMMS DRIVE, LEFT INTO TERMINUS ROAD, LEFT INTO GREAT DUTCH STREET, WHICH BECOMES NTLANGANO CRESCENT STRAIGHT INTO BORCHERDS QUARRY ROAD, RIGHT ONTO THE N2 TURN LEFT INTO R300 PROCEED STRAIGHT ALONG THE R300, RIGHT ONTO N1 OFF-RAMP ONTO THE N1 TOWARDS PAARL, WORCESTER, LAINGSBURG, BEAUFORT WEST, ABERDEEN, GRAAFF-REINET, CRADOCK, TARKASTAD, QUEENSTOWN, LADY FRERE, CALLA, ELLIOT, UGIE, MACLEAR, MOUNT FLETCHER TO MATATIELE AND RETURN ALONG THE SAME ROUTE. V82 NYANGA - KEISKAMMAHOEK

\_\_\_\_\_

FROM NYANGA CENTRAL MINIBUS TAXI TERMINUS SITUATED AT THE CORNER OF EMMS DRIVE, RIGHT INTO EMMS DRIVE, LEFT INTO TERMINUS ROAD, LEFT INTO GREAT DUTCH STREET, WHICH BECOMES NTLANGANO CRESCENT STRAIGHT INTO BORCHERDS QUARRY ROAD, RIGHT ONTO THE N2 TURN LEFT INTO R300 PROCEED STRAIGHT ALONG THE R300, RIGHT ONTO N1 OFF-RAMP ONTO THE N1 TOWARDS PAARL, WORCESTER, LAINGSBURG, BEAUFORT WEST, ABERDEEN, GRAAFF-REINET, PEARSTON, COOKHOUSE, FORT BEAUFORT, ALICE, PEDDIE TO KEISKAMMAHOEK AND RETURN ALONG THE SAME ROUTE.

V83 NYANGA - CALA

FROM NYANGA CENTRAL MINIBUS TAXI TERMINUS SITUATED AT THE CORNER OF EMMS DRIVE, RIGHT INTO EMMS DRIVE, LEFT INTO TERMINUS ROAD, LEFT INTO GREAT DUTCH STREET, WHICH BECOMES NTLANGANO CRESCENT STRAIGHT INTO BORCHERDS QUARRY ROAD, RIGHT ONTO THE N2 TURN LEFT INTO R300 PROCEED STRAIGHT ALONG THE R300, RIGHT ONTO N1 OFF-RAMP ONTO THE N1 TOWARDS PAARL, WORCESTER, LAINGSBURG, BEAUFORT WEST, ABERDEEN, GRAAFF-REINET, CRADOCK, TARKASTAD, QUEENSTOWN, LADY FRERE TO CALA AND RETURN ALONG THE SAME ROUTE. V84 NYANGA - UMTATA

FROM NYANGA CENTRAL MINIBUS TAXI TERMINUS SITUATED AT THE CORNER OF EMMS DRIVE, RIGHT INTO EMMS DRIVE, LEFT INTO TERMINUS ROAD, LEFT INTO GREAT DUTCH STREET, WHICH BECOMES NTLANGANO CRESCENT STRAIGHT INTO BORCHERDS QUARRY ROAD, RIGHT ONTO THE N2 TURN LEFT INTO R300 PROCEED STRAIGHT ALONG THE R300, RIGHT ONTO N1 OFF-RAMP ONTO THE N1 TOWARDS PAARL, WORCESTER, LAINGSBURG, BEAUFORT WEST, ABERDEEN, GRAAFF-REINET, CRADOCK, TARKASTAD, QUEENSTOWN, COFIMVABA, TSOMO, NGQAMAKWE, BUTTERWORTH, CENTANE, IDUTYWA, ELLIOTSDALE, MQANDULI TO UMTATA AND RETURN ALONG THE SAME ROUTE. V85 NYANGA - WILLOWVALE

FROM NYANGA CENTRAL MINIBUS TAXI TERMINUS SITUATED AT THE CORNER OF EMMS DRIVE, RIGHT INTO EMMS DRIVE, LEFT INTO TERMINUS ROAD, LEFT INTO GREAT DUTCH STREET, WHICH BECOMES NTLANGANO CRESCENT STRAIGHT INTO BORCHERDS QUARRY ROAD, RIGHT ONTO THE N2 TURN LEFT INTO R300 PROCEED STRAIGHT ALONG THE R300, RIGHT ONTO N1 OFF-RAMP ONTO THE N1 TOWARDS PAARL, WORCESTER, LAINGSBURG, BEAUFORT WEST, ABERDEEN, GRAAFF-REINET, CRADOCK, TARKASTAD, QUEENSTOWN, COFIMVABA, TSOMO, NGQAMAKWE, BUTTERWORTH, CENTANE TO WILLOWVALE AND RETURN ALONG THE SAME ROUTE. T V86 NYANGA - UMTATA

\_\_\_\_\_

FROM NYANGA CENTRAL MINIBUS TAXI TERMINUS SITUATED AT THE CORNER OF EMMS DRIVE, RIGHT INTO EMMS DRIVE, LEFT INTO TERMINUS ROAD, LEFT INTO GREAT DUTCH STREET, WHICH BECOMES NTLANGANO CRESCENT STRAIGHT INTO BORCHERDS QUARRY ROAD, RIGHT ONTO THE N2 TURN LEFT INTO R300 PROCEED STRAIGHT ALONG THE R300, RIGHT ONTO N1 OFF-RAMP ONTO THE N1 TOWARDS PAARL, WORCESTER, LAINGSBURG, BEAUFORT WEST, ABERDEEN, GRAAFF-REINET, MIDDLEBURG, STEYNSBURG, THREE SISTERS, HANOVER, COLESBURG, BURGERSDORP, ALIWAL NORTH, STERKSPRUIT, CRADOCK, SADA, QUEENSTOWN, LADY FRERE, COFIMVABA, TSOMO, ENGCOBO, DORDRECHT, INDWE, UGIE, MACLEAR, TSOLO, QUMBU, MOUNT FRERE, MOUNT FLETCHER, MATATIELE, KOKSTAD, PEARSTON, ADELAIDE, FORT BEAUFORT, ALICE, PEDDIE, KING WILLIAMS TOWN, EAST LONDON, BUTTERWORTH, CENTANE, IDUTYWA, WILLOWVALE TO UMTATA AND RETURN ALONG THE SAME ROUTE. V87 NYANGA - TELLE BRIDGE

\_\_\_\_\_

FROM NYANGA CENTRAL MINIBUS TAXI TERMINUS SITUATED AT THE CORNER OF EMMS DRIVE, RIGHT INTO EMMS DRIVE, LEFT INTO TERMINUS ROAD, LEFT INTO GREAT DUTCH STREET, WHICH BECOMES NTLANGANO CRESCENT STRAIGHT INTO BORCHERDS QUARRY ROAD, RIGHT ONTO THE N2 TURN LEFT INTO R300 PROCEED STRAIGHT ALONG THE R300, RIGHT ONTO N1 OFF-RAMP ONTO THE N1 TOWARDS PAARL, WORCESTER, LAINGSBURG, BEAUFORT WEST, THREE SISTERS, RICHMOND, HANOVER, COLESBURG, VENTERSTAD, BURGERSDORP, ALIWAL NORTH, STERKSPRUIT TO TELLE BRIDGE AND RETURN ALONG THE SAME ROUTE. V88 NYANGA - BHIZANA

V88 NYANGA - BHIZA

FROM NYANGA CENTRAL MINIBUS TAXI TERMINUS SITUATED AT THE CORNER OF EMMS DRIVE, RIGHT INTO EMMS DRIVE, LEFT INTO TERMINUS ROAD, LEFT INTO GREAT DUTCH STREET, WHICH BECOMES NTLANGANO CRESCENT STRAIGHT INTO BORCHERDS QUARRY ROAD, RIGHT ONTO THE N2 TURN LEFT INTO R300 PROCEED STRAIGHT ALONG THE R300, RIGHT ONTO N1 OFF-RAMP ONTO THE N1 TOWARDS PAARL, WORCESTER, LAINGSBURG, BEAUFORT WEST, ABERDEEN, GRAAFF-REINET, CRADOCK, TARKASTAD, QUEENSTOWN, COFIMVABA, ENGCOBO, UMTATA, QUMBU, MOUNT FRERE, MOUNT FLETCHER, MOUNT AYLIFF TO BHIZANA AND RETURN ALONG THE SAME ROUTE.

OP.8385943. (2) SIYABULELA MAQHWAZIMA ID NO 8406055623087. (3) DISTRICT: MOSSELBAAI. POSTAL ADDRESS: 5477 FREEDOM STREET, ASLA PARK, MOSSEL BAY, 6506. (4) NEW APPLICATION. (5) 1 X 15 PASSENGERS. (6) THE CONVEYANCE OF TAXI PASSENGERS. (7) AUTHORITY: 858 MOSSEL BAY - MOSSEL BAY

FROM THE TAXI RANK IN MOSSEL BAY TO POINTS WITHIN THE MUNICIPAL AREA OF MOSSEL BAY AND RETURN.

OP.8386010. (2) DLAYEDWA TALLBOY T ID NO 5206155681081. (3) DISTRICT: MOSSELBAAI. POSTAL ADDRESS: P.O BOX 11019, HEIDERAND, MOSSEL BAY, 6500. (4) ADDITIONAL AUTHORITY, PERMIT NO. 1875536/0 FROM DLAYEDWA TALLBOY T (15 X PASSENGERS, DISTRICT: MOSSELBAAI). (5) 1 X 15 PASSENGERS. (6) THE CONVEYANCE OF TAXI PASSENGERS. (7) AUTHORITY:

Permit No. 1875536/0 ADDITIONAL AUTHORITY

X43 MOSSEL BAY TO THEMBALETHU

FROM MOSSEL BAY LONG DISTANCE TAXI RANK, RIGHT IN POWRIE STREET, RIGHT IN MONTAQUE STREET, RIGHT IN CHURCH STREET, LEFT IN GEORGE ROAD, RIGHT IN LOUIS FOURIE ROAD, LEFT IN LINK ROAD, RIGHT ONTO THE N2 TO THEMBALETHU TAXI RANK AND RETURN ON THE SAME ROUTE. W84 MOSSEL BAY - PORT ELIZABETH (NORWICH RANK)

FROM MOSSEL BAY TAXI RANK JOIN N2 VIA GEORGE SMALL TOWNS AND VILLAGE / FARMS VIA WILDERNESS VIA SEDGEFIELD VIA KNYSNA VIA PLETTENBERG BAY VIA TSITSIKAMA VIA HUMANSDORP TO PORT ELIZABETH (NORWICH RANK) AND RETURN. N1 MOSSEL BAY - STERKSPRUIT

FROM MOSSEL BAY TAXI RANK MAYIXHALE STREET, KWANONQABA RANK, LEFT IN LOUIS FOURIE ROAD, LEFT INTO LINK ROAD ONTO N2 OFF-RAMP, GEORGE AIRPORT (MR347), JOIN TR101 TO BLANCO AND PROCEED WITH N9, UNIONDALE, WILLOWMORE, ABERDEEN, GRAAFF-REINETTE, MIDDELBURG, TURN LEFT JOIN R61, TO STEYNBURG, PROCEED STRAIGHT AND TURN LEFT, BURGERSDORP, ALIWAL NORTH, TURN LEFT, LADY GREY, TURN LEFT TO STERKSPRUIT AND RETURN, SUBJECT TO THE CONDITION THAT NO PASSENGERS ARE TO BE PICKED UP AFTER LEAVING MOSSEL BAY AND ON THE RETURN JOURNEY THAT NO PASSENGERS ARE TO BE SET DOWN BEFORE REACHING MOSSEL BAY. X54 MOSSEL BAY - NJOLI

-----

FROM MOSSEL BAY TAXI RANK INTO MARSH STREET TURN RIGHT INLOUIS FOURIE ROAD TURN LEFT IN LINK ROAD TURN RIGHT ONTO THE N2 VIA GEORGE, VIA WILDERNESS, VIA SEDGEFIELD, KNYSNA, VIA PLETTENBERG BAY VIA TSITSIKAMMA, VIA HUMANSDORP VIA JEFFREYS BAY, TO NJOLI TAXI RANK AND RETURN BACK ALONG THE SAME ROUTE. X55 MOSSEL BAY - BEAUFORT WEST

FROM MOSSEL BAY TAXI RANK TURN RIGHT IN LOUIS FOURIE ROAD, JOIN THE R328 VIA BRANDWACHT VIA RUITER BOS VIA OUDTSHOORN, VIA DYSSEL DORP VIA DE RUST TO BEAUFORT WEST AND RETURN BACK ALONG THE SAME ROUTE. U4 MOSSEL BAY - LADY FRERE

FROM MOSSEL BAY LONG DISTANCE TAXI RANK VIA N2, VIA GEORGE VIA UNIONDALE VIA WILLOWMORE VIA ABERDEEN VIA GRAAF REINETTE VIA CRADOCK VIA TARKASTAD VIA QUEENSTOWN TO LADY FRERE TAXI RANK AND RETURN ALONG THE SAME ROUTE. J9 MOSSELBAY - OUDTSHOORN

FROM MOSSEL BAY TAXI RANK TURN RIGHT INTO MARSH STREET TURN RIGHT LOUIS FOURIE ROAD CROSS ROBINSEN PASS TURN RIGHT INTO VOORTREKKER STREET LEFT INTO ADDERLEY STREET LEFT INTO BOND STREET PROCEED UNTIL UNIE PLEIN TAXI RANK OUDTSHOORN AND RETURN ALONG THE SAME ROUTE. N2 MOSSEL BAY - UMTATA

FROM MOSSEL BAY TAXI RANK MAYIXHALE STREET, KWANONQABA RANK, LEFT IN LOUIS FOURIE ROAD, LEFT INTO LINK ROAD ONTO N2 OFF-RAMP, VIA GEORGE AIRPORT (MR347), JOIN TR101 TO BLANCO AND PROCEED WITH N9, UNIONDALE, WILLOWMORE, ABERDEEN, GRAAFF-REINETTE, TURN RIGHT TO CRADOCK, TARKASTAD, QUEENSTOWN, COFIMVABA, ENGCOBO, UMTATA AND RETURN SUBJECT TO THE CONDITION THAT NO PASSENGERS ARE TO BE PICKED UP AFTER LEAVING MOSSEL BAY AND ON THE RETURN JOURNEY THAT NO PASSENGERS TO BE SET DOWN BEFORE REACHING MOSSEL BAY. X48 MOSSEL BAY - ENGCOBO

FROM KWANONQABA TAXI RANK, MAYIXHALE STREET, LEFT IN LOUIS FOURIE ROAD, LEFT INTO LINK ROAD ONTO THE N2 OFFRAMP, VIA GEORGE AIRPORT (MR347), JOIN TR101 TO BLANCO AND PROCEED WITH N9 VIA UNIONALE, VIA ABERDEEN VIA GRAAF-REINETTE TURN RIGHT TO CRADOCK VIA TARKASTAD VIA QEEUNSTOWN, COFIMVABA TO ENGCOBO AND RETURN WITH THE SAME ROUTE. V28 MOSSEL BAY - MITCHELL'S PLAIN

FROM MOSSEL BAY LONG DISTANCE TAXI RANK JOIN N2 VIA SWELLENDAM VIA HEIDELBERG VIA CALEDON VIA GRABOUW VIA SOMERSET WEST TO MITCHELL'S PLAIN LONG DISTANCE TAXI RANK AND RETURN ALONG THE SAME ROUTE. U11 MOSSEL BAY - KNYSNA

FROM MOSSEL BAY LONG DISTANCE TAXI RANK VIA GROOT BRAKRIVIER VIA GEORGE VIA WILDERNESS VIA SEDGEFIELD TO KNYSNA TAXI RANK AND RETURN ALONG THE SAME ROUTE.

U10 MOSSEL BAY - UMTATA

FROM MOSSEL BAY LONG DISTANCE TAXI RANK VIA GEORGE VIA KNYSNA VIA PLETTENBERG BAY VIA HUMANSDORP VIA JEFFREY'S BAY VIA PORT ELIZABETH VIA GRAHAMS TOWN VIA PEDDIE VIA KING WILLIAMSTOWN VIA KOMGA VIA BUTTERWORTH TO UMTATA TAXI RANK AND RETURN ALONG THE SAME ROUTE. T62 MOSSEL BAY - KHAYELITSHA SITE C LONG DISTANCE

FROM MOSSEL BAY TAXI RANK VIA N2 VIA RIVERSDALE VIA SWELLENDAM VIA HEIDELBERG VIA RIVIERSONDEREND VIA CALEDON VIA GRABOUW VIA SOMERSET WEST TO KHAYELITSHA LONG DISTANCE TAXI RANK (KUWAIT) AND RETURN. W86 MOSSEL BAY - KHAYELITSHA

FROM MOSSEL BAY VIA RIVERSDALE VIA HEIDELBERG, VIA SWELLENDAM TURN RIGHT TO ROBERTSON, VIA WORCESTER TURN LEFT TO N1 PAARL, VIA KRAAIFONTEIN, TURN LEFT TO R300 AND TURN LEFT TO N2, TO KHAYELITSHA AND RETURN. U52 MOSSEL BAY - LUSIKISIKI

FROM MOSSEL BAY LONG DISTANCE TAXI RANK VIA BLANCO, VIA UNIONDALE VIA ABERDEEN VIA GRAAF - REINET VIA CRADOCK VIA QUEENSTOWN VIA COMFIMVABA VIA ENGCOBO VIA UMTATA TO LUSIKISIKI TAXI RANK AND RETURN ALONG THE SAME ROUTE. O75 MOSSEL BAY - LUSIKISIKI

FROM MOSSEL BAY TAXI RANK VIA N2 VIA GEORGE VIA KNYSNA VIA PLETTENBERG BAY VIA HUMANSDORP VIA PORT ELIZABETH VIA KING WILLIAMS TOWN VIA UMTATA TO LUSIKISIKI LONG DISTANCE RANK AND RETURN ALONG THE SAME ROUTE. U40 MOSSEL BAY - NOUPOORT

FROM KWA NONQABA TAXI RANK IN MOSSEL BAY VIA N2 VIA GEORGE VIA UNIONDALE VIA WILLOWMORE VIA GRAAF - REINET VIA MIDDLEBURG CAPE TO NOUPOORT AND RETURN ALONG THE SAME ROUTE. MOSSEL BAY - KIMBERLEY

FROM MOSSEL BAY, VIA N2, VIA GEORGE, VIA UNIONDALE, VIA WILLOWMORE, VIA GRAFF -REINETTE, VIA MIDDLEBURG TO NOUPOORT RETURN ALONG THE SAME ROUTE.

OP.8386022. (2) SIBUSISO S ID NO 8405035544082. (3) DISTRICT: MOSSELBAAI. POSTAL ADDRESS: 18 QUEEN STREET, KWA-NOKUTHULA, MOSSEL-BAY, 6506. (4) NEW APPLICATION. (5) 1 X 15 PASSENGERS. (6) THE CONVEYANCE OF TAXI PASSENGERS. (7) AUTHORITY: MINIBUS TAXI SERVICE

858 MOSSEL BAY - MOSSEL BAY

FROM THE TAXI RANK IN MOSSEL BAY TO POINTS WITHIN THE MUNICIPAL AREA OF

MOSSEL BAY AND RETURN.

OP.8386043. (2) BONGA MONDLI BM ID NO 9101115618081. (3) DISTRICT: MOSSELBAAI. POSTAL ADDRESS: 04 STOFILE STREET, KWANONQABA, MOSSEL-BAY, 6506. (4) NEW APPLICATION. (5) 1 X 15 PASSENGERS. (6) THE CONVEYANCE OF TAXI PASSENGERS. (7) AUTHORITY: 858 MOSSEL BAY - MOSSEL BAY

FROM THE TAXI RANK IN MOSSEL BAY TO POINTS WITHIN THE MUNICIPAL AREA OF MOSSEL BAY AND RETURN.

OP.8386066. (2) NCONCOBELA PRINCE P ID NO 6808135543080. (3) DISTRICT: MOSSELBAAI. POSTAL ADDRESS: POSBUS 806, DAGAMASKOP, MOSSELBAY, 6501. (4) NEW APPLICATION. (5) 1 X 15 PASSENGERS. (6) THE CONVEYANCE OF TAXI PASSENGERS. (7) AUTHORITY: MINIBUS TAXI SERVICE

858 MOSSEL BAY - MOSSEL BAY

FROM THE TAXI RANK IN MOSSEL BAY TO POINTS WITHIN THE MUNICIPAL AREA OF MOSSEL BAY AND RETURN.

OP.8386104. (2) BONGANI MBUTYU ID NO 8903026119088. (3) DISTRICT: MOSSELBAAI. POSTAL ADDRESS: 75 DYWILI STREET, CIVIC PARK, MOSSEL BAY, 6506. (4) NEW APPLICATION. (5) 1 X 15 PASSENGERS. (6) THE CONVEYANCE OF OTHER. (7) AUTHORITY: MINIBUS TAXI SERVICE

X43 MOSSEL BAY TO THEMBALETHU

FROM MOSSEL BAY LONG DISTANCE TAXI RANK, RIGHT IN POWRIE STREET, RIGHT IN MONTAQUE STREET, RIGHT IN CHURCH STREET, LEFT IN GEORGE ROAD, RIGHT IN LOUIS FOURIE ROAD, LEFT IN LINK ROAD, RIGHT ONTO THE N2 TO THEMBALETHU TAXI RANK AND RETURN ON THE SAME ROUTE.

W84 MOSSEL BAY - PORT ELIZABETH (NORWICH RANK)

FROM MOSSEL BAY TAXI RANK JOIN N2 VIA GEORGE SMALL TOWNS AND VILLAGE / FARMS VIA WILDERNESS VIA SEDGEFIELD VIA KNYSNA VIA PLETTENBERG BAY VIA TSITSIKAMA VIA HUMANSDORP TO PORT ELIZABETH (NORWICH RANK) AND RETURN. N1 MOSSEL BAY - STERKSPRUIT

FROM MOSSEL BAY TAXI RANK MAYIXHALE STREET, KWANONQABA RANK, LEFT IN LOUIS FOURIE ROAD, LEFT INTO LINK ROAD ONTO N2 OFF-RAMP, GEORGE AIRPORT (MR347). JOIN TR101 TO BLANCO AND PROCEED WITH N9, UNIONDALE, WILLOWMORE, ABERDEEN, GRAAFF-REINETTE, MIDDELBURG, TURN LEFT JOIN R61, TO STEYNBURG, PROCEED STRAIGHT AND TURN LEFT, BURGERSDORP, ALIWAL NORTH, TURN LEFT, LADY GREY, TURN LEFT TO STERKSPRUIT AND RETURN, SUBJECT TO THE CONDITION THAT NO PASSENGERS ARE TO BE PICKED UP AFTER LEAVING MOSSEL BAY AND ON THE RETURN JOURNEY THAT NO PASSENGERS ARE TO BE SET DOWN BEFORE REACHING MOSSEL BAY. X54 MOSSEL BAY - NJOLI

FROM MOSSEL BAY TAXI RANK INTO MARSH STREET TURN RIGHT INLOUIS FOURIE ROAD TURN LEFT IN LINK ROAD TURN RIGHT ONTO THE N2 VIA GEORGE, VIA WILDERNESS, VIA SEDGEFIELD, KNYSNA, VIA PLETTENBERG BAY VIA TSITSIKAMMA, VIA HUMANSDORP VIA JEFFREYS BAY, TO NJOLI TAXI RANK AND RETURN BACK ALONG THE SAME ROUTE. X55 MOSSEL BAY - BEAUFORT WEST

FROM MOSSEL BAY TAXI RANK TURN RIGHT IN LOUIS FOURIE ROAD, JOIN THE R328 VIA BRANDWACHT VIA RUITER BOS VIA OUDTSHOORN, VIA DYSSEL DORP VIA DE RUST TO BEAUFORT WEST AND RETURN BACK ALONG THE SAME ROUTE. **U4 MOSSEL BAY - LADY FRERE** 

FROM MOSSEL BAY LONG DISTANCE TAXI RANK VIA N2, VIA GEORGE VIA UNIONDALE VIA WILLOWMORE VIA ABERDEEN VIA GRAAF REINETTE VIA CRADOCK VIA TARKASTAD VIA QUEENSTOWN TO LADY FRERE TAXI RANK AND RETURN ALONG THE SAME ROUTE. J9 MOSSELBAY - OUDTSHOORN

FROM MOSSEL BAY TAXI RANK TURN RIGHT INTO MARSH STREET TURN RIGHT LOUIS FOURIE ROAD CROSS ROBINSEN PASS TURN RIGHT INTO VOORTREKKER STREET LEFT INTO ADDERLEY STREET LEFT INTO BOND STREET PROCEED UNTIL UNIE PLEIN TAXI RANK OUDTSHOORN AND RETURN ALONG THE SAME ROUTE. N2 MOSSEL BAY - UMTATA

#### \_\_\_\_\_

FROM MOSSEL BAY TAXI RANK MAYIXHALE STREET, KWANONQABA RANK, LEFT IN LOUIS FOURIE ROAD, LEFT INTO LINK ROAD ONTO N2 OFF-RAMP, VIA GEORGE AIRPORT (MR347), JOIN TR101 TO BLANCO AND PROCEED WITH N9, UNIONDALE, WILLOWMORE, ABERDEEN, GRAAFF-REINETTE, TURN RIGHT TO CRADOCK, TARKASTAD, QUEENSTOWN, COFIMVABA, ENGCOBO, UMTATA AND RETURN SUBJECT TO THE CONDITION THAT NO PASSENGERS ARE TO BE PICKED UP AFTER LEAVING MOSSEL BAY AND ON THE RETURN JOURNEY THAT NO PASSENGERS TO BE SET DOWN BEFORE REACHING MOSSEL BAY. X48 MOSSEL BAY - ENGCOBO

FROM KWANONQABA TAXI RANK, MAYIXHALE STREET, LEFT IN LOUIS FOURIE ROAD, LEFT INTO LINK ROAD ONTO THE N2 OFFRAMP, VIA GEORGE AIRPORT (MR347), JOIN TR101 TO BLANCO AND PROCEED WITH N9 VIA UNIONALE, VIA ABERDEEN VIA GRAAF-REINETTE TURN RIGHT TO CRADOCK VIA TARKASTAD VIA QEEUNSTOWN, COFIMVABA TO ENGCOBO AND RETURN WITH THE SAME ROUTE. V28 MOSSEL BAY - MITCHELL'S PLAIN

FROM MOSSEL BAY LONG DISTANCE TAXI RANK JOIN N2 VIA SWELLENDAM VIA HEIDELBERG VIA CALEDON VIA GRABOUW VIA SOMERSET WEST TO MITCHELL'S PLAIN LONG DISTANCE TAXI RANK AND RETURN ALONG THE SAME ROUTE. U11 MOSSEL BAY - KNYSNA

FROM MOSSEL BAY LONG DISTANCE TAXI RANK VIA GROOT BRAKRIVIER VIA GEORGE VIA WILDERNESS VIA SEDGEFIELD TO KNYSNA TAXI RANK AND RETURN ALONG THE SAME ROUTE.

U10 MOSSEL BAY - UMTATA

FROM MOSSEL BAY LONG DISTANCE TAXI RANK VIA GEORGE VIA KNYSNA VIA PLETTENBERG BAY VIA HUMANSDORP VIA JEFFREY'S BAY VIA PORT ELIZABETH VIA GRAHAMS TOWN VIA PEDDIE VIA KING WILLIAMSTOWN VIA KOMGA VIA BUTTERWORTH TO UMTATA TAXI RANK AND RETURN ALONG THE SAME ROUTE. T62 MOSSEL BAY - KHAYELITSHA SITE C LONG DISTANCE

FROM MOSSEL BAY TAXI RANK VIA N2 VIA RIVERSDALE VIA SWELLENDAM VIA HEIDELBERG VIA RIVIERSONDEREND VIA CALEDON VIA GRABOUW VIA SOMERSET WEST TO KHAYELITSHA LONG DISTANCE TAXI RANK (KUWAIT) AND RETURN. W86 MOSSEL BAY - KHAYELITSHA

FROM MOSSEL BAY VIA RIVERSDALE VIA HEIDELBERG, VIA SWELLENDAM TURN RIGHT TO ROBERTSON, VIA WORCESTER TURN LEFT TO N1 PAARL, VIA KRAAIFONTEIN, TURN LEFT TO R300 AND TURN LEFT TO N2, TO KHAYELITSHA AND RETURN. U52 MOSSEL BAY - LUSIKISIKI

FROM MOSSEL BAY LONG DISTANCE TAXI RANK VIA BLANCO, VIA UNIONDALE VIA ABERDEEN VIA GRAAF - REINET VIA CRADOCK VIA QUEENSTOWN VIA COMFIMVABA VIA ENGCOBO VIA UMTATA TO LUSIKISIKI TAXI RANK AND RETURN ALONG THE SAME ROUTE. O75 MOSSEL BAY - LUSIKISIKI

FROM MOSSEL BAY TAXI RANK VIA N2 VIA GEORGE VIA KNYSNA VIA PLETTENBERG BAY VIA HUMANSDORP VIA PORT ELIZABETH VIA KING WILLIAMS TOWN VIA UMTATA TO LUSIKISIKI LONG DISTANCE RANK AND RETURN ALONG THE SAME ROUTE. U40 MOSSEL BAY - NOUPOORT

FROM KWA NONQABA TAXI RANK IN MOSSEL BAY VIA N2 VIA GEORGE VIA UNIONDALE

VIA WILLOWMORE VIA GRAAF - REINET VIA MIDDLEBURG CAPE TO NOUPOORT AND

RETURN ALONG THE SAME ROUTE. MOSSEL BAY - KIMBERLEY FROM MOSSEL BAY, VIA OUDSHOORN VIA BEAUFORTH WEST VIA VICTORIA WEST VIA BRITZTOWN VIS STRYDENBERG WEG VIA HOPE TOWN TO KIMBERLY AND RETURN BACK ALONG THE SAME ROUTE. SCHOLAR SERVICE THE CONVEYANCE OF LEARNERS FROM THEIR PLACES OF RESIDENCE SITUATED IN MOSSELBAY TO THEIR RESPECTIVE SCHOOL NAMELY T.M NDANDA PRIMARY SCHOOL, ISALATHISO PRIMARY SCHOOL, ERIKA PRIMARY SCHOOL AND ST. BLAZE PRIMARY SCHOOL AND RETURN. TIME TABLE MORNING: 06H00 - 08H00 AFTERNOON: 13H00 - 17H00 STAFF SERVICE THE CONVEYANCE OF STAFF FROM THEIR PLACES OF RESIDENCE SITUATED IN ASLA PARK, JOE SLOVO AND KWA NONQABA TO THEIR PLACE OF EMPLOYMENT NAMELY THORBURN SECURITY SOLUTION AND RETURN. TIME TABLE MORNING: 05H00 - 06H00 AFTERNOON: 17H00 - 18H00 OP.8386132. (2) MAHLUBONKE POSWAYO ID NO 8010045744084. (3) DISTRICT: KNYSNA. POSTAL ADDRESS: PO BOX 3680, GEORGE INDUSTRIA, GEORGE, 6530. (4) NEW APPLICATION. (5) 1 X 15 PASSENGERS. (6) THE CONVEYANCE OF TAXI PASSENGERS. (7) AUTHORITY: J18 SEDGEFIELD - KNYSNA FROM TAXI RANK IN KING FISCHER STREET, SEDGEFIELD, RIGHT ONTO N2 TURN RIGHT INTO MAIN STREET ONTO N2 PROCEED TO KNYSNA THEN TURN RIGHT INTO NELSON STREET PROCEED TO TAXI RANK IN KNYSNA TURN RIGHT INTO RAWSON STREET PROCEED MAIN ROAD ONTO N2 TURN LEFT ONTO N2 AND RETURN ALONG THE SAME ROUTE. **P87 SIZAMILE TOWNSHIP - SEDGEFIELD** FROM OSTERVANGER ROAD IN SIZAMILE TO QUALI STREET AND TURN RIGHT TO KING FISHER STREET TURN LEFT ON THE CIRCLE TO TARENTAL STREET IN SEDGEFIELD TO THE TAXI RANK AND RETURN VIA THE SAME ROUTE. **U55 SEDGEFIELD - SEDGEFIELD** FROM SEDGEFIELD TAXI RANK TO POINTS WITHIN THE MUNICIPALITY AREA OF SEDGEFIELD AND RETURN. OP.8386159. (2) KHUTHELE CLARENCE MPEHLO KCM ID NO 7504255585089. (3) DISTRICT: WYNBERG. POSTAL ADDRESS: 2503 NTOKOZO STREET, OLD CROSSROAD, CAPE TOWN, 7750. (4) NEW APPLICATION. (5) 1 X 16 PASSENGERS. (6) THE CONVEYANCE OF OTHER. (7) AUTHORITY: CHARTER SERVICE FROM PICK UP POINTS WITHIN A RADIUS OF 35 KILOMETRES FROM PLACE OF BUSINESS SITUATED AT 2503 NTOKOZO STREET, OLD CROSS ROADS, NYANGA TO POINTS WITHIN THE REPUBLIC OF SOUTH AFRICA AND RETURN. OP.8386164. (2) PRECIOUS NOLUTHANDO MASETI PNM ID NO 7510060498087. (3) DISTRICT: KUILSRIVIER. POSTAL ADDRESS: 20 WATERBLOM STREET, WESTBANK, CAPE TOWN, 7580. (4) NEW APPLICATION. (5) 1 X 16 PASSENGERS. (6) THE CONVEYANCE OF OTHER. (7) AUTHORITY: CHARTER SERVICE FROM PICK UP POINTS WITHIN A RADIUS OF 30 KILOMETRES FROM PLACE OF BUSINESS SITUATED AT 20 WATERBLOM STREET, WESBANK TO POINTS WITHIN THE REPUBLIC OF

### SOUTH AFRICA AND RETURN.

OP.8386165. (2) NONKOLISO SOMDAKA NS ID NO 7309190802080. (3) DISTRICT: STRAND. POSTAL ADDRESS: 25490 HOWARD STREET, ASANDA VILLAGE, CAPE TOWN, 7140. (4) NEW APPLICATION. (5) 1 X 16 PASSENGERS. (6) THE CONVEYANCE OF OTHER. (7) AUTHORITY: CHARTER SERVICE

FROM PICK UP POINTS SITUATED WITHIN A RADIUS OF 35 KILOMETRES FROM PLACE OF BUSINESS SITUATED AT 25490 HOWARD STREET, ASANDA VILLAGE, STRAND TO POINTS WITHIN THE REPUBLIC OF SOUTH AFRICA AND RETURN.

OP.8386166. (2) KLAAS ATHENKOSI PATRICK AP ID NO 8910045799089. (3) DISTRICT: CAPE TOWN. POSTAL ADDRESS: 4497 DESMOND TUTU STREET, PHILLIPI, OTTERY, 7750. (4) NEW APPLICATION. (5) 1 X 8 PASSENGERS. (6) THE CONVEYANCE OF OTHER. (7) AUTHORITY: CHARTER SERVICE

FROM PICK UP POINTS SITUATED WITHIN A RADIUS OF 35 KILOMETRES FROM PLACE OF BUSINESS SITUATED AT 26 MZONALI STREET, DU NOON, MILNERTON TO POINTS WITHIN THE REPUBLIC OF SOUTH AFRICA AND RETURN.

OP.8386174. (2) MENDU BONGIKHAYA MB ID NO 8703146113080. (3) DISTRICT: KUILSRIVIER. POSTAL ADDRESS: 14 AZANIA CRESCENT, HAPPY VALLEY, KUILSRIVER, 7580. (4) NEW APPLICATION. (5) 1 X 16 PASSENGERS. (6) THE CONVEYANCE OF OTHER. (7) AUTHORITY: CHARTER SERVICE

#### -----

FROM PICK UP POINTS SITUATED WITHIN A RADIUS OF 35 KILOMETRES FROM PLACE OF BUSINESS SITUATED AT AZANIA CRESCENT, EXTENTION 14, KUILSRIVER TO POINTS WITHIN THE REPUBLIC OF SOUTH AFRICA AND RETURN. CHARTER SERVICE

FROM PICK UP POINTS SITUATED WITHIN A RADIUS OF 35 KILOMETRES FROM PLACE OF BUSINESS SITUATED AT DILIYA CLOSE, EXTENTION 25, HARARE TO POINTS WITHIN THE REPUBLIC OF SOUTH AFRICA AND RETURN. STAFF SERVICE

THE CONVEYANCE OF STAFF FROM THEIR PLACE OF EMPLOYMENT NAMLEY MIKES KITCHEN MILNERTON TO THEIR PLACES OF RESIDENCE SITUATED IN BROOKLYN, MAITLAND, SALT RIVER, DELFT, WESTBANK AND KUILSRIVER AND RETURN. TIME TABLE

#### 6 DAYS PER WEEK

OP.8386178. (2) SIDUKWANA PHOLILE DAVID PD ID NO 6311055862085. (3) DISTRICT: WYNBERG. POSTAL ADDRESS: 44576 NKAKA STREET, MAKHAZA, KHAYELITSHA, 7784. (4) NEW APPLICATION. (5) 1 X 16 PASSENGERS. (6) THE CONVEYANCE OF TAXI PASSENGERS. (7) AUTHORITY: E79 KUWAIT - HARARE

-----

FROM TAXI RANK IN SITE C KUWAIT, LEFT INTO SOLOMON TSHUKU STREET, LEFT INTO MAPHONGWANA AVENUE, RIGHT INTO LANSDOWNE ROAD, INTO LUZUKO AND DRIFTSAND, INTO OLD FAURE ROAD, BACK INTO LANSDOWNE ROAD, RIGHT INTO MEW WAY, LEFT INTO PAMA ROAD, RIGHT INTO KUSANA ROAD, RIGHT INTO MAKABENI ROAD, LEFT INTO SPINE ROAD, LEFT INTO NTLAZANE ROAD, RIGHT INTO STEVE BIKO ROAD, LEFT INTO BUKWAYO ROAD, RIGHT INTO NCUMO ROAD, RIGHT INTO FUNZA STREET, INTO KUYASA, INTO WALTER SISULU ROAD, INTO MAKAYA OSCAR MPETHA, INTO TAMBO ROAD, INTO BATANDWA NDONDO ROAD TO HARARE AND RETURN ALONG THE SAME ROUTE. E80 KUWAIT - MAKAZA

FROM TAXI RANK IN SITE C KUWAIT, LEFT INTO SOLOMON TSHUKU STREET, LEFT INTO MAPHONGWANA AVENUE, RIGHT INTO LANSDOWNE ROAD, INTO LUZUKO AND DRIFTSAND, INTO OLD FAURE ROAD, BACK INTO LANSDOWNE ROAD, RIGHT INTO MEW WAY, LEFT INTO PAMA ROAD, RIGHT INTO KUSANA ROAD, RIGHT INTO MAKABENI ROAD, LEFT INTO SPINE ROAD, INTO LWANDLE DRIVE, INTO ALBERTINA SISULU, INTO MONGEZI ROAD, INTO LAWULO, RIGHT INTO LANSDOWNE ROAD, INTO TUTU AVENUE, RIGHT INTO LINDELA ROAD TO MAKAZA AND RETURN ALONG THE SAME ROUTE. E81 KUWAIT - MACASSAR

FROM TAXI RANK IN SITE C KUWAIT, RIGHT INTO SOLOMON TSHUKU STREET, LEFT INTO LANSDOWNE ROAD, RIGHT INTO MEW WAY, LEFT INTO PAMA ROAD, LEFT INTO BONGA DRIVE (M45), INTO SULANI DRIVE, INTO NYATHI AVENUE, INTO LANSDOWNE ROAD, RIGHT INTO FUKUTHA ROAD, INTO CEKECHA ROAD TO MACASSAR AND RETURN ALONG THE SAME ROUTE.

OP.8386202. (2) GLADMAN ARNOLD ANDREAS GAA ID NO 8608125084089. (3) DISTRICT: WYNBERG. POSTAL ADDRESS: 33 BUFFALO STREET, MITCHELLS PLAIN, CAPE TOWN, 7785. (4) NEW APPLICATION. (5) 1 X 13 PASSENGERS. (6) THE CONVEYANCE OF OTHER. (7) AUTHORITY: SCHOLAR SERVICE

-----

THE CONVEYANCE OF LEARNERS FROM THEIR PLACES OF RESIDENCE SITUATED IN MITCHELL'S PLAIN TO THEIR RESEPCTIVE SCHOOL NAMELY SPINE ROAD HIGH AND RETURN. TIME TABLE

MORNING: 06H45 - 08H00 AFTERNOON:15H00 - 16H00 STAFF SERVICE

THE CONVEYANCE OF STAFF FROM THEIR PLACES OF RESIDENCE SITUATED IN PHILLIPI, KHAYELITSHA AND MITCHELL'S PLAIN TO THEIR PLACE EMPLOYMENT NAMELY DEBONAIRS MANDALAY AND STEERS PROMENADE AND RETURN. TIME TABLE

EVENING: 20H00 - 00H00

OP.8386209. (2) NTSHAYI ISAAC VICTOR IV ID NO 5803095902088. (3) DISTRICT: WYNBERG. POSTAL ADDRESS: ZONE 16 ROOM 5, BLUE LINE HOSTELS, LANGA, 7455. (4) NEW APPLICATION. (5) 1 X 16 PASSENGERS. (6) THE CONVEYANCE OF OTHER. (7) AUTHORITY: CHARTER SERVICE

FROM PICK UP POINTS SITUATED WITHIN A RADIUS OF 40 KILOMETRES FROM PLACE OF BUSINESS SITUATED AT ZONE 5 EXTENTION 16 LANGA TO POINTS WITHIN THE REPUBLIC OF SOUTH AFRICA AND RETURN. STAFF SERVICE

-----

THE CONVEYANCE OF STAFF FROM THEIR PLACE OF EMPLOYMENT NAMELU DSV HEALTHCARE CDU TO THEIR PLACES OF RESIDENCE SITUATED IN PHILLIPI, NYANGA EAST, HEIDEVELD AND LANGA AND RETURN. TIME TABLE

MORNING: 05H00 - 07H00 EVENING: 22H00 - 00H00

OP.8386210. (2) KONGELA SIMON XOLANI SX ID NO 8205205812081. (3) DISTRICT: WYNBERG. POSTAL ADDRESS: N217 NO.12, ZWELITSHA DRIVE, NYANGA EAST, 7750. (4) NEW APPLICATION. (5) 1 X 16 PASSENGERS. (6) THE CONVEYANCE OF OTHER. (7) AUTHORITY: CHARTER SERVICE

FROM PICK UP POINTS SITUATED WITHIN A RADIUS OF 35 KILOMETRES FROM PLACE OF BUSINESS SITUATED AT ZWELITSHA, NYANGA TO POINTS WITHIN THE REPUBLIC OF SOUTH AFRICA AND RETURN.

OP.8386212. (2) KEITUMETSE NEO BUTI LEBEKO KNL ID NO 9101115947084. (3) DISTRICT: CAPE TOWN. POSTAL ADDRESS: 85 PARK LITABE, 21 PARKLANDS MAIN ROAD, MILNERTON, 7441. (4) NEW APPLICATION. (5) 1 X 5 PASSENGERS. (6) THE CONVEYANCE OF OTHER. (7) AUTHORITY: CHARTER SERVICE FROM PICK UP POINTS SITUATED WITHIN A RADIUS OF 50 KILOMETRES FROM PLACE OF BUSINESS SITUATED AT 85 PARK ROYAL 21 PARKLANDS MAIN ROAD TO POINTS WITHIN THE REPUBLIC OF SOUTH AFRICA AND RETURN. OP.8386219. (2) MAYOBA ANDILE A ID NO 4810105693087. (3) DISTRICT: WYNBERG. POSTAL ADDRESS: 140 NY111 ROAD, GUGULETU, 7750. (4) NEW APPLICATION. (5) 1 X 15 PASSENGERS. (6) THE CONVEYANCE OF OTHER. (7) AUTHORITY: CHARTER SERVICE FROM PICK UP POINTS WITHIN A RADIUS OF 35 KILOMETRES FROM PLACE OF BUSINESS SITUATED AT NY111 NO.140 GUGULETHU TO POINTS WITHIN THE REPUBLIC OF SOUTH AFRICA AND RETURN. OP.8386227. (2) SHERIZE OCTOBER ID NO 8606160042087. (3) DISTRICT: MOSSELBAAI. POSTAL ADDRESS: 72 HOPE STREET, EXTENTION 8, MOSSEL BAY, 6501. (4) NEW APPLICATION. (5) 1 X 15 PASSENGERS. (6) THE CONVEYANCE OF OTHER. (7) AUTHORITY: CHARTER SERVICE FROM PICK UP POINTS SITUATED WITHIN MOSSEL BAY TO POINTS WITIHIN THE REPUBLIC OF SOUTH AFRICA AND RETURN. SCHOLAR SERVICE THE CONVEYANCE OF LEARNERS FROM THEIR RESSIDENTIAL AREA IN MOSSEL BAY TO THEIR RESPECTIVE SCHOOLS NAMELY RIDGEVIEW PRIMARY SCHOOL, HILLCREST SECONDARY SCHOOL, POINT HIGH SCHOOL AND SOA BRAS HIGH SCHOOL AND RETURN. TIME TABLE MORNING : 06H00 - 08H00 AFTERNOON : 12H00 - 16H00 STAFF SERVICE THE CONVEYANCE OF STAFF FROM THEIR PLACES OF RESIDENCE SITUATED IN MOSSEL BAY TO THEIR PLACE OF EMPLOYMENT NAMLEY ITAKENE TRADING 270, MOSS INDUSTRIAL AREA AND SEAVUMA FISHING AND RETURN. TIME TABLE MORNING: 05H00 - 09H00 AFTERNOON: 12H30 - 15H30 EVENING: 18H30 - 00H00 OP.8386229. (2) XIBIYA ZWELIBALELE ID NO 6106055706088. (3) DISTRICT: KNYSNA. POSTAL ADDRESS: POSBUS 10401, KNYSNA, 6570. (4) NEW APPLICATION. (5) 1 X 15 PASSENGERS. (6) THE CONVEYANCE OF OTHER. (7) AUTHORITY: MINIBUS TAXÍ SERVICE: 996 KNYSNA - HORNLEE FROM TAXI RANK AT NELSON STREET KNYSNA RIGHT INTO ST GEORGE STREET LEFT INTO MARKET STREET RIGHT INTO MAIN STREET TO INTERSECTION WITH N2 RIGHT WITH TURN OFF TO HORNLEE LEFT INTO SUNRIDGE STREET LEFT INTO DAVIDSON STREET HORNLEE AND RETURN ALONG THE SAME ROUTE 997 KNYSNA - NEKKIES FROM TAXI RANK AT NELSON STREET KNYSNA RIGHT INTO ST GEORGE STREET LEFT INTO MARKET STREET RIGHT INTO MAIN STREET TO INTERSECTION WITH N2 ALONG THE N2 LEFT WITH TURN OFF TO NEKKIES LEFT INTO UNION ROAD TILL DROP OFF POINT INTO NEKKIES AND RETURN ALONG THE SAME ROUTE. 998 KNYSNA - CONCORDIA (KNYSNA)

FROM TAXI RANK AT NELSON STREET KNYSNA RIGHT INTO ST GEORGE STREET RIGHT INTO GREY STREET STRAIGHT PASS WHITE INFORMAL SETTLEMENT TO CONCARDIA

(KNYSNA) AND RETURN ALONG THE SAME ROUTE. 999 KNYSNA - KEURHOEK

FROM TAXI RANK AT NELSON STREET KNYSNA RIGHT INTO GEORGE STREET RIGHT INTO GREY STREET LEFT INTO INTERSECTION WITH N2 ALONG N2 FOR 8KM TILL TURN OFF TO KEURHOEK SUBURB AND RETURN ALONG THE SAME ROUTE. 867 KNYSNA - KNYSNA

FROM TAXI RANK AT KNYSNA TO POINTS WITHIN THE MUNICIPAL AREA OF KNYSNA AND RETURN.

P86 KNYSNA SANLAM TAXI RANK - PORT ELIZABETH

FROM SANLAM TAXI RANK IN KNYSNA TURN LEFT TO N2 VIA PLETTENBERG BAY VIA HUMANSDORP VIA JEFFREYS BAY PROCEED TO PORT ELIZABETH TURN LEFT TO STRUANDALE ROAD TO DAKU ROAD TO NJOLI SQUARE TAXI RANK DROP OFF. P83 KNYSNA SANLAM TAXI RANK - QUEENSTOWN

FROM SANLAM TANI RANK IN KNYSNA JOIN N2 PASS PLETTENBERG BAY PASS HUMANSDORP, PASS JEFFREYS BAY, PASS PORT ELIZABETH, PASS GRAHAMSTOWN, PASS FORT BEAUFORT, PASS SEYMORE, PASS WITTLESEA PROCEED TO QUEENSTOWN TAXI RANK DROP OFF AND RETURN.

P85 KNYSNA SANLAM TAXI RANK - UMTATA

FROM SANLAM TAXI RANK IN KNYSNA TURN LEFT JOIN N2 PASS PLETTENBERG BAY, PASS HUMANSDORP, PASS JEFFREY'S BAY, PASS PORT ELIZABETH, PASS GRAHAMSTOWN PASS FORT BEAUFORT PASS CATH CART PASS COFIMVABA PASS ENGCOBO PROCEED TO UMTATA TAXI RANK DROPP OF AND RETURN. P82 KNYSNA SANLAM TAXI RANK - KEISKAMAHOEK

FROM SANLAM TAXI RANK IN KNYSNA TURN LEFT JOIN N2 PASS PLETTENBERG BAY, PASS HUMANSDORP, PASS JEFFREY'S BAY, PASS PORT ELIZABETH, PASS GRAHAMSTOWN, PASS FORT BEAUFORT, PASS ALICE, PASS MIDDLEDRIFT, PASS DEBENEK, TURN LEFT PASS NTABAKANDODA AND PROCEED TO KEISKAMAHOEK TAXI RANK DROP OFF AND RETURN.

P84 KNYSNA SANLAM TAXI RANK - LUSIKISIKI

FROM SANLAM TAXI RANK IN KNYSNA TURN LEFT TO JOIN N2 VIA PLETTENBERG BAY VIA HUMANSDORP VIA JEFFREYS BAY VIA PORT ELIZABETH VIA GRAHAMSTOWN VIA PEDDIE VIA KING WILLIAMS TOWN VIA KOMGA VIA BUTTERWORTH VIA IDUTYWA VIA UMTATA VIA LIBODE VIA PORT ST. JOHNS PROCEED TO LUSIKISIKI TAXI RANK DROP OFF.

P81 KNYSNA SANLAM TAXI RANK - EAST LONDON

FROM SANLAM TAXI RANK IN KNYSNA JOIN THE N2 PASS PLETTENBERG BAY, PASS HUMANSDORP, PASS JEFFREYS BAY, PASS PORT ELIZABETH, PASS PORT ALFRED AND PROCEDD TO EAST LONDON TAXI RANK DROP OFF AND RETURN. P80 KNYSNA SANLAM TAXI RANK - KHAYELITSHA (CAPE TOWN)

FROM SANLAM TAXI RANK IN KNYSNA JOIN THE N2 VIA SEDGEFIELD VIA WILDERNESS VIA GEORGE VIA MOSSEL BAY VIA ALBERTINA VIA RIVERSDALE VIA SWEELENDAM VIA RIVIERSONDEREND VIA SOMERSET WEST PROCEED TO CAPE TOWN TAXI RANK DROP OFF, NYANGA TAXI RANK DROP OFF, KHAYELITSHA RANK DROP OFF AND BELLVILLE TAXI RANK DROP OFF AND COME BACK THE SAME ROUTE. U46 SANLAM TAXI RANK - MATATIELE

FROM SANLAM TAXI RANK IN KNYSNA TURN LEFT JOIN N2 PASS PLETTENBERG BAY PASS HUMANSDORP PASS JEFFREYS BAY PASS PORT ELIZABETH PASS FORT BEAUFORT PASS SEYMOUR PASS WHITTLESEA PASS QUEENSTOWN PASS LADY FRERE PASS CALA PASS ELLIOT PASS UGIE PASS MACLEAR PASS MOUNT FLETCHER AND PROCEED TO MATATIELE DROP - OFF AND PICK- UP AND RETURN ALONG THE SAME ROUTE. U47 SANLAM TAXI RANK - QUMBU

\_\_\_\_\_

FROM SANLAM TAXI RANK IN KNYSNA TURN LEFT JOIN N2 PASS PLETTENBERG BAY PASS HUMANSDORP PASS JEFFREYS BAY PASS PORT ELIZABETH PASS GRAHAMSTOWN PASS PEDDIE PASS KING WILLIAMS TOWN PASS KOMGA PASS BUTTERWORTH PASS IDUTYWA PASS UMTATA PASS TSOLO PROCEED TO QUMBU DROP-OFF AND PICK- UP AND RETURN ALONG THE SAME ROUTE.

U48 SANLAM TAXI RANK - ELLIOT

FROM SANLAM TAXI RANK IN KNYSNA TURN RIGHT JOIN N2 PASS WILDERNESS PASS GEORGE PASS UNIONDALE PASS WILLOWMORE PASS ABERDEEN PASS GRAAF REINET PASS CRADOCK PASS TARKASTAD PASS QUEENSTOWN PASS LADY FRERE PASS CALA PROCEED TO ELLIOT DROP-OFF AND PICK-UP AND RETURN ALONG THE SAME ROUTE. N14 KNYSNA - KING WILLIAMS TOWN

FROM THE TAXI RANK TO NELSON STREET, TURN RIGHT AT THE ROBOT, TURN RIGHT AGAIN OUT OF TOWN, ON N2, VIA PLETTENBERGBAY, VIA HUMANSDORP, PORT ELIZABETH, GRAHAMSTOWN, PEDDIE AND KING WILLIAMS TOWN, DROP OFF AT THE RANK IN KING WILLIAMS TOWN, COME BACK TO PORT ELIZABETH, LOAD AT THE RANK AND RETURN TO KNYSNA.

V64 KNYSNA - JOHANNESBURG

FROM SANLAM TAXI RANK IN KNYSNA VIA SEDGEFIELD VIA GEORGE VIA OUDTSHOORN VIA DE RUST VIA BEAUFORT WEST VIA COLESBURG VIA BLOEMFONTEIN VIA WELKOM VIA KROONSTAD TO JOHANNESBURG PARK STATION TAXI RANK. DROP OFF AND PICK UP AND RETURN ALONG THE SAME ROUTE. W42 KNYSNA - SEDGEFIELD

FROM KNYSNA TAXI RANK IN NELSON STREET ONTO N2 TO SEDGEFIELD TAXI RANK IN VINK STREET AND RETURN. P24 KNYSNA - PLETTENBERG BAY

P24 KNTSNA - PLETTENDERGE

FROM TAXI RANK STAND STAND IN NELSON STREET, KNYSNA ALONG THE N2 TO PLETTENBERG BAY, TURN OFF FOR KWANOKUTHULA, RIGHT TO SHUBA STREET DROP OFF IN KWANOKUTHULA TAXI RANK STAND AND RETURN TO KNYSNA WITH THE SAME ROUTE NO PASSENGERS TO BE PICKED UP, ONLY DROP OFF AND RETURN BACK. T88 KNYSNA - KHAYELITSHA, SITE B

FROM SANLAM TAXI RANK IN KNYSNA TURN LEFT JOIN N2 VIA SEDGEFIELD VIA WILDERNESS VIA GEORGE VIA MOSSELBAY VIA ALBERTINIA VIA RIVERSDALE VIA SWELLENDAM VIA RIVIERSONDEREND VIA SOMERSET WEST AND PROCEED TO KHAYALITSHA TAXI RANK, SITE B, DROP OFF AND RETURN. P10 KNYSNA - GEORGE

------

FROM THE RANK IN NELSON STREET ONTO THE N2 TOWARDS GEORGE ONTO COURTWAY STREET LEFT INTO MEADE STREET RIGHT INTO DONNERAILLE SQUARE, DROP OFF ONLY AND RETURN ALONG THE SAME ROUTE. 974 KNYSNA - DAMSEBOS

------

FROM TAXI RANK IN NELSON STREET KNYSNA, RIGHT INTO GEORGE STREET, LEFT INTO MARKET STREET, RIGHT INTO MAIN ROAD, STRAIGHT ONTO THE N2 PROCEED TO TURN-OFF FOR DAMSEBOS TO DAMSEBOS AND RETURN ALONG THE SAME ROUTE. Y4 KNYSNA - OUDTSHOORN

FROM SANLAM TAXI RANK IN KNYSNA, ONTO N2, VIA WILDERNESS, VIA GEORGE, OVER OUTENIQUA PASS, PROCEED TO UNION SQUARE OUDTSHOORN TAXI RANK AND RETURN ALONG THE SAME ROUTE. X25 KNYSNA - MOSSELBAY

FROM SANLAN TAXI RANK VIA KNYSNA TOWN, SEDGEFIELD, WILDERNESS, GEORGE TO LONG DISTANCE TAXI RANK KWANONQUABA AND MIKEVA LONG DISTANCE TAXI RANK AND RETURN VIA SAME ROUTE. X38 KNYSNA - ELLIOT

\_\_\_\_\_

FROM SANLAM TAXI RANK VIA PLETTENBERG BAY, PORT ELIZABETH, GRAHAMSTOWN, BISHO, QUMBI, NGQAMAKHWE, TSOMO, ELLIOT AND RETURN VIA SAME ROUTE. H81 KNYSNA - WITLOKASIE

FROM TAXI RANK AT NELSON STREET, KNYSNA RIGHT INTO ST. GEORGE STREET RIGHT INTO RAWSON STREET RIGHT INTO GRAY STREET WHICH BECOMES CONDORDIA ROAD AND PROCEED TO THE FINAL DROP OF POINT WHICH A TURN POINT IS STRAIGHT OPPOSITE THE MUNICIPAL SUB FIRE STATION, WITLOKASIE AND RETURN ALONG THE SAME ROUTE.

OP.8386231. (2) NTWANA KHAWULEZILE K ID NO 7303235899086. (3) DISTRICT: MOSSELBAAI. POSTAL ADDRESS: P.O. BOX 11019, HEIDERAND, MOSSELBAAI, 6500. (4) NEW APPLICATION. (5) 1 X 15 PASSENGERS. (6) THE CONVEYANCE OF TAXI PASSENGERS. (7) AUTHORITY: MINIBUS TAXI SERVICE

X43 MOSSEL BAY TO THEMBALETHU

FROM MOSSEL BAY LONG DISTANCE TAXI RANK, RIGHT IN POWRIE STREET, RIGHT IN MONTAQUE STREET, RIGHT IN CHURCH STREET, LEFT IN GEORGE ROAD, RIGHT IN LOUIS FOURIE ROAD, LEFT IN LINK ROAD, RIGHT ONTO THE N2 TO THEMBALETHU TAXI RANK AND RETURN ON THE SAME ROUTE. W84 MOSSEL BAY - PORT ELIZABETH (NORWICH RANK)

FROM MOSSEL BAY TAXI RANK JOIN N2 VIA GEORGE SMALL TOWNS AND VILLAGE / FARMS VIA WILDERNESS VIA SEDGEFIELD VIA KNYSNA VIA PLETTENBERG BAY VIA TSITSIKAMA VIA HUMANSDORP TO PORT ELIZABETH (NORWICH RANK) AND RETURN. N1 MOSSEL BAY - STERKSPRUIT

FROM MOSSEL BAY TAXI RANK MAYIXHALE STREET, KWANONQABA RANK, LEFT IN LOUIS FOURIE ROAD, LEFT INTO LINK ROAD ONTO N2 OFF-RAMP, GEORGE AIRPORT (MR347), JOIN TR101 TO BLANCO AND PROCEED WITH N9, UNIONDALE, WILLOWMORE, ABERDEEN, GRAAFF-REINETTE, MIDDELBURG, TURN LEFT JOIN R61, TO STEYNBURG, PROCEED STRAIGHT AND TURN LEFT, BURGERSDORP, ALIWAL NORTH, TURN LEFT, LADY GREY, TURN LEFT TO STERKSPRUIT AND RETURN, SUBJECT TO THE CONDITION THAT NO PASSENGERS ARE TO BE PICKED UP AFTER LEAVING MOSSEL BAY AND ON THE RETURN JOURNEY THAT NO PASSENGERS ARE TO BE SET DOWN BEFORE REACHING MOSSEL BAY. X54 MOSSEL BAY - NJOLI

FROM MOSSEL BAY TAXI RANK INTO MARSH STREET TURN RIGHT INLOUIS FOURIE ROAD TURN LEFT IN LINK ROAD TURN RIGHT ONTO THE N2 VIA GEORGE, VIA WILDERNESS, VIA SEDGEFIELD, KNYSNA, VIA PLETTENBERG BAY VIA TSITSIKAMMA, VIA HUMANSDORP VIA JEFFREYS BAY, TO NJOLI TAXI RANK AND RETURN BACK ALONG THE SAME ROUTE. X55 MOSSEL BAY - BEAUFORT WEST

FROM MOSSEL BAY TAXI RANK TURN RIGHT IN LOUIS FOURIE ROAD, JOIN THE R328 VIA BRANDWACHT VIA RUITER BOS VIA OUDTSHOORN, VIA DYSSEL DORP VIA DE RUST TO BEAUFORT WEST AND RETURN BACK ALONG THE SAME ROUTE. U4 MOSSEL BAY - LADY FRERE

FROM MOSSEL BAY LONG DISTANCE TAXI RANK VIA N2, VIA GEORGE VIA UNIONDALE VIA WILLOWMORE VIA ABERDEEN VIA GRAAF REINETTE VIA CRADOCK VIA TARKASTAD VIA QUEENSTOWN TO LADY FRERE TAXI RANK AND RETURN ALONG THE SAME ROUTE. J9 MOSSELBAY - OUDTSHOORN

FROM MOSSEL BAY TAXI RANK TURN RIGHT INTO MARSH STREET TURN RIGHT LOUIS FOURIE ROAD CROSS ROBINSEN PASS TURN RIGHT INTO VOORTREKKER STREET LEFT INTO ADDERLEY STREET LEFT INTO BOND STREET PROCEED UNTIL UNIE PLEIN TAXI RANK OUDTSHOORN AND RETURN ALONG THE SAME ROUTE. N2 MOSSEL BAY - UMTATA

FROM MOSSEL BAY TAXI RANK MAYIXHALE STREET, KWANONQABA RANK, LEFT IN LOUIS FOURIE ROAD, LEFT INTO LINK ROAD ONTO N2 OFF-RAMP, VIA GEORGE AIRPORT

(MR347), JOIN TR101 TO BLANCO AND PROCEED WITH N9, UNIONDALE, WILLOWMORE, ABERDEEN, GRAAFF-REINETTE, TURN RIGHT TO CRADOCK, TARKASTAD, QUEENSTOWN, COFIMVABA, ENGCOBO, UMTATA AND RETURN SUBJECT TO THE CONDITION THAT NO PASSENGERS ARE TO BE PICKED UP AFTER LEAVING MOSSEL BAY AND ON THE RETURN JOURNEY THAT NO PASSENGERS TO BE SET DOWN BEFORE REACHING MOSSEL BAY. X48 MOSSEL BAY - ENGCOBO

FROM KWANONQABA TAXI RANK, MAYIXHALE STREET, LEFT IN LOUIS FOURIE ROAD, LEFT INTO LINK ROAD ONTO THE N2 OFFRAMP, VIA GEORGE AIRPORT (MR347), JOIN TR101 TO BLANCO AND PROCEED WITH N9 VIA UNIONALE, VIA ABERDEEN VIA GRAAF-REINETTE TURN RIGHT TO CRADOCK VIA TARKASTAD VIA QEEUNSTOWN, COFIMVABA TO ENGCOBO AND RETURN WITH THE SAME ROUTE. V28 MOSSEL BAY - MITCHELL'S PLAIN

FROM MOSSEL BAY LONG DISTANCE TAXI RANK JOIN N2 VIA SWELLENDAM VIA HEIDELBERG VIA CALEDON VIA GRABOUW VIA SOMERSET WEST TO MITCHELL'S PLAIN LONG DISTANCE TAXI RANK AND RETURN ALONG THE SAME ROUTE. U11 MOSSEL BAY - KNYSNA

FROM MOSSEL BAY LONG DISTANCE TAXI RANK VIA GROOT BRAKRIVIER VIA GEORGE VIA WILDERNESS VIA SEDGEFIELD TO KNYSNA TAXI RANK AND RETURN ALONG THE SAME ROUTE.

U10 MOSSEL BAY - UMTATA

FROM MOSSEL BAY LONG DISTANCE TAXI RANK VIA GEORGE VIA KNYSNA VIA PLETTENBERG BAY VIA HUMANSDORP VIA JEFFREY'S BAY VIA PORT ELIZABETH VIA GRAHAMS TOWN VIA PEDDIE VIA KING WILLIAMSTOWN VIA KOMGA VIA BUTTERWORTH TO UMTATA TAXI RANK AND RETURN ALONG THE SAME ROUTE. T62 MOSSEL BAY - KHAYELITSHA SITE C LONG DISTANCE

FROM MOSSEL BAY TAXI RANK VIA N2 VIA RIVERSDALE VIA SWELLENDAM VIA HEIDELBERG VIA RIVIERSONDEREND VIA CALEDON VIA GRABOUW VIA SOMERSET WEST TO KHAYELITSHA LONG DISTANCE TAXI RANK (KUWAIT) AND RETURN. W86 MOSSEL BAY - KHAYELITSHA

FROM MOSSEL BAY VIA RIVERSDALE VIA HEIDELBERG, VIA SWELLENDAM TURN RIGHT TO ROBERTSON, VIA WORCESTER TURN LEFT TO N1 PAARL, VIA KRAAIFONTEIN, TURN LEFT TO R300 AND TURN LEFT TO N2, TO KHAYELITSHA AND RETURN. U52 MOSSEL BAY - LUSIKISIKI

FROM MOSSEL BAY LONG DISTANCE TAXI RANK VIA BLANCO, VIA UNIONDALE VIA ABERDEEN VIA GRAAF - REINET VIA CRADOCK VIA QUEENSTOWN VIA COMFIMVABA VIA ENGCOBO VIA UMTATA TO LUSIKISIKI TAXI RANK AND RETURN ALONG THE SAME ROUTE. O75 MOSSEL BAY - LUSIKISIKI

FROM MOSSEL BAY TAXI RANK VIA N2 VIA GEORGE VIA KNYSNA VIA PLETTENBERG BAY VIA HUMANSDORP VIA PORT ELIZABETH VIA KING WILLIAMS TOWN VIA UMTATA TO LUSIKISIKI LONG DISTANCE RANK AND RETURN ALONG THE SAME ROUTE. U40 MOSSEL BAY - NOUPOORT

FROM KWA NONQABA TAXI RANK IN MOSSEL BAY VIA N2 VIA GEORGE VIA UNIONDALE VIA WILLOWMORE VIA GRAAF - REINET VIA MIDDLEBURG CAPE TO NOUPOORT AND RETURN ALONG THE SAME ROUTE. I58 MOSSELBAAI - GEORGE

\_\_\_\_\_

FROM MARLIN STREET LEFT INTO BILL JEFFREY AVENUE RIGHT LOUIS FOURIE ROAD RIGHT ONTO N2 PROCEED TO KLEIN BRAKRIVER PROCEED TO GROOT BRAKRIVER PROCEED TO BLANCO TO GEORGE TO PACALTSDORP AND ALONG THE SAME ROUTE TO MOSSEL BAY.

OP.8386236. (2) MLONYENI PHUMZILE RAYMOND PR ID NO 6911255832083. (3) DISTRICT: WYNBERG. POSTAL ADDRESS: 46 NGENGE CRESCENT, ILITHA PARK, KHAYELITSHA, 7784. (4) NEW APPLICATION. (5) 1 X 15 PASSENGERS. (6) THE CONVEYANCE OF OTHER. (7) AUTHORITY:

### CHARTER

FROM PICK UP POINTS WITHIN A RADIUS OF 40 KILOMETRES FROM PLACE OF BUSINESS SITUATED AT NO 46 NQENQE CRESCENT, ILITHA PARK, KHAYELITSHA TO POINTS WITHIN THE REPUBLIC OF SOUTH AFRICA AND RETURN. SCHOLAR THE CONVEYANCE OF LEARNERS FROM THEIR RESIDENCES SITUATED IN KHAYELITSHA, NYANGA AND GUGULETHU TO THEIR RESPECTIVE SCHOOLS NAMELY HOLLY CROSS, ST. MARY'S PRIMARY, ST. PAUL'S PRIMARY, GOOD HOPE SEMINARY JUNIOR, PRESTWICH STREET AND ELLERTON PRIMARY AND RETURN. TIME TABLE MORNING 04H30 - 08H00 AFTERNOON 12H00 - 18H00 STAFF THE CONVEYANCE OF STAFF FROM THEIR RESIDENCES SITUATED IN SOMERSET WEST, SIMONSTOWN, ATLANTIS, NYANGA, GUGULETHU, SEA POINT, PAROW, GOODWOOD, DU NOON, MAITLAND, PHILIPPI, LOWER CROSSROADS, LANGA, PINELANDS, WOODSTOCK, BONTEHEUWEL, DELFT, BALHAR, MFULENI, BELLVILLE, KUILSRIVER, MALMESBURY AND CAPE TOWN TO THEIR WORK PLACE NAMELY CHECKERS HYPER PARKLANDS AND RETURN. TIME TABLE MORNING 02H30 - 08H00 AFTERNOON 17H00 - 01H30 OP.8386237. (2) MLONYENI PHUMZILE RAYMOND PR ID NO 6911255832083. (3) DISTRICT: WYNBERG. POSTAL ADDRESS: 46 NGENGE CRESCENT, ILITHA PARK, KHAYELITSHA, 7784. (4) NEW APPLICATION. (5) 1 X 15 PASSENGERS. (6) THE CONVEYANCE OF OTHER. (7) AUTHORITY: CHARTER FROM PICK UP POINTS WITHIN A RADIUS OF 40 KILOMETRES FROM PLACE OF BUSINESS SITUATED AT NO 46 NQENQE CRESCENT, ILITHA PARK, KHAYELITSHA TO POINTS WITHIN THE REPUBLIC OF SOUTH AFRICA AND RETURN. SCHOLAR THE CONVEYANCE OF LEARNERS FROM THEIR RESIDENCES SITUATED IN KHAYELITSHA. NYANGA AND GUGULETHU TO THEIR RESPECTIVE SCHOOLS NAMELY HOLLY CROSS, ST. MARY'S PRIMARY, ST. PAUL'S PRIMARY, GOOD HOPE SEMINARY JUNIOR, PRESTWICH STREET AND ELLERTON PRIMARY AND RETURN. TIME TABLE MORNING 04H30 - 08H00 AFTERNOON 12H00 - 18H00 STAFF THE CONVEYANCE OF STAFF FROM THEIR RESIDENCES SITUATED IN SOMERSET WEST, SIMONSTOWN, ATLANTIS, NYANGA, GUGULETHU, SEA POINT, PAROW, GOODWOOD, DU NOON, MAITLAND, PHILIPPI, LOWER CROSSROADS, LANGA, PINELANDS, WOODSTOCK, BONTEHEUWEL, DELFT, BALHAR, MFULENI, BELLVILLE, KUILSRIVER, MALMESBURY AND CAPE TOWN TO THEIR WORK PLACE NAMELY CHECKERS HYPER PARKLANDS AND RETURN. TIME TABLE MORNING 02H30 - 08H00

AFTERNOON 17H00 - 01H30

OP.8386239. (2) MAY COTLEY C ID NO 7608115107081. (3) DISTRICT: CALEDON. POSTAL ADDRESS: 94 CHURCH STREET, HAWSTON, HAWSTON, 7202. (4) NEW APPLICATION. (5) 1 X 22 PASSENGERS. (6) THE CONVEYANCE OF OTHER. (7) AUTHORITY: SCHOLAR SERVICE THE CONVEYANCE OF LEARNERS FROM THEIR PLACES OF RESIDENCE SITUATED IN HAWSTON, MOUNT PLEASANT AND ZWELIHLE TO THEIR RESEPCTIVE SCHOOLS NAMELY BOLAND COLLEGE KLEINMOND AND BOLAND COLLEGE CALEDON AND RETURN. TIME TABLE MORNING: 07H00 - 07H45 AFTERNOON: 14H00 - 14H45 STAFF SERVICE THE CONVEYANCE OF FARM WORKERS FROM THEIR PLACES OF RESIDENCE SITUATED IN ZWELIHLE TO THEIR PLACE OF EMPLOYMENT NAMELY HAYGROVE HEAVEN IN HERMANUS AND RETURN. TIME TABLE MORNING: 06H00 -09H00 AFTERNOON: 17H00 - 19H00 CHARTER SERVICE FROM PICK UP POINTS SITUATED WITHIN A RADIUS OF 35 KILOMETRES FROM PLACE OF BUSINESS SITUATED AT 94 CHURCH STREET, HAWSTON TO POINTS WITHIN THE REPUBLIC OF SOUTH AFRICA AND RETURN. OP.8386241. (2) MAY COTLEY C ID NO 7608115107081. (3) DISTRICT: HERMANUS. POSTAL ADDRESS: 94 CHURCH STREET, HAWSTON, HAWSTON, 7202. (4) NEW APPLICATION. (5) 1 X 22 PASSENGERS. (6) THE CONVEYANCE OF OTHER. (7) AUTHORITY: SCHOLAR SERVICE THE CONVEYANCE OF LEARNERS FROM THEIR PLACES OF RESIDENCE SITUATED IN HAWSTON, MOUNT PLEASANT AND ZWELIHLE TO THEIR RESEPCTIVE SCHOOLS NAMELY BOLAND COLLEGE KLEINMOND AND BOLAND COLLEGE CALEDON AND RETURN. TIME TABLE MORNING: 07H00 - 07H45 AFTERNOON: 14H00 - 14H45 STAFF SERVICE THE CONVEYANCE OF FARM WORKERS FROM THEIR PLACES OF RESIDENCE SITUATED IN ZWELIHLE TO THEIR PLACE OF EMPLOYMENT NAMELY HAYGROVE HEAVEN IN HERMANUS AND RETURN. TIME TABLE MORNING: 06H00 -09H00 AFTERNOON: 17H00 - 19H00 CHARTER SERVICE FROM PICK UP POINTS SITUATED WITHIN A RADIUS OF 35 KILOMETRES FROM PLACE OF BUSINESS SITUATED AT 94 CHURCH STREET, HAWSTON TO POINTS WITHIN THE REPUBLIC OF SOUTH AFRICA AND RETURN. OP.8386243. (2) TLC COMFORT TOURS TLC ID NO 201740678407. (3) DISTRICT: WYNBERG. POSTAL ADDRESS: 33 ASHVILLE CRESCENT, RETREAT, RETREAT, 7945. (4) NEW APPLICATION. (5) 1 X 15 PASSENGERS. (6) THE CONVEYANCE OF OTHER. (7) AUTHORITY: CHARTER SERVICE FROM PICK U POINTS SITUATED WITHIN A RADIUS OF 35 KILOMETRES FROM PLACE OF BUSINESS SITUATED AT 33 ASHVILLE CRESCENT, RETREAT TO POINTS WITHIN THE REPUBLIC OF SOUTH AFRICA AND RETURN. OP.8386246. (2) OMAR HANBALI MOHAMED OH ID NO CRT00716105. (3) DISTRICT: BELLVILLE. POSTAL ADDRESS: B21 WILGER PARK, 2 STELLENBERG ROAD, BELLVILLE, 7530. (4) NEW APPLICATION. (5) 1 X 15 PASSENGERS. (6) THE CONVEYANCE OF OTHER. (7) AUTHORITY: SCHOLAR SERVICE

THE CONVEYANCE OF LEARNERS FROM THEIR PLACES OF RESIDENCE SITUATED IN BELLVILLE, STIKLAND AND BRACKENFELL TO THEIR RESPECTIVE SCHOOLS NAMLEY BOSTON PRIVATE SCHOOL AND AL BAYAAN ISLAMIC COLLEGE AND RETURN. TIME TABLE MORNING: 06H30 - 08H15 AFTERNOON: 13H00 - 16H00 CHARTER SERVICE FROM PICK U POINTS SITUATED WITHIN A RADIUS OF 35 KILOMETRES FROM PLACE OF BUSINESS SITUATED AT B21 WILGER PARK, 2 STELLENBERG ROAD, BELLVILLE TO POINTS WITHIN THE REPUBLIC OF SOUTH AFRICA AND RETURN. OP.8386247. (2) GEORGE RANDALL LEONARD RL ID NO 7607195126086. (3) DISTRICT: WYNBERG. POSTAL ADDRESS: 23 SHIRE CLOSE, WESTRIDGE, MITCHELLS PLAIN, 7785. (4) NEW APPLICATION. (5) 1 X 22 PASSENGERS. (6) THE CONVEYANCE OF OTHER. (7) AUTHORITY: CHARTER SERVICE FROM PICK UP POINTS SITUATED WITHIN A RADIUS OF 35 KILOMETRES FROM PLACE OF BUSINESS SITUATED AT 23 SHINE CLOSE, WESTTRIDGE, MITCHELL'S PLAIN TO POINTS WITHIN THE REPUBLIC OF SOUTH AFRICA AND RETURN. OP.8386270. (2) XOLILE MRASHANE XM ID NO 7611065264084. (3) DISTRICT: BELLVILLE. POSTAL ADDRESS: 15 MOTLANTHE STREET, WALLACEDENE, KRAAIFONTEIN, 7570. (4) NEW APPLICATION. (5) 1 X 16 PASSENGERS. (6) THE CONVEYANCE OF OTHER. (7) AUTHORITY: CHARTER SERVICE FROM PICK UP POINTS SITUATED WITHIN A RADIUS OF 50 KILOMETRES FROM PLACE OF BUSINESS SITUATED AT 15 MOTLANTHE STREET, WALLACEDENE , KAAIFONTEIN TO POINTS WITHIN THE REPUBLIC OF SOUTH AFRICA AND RETURN. STAFF SERVICE THE CONVEAYNCE OF STAFF FROM THEIR PLACES OF RESIDENCE SITUATED IN WALLECEDENE TO THEIR PLACE OF EMPLOYMENT NAMLEY ENGEN WINELANDS 1 STOP AND RETURN ALONG THE SAME ROUTE. TIME TABLE MORNING: 06H00 - 23H00 EVENING: 00H00 - 06H00 SCHOLAR SERVICE THE CONVEYANCE OF LEARNERS FROM THEIR PLACES OF RESIDENCE SITUATED IN WALLACEDENE TO THEIR RESPECTIVE SCHOOL NAMELY WALLACEDENE SECONDARY SCHOOL AND RETURN. TIME TABLE MORNING: 05H00 - 08H00 AFTERNOON: 12H00 - 16H00 OP.8386271. (2) MDUNYELWA LWAZI L ID NO 7409265666087. (3) DISTRICT: CAPE TOWN. POSTAL ADDRESS: 39434 TULIP STREET, DU NOON, MILNERTON, 7441. (4) NEW APPLICATION. (5) 1 X 16 PASSENGERS. (6) THE CONVEYANCE OF OTHER. (7) AUTHORITY: CHARTER SERVICE FROM PICK UP POINTS SITUATED WITHIN A RADIUS OF 30 KILOMETRES FROM PLACE OF BUSINESS SITUATED AT 28 TUILIP STREET, DU NOON, MILNERTON TO POINTS WITHIN REPUBLIC OF SOUTH AFRICA AND RETURN. OP.8386273. (2) MDUNYELWA SIYABONGA ELVIS SE ID NO 7702185571084. (3) DISTRICT: CAPE TOWN. POSTAL ADDRESS: 29434 NO 28, TULIP STREET, DU NOON, 7441. (4) NEW APPLICATION. (5) 1 X 16 PASSENGERS. (6) THE CONVEYANCE OF OTHER. (7) AUTHORITY:

CHARTER SERVICE

FROM PICK UP POINTS SITUATED WITHIN A RADIUS OF 30 KILOMETRES FROM PLACE OF BUSINESS SITUATED AT 28 TUILIP STREET, DU NOON, MILNERTON TO POINTS WITHIN REPUBLIC OF SOUTH AFRICA AND RETURN.

OP.8386288. (2) OUR BEES TRADING (PTY) LTD ID NO 201640664707. (3) DISTRICT: EERSTE RIVER. POSTAL ADDRESS: 19746 SELVEN STREET, NOMZAMO, STRAND, 7140. (4) NEW APPLICATION. (5) 1 X 7 PASSENGERS. (6) THE CONVEYANCE OF OTHER. (7) AUTHORITY: SCHOLAR SERVICE

THE CONVEYANCE OF LEARNERS FROM THEIR PLACES OF RESIDENCE SITUATED IN EERSTE RIVER TO THEIR RESPECTIVE SCHOOLS NAMELY FOREST VILLAGE LEADERSHIP ACADEMY, TUSCENY GLEN PRIMARY SCHOOL, GOODHOPE HIGH SCHOOL AND BELLVILLE TECHNICAL HIGH SCHOOL AND RETURN. TIME TABLE

MORNING: 06H00 - 08H00 AFTERNOON: 14H00 - 16H00

OP.8386301. (2) NKHOESA MILTON M ID NO 8204255835084. (3) DISTRICT: BELLVILLE. POSTAL ADDRESS: 27599 NCETHEZO STREET, WALLACEDENE, KRAAIFONTEIN, 7570. (4) NEW APPLICATION. (5) 1 X 15 PASSENGERS. (6) THE CONVEYANCE OF OTHER. (7) AUTHORITY: CHARTER SERVICE

FROM PICK UP POINTS SITUATED WITHIN A RADIUS OF 50 KILOMETRES FROM PLACE OF BUSINESS SITUATED AT 27599 NCETHEZO STREET, WALLACEDENE, KRAAIFONTEIN TO POINTS WITHIN THE REPUBLIC OF SOUTH AFRICA AND RETURN. SCHOLAR SERVICE

THE CONVEYANCE OF LEANERS FROM THEIR PLACES OF RESIDENCE SITUATED IN WALLACEDENE TO THEIR RESPECTIVE SCHOOL NAMLEY BOTTELARY PRIMARY SCHOOL AND MONUMENT PARK HIGH SCHOOL AND RETURN. TIME TABLE

MORNING: 07H30 - 09H00 AFTERNOON:14H00 - 15H30

OP.8386303. (2) BONGANI BAM B ID NO 7806025669089. (3) DISTRICT: KUILSRIVIER. POSTAL ADDRESS: 31188 WHOLENUT COURT, THUBELITSHA, DELFT, 7100. (4) NEW APPLICATION. (5) 1 X 15 PASSENGERS. (6) THE CONVEYANCE OF OTHER. (7) AUTHORITY: CHARTER SERVICE

FROM PICK UP POINTS SITUATED WITHIN A RADIUS OF 50 KILOMETRES FROM PLACE OF BUSINESS SITUATED AT 31188 WHOLENUT COURT, THEBELITSHA, DELFT TO POINTS WITHIN THE REPUBLIC OF SOUTH AFRICA AND RETURN. SCHOLAR SERVICE

THE CONVEYANCE OF LEARNERS FROM THEIR PLACES OF RESIDENCE SITUATED IN DELFT TO THEIR RESPECTIVE SCHOOLS NAMELY MATROOSBERGWEG AND RETURN. TIME TABLE

MORNING: 05H30 - 08H30 AFTERNOON: 12H00 - 16H00

OP.8386308. (2) ADAMS MICHAEL T/A ADAMS TRANSPORT M ID NO 5603275163083. (3) DISTRICT: WYNBERG. POSTAL ADDRESS: 76 ROODEVOS ROAD, HOUT BAY, 7800. (4) ADDITIONAL AUTHORITY, PERMIT NO. 500383/12 FROM ADAMS MICHAEL T/A ADAMS TRANSPORT M (15 X PASSENGERS, DISTRICT: WYNBERG). (5) 1 X 15 PASSENGERS. (6) THE CONVEYANCE OF TAXI PASSENGERS. (7) AUTHORITY: Permit No. 500383/12

ADDITIONAL AUTHORITY

### CHARTER

FROM PICK UP POINTS WITHIN A RADIUS OF 35 KILOMETRES FROM PLACE OF BUSINESS SITUATED AT NO 76 RODE VOS ROAD, HOUT BAY TO POINTS WITHIN THE REPUBLIC OF SOUTH AFRICA AND RETURN.

OP.8386309. (2) ADAMS MICHAEL T/A ADAMS TRANSPORT M ID NO 5603275163083. (3) DISTRICT: WYNBERG. POSTAL ADDRESS: 76 ROODEVOS ROAD, HOUT BAY, 7800. (4) ADDITIONAL AUTHORITY, PERMIT NO. 1886225/0 FROM ADAMS MICHAEL T/A ADAMS TRANSPORT M (14 X PASSENGERS, DISTRICT: WYNBERG). (5) 1 X 14 PASSENGERS. (6) THE CONVEYANCE OF TAXI PASSENGERS. (7) AUTHORITY: Permit No. 1886225/0

ADDITIONAL AUTHORITY

-----

CHARTER

FROM PICK UP POINTS WITHIN A RADIUS OF 35 KILOMETRES FROM PLACE OF BUSINESS SITUATED AT NO 76 RODE VOS ROAD, HOUT BAY TO POINTS WITHIN THE REPUBLIC OF SOUTH AFRICA AND RETURN.

OP.8386328. (2) MALUSI GOODMAN PHUMZILE GP ID NO 7209185779089. (3) DISTRICT: PAARL. POSTAL ADDRESS: E35 NOBULA STREET, MBEKWENI, PAARL, 7655. (4) ADDITIONAL AUTHORITY, PERMIT NO. 513806/4 FROM MALUSI GOODMAN PHUMZILE GP (15 X PASSENGERS, DISTRICT: PAARL). (5) 1 X 15 PASSENGERS. (6) THE CONVEYANCE OF TAXI PASSENGERS. (7) AUTHORITY:

Permit No. 513806/4 ADDITIONAL AUTHORITY

### CHARTER SERVICE

FROM PICK UP POINTS SITUATED WITHIN A RADIUS OF 35 KILOMETRES FROM OF BUSINESS SITUATED AT E35 NOBULA STREET, MBEKWENI, PAARL TO POINTS WITHIN THE REPUBLIC OF SOUTH AFRICA AND RETURN. SCHOLAR SERVICE

THE CONVEYANCE OF LEARNERS FROM THEIR PLACES OF BUSINESS SITUATED IN WELLINGTON, MBEKWENI AND AGTER PAARL TO THEIR RESPECTIVE SCHOOLS NAMELY WEST COAST COLLEGE AND RETURN. TIME TABLE

MORNING: 06H00 - 08H00 AFTERNOON: 12H00 - 16H00

OP.8386335. (2) WIESIE LEON MAXWELL LW ID NO 8207075956089. (3) DISTRICT: KNYSNA. POSTAL ADDRESS: 678 TED BROWN CRESCENT, KRANSHOEK, PLETTENBERG BAY, 6600. (4) NEW APPLICATION. (5) 1 X 7 PASSENGERS. (6) THE CONVEYANCE OF OTHER. (7) AUTHORITY: CHARTER SERVICE

-----

FROM PICK UP POINTS IN PLETTENBERG BAY TO POINTS WITHIN THE REPUBLIC OF SOUTH AFRICA AND RETURN.

OP.8386336. (2) WIESIE LEON MAXWELL LW ID NO 8207075956089. (3) DISTRICT: KNYSNA. POSTAL ADDRESS: 678 TED BROWN CRESCENT, KRANSHOEK, PLETTENBERG BAY, 6600. (4) NEW APPLICATION. (5) 1 X 5 PASSENGERS. (6) THE CONVEYANCE OF OTHER. (7) AUTHORITY: CHARTER SERVICE

FROM PICK UP POINTS PLETTENBERG BAY TO POINTS WITHIN THE REPUBLIC OF SOUTH AFRICA AND RETURN.

OP.8386337. (2) SIBANYE BUS SERVICES (PTY) LTD ID NO 200001058807. (3) DISTRICT: CAPE TOWN. POSTAL ADDRESS: P O BOX 2307, CAPE TOWN, 8000. (4) NEW APPLICATION. (5) 1 X 91 PASSENGERS. (6) THE CONVEYANCE OF PERSONS ON A PARTICULAR BUS ROUTE. (7) AUTHORITY: BUS PASSENGERS ON A SCHEDULED ROUTE IN ACCORDANCE WITH A SET TIMETABLE AAA6 CAPE TOWN - SEA POINT

DEPART FROM CAPE TOWN (GOLDEN ACRE TERMINUS) LEFT LOWER PLEIN STREET, RIGHT DARLING, RIGHT ADDERLEY STREET, LEFT RIEBEECK, SOMERSET ROAD, MAIN ROAD, GREEN POINT, THREE ANCHOR BAY, SEA POINT MAIN ROAD, REGENT ROAD, THEN AROUND SEA POINT TRAFFIC CIRCLE TO SEA POINT TERMINUS. AAA7 SEA POINT - CAPE TOWN

REVERSE OF AAA6 AAB1 CAPE TOWN - BAKOVEN

DEPART FROM CAPE TOWN (GOLDEN ACRE TERMINUS) LEFT LOWER PLEIN STREET, RIGHT DARLING, RIGHT ADDERLEY STREET, LEFT RIEBEECK, SOMERSET ROAD, MAIN ROAD, GREEN POINT, THREE ANCHOR BAY, SEA POINT MAIN ROAD, REGENT ROAD, VICTORIA ROAD, CAMPS BAY TO BAKOVEN. AAB0 BAKOVEN - CAPE TOWN

REVERSE OF AAB1 AAB2 CAPE TOWN - MOUILLE POINT

DEPART GOLDEN ACRE (CAPE TOWN), LEFT LOWER PLEIN STREET, RIGHT DARLING, RIGHT ADDERLEY, LEFT RIEBEECK, ONTO SOMERSET ROAD, RIGHT AROUND GREEN POINT CIRCLE, PORTSWOOD, BEACH ROAD, LEFT ROCKLANDS ROAD, LEFT MAIN ROAD TO TERMINUS. RETURNING VIA MAIN ROAD, LEFT GLENGARIFF, BEACH ROAD, VIA ABOVE ROUTE IN REVERSE DIRECTION TO CAPE TOWN. AAB3 MOUILLE POINT - CAPE TOWN

REVERSE OF AAB2 ADA3 GOODWOOD - CAPE TOWN VIA VOORTREKKER ROAD

DEPART GOODWOOD TERMINUS, LEFT VOORTREKKER ROAD, RIGHT AROUND SALT RIVER TRAFFIC CIRCLE INTO ALBERT ROAD, NEW MARKET, STRAND STREET EXTENTION, LEFT VIA BUITENKANT TO GOLDEN ACRE TERMINUS. ADA8 BELLVILLE - CAPE TOWN VIA VOORTREKKER ROAD

DEPART FROM BELLVILLE TERMINUS, VIA CHARL MALAN, LEFT VOORTREKKER ROAD, RIGHT AROUND SALT RIVER TRAFFIC CIRCLE ONTO ALBERT ROAD, NEW MARKET, STRAND STREET EXTENTION, LEFT BUITENKANT STREET TO GOLDEN ACRE TERMINUS. ADA9 CAPE TOWN - BELLVILLE VIA VOORTREKKER ROAD

REVERSE OF ADA8 AOB7 CAMBRIDGE - MONTAGUE GARDENS

FROM CAMBRIDGE TERMINUS, CONTINUE ALONG KOEBERG RD, RIGHT BOSMANSDAM RD, LEFT MONTAGUE DRIVE TO CNR KOEBERG ROAD. AOB8 CAPE TOWN - EDGEMEAD VIA KOEBERG RD/BOTHASIG

GOLDEN ACRE (CAPE TOWN), RIGHT LOWER PLEIN STREET, RIGHT STRAND STREET EXTENTION, NEW MARKET STREET, ALBERT RD, LEFT VOORTREKKER RD, LEFT KOEBERG RD RIGHT BOSMANDAM DRIVE, LEFT VRYBURGER (BOTHASIG), LEFT ADAM TAS, RIGHT MEERHOF, RIGHT DE GRENDAL, LEFT SWELLENGREBBEL, RIGHT STEENHOVEN, RIGHT VRYBURGER, THEN

OVER BOSMANDAM DRIVE INTO EDGEMEAD DRIVE, LEFT LOUIS THIBAULT, LEFT LETCHWORTH, RIGHT THOMAS BOWLER, RIGHT WOODHEAD RIGHT LOUIS THIBAULT TO EDGEMEAD TERMINUS.

AOD0 CAPE TOWN - EDGEMEAD VIA KOEBERG RD./SUMMER GREENS/BOTHASIG

DEPART CAPE TOWN (GOLDEN ACRE TERMINUS), RIGHT LOWER PLEIN STREET, RIGHT STRAND STREET, NEW MARKET, ALBERT, LEFT VOORTREKKER ROAD, LEFT KOEBERG ROAD (VIA CAMBRIDGE), RIGHT BOSMANDAM DRIVE, LEFT SUMMER GREENS DRIVE, RIGHT STATION ROAD, RIGHT BLACKSMITH ROAD, RIGHT SOLDIER AVENUE, LEFT SUMMER GREENS DRIVE. RIGHT BOSMANDAM ROAD, LEFT VRYBURGER, LEFT ADAM TAS (BOTHASIG), RIGHT DE GRENDAL, LEFT

STEENHOVEN, RIGHT SWELLENGREBBEL, LEFT DE GRENDEL, RIGHT VRYBURGER, LEFT EDGEMEAD DRIVE, LEFT VIA THIBUALT ROAD TO BUSSTOP 927 (EDGEMEAD TERMINUS), CONTINUE ALONG THIBUALT ROAD, LEFT LETCHWORTH, RIGHT THOMAS BOWLER, RIGHT WOODHEAD, RIGHT VIA LOUIS THIBUALT TO EDGMEAD TERMINUS. AOD1 EDGEMEAD - CAPE TOWN VIA BOTHASIG/SUMMER GREENS/KOEBERG RD.

# REVERSE OF AOD0

AOD1 EDGEMEAD - CAPE TOWN VIA SUMMER GREENS/KOEBERG RD.

DEPART LOUIS THIBAULT DRIVE (BUSSTOP 927), LEFT LETCHWORTH DRIVE, RIGHT THOMAS BOWLER AVENUE, RIGHT WOODSIDE ROAD, RIGHT LOUIS THIBUALT DRIVE, RIGHT EDGEMEAD DRIVE, LEFT BOSMANDAM ROAD, THEN LEFT AROUND SUMMER GREEN ROAD, LEFT BOSMANDAM ROAD LEFT KOEBERG ROAD, (VIA KILLARNEY TERMINUS) KOEBERG ROAD, RIGHT VOORTREKKER ROAD, RIGHT AROUND SALT RIVER CIRCLE INTO ALBERT ROAD, NEWMARKET, STRAND STREET EXTENTION LEFT BUITENKANT STREET TO GOLDEN ACRE TERMINUS.

AOD5 CAMBRIDGE - GOODWOOD VIA BOTHASIG, MONTE VISTA, NI CITY

DEPART FROM CAMBRIDGE TERMINUS VIA MASSON ROAD, RIGHT DE GRENDEL, RIGHT ALONG KOEBERG RD, RIGHT BOSMANSDAM RD, LEFT VRYBURGER AVE (BUS STOP 934), LEFT ADAM TAS RD, RIGHT MEERHOF RD, RIGHT DE GRENDEL AVE, LEFT SWELLENGREBEL AVE, RIGHT STEENHOVEN STREET, RIGHT VRYBURGER AVE TO EDGEMEAD DRIVE, LEFT LOUIS THIBAULT DRIVE, RIGHT LETCHWORTH AVE, LEFT D'ALMEIDA AVE, LEFT MONTAGUE DRIVE, RIGHT

BARACOUTA AVE, RIGHT MONTE VISTA BLVD, ACROSS THE NATIONAL RD, LEFT FRANS CONRADIE DRIVE TO N1 CITY. DEPART N1 CITY, RIGHT FRANS CONRADIE DRIVE, LEFT VASCO BOULEVARD, RIGHT VOORTREKKER ROAD, LEFT FITZROY ROAD TO GOODWOOD STN. AOD4 GOODWOOD - CAMBRIDGE VIA N1 CITY, MONTE VISTA, BOTHASIG

REVERSE OF OAD5 AOD6 CAPE TOWN - EDGEMEAD VIA KOEBERG RD./SUMMER GREENS/BOTHA

AOD6 CAPE TOWN - EDGEMEAD VIA KOEBERG RD./SUMMER GREENS/BOTHASIG

DEPART CAPE TOWN (GOLDEN ACRE TERMINUS), RIGHT LOWER PLEIN STREET, RIGHT STRAND STREET, NEW MARKET, ALBERT, LEFT VOORTREKKER ROAD, LEFT KOEBERG ROAD (VIA CAMBRIDGE), RIGHT BOSMANDAM DRIVE, LEFT SUMMER GREENS DRIVE, RIGHT STATION ROAD, RIGHT BLACKSMITH ROAD, RIGHT SOLDIER AVENUE, LEFT SUMMER GREENS DRIVE. RIGHT

BOSMANDAM ROAD, LEFT VRYBURGER, LEFT ADAM TAS (BOTHASIG), RIGHT DE GRENDAL, LEFT STEENHOVEN, RIGHT SWELLENGREBBEL, LEFT DE GRENDEL, RIGHT VRYBURGER, LEFT EDGEMEAD DRIVE, LEFT VIA THIBUALT ROAD TO BUSSTOP 927 (EDGEMEAD TERMINUS), CONTINUE ALONG THIBUALT ROAD, LEFT LETCHWORTH, RIGHT THOMAS BOWLER, RIGHT WOODHEAD, RIGHT LOUIS THIBUALT TO EDGMEAD TERMINUS. AOD7 EDGEMEAD - CAPE TOWN VIA BOTHASIG/SUMMER GREENS/KOEBERG RD.

**REVERSE OF AOD6** 

AOE0 CAPE TOWN - EDGEMEAD VIA FREEWAY/SUMMER GREENS/BOTHASIG

DEPART FROM GOLDEN ACRE TERMINUS (CAPE TOWN), VIA PLEIN STREET, RIGHT DARLING STREET, RIGHT ADDERLEY STREET, HEERENGRACHT, RIGHT HERTZOG BOULEVARD, LEFT OSWALD PIROW, RIGHT TABLE BAY BOULEVARD, N1, LEFT KOEBERG ROAD, RIGHT BOSMANDAM

DRIVE, RIGHT SUMMER GREENS DRIVE, RIGHT STATION ROAD, RIGHT BLACKSMITH ROAD, RIGHT SOLDIER AVENUE, LEFT SUMMER GREENS DRIVE. RIGHT BOSMANDAM ROAD, LEFT VRYBURGER (BOTHASIG), LEFT ADAM TAS, RIGHT MEERHOF, RIGHT DE GRENDAL, LEFT SWELLENGREBBEL, RIGHT STEENHOVEN, RIGHT VRYBURGER, THEN OVER BOSMANDAM DRIVE INTO EDGEMEAD DRIVE, LEFT LOUIS THIBAULT, LEFT LETCHWORTH, RIGHT THOMAS BOWLER, RIGHT WOODHEAD RIGHT LOUIS THIBAULT TO EDGEMEAD TERMINUS. APD2 PHILIPPI EAST - BELLVILLE

DEPART PHILIPPI EAST TERMINUS, VIA NGQWANGI, LEFT NTLOYIYA, LEFT NONDLWANA, LEFT SYMPHONY WAY, GUMFLOWER ROAD, RIGHT STOCK ROAD, LEFT LANSDOWNE ROAD, RIGHT NEW EISLEBEN ROAD, RIGHT BORCHERDS QUARRY, RIGHT MODDERDAM ROAD, LEFT BELLRAIL ROAD TO BELLVILLE TERMINUS. APD3 BELLVILLE - PHILIPPI EAST

REVERSE OF APD2 BPB4 CAMBRIDGE - NDABENI

DEPART FROM CAMBRIDGE TERMINUS KOEBERG ROAD, THEN ACROSS VOORTREKER ROAD INTO CANNON STREET, LEFT BERKLEY, LEFT AROUND SUNRISE CIRCLE VIA PRESTIGE TO CNR VOORTREKKER ROAD. BPB5 NDABENI - CAMBRIDGE

REVERSE OF BPB4 BRA1 CAPE TOWN - MAITLAND VIA FACTRETON

DEPART FROM GOLDEN ACRE TERMINUS, CAPE TOWN, RIGHT LOWER PLEIN STREET, RIGHT STRAND STREET EXT., NEWMARKET STREET, ALBERT STREET, VOORTREKKER ROAD, LEFT 5TH AVENUE, RIGHT 12TH STREET, RIGHT 6TH AVENUE, LEFT BUNNEY STREET, LEFT 10TH AVENUE, RIGHT GRUMAN STREET, RIGHT FACTRETON AVENUE, LEFT AVRO AVENUE, LEFT WALRUS STREET (KENSINGTON CIVIC CENTRE), RIGHT FACTRETON AVENUE, RIGHT SUNDERLAND STREET, RIGHT LUGMAG AVENUE, RIGHT TYPHOON STREET, LEFT VLIEGTUIG AVENUE, LEFT FACTRETON AVENUE, RIGHT 16TH AVENUE TO MAITLAND TERMINUS. RETURNING VIA 16TH AVENUE, RIGHT DAPPER STREET, LEFT 15TH AVENUE, LEFT VOORTREKKER ROAD, LEFT 16TH AVENUE TO MAITLAND TERMINUS.

BRA0 MAITLAND - CAPE TOWN VIA FACTRETON

REVERSE OF BRA1 BRA6 EPPING IND. - CAPE TOWN (VIA VOORTREKKER ROAD)

DEPART FROM BENBOW AVE. (EPPING IND.) RIGHT GUNNER CIRCLE, RIGHT VIKING LEFT VANGUARD DRIVE, LEFT VOORTREKKER ROAD, RIGHT AROUND SALT RIVER TRAFFIC CIRCLE INTO ALBERT, NEW MARKET AND STRAND STREET EXTENTION TO CAPE TOWN.

BRA7 CAPE TOWN - EPPING IND. (VIA VOORTREKKER ROAD)

REVERSE OF BRA6 BRB3 MAITLAND - CAPE TOWN VIA VOORTREKKER RD

DEPART MAITLAND TERMINUS, VIA 16TH AVENUE, RIGHT AROUND SALT RIVER TRAFFIC CIRCLE ONTO ALBERT ROAD, NEW MARKET, STRAND STREET EXTENTION, LEFT BUITENKANT STREET TO GOLDEN ACRE TERMINUS. BRB8 CAPE TOWN - MAITLAND VIA DURHAM AVE/FACTRETON

DEPART FROM CAPE TOWN (GOLDEN ACRE), LEFT LOWER PLEIN STREET, LEFT DARLING INTO SIR LOWRY, VICTORIA, MAIN, LEFT DURHAM ROAD, RIGHT AROUND SALT RIVER TRAFFIC CIRCLE ONTO VOORTREKKER ROAD, LEFT 5TH AVENUE, RIGHT 12TH STREET, RIGHT 6TH AVENUE, LEFT BUNNEY STREET, LEFT 10TH AVENUE, RIGHT GRUMAN STREET, RIGHT FACTRETON AVENUE, LEFT AVRO AVENUE, LEFT WALRUS STREET (KENSINGTON CIVIC CENTRE), RIGHT FACTRETON AVENUE, RIGHT SUNDERLAND STREET, RIGHT LUGMAG AVENUE, RIGHT TYPHOON STREET, LEFT VLIEGTUIG AVENUE, LEFT FACTRETON AVENUE, RIGHT 16TH AVENUE TO MAITLAND TERMINUS. RETURNING VIA 16TH AVENUE, RIGHT DAPPER STREET, LEFT 15TH AVENUE, LEFT VOORTREKKER ROAD, LEFT 16TH AVENUE THEN VIA NORMAL ROUTE IN REVERSE DIRECTION TO CAPE TOWN.

BSA2 CAPE TOWN - FRESNAYE (VIA HIGH LEVEL ROAD)

DEPART FROM CAPE TOWN (GOLDEN ACRE TERMINUS), LEFT LOWER PLEIN STREET, RIGHT DARLING STREET, RIGHT ADDERLEY STREET, LEFT STRAND STREET, RIGHT BREE STREET, LEFT STRAND STREET ONTO HIGH LEVEL ROAD, RIGHT AVENUE DE FRESNAYE TO FRESNAYE TERMINUS.

BSA3 FRESNAYE - CAPE TOWN (VIA HIGH LEVEL ROAD)

**REVERSE OF BSA2** BSA5 FRESNAYE - CAPE TOWN (VIA OCEAN VIEW DRIVE) DEPART FROM AVENUE DE FRESNAYE, RIGHT AVENUE LE SEUER, RIGHT AVENUE NORMANDIE, LEFT OCEAN VIEW DRIVE, LEFT BEN NEVIS, RIGHT HIGH LEVEL, STRAND STREET, RIGHT ADDERLEY STREET, LEFT STRAND STREET EXTENTION, RIGHT BUITENKANT STREET, TO GOLDEN ACRE TERMINUS (CAPE TOWN). BSA4 CAPE TOWN - FRESNAYE (VIA OCEAN VIEW DRIVE) \_\_\_\_\_ **REVERSE OF BSA5** BXA4 HANOVER PARK - CAPE TOWN VIA MOUNTVIEW/MOWBRAY DEPART FROM HANOVER PARK TERMINUS, LEFT SURRAN RD, RIGHT HANOVER PARK AVE, BELLMORE AVE, LEFT REPULSE RD, RIGHT JOHNSON RD, LEFT KLIPFONTEIN RD, DURBAN ROAD (VIA MOWBRAY) RIGHT MAIN ROAD, VICTORIA ROAD, SIR LOWRY ROAD, DARLING STREET, RIGHT BUITENKANT STREET, LEFT TO CAPE TOWN. BXA5 CAPE TOWN - HANOVER PARK VIA MOWBRAY/MOUNTVIEW **REVERSE OF BXA4** CBA0 HANOVER PARK - MOWBRAY VIA BELGRAVIA ROAD DEPART HANOVER PARK TERMINUS, LEFT SURRAN ROAD, RIGHT HANOVER PARK AVENUE, LEFT TURFHALL ROAD, RIGHT BELGRAVIA ROAD, LEFT KLIPFONTEIN ROAD, DURBAN ROAD TO MOWBRAY TERMINUS. CBA1 MOWBRAY - HANOVER PARK VIA BELGRAVIA ROAD **REVERSE OF CBA0** CBB0 HANOVER PARK - TOLLGATE (WOODSTOCK) VIA FREEWAY HANOVER PARK TERMINUS VIA SURRAN RD, RIGHT HANOVER PARK AVE, LEFT TURFHALL RD, RIGHT BELGRAVIA RD, LEFT KLIPFONTEIN RD, RIGHT JAN SMUTS DRIVE, LEFT SETTLERS WAY, RIGHT VIA MAIN RD TO TOLLGATE DEPOT. CBB1 TOLLGATE (WOODSTOCK) - HANOVER PARK VIA FREEWAY **REVERSE OF CBB0** CBC0 HANOVER PARK - CAPE TOWN VIA BELGRAVIA/MOWBRAY DEPART HANOVER PARK TERMINUS, LEFT SURRAN ROAD, RIGHT HANOVER PARK AVENUE, LEFT TURFHALL ROAD, RIGHT BELGRAVIA ROAD, LEFT KLIPFONTEIN ROAD, DURBAN ROAD (VIA MOWBRAY TERMINUS) RIGHT MAIN RD, RIGHT RUSSELL STREET, LEFT NEWMARKET STREET, STRAND STREET EXTENSION, LEFT LOWER BUITENKANT STREET, RIGHT INTO GOLDEN ACRE TERMINUS, CAPE TOWN. CBC1 CAPE TOWN - HANOVER PARK VIA FREEWAY **REVERSE OF CBCO** CCA0 CAPE TOWN - CENTURY CITY DEPART GOLDEN ACRE, (CAPE TOWN) RIGHT LOWER PLEIN STREET, RIGHT STRAND, NEW MARKET, ALBERT ROAD, (SALT RIVER), LEFT VOORTREKKER ROAD, LEFT KOEBERG ROAD, RIGHT BOSMANDAM ROAD, RIGHT RATANGA, LEFT AROUND CENTURY BLVD TO CENTURY CITY TERMINUS. RETURNING VIA ABOVE ROUTE IN REVERSE DIRECTION TO CAPE TOWN. CCA1 CENTURY CITY - CAPE TOWN REVERSE OF CCA0 CHA1 HANOVER PARK - KILLARNEY

DEPART HANOVER PARK TERMINUS, RIGHT SURRAN ROAD, RIGHT STONELANDS ROAD, LEFT LONEDOWN ROAD, LEFT VANGUARD DRIVE, N7, LEFT BOSMANDAM DRIVE, RIGHT MONTAGUE DRIVE, RIGHT KOEBERG ROAD TO KILLARNEY TERMINUS. CHA0 KILLARNEY - HANOVER PARK REVERSE OF CHA1 CHB0 KILLARNEY - HANOVER PARK VIA NEWFIELDS

DEPART KILLARNEY TERMINUS, ALONG KOEBERG RD, LEFT MONTAGUE DRIVE, LEFT BOSMANSDAM DRIVE, RIGHT N7, ONTO VANGUARD DRIVE, RIGHT TURFHALL ROAD, LEFT NEWFIELDS AVENUE, RIGHT LODEWYK STREET, LEFT SURRAN ROAD TO HANOVER PARK TERMINUS.

CHB2 HANOVER PARK - DU NOON VIA KILLARNEY GARDENS

DEPART HANOVER PARK TERMINUS, RIGHT SURRAN ROAD, RIGHT STONELANDS ROAD, LEFT LONEDOWN ROAD, LEFT VANGUARD DRIVE, N7, LEFT BOSMANDAM DRIVE, RIGHT MONTAGUE DRIVE, RIGHT KOEBERG ROAD (VIA KILLARNEY TERMINUS). POTTSDAM ROAD, RIGHT AROUND KILLARNEY ROAD (KILLARNEY GARDENS), TURN RIGHT INTO POTSDAM ROAD TO CNR NKUNKWANA ROAD (DU NOON) RETURNING VIA ABOVE ROUTE IN REVERSE DIRECTION TO HANOVER PARK.

CMB2 CAPE TOWN - HOUT BAY BEACH - HOUT BAY HARBOUR

DEPART GOLDEN ACRE, CAPE TOWN, LEFT LOWER PLEIN STREET, RIGHT DARLING ROAD, RIGHT ADDERLEY STREET, LEFT VAN RIEBEECK STREET INTO SOMERSET ROAD, MAIN ROAD, (VIA GREEN POINT), THREE ANCHOR BAY, REGENT ROAD, (SEA POINT), LEFT QUEENS, RIGHT VICTORIA ROAD, LEFT PRINCESS ROAD, RIGHT HOUT BAY MAIN ROAD (VIA HOUT BAY BEACH) RETURN TO PRINCESS ROAD, LEFT VICTORIA ROAD, RIGHT VIA HARBOUR ROAD TO HOUT BAY HARBOUR. CMB3 HOUT BAY HARBOUR - HOUT BAY BEACH - CAPE TOWN

REVERSE OF CMB2 CWA1 MOWBRAY - KIRSTENBOSCH

DEPART MOWBRAY TERMINUS, RIGHT ST.PETERS ROAD, LEFT MAIN ROAD, RIGHT DEAN ROAD, LEFT NEWLANDS AVENUE, LEFT PARADISE ROAD, RIGHT EDINBURGH DRIVE, RIGHT BISHOPSCOURT DRIVE, RIGHT KIRSTENBOSCH DRIVE, LEFT RHODES DRIVE TO KIRSTENBOSCH GARDENS. CWA0 KIRSTENBOSCH - MOWBRAY

REVERSE OF CWA1 CWA2 CAPE TOWN - KIRSTENBOSCH VIA MOWBRAY

\_\_\_\_\_

DEPART GOLDEN ACRE TERMINUS, CAPE TOWN, VIA LOWER PLEIN STREET, LEFT MAIN ROAD, LEFT STATION ROAD TO MOWBRAY TERMINUS. RETURNING FROM MOWBRAY VIA ST. PETERS ROAD, LEFT MAIN ROAD, RIGHT DEAN ROAD, LEFT NEWLANDS AVENUE, LEFT PARADISE ROAD, RIGHT EDINBURGH DRIVE, RIGHT BISHOPSCOURT DRIVE, RIGHT KIRSTENBOSCH DRIVE, LEFT RHODES DRIVE TO KIRSTENBOSCH GARDENS. CWA3 KIRSTENBOSCH - CAPE TOWN VIA MOWBRAY

REVERSE OF CWA2 DAA1 CAPE TOWN - KILLARNEY

DEPART FROM GOLDEN ACRE TERMINUS, CAPE TOWN, RIGHT LOWER PLEIN STREET, RIGHT STRAND STREET EXTENSION, NEW MARKET STREET, ALBERT RD, LEFT VOORTREKKER RD, LEFT VIA KOEBERG RD TO KILLARNEY. RETURN VIA ABOVE ROUTE IN REVERSE DIRECTION TO CAPE TOWN. DAA0 KILLARNEY - CAPE TOWN

REVERSE OF DAA1 DAA3 CAPE TOWN - CAMBRIDGE

GOLDEN ACRE (CAPE TOWN), RIGHT LOWER PLEIN STREET, RIGHT STRAND STREET EXTENSION, NEW MARKET STREET, ALBERT RD, LEFT VOORTREKKER RD, LEFT KOEBERG RD TO CAMBRIDGE. DAA2 CAMBRIDGE - CAPE TOWN

-----

**REVERSE OF DAA3** DAA5 SALT RIVER MARKET - KILLARNEY

DEPART FROM SALT RIVER MARKET VIA VOORTREKKER RD, LEFT KOEBERG RD TO KILLARNEY.

DAA4 KILLARNEY - SALT RIVER MARKET

**REVERSE OF DAA5** DAA7 SALTRIVER - CAMBRIDGE

DEPART FROM SALT RIVER MARKET VIA VOORTREKKER RD, LEFT KOEBERG RD, TO CAMBRIDGE TERMINUS. DAA6 CAMBRIDGE - SALT RIVER

**REVERSE OF DAA7** 

DAA9 CAPE TOWN - KILLARNEY VIA MONTAGUE GARDENS

DEPART FROM GOLDEN ACRE TERMINUS IN CAPE TOWN, THEN RIGHT LOWER PLEIN STREET, RIGHT STRAND STREET EXTENSION, NEW MARKET STREET, ALBERT RD, LEFT VOORTREKKER RD, LEFT KOEBERG RD, RIGHT BOSMANSDAM RD, LEFT MONTAGUE DRIVE, RIGHT KOEBERG RD TO KILLARNEY. DAA8 KILLARNEY - CAPE TOWN VIA MONTAGUE GARDENS

REVERSE OF DAA9 DAB3 CAPE TOWN - MONTAGUE GARDENS

DEPART FROM GOLDEN ACRE, CAPE TOWN, RIGHT LOWER PLEIN STREET, RIGHT STRAND STREET EXTENSION, NEWMARKET STREET, ALBERT RD, LEFT VOORTREKKER RD, LEFT KOEBERG RD, RIGHT BOSMANSDAM RD, LEFT MONTAGUE DRIVE TO MONTAGUE GARDENS. RETURN VIA ABOVE ROUTE IN REVERSE DIRECTION TO STRAND STREET EXTENSION, LEFT LOWER BUITENKANT STREET TO GOLDEN ACRE. DAB2 MONTAGUE GARDENS - CAPE TOWN

**REVERSE OF DAB3** DAB9 CAPE TOWN VIA FREEWAY - CAMBRIDGE

DEPART FROM GOLDEN ACRE TERMINUS (CAPE TOWN), LEFT PLEIN STREET, RIGHT DARLING STREET, RIGHT ADDERLEY STREET, HEERENGRACHT, RIGHT HERTZOG BOULEVARD, LEFT OSWALD PIROW, RIGHT TABLE BAY BOULEVARD, N1, LEFT KOEBERG ROAD TO CAMBRIDGE TERMINUS.

DAB8 CAMBRIDGE VIA FREEWAY - CAPE TOWN

**REVERSE OF DAB9** DAC3 CAPE TOWN - KILLARNEY VIA MARINE DRIVE/TABLE VIEW

DEPART GOLDEN ACRE, LEFT PLEIN STREET, RIGHT DARLING STREET, RIGHT ADDERLEY STREET INTO HEERENGRACHT, RIGHT HERTZOG BOULEVARD, LEFT OSWALD PIROW, RIGHT TABLE BAY BOULEVARD, LEFT MARINE DRIVE ONTO OTTO DU PLESSIS DRIVE, WEST COAST ROAD, RIGHT BLAAUWBERG ROAD (VIA TABLE VIEW CENTRE), RIGHT KOEBERG ROAD TO KILLARNEY TERMINUS. RETURN VIA ABOVE ROUTE IN REVERSE DIRECTION TO STRAND STREET EXTENTION, LEFT LOWER-BUITENKANT STREET TO GOLDEN ACRE TERMINUS, CAPE TOWN. DAC2 KILLARNEY - CAPE TOWN VIA TABLE VIEV/MARINE DRIVE

**REVERSE OF DAC3** DAE4 1ST STOP (FORESHORE) VIA MARINE DRIVE/TABLE VIEW - KILLARNEY

DEPART FROM 1ST STOP FORESHORE, HEERENGRACHT, RIGHT HERTZOG BLVD, LEFT OSWALD PIROW, RIGHT N1, LEFT MARINE DRIVE, RIGHT BLAAUWBERG ROAD, (VIA TABLE VIEW), RIGHT KOEBERG ROAD TO KILLARNEY TERMINUS. DAG6 SALT RIVER MARKET - DOLPHIN BEACH

DEPART FROM SALT RIVER MARKET VIA VOORTREKKER RD, LEFT KOEBERG RD (VIA KILLARNEY TERMINUS), RETURN TO KOEBERG ROAD, RIGHT BLAAUWBERG ROAD, LEFT WESTCOAST ROAD, RIGHT MARINE DRIVE TO DOLPHIN BEACH TERMINUS. DAH0 SUMMER GREENS - CAPE TOWN VIA KOEBERG RD/CAMBRIDGE

\_\_\_\_\_

DEPART FROM 7TH ELEVEN SUPERMARKET (SUMMER GREENS TERMINUS) VIA SUMMER GREENS DRIVE, THEN TURN RIGHT ONTO STATION ROAD, RIGHT BLACKSMITH ROAD, RIGHT SOLDIER AVENUE, LEFT SUMMER GREEN DRIVE, LEFT BOSMANDAM DRIVE, LEFT KOEBERG ROAD, RIGHT VOORTREKKER ROAD, RIGHT AROUND SALT RIVER CIRCLE INTO ALBERT ROAD, NEW MARKET, STRAND STREET EXTENTION, LEFT BUITENKANT TO GOLDEN ACRE TERMINUS (CAPE TOWN). DAH3 DOLPHIN BEACH - KILLARNEY

\_\_\_\_\_

DEPART FROM PROTEA DOLPHIN BEACH TERMINUS VIA MARINE DRIVE, RIGHT BLAAUWBERG ROAD, LEFT KOEBERG ROAD TO KILLARNEY TERMINUS. DAK0 CAPE TOWN VIA KILLARNEY - BLAAUWBERG

CAPE TOWN (GOLDEN ACRE TERMINUS), RIGHT LOWER PLEIN STREET, RIGHT STRAND STREET EXTENSION, NEW MARKET STREET, ALBERT RD, LEFT VOORTREKKER RD, LEFT KOEBERG RD, VIA KILLARNEY, LEFT VIA BLAAUWBERG ROAD TO BLAAUWBERG MALL.

DAK1 BLAAUWBERG - CAPE TOWN VIA KILLARNEY

REVERSE OF DAK0

DAK2 SUMMERGREENS - CAPE TOWN VIA KOEBERG RD/CAMBRIDGE

DEPART FROM 7TH ELEVEN SUPERMARKET (SUMMER GREENS TERMINUS) VIA SUMMER GREENS DRIVE, THEN TURN RIGHT ONTO STATION ROAD, RIGHT BLACKSMITH ROAD, RIGHT SOLDIER AVENUE, LEFT SUMMER GREENS DRIVE, LEFT BOSMANDAM DRIVE, LEFT KOEBERG ROAD, RIGHT VOORTREKKER ROAD, RIGHT AROUND SALT RIVER CIRCLE INTO ALBERT ROAD, NEW MARKET STREET,

STRAND STREET EXTENTION, LEFT BUITENKANT TO GOLDEN ACRE TERMINUS (CAPE TOWN).

DAK6 DUNOON - CAPE TOWN VIA KILLARNEY

DEPART FROM DU NOON TERMINUS, (ON POTSDAM RD.) VIA POTSDAM ROAD, KILLARNEY, KOEBERG ROAD, RIGHT VOORTREKKER ROAD, RIGHT AROUND SALT RIVER CIRCLE INTO ALBERT ROAD, NEW MARKET, STRAND STREET EXTENTION LEFT BUITENKANT STREET TO GOLDEN ACRE TERMINUS.

DAK8 - CAPE TOWN - KILLARNEY GARDENS VIA MONTAGUE GARDENS

DEPART FROM GOLDEN ACRE TERMINUS IN CAPE TOWN, THEN RIGHT LOWER PLEIN STREET, RIGHT STRAND STREET EXTENSION, NEW MARKET STREET, ALBERT ROAD, LEFT VOORTREKKER ROAD, LEFT KOEBERG ROAD, RIGHT BOSMANSDAM ROAD, LEFT MONTAGUE DRIVE, RIGHT KOEBERG ROAD, KILLARNEY TERMINUS, POTSDAM ROAD, RIGHT AROUND KILLARNEY ROAD (KILLARNEY GARDENS) TO CORNER OF POTSDAM ROAD. DAL0 KILLARNEY GARDENS - CAPE TOWN VIA KILLARNEY

DEPART FROM CNR POTTSDAM & KILLARNEY ROAD, THEN RIGHT AROUND KILLARNEY ROAD (KILLARNEY GARDENS), THEN LEFT KOEBERG ROAD, (VIA KILLARNEY TERMINUS) KOEBERG ROAD, RIGHT VOORTREKKER ROAD, RIGHT AROUND SALT RIVER CIRCLE INTO ALBERT ROAD, NEW MARKET, STRAND STREET EXTENTION LEFT BUITENKANT STREET TO GOLDEN ACRE TERMINUS.

DTF9 KOEBERG POWER STN - CAPE TOWN VIA MELKBOS/BLOUBERG/KILLARNEY

DEPART FROM KOEBERG POWER STATION TERMINUS CONTINUE TOWARDS WESTCOAST ROAD, THEN RIGHT WESTCOAST ROAD, THEN RIGHT WESTCOAST ACCESS ROAD, LEFT NAPOLEON ROAD, (DUYNEFONTEIN), LEFT ATLANTIS ROAD, RIGHT OU SKIP PAD, LEFT DUNKER ROAD, LEFT CHARLES HOFFE ROAD, RIGHT OU SKIP PAD, (MELKBOSSTRAND), RIGHT ELEVENTH, LEFT MOSTERT, LEFT 6TH AVENUE, OTTO DU PLESSIS, MARINE DRIVE, THEN LEFT BLAAUWBERG ROAD, (TABLE VIEW), THEN LEFT VIA KOEBERG ROAD (VIA KILLARNEY TERMINUS), FROM KILLARNEY TERMINUS TURN RIGHT INTO KOEBERG ROAD, THEN RIGHT VOORTREKKER ROAD, RIGHT ALBERT ROAD, NEWMARKET STREET, STRAND STREET, LEFT LOWER PLEIN STREET, LEFT VIA BUITENKANT STREET TO GOLDEN ACRE TERMINUS.

MELKBOS DTF8 CAPE TOWN - KOEBERG POWER STN VIA KILLARNEY/BLOUBERG

**REVERSE OF DTF9** 

DTG0 CAPE TOWN - KOEBERG POWER STN. VIA KILLARNEY/BLOUBERG/MELKBOS

DEPART GOLDEN ACRE TERMINUS, (CAPE TOWN) RIGHT LOWER PLEIN STREET, RIGHT STRAND STREET EXTENTION, NEW MARKET STREET, ALBERT ROAD, LEFT VOORTREKKER ROAD, LEFT KOEBERG ROAD VIA KILLARNEY, LEFT BLAAUWBERG ROAD, RIGHT, THEN BEACH ROAD, VIA OTTO DU PLESSIS DRIVE, (VIA BLOUBERG), LEFT SIXTH AVENUE (MELKBOS), RIGHT MOSTERT, RIGHT ELEVENTH, LEFT OTTO DU PLESSIS, OU SKIP PAD, LEFT CHARLES HOFFE, RIGHT DUNKER, RIGHT OU SKIP PAD, LEFT ATLANTIS, NAPOLEON (DUYNEFONTEIN), LEFT WESTCOAST ACCESS, LEFT WEST COAST ROAD, LEFT VIA KOEBERG POWER STN. (ACCESS ROAD) TO KOEBERG POWER STN. DUA0 MAMRE - MONTAGUE GARDENS VIA KILLARNEY

DEPART FROM CNR OLD DARLING VIA SILVERSTROOM ROAD, RIGHT PARADISE ROAD, RIGHT ENON ROAD, LEFT MAMRE MAIN ROAD, RIGHT OLD DARLING ROAD, RIGHT DASSENBERG DRIVE, WESTCOAST ROAD, LEFT BLAAUWBERG ROAD, (VIA KILLARNEY), RIGHT KOEBERG ROAD, LEFT VIA MONTAGUE DRIVE TO MONTAGUE GARDENS. DUB5 MONTAGUE GARDENS - MAMRE VIA KILLARNEY/MELKBOS

DEPART FROM MONTAGUE GARDENS VIA MONTAGUE DRIVE, RIGHT KOEBERG ROAD (VIA KILLARNEY), RIGHT BLAAUWBERG ROAD, RIGHT WESTCOAST ROAD, LEFT MELKBOSSTRAND, OTTO DU PLESSIS, (MELKBOS), LEFT OU SKIP PAD, RIGHT ATLANTIS ROAD, RIGHT AROUND NAPOLEON, RIGHT WESTCOAST ACCESS, LEFT WESTCOAST ROAD, DASSENBERG DRIVE, OLD MAMRE DARLING ROAD, LEFT MAMRE MAIN ROAD TO MAMRE TERMINUS.

DXB7 TOLLGATE - RETREAT VIA MAIN ROAD

DEPART FROM TOLLGATE DEPOT (WOODSTOCK) LEFT SIR LOWRY ROAD, VICTORIA ROAD, MAIN ROAD, LEFT STATION ROAD TO RETREAT TERMINUS. DXC1 CAPE TOWN VIA MAIN ROAD/GROOTE SCHUUR HOSP. - RETREAT

GOLDEN ACRE TERMINUS, (CAPE TOWN) LEFT PLEIN STREET, LEFT DARLING STREET, SIR LOWRY ROAD, VICTORIA ROAD, MAIN ROAD, RIGHT GROOTE SCHUUR DRIVE (VIA G.S.HOSPITAL), RETURN RIGHT ONTO MAIN ROAD, THEN LEFT VIA STATION ROAD TO RETREAT TERMINUS.

DXC0 RETREAT - CAPE TOWN VIA GROOTE SCHUUR HOSP./MAIN ROAD

REVERSE OF DXC1 DXC3 CAPE TOWN - RETREAT VIA MAIN ROAD

GOLDEN ACRE TERMINUS, (CAPE TOWN) LEFT PLEIN STREET, LEFT DARLING STREET, SIR LOWRY ROAD, VICTORIA ROAD, MAIN ROAD, LEFT VIA STATION ROAD TO RETREAT TERMINUS.

DXC2 RETREAT - CAPE TOWN VIA MAIN ROAD

REVERSE OF DXC3 DYA2 PELLA VIA KILLARNEY/MAIN ROAD - CAPE TOWN

DEPART PELLA TERMINUS VIA PELLA ROAD, LEFT OLD MAMRE/DARLING ROAD, DASSENBERG DRIVE, WESCOAST ROAD, LEFT BLAAUWBERG ROAD, VIA KILLARNEY KOEBERG ROAD, RIGHT VOORTREKKER ROAD, RIGHT AROUND SALT RIVER TRAFFIC INTO DURHAM ROAD, RIGHT MAIN ROAD, RIGHT BUITENKANT STREET TO GOLDEN ACRE TERMINUS, CAPE TOWN. DYB0 CAPE TOWN VIA KILLARNEY/ATLANTIS - MAMRE

DIDUCAPE IOWN VIA KILLARINE I/AT

DEPART GOLDEN ACRE TERMINUS, (CAPE TOWN) RIGHT LOWER PLEIN STREET, RIGHT STRAND STREET EXTENTION, NEW MARKET STREET, ALBERT ROAD, LEFT VOORTREKKER ROAD, LEFT KOEBERG ROAD VIA KILLARNEY, LEFT BLAAUWBERG ROAD, RIGHT WESTCOAST ROAD, DASSENBERG DRIVE, RIGHT CHAREL UYS, (ATLANTIS) RIGHT KERRIA, LEFT GARDENIA, THEN OVER CHAREL UYS ONTO

GARDENIA, GROSVENOR, RIGHT PALMER, LEFT MEERMIN, RIGHT REYGERSDAL, LEFT CHAREL UYS, LEFT SAMPSON, RIGHT ANNA, RIGHT GROSVENOR, LEFT HERMES, RIGHT DASSENBERG DRIVE, VIA R304, OLD MAMRE DARLING ROAD, LEFT SILVERSTROOM, RIGHT PARADISE ROAD, RIGHT ENON, LEFT MAMRE MAIN ROAD TO MAMRE TERMINUS. DYB1 MAMRE VIA WESTCOAST ROAD/MARINE DRIVE - CAPE TOWN

DEPART FROM CNR OLD DARLING VIA SILVERSTROOM ROAD, RIGHT PARADISE ROAD, RIGHT ENON ROAD, LEFT MAMRE MAIN ROAD, RIGHT OLD DARLING ROAD, RIGHT DASSENBERG DRIVE, WESTCOAST ROAD, MARINE DRIVE, N1 LEFT LOWER CHURCH, RIGHT ALBERT ROAD, NEW MARKET STREET EXTENTION, LEFT BUITENKANT STREET, RIGHT TO GOLDEN ACRE TERMINUS,

CAPE TOWN.

DYC6 PELLA VIA KILLARNEY - MONTAGUE GARDENS

DEPART PELLA TERMINUS VIA PELLA ROAD, LEFT OLD MAMRE/DARLING ROAD, DASSENBERG DRIVE, WESCOAST ROAD, LEFT BLAAUWBERG ROAD, VIA KILLARNEY RIGHT KOEBERG ROAD, LEFT VIA MONTAGUE DRIVE TO MONTAGUE GARDENS. DYD4 PELLA VIA KILLARNEY/ALBERT RD - CAPE TOWN ACRE TERMINUS (CAPE TOWN).

DEPART PELLA TERMINUS VIA PELLA ROAD, LEFT OLD MAMRE/DARLING ROAD, DASSENBERG DRIVE, WESTCOAST ROAD, LEFT BLAAUWBERG ROAD, VIA KILLARNEY KOEBERG ROAD, RIGHT VOORTREKKER ROAD, RIGHT AROUND SALT RIVER TRAFFIC CIRCLE INTO ALBERT ROAD, NEW MARKET, LEFT BUITENKANT STREET TO GOLDEN ACRE TERMINUS, CAPE TOWN.

DYE6 MAMRE - CAPE TOWN VIA PELLA/KILLARNEY

DEPART FROM CNR OLD DARLING VIA SILVERSTROOM ROAD, RIGHT PARADISE ROAD, RIGHT ENON ROAD, LEFT MAMRE MAIN ROAD, RIGHT OLD DARLING ROAD, LEFT PELLA ROAD TO PELLA TERMINUS, RETURN VIA PELLA ROAD, LEFT LEFT OLD DARLING ROAD, DASSENBERG DRIVE, WESTCOAST ROAD LEFT BLAAUWBERG, RIGHT KOEBERG ROAD, RIGHT VOORTREKKER ROAD, RIGHT ALBERT ROAD, NEW MARKET STREET, STRAND STREET, LEFT BUITENKANT STREET

DYE7 CAPE TOWN - MAMRE VIA KILLARNEY/PELLA

**REVERSE OF DYE6** 

DYE8 PELLA - CAPE TOWN (VIA MAMRE/ATLANTIS/KILLARNEY)

DEPART FROM PELLA TERMINUS VIA PELLA ROAD, THEN RIGHT OLD DARLING ROAD, LEFT SILVERSTROOM ROAD, RIGHT PARADISE ROAD, RIGHT ENON ROAD, LEFT MAMRE MAIN ROAD, RIGHT OLD DARLING ROAD, VIA R304, CHAREL UYS DRIVE, LEFT, WESTCOAST ROAD LEFT BLAAUWBERG, RIGHT KOEBERG ROAD, RIGHT VOORTREKKER ROAD, RIGHT ALBERT ROAD, NEW MARKET STREET, STRAND STREET, LEFT BUITENKANT STREET TO GOLDEN ACRE (CAPE TOWN).

DYF0 CAPE TOWN VIA M/GARDENS/KILLARNEY/ATLANTIS - MAMRE

DEPART GOLDEN ACRE TERMINUS, (CAPE TOWN) RIGHT LOWER PLEIN STREET, RIGHT STRAND STREET EXTENTION, NEW MARKET STREET, ALBERT ROAD, LEFT VOORTREKKER ROAD, LEFT KOEBERG ROAD, RIGHT BOSMANDAM ROAD, LEFT MONTAGUE DRIVE, RIGHT KOEBERG ROAD (VIA KILLARNEY), RIGHT BLAAUWBERG ROAD, RIGHT WESTCOAST ROAD, DASSENBERG DRIVE, RIGHT CHAREL UYS, (ATLANTIS) VIA R304, OLD DARLING ROAD, LEFT LEFT SILVERSTROOM, RIGHT PARADISE ROAD, RIGHT ENON, LEFT MAMRE MAIN ROAD TO MAMRE TERMINUS. DYF2 MAMRE - ATLANTIS VIA ATLANTIS INDUSTRIA

DEPART FROM CNR OLD DARLING VIA SILVERSTROOM ROAD, RIGHT PARADISE ROAD, RIGHT ENON ROAD, LEFT MAMRE MAIN ROAD, RIGHT OLD DARLING ROAD, R304, VIA (ATLANTIS) CHAREL UYS DRIVE, RIGHT CHRISTOPER STARKE (ATLANTIS INDUSTRIA), LEFT VIA JOHN VAN NIEKERK TO CORNER OF CHAREL UYS DRIVE.

# DYF4 KILLARNEY - MAMRE VIA PELLA

DEPART FROM KILLARNEY TERMINUS, RIGHT BLAAUWBERG ROAD, RIGHT WESTCOAST ROAD, DASSENBERG DRIVE, OLD MAMRE/DARLING ROAD VIA PELLA TERMINUS RETURN VIA PELLA ROAD, RIGHT INTO OLD MAMRE/DARLING ROAD, LEFT SILVERSTROOM, RIGHT PARADISE ROAD, RIGHT ENON, LEFT MAMRE MAIN ROAD TO MAMRE TERMINUS. DYF6 MAMRE - CAPE TOWN VIA KILLARNEY/PAARDEN EILAND/WOODSTOCK

DEPART FROM CNR OLD DARLING VIA SILVERSTROOM ROAD, RIGHT PARADISE ROAD, RIGHT ENON ROAD, LEFT MAMRE MAIN ROAD, RIGHT OLD DARLING ROAD, DASSENBERG DRIVE, WESTCOAST ROAD, LEFT BLAAUWBERG ROAD, (TO KILLARNEY) RIGHT KOEBERG ROAD, RIGHT SECTION ROAD (PAARDEN EILAND), LEFT CARLISLE, RIGHT PAARDEN EILAND DRIVE,

LEFT MARINE DRIVE, N1, LEFT LOWER CHURCH, OVER WOODSTOCK BRIDGE, LEFT ALBERT ROAD, RIGHT AROUND SALT RIVER TRAFFIC CIRCLE ONTO DURHAM ROAD, RIGHT MAIN ROAD, RIGHT VIA BUITENKANT STREET TO GOLDEN ACRE. DYF8 MAMRE - CAPE TOWN VIA ATLANTIS/KILLARNEY

DEPART FROM CNR OLD DARLING VIA SILVERSTROOM ROAD, RIGHT PARADISE ROAD, RIGHT ENON ROAD, LEFT MAMRE MAIN ROAD, RIGHT OLD DARLING ROAD, R304, VIA (ATLANTIS) CHAREL UYS DRIVE, LEFT, WESTCOAST ROAD LEFT BLAAUWBERG, RIGHT KOEBERG ROAD, RIGHT VOORTREKKER ROAD, RIGHT ALBERT ROAD, NEW MARKET STREET, STRAND STREET, LEFT BUITENKANT STREET TO GOLDEN ACRE (CAPE TOWN). DYGO CAPE TOWN VIA KILLARNEY/ATLANTIS/PELLA - MAMRE

DEPART GOLDEN ACRE TERMINUS, (CAPE TOWN) RIGHT LOWER PLEIN STREET, RIGHT STRAND STREET EXTENTION, NEW MARKET STREET, ALBERT ROAD, LEFT VOORTREKKER ROAD, LEFT KOEBERG ROAD VIA KILLARNEY, LEFT BLAAUWBERG ROAD, LEFT WESTCOAST ROAD, DASSENBERG DRIVE, RIGHT CHAREL UYS, (ATLANTIS) VIA R304, OLD MAMRE DARLING ROAD, THEN RIGHT PELLA MAIN ROAD TO PELLA TERMINUS. RETURN VIA PELLA ROAD, RIGHT INTO

OLD MAMRE/DARLING ROAD, LEFT SILVERSTROOM, RIGHT PARADISE ROAD, RIGHT ENON, LEFT MAMRE MAIN ROAD TO MAMRE TERMINUS LEFT MAMRE MAIN ROAD TO MAMRE TERMINUS.

DYG2 ATLANTIS IND - MAMRE VIA PELLA

DEPART FROM FROM CNR CHAREL UYS DRIVE, RIGHT VIA JOHN VAN NIEKERK (ATLANTIS IND), RIGHT CHRISTOPHER STARKE, LEFT CHAREL UYS, VIA R304, OLD MAMRE/ DARLING ROAD VIA PELLA TERMINUS RETURN VIA PELLA ROAD, RIGHT INTO OLD MAMRE/DARLING ROAD, LEFT SILVERSTROOM, RIGHT PARADISE ROAD, RIGHT ENON, LEFT MAMRE MAIN ROAD TO MAMRE TERMINUS. DYG4 A.D.E. (ATLANTIS IND) - MAMRE VIA PELLA

DEPART FROM A.D.E. FACTORY VIA WILLIAM GOURLEY, LEFT NEIL HARE, LEFT JOH VAN NIEKERK, THEN OVER CHAREL UYS DRIVE INTO JOHN VAN NIEKERK, THEN RIGHT CHRISTOPHER STARKE, LEFT CHAREL UYS DRIVE, VIA R304, OLD MAMRE/DARLING ROAD VIA PELLA TERMINUS RETURN VIA PELLA ROAD, RIGHT INTO OLD MAMRE/DARLING ROAD, LEFT SILVERSTROOM, RIGHT PARADISE ROAD, RIGHT ENON, LEFT MAMRE MAIN ROAD TO MAMRE TERMINUS.

DYG6 CAPE TOWN - MAMRE VIA MAIN RD/DURHAM RD/KILLARNEY/PELLA

DEPART FROM GOLDEN ACRE TERMINUS, CAPE TOWN, LEFT LOWER PLEIN STREET, LEFT DARLING STREET, SIR LOWRY ROAD, VICTORIA ROAD, MAIN ROAD, LEFT DURHAM ROAD, RIGHT VOORTREKKER ROAD, LEFT KOEBERG ROAD, (VIA KILLARNEY) RIGHT BLAAUWBERG ROAD RIGHT WESTCOAST ROAD, DASSENBERG DRIVE, OLD MAMRE/DARLING ROAD, LEFT SILVERSTROOM, RIGHT PARADISE ROAD, RIGHT ENON, LEFT MAMRE MAIN ROAD TO MAMRE TERMINUS

DYG8 CAPE TOWN - MAMRE VIA WOODSTOCK/MARINE DR/WESTCOAST RD

DEPART FROM CAPE TOWN (GOLDEN ACRE TERMINUS), RIGHT PLEIN STREET, RIGHT STRAND STREET EXTENTION, NEW MARKET STREET, LEFT OVER WOODSTOCK BRIDGE, RIGHT TABLE BAY BOULEVARD, LEFT MARINE DRIVE, WESTCOAST ROAD, DASSENBERG DRIVE, LEFT OLD MAMRE/DARLING ROAD, LEFT SILVERSTROOM, RIGHT PARADISE ROAD, RIGHT ENON, LEFT OLD MAMRE/DARLING ROAD, LEFT MAMRE MAIN ROAD TO MAMRE TERMINUS.

DYH0 KOEBERG STN. - MAMRE VIA ATLANTIS

DEPART FROM KOEBERG STATION VIA VOORTREKKER ROAD, LEFT WINGFIELD ROAD, N7, LEFT PHILADELPHIA ROAD, RIGHT R304, REYGERSDAL, THEN RIGHT R304 (ATLANTIS), VIA OLD MAMRE/DARLING ROAD, PELLA TERMINUS RETURN VIA PELLA ROAD, RIGHT INTO OLD MAMRE/DARLING ROAD, LEFT SILVERSTROOM, RIGHT PARADISE ROAD, RIGHT ENON, LEFT MAMRE MAIN ROAD TO MAMRE TERMINUS. DYH1 MAMRE - CAPE TOWN VIA ATLANTIS/N7/VOORTREKKER RD

DEPART FROM CNR OLD DARLING VIA SILVERSTROOM ROAD, RIGHT PARADISE ROAD, RIGHT ENON ROAD, LEFT MAMRE MAIN ROAD, RIGHT OLD DARLING ROAD, R304, VIA (ATLANTIS) CHAREL UYS DRIVE, RIGHT CHRISTOPER STARKE (ATLANTIS INDUSTRIA), LEFT VIA JOHN VAN NIEKERK TO CORNER OF CHAREL UYS DRIVE, LEFT KERRIA AVENUE, RIGHT REYGERSDAL,

LEFT PHILADELPHIA, RIGHT N7, WINGFIELD, VANGUARD DR., RIGHT VOORTREKKER ROAD, RIGHT AROUND SALT RIVER TRAFFIC CIRCLE ONTO ALBERT ROAD, NEW MARKET, STRAND STREET EXTENTION, LEFT BUITENKANT STREET TO GOLDEN ACRE TERMINUS. DYH2 MAMRE - CAPE TOWN VIA MARINE DR/PAARDEN EILAND/DURHAM RD/MAIN RD

DEPART FROM CNR OLD DARLING VIA SILVERSTROOM ROAD, RIGHT PARADISE ROAD, RIGHT ENON ROAD, LEFT MAMRE MAIN ROAD, RIGHT OLD DARLING ROAD, DASSENBERG DRIVE, WESTCOAST ROAD, LEFT SECTION ROAD (PAARDEN EILAND), RIGHT CARLISLE, RIGHT PAARDEN EILAND DRIVE, LEFT MARINE DRIVE, N1, LEFT LOWER CHURCH, OVER WOODSTOCK

BRIDGE, LEFT ALBERT ROAD, RIGHT AROUND SALT RIVER TRAFFIC CIRCLE ONTO DURHAM ROAD, RIGHT MAIN ROAD, RIGHT VIA BUITENKANT STREET, TO GOLDEN ACRE. DYH4 MAMRE - CAPE TOWN VIA PELLA/KILLARNEY/MONTAGUE GARDENS

DEPART FROM CNR OLD DARLING VIA SILVERSTROOM ROAD, RIGHT PARADISE ROAD, RIGHT ENON ROAD, LEFT MAMRE MAIN ROAD, RIGHT OLD DARLING ROAD, LEFT PELLA ROAD TO PELLA TERMINUS, RETURN VIA PELLA ROAD, LEFT LEFT OLD DARLING ROAD, DASSENBERG DRIVE, WESTCOAST ROAD LEFT BLAAUWBERG, RIGHT KOEBERG ROAD, LEFT MONTAGUE DRIVE

RIGHT BOSMANDAM ROAD, LEFT KOEBERG ROAD, RIGHT VOORTREKKER ROAD, RIGHT ALBERT ROAD, NEW MARKET STREET, STRAND STREET, LEFT BUITENKANT STREET TO GOLDEN ACRE (CAPE TOWN).

DYH6 MAMRE - EPPING IND VIA ATLANTIS/N7/

DEPART FROM CNR OLD DARLING VIA SILVERSTROOM ROAD, RIGHT PARADISE ROAD, RIGHT ENON ROAD, LEFT MAMRE MAIN ROAD, RIGHT OLD DARLING ROAD, R304, (ATLANTIS), LEFT KLEIN DASSENBERG ROAD, RIGHT N7, VANGUARD DRIVE, LEFT VIKING ROAD, RIGHT AROUND BOFORS CIRCLE, THEN OVER VANGUARD DRIVE, LEFT AROUND GUNNERS CIRCLE, THEN RIGHT BENBOW AVENUE TO EPPING TERMINUS. DYH7 EPPING IND - MAMRE VIA N7/ATLANTIS

REVERSE OF DYH6 DYH8 MAMRE - CAPE TOWN VIA KILLARNEY

DEPART FROM CNR OLD DARLING VIA SILVERSTROOM ROAD, RIGHT PARADISE ROAD, RIGHT ENON ROAD, LEFT MAMRE MAIN ROAD, RIGHT OLD DARLING ROAD, DASSENBERG DRIVE, WESTCOAST ROAD LEFT BLAAUWBERG, RIGHT KOEBERG ROAD, LEFT KOEBERG ROAD, RIGHT VOORTREKKER ROAD, RIGHT ALBERT ROAD, NEW MARKET STREET, STRAND STREET, LEFT BUITENKANT STREET TO GOLDEN ACRE (CAPE TOWN). DYH9 CAPE TOWN - MAMRE VIA KILLARNEY

REVERSE OF DYH8 DYI0 TOLLGATE - MAMRE VIA MAIN RD/DURHAM RD/MONTAGUE GNDS/KILLARNEY

DEPART FROM TOLLGATE DEPOT, LEFT SIR LOWRY ROAD, VICTORIA ROAD, MAIN ROAD,

LEFT DURHAM ROAD, RIGHT VOORTREKKER ROAD, LEFT KOEBERG ROAD, RIGHT BOSMANDAM DRIVE

LEFT MONTAGUE DRIVE (VIA MONTAGUE GDNS), RIGHT KOEBERG ROAD, (VIA KILLARNEY) RIGHT BLAAUWBERG ROAD RIGHT WESTCOAST ROAD, DASSENBERG DRIVE, OLD MAMRE/DARLING ROAD, LEFT SILVERSTROOM, RIGHT PARADISE ROAD, RIGHT ENON, LEFT MAMRE MAIN ROAD TO MAMRE TERMINUS LEFT MAMRE MAIN ROAD TO MAMRE TERMINUS.

DYI1 TOLLGATE - MAMRE VIA MAIN RD/DURHAM RD/MONTAGUE GNDS/KILLARNEY/PELLA

DEPART FROM TOLLGATE DEPOT, LEFT SIR LOWRY ROAD, VICTORIA ROAD, MAIN ROAD, LEFT DURHAM ROAD, RIGHT VOORTREKKER ROAD, LEFT KOEBERG ROAD, RIGHT BOSMANDAM DRIVE, LEFT MONTAGUE DRIVE (VIA MONTAGUE GARDENS), RIGHT KOEBERG ROAD, (VIA KILLARNEY) RIGHT BLAAUWBERG ROAD RIGHT WESTCOAST ROAD, DASSENBERG DRIVE, OLD MAMRE/DARLING ROAD, RIGHT VIA PELLA ROAD TO TERMINUS. RETURN VIA PELLA ROAD, RIGHT INTO OLD

MAMRE/DARLING ROAD, LEFT SILVERSTROOM, RIGHT PARADISE ROAD, RIGHT ENON, LEFT MAMRE MAIN ROAD TO MAMRE TERMINUS LEFT MAMRE MAIN ROAD TO MAMRE TERMINUS.

DYI2 MAMRE - CAPE TOWN VIA PELLA/KILLARNEY/DURHAM AVE/MAIN RD

DEPART FROM CNR OLD DARLING VIA SILVERSTROOM ROAD, RIGHT PARADISE ROAD, RIGHT ENON ROAD, LEFT MAMRE MAIN ROAD, RIGHT OLD DARLING ROAD, LEFT PELLA ROAD TO PELLA TERMINUS, RETURN VIA PELLA ROAD, LEFT LEFT OLD DARLING ROAD, DASSENBERG

DRIVE, WESCOAST ROAD LEFT BLAAUWBERG, RIGHT KOEBERG ROAD, RIGHT VOORTREKKER ROAD, LEFT AROUND DURHAM ROAD INTO DURHAM ROAD, RIGHT MAIN ROAD, RIGHT BUITENKANT STREET TO GOLDEN ACRE (CAPE TOWN). DYI3 TOLLGATE - MAMRE VIA MAIN RD/DURHAM RD/KILLARNEY/PELLA

DEPART FROM TOLLGATE DEPOT, LEFT SIR LOWRY ROAD, VICTORIA ROAD, MAIN ROAD, LEFT DURHAM ROAD, RIGHT VOORTREKKER ROAD, LEFT KOEBERG ROAD (VIA KILLARNEY) RIGHT BLAAUWBERG ROAD RIGHT WESTCOAST ROAD, DASSENBERG DRIVE, OLD MAMRE/DARLING ROAD, RIGHT VIA PELLA ROAD TO TERMINUS. RETURN VIA PELLA ROAD, RIGHT INTO OLD

MAMRE/DARLING ROAD, LEFT SILVERSTROOM, RIGHT PARADISE ROAD, RIGHT ENON, LEFT MAMRE MAIN ROAD TO MAMRE TERMINUS LEFT MAMRE MAIN ROAD TO MAMRE TERMINUS.

DYI4 CAPE TOWN VIA KILLARNEY/S.DAVID BAIRD/MELKBOS/ESCOM VILLAGE - MAMRE

DEPART GOLDEN ACRE TERMINUS, (CAPE TOWN) RIGHT LOWER PLEIN STREET, RIGHT STRAND STREET EXTENTION, NEW MARKET STREET, ALBERT ROAD, LEFT VOORTREKKER ROAD, LEFT

KOEBERG ROAD VIA KILLARNEY, LEFT BLAAUWBERG ROAD, RIGHT MARINE DRIVE, LEFT AROUND SIR DAVID BAIRD, LEFT MARINE DRIVE, VIA BLOUBERG, MELKBOS, LEFT OU SKIP PAD, RIGHT ATLANTIS ROAD, RIGHT AROUND NAPOLEON, RIGHT WESCOAST ACCESS, LEFT WESCOAST ROAD, DASSENBERG DRIVE, LEFT OLD MAMRE/DARLING ROAD, LEFT SILVERSTROOM, RIGHT PARADISE ROAD, RIGHT ENON, LEFT MAMRE MAIN ROAD TO MAMRE TERMINUS OLD MAMRE/DARLING ROAD, LEFT MAMRE MAIN ROAD TO MAMRE TERMINUS.

DYI6 MAMRE - CAPE TOWN VIA KILLARNEY/MONTAGUE GARDENS

DEPART FROM CNR OLD DARLING VIA SILVERSTROOM ROAD, RIGHT PARADISE ROAD, RIGHT ENON ROAD, LEFT MAMRE MAIN ROAD, RIGHT OLD DARLING ROAD, DASSENBERG DRIVE, WESTCOAST ROAD LEFT BLAAUWBERG, RIGHT KOEBERG ROAD, LEFT MONTAGUE DRIVE, RIGHT

BOSMANSDAM ROAD, LEFT KOEBERG ROAD, RIGHT VOORTREKKER ROAD, RIGHT ALBERT ROAD, NEW MARKET STREET, STRAND STREET, LEFT BUITENKANT STREET TO GOLDEN ACRE (CAPE TOWN).

DYI7 CAPE TOWN - MAMRE VIA MONTAGUE GDNS/KILLARNEY

REVERSE OF DYI6 DYI8 CAPE TOWN VIA MARINE DR./P.EILAND/KILLARNEY - MAMRE DEPART FROM CAPE TOWN (GOLDEN ACRE TERMINUS), RIGHT PLEIN STREET, RIGHT STRAND STREET EXTENTION, NEW MARKET STREET, LEFT OVER WOODSTOCK BRIDGE, RIGHT TABLE BAY BOULEVARD, LEFT MARINE DRIVE, RIGHT PAARDEN EILAND ROAD, LEFT CARLISLE STREET, RIGHT SECTION, LEFT SECTION, LEFT KOEBERG ROAD, (VIA KILLARNEY), LEFT BLAAUWBERG

ROAD, RIGHT WESTCOAST ROAD, DASSENBERG DRIVE, LEFT OLD MAMRE/DARLING ROAD, LEFT SILVERSTROOM, RIGHT PARADISE ROAD, RIGHT ENON, LEFT MAMRE MAIN ROAD TO MAMRE TERMINUS LEFT MAMRE MAIN ROAD TO MAMRE TERMINUS. DYJ2 MAMRE - MONTAGUE GDNS VIA KILLARNEY

DEPART FROM CNR OLD DARLING VIA SILVERSTROOM ROAD, RIGHT PARADISE ROAD, RIGHT ENON ROAD, LEFT MAMRE MAIN ROAD, RIGHT OLD DARLING ROAD, DASSENBERG DRIVE, WESTCOAST ROAD LEFT BLAAUWBERG, RIGHT KOEBERG ROAD, LEFT VIA MONTAGUE DRIVE TO MONTAGUE GARDENS. DYJ4 MAMRE - ATLANTIS

DEPART FROM CNR OLD DARLING VIA SILVERSTROOM ROAD, RIGHT PARADISE ROAD, RIGHT ENON ROAD, LEFT MAMRE MAIN ROAD, RIGHT OLD DARLING ROAD, RIGHT DASSENBERG DRIVE, LEFT HERMES (ATLANTIS) RIGHT GROSVENOR, LEFT ANNA, LEFT WESFLEUR, RIGHT CHAREL

UYS DRIVE, RIGHT REYGERSDAL, LEFT MEERMIN, RIGHT PALMER, LEFT AROUND GROSVENOR, RIGHT GARDENIA, RIGHT KERRIALAAN, LEFT VIA CHAREL UYS DRIVE TO CNR CHRISTOPHER STARKE.

DYJ6 CAPE TOWN VIA KILLARNEY/ESCOM VILLAGE/ATLANTIS - MAMRE

DEPART GOLDEN ACRE TERMINUS, (CAPE TOWN) RIGHT LOWER PLEIN STREET, RIGHT STRAND STREET EXTENTION, NEW MARKET STREET, ALBERT ROAD, LEFT VOORTREKKER ROAD, LEFT KOEBERG ROAD VIA KILLARNEY, LEFT BLAAUWBERG ROAD, THEN RIGHT BEACH ROAD, OTTO DU PLESSIS (BLOUBERG), (MELKBOS), LEFT OU SKIP PAD, RIGHT ATLANTIS ROAD, RIGHT AROUND NAPOLEON, RIGHT WESCOAST ACCESS, LEFT WESCOAST ROAD, DASSENBERG DRIVE,

RIGHT CHAREL UYS, (ATLANTIS) RIGHT KERRIA, LEFT GARDENIA, THEN OVER CHAREL UYS ONTO GARDENIA, GROSVENOR, RIGHT PALMER, LEFT MEERMIN, RIGHT REYGERSDAL, LEFT CHAREL UYS, LEFT SAMPSON, RIGHT ANNA, RIGHT GROSVENOR, LEFT HERMES, RIGHT DASSENBERG DRIVE, VIA R304, OLD MAMRE DARLING ROAD, LEFT MAMRE MAIN ROAD TO MAMRE TERMINUS.

- MAMRE DYJ8 CAPE TOWN VIA KILLARNEY/ESCOM VILLAGE/ATLANTIS/PELLA

DEPART GOLDEN ACRE TERMINUS, (CAPE TOWN) RIGHT LOWER PLEIN STREET, RIGHT STRAND STREET EXTENTION, NEW MARKET STREET, ALBERT ROAD, LEFT VOORTREKKER ROAD, LEFT KOEBERG ROAD VIA KILLARNEY, LEFT BLAAUWBERG ROAD, THEN RIGHT MARINE DRIVE, (BLOUBERG), (MELKBOS), LEFT OU SKIP PAD, RIGHT ATLANTIS ROAD, RIGHT AROUND NAPOLEON, RIGHT WESCOAST ACCESS, LEFT WESCOAST ROAD, DASSENBERG DRIVE, RIGHT CHAREL UYS, (ATLANTIS) RIGHT KERRIA, LEFT GARDENIA, THEN OVER CHAREL UYS ONTO

GARDENIA, GROSVENOR, RIGHT PALMER, LEFT MEERMIN, RIGHT REYGERSDAL, LEFT CHAREL UYS, LEFT SAMPSON, RIGHT ANNA, RIGHT GROSVENOR, LEFT HERMES, RIGHT DASSENBERG DRIVE, VIA R304, OLD MAMRE DARLING ROAD, THEN RIGHT PELLA MAIN ROAD TO PELLA TERMINUS. RETURN VIA PELLA ROAD, RIGHT INTO OLD MAMRE/DARLING ROAD, LEFT SILVERSTROOM, RIGHT PARADISE ROAD, RIGHT ENON, LEFT MAMRE MAIN ROAD TO MAMRE TERMINUS LEFT MAMRE MAIN ROAD TO MAMRE TERMINUS. DYK0 MONTAGUE GARDENS - MAMRE VIA ATLANTIS

DEPART FROM FROM MONTAGUE GARDENS VIA MONTAGUE DRIVE, RIGHT KOEBERG ROAD, (VIA KILLARNEY) RIGHT BLAAUWBERG ROAD, RIGHT WESCOAST ROAD, (BAYSIDE CENTRE) DASSENBERG DRIVE, RIGHT CHAREL UYS, (ATLANTIS) RIGHT KERRIA, LEFT GARDENIA, THEN OVER CHAREL UYS ONTO GARDENIA, GROSVENOR, RIGHT PALMER, LEFT MEERMIN, RIGHT REYGERSDAL, LEFT CHAREL UYS, LEFT SAMPSON, RIGHT ANNA, RIGHT GROSVENOR, LEFT

HERMES, RIGHT DASSENBERG DRIVE, VIA R304, OLD MAMRE DARLING ROAD, LEFT LEFT SILVERSTROOM, RIGHT PARADISE ROAD, RIGHT ENON, LEFT MAMRE MAIN ROAD TO

MAMRE TERMINUS LEFT MAMRE MAIN ROAD TO MAMRE TERMINUS. DYK2 MONTAGUE GARDENS - MAMRE VIA ATLANTIS

DEPART FROM CAMBRIDGE TERMINUS ON CNR LOXTON AND KOEBERG ROAD, VIA KOEBERG ROAD (VIA KILLARNEY) RIGHT BLAAUWBERG ROAD, RIGHT WESCOAST ROAD, (BAYSIDE CENTRE) DASSENBERG DRIVE, RIGHT CHAREL UYS, (ATLANTIS) RIGHT KERRIA, LEFT GARDENIA, THEN OVER CHAREL UYS ONTO GARDENIA, GROSVENOR, RIGHT PALMER, LEFT MEERMIN, RIGHT

REYGERSDAL, LEFT CHAREL UYS, LEFT SAMPSON, RIGHT ANNA, RIGHT GROSVENOR, LEFT HERMES, RIGHT DASSENBERG DRIVE, VIA R304, OLD MAMRE DARLING ROAD, LEFT SILVERSTROOM, RIGHT PARADISE ROAD, RIGHT ENON, LEFT MAMRE MAIN ROAD TO MAMRE TERMINUS LEFT MAMRE MAIN ROAD TO MAMRE TERMINUS. DYK4 MAMRE - MONTAGUE GARDENS VIA KILLARNEY

DEPART FROM CNR OLD DARLING VIA SILVERSTROOM ROAD, RIGHT PARADISE ROAD, RIGHT ENON ROAD, LEFT MAMRE MAIN ROAD, RIGHT OLD DARLING ROAD, R304, VIA (ATLANTIS) CHAREL UYS DRIVE, LEFT, WESTCOAST ROAD LEFT BLAAUWBERG, RIGHT KOEBERG ROAD, LEFT VIA MONTAGUE DRIVE TO MONTAGUE GARDENS. DYK6 MAMRE - MONTAGUE GARDENS VIA KILLARNEY

DEPART FROM CNR OLD DARLING VIA SILVERSTROOM ROAD, RIGHT PARADISE ROAD, RIGHT ENON ROAD, LEFT MAMRE MAIN ROAD, RIGHT OLD DARLING ROAD, RIGHT DASSENBERG DRIVE, WESTCOAST ROAD, LEFT BLAAUWBERG ROAD, LEFT VIA KOEBERG ROAD TO KILLARNEY.

DYK8 CAPE TOWN VIA KILLARNEY/MELKBOS/ATLANTIS - MAMRE

DEPART GOLDEN ACRE TERMINUS, (CAPE TOWN) RIGHT LOWER PLEIN STREET, RIGHT STRAND STREET EXTENTION, NEW MARKET STREET, ALBERT ROAD, LEFT VOORTREKKER ROAD, LEFT KOEBERG ROAD VIA KILLARNEY, LEFT BLAAUWBERG ROAD, RIGHT WESTCOAST ROAD, LEFT MELKBOSSTRAND RIGHT OTTO DU PLESSIS DRIVE, LEFT OU SKIP PAD, RIGHT ATLANTIS

ROAD, RIGHT AROUND NAPOLEON, RIGHT WESTCOAST ACCESS, LEFT WESCOAST ROAD, DASSENBERG DRIVE, RIGHT CHAREL UYS, (ATLANTIS) VIA R304, OLD DARLING ROAD, LEFT SILVERSTROOM, RIGHT PARADISE ROAD, RIGHT ENON, LEFT MAMRE MAIN ROAD TO MAMRE TERMINUS OLD MAMRE DARLING ROAD, LEFT MAMRE MAIN ROAD TO MAMRE TERMINUS.

DZA0 MALMESBURY VIA ABBOTSDALE/KILLARNEY - CAPE TOWN

DEPART MALMESBURY TERMINUS IN ZAMIA STREET, LEFT JAKARANDA, LEFT UNKNOWN STREET, LEFT IRIS, RIGHT GARDENIA, RIGHT HANEKOM, LEFT LEEUBEKKIE, LEFT HIVICUS, RIGHT GARDENIA, LEFT FRAISIA, LEFT ACRELAAN, RIGHT JAKARANDA, RIGHT ACACIA, LEFT DISIA, RIGHT ABBOTSDALE ROAD, LEFT N7, RIGHT POTSDAM, KOEBERG ROAD, (VIA KILLARNEY) KOEBERG ROAD, RIGHT VOORTREKKER ROAD, RIGHT AROUND SALT RIVER TRAFFIC CIRCLE INTO ALBERT ROAD, NEW MARKET ROAD, STRAND STREET EXT., LEFT BUITENKANT STREET TO CAPE TOWN. DZA1 CAPE TOWN - MALMESBURY VIA KILLARNEY/ABBOTSDALE

REVERSE OF DZA0

DZA3 CAPE TOWN - WESBANK VIA KILLARNEY/ABBOTSDALE/MALMESBURY

DEPART FROM GOLDEN ACRE TERMINUS, CAPE TOWN, RIGHT LOWER PLEIN STREET, RIGHT STRAND STREET EXTENSION, NEW MARKET STREET, ALBERT RD, LEFT VOORTREKKER RD, LEFT KOEBERG RD (VIA KILLARNEY), POTSDAM ROAD, LEFT N7, RIGHT ABBOTSDALE ROAD, LEFT OU KAAPSEWEG, LEFT VOORTREKKER ROAD, LEFT BOKOMO ROAD, RIGHT OLEANDER, LEFT PALMBOOM, LEFT MIMOSA, LEFT PEPERBOOM (MALMESBURY), LEFT DARLINGWEG, RIGHT

DISA, RIGHT AKASIA, LEFT GOUSBLOM, RIGHT EIKELAAN, LEFT JAKARANDA, RIGHT WATSONIA, LEFT VERBENA, LEFT ZIMIA, RIGHT JAKARANDA, LEFT MYRTLE ROAD, RIGHT VIA ALPHA ROAD TO WESBANK TERMINUS. DZA6 WESBANK (MALMESBURY)-CAPE TOWN VIA ABBOTSDALE/KILLARNEY

DEPART FROM WESBANK PARKING AREA, THEN LEFT MYRTLE ROAD, RIGHT ALPHA,

IRIS ROAD VIA MALMESBURY TERMINUS IN ZAMIA STREET, LEFT JAKARANDA, LEFT UNKNOWN STREET, LEFT IRIS, RIGHT GARDENIA, RIGHT HANEKOM, LEFT LEEUBEKKIE, LEFT HIVICUS, RIGHT GARDENIA, LEFT FRAISIA, LEFT ACRELAAN, RIGHT JAKARANDA, RIGHT ACACIA, LEFT DISIA, RIGHT ABBOTSDALE ROAD, LEFT N7, RIGHT POTSDAM, KOEBERG ROAD, (VIA KILLARNEY) KOEBERG ROAD, RIGHT VOORTREKKER ROAD, RIGHT AROUND SALT RIVER TRAFFIC CIRCLE INTO ALBERT ROAD, NEW MARKET ROAD, STRAND STREET EXT., LEFT BUITENKANT STREET TO CAPE TOWN.

DZA3 CAPE TOWN - WESBANK (MALMESBURY) VIA KILLARNEY/ABBOTSDALE

REVERSE OF DZA6

DZB0 MALMESBURY - A.D.E. VIA ABBOTSDALE/KALBASKRAAL/ATLANTIS IND

DEPART MALMESBURY TERMINUS IN ZAMIA STREET, LEFT JAKARANDA, LEFT UNKNOWN STREET, LEFT IRIS, RIGHT GARDENIA, RIGHT HANEKOM, LEFT LEEUBEKKIE, LEFT HIVICUS, RIGHT GARDENIA, LEFT FRAISIA, LEFT ACRELAAN, RIGHT JAKARANDA, RIGHT ACACIA, LEFT

DISIA, RIGHT ABBOTSDALE ROAD, LEFT N7, LEFT INTO KALBASKRAAL ROAD, THEN RETURN VIA KALBASKRAAL ROAD TOWARDS N7, THEN TURN LEFT ONTO N7, RIGHT KLEIN DASSENBERG DRIVE, RIGHT MELKBOS (ATLANTIS IND), LEFT CHRISTOPHER STARKE, THEN ACROSS CHAREL UYS INTO CHRISTOPHER STARKE, LEFT JOHAN VAN NIEKERK, THEN OVER CHAREL UYS INTO CHRISTOPHER STARKE, LEFT JOHAN VAN NIEKERK, THEN OVER CHAREL UYS INTO JOHN VAN NIEKERK, THEN RIGHT NEIL HARE, RIGHT CHARLES PIERS, RIGHT VIA WILLIAM GOURLAY TO A.D.E.

DZB1 A.D.E. - MALMESBURY VIA ATLANTIS IND/KALBASKRAAL/ABBOTSDALE

REVERSE OF DZB0

DZB8 MALMESBURY VIA ABBOTSDALE/KALBASKRAAL/KILLARNEY - CAPE TOWN

DEPART MALMESBURY TERMINUS IN ZAMIA STREET, LEFT JAKARANDA, LEFT UNKNOWN STREET, LEFT IRIS, RIGHT GARDENIA, RIGHT HANEKOM, LEFT LEEUBEKKIE, LEFT HIVICUS, RIGHT GARDENIA, LEFT FRAISIA, LEFT

ACRELAAN, RIGHT JAKARANDA, RIGHT ACACIA, LEFT DISIA, RIGHT ABBOTSDALE ROAD, LEFT N7, RIGHT POTSDAM, KOEBERG ROAD, (VIA KILLARNEY) KOEBERG ROAD, RIGHT VOORTREKKER ROAD, RIGHT AROUND SALT RIVER TRAFFIC CIRCLE INTO ALBERT ROAD, NEW MARKET ROAD, STRAND STREET EXT., LEFT BUITENKANT STREET TO CAPE TOWN.

DZB9 CAPE TOWN - MALMESBURY VIA KILLARNEY/KALBASKRAAL/ABBOTSDALE

REVERSE OF DZB8 DZC1 A.D.E. (ATLANTIS IND) - MALMESBURY VIA DASSENBERG/KALBASKRAAL/ABBOTSDALE

DEPART FROM A.D.E. FACTORY VIA WILLIAM GOURLEY, LEFT NEIL HARE, LEFT JOHN VAN NIEKERK, THEN OVER CHAREL UYS DRIVE INTO JOHN VAN NIEKERK, THEN RIGHT CHRISTOPHER STARKE, LEFT BLOMBOS ROAD, LEFT OLD MAMRE ROAD, RIGHT KLEIN DASSENBERG ROAD, LEFT N7, LEFT VIA DASSENBERG ROAD TO DASSENBERG TERMINUS. RETURN ALONG DASSENBERG ROAD, THEN LEFT VIA CHATSWORTH ROAD TO CHATSWORTH RETURN OVER N7 INTO KALBASKRAAL, RETURN RIGHT INTO N7, THEN RIGHT INTO ABBOTSDALE ROAD, LEFT OU KAAPSEWEG, LEFT VOORTREKKER ROAD, LEFT BOKOMO ROAD, RIGHT OLEANDER, LEFT PALMBOOM, LEFT MIMOSA, LEFT PEPERBOOM (MALMESBURY), LEFT DARLINGWEG, RIGHT DISA RIGHT AKASIA, LEFT GOUSBLOM, RIGHT EIKELAAN, LEFT JAKARANDA, RIGHT WATSONIA, LEFT VERBENA, LEFT ZIMIA, RIGHT JAKARANDA, LEFT MYRTLE ROAD, RIGHT VIA ALPHA ROAD TO WESBANK TERMINUS. ESA0 MAITLAND VIA FACTRETON - METRO

DEPART MAITLAND TERMINUS, VIA 16TH AVENUE, LEFT FACTRETON AVENUE, VLIEGTUIG AVENUE, LEFT SUNDERLAND STREET, LEFT FACTRETON AVENUE, LEFT AVRO AVENUE, LEFT WALRUS STREET (KENSINGTON), RIGHT FACTRETON STREET, LEFT GRUMAN STREET, LEFT 10TH AVENUE, RIGHT BUNNEY STREET, VIA 6TH AVENUE, 12TH STREET, LEFT 5TH AVENUE, RIGHT VOORTREKKER ROAD, RIGHT KOEBERG ROAD, LEFT SECTION STREET (PAARDEN EILAND), LEFT CARLISLE STREET, RIGHT PAARDEN EILAND ROAD, RIGHT SERVICE STREET, RIGHT HEATHERTON STREET, LEFT MILNER ROAD TO METRO TERMINUS. ESA1 METRO VIA FACTRETON - MAITLAND

REVERSE OF ESA0 ESA3 CAPE TOWN - METRO

DEPART FROM GOLDEN ACRE TERMINUS, (CAPE TOWN) RIGHT PLEIN STREET, RIGHT STRAND STREET EXTENTION, NEW MARKET STREET, LEFT OVER WOODSTOCK BRIDGE, RIGHT TABLE BAY BOULEVARD, LEFT MARINE DRIVE, RIGHT PAARDEN EILAND ROAD, LEFT CARLISLE STREET, LEFT SECTION STREET, RIGHT SERVICE STREET, RIGHT HEATHERTON STREET, LEFT MILNER ROAD TO METRO TERMINUS. ESA2 METRO - CAPE TOWN

REVERSE OF ESA3 OAB8 EDGEMEAD - MONTAGUE GARDENS

DEPART EDGEMEAD TERMINUS (BUSSTOP 927), VIA THIBUALT ROAD, LEFT LETCHWORTH, RIGHT THOMAS BOWLER, RIGHT WOODHEAD, RIGHT LOUIS THIBUALT, RIGHT EDGMEAD DRIVE, LEFT BOSMANDAM DRIVE, RIGHT VIA MONTAGUE DRIVE TO MONTAGUE GARDENS. PAA1 TOLLGATE (WOODSTOCK) - ATLANTIS VIA LWR MAIN RD./MARINE DR/P.EILAND

DEPART FROM TOLLGATE DEPOT (WOODSTOCK), SIR LOWRY'S ROAD, LEFT BARRON, RIGHT ALBERT ROAD, LEFT WOODSTOCK BRIDGE, LEFT MARINE DRIVE, RIGHT PAARDEN EILAND ROAD, LEFT CARLISLE, LEFT SECTION ROAD, RIGHT SERVICE ROAD, RIGHT MARINE DRIVE, RIGHT BOUNDARY ROAD, LEFT KOEBERG ROAD, (VIA KILLARNEY TERMINUS), RIGHT BLAAUWBERG ROAD, RIGHT WESTCOAST ROAD, DASSENBERG DRIVE, RIGHT HERMES AVENUE,

RIGHT GROSVENOR AVENUE, LEFT ANNA AVENUE, LEFT VIA WESFLEUR, LEFT SAMPSON ROAD, RIGHT CHAREL UYS DRIVE, RIGHT REYGERSDAL DRIVE, LEFT MEERMIN ROAD, RIGHT PALMER AVENUE, LEFT GROSVENOR AVENUE, ACROSS CHAREL UYS DRIVE INTO GARDENIA STREET, RIGHT KERRIA AVENUE, LEFT VIA CHAREL UYS DRIVE TO CORNER OF C.STARKE.

PAA2 CAPE TOWN - ATLANTIS VIA KILLARNEY/WESCOAST RD/MELKBOS

DEPART GOLDEN ACRE TERMINUS, (CAPE TOWN) RIGHT LOWER PLEIN STREET, RIGHT STRAND STREET EXTENTION, NEW MARKET STREET, ALBERT ROAD, LEFT VOORTREKKER ROAD, LEFT KOEBERG ROAD VIA KILLARNEY, LEFT BLAAUWBERG ROAD, RIGHT WESTCOAST ROAD, LEFT ATLANTIC BEACH ROAD, RIGHT OTTO DU PLESSIS, (MELKBOS CENTRE), LEFT WESTCOAST ROAD, DASSENBERG DRIVE, RIGHT HERMES AVENUE, RIGHT GROSVENOR AVENUE,

LEFT ANNA AVENUE, LEFT VIA WESFLEUR, LEFT SAMPSON ROAD, RIGHT CHAREL UYS DRIVE, RIGHT REYGERSDAL DRIVE, LEFT MEERMIN ROAD, RIGHT PALMER AVENUE, LEFT GROSVENOR AVENUE, ACROSS CHAREL UYS DRIVE INTO GARDENIA STREET, RIGHT KERRIA AVENUE, LEFT VIA CHAREL UYS DRIVE TO CORNER OF C.STARKE. PAA5 KILLARNEY - ATLANTIS

-----

DEPART FROM KILLARNEY, RIGHT BLAAUWBERG ROAD, RIGHT WESTCOAST ROAD, DASSENBERG DRIVE, RIGHT HERMES AVENUE, RIGHT GROSVENOR AVENUE, LEFT ANNA AVENUE, LEFT VIA WESFLEUR, LEFT SAMPSON ROAD, RIGHT CHAREL UYS DRIVE, RIGHT REYGERSDAL DRIVE, LEFT MEERMIN ROAD, RIGHT PALMER AVENUE, LEFT GROSVENOR AVENUE, ACROSS CHAREL UYS DRIVE INTO GARDENIA STREET, RIGHT KERRIA AVENUE, LEFT VIA CHAREL UYS DRIVE TO CORNER OF C.STARKE.

ATLANTIS PAA4- KILLARNEY

REVERSE OF PAA5 PAA9 ATLANTIS - SAXONSEA

DEPART FROM CNR C.STARKE & C.UYS VIA C.UYS, RIGHT KERRIA, LEFT GARDENIA, THEN OVER CHAREL UYS INTO GARDENIA,, GROSVENOR, THEN RIGHT PALMER, LEFT MEERMIN, RIGHT REYGERSDAL, LEFT CHAREL UYS, LEFT SAMPSON, RIGHT AROUND WESFLEUR, RIGHT ANNA, RIGHT VIA GROSVENOR TO SAXON SEA TERMINUS. PAB5 MONTAGUE GARDENS - ATLANTIS

DEPART FROM MONTAGUE GARDENS, VIA MONTAGUE DRIVE, THEN RIGHT KOEBERG ROAD, (VIA KILLARNEY TERMINUS), RIGHT KOEBERG ROAD, RIGHT BLAAUWBERG ROAD, RIGHT WESTCOAST ROAD, DASSENBERG DRIVE, RIGHT HERMES AVENUE, RIGHT GROSVENOR AVENUE, LEFT ANNA AVENUE, LEFT VIA WESFLEUR, LEFT SAMPSON ROAD, RIGHT CHAREL UYS DRIVE, RIGHT REYGERSDAL DRIVE, LEFT MEERMIN ROAD, RIGHT PALMER AVENUE, LEFT GROSVENOR AVENUE, ACROSS CHAREL UYS DRIVE INTO GARDENIA STREET, RIGHT KERRIA AVENUE, LEFT VIA CHAREL UYS DRIVE TO CORNER OF C.STARKE.

PAB4 ATLANTIS - MONTAGUE GARDENS

REVERSE OF PAB5

PAB6 BELLVILLE VIA DURBANVILLE/DU NOON/KILLARNEY - ATLANTIS

DEPART BELLVILLE TERMINUS VIA CHARL MALAN, LEFT VOORTREKKER ROAD, RIGHT DURBAN ROAD, VIA WILLIE VAN SCHOOR ONTO DURBANVILLE ROAD, LEFT CHURCH STREET, LEFT RACECOURSE ROAD, ONTO DURBANVILLE ROAD (M13), RIGHT CONTERMANSKLOOF, LEFT POSMANSDAM ROAD, THEN OVER N7 ONTO POTSDAM ROAD (BYPASSING DU NOON), (VIA KILLARNEY TERMINUS), TURN RIGHT INTO BLAAUWBERG ROAD, RIGHT WESCOAST ROAD,

DASSENBERG DRIVE, RIGHT HERMES, RIGHT GROSVENOR AVENUE, LEFT ANNA ROAD, LEFT WESFLEUR ROAD, LEFT SAMPSON ROAD, RIGHT CHARL MALAN DRIVE, RIGHT REYGERSDAL DRIVE, LEFT MEERMIN ROAD, RIGHT PALMER ROAD, LEFT GROSVENOR AVENUE, ACROSS CHAREL UYS DRIVE, INTO GARDENIA STREET, RIGHT KERRIA AVENUE, LEFT VIA CHAREL UYS DRIVE TO CORNER OF CHRISTOPHER STARKE. PAC4 ATLANTIS - CAPE TOWN VIA MELKBOS/SIR DAVID BAIRD/BLOUBERG/KILLARNEY

DEPART FROM CNR C.STARKE & C.UYS VIA C.UYS, RIGHT KERRIA, LEFT GARDENIA, THEN OVER CHAREL UYS INTO GARDENIA, GROSVENOR, THEN RIGHT PALMER, LEFT MEERMIN, RIGHT REYGERSDAL, LEFT CHAREL UYS, LEFT SAMPSON, RIGHT AROUND WESFLEUR, RIGHT ANNA, RIGHT GROSVENOR, LEFT HERMES, LEFT DASSENBERG DRIVE, WESTCOAST ROAD, RIGHT WESTCOAST ACCESS ROAD, LEFT NAPOLEON ROAD, LEFT ATLANTIC, LEFT OU SKIP ROAD

(ESCOM VILLAGE), OTTO DU PLESSIS (BLOUBERGSTRAND), RIGHT VIA SIR DAVID BAIRD DRIVE, RIGHT BEACH ROAD, LEFT BLAAUWBERG ROAD (VIA TABLE VIEW SHOPPING CENTRE), RIGHT KOEBERG ROAD, RIGHT VOORTREKKER ROAD, RIGHT ALBERT ROAD, NEW MARKET STREET, STRAND STREET, LEFT BUITENKANT STREET TO GOLDEN ACRE (CAPE TOWN).

PAC6 KILLARNEY - ATLANTIS VIA MELKBOS/ESCOM VILLAGE

\_\_\_\_\_

DEPART FROM KILLARNEY TERMINUS, THEN RIGHT KOEBERG ROAD, RIGHT BLAAUWBERG ROAD, RIGHT WESTCOAST ROAD, LEFT LEFT BIRKENHEAD, RIGHT OTTO DU PLESSIS, OU SKIP PAD, RIGHT ATLANTIS ROAD, RIGHT WESTCOAST ACCESS, LEFT WESCOAST ROAD, DASSENBERG DRIVE, RIGHT HERMES AVENUE, RIGHT GROSVENOR AVENUE, LEFT ANNA AVENUE, LEFT VIA WESFLEUR, LEFT

SAMPSON ROAD, RIGHT CHAREL UYS DRIVE, RIGHT REYGERSDAL DRIVE, LEFT MEERMIN ROAD, RIGHT PALMER AVENUE, LEFT GROSVENOR AVENUE, ACROSS CHAREL UYS DRIVE INTO GARDENIA STREET, RIGHT KERRIA AVENUE, LEFT VIA CHAREL UYS DRIVE TO CORNER OF C.STARKE.

PAC7 ATLANTIS - KILLARNEY VIA ESCOM/MELKBOS/BLOUBERG

REVERSE OF PAC6

PAC7 ATLANTIS - KILLARNEY VIA ESCOM/MELKBOS/BLOUBERG

DEPART FROM CNR C.STARKE & C.UYS VIA C.UYS, RIGHT KERRIA, LEFT GARDENIA, THEN OVER CHAREL UYS INTO GARDENIA,, GROSVENOR, THEN RIGHT PALMER, LEFT MEERMIN, RIGHT REYGERSDAL, LEFT CHAREL UYS, LEFT SAMPSON, RIGHT AROUND WESFLEUR, RIGHT ANNA, RIGHT GROSVENOR, LEFT HERMES, LEFT DASSENBERG DRIVE, WESTCOAST ROAD, RIGHT

WESTCOAST ACCESS ROAD, LEFT NAPOLEON ROAD, LEFT ATLANTIC, LEFT OU SKIP ROAD

(ESCOM VILLAGE), VIA OTTO DU PLESSIS, (MELKBOS), BEACH ROAD, LEFT BLAAUWBERG ROAD (VIA TABLE VIEW SHOPPING CENTRE), LEFT VIA KOEBERG ROAD TO KILLARNEY TERMINUS.

PAD0 ATLANTIS - MONTAGUE GARDENS VIA ESCOM VIL./MELKBOS/KILLARNEY

DEPART FROM CNR C.STARKE & C.UYS VIA C.UYS, RIGHT KERRIA, LEFT GARDENIA, THEN OVER CHAREL UYS INTO GARDENIA,, GROSVENOR, THEN RIGHT PALMER, LEFT MEERMIN, RIGHT REYGERSDAL, LEFT CHAREL UYS, LEFT SAMPSON, RIGHT AROUND WESFLEUR, RIGHT ANNA, RIGHT GROSVENOR, LEFT HERMES, LEFT DASSENBERG DRIVE, WESTCOAST ROAD, RIGHT WESTCOAST ACCESS

ROAD, LEFT NAPOLEON ROAD, LEFT ATLANTIC, LEFT OU SKIP ROAD (ESCOM VILLAGE), LEFT MELKBOSSTRAND, RIGHT WESTCOAST ROAD, LEFT BLAAUWBERG ROAD (VIA TABLE VIEW SHOPPING CENTRE), RIGHT KOEBERG ROAD, LEFT MONTAGUE DRIVE TO MONTAGUE GARDENS.

PAD2 ATLANTIS - CAPE TOWN VIA BLOUBERG/MELKBOS/KILLARNEY

DEPART FROM CNR C.STARKE & C.UYS VIA C.UYS, RIGHT KERRIA, LEFT GARDENIA, THEN OVER CHAREL UYS INTO GARDENIA,, GROSVENOR, THEN RIGHT PALMER, LEFT MEERMIN, RIGHT REYGERSDAL, LEFT CHAREL UYS, LEFT SAMPSON, RIGHT AROUND WESFLEUR, RIGHT ANNA, RIGHT GROSVENOR, LEFT HERMES, LEFT DASSENBERG DRIVE, WESTCOAST ROAD, RIGHT WESTCOAST ACCESS ROAD, LEFT

NAPOLEON ROAD, LEFT ATLANTIC, LEFT OU SKIP ROAD (ESCOM VILLAGE), OTTO DU PLESSIS (BLOUBERGSTRAND), BEACH ROAD, LEFT BLAAUWBERG ROAD (VIA TABLE VIEW SHOPPING CENTRE), RIGHT KOEBERG ROAD, RIGHT VOORTREKKER ROAD, RIGHT ALBERT ROAD, NEW MARKET STREET, STRAND STREET, LEFT BUITENKANT STREET TO GOLDEN ACRE (CAPE TOWN).

PAD4 CAMBRIDGE - ATLANTIS VIA MONTAGUE GDNS & KILLARNEY

DEPART FROM CAMBRIDGE TERMINUS VIA KOEBERG ROAD, RIGHT BOSMANDAM ROAD LEFT MONTAGUE DRIVE (VIA MONTAGUE GARDENS), RIGHT KOEBERG ROAD, LEFT BLAAUWBERG ROAD, RIGHT WESTCOAST ROAD, DASSENBERG DRIVE, RIGHT HERMES AVENUE, RIGHT GROSVENOR AVENUE, LEFT ANNA AVENUE, LEFT VIA WESFLEUR, LEFT SAMPSON ROAD, RIGHT CHAREL UYS DRIVE, RIGHT REYGERSDAL DRIVE, LEFT MEERMIN ROAD, RIGHT PALMER AVENUE, LEFT GROSVENOR AVENUE, ACROSS CHAREL UYS DRIVE INTO GARDENIA STREET, RIGHT KERRIA AVENUE, LEFT VIA CHAREL UYS DRIVE TO CORNER OF C.STARKE.

PAD6 CAPE TOWN - ATLANTIS VIA MAIN RD./DURHAM/P.EILAND

\_\_\_\_\_

DEPART GOLDEN ACRE TERMINUS, CAPE TOWN, LEFT LOWER PLEIN STREET, LEFT DARLING, VIA SIR LOWRY'S ROAD, VICTORIA ROAD, VICTORIA ROAD, LEFT DURHAM ROAD, SALT RIVER TRAFFIC CIRCLE, LEFT ALBERT ROAD, RIGHT LOWER CHURCH, RIGHT N1, LEFT MARINE DRIVE, RIGHT PAARDEN EILAND ROAD, LEFT CARLISLE STREET, LEFT SECTION STREET, RIGHT SERVICE STREET, RIGHT HEATHERTON STREET, LEFT MILNER ROAD, RIGHT MILNER ONTO OTTO DU PLESSIS DRIVE, WESTCOAST ROAD, DASSENBERG DRIVE, RIGHT HERMES AVENUE,

RIGHT GROSVENOR AVENUE, LEFT ANNA AVENUE, LEFT BRUTUS, RIGHT CHAREL UYS DRIVE, RIGHT REYGERSDAL DRIVE, LEFT MEERMIN ROAD, RIGHT PALMER AVENUE, LEFT GROSVENOR AVENUE, ACROSS CHAREL UYS DRIVE INTO GARDENIA STREET, RIGHT KERRIA AVENUE, LEFT CHAREL UYS DRIVE TO CNR C.STARKE. PAD8 MALMESBURY - PHILADELHIA

DEPART MALMESBURY TERMINUS VIA MALMESBURY MAIN ROAD, LEFT OLD MAMRE/DARLING ROAD, LEFT PHILAPDELPHIA ROAD TO PHILADELPHIA TERMINUS. PAD9 PHILADELPHIA - MALMESBURY

REVERSE OF PAD8 PAE0 CAPE TOWN VIA KILLARNEY/MELKBOS/ATLANTIS/PELLA - MAMRE

DEPART GOLDEN ACRE TERMINUS, (CAPE TOWN) RIGHT LOWER PLEIN STREET, RIGHT STRAND STREET EXTENTION, NEW MARKET STREET, ALBERT ROAD, LEFT VOORTREKKER ROAD, LEFT KOEBERG ROAD VIA KILLARNEY, LEFT BLAAUWBERG ROAD, OVER OTTO DU PLESSIS ONTO BLAAUWBERG ROAD, THEN RIGHT BEACH ROAD, OTTO DU PLESSIS (BLOUBERG), (MELKBOS), LEFT OU SKIP PAD, RIGHT ATLANTIS ROAD, RIGHT AROUND NAPOLEON, RIGHT WESCOAST ACCESS, LEFT WESTCOAST ROAD, DASSENBERG DRIVE, RIGHT CHAREL UYS, (ATLANTIS)

RIGHT KERRIA, LEFT GARDENIA, THEN OVER CHAREL UYS ONTO GARDENIA, GROSVENOR, RIGHT PALMER, LEFT MEERMIN, RIGHT REYGERSDAL, LEFT CHAREL UYS, LEFT SAMPSON, RIGHT ANNA, RIGHT GROSVENOR, LEFT HERMES, RIGHT DASSENBERG DRIVE, VIA R304, OLD MAMRE DARLING ROAD, THEN RIGHT PELLA MAIN ROAD TO PELLA TERMINUS. RETURN VIA PELLA ROAD, RIGHT INTO OLD MAMRE/DARLING ROAD, VIA R304, OLD DARLING ROAD, LEFT SILVERSTROOM, RIGHT PARADISE ROAD, RIGHT ENON, LEFT MAMRE MAIN ROAD TO MAMRE TERMINUS LEFT MAMRE MAIN ROAD TO MAMRE TERMINUS.

PAE3 ATLANTIS - CAPE TOWN VIA MELKBOS/KILLARNEY

-----

DEPART FROM CNR C.STARKE & C.UYS VIA C.UYS, RIGHT KERRIA, LEFT GARDENIA, THEN OVER CHAREL UYS INTO GARDENIA,, GROSVENOR, THEN RIGHT PALMER, LEFT MEERMIN, RIGHT REYGERSDAL, LEFT CHAREL UYS, LEFT SAMPSON, RIGHT AROUND WESFLEUR, RIGHT ANNA, RIGHT GROSVENOR, LEFT HERMES, LEFT DASSENBERG DRIVE, WESTCOAST ROAD, RIGHT WESTCOAST ACCESS ROAD, LEFT NAPOLEON ROAD, LEFT ATLANTIC, LEFT OU SKIP ROAD

(ESCOM VILLAGE), LEFT MELKBOSSTRAND, RIGHT WESTCOAST ROAD, LEFT BLAAUWBERG ROAD (VIA TABLE VIEW SHOPPING CENTRE), RIGHT KOEBERG ROAD, RIGHT VOORTREKKER ROAD, RIGHT ALBERT ROAD, NEWMARKET STREET, STRAND STREET, LEFT BUITENKANT STREET TO GOLDEN ACRE (CAPE TOWN). PAE2 CAPE TOWN - ATLANTIS VIA KILLARNEY/MELKBOS

REVERSE OF PAE3

PAE4 ATLANTIS - MONTAGUE GARDENS VIA MELKBOS/KILLARNEY

DEPART FROM CNR C.STARKE & C.UYS VIA C.UYS, RIGHT KERRIA, LEFT GARDENIA, THEN OVER CHAREL UYS INTO GARDENIA,, GROSVENOR, THEN RIGHT PALMER, LEFT MEERMIN, RIGHT REYGERSDAL, LEFT CHAREL UYS, LEFT SAMPSON, RIGHT AROUND WESFLEUR, RIGHT ANNA, RIGHT GROSVENOR, LEFT

HERMES, LEFT DASSENBERG DRIVE, WESTCOAST ROAD, RIGHT MELKBOSSTRAND LEFT OTTO DU PLESSIS, (VIA MELKBOS), LEFT BIRKENHEAD, RIGHT LEFT BLAAUWBERG ROAD (VIA TABLE VIEW SHOPPING CENTRE), RIGHT KOEBERG ROAD, LEFT VIA MONTAGUE DRIVE TO MONTAGUE GARDENS. PAE8 ATLANTIS - EPPING

-----

DEPART FROM CNR C.STARKE & CHAREL UYS VIA CHAREL UYS, LEFT GROSVENOR (VIA SAXONSEA) VIA GROSVENOR, LEFT ANNA, LEFT BRUTUS, RIGHT CHAREL UYS, RIGHT REYGERSDAL, LEFT MEERMIN, RIGHT PALMER, LEFT GROSVENOR, OVER CHAREL UYS INTO GARDENIA, LEFT KERRIA, RIGHT OLD MAMRE ROAD, R304, LEFT TOWARDS N7, RIGHT OLD MAMRE ROAD, N7, VANGUARD DRIVE, LEFT CLOCKWISE AROUND BOFORS CIRCLE ACROSS VANGUARD DRIVE, LEFT AROUND GUNNERS CIRCLE, RIGHT BENBOW AVENUE TO EPPING TERMINUS. PAF2 ATLANTIS - MONTAGUE GARDENS VIA N7/KILLARNEY GARDENS

DEPART FROM CNR C.STARKE & CHAREL UYS VIA CHAREL UYS, RIGHT KERRIA, LEFT GARDENIA, OVER CHAREL UYS INTO GARDENIA, GROSVENOR, RIGHT PALMER, LEFT MEERMIN, RIGHT REYGERSDAL, LEFT CHAREL UYS, LEFT SAMPSON, RIGHT AROUND WESFLEUR, RIGHT ANNA, RIGHT GROSVENOR, LEFT HERMES, LEFT DASSENBERG DRIVE, LEFT REYGERSDAL, R304, OLD MAMRE ROAD TO N7, THEN RIGHT N7, RIGHT POTTSDAM, LEFT AROUND KILLARNEY ROAD (KILLARNEY GARDENS), LEFT POTSDAM, (VIA KILLARNEY) KOEBERG ROAD, LEFT VIA MONTAGUE DRIVE TO MONTAGUE GARDENS. PAG0 ATLANTIS - CAPE TOWN VIA KILLARNEY GDNS & MONTAGUE GARDENS

DEPART FROM CNR C.STARKE & CHAREL UYS VIA CHAREL UYS, RIGHT KERRIA, LEFT GARDENIA, OVER CHAREL UYS INTO GROSVENOR, RIGHT PALMER, LEFT MEERMIN, RIGHT REYGERSDAL, LEFT CHAREL UYS, LEFT SAMPSON, RIGHT AROUND WESFLEUR, RIGHT ANNA, RIGHT GROSVENOR, LEFT HERMES, LEFT DASSENBERG DRIVE, LEFT REYGERSDAL, R304 VIA OLD MAMRE ROAD, RIGHT N7, RIGHT POTSDAM, LEFT AROUND KILLARNEY ROAD (KILLARNEY GARDENS), LEFT POTSDAM, (VIA KILLARNEY) KOEBERG ROAD, LEFT MONTAGUE DRIVE, RIGHT BOSMANSDAM ROAD, LEFT KOEBERG ROAD, RIGHT VOORTREKKER ROAD, RIGHT AROUND SALT RIVER CIRCLE INTO ALBERT ROAD, NEW MARKET, STRAND STREET EXTENTION, LEFT BUITENKANT TO GOLDEN ACRE TERMINUS (CAPE TOWN). PAG2 MALMESBURY VIA PHILAPDELPHIA - ATLANTIS

DEPART MALMESBURY TERMINUS VIA MALMESBURY MAIN ROAD, LEFT OLD MAMRE/DARLING ROAD, LEFT PHILAPDELPHIA ROAD TO PHILADELPHIA TERMINUS, RETURNING RIGHT INTO OLD MAMRE/DARLING ROAD, LEFT BLOMBOS ROAD, RIGHT VIA CHRISHOPER STARKE DRIVE TO ATLANTIS.

PAG6 ATLANTIS - CAPE TOWN VIA MELKBOS/KILLARNEY/M.GARDENS

DEPART FROM CNR C.STARKE & C.UYS VIA C.UYS, RIGHT KERRIA, LEFT GARDENIA, THEN OVER CHAREL UYS INTO GARDENIA, GROSVENOR, THEN RIGHT PALMER, LEFT MEERMIN, RIGHT REYGERSDAL, LEFT CHAREL UYS, LEFT SAMPSON, RIGHT AROUND WESFLEUR, RIGHT ANNA, RIGHT GROSVENOR, LEFT HERMES, LEFT DASSENBERG DRIVE, WESTCOAST ROAD, RIGHT WESTCOAST ACCESS ROAD, LEFT NAPOLEON ROAD, LEFT ATLANTIC, LEFT OU SKIP ROAD (ESCOM VILLAGE), LEFT MELKBOSSTRAND, RIGHT WESTCOAST ROAD, LEFT BLAAUWBERG

ROAD (VIA TABLE VIEW SHOPPING CENTRE), RIGHT KOEBERG ROAD, LEFT MONTAGUE DRIVE, RIGHT BOSMANDAM ROAD, LEFT KOEBERG ROAD, RIGHT VOORTREKKER ROAD, RIGHT ALBERT ROAD, NEW MARKET STREET, STRAND STREET, LEFT BUITENKANT STREET TO GOLDEN ACRE (CAPE TOWN).

PAG9 BELLVILLE VIA DURBANVILLE/KILLARNEY - ATLANTIS

DEPART BELLVILLE TERMINUS VIA CHARL MALAN, LEFT VOORTREKKER ROAD, RIGHT DURBAN ROAD, VIA WILLIE VAN SCHOOR ONTO DURBANVILLE ROAD, LEFT CHURCH STREET, LEFT RACECOURSE ROAD, LEFT TYGER VALLEY ROAD, RIGHT PLATTEKLOOF ROAD, RIGHT KOEBERG ROAD TO KILLARNEY TERMINUS. FROM KILLARNEY VIA KOEBERG ROAD, LEFT BLAAUWBERG ROAD, RIGHT WESCOAST ROAD, DASSENBERG DRIVE, RIGHT HERMES, RIGHT GROSVENOR AVENUE, LEFT ANNA ROAD, LEFT WESFLEUR ROAD, LEFT SAMPSON ROAD, RIGHT CHARL MALAN DRIVE, RIGHT REYGERSDAL DRIVE, LEFT MEERMIN ROAD, RIGHT PALMER ROAD, LEFT GROSVENOR AVENUE, ACROSS CHAREL UYS DRIVE, INTO GARDENIA STREET, RIGHT KERRIA AVENUE, LEFT VIA CHAREL UYS DRIVE TO CORNER OF CHRISTOPHER STARKE.

PAG8 ATLANTIS - BELLVILLE VIA KILLARNEY/DURBANVILLE

REVERSE OF PAG9

PAH0 SAXONSEA - HANOVER PARK VIA KILLARNEY/MONTAGUE GARDENS

DEPART SAXONSEA, LEFT GROSVENOR, LEFT ANNALAAN, LEFT BRUTUS, RIGHT CHAREL UYS, RIGHT RYGERSDAL, LEFT MEERMIN, RIGHT PALMER AVE., LEFT GROSVENOR INTO GARDENIA, THEN RIGHT KERRIA, LEFT CHAREL UYS (TOWARD ATLANTIS INDUSTRIA), LEFT DASSENBERG

DRIVE, WESTCOAST ROAD, LEFT BLAAUWBERG (VIA TABLE VIEW SHOPPING CENTRE), LEFT KOEBERG ROAD (VIA KILLARNEY TERMINUS), RIGHT KOEBERG ROAD, LEFT MONTAGUE DRIVE, LEFT BOSMANDAM ROAD, RIGHT N7, VANGUARD DRIVE, LEFT ONTO LANSDOWNE ROAD, RIGHT OTTERY ROAD, RIGHT LONEDOWNE ROAD, RIGHT STONELANDS ROAD, LEFT VIA SURRAN ROAD TO HANOVER PARK TERMINUS. PAH4 ATLANTIS - CAPE TOWN VIA MELKBOS/BLOUBERG/KILLARNEY

DEPART FROM CNR C.STARKE & C.UYS VIA C.UYS, RIGHT KERRIA, LEFT GARDENIA, THEN OVER CHAREL UYS INTO GARDENIA,, GROSVENOR, THEN RIGHT PALMER, LEFT MEERMIN, RIGHT REYGERSDAL, LEFT CHAREL UYS, LEFT SAMPSON, RIGHT AROUND WESFLEUR, RIGHT ANNA, RIGHT GROSVENOR, LEFT HERMES, LEFT DASSENBERG DRIVE, WESTCOAST ROAD, RIGHT WESTCOAST ACCESS ROAD, LEFT NAPOLEON ROAD, LEFT ATLANTIC, LEFT OU SKIP ROAD (ESCOM VILLAGE), OTTO DU PLESSIS (BLOUBERGSTRAND), BEACH ROAD, LEFT BLAAUWBERG ROAD (VIA TABLE VIEW SHOPPING CENTRE), RIGHT KOEBERG ROAD, RIGHT VOORTREKKER ROAD, RIGHT ALBERT ROAD, NEWMARKET STREET, STRAND STREET, LEFT BUITENKANT STREET TO GOLDEN ACRE (CAPE TOWN).

PAH5 CAPE TOWN - ATLANTIS VIA KILLARNEY/BLOUBERG/MELKBOS

REVERSE OF PAH4 PAH7 DARLING - ATLANTIS (VIA ATLANTIS IND.)

DEPART DARLING TERMINUS IN 17TH AVENUE, LEFT DURBAN ROAD, LEFT CALEDON, RIGHT CHURCH STREET LEFT INTO OLD MAMRE/DARLING STREET, DASSENBERG DRIVE, LEFT HERMES (ATLANTIS) RIGHT GROSVENOR, LEFT ANNA, LEFT WESFLEUR, RIGHT CHAREL UYS DRIVE, RIGHT REYGERSDAL, LEFT MEERMIN, RIGHT PALMER, LEFT AROUND GROSVENOR, RIGHT GARDENIA, RIGHT KERRIALAAN, LEFT VIA CHAREL UYS RIGHT CHRISTOPER STARKE (ATLANTIS INDUSTRIA), LEFT TOM HENSILWOOD, RIGHT AROUND NEIL HARE, LEFT JOHN VAN NIEKERK, RIGHT AROUND NEIL HARE, RIGHT CHARLES PIERS, RIGHT VIA WILLIAM GOURLEY TO A.D.E. PAH6 ATLANTIS - DARLING (VIA ATLANTIS IND.)

\_\_\_\_\_

REVERSE OF PAH7 PAH8 DARLING - ATLANTIS

-----

DEPART DARLING TERMINUS IN 17TH AVENUE, LEFT DURBAN ROAD, LEFT CALEDON, RIGHT CHURCH STREET LEFT INTO OLD MAMRE/DARLING STREET, DASSENBERG DRIVE, LEFT HERMES (ATLANTIS) RIGHT GROSVENOR, LEFT ANNA, LEFT WESFLEUR, RIGHT CHAREL UYS DRIVE, RIGHT REYGERSDAL, LEFT MEERMIN, RIGHT PALMER, LEFT AROUND GROSVENOR, RIGHT GARDENIA, RIGHT KERRIALAAN, LEFT VIA CHAREL UYS TO CORNER OF CHRISTOPER STARKE.

PAH9 ATLANTIS - DARLING

REVERSE OF PAH8 PAI0 CAPE TOWN VIA KILLARNEY/S.DAVID BAIRD/MELKBOS/ESCOM - ATLANTIS

DEPART GOLDEN ACRE TERMINUS, (CAPE TOWN) RIGHT LOWER PLEIN STREET, RIGHT STRAND STREET EXTENTION, NEWMARKET STREET, ALBERT ROAD, LEFT VOORTREKKER ROAD, LEFT KOEBERG ROAD VIA KILLARNEY, LEFT BLAAUWBERG ROAD, RIGHT MARINE DRIVE, LEFT AROUND SIR DAVID BAIRD, LEFT MARINE DRIVE, VIA BLOUBERG, MELKBOS, LEFT OU SKIP

PAD, RIGHT ATLANTIS ROAD, RIGHT AROUND NAPOLEON, RIGHT WESCOAST ACCESS, LEFT WESTCOAST ROAD, DASSENBERG DRIVE, RIGHT HERMES AVENUE, RIGHT GROSVENOR AVENUE, LEFT ANNA AVENUE, LEFT VIA WESFLEUR, LEFT SAMPSON ROAD, RIGHT CHAREL UYS DRIVE, RIGHT REYGERSDAL DRIVE, LEFT MEERMIN ROAD, RIGHT PALMER AVENUE, LEFT GROSVENOR AVENUE, ACROSS CHAREL UYS DRIVE INTO GARDENIA STREET, RIGHT KERRIA AVENUE, LEFT VIA CHAREL UYS DRIVE TO CORNER OF C.STARKE.

PAI3 CAPE TOWN VIA MARINE DRIVE - ATLANTIS

DEPART CAPE TOWN (GOLDEN ACRE TERMINUS), LEFT LOWER PLEIN, RIGHT DARLING STREET, RIGHT ADDERLEY STREET, HEERENGRACHT, RIGHT HERZOG BLVD, LEFT OSWALD PIROW, RIGHT N1, LEFT MARINE DRIVE, WESCOAST ROAD, DASSENBERG DRIVE, RIGHT HERMES AVENUE, RIGHT GROSVENOR AVENUE, LEFT ANNA AVENUE, LEFT WESFLEUR ROAD, LEFT SAMPSON.

RIGHT CHAREL UYS DRIVE, RIGHT REYGERSDAL DRIVE, LEFT MEERMIN ROAD, RIGHT PALMER AVENUE, LEFT GROSVENOR AVENUE, ACROSS CHAREL UYS DRIVE INTO GARDENIA STREET, RIGHT KERRIA AVENUE, LEFT CHAREL UYS DRIVE TO CORNER OF C.STARKE. PAI2 ATLANTIS VIA MARINE DRIVE - CAPE TOWN

#### REVERSE OF PAI3

PAI6 TOLLGATE (WOODSTOCK) - ATLANTIS VIA MAIN RD./DURHAM/MARINE DR

DEPART FROM TOLLGATE DEPOT (WOODSTOCK) VIA SIR LOWRY'S ROAD, VICTORIA ROAD, LEFT DURHAM ROAD, SALT RIVER TRAFFIC CIRCLE, LEFT ALBERT ROAD, RIGHT LOWER CHURCH, RIGHT N1, LEFT MARINE DRIVE, WESCOAST ROAD, DASSENBERG DRIVE, RIGHT HERMES AVENUE, RIGHT GROSVENOR AVENUE, LEFT ANNA AVENUE, LEFT BRUTUS, RIGHT CHAREL UYS DRIVE, RIGHT REYGERSDAL DRIVE, LEFT MEERMIN ROAD, RIGHT PALMER AVENUE, LEFT GROSVENOR AVENUE, ACROSS CHAREL UYS DRIVE INTO GARDENIA STREET, RIGHT KERRIA AVENUE, LEFT CHAREL UYS DRIVE TO CNR C.STARKE.

# PAJ0 DU NOON - ATLANTIS VIA N7

DEPART FROM DU NOON ON POTSDAM ROAD, VIA POTSDAM, LEFT N7, LEFT R304, OLD MAMRE/DARLING ROAD, REYGERSDAL ROAD, LEFT KERRIA, (ATLANTIS), RIGHT GARDENIA, OVER CHAREL UYS INTO GARDENIA, THEN AROUND GARDENIA, RIGHT PALMER, LEFT MEERMIN, RIGHT REYGERDAL, LEFT CHAREL UYS, LEFT SAMPSON, RIGHT WESFLEUR, RIGHT ANNA, RIGHT GROSVENOR, LEFT HERMES TO SAXONSEA TERMINUS. PAJ2 CAMBRIDGE - DASSENBERG VIA CHATSWORTH

DEPART FROM CAMBRIDGE TERMINUS VIA KOEBERG ROAD, RIGHT BOSMANSDAM ROAD, LEFT MONTAGUE DRIVE, RIGHT KOEBERG ROAD, (VIA KILLARNEY), POTSDAM ROAD, LEFT N7, LEFT VIA DASSENBERG ROAD, CHATSWORTH ROAD TO CHATSWORTH TERMINUS. RETURN VIA CHATSWORTH ROAD AND DASSENBERG ROAD TO DASSENBERG TERMINUS. PAJ6 CAMBRIDGE - ATLANTIS VIA KILLARNEY

DEPART FROM CAMBRIDGE TERMINUS VIA KOEBERG ROAD, LEFT BLAAUWBERG ROAD, RIGHT WESTCOAST ROAD, DASSENBERG DRIVE, RIGHT HERMES AVENUE, RIGHT GROSVENOR AVENUE, LEFT ANNA AVENUE, LEFT VIA WESFLEUR, LEFT SAMPSON ROAD, RIGHT CHAREL UYS DRIVE, RIGHT REYGERSDAL DRIVE, LEFT MEERMIN ROAD, RIGHT PALMER AVENUE, LEFT GROSVENOR AVENUE, ACROSS CHAREL UYS DRIVE INTO GARDENIA STREET, RIGHT KERRIA AVENUE, LEFT VIA CHAREL UYS DRIVE TO CORNER OF C.STARKE.

PAJ7 ATLANTIS - CAMBRIDGE VIA KILLARNEY

REVERSE OF PAJ6 PAJ8 ATLANTIS - CAPE TOWN VIA KILLARNEY/M.GARDENS

DEPART FROM CNR C.STARKE & C.UYS VIA C.UYS, RIGHT KERRIA, LEFT GARDENIA, THEN OVER CHAREL UYS INTO GARDENIA,, GROSVENOR, THEN RIGHT PALMER, LEFT MEERMIN, RIGHT REYGERSDAL, LEFT CHAREL UYS, LEFT SAMPSON, RIGHT AROUND WESFLEUR, RIGHT ANNA, RIGHT GROSVENOR, LEFT HERMES, LEFT DASSENBERG DRIVE, WESTCOAST ROAD, LEFT BLAAUWBERG (VIA TABLE VIEW SHOPPING CENTRE), RIGHT KOEBERG ROAD, LEFT MONTAGUE DRIVE, RIGHT BOSMANDAM ROAD, LEFT KOEBERG ROAD, RIGHT VOORTREKKER ROAD, RIGHT ALBERT ROAD, NEW MARKET STREET, STRAND STREET, LEFT BUITENKANT STREET TO GOLDEN ACRE (CAPE TOWN).

PAK0 CAPE TOWN - ATLANTIS VÍA KILLARNEY/BLOUBERG/MELKBOS/SHERWOOD PARK

DEPART GOLDEN ACRE TERMINUS, (CAPE TOWN) RIGHT LOWER PLEIN STREET, RIGHT STRAND STREET EXTENTION, NEW MARKET STREET, ALBERT ROAD, LEFT VOORTREKKER ROAD, LEFT KOEBERG ROAD VIA KILLARNEY, LEFT BLAAUWBERG ROAD, RIGHT MARINE DRIVE, VIA BLOUBERG, MELKBOS, LEFT OU SKIP PAD, RIGHT ATLANTIS ROAD, RIGHT AROUND NAPOLEON.

RIGHT WESCOAST ACCESS, LEFT WESTCOAST ROAD, DASSENBERG DRIVE, RIGHT HERMES AVENUE, RIGHT GROSVENOR AVENUE, LEFT ANNA AVENUE, LEFT BRUTUS, THEN OVER CHAREL UYS INTO SHERWOOD, THEN RIGHT MONTREAL, RIGHT SAMPSON, LEFT CURLEW, RIGHT KERRIA, LEFT VIA CHAREL UYS DRIVE TO CORNER OF C.STARKE. PAK2 ATLANTIS - CAPE TOWN VIA MARINE DR/DURHAM RD/MAIN RD

DEPART FROM CNR C.STARKE & C.UYS VIA C.UYS, RIGHT KERRIA, LEFT GARDENIA, THEN OVER CHAREL UYS INTO GARDENIA, GROSVENOR, THEN RIGHT PALMER, LEFT MEERMIN, RIGHT REYGERSDAL, LEFT CHAREL UYS, LEFT SAMPSON, RIGHT AROUND WESFLEUR, RIGHT ANNA, RIGHT GROSVENOR, LEFT HERMES, LEFT DASSENBERG DRIVE, WESTCOAST ROAD, MARINE

DRIVE, LEFT LOWER CHURCH, LEFT ALBERT ROAD, RIGHT DURHAM ROAD (SALT RIVER), RIGHT VICTORIA ROAD, SIR LOWRY ROAD, RIGHT BUITENKANT ROAD TO GOLDEN ACRE TERMINUS.

PAK5 CAPE TOWN VIA MARINE DRIVE - ATLANTIS

DEPART CAPE TOWN (GOLDEN ACRE TERMINUS), LEFT LOWER PLEIN, RIGHT DARLING STREET, RIGHT ADDERLEY STREET, HEERENGRACHT, RIGHT HERTZOG BOULEVARD, LEFT OSWALD PIROW, RIGHT N1, LEFT MARINE DRIVE, WESCOAST ROAD, DASSENBERG DRIVE, RIGHT HERMES AVENUE, RIGHT GROSVENOR AVENUE, LEFT ANNA AVENUE, LEFT WESFLEUR ROAD, LEFT SAMPSON, RIGHT CHAREL UYS DRIVE, RIGHT REYGERSDAL DRIVE, LEFT MEERMIN ROAD, RIGHT PALMER AVENUE, LEFT GROSVENOR AVENUE, ACROSS CHAREL UYS DRIVE INTO GARDENIA STREET, RIGHT KERRIA AVENUE, LEFT CHAREL UYS DRIVE TO CORNER OF C.STARKE. PAL0 MONTAGUE GARDENS - ATLANTIS VIA KILLARNEY/BLOUBERG/MELKBOS

DEPART FROM MONTAGUE GARDENS VIA MONTAGUE DRIVE, THEN RIGHT KOEBERG ROAD, (VIA KILLARNEY), RETURN RIGHT ONTO KOEBERG ROAD, THEN RIGHT BLAAUWBERG ROAD, RIGHT MARINE DRIVE, BEACH ROAD, OTTO DU PLESSIS DRIVE, OU SKIP PAD, RIGHT ATLANTIS ROAD, RIGHT AROUND NAPOLEON, RIGHT WESCOAST ACCESS, LEFT WESTCOAST ROAD, DASSENBERG DRIVE, RIGHT HERMES AVENUE, RIGHT GROSVENOR AVENUE, LEFT ANNA AVENUE,

LEFT VIA WESFLEUR, LEFT SAMPSON ROAD, RIGHT CHAREL UYS DRIVE, RIGHT REYGERSDAL DRIVE, LEFT MEERMIN ROAD, RIGHT PALMER AVENUE, LEFT GROSVENOR AVENUE, ACROSS CHAREL UYS DRIVE INTO GARDENIA STREET, RIGHT KERRIA AVENUE, LEFT VIA CHAREL UYS DRIVE TO CORNER OF C.STARKE. PAL2 SALT RIVER - ATLANTIS VIA KILLARNEY/WESTCOAST RD

DEPART FROM SALT RIVER MARKET VIA VOORTREKKER ROAD, LEFT KOEBERG ROAD, (VIA KILLARNEY TERMINUS), RETURN RIGHT ONTO KOEBERG ROAD, THEN RIGHT BLAAUWBERG RIGHT WESTCOAST ROAD, DASSENBERG DRIVE, RIGHT HERMES AVENUE, RIGHT GROSVENOR AVENUE, LEFT ANNA AVENUE, LEFT VIA WESFLEUR, LEFT SAMPSON ROAD, RIGHT CHAREL UYS

DRIVE, RIGHT REYGERSDAL DRIVE, LEFT MEERMIN ROAD, RIGHT PALMER AVENUE, LEFT GROSVENOR AVENUE, ACROSS CHAREL UYS DRIVE INTO GARDENIA STREET, RIGHT KERRIA AVENUE, LEFT VIA CHAREL UYS DRIVE TO CORNER OF C.STARKE. PAL4 ATLANTIS - MELKBOS VIA KOEBERG POWER STN/ESCOM VILLAGE

DEPART FROM CNR C.STARKE & C.UYS VIA C.UYS, RIGHT KERRIA, LEFT GARDENIA, THEN OVER CHAREL UYS INTO GARDENIA, GROSVENOR, THEN RIGHT PALMER, LEFT MEERMIN, RIGHT REYGERSDAL, LEFT CHAREL UYS, LEFT SAMPSON, RIGHT AROUND WESFLEUR, RIGHT ANNA, RIGHT GROSVENOR, LEFT HERMES, LEFT DASSENBERG DRIVE, WESTCOAST ROAD, RIGHT

KOEBERG POWER STN ACCESS ROAD, THEN RETURN RIGHT INTO WESTCOAST ROAD, THEN RIGHT DYNEFONTEIN ACCESS ROAD, LEFT NAPOLEON ROAD, LEFT ATLANTIC, LEFT OU SKIP ROAD (ESCOM VILLAGE), OTTO DU PLESSIS (BLOUBERGSTRAND), (MELKBOS), LEFT VIA ATLANTIC BEACH ROAD TO CORNER OF WESTCOAST ROAD PAO1 KILLARNEY - ATLANTIS VIA SAXONSEA/SHERWOOD PARK

DEPART FROM KILLARNEY, THEN RIGHT KOEBERG ROAD, RIGHT BLAAUWBERG ROAD, RIGHT WESTCOAST ROAD, DASSENBERG DRIVE, RIGHT HERMES AVENUE, RIGHT GROSVENOR AVENUE, LEFT ANNA AVENUE, LEFT BRUTUS, THEN OVER CHAREL UYS INTO SHERWOOD PARK, THEN RIGHT MONTREAL, RIGHT SAMPSON, LEFT CURLEW, RIGHT KERRIA, LEFT VIA CHAREL UYS DRIVE TO CORNER OF C.STARKE

PAO5 ATLANTIS - CAPE TOWN VIA KILLARNEY/M.GARDENS DEPART FROM CNR C.STARKE & C.UYS VIA C.UYS, RIGHT KERRIA, LEFT

GARDENIA, THEN OVER CHAREL UYS INTO GARDENIA,, GROSVENOR, THEN RIGHT PALMER, LEFT MEERMIN, RIGHT REYGERSDAL, LEFT CHAREL UYS, LEFT SAMPSON, RIGHT AROUND WESFLEUR, RIGHT ANNA, RIGHT GROSVENOR, LEFT HERMES, LEFT DASSENBERG DRIVE, WESTCOAST ROAD, LEFT BLAAUWBERG (VIA TABLE VIEW SHOPPING CENTRE), RIGHT KOEBERG ROAD, LEFT MONTAGUE DRIVE, RIGHT BOSMANDAM ROAD, LEFT KOEBERG ROAD, RIGHT VOORTREKKER ROAD, RIGHT ALBERT ROAD, NEW MARKET STREET, STRAND STREET, LEFT BUITENKANT STREET TO GOLDEN ACRE (CAPE TOWN).

PAO4 CAPE TOWN - ATLANTIS VIA M.GARDENS/KILLARNEY

**REVERSE OF PAO5** 

PAQ6 ATLANTIS - CAPE TOWN VIA SHERWOOD PARK/KILLARNEY

DEPART FROM CNR C.STARKE & C.UYS VIA C.UYS, RIGHT KERRIA, LEFT CURLEW

RIGHT SAMPSON (VIA BEACON HILL), LEFT MONTREAL, LEFT SHERWOOD, THEN OVER CHAREL UYS INTO BRUTUS, THEN RIGHT ANNA, RIGHT GROSVENOR, LEFT HERMES, LEFT DASSENBERG DRIVE, WESTCOAST ROAD, LEFT BLAAUWBERG ROAD (VIA TABLE VIEW SHOPPING CENTRE), RIGHT KOEBERG ROAD, RIGHT VOORTREKKER ROAD, RIGHT ALBERT ROAD, NEW MARKET STREET, STRAND STREET, LEFT BUITENKANT STREET TO GOLDEN ACRE (CAPE TOWN) PAQ8 DARLING VIA MAMRE/KILLARNEY/M.GARDENS - CAPE TOWN

DEPART FROM 17TH AVENUE, LEFT DURBAN ROAD, LEFT CALEDON, RIGHT CHURCH, LEFT DARLING MAIN ROAD, OLD MAMRE/DARLING ROAD, RIGHT DASSENBERG DRIVE, LEFT WESTCOAST ROAD, LEFT BLAAUWBERG ROAD, RIGHT KOEBERG ROAD, KILLARNEY, LEFT MONTAGUE DRIVE, RIGHT BOSMANDAM ROAD, LEFT KOEBERG ROAD, RIGHT VOORTREKKER ROAD, AROUND SALT RIVER TRAFFIC CIRCLE INTO ALBERT ROAD, NEW MARKET STREET, LEFT BUITENKANT STREET TO CAPE TOWN.

PAQ9 CAPE TOWN - DARLING VIA M.GARDENS/KILLARNEY/MAMRE

REVERSE OF PAQ8 PAS5 CAPE TOWN VIA KILLARNEY - ATLANTIS

DEPART GOLDEN ACRE TERMINUS, (CAPE TOWN) RIGHT LOWER PLEIN STREET, RIGHT STRAND STREET EXTENTION, NEW MARKET STREET, ALBERT ROAD, LEFT VOORTREKKER ROAD, LEFT KOEBERG ROAD VIA KILLARNEY, LEFT BLAAUWBERG ROAD, RIGHT WESTCOAST ROAD, DASSENBERG DRIVE, RIGHT HERMES AVENUE, RIGHT GROSVENOR AVENUE, LEFT ANNA AVENUE, LEFT VIA WESFLEUR, LEFT SAMPSON ROAD, RIGHT CHAREL UYS DRIVE, RIGHT REYGERSDAL DRIVE, LEFT MEERMIN ROAD, RIGHT PALMER AVENUE, LEFT GROSVENOR AVENUE, ACROSS CHAREL UYS DRIVE INTO GARDENIA STREET, RIGHT KERRIA AVENUE, LEFT VIA CHAREL UYS DRIVE TO CORNER OF C.STARKE. PAS4 ATLANTIS - CAPE TOWN VIA KILLARNEY

FA34 ATLANTIS - CAFE TOWN VIA KILLAKINE

REVERSE OF PAS5 PAT3 CAPE TOWN VIA KILLARNEY - ATLANTIS

DEPART GOLDEN ACRE TERMINUS, (CAPE TOWN) RIGHT LOWER PLEIN STREET, RIGHT STRAND STREET EXTENTION, NEW MARKET STREET, ALBERT ROAD, LEFT VOORTREKKER ROAD, LEFT KOEBERG ROAD VIA KILLARNEY, LEFT BLAAUWBERG ROAD, RIGHT WESTCOAST ROAD, DASSENBERG DRIVE, RIGHT HERMES AVENUE, RIGHT GROSVENOR AVENUE, LEFT ANNA AVENUE, LEFT VIA WESFLEUR, LEFT SAMPSON ROAD, RIGHT CHAREL UYS DRIVE, RIGHT REYGERSDAL DRIVE, LEFT MEERMIN ROAD, RIGHT PALMER AVENUE, LEFT GROSVENOR AVENUE, ACROSS CHAREL UYS DRIVE INTO GARDENIA STREET, RIGHT KERRIA AVENUE, LEFT VIA CHAREL UYS DRIVE TO CORNER OF C.STARKE

PAT2 ATLANTIS - CAPE TOWN VIA KILLARNEY

REVERSE OF PAT3

PAT7 CAPE TOWN VIA WOODSTOCK, MARINE DR./P.EILAND - ATLANTIS

DEPART FROM CAPE TOWN (GOLDEN ACRE TERMINUS), RIGHT PLEIN STREET, RIGHT STRAND STREET EXTENTION, NEW MARKET STREET, LEFT OVER WOODSTOCK BRIDGE, RIGHT TABLE BAY BOULEVARD, LEFT MARINE DRIVE, RIGHT PAARDEN EILAND ROAD, LEFT CARLISLE STREET, LEFT SECTION STREET, RIGHT SERVICE STREET, RIGHT HEATHERTON STREET, LEFT MILNER ROAD, RIGHT MILNER ONTO OTTO DU PLESSIS DRIVE, WEST COAST ROAD, DASSENBERG DRIVE, RIGHT HERMES AVENUE, RIGHT GROSVENOR AVENUE, LEFT ANNA AVENUE, LEFT BRUTUS, RIGHT CHAREL UYS DRIVE, RIGHT REYGERSDAL DRIVE, LEFT MEERMIN ROAD, RIGHT PALMER AVENUE, LEFT GROSVENOR AVENUE, ACROSS CHAREL UYS DRIVE INTO GARDENIA STREET, RIGHT KERRIA AVENUE, LEFT CHAREL UYS DRIVE TO C/O CHRISTOPHER STARKE.

PAT6 ATLANTIS - CAPE TOWN VIA P.EILAND/MARINE DR./WOODSTOCK

REVERSE OF PAT7 PAT9 CAPE TOWN - ATLANTIS VIA KILLARNEY/MELKBOS DEPART GOLDEN ACRE TERMINUS, (CAPE TOWN) RIGHT LOWER PLEIN STREET, RIGHT STRAND STREET EXTENTION, NEW MARKET STREET, ALBERT ROAD, LEFT VOORTREKKER ROAD, LEFT KOEBERG ROAD VIA KILLARNEY, LEFT BLAAUWBERG ROAD, RIGHT WESTCOAST ROAD, LEFT LEFT BIRKENHEAD, RIGHT OTTO DU PLESSIS, OU SKIP PAD, RIGHT ATLANTIS ROAD, RIGHT WESTCOAST ACCESS, LEFT WEST COAST ROAD, DASSENBERG DRIVE, RIGHT HERMES AVENUE, RIGHT GROSVENOR AVENUE, LEFT ANNA AVENUE, LEFT VIA WESFLEUR, LEFT SAMPSON ROAD, RIGHT CHAREL UYS DRIVE, RIGHT REYGERSDAL DRIVE, LEFT MEERMIN ROAD, RIGHT PALMER AVENUE, LEFT GROSVENOR AVENUE, ACROSS CHAREL UYS DRIVE INTO GARDENIA STREET, RIGHT KERRIA AVENUE, LEFT VIA CHAREL UYS DRIVE TO CORNER OF C.STARKE.

PAU1 CAPE TOWN VIA MARINE DRIVE - ATLANTIS

DEPART CAPE TOWN (GOLDEN ACRE TERMINUS), LEFT LOWER PLEIN, RIGHT DARLING STREET, RIGHT ADDERLEY STREET, HEERENGRACHT, RIGHT HERTZOG BLVD, LEFT OSWALD PIROW, RIGHT N1, LEFT MARINE DRIVE, WESTCOAST ROAD, DASSENBERG DRIVE, RIGHT HERMES AVENUE, RIGHT GROSVENOR AVENUE, LEFT ANNA AVENUE, LEFT WESFLEUR ROAD, LEFT SAMPSON, RIGHT CHAREL UYS DRIVE, RIGHT REYGERSDAL DRIVE, LEFT MEERMIN ROAD, RIGHT PALMER AVENUE, LEFT GROSVENOR AVENUE, ACROSS CHAREL UYS DRIVE INTO GARDENIA STREET, RIGHT KERRIA AVENUE, LEFT CHAREL UYS DRIVE TO CORNER OF C.STARKE. PAU0 ATLANTIS VIA MARINE DRIVE - CAPE TOWN

REVERSE OF PAU1

PAU2 ATLANTIS - CAPE TOWN VIA KILLARNEY/P.EILAND/DURHAM RD.

DEPART FROM CNR C.STARKE & C.UYS VIA C.UYS, RIGHT KERRIA, LEFT GARDENIA, THEN OVER CHAREL UYS INTO GARDENIA, GROSVENOR, THEN RIGHT PALMER, LEFT MEERMIN, RIGHT REYGERSDAL, LEFT CHAREL UYS, LEFT

SAMPSON, RIGHT AROUND WESFLEUR, RIGHT ANNA, RIGHT GROSVENOR, LEFT HERMES, LEFT DASSENBERG DRIVE, WESTCOAST ROAD, LEFT BLAAUWBERG (VIA TABLE VIEW SHOPPING CENTRE), RIGHT KOEBERG ROAD, RIGHT SECTION ROAD, (PAARDEN EILAND), LEFT CARLISLE, RIGHT PAARDEN EILAND DRIVE, LEFT MARINE DRIVE, LEFT LOWER CHURCH, LEFT ALBERT ROAD, RIGHT DURHAM ROAD (SALT RIVER), RIGHT VICTORIA ROAD, SIR LOWRY ROAD, RIGHT BUITENKANT ROAD TO GOLDEN ACRE TERMINUS. PAV5 MONTAGUE GARDENS - ATLANTIS

\_\_\_\_\_

DEPART FROM MONTAGUE GARDENS, VIA MONTAGUE DRIVE, RIGHT KOEBERG ROAD, KILLARNEY TERMINUS, LEFT BLAAUWBERG ROAD, RIGHT OTTO DU PLESSIS DRIVE, WESTCOAST ROAD, DASSENBERG DRIVE, RIGHT HERMES AVENUE, RIGHT GROSVENOR AVENUE, LEFT ANNA AVENUE, LEFT BRUTUS, RIGHT CHAREL UYS DRIVE, RIGHT REYGERSDAL DRIVE, LEFT MEERMIN ROAD, RIGHT PALMER AVENUE, LEFT GROSVENOR AVENUE, ACROSS CHAREL UYS DRIVE INTO GARDENIA STREET, RIGHT KERRIA AVENUE, LEFT CHAREL UYS DRIVE TO TO CNR CHRISTOPHER STARKE. PAV9 HANOVER PARK - ATLANTIS VIA M.GARDENS/KILLARNEY

\_\_\_\_\_

DEPART HANOVER PARK TERMINUS, RIGHT SURRAN ROAD, RIGHT STONELANDS ROAD, LEFT LONEDOWN ROAD, LEFT VANGUARD DRIVE, N7, LEFT BOSMANDAM DRIVE, RIGHT MONTAGUE DRIVE, RIGHT KOEBERG ROAD TO KILLARNEY TERMINUS. THEN LEFT BLAAUWBERG ROAD, RIGHT WESTCOAST ROAD, DASSENBERG DRIVE, RIGHT HERMES AVENUE, RIGHT GROSVENOR AVENUE, LEFT ANNA AVENUE, LEFT VIA WESFLEUR, LEFT SAMPSON ROAD, RIGHT CHAREL UYS DRIVE, RIGHT REYGERSDAL DRIVE, LEFT MEERMIN ROAD, RIGHT PALMER AVENUE, LEFT GROSVENOR AVENUE, ACROSS CHAREL UYS DRIVE INTO GARDENIA STREET, RIGHT KERRIA AVENUE, LEFT VIA CHAREL UYS DRIVE TO CORNER OF C.STARKE.

PAV8 ATLANTIS - HANOVER PARK VIA KILLARNEY/M.GARDENS

REVERSE OF PAV9 PAW4 ATLANTIS - HANOVER PARK VIA KILLARNEY/PLATTEKLOOF RD.

DEPART FROM CNR C.STARKE & C.UYS VIA C.UYS, RIGHT KERRIA, LEFT GARDENIA,

THEN OVER CHAREL UYS INTO GARDENIA,, GROSVENOR, THEN RIGHT PALMER, LEFT MEERMIN, RIGHT REYGERSDAL, LEFT CHAREL UYS, LEFT SAMPSON, RIGHT AROUND WESFLEUR, RIGHT ANNA, RIGHT GROSVENOR, LEFT HERMES, LEFT DASSENBERG DRIVE, WESTCOAST ROAD, LEFT BLAAUWBERG (VIA TABLE VIEW SHOPPING CENTRE), RIGHT KOEBERG ROAD, LEFT PLATTEKLOOF ROAD, RIGHT N7, VANGUARD DRIVE, LEFT ONTO LANSDOWNE ROAD, RIGHT OTTERY ROAD, RIGHT LONEDOWNE ROAD, LEFT SURRAN ROAD TO HANOVER PARK TERMINUS PAW6 ATLANTIS - MELKBOS

FAWO ATLANTIS - MIL

DEPART FROM CNR C.STARKE & C.UYS VIA C.UYS, RIGHT KERRIA, LEFT GARDENIA, THEN OVER CHAREL UYS INTO GARDENIA,, GROSVENOR, THEN RIGHT PALMER, LEFT MEERMIN, RIGHT REYGERSDAL, LEFT CHAREL UYS, LEFT SAMPSON, RIGHT AROUND WESFLEUR, RIGHT ANNA, RIGHT GROSVENOR, LEFT HERMES, LEFT DASSENBERG DRIVE, WESTCOAST ROAD, RIGHT WESTCOAST ACCESS ROAD, LEFT NAPOLEON ROAD, LEFT ATLANTIC, LEFT OU SKIP ROAD (ESCOM VILLAGE), OTTO DU PLESSIS DRIVE, THEN LEFT VIA ATLANTIC BEACH ROAD TO CORNER OF WESTCOAST ROAD PAW7 MELKBOS - ATLANTIS

REVERSE OF PAW6 PAW7 MELKBOS - ATLANTIS

DEPART FROM CNR BIRKENHEAD VIA OTTO DU PLESSIS, THEN RIGHT MELKBOSSTRAND, LEFT WESTCOAST ROAD, DASSENBERG DRIVE, RIGHT HERMES AVENUE, RIGHT GROSVENOR AVENUE, LEFT ANNA AVENUE, LEFT VIA WESFLEUR, LEFT SAMPSON ROAD, RIGHT CHAREL UYS DRIVE, RIGHT REYGERSDAL DRIVE, LEFT MEERMIN ROAD, RIGHT PALMER AVENUE, LEFT GROSVENOR AVENUE, ACROSS CHAREL UYS DRIVE INTO GARDENIA STREET, RIGHT KERRIA AVENUE, LEFT VIA CHAREL UYS DRIVE TO CORNER OF C.STARKE. PAW6 ATLANTIS - MELKBOS

**REVERSE OF PAW7** 

PAX2 ATLANTIS - CAPE TOWN VIA KILLARNEY/P.EILAND/DURHAM RD.

DEPART FROM CNR C.STARKE & C.UYS VIA C.UYS, RIGHT KERRIA, LEFT GARDENIA, THEN OVER CHAREL UYS INTO GARDENIA, GROSVENOR, THEN RIGHT PALMER, LEFT MEERMIN, RIGHT REYGERSDAL, LEFT CHAREL UYS, LEFT SAMPSON, RIGHT AROUND WESFLEUR, RIGHT ANNA, RIGHT GROSVENOR, LEFT

HERMES, LEFT DASSENBERG DRIVE, WESTCOAST ROAD, LEFT BLAAUWBERG (VIA TABLE VIEW SHOPPING CENTRE), RIGHT KOEBERG ROAD, RIGHT SECTION ROAD, (PAARDEN EILAND), LEFT CARLISLE, RIGHT PAARDEN EILAND DRIVE, LEFT MARINE DRIVE, LEFT LOWER CHURCH, LEFT ALBERT ROAD, RIGHT DURHAM ROAD (SALT RIVER), RIGHT VICTORIA ROAD, SIR LOWRY ROAD, RIGHT BUITENKANT ROAD TO GOLDEN ACRE TERMINUS.

PAX9 CAPE TOWN VIA KILLARNEY/SHERWOOD PARK - ATLANTIS

DEPART GOLDEN ACRE TERMINUS, (CAPE TOWN) RIGHT LOWER PLEIN STREET, RIGHT STRAND STREET EXTENTION, NEW MARKET STREET, ALBERT ROAD, LEFT VOORTREKKER ROAD, LEFT KOEBERG ROAD VIA KILLARNEY, LEFT BLAAUWBERG ROAD, RIGHT WESTCOAST ROAD, DASSENBERG DRIVE, RIGHT HERMES AVENUE, RIGHT GROSVENOR AVENUE, LEFT ANNA AVENUE, LEFT BRUTUS, THEN OVER CHAREL UYS INTO SHERWOOD, THEN RIGHT MONTREAL, RIGHT SAMPSON, LEFT CURLEW, RIGHT KERRIA, LEFT VIA CHAREL UYS DRIVE TO CORNER OF C.STARKE. PAY3 MONTAGUE GARDENS - ATLANTIS

\_\_\_\_\_

DEPART FROM MONTAGUE GARDENS, VIA MONTAGUE DRIVE, RIGHT KOEBERG ROAD, KILLARNEY TERMINUS, LEFT BLAAUWBERG ROAD, RIGHT OTTO DU PLESSIS DRIVE, WESTCOAST ROAD, DASSENBERG DRIVE, RIGHT HERMES AVENUE, RIGHT GROSVENOR AVENUE, LEFT ANNA AVENUE, LEFT BRUTUS, RIGHT CHAREL UYS DRIVE, RIGHT REYGERSDAL DRIVE, LEFT MEERMIN ROAD, RIGHT PALMER AVENUE, LEFT GROSVENOR AVENUE, ACROSS CHAREL UYS DRIVE INTO GARDENIA STREET, RIGHT KERRIA AVENUE, LEFT CHAREL UYS DRIVE TO CNR CHRISTOPHER STARKE

### PAY2 ATLANTIS - MONTAGUE GARDENS

REVERSE OF PAY3 PBA0 KOEBERG POWER STN - ATLANTIS VIA AVONDALE

DEPART FROM KOEBERG POWER STATION. VIA ATOMIC ROAD, LEFT WESCOAST ROAD, DASSENBERG DRIVE, RIGHT CHAREL UYS DRIVE, RIGHT KERRIA, LEFT GARDENIA STREET, THEN OVER CHAREL UYS DRIVE INTO GROSVENOR AVENUE (AVONDALE), RIGHT PALMER AVENUE, LEFT MEERMIN STREET, RIGHT REYGERSDAL AVENUE, RIGHT CHAREL UYS TO CORNER OF CHRISTOPHER STARKE PBC2 KOEBERG POWER STN. - ATLANTIS

DEPART FROM KOEBERG POWER STN. VIA ATOMIC ROAD, LEFT WESTCOAST ROAD, DASSENBERG DRIVE, RIGHT HERMES AVENUE, RIGHT GROSVENOR AVENUE, LEFT ANNA AVENUE, LEFT VIA WESFLEUR, LEFT SAMPSON ROAD, RIGHT CHAREL UYS DRIVE, RIGHT REYGERSDAL DRIVE, LEFT MEERMIN ROAD, RIGHT PALMER AVENUE, LEFT GROSVENOR AVENUE, ACROSS CHAREL UYS DRIVE INTO GARDENIA STREET, RIGHT KERRIA AVENUE, LEFT VIA CHAREL UYS DRIVE TO CORNER OF C.STARKE. QSA0 CHATSWORTH - CAPE TOWN VIA DASSENBERG/KILLARNEY/M.GARDENS

DEPART CHATSWORTH TERMINUS IN QUEENS ROAD, LEFT HUDSONSEN ROAD, RIGHT 1ST AVENUE, LEFT MALMESBURY ROAD, RIGHT LINKS, RIGHT MOUNTVIEW ROAD, RIGHT 2ND AVENUE, LEFT ABBOT STREET, RIGHT 5TH AVENUE INTO CHATSWORTH MAIN ROAD, LEFT DASSENBERG MAIN ROAD, RIGHT N7, RIGHT POTSDAM ROAD, KOEBERG ROAD VIA KILLARNEY, KOEBERG ROAD, LEFT MONTAGUE DRIVE, RIGHT BOSMANDAM ROAD, LEFT KOEBERG ROAD, RIGHT VOORTREKKER ROAD, RIGHT AROUND SALT RIVER TRAFFIC CIRCLE INTO ALBERT ROAD, NEWMARKET ROAD, STRAND STREET EXT., LEFT BUITENKANT STREET TO CAPE TOWN.

QSA1 CAPE TOWN - CHATSWORTH VIA M.GARDENS/KILLARNEY/DASSENBERG

REVERSE OF QSA0

QSA3 MALMESBURY - DASSENBERG VIA ABBOTSDALE/KALBASKRAAL

DEPART MALMESBURY TERMINUS IN ZAMIA STREET, LEFT JAKARANDA, LEFT UNKNOWN STREET, LEFT IRIS, RIGHT GARDENIA, RIGHT HANEKOM, LEFT LEEUBEKKIE, LEFT HIVICUS, RIGHT GARDENIA, LEFT FRAISIA, LEFT ACRELAAN, RIGHT JAKARANDA, RIGHT ACACIA, LEFT DISIA, RIGHT ABBOTSDALE ROAD, RIGHT N7 LEFT DASSENBERG MAIN ROAD TO DASSENBERG TERMINUS.

QSA2 DASSENBERG - MALMESBURY VIA KALBASKRAAL/ABBOTSDALE

REVERSE OF QSA3

QSB0 CHATSWORTH VIA DASSENBERG/PHILADELHIA/KILLARNEY - CAPE TOWN

DEPART CHATSWORTH TERMINUS IN QUEENS ROAD, LEFT HUDSONSEN ROAD, RIGHT 1ST AVENUE, LEFT MALMESBURY ROAD, RIGHT LINKS, RIGHT MOUNTVIEW ROAD, RIGHT 2ND AVENUE, LEFT ABBOT STREET, RIGHT 5TH AVENUE INTO CHATSWORTH MAIN ROAD, LEFT DASSENBERG MAIN ROAD, RIGHT N7, RIGHT POTSDAM ROAD, KOEBERG ROAD VIA KILLARNEY, KOEBERG ROAD, RIGHT VOORTREKKER ROAD, RIGHT AROUND SALT RIVER TRAFFIC CIRCLE INTO ALBERT ROAD, NEW MARKET ROAD, STRAND STREET EXT., LEFT BUITENKANT STREET TO CAPE TOWN. QSA5 CAPE TOWN - CHATSWORTH VIA KILLARNEY/PHILADELPHIA/DASSENBERG

------

REVERSE OF QSB0 QSB3 MALMESBURY - DASSENBERG

DEPART MALMESBURY TERMINUS VIA MALMESBURY ROAD LEFT INTO OLD MAMRE/DARLING ROAD, LEFT DASSENBERG MAIN ROAD TO DASSENBERG TERMINUS. QSB2 DASSENBERG - MALMESBURY

REVERSE OF QSB2

QSB6 CHATSWORTH VIA DASSENBERG - MALMESBURY

-----

DEPART CHATSWORTH TERMINUS IN QUEENS ROAD, LEFT HUDSONSEN ROAD, RIGHT 1ST AVENUE, LEFT MALMESBURY ROAD, RIGHT LINKS, RIGHT MOUNTVIEW ROAD, RIGHT 2ND AVENUE, LEFT ABBOT STREET, RIGHT 5TH AVENUE INTO CHATSWORTH MAIN ROAD, LEFT DASSENBERG MAIN ROAD, LEFT N7, VIA MALMESBURY ROAD TO MALMESBURY TERMINUS.

**QSB7 MALMESBURY - CHATSWORTH VIA DASSENBERG** 

REVERSE OF QSB6 QSB8 DARLING - MALMESBURY

DEPART DARLING TERMINUS IN 17TH AVENUE, LEFT DURBAN ROAD, LEFT CALEDON, RIGHT CHURCH STREET LEFT INTO OLD MAMRE/DARLING STREET, LEFT MALMESBURY ROAD TO TERMINUS QSB9 MALMESBURY - DARLING

REVERSE OF QSB8

QSC6 CHATSWORTH - ATLANTIS (VIA DASSENBERG)

DEPART CHATSWORTH TERMINUS IN QUEENS ROAD, LEFT HUDSONSEN ROAD, RIGHT 1ST AVENUE, LEFT MALMESBURY ROAD, RIGHT LINKS, RIGHT MOUNTVIEW ROAD, RIGHT 2ND AVENUE, LEFT ABBOT STREET, RIGHT 5TH AVENUE INTO CHATSWORTH MAIN ROAD, LEFT DASSENBERG MAIN ROAD, RIGHT N7, RIGHT KLEIN DASSENBERG, LEFT OLD MAMRE DARLING ROAD, RIGHT BLOMBOS ROAD TO CNR CHRISTOPHER STARKE AND CHAREL UYS DRIVE.

QSC7 ATLANTIS - CHATSWORTH (VIA DASSENBERG)

REVERSE OF QSC6 QSD0 A.D.E. (ATLANTIS IND) - CHATSWORTH VIA DASSENBERG

DEPART FROM A.D.E. FACTORY VIA WILLIAM GOURLEY, LEFT NEIL HARE, LEFT JOHN VAN NIEKERK, THEN OVER CHAREL UYS DRIVE INTO JOHN VAN NIEKERK, THEN RIGHT CHRISTOPHER STARKE, LEFT BLOMBOS ROAD, LEFT OLD MAMRE ROAD, RIGHT KLEIN DASSENBERG ROAD, LEFT N7, LEFT VIA DASSENBERG ROAD TO DASSENBERG TERMINUS. RETURN ALONG DASSENBERG ROAD, THEN LEFT VIA CHATSWORTH ROAD TO CHATSWORTH TERMINUS.

QSD6 CHATSWORTH VIA DASSENBERG/PHILADELHIA/KILLARNEY - CAPE TOWN

DEPART CHATSWORTH TERMINUS IN QUEENS ROAD, LEFT HUDSONSEN ROAD, RIGHT 1ST AVENUE, LEFT MALMESBURY ROAD, RIGHT LINKS, RIGHT MOUNTVIEW ROAD, RIGHT 2ND AVENUE, LEFT ABBOT STREET, RIGHT 5TH AVENUE INTO CHATSWORTH MAIN ROAD, LEFT DASSENBERG MAIN ROAD, RETURN OVER N7 INTO KALBASKRAAL ROAD. RETURN LEFT INTO THE

N7, THEN RIGHT KLEIN DASSENBERG DRIVE, RIGHT MELKBOS (ATLANTIS IND), LEFT CHRISTOPHER STARKE, THEN ACROSS CHAREL UYS INTO CHRISTOPHER STARKE, LEFT JOHAN VAN NIEKERK, THEN OVER CHAREL UYS INTO JOHN VAN NIEKERK, THEN RIGHT NEIL HARE, RIGHT CHARLES PIERS, RIGHT VIA WILLIAM GOURLAY TO A.D.E. QSG2 CHATSWORTH - CAPE TOWN VIA DASSENBERG/KILLARNEY

DEPART CHATSWORTH TERMINUS IN QUEENS ROAD, LEFT HUDSONSEN ROAD, RIGHT 1ST AVENUE, LEFT MALMESBURY ROAD, RIGHT LINKS, RIGHT MOUNTVIEW ROAD, RIGHT 2ND AVENUE, LEFT ABBOT STREET, RIGHT 5TH AVENUE INTO CHATSWORTH MAIN ROAD, LEFT DASSENBERG MAIN ROAD, RIGHT N7, RIGHT POTSDAM ROAD, (VIA KILLARNEY), KOEBERG ROAD, RIGHT VOORTREKKER ROAD, RIGHT AROUND SALT RIVER TRAFFIC CIRCLE INTO ALBERT ROAD, NEW MARKET ROAD, STRAND STREET EXT., LEFT BUITENKANT STREET TO CAPE TOWN

QSG3 CAPE TOWN - CHATSWORTH VIA KILLARNEY/DASSENBERG

REVERSE OF QSG2 QTA8 PELLA - KOEBERG POWER STN. (VIA ATLANTIS)

DEPART PELLA TERMINUS VIA PELLA ROAD, LEFT OLD MAMRE/DARLING ROAD, DASSENBERG DRIVE, LEFT HERMES (ATLANTIS) RIGHT GROSVENOR, LEFT ANNA, LEFT WESFLEUR, RIGHT CHAREL UYS DRIVE, RIGHT REYGERSDAL, LEFT MEERMIN, RIGHT PALMER, LEFT AROUND GROSVENOR, RIGHT GARDENIA, RIGHT KERRIALAAN, LEFT VIA CHAREL UYS DRIVE, LEFT WESTCOAST ROAD, RIGHT VIA ATOMIC ROAD TO KOEBERG POWER STATION.

QTA9 KOEBERG POWER STN. - PELLA (VIA ATLANTIS)

REVERSE OF QTA8 QTB8 DARLING - MELKBOS VIA MAMRE/KOEBERG POWER STN

DEPART FROM 17TH AVENUE, LEFT DURBAN ROAD, LEFT CALEDON, RIGHT CHURCH, LEFT DARLING MAIN ROAD, OLD MAMRE/DARLING ROAD, RIGHT MAMRE MAIN ROAD, RIGHT OLD MAMRE/DARLING ROAD, RIGHT DASSENBERG DRIVE, LEFT WESTCOAST ROAD, THEN RIGHT DYNEFONTEIN ACCESS ROAD, LEFT NAPOLEON ROAD, LEFT ATLANTIC, LEFT OU SKIP ROAD (ESCOM VILLAGE), OTTO DU PLESSIS (BLOUBERGSTRAND), (MELKBOS), LEFT VIA ATLANTIC BEACH ROAD TO CORNER OF WESTCOAST ROAD. QTB9 MELKBOS - DARLING VIA KOEBERG POWER STN/MAMRE

REVERSE OF QTB8 QTI2 DARLING - ATLANTIS VIA MAMRE

DEPART DARLING TERMINUS IN 17TH AVENUE, LEFT DURBAN ROAD, LEFT CALEDON, RIGHT CHURCH STREET LEFT INTO OLD MAMRE/DARLING STREET, RIGHT MAMRE MAIN ROAD (VIA MAMRE TERMINUS), RIGHT ENON, LEFT VIA PARADISE ROAD, LEFT SILVERSTROOM RIGHT OLD MAMRE/DARLING ROAD, LEFT VIA PELLA ROAD TO PELLA TERMINUS. RETURNING VIA PELLA

ROAD, LEFT OLD MAMRE/DARLING ROAD, DASSENBERG DRIVE, LEFT HERMES (ATLANTIS) RIGHT GROSVENOR, LEFT ANNA, LEFT WESFLEUR, RIGHT CHAREL UYS DRIVE, RIGHT REYGERSDAL, LEFT MEERMIN, RIGHT PALMER, LEFT AROUND GROSVENOR, RIGHT GARDENIA, RIGHT KERRIALAAN, LEFT VIA CHAREL UYS DRIVE TO CNR CHRISTOPHER STARKE.

QTI3 ATLANTIS - DARLING (VIA MAMRE)

REVERSE OF QTI2 QTI3 ATLANTIS - YSTERFONTEIN VIA MAMRE/DARLING

DEPART FROM CORNER OF CHRISTOPHER STARKE VIA CHAREL UYS, R304, OLD MAMRE DARLING ROAD, LEFT SILVERSTROOM ROAD, RIGHT PARADISE ROAD, (MAMRE), LEFT MAMRE MAIN ROAD, LEFT OLD MAMRE DARLING ROAD, DARLING MAIN ROAD, RIGHT VIA LAPSTRAAT INTO P315 (DARLING), THEN ACROSS WESTCOAST ROAD ONTO P315. THEN PIGHT

R315 (DARLING), THEN ACROSS WESTCOAST ROAD ONTO R315, THEN RIGHT BUITEKANTSTRAAT, RIGHT VIA PARK ROAD TO YSTERFONTEIN TERMINUS. QTI2 YSTERFONTEIN - ATLANTIS VIA DARLING/MAMRE

REVERSE OF QTI3 WFA0 CAPE TOWN - I&J TRAWLERS VIA CLOCK TOWER PRECINCT

DEPART FROM CAPE TOWN STN., ADDERLEY STREET, RIGHT RIEBEECK STREET RIGHT BUITENGRACHT, LEFT DOCK ROAD, RIGHT AROUND TRAFFIC CIRCLE INTO SOUTH ARM, THEN LEFT CLOCK TOWER TERMINUS. RETURN LEFT VIA SOUTH ARM TO I&J TRAWLERS. WFA1 I&J TRAWLERS - CAPE TOWN VIA CLOCK TOWER PRECINCT

REVERSE OF WFA0 WFA2 SEA POINT - WATERFRONT

DEPART CNR QUEENS & BEACH ROAD AND CONTINUE ALONG BEACH ROAD, LEFT PORTSWOOD CUSTOMS GATE TO WATERFRONT. RETURNING VIA PORTSWOODS CUSTOMS GATE, RIGHT BEACH ROAD, LEFT ST. JOHNS ROAD, RIGHT MAIN ROAD, RIGHT QUEENS ROAD TO BEACH ROAD TERMINUS. WFA3 WATERFRONT - SEA POINT

REVERSE OF WFA2 FA4W CAPE TOWN - WATERFRONT DEPART FROM CAPE TOWN STATION., ADDERLEY STREET, RIGHT RIEBEECK STREET RIGHT BUITENGRACHT, LEFT DOCK ROAD, LEFT ALFRED, RIGHT PORT ROAD, VIA BREAKWATER, LEFT TO WATERFRONT TERMINUS (EAST PIER). WFA5 WATERFRONT - CAPE TOWN

DEPART FROM WATERFRONT TERMINUS, VIA BREAKWATER, PORT ROAD, LEFT ALFRED, RIGHT DOCK ROAD, COEN STEYLER, RIGHT VIA HEERENGRACHT TO CAPE TOWN STN.

XAA4 DU NOON - APOLLO BRICKS VIA BRICK & CLAY

DEPART FROM DU NOON ON POTSDAM ROAD, THEN VIA POTSDAM, LEFT N7, LEFT MINOR ROAD (FRANKDALE) TO BRICK & CLAY, RETURN FROM BRICK & CLAY VIA MINOR ROAD, LEFT N7, PHILADELPHIA ROAD, RIGHT R304, VIA OLD MAMRE DARLING ROAD TO APOLLO BRICKS.

XAA5 APOLLO BRICKS - DU NOON VIA BRICK & CLAY

**REVERSE OF XAA4** 

XHA4 MAMRE - H.K.MANUFACTURERS (PAROW INDUSTRIA)

DEPART FROM MAMRE TERMINUS, VIA MAIN ROAD, RIGHT OLD DARLING/MAMRE ROAD, RIGHT DASSENBERG DRIVE, LEFT HERMES AVENUE, (ATLANTIS), RIGHT GROSVENOR, LEFT ANNA LEFT BRUTUS, RIGHT CHAREL UYS DRIVE, RIGHT REYGERSDAL AVE, LEFT MEERMIN, RIGHT PALMER, LEFT GROVENOR ACROSS CHAREL UYS INTO GARDENIA, THEN LEFT KERRIA AVENUE

RIGHT REYGERSDAL, LEFT PHILADELPHIA, RIGHT N7, LEFT N1, RIGHT MONTE VISTA BLVD, LEFT FRANS CONRADIE DRIVE, RIGHT GIEL BASSON, RIGHT JAN VAN RIEBEECK, LEFT JAN SMUTS DRIVE, INTO DA LA REY ROAD, LEFT INDUSTRIAL RING ROAD (PAROW INDUSTRIA) TO H.K.MANUFACTURERS.

XHA5 H.K.MANUFACTURERS (PAROW INDUSTRIA) - MAMRE

**REVERSE OF XHA4** XPA7 CAPE TOWN - BEN SCHOEMAN (PORTNET)

DEPART FROM PAUL SAUER BUILDING NEAR CAPE TOWN STATION, LEFT ADDERLEY STREET RIGHT AROUND TRAFFIC CIRCLE INTO HANS STRYDOM, RIGHT WESTERN BOULEVARD., LEFT DOCK ROAD, VIA CUSTOMS GATE, DOCK ROAD, LEFT SOUTH ARM TO BEN SCHOEMAN BUILDING.

XPA6 BEN SCHOEMAN (PORTNET) - CAPE TOWN

**REVERSE OF XPA7** XPA8 CAPE TOWN - LOURENS MULLER BLDG.

DEPART CAPE TOWN STATION, IN ADDERLEY STREET, RIGHT HANS STRYDOM, RIGHT WESTERN BLVD., LEFT DOCK ROAD, VIA CUSTOMS GATE, DOCK ROAD, LEFT SOUTH ARM TO LOURENS MULLER BUILDING **XPA9 LOURENS MULLER BLDG - CAPE TOWN** 

**REVERSE OF XPA8** YEL9 SUMMERGREENS - TYGERHOFF PRIMARY SCHOOL

DEPART FROM SUMMER GREENS DRIVE, LEFT BOSMANSDAM DRIVE, LEFT CORSAIR ROAD, RIGHT PRINGLE, LEFT WAYFARER, RIGHT VALENTYN ROAD TO TYGERHOFF PRIMARY SCHOOL

YEL8 TYGERHOFF PRIMARY SCHOOL - SUMMERGREENS

**REVERSE OF YEL9** YEQ1 CAMBRIDGE - OUDE MOLEN SCHOOL

DEPART FROM CAMBRIDGE TERMINUS KOEBERG ROAD, LEFT ROYAL ROAD, VIA MAITLAND HIGH, HOLY CROSS CONVENT, RIGHT FIRST AVENUE, ACROSS VOORTREKKER ROAD OVER PRESTIGE BRIDGE, LEFT JAN SMUTS DRIVE TO OUDE MOLEN SCHOOL

YEQ0 CAMBRIDGE - OUDE MOLEN SCHOOL

REVERSE OF YEQ1 PAH7 DARLING - ATLANTIS (VIA ATLANTIS IND)

DEPART DARLING TERMINUS IN 17TH AVENUE, LEFT DURBAN ROAD, LEFT CALEDON, RIGHT CHURCH STREET, LEFT INTO OLD MAMRE/DARLING STREET, DASSENBERG DRIVE, LEFT HERMES, ATLANTIS RIGHT GROSVENOR, LEFT ANNA, LEFT WESFLEUR RIGHT CAREL UYS DRIVE, RIGHT REYGERSDAL, LEFT MEERMIN, RIGHT PALMER, LEFT AROUND GROSVENOR, RIGHT GARDENIA, RIGHT KERRIALAAN, LEFT VIA CAREL UYS, RIGHT CHRISTOPHER STARKE (ATLANTIS INDUSTRIA), LEFT TOM HENSILWOOD, RIGHT AROUND NEIL HARE, RIGHT CHARLES PIERS, RIGHT VIA WILLIAM GOURLEY TO A.D.E PAH6 ATLANTIS - DARLING (VIA ATLANTIS IND.)

AOD6 CAPE TOWN - EDGEMEAD VIA KOEBERG RD./SUMMER GREENS/BOTHASIG

DEPART CAPE TOWN (GOLDEN ACRE TERMINUS), RIGHT LOWER PLEIN STREET, RIGHT STRAND STREET, NEW MARKET, ALBERT, LEFT VOORTREKKER ROAD, LEFT KOEBERG ROAD (VIA CAMBRIDGE), RIGHT BOSMANSDAM DRIVE, LEFT SUMMER GREENS DRIVE, RIGHT STATION ROAD, RIGHT BLACKSMITH ROAD, RIGHT SOLDIER AVENUE, LEFT SUMMER GREENS DRIVE, RIGHT BOSMANSDAM ROAD, LEFT VRYBURGER, LEFT ADAM TAS BOTHASIG, RIGHT DE GRENDAL, LEFT STEENHOVEN, RIGHT SWELLENGREBEL, LEFT GRENDEL, RIGHT VRYBURGER, LEFT EDGEMEAD DRIVE, LEFT VIA THIBUALT ROAD TO BUSSTOP 927 (EDGEMEAD TERMINUS), CONTINUE ALONG THIBUALT ROAD, LEFT LETCHWORTH, RIGHT THOMAS BOWLER, RIGHT WOODHEAD, RIGHT VIA LOUIS/THIBUALT TO EDGEMEAD TERMINUS.

AOD7 EDGEMEAD - CAPE TOWN VIA BOTHASIG/SUMMER GREENS/KOEBERG ROAD

REVERSE OF AOD6 BRB3 MAITLAND - CAPE TOWN VIA VOORTREKKER ROAD

DEPART MAITLAND TERMINUS, VIA 16TH AVENUE, RIGHT AROUND SALT RIVER TRAFFIC CIRCLE ONTO ALBERT ROAD, NEW MARKET, STRAND STREET EXTENTION, LEFT BUITENKANT STREET TO GOLDEN ACRE TERMINUS. DAH2 KILLARNEY - DOLPHIN BEACH

DEPART FROM KILLARNEY TERMINUS, RIGHT KOEBERG ROAD, RIGHT BLAAUWBERG ROAD, LEFT WEST COAST ROAD, RIGHT MARINE DRIVE TO DOLPHIN BEACH. DAH3 DOLPHIN BEACH - KILLARNEY

REVERSE OF DAH2 DYJ2 MAMRE - MONTAGUE GARDENS VIA KILLARNEY

DEPART FROM CNT OLD DARLING VIA SILVERSTROOM ROAD, RIGHT PARADISE ROAD, RIGHT ENON ROAD, LEFT MAMRE MAIN ROAD, RIGHT OLD DARLING ROAD, DASSENBERG DIRVE, WESTCOAST ROAD LEFT BLAAUWBERG, RIGHT KOEBERG ROAD, LEFT VIA MONTAGIE DRIVE TO MONTAGUE GARDENS. ESA0 MAITLAND VIA FACTRETON - METRO

DEPART MAITLAND TERMINUS, VIA 16TH AVENUE, LEFT FACTRETON AVENUE, VLIEGTUIG AVENUE, LEFT SUNDERLAND STREET, LEFT FACTRETON AVENUE, LEFT AVRO AVENUE, LEFT WALRUS STREET KENSINGTON, RIGHT FACTRETON STREET, LEFT GRUMAN STREET, LEFT 10TH AVENUE, RIGHT BUNNEY STREET, VIA 6TH AVENUE, 12TH STREET, LEFT 5TH AVENUE, RIGHT VOORTREKKER ROAD, RIGHT KOEBERG ROAD, LEFT SECTION STREET PAARDEN EILAND, LEFT CARLISLE STREET, RIGHT PAARDEN EILAND ROAD, RIGHT SERVICE STREET, RIGHT HEATHERTON STREET, LEFT MILNER ROAD TO METRO TERMINUS.

ESA1 METRO VIA FACTRETON - MAITLAND

REVERSE OF ESA0 PAH7 DARLING - ATLANTIS (VIA ATLANTIS IND) DEPART DARLING TERMINUS IN 17TH AVENUE, LEFT DURBAN ROAD, LEFT CALEDON RIGHT CHRUCH STREET, LEFT INTO OLD MAMRE/DARLING STREET, DASSENBERG DRIVE, LEFT HERMES ATLANTIS, RIGHT GROSVENOR, LEFT ANNA, LEFT WESFLEUR, RIGHT CHAREL UYS DIRVE, RIGHT REYGERSDAL, LEFT MEERMIN, RIGHT PALMER, LEFT AROUND GROSVENOR, RIGHT GARDENIA, RIGHT KERRIALAAN, LEFT VIA CHAREL UYS RIGHT CHRISTOPHER STARKE, ATLANTIS INDUSTRIA, LEFT TOM HENSILWOOD, RIGHT AROUND NEIL HARE, LEFT JOHN VAN NIEKERK, RIGHT AROUND NEIL HARE, RIGHT CHARLES PIERS, RIGHT VIA WILLIAM GOURLAY TO A.D.E. PAH6 ATLANTIS - DARLING (VIA ATLANTIS IND)

REVERSE OF PAH7 PAI3 CAPE TOWN VIA MARINE DRIVE - ATLANTIS

DEPART CAPE TOWN (GOLDEN ACRE TERMINUS), LEFT LOWER PLEIN, RIGHT DARLING STREET, RIGHT ADDERLEY STREET, HEERENGRACHT, RIGHT HERTZOG BOULEVARD, LEFT OSWALD PIROW, RIGHT N1, LEFT MARINE DRIVE, WESTCOAST ROAD, DASSENBERG DRIVE, RIGHT HERMES AVENUE, RIGHT GROSVENOR AVENUE, LEFT ANNA AVENUE, LEFT WESLFEUR ROAD, LEFT SAMPSON, RIGHT CHAREL UYS DRIVE, RIGHT REYGERSDAL DRIVE, LEFT MEERMIN ROAD, RIGHT PALMER AVENUE, LEFT GROSVENOR AVENUE, ACROSS CHAREL UYS DRIVE INTO GARDENIA STREET, RIGHT KERRIA AVENUE, LEFT CHAREL UYS DRIVE TO CORNER OF C. STRAKE. PAI2 ATLANTIS VIA MARINE DRIVE - CAPE TOWN

REVERSE OF PAI3

PAT7 CAPE TOWN VIA WOODSTOCK, MARINE DRIVE/PAARDEN EILAND - ATLANTIS

DEPART FROM CAPE TOWN (GOLDEN ACRE TERMINUS), RIGHT PLEIN STREET, RIGHT STRAND STREET EXTENTION, NEW MARKET STREET, LEFT OVER WOODSTOCK BRIGGE, RIGHT TABLE BAY BOULEVARD, LEFT MARINE DRIVE, RIGHT PAARDEN EILAND ROAD, LEFT CARLISLE STREET, LEFT SECTION STREET, RIGHT SERVICE STREET, RIGHT HEATHERTON STREET, LEFT MILNER ROAD, RIGHT MILNER ONTO OTTO DU PLESSIS DRIVE, WEST COAST ROAD, DASSENBERG DRIVE, RIGHT HERMES AVENUE, RIGHT GROSVENOR AVENUE, LEFT ANNA DRIVE, LEFT BRUTUS, RIGHT CHAREL UYS DRIVE, RIGHT REYGERSAL DRIVE, LEFT MEERMIN ROAD, RIGHT PALMER AVENUE, LEFT GROSVENOR AVENUE, ACROSS CHAREL UYS DRIVE INTO GARDENIA STREET, RIGHT KERRIA AVENUE, LEFT CHAREL UYS DRIVE TO CNR CHRISTOPER STARKE. PAT6 ATLANTIS - CAPE TOWN VIA PAARDEN EILAND/MARINE DRIVE/WOODSTOCK

REVERSE OF PAT7 XPA8 CAPE TOWN - LOURENS MULLER BUILDING

DEPART CAPE TOWN STATION, IN ADDERLEY STREET, RIGHT HANS STRYDOM, RIGHT WESTERN BOULEVARD, LEFT DOCK ROAD, VIA CUSTOMS GATE, DOCK ROAD, LEFT SOUTH ARM TO LOURENS MULLER BUILDING. XPA9 LOURENS MULLER BUILDING - CAPE TOWN

REVERSE OF XPA8

QT13 ATLANTIS - YSTERFONTEIN VIA MAMRE/DARLING

DEPART FROM CORNER OF CHRISTOPHER STARKER VIA CHAREL UYS, R304, OLD MAMRE DARLING ROAD, LEFT SILVERSTROOM ROAD, RIGHT PARADISE ROAD, MAMRE, LEFT MAMRE MAIN ROAD, LEFT OLD MAMRE DARLING ROAD, DARLING MAIN ROAD, RIGHT VIA LAPSTRAAT INTO R315, DARLING, THEN ACROSS WESTCOAST ROAD ONTO R315, THEN RIGHT BUITENKANT STREET RIGHT VIA PARK ROAD TO YSTERFONTEIN TERMINUS. QT12 YSTERFONTEIN - ATLANTIS VIA DARLING/MAMRE

#### **REVERSE OF QT13**

OP.8386339. (2) SIBANYE BUS SERVICES (PTY) LTD ID NO 200001058807. (3) DISTRICT: CAPE TOWN. POSTAL ADDRESS: P O BOX 2307, CAPE TOWN, 8000. (4) NEW APPLICATION. (5) 1 X 91 PASSENGERS. (6) THE CONVEYANCE OF PERSONS ON A PARTICULAR BUS ROUTE. (7) AUTHORITY: BUS PASSENGERS ON A SCHEDULED ROUTE IN ACCORDANCE WITH A SET TIMETABLE AAA6 CAPE TOWN - SEA POINT

DEPART FROM CAPE TOWN (GOLDEN ACRE TERMINUS) LEFT LOWER PLEIN STREET, RIGHT DARLING, RIGHT ADDERLEY STREET, LEFT RIEBEECK, SOMERSET ROAD, MAIN ROAD, GREEN POINT, THREE ANCHOR BAY, SEA POINT MAIN ROAD, REGENT ROAD, THEN AROUND SEA POINT TRAFFIC CIRCLE TO SEA POINT TERMINUS. AAA7 SEA POINT - CAPE TOWN

REVERSE OF AAA6 AAB1 CAPE TOWN - BAKOVEN

DEPART FROM CAPE TOWN (GOLDEN ACRE TERMINUS) LEFT LOWER PLEIN STREET, RIGHT DARLING, RIGHT ADDERLEY STREET, LEFT RIEBEECK, SOMERSET ROAD, MAIN ROAD, GREEN POINT, THREE ANCHOR BAY, SEA POINT MAIN ROAD, REGENT ROAD, VICTORIA ROAD, CAMPS BAY TO BAKOVEN. AAB0 BAKOVEN - CAPE TOWN

REVERSE OF AAB1 AAB2 CAPE TOWN - MOUILLE POINT

DEPART GOLDEN ACRE (CAPE TOWN), LEFT LOWER PLEIN STREET, RIGHT DARLING, RIGHT ADDERLEY, LEFT RIEBEECK, ONTO SOMERSET ROAD, RIGHT AROUND GREEN POINT CIRCLE, PORTSWOOD, BEACH ROAD, LEFT ROCKLANDS ROAD, LEFT MAIN ROAD TO TERMINUS. RETURNING VIA MAIN ROAD, LEFT GLENGARIFF, BEACH ROAD, VIA ABOVE ROUTE IN REVERSE DIRECTION TO CAPE TOWN. AAB3 MOUILLE POINT - CAPE TOWN

REVERSE OF AAB2 ADA3 GOODWOOD - CAPE TOWN VIA VOORTREKKER ROAD

DEPART GOODWOOD TERMINUS, LEFT VOORTREKKER ROAD, RIGHT AROUND SALT RIVER TRAFFIC CIRCLE INTO ALBERT ROAD, NEW MARKET, STRAND STREET EXTENTION, LEFT VIA BUITENKANT TO GOLDEN ACRE TERMINUS. ADA8 BELLVILLE - CAPE TOWN VIA VOORTREKKER ROAD

DEPART FROM BELLVILLE TERMINUS, VIA CHARL MALAN, LEFT VOORTREKKER ROAD, RIGHT AROUND SALT RIVER TRAFFIC CIRCLE ONTO ALBERT ROAD, NEW MARKET, STRAND STREET EXTENTION, LEFT BUITENKANT STREET TO GOLDEN ACRE TERMINUS. ADA9 CAPE TOWN - BELLVILLE VIA VOORTREKKER ROAD

REVERSE OF ADA8 AOB7 CAMBRIDGE - MONTAGUE GARDENS

FROM CAMBRIDGE TERMINUS, CONTINUE ALONG KOEBERG RD, RIGHT BOSMANSDAM RD, LEFT MONTAGUE DRIVE TO CNR KOEBERG ROAD. AOB8 CAPE TOWN - EDGEMEAD VIA KOEBERG RD/BOTHASIG

GOLDEN ACRE (CAPE TOWN), RIGHT LOWER PLEIN STREET, RIGHT STRAND STREET EXTENTION, NEW MARKET STREET, ALBERT RD, LEFT VOORTREKKER RD, LEFT KOEBERG RD RIGHT BOSMANDAM DRIVE, LEFT VRYBURGER (BOTHASIG), LEFT ADAM TAS, RIGHT MEERHOF, RIGHT DE GRENDAL, LEFT SWELLENGREBBEL, RIGHT STEENHOVEN, RIGHT VRYBURGER, THEN

OVER BOSMANDAM DRIVE INTO EDGEMEAD DRIVE, LEFT LOUIS THIBAULT, LEFT LETCHWORTH, RIGHT THOMAS BOWLER, RIGHT WOODHEAD RIGHT LOUIS THIBAULT TO EDGEMEAD TERMINUS.

AOD0 CAPE TOWN - EDGEMEAD VIA KOEBERG RD./SUMMER GREENS/BOTHASIG

DEPART CAPE TOWN (GOLDEN ACRE TERMINUS), RIGHT LOWER PLEIN STREET, RIGHT STRAND STREET, NEW MARKET, ALBERT, LEFT VOORTREKKER ROAD, LEFT KOEBERG ROAD (VIA CAMBRIDGE), RIGHT BOSMANDAM DRIVE, LEFT SUMMER GREENS DRIVE, RIGHT STATION ROAD, RIGHT BLACKSMITH ROAD, RIGHT SOLDIER AVENUE, LEFT SUMMER GREENS DRIVE. RIGHT BOSMANDAM ROAD, LEFT VRYBURGER, LEFT ADAM TAS (BOTHASIG), RIGHT DE GRENDAL, LEFT

STEENHOVEN, RIGHT SWELLENGREBBEL, LEFT DE GRENDEL, RIGHT VRYBURGER, LEFT EDGEMEAD DRIVE, LEFT VIA THIBUALT ROAD TO BUSSTOP 927 (EDGEMEAD TERMINUS), CONTINUE ALONG THIBUALT ROAD, LEFT LETCHWORTH, RIGHT THOMAS BOWLER, RIGHT WOODHEAD, RIGHT VIA LOUIS THIBUALT TO EDGMEAD TERMINUS. AOD1 EDGEMEAD - CAPE TOWN VIA BOTHASIG/SUMMER GREENS/KOEBERG RD.

# REVERSE OF AOD0

AOD1 EDGEMEAD - CAPE TOWN VIA SUMMER GREENS/KOEBERG RD.

DEPART LOUIS THIBAULT DRIVE (BUSSTOP 927), LEFT LETCHWORTH DRIVE, RIGHT THOMAS BOWLER AVENUE, RIGHT WOODSIDE ROAD, RIGHT LOUIS THIBUALT DRIVE, RIGHT EDGEMEAD DRIVE, LEFT BOSMANDAM ROAD, THEN LEFT AROUND SUMMER GREEN ROAD, LEFT BOSMANDAM ROAD LEFT KOEBERG ROAD, (VIA KILLARNEY TERMINUS) KOEBERG ROAD, RIGHT VOORTREKKER ROAD, RIGHT AROUND SALT RIVER CIRCLE INTO ALBERT ROAD, NEWMARKET, STRAND STREET EXTENTION LEFT BUITENKANT STREET TO GOLDEN ACRE TERMINUS.

AOD5 CAMBRIDGE - GOODWOOD VIA BOTHASIG, MONTE VISTA, NI CITY

DEPART FROM CAMBRIDGE TERMINUS VIA MASSON ROAD, RIGHT DE GRENDEL, RIGHT ALONG KOEBERG RD, RIGHT BOSMANSDAM RD, LEFT VRYBURGER AVE (BUS STOP 934), LEFT ADAM TAS RD, RIGHT MEERHOF RD, RIGHT DE GRENDEL AVE, LEFT SWELLENGREBEL AVE, RIGHT STEENHOVEN STREET, RIGHT VRYBURGER AVE TO EDGEMEAD DRIVE, LEFT LOUIS THIBAULT DRIVE, RIGHT LETCHWORTH AVE, LEFT D'ALMEIDA AVE, LEFT MONTAGUE DRIVE, RIGHT

BARACOUTA AVE, RIGHT MONTE VISTA BLVD, ACROSS THE NATIONAL RD, LEFT FRANS CONRADIE DRIVE TO N1 CITY. DEPART N1 CITY, RIGHT FRANS CONRADIE DRIVE, LEFT VASCO BOULEVARD, RIGHT VOORTREKKER ROAD, LEFT FITZROY ROAD TO GOODWOOD STN. AOD4 GOODWOOD - CAMBRIDGE VIA N1 CITY, MONTE VISTA, BOTHASIG

REVERSE OF OAD5

AOD6 CAPE TOWN - EDGEMEAD VIA KOEBERG RD./SUMMER GREENS/BOTHASIG

DEPART CAPE TOWN (GOLDEN ACRE TERMINUS), RIGHT LOWER PLEIN STREET, RIGHT STRAND STREET, NEW MARKET, ALBERT, LEFT VOORTREKKER ROAD, LEFT KOEBERG ROAD (VIA CAMBRIDGE), RIGHT BOSMANDAM DRIVE, LEFT SUMMER GREENS DRIVE, RIGHT STATION ROAD, RIGHT BLACKSMITH ROAD, RIGHT SOLDIER AVENUE, LEFT SUMMER GREENS DRIVE. RIGHT

BOSMANDAM ROAD, LEFT VRYBURGER, LEFT ADAM TAS (BOTHASIG), RIGHT DE GRENDAL, LEFT STEENHOVEN, RIGHT SWELLENGREBBEL, LEFT DE GRENDEL, RIGHT VRYBURGER, LEFT EDGEMEAD DRIVE, LEFT VIA THIBUALT ROAD TO BUSSTOP 927 (EDGEMEAD TERMINUS), CONTINUE ALONG THIBUALT ROAD, LEFT LETCHWORTH, RIGHT THOMAS BOWLER, RIGHT WOODHEAD, RIGHT LOUIS THIBUALT TO EDGMEAD TERMINUS. AOD7 EDGEMEAD - CAPE TOWN VIA BOTHASIG/SUMMER GREENS/KOEBERG RD.

**REVERSE OF AOD6** 

AOE0 CAPE TOWN - EDGEMEAD VIA FREEWAY/SUMMER GREENS/BOTHASIG

DEPART FROM GOLDEN ACRE TERMINUS (CAPE TOWN), VIA PLEIN STREET, RIGHT DARLING STREET, RIGHT ADDERLEY STREET, HEERENGRACHT, RIGHT HERTZOG BOULEVARD, LEFT OSWALD PIROW, RIGHT TABLE BAY BOULEVARD, N1, LEFT KOEBERG ROAD, RIGHT BOSMANDAM

DRIVE, RIGHT SUMMER GREENS DRIVE, RIGHT STATION ROAD, RIGHT BLACKSMITH ROAD, RIGHT SOLDIER AVENUE, LEFT SUMMER GREENS DRIVE. RIGHT BOSMANDAM ROAD, LEFT VRYBURGER (BOTHASIG), LEFT ADAM TAS, RIGHT MEERHOF, RIGHT DE GRENDAL, LEFT SWELLENGREBBEL, RIGHT STEENHOVEN, RIGHT VRYBURGER, THEN OVER BOSMANDAM DRIVE INTO EDGEMEAD DRIVE, LEFT LOUIS THIBAULT, LEFT LETCHWORTH, RIGHT THOMAS BOWLER, RIGHT WOODHEAD RIGHT LOUIS THIBAULT TO EDGEMEAD TERMINUS. APD2 PHILIPPI EAST - BELLVILLE

DEPART PHILIPPI EAST TERMINUS, VIA NGQWANGI, LEFT NTLOYIYA, LEFT NONDLWANA, LEFT SYMPHONY WAY, GUMFLOWER ROAD, RIGHT STOCK ROAD, LEFT

LANSDOWNE ROAD, RIGHT NEW EISLEBEN ROAD, RIGHT BORCHERDS QUARRY, RIGHT MODDERDAM ROAD, LEFT BELLRAIL ROAD TO BELLVILLE TERMINUS. APD3 BELLVILLE - PHILIPPI EAST

REVERSE OF APD2 BPB4 CAMBRIDGE - NDABENI

DEPART FROM CAMBRIDGE TERMINUS KOEBERG ROAD, THEN ACROSS VOORTREKER ROAD INTO CANNON STREET, LEFT BERKLEY, LEFT AROUND SUNRISE CIRCLE VIA PRESTIGE TO CNR VOORTREKKER ROAD. BPB5 NDABENI - CAMBRIDGE

REVERSE OF BPB4 BRA1 CAPE TOWN - MAITLAND VIA FACTRETON

DEPART FROM GOLDEN ACRE TERMINUS, CAPE TOWN, RIGHT LOWER PLEIN STREET, RIGHT STRAND STREET EXT., NEWMARKET STREET, ALBERT STREET, VOORTREKKER ROAD, LEFT 5TH AVENUE, RIGHT 12TH STREET, RIGHT 6TH AVENUE, LEFT BUNNEY STREET, LEFT 10TH AVENUE, RIGHT GRUMAN STREET, RIGHT FACTRETON AVENUE, LEFT AVRO AVENUE, LEFT WALRUS STREET (KENSINGTON CIVIC CENTRE), RIGHT FACTRETON AVENUE, RIGHT SUNDERLAND STREET, RIGHT LUGMAG AVENUE, RIGHT TYPHOON STREET, LEFT VLIEGTUIG AVENUE, LEFT FACTRETON AVENUE, RIGHT 16TH AVENUE TO MAITLAND TERMINUS. RETURNING VIA 16TH AVENUE, RIGHT DAPPER STREET, LEFT 15TH AVENUE, LEFT VOORTREKKER ROAD, LEFT 16TH AVENUE TO MAITLAND TERMINUS.

BRA0 MAITLAND - CAPE TOWN VIA FACTRETON

REVERSE OF BRA1 BRA6 EPPING IND. - CAPE TOWN (VIA VOORTREKKER ROAD)

DEPART FROM BENBOW AVE. (EPPING IND.) RIGHT GUNNER CIRCLE, RIGHT VIKING LEFT VANGUARD DRIVE, LEFT VOORTREKKER ROAD, RIGHT AROUND SALT RIVER TRAFFIC CIRCLE INTO ALBERT, NEW MARKET AND STRAND STREET EXTENTION TO CAPE TOWN.

BRA7 CAPE TOWN - EPPING IND. (VIA VOORTREKKER ROAD)

REVERSE OF BRA6 BRB3 MAITLAND - CAPE TOWN VIA VOORTREKKER RD

DEPART MAITLAND TERMINUS, VIA 16TH AVENUE, RIGHT AROUND SALT RIVER TRAFFIC CIRCLE ONTO ALBERT ROAD, NEW MARKET, STRAND STREET EXTENTION, LEFT BUITENKANT STREET TO GOLDEN ACRE TERMINUS. BRB8 CAPE TOWN - MAITLAND VIA DURHAM AVE/FACTRETON

DEPART FROM CAPE TOWN (GOLDEN ACRE), LEFT LOWER PLEIN STREET, LEFT DARLING INTO SIR LOWRY, VICTORIA, MAIN, LEFT DURHAM ROAD, RIGHT AROUND SALT RIVER TRAFFIC CIRCLE ONTO VOORTREKKER ROAD, LEFT 5TH AVENUE, RIGHT 12TH STREET, RIGHT 6TH AVENUE, LEFT BUNNEY STREET, LEFT 10TH AVENUE, RIGHT GRUMAN STREET, RIGHT FACTRETON AVENUE, LEFT AVRO AVENUE, LEFT WALRUS STREET (KENSINGTON CIVIC CENTRE), RIGHT FACTRETON AVENUE, RIGHT SUNDERLAND STREET, RIGHT LUGMAG AVENUE, RIGHT TYPHOON STREET, LEFT VLIEGTUIG AVENUE, LEFT FACTRETON AVENUE, RIGHT 16TH AVENUE TO MAITLAND TERMINUS. RETURNING VIA 16TH AVENUE, RIGHT DAPPER STREET, LEFT 15TH AVENUE, LEFT VOORTREKKER ROAD, LEFT 16TH AVENUE THEN VIA NORMAL ROUTE IN REVERSE DIRECTION TO CAPE TOWN.

BSA2 CAPE TOWN - FRESNAYE (VIA HIGH LEVEL ROAD)

DEPART FROM CAPE TOWN (GOLDEN ACRE TERMINUS), LEFT LOWER PLEIN STREET, RIGHT DARLING STREET, RIGHT ADDERLEY STREET, LEFT STRAND STREET, RIGHT BREE STREET, LEFT STRAND STREET ONTO HIGH LEVEL ROAD, RIGHT AVENUE DE FRESNAYE TO FRESNAYE TERMINUS.

BSA3 FRESNAYE - CAPE TOWN (VIA HIGH LEVEL ROAD)

**REVERSE OF BSA2** BSA5 FRESNAYE - CAPE TOWN (VIA OCEAN VIEW DRIVE) DEPART FROM AVENUE DE FRESNAYE, RIGHT AVENUE LE SEUER, RIGHT AVENUE NORMANDIE, LEFT OCEAN VIEW DRIVE, LEFT BEN NEVIS, RIGHT HIGH LEVEL, STRAND STREET, RIGHT ADDERLEY STREET, LEFT STRAND STREET EXTENTION, RIGHT BUITENKANT STREET, TO GOLDEN ACRE TERMINUS (CAPE TOWN). BSA4 CAPE TOWN - FRESNAYE (VIA OCEAN VIEW DRIVE) \_\_\_\_\_ **REVERSE OF BSA5** BXA4 HANOVER PARK - CAPE TOWN VIA MOUNTVIEW/MOWBRAY DEPART FROM HANOVER PARK TERMINUS, LEFT SURRAN RD, RIGHT HANOVER PARK AVE, BELLMORE AVE, LEFT REPULSE RD, RIGHT JOHNSON RD, LEFT KLIPFONTEIN RD, DURBAN ROAD (VIA MOWBRAY) RIGHT MAIN ROAD, VICTORIA ROAD, SIR LOWRY ROAD, DARLING STREET, RIGHT BUITENKANT STREET, LEFT TO CAPE TOWN. BXA5 CAPE TOWN - HANOVER PARK VIA MOWBRAY/MOUNTVIEW **REVERSE OF BXA4** CBA0 HANOVER PARK - MOWBRAY VIA BELGRAVIA ROAD DEPART HANOVER PARK TERMINUS, LEFT SURRAN ROAD, RIGHT HANOVER PARK AVENUE, LEFT TURFHALL ROAD, RIGHT BELGRAVIA ROAD, LEFT KLIPFONTEIN ROAD, DURBAN ROAD TO MOWBRAY TERMINUS. CBA1 MOWBRAY - HANOVER PARK VIA BELGRAVIA ROAD **REVERSE OF CBA0** CBB0 HANOVER PARK - TOLLGATE (WOODSTOCK) VIA FREEWAY HANOVER PARK TERMINUS VIA SURRAN RD, RIGHT HANOVER PARK AVE, LEFT TURFHALL RD, RIGHT BELGRAVIA RD, LEFT KLIPFONTEIN RD, RIGHT JAN SMUTS DRIVE, LEFT SETTLERS WAY, RIGHT VIA MAIN RD TO TOLLGATE DEPOT. CBB1 TOLLGATE (WOODSTOCK) - HANOVER PARK VIA FREEWAY **REVERSE OF CBB0** CBC0 HANOVER PARK - CAPE TOWN VIA BELGRAVIA/MOWBRAY DEPART HANOVER PARK TERMINUS, LEFT SURRAN ROAD, RIGHT HANOVER PARK AVENUE, LEFT TURFHALL ROAD, RIGHT BELGRAVIA ROAD, LEFT KLIPFONTEIN ROAD, DURBAN ROAD (VIA MOWBRAY TERMINUS) RIGHT MAIN RD, RIGHT RUSSELL STREET, LEFT NEWMARKET STREET, STRAND STREET EXTENSION, LEFT LOWER BUITENKANT STREET, RIGHT INTO GOLDEN ACRE TERMINUS, CAPE TOWN. CBC1 CAPE TOWN - HANOVER PARK VIA FREEWAY REVERSE OF CBCO CCA0 CAPE TOWN - CENTURY CITY DEPART GOLDEN ACRE, (CAPE TOWN) RIGHT LOWER PLEIN STREET, RIGHT STRAND, NEW MARKET, ALBERT ROAD, (SALT RIVER), LEFT VOORTREKKER ROAD, LEFT KOEBERG ROAD, RIGHT BOSMANDAM ROAD, RIGHT RATANGA, LEFT AROUND CENTURY BLVD TO CENTURY CITY TERMINUS. RETURNING VIA ABOVE ROUTE IN REVERSE DIRECTION TO CAPE TOWN. CCA1 CENTURY CITY - CAPE TOWN REVERSE OF CCA0 CHA1 HANOVER PARK - KILLARNEY

DEPART HANOVER PARK TERMINUS, RIGHT SURRAN ROAD, RIGHT STONELANDS ROAD, LEFT LONEDOWN ROAD, LEFT VANGUARD DRIVE, N7, LEFT BOSMANDAM DRIVE, RIGHT MONTAGUE DRIVE, RIGHT KOEBERG ROAD TO KILLARNEY TERMINUS. CHA0 KILLARNEY - HANOVER PARK BOSMANSDAM DRIVE, RIGHT N7, ONTO VANGUARD DRIVE, RIGHT TURFHALL ROAD, LEFT NEWFIELDS AVENUE, RIGHT LODEWYK STREET, LEFT SURRAN ROAD TO HANOVER PARK TERMINUS.

CHB2 HANOVER PARK - DU NOON VIA KILLARNEY GARDENS

DEPART HANOVER PARK TERMINUS, RIGHT SURRAN ROAD, RIGHT STONELANDS ROAD, LEFT LONEDOWN ROAD, LEFT VANGUARD DRIVE, N7, LEFT BOSMANDAM DRIVE, RIGHT MONTAGUE DRIVE, RIGHT KOEBERG ROAD (VIA KILLARNEY TERMINUS). POTTSDAM ROAD, RIGHT AROUND KILLARNEY ROAD (KILLARNEY GARDENS), TURN RIGHT INTO POTSDAM ROAD TO CNR NKUNKWANA ROAD (DU NOON) RETURNING VIA ABOVE ROUTE IN REVERSE DIRECTION TO HANOVER PARK.

CMB2 CAPE TOWN - HOUT BAY BEACH - HOUT BAY HARBOUR

DEPART GOLDEN ACRE, CAPE TOWN, LEFT LOWER PLEIN STREET, RIGHT DARLING ROAD, RIGHT ADDERLEY STREET, LEFT VAN RIEBEECK STREET INTO SOMERSET ROAD, MAIN ROAD, (VIA GREEN POINT), THREE ANCHOR BAY, REGENT ROAD, (SEA POINT), LEFT QUEENS, RIGHT VICTORIA ROAD, LEFT PRINCESS ROAD, RIGHT HOUT BAY MAIN ROAD (VIA HOUT BAY BEACH) RETURN TO PRINCESS ROAD, LEFT VICTORIA ROAD, RIGHT VIA HARBOUR ROAD TO HOUT BAY HARBOUR. CMB3 HOUT BAY HARBOUR - HOUT BAY BEACH - CAPE TOWN

REVERSE OF CMB2 CWA1 MOWBRAY - KIRSTENBOSCH

DEPART MOWBRAY TERMINUS, RIGHT ST.PETERS ROAD, LEFT MAIN ROAD, RIGHT DEAN ROAD, LEFT NEWLANDS AVENUE, LEFT PARADISE ROAD, RIGHT EDINBURGH DRIVE, RIGHT BISHOPSCOURT DRIVE, RIGHT KIRSTENBOSCH DRIVE, LEFT RHODES DRIVE TO KIRSTENBOSCH GARDENS. CWA0 KIRSTENBOSCH - MOWBRAY

REVERSE OF CWA1 CWA2 CAPE TOWN - KIRSTENBOSCH VIA MOWBRAY

\_\_\_\_\_

DEPART GOLDEN ACRE TERMINUS, CAPE TOWN, VIA LOWER PLEIN STREET, LEFT MAIN ROAD, LEFT STATION ROAD TO MOWBRAY TERMINUS. RETURNING FROM MOWBRAY VIA ST. PETERS ROAD, LEFT MAIN ROAD, RIGHT DEAN ROAD, LEFT NEWLANDS AVENUE, LEFT PARADISE ROAD, RIGHT EDINBURGH DRIVE, RIGHT BISHOPSCOURT DRIVE, RIGHT KIRSTENBOSCH DRIVE, LEFT RHODES DRIVE TO KIRSTENBOSCH GARDENS. CWA3 KIRSTENBOSCH - CAPE TOWN VIA MOWBRAY

REVERSE OF CWA2 DAA1 CAPE TOWN - KILLARNEY

DEPART FROM GOLDEN ACRE TERMINUS, CAPE TOWN, RIGHT LOWER PLEIN STREET, RIGHT STRAND STREET EXTENSION, NEW MARKET STREET, ALBERT RD, LEFT VOORTREKKER RD, LEFT VIA KOEBERG RD TO KILLARNEY. RETURN VIA ABOVE ROUTE IN REVERSE DIRECTION TO CAPE TOWN. DAA0 KILLARNEY - CAPE TOWN

REVERSE OF DAA1 DAA3 CAPE TOWN - CAMBRIDGE

GOLDEN ACRE (CAPE TOWN), RIGHT LOWER PLEIN STREET, RIGHT STRAND STREET EXTENSION, NEW MARKET STREET, ALBERT RD, LEFT VOORTREKKER RD, LEFT KOEBERG RD TO CAMBRIDGE. DAA2 CAMBRIDGE - CAPE TOWN

-----

230 No. 41174

**REVERSE OF DAA3** DAA5 SALT RIVER MARKET - KILLARNEY

DEPART FROM SALT RIVER MARKET VIA VOORTREKKER RD, LEFT KOEBERG RD TO KILLARNEY.

DAA4 KILLARNEY - SALT RIVER MARKET

**REVERSE OF DAA5** DAA7 SALTRIVER - CAMBRIDGE

DEPART FROM SALT RIVER MARKET VIA VOORTREKKER RD, LEFT KOEBERG RD, TO CAMBRIDGE TERMINUS. DAA6 CAMBRIDGE - SALT RIVER

**REVERSE OF DAA7** DAA9 CAPE TOWN - KILLARNEY VIA MONTAGUE GARDENS

DEPART FROM GOLDEN ACRE TERMINUS IN CAPE TOWN, THEN RIGHT LOWER PLEIN STREET, RIGHT STRAND STREET EXTENSION, NEW MARKET STREET, ALBERT RD, LEFT VOORTREKKER RD, LEFT KOEBERG RD, RIGHT BOSMANSDAM RD, LEFT MONTAGUE DRIVE, RIGHT KOEBERG RD TO KILLARNEY. DAA8 KILLARNEY - CAPE TOWN VIA MONTAGUE GARDENS

REVERSE OF DAA9 DAB3 CAPE TOWN - MONTAGUE GARDENS

DEPART FROM GOLDEN ACRE, CAPE TOWN, RIGHT LOWER PLEIN STREET, RIGHT STRAND STREET EXTENSION, NEWMARKET STREET, ALBERT RD, LEFT VOORTREKKER RD, LEFT KOEBERG RD, RIGHT BOSMANSDAM RD, LEFT MONTAGUE DRIVE TO MONTAGUE GARDENS. RETURN VIA ABOVE ROUTE IN REVERSE DIRECTION TO STRAND STREET EXTENSION, LEFT LOWER BUITENKANT STREET TO GOLDEN ACRE. DAB2 MONTAGUE GARDENS - CAPE TOWN

**REVERSE OF DAB3** DAB9 CAPE TOWN VIA FREEWAY - CAMBRIDGE

DEPART FROM GOLDEN ACRE TERMINUS (CAPE TOWN), LEFT PLEIN STREET, RIGHT DARLING STREET, RIGHT ADDERLEY STREET, HEERENGRACHT, RIGHT HERTZOG BOULEVARD, LEFT OSWALD PIROW, RIGHT TABLE BAY BOULEVARD, N1, LEFT KOEBERG ROAD TO CAMBRIDGE TERMINUS.

DAB8 CAMBRIDGE VIA FREEWAY - CAPE TOWN

**REVERSE OF DAB9** DAC3 CAPE TOWN - KILLARNEY VIA MARINE DRIVE/TABLE VIEW

DEPART GOLDEN ACRE, LEFT PLEIN STREET, RIGHT DARLING STREET, RIGHT ADDERLEY STREET INTO HEERENGRACHT, RIGHT HERTZOG BOULEVARD, LEFT OSWALD PIROW, RIGHT TABLE BAY BOULEVARD, LEFT MARINE DRIVE ONTO OTTO DU PLESSIS DRIVE, WEST COAST ROAD, RIGHT BLAAUWBERG ROAD (VIA TABLE VIEW CENTRE), RIGHT KOEBERG ROAD TO KILLARNEY TERMINUS. RETURN VIA ABOVE ROUTE IN REVERSE DIRECTION TO STRAND STREET EXTENTION, LEFT LOWER-BUITENKANT STREET TO GOLDEN ACRE TERMINUS, CAPE TOWN. DAC2 KILLARNEY - CAPE TOWN VIA TABLE VIEV/MARINE DRIVE

REVERSE OF DAC3 DAE4 1ST STOP (FORESHORE) VIA MARINE DRIVE/TABLE VIEW - KILLARNEY

DEPART FROM 1ST STOP FORESHORE, HEERENGRACHT, RIGHT HERTZOG BLVD, LEFT OSWALD PIROW, RIGHT N1, LEFT MARINE DRIVE, RIGHT BLAAUWBERG ROAD, (VIA TABLE VIEW), RIGHT KOEBERG ROAD TO KILLARNEY TERMINUS. DAG6 SALT RIVER MARKET - DOLPHIN BEACH

DEPART FROM SALT RIVER MARKET VIA VOORTREKKER RD, LEFT KOEBERG RD (VIA KILLARNEY TERMINUS), RETURN TO KOEBERG ROAD, RIGHT BLAAUWBERG ROAD, LEFT WESTCOAST ROAD, RIGHT MARINE DRIVE TO DOLPHIN BEACH TERMINUS. DAH0 SUMMER GREENS - CAPE TOWN VIA KOEBERG RD/CAMBRIDGE

\_\_\_\_\_

DEPART FROM 7TH ELEVEN SUPERMARKET (SUMMER GREENS TERMINUS) VIA SUMMER GREENS DRIVE, THEN TURN RIGHT ONTO STATION ROAD, RIGHT BLACKSMITH ROAD, RIGHT SOLDIER AVENUE, LEFT SUMMER GREEN DRIVE, LEFT BOSMANDAM DRIVE, LEFT KOEBERG ROAD, RIGHT VOORTREKKER ROAD, RIGHT AROUND SALT RIVER CIRCLE INTO ALBERT ROAD, NEW MARKET, STRAND STREET EXTENTION, LEFT BUITENKANT TO GOLDEN ACRE TERMINUS (CAPE TOWN). DAH3 DOLPHIN BEACH - KILLARNEY

\_\_\_\_\_

DEPART FROM PROTEA DOLPHIN BEACH TERMINUS VIA MARINE DRIVE, RIGHT BLAAUWBERG ROAD, LEFT KOEBERG ROAD TO KILLARNEY TERMINUS. DAK0 CAPE TOWN VIA KILLARNEY - BLAAUWBERG

CAPE TOWN (GOLDEN ACRE TERMINUS), RIGHT LOWER PLEIN STREET, RIGHT STRAND STREET EXTENSION, NEW MARKET STREET, ALBERT RD, LEFT VOORTREKKER RD, LEFT KOEBERG RD, VIA KILLARNEY, LEFT VIA BLAAUWBERG ROAD TO BLAAUWBERG MALL.

DAK1 BLAAUWBERG - CAPE TOWN VIA KILLARNEY

REVERSE OF DAK0

DAK2 SUMMERGREENS - CAPE TOWN VIA KOEBERG RD/CAMBRIDGE

DEPART FROM 7TH ELEVEN SUPERMARKET (SUMMER GREENS TERMINUS) VIA SUMMER GREENS DRIVE, THEN TURN RIGHT ONTO STATION ROAD, RIGHT BLACKSMITH ROAD, RIGHT SOLDIER AVENUE, LEFT SUMMER GREENS DRIVE, LEFT BOSMANDAM DRIVE, LEFT KOEBERG ROAD, RIGHT VOORTREKKER ROAD, RIGHT AROUND SALT RIVER CIRCLE INTO ALBERT ROAD, NEW MARKET STREET,

STRAND STREET EXTENTION, LEFT BUITENKANT TO GOLDEN ACRE TERMINUS (CAPE TOWN).

DAK6 DUNOON - CAPE TOWN VIA KILLARNEY

DEPART FROM DU NOON TERMINUS, (ON POTSDAM RD.) VIA POTSDAM ROAD, KILLARNEY, KOEBERG ROAD, RIGHT VOORTREKKER ROAD, RIGHT AROUND SALT RIVER CIRCLE INTO ALBERT ROAD, NEW MARKET, STRAND STREET EXTENTION LEFT BUITENKANT STREET TO GOLDEN ACRE TERMINUS.

DAK8 - CAPE TOWN - KILLARNEY GARDENS VIA MONTAGUE GARDENS

DEPART FROM GOLDEN ACRE TERMINUS IN CAPE TOWN, THEN RIGHT LOWER PLEIN STREET, RIGHT STRAND STREET EXTENSION, NEW MARKET STREET, ALBERT ROAD, LEFT VOORTREKKER ROAD, LEFT KOEBERG ROAD, RIGHT BOSMANSDAM ROAD, LEFT MONTAGUE DRIVE, RIGHT KOEBERG ROAD, KILLARNEY TERMINUS, POTSDAM ROAD, RIGHT AROUND KILLARNEY ROAD (KILLARNEY GARDENS) TO CORNER OF POTSDAM ROAD. DAL0 KILLARNEY GARDENS - CAPE TOWN VIA KILLARNEY

DEPART FROM CNR POTTSDAM & KILLARNEY ROAD, THEN RIGHT AROUND KILLARNEY ROAD (KILLARNEY GARDENS), THEN LEFT KOEBERG ROAD, (VIA KILLARNEY TERMINUS) KOEBERG ROAD, RIGHT VOORTREKKER ROAD, RIGHT AROUND SALT RIVER CIRCLE INTO ALBERT ROAD, NEW MARKET, STRAND STREET EXTENTION LEFT BUITENKANT STREET TO GOLDEN ACRE TERMINUS.

DTF9 KOEBERG POWER STN - CAPE TOWN VIA MELKBOS/BLOUBERG/KILLARNEY

DEPART FROM KOEBERG POWER STATION TERMINUS CONTINUE TOWARDS WESTCOAST ROAD, THEN RIGHT WESTCOAST ROAD, THEN RIGHT WESTCOAST ACCESS ROAD, LEFT NAPOLEON ROAD, (DUYNEFONTEIN), LEFT ATLANTIS ROAD, RIGHT OU SKIP PAD, LEFT DUNKER ROAD, LEFT CHARLES HOFFE ROAD, RIGHT OU SKIP PAD, (MELKBOSSTRAND), RIGHT ELEVENTH, LEFT MOSTERT, LEFT 6TH AVENUE, OTTO DU PLESSIS, MARINE DRIVE, THEN LEFT BLAAUWBERG ROAD, (TABLE VIEW), THEN LEFT VIA KOEBERG ROAD (VIA KILLARNEY TERMINUS), FROM KILLARNEY TERMINUS TURN RIGHT INTO KOEBERG ROAD, THEN RIGHT VOORTREKKER ROAD, RIGHT ALBERT ROAD, NEWMARKET STREET, STRAND STREET, LEFT LOWER PLEIN STREET, LEFT VIA BUITENKANT STREET TO GOLDEN ACRE TERMINUS.

MELKBOS DTF8 CAPE TOWN - KOEBERG POWER STN VIA KILLARNEY/BLOUBERG

**REVERSE OF DTF9** 

DTG0 CAPE TOWN - KOEBERG POWER STN. VIA KILLARNEY/BLOUBERG/MELKBOS

DEPART GOLDEN ACRE TERMINUS, (CAPE TOWN) RIGHT LOWER PLEIN STREET, RIGHT STRAND STREET EXTENTION, NEW MARKET STREET, ALBERT ROAD, LEFT VOORTREKKER ROAD, LEFT KOEBERG ROAD VIA KILLARNEY, LEFT BLAAUWBERG ROAD, RIGHT, THEN BEACH ROAD, VIA OTTO DU PLESSIS DRIVE, (VIA BLOUBERG), LEFT SIXTH AVENUE (MELKBOS), RIGHT MOSTERT, RIGHT ELEVENTH, LEFT OTTO DU PLESSIS, OU SKIP PAD, LEFT CHARLES HOFFE, RIGHT DUNKER, RIGHT OU SKIP PAD, LEFT ATLANTIS, NAPOLEON (DUYNEFONTEIN), LEFT WESTCOAST ACCESS, LEFT WEST COAST ROAD, LEFT VIA KOEBERG POWER STN. (ACCESS ROAD) TO KOEBERG POWER STN. DUA0 MAMRE - MONTAGUE GARDENS VIA KILLARNEY

DEPART FROM CNR OLD DARLING VIA SILVERSTROOM ROAD, RIGHT PARADISE ROAD, RIGHT ENON ROAD, LEFT MAMRE MAIN ROAD, RIGHT OLD DARLING ROAD, RIGHT DASSENBERG DRIVE, WESTCOAST ROAD, LEFT BLAAUWBERG ROAD, (VIA KILLARNEY), RIGHT KOEBERG ROAD, LEFT VIA MONTAGUE DRIVE TO MONTAGUE GARDENS. DUB5 MONTAGUE GARDENS - MAMRE VIA KILLARNEY/MELKBOS

DEPART FROM MONTAGUE GARDENS VIA MONTAGUE DRIVE, RIGHT KOEBERG ROAD (VIA KILLARNEY), RIGHT BLAAUWBERG ROAD, RIGHT WESTCOAST ROAD, LEFT MELKBOSSTRAND, OTTO DU PLESSIS, (MELKBOS), LEFT OU SKIP PAD, RIGHT ATLANTIS ROAD, RIGHT AROUND NAPOLEON, RIGHT WESTCOAST ACCESS, LEFT WESTCOAST ROAD, DASSENBERG DRIVE, OLD MAMRE DARLING ROAD, LEFT MAMRE MAIN ROAD TO MAMRE TERMINUS.

DXB7 TOLLGATE - RETREAT VIA MAIN ROAD

DEPART FROM TOLLGATE DEPOT (WOODSTOCK) LEFT SIR LOWRY ROAD, VICTORIA ROAD, MAIN ROAD, LEFT STATION ROAD TO RETREAT TERMINUS. DXC1 CAPE TOWN VIA MAIN ROAD/GROOTE SCHUUR HOSP. - RETREAT

GOLDEN ACRE TERMINUS, (CAPE TOWN) LEFT PLEIN STREET, LEFT DARLING STREET, SIR LOWRY ROAD, VICTORIA ROAD, MAIN ROAD, RIGHT GROOTE SCHUUR DRIVE (VIA G.S.HOSPITAL), RETURN RIGHT ONTO MAIN ROAD, THEN LEFT VIA STATION ROAD TO RETREAT TERMINUS.

DXC0 RETREAT - CAPE TOWN VIA GROOTE SCHUUR HOSP./MAIN ROAD

REVERSE OF DXC1 DXC3 CAPE TOWN - RETREAT VIA MAIN ROAD

GOLDEN ACRE TERMINUS, (CAPE TOWN) LEFT PLEIN STREET, LEFT DARLING STREET, SIR LOWRY ROAD, VICTORIA ROAD, MAIN ROAD, LEFT VIA STATION ROAD TO RETREAT TERMINUS.

DXC2 RETREAT - CAPE TOWN VIA MAIN ROAD

REVERSE OF DXC3 DYA2 PELLA VIA KILLARNEY/MAIN ROAD - CAPE TOWN

DEPART PELLA TERMINUS VIA PELLA ROAD, LEFT OLD MAMRE/DARLING ROAD, DASSENBERG DRIVE, WESCOAST ROAD, LEFT BLAAUWBERG ROAD, VIA KILLARNEY KOEBERG ROAD, RIGHT VOORTREKKER ROAD, RIGHT AROUND SALT RIVER TRAFFIC INTO DURHAM ROAD, RIGHT MAIN ROAD, RIGHT BUITENKANT STREET TO GOLDEN ACRE TERMINUS, CAPE TOWN. DYB0 CAPE TOWN VIA KILLARNEY/ATLANTIS - MAMRE

DIDUCAPE IOWIN VIA KILLARINE I/AI

DEPART GOLDEN ACRE TERMINUS, (CAPE TOWN) RIGHT LOWER PLEIN STREET, RIGHT STRAND STREET EXTENTION, NEW MARKET STREET, ALBERT ROAD, LEFT VOORTREKKER ROAD, LEFT KOEBERG ROAD VIA KILLARNEY, LEFT BLAAUWBERG ROAD, RIGHT WESTCOAST ROAD, DASSENBERG DRIVE, RIGHT CHAREL UYS, (ATLANTIS) RIGHT KERRIA, LEFT GARDENIA, THEN OVER CHAREL UYS ONTO

GARDENIA, GROSVENOR, RIGHT PALMER, LEFT MEERMIN, RIGHT REYGERSDAL, LEFT CHAREL UYS, LEFT SAMPSON, RIGHT ANNA, RIGHT GROSVENOR, LEFT HERMES, RIGHT DASSENBERG DRIVE, VIA R304, OLD MAMRE DARLING ROAD, LEFT SILVERSTROOM, RIGHT PARADISE ROAD, RIGHT ENON, LEFT MAMRE MAIN ROAD TO MAMRE TERMINUS. DYB1 MAMRE VIA WESTCOAST ROAD/MARINE DRIVE - CAPE TOWN

DEPART FROM CNR OLD DARLING VIA SILVERSTROOM ROAD, RIGHT PARADISE ROAD, RIGHT ENON ROAD, LEFT MAMRE MAIN ROAD, RIGHT OLD DARLING ROAD, RIGHT DASSENBERG DRIVE, WESTCOAST ROAD, MARINE DRIVE, N1 LEFT LOWER CHURCH, RIGHT ALBERT ROAD, NEW MARKET STREET EXTENTION, LEFT BUITENKANT STREET, RIGHT TO GOLDEN ACRE TERMINUS,

CAPE TOWN.

DYC6 PELLA VIA KILLARNEY - MONTAGUE GARDENS

DEPART PELLA TERMINUS VIA PELLA ROAD, LEFT OLD MAMRE/DARLING ROAD, DASSENBERG DRIVE, WESCOAST ROAD, LEFT BLAAUWBERG ROAD, VIA KILLARNEY RIGHT KOEBERG ROAD, LEFT VIA MONTAGUE DRIVE TO MONTAGUE GARDENS. DYD4 PELLA VIA KILLARNEY/ALBERT RD - CAPE TOWN ACRE TERMINUS (CAPE TOWN).

DEPART PELLA TERMINUS VIA PELLA ROAD, LEFT OLD MAMRE/DARLING ROAD, DASSENBERG DRIVE, WESTCOAST ROAD, LEFT BLAAUWBERG ROAD, VIA KILLARNEY KOEBERG ROAD, RIGHT VOORTREKKER ROAD, RIGHT AROUND SALT RIVER TRAFFIC CIRCLE INTO ALBERT ROAD, NEW MARKET, LEFT BUITENKANT STREET TO GOLDEN ACRE TERMINUS, CAPE TOWN.

DYE6 MAMRE - CAPE TOWN VIA PELLA/KILLARNEY

DEPART FROM CNR OLD DARLING VIA SILVERSTROOM ROAD, RIGHT PARADISE ROAD, RIGHT ENON ROAD, LEFT MAMRE MAIN ROAD, RIGHT OLD DARLING ROAD, LEFT PELLA ROAD TO PELLA TERMINUS, RETURN VIA PELLA ROAD, LEFT LEFT OLD DARLING ROAD, DASSENBERG DRIVE, WESTCOAST ROAD LEFT BLAAUWBERG, RIGHT KOEBERG ROAD, RIGHT VOORTREKKER ROAD, RIGHT ALBERT ROAD, NEW MARKET STREET, STRAND STREET, LEFT BUITENKANT STREET

DYE7 CAPE TOWN - MAMRE VIA KILLARNEY/PELLA

**REVERSE OF DYE6** 

DYE8 PELLA - CAPE TOWN (VIA MAMRE/ATLANTIS/KILLARNEY)

DEPART FROM PELLA TERMINUS VIA PELLA ROAD, THEN RIGHT OLD DARLING ROAD, LEFT SILVERSTROOM ROAD, RIGHT PARADISE ROAD, RIGHT ENON ROAD, LEFT MAMRE MAIN ROAD, RIGHT OLD DARLING ROAD, VIA R304, CHAREL UYS DRIVE, LEFT, WESTCOAST ROAD LEFT BLAAUWBERG, RIGHT KOEBERG ROAD, RIGHT VOORTREKKER ROAD, RIGHT ALBERT ROAD, NEW MARKET STREET, STRAND STREET, LEFT BUITENKANT STREET TO GOLDEN ACRE (CAPE TOWN).

DYF0 CAPE TOWN VIA M/GARDENS/KILLARNEY/ATLANTIS - MAMRE

DEPART GOLDEN ACRE TERMINUS, (CAPE TOWN) RIGHT LOWER PLEIN STREET, RIGHT STRAND STREET EXTENTION, NEW MARKET STREET, ALBERT ROAD, LEFT VOORTREKKER ROAD, LEFT KOEBERG ROAD, RIGHT BOSMANDAM ROAD, LEFT MONTAGUE DRIVE, RIGHT KOEBERG ROAD (VIA KILLARNEY), RIGHT BLAAUWBERG ROAD, RIGHT WESTCOAST ROAD, DASSENBERG DRIVE, RIGHT CHAREL UYS, (ATLANTIS) VIA R304, OLD DARLING ROAD, LEFT LEFT SILVERSTROOM, RIGHT PARADISE ROAD, RIGHT ENON, LEFT MAMRE MAIN ROAD TO MAMRE TERMINUS. DYF2 MAMRE - ATLANTIS VIA ATLANTIS INDUSTRIA

DEPART FROM CNR OLD DARLING VIA SILVERSTROOM ROAD, RIGHT PARADISE ROAD, RIGHT ENON ROAD, LEFT MAMRE MAIN ROAD, RIGHT OLD DARLING ROAD, R304, VIA (ATLANTIS) CHAREL UYS DRIVE, RIGHT CHRISTOPER STARKE (ATLANTIS INDUSTRIA), LEFT VIA JOHN VAN NIEKERK TO CORNER OF CHAREL UYS DRIVE.

# DYF4 KILLARNEY - MAMRE VIA PELLA

DEPART FROM KILLARNEY TERMINUS, RIGHT BLAAUWBERG ROAD, RIGHT WESTCOAST ROAD, DASSENBERG DRIVE, OLD MAMRE/DARLING ROAD VIA PELLA TERMINUS RETURN VIA PELLA ROAD, RIGHT INTO OLD MAMRE/DARLING ROAD, LEFT SILVERSTROOM, RIGHT PARADISE ROAD, RIGHT ENON, LEFT MAMRE MAIN ROAD TO MAMRE TERMINUS. DYF6 MAMRE - CAPE TOWN VIA KILLARNEY/PAARDEN EILAND/WOODSTOCK

DEPART FROM CNR OLD DARLING VIA SILVERSTROOM ROAD, RIGHT PARADISE ROAD, RIGHT ENON ROAD, LEFT MAMRE MAIN ROAD, RIGHT OLD DARLING ROAD, DASSENBERG DRIVE, WESTCOAST ROAD, LEFT BLAAUWBERG ROAD, (TO KILLARNEY) RIGHT KOEBERG ROAD, RIGHT SECTION ROAD (PAARDEN EILAND), LEFT CARLISLE, RIGHT PAARDEN EILAND DRIVE,

LEFT MARINE DRIVE, N1, LEFT LOWER CHURCH, OVER WOODSTOCK BRIDGE, LEFT ALBERT ROAD, RIGHT AROUND SALT RIVER TRAFFIC CIRCLE ONTO DURHAM ROAD, RIGHT MAIN ROAD, RIGHT VIA BUITENKANT STREET TO GOLDEN ACRE. DYF8 MAMRE - CAPE TOWN VIA ATLANTIS/KILLARNEY

DEPART FROM CNR OLD DARLING VIA SILVERSTROOM ROAD, RIGHT PARADISE ROAD, RIGHT ENON ROAD, LEFT MAMRE MAIN ROAD, RIGHT OLD DARLING ROAD, R304, VIA (ATLANTIS) CHAREL UYS DRIVE, LEFT, WESTCOAST ROAD LEFT BLAAUWBERG, RIGHT KOEBERG ROAD, RIGHT VOORTREKKER ROAD, RIGHT ALBERT ROAD, NEW MARKET STREET, STRAND STREET, LEFT BUITENKANT STREET TO GOLDEN ACRE (CAPE TOWN). DYGO CAPE TOWN VIA KILLARNEY/ATLANTIS/PELLA - MAMRE

DEPART GOLDEN ACRE TERMINUS, (CAPE TOWN) RIGHT LOWER PLEIN STREET, RIGHT STRAND STREET EXTENTION, NEW MARKET STREET, ALBERT ROAD, LEFT VOORTREKKER ROAD, LEFT KOEBERG ROAD VIA KILLARNEY, LEFT BLAAUWBERG ROAD, LEFT WESTCOAST ROAD, DASSENBERG DRIVE, RIGHT CHAREL UYS, (ATLANTIS) VIA R304, OLD MAMRE DARLING ROAD, THEN RIGHT PELLA MAIN ROAD TO PELLA TERMINUS. RETURN VIA PELLA ROAD, RIGHT INTO

OLD MAMRE/DARLING ROAD, LEFT SILVERSTROOM, RIGHT PARADISE ROAD, RIGHT ENON, LEFT MAMRE MAIN ROAD TO MAMRE TERMINUS LEFT MAMRE MAIN ROAD TO MAMRE TERMINUS.

DYG2 ATLANTIS IND - MAMRE VIA PELLA

DEPART FROM FROM CNR CHAREL UYS DRIVE, RIGHT VIA JOHN VAN NIEKERK (ATLANTIS IND), RIGHT CHRISTOPHER STARKE, LEFT CHAREL UYS, VIA R304, OLD MAMRE/ DARLING ROAD VIA PELLA TERMINUS RETURN VIA PELLA ROAD, RIGHT INTO OLD MAMRE/DARLING ROAD, LEFT SILVERSTROOM, RIGHT PARADISE ROAD, RIGHT ENON, LEFT MAMRE MAIN ROAD TO MAMRE TERMINUS. DYG4 A.D.E. (ATLANTIS IND) - MAMRE VIA PELLA

DEPART FROM A.D.E. FACTORY VIA WILLIAM GOURLEY, LEFT NEIL HARE, LEFT JOH VAN NIEKERK, THEN OVER CHAREL UYS DRIVE INTO JOHN VAN NIEKERK, THEN RIGHT CHRISTOPHER STARKE, LEFT CHAREL UYS DRIVE, VIA R304, OLD MAMRE/DARLING ROAD VIA PELLA TERMINUS RETURN VIA PELLA ROAD, RIGHT INTO OLD MAMRE/DARLING ROAD, LEFT SILVERSTROOM, RIGHT PARADISE ROAD, RIGHT ENON, LEFT MAMRE MAIN ROAD TO MAMRE TERMINUS.

DYG6 CAPE TOWN - MAMRE VIA MAIN RD/DURHAM RD/KILLARNEY/PELLA

DEPART FROM GOLDEN ACRE TERMINUS, CAPE TOWN, LEFT LOWER PLEIN STREET, LEFT DARLING STREET, SIR LOWRY ROAD, VICTORIA ROAD, MAIN ROAD, LEFT DURHAM ROAD, RIGHT VOORTREKKER ROAD, LEFT KOEBERG ROAD, (VIA KILLARNEY) RIGHT BLAAUWBERG ROAD RIGHT WESTCOAST ROAD, DASSENBERG DRIVE, OLD MAMRE/DARLING ROAD, LEFT SILVERSTROOM, RIGHT PARADISE ROAD, RIGHT ENON, LEFT MAMRE MAIN ROAD TO MAMRE TERMINUS

DYG8 CAPE TOWN - MAMRE VIA WOODSTOCK/MARINE DR/WESTCOAST RD

DEPART FROM CAPE TOWN (GOLDEN ACRE TERMINUS), RIGHT PLEIN STREET, RIGHT STRAND STREET EXTENTION, NEW MARKET STREET, LEFT OVER WOODSTOCK BRIDGE, RIGHT TABLE BAY BOULEVARD, LEFT MARINE DRIVE, WESTCOAST ROAD, DASSENBERG DRIVE, LEFT OLD MAMRE/DARLING ROAD, LEFT SILVERSTROOM, RIGHT PARADISE ROAD, RIGHT ENON, LEFT OLD MAMRE/DARLING ROAD, LEFT MAMRE MAIN ROAD TO MAMRE TERMINUS.

DYH0 KOEBERG STN. - MAMRE VIA ATLANTIS

DEPART FROM KOEBERG STATION VIA VOORTREKKER ROAD, LEFT WINGFIELD ROAD, N7, LEFT PHILADELPHIA ROAD, RIGHT R304, REYGERSDAL, THEN RIGHT R304 (ATLANTIS), VIA OLD MAMRE/DARLING ROAD, PELLA TERMINUS RETURN VIA PELLA ROAD, RIGHT INTO OLD MAMRE/DARLING ROAD, LEFT SILVERSTROOM, RIGHT PARADISE ROAD, RIGHT ENON, LEFT MAMRE MAIN ROAD TO MAMRE TERMINUS. DYH1 MAMRE - CAPE TOWN VIA ATLANTIS/N7/VOORTREKKER RD

DEPART FROM CNR OLD DARLING VIA SILVERSTROOM ROAD, RIGHT PARADISE ROAD, RIGHT ENON ROAD, LEFT MAMRE MAIN ROAD, RIGHT OLD DARLING ROAD, R304, VIA (ATLANTIS) CHAREL UYS DRIVE, RIGHT CHRISTOPER STARKE (ATLANTIS INDUSTRIA), LEFT VIA JOHN VAN NIEKERK TO CORNER OF CHAREL UYS DRIVE, LEFT KERRIA AVENUE, RIGHT REYGERSDAL,

LEFT PHILADELPHIA, RIGHT N7, WINGFIELD, VANGUARD DR., RIGHT VOORTREKKER ROAD, RIGHT AROUND SALT RIVER TRAFFIC CIRCLE ONTO ALBERT ROAD, NEW MARKET, STRAND STREET EXTENTION, LEFT BUITENKANT STREET TO GOLDEN ACRE TERMINUS. DYH2 MAMRE - CAPE TOWN VIA MARINE DR/PAARDEN EILAND/DURHAM RD/MAIN RD

DEPART FROM CNR OLD DARLING VIA SILVERSTROOM ROAD, RIGHT PARADISE ROAD, RIGHT ENON ROAD, LEFT MAMRE MAIN ROAD, RIGHT OLD DARLING ROAD, DASSENBERG DRIVE, WESTCOAST ROAD, LEFT SECTION ROAD (PAARDEN EILAND), RIGHT CARLISLE, RIGHT PAARDEN EILAND DRIVE, LEFT MARINE DRIVE, N1, LEFT LOWER CHURCH, OVER WOODSTOCK

BRIDGE, LEFT ALBERT ROAD, RIGHT AROUND SALT RIVER TRAFFIC CIRCLE ONTO DURHAM ROAD, RIGHT MAIN ROAD, RIGHT VIA BUITENKANT STREET, TO GOLDEN ACRE. DYH4 MAMRE - CAPE TOWN VIA PELLA/KILLARNEY/MONTAGUE GARDENS

DEPART FROM CNR OLD DARLING VIA SILVERSTROOM ROAD, RIGHT PARADISE ROAD, RIGHT ENON ROAD, LEFT MAMRE MAIN ROAD, RIGHT OLD DARLING ROAD, LEFT PELLA ROAD TO PELLA TERMINUS, RETURN VIA PELLA ROAD, LEFT LEFT OLD DARLING ROAD, DASSENBERG DRIVE, WESTCOAST ROAD LEFT BLAAUWBERG, RIGHT KOEBERG ROAD, LEFT MONTAGUE DRIVE

RIGHT BOSMANDAM ROAD, LEFT KOEBERG ROAD, RIGHT VOORTREKKER ROAD, RIGHT ALBERT ROAD, NEW MARKET STREET, STRAND STREET, LEFT BUITENKANT STREET TO GOLDEN ACRE (CAPE TOWN).

DYH6 MAMRE - EPPING IND VIA ATLANTIS/N7/

DEPART FROM CNR OLD DARLING VIA SILVERSTROOM ROAD, RIGHT PARADISE ROAD, RIGHT ENON ROAD, LEFT MAMRE MAIN ROAD, RIGHT OLD DARLING ROAD, R304, (ATLANTIS), LEFT KLEIN DASSENBERG ROAD, RIGHT N7, VANGUARD DRIVE, LEFT VIKING ROAD, RIGHT AROUND BOFORS CIRCLE, THEN OVER VANGUARD DRIVE, LEFT AROUND GUNNERS CIRCLE, THEN RIGHT BENBOW AVENUE TO EPPING TERMINUS. DYH7 EPPING IND - MAMRE VIA N7/ATLANTIS

REVERSE OF DYH6 DYH8 MAMRE - CAPE TOWN VIA KILLARNEY

DEPART FROM CNR OLD DARLING VIA SILVERSTROOM ROAD, RIGHT PARADISE ROAD, RIGHT ENON ROAD, LEFT MAMRE MAIN ROAD, RIGHT OLD DARLING ROAD, DASSENBERG DRIVE, WESTCOAST ROAD LEFT BLAAUWBERG, RIGHT KOEBERG ROAD, LEFT KOEBERG ROAD, RIGHT VOORTREKKER ROAD, RIGHT ALBERT ROAD, NEW MARKET STREET, STRAND STREET, LEFT BUITENKANT STREET TO GOLDEN ACRE (CAPE TOWN). DYH9 CAPE TOWN - MAMRE VIA KILLARNEY

REVERSE OF DYH8 DYI0 TOLLGATE - MAMRE VIA MAIN RD/DURHAM RD/MONTAGUE GNDS/KILLARNEY

DEPART FROM TOLLGATE DEPOT, LEFT SIR LOWRY ROAD, VICTORIA ROAD, MAIN ROAD,

LEFT DURHAM ROAD, RIGHT VOORTREKKER ROAD, LEFT KOEBERG ROAD, RIGHT BOSMANDAM DRIVE

LEFT MONTAGUE DRIVE (VIA MONTAGUE GDNS), RIGHT KOEBERG ROAD, (VIA KILLARNEY) RIGHT BLAAUWBERG ROAD RIGHT WESTCOAST ROAD, DASSENBERG DRIVE, OLD MAMRE/DARLING ROAD, LEFT SILVERSTROOM, RIGHT PARADISE ROAD, RIGHT ENON, LEFT MAMRE MAIN ROAD TO MAMRE TERMINUS LEFT MAMRE MAIN ROAD TO MAMRE TERMINUS.

DYI1 TOLLGATE - MAMRE VIA MAIN RD/DURHAM RD/MONTAGUE GNDS/KILLARNEY/PELLA

DEPART FROM TOLLGATE DEPOT, LEFT SIR LOWRY ROAD, VICTORIA ROAD, MAIN ROAD, LEFT DURHAM ROAD, RIGHT VOORTREKKER ROAD, LEFT KOEBERG ROAD, RIGHT BOSMANDAM DRIVE, LEFT MONTAGUE DRIVE (VIA MONTAGUE GARDENS), RIGHT KOEBERG ROAD, (VIA KILLARNEY) RIGHT BLAAUWBERG ROAD RIGHT WESTCOAST ROAD, DASSENBERG DRIVE, OLD MAMRE/DARLING ROAD, RIGHT VIA PELLA ROAD TO TERMINUS. RETURN VIA PELLA ROAD, RIGHT INTO OLD

MAMRE/DARLING ROAD, LEFT SILVERSTROOM, RIGHT PARADISE ROAD, RIGHT ENON, LEFT MAMRE MAIN ROAD TO MAMRE TERMINUS LEFT MAMRE MAIN ROAD TO MAMRE TERMINUS.

DYI2 MAMRE - CAPE TOWN VIA PELLA/KILLARNEY/DURHAM AVE/MAIN RD

DEPART FROM CNR OLD DARLING VIA SILVERSTROOM ROAD, RIGHT PARADISE ROAD, RIGHT ENON ROAD, LEFT MAMRE MAIN ROAD, RIGHT OLD DARLING ROAD, LEFT PELLA ROAD TO PELLA TERMINUS, RETURN VIA PELLA ROAD, LEFT LEFT OLD DARLING ROAD, DASSENBERG

DRIVE, WESCOAST ROAD LEFT BLAAUWBERG, RIGHT KOEBERG ROAD, RIGHT VOORTREKKER ROAD, LEFT AROUND DURHAM ROAD INTO DURHAM ROAD, RIGHT MAIN ROAD, RIGHT BUITENKANT STREET TO GOLDEN ACRE (CAPE TOWN). DYI3 TOLLGATE - MAMRE VIA MAIN RD/DURHAM RD/KILLARNEY/PELLA

DEPART FROM TOLLGATE DEPOT, LEFT SIR LOWRY ROAD, VICTORIA ROAD, MAIN ROAD, LEFT DURHAM ROAD, RIGHT VOORTREKKER ROAD, LEFT KOEBERG ROAD (VIA KILLARNEY) RIGHT BLAAUWBERG ROAD RIGHT WESTCOAST ROAD, DASSENBERG DRIVE, OLD MAMRE/DARLING ROAD, RIGHT VIA PELLA ROAD TO TERMINUS. RETURN VIA PELLA ROAD, RIGHT INTO OLD

MAMRE/DARLING ROAD, LEFT SILVERSTROOM, RIGHT PARADISE ROAD, RIGHT ENON, LEFT MAMRE MAIN ROAD TO MAMRE TERMINUS LEFT MAMRE MAIN ROAD TO MAMRE TERMINUS.

DYI4 CAPE TOWN VIA KILLARNEY/S.DAVID BAIRD/MELKBOS/ESCOM VILLAGE - MAMRE

DEPART GOLDEN ACRE TERMINUS, (CAPE TOWN) RIGHT LOWER PLEIN STREET, RIGHT STRAND STREET EXTENTION, NEW MARKET STREET, ALBERT ROAD, LEFT VOORTREKKER ROAD, LEFT

KOEBERG ROAD VIA KILLARNEY, LEFT BLAAUWBERG ROAD, RIGHT MARINE DRIVE, LEFT AROUND SIR DAVID BAIRD, LEFT MARINE DRIVE, VIA BLOUBERG, MELKBOS, LEFT OU SKIP PAD, RIGHT ATLANTIS ROAD, RIGHT AROUND NAPOLEON, RIGHT WESCOAST ACCESS, LEFT WESCOAST ROAD, DASSENBERG DRIVE, LEFT OLD MAMRE/DARLING ROAD, LEFT SILVERSTROOM, RIGHT PARADISE ROAD, RIGHT ENON, LEFT MAMRE MAIN ROAD TO MAMRE TERMINUS OLD MAMRE/DARLING ROAD, LEFT MAMRE MAIN ROAD TO MAMRE TERMINUS.

DYI6 MAMRE - CAPE TOWN VIA KILLARNEY/MONTAGUE GARDENS

DEPART FROM CNR OLD DARLING VIA SILVERSTROOM ROAD, RIGHT PARADISE ROAD, RIGHT ENON ROAD, LEFT MAMRE MAIN ROAD, RIGHT OLD DARLING ROAD, DASSENBERG DRIVE, WESTCOAST ROAD LEFT BLAAUWBERG, RIGHT KOEBERG ROAD, LEFT MONTAGUE DRIVE, RIGHT

BOSMANSDAM ROAD, LEFT KOEBERG ROAD, RIGHT VOORTREKKER ROAD, RIGHT ALBERT ROAD, NEW MARKET STREET, STRAND STREET, LEFT BUITENKANT STREET TO GOLDEN ACRE (CAPE TOWN).

DYI7 CAPE TOWN - MAMRE VIA MONTAGUE GDNS/KILLARNEY

REVERSE OF DYI6 DYI8 CAPE TOWN VIA MARINE DR./P.EILAND/KILLARNEY - MAMRE DEPART FROM CAPE TOWN (GOLDEN ACRE TERMINUS), RIGHT PLEIN STREET, RIGHT STRAND STREET EXTENTION, NEW MARKET STREET, LEFT OVER WOODSTOCK BRIDGE, RIGHT TABLE BAY BOULEVARD, LEFT MARINE DRIVE, RIGHT PAARDEN EILAND ROAD, LEFT CARLISLE STREET, RIGHT SECTION, LEFT SECTION, LEFT KOEBERG ROAD, (VIA KILLARNEY), LEFT BLAAUWBERG

ROAD, RIGHT WESTCOAST ROAD, DASSENBERG DRIVE, LEFT OLD MAMRE/DARLING ROAD, LEFT SILVERSTROOM, RIGHT PARADISE ROAD, RIGHT ENON, LEFT MAMRE MAIN ROAD TO MAMRE TERMINUS LEFT MAMRE MAIN ROAD TO MAMRE TERMINUS. DYJ2 MAMRE - MONTAGUE GDNS VIA KILLARNEY

DEPART FROM CNR OLD DARLING VIA SILVERSTROOM ROAD, RIGHT PARADISE ROAD, RIGHT ENON ROAD, LEFT MAMRE MAIN ROAD, RIGHT OLD DARLING ROAD, DASSENBERG DRIVE, WESTCOAST ROAD LEFT BLAAUWBERG, RIGHT KOEBERG ROAD, LEFT VIA MONTAGUE DRIVE TO MONTAGUE GARDENS. DYJ4 MAMRE - ATLANTIS

DEPART FROM CNR OLD DARLING VIA SILVERSTROOM ROAD, RIGHT PARADISE ROAD, RIGHT ENON ROAD, LEFT MAMRE MAIN ROAD, RIGHT OLD DARLING ROAD, RIGHT DASSENBERG DRIVE, LEFT HERMES (ATLANTIS) RIGHT GROSVENOR, LEFT ANNA, LEFT WESFLEUR, RIGHT CHAREL

UYS DRIVE, RIGHT REYGERSDAL, LEFT MEERMIN, RIGHT PALMER, LEFT AROUND GROSVENOR, RIGHT GARDENIA, RIGHT KERRIALAAN, LEFT VIA CHAREL UYS DRIVE TO CNR CHRISTOPHER STARKE.

DYJ6 CAPE TOWN VIA KILLARNEY/ESCOM VILLAGE/ATLANTIS - MAMRE

DEPART GOLDEN ACRE TERMINUS, (CAPE TOWN) RIGHT LOWER PLEIN STREET, RIGHT STRAND STREET EXTENTION, NEW MARKET STREET, ALBERT ROAD, LEFT VOORTREKKER ROAD, LEFT KOEBERG ROAD VIA KILLARNEY, LEFT BLAAUWBERG ROAD, THEN RIGHT BEACH ROAD, OTTO DU PLESSIS (BLOUBERG), (MELKBOS), LEFT OU SKIP PAD, RIGHT ATLANTIS ROAD, RIGHT AROUND NAPOLEON, RIGHT WESCOAST ACCESS, LEFT WESCOAST ROAD, DASSENBERG DRIVE,

RIGHT CHAREL UYS, (ATLANTIS) RIGHT KERRIA, LEFT GARDENIA, THEN OVER CHAREL UYS ONTO GARDENIA, GROSVENOR, RIGHT PALMER, LEFT MEERMIN, RIGHT REYGERSDAL, LEFT CHAREL UYS, LEFT SAMPSON, RIGHT ANNA, RIGHT GROSVENOR, LEFT HERMES, RIGHT DASSENBERG DRIVE, VIA R304, OLD MAMRE DARLING ROAD, LEFT MAMRE MAIN ROAD TO MAMRE TERMINUS.

- MAMRE DYJ8 CAPE TOWN VIA KILLARNEY/ESCOM VILLAGE/ATLANTIS/PELLA

DEPART GOLDEN ACRE TERMINUS, (CAPE TOWN) RIGHT LOWER PLEIN STREET, RIGHT STRAND STREET EXTENTION, NEW MARKET STREET, ALBERT ROAD, LEFT VOORTREKKER ROAD, LEFT KOEBERG ROAD VIA KILLARNEY, LEFT BLAAUWBERG ROAD, THEN RIGHT MARINE DRIVE, (BLOUBERG), (MELKBOS), LEFT OU SKIP PAD, RIGHT ATLANTIS ROAD, RIGHT AROUND NAPOLEON, RIGHT WESCOAST ACCESS, LEFT WESCOAST ROAD, DASSENBERG DRIVE, RIGHT CHAREL UYS, (ATLANTIS) RIGHT KERRIA, LEFT GARDENIA, THEN OVER CHAREL UYS ONTO

GARDENIA, GROSVENOR, RIGHT PALMER, LEFT MEERMIN, RIGHT REYGERSDAL, LEFT CHAREL UYS, LEFT SAMPSON, RIGHT ANNA, RIGHT GROSVENOR, LEFT HERMES, RIGHT DASSENBERG DRIVE, VIA R304, OLD MAMRE DARLING ROAD, THEN RIGHT PELLA MAIN ROAD TO PELLA TERMINUS. RETURN VIA PELLA ROAD, RIGHT INTO OLD MAMRE/DARLING ROAD, LEFT SILVERSTROOM, RIGHT PARADISE ROAD, RIGHT ENON, LEFT MAMRE MAIN ROAD TO MAMRE TERMINUS LEFT MAMRE MAIN ROAD TO MAMRE TERMINUS. DYK0 MONTAGUE GARDENS - MAMRE VIA ATLANTIS

DEPART FROM FROM MONTAGUE GARDENS VIA MONTAGUE DRIVE, RIGHT KOEBERG ROAD, (VIA KILLARNEY) RIGHT BLAAUWBERG ROAD, RIGHT WESCOAST ROAD, (BAYSIDE CENTRE) DASSENBERG DRIVE, RIGHT CHAREL UYS, (ATLANTIS) RIGHT KERRIA, LEFT GARDENIA, THEN OVER CHAREL UYS ONTO GARDENIA, GROSVENOR, RIGHT PALMER, LEFT MEERMIN, RIGHT REYGERSDAL, LEFT CHAREL UYS, LEFT SAMPSON, RIGHT ANNA, RIGHT GROSVENOR, LEFT

HERMES, RIGHT DASSENBERG DRIVE, VIA R304, OLD MAMRE DARLING ROAD, LEFT LEFT SILVERSTROOM, RIGHT PARADISE ROAD, RIGHT ENON, LEFT MAMRE MAIN ROAD TO

MAMRE TERMINUS LEFT MAMRE MAIN ROAD TO MAMRE TERMINUS. DYK2 MONTAGUE GARDENS - MAMRE VIA ATLANTIS

DEPART FROM CAMBRIDGE TERMINUS ON CNR LOXTON AND KOEBERG ROAD, VIA KOEBERG ROAD (VIA KILLARNEY) RIGHT BLAAUWBERG ROAD, RIGHT WESCOAST ROAD, (BAYSIDE CENTRE) DASSENBERG DRIVE, RIGHT CHAREL UYS, (ATLANTIS) RIGHT KERRIA, LEFT GARDENIA, THEN OVER CHAREL UYS ONTO GARDENIA, GROSVENOR, RIGHT PALMER, LEFT MEERMIN, RIGHT

REYGERSDAL, LEFT CHAREL UYS, LEFT SAMPSON, RIGHT ANNA, RIGHT GROSVENOR, LEFT HERMES, RIGHT DASSENBERG DRIVE, VIA R304, OLD MAMRE DARLING ROAD, LEFT SILVERSTROOM, RIGHT PARADISE ROAD, RIGHT ENON, LEFT MAMRE MAIN ROAD TO MAMRE TERMINUS LEFT MAMRE MAIN ROAD TO MAMRE TERMINUS. DYK4 MAMRE - MONTAGUE GARDENS VIA KILLARNEY

DEPART FROM CNR OLD DARLING VIA SILVERSTROOM ROAD, RIGHT PARADISE ROAD, RIGHT ENON ROAD, LEFT MAMRE MAIN ROAD, RIGHT OLD DARLING ROAD, R304, VIA (ATLANTIS) CHAREL UYS DRIVE, LEFT, WESTCOAST ROAD LEFT BLAAUWBERG, RIGHT KOEBERG ROAD, LEFT VIA MONTAGUE DRIVE TO MONTAGUE GARDENS. DYK6 MAMRE - MONTAGUE GARDENS VIA KILLARNEY

DEPART FROM CNR OLD DARLING VIA SILVERSTROOM ROAD, RIGHT PARADISE ROAD, RIGHT ENON ROAD, LEFT MAMRE MAIN ROAD, RIGHT OLD DARLING ROAD, RIGHT DASSENBERG DRIVE, WESTCOAST ROAD, LEFT BLAAUWBERG ROAD, LEFT VIA KOEBERG ROAD TO KILLARNEY.

DYK8 CAPE TOWN VIA KILLARNEY/MELKBOS/ATLANTIS - MAMRE

DEPART GOLDEN ACRE TERMINUS, (CAPE TOWN) RIGHT LOWER PLEIN STREET, RIGHT STRAND STREET EXTENTION, NEW MARKET STREET, ALBERT ROAD, LEFT VOORTREKKER ROAD, LEFT KOEBERG ROAD VIA KILLARNEY, LEFT BLAAUWBERG ROAD, RIGHT WESTCOAST ROAD, LEFT MELKBOSSTRAND RIGHT OTTO DU PLESSIS DRIVE, LEFT OU SKIP PAD, RIGHT ATLANTIS

ROAD, RIGHT AROUND NAPOLEON, RIGHT WESTCOAST ACCESS, LEFT WESCOAST ROAD, DASSENBERG DRIVE, RIGHT CHAREL UYS, (ATLANTIS) VIA R304, OLD DARLING ROAD, LEFT SILVERSTROOM, RIGHT PARADISE ROAD, RIGHT ENON, LEFT MAMRE MAIN ROAD TO MAMRE TERMINUS OLD MAMRE DARLING ROAD, LEFT MAMRE MAIN ROAD TO MAMRE TERMINUS.

DZA0 MALMESBURY VIA ABBOTSDALE/KILLARNEY - CAPE TOWN

DEPART MALMESBURY TERMINUS IN ZAMIA STREET, LEFT JAKARANDA, LEFT UNKNOWN STREET, LEFT IRIS, RIGHT GARDENIA, RIGHT HANEKOM, LEFT LEEUBEKKIE, LEFT HIVICUS, RIGHT GARDENIA, LEFT FRAISIA, LEFT ACRELAAN, RIGHT JAKARANDA, RIGHT ACACIA, LEFT DISIA, RIGHT ABBOTSDALE ROAD, LEFT N7, RIGHT POTSDAM, KOEBERG ROAD, (VIA KILLARNEY) KOEBERG ROAD, RIGHT VOORTREKKER ROAD, RIGHT AROUND SALT RIVER TRAFFIC CIRCLE INTO ALBERT ROAD, NEW MARKET ROAD, STRAND STREET EXT., LEFT BUITENKANT STREET TO CAPE TOWN. DZA1 CAPE TOWN - MALMESBURY VIA KILLARNEY/ABBOTSDALE

REVERSE OF DZA0

DZA3 CAPE TOWN - WESBANK VIA KILLARNEY/ABBOTSDALE/MALMESBURY

DEPART FROM GOLDEN ACRE TERMINUS, CAPE TOWN, RIGHT LOWER PLEIN STREET, RIGHT STRAND STREET EXTENSION, NEW MARKET STREET, ALBERT RD, LEFT VOORTREKKER RD, LEFT KOEBERG RD (VIA KILLARNEY), POTSDAM ROAD, LEFT N7, RIGHT ABBOTSDALE ROAD, LEFT OU KAAPSEWEG, LEFT VOORTREKKER ROAD, LEFT BOKOMO ROAD, RIGHT OLEANDER, LEFT PALMBOOM, LEFT MIMOSA, LEFT PEPERBOOM (MALMESBURY), LEFT DARLINGWEG, RIGHT

DISA, RIGHT AKASIA, LEFT GOUSBLOM, RIGHT EIKELAAN, LEFT JAKARANDA, RIGHT WATSONIA, LEFT VERBENA, LEFT ZIMIA, RIGHT JAKARANDA, LEFT MYRTLE ROAD, RIGHT VIA ALPHA ROAD TO WESBANK TERMINUS. DZA6 WESBANK (MALMESBURY)-CAPE TOWN VIA ABBOTSDALE/KILLARNEY

DEPART FROM WESBANK PARKING AREA, THEN LEFT MYRTLE ROAD, RIGHT ALPHA,

IRIS ROAD VIA MALMESBURY TERMINUS IN ZAMIA STREET, LEFT JAKARANDA, LEFT UNKNOWN STREET, LEFT IRIS, RIGHT GARDENIA, RIGHT HANEKOM, LEFT LEEUBEKKIE, LEFT HIVICUS, RIGHT GARDENIA, LEFT FRAISIA, LEFT ACRELAAN, RIGHT JAKARANDA, RIGHT ACACIA, LEFT DISIA, RIGHT ABBOTSDALE ROAD, LEFT N7, RIGHT POTSDAM, KOEBERG ROAD, (VIA KILLARNEY) KOEBERG ROAD, RIGHT VOORTREKKER ROAD, RIGHT AROUND SALT RIVER TRAFFIC CIRCLE INTO ALBERT ROAD, NEW MARKET ROAD, STRAND STREET EXT., LEFT BUITENKANT STREET TO CAPE TOWN.

DZA3 CAPE TOWN - WESBANK (MALMESBURY) VIA KILLARNEY/ABBOTSDALE

**REVERSE OF DZA6** 

DZB0 MALMESBURY - A.D.E. VIA ABBOTSDALE/KALBASKRAAL/ATLANTIS IND

DEPART MALMESBURY TERMINUS IN ZAMIA STREET, LEFT JAKARANDA, LEFT UNKNOWN STREET, LEFT IRIS, RIGHT GARDENIA, RIGHT HANEKOM, LEFT LEEUBEKKIE, LEFT HIVICUS, RIGHT GARDENIA, LEFT FRAISIA, LEFT ACRELAAN, RIGHT JAKARANDA, RIGHT ACACIA, LEFT

DISIA, RIGHT ABBOTSDALE ROAD, LEFT N7, LEFT INTO KALBASKRAAL ROAD, THEN RETURN VIA KALBASKRAAL ROAD TOWARDS N7, THEN TURN LEFT ONTO N7, RIGHT KLEIN DASSENBERG DRIVE, RIGHT MELKBOS (ATLANTIS IND), LEFT CHRISTOPHER STARKE, THEN ACROSS CHAREL UYS INTO CHRISTOPHER STARKE, LEFT JOHAN VAN NIEKERK, THEN OVER CHAREL UYS INTO CHRISTOPHER STARKE, LEFT JOHAN VAN NIEKERK, THEN OVER CHAREL UYS INTO JOHN VAN NIEKERK, THEN RIGHT NEIL HARE, RIGHT CHARLES PIERS, RIGHT VIA WILLIAM GOURLAY TO A.D.E.

DZB1 A.D.E. - MALMESBURY VIA ATLANTIS IND/KALBASKRAAL/ABBOTSDALE

REVERSE OF DZB0

DZB8 MALMESBURY VIA ABBOTSDALE/KALBASKRAAL/KILLARNEY - CAPE TOWN

DEPART MALMESBURY TERMINUS IN ZAMIA STREET, LEFT JAKARANDA, LEFT UNKNOWN STREET, LEFT IRIS, RIGHT GARDENIA, RIGHT HANEKOM, LEFT LEEUBEKKIE, LEFT HIVICUS, RIGHT GARDENIA, LEFT FRAISIA, LEFT

ACRELAAN, RIGHT JAKARANDA, RIGHT ACACIA, LEFT DISIA, RIGHT ABBOTSDALE ROAD, LEFT N7, RIGHT POTSDAM, KOEBERG ROAD, (VIA KILLARNEY) KOEBERG ROAD, RIGHT VOORTREKKER ROAD, RIGHT AROUND SALT RIVER TRAFFIC CIRCLE INTO ALBERT ROAD, NEW MARKET ROAD, STRAND STREET EXT., LEFT BUITENKANT STREET TO CAPE TOWN.

DZB9 CAPE TOWN - MALMESBURY VIA KILLARNEY/KALBASKRAAL/ABBOTSDALE

REVERSE OF DZB8 DZC1 A.D.E. (ATLANTIS IND) - MALMESBURY VIA DASSENBERG/KALBASKRAAL/ABBOTSDALE

DEPART FROM A.D.E. FACTORY VIA WILLIAM GOURLEY, LEFT NEIL HARE, LEFT JOHN VAN NIEKERK, THEN OVER CHAREL UYS DRIVE INTO JOHN VAN NIEKERK, THEN RIGHT CHRISTOPHER STARKE, LEFT BLOMBOS ROAD, LEFT OLD MAMRE ROAD, RIGHT KLEIN DASSENBERG ROAD, LEFT N7, LEFT VIA DASSENBERG ROAD TO DASSENBERG TERMINUS. RETURN ALONG DASSENBERG ROAD, THEN LEFT VIA CHATSWORTH ROAD TO CHATSWORTH RETURN OVER N7 INTO KALBASKRAAL, RETURN RIGHT INTO N7, THEN RIGHT INTO ABBOTSDALE ROAD, LEFT OU KAAPSEWEG, LEFT VOORTREKKER ROAD, LEFT BOKOMO ROAD, RIGHT OLEANDER, LEFT PALMBOOM, LEFT MIMOSA, LEFT PEPERBOOM (MALMESBURY), LEFT DARLINGWEG, RIGHT DISA RIGHT AKASIA, LEFT GOUSBLOM, RIGHT EIKELAAN, LEFT JAKARANDA, RIGHT WATSONIA, LEFT VERBENA, LEFT ZIMIA, RIGHT JAKARANDA, LEFT MYRTLE ROAD, RIGHT VIA ALPHA ROAD TO WESBANK TERMINUS. ESA0 MAITLAND VIA FACTRETON - METRO

EGAU MAITEAND VIATAOTTETOP

DEPART MAITLAND TERMINUS, VIA 16TH AVENUE, LEFT FACTRETON AVENUE, VLIEGTUIG AVENUE, LEFT SUNDERLAND STREET, LEFT FACTRETON AVENUE, LEFT AVRO AVENUE, LEFT WALRUS STREET (KENSINGTON), RIGHT FACTRETON STREET, LEFT GRUMAN STREET, LEFT 10TH AVENUE, RIGHT BUNNEY STREET, VIA 6TH AVENUE, 12TH STREET, LEFT 5TH AVENUE, RIGHT VOORTREKKER ROAD, RIGHT KOEBERG ROAD, LEFT SECTION STREET (PAARDEN EILAND), LEFT CARLISLE STREET, RIGHT PAARDEN EILAND ROAD, RIGHT SERVICE STREET, RIGHT HEATHERTON STREET, LEFT MILNER ROAD TO METRO TERMINUS. ESA1 METRO VIA FACTRETON - MAITLAND

REVERSE OF ESA0 ESA3 CAPE TOWN - METRO

DEPART FROM GOLDEN ACRE TERMINUS, (CAPE TOWN) RIGHT PLEIN STREET, RIGHT STRAND STREET EXTENTION, NEW MARKET STREET, LEFT OVER WOODSTOCK BRIDGE, RIGHT TABLE BAY BOULEVARD, LEFT MARINE DRIVE, RIGHT PAARDEN EILAND ROAD, LEFT CARLISLE STREET, LEFT SECTION STREET, RIGHT SERVICE STREET, RIGHT HEATHERTON STREET, LEFT MILNER ROAD TO METRO TERMINUS. ESA2 METRO - CAPE TOWN

REVERSE OF ESA3 OAB8 EDGEMEAD - MONTAGUE GARDENS

DEPART EDGEMEAD TERMINUS (BUSSTOP 927), VIA THIBUALT ROAD, LEFT LETCHWORTH, RIGHT THOMAS BOWLER, RIGHT WOODHEAD, RIGHT LOUIS THIBUALT, RIGHT EDGMEAD DRIVE, LEFT BOSMANDAM DRIVE, RIGHT VIA MONTAGUE DRIVE TO MONTAGUE GARDENS. PAA1 TOLLGATE (WOODSTOCK) - ATLANTIS VIA LWR MAIN RD./MARINE DR/P.EILAND

DEPART FROM TOLLGATE DEPOT (WOODSTOCK), SIR LOWRY'S ROAD, LEFT BARRON, RIGHT ALBERT ROAD, LEFT WOODSTOCK BRIDGE, LEFT MARINE DRIVE, RIGHT PAARDEN EILAND ROAD, LEFT CARLISLE, LEFT SECTION ROAD, RIGHT SERVICE ROAD, RIGHT MARINE DRIVE, RIGHT BOUNDARY ROAD, LEFT KOEBERG ROAD, (VIA KILLARNEY TERMINUS), RIGHT BLAAUWBERG ROAD, RIGHT WESTCOAST ROAD, DASSENBERG DRIVE, RIGHT HERMES AVENUE,

RIGHT GROSVENOR AVENUE, LEFT ANNA AVENUE, LEFT VIA WESFLEUR, LEFT SAMPSON ROAD, RIGHT CHAREL UYS DRIVE, RIGHT REYGERSDAL DRIVE, LEFT MEERMIN ROAD, RIGHT PALMER AVENUE, LEFT GROSVENOR AVENUE, ACROSS CHAREL UYS DRIVE INTO GARDENIA STREET, RIGHT KERRIA AVENUE, LEFT VIA CHAREL UYS DRIVE TO CORNER OF C.STARKE.

PAA2 CAPE TOWN - ATLANTIS VIA KILLARNEY/WESCOAST RD/MELKBOS

DEPART GOLDEN ACRE TERMINUS, (CAPE TOWN) RIGHT LOWER PLEIN STREET, RIGHT STRAND STREET EXTENTION, NEW MARKET STREET, ALBERT ROAD, LEFT VOORTREKKER ROAD, LEFT KOEBERG ROAD VIA KILLARNEY, LEFT BLAAUWBERG ROAD, RIGHT WESTCOAST ROAD, LEFT ATLANTIC BEACH ROAD, RIGHT OTTO DU PLESSIS, (MELKBOS CENTRE), LEFT WESTCOAST ROAD, DASSENBERG DRIVE, RIGHT HERMES AVENUE, RIGHT GROSVENOR AVENUE,

LEFT ANNA AVENUE, LEFT VIA WESFLEUR, LEFT SAMPSON ROAD, RIGHT CHAREL UYS DRIVE, RIGHT REYGERSDAL DRIVE, LEFT MEERMIN ROAD, RIGHT PALMER AVENUE, LEFT GROSVENOR AVENUE, ACROSS CHAREL UYS DRIVE INTO GARDENIA STREET, RIGHT KERRIA AVENUE, LEFT VIA CHAREL UYS DRIVE TO CORNER OF C.STARKE. PAA5 KILLARNEY - ATLANTIS

-----

DEPART FROM KILLARNEY, RIGHT BLAAUWBERG ROAD, RIGHT WESTCOAST ROAD, DASSENBERG DRIVE, RIGHT HERMES AVENUE, RIGHT GROSVENOR AVENUE, LEFT ANNA AVENUE, LEFT VIA WESFLEUR, LEFT SAMPSON ROAD, RIGHT CHAREL UYS DRIVE, RIGHT REYGERSDAL DRIVE, LEFT MEERMIN ROAD, RIGHT PALMER AVENUE, LEFT GROSVENOR AVENUE, ACROSS CHAREL UYS DRIVE INTO GARDENIA STREET, RIGHT KERRIA AVENUE, LEFT VIA CHAREL UYS DRIVE TO CORNER OF C.STARKE.

ATLANTIS PAA4- KILLARNEY

REVERSE OF PAA5 PAA9 ATLANTIS - SAXONSEA

DEPART FROM CNR C.STARKE & C.UYS VIA C.UYS, RIGHT KERRIA, LEFT GARDENIA, THEN OVER CHAREL UYS INTO GARDENIA,, GROSVENOR, THEN RIGHT PALMER, LEFT MEERMIN, RIGHT REYGERSDAL, LEFT CHAREL UYS, LEFT SAMPSON, RIGHT AROUND WESFLEUR, RIGHT ANNA, RIGHT VIA GROSVENOR TO SAXON SEA TERMINUS. PAB5 MONTAGUE GARDENS - ATLANTIS

DEPART FROM MONTAGUE GARDENS, VIA MONTAGUE DRIVE, THEN RIGHT KOEBERG ROAD, (VIA KILLARNEY TERMINUS), RIGHT KOEBERG ROAD, RIGHT BLAAUWBERG ROAD, RIGHT WESTCOAST ROAD, DASSENBERG DRIVE, RIGHT HERMES AVENUE, RIGHT GROSVENOR AVENUE, LEFT ANNA AVENUE, LEFT VIA WESFLEUR, LEFT SAMPSON ROAD, RIGHT CHAREL UYS DRIVE, RIGHT REYGERSDAL DRIVE, LEFT MEERMIN ROAD, RIGHT PALMER AVENUE, LEFT GROSVENOR AVENUE, ACROSS CHAREL UYS DRIVE INTO GARDENIA STREET, RIGHT KERRIA AVENUE, LEFT VIA CHAREL UYS DRIVE TO CORNER OF C.STARKE.

PAB4 ATLANTIS - MONTAGUE GARDENS

REVERSE OF PAB5

PAB6 BELLVILLE VIA DURBANVILLE/DU NOON/KILLARNEY - ATLANTIS

DEPART BELLVILLE TERMINUS VIA CHARL MALAN, LEFT VOORTREKKER ROAD, RIGHT DURBAN ROAD, VIA WILLIE VAN SCHOOR ONTO DURBANVILLE ROAD, LEFT CHURCH STREET, LEFT RACECOURSE ROAD, ONTO DURBANVILLE ROAD (M13), RIGHT CONTERMANSKLOOF, LEFT POSMANSDAM ROAD, THEN OVER N7 ONTO POTSDAM ROAD (BYPASSING DU NOON), (VIA KILLARNEY TERMINUS), TURN RIGHT INTO BLAAUWBERG ROAD, RIGHT WESCOAST ROAD,

DASSENBERG DRIVE, RIGHT HERMES, RIGHT GROSVENOR AVENUE, LEFT ANNA ROAD, LEFT WESFLEUR ROAD, LEFT SAMPSON ROAD, RIGHT CHARL MALAN DRIVE, RIGHT REYGERSDAL DRIVE, LEFT MEERMIN ROAD, RIGHT PALMER ROAD, LEFT GROSVENOR AVENUE, ACROSS CHAREL UYS DRIVE, INTO GARDENIA STREET, RIGHT KERRIA AVENUE, LEFT VIA CHAREL UYS DRIVE TO CORNER OF CHRISTOPHER STARKE. PAC4 ATLANTIS - CAPE TOWN VIA MELKBOS/SIR DAVID BAIRD/BLOUBERG/KILLARNEY

DEPART FROM CNR C.STARKE & C.UYS VIA C.UYS, RIGHT KERRIA, LEFT GARDENIA, THEN OVER CHAREL UYS INTO GARDENIA, GROSVENOR, THEN RIGHT PALMER, LEFT MEERMIN, RIGHT REYGERSDAL, LEFT CHAREL UYS, LEFT SAMPSON, RIGHT AROUND WESFLEUR, RIGHT ANNA, RIGHT GROSVENOR, LEFT HERMES, LEFT DASSENBERG DRIVE, WESTCOAST ROAD, RIGHT WESTCOAST ACCESS ROAD, LEFT NAPOLEON ROAD, LEFT ATLANTIC, LEFT OU SKIP ROAD

(ESCOM VILLAGE), OTTO DU PLESSIS (BLOUBERGSTRAND), RIGHT VIA SIR DAVID BAIRD DRIVE, RIGHT BEACH ROAD, LEFT BLAAUWBERG ROAD (VIA TABLE VIEW SHOPPING CENTRE), RIGHT KOEBERG ROAD, RIGHT VOORTREKKER ROAD, RIGHT ALBERT ROAD, NEW MARKET STREET, STRAND STREET, LEFT BUITENKANT STREET TO GOLDEN ACRE (CAPE TOWN).

PAC6 KILLARNEY - ATLANTIS VIA MELKBOS/ESCOM VILLAGE

\_\_\_\_\_

DEPART FROM KILLARNEY TERMINUS, THEN RIGHT KOEBERG ROAD, RIGHT BLAAUWBERG ROAD, RIGHT WESTCOAST ROAD, LEFT LEFT BIRKENHEAD, RIGHT OTTO DU PLESSIS, OU SKIP PAD, RIGHT ATLANTIS ROAD, RIGHT WESTCOAST ACCESS, LEFT WESCOAST ROAD, DASSENBERG DRIVE, RIGHT HERMES AVENUE, RIGHT GROSVENOR AVENUE, LEFT ANNA AVENUE, LEFT VIA WESFLEUR, LEFT

SAMPSON ROAD, RIGHT CHAREL UYS DRIVE, RIGHT REYGERSDAL DRIVE, LEFT MEERMIN ROAD, RIGHT PALMER AVENUE, LEFT GROSVENOR AVENUE, ACROSS CHAREL UYS DRIVE INTO GARDENIA STREET, RIGHT KERRIA AVENUE, LEFT VIA CHAREL UYS DRIVE TO CORNER OF C.STARKE.

PAC7 ATLANTIS - KILLARNEY VIA ESCOM/MELKBOS/BLOUBERG

REVERSE OF PAC6

PAC7 ATLANTIS - KILLARNEY VIA ESCOM/MELKBOS/BLOUBERG

DEPART FROM CNR C.STARKE & C.UYS VIA C.UYS, RIGHT KERRIA, LEFT GARDENIA, THEN OVER CHAREL UYS INTO GARDENIA,, GROSVENOR, THEN RIGHT PALMER, LEFT MEERMIN, RIGHT REYGERSDAL, LEFT CHAREL UYS, LEFT SAMPSON, RIGHT AROUND WESFLEUR, RIGHT ANNA, RIGHT GROSVENOR, LEFT HERMES, LEFT DASSENBERG DRIVE, WESTCOAST ROAD, RIGHT

WESTCOAST ACCESS ROAD, LEFT NAPOLEON ROAD, LEFT ATLANTIC, LEFT OU SKIP ROAD

(ESCOM VILLAGE), VIA OTTO DU PLESSIS, (MELKBOS), BEACH ROAD, LEFT BLAAUWBERG ROAD (VIA TABLE VIEW SHOPPING CENTRE), LEFT VIA KOEBERG ROAD TO KILLARNEY TERMINUS.

PAD0 ATLANTIS - MONTAGUE GARDENS VIA ESCOM VIL./MELKBOS/KILLARNEY

DEPART FROM CNR C.STARKE & C.UYS VIA C.UYS, RIGHT KERRIA, LEFT GARDENIA, THEN OVER CHAREL UYS INTO GARDENIA,, GROSVENOR, THEN RIGHT PALMER, LEFT MEERMIN, RIGHT REYGERSDAL, LEFT CHAREL UYS, LEFT SAMPSON, RIGHT AROUND WESFLEUR, RIGHT ANNA, RIGHT GROSVENOR, LEFT HERMES, LEFT DASSENBERG DRIVE, WESTCOAST ROAD, RIGHT WESTCOAST ACCESS

ROAD, LEFT NAPOLEON ROAD, LEFT ATLANTIC, LEFT OU SKIP ROAD (ESCOM VILLAGE), LEFT MELKBOSSTRAND, RIGHT WESTCOAST ROAD, LEFT BLAAUWBERG ROAD (VIA TABLE VIEW SHOPPING CENTRE), RIGHT KOEBERG ROAD, LEFT MONTAGUE DRIVE TO MONTAGUE GARDENS.

PAD2 ATLANTIS - CAPE TOWN VIA BLOUBERG/MELKBOS/KILLARNEY

DEPART FROM CNR C.STARKE & C.UYS VIA C.UYS, RIGHT KERRIA, LEFT GARDENIA, THEN OVER CHAREL UYS INTO GARDENIA,, GROSVENOR, THEN RIGHT PALMER, LEFT MEERMIN, RIGHT REYGERSDAL, LEFT CHAREL UYS, LEFT SAMPSON, RIGHT AROUND WESFLEUR, RIGHT ANNA, RIGHT GROSVENOR, LEFT HERMES, LEFT DASSENBERG DRIVE, WESTCOAST ROAD, RIGHT WESTCOAST ACCESS ROAD, LEFT

NAPOLEON ROAD, LEFT ATLANTIC, LEFT OU SKIP ROAD (ESCOM VILLAGE), OTTO DU PLESSIS (BLOUBERGSTRAND), BEACH ROAD, LEFT BLAAUWBERG ROAD (VIA TABLE VIEW SHOPPING CENTRE), RIGHT KOEBERG ROAD, RIGHT VOORTREKKER ROAD, RIGHT ALBERT ROAD, NEW MARKET STREET, STRAND STREET, LEFT BUITENKANT STREET TO GOLDEN ACRE (CAPE TOWN).

PAD4 CAMBRIDGE - ATLANTIS VIA MONTAGUE GDNS & KILLARNEY

DEPART FROM CAMBRIDGE TERMINUS VIA KOEBERG ROAD, RIGHT BOSMANDAM ROAD LEFT MONTAGUE DRIVE (VIA MONTAGUE GARDENS), RIGHT KOEBERG ROAD, LEFT BLAAUWBERG ROAD, RIGHT WESTCOAST ROAD, DASSENBERG DRIVE, RIGHT HERMES AVENUE, RIGHT GROSVENOR AVENUE, LEFT ANNA AVENUE, LEFT VIA WESFLEUR, LEFT SAMPSON ROAD, RIGHT CHAREL UYS DRIVE, RIGHT REYGERSDAL DRIVE, LEFT MEERMIN ROAD, RIGHT PALMER AVENUE, LEFT GROSVENOR AVENUE, ACROSS CHAREL UYS DRIVE INTO GARDENIA STREET, RIGHT KERRIA AVENUE, LEFT VIA CHAREL UYS DRIVE TO CORNER OF C.STARKE.

PAD6 CAPE TOWN - ATLANTIS VIA MAIN RD./DURHAM/P.EILAND

-----

DEPART GOLDEN ACRE TERMINUS, CAPE TOWN, LEFT LOWER PLEIN STREET, LEFT DARLING, VIA SIR LOWRY'S ROAD, VICTORIA ROAD, VICTORIA ROAD, LEFT DURHAM ROAD, SALT RIVER TRAFFIC CIRCLE, LEFT ALBERT ROAD, RIGHT LOWER CHURCH, RIGHT N1, LEFT MARINE DRIVE, RIGHT PAARDEN EILAND ROAD, LEFT CARLISLE STREET, LEFT SECTION STREET, RIGHT SERVICE STREET, RIGHT HEATHERTON STREET, LEFT MILNER ROAD, RIGHT MILNER ONTO OTTO DU PLESSIS DRIVE, WESTCOAST ROAD, DASSENBERG DRIVE, RIGHT HERMES AVENUE,

RIGHT GROSVENOR AVENUE, LEFT ANNA AVENUE, LEFT BRUTUS, RIGHT CHAREL UYS DRIVE, RIGHT REYGERSDAL DRIVE, LEFT MEERMIN ROAD, RIGHT PALMER AVENUE, LEFT GROSVENOR AVENUE, ACROSS CHAREL UYS DRIVE INTO GARDENIA STREET, RIGHT KERRIA AVENUE, LEFT CHAREL UYS DRIVE TO CNR C.STARKE. PAD8 MALMESBURY - PHILADELHIA

DEPART MALMESBURY TERMINUS VIA MALMESBURY MAIN ROAD, LEFT OLD MAMRE/DARLING ROAD, LEFT PHILAPDELPHIA ROAD TO PHILADELPHIA TERMINUS. PAD9 PHILADELPHIA - MALMESBURY

REVERSE OF PAD8 PAE0 CAPE TOWN VIA KILLARNEY/MELKBOS/ATLANTIS/PELLA - MAMRE

DEPART GOLDEN ACRE TERMINUS, (CAPE TOWN) RIGHT LOWER PLEIN STREET, RIGHT STRAND STREET EXTENTION, NEW MARKET STREET, ALBERT ROAD, LEFT VOORTREKKER ROAD, LEFT KOEBERG ROAD VIA KILLARNEY, LEFT BLAAUWBERG ROAD, OVER OTTO DU PLESSIS ONTO BLAAUWBERG ROAD, THEN RIGHT BEACH ROAD, OTTO DU PLESSIS (BLOUBERG), (MELKBOS), LEFT OU SKIP PAD, RIGHT ATLANTIS ROAD, RIGHT AROUND NAPOLEON, RIGHT WESCOAST ACCESS, LEFT WESTCOAST ROAD, DASSENBERG DRIVE, RIGHT CHAREL UYS, (ATLANTIS)

RIGHT KERRIA, LEFT GARDENIA, THEN OVER CHAREL UYS ONTO GARDENIA, GROSVENOR, RIGHT PALMER, LEFT MEERMIN, RIGHT REYGERSDAL, LEFT CHAREL UYS, LEFT SAMPSON, RIGHT ANNA, RIGHT GROSVENOR, LEFT HERMES, RIGHT DASSENBERG DRIVE, VIA R304, OLD MAMRE DARLING ROAD, THEN RIGHT PELLA MAIN ROAD TO PELLA TERMINUS. RETURN VIA PELLA ROAD, RIGHT INTO OLD MAMRE/DARLING ROAD, VIA R304, OLD DARLING ROAD, LEFT SILVERSTROOM, RIGHT PARADISE ROAD, RIGHT ENON, LEFT MAMRE MAIN ROAD TO MAMRE TERMINUS LEFT MAMRE MAIN ROAD TO MAMRE TERMINUS.

PAE3 ATLANTIS - CAPE TOWN VIA MELKBOS/KILLARNEY

-----

DEPART FROM CNR C.STARKE & C.UYS VIA C.UYS, RIGHT KERRIA, LEFT GARDENIA, THEN OVER CHAREL UYS INTO GARDENIA,, GROSVENOR, THEN RIGHT PALMER, LEFT MEERMIN, RIGHT REYGERSDAL, LEFT CHAREL UYS, LEFT SAMPSON, RIGHT AROUND WESFLEUR, RIGHT ANNA, RIGHT GROSVENOR, LEFT HERMES, LEFT DASSENBERG DRIVE, WESTCOAST ROAD, RIGHT WESTCOAST ACCESS ROAD, LEFT NAPOLEON ROAD, LEFT ATLANTIC, LEFT OU SKIP ROAD

(ESCOM VILLAGE), LEFT MELKBOSSTRAND, RIGHT WESTCOAST ROAD, LEFT BLAAUWBERG ROAD (VIA TABLE VIEW SHOPPING CENTRE), RIGHT KOEBERG ROAD, RIGHT VOORTREKKER ROAD, RIGHT ALBERT ROAD, NEWMARKET STREET, STRAND STREET, LEFT BUITENKANT STREET TO GOLDEN ACRE (CAPE TOWN). PAE2 CAPE TOWN - ATLANTIS VIA KILLARNEY/MELKBOS

REVERSE OF PAE3

PAE4 ATLANTIS - MONTAGUE GARDENS VIA MELKBOS/KILLARNEY

DEPART FROM CNR C.STARKE & C.UYS VIA C.UYS, RIGHT KERRIA, LEFT GARDENIA, THEN OVER CHAREL UYS INTO GARDENIA,, GROSVENOR, THEN RIGHT PALMER, LEFT MEERMIN, RIGHT REYGERSDAL, LEFT CHAREL UYS, LEFT SAMPSON, RIGHT AROUND WESFLEUR, RIGHT ANNA, RIGHT GROSVENOR, LEFT

HERMES, LEFT DASSENBERG DRIVE, WESTCOAST ROAD, RIGHT MELKBOSSTRAND LEFT OTTO DU PLESSIS, (VIA MELKBOS), LEFT BIRKENHEAD, RIGHT LEFT BLAAUWBERG ROAD (VIA TABLE VIEW SHOPPING CENTRE), RIGHT KOEBERG ROAD, LEFT VIA MONTAGUE DRIVE TO MONTAGUE GARDENS. PAE8 ATLANTIS - EPPING

-----

DEPART FROM CNR C.STARKE & CHAREL UYS VIA CHAREL UYS, LEFT GROSVENOR (VIA SAXONSEA) VIA GROSVENOR, LEFT ANNA, LEFT BRUTUS, RIGHT CHAREL UYS, RIGHT REYGERSDAL, LEFT MEERMIN, RIGHT PALMER, LEFT GROSVENOR, OVER CHAREL UYS INTO GARDENIA, LEFT KERRIA, RIGHT OLD MAMRE ROAD, R304, LEFT TOWARDS N7, RIGHT OLD MAMRE ROAD, N7, VANGUARD DRIVE, LEFT CLOCKWISE AROUND BOFORS CIRCLE ACROSS VANGUARD DRIVE, LEFT AROUND GUNNERS CIRCLE, RIGHT BENBOW AVENUE TO EPPING TERMINUS. PAF2 ATLANTIS - MONTAGUE GARDENS VIA N7/KILLARNEY GARDENS

DEPART FROM CNR C.STARKE & CHAREL UYS VIA CHAREL UYS, RIGHT KERRIA, LEFT GARDENIA, OVER CHAREL UYS INTO GARDENIA, GROSVENOR, RIGHT PALMER, LEFT MEERMIN, RIGHT REYGERSDAL, LEFT CHAREL UYS, LEFT SAMPSON, RIGHT AROUND WESFLEUR, RIGHT ANNA, RIGHT GROSVENOR, LEFT HERMES, LEFT DASSENBERG DRIVE, LEFT REYGERSDAL, R304, OLD MAMRE ROAD TO N7, THEN RIGHT N7, RIGHT POTTSDAM, LEFT AROUND KILLARNEY ROAD (KILLARNEY GARDENS), LEFT POTSDAM, (VIA KILLARNEY) KOEBERG ROAD, LEFT VIA MONTAGUE DRIVE TO MONTAGUE GARDENS. PAG0 ATLANTIS - CAPE TOWN VIA KILLARNEY GDNS & MONTAGUE GARDENS

DEPART FROM CNR C.STARKE & CHAREL UYS VIA CHAREL UYS, RIGHT KERRIA, LEFT GARDENIA, OVER CHAREL UYS INTO GROSVENOR, RIGHT PALMER, LEFT MEERMIN, RIGHT REYGERSDAL, LEFT CHAREL UYS, LEFT SAMPSON, RIGHT AROUND WESFLEUR, RIGHT ANNA, RIGHT GROSVENOR, LEFT HERMES, LEFT DASSENBERG DRIVE, LEFT REYGERSDAL, R304 VIA OLD MAMRE ROAD, RIGHT N7, RIGHT POTSDAM, LEFT AROUND KILLARNEY ROAD (KILLARNEY GARDENS), LEFT POTSDAM, (VIA KILLARNEY) KOEBERG ROAD, LEFT MONTAGUE DRIVE, RIGHT BOSMANSDAM ROAD, LEFT KOEBERG ROAD, RIGHT VOORTREKKER ROAD, RIGHT AROUND SALT RIVER CIRCLE INTO ALBERT ROAD, NEW MARKET, STRAND STREET EXTENTION, LEFT BUITENKANT TO GOLDEN ACRE TERMINUS (CAPE TOWN). PAG2 MALMESBURY VIA PHILAPDELPHIA - ATLANTIS

DEPART MALMESBURY TERMINUS VIA MALMESBURY MAIN ROAD, LEFT OLD MAMRE/DARLING ROAD, LEFT PHILAPDELPHIA ROAD TO PHILADELPHIA TERMINUS, RETURNING RIGHT INTO OLD MAMRE/DARLING ROAD, LEFT BLOMBOS ROAD, RIGHT VIA CHRISHOPER STARKE DRIVE TO ATLANTIS.

PAG6 ATLANTIS - CAPE TOWN VIA MELKBOS/KILLARNEY/M.GARDENS

DEPART FROM CNR C.STARKE & C.UYS VIA C.UYS, RIGHT KERRIA, LEFT GARDENIA, THEN OVER CHAREL UYS INTO GARDENIA, GROSVENOR, THEN RIGHT PALMER, LEFT MEERMIN, RIGHT REYGERSDAL, LEFT CHAREL UYS, LEFT SAMPSON, RIGHT AROUND WESFLEUR, RIGHT ANNA, RIGHT GROSVENOR, LEFT HERMES, LEFT DASSENBERG DRIVE, WESTCOAST ROAD, RIGHT WESTCOAST ACCESS ROAD, LEFT NAPOLEON ROAD, LEFT ATLANTIC, LEFT OU SKIP ROAD (ESCOM VILLAGE), LEFT MELKBOSSTRAND, RIGHT WESTCOAST ROAD, LEFT BLAAUWBERG

ROAD (VIA TABLE VIEW SHOPPING CENTRE), RIGHT KOEBERG ROAD, LEFT MONTAGUE DRIVE, RIGHT BOSMANDAM ROAD, LEFT KOEBERG ROAD, RIGHT VOORTREKKER ROAD, RIGHT ALBERT ROAD, NEW MARKET STREET, STRAND STREET, LEFT BUITENKANT STREET TO GOLDEN ACRE (CAPE TOWN).

PAG9 BELLVILLE VIA DURBANVILLE/KILLARNEY - ATLANTIS

DEPART BELLVILLE TERMINUS VIA CHARL MALAN, LEFT VOORTREKKER ROAD, RIGHT DURBAN ROAD, VIA WILLIE VAN SCHOOR ONTO DURBANVILLE ROAD, LEFT CHURCH STREET, LEFT RACECOURSE ROAD, LEFT TYGER VALLEY ROAD, RIGHT PLATTEKLOOF ROAD, RIGHT KOEBERG ROAD TO KILLARNEY TERMINUS. FROM KILLARNEY VIA KOEBERG ROAD, LEFT BLAAUWBERG ROAD, RIGHT WESCOAST ROAD, DASSENBERG DRIVE, RIGHT HERMES, RIGHT GROSVENOR AVENUE, LEFT ANNA ROAD, LEFT WESFLEUR ROAD, LEFT SAMPSON ROAD, RIGHT CHARL MALAN DRIVE, RIGHT REYGERSDAL DRIVE, LEFT MEERMIN ROAD, RIGHT PALMER ROAD, LEFT GROSVENOR AVENUE, ACROSS CHAREL UYS DRIVE, INTO GARDENIA STREET, RIGHT KERRIA AVENUE, LEFT VIA CHAREL UYS DRIVE TO CORNER OF CHRISTOPHER STARKE.

PAG8 ATLANTIS - BELLVILLE VIA KILLARNEY/DURBANVILLE

REVERSE OF PAG9

PAH0 SAXONSEA - HANOVER PARK VIA KILLARNEY/MONTAGUE GARDENS

DEPART SAXONSEA, LEFT GROSVENOR, LEFT ANNALAAN, LEFT BRUTUS, RIGHT CHAREL UYS, RIGHT RYGERSDAL, LEFT MEERMIN, RIGHT PALMER AVE., LEFT GROSVENOR INTO GARDENIA, THEN RIGHT KERRIA, LEFT CHAREL UYS (TOWARD ATLANTIS INDUSTRIA), LEFT DASSENBERG

DRIVE, WESTCOAST ROAD, LEFT BLAAUWBERG (VIA TABLE VIEW SHOPPING CENTRE), LEFT KOEBERG ROAD (VIA KILLARNEY TERMINUS), RIGHT KOEBERG ROAD, LEFT MONTAGUE DRIVE, LEFT BOSMANDAM ROAD, RIGHT N7, VANGUARD DRIVE, LEFT ONTO LANSDOWNE ROAD, RIGHT OTTERY ROAD, RIGHT LONEDOWNE ROAD, RIGHT STONELANDS ROAD, LEFT VIA SURRAN ROAD TO HANOVER PARK TERMINUS. PAH4 ATLANTIS - CAPE TOWN VIA MELKBOS/BLOUBERG/KILLARNEY

DEPART FROM CNR C.STARKE & C.UYS VIA C.UYS, RIGHT KERRIA, LEFT GARDENIA, THEN OVER CHAREL UYS INTO GARDENIA,, GROSVENOR, THEN RIGHT PALMER, LEFT MEERMIN, RIGHT REYGERSDAL, LEFT CHAREL UYS, LEFT SAMPSON, RIGHT AROUND WESFLEUR, RIGHT ANNA, RIGHT GROSVENOR, LEFT HERMES, LEFT DASSENBERG DRIVE, WESTCOAST ROAD, RIGHT WESTCOAST ACCESS ROAD, LEFT NAPOLEON ROAD, LEFT ATLANTIC, LEFT OU SKIP ROAD (ESCOM VILLAGE), OTTO DU PLESSIS (BLOUBERGSTRAND), BEACH ROAD, LEFT BLAAUWBERG ROAD (VIA TABLE VIEW SHOPPING CENTRE), RIGHT KOEBERG ROAD, RIGHT VOORTREKKER ROAD, RIGHT ALBERT ROAD, NEWMARKET STREET, STRAND STREET, LEFT BUITENKANT STREET TO GOLDEN ACRE (CAPE TOWN).

PAH5 CAPE TOWN - ATLANTIS VIA KILLARNEY/BLOUBERG/MELKBOS

REVERSE OF PAH4 PAH7 DARLING - ATLANTIS (VIA ATLANTIS IND.)

DEPART DARLING TERMINUS IN 17TH AVENUE, LEFT DURBAN ROAD, LEFT CALEDON, RIGHT CHURCH STREET LEFT INTO OLD MAMRE/DARLING STREET, DASSENBERG DRIVE, LEFT HERMES (ATLANTIS) RIGHT GROSVENOR, LEFT ANNA, LEFT WESFLEUR, RIGHT CHAREL UYS DRIVE, RIGHT REYGERSDAL, LEFT MEERMIN, RIGHT PALMER, LEFT AROUND GROSVENOR, RIGHT GARDENIA, RIGHT KERRIALAAN, LEFT VIA CHAREL UYS RIGHT CHRISTOPER STARKE (ATLANTIS INDUSTRIA), LEFT TOM HENSILWOOD, RIGHT AROUND NEIL HARE, LEFT JOHN VAN NIEKERK, RIGHT AROUND NEIL HARE, RIGHT CHARLES PIERS, RIGHT VIA WILLIAM GOURLEY TO A.D.E. PAH6 ATLANTIS - DARLING (VIA ATLANTIS IND.)

\_\_\_\_\_

REVERSE OF PAH7 PAH8 DARLING - ATLANTIS

-----

DEPART DARLING TERMINUS IN 17TH AVENUE, LEFT DURBAN ROAD, LEFT CALEDON, RIGHT CHURCH STREET LEFT INTO OLD MAMRE/DARLING STREET, DASSENBERG DRIVE, LEFT HERMES (ATLANTIS) RIGHT GROSVENOR, LEFT ANNA, LEFT WESFLEUR, RIGHT CHAREL UYS DRIVE, RIGHT REYGERSDAL, LEFT MEERMIN, RIGHT PALMER, LEFT AROUND GROSVENOR, RIGHT GARDENIA, RIGHT KERRIALAAN, LEFT VIA CHAREL UYS TO CORNER OF CHRISTOPER STARKE.

PAH9 ATLANTIS - DARLING

REVERSE OF PAH8 PAI0 CAPE TOWN VIA KILLARNEY/S.DAVID BAIRD/MELKBOS/ESCOM - ATLANTIS

DEPART GOLDEN ACRE TERMINUS, (CAPE TOWN) RIGHT LOWER PLEIN STREET, RIGHT STRAND STREET EXTENTION, NEWMARKET STREET, ALBERT ROAD, LEFT VOORTREKKER ROAD, LEFT KOEBERG ROAD VIA KILLARNEY, LEFT BLAAUWBERG ROAD, RIGHT MARINE DRIVE, LEFT AROUND SIR DAVID BAIRD, LEFT MARINE DRIVE, VIA BLOUBERG, MELKBOS, LEFT OU SKIP

PAD, RIGHT ATLANTIS ROAD, RIGHT AROUND NAPOLEON, RIGHT WESCOAST ACCESS, LEFT WESTCOAST ROAD, DASSENBERG DRIVE, RIGHT HERMES AVENUE, RIGHT GROSVENOR AVENUE, LEFT ANNA AVENUE, LEFT VIA WESFLEUR, LEFT SAMPSON ROAD, RIGHT CHAREL UYS DRIVE, RIGHT REYGERSDAL DRIVE, LEFT MEERMIN ROAD, RIGHT PALMER AVENUE, LEFT GROSVENOR AVENUE, ACROSS CHAREL UYS DRIVE INTO GARDENIA STREET, RIGHT KERRIA AVENUE, LEFT VIA CHAREL UYS DRIVE TO CORNER OF C.STARKE.

PAI3 CAPE TOWN VIA MARINE DRIVE - ATLANTIS

DEPART CAPE TOWN (GOLDEN ACRE TERMINUS), LEFT LOWER PLEIN, RIGHT DARLING STREET, RIGHT ADDERLEY STREET, HEERENGRACHT, RIGHT HERZOG BLVD, LEFT OSWALD PIROW, RIGHT N1, LEFT MARINE DRIVE, WESCOAST ROAD, DASSENBERG DRIVE, RIGHT HERMES AVENUE, RIGHT GROSVENOR AVENUE, LEFT ANNA AVENUE, LEFT WESFLEUR ROAD, LEFT SAMPSON.

RIGHT CHAREL UYS DRIVE, RIGHT REYGERSDAL DRIVE, LEFT MEERMIN ROAD, RIGHT PALMER AVENUE, LEFT GROSVENOR AVENUE, ACROSS CHAREL UYS DRIVE INTO GARDENIA STREET, RIGHT KERRIA AVENUE, LEFT CHAREL UYS DRIVE TO CORNER OF C.STARKE. PAI2 ATLANTIS VIA MARINE DRIVE - CAPE TOWN

#### REVERSE OF PAI3

PAI6 TOLLGATE (WOODSTOCK) - ATLANTIS VIA MAIN RD./DURHAM/MARINE DR

DEPART FROM TOLLGATE DEPOT (WOODSTOCK) VIA SIR LOWRY'S ROAD, VICTORIA ROAD, LEFT DURHAM ROAD, SALT RIVER TRAFFIC CIRCLE, LEFT ALBERT ROAD, RIGHT LOWER CHURCH, RIGHT N1, LEFT MARINE DRIVE, WESCOAST ROAD, DASSENBERG DRIVE, RIGHT HERMES AVENUE, RIGHT GROSVENOR AVENUE, LEFT ANNA AVENUE, LEFT BRUTUS, RIGHT CHAREL UYS DRIVE, RIGHT REYGERSDAL DRIVE, LEFT MEERMIN ROAD, RIGHT PALMER AVENUE, LEFT GROSVENOR AVENUE, ACROSS CHAREL UYS DRIVE INTO GARDENIA STREET, RIGHT KERRIA AVENUE, LEFT CHAREL UYS DRIVE TO CNR C.STARKE.

# PAJ0 DU NOON - ATLANTIS VIA N7

DEPART FROM DU NOON ON POTSDAM ROAD, VIA POTSDAM, LEFT N7, LEFT R304, OLD MAMRE/DARLING ROAD, REYGERSDAL ROAD, LEFT KERRIA, (ATLANTIS), RIGHT GARDENIA, OVER CHAREL UYS INTO GARDENIA, THEN AROUND GARDENIA, RIGHT PALMER, LEFT MEERMIN, RIGHT REYGERDAL, LEFT CHAREL UYS, LEFT SAMPSON, RIGHT WESFLEUR, RIGHT ANNA, RIGHT GROSVENOR, LEFT HERMES TO SAXONSEA TERMINUS. PAJ2 CAMBRIDGE - DASSENBERG VIA CHATSWORTH

DEPART FROM CAMBRIDGE TERMINUS VIA KOEBERG ROAD, RIGHT BOSMANSDAM ROAD, LEFT MONTAGUE DRIVE, RIGHT KOEBERG ROAD, (VIA KILLARNEY), POTSDAM ROAD, LEFT N7, LEFT VIA DASSENBERG ROAD, CHATSWORTH ROAD TO CHATSWORTH TERMINUS. RETURN VIA CHATSWORTH ROAD AND DASSENBERG ROAD TO DASSENBERG TERMINUS. PAJ6 CAMBRIDGE - ATLANTIS VIA KILLARNEY

DEPART FROM CAMBRIDGE TERMINUS VIA KOEBERG ROAD, LEFT BLAAUWBERG ROAD, RIGHT WESTCOAST ROAD, DASSENBERG DRIVE, RIGHT HERMES AVENUE, RIGHT GROSVENOR AVENUE, LEFT ANNA AVENUE, LEFT VIA WESFLEUR, LEFT SAMPSON ROAD, RIGHT CHAREL UYS DRIVE, RIGHT REYGERSDAL DRIVE, LEFT MEERMIN ROAD, RIGHT PALMER AVENUE, LEFT GROSVENOR AVENUE, ACROSS CHAREL UYS DRIVE INTO GARDENIA STREET, RIGHT KERRIA AVENUE, LEFT VIA CHAREL UYS DRIVE TO CORNER OF C.STARKE.

PAJ7 ATLANTIS - CAMBRIDGE VIA KILLARNEY

REVERSE OF PAJ6 PAJ8 ATLANTIS - CAPE TOWN VIA KILLARNEY/M.GARDENS

DEPART FROM CNR C.STARKE & C.UYS VIA C.UYS, RIGHT KERRIA, LEFT GARDENIA, THEN OVER CHAREL UYS INTO GARDENIA,, GROSVENOR, THEN RIGHT PALMER, LEFT MEERMIN, RIGHT REYGERSDAL, LEFT CHAREL UYS, LEFT SAMPSON, RIGHT AROUND WESFLEUR, RIGHT ANNA, RIGHT GROSVENOR, LEFT HERMES, LEFT DASSENBERG DRIVE, WESTCOAST ROAD, LEFT BLAAUWBERG (VIA TABLE VIEW SHOPPING CENTRE), RIGHT KOEBERG ROAD, LEFT MONTAGUE DRIVE, RIGHT BOSMANDAM ROAD, LEFT KOEBERG ROAD, RIGHT VOORTREKKER ROAD, RIGHT ALBERT ROAD, NEW MARKET STREET, STRAND STREET, LEFT BUITENKANT STREET TO GOLDEN ACRE (CAPE TOWN).

PAK0 CAPE TOWN - ATLANTIS VÍA KILLARNEY/BLOUBERG/MELKBOS/SHERWOOD PARK

DEPART GOLDEN ACRE TERMINUS, (CAPE TOWN) RIGHT LOWER PLEIN STREET, RIGHT STRAND STREET EXTENTION, NEW MARKET STREET, ALBERT ROAD, LEFT VOORTREKKER ROAD, LEFT KOEBERG ROAD VIA KILLARNEY, LEFT BLAAUWBERG ROAD, RIGHT MARINE DRIVE, VIA BLOUBERG, MELKBOS, LEFT OU SKIP PAD, RIGHT ATLANTIS ROAD, RIGHT AROUND NAPOLEON.

RIGHT WESCOAST ACCESS, LEFT WESTCOAST ROAD, DASSENBERG DRIVE, RIGHT HERMES AVENUE, RIGHT GROSVENOR AVENUE, LEFT ANNA AVENUE, LEFT BRUTUS, THEN OVER CHAREL UYS INTO SHERWOOD, THEN RIGHT MONTREAL, RIGHT SAMPSON, LEFT CURLEW, RIGHT KERRIA, LEFT VIA CHAREL UYS DRIVE TO CORNER OF C.STARKE. PAK2 ATLANTIS - CAPE TOWN VIA MARINE DR/DURHAM RD/MAIN RD

DEPART FROM CNR C.STARKE & C.UYS VIA C.UYS, RIGHT KERRIA, LEFT GARDENIA, THEN OVER CHAREL UYS INTO GARDENIA, GROSVENOR, THEN RIGHT PALMER, LEFT MEERMIN, RIGHT REYGERSDAL, LEFT CHAREL UYS, LEFT SAMPSON, RIGHT AROUND WESFLEUR, RIGHT ANNA, RIGHT GROSVENOR, LEFT HERMES, LEFT DASSENBERG DRIVE, WESTCOAST ROAD, MARINE

DRIVE, LEFT LOWER CHURCH, LEFT ALBERT ROAD, RIGHT DURHAM ROAD (SALT RIVER), RIGHT VICTORIA ROAD, SIR LOWRY ROAD, RIGHT BUITENKANT ROAD TO GOLDEN ACRE TERMINUS.

PAK5 CAPE TOWN VIA MARINE DRIVE - ATLANTIS

DEPART CAPE TOWN (GOLDEN ACRE TERMINUS), LEFT LOWER PLEIN, RIGHT DARLING STREET, RIGHT ADDERLEY STREET, HEERENGRACHT, RIGHT HERTZOG BOULEVARD, LEFT OSWALD PIROW, RIGHT N1, LEFT MARINE DRIVE, WESCOAST ROAD, DASSENBERG DRIVE, RIGHT HERMES AVENUE, RIGHT GROSVENOR AVENUE, LEFT ANNA AVENUE, LEFT WESFLEUR ROAD, LEFT SAMPSON, RIGHT CHAREL UYS DRIVE, RIGHT REYGERSDAL DRIVE, LEFT MEERMIN ROAD, RIGHT PALMER AVENUE, LEFT GROSVENOR AVENUE, ACROSS CHAREL UYS DRIVE INTO GARDENIA STREET, RIGHT KERRIA AVENUE, LEFT CHAREL UYS DRIVE TO CORNER OF C.STARKE. PAL0 MONTAGUE GARDENS - ATLANTIS VIA KILLARNEY/BLOUBERG/MELKBOS

DEPART FROM MONTAGUE GARDENS VIA MONTAGUE DRIVE, THEN RIGHT KOEBERG ROAD, (VIA KILLARNEY), RETURN RIGHT ONTO KOEBERG ROAD, THEN RIGHT BLAAUWBERG ROAD, RIGHT MARINE DRIVE, BEACH ROAD, OTTO DU PLESSIS DRIVE, OU SKIP PAD, RIGHT ATLANTIS ROAD, RIGHT AROUND NAPOLEON, RIGHT WESCOAST ACCESS, LEFT WESTCOAST ROAD, DASSENBERG DRIVE, RIGHT HERMES AVENUE, RIGHT GROSVENOR AVENUE, LEFT ANNA AVENUE,

LEFT VIA WESFLEUR, LEFT SAMPSON ROAD, RIGHT CHAREL UYS DRIVE, RIGHT REYGERSDAL DRIVE, LEFT MEERMIN ROAD, RIGHT PALMER AVENUE, LEFT GROSVENOR AVENUE, ACROSS CHAREL UYS DRIVE INTO GARDENIA STREET, RIGHT KERRIA AVENUE, LEFT VIA CHAREL UYS DRIVE TO CORNER OF C.STARKE. PAL2 SALT RIVER - ATLANTIS VIA KILLARNEY/WESTCOAST RD

DEPART FROM SALT RIVER MARKET VIA VOORTREKKER ROAD, LEFT KOEBERG ROAD, (VIA KILLARNEY TERMINUS), RETURN RIGHT ONTO KOEBERG ROAD, THEN RIGHT BLAAUWBERG RIGHT WESTCOAST ROAD, DASSENBERG DRIVE, RIGHT HERMES AVENUE, RIGHT GROSVENOR AVENUE, LEFT ANNA AVENUE, LEFT VIA WESFLEUR, LEFT SAMPSON ROAD, RIGHT CHAREL UYS

DRIVE, RIGHT REYGERSDAL DRIVE, LEFT MEERMIN ROAD, RIGHT PALMER AVENUE, LEFT GROSVENOR AVENUE, ACROSS CHAREL UYS DRIVE INTO GARDENIA STREET, RIGHT KERRIA AVENUE, LEFT VIA CHAREL UYS DRIVE TO CORNER OF C.STARKE. PAL4 ATLANTIS - MELKBOS VIA KOEBERG POWER STN/ESCOM VILLAGE

DEPART FROM CNR C.STARKE & C.UYS VIA C.UYS, RIGHT KERRIA, LEFT GARDENIA THEN OVER CHAREL UYS INTO GARDENIA, GROSVENOR, THEN RIGHT PALMER, LEFT MEERMIN, RIGHT REYGERSDAL, LEFT CHAREL UYS, LEFT SAMPSON, RIGHT AROUND WESFLEUR, RIGHT ANNA, RIGHT GROSVENOR, LEFT HERMES, LEFT DASSENBERG DRIVE, WESTCOAST ROAD, RIGHT

KOEBERG POWER STN ACCESS ROAD, THEN RETURN RIGHT INTO WESTCOAST ROAD, THEN RIGHT DYNEFONTEIN ACCESS ROAD, LEFT NAPOLEON ROAD, LEFT ATLANTIC, LEFT OU SKIP ROAD (ESCOM VILLAGE), OTTO DU PLESSIS (BLOUBERGSTRAND), (MELKBOS), LEFT VIA ATLANTIC BEACH ROAD TO CORNER OF WESTCOAST ROAD PAO1 KILLARNEY - ATLANTIS VIA SAXONSEA/SHERWOOD PARK

DEPART FROM KILLARNEY, THEN RIGHT KOEBERG ROAD, RIGHT BLAAUWBERG ROAD, RIGHT WESTCOAST ROAD, DASSENBERG DRIVE, RIGHT HERMES AVENUE, RIGHT GROSVENOR AVENUE, LEFT ANNA AVENUE, LEFT BRUTUS, THEN OVER CHAREL UYS INTO SHERWOOD PARK, THEN RIGHT MONTREAL, RIGHT SAMPSON, LEFT CURLEW, RIGHT KERRIA, LEFT VIA CHAREL UYS DRIVE TO CORNER OF C.STARKE PAO5 ATLANTIS - CAPE TOWN VIA KILLARNEY/M.GARDENS

DEPART FROM CNR C.STARKE & C.UYS VIA C.UYS, RIGHT KERRIA, LEFT GARDENIA, THEN OVER CHAREL UYS INTO GARDENIA,, GROSVENOR, THEN RIGHT PALMER, LEFT MEERMIN, RIGHT REYGERSDAL, LEFT CHAREL UYS, LEFT SAMPSON, RIGHT AROUND WESFLEUR, RIGHT ANNA, RIGHT GROSVENOR, LEFT HERMES, LEFT DASSENBERG DRIVE, WESTCOAST ROAD, LEFT BLAAUWBERG (VIA TABLE VIEW SHOPPING CENTRE), RIGHT KOEBERG ROAD, LEFT MONTAGUE DRIVE, RIGHT BOSMANDAM ROAD, LEFT KOEBERG ROAD, RIGHT VOORTREKKER ROAD, RIGHT ALBERT ROAD, NEW MARKET STREET, STRAND STREET, LEFT BUITENKANT STREET TO GOLDEN ACRE (CAPE TOWN).

PAO4 CAPE TOWN - ATLANTIS VIA M.GARDENS/KILLARNEY

**REVERSE OF PAO5** 

PAQ6 ATLANTIS - CAPE TOWN VIA SHERWOOD PARK/KILLARNEY

DEPART FROM CNR C.STARKE & C.UYS VIA C.UYS, RIGHT KERRIA, LEFT CURLEW

RIGHT SAMPSON (VIA BEACON HILL), LEFT MONTREAL, LEFT SHERWOOD, THEN OVER CHAREL UYS INTO BRUTUS, THEN RIGHT ANNA, RIGHT GROSVENOR, LEFT HERMES, LEFT DASSENBERG DRIVE, WESTCOAST ROAD, LEFT BLAAUWBERG ROAD (VIA TABLE VIEW SHOPPING CENTRE), RIGHT KOEBERG ROAD, RIGHT VOORTREKKER ROAD, RIGHT ALBERT ROAD, NEW MARKET STREET, STRAND STREET, LEFT BUITENKANT STREET TO GOLDEN ACRE (CAPE TOWN) PAQ8 DARLING VIA MAMRE/KILLARNEY/M.GARDENS - CAPE TOWN

DEPART FROM 17TH AVENUE, LEFT DURBAN ROAD, LEFT CALEDON, RIGHT CHURCH, LEFT DARLING MAIN ROAD, OLD MAMRE/DARLING ROAD, RIGHT DASSENBERG DRIVE, LEFT WESTCOAST ROAD, LEFT BLAAUWBERG ROAD, RIGHT KOEBERG ROAD, KILLARNEY, LEFT MONTAGUE DRIVE, RIGHT BOSMANDAM ROAD, LEFT KOEBERG ROAD, RIGHT VOORTREKKER ROAD, AROUND SALT RIVER TRAFFIC CIRCLE INTO ALBERT ROAD, NEW MARKET STREET, LEFT BUITENKANT STREET TO CAPE TOWN.

PAQ9 CAPE TOWN - DARLING VIA M.GARDENS/KILLARNEY/MAMRE

REVERSE OF PAQ8 PAS5 CAPE TOWN VIA KILLARNEY - ATLANTIS

DEPART GOLDEN ACRE TERMINUS, (CAPE TOWN) RIGHT LOWER PLEIN STREET, RIGHT STRAND STREET EXTENTION, NEW MARKET STREET, ALBERT ROAD, LEFT VOORTREKKER ROAD, LEFT KOEBERG ROAD VIA KILLARNEY, LEFT BLAAUWBERG ROAD, RIGHT WESTCOAST ROAD, DASSENBERG DRIVE, RIGHT HERMES AVENUE, RIGHT GROSVENOR AVENUE, LEFT ANNA AVENUE, LEFT VIA WESFLEUR, LEFT SAMPSON ROAD, RIGHT CHAREL UYS DRIVE, RIGHT REYGERSDAL DRIVE, LEFT MEERMIN ROAD, RIGHT PALMER AVENUE, LEFT GROSVENOR AVENUE, ACROSS CHAREL UYS DRIVE INTO GARDENIA STREET, RIGHT KERRIA AVENUE, LEFT VIA CHAREL UYS DRIVE TO CORNER OF C.STARKE. PAS4 ATLANTIS - CAPE TOWN VIA KILLARNEY

REVERSE OF PAS5 PAT3 CAPE TOWN VIA KILLARNEY - ATLANTIS

DEPART GOLDEN ACRE TERMINUS, (CAPE TOWN) RIGHT LOWER PLEIN STREET, RIGHT STRAND STREET EXTENTION, NEW MARKET STREET, ALBERT ROAD, LEFT VOORTREKKER ROAD, LEFT KOEBERG ROAD VIA KILLARNEY, LEFT BLAAUWBERG ROAD, RIGHT WESTCOAST ROAD, DASSENBERG DRIVE, RIGHT HERMES AVENUE, RIGHT GROSVENOR AVENUE, LEFT ANNA AVENUE, LEFT VIA WESFLEUR, LEFT SAMPSON ROAD, RIGHT CHAREL UYS DRIVE, RIGHT REYGERSDAL DRIVE, LEFT MEERMIN ROAD, RIGHT PALMER AVENUE, LEFT GROSVENOR AVENUE, ACROSS CHAREL UYS DRIVE INTO GARDENIA STREET, RIGHT KERRIA AVENUE, LEFT VIA CHAREL UYS DRIVE TO CORNER OF C.STARKE

PAT2 ATLANTIS - CAPE TOWN VIA KILLARNEY

REVERSE OF PAT3

PAT7 CAPE TOWN VIA WOODSTOCK, MARINE DR./P.EILAND - ATLANTIS

DEPART FROM CAPE TOWN (GOLDEN ACRE TERMINUS), RIGHT PLEIN STREET, RIGHT STRAND STREET EXTENTION, NEW MARKET STREET, LEFT OVER WOODSTOCK BRIDGE, RIGHT TABLE BAY BOULEVARD, LEFT MARINE DRIVE, RIGHT PAARDEN EILAND ROAD, LEFT CARLISLE STREET, LEFT SECTION STREET, RIGHT SERVICE STREET, RIGHT HEATHERTON STREET, LEFT MILNER ROAD, RIGHT MILNER ONTO OTTO DU PLESSIS DRIVE, WEST COAST ROAD, DASSENBERG DRIVE, RIGHT HERMES AVENUE, RIGHT GROSVENOR AVENUE, LEFT ANNA AVENUE, LEFT BRUTUS, RIGHT CHAREL UYS DRIVE, RIGHT REYGERSDAL DRIVE, LEFT MEERMIN ROAD, RIGHT PALMER AVENUE, LEFT GROSVENOR AVENUE, ACROSS CHAREL UYS DRIVE INTO GARDENIA STREET, RIGHT KERRIA AVENUE, LEFT CHAREL UYS DRIVE TO C/O CHRISTOPHER STARKE.

PAT6 ATLANTIS - CAPE TOWN VIA P.EILAND/MARINE DR./WOODSTOCK

REVERSE OF PAT7 PAT9 CAPE TOWN - ATLANTIS VIA KILLARNEY/MELKBOS DEPART GOLDEN ACRE TERMINUS, (CAPE TOWN) RIGHT LOWER PLEIN STREET, RIGHT STRAND STREET EXTENTION, NEW MARKET STREET, ALBERT ROAD, LEFT VOORTREKKER ROAD, LEFT KOEBERG ROAD VIA KILLARNEY, LEFT BLAAUWBERG ROAD, RIGHT WESTCOAST ROAD, LEFT LEFT BIRKENHEAD, RIGHT OTTO DU PLESSIS, OU SKIP PAD, RIGHT ATLANTIS ROAD, RIGHT WESTCOAST ACCESS, LEFT WEST COAST ROAD, DASSENBERG DRIVE, RIGHT HERMES AVENUE, RIGHT GROSVENOR AVENUE, LEFT ANNA AVENUE, LEFT VIA WESFLEUR, LEFT SAMPSON ROAD, RIGHT CHAREL UYS DRIVE, RIGHT REYGERSDAL DRIVE, LEFT MEERMIN ROAD, RIGHT PALMER AVENUE, LEFT GROSVENOR AVENUE, ACROSS CHAREL UYS DRIVE INTO GARDENIA STREET, RIGHT KERRIA AVENUE, LEFT VIA CHAREL UYS DRIVE TO CORNER OF C.STARKE.

PAU1 CAPE TOWN VIA MARINE DRIVE - ATLANTIS

DEPART CAPE TOWN (GOLDEN ACRE TERMINUS), LEFT LOWER PLEIN, RIGHT DARLING STREET, RIGHT ADDERLEY STREET, HEERENGRACHT, RIGHT HERTZOG BLVD, LEFT OSWALD PIROW, RIGHT N1, LEFT MARINE DRIVE, WESTCOAST ROAD, DASSENBERG DRIVE, RIGHT HERMES AVENUE, RIGHT GROSVENOR AVENUE, LEFT ANNA AVENUE, LEFT WESFLEUR ROAD, LEFT SAMPSON, RIGHT CHAREL UYS DRIVE, RIGHT REYGERSDAL DRIVE, LEFT MEERMIN ROAD, RIGHT PALMER AVENUE, LEFT GROSVENOR AVENUE, ACROSS CHAREL UYS DRIVE INTO GARDENIA STREET, RIGHT KERRIA AVENUE, LEFT CHAREL UYS DRIVE TO CORNER OF C.STARKE. PAU0 ATLANTIS VIA MARINE DRIVE - CAPE TOWN

REVERSE OF PAU1

PAU2 ATLANTIS - CAPE TOWN VIA KILLARNEY/P.EILAND/DURHAM RD.

DEPART FROM CNR C.STARKE & C.UYS VIA C.UYS, RIGHT KERRIA, LEFT GARDENIA, THEN OVER CHAREL UYS INTO GARDENIA, GROSVENOR, THEN RIGHT PALMER, LEFT MEERMIN, RIGHT REYGERSDAL, LEFT CHAREL UYS, LEFT

SAMPSON, RIGHT AROUND WESFLEUR, RIGHT ANNA, RIGHT GROSVENOR, LEFT HERMES, LEFT DASSENBERG DRIVE, WESTCOAST ROAD, LEFT BLAAUWBERG (VIA TABLE VIEW SHOPPING CENTRE), RIGHT KOEBERG ROAD, RIGHT SECTION ROAD, (PAARDEN EILAND), LEFT CARLISLE, RIGHT PAARDEN EILAND DRIVE, LEFT MARINE DRIVE, LEFT LOWER CHURCH, LEFT ALBERT ROAD, RIGHT DURHAM ROAD (SALT RIVER), RIGHT VICTORIA ROAD, SIR LOWRY ROAD, RIGHT BUITENKANT ROAD TO GOLDEN ACRE TERMINUS. PAV5 MONTAGUE GARDENS - ATLANTIS

\_\_\_\_\_

DEPART FROM MONTAGUE GARDENS, VIA MONTAGUE DRIVE, RIGHT KOEBERG ROAD, KILLARNEY TERMINUS, LEFT BLAAUWBERG ROAD, RIGHT OTTO DU PLESSIS DRIVE, WESTCOAST ROAD, DASSENBERG DRIVE, RIGHT HERMES AVENUE, RIGHT GROSVENOR AVENUE, LEFT ANNA AVENUE, LEFT BRUTUS, RIGHT CHAREL UYS DRIVE, RIGHT REYGERSDAL DRIVE, LEFT MEERMIN ROAD, RIGHT PALMER AVENUE, LEFT GROSVENOR AVENUE, ACROSS CHAREL UYS DRIVE INTO GARDENIA STREET, RIGHT KERRIA AVENUE, LEFT CHAREL UYS DRIVE TO TO CNR CHRISTOPHER STARKE. PAV9 HANOVER PARK - ATLANTIS VIA M.GARDENS/KILLARNEY

-----

DEPART HANOVER PARK TERMINUS, RIGHT SURRAN ROAD, RIGHT STONELANDS ROAD, LEFT LONEDOWN ROAD, LEFT VANGUARD DRIVE, N7, LEFT BOSMANDAM DRIVE, RIGHT MONTAGUE DRIVE, RIGHT KOEBERG ROAD TO KILLARNEY TERMINUS. THEN LEFT BLAAUWBERG ROAD, RIGHT WESTCOAST ROAD, DASSENBERG DRIVE, RIGHT HERMES AVENUE, RIGHT GROSVENOR AVENUE, LEFT ANNA AVENUE, LEFT VIA WESFLEUR, LEFT SAMPSON ROAD, RIGHT CHAREL UYS DRIVE, RIGHT REYGERSDAL DRIVE, LEFT MEERMIN ROAD, RIGHT PALMER AVENUE, LEFT GROSVENOR AVENUE, ACROSS CHAREL UYS DRIVE INTO GARDENIA STREET, RIGHT KERRIA AVENUE, LEFT VIA CHAREL UYS DRIVE TO CORNER OF C.STARKE.

PAV8 ATLANTIS - HANOVER PARK VIA KILLARNEY/M.GARDENS

REVERSE OF PAV9 PAW4 ATLANTIS - HANOVER PARK VIA KILLARNEY/PLATTEKLOOF RD.

DEPART FROM CNR C.STARKE & C.UYS VIA C.UYS, RIGHT KERRIA, LEFT GARDENIA,

THEN OVER CHAREL UYS INTO GARDENIA,, GROSVENOR, THEN RIGHT PALMER, LEFT MEERMIN, RIGHT REYGERSDAL, LEFT CHAREL UYS, LEFT SAMPSON, RIGHT AROUND WESFLEUR, RIGHT ANNA, RIGHT GROSVENOR, LEFT HERMES, LEFT DASSENBERG DRIVE, WESTCOAST ROAD, LEFT BLAAUWBERG (VIA TABLE VIEW SHOPPING CENTRE), RIGHT KOEBERG ROAD, LEFT PLATTEKLOOF ROAD, RIGHT N7, VANGUARD DRIVE, LEFT ONTO LANSDOWNE ROAD, RIGHT OTTERY ROAD, RIGHT LONEDOWNE ROAD, LEFT SURRAN ROAD TO HANOVER PARK TERMINUS PAW6 ATLANTIS - MELKBOS

FAWO ATLANTIS - ME

DEPART FROM CNR C.STARKE & C.UYS VIA C.UYS, RIGHT KERRIA, LEFT GARDENIA, THEN OVER CHAREL UYS INTO GARDENIA,, GROSVENOR, THEN RIGHT PALMER, LEFT MEERMIN, RIGHT REYGERSDAL, LEFT CHAREL UYS, LEFT SAMPSON, RIGHT AROUND WESFLEUR, RIGHT ANNA, RIGHT GROSVENOR, LEFT HERMES, LEFT DASSENBERG DRIVE, WESTCOAST ROAD, RIGHT WESTCOAST ACCESS ROAD, LEFT NAPOLEON ROAD, LEFT ATLANTIC, LEFT OU SKIP ROAD (ESCOM VILLAGE), OTTO DU PLESSIS DRIVE, THEN LEFT VIA ATLANTIC BEACH ROAD TO CORNER OF WESTCOAST ROAD PAW7 MELKBOS - ATLANTIS

REVERSE OF PAW6 PAW7 MELKBOS - ATLANTIS

DEPART FROM CNR BIRKENHEAD VIA OTTO DU PLESSIS, THEN RIGHT MELKBOSSTRAND, LEFT WESTCOAST ROAD, DASSENBERG DRIVE, RIGHT HERMES AVENUE, RIGHT GROSVENOR AVENUE, LEFT ANNA AVENUE, LEFT VIA WESFLEUR, LEFT SAMPSON ROAD, RIGHT CHAREL UYS DRIVE, RIGHT REYGERSDAL DRIVE, LEFT MEERMIN ROAD, RIGHT PALMER AVENUE, LEFT GROSVENOR AVENUE, ACROSS CHAREL UYS DRIVE INTO GARDENIA STREET, RIGHT KERRIA AVENUE, LEFT VIA CHAREL UYS DRIVE TO CORNER OF C.STARKE. PAW6 ATLANTIS - MELKBOS

**REVERSE OF PAW7** 

PAX2 ATLANTIS - CAPE TOWN VIA KILLARNEY/P.EILAND/DURHAM RD.

DEPART FROM CNR C.STARKE & C.UYS VIA C.UYS, RIGHT KERRIA, LEFT GARDENIA, THEN OVER CHAREL UYS INTO GARDENIA, GROSVENOR, THEN RIGHT PALMER, LEFT MEERMIN, RIGHT REYGERSDAL, LEFT CHAREL UYS, LEFT SAMPSON, RIGHT AROUND WESFLEUR, RIGHT ANNA, RIGHT GROSVENOR, LEFT

HERMES, LEFT DASSENBERG DRIVE, WESTCOAST ROAD, LEFT BLAAUWBERG (VIA TABLE VIEW SHOPPING CENTRE), RIGHT KOEBERG ROAD, RIGHT SECTION ROAD, (PAARDEN EILAND), LEFT CARLISLE, RIGHT PAARDEN EILAND DRIVE, LEFT MARINE DRIVE, LEFT LOWER CHURCH, LEFT ALBERT ROAD, RIGHT DURHAM ROAD (SALT RIVER), RIGHT VICTORIA ROAD, SIR LOWRY ROAD, RIGHT BUITENKANT ROAD TO GOLDEN ACRE TERMINUS.

PAX9 CAPE TOWN VIA KILLARNEY/SHERWOOD PARK - ATLANTIS

DEPART GOLDEN ACRE TERMINUS, (CAPE TOWN) RIGHT LOWER PLEIN STREET, RIGHT STRAND STREET EXTENTION, NEW MARKET STREET, ALBERT ROAD, LEFT VOORTREKKER ROAD, LEFT KOEBERG ROAD VIA KILLARNEY, LEFT BLAAUWBERG ROAD, RIGHT WESTCOAST ROAD, DASSENBERG DRIVE, RIGHT HERMES AVENUE, RIGHT GROSVENOR AVENUE, LEFT ANNA AVENUE, LEFT BRUTUS, THEN OVER CHAREL UYS INTO SHERWOOD, THEN RIGHT MONTREAL, RIGHT SAMPSON, LEFT CURLEW, RIGHT KERRIA, LEFT VIA CHAREL UYS DRIVE TO CORNER OF C.STARKE. PAY3 MONTAGUE GARDENS - ATLANTIS

\_\_\_\_\_

DEPART FROM MONTAGUE GARDENS, VIA MONTAGUE DRIVE, RIGHT KOEBERG ROAD, KILLARNEY TERMINUS, LEFT BLAAUWBERG ROAD, RIGHT OTTO DU PLESSIS DRIVE, WESTCOAST ROAD, DASSENBERG DRIVE, RIGHT HERMES AVENUE, RIGHT GROSVENOR AVENUE, LEFT ANNA AVENUE, LEFT BRUTUS, RIGHT CHAREL UYS DRIVE, RIGHT REYGERSDAL DRIVE, LEFT MEERMIN ROAD, RIGHT PALMER AVENUE, LEFT GROSVENOR AVENUE, ACROSS CHAREL UYS DRIVE INTO GARDENIA STREET, RIGHT KERRIA AVENUE, LEFT CHAREL UYS DRIVE TO CNR CHRISTOPHER STARKE

### PAY2 ATLANTIS - MONTAGUE GARDENS

REVERSE OF PAY3 PBA0 KOEBERG POWER STN - ATLANTIS VIA AVONDALE

DEPART FROM KOEBERG POWER STATION. VIA ATOMIC ROAD, LEFT WESCOAST ROAD, DASSENBERG DRIVE, RIGHT CHAREL UYS DRIVE, RIGHT KERRIA, LEFT GARDENIA STREET, THEN OVER CHAREL UYS DRIVE INTO GROSVENOR AVENUE (AVONDALE), RIGHT PALMER AVENUE, LEFT MEERMIN STREET, RIGHT REYGERSDAL AVENUE, RIGHT CHAREL UYS TO CORNER OF CHRISTOPHER STARKE PBC2 KOEBERG POWER STN. - ATLANTIS

DEPART FROM KOEBERG POWER STN. VIA ATOMIC ROAD, LEFT WESTCOAST ROAD, DASSENBERG DRIVE, RIGHT HERMES AVENUE, RIGHT GROSVENOR AVENUE, LEFT ANNA AVENUE, LEFT VIA WESFLEUR, LEFT SAMPSON ROAD, RIGHT CHAREL UYS DRIVE, RIGHT REYGERSDAL DRIVE, LEFT MEERMIN ROAD, RIGHT PALMER AVENUE, LEFT GROSVENOR AVENUE, ACROSS CHAREL UYS DRIVE INTO GARDENIA STREET, RIGHT KERRIA AVENUE, LEFT VIA CHAREL UYS DRIVE TO CORNER OF C.STARKE. QSA0 CHATSWORTH - CAPE TOWN VIA DASSENBERG/KILLARNEY/M.GARDENS

DEPART CHATSWORTH TERMINUS IN QUEENS ROAD, LEFT HUDSONSEN ROAD, RIGHT 1ST AVENUE, LEFT MALMESBURY ROAD, RIGHT LINKS, RIGHT MOUNTVIEW ROAD, RIGHT 2ND AVENUE, LEFT ABBOT STREET, RIGHT 5TH AVENUE INTO CHATSWORTH MAIN ROAD, LEFT DASSENBERG MAIN ROAD, RIGHT N7, RIGHT POTSDAM ROAD, KOEBERG ROAD VIA KILLARNEY, KOEBERG ROAD, LEFT MONTAGUE DRIVE, RIGHT BOSMANDAM ROAD, LEFT KOEBERG ROAD, RIGHT VOORTREKKER ROAD, RIGHT AROUND SALT RIVER TRAFFIC CIRCLE INTO ALBERT ROAD, NEWMARKET ROAD, STRAND STREET EXT., LEFT BUITENKANT STREET TO CAPE TOWN.

QSA1 CAPE TOWN - CHATSWORTH VIA M.GARDENS/KILLARNEY/DASSENBERG

REVERSE OF QSA0

QSA3 MALMESBURY - DASSENBERG VIA ABBOTSDALE/KALBASKRAAL

DEPART MALMESBURY TERMINUS IN ZAMIA STREET, LEFT JAKARANDA, LEFT UNKNOWN STREET, LEFT IRIS, RIGHT GARDENIA, RIGHT HANEKOM, LEFT LEEUBEKKIE, LEFT HIVICUS, RIGHT GARDENIA, LEFT FRAISIA, LEFT ACRELAAN, RIGHT JAKARANDA, RIGHT ACACIA, LEFT DISIA, RIGHT ABBOTSDALE ROAD, RIGHT N7 LEFT DASSENBERG MAIN ROAD TO DASSENBERG TERMINUS.

QSA2 DASSENBERG - MALMESBURY VIA KALBASKRAAL/ABBOTSDALE

REVERSE OF QSA3

QSB0 CHATSWORTH VIA DASSENBERG/PHILADELHIA/KILLARNEY - CAPE TOWN

DEPART CHATSWORTH TERMINUS IN QUEENS ROAD, LEFT HUDSONSEN ROAD, RIGHT 1ST AVENUE, LEFT MALMESBURY ROAD, RIGHT LINKS, RIGHT MOUNTVIEW ROAD, RIGHT 2ND AVENUE, LEFT ABBOT STREET, RIGHT 5TH AVENUE INTO CHATSWORTH MAIN ROAD, LEFT DASSENBERG MAIN ROAD, RIGHT N7, RIGHT POTSDAM ROAD, KOEBERG ROAD VIA KILLARNEY, KOEBERG ROAD, RIGHT VOORTREKKER ROAD, RIGHT AROUND SALT RIVER TRAFFIC CIRCLE INTO ALBERT ROAD, NEW MARKET ROAD, STRAND STREET EXT., LEFT BUITENKANT STREET TO CAPE TOWN. QSA5 CAPE TOWN - CHATSWORTH VIA KILLARNEY/PHILADELPHIA/DASSENBERG

QSA5 CAPE TOWN - CHATSWORTH VIA KILLARNEY/PHILADELPHIA/DASSENBE

REVERSE OF QSB0 QSB3 MALMESBURY - DASSENBERG

DEPART MALMESBURY TERMINUS VIA MALMESBURY ROAD LEFT INTO OLD MAMRE/DARLING ROAD, LEFT DASSENBERG MAIN ROAD TO DASSENBERG TERMINUS. QSB2 DASSENBERG - MALMESBURY

REVERSE OF QSB2

QSB6 CHATSWORTH VIA DASSENBERG - MALMESBURY

-----

DEPART CHATSWORTH TERMINUS IN QUEENS ROAD, LEFT HUDSONSEN ROAD, RIGHT 1ST AVENUE, LEFT MALMESBURY ROAD, RIGHT LINKS, RIGHT MOUNTVIEW ROAD, RIGHT 2ND AVENUE, LEFT ABBOT STREET, RIGHT 5TH AVENUE INTO CHATSWORTH MAIN ROAD, LEFT DASSENBERG MAIN ROAD, LEFT N7, VIA MALMESBURY ROAD TO MALMESBURY TERMINUS.

**QSB7 MALMESBURY - CHATSWORTH VIA DASSENBERG** 

REVERSE OF QSB6 QSB8 DARLING - MALMESBURY

DEPART DARLING TERMINUS IN 17TH AVENUE, LEFT DURBAN ROAD, LEFT CALEDON, RIGHT CHURCH STREET LEFT INTO OLD MAMRE/DARLING STREET, LEFT MALMESBURY ROAD TO TERMINUS QSB9 MALMESBURY - DARLING

REVERSE OF QSB8

QSC6 CHATSWORTH - ATLANTIS (VIA DASSENBERG)

DEPART CHATSWORTH TERMINUS IN QUEENS ROAD, LEFT HUDSONSEN ROAD, RIGHT 1ST AVENUE, LEFT MALMESBURY ROAD, RIGHT LINKS, RIGHT MOUNTVIEW ROAD, RIGHT 2ND AVENUE, LEFT ABBOT STREET, RIGHT 5TH AVENUE INTO CHATSWORTH MAIN ROAD, LEFT DASSENBERG MAIN ROAD, RIGHT N7, RIGHT KLEIN DASSENBERG, LEFT OLD MAMRE DARLING ROAD, RIGHT BLOMBOS ROAD TO CNR CHRISTOPHER STARKE AND CHAREL UYS DRIVE.

QSC7 ATLANTIS - CHATSWORTH (VIA DASSENBERG)

REVERSE OF QSC6 QSD0 A.D.E. (ATLANTIS IND) - CHATSWORTH VIA DASSENBERG

DEPART FROM A.D.E. FACTORY VIA WILLIAM GOURLEY, LEFT NEIL HARE, LEFT JOHN VAN NIEKERK, THEN OVER CHAREL UYS DRIVE INTO JOHN VAN NIEKERK, THEN RIGHT CHRISTOPHER STARKE, LEFT BLOMBOS ROAD, LEFT OLD MAMRE ROAD, RIGHT KLEIN DASSENBERG ROAD, LEFT N7, LEFT VIA DASSENBERG ROAD TO DASSENBERG TERMINUS. RETURN ALONG DASSENBERG ROAD, THEN LEFT VIA CHATSWORTH ROAD TO CHATSWORTH TERMINUS.

QSD6 CHATSWORTH VIA DASSENBERG/PHILADELHIA/KILLARNEY - CAPE TOWN

DEPART CHATSWORTH TERMINUS IN QUEENS ROAD, LEFT HUDSONSEN ROAD, RIGHT 1ST AVENUE, LEFT MALMESBURY ROAD, RIGHT LINKS, RIGHT MOUNTVIEW ROAD, RIGHT 2ND AVENUE, LEFT ABBOT STREET, RIGHT 5TH AVENUE INTO CHATSWORTH MAIN ROAD, LEFT DASSENBERG MAIN ROAD, RETURN OVER N7 INTO KALBASKRAAL ROAD. RETURN LEFT INTO THE

N7, THEN RIGHT KLEIN DASSENBERG DRIVE, RIGHT MELKBOS (ATLANTIS IND), LEFT CHRISTOPHER STARKE, THEN ACROSS CHAREL UYS INTO CHRISTOPHER STARKE, LEFT JOHAN VAN NIEKERK, THEN OVER CHAREL UYS INTO JOHN VAN NIEKERK, THEN RIGHT NEIL HARE, RIGHT CHARLES PIERS, RIGHT VIA WILLIAM GOURLAY TO A.D.E. QSG2 CHATSWORTH - CAPE TOWN VIA DASSENBERG/KILLARNEY

DEPART CHATSWORTH TERMINUS IN QUEENS ROAD, LEFT HUDSONSEN ROAD, RIGHT 1ST AVENUE, LEFT MALMESBURY ROAD, RIGHT LINKS, RIGHT MOUNTVIEW ROAD, RIGHT 2ND AVENUE, LEFT ABBOT STREET, RIGHT 5TH AVENUE INTO CHATSWORTH MAIN ROAD, LEFT DASSENBERG MAIN ROAD, RIGHT N7, RIGHT POTSDAM ROAD, (VIA KILLARNEY), KOEBERG ROAD, RIGHT VOORTREKKER ROAD, RIGHT AROUND SALT RIVER TRAFFIC CIRCLE INTO ALBERT ROAD, NEW MARKET ROAD, STRAND STREET EXT., LEFT BUITENKANT STREET TO CAPE TOWN

QSG3 CAPE TOWN - CHATSWORTH VIA KILLARNEY/DASSENBERG

REVERSE OF QSG2 QTA8 PELLA - KOEBERG POWER STN. (VIA ATLANTIS)

DEPART PELLA TERMINUS VIA PELLA ROAD, LEFT OLD MAMRE/DARLING ROAD, DASSENBERG DRIVE, LEFT HERMES (ATLANTIS) RIGHT GROSVENOR, LEFT ANNA, LEFT WESFLEUR, RIGHT CHAREL UYS DRIVE, RIGHT REYGERSDAL, LEFT MEERMIN, RIGHT PALMER, LEFT AROUND GROSVENOR, RIGHT GARDENIA, RIGHT KERRIALAAN, LEFT VIA CHAREL UYS DRIVE, LEFT WESTCOAST ROAD, RIGHT VIA ATOMIC ROAD TO KOEBERG POWER STATION.

QTA9 KOEBERG POWER STN. - PELLA (VIA ATLANTIS)

REVERSE OF QTA8 QTB8 DARLING - MELKBOS VIA MAMRE/KOEBERG POWER STN

DEPART FROM 17TH AVENUE, LEFT DURBAN ROAD, LEFT CALEDON, RIGHT CHURCH, LEFT DARLING MAIN ROAD, OLD MAMRE/DARLING ROAD, RIGHT MAMRE MAIN ROAD, RIGHT OLD MAMRE/DARLING ROAD, RIGHT DASSENBERG DRIVE, LEFT WESTCOAST ROAD, THEN RIGHT DYNEFONTEIN ACCESS ROAD, LEFT NAPOLEON ROAD, LEFT ATLANTIC, LEFT OU SKIP ROAD (ESCOM VILLAGE), OTTO DU PLESSIS (BLOUBERGSTRAND), (MELKBOS), LEFT VIA ATLANTIC BEACH ROAD TO CORNER OF WESTCOAST ROAD. QTB9 MELKBOS - DARLING VIA KOEBERG POWER STN/MAMRE

REVERSE OF QTB8 QTI2 DARLING - ATLANTIS VIA MAMRE

DEPART DARLING TERMINUS IN 17TH AVENUE, LEFT DURBAN ROAD, LEFT CALEDON, RIGHT CHURCH STREET LEFT INTO OLD MAMRE/DARLING STREET, RIGHT MAMRE MAIN ROAD (VIA MAMRE TERMINUS), RIGHT ENON, LEFT VIA PARADISE ROAD, LEFT SILVERSTROOM RIGHT OLD MAMRE/DARLING ROAD, LEFT VIA PELLA ROAD TO PELLA TERMINUS. RETURNING VIA PELLA

ROAD, LEFT OLD MAMRE/DARLING ROAD, DASSENBERG DRIVE, LEFT HERMES (ATLANTIS) RIGHT GROSVENOR, LEFT ANNA, LEFT WESFLEUR, RIGHT CHAREL UYS DRIVE, RIGHT REYGERSDAL, LEFT MEERMIN, RIGHT PALMER, LEFT AROUND GROSVENOR, RIGHT GARDENIA, RIGHT KERRIALAAN, LEFT VIA CHAREL UYS DRIVE TO CNR CHRISTOPHER STARKE.

QTI3 ATLANTIS - DARLING (VIA MAMRE)

REVERSE OF QTI2 QTI3 ATLANTIS - YSTERFONTEIN VIA MAMRE/DARLING

DEPART FROM CORNER OF CHRISTOPHER STARKE VIA CHAREL UYS, R304, OLD MAMRE DARLING ROAD, LEFT SILVERSTROOM ROAD, RIGHT PARADISE ROAD, (MAMRE), LEFT MAMRE MAIN ROAD, LEFT OLD MAMRE DARLING ROAD, DARLING MAIN ROAD, RIGHT VIA LAPSTRAAT INTO P315 (DARLING), THEN ACROSS WESTCOAST ROAD ONTO P315. THEN PIGHT

R315 (DARLING), THEN ACROSS WESTCOAST ROAD ONTO R315, THEN RIGHT BUITEKANTSTRAAT, RIGHT VIA PARK ROAD TO YSTERFONTEIN TERMINUS. QTI2 YSTERFONTEIN - ATLANTIS VIA DARLING/MAMRE

REVERSE OF QTI3 WFA0 CAPE TOWN - I&J TRAWLERS VIA CLOCK TOWER PRECINCT

DEPART FROM CAPE TOWN STN., ADDERLEY STREET, RIGHT RIEBEECK STREET RIGHT BUITENGRACHT, LEFT DOCK ROAD, RIGHT AROUND TRAFFIC CIRCLE INTO SOUTH ARM, THEN LEFT CLOCK TOWER TERMINUS. RETURN LEFT VIA SOUTH ARM TO I&J TRAWLERS. WFA1 I&J TRAWLERS - CAPE TOWN VIA CLOCK TOWER PRECINCT

REVERSE OF WFA0 WFA2 SEA POINT - WATERFRONT

DEPART CNR QUEENS & BEACH ROAD AND CONTINUE ALONG BEACH ROAD, LEFT PORTSWOOD CUSTOMS GATE TO WATERFRONT. RETURNING VIA PORTSWOODS CUSTOMS GATE, RIGHT BEACH ROAD, LEFT ST. JOHNS ROAD, RIGHT MAIN ROAD, RIGHT QUEENS ROAD TO BEACH ROAD TERMINUS. WFA3 WATERFRONT - SEA POINT

REVERSE OF WFA2 FA4W CAPE TOWN - WATERFRONT DEPART FROM CAPE TOWN STATION., ADDERLEY STREET, RIGHT RIEBEECK STREET RIGHT BUITENGRACHT, LEFT DOCK ROAD, LEFT ALFRED, RIGHT PORT ROAD, VIA BREAKWATER, LEFT TO WATERFRONT TERMINUS (EAST PIER). WFA5 WATERFRONT - CAPE TOWN

DEPART FROM WATERFRONT TERMINUS, VIA BREAKWATER, PORT ROAD, LEFT ALFRED, RIGHT DOCK ROAD, COEN STEYLER, RIGHT VIA HEERENGRACHT TO CAPE TOWN STN.

XAA4 DU NOON - APOLLO BRICKS VIA BRICK & CLAY

DEPART FROM DU NOON ON POTSDAM ROAD, THEN VIA POTSDAM, LEFT N7, LEFT MINOR ROAD (FRANKDALE) TO BRICK & CLAY, RETURN FROM BRICK & CLAY VIA MINOR ROAD, LEFT N7, PHILADELPHIA ROAD, RIGHT R304, VIA OLD MAMRE DARLING ROAD TO APOLLO BRICKS.

XAA5 APOLLO BRICKS - DU NOON VIA BRICK & CLAY

**REVERSE OF XAA4** 

XHA4 MAMRE - H.K.MANUFACTURERS (PAROW INDUSTRIA)

DEPART FROM MAMRE TERMINUS, VIA MAIN ROAD, RIGHT OLD DARLING/MAMRE ROAD, RIGHT DASSENBERG DRIVE, LEFT HERMES AVENUE, (ATLANTIS), RIGHT GROSVENOR, LEFT ANNA LEFT BRUTUS, RIGHT CHAREL UYS DRIVE, RIGHT REYGERSDAL AVE, LEFT MEERMIN, RIGHT PALMER, LEFT GROVENOR ACROSS CHAREL UYS INTO GARDENIA, THEN LEFT KERRIA AVENUE

RIGHT REYGERSDAL, LEFT PHILADELPHIA, RIGHT N7, LEFT N1, RIGHT MONTE VISTA BLVD, LEFT FRANS CONRADIE DRIVE, RIGHT GIEL BASSON, RIGHT JAN VAN RIEBEECK, LEFT JAN SMUTS DRIVE, INTO DA LA REY ROAD, LEFT INDUSTRIAL RING ROAD (PAROW INDUSTRIA) TO H.K.MANUFACTURERS.

XHA5 H.K.MANUFACTURERS (PAROW INDUSTRIA) - MAMRE

**REVERSE OF XHA4** XPA7 CAPE TOWN - BEN SCHOEMAN (PORTNET)

DEPART FROM PAUL SAUER BUILDING NEAR CAPE TOWN STATION, LEFT ADDERLEY STREET RIGHT AROUND TRAFFIC CIRCLE INTO HANS STRYDOM, RIGHT WESTERN BOULEVARD., LEFT DOCK ROAD, VIA CUSTOMS GATE, DOCK ROAD, LEFT SOUTH ARM TO BEN SCHOEMAN BUILDING.

XPA6 BEN SCHOEMAN (PORTNET) - CAPE TOWN

**REVERSE OF XPA7** XPA8 CAPE TOWN - LOURENS MULLER BLDG.

DEPART CAPE TOWN STATION, IN ADDERLEY STREET, RIGHT HANS STRYDOM, RIGHT WESTERN BLVD., LEFT DOCK ROAD, VIA CUSTOMS GATE, DOCK ROAD, LEFT SOUTH ARM TO LOURENS MULLER BUILDING **XPA9 LOURENS MULLER BLDG - CAPE TOWN** 

**REVERSE OF XPA8** YEL9 SUMMERGREENS - TYGERHOFF PRIMARY SCHOOL

DEPART FROM SUMMER GREENS DRIVE, LEFT BOSMANSDAM DRIVE, LEFT CORSAIR ROAD, RIGHT PRINGLE, LEFT WAYFARER, RIGHT VALENTYN ROAD TO TYGERHOFF PRIMARY SCHOOL

YEL8 TYGERHOFF PRIMARY SCHOOL - SUMMERGREENS

**REVERSE OF YEL9** YEQ1 CAMBRIDGE - OUDE MOLEN SCHOOL

DEPART FROM CAMBRIDGE TERMINUS KOEBERG ROAD, LEFT ROYAL ROAD, VIA MAITLAND HIGH, HOLY CROSS CONVENT, RIGHT FIRST AVENUE, ACROSS VOORTREKKER ROAD OVER PRESTIGE BRIDGE, LEFT JAN SMUTS DRIVE TO OUDE MOLEN SCHOOL

YEQ0 CAMBRIDGE - OUDE MOLEN SCHOOL

REVERSE OF YEQ1 PAH7 DARLING - ATLANTIS (VIA ATLANTIS IND)

DEPART DARLING TERMINUS IN 17TH AVENUE, LEFT DURBAN ROAD, LEFT CALEDON, RIGHT CHURCH STREET, LEFT INTO OLD MAMRE/DARLING STREET, DASSENBERG DRIVE, LEFT HERMES, ATLANTIS RIGHT GROSVENOR, LEFT ANNA, LEFT WESFLEUR RIGHT CAREL UYS DRIVE, RIGHT REYGERSDAL, LEFT MEERMIN, RIGHT PALMER, LEFT AROUND GROSVENOR, RIGHT GARDENIA, RIGHT KERRIALAAN, LEFT VIA CAREL UYS, RIGHT CHRISTOPHER STARKE (ATLANTIS INDUSTRIA), LEFT TOM HENSILWOOD, RIGHT AROUND NEIL HARE, RIGHT CHARLES PIERS, RIGHT VIA WILLIAM GOURLEY TO A.D.E PAH6 ATLANTIS - DARLING (VIA ATLANTIS IND.)

AOD6 CAPE TOWN - EDGEMEAD VIA KOEBERG RD./SUMMER GREENS/BOTHASIG

DEPART CAPE TOWN (GOLDEN ACRE TERMINUS), RIGHT LOWER PLEIN STREET, RIGHT STRAND STREET, NEW MARKET, ALBERT, LEFT VOORTREKKER ROAD, LEFT KOEBERG ROAD (VIA CAMBRIDGE), RIGHT BOSMANSDAM DRIVE, LEFT SUMMER GREENS DRIVE, RIGHT STATION ROAD, RIGHT BLACKSMITH ROAD, RIGHT SOLDIER AVENUE, LEFT SUMMER GREENS DRIVE, RIGHT BOSMANSDAM ROAD, LEFT VRYBURGER, LEFT ADAM TAS BOTHASIG, RIGHT DE GRENDAL, LEFT STEENHOVEN, RIGHT SWELLENGREBEL, LEFT GRENDEL, RIGHT VRYBURGER, LEFT EDGEMEAD DRIVE, LEFT VIA THIBUALT ROAD TO BUSSTOP 927 (EDGEMEAD TERMINUS), CONTINUE ALONG THIBUALT ROAD, LEFT LETCHWORTH, RIGHT THOMAS BOWLER, RIGHT WOODHEAD, RIGHT VIA LOUIS/THIBUALT TO EDGEMEAD TERMINUS.

AOD7 EDGEMEAD - CAPE TOWN VIA BOTHASIG/SUMMER GREENS/KOEBERG ROAD

REVERSE OF AOD6 BRB3 MAITLAND - CAPE TOWN VIA VOORTREKKER ROAD

DEPART MAITLAND TERMINUS, VIA 16TH AVENUE, RIGHT AROUND SALT RIVER TRAFFIC CIRCLE ONTO ALBERT ROAD, NEW MARKET, STRAND STREET EXTENTION, LEFT BUITENKANT STREET TO GOLDEN ACRE TERMINUS. DAH2 KILLARNEY - DOLPHIN BEACH

DEPART FROM KILLARNEY TERMINUS, RIGHT KOEBERG ROAD, RIGHT BLAAUWBERG ROAD, LEFT WEST COAST ROAD, RIGHT MARINE DRIVE TO DOLPHIN BEACH. DAH3 DOLPHIN BEACH - KILLARNEY

REVERSE OF DAH2 DYJ2 MAMRE - MONTAGUE GARDENS VIA KILLARNEY

DEPART FROM CNT OLD DARLING VIA SILVERSTROOM ROAD, RIGHT PARADISE ROAD, RIGHT ENON ROAD, LEFT MAMRE MAIN ROAD, RIGHT OLD DARLING ROAD, DASSENBERG DIRVE, WESTCOAST ROAD LEFT BLAAUWBERG, RIGHT KOEBERG ROAD, LEFT VIA MONTAGIE DRIVE TO MONTAGUE GARDENS. ESA0 MAITLAND VIA FACTRETON - METRO


DEPART MAITLAND TERMINUS, VIA 16TH AVENUE, LEFT FACTRETON AVENUE, VLIEGTUIG AVENUE, LEFT SUNDERLAND STREET, LEFT FACTRETON AVENUE, LEFT AVRO AVENUE, LEFT WALRUS STREET KENSINGTON, RIGHT FACTRETON STREET, LEFT GRUMAN STREET, LEFT 10TH AVENUE, RIGHT BUNNEY STREET, VIA 6TH AVENUE, 12TH STREET, LEFT 5TH AVENUE, RIGHT VOORTREKKER ROAD, RIGHT KOEBERG ROAD, LEFT SECTION STREET PAARDEN EILAND, LEFT CARLISLE STREET, RIGHT PAARDEN EILAND ROAD, RIGHT SERVICE STREET, RIGHT HEATHERTON STREET, LEFT MILNER ROAD TO METRO TERMINUS.

ESA1 METRO VIA FACTRETON - MAITLAND

REVERSE OF ESA0 PAH7 DARLING - ATLANTIS (VIA ATLANTIS IND)

# **CONTINUES ON PAGE 258 - PART 3**

This gazette is also available free online at www.gpwonline.co.za



DEPART DARLING TERMINUS IN 17TH AVENUE, LEFT DURBAN ROAD, LEFT CALEDON RIGHT CHRUCH STREET, LEFT INTO OLD MAMRE/DARLING STREET, DASSENBERG DRIVE, LEFT HERMES ATLANTIS, RIGHT GROSVENOR, LEFT ANNA, LEFT WESFLEUR, RIGHT CHAREL UYS DIRVE, RIGHT REYGERSDAL, LEFT MEERMIN, RIGHT PALMER, LEFT AROUND GROSVENOR, RIGHT GARDENIA, RIGHT KERRIALAAN, LEFT VIA CHAREL UYS RIGHT CHRISTOPHER STARKE, ATLANTIS INDUSTRIA, LEFT TOM HENSILWOOD, RIGHT AROUND NEIL HARE, LEFT JOHN VAN NIEKERK, RIGHT AROUND NEIL HARE, RIGHT CHARLES PIERS, RIGHT VIA WILLIAM GOURLAY TO A.D.E. PAH6 ATLANTIS - DARLING (VIA ATLANTIS IND)

REVERSE OF PAH7 PAI3 CAPE TOWN VIA MARINE DRIVE - ATLANTIS

DEPART CAPE TOWN (GOLDEN ACRE TERMINUS), LEFT LOWER PLEIN, RIGHT DARLING STREET, RIGHT ADDERLEY STREET, HEERENGRACHT, RIGHT HERTZOG BOULEVARD, LEFT OSWALD PIROW, RIGHT N1, LEFT MARINE DRIVE, WESTCOAST ROAD, DASSENBERG DRIVE, RIGHT HERMES AVENUE, RIGHT GROSVENOR AVENUE, LEFT ANNA AVENUE, LEFT WESLFEUR ROAD, LEFT SAMPSON, RIGHT CHAREL UYS DRIVE, RIGHT REYGERSDAL DRIVE, LEFT MEERMIN ROAD, RIGHT PALMER AVENUE, LEFT GROSVENOR AVENUE, ACROSS CHAREL UYS DRIVE INTO GARDENIA STREET, RIGHT KERRIA AVENUE, LEFT CHAREL UYS DRIVE TO CORNER OF C. STRAKE. PAI2 ATLANTIS VIA MARINE DRIVE - CAPE TOWN

REVERSE OF PAI3

PAT7 CAPE TOWN VIA WOODSTOCK, MARINE DRIVE/PAARDEN EILAND - ATLANTIS

DEPART FROM CAPE TOWN (GOLDEN ACRE TERMINUS), RIGHT PLEIN STREET, RIGHT STRAND STREET EXTENTION, NEW MARKET STREET, LEFT OVER WOODSTOCK BRIGGE, RIGHT TABLE BAY BOULEVARD, LEFT MARINE DRIVE, RIGHT PAARDEN EILAND ROAD, LEFT CARLISLE STREET, LEFT SECTION STREET, RIGHT SERVICE STREET, RIGHT HEATHERTON STREET, LEFT MILNER ROAD, RIGHT MILNER ONTO OTTO DU PLESSIS DRIVE, WEST COAST ROAD, DASSENBERG DRIVE, RIGHT HERMES AVENUE, RIGHT GROSVENOR AVENUE, LEFT ANNA DRIVE, LEFT BRUTUS, RIGHT CHAREL UYS DRIVE, RIGHT REYGERSAL DRIVE, LEFT MEERMIN ROAD, RIGHT PALMER AVENUE, LEFT GROSVENOR AVENUE, ACROSS CHAREL UYS DRIVE INTO GARDENIA STREET, RIGHT KERRIA AVENUE, LEFT CHAREL UYS DRIVE TO CNR CHRISTOPER STARKE. PAT6 ATLANTIS - CAPE TOWN VIA PAARDEN EILAND/MARINE DRIVE/WOODSTOCK

REVERSE OF PAT7 XPA8 CAPE TOWN - LOURENS MULLER BUILDING

DEPART CAPE TOWN STATION, IN ADDERLEY STREET, RIGHT HANS STRYDOM, RIGHT WESTERN BOULEVARD, LEFT DOCK ROAD, VIA CUSTOMS GATE, DOCK ROAD, LEFT SOUTH ARM TO LOURENS MULLER BUILDING. XPA9 LOURENS MULLER BUILDING - CAPE TOWN

REVERSE OF XPA8

QT13 ATLANTIS - YSTERFONTEIN VIA MAMRE/DARLING

DEPART FROM CORNER OF CHRISTOPHER STARKER VIA CHAREL UYS, R304, OLD MAMRE DARLING ROAD, LEFT SILVERSTROOM ROAD, RIGHT PARADISE ROAD, MAMRE, LEFT MAMRE MAIN ROAD, LEFT OLD MAMRE DARLING ROAD, DARLING MAIN ROAD, RIGHT VIA LAPSTRAAT INTO R315, DARLING, THEN ACROSS WESTCOAST ROAD ONTO R315, THEN RIGHT BUITENKANT STREET RIGHT VIA PARK ROAD TO YSTERFONTEIN TERMINUS. QT12 YSTERFONTEIN - ATLANTIS VIA DARLING/MAMRE

## **REVERSE OF QT13**

OP.8386342. (2) MTETO NTSIKELELO N ID NO 7306185660085. (3) DISTRICT: BELLVILLE. POSTAL ADDRESS: 18416 CRESCENT 58, MACUS GAVEY, PHILLIPI, 7785. (4) NEW APPLICATION. (5) 1 X 16 PASSENGERS. (6) THE CONVEYANCE OF TAXI PASSENGERS. (7) AUTHORITY: MINIBUS TAXI SERVICE

1 BELLVILLE - DURBANVILLE

FROM TAXI RANK AT BELLVILLE, LEFT INTO STATION ROAD, RIGHT INTO DURBAN ROAD WHICH BECOMES WILLIE VAN SCHOOR ROAD, LEFT INTO BILL BEZUIDENHOUT ROAD, RIGHT INTO TYGER VALLEY CENTRE, RIGHT INTO OLD OAK ROAD, LEFT INTO DURBANVILLE ROAD, RIGHT INTO WELLINGTON ROAD, LEFT INTO NEW STREET, RIGHT INTO DURBANVILLE TAXI RANK AND RETURN ALONG THE SAME ROUTE. 2 BELLVILLE - NYANGA

FROM TAXI RANK AT BELLVILLE, RIGHT INTO CHARL MALAN STREET, RIGHT INTO BELRAIL ROAD, RIGHT INTO MODDERDAM ROAD, LEFT INTO BORCHARDS QUARRY ROAD, RIGHT INTO NY 108, LEFT INTO OWEN ROAD, LEFT INTO MILLERS ROAD, RIGHT INTO ZWELITSHA DRIVE, RIGHT INTO SITHANDATHU ROAD TO NYANGA TAXI RANK AND RETURN ALONG THE SAME ROUTE. F77 BELLVILLE - MITCHELLS PLAIN

FROM TAXI RANK IN BELLVILLE, INTO CHARL MALAN STREET, RIGHT INTO VOORTREKKER ROAD, RIGHT INTO R300, ALONG R300, LEFT INTO AZ BERMAN ROAD, RIGHT INTO IMPERIAL ROAD, RIGHT INTO FIRST AVENUE TO MITCHELLS PLAIN TAXI RANK MITCHELLS PLAIN AND RETURN ALONG THE SAME ROUTE. 175 BELLVILLE - EVERSDAL

FROM TAXI RANK IN BELLVILLE, INTO CHARL MALAN STREET, RIGHT INTO VOORTREKKER ROAD, LEFT WITH OLD PAARL ROAD, LEFT INTO BILL BEZUDENHOUT AVENUE, RIGHT INTO SUIKERBOSSIE STREET, LEFT INTO OLD OAK ROAD, RIGHT INTO PANORAMA ROAD, LEFT INTO MOUNTAINVIEW, RIGHT INTO EDELWEIS STREET, RIGHT INTO KENDAL ROAD, RIGHT INTO SONDAL CROSS EVERSDAL ROAD INTO MOPANIE STREET, LEFT INTO BETHANIE STREET, RIGHT INTO VYEBOOM STREET, EVERSDAL AND RETURN AS FOLLOW: RIGHT INTO HEBRON STREET CROSS EVERSDAL ROAD, INTO CHANTELEUR CROSS MOUNTANVIEW INTO PANORAM ROAD CROSS OLD PAARL ROAD, INTO SONNEBLOM STREET, LEFT INTO BILL BEZUIDENHOUT, RIGHT INTO OLD PAARL ROAD, RIGHT INTO VOORTREKKER ROAD, LEFT INTO CHARL MALAN STREET TO TAXI RANK IN BELLVILLE RAILWAY STATION. 40 BELLVILLE - WALLACEDENE

FROM TAXI RANK AT BELLVILLE RAILWAY STATION, RIGHT INTO CHARL MALAN STREET, RIGHT INTO VOORTREKKER ROAD, LEFT INTO OLD PAARL ROAD PAST BRACKENFELL, NORTHPINE, SCOTTSDENE TO WALLACEDENE TURN-OFF TO TAXI RANK WALLACEDENE AND RETURN ALONG THE SAME ROUTE. 405 BELLVILLE - BLOEKOMBOS

\_\_\_\_\_

FROM BELLVILLE TAXI RANK BELLVILLE, INTO CHARL MALAN STREET, RIGHT INTO VOORTREKKER ROAD, LEFT INTO OLD PAARL ROAD, RIGHT INTO BOTFONTEIN ROAD, LEFT INTO BOESAK STREET, RIGHT INTO FIRST GATE AT WALLACEDENE, INTO SECOND GATE AT BLOEKOMBOS AND RETURN ALONG THE SAME ROUTE. 601 BELLVILLE - WELGEMOED

FROM TAXI RANK AT BELLVILLE, INTO STATION ROAD, RIGHT INTO DURBAN ROAD, LEFT INTO AJ WEST ROAD, LEFT INTO MARKET STREET, RIGHT INTO LANDROS STREET, LEFT INTO VOORTREKKER ROAD, RIGHT INTO LINCOLN AVE, LEFT INTO FRANS CONRADIE DRIVE, RIGHT INTO MIKE PIENAAR DRIVE, LEFT AT KARL BREMER TO DROP-OFF AND PICK-UP, LEFT INTO MIKE PIENAAR, INTO JIP DE JAGER DRIVE, RIGHT INTO VAN RIEBEECKHOF ROAD TO WELGEDACHT, WELGEMOED TO DROP-OFF AND PICK-UP ONLY AND RETURN ALONG THE SAME ROUTE. 602 BELLVILLE - WELGEMOED

FROM TAXI RANK AT BELLVILLE, INTO STATION ROAD, RIGHT INTO DURBAN ROAD, LEFT INTO AJ WEST ROAD, LEFT INTO MARKET STREET, RIGHT INTO LANDROS STREET, LEFT INTO VOORTREKKER ROAD, RIGHT INTO LINCOLN AVE, LEFT INTO HENDRIK VERVOED ROAD, RIGHT INTO JIP DE JAGER DRIVE, RIGHT INTO VAN RIEBEECKHOF ROAD TO WELGEDACHT, WELGEMOED TO DROP-OFF AND PICK-UP ONLY AND RETURN ALONG THE SAME ROUTE. N88 BELLVILLE - WORCESTER

FROM BELLVILLE INTERCHANGE, VOORTREKKER, RIGHT DURBAN ROAD VIA N1, PAARL, WORCESTER, ROBERTSON, MONTAGUE TO ASHTON TAXI RANK AND RETURN ALONG THE SAME ROUTE. P51 BELLVILLE - LANGA

PST BELLVILLE - LANG

FROM BELLVILLE TAXI RANK, CHARL MALN STREET, LEFT VOORTREKKER ROAD, LEFT VANGUARD DRIVE, RIGHT TO LANGA TAXI RANK AND RETURN ALONG THE SAME ROUTE. P54 BELLVILLE - CAPE GATE MALL

FROM BELLVILLE PUBLIC TRANSPORT INTERCHANGE, RIGHT INTO CHARL MALAN LEFT VOORTREKKER RIGHT INTO DURBAN ROAD, RIGHT INTO N1, LEFT INTO OKAVANGO ROAD, RIGHT INTO CAPE GATE CENTRE AND RETURN ALONG THE SAME ROUTE. P55 BELLVILLE - TYGERVALLEY MALL VIA TYGER WATERFRONT

FROM BELLVILLE PUBLIC TRANSPORT INTERCHANGE, LEFT INTO BELLRAIL ROAD, RIGHT INTO CHARL MALAN, LEFT VOORTREKKER ROAD, RIGHT INTO DURBAN ROAD, LEFT INTO BILL BEZUIDENHOUT, RIGHT INTO FRANS CONRADIE, (DROP OFF ONLY AT WOODBRIDGE SHOPPING CENTRE AND TYGER WATERFRONT AREA, RIGHT INTO TYGER VALLEY MALL AND RETURN ALONG THE SAME ROUTE. P56 BELLVILLE - VREDEKLOOF

\_\_\_\_\_

FROM BELLVILLE PUBLIC TRANSPORT INTERCHANGE, BELLRAIL ROAD, LEFT MODDERDAM ROAD, RIGHT VOORTREKKER ROAD, LEFT INTO OLD PAARL, LEFT INTO BILL BEZUIDENHOUT, RIGHT INTO SUIKERBOSSIE ROAD, LEFT INTO OLD OAK, RIGHT INTO EVERSDAL/STELLENRYK, RIGHT INTO DE BRON, RIGHT INTO VREDEKLOOF, LEFT INTO BOULEVARD ROAD, RIGHT INTO DE BRON ROAD AND RETURN ALONG THE SAME ROUTE. P72 BELLVILLE - SAMORA

FROM BELLVILLE INTERCHANGE RIGHT INTO BELLRAIL ROAD, MODDERDAM ROAD, LEFT INTO BORCHARDS QUARRY, RIGHT MILLER N5, RIGHT NY 6, LEFT NY 108, LEFT NY 1, RIGHT LANSDOWNE LEFT IN DUINEFONTEIN EXT, LEFT INTO VANGUARD DRIVE, LEFT INTO OLIVER TAMBO DRIVE TO RANK AND RETURN ALONG THE SAME ROUTE. H57 BELLVILLE - WORCESTER

FROM TAXI RANK AT BELLVILLE LEFT INTO CHARL MALAN STREET RIGHT INTO VOORTREKKER STREET LEFT INTO R300 KUILSRIVER NATIONAL ROAD RIGHT N1 PASS PAARL TILL FIRST ROBOT TILL WORCESTER TURN RIGHT INTO BRANDWEG ROAD ALONG RABIE AVE LEFT INTO TULBACH STREET TILL TAXI RANK AT THE CORNER OF BARING AND TULBACH STREEET AT WORCESTER AND RETURN ALONG THE SAME ROUTE. K57 BELLVILLE - LOWER CROSS ROADS

FROM TAXI RANK AT BELLVILLE RIGHT INTO CHARL MALAN STREET RIGHT INTO BELRAIL ROAD RIGHT INTO MODDERDAM ROAD LEFT INTO BORCHARDS QUARRY ROAD RIGHT INTO NY108 LEFT INTO OWEN ROAD LEFT INTO M5 DRIVE PROCEED TO PHILLIPI NGULUBE ROAD LEFT SYMPHONY ROAD PROCEED RIGHT STOCK ROAD LEFT NGWEBEBA ROAD AND RETURN THE SAME ROUTE. K92 BELLVILLE - STELLENBOSCH

FROM BELLVILLE INTERCHANGE LEFT INTO MODDERDAM ROAD, RIGHT INTO VOORTREKKER ROAD, THAT BECOMES STRAND STREET, LEFT INTO LABELLA ROAD, RIGHT INTO BOTTELARY ROAD, RIGHT INTO R304, JOINS BIRD ROAD, TO TAXI RANK AND RETURN ALONG THE SAME ROUTE. Q56 BELLVILLE - LOWER CROSS ROADS

FROM BELLVILLE INTERCHANGE MODDERDAM ROAD LEFT STELLENBOSCH ROAD RIGHT TO M171 TO SYMPHONY WAY TURN LEFT NONDLWANA ROAD NTLOYIYA ROAD RIGHT GAQNZI STREET LEFT TO LOWER CROSS ROADS TAXI RANK. Q74 BELLVILLE - CERES

This gazette is also available free online at www.gpwonline.co.za

FROM BELLVILLE TAXI RANK CHARL MALAN ROAD, VOORTREKKER ROAD, R300, N1, KLAPMUTS ROAD TO WELLINGTON ROAD, R303 PAST HERMON, TULBAGH, WOLSELEY TO CERES AND RETURN ALONG THE SAME ROUTE. DROP OFF ONLY. R93 BELLVILLE - MALMESBURY

### \_\_\_\_\_

FROM BELLVILLE STATION TRANSPORT INTERCHANGE OFF BELLRAIL ROAD, LEFT INTO BELLRAIL ROAD, RIGHT INTO CARL MALAN STREET LEFT INTO VOORTREKKER ROAD, RIGHT INTO DURBAN ROAD (NO PICK AND DROP OFFS) LEFT ONTO N1 OFF-RAMP ONTO THE N1 PROCEED ALONG THE N1 RIGHT ONTO N7 OFF-RAMP PROCEED STRAIGHT ALONG THE N7 TOWARDS MALMESBURY TAXI RANK AND RETURN ALONG THE SAME ROUTE. R94 BELLVILLE - ROBERTSON

FROM BELLVILLE STATION TRANSPORT INTERCHANGE OFF BELLRAIL ROAD, LEFT INTO BELLRAIL ROAD, RIGHT INTO CHARL MALAN STREET, LEFT INTO VOORTREKKER ROAD, RIGHT INTO DURBAN ROAD (NO PICK UP & DROP OFFS) RIGHT ONTO N1 OFF-RAMP ONTO THE N1 VIA HOOG STREET, LEFT INTO HOOG STREET VIA WORCESTER VIA R60 RIGHT INTO ROBERTSON TAXI RANK AND RETURN ALONG THE SAME ROUTE. H56 BELLVILLE - HERMANUS

FROM TAXI RANK AT BELLVILLE CHARL MALAN STREET RIGHT INTO VOORTREKKER ROAD RIGHT INTO R300 LEFT INTO N2 ALONG N2 TO SOMERSET WEST, GRABOUW, BOTRIVER LEFT INTO HAWSTON, ZWELIHLE TO HERMANUS TAXI RANK AND RETURN ALONG THE SAME ROUTE.

4 BELLVILLE - MOWBRAY

FROM THE TAXI RANK AT BELLVILLE, RIGHT INTO CHARL MALAN STREET, RIGHT INTO BELRAIL ROAD, RIGHT INTO MODDERDAM ROAD WHICH BECOMES DUINEFONTEIN ROAD, RIGHT INTO KLIPFONTEIN ROAD, ALONG KLIPFONTEIN ROAD WHICH BECOMES DURBAN ROAD TO TAXI RANK AT MOWBRAY RAILWAY STATION AND RETURN ALONG THE SAME ROUTE.

K91 BELLVILLE - GEORGE

FROM BELLVILLE INTERCHANGE, RIGHT INTO VOORTREKKER ROAD, R300, N2, SOMERSET WEST, GRABOUW, CALEDON, HEIDERBERG, MOSSEL BAY TO GEORGE TAXI RANK AND RETURN ALONG THE SAME ROUTE. U58 BELLVILLE - VILLIERSDORP

FROM BELLVILLE STATION TRANSPORT, RIGHT INTO BELLRAIL ROAD, LEFT INTO ROBERT SOBUKWE ROAD, RIGHT INTO VOORTREKKER ROAD WHICH BECOMES STRAND ROAD, WHICH BECOMES VAN RIEBEECK ROAD (R102) LEFT ONTO THE N2 PROCEED STRAIGHT ALONG THE N2 TO GRABOUW TO VILLIERSDORP AND RETURN ALONG THE SAME ROUTE. U59 BELLVILLE - MOORREESBURG

FROM BELLVILLE STATION TRANSPORT, LEFT INTO BELLRAIL ROAD, RIGHT CHARL MALAN, LEFT INTO VOORTREKKER ROAD, RIGHT INTO DURBAN ROAD, LEFT ONTO N1 OFF - RAMP ONTO N1 PROCEED STRAIGHT ALONG THE N1, RIGHT ONTO N7 OFF - RAMP ONTO THE N7 PROCEED STRAIGHT ALONG THE N7 TO MALMESBURY TO MOORREESBURG AND RETURN ALONG THE SAME ROUTE. U61 BELLVILLE - BONNIEVALE

oor beeeneee bornnen,

FROM BELLVILLE STATION TRANSPORT, LEFT INTO BELLRAIL ROAD, RIGHT CHARL MALAN, LEFT INTO VOORTREKKER ROAD, RIGHT INTO DURBAN ROAD, RIGHT ONTO N1 OFF - RAMP ONTO N1 PROCEED STRAIGHT ALONG THE N1 TO PAARL, WORCESTER, ROBERTSON PAST ASHTON TURN RIGHT TO BONNIEVALE AND RETURN ALONG THE SAME ROUTE.

V89 BELLVILLE - VREDENDAL

FROM BELLVILLE STATION TRANSPORT INTERCHANGE OFF BELLRAIL ROAD, LEFT INTO BELLRAIL ROAD, RIGHT INTO CHARL MALAN STREET, LEFT INTO VOORTREKKER ROAD, RIGHT INTO DURBAN ROAD, (NO PICK UP & DROP OFFS) LEFT ONTO N1 OFF- RAMP ONTO THE N1, PROCEED ALONG THE N1 RIGHT ONTO N7 OFF-RAMP ONTO N7 PROCEED STRAIGHT ALONG THE N7 TOWARDS MALMESBURY, MOORREESBURG, PIKETBERG, CITRUSDAL, CLANWILLIAMS TOWN, KLAWER TO VREDENDAL AND RETURN ALONG THE SAME ROUTE.

G30 BELLVILLE - UMTATA

FROM TAXI RANK AT BELLVILLE IN CHARL MALAN STREET RIGHT INTO VOORTREKKER STREET LEFT ONTO R300 RIGHT ONTO N1 ALONG N1 PROCEED UNTIL BEAUFORT WEST RIGHT ONTO R61 ALONG R61 AND PROCEED UNTIL ABERDEEN LEFT ONTO R57 AND PROCEED UNTI GRAAF-REINET RIGHT ONTO R62 ALONG R61 UNTIL TAXI RANK AT UMTATA AND RETURN ALONG THE SAME ROUTE. J23 BELLVILLE - EAST LONDON

FROM BELLVILLE TAXI RANK INTO CHARL MALAN, RIGHT VOORTREKKER ROAD, RIGHT R300, LEFT N2, PROCEED ON N2 PAST SOMERST WEST, GRABOUW, CALEDON, RIVIERSONDEREND, RIVERSDAL, MOSSEL BAY, GEORGE, KNYSNA, PLETTENBERG BAY, HUMANSDORP, PORT ELIZABETH, GRAHAMSTOWN INTO R72, ALONG R72 TO TAXI RANK IN EAST LONDON AND RETURN ALONG THE SAME ROUTE. T7 BELLVILLE - STERKSPRUIT

FROM BELLVILLE STATION TRANSPORT INTERCHANGE OFF BELLRAIL ROAD, LEFT INTO BELLRAIL ROAD, RIGHT INTO CHARL MALAN STREET, LEFT INTO VOORTREKKER ROAD, RIGHT INTO DURBAN ROAD, (NO PICK UP AND DROP OFFS) RIGHT ONTO N1 OFF-RAMP ONTO THE N1, VIA PAARL, WORCESTER, LAINGSBURG, BEAUFORT WEST, THREE SISTERS, RICHMOND, HANOVER, VENTERSTAD, BURGERSDORP, ALIWAL NORTH TO STERKSPRUIT AND RETURN ALONG THE SAME ROUTE. T11 BELLVILLE - MATATIELE

FROM BELLVILLE STATION TRANSPORT INTERCHANGE OFF BELLRAIL ROAD, LEFT INTO BELLRAIL ROAD, RIGHT INTO CHARL MALAN STREET, LEFT INTO VOORTREKKER ROAD, RIGHT INTO DURBAN ROAD, (NO PICK UP AND DROP OFFS) RIGHT ONTO N1 OFF-RAMP ONTO THE N1, VIA PAARL, WORCESTER, LAINGSBURG, BEAUFORT WEST, THREE SISTERS, RICHMOND, HANOVER, MIDDELBURG, STEYNSBURG, MOLTENO, DORDRECHT, ELLIOT, UGIE, MACLEAR, MOUNT FLETCHER TO MATATIELE AND RETURN ALONG THE SAME ROUTE.

T12 BELLVILLE - CALA

FROM BELLVILLE STATION TRANSPORT INTERCHANGE OFF BELLRAIL ROAD, LEFT INTO BELLRAIL ROAD, RIGHT INTO CHARL MALAN STREET, LEFT INTO VOORTREKKER ROAD, RIGHT INTO DURBAN ROAD, (NO PICK UP AND DROP OFFS) RIGHT ONTO N1 OFF-RAMP ONTO THE N1, VIA PAARL, WORCESTER, LAINGSBURG, BEAUFORT WEST, ABERDEEN, GRAAF REINET, CRADOCK, TARKASTAD, QUEENSTOWN, LADY FRERE TO CALA AND RETURN ALONG THE SAME ROUTE.

T13 BELLVILLE - WILLOWVALE

FROM BELLVILLE STATION TRANSPORT INTERCHANGE OFF BELLRAIL ROAD, LEFT INTO BELLRAIL ROAD, RIGHT INTO CHARL MALAN STREET, LEFT INTO VOORTREKKER ROAD, RIGHT INTO DURBAN ROAD, (NO PICK UP AND DROP OFFS) RIGHT ONTO N1 OFF-RAMP ONTO THE N1, VIA PAARL, WORCESTER, LAINGSBURG, BEAUFORT WEST, ABERDEEN, GRAAF REINET, CRADOCK, TARKASTAD, QUEENSTOWN, COFIMVABA, TSOMO, NGQAMAKWE, CENTANE TO WILLOWVALE AND RETURN ALONG THE SAME ROUTE. T3 BELLVILLE - MATATIELE

FROM BELLVILLE STATION TRANSPORT INTERCHANGE OFF BELLRAIL ROAD, LEFT INTO BELLRAIL ROAD, RIGHT INTO CHARL MALAN STREET, LEFT INTO VOORTREKKER ROAD, RIGHT INTO DURBAN ROAD, (NO PICK UP AND DROP OFFS) RIGHT ONTO N1 OFF-RAMP ONTO THE N1 VIA PAARL, WORCESTER, LAINGSBURG, BEAUFORT WEST, ABERDEEN, GRAAFF REINET, MIDDELBURG, STEYNSBURG, MOLTENO, DORDRECHT, INDWE, ELLIOT, UGIE, MACLEAR, MOUNT FLETCHER TO MATATIELE AND RETURN ALONG THE SAME ROUTE. T4 BELLVILLE - MATATIELE

FROM BELLVILLE STATION TRANSPORT INTERCHANGE OFF BELLRAIL ROAD, LEFT INTO BELLRAIL ROAD, RIGHT INTO CHARL MALAN STREET, LEFT INTO VOORTREKKER ROAD, RIGHT INTO DURBAN ROAD, (NO PICK UP AND DROP OFFS) RIGHT ONTO N1 OFF-RAMP ONTO THE N1, VIA PAARL, WORCESTER, LAINGSBURG, BEAUFORT WEST, ABERDEEN, GRAAFF REINET, CRADOCK, TARKASTAD, QUEENSTOWN, LADY FRERE, CALA, ELLIOT, UGIE, MACLEAR, MOUNT FLETCHER TO MATATIELE AND RETURN ALONG THE SAME ROUTE. T5 BELLVILLE - UMTATA

### -----

FROM BELLVILLE STATION TRANSPORT INTERCHANGE OFF BELLRAIL ROAD, LEFT INTO BELLRAIL ROAD, RIGHT INTO CHARL MALAN STREET, LEFT INTO VOORTREKKER ROAD, RIGHT INTO DURBAN ROAD, ( NO PICK UP AND DROP OFFS) RIGHT ONTO N1 OFF-RAMP ONTO THE N1, VIA PAARL, WORCESTER, LAINGSBURG, BEAUFORT WEST, ABERDEEN, GRAAFF REINET, MIDDELBURG, STEYNSBURG, CRADOCK, SADA, QUEENSTOWN, LADY FRERE, COFIMVABA, TSOMO, ENGCOBO, DORDRECHT, INDWE, UGIE, MACLEAR, TSOLO, QUMBU, MOUNT FRERE, MOUNT FLETCHER, MATATIELE, KOKSTAD, PEARSTON, ADELAIDE, FORT BEAUFORT, ALICE, PEDDIE, KING WILLIAMSTOWN, EAST LONDON, BUTTERWORTH, CENTANE, IDUTYWA, WILLOWVALE TO UMTATA AND RETURN ALONG THE SAME ROUTE. T6 BELLVILLE - KING WILLIAMS TOWN

FROM BELLVILLE STATION TRANSPORT INTERCHANGE OFF BELLRAIL ROAD, LEFT INTO BELLRAIL ROAD, RIGHT INTO CHARL MALAN STREET, LEFT INTO VOORTREKKER ROAD, RIGHT INTO DURBAN ROAD, (NO PICK UP AND DROP OFFS) RIGHT ONTO N1 OFF-RAMP ONTO THE N1, VIA PAARL, WORCESTER, LAINGSBURG, BEAUFORT WEST, ABERDEEN, GRAAFF REINET, CRADOCK, TARKASTAD, QUEENSTOWN, CATHACART, STUTTERHEIM TO KING WILLIAMS TOWN AND RETURN ALONG THE SAME ROUTE. T8 BELLVILLE - LADY FRERE

FROM BELLVILLE STATION TRANSPORT INTERCHANGE OFF BELLRAIL ROAD, LEFT INTO BELLRAIL ROAD, RIGHT INTO CHARL MALAN STREET, LEFT INTO VOORTREKKER ROAD, RIGHT INTO DURBAN ROAD, (NO PICK UP AND DROP OFFS) RIGHT ONTO N1 OFF-RAMP ONTO THE N1, VIA PAARL, WORCESTER, LAINGSBURG, BEAUFORT WEST, ABERDEEN, GRAAFF REINET, CRADOCK, TARKASTAD, QUEENSTOWN TO LADY FRERE AND RETURN ALONG THE SAME ROUTE. T10 BELLVILLE - IDUTYWA

\_\_\_\_\_

FROM BELLVILLE STATION TRANSPORT INTERCHANGE OFF BELLRAIL ROAD, LEFT INTO BELLRAIL ROAD, RIGHT INTO CHARL MALAN STREET, LEFT INTO VOORTREKKER ROAD, RIGHT INTO DURBAN ROAD, (NO PICK UP AND DROP OFFS) RIGHT ONTO N1 OFF-RAMP ONTO THE N1, VIA PAARL, WORCESTER, LAINGSBURG, BEAUFORT WEST, ABERDEEN, GRAAFF REINET, CRADOCK, TARKASTAD, QUEENSTOWN, COFIMVABA, TSOMO, NGQAMAKWE, BUTTERWORTH TO IDUTYWA AND RETURN ALONG THE SAME ROUTE. K90 BELLVILLE - KING WILLIAMS TOWN

BELLVILLE - CHARL MALAN (RT) VOORTREKKER ROAD (LT) R300 - (RT) N1 PROCEED OVER N1 PAST PAARL, WORCESTER, DE DOORNS, TOUWSRIVER, LAINGSBURG, BEAUFORT WEST, (RT) INTO R61 PAST ABERDEEN, GRAAFF REINET, PROCEED PAST BEDFORD, ADELAIDE, FORT BEAUFORT, PROCEED OVER R63 TURN - (LT) HIGH STREET TO ALICE TAXI RANK. (LT) R63 TO KEISKAMMAHOEK TAXI RANK OPPOSITE POST OFFICE, PROCEED WITH R352 TO TANDALA - (LT) N2. PROCEED ALONG N2 (RT) TO WELLINGTON STREET TO KING WILLIAM'S TOWN TAXI RANK AND RETURN ALONG THE SAME ROUTE.

OP.8386345. (2) MARKHAM LUKE JACOBS ML ID NO 9210315165080. (3) DISTRICT: BELLVILLE. POSTAL ADDRESS: 12 PERTH STREET, EIKENDAL, KRAAIFONTEIN, 7570. (4) NEW APPLICATION. (5) 1 X 15 PASSENGERS. (6) THE CONVEYANCE OF OTHER. (7) AUTHORITY: SCHOLAR SERVICE

THE CONVEYNACE OF LEARNERS FROM THEIR PLACES RESIDENCE SITUATED KRAAIFONTEIN TO THEIR RESPECTIVE SCHOOL NAMLEY BERNADINO HEIGHTS HIGH SCHOOL AND RETURN. TIME TABLE

MORNING: 06H00 - 08H00 AFTERNOON: 14H30 - 16H30 STAFF SERVICE THE CONVEYANCE OF STAFF FROM THEIR PLACES OF RESIDENCE SITUATED IN SCOTTSDENE, BLOEKEOMBOS AND WALLACEDENE TO THEIR PLACE OF EMPLOYMENT NAMELY KAAPZICHT WINE ESTATE AND RETURN ALONG THE SAME ROUTE. TIME TABLE MORNING: 06H00 - 09H00 AFTERNOON: 12H00 - 20H00 OP.8386346. (2) VAN WYK DENZIL CRAIG DC ID NO 7405025126081. (3) DISTRICT: SIMONSTAD. POSTAL ADDRESS: 62 KARBONKEL ROAD, HOUT BAY, 7406. (4) NEW APPLICATION. (5) 1 X 7 PASSENGERS. (6) THE CONVEYANCE OF OTHER. (7) AUTHORITY: CHARTER SERVICE FROM PICK UP POINTS SITUATED WITHIN A RADIUS OF 35 KILOMETRES FROM PLACE OF BUSINESS SITUATED AT 62 KARBONKEL ROAD, HOUT BAY TO POINTS WITHIN THE REPUBLIC OF SOUTH AFRICA AND RETURN. OP.8386347. (2) VAN WYK DENZIL CRAIG DC ID NO 7405025126081. (3) DISTRICT: SIMONSTAD. POSTAL ADDRESS: 62 KARBONKEL ROAD, HOUT BAY, 7406. (4) NEW APPLICATION. (5) 1 X 7 PASSENGERS. (6) THE CONVEYANCE OF OTHER. (7) AUTHORITY: CHARTER SERVICE FROM PICK UP POINTS SITUATED WITHIN A RADIUS OF 35 KILOMETRES FROM PLACE OF BUSINESS SITUATED AT 62 KARBONKEL ROAD, HOUT BAY TO POINTS WITHIN THE REPUBLIC OF SOUTH AFRICA AND RETURN. MENTIONED PERMIT(S). OP.8386360. (2) WILDSKUT GERT G ID NO 5211085119087. (3) DISTRICT: WORCESTER. POSTAL ADDRESS: BENJAMINSTRAAT 25, HEXPARK, WORCESTER, 6850. (4) ADDDITIONAL AUTHORITY, PERMIT NO. 1877445/1 FROM WILDSKUT GERT G (15 X PASSENGERS, DISTRICT: WORCESTER). (5) 1 X 15 PASSENGERS. (6) THE CONVEYANCE OF TAXI PASSENGERS. (7) AUTHORITY: Permit No. 1877445/1 629 WORCESTER - WORCESTER FROM TAXI RANK IN MUNNIKS ENGINE CENTRE AT GREY STREET WORCESTER TO POINTS WITHIN THE MUNICIPALITY OF WORCESTER AND RETURN TO MUNNIKS ENGINE CENTRE WORCESTER. CHARTER SERVICE FROM PICK UP POINTS SITUATED WITHIN A RADIUS OF 35 KILOMETRES FROM PLACE OF BUSINESS SITUATED AT 25 BENJAMIN STREET, HEXPARK TO POINTS WITHIN THE REPUBLIC OF SOUTH AFRICA. **R86 WORCESTER - BRANDWACHT** FROM TAXI RANK AT MUNNIK ENGIN CENTRE AT GREY STREET LEFT INTO HOOG STREET RIGHT INTO TRAPPER STREET TILL N1 INTERSECTION CROSS N1 TO BRANDWACHT TILL BRANDWACHT AND RETURN. **R87 WORCESTER - BREERIVIER** FROM TAXI RANK AT MUNNIK ENGIN CENTRE AT GREY STREET LEFT INTO RUSSEL STREET RIGHT INTO NAPIER STREET LEFT INTO HOOG STREET RIGHT INTO TRAPPER STREET TILL N1 INTERSECTION LEFT ONTO N1 RIGHT ONTO R43 TO OLIFANTSBERG GOUDINI BOTHASHAL BREERIVER AND RETURN. **R88 WORCESTER - DE WET** FROM TAXI RANK AT MUNNIK ENGIN CENTRE AT GREY STREET WORCESTER INTO ADDERLEY STREET RIGHT INTO HOOG STREET LEFT INTO N1 TILL DE WET AND RETURN LEFT CROSS N1 TURN LEFT CROSS THE BRIDGE AND SERVICE THE SURROUNDED FARMS OVERHEK FARMS AND RETURN ALONG THE SAME ROUTE TO MUNNIK ENGIN CENTRE AT GREY STREET WORCESTER. **R89 WORCESTER - NUY** 

FROM TAXI RANK STAND AT MUNNIKS ENGINE CENTER AT GREY STREET, WORCESTER, RIGHT INTO DURBAN STREET, RIGHT ONTO R60 TO NUY, LEFT TO NUY FARMS, INTO R43, RIGHT INTO AANDEDOORNS ROAD, GREY STREET, LEFT INTO DURBAN STREET, TO BLOCK IN DURBAN STREET R90 WORCESTER - BOSSIESVELD

FROM TAXI RANK AT MUNNIK ENGIN CENTRE AT GREY STREET WORCESTER LEFT INTO DURBAN STREET LEFT ONTO R43 VILLIERSDORP PAN AANDEDOONS, KWAGGASKLOOF, MODDERGATE STETEIN TILL BOSSIESVELD FARMS AND RETURN WITH SAME ROUTE. R91 WORCESTER - HAMANSHOF SHOP

FROM TAXI RANK AT MUNNIK ENGIN CENTRE AT GREY STREET WORCESTER LEFT INTO GREY STREET INTO AANDEDOORNS ROAD LEFT ONTO R43 TO VILLIERSDORP LEFT ONTO THE P1349 ROAD TILL HAMANSHOF SHOP AND RETURN ALONG THE SAME ROUTE RIGHT ONTO THE 01357 ROAD TO ALFALFA FARMS, HOUMOET FARMS AND RETURN ALONG THE SAME ROUTE.

G29 GONIWE PARK VILLIERSDORP - WORCESTER

FROM TAXI RANK AT TELEPHONE BOOTH AT GONIWE PARK VILLIERSDORP RIGHT INTO MAMESILLA STREET LEFT INTO BUITEKANT STREET ALONG VILLIERSDORP ROAD (R43) ALONG MAIN ROAD 298 (OLD RAWSONVILLE ROAD ALONG DURBAN STREET RIGHT INTO LESUER STREET TILL TAXI RANK AT LESUEUR STREET WORCESTER AND RETURN ALONG THE SAME ROUTE.

H65 RAWSONVILLE - SLANGHOEK

FROM RAWSONVILLE POST OFFICE INTO RIEBEECK STREET LEFT ONTO THE DR1398 ROUTE CROSS THE OLD N1 TO SLANGHOEK AND RETURN. H66 RAWSONVILLE - VOORSORG - LOUWSHOEK

FROM RAWSONVILLE POST OFFICE CROSS INTO RIEBEECK STREET ONTO THE R43 WORCESTER ROAD, RIGHT WITH DR1389 TO VOORSORG AND LOUWSHOEK AND RETURN. H67 RAWSONVILLE - GOUDINI

FROM RAWSONVILLE POST OFFICE CROSS INTO RIEBEECK STREET CROSS INTO OLD N1 TILL MAIN ROAD 298 GOUDINI AND RETURN. H68 RAWSONVILLE - WORCESTER

\_\_\_\_\_

FROM RAWSONVILLE POST OFFICE INTO RIEBEECK STREET TO WORCESTER WITH R43 WHICH BECOMES DURBAN STREET RIGHT INTO GREY STREET TO TAXI RANK AT MUNNIKS ENGIN CENTRE, WORCESTER AND RETURN. S10 WORCESTER - RAWSONVILLE

FROM WORCESTER MUNNIKS ENGIN CENTRE TAXI RANK RIGHT INTO GREY STREET RIGHT INTO DURBAN STREET ONTO R43 TO TAXI RANK IN RIEBEECK STREET, RAWSONVILLE POST OFFICE AND RETURN ALONG THE SAME ROUTE. C39 WORCESTER - QUEENSTOWN

FROM TAXI RANK IN TULBAGH STREET WORCESTER, RIGHT INTO TULBAGH STREET, LEFT INTO BARING STREET, LEFT INTO KERK STREET, LEFT INTO RIEBEECK STREET, RIGHT ONTO N1, ALONG N1 TO BEAUFORT WEST, IN DONKIN STREET, RIGHT INTO VOORTEKKER STREET, INTO R61, ALONG R61 TO ABERDEEN, LEFT ONTO R57 TO GRAAFF REINET, INTO KOLLEGE STREET TO CHURCH STREET GRAAFF REINET, RIGHT TO CALEDON STREET, ALONG R57, THEN ALONG THE R61 TO CRADOCK, INTO MORTIMER STREET CRADOCK, ALONG R32 TO COOKHOUSE, BACK ALONG R32 TO CRADOCK, THEN ALONG R61 TO QUEENSTOWN, RIGHT INTO ROBERTSON ROAD, RIGHT INTO CALDERWOOD STREET TO TAXI RANK IN CALDERWOOD STREET QUEENSTOWN AND RETURN ALONG THE SAME ROUTE. C40 WORCESTER - COFFEE BAY

-----

FROM TAXI RANK IN TULBAGH STREET WORCESTER, RIGHT INTO TULBAGH STREET, LEFT INTO BARING STREET, LEFT INTO KERK STREET, LEFT INTO RIEBEECK STREET, RIGHT ONTO N1, ALONG N1 TO BEAUFORT WEST, IN DONKIN STREET, RIGHT INTO VOORTEKKER STREET, INTO R61, ALONG R61 TO ABERDEEN, LEFT ONTO R57 TO GRAAFF REINET, INTO KOLLEGE STREET TO CHURCH STREET GRAAFF REINET, RIGHT TO CALEDON STREET, ALONG R57, THEN ALONG THE R61 TO CRADOCK, INTO MORTIMER STREET CRADOCK, ALONG R32 TO COOKHOUSE, BACK ALONG R32 TO CRADOCK, THEN ALONG R61 TO QUEENSTOWN, RIGHT INTO ROBERTSON ROAD, RIGHT INTO CALDERWOOD STREET TO TAXI RANK IN CALDERWOOD STREET QUEENSTOWN, RIGHT INTO CATHCART ROAD, ALONG R61 THROUGH COFIMVABA, ENCOBO, UMTATA TO COFFEE BAY AND RETURN ALONG THE SAME ROUTE.

C41 WORCESTER - CALA

FROM TAXI RANK IN TULBAGH STREET WORCESTER, RIGHT INTO TULBAGH STREET, LEFT INTO BARING STREET, LEFT INTO KERK STREET, LEFT INTO RIEBEECK STREET, RIGHT ONTO N1, ALONG N1 TO BEAUFORT WEST, IN DONKIN STREET, RIGHT INTO VOORTEKKER STREET, INTO R61, ALONG R61 TO GRAAFF REINETT, ALONG R63 TO DIMBAZA, ONTO N2 TO KING WILLIAM'S TOWN, ALONG R30 TO QUEENSTOWN, ALONG R393 TO CALA AND RETURN ALONG THE SAME ROUTE. C42 WORCESTER - MOUNT FLETCHER

FROM TAXI RANK IN TULBAGH STREET WORCESTER, RIGHT INTO TULBAGH STREET, LEFT INTO BARING STREET, LEFT INTO KERK STREET, LEFT INTO RIEBEECK STREET, RIGHT ONTO N1, ALONG N1 TO HANOVER, RIGHT INTO R32 TO MIDDLEBURG, ALONG THE R56 TO MACLEAR, RIGHT ON R396 TO TSOLO, LEFT ONTO N2 TO HARDING, RETURN ONTO N2 TO KOKSTAD, ONTO R56 TO MOUNT FLETCHER AND RETURN ALONG THE SAME ROUTE. C43 WORCESTER - IDUTYWA

FROM TAXI RANK IN TULBAGH STREET WORCESTER, RIGHT INTO TULBAGH STREET, LEFT INTO BARING STREET, OVER KERK STREET, LEFT INTO HIGH STREET, RIGHT ONTO R60 THROUGH ROBERTSON AND ASHTON, RIGHT TO SWELLENDAM, LEFT ONTO N2, ALONG N2 TO COLCHESTER, RIGHT INTO R72 TO EAST LONDON, LEFT ONTO N2 TO IDUTYWA AND RETURN ALONG THE SAME ROUTE.

C44 WORCESTER - DORDRECHT

FROM TAXI RANK IN TULBAGH STREET WORCESTER, RIGHT INTO TULBAGH STREET, LEFT INTO BARING STREET, LEFT INTO KERK STREET, LEFT INTO RIEBEECK STREET, RIGHT ONTO N1, ALONG N1 TO BEAUFORT WEST, IN DONKIN STREET, RIGHT INTO VOORTEKKER STREET, INTO R61, ALONG R61 TO ABERDEEN, LEFT ONTO R57 TO GRAAFF REINET, INTO KOLLEGE STREET TO CHURCH STREET GRAAFF REINET, RIGHT TO CALEDON STREET, ALONG R57, THEN ALONG THE R61 TO CRADOCK, INTO MORTIMER STREET CRADOCK, ALONG R32 TO COOKHOUSE, LEFT ONTO R61 THROUGH TARKASTAD, LEFT INTO CATHCART ROAD, LEFT TO DORDRECHT TO TAXI RANK AT DORDRECHT AND RETURN ALONG THE SAME ROUTE. C45 WORCESTER - INDWE

-----

FROM TAXI RANK IN TULBAGH STREET WORCESTER, RIGHT INTO TULBAGH STREET, LEFT INTO BARING STREET, LEFT INTO KERK STREET, LEFT INTO RIBBEECK STREET, RIGHT ONTO N1, ALONG N1 TO HANOVER, RIGHT INTO R32 TO MIDDELBURG, INTO R56 TO LADY FRERE, INTO R396 TO TAXI RANK IN INDWE AND RETURN ALONG THE SAME ROUTE.

C46 WORCESTER - KING WILLIAMSTOWN

FROM TAXI RANK IN TULBAGH STREET WORCESTER, RIGHT INTO TULBAGH STREET, LEFT INTO BARING STREET, OVER KERK STREET, LEFT INTO HIGH STREET, RIGHT ONTO R60 THROUGH ROBERTSON AND ASHTON, RIGHT TO SWELLENDAM, LEFT ONTO N2, ALONG N2 TO TAXI RANK IN KING WILLIAMSTOWN AND RETURN ALONG THE SAME ROUTE. C47 WORCESTER - BUTTERWORTH

FROM TAXI RANK IN TULBAGH STREET WORCESTER, RIGHT INTO TULBAGH STREET, LEFT INTO BARING STREET, LEFT INTO KERK STREET, LEFT INTO RIEBEECK STREET, RIGHT ONTO N1, ALONG N1 TO BEAUFORT WEST, IN DONKIN STREET, RIGHT INTO VOORTEKKER STREET, INTO R61, ALONG R61 TO ABERDEEN, LEFT ONTO R57 TO GRAAFF-REINET, ALONG R57 TO TAXI RANK IN WELLOW VALLEY STREET BUTTERWORTH AND RETURN ALONG THE SAME ROUTE.

# C48 WORCESTER - STERKSPRUIT

FROM TAXI RANK IN TULBAGH STREET WORCESTER, RIGHT INTO TULBAGH STREET, LEFT INTO BARING STREET, LEFT INTO KERK STREET, LEFT INTO RIEBEECK STREET, RIGHT ONTO N1, ALONG N1 TO COLESBERG, RIGHT ONTO R58, ALONG R58 TO LADY GREY, INTO R605 TO TAXI RANK IN STERKSPRUIT AND RETURN ALONG THE SAME ROUTE. E82 WORCESTER - UMTATA

FROM TAXI RANK IN TULBAGH STREET WORCESTER, LEFT INTO TULBAGH STREET, RIGHT INTO BARING STREET, LEFT INTO KERK STREET, LEFT INTO RIEBEECK STREET, RIGHT ONTO N1, ALONG N1 TO BEAUFORT WEST, IN DONKIN STREET, RIGHT INTO VOORTEKKER STREET, INTO R61, ALONG R61 TO ABERDEEN, LEFT ONTO R57 TO GRAAFF REINET, INTO KOLLEGE STREET TO CHURCH STREET GRAAFF REINET, RIGHT TO CALEDON STREET, ALONG R57, THEN ALONG THE R61 TO CRADOCK, INTO MORTIMER STREET CRADOCK, ALONG R32 TO COOKHOUSE, BACK ALONG R32 TO CRADOCK, THEN ALONG R61 TO QUEENSTOWN, RIGHT INTO ROBERTSON ROAD, RIGHT INTO CALDERWOOD STREET TO TAXI RANK IN CALDERWOOD STREET QUEENSTOWN, RIGHT INTO CATHCART ROAD, ALONG R61 TO TAXI RANK IN UMTATA AND RETURN ALONG THE SAME ROUTE. F5 WORCESTER - MDANTSANE

FROM TAXI RANK IN TULBAGH STREET WORCESTER, LEFT INTO TULBAGH STREET, RIGHT INTO BARING STREET, LEFT INTO KERK STREET, LEFT INTO RIEBEECK STREET, RIGHT ONTO N1, ALONG N1 TO BEAUFORT WEST, RIGHT INTO R61, ALONG R61 TOWARDS GRAAFF REINETTE, TURN RIGHT TO PPORT ELIZABETH, THROUGH JANSENVILLE, SOMERSET EAST, ADELAIDE, FORT BEAUFORT, MADALA, ALICE, KING WILLIAMS TOWN TO MDANTSANE AND RETURN ALONG THE SAME ROUTE.

OP.8386368. (2) RAUBENHEIMER DANIEL MATTHEW DM ID NO 6908135022083. (3) DISTRICT: OUDTSHOORN. POSTAL ADDRESS: 961 ADONIS ROAD, DYSSELSDORP, DYSSELSDORP, 6628. (4) NEW APPLICATION. (5) 1 X 15 PASSENGERS. (6) THE CONVEYANCE OF OTHER. (7) AUTHORITY: CHARTER SERVICE

FROM PLACE OF BUSINESS SITUATED AT 961 ADONIS STREET, DYSSELSDORP TO POINTS WITHIN THE REPUBLIC OF SOUTH AFRICA AND RETURN.

OP.8386377. (2) SIWALA BANTUBENKOSI B ID NO 8305085697089. (3) DISTRICT: KUILSRIVIER. POSTAL ADDRESS: 31246 13 IHOSI STREET, WIMBLEDON ESTATE, BLACKHEATH, 7580 C/O KHAYA KENQA CATA LANGA MOMBRAY, 34 JUNGLE WALK, LANGA, 7455. (4) NEW APPLICATION. (5) 1 X 16 PASSENGERS. (6) THE CONVEYANCE OF OTHER. (7) AUTHORITY: CHARTER SERVICE

### -----

FROM PICK UP POINTS WITHIN A 35 KILOMETRES FROM PLACE OF BUSINESS SITUATED AT NO 13 IHOSI CRESCENT, WILBLEDON, BLACKHEATH TO POINTS WITHIN THE REPUBLIC OF SOUTH AFRICA AND RETURN.

OP.8386379. (2) NTUKUTEZI MSINDISI ELLIOT ME ID NO 7910205904082. (3) DISTRICT: KUILSRIVIER. POSTAL ADDRESS: 50 MZABALAZO STREET, HAPPY VALLEY, BLACKHEATH, 7580 C/O KHAYA KENQA CATA LANGA MOMBRAY, 34 JUNGLE WALK, LANGA, 7455. (4) NEW APPLICATION. (5) 1 X 16 PASSENGERS. (6) THE CONVEYANCE OF OTHER. (7) AUTHORITY: CHARTER SERVICE

FROM PICK UP POINTS SITUATED WITHIN A RADIUS OF 50 KILOMETRES FROM PLACES OF BUSINESS SITUATED AT 50 MZABALAZO STREET, HAPPY VALLEY, KUILRIVER TO POINTS WITHIN THE REPUBLIC OF SOUTH AFRICA AND RETURN.

OP.8386380. (2) ZAULA SINDISWA CLEOPATRA SC ID NO 6211260860082. (3) DISTRICT: WYNBERG. POSTAL ADDRESS: B752, VUYANI STREET, KHAYELITSHA, 7784 C/O KHAYA KENQA CATA LANGA MOMBRAY, 34 JUNGLE WALK, LANGA, 7455. (4) NEW APPLICATION. (5) 1 X 16 PASSENGERS. (6) THE CONVEYANCE OF OTHER. (7) AUTHORITY: CHARTER SERVICE

-----

FROM PICK UP POINTS SITUATED WITHIN A RADIUS OF 35 KILOMETRES FROM PLACE OF BUSINESS SITUATED NO 31 VUYANI STREET, KHAYELITSHA POINTS WITHIN THE REPUBLIC OF SOUTH AFRICA AND RETURN. SCHOLAR SERVICE THE CONVEYANCE OF LEARNERS FROM THEIR PLACES OF RESIDENCE SITUATED IN KHAYELITSHA TO THEIR RESPECTIVE SCHOOLS NAMELY CARADALE PRIMARY SCHOOL SITUATED IN MITCHELL'S PLAIN AND RETURN. TIME TABLE MORNING: 05H30 - 07H30 AFTERNOON: 14H30 - 16H30 OP.8386381. (2) ZAULA SINDISWA CLEOPATRA SC ID NO 6211260860082. (3) DISTRICT: WYNBERG. POSTAL ADDRESS: B752, VUYANI STREET, KHAYELITSHA, 7784 C/O KHAYA KENQA CATA LANGA MOMBRAY, 34 JUNGLE WALK, LANGA, 7455. (4) NEW APPLICATION. (5) 1 X 16 PASSENGERS. (6) THE CONVEYANCE OF OTHER. (7) AUTHORITY: CHARTER SERVICE FROM PICK UP POINTS SITUATED WITHIN A RADIUS OF 35 KILOMETRES FROM PLACE OF BUSINESS SITUATED NO 31 VUYANI STREET, KHAYELITSHA POINTS WITHIN THE REPUBLIC OF SOUTH AFRICA AND RETURN. SCHOLAR SERVICE THE CONVEYANCE OF LEARNERS FROM THEIR PLACES OF RESIDENCE SITUATED IN KHAYELITSHA TO THEIR RESPECTIVE SCHOOLS NAMELY CARADALE PRIMARY SCHOOL SITUATED IN MITCHELL'S PLAIN AND RETURN. TIME TABLE MORNING: 05H30 - 07H30 AFTERNOON: 14H30 - 16H30 OP.8386396. (2) CHILWAN SHUTTLE SERVICE (PTY)LTD ID NO 201534012707. (3) DISTRICT: WYNBERG. POSTAL ADDRESS: 8 HUXLEY STREET, ATHLONE, 7764. (4) NEW APPLICATION. (5) 1 X 60 PASSENGERS. (6) THE CONVEYANCE OF OTHER. (7) AUTHORITY: CHARTER SERVICE FROM PICK UP POINTS SITUATED WITHIN A RADIUS OF 35 KILOMETRES FROM PLACE OF BUSINESS SITUATED 8 HUXLEY STREET, ATHLONE TO POINTS WITHIN THE REPUBLIC OF SOUTH AFRICA AND RETURN. SCHOLAR SERVICE THE CONVEYANCE OF LEARNERS THEIR PLACES OF RESIDENCE SITUATED IN LANGA. NYANGA, GUGULETHU AND KHAYELITSHA TO THEIR RESPECTIVE SCHOOL NAMELY ZIMASA COMMUNITY SCHOOL AND THEMBANI PRIMARY SCHOOL AND RETURN. TIME TABLE MORNING: 06H00 - 08H30 AFTERNOON:12H30 - 18H30 STAFF SERVICE THE CONVEYANCE OF STAFF FROM THEIR PLACES OF RESIDENCE SITUATED IN BONTEHEUWEL, CAPE TOWN, EERSTERIVER, GUGULETHU, HANOVER PARK, KHAYELITSHA, KRAAIFONTEIN, KUILS RIVER, MANENBERG, MITCHELL'S PLAIN, NYANGA AND PHILLIPI TO THEIR PLACE OF EMPLOYMENT NAMELY COREFAC SITUATED IN ATHLONE INDUSTRIA AND RETURN. TIME TABLE MORNING: 03H00 - 06H00 AFTERNOON: 15H00 - 17H00 EVEVING: 19H00 - 23H30

OP.8386397. (2) CHILWAN SHUTTLE SERVICE (PTY)LTD ID NO 201534012707. (3) DISTRICT: WYNBERG. POSTAL ADDRESS: 8 HUXLEY STREET, ATHLONE, 7764. (4) NEW APPLICATION. (5) 1 X 60 PASSENGERS. (6) THE CONVEYANCE OF OTHER. (7) AUTHORITY: CHARTER SERVICE FROM PICK UP POINTS SITUATED WITHIN A RADIUS OF 35 KILOMETRES FROM PLACE OF BUSINESS SITUATED 8 HUXLEY STREET, ATHLONE TO POINTS WITHIN THE REPUBLIC OF SOUTH AFRICA AND RETURN. SCHOLAR SERVICE THE CONVEYANCE OF LEARNERS THEIR PLACES OF RESIDENCE SITUATED IN LANGA, NYANGA, GUGULETHU AND KHAYELITSHA TO THEIR RESPECTIVE SCHOOL NAMELY ZIMASA COMMUNITY SCHOOL AND THEMBANI PRIMARY SCHOOL AND RETURN. TIME TABLE MORNING: 06H00 - 08H30 AFTERNOON:12H30 - 18H30 STAFF SERVICE THE CONVEYANCE OF STAFF FROM THEIR PLACES OF RESIDENCE SITUATED IN BONTEHEUWEL, CAPE TOWN, EERSTERIVER, GUGULETHU, HANOVER PARK, KHAYELITSHA, KRAAIFONTEIN, KUILS RIVER, MANENBERG, MITCHELL'S PLAIN, NYANGA AND PHILLIPI TO THEIR PLACE OF EMPLOYMENT NAMELY COREFAC SITUATED IN ATHLONE INDUSTRIA AND RETURN. TIME TABLE MORNING: 03H00 - 06H00 AFTERNOON: 15H00 - 17H00 EVEVING: 19H00 - 23H30 OP.8386399. (2) CHILWAN SHUTTLE SERVICE (PTY)LTD ID NO 201534012707. (3) DISTRICT: WYNBERG. POSTAL ADDRESS: 8 HUXLEY STREET, ATHLONE, 7764. (4) NEW APPLICATION. (5) 1 X 60 PASSENGERS. (6) THE CONVEYANCE OF OTHER. (7) AUTHORITY: CHARTER SERVICE FROM PICK UP POINTS SITUATED WITHIN A RADIUS OF 35 KILOMETRES FROM PLACE OF BUSINESS SITUATED 8 HUXLEY STREET, ATHLONE TO POINTS WITHIN THE REPUBLIC OF SOUTH AFRICA AND RETURN. SCHOLAR SERVICE THE CONVEYANCE OF LEARNERS THEIR PLACES OF RESIDENCE SITUATED IN LANGA, NYANGA, GUGULETHU AND KHAYELITSHA TO THEIR RESPECTIVE SCHOOL NAMELY ZIMASA COMMUNITY SCHOOL AND THEMBANI PRIMARY SCHOOL AND RETURN. TIME TABLE MORNING: 06H00 - 08H30 AFTERNOON:12H30 - 18H30 STAFF SERVICE THE CONVEYANCE OF STAFF FROM THEIR PLACES OF RESIDENCE SITUATED IN BONTEHEUWEL, CAPE TOWN, EERSTERIVER, GUGULETHU, HANOVER PARK, KHAYELITSHA, KRAAIFONTEIN, KUILS RIVER, MANENBERG, MITCHELL'S PLAIN, NYANGA AND PHILLIPI TO THEIR PLACE OF EMPLOYMENT NAMELY COREFAC SITUATED IN ATHLONE INDUSTRIA AND RETURN. TIME TABLE MORNING: 03H00 - 06H00 AFTERNOON: 15H00 - 17H00

EVEVING: 19H00 - 23H30

OP.8386400. (2) CHILWAN SHUTTLE SERVICE (PTY)LTD ID NO 201534012707. (3) DISTRICT: WYNBERG. POSTAL ADDRESS: 8 HUXLEY STREET, ATHLONE, 7764. (4) NEW APPLICATION. (5) 1 X 60 PASSENGERS. (6) THE CONVEYANCE OF OTHER. (7) AUTHORITY: CHARTER SERVICE FROM PICK UP POINTS SITUATED WITHIN A RADIUS OF 35 KILOMETRES FROM PLACE OF BUSINESS SITUATED 8 HUXLEY STREET, ATHLONE TO POINTS WITHIN THE REPUBLIC OF SOUTH AFRICA AND RETURN. SCHOLAR SERVICE THE CONVEYANCE OF LEARNERS THEIR PLACES OF RESIDENCE SITUATED IN LANGA, NYANGA, GUGULETHU AND KHAYELITSHA TO THEIR RESPECTIVE SCHOOL NAMELY ZIMASA COMMUNITY SCHOOL AND THEMBANI PRIMARY SCHOOL AND RETURN. TIME TABLE MORNING: 06H00 - 08H30 AFTERNOON:12H30 - 18H30 STAFF SERVICE THE CONVEYANCE OF STAFF FROM THEIR PLACES OF RESIDENCE SITUATED IN BONTEHEUWEL, CAPE TOWN, EERSTERIVER, GUGULETHU, HANOVER PARK, KHAYELITSHA, KRAAIFONTEIN, KUILS RIVER, MANENBERG, MITCHELL'S PLAIN, NYANGA AND PHILLIPI TO THEIR PLACE OF EMPLOYMENT NAMELY COREFAC SITUATED IN ATHLONE INDUSTRIA AND RETURN. TIME TABLE MORNING: 03H00 - 06H00 AFTERNOON: 15H00 - 17H00 EVEVING: 19H00 - 23H30 OP.8386434. (2) NHOSI WANDISILE ANDRIES WA ID NO 8511165676089. (3) DISTRICT: KUILSRIVIER. POSTAL ADDRESS: NO 20 GRIES STREET, DELFT, CAPE TOWN, 7100. (4) NEW APPLICATION. (5) 1 X 16 PASSENGERS. (6) THE CONVEYANCE OF OTHER. (7) AUTHORITY: CHARTER SERVICE FROM PICK UP POINTS WITHIN A RADIUS OF 50 KILOMETRES FROM PLACE OF BUSINESS SITUATED AT 20 GRIEG STREET, DELFT SOUTH TO POINTS WITHIN THE REPUBLIC OF SOUTH AFRICA AND RETURN. OP.8386438. (2) JAN KRIEL SCHOOL ID NO 1140034370009. (3) DISTRICT: CAPE TOWN. POSTAL ADDRESS: SCHOOL STREET, KUILS RIVER, 7580. (4) NEW APPLICATION. (5) 1 X 16 PASSENGERS. (6) THE CONVEYANCE OF OTHER. (7) AUTHORITY: LEARNERS THE CONVEYANCE OF LEARNERS FROM THEIR RESIDENCES SITUATED AT SOMERSET WEST. STRAND, GORDONSBAY, EERSTE RIVER, BLUE DOWNS, SILVERSANDS, STELLENBOSCH, BLACKHEATH, BRACKENFELL, NORTH PINE, BELLVILLE, DURBANVILLE, KRAAIFONTEIN, GOODWOOD, PAROW, BOTHASIG, PANORAMA, BLOUBERG, PARKLANDS, VREDEKLOOF UITZICHT, EDGEMEAD, SONSTRAAL, VIERLANDEN, FISANTEKRAAL AND SCOTTSDENE TO THEIR RESPECTIVE SCHOOL NAMELY JAN KRIEL SCHOOL AND RETURN ALONG THE SAME ROUTE. TIME TABLE MORNINGS 05H00 - 08H30 AFTERNOONS 12H00 - 18H00 CHARTER FROM PICK UP POINTS SITUATED AT JAN KRIEL SCHOOL IN KUILS RIVER TO POINTS WITHIN A RADIUS OF 35 KILOMETRES TO POINTS WITHIN THE REPUBLIC OF SOUTH AFRICA AND RETURN ALONG THE SAME ROUTE.

OP.8386439. (2) JAN KRIEL SCHOOL ID NO 1140034370009. (3) DISTRICT: CAPE TOWN. POSTAL ADDRESS: SCHOOL STREET, KUILS RIVER, 7580. (4) NEW APPLICATION. (5) 1 X 16 PASSENGERS. (6) THE CONVEYANCE OF OTHER. (7) AUTHORITY: LEARNERS THE CONVEYANCE OF LEARNERS FROM THEIR RESIDENCES SITUATED AT SOMERSET WEST, STRAND, GORDONSBAY, EERSTE RIVER, BLUE DOWNS, SILVERSANDS, STELLENBOSCH, BLACKHEATH, BRACKENFELL, NORTH PINE, BELLVILLE, DURBANVILLE, KRAAIFONTEIN, GOODWOOD, PAROW, BOTHASIG, PANORAMA, BLOUBERG, PARKLANDS, VREDEKLOOF UITZICHT, EDGEMEAD, SONSTRAAL, VIERLANDEN, FISANTEKRAAL AND SCOTTSDENE TO THEIR RESPECTIVE SCHOOL NAMELY JAN KRIEL SCHOOL AND RETURN ALONG THE SAME ROUTE. TIME TABLE MORNINGS 05H00 - 08H30 AFTERNOONS 12H00 - 18H00 CHARTER FROM PICK UP POINTS SITUATED AT JAN KRIEL SCHOOL IN KUILS RIVER TO POINTS WITHIN A RADIUS OF 35 KILOMETRES TO POINTS WITHIN THE REPUBLIC OF SOUTH AFRICA AND RETURN ALONG THE SAME ROUTE. OP.8386444. (2) DUMSE AND SONS TRANSPORT (PTY) LTD ID NO 201309064907. (3) DISTRICT: HERMANUS. POSTAL ADDRESS: 25 SEEBERG STREET, WESTCLIFF, HERMANUS, 7200. (4) ADDITIONAL AUTHORITY, PERMIT NO. 1883278/0 FROM DUMSE AND SONS TRANSPORT (PTY) LTD (65 X PASSENGERS, DISTRICT: HERMANUS). (5) 1 X 65 PASSENGERS. (6) THE CONVEYANCE OF OTHER. (7) AUTHORITY: Permit No. 1883278/0 ADDITIONAL AUTHORITY STAFF SERVICE THE CONVEYANCE OF STAFF FROM THEIR PLACES OF RESIDENCE SITUATED IN MASAKHANE, GANSBAAI AND BLOMPARK TO THEIR PLACE OF EMPLOYMENT NAMELY I&J DANGER POINT AND RETURN. TIME TABLE MORNING: 07H30 - 08H00 AFTERNOON: 17H30 - 18H20 OP.8386446. (2) DUMSE AND SONS TRANSPORT (PTY) LTD ID NO 201309064907. (3) DISTRICT: HERMANUS. POSTAL ADDRESS: 25 SEEBERG STREET, WESTCLIFF, HERMANUS, 7200. (4) ADDITIONAL AUTHORITY, PERMIT NO. 1883367/0 FROM DUMSE AND SONS TRANSPORT (PTY) LTD (65 X PASSENGERS, DISTRICT: HERMANUS). (5) 1 X 65 PASSENGERS. (6) THE CONVEYANCE OF OTHER. (7) AUTHORITY: Permit No. 1883367/0 ADDITIONAL AUTHORITY STAFF SERVICE THE CONVEYANCE OF STAFF OR EMPLOYES FROM THEIR PLACE OF RESIDENCE SITUATED AT MASAKHANE, GANSBAY AND BLOMPARK TO THEIR PLACE OF EMPLOYMENT OF I AND J TO DANGER POINT AND RETURN. TIMETABLE MORNINGS: 07H30 - 08H00 AFTERNOONS: 17H00 - 18H30 OP.8386467. (2) EDROSS ABDUL MUTTALIB AM ID NO 7412295194088. (3) DISTRICT: HANOVER PARK. POSTAL ADDRESS: 7 DENTON STREET, KENWYN, 7800. (4) NEW APPLICATION. (5) 1 X 15 PASSENGERS. (6) THE CONVEYANCE OF TAXI PASSENGERS. (7) AUTHORITY: 62 HANOVER PARK - CAPE TOWN VIA KROMBOOM PARKWAY

\_\_\_\_\_

FROM TAXI RANK AT SURRAN ROAD HANOVER PARK, RIGHT INTO SURRAN ROAD, RIGHT INTO HANOVER PARK AVENUE, LEFT INTO TURFHALL ROAD, RIGHT INTO RACE COURSE ROAD, INTO DONCASTER ROAD, RIGHT INTO KROMBOOM PARK WAY (M5), LEFT INTO SETTLERS WAY, INTO EASTERN BOULEVARD, LEFT INTO OSWALD PIROW ROAD, RIGHT INTO TOP DECK CAPE TOWN RAILWAY STATION AND RETURN ALONG THE SAME ROUTE. 84 HANOVER PARK - CAPE TOWN VIA MOWBRAY

FROM TAXI RANK IN SURRAN ROAD HANOVER PARK, INTO SURRAN ROAD, RIGHT INTO HANOVER PARK AVENUE, LEFT INTO TURFHALL ROAD, RIGHT INTO BELGRAVIA ROAD, LEFT INTO KLIPFONTEIN ROAD, ALONG KLIPFONTEIN ROAD WHICH BECOMES DURBAN ROAD MOWBRAY, RIGHT INTO MAIN ROAD, ALONG MAIN ROAD WHICH BECOMES VICTORIA ROAD, WHICH BECOMES SIR LOWRY ROAD, RIGHT INTO OSWALD PIROW ROAD, LEFT INTO TOP DECK CAPE TOWN RAILWAY STATION CAPE TOWN AND RETURN ALONG THE SAME ROUTE.

85 HANOVER PARK - CAPE TOWN VIA FREEWAY

FROM TAXI RANK IN SURRAN ROAD HANOVER PARK, INTO SURRAN ROAD, RIGHT INTO STONELANDS ROAD, LEFT INTO LANSDOWNE ROAD, LEFT INTO VANGUARD DRIVE, INTO VANGUARD FREEWAY, LEFT INTO KLIPFONTEIN ROAD, RIGHT INTO JAN SMUTS DRIVE, LEFT INTO SETTLERS WAY, EASTERN BOULEVARD, LEFT INTO OSWALD PIROW ROAD, RIGHT INTO TOP DECK CAPE TOWN RAILWAY STATION CAPE TOWN AND RETURN ALONG THE SAME ROUTE.

293 HANOVER PARK - CAPE TOWN

FROM TAXI RANK AT SURRAN ROAD HANOVER PARK, LEFT INTO SURRAN ROAD, RIGHT INTO STONELANDS ROAD, LEFT INTO LANSDOWNE ROAD, LEFT INTO OTTERY ROAD, INTO VANGUARD DRIVE, LEFT INTO SETTLERS WAY, INTO EASTERN BOULEVARD, LEFT INTO OSWALD PIROW ROAD, RIGHT INTO TOP DECK CAPE TOWN RAILWAY STATION CAPE TOWN AND RETURN ALONG THE SAME ROUTE.

OP.8386492. (2) NOBLE JAMES J ID NO 6808225304088. (3) DISTRICT: CAPE TOWN. POSTAL ADDRESS: P O BOX 310, LOUISIANA, BONNIEVALE, 6730. (4) ADDITIONAL AUTHORITY, PERMIT NO. 1878245/0 FROM NOBLE JAMES J (30 X PASSENGERS, DISTRICT: CAPE TOWN). (5) 1 X 30 PASSENGERS. (6) THE CONVEYANCE OF OTHER. (7) AUTHORITY:

Permit No. 1878245/0 ADDITIONAL AUTHORITY

CHARTER SERVICE

-----

FROM PICK UP POINTS WITHIN A RADIUS OF 35 KILOMETRES FROM PLACE OF BUSINESS SITUATED AT 12 PANORAMA STREET, LOUISIANA, BONNIEVALE TO POINTS WITHIN THE REPUBLIC OF SOUTH AFRICA AND RETURN.

OP.8386493. (2) NOBLE JAMES J ID NO 6808225304088. (3) DISTRICT: CAPE TOWN. POSTAL ADDRESS: P O BOX 310, LOUISIANA, BONNIEVALE, 6730. (4) ADDITIONAL AUTHORITY, PERMIT NO. 1886516/0 FROM NOBLE JAMES J (22 X PASSENGERS, DISTRICT: CAPE TOWN). (5) 1 X 22 PASSENGERS. (6) THE CONVEYANCE OF OTHER. (7) AUTHORITY:

Permit No. 1886516/0 ADDITIONAL AUTHORITY

-----

CHARTER SERVICE

FROM PICK UP POINTS WITHIN A RADIUS OF 35 KILOMETRES FROM PLACE OF BUSINESS SITUATED AT 12 PANORAMA STREET, LOUISIANA, BONNIEVALE TO POINTS WITHIN THE REPUBLIC OF SOUTH AFRICA AND RETURN.

OP.8386541. (2) RINTSANA NELSON THANDUBUNTU NT ID NO 6404185852082. (3) DISTRICT: KUILSRIVIER. POSTAL ADDRESS: L 3 NEW FLATS, NALEDI STREET, MFULENI, 7100. (4) NEW APPLICATION. (5) 1 X 15 PASSENGERS. (6) THE CONVEYANCE OF TAXI PASSENGERS. (7) AUTHORITY: F93 WESBANK - EERSTE RIVIER VANAF TAXI STAANPLEK TE WESBANK, SUID IN WESBANK HOOFWEG, LINKS IN FERNKLOOFSINGEL. LINKS IN WESBANK HOOFWEG, REGS IN VOGENSVLEI HOOFWEG TOT BY SILVERSANDSWEG, LINKS IN WESBANK HOOFWEG, LINKS IN OU PLAASSINGEL, OOR WESBANK HOOFWEG, IN ROWALLANSINGEL, IN WESBANK HOOFWEG, REGS IN HUMERIALSTRAAT IN WESBANK HOOFWEG, LINKS IN DIEPWATERSINGEL, OOR WESBANK HOOFWEG, IN CENDOSTRAAT, LINKS IN REINDEERSINGEL, REGS IN CENDOSTRAAT, REGS IN WESBANK HOOFWEG, LINKS IN BEAULALANDSINGEL, LINKS IN WESBANK HOOFWEG, LINKS DEUR ONGENOEMDE STRATE IN WESBANK, REGS IN WESBANK HOOFWEG, LINKS IN HINDLE PAD, LINKS IN RAYMOND ACKERMANLAAN, REGS IN MELTONWEG, LINKS IN FOREST RYLAAN, REGS IN BY PICK N PAY SENTRUM, REGS IN STRANDWEG.REGS IN PLEINSTRAAT, IN BY SHOPRITE PARKEERAREA, REGS IN PLEINSTRAAT, LINKS IN REYNEVELDSTRAAT NA EERSTERIVIER SPOORWEGSTASIE EERSTERIVIER EN TERUG OOR DIESELFDE ROETE.

OP.8386565. (2) SAFIEDIEN JASMIENA J ID NO 5506270065080. (3) DISTRICT: CAPE TOWN. POSTAL ADDRESS: 11 DAGRAAD STRAAT, STRANDFONTEIN, MITCHELL'S PLAIN, 7789. (4) NEW APPLICATION. (5) 1 X 14 PASSENGERS. (6) THE CONVEYANCE OF TAXI PASSENGERS. (7) AUTHORITY: C63 CAPE TOWN - HEIDEVELD

FROM TAXI RANK AT TOP DECK CAPE TOWN RAILWAY STATION CAPE TOWN, LEFT INTO OSWALD PIROW STREET, RIGHT INTO EASTERN BOULEVARD, INTO SETTLERS WAY, LEFT AT ATHLONE POWER STATION OFF-RAMP, INTO JAN SMUTS DRIVE, LEFT INTO KLIPFONTEIN ROAD, LEFT INTO CALENDULA STREET, RIGHT INTO DR ABDURAGHMAN AVE, INTO CORNFLOWER STREET, INTO BLOSSOM STREET, LEFT INTO KLIPFONTEIN ROAD, ALONG KLIPFONTEIN ROAD, LEFT INTO 5TH AVE, RIGHT INTO HEIDEVELD ROAD, RIGHT INTO ASCENSION ROAD, ACROSS DUINEFONTEIN ROAD, INTO BAMBOES STREET, RIGHT INTO LAINGSBURG ROAD, LEFT INTO JONKERSHOEK ROAD HEIDEVELD AND RETURN ALONG THE SAME ROUTE SUBJECT TO THE CONDITION THAT NO PASSENGERS ARE PICKED UP WITHIN A 400M RADIUS OF ANY RANK IN HEIDEVELD. C64 CAPE TOWN - BRIDGETOWN

### \_\_\_\_\_

FROM TAXI RANK AT TOP DECK CAPE TOWN RAILWAY STATION CAPE TOWN, LEFT INTO OSWALD PIROW STREET, RIGHT INTO EASTERN BOULEVARD, INTO SETTLERS WAY, LEFT AT ATHLONE POWER STATION OFF-RAMP, INTO JAN SMUTS DRIVE, LEFT INTO ELAND STREET, RIGHT INTO PROTEA STREET, LEFT INTO DR ABDURAGHMAN AVE, RIGHT INTO CROSS STREET, LEFT INTO SPRINGBOK STREET, LEFT INTO HICKORY STREET, RIGHT INTO DR ABDURAGHMAN AVE, INTO CORNFLOWER STREET, INTO BLOSSOM STREET, INTO KLIPFONTEIN STREET TO BRIDGETOWN AND RETURN ALONG THE SAME ROUTE SUBJECT TO THE CONDITION THAT NO PASSENGERS ARE PICKED UP WITHIN A RADIUS OF 400M AT ANY TAXI RANK IN BRIDGETOWN. C65 CAPE TOWN - BRIDGETOWN

COS CAPE TOWN - BRIDGET

FROM TAXI RANK AT TOP DECK CAPE TOWN RAILWAY STATION CAPE TOWN, LEFT INTO OSWALD PIROW STREET, RIGHT INTO EASTERN BOULEVARD, INTO SETTLERS WAY, LEFT AT ATHLONE POWER STATION OFF-RAMP, INTO JAN SMUTS DRIVE, LEFT INTO ELAND STREET, RIGHT INTO PROTEA STREET, LEFT INTO DR ABDURAGHMAN AVE, RIGHT INTO CROSS STREET, LEFT INTO SPRINGBOK STREET, LEFT INTO HICKORY STREET, RIGHT INTO DR ABDURAGHMAN AVE, INTO CORNFLOWER STREET, INTO BLOSSOM STREET, INTO KLIPFONTEIN STREET TO BRIDGETOWN AND

RETURN AS FOLLOWS: LEFT INTO KLIPFONTEIN ROAD, LEFT INTO VANGUARD DRIVE, LEFT ONTO N2, INTO DE WALL DRIVE, INTO EASTERN BOULEVARD, LEFT INTO OSWALD PIROW STREET, RIGHT INTO TOP DECK CAPE TOWN RAILWAY STATION CAPE TOWN SUBJECT TO THE CONDITION THAT NO PASSENGERS ARE PICKED UP WITHIN A RADIUS OF 400M AT ANY TAXI RANK IN BRIDGETOWN. 36 CAPE TOWN - HEIDEVELD

FROM TAXI RANK AT TOP DECK CAPE TOWN RAILWAY STATION, LEFT INTO OSWALD PIROW ROAD, RIGHT INTO EASTERN BOULEVARD, INTO SETTLERS WAY, ALONG SETTLERS WAY TO HEIDEVELD TURN-OFF, RIGHT INTO MODDERDAM ROAD, ALONG MODDERDAM ROAD, RIGHT INTO ASCENTION ROAD, RIGHT INTO HEIDEVELD ROAD TO TAXI RANK AT HEIDEVELD AND RETURN ALONG THE SAME ROUTE SUBJECT TO THE CONDITION THAT NO PASSENGERS ARE PICKED-UP WITHIN A 400M RADIUS OF ANY TAXI RANK IN HEIDEVELD.

211 CAPE TOWN - HEIDEVELD

FROM TAXI RANK AT TOP DECK CAPE TOWN RAILWAY STATION CAPE TOWN, RIGHT INTO OSWALD PIROW ROAD, LEFT INTO EASTERN BOULEVARD, ALONG EASTERN BOULEVARD TO SETTLERS WAY, ALONG SETTLERS WAY TO THE MODDERDAM ROAD OFF-RAMP, PROCEED ALONG MODDERDAM ROAD WHICH BECOMES DUINEFONTEIN ROAD, RIGHT INTO ASCENSION ROAD, RIGHT INTO HEIDEVELD ROAD HEIDEVELD AND RETURN AS FOLLOWS: LEFT INTO VANGUARD DRIVE, RIGHT INTO KLIPFONTEIN ROAD WHICH BECOMES DURBAN ROAD, RIGHT INTO MAIN ROAD MOWBRAY, ALONG MAIN ROAD WHICH BECOMES VICTORIA ROAD, BECOMING SIR LOWRY ROAD, RIGHT INTO OSWALD PIROW ROAD, LEFT INTO TOP DECK CAPE TOWN RAILWAY STATION CAPE TOWN SUBJECT TO THE CONDITION THAT PASSENGERS MAY ONLY BE DROPPED-OFF WITHIN A 400M RADIUS OF ANY TAXI RANK IN HEIDEVELD.

448 CAPE TOWN STATION DECK - MANENBERG

FROM TOP DECK CAPE TOWN RAILWAY STATION CAPE TOWN, LEFT INTO OSWALD PIROW, RIGHT INTO EASTERN BOULEVARD, INTO SETTLERS WAY, LEFT INTO MODDERDAM ROAD, RIGHT INTO DUINEFONTEIN ROAD, RIGHT INTO JORDAAN STREET, LEFT INTO RUIMTE ROAD, RIGHT INTO MANENBERG AVENUE, INTO GEORGE STREET MANENBERG AND RETURN AS FOLLOWS: GEORGE STREET, INTO MANENBERG AVENUE, LEFT INTO RUIMTE ROAD, RIGHT INTO JORDAAN STREET, LEFT INTO DUINEFONTEIN ROAD, LEFT INTO KLIPFONTEIN ROAD WHICH BECOMES DURBAN ROAD MOWBRAY, RIGHT INTO MAIN ROAD M4, ALONG MAIN ROAD THROUGH OBSERVATORY, SALT RIVER, WOODSTOCK, INTO SIR LOWRY ROAD, RIGHT INTO OSWALD PIROW, LEFT INTO TOP DECK CAPE TOWN RAILWAY STATION CAPE TOWN SUBJECT TO THE CONDITION THAT NO PASSENGERS ARE PICKED-UP WITHIN A RADIUS OF 400M OF ANY TAXI RANK IN MANENBERG. 449 CAPE TOWN STATION DECK - MANENBERG

FROM TOP DECK CAPE TOWN RAILWAY STATION CAPE TOWN, LEFT INTO OSWALD PIROW, RIGHT INTO EASTERN BOULEVARD, INTO SETTLERS WAY, LEFT INTO M5 FREEWAY, LEFT INTO RONDEBOSCH / RED CROSS TURN OFF WHICH BECOMES KLIPFONTEIN ROAD, ALONG KLIPFONTEIN ROAD THROUGH ATHLONE, GATESVILLE, RIGHT INTO DUINEFONTIEN ROAD, RIGHT INTO JORDAAN STREET, LEFT INTO RUIMTE ROAD, RIGHT INTO MANENBERG AVENUE, INTO GEORGE STREET, MANENBERG AND RETURN AS FOLLOWS: GEORGE STREET, INTO MANENBERG AVENUE, LEFT

INTO DUINEFONTEIN ROAD, LEFT INTO KLIPFONTEIN ROAD, ALONG KLIPFONTEIN ROAD WHICH BECOMES DURBAN ROAD MOWBRAY, RIGHT INTO MAIN ROAD M4, ALONG MAIN ROAD THROUGH OBSERVATORY, SALT RIVER, WOODSTOCK , INTO SIR LOWRY ROAD, RIGHT D, INTO OSWALD PIROW, LEFT INTO TOP DECK CAPE TOWN RAILWAY STATION CAPE TOWN SUBJECT TO THE CONDITION THAT PASSENGERS ARE PICKED-UP WITHIN A RADIUS OF 400M OF ANY TAXI RANK IN MANENBERG. 298 CAPE TOWN - WALMER ESTATE

FROM TAXI RANK AT CORPORATION STREET CAPE TOWN. RIGHT INTO DARLING STREET. INTO KEIZERGRACHT STREET, INTO CHESTER STREET, INTO CORONATION ROAD, INTO MOUNTAIN ROAD WALMER ESTATE AND RETURN AS FOLLOWS: RIGHT INTO UPPER CAMBRIDGE STREET, RIGHT INTO MELBOURNE STREET, LEFT INTO CORONATION ROAD, INTO DARLING STREET, LEFT INTO CORPORATION STREET. 343 CAPE TOWN - ORANJEZICHT

FROM TAXI RANK IN CORPORATION STREET CAPE TOWN, RIGHT INTO DARLING STREET, RIGHT INTO BUITEKANT STREET, RIGHT INTO MYRTLE STREET, LEFT INTO BREDA STREET, RIGHT INTO PRINCE STREET, LEFT INTO UPPER ORANGE STREET, RIGHT INTO MONTROSE STREET. LEFT INTO MARMON STREET TO TERMINUS IN ORANJEZICHT AND RETURN AS FOLLOWS: LEFT INTO BEULAH STREET, LEFT INTO SIDMOUTH STREET, RIGHT INTO GORGE ROAD, LEFT INTO BUITEKANT STREET, INTO CORPORATION STREET CAPE TOWN.

603 CAPE TOWN - BONTEHEUWEL

FROM TAXI RANK AT TOP DECK CAPE TOWN RAILWAY STATION CAPE TOWN, LEFT INTO OSWALD PIROW ROAD, RIGHT INTO HERTZOG BOULEVARD WHICH BECOMES EASTERN BOULEVARD, INTO N2, ALONG N2, LEFT INTO VANGUARD DRIVE, RIGHT INTO BLUEGUM STREET, RIGHT INTO BONTEHEUWEL AVE, ALONG BONTEHEUWEL AVE, RIGHT INTO JAKKELSVLEI AVE, BONTEHEUWEL AND RETURN ALONG THE SAME ROUTE SUBJECT TO THE CONDITION THAT NO PASSENGERS ARE PICKED UP IN BONTEHEUWEL. A01 CAPE TOWN - BONTEHEUWEL

FROM TAXI RANK AT TOP DECK CAPE TOWN RAILWAY STATION CAPE TOWN, LEFT INTO OSWALD PIROW STREET, RIGHT INTO EASTERN BOULEVARD, INTO SETTLERS WAY WHICH BECOMES N2, ALONG N2, LEFT AT VANGUARD DRIVE, RIGHT INTO BLUEGUM STREET, RIGHT INTO KIAAT ROAD, LEFT INTO BONTEHEUWEL AVE, LEFT INTO JAKKALSVLEI ROAD BONTEHEUWEL AND RETURN AS FOLLOWS: RIGHT INTO HONEYSUCKLE ROAD, RIGHT INTO BLUEGUM STREET, LEFT INTO VANGUARD DRIVE, RIGHT INTO KLIPFONTEIN ROAD, ALONG KLIPFONTEIN ROAD WHICH BECOMES DURBAN ROAD, RIGHT INTO MAIN ROAD MOWBRAY, ALONG MAIN ROAD WHICH BECOMES VICTORIA ROAD, INTO SIR LOWRY ROAD, RIGHT INTO OSWALD PIROW STREET, LEFT INTO TOP DECK CAPE TOWN RAILWAY STATION CAPE TOWN SUBJECT TO THE CONDITION THAT NO PASSENGERS ARE PICKED-UP IN BONTEHEUWEL.

A02 CAPE TOWN - BONTEHEUWEL

FROM TAXI RANK AT TOP DECK CAPE TOWN RAILWAY STATION CAPE TOWN, RIGHT INTO OSWALD PIROW STREET, LEFT INTO SIR LOWRY ROAD, INTO VICTORIA ROAD WHICH BECOMES MAIN ROAD, LEFT ONTO SETTLERS WAY, LEFT ONTO BLACK RIVER PARK WAY, LEFT INTO KLIPFONTEIN ROAD, ALONG KLIPFONTEIN ROAD, LEFT INTO VANGUARD DRIVE, RIGHT INTO BLUEGUM STREET, RIGHT INTO BONTEHEUWEL AVE, RIGHT INTO JAKKALSVLEI ROAD BONTEHEUWEL AND RETURN AS FOLLOWS: LEFT INTO VANGUARD DRIVE, RIGHT INTO KLIPFONTEIN, RIGHT INTO BLACK RIVER PARK WAY, ONTO M5, LEFT ONTO N2, LEFT ONTO MOWBRAY OFF-RAMP, RIGHT INTO MAIN ROAD WHICH BECOMES VICTORIA ROAD, INTO SIR LOWRY ROAD, RIGHT INTO OSWALD PIROW STREET, LEFT INTO TOP DECK CAPE TOWN RAILWAY STATION CAPE TOWN SUBJECT TO THE CONDITION THAT NO PASSENGERS ARE PICKED-UP IN BONTEHEUWEL. K 63 CAPE TOWN - ORANJEZICHT

FROM LOWER PLEIN STREET TAXI RANK, CAPE TOWN, INTO DARLING STREET, LEFT INTO ADDERLEY STREET, LEFT INTO BUREAU STREET, RIGHT INTO PLEIN STREET WHICH BECOMES HATFIELD STREET, ALONG UPPER ONGE STREET, RIGHT INTO MONTROSE STREET, LEFT INTO MARMION STREET TO TERMINUS STREET IN ORANJEZICHT AND RETURN AS FOLLOWS: DOWN MARMION STREET, RIGHT INTO MOLTENO STREET, LEFT INTO RAYDEN STREET, LEFT INTO LOFF STREET, LEFT INTO BUITENSINGEL, RIGHT INTO LOOP STREET, RIGHT INTO RIEBEECK STREET, INTO ADDERLEY STREET, LEFT INTO STRAND STREET AND RIGHT INTO LOWER PLEIN STREET, CAPE TOWN. K 64 CAPE TOWN - CABLE WAY STATION

DEPART FROM TAXI RANK AT LOWER PLEIN STREET, CAPE TOWN, TURN RIGHT INTO DARLING STREET, LEFT INTO ADDERLY STREET WHICH RUNS INTO WALE STREET, LEFT INTO BUITENGRACHT STREET, ALONG BUITENGRACHT STREET WHICH BECOMES NEW CHURCH STREET, CONTINUE ALONG NEW CHURCH STREET WHICH BECOMES KLOOF NEK, LEFT INTO TAFELBERG ROAD TO LOWER CABLE WAY AND RETURN OR DEPART FROM TAXI RANK AT LOWER PLEIN STREET, TURN RIGHT INTO BARBAU STREET, LEFT INTO ADDERLEY STREET WHICH BECOMES WALE STREET, LEFT INTO BUITENGRACHT STREET WHICH BECOMES NEW CHURCH STREET CONTINUE, ALONG NEW CHURCH STREET WHICH BECOMES KLOOF NEK, LEFT INTO TAFELBERG ROAD TO LOWER CABLE WAY AND RETURN DOWN TAFELBERG ROAD INTO KLOOF NEK ROAD WHICH

BECOMES NEW CHURCH STREET WHICH BECOMES BUITENGRACHT STREET CONTINUE TILL WALE STREETINTERSECTION, TURN RIGHT INTO WALE STREET THEN LEFT INTO LOOF STREET TILL THE STRAND STREET INTERSECTION TURN RIGHT INTO STRAND STREET AND CONTINUE TILL LOWER PLEIN STREET TURN RIGHT AND STOP AT THE TAXI RANK. K62 CAPE TOWN - GARDENS

FROM TAXI RANK AT LOWER PLEIN STREET, CAPE TOWN, RIGHT INTO DARLING STREET, LEFT INTO ADDERLEY STREET OR CONTINUE UP PLEIN STREET, TURN RIGHT INTO

BUREAU STREET, LEFT INTO ADDERLEY STREET, RIGHT INTO WALE STREET, LEFT INTO LONG STREET, ALONG LONG STREET WHICH BECOMES KLOOF STREET, RIGHT INTO BELLEVUE STREET, RIGHT INTO KEW STREET GARDENS, LEFT AND RETURN AS FOLLOWS: RIGHT INTO CONSTANTIA STREET WHICH BECOMES FIRDALE STREET, RIGHT INTO RIEBEECK STREET, INTO ADDERLEY STREET, LEFT INTO STRAND STREET AND RIGHT INTO LOWER PLEIN STREET.

OP.8386567. (2) XUBA NOLUBABALO HILDA NH ID NO 8210060442081. (3) DISTRICT: SWELLENDAM. POSTAL ADDRESS: 9 KARG STREET, SWELLENDAM, SWELLENDAM, 6740. (4) NEW APPLICATION. (5) 1 X 7 PASSENGERS. (6) THE CONVEYANCE OF OTHER. (7) AUTHORITY: CHARTER SERVICE

FROM PICKUP POINTS WITHIN THE RADIUS OF 30 KILOMETRES FROM PLACE OF BUSINESS SITUATED AT 9 KARG STREET, SWELLENDAM TO POINTS WITHIN THE REPUBLIC OF SOUTH AFRICA AND RETURN.

OP.8386613. (2) PARKER AMIEN A ID NO 7605155207086. (3) DISTRICT: SIMONSTAD. POSTAL ADDRESS: 52 ST LUCIA CRESCENT, CONISTON PARK, MUIZENBERG, 7945. (4) NEW APPLICATION. (5) 1 X 66 PASSENGERS. (6) THE CONVEYANCE OF OTHER. (7) AUTHORITY: SCHOLAR SERVICE

THE CONVEYANCE OF LEARNERS FROM THEIR RESIDENCES IN RETREAT, STEENBERG, MUIZENBERG, HEATHFIELD, GRASSY PARK, OTTERY AND DIEP RIVER TO SOUTH PENINSULA HIGH SCHOOL IN DIEP RIVER AND RETURN. TIMETABLE:

MORNINGS: 06H00 TO 08H30 AFTERNOONS: 13H00 TO 16H30

OP.8386630. (2) ESCAPE TO THE CAPE ID NO 200922882623. (3) DISTRICT: WYNBERG. POSTAL ADDRESS: SUITE 102 1ST FLOOR, STONE - FOUNTAIN TERRACE, 95, KLIPFONTEIN RD RONDEBOSCH, 7700. (4) NEW APPLICATION. (5) 1 X 13 PASSENGERS. (6) THE CONVEYANCE OF OTHER. (7) AUTHORITY: CHARTER SERVICE

FROM PICK UP POINTS WITHIN A RADIUS OF 50 KILOMETRES FROM PLACE OF BUSINESS SITUATED AT 93 BROMMERSVLEI ROAD, CONSTANTIA TO POINTS WITHIN THE REPUBLIC OF SOUTH AFRICA AND RETURN. STAFF SERVICE

-----

THE CONVEYANCE OF STAFF FROM THEIR RESIDENCES SITUATED IN KHAYELITSHA, GUGULETHU, MITCHELLS PLAIN, DELFT, MOWBRAY TO THE PLACE OF EMPLOYMENT THE CELLARS HOHENORT AND RETURN. TIMETABLE

MORNINGS: 06H30 - 07H30 AFTERNOONS: 16H00 - 16H30

OP.8386647. (2) MTATI MLIBALI FRANCE MF ID NO 4603095507080. (3) DISTRICT: BELLVILLE. POSTAL ADDRESS: 5 MAROELA STREET, DELFT SOUTH, DELFT, 7100. (4) NEW APPLICATION. (5) 1 X 16 PASSENGERS. (6) THE CONVEYANCE OF TAXI PASSENGERS. (7) AUTHORITY: MINIBUS TAXI

**1 BELLVILLE - DURBANVILLE** 

FROM TAXI RANK AT BELLVILLE, LEFT INTO STATION ROAD, RIGHT INTO DURBAN ROAD WHICH BECOMES WILLIE VAN SCHOOR ROAD, LEFT INTO BILL BEZUIDENHOUT ROAD, RIGHT INTO TYGER VALLEY CENTRE, RIGHT INTO OLD OAK ROAD, LEFT INTO DURBANVILLE ROAD, RIGHT INTO WELLINGTON ROAD, LEFT INTO NEW STREET, RIGHT INTO DURBANVILLE TAXI RANK AND RETURN ALONG THE SAME ROUTE.

# 4 BELLVILLE - MOWBRAY

FROM THE TAXI RANK AT BELLVILLE, RIGHT INTO CHARL MALAN STREET, RIGHT INTO BELLRAIL ROAD, RIGHT INTO MODDERDAM ROAD WHICH BECOMES DUINEFONTEIN ROAD, RIGHT INTO KLIPFONTEIN ROAD, ALONG KLIPFONTEIN ROAD WHICH BECOMES DURBAN ROAD TO TAXI RANK AT MOWBRAY RAILWAY STATION AND RETURN ALONG THE SAME ROUTE.

40 BELLVILLE - WALLACEDENE

FROM TAXI RANK AT BELLVILLE RAILWAY STATION, RIGHT INTO CHARL MALAN STREET, RIGHT INTO VOORTREKKER ROAD, LEFT INTO OLD PAARL ROAD PAST BRACKENFELL, NORTHPINE, SCOTTSDENE TO WALLACEDENE TURN-OFF TO TAXI RANK WALLACEDENE AND RETURN ALONG THE SAME ROUTE. 175 BELLVILLE - EVERSDAL

\_\_\_\_\_

FROM TAXI RANK IN BELLVILLE, INTO CHARL MALAN STREET, RIGHT INTO VOORTREKKER ROAD, LEFT WITH OLD PAARL ROAD, LEFT INTO BILL BEZUDENHOUT AVENUE, RIGHT INTO SUIKERBOSSIE STREET, LEFT INTO OLD OAK ROAD, RIGHT INTO PANORAMA ROAD, LEFT INTO MOUNTAINVIEW, RIGHT INTO EDELWEIS STREET, RIGHT INTO KENDAL ROAD, RIGHT INTO SONDAL CROSS EVERSDAL ROAD INTO MOPANIE STREET, LEFT INTO BETHANIE STREET, RIGHT INTO VYEBOOM STREET, EVERSDAL AND RETURN AS FOLLOW: RIGHT INTO HEBRON STREET CROSS EVERSDAL ROAD, INTO CHANTELEUR CROSS MOUNTANVIEW INTO PANORAM ROAD CROSS OLD PAARL ROAD, INTO SONNEBLOM STREET, LEFT INTO BILL BEZUIDENHOUT, RIGHT INTO OLD PAARL ROAD, RIGHT INTO VOORTREKKER ROAD, LEFT INTO CHARL MALAN STREET TO TAXI RANK IN BELLVILLE RAILWAY STATION. 601 BELLVILLE - WELGEMOED

FROM TAXI RANK AT BELLVILLE, INTO STATION ROAD, RIGHT INTO DURBAN ROAD, LEFT INTO AJ WEST ROAD, LEFT INTO MARKET STREET, RIGHT INTO LANDROS STREET, LEFT INTO VOORTREKKER ROAD, RIGHT INTO LINCOLN AVENUE, LEFT INTO FRANS CONRADIE DRIVE, RIGHT INTO MIKE PIENAAR DRIVE, LEFT AT KARL BREMER TO DROP-OFF AND PICK-UP, LEFT INTO MIKE PIENAAR, INTO JIP DE JAGER DRIVE, RIGHT INTO VAN RIEBEECKHOF ROAD TO WELGEDACHT, WELGEMOED TO DROP-OFF AND PICK-UP ONLY AND RETURN ALONG THE SAME ROUTE. 602 BELLVILLE - WELGEMOED

FROM TAXI RANK AT BELLVILLE, INTO STATION ROAD, RIGHT INTO DURBAN ROAD, LEFT INTO AJ WEST ROAD, LEFT INTO MARKET STREET, RIGHT INTO LANDROS STREET, LEFT INTO VOORTREKKER ROAD, RIGHT INTO LINCOLN AVENUE, LEFT INTO HENDRIK VERVOED ROAD, RIGHT INTO JIP DE JAGER DRIVE, RIGHT INTO VAN RIEBEECKHOF ROAD TO WELGEDACHT, WELGEMOED TO DROP-OFF AND PICK-UP ONLY AND RETURN ALONG THE SAME ROUTE. 404 BELLVILLE - BLOEKOMBOS

FROM BELLVILLE TAXI RANK BELLVILLE, INTO CHARL MALAN STREET, RIGHT INTO VOORTREKKER ROAD, LEFT INTO OLD PAARL ROAD, RIGHT INTO NORTHPINE DRIVE, INTO BUITENSINGEL, INTO PARK AVENUE, INTO BOESAK STREET, RIGHT INTO FIRST GATE TO WALLACEDENE, INTO SECOND GATE INTO BLOEKOMBOS AND RETURN ALONG THE SAME ROUTE. 405 BELLVILLE - BLOEKOMBOS

FROM BELLVILLE TAXI RANK BELLVILLE, INTO CHARL MALAN STREET, RIGHT INTO VOORTREKKER ROAD, LEFT INTO OLD PAARL ROAD, RIGHT INTO BOTFONTEIN ROAD, LEFT INTO BOESAK STREET, RIGHT INTO FIRST GATE AT WALLACEDENE, INTO SECOND

GATE AT BLOEKOMBOS AND RETURN ALONG THE SAME ROUTE. F77 BELLVILLE - MITCHELLS PLAIN

FROM TAXI RANK IN BELLVILLE, INTO CHARL MALAN STREET, RIGHT INTO VOORTREKKER ROAD, RIGHT INTO R300, ALONG R300, LEFT INTO AZ BERMAN ROAD, RIGHT INTO IMPERIAL ROAD, RIGHT INTO FIRST AVENUE TO MITCHELLS PLAIN TAXI RANK MITCHELLS PLAIN AND RETURN ALONG THE SAME ROUTE. P54 BELLVILLE - CAPE GATE MALL

FROM BELLVILLE PUBLIC TRANSPORT INTERCHANGE, RIGHT INTO CHARL MALAN LEFT VOORTREKKER RIGHT INTO DURBAN ROAD, RIGHT INTO N1, LEFT INTO OKAVANGO ROAD, RIGHT INTO CAPE GATE CENTRE AND RETURN ALONG THE SAME ROUTE. P56 BELLVILLE - VREDEKLOOF

FROM BELLVILLE PUBLIC TRANSPORT INTERCHANGE, BELLRAIL ROAD, LEFT MODDERDAM ROAD, RIGHT VOORTREKKER ROAD, LEFT INTO OLD PAARL, LEFT INTO BILL BEZUIDENHOUT, RIGHT INTO SUIKERBOSSIE ROAD, LEFT INTO OLD OAK, RIGHT INTO EVERSDAL/STELLENRYK, RIGHT INTO DE BRON, RIGHT INTO VREDEKLOOF, LEFT INTO BOULEVARD ROAD, RIGHT INTO DE BRON ROAD AND RETURN ALONG THE SAME ROUTE. H56 BELLVILLE - HERMANUS

FROM TAXI RANK AT BELLVILLE CHARL MALAN STREET RIGHT INTO VOORTREKKER STREET RIGHT INTO R300 LEFT INTO N2 ALONG N2 TO SOMERSET WEST, GRABOUW, BOTRIVER LEFT INTO HAWSTON, ZWELIHLENA HERMANUS TAXI RANK AND RETURN ALONG THE SAME ROUTE.

H57 BELLVILLE - WORCESTER

FROM TAXI RANK AT BELLVILLE LEFT INTO CHARL MALAN STREET RIGHT INTO VOORTREKKER STREET LEFT INTO R300 KUILSRIVER NATIONAL ROAD RIGHT N1 PASS PAARL TILL FIRST ROBOT TILL WORCESTER TURN RIGHT INTO BRANDWEG ROAD ALONG RABIE AVENUE LEFT INTO TULBACH STREET TILL TAXI RANK AT THE CORNER OF BARING AND TULBACH STREET AT WORCESTER AND RETURN ALONG THE SAME ROUTE. P55 BELLVILLE - TYGER VALLEY MALL VIA TYGER WATERFRONT

FROM BELLVILLE PUBLIC TRANSPORT INTERCHANGE, LEFT INTO BELLRAIL ROAD, RIGHT INTO CHARL MALAN, LEFT VOORTREKKER ROAD, RIGHT INTO DURBAN ROAD, LEFT INTO BILL BEZUIDENHOUT, RIGHT INTO FRANS CONRADIE, (DROP OFF ONLY AT WOODBRIDGE SHOPPING CENTRE AND TYGER WATERFRONT AREA, RIGHT INTO TYGER VALLEY MALL AND RETURN ALONG THE SAME ROUTE. K91 BELLVILLE - GEORGE

\_\_\_\_\_

FROM BELLVILLE INTERCHANGE, RIGHT INTO VOORTREKKER ROAD, R300, N2, SOMERSET WEST, GRABOUW, CALEDON, HEIDELBERG, MOSSEL BAY TO GEORGE TAXI RANK AND RETURN ALONG THE SAME ROUTE.

OP.8386650. (2) SWELANKOMO NGUBENGWE ALFRED NA ID NO 7702075621080. (3) DISTRICT: WORCESTER. POSTAL ADDRESS: 3751 MPUMELELO, DE DOORNS, 6875 C/O DE DOORNS TAXI ASSOCIATION P.O. BOX 65, DE DOORNS, 6875. (4) NEW APPLICATION. (5) 1 X 16 PASSENGERS. (6) THE CONVEYANCE OF TAXI PASSENGERS. (7) AUTHORITY: MINIBUS SERVICE

J45 DE DOORNS - BO-VALLEI

FROM TAXI RANK AT ONE PRICE STORE IN RETIEF STREET, DE DOORNS, RIGHT INTO STASIE ROAD RIGHT INTO VOORTREKKER STREET WHICH BECOMES MR0030 PROCEED TO FARMS SITUATED ALONG THE MR0030 PROCEED TO BO-VALLEI AND RETURN ALONG THE SAME ROUTE TO TAXI RANK. J46 DE DOORNS - DE DOORNS

FROM TAXI RANK AT ONE PRICE STORE IN RETIEF STREET, DE DOORNS, RIGHT INTO STASIE ROAD RIGHT INTO VOORTREKKER STREET, LEFT INTO MALHERBE STREET WHICH BECOMES THE DRO1438 TO ORCHARD, RIGHT INTO DR1435 ORCHARD/SANDHILLS TO FARMS SITUATED ALONG THESE TWO ROADS AND RETURN TO DE DOORNS TAXI RANK. N50 DE DOORNS - STERKSPRUIT

FROM DE DOORNS VIA N1, TOUWSRIVER, LAINGSBURG, BEAUFORT WEST, THREE SISTERS, RICHMOND, COLESBERG, BURGERSDORP, ALIWAL NORTH, LADY GREY TO STERKSPRUIT TAXI RANK AND RETURN VIA THE SAME ROUTE. N51 DE DOORNS - VAALBANK -----

FROM DE DOORNS VIA N1, TOUWSRIVIER, LAINGSBURG, BEAUFORT WEST, RIGHT IN R61, ABERDEEN, LEFT IN N9, GRAAFF REINET, RIGHT R61 CRADOCK, TARKASTAD, QUEENSTOWN TO R592 NGONYAMA TO VAALBANK AND RETURN VIA THE SAME ROUTE. T57 DE DOORNS - KING WILLIAMS TOWN

# FROM STATION ROAD IN DE DOORNS, LEFT VOORTREKKER STREET, LEFT IN N1 HEX VALLEY PASS, MATROOSBERG, TOUWS RIVER, LAINGSBURG, PRINCE ALBERT, LEEUW GANKA, BEAUFORT WEST, RIGHT IN R61 ABERDEEN, LEFT IN N10 GRAAF REINET, RIGHT IN R63 PEARSTON, SOMERSET-EAST, COOK HOUSE RIGHT EAST PORT, BEDFORD, ADELAIDE, FORT BEAUFORT, ALICE, MIDDLEDRIFT, DIMBAZA, KING WILLIAMS TOWN. H78 DE DOORNS - WORCESTER

-----

FROM RETIEF STREET IN DE DOORNS, RIGHT INTO VOORTREKKER ROAD, LEFT INTO MALHERBE STREET, LEFT INTO SECTION ROAD 1435, PASS GLEN OAK, EMAWENI, MORESON AND ON TO THE ORCHARD, RIGHT INTO SECTION ROAD 1438, PASS HEXRIVER, SANDHILLS TO N1, RIGHT ONTO N1, PASS KANETVLEI, DE WET, TO WORCESTOR, LEFT INTO HOOG STREET, LEFT INTO ROBERTSON ROAD, RIGHT INTO DURBAN STREET, LEFT INTO ADERLEY STREET UNTIL HOLDING AREA IN WORCESTOR AND RETURN.

OP.8386651. (2) SWELANKOMO THEMBISILE T ID NO 9108125918088. (3) DISTRICT: WORCESTER. POSTAL ADDRESS: 192 EKUPHUMLENI, DE DOORNS, 6875 C/O DE DOORNS TAXI ASSOCIATION P.O. BOX 65, DE DOORNS, 6875. (4) NEW APPLICATION. (5) 1 X 16 PASSENGERS. (6) THE CONVEYANCE OF TAXI PASSENGERS. (7) AUTHORITY: MINIBUS SERVICE

# -----

J45 DE DOORNS - BO-VALLEI

FROM TAXI RANK AT ONE PRICE STORE IN RETIEF STREET, DE DOORNS, RIGHT INTO STASIE ROAD RIGHT INTO VOORTREKKER STREET WHICH BECOMES MR0030 PROCEED TO FARMS SITUATED ALONG THE MR0030 PROCEED TO BO-VALLEI AND RETURN ALONG THE SAME ROUTE TO TAXI RANK. J46 DE DOORNS - DE DOORNS

FROM TAXI RANK AT ONE PRICE STORE IN RETIEF STREET, DE DOORNS, RIGHT INTO STASIE ROAD RIGHT INTO VOORTREKKER STREET, LEFT INTO MALHERBE STREET WHICH BECOMES THE DRO1438 TO ORCHARD, RIGHT INTO DR1435 ORCHARD/SANDHILLS TO FARMS SITUATED ALONG THESE TWO ROADS AND RETURN TO DE DOORNS TAXI RANK. N50 DE DOORNS - STERKSPRUIT

FROM DE DOORNS VIA N1, TOUWSRIVER, LAINGSBURG, BEAUFORT WEST, THREE SISTERS, RICHMOND, COLESBERG, BURGERSDORP, ALIWAL NORTH, LADY GREY TO STERKSPRUIT TAXI RANK AND RETURN VIA THE SAME ROUTE. N51 DE DOORNS - VAALBANK

FROM DE DOORNS VIA N1, TOUWSRIVIER, LAINGSBURG, BEAUFORT WEST, RIGHT IN R61, ABERDEEN, LEFT IN N9, GRAAFF REINET, RIGHT R61 CRADOCK, TARKASTAD, QUEENSTOWN TO R592 NGONYAMA TO VAALBANK AND RETURN VIA THE SAME ROUTE. T57 DE DOORNS - KING WILLIAMS TOWN

FROM STATION ROAD IN DE DOORNS, LEFT VOORTREKKER STREET, LEFT IN N1 HEX VALLEY PASS, MATROOSBERG, TOUWS RIVER, LAINGSBURG, PRINCE ALBERT, LEEUW GANKA, BEAUFORT WEST, RIGHT IN R61 ABERDEEN, LEFT IN N10 GRAAF REINET, RIGHT IN R63 PEARSTON, SOMERSET-EAST, COOK HOUSE RIGHT EAST PORT, BEDFORD, ADELAIDE, FORT BEAUFORT, ALICE, MIDDLEDRIFT, DIMBAZA, KING WILLIAMS TOWN. H78 DE DOORNS - WORCESTER

FROM RETIEF STREET IN DE DOORNS, RIGHT INTO VOORTREKKER ROAD, LEFT INTO MALHERBE STREET, LEFT INTO SECTION ROAD 1435, PASS GLEN OAK, EMAWENI, MORESON AND ON TO THE ORCHARD, RIGHT INTO SECTION ROAD 1438, PASS HEXRIVER, SANDHILLS TO N1, RIGHT ONTO N1, PASS KANETVLEI, DE WET, TO WORCESTOR, LEFT INTO HOOG STREET, LEFT INTO ROBERTSON ROAD, RIGHT INTO DURBAN STREET, LEFT INTO ADERLEY STREET UNTIL HOLDING AREA IN WORCESTOR AND RETURN.

OP.8386654. (2) DYANTYI MANELISI ELLIOT ME ID NO 8111175496089. (3) DISTRICT: WORCESTER. POSTAL ADDRESS: 151 STOFLAND, DE DOORNS, DE DOORNS, 6875 C/O DE DOORNS TAXI ASSOCIATION P.O. BOX 65, DE DOORNS, 6875. (4) NEW APPLICATION. (5) 1 X 16 PASSENGERS. (6) THE CONVEYANCE OF TAXI PASSENGERS. (7) AUTHORITY: MINIBUS SERVICE

# J45 DE DOORNS - BO-VALLEI

FROM TAXI RANK AT ONE PRICE STORE IN RETIEF STREET, DE DOORNS, RIGHT INTO STASIE ROAD RIGHT INTO VOORTREKKER STREET WHICH BECOMES MR0030 PROCEED TO FARMS SITUATED ALONG THE MR0030 PROCEED TO BO-VALLEI AND RETURN ALONG THE SAME ROUTE TO TAXI RANK. J46 DE DOORNS - DE DOORNS

FROM TAXI RANK AT ONE PRICE STORE IN RETIEF STREET, DE DOORNS, RIGHT INTO STASIE ROAD RIGHT INTO VOORTREKKER STREET, LEFT INTO MALHERBE STREET WHICH BECOMES THE DRO1438 TO ORCHARD, RIGHT INTO DR1435 ORCHARD/SANDHILLS TO FARMS SITUATED ALONG THESE TWO ROADS AND RETURN TO DE DOORNS TAXI RANK. N50 DE DOORNS - STERKSPRUIT

FROM DE DOORNS VIA N1, TOUWSRIVER, LAINGSBURG, BEAUFORT WEST, THREE SISTERS, RICHMOND, COLESBERG, BURGERSDORP, ALIWAL NORTH, LADY GREY TO STERKSPRUIT TAXI RANK AND RETURN VIA THE SAME ROUTE. N51 DE DOORNS - VAALBANK

FROM DE DOORNS VIA N1, TOUWSRIVIER, LAINGSBURG, BEAUFORT WEST, RIGHT IN R61, ABERDEEN, LEFT IN N9, GRAAFF REINET, RIGHT R61 CRADOCK, TARKASTAD, QUEENSTOWN TO R592 NGONYAMA TO VAALBANK AND RETURN VIA THE SAME ROUTE. **T57 DE DOORNS - KING WILLIAMS TOWN** 

FROM STATION ROAD IN DE DOORNS, LEFT VOORTREKKER STREET, LEFT IN N1 HEX VALLEY PASS, MATROOSBERG, TOUWS RIVER, LAINGSBURG, PRINCE ALBERT, LEEUW GANKA, BEAUFORT WEST, RIGHT IN R61 ABERDEEN, LEFT IN N10 GRAAF REINET, RIGHT IN R63 PEARSTON, SOMERSET-EAST, COOK HOUSE RIGHT EAST PORT, BEDFORD, ADELAIDE, FORT BEAUFORT, ALICE, MIDDLEDRIFT, DIMBAZA, KING WILLIAMS TOWN. **H78 DE DOORNS - WORCESTER** 

FROM RETIEF STREET IN DE DOORNS, RIGHT INTO VOORTREKKER ROAD, LEFT INTO MALHERBE STREET, LEFT INTO SECTION ROAD 1435, PASS GLEN OAK, EMAWENI, MORESON AND ON TO THE ORCHARD, RIGHT INTO SECTION ROAD 1438, PASS HEXRIVER, SANDHILLS TO N1, RIGHT ONTO N1, PASS KANETVLEI, DE WET, TO WORCESTOR, LEFT INTO HOOG STREET, LEFT INTO ROBERTSON ROAD, RIGHT INTO DURBAN STREET, LEFT INTO ADERLEY STREET UNTIL HOLDING AREA IN WORCESTOR AND RETURN.

OP.8386655. (2) MOETI GABRIEL G ID NO 6205255274085. (3) DISTRICT: WORCESTER. POSTAL ADDRESS: 3RD AVENUE 319, STOFLAND, DE DOORNS, 6875 C/O DE DOORNS TAXI ASSOCIATION P.O. BOX 65, DE DOORNS, 6875. (4) NEW APPLICATION. (5) 1 X 22 PASSENGERS. (6) THE CONVEYANCE OF OTHER. (7) AUTHORITY: MINIBUS SERVICE

# 834 TOUWSRIVIER - WORCESTER

FROM TAXI RANK AT SPAR ON THE CORNER OF JANE AND LONGAN STREET TOUWSRIVER. TO N1 LEFT INTO N1 TURN LEFT AT FIRST TRAFFIC LIGHT AT WORCESTER INTO HOOG STREET ALONG HOOG STREET CROSS ROBERTSON ROAD CROSS RIEBEECK STREET CROSS FAIRBURN STREET CROSS STOCKENSTROOM STREET CROSS BARING STREET LEFT INTO ADDERLEY STREET TO HOLD AREA AT GREY STREET WORCESTER AND RETURN ALONG THE SAME ROUTE.

835 TOUWSRIVIER - TOUWSRIVIER

FROM TAXI RANK AT SPAR ON THE CORNER OF JANE AND LONGAN STREET TOUWSRIVER TO POINTS WITHIN THE MUNICIPALITY OF TOUWSRIVER AND RETURN ALONG THE SAME ROUTE.

764 DE DOORNS - WORCESTER

-----

FROM RETIEF STREET DE DOORNS RIGHT INTO VOORTREKKER ROAD LEFT INTO MALHERBE STREET TILL NON PEREIL TILL SECTIONS ROAD 1435 RIGHT INTO SECTION ROAD 1438 TILL N1 ALONG N1 TILL HOOG STREET WORCESTER TURN OFF RIGHT INTO HOOG STREET TILL ROBERTSON ROAD CROSS RIEBEECK STREET CROSS FABRIEK STREET CROSS STOCKENSTROOM STREET LEFT INTO ADDERLEY STREET ALONG ADDERLEY STREET TILL AT KEEP AREA IN GREY STREET WORCESTER AND RETURN ALONG THE SAME ROUTE. H77 DE DOORNS N1 - WORCESTER

FROM STATION ROAD DE DOORNS LEFT INTO RETIEF STREET, RIGHT IN VOORTREKKER ROAD, LEFT IN MALHERBE ROAD ON R1435 RIGHT IN R1438 TO N1, RIGHT IN N1 TO WORCESTER LEFT HIGH STREET, LEFT IN ADDERLEY STREET TO THE BACK OF POST OFFICE RANK WORCESTER AND RETURN. H78 DE DOORNS - WORCESTER

FROM RETIEF STREET IN DE DOORNS, RIGHT INTO VOORTREKKER ROAD, LEFT INTO MALHERBE STREET, LEFT INTO SECTION ROAD 1435, PASS GLEN OAK, EMAWENI, MORESON AND ON TO THE ORCHARD, RIGHT INTO SECTION ROAD 1438, PASS HEXRIVER, SANDHILLS TO N1, RIGHT ONTO N1, PASS KANETVLEI, DE WET, TO WORCESTOR, LEFT INTO HOOG STREET, LEFT INTO ROBERTSON ROAD, RIGHT INTO DURBAN STREET, LEFT INTO ADERLEY STREET UNTIL HOLDING AREA IN WORCESTOR AND RETURN. J39 DE DOORNS - MOUNTAIN LODGE

FROM TAXI RANK AT ONE PRICE STORE, DE DOORNS, TURN RIGHT INTO STATION ROAD, RIGHT INTO VOORTREKKER ROAD, INTO MR0030 TO FARMS SITUATED ALONG MR0030 TO MOUNTAIN LODGE AND RETURN. J40 DE DOORNS - KLEINBERG

FROM TAXI RANK AT ONE PRICE STORE, DE DOORNS, TURN RIGHT INTO STATION ROAD, RIGHT INTO VOORTREKKER ROAD, LEFT INTO MALHERBE STREET WHICH BECOMES DR01438, TO ORCHARD AND RIGHT INTO DR1435, TURN RIGHT INTO FARM ROAD TO KLEINBERG AND RETURN. J45 DE DOORNS - BO-VALLEI

\_\_\_\_\_

FROM TAXI RANK AT ONE PRICE STORE IN RETIEF STREET, DE DOORNS, RIGHT INTO STASIE ROAD RIGHT INTO VOORTREKKER STREET WHICH BECOMES MR0030 PROCEED TO FARMS SITUATED ALONG THE MR0030 PROCEED TO BO-VALLEI AND RETURN ALONG THE SAME ROUTE TO TAXI RANK. J46 DE DOORNS - DE DOORNS

340 DE DOORNS - DE DOORNS

FROM TAXI RANK AT ONE PRICE STORE IN RETIEF STREET, DE DOORNS, RIGHT INTO STASIE ROAD RIGHT INTO VOORTREKKER STREET, LEFT INTO MALHERBE STREET WHICH BECOMES THE DRO1438 TO ORCHARD, RIGHT INTO DR1435 ORCHARD/SANDHILLS TO FARMS SITUATED ALONG THESE TWO ROADS AND RETURN TO DE DOORNS TAXI RANK. N33 DE DOORNS - WORCESTER

FROM RETIEF STREET, DE DOORNS, RIGHT INTO VOORTRKKER ROAD, LEFT INTO MALHERBES STREET TO NON PAREIL TO SECTION ROAD 1435, RIGHT INTO SECTION ROAD 1435 TO N1, LEFT ONTO N1 TO MAIN ROAD WORCESTER TURN OFF, LEFT INTO MAIN ROAD TO ROBERTSON ROAD, TURN RIGHT INTO DURBAN ROAD, ALONG DURBAN ROAD, OVER RIEBEECK STREET, OVER FAIRBAIN STREET, OVER STOCKENSTROOM STREET, OVER BARING STREET, LEFT INTO GREY STREET, TO HOU-AREA INTO GREY STREET WORCESTER AND RETURN ALONG THE SAME ROUTE SUBJECT TO THE FOLLOWING CONDITIONS: A) THAT NO PASSENGERS BE PICKED UP AT ANY OTHER TAXI RANK STAND. B) THE VEHICLE MUST BE REGISTERED IN THE NAME OF THE APPLICANT. C) THE HOLDER OF THIS LICENCE IS PROHIBITED FROM ENTERING INTO ANY AGREEMENT WHEREBY ANOTHER PARTY IS PERMITTED TO UNDERTAKE ROAD TRANSPORTATION FOR OWN GAIN UNDER AUTHORITY OF THIS LICENCE. D) THE FULL ROUTE MUST BE OPERATED ON AND NOT THE PARTIAL ROUTE. N50 DE DOORNS - STERKSPRUIT

FROM DE DOORNS VIA N1, TOUWSRIVER, LAINGSBURG, BEAUFORT WEST, THREE SISTERS, RICHMOND, COLESBERG, BURGERSDORP, ALIWAL NORTH, LADY GREY TO STERKSPRUIT TAXI RANK AND RETURN VIA THE SAME ROUTE. N51 DE DOORNS - VAALBANK

FROM DE DOORNS VIA N1, TOUWSRIVIER, LAINGSBURG, BEAUFORT WEST, RIGHT IN R61, ABERDEEN, LEFT IN N9, GRAAFF REINET, RIGHT R61 CRADOCK, TARKASTAD, QUEENSTOWN TO R592 NGONYAMA TO VAALBANK AND RETURN VIA THE SAME ROUTE. T56 DE DOORNS - TOUWS RIVER

FROM STATION ROAD IN DE DOORNS, RIGHT VOORTREKKER STREET THROUGH THE FARMS TO BO-VALLEI, LEFT IN N1 TO HEX VALLEY PASS, MATROOSBERG, TO TOUWS RIVER, RIGHT IN MAIN STREET TAXI RANK NEXT TO THE POST OFFICE, RIGHT TO LOCATION STREET AND BACK THE SAME ROUTE. T57 DE DOORNS - KING WILLIAMS TOWN

FROM STATION ROAD IN DE DOORNS, LEFT VOORTREKKER STREET, LEFT IN N1 HEX VALLEY PASS, MATROOSBERG, TOUWS RIVER, LAINGSBURG, PRINCE ALBERT, LEEUW GANKA, BEAUFORT WEST, RIGHT IN R61 ABERDEEN, LEFT IN N10 GRAAF REINET, RIGHT IN R63 PEARSTON, SOMERSET-EAST, COOK HOUSE RIGHT EAST PORT, BEDFORD, ADELAIDE, FORT BEAUFORT, ALICE, MIDDLEDRIFT, DIMBAZA, KING WILLIAMS TOWN. CHARTER SERVICE

FROM PICK UP POINTS WITHIN A RADIUS OF 60 KILOMETRES FROM PLACE OF BUSINESS SITUATED AT 3RD AVENUE, DE DOORNS TO POINTS WITHIN THE REPUBLIC OF SOUTH AFRICA AND RETURN.

OP.8386661. (2) NKOPANE JAMES KABELO JK ID NO 9102175523088. (3) DISTRICT: WORCESTER. POSTAL ADDRESS: 38 THAMBO STREET, DE DOORNS, 6875 C/O DE DOORNS TAXI ASSOCIATION P.O. BOX 65, DE DOORNS, 6875. (4) NEW APPLICATION. (5) 1 X 16 PASSENGERS. (6) THE CONVEYANCE OF TAXI PASSENGERS. (7) AUTHORITY: MINIBUS SERVICE

# J45 DE DOORNS - BO-VALLEI

FROM TAXI RANK AT ONE PRICE STORE IN RETIEF STREET, DE DOORNS, RIGHT INTO STASIE ROAD RIGHT INTO VOORTREKKER STREET WHICH BECOMES MR0030 PROCEED TO FARMS SITUATED ALONG THE MR0030 PROCEED TO BO-VALLEI AND RETURN ALONG THE SAME ROUTE TO TAXI RANK. J46 DE DOORNS - DE DOORNS

FROM TAXI RANK AT ONE PRICE STORE IN RETIEF STREET, DE DOORNS, RIGHT INTO STASIE ROAD RIGHT INTO VOORTREKKER STREET, LEFT INTO MALHERBE STREET WHICH BECOMES THE DRO1438 TO ORCHARD, RIGHT INTO DR1435 ORCHARD/SANDHILLS TO FARMS SITUATED ALONG THESE TWO ROADS AND RETURN TO DE DOORNS TAXI RANK. N50 DE DOORNS - STERKSPRUIT

FROM DE DOORNS VIA N1, TOUWSRIVER, LAINGSBURG, BEAUFORT WEST, THREE SISTERS, RICHMOND, COLESBERG, BURGERSDORP, ALIWAL NORTH, LADY GREY TO STERKSPRUIT TAXI RANK AND RETURN VIA THE SAME ROUTE. N51 DE DOORNS - VAALBANK

FROM DE DOORNS VIA N1, TOUWSRIVIER, LAINGSBURG, BEAUFORT WEST, RIGHT IN R61, ABERDEEN, LEFT IN N9, GRAAFF REINET, RIGHT R61 CRADOCK, TARKASTAD, QUEENSTOWN TO R592 NGONYAMA TO VAALBANK AND RETURN VIA THE SAME ROUTE. T57 DE DOORNS - KING WILLIAMS TOWN

FROM STATION ROAD IN DE DOORNS, LEFT VOORTREKKER STREET, LEFT IN N1 HEX VALLEY PASS, MATROOSBERG, TOUWS RIVER, LAINGSBURG, PRINCE ALBERT, LEEUW

GANKA, BEAUFORT WEST, RIGHT IN R61 ABERDEEN, LEFT IN N10 GRAAF REINET, RIGHT IN R63 PEARSTON, SOMERSET-EAST, COOK HOUSE RIGHT EAST PORT, BEDFORD, ADELAIDE, FORT BEAUFORT, ALICE, MIDDLEDRIFT, DIMBAZA, KING WILLIAMS TOWN. H78 DE DOORNS - WORCESTER

### -----

FROM RETIEF STREET IN DE DOORNS, RIGHT INTO VOORTREKKER ROAD, LEFT INTO MALHERBE STREET, LEFT INTO SECTION ROAD 1435, PASS GLEN OAK, EMAWENI, MORESON AND ON TO THE ORCHARD, RIGHT INTO SECTION ROAD 1438, PASS HEXRIVER, SANDHILLS TO N1, RIGHT ONTO N1, PASS KANETVLEI, DE WET, TO WORCESTOR, LEFT INTO HOOG STREET, LEFT INTO ROBERTSON ROAD, RIGHT INTO DURBAN STREET, LEFT INTO ADERLEY STREET UNTIL HOLDING AREA IN WORCESTOR AND RETURN.

OP.8386672. (2) MGUMANE SIPHAMANDLA S ID NO 7902026214080. (3) DISTRICT: WYNBERG. POSTAL ADDRESS: L65 NO 2 RHODES STREET, NEW FLATS, LANGA, 7455 C/O KHAYA KENQA CATA LANGA MOMBRAY, 34 JUNGLE WALK, LANGA, 7455. (4) NEW APPLICATION. (5) 1 X 16 PASSENGERS. (6) THE CONVEYANCE OF TAXI PASSENGERS. (7) AUTHORITY: 11 LANGA - MOWBRAY

-----

FROM TAXI RANK AT LANGA OPPOSITE MUNICIPAL OFFICES, ALONG WASHINGTON DRIVE, LEFT INTO BHUNGA ROAD, RIGHT ONTO N2, SETTLERS WAY, LEFT AT MOWBRAY OFF-RAMP, LEFT INTO MAIN ROAD, LEFT INTO STATION ROAD TO TAXI RANK AT MOWBRAY AND RETURN ALONG THE SAME ROUTE. J12 LANGA - WYNBERG

### -----

FROM TAXI RANK IN LANGA, INTO WASHINGTON DRIVE, LEFT INTO BUNGA AVENUE, RIGHT ONTO N2, LEFT INTO JAN SMUTS DRIVE, RIGHT INTO KLIPFONTEIN ROAD, LEFT ONTO M5, ALONG M5 LEFT AT OFF-RAMP TO WYNBERG, INTO CHICHESTER ROAD, LEFT INTO ROSMEAD AVENUE, RIGHT INTO WETTON ROAD, LEFT INTO MOROM ROAD TO TAXI RANK IN WYNBERG AND RETURN. G62 LANGA - BELLVILLE

SOZ EXTOR DELET

FROM LANGA RANK, WASHINGTON STREET, TURN LEFT INTO VANGUARD DRIVE, TURN RIGHT INTO VOORTREKKER ROAD, GOODWOOD, VASCO, PAROW, ELSIES RIVER, TYGERBERG TURN RIGHT INTO CHARL MALAN ROAD TO BELLVILLE TAXI RANK SUBJECT TO THE CONDITION THAT NO PASSENGERS ARE PICKED UP IN VOORTREKKER ROAD. RETURN FROM BELLVILLE. FROM BELLVILLE TAXI RANK, TURN RIGHT TO BELRAIL ROAD, TURN RIGHT TO MODDERDAM ROAD TURN RIGHT INTO TIENIE MEYER INTO FRANSIE VAN ZYL ROAD, TURN LEFT TO VANGUARD DRIVE TO WASHINGTON STREET TO LANGA TAXI RANK.

Q91 LANGA - EDGEMEAD

\_\_\_\_\_

FROM LANGA TAXI RANK, INTO WASHINGTON DRIVE, LEFT INTO VANGUARD DRIVE PROCEED ALONG VANGUARD DRIVE, TURN RIGHT INTO BOSMANSDAM ROAD, TURN LEFT INTO EDGEMEAD DRIVE, LEFT INTO LECHWORTH DRIVE, PROCEED ALONG LECHWORTH DRIVE, THEN RIGHT INTO LOUIS THIBAULT DRIVE RIGHT INTO EDGEMEAD TAXI RANK AND RETURN VIA ALONG THE SAME ROUTE. 489 LANGA - MUTUAL STATION MUTUAL

FROM TAXI RANK IN WASHINGTON STREET LANGA OPPOSITE MUNICIPAL OFFICES, RIGHT INTO WASHINGTON STREET, LEFT INTO VANGUARD DRIVE, LEFT INTO GUNNERS CIRCLE, LEFT INTO VIKING WAY, LEFT INTO JAN SMUTS DRIVE, RIGHT INTO TAXI RANK AT MUTUAL RAILWAY STATION MUTUAL AND RETURN ALONG THE SAME ROUTE. L6 LANGA - MOWBRAY

### \_\_\_\_\_

FROM THE LANGA TAXI RANK SITUATED OPPOSITE THE MUNICIPAL OFFICES, RIGHT INTO WASHINGTON DRIVE, LEFT INTO BUNGA AVENUE, RIGHT ONTO THE N2, RIGHT INTO RAAPENBERG ROAD THEN INTO DURBAM ROAD, TURN RIGHT TO THE MOWBRAY TAXI RANK THEN LEFT INTO ASTLEY ROAD, LEFT INTO UPPER DURBAN ROAD, RIGHT INTO MAIN ROAD, LEFT INTO ANZIO ROAD, RIGHT INTO FOLMOUTH ROAD, RIGHT INTO GROOT SCHUUR ROAD, LEFT INTO MAIN ROAD AND PROCEED TO TENNANT STREET, TURN AROUND AND RETURN ALONG THE SAME ROUTE TO THE MOWBRAY TAXI RANK C49 LANGA - UMTATA

FROM TAXI RANK IN LANGA, RIGHT INTO WASHINGTON STREET, LEFT INTO VANGUARD DRIVE, LEFT ONTO OFF-RAMP ONTO N1 TOWARD PAARL, ALONG N1 TO BEAUFORT WEST, IN DONKIN STREET, RIGHT INTO VOORTEKKER STREET, INTO R61, ALONG R61 TO ABERDEEN, LEFT ONTO R57 TO GRAAFF REINET, THEN ALONG THE R61 TO CRADOCK, ALONG R61 TO QUEENSTOWN, ALONG R61 THROUGH ST MARKS, LEFT INTO MAHALA ROAD, INTO COFIMVABA STREET, INTO R61 TO UMTATA, LEFT INTO MADELA STREET TO TAXI RANK IN UMTATA AND RETURN ALONG THE SAME ROUTE. C50 LANGA - EAST LONDON

FROM TAXI RANK IN LANGA, RIGHT INTO WASHINGTON STREET, RIGHT INTO VANGUARD DRIVE, LEFT ONTO N2, ALONG N2 TO PORT ELIZABETH, LEFT INTO COMMERCIAL STREET, INTO MATI STREET, RIGHT INTO NTSHENGISA STREET, LEFT INTO NJOLI STREET, INTO TAXI RANK IN NJOLI STREET, BACK INTO N2, ALONG N2 UNTIL M4 TURN-OFF PAST BERLIN, LEFT ONTO M4, INTO MDANTSANE ACCESS, LEFT INTO WOOLWASH STREET, RIGHT ONTO M4 MAIN ROAD WHICH BECOMES AMALINDA STREET, RIGHT INTO M1 WHICH BECOMES OXFORD STREET, ALONG OXFORD STREET TO TAXI RANK IN EAST LONDON AND RETURN ALONG THE SAME ROUTE. I29 LANGA - JOHANNESBURG

FROM LANGA TAXI RANK, LEFT INTO VANGUARD DRIVE, LEFT ONTO N1, LAINGSBURG, LEEU-GAMKA, BEAUFORT WEST, THREE SISTERS, TURN LEFT ONTO N12, VICTORIA WEST, BRITSTOWN, HOPETOWN, KIMBERLEY, WARRENTON, BLOEMHOF, WOLMARANSSTAD, KLERKSDORP, POTCHEFSTROOM, PROCEED STRAIGHT ONTO THE R29, LEFT INTO SMITH STREET, JOHANNESBURG, TURN RIGHT INTO WANDERERS STREET, JOHANNESBURG TO PARK CITY TAXI RANK AND RETURN. X23 LANGA - CLAREMONT

FROM LANGA PUBLIC TRANSPORT INTERCHANGE SITUATED OFF WASHINGTON STREET, RIGHT INTO OLGA NOIVATA STREET RIGHT INTO WASHINGTON STREET, LEFT INTO BUNGA AVENUE, PROCEED STRAIGHT ALONG BHUNGA AVENUE, LEFT ONTO THE N2 (SETTLERS WAY), RIGHT ONTO N2 (SETTLERS WAY) OFF-RAMP INTO JAN SMUTS DRIVE, RIGHT INTO KLIPFONTEIN ROAD, LEFT ONTO M5 (KROMBOOM PARKWAY), PROCEED ALONG M5 (KROMBOOM PARKWAY), LEFT ONTO CHICHESER ROAD OFF-RAMP, RIGHT INTO CHICHESTER ROAD, LEFT INTO IMAM HAROON ROAD, LEFT INTO BOWWOOD ROAD, RIGHT INTO CLAREMONT BOULEVARD, LEFT INTO STATION ROAD, RIGHT INTO CLAREMONT STATION PUBLIC TRANSPORT INTERCHANGE DROP OFFS ONLY AND RETURN ALONG THE SAME ROUTE.

X24 LANGA - CLAREMONT (VIA M3)

FROM LANGA PUBLIC TRANSPORT INTERCHANGE SITUATED OFF WASHINGTON STREET, RIGHT INTO OLGA NOIVATA STREET RIGHT INTO WASHINGTON STREET, LEFT INTO BUNGA AVENUE, PROCEED STRAIGHT ALONG BHUNGA AVENUE, LEFT ONTO THE N2 (SETTLERS WAY), RIGHT ONTO N2 (SETTLERS WAY) OFF-RAMP STRAIGHT ONTO N2 (SETTLERS WAY) LEFT ONTO M3 OFF-RAMP ONTO M3 (RHODES DRIVE), PROCEED STRAIGHT ALONG M3 (RHODES DRIVE), WHICH BECOMES M3 (UNION AVENUE) LEFT ONTO PRINCESS ANNE AVENUE, RIGHT INTO NEWLANDS AVENUE, LEFT INTO KILDARE ROAD, LEFT INTO PROTEA ROAD, RIGHT INTO MAIN ROAD (M4), LEFT INTO RALPH STREET, RIGHT INTO CLAREMONT BOULEVARD, RIGHT INTO STATION ROAD, RIGHT INTO CLAREMONT STATION PUBLIC TRANSPORT INTERCHANGE DROP OFFS ONLY.FROM CLAREMONT STATION PUBLIC TRANSPORT INTERCHANGE RIGHT INTO RALPH STREET, RIGHT INTO CLAREMONT BOULEVARD, LEFT INTO STANHOPE ROAD, RIGHT INTO IMAM HAROON ROAD, RIGHT INTO CHICHESTER ROAD, LEFT ONTO M5 OFF-RAMP ONTO M5 (KROMBOOM PARKWAY), PROCEED STRAIGHT ALONG M5 (KROMBOOM PARKWAY), LEFT ONTO OFF-RAMP ONTO KLIPFONTEIN ROAD, RIGHT INTO KLIPFONTEIN ROAD, RIGHT INTO JAN SMUTS DRIVE, LEFT ONTO THE OFF-RAMP ONTO N2 (SETTLERS WAY), PROCEED STRAIGHT ALONG THE N2 (SETTLERS WAY), LEFT ONTO OFF-RAMP STRAIGHT INTO BUNGA AVENUE, RIGHT INTO WASHINGTON STREET, LEFT INTO LANGA PUBLIC TRANSPORT INTERCHANGE. V60 LANGA - UMTATA

VOU LANGA - UNIT

FROM LANGA PUBLIC TRANSPORT INTERCHANGE SITUATED OFF WASHINGTON STREET, LEFT INTO WASHINGTON STREET, RIGHT INTO WASHINGTON STREET, WHICH BECOMES WASHINGTON DRIVE, LEFT INTO JAKE GERWELL DRIVE, PROCEED STRAIGHT ALONG JAKE GERWELL DRIVE, LEFT ONTO N1 OFF-RAMP ONTO N1 TO BEAUFORT WEST, ABERDEEN, GRAAFF-REINET, CRADOCK, QUEENSTOWN, COFIMVABA, ENGCOBO, TSOMO, NQAMAKWE, BUTTERWORTH, CENTANE, IDUTYWA, WILLOWVALE, ELLIOTSDALE, MQANDULI, PEARSTON, COOKHOUSE, SOMERSET EAST, BEDFORD, ADELAIDE, FORT BEAUFORT, ALICE, MIDDLEDRIFT, KEISKAMMAHOEK, KING WILLIAMS TOWN, EAST LONDON, KOMGA TO UMTATA AND RETURN ALONG THE SAME ROUTE. V62 LANGA - MDANTSANE

FROM LANGA PUBLIC TRANSPORT INTERCHANGE SITUATED OFF WASHINGTON STREET, LEFT INTO WASHINGTON STREET, RIGHT INTO WASHINGTON STREET, WHICH BECOMES WASHINGTON DRIVE, RIGHT INTO JAKE GERWELL DRIVE, PROCEED STRAIGHT ALONG JAKE GERWELL DRIVE, LEFT ONTO N2 OFF-RAMP ONTO N2 TO SOMERSET WEST, GRABOUW, CALEDON, SWELLENDAM, RIVERSDALE, GEORGE, KNYSNA, HUMANSDORP, PORT ELIZABETH, GRAHAMSTOWN TO FISH RIVER NEAR PEDDIE AND RAY, KING WILLIAMS TOWN TO MDANTSANE AND RETURN ALONG THE SAME ROUTE. V58 LANGA - KING WILLIAMS TOWN

FROM LANGA PUBLIC TRANSPORT INTERCHANGE SITUATED OFF WASHINGTON STREET, LEFT INTO WASHINGTON STREET, RIGHT INTO WASHINGTON STREET, WHICH BECOMES WASHINGTON DRIVE, LEFT INTO JAKE GERWELL DRIVE, PROCEED STRAIGHT ALONG JAKE GERWELL DRIVE, LEFT ONTO N1 OFF-RAMP ONTO N1 TO WORCESTER, LAINGSBURG, BEAUFORT WEST RIGHT ONTO R61, ABERDEEN, GRAAFF-REINET, PEARSTON, SOMERSET EAST, COOKHOUSE, BEDFORD, ADELAIDE, BOFOLO, ALICE, MIDDLEDRIFT, DEBENEK, DIMBAZA LEFT TURN TO KEISKAMMAHOEK (DROP OFF ONLY) AT KEISKAMMAHOEK AND RETURN THE SAME ROUTE TO DIMBAZA PROCEED STRAIGHT TO KING WILLIAMS TOWN, RIGHT INTO WELLINGTON STREET TO TAXI RANK IN KING WILLIAMS TOWN AND RETURN ALONG THE SAME ROUTE.

OP.8386686. (2) KLEYN GEORGE HENRY GH ID NO 4810075152080. (3) DISTRICT: KIMBERLEY. POSTAL ADDRESS: 5 ABINGDON ROAD, KENILWORTH, CLAREMONT, 7708. (4) NEW APPLICATION. (5) 1 X 8 PASSENGERS. (6) THE CONVEYANCE OF OTHER. (7) AUTHORITY: CHARTER SERVICE

FROM PICK UP POINTS WITHIN A RADIUS OF 50 KILOMETRES FROM PLACE OF BUSINESS SITUATED AT 5 ABINGDON ROAD, KENILWORTH TO POINTS WITHIN THE REPUBLIC OF SOUTH AFRICA AND RETURN.

OP.8386702. (2) EDROSS ABDUL MUTTALIB AM ID NO 7412295194088. (3) DISTRICT: WYNBERG. POSTAL ADDRESS: 7 DENTON STREET, KENWYN, 7800. (4) NEW APPLICATION. (5) 1 X 16 PASSENGERS. (6) THE CONVEYANCE OF TAXI PASSENGERS. (7) AUTHORITY: 20 WYNBERG MAIN ROAD - CAPE TOWN

-----

FROM TAXI RANK AT WYNBERG RAILWAY STATION, INTO MAYNARD ROAD, RIGHT INTO MAIN ROAD, ALONG MAIN ROAD THROUGH KENILWORTH, CLAREMONT, NEWLANDS, RONDEBOSCH, ROSEBANK, MOWBRAY, OBSERVATORY, SALT RIVER, ALONG VICTORIA ROAD WOODSTOCK, SIR LOWRY ROAD, RIGHT INTO OSWALD PIROW ROAD, LEFT INTO TOP DECK CAPE TOWN RAILWAY STATION DROP OFF ONLY AND RETURN.

OP.8386715. (2) MGQATSA MNCEDISI M ID NO 8011045501086. (3) DISTRICT: GEORGE. POSTAL ADDRESS: PO BOX 3680, GEORGE INDUSTRIA, GEORGE, 6530. (4) NEW APPLICATION. (5) 1 X 12 PASSENGERS. (6) THE CONVEYANCE OF TAXI PASSENGERS. (7) AUTHORITY: MINIBUS TAXI-TYPE SERVICE

880 THEMBALETHU - GEORGE

\_\_\_\_\_

FROM POINTS WITHIN THE SUBURD OF THEMBALETHU ALONG SANDKRAAL ROAD, LEFT INTO NGAKANI STREET, RIGHT INTO SANDKRAAL ROAD, LEFT TO NEW EXTENSION

WITHOUT STREET NAMES, LEFT INTO SANDKRAAL ROAD, INTO ALBERT STREET, RIGHT INTO CRADOCK STREET, RIGHT INTO TAXI RANK INTO CRADOCK STREET GEORGE AND RETURN ALONG THE SAME ROUTE SUBJECT TO CONDITION THAT NO PASSENGERS ARE PICK UP ALONG SANDKRAAL ROAD. I88 GEORGE - OUDTSHOORN

FROM CRADOCK STREET TAXI RANK, LEFT INTO CRADOCK STREET, RIGHT INTO MARKET STREET, RIGHT INTO YORK STREET, LEFT INTO LANGENHOVEN ROAD MOVE PASS OUTENIKWA PASS, LEFT TO OUDTSHOORN FROM LANGENHOVEN ROAD, RIGHT INTO HOOG STREET, RIGHT INTO VOORTREKKER ROAD, LEFT INTO ADDERLEY STREET TILL TAXI RANK AND RETURN. I89 GEORGE - MOSSELBAAI

FROM TAXI RANK IN CRADOCK STREET, LEFT INTO CRADOCK STREET, RIGHT IN MARK STREET, LEFT INTO YORK STREET, RIGHT INTO N2, LEFT INTO LINKS ROAD, RIGHT INTO LOUIS FOURIE ROAD, LEFT INTO GEORGE ROAD, RIGHT INTO KERK STREET, LEFT INTO MARSH STREET, RIGHT INTO ZIETSMAN STEER TO TAXI RANK AND RETURN. 190 GEORGE - BEAUFORT WEST

FROM CRADOCK TAXI RANK, LEFT INTO CRADOCK STREET, RIGHT INTO MARK STREET, RIGHT INTO YORK STREET, LEFT INTO LANGENHOVEN ROAD MOVE PASS OUTENIKWA PASS, LEFT TO OUDTSHOORN FROM LANGENHOVEN ROAD, RIGHT INTO BARON VAN RHEEDE STREET TO ROBOT STRAIGHT TO R62, RIGHT INTO N1 MOVE INTO DONKIN STREET TO TAXI RANK IN DONKIN STREET AND RETURN. 191 GEORGE - LADISMITH

FROM CRADOCK STREET GEORGE, JOIN WILLINGTON STREET, TURN LEFT TO HIBERNIA STREET, STRAIGHT TO R62 TO LANGHOVEN STREET AND RETURN RIGHT TO HIGH STREET AND TURN RIGHT AGAIN TO REGION STREET TO TAXI RANK AT OUDTSHOORN, JOIN R62 TO CALITZDORP TO RUITERS PADKAFEE IN ZOAR TO TAXI RANK IN KING STREET LADISMITH AND RETURN.

M4 GEORGE - GRAAFF-REINETT

FROM THEMBALETHU TAXI RANK, RIGHT INTO SANDKRAAL ROAD, CROSS TO ALBERT STREET, RIGHT INTO YORK STREET, LEFT INTO LANGENHOVEN ROAD CROSS TO N9 -UNIONDALE, VIA WILLOWMORE, VIA ABERDEEN, GRAAFF-REINET AND RETURN. M5 GEORGE - WHITTLESEA

-----

FROM THEMBALETHU, RIGHT INTO SANDKRAAL ROAD, RIGHT AT N2 VIA KNYSNA, VIA PLETTENBERG BAY, VIA HUMANSDORP, VIA JEFFREYS BAY VIA PORT ELIZABETH VIA GRAHAMSTOWN VIA FORT BEAUFORT, VIA SEAMORE TO WHITTLESEA TAXI RANK AND RETURN.

M2 GEORGE - QUEENSTOWN

FROM THEMBALETHU TAXI RANK, RIGHT INTO SANDKRAAL ROAD ACROSS TO ALBERT STREET, RIGHT INTO YORK STREET, LEFT INTO LANGENHOVEN ROAD ACROSS TO N9 -UNIONDALE, WILLOWMORE, ABERDEEN, GRAAFF-REINET, MIDDLEBURG, RIGHT AT N10 TO CRADOCK PROCEED TO R61 TO QUEENSTOWN AND RETURN. 066 GEORGE TO CAPE TOWN / BELLVILLE

FROM THEMBALETHU TAXI RANK TURN RIGHT ONTO SANDKRAAL ROAD, TURN LEFT ON N2, TURN LEFT, VIA MOSSELBAY, VIA RIVERSDALE, VIA SWELLENDAM, VIA RIVIERSONDEREND, VIA GRABOUW, N2 ALONG ANDRIES PRETORIUS TO SOMERSET WEST RANK, DROP OFF ONLY, PROCEED ALONG N2, TURN INTO R300, TURN LEFT INTO STRAND (VOORTREKKER ROAD) AND PROCEED TO RANK TO BELLVILLE, DROP OFF AND PICK UP AND RETURN VIA THE SAME ROUTE. M3 GEORGE - PORT ELIZABETH

FROM THEMBALETHU, RIGHT INTO SANDKRAAL ROAD, RIGHT AT N2 VIA KNYSNA, VIA PLETTENBERG BAY, VIA HUMANDORPS, VIA JEFFREYS BAY, VIA UITENHAGE ROAD TO NBEKISH ROAD TO STRUANDALE ROAD TO DEK ROAD AND TO NJOLI AT PORT ELIZABETH AND RETURN. N61 GEORGE - UMTATA

FROM THEMBALETHU TAXI RANK TO SANDKRAAL ROAD, ONTO N2, VIA KNYSNA, VIA PLETTENBERG BAY, VIA HUMANSDORP, VIA PORT ELIZABETH, VIA GRAHAMSTOWN, VIA KING WILLIAMS TOWN, VIA KOMGA, VIA BUTTERWORTH TO UMTATA TAXI RANK AND RETURN VIA THE SAME ROUTE. OP.8386717. (2) LANDSMAN CHRISTOPHER C ID NO 8007265152089. (3) DISTRICT: WELLINGTON. POSTAL ADDRESS: 27 MAASDORP STREET, BLOOMSBURY, PAARL, 7646. (4) NEW APPLICATION. (5) 1 X 23 PASSENGERS. (6) THE CONVEYANCE OF OTHER. (7) AUTHORITY: CHARTER SERVICE FROM PICK UP POINTS WITHIN A RADIUS OF 50 KILOMETRES FROM PLACE OF BUSINESS SITUATED AT 6 BEETS STREET, NEWTON, WELLINGTON TO POINTS WITHIN THE REPUBLIC OF SOUTH AFRICA AND RETURN. SCHOLAR SERVICE THE CONVEYANCE OF LEARNERS FROM THEIR PLACE OF RESIDENCES AT GROENHEUWEL, CHICAGO, NEDERBURG AND AMSTELHOF TO THEIR SCHOOLS NAMELY NEW ORLEANS SECONDARY AND NOORDER - PAARL HIGH SCHOOL AND RETURN. TIMETABLE MORNINGS: 07H00 - 08H00 AFTERNOONS: 14H00 - 15H30 STAFF SERVICE THE CONVEYANCE OF STAFF OR EMPLOYEES FROM THEIR PLACE OF RESIDENCES AT WELLINGTON, MBEKWENI, GROENHEUWEL, CHICAGO, NEDERBURG AND AMSTELHOF TO THEIR PLACE OF EMPLOYMENT DIS-CHEM ,SHOP 95 PAARL MALL, CECILIA STREET, PAARL AND RETURN. TIMETABLE MORNINGS: 07H45 - 09H00 EVENINGS: 18H00 - 20H00 STAFF SERVICE THE CONVEYANCE OF STAFF OR EMPLOYEES FROM THEIR PLACE OF RESIDENCES AT WELLINGTON, MBEKWENI, GROENHEUWEL, CHICAGO, NEDERBURG AND AMSTELHOF TO THEIR PLACE OF EMPLOYMENT SATCHWELL, CONTRACTOR ROAD, SUIDER - PAARL AND RETURN. TIMETABLE MORNINGS: 06H00 - 07H00 AFTERNOONS: 15H30 - 16H30 STAFF SERVICE THE CONVEYANCE OF STAFF OR EMPLOYEES FROM THEIR PLACE OF RESIDENCES IN PAARL, WELLINGTON AND MBEKWENI TO THEIR PLACE OF EMPLOYMENT RHODES FOODGROUP, WELLINGTON INDUSTRIAL PARK AND RETURN. TIMETABLE MORNINGS: 05H15 - 06H30 AFTERNOONS: 13H15 - 14H30 EVENINGS: 21H15 - 22H30 OP.8386718. (2) LANDSMAN CHRISTOPHER C ID NO 8007265152089. (3) DISTRICT: WELLINGTON. POSTAL ADDRESS: 27 MAASDORP STREET, BLOOMSBURY, PAARL, 7646. (4) NEW APPLICATION. (5) 1 X 16 PASSENGERS. (6) THE CONVEYANCE OF OTHER. (7) AUTHORITY: CHARTER SERVICE

FROM PICK UP POINTS WITHIN A RADIUS OF 50 KILOMETRES FROM PLACE OF BUSINESS SITUATED AT 6 BEETS STREET, NEWTON, WELLINGTON TO POINTS WITHIN THE

REPUBLIC OF SOUTH AFRICA AND RETURN. SCHOLAR SERVICE THE CONVEYANCE OF LEARNERS FROM THEIR PLACE OF RESIDENCES AT GROENHEUWEL, CHICAGO, NEDERBURG AND AMSTELHOF TO THEIR SCHOOLS NAMELY NEW ORLEANS SECONDARY AND NOORDER - PAARL HIGH SCHOOL AND RETURN. TIMETABLE MORNINGS: 07H00 - 08H00 AFTERNOONS: 14H00 - 15H30 STAFF SERVICE THE CONVEYANCE OF STAFF OR EMPLOYEES FROM THEIR PLACE OF RESIDENCES AT WELLINGTON, MBEKWENI, GROENHEUWEL, CHICAGO, NEDERBURG AND AMSTELHOF TO THEIR PLACE OF EMPLOYMENT DIS-CHEM ,SHOP 95 PAARL MALL, CECILIA STREET, PAARL AND RETURN. TIMETABLE MORNINGS: 07H45 - 09H00 EVENINGS: 18H00 - 20H00 STAFF SERVICE THE CONVEYANCE OF STAFF OR EMPLOYEES FROM THEIR PLACE OF RESIDENCES AT WELLINGTON, MBEKWENI, GROENHEUWEL, CHICAGO, NEDERBURG AND AMSTELHOF TO THEIR PLACE OF EMPLOYMENT SATCHWELL, CONTRACTOR ROAD, SUIDER - PAARL AND RETURN. TIMETABLE MORNINGS: 06H00 - 07H00 AFTERNOONS: 15H30 - 16H30 STAFF SERVICE THE CONVEYANCE OF STAFF OR EMPLOYEES FROM THEIR PLACE OF RESIDENCES IN PAARL, WELLINGTON AND MBEKWENI TO THEIR PLACE OF EMPLOYMENT RHODES FOODGROUP, WELLINGTON INDUSTRIAL PARK AND RETURN. TIMETABLE MORNINGS: 05H15 - 06H30 AFTERNOONS: 13H15 - 14H30 EVENINGS: 21H15 - 22H30 OP.8386723. (2) DAVIDS CAMERON C ID NO 8702115144084. (3) DISTRICT: PAARL. POSTAL ADDRESS: 92 KLEIN DRAKENTEIN, ROAD, PAARL, 7646. (4) ADDITIONAL AUTHORITY, PERMIT NO. 500952/4 FROM DAVIDS CAMERON C (13 X PASSENGERS, DISTRICT: PAARL). (5) 1 X 13 PASSENGERS. (6) THE CONVEYANCE OF TAXI PASSENGERS. (7) AUTHORITY: Permit No. 500952/4 ADDITIONAL AUTHORITY CHARTER SERVICE FROM PICK UP POINTS WITHIN A RADIUS OF 50 KILOMETRES FROM PLACE OF BUSINESS SITUATED AT 92 KLEIN DRAKENSTEIN WEG TO POINTS WITHIN THE REPUBLIC OF SOUTH AFRICA AND RETURN. SCHOLAR SERVICE THE CONVEYANCE OF LEARNERS FROM THEIR PLACE OF RESIDENCES AT GROENHEUWEL, CHICAGO, NEDERBURG AND AMSTELHOF TO THEIR SCHOOLS NAMELYNEW ORLEANS SECONDARY AND NOORDER PAARL HIGH SCHOOL AND RETURN. TIMETABLE MORNINGS: 07H00 - 08H00 AFTERNOONS: 14H00 - 15H30

STAFF SERVICE

THE CONVEYANCE OF STAFF OR EMPLOYEES FROM THEIR PLACE OF RESIDENCES AT WELLINGTON, MBEKWENI AND PAARL - EAST TO THEIR PLACE OF EMPLOYMENT RHODES FOOD GROUP, PNIEL ROAD, GROOR DRAKENSTEIN AND RETURN. TIMETABLE

MORNINGS:06H00 - 07H30 AFTERNOONS: 18H00 - 20H00 STAFF SERVICE

THE CONVEYANCE OF STAFF OR EMPLOYEES FROM THEIR PLACE OF RESIDENCES SITUATED AT WELLINGTON, MBEKWENI, GROENHEUWEL, NEW ORLEANS, CHICAGO, NEDERBURG AND AMSTELHOF TO THEIR PLACE OF EMPLOYMENT ACTOM CONTRACTOR ROAD, SUIDER - PAARL AND RETURN. TIMETABLE

MORNINGS: 06H00 - 07H00 AFTERNOONS: 15H40 - 16H30

OP.8386731. (2) BOOI SIPHELELE JOSEPH SJ ID NO 8505196004089. (3) DISTRICT: WYNBERG. POSTAL ADDRESS: 4230 SABATA DALINDYEBO STREET, SAMORA MACHEL, PHILLIPPI, 7785. (4) NEW APPLICATION. (5) 1 X 16 PASSENGERS. (6) THE CONVEYANCE OF OTHER. (7) AUTHORITY: CHARTER SERVICE

FROM PICK UP POINTS WITHIN A RADIUS OF 35 KILOMETRES FROM PLACE OF BUSINESS SITUATED AT 4230 SABATHA DALINDYEBO STREET, SAMORA MACHELL, PHILLIPI TO POINTS WITHIN THE REPUBLIC OF SOUTH AFRICA AND RETURN. SCHOLAR SERVICE

THE CONVEYANCE OF LEARNERS FROM THEIR PLAXE OF RESIDENCES IN KHAYELITSHA, LOWER CROSS ROAD AND PHILLIPI TO THEIR SCHOOL NAMELY ENCOTSHENI PUBLIC PRIMARY SCHOOL AND RETURN.

OP.8386733. (2) ZEKELO APHIWE A ID NO 9003116103081. (3) DISTRICT: CAPE TOWN. POSTAL ADDRESS: 31122 WAXBERY STREET, DUNOON, MILNERTON, 7441 C/O SOBETHWA CODELIA NOSISA 9 HALFWAY STR, D BLOCK WESBANK, KUILSRIVIER, 7850. (4) NEW APPLICATION. (5) 1 X 8 PASSENGERS. (6) THE CONVEYANCE OF OTHER. (7) AUTHORITY: CHARTER SERVICE

-----

FROM PICK UP POINTS WITHIN A RADIUS OF 30 KILOMETRE4S FROM PLACE OF BUSINESS SITUATED AT 31122 MAXBERRY STREET, DU NOON, MILNERTON TO POINTS WITHIN THE REPUBLIC OF SOUTH AFRICA AND RETURN.

OP.8386737. (2) MQANGALA SIYAKHOLWA S ID NO 9206115747085. (3) DISTRICT: CAPE TOWN. POSTAL ADDRESS: M30 WEST BEACON, DUNOON, MILNETON, 7441 C/O SOBETHWA CODELIA NOSISA 9 HALFWAY STR, D BLOCK WESBANK, KUILSRIVIER, 7850. (4) NEW APPLICATION. (5) 1 X 8 PASSENGERS. (6) THE CONVEYANCE OF OTHER. (7) AUTHORITY: CHARTER SERVICE

FROM PICK UP POINTS WITHIN A RADIUS OF 35 KILOMETRES FROM PLACE OF BUSINESS SITUATED AT M30 WEST BEACH, DU NOON, MILNEERTON TO POINTS WITHIN THE REPUBLIC OF SOUTH AFRICA AND RETURN.

OP.8386739. (2) ZEKELO APHIWE A ID NO 9003116103081. (3) DISTRICT: CAPE TOWN. POSTAL ADDRESS: 31122 WAXBERY STREET, DUNOON, MILNERTON, 7441 C/O SOBETHWA CODELIA NOSISA 9 HALFWAY STR, D BLOCK WESBANK, KUILSRIVIER, 7850. (4) NEW APPLICATION. (5) 1 X 16 PASSENGERS. (6) THE CONVEYANCE OF OTHER. (7) AUTHORITY: CHARTER SERVICE

FROM PICK UP POINTS WITHIN A RADIUS OF 30 KILOMETRES FROM PLACE OF BUSINESS SITUATED AT 31122 MAXBERRY STREET, DU NOON, MILNERTON TO POINTS WITHIN THE REPUBLIC OF SOUTH AFRICA AND RETURN.

OP.8386742. (2) MULLER MOGAMAT ALOUDIEN MA ID NO 7409165095080. (3) DISTRICT: WYNBERG. POSTAL ADDRESS: 25 HANLYN CRESCENT, NEWFIELDS, 7764 C/O S AKOOJEE 15 BEVAN ROAD, GREENHAVEN, ATHLONE, 7764. (4) NEW APPLICATION. (5) 1 X 5 PASSENGERS. (6) THE CONVEYANCE OF OTHER. (7) AUTHORITY: CHARTER SERVICE

FROM PICK UP POINTS WITHIN A RADIUS OF 400 KILOMETRES FROM PLACE OF BUSINESS SITUATED AT 25 HANLYN CRESCENT, NEWFIELDS, ATHLONE TO POINTS WITHIN THE REPUBLIC OF SOUTH AFRICA AND RETURN.

OP.8386743. (2) MULLER MOGAMAT ALOUDIEN MA ID NO 7409165095080. (3) DISTRICT: WYNBERG. POSTAL ADDRESS: 25 HANLYN CRESCENT, NEWFIELDS, 7764 C/O S AKOOJEE 15 BEVAN ROAD, GREENHAVEN, ATHLONE, 7764. (4) NEW APPLICATION. (5) 1 X 5 PASSENGERS. (6) THE CONVEYANCE OF OTHER. (7) AUTHORITY: CHARTER SERVICE

FROM PICK UP POINTS WITHIN A RADIUS OF 400 KILOMETRES FROM PLACE OF BUSINESS SITUATED AT 25 HANLYN CRESCENT, NEWFIELDS, ATHLONE TO POINTS WITHIN THE REPUBLIC OF SOUTH AFRICA AND RETURN.

OP.8386744. (2) KHAN FAIK F ID NO 7303155055081. (3) DISTRICT: WYNBERG. POSTAL ADDRESS: 17 DIRK ADAMS ROAD, NEWFIELD ESTATE, ATHLONE, 7764 C/O S AKOOJEE 15 BEVAN ROAD, GREENHAVEN, ATHLONE, 7764. (4) NEW APPLICATION. (5) 1 X 61 PASSENGERS. (6) THE CONVEYANCE OF OTHER. (7) AUTHORITY:

CHARTER SERVICE

FROM PICK UP POINTS WITHIN A RADIUS OF 400 KILOMETRES FROM PLACE OF BUSINESS SITUATED AT 13 DIRK ADAMS, NEWFIELDS, ATHLONE TO POINTS WITHIN THE REPUBLIC OF SOUTH AFRICA AND RETURN.

OP.8386747. (2) JORDAAN BENTY BASIL BB ID NO 6809155848086. (3) DISTRICT: GEORGE. POSTAL ADDRESS: LANGSTRAAT 1069, KRANSHOEK, PLETTENBERG BAAI, 6600. (4) NEW APPLICATION. (5) 1 X 16 PASSENGERS. (6) THE CONVEYANCE OF OTHER. (7) AUTHORITY: CHARTER SERVICE

FROM PLACE OF BUSINESS SITUAED IN PLETTENBERG BAY TO POINTS WITHIN THE REPUBLIC OF SOUTH AFRICA AND RETURN.

OP.8386748. (2) THEMBIKHAYA NIKISI ID NO 7812225534081. (3) DISTRICT: KNYSNA. POSTAL ADDRESS: PO BOX 656, HARKERVILLE, PLETTENBERG BAY, 6600. (4) NEW APPLICATION. (5) 1 X 7 PASSENGERS. (6) THE CONVEYANCE OF TAXI PASSENGERS. (7) AUTHORITY: MINIBUS TAXI-TYPE SERVICE

Q89 PLETTENBERG BAY - MARKET SQUARE

VANAF PLETTENBERG BAY TAXI RANK LINKS IN HOOGSTRAAT LINKS IN BEACON WAY LINKS IN MARKET SQUARE TAXI STAANPLEK EN TERUG. 826 PLETTENBERG BAY - KNYSNA

FROM TAXI RANK AT PLETTENBERG BAY INTO HOOG STREET RIGHT INTO MARINE ROAD LEFT INTO N2 LINK TO MAIN STREET KNYSNA LEFT INTO GREY STREET LEFT INTO NELSON STREET TO TAXI RANK AT KNYSNA AND RETURN ALONG THE SAME ROUTE. 593 MONTANA - ELSIES RIVER

FROM TAXI RANK AT MONTANA SHOPRITE COMPLEX MONTANA, INTO VALHALLA DRIVE, RIGHT INTO MYRTLE ROAD, RIGHT INTO TAFELBERG ROAD, LEFT INTO HELDERBERG STREET, RIGHT INTO LAVIS DRIVE, LEFT INTO 35TH STREET, LEFT INTO OWEN ROAD, RIGHT INTO HALT ROAD, INTO ASTRA STREET, RIGHT INTO 1ST AVENUE TO ELSIES RIVER TAXI TERMINUS ELSIES RIVER AND RETURN ALONG THE SAME ROUTE. Y28 NEW HORIZON( PINE TREES) - PLETTENBERG BAY

FROM CIRCLE IN KERSHOUT STREET INTO NEW HORIZON, PINE TREES, LEFT INTO GREEN OAK STREET, LEFT ONTO N2 RIGHT INTO MARINE DRIVE LEFT INTO HOOG STREET PROCEED TO TAXI RANK PLETTENBERG BAY AND RETURN ALONG THE SAME ROUTE.

OP.8386754. (2) RIDER S.A. ID NO 201533928407. (3) DISTRICT: CAPE TOWN. POSTAL ADDRESS: P.O. BOX 357, WOODSTOCK, 7925. (4) NEW APPLICATION. (5) 1 X 6 PASSENGERS. (6) THE CONVEYANCE OF OTHER. (7) AUTHORITY:

THE PROVISION OF CHARTER SERVICES BY MEANS OF PRE-BOOKING, BY USING A MOBILE APPLICATION (MOBILE APP) INTERNET OR OTHERWISE;

#### CHARTER SERVICE

FROM PICK UP POINTS WITHIN A RADIUS OF 5 KILOMETRES FROM PLACE OF BUSINESS SITUATED AT 1 PLEIN STREET, WOODSTOCK TO POINTS WITHIN THE REPUBLIC OF SOUTH AFRICA AND RETURN.

OP.8386756. (2) RIDER S.A. ID NO 201533928407. (3) DISTRICT: CAPE TOWN. POSTAL ADDRESS: P.O. BOX 357, WOODSTOCK, 7925. (4) NEW APPLICATION. (5) 1 X 6 PASSENGERS. (6) THE CONVEYANCE OF OTHER. (7) AUTHORITY: THE PROVISION OF CHARTER SERVICES BY MEANS OF PRE-BOOKING, BY USING A

MOBILE APPLICATION (MOBILE APP) INTERNET OR OTHERWISE;

#### CHARTER SERVICE

FROM PICK UP POINTS WITHIN A RADIUS OF 5 KILOMETRES FROM PLACE OF BUSINESS SITUATED AT 1 PLEIN STREET, WOODSTOCK TO POINTS WITHIN THE REPUBLIC OF SOUTH AFRICA AND RETURN.

OP.8386757. (2) RIDER S.A. ID NO 201533928407. (3) DISTRICT: CAPE TOWN. POSTAL ADDRESS: P.O. BOX 357, WOODSTOCK, 7925. (4) NEW APPLICATION. (5) 1 X 6 PASSENGERS. (6) THE CONVEYANCE OF OTHER. (7) AUTHORITY: THE PROVISION OF CHARTER SERVICES BY MEANS OF PRE-BOOKING, BY USING A MOBILE APPLICATION (MOBILE APP) INTERNET OR OTHERWISE;

-----

CHARTER SERVICE

FROM PICK UP POINTS WITHIN A RADIUS OF 5 KILOMETRES FROM PLACE OF BUSINESS SITUATED AT 1 PLEIN STREET, WOODSTOCK TO POINTS WITHIN THE REPUBLIC OF SOUTH AFRICA AND RETURN.

OP.8386758. (2) MATSHELE MOYISILE DICKSON MD ID NO 4708205254083. POSTAL ADDRESS: J283 TUNCE STREET, KHAYELITSHA, 7784 (4) REPL/ INCREASE OF PASS(15-23), PERMIT NO. 1882796/0 FROM MATSHELE MOYISILE DICKSON MD (23 X PASSENGERS, DISTRICT: WYNBERG). Permit No. 1882796/0

7 KHAYELITSHA - WYNBERG

FROM SITE C KHAYELITSHA VIA LANSDOWNE ROAD, INTO WETTON ROAD, LEFT INTO MORON ROAD TO TAXI RANK AT WYNBERG RAILWAY STATION AND RETURN AS FOLLOWS: INTO CHURCH STREET, RIGHT INTO EGHAM ROAD, RIGHT INTO WETTON ROAD, INTO LANSDOWNE ROAD TO SITE C KHAYELITSHA.

OP.8386759. (2) RIDER S.A. ID NO 201533928407. (3) DISTRICT: CAPE TOWN. POSTAL ADDRESS: P.O. BOX 357, WOODSTOCK, 7925. (4) NEW APPLICATION. (5) 1 X 6 PASSENGERS. (6) THE CONVEYANCE OF OTHER. (7) AUTHORITY:

THE PROVISION OF CHARTER SERVICES BY MEANS OF PRE-BOOKING, BY USING A MOBILE APPLICATION (MOBILE APP) INTERNET OR OTHERWISE;

CHARTER SERVICE

FROM PICK UP POINTS WITHIN A RADIUS OF 5 KILOMETRES FROM PLACE OF BUSINESS SITUATED AT 1 PLEIN STREET, WOODSTOCK TO POINTS WITHIN THE REPUBLIC OF SOUTH AFRICA AND RETURN.

OP.8386760. (2) RIDER S.A. ID NO 201533928407. (3) DISTRICT: CAPE TOWN. POSTAL ADDRESS: P.O. BOX 357, WOODSTOCK, 7925. (4) NEW APPLICATION. (5) 1 X 6 PASSENGERS. (6) THE CONVEYANCE OF OTHER. (7) AUTHORITY:

THE PROVISION OF CHARTER SERVICES BY MEANS OF PRE-BOOKING, BY USING A MOBILE APPLICATION (MOBILE APP) INTERNET OR OTHERWISE;

-----

CHARTER SERVICE

FROM PICK UP POINTS WITHIN A RADIUS OF 5 KILOMETRES FROM PLACE OF BUSINESS SITUATED AT 1 PLEIN STREET, WOODSTOCK TO POINTS WITHIN THE REPUBLIC OF SOUTH AFRICA AND RETURN.

OP.8386761. (2) RIDER S.A. ID NO 201533928407. (3) DISTRICT: CAPE TOWN. POSTAL ADDRESS: P.O. BOX 357, WOODSTOCK, 7925. (4) NEW APPLICATION. (5) 1 X 6 PASSENGERS. (6) THE CONVEYANCE OF OTHER. (7) AUTHORITY: THE PROVISION OF CHARTER SERVICES BY MEANS OF PRE-BOOKING, BY USING A MOBILE APPLICATION (MOBILE APP) INTERNET OR OTHERWISE;

CHARTER SERVICE

FROM PICK UP POINTS WITHIN A RADIUS OF 5 KILOMETRES FROM PLACE OF BUSINESS SITUATED AT 1 PLEIN STREET, WOODSTOCK TO POINTS WITHIN THE REPUBLIC OF SOUTH AFRICA AND RETURN.

OP.8386765. (2) RIDER S.A. ID NO 201533928407. (3) DISTRICT: CAPE TOWN. POSTAL ADDRESS: P.O. BOX 357, WOODSTOCK, 7925. (4) NEW APPLICATION. (5) 1 X 6 PASSENGERS. (6) THE CONVEYANCE OF OTHER. (7) AUTHORITY: THE PROVISION OF CHARTER SERVICES BY MEANS OF PRE-BOOKING, BY USING A MOBILE APPLICATION (MOBILE APP) INTERNET OR OTHERWISE;

\_\_\_\_\_

CHARTER SERVICE

FROM PICK UP POINTS WITHIN A RADIUS OF 5 KILOMETRES FROM PLACE OF BUSINESS SITUATED AT 1 PLEIN STREET, WOODSTOCK TO POINTS WITHIN THE REPUBLIC OF SOUTH AFRICA AND RETURN.

OP.8386766. (2) RIDER S.A. ID NO 201533928407. (3) DISTRICT: CAPE TOWN. POSTAL ADDRESS: P.O. BOX 357, WOODSTOCK, 7925. (4) NEW APPLICATION. (5) 1 X 6 PASSENGERS. (6) THE CONVEYANCE OF OTHER. (7) AUTHORITY: THE PROVISION OF CHARTER SERVICES BY MEANS OF PRE-BOOKING, BY USING A MOBILE APPLICATION (MOBILE APP) INTERNET OR OTHERWISE;

CHARTER SERVICE

FROM PICK UP POINTS WITHIN A RADIUS OF 5 KILOMETRES FROM PLACE OF BUSINESS SITUATED AT 1 PLEIN STREET, WOODSTOCK TO POINTS WITHIN THE REPUBLIC OF SOUTH AFRICA AND RETURN.

OP.8386770. (2) RIDER S.A. ID NO 201533928407. (3) DISTRICT: CAPE TOWN. POSTAL ADDRESS: P.O. BOX 357, WOODSTOCK, 7925. (4) NEW APPLICATION. (5) 1 X 6 PASSENGERS. (6) THE CONVEYANCE OF OTHER. (7) AUTHORITY: THE PROVISION OF CHARTER SERVICES BY MEANS OF PRE-BOOKING, BY USING A

THE PROVISION OF CHARTER SERVICES BY MEANS OF PRE-BOOKING, BY USING A MOBILE APPLICATION (MOBILE APP) INTERNET OR OTHERWISE; CHARTER SERVICE

FROM PICK UP POINTS WITHIN A RADIUS OF 5 KILOMETRES FROM PLACE OF BUSINESS SITUATED AT 1 PLEIN STREET, WOODSTOCK TO POINTS WITHIN THE REPUBLIC OF SOUTH AFRICA AND RETURN.

OP.8386771. (2) RIDER S.A. ID NO 201533928407. (3) DISTRICT: CAPE TOWN. POSTAL ADDRESS: P.O. BOX 357, WOODSTOCK, 7925. (4) NEW APPLICATION. (5) 1 X 6 PASSENGERS. (6) THE CONVEYANCE OF OTHER. (7) AUTHORITY:

THE PROVISION OF CHARTER SERVICES BY MEANS OF PRE-BOOKING, BY USING A MOBILE APPLICATION (MOBILE APP) INTERNET OR OTHERWISE;

-----

CHARTER SERVICE

FROM PICK UP POINTS WITHIN A RADIUS OF 5 KILOMETRES FROM PLACE OF BUSINESS SITUATED AT 1 PLEIN STREET, WOODSTOCK TO POINTS WITHIN THE REPUBLIC OF SOUTH AFRICA AND RETURN.

OP.8386772. (2) RIDER S.A. ID NO 201533928407. (3) DISTRICT: CAPE TOWN. POSTAL ADDRESS: P.O. BOX 357, WOODSTOCK, 7925. (4) NEW APPLICATION. (5) 1 X 6 PASSENGERS. (6) THE CONVEYANCE OF OTHER. (7) AUTHORITY: THE PROVISION OF CHARTER SERVICES BY MEANS OF PRE-BOOKING, BY USING A MOBILE APPLICATION (MOBILE APP) INTERNET OR OTHERWISE;

\_\_\_\_\_

CHARTER SERVICE

FROM PICK UP POINTS WITHIN A RADIUS OF 5 KILOMETRES FROM PLACE OF BUSINESS SITUATED AT 1 PLEIN STREET, WOODSTOCK TO POINTS WITHIN THE REPUBLIC OF SOUTH AFRICA AND RETURN.

OP.8386773. (2) RIDER S.A. ID NO 201533928407. (3) DISTRICT: CAPE TOWN. POSTAL ADDRESS: P.O. BOX 357, WOODSTOCK, 7925. (4) NEW APPLICATION. (5) 1 X 6 PASSENGERS. (6) THE CONVEYANCE OF OTHER. (7) AUTHORITY: THE PROVISION OF CHARTER SERVICES BY MEANS OF PRE-BOOKING, BY USING A

MOBILE APPLICATION (MOBILE APP) INTERNET OR OTHERWISE;

------

#### CHARTER SERVICE

FROM PICK UP POINTS WITHIN A RADIUS OF 5 KILOMETRES FROM PLACE OF BUSINESS SITUATED AT 1 PLEIN STREET, WOODSTOCK TO POINTS WITHIN THE REPUBLIC OF SOUTH AFRICA AND RETURN.

OP.8386774. (2) RIDER S.A. ID NO 201533928407. (3) DISTRICT: CAPE TOWN. POSTAL ADDRESS: P.O. BOX 357, WOODSTOCK, 7925. (4) NEW APPLICATION. (5) 1 X 6 PASSENGERS. (6) THE CONVEYANCE OF OTHER. (7) AUTHORITY: THE PROVISION OF CHARTER SERVICES BY MEANS OF PRE-BOOKING, BY USING A MOBILE APPLICATION (MOBILE APP) INTERNET OR OTHERWISE;

#### CHARTER SERVICE

FROM PICK UP POINTS WITHIN A RADIUS OF 5 KILOMETRES FROM PLACE OF BUSINESS SITUATED AT 1 PLEIN STREET, WOODSTOCK TO POINTS WITHIN THE REPUBLIC OF SOUTH AFRICA AND RETURN.

OP.8386775. (2) RIDER S.A. ID NO 201533928407. (3) DISTRICT: CAPE TOWN. POSTAL ADDRESS: P.O. BOX 357, WOODSTOCK, 7925. (4) NEW APPLICATION. (5) 1 X 6 PASSENGERS. (6) THE CONVEYANCE OF OTHER. (7) AUTHORITY: THE PROVISION OF CHARTER SERVICES BY MEANS OF PRE-BOOKING, BY USING A MOBILE APPLICATION (MOBILE APP) INTERNET OR OTHERWISE;

CHARTER SERVICE

FROM PICK UP POINTS WITHIN A RADIUS OF 5 KILOMETRES FROM PLACE OF BUSINESS SITUATED AT 1 PLEIN STREET, WOODSTOCK TO POINTS WITHIN THE REPUBLIC OF SOUTH AFRICA AND RETURN.

OP.8386776. (2) RIDER S.A. ID NO 201533928407. (3) DISTRICT: CAPE TOWN. POSTAL ADDRESS: P.O. BOX 357, WOODSTOCK, 7925. (4) NEW APPLICATION. (5) 1 X 6 PASSENGERS. (6) THE CONVEYANCE OF OTHER. (7) AUTHORITY: THE PROVISION OF CHARTER SERVICES BY MEANS OF PRE-BOOKING, BY USING A MOBILE APPLICATION (MOBILE APP) INTERNET OR OTHERWISE;

CHARTER SERVICE

-----

FROM PICK UP POINTS WITHIN A RADIUS OF 5 KILOMETRES FROM PLACE OF BUSINESS SITUATED AT 1 PLEIN STREET, WOODSTOCK TO POINTS WITHIN THE REPUBLIC OF SOUTH AFRICA AND RETURN.

OP.8386777. (2) RIDER S.A. ID NO 201533928407. (3) DISTRICT: CAPE TOWN. POSTAL ADDRESS: P.O. BOX 357, WOODSTOCK, 7925. (4) NEW APPLICATION. (5) 1 X 6 PASSENGERS. (6) THE CONVEYANCE OF OTHER. (7) AUTHORITY: THE PROVISION OF CHARTER SERVICES BY MEANS OF PRE-BOOKING, BY USING A MOBILE APPLICATION (MOBILE APP) INTERNET OR OTHERWISE;

#### CHARTER SERVICE

FROM PICK UP POINTS WITHIN A RADIUS OF 5 KILOMETRES FROM PLACE OF BUSINESS SITUATED AT 1 PLEIN STREET, WOODSTOCK TO POINTS WITHIN THE REPUBLIC OF SOUTH AFRICA AND RETURN.

OP.8386778. (2) RIDER S.A. ID NO 201533928407. (3) DISTRICT: CAPE TOWN. POSTAL ADDRESS: P.O. BOX 357, WOODSTOCK, 7925. (4) NEW APPLICATION. (5) 1 X 6 PASSENGERS. (6) THE CONVEYANCE OF OTHER. (7) AUTHORITY: THE PROVISION OF CHARTER SERVICES BY MEANS OF PRE-BOOKING, BY USING A MOBILE APPLICATION. (MOBILE APPL) INTERNET OF OTHERWISE:

MOBILE APPLICATION (MOBILE APP) INTERNET OR OTHERWISE;

#### CHARTER SERVICE

FROM PICK UP POINTS WITHIN A RADIUS OF 5 KILOMETRES FROM PLACE OF BUSINESS SITUATED AT 1 PLEIN STREET, WOODSTOCK TO POINTS WITHIN THE REPUBLIC OF SOUTH AFRICA AND RETURN.

OP.8386779. (2) RIDER S.A. ID NO 201533928407. (3) DISTRICT: CAPE TOWN. POSTAL ADDRESS: P.O. BOX 357, WOODSTOCK, 7925. (4) NEW APPLICATION. (5) 1 X 6 PASSENGERS. (6) THE CONVEYANCE OF OTHER. (7) AUTHORITY: THE PROVISION OF CHARTER SERVICES BY MEANS OF PRE-BOOKING, BY USING A MOBILE APPLICATION (MOBILE APP) INTERNET OR OTHERWISE;

CHARTER SERVICE

\_\_\_\_\_

FROM PICK UP POINTS WITHIN A RADIUS OF 5 KILOMETRES FROM PLACE OF BUSINESS SITUATED AT 1 PLEIN STREET, WOODSTOCK TO POINTS WITHIN THE REPUBLIC OF SOUTH AFRICA AND RETURN.

OP.8386780. (2) RIDER S.A. ID NO 201533928407. (3) DISTRICT: CAPE TOWN. POSTAL ADDRESS: P.O. BOX 357, WOODSTOCK, 7925. (4) NEW APPLICATION. (5) 1 X 6 PASSENGERS. (6) THE CONVEYANCE OF OTHER. (7) AUTHORITY: THE PROVISION OF CHARTER SERVICES BY MEANS OF PRE-BOOKING, BY USING A MOBILE APPLICATION (MOBILE APP) INTERNET OR OTHERWISE;

-----

CHARTER SERVICE

FROM PICK UP POINTS WITHIN A RADIUS OF 5 KILOMETRES FROM PLACE OF BUSINESS

SITUATED AT 1 PLEIN STREET, WOODSTOCK TO POINTS WITHIN THE REPUBLIC OF SOUTH AFRICA AND RETURN.

OP.8386782. (2) RIDER S.A. ID NO 201533928407. (3) DISTRICT: CAPE TOWN. POSTAL ADDRESS: P.O. BOX 357, WOODSTOCK, 7925. (4) NEW APPLICATION. (5) 1 X 6 PASSENGERS. (6) THE CONVEYANCE OF OTHER. (7) AUTHORITY: THE PROVISION OF CHARTER SERVICES BY MEANS OF PRE-BOOKING, BY USING A MOBILE APPLICATION (MOBILE APP) INTERNET OR OTHERWISE;

#### CHARTER SERVICE

FROM PICK UP POINTS WITHIN A RADIUS OF 5 KILOMETRES FROM PLACE OF BUSINESS SITUATED AT 1 PLEIN STREET, WOODSTOCK TO POINTS WITHIN THE REPUBLIC OF SOUTH AFRICA AND RETURN.

OP.8386783. (2) RIDER S.A. ID NO 201533928407. (3) DISTRICT: CAPE TOWN. POSTAL ADDRESS: P.O. BOX 357, WOODSTOCK, 7925. (4) NEW APPLICATION. (5) 1 X 6 PASSENGERS. (6) THE CONVEYANCE OF OTHER. (7) AUTHORITY: THE PROVISION OF CHARTER SERVICES BY MEANS OF PRE-BOOKING, BY USING A MOBILE APPLICATION (MOBILE APP) INTERNET OR OTHERWISE;

#### CHARTER SERVICE

FROM PICK UP POINTS WITHIN A RADIUS OF 5 KILOMETRES FROM PLACE OF BUSINESS SITUATED AT 1 PLEIN STREET, WOODSTOCK TO POINTS WITHIN THE REPUBLIC OF SOUTH AFRICA AND RETURN.

OP.8386784. (2) RIDER S.A. ID NO 201533928407. (3) DISTRICT: CAPE TOWN. POSTAL ADDRESS: P.O. BOX 357, WOODSTOCK, 7925. (4) NEW APPLICATION. (5) 1 X 6 PASSENGERS. (6) THE CONVEYANCE OF OTHER. (7) AUTHORITY: THE PROVISION OF CHARTER SERVICES BY MEANS OF PRE-BOOKING, BY USING A

MOBILE APPLICATION (MOBILE APP) INTERNET OR OTHERWISE;

#### CHARTER SERVICE

FROM PICK UP POINTS WITHIN A RADIUS OF 5 KILOMETRES FROM PLACE OF BUSINESS SITUATED AT 1 PLEIN STREET, WOODSTOCK TO POINTS WITHIN THE REPUBLIC OF SOUTH AFRICA AND RETURN.

OP.8386785. (2) RIDER S.A. ID NO 201533928407. (3) DISTRICT: CAPE TOWN. POSTAL ADDRESS: P.O. BOX 357, WOODSTOCK, 7925. (4) NEW APPLICATION. (5) 1 X 6 PASSENGERS. (6) THE CONVEYANCE OF OTHER. (7) AUTHORITY: THE PROVISION OF CHARTER SERVICES BY MEANS OF PRE-BOOKING, BY USING A

MOBILE APPLICATION (MOBILE APP) INTERNET OR OTHERWISE;

CHARTER SERVICE

FROM PICK UP POINTS WITHIN A RADIUS OF 5 KILOMETRES FROM PLACE OF BUSINESS SITUATED AT 1 PLEIN STREET, WOODSTOCK TO POINTS WITHIN THE REPUBLIC OF SOUTH AFRICA AND RETURN.

OP.8386786. (2) RIDER S.A. ID NO 201533928407. (3) DISTRICT: CAPE TOWN. POSTAL ADDRESS: P.O. BOX 357, WOODSTOCK, 7925. (4) NEW APPLICATION. (5) 1 X 6 PASSENGERS. (6) THE CONVEYANCE OF OTHER. (7) AUTHORITY:

THE PROVISION OF CHARTER SERVICES BY MEANS OF PRE-BOOKING, BY USING A MOBILE APPLICATION (MOBILE APP) INTERNET OR OTHERWISE;

#### CHARTER SERVICE

-----

FROM PICK UP POINTS WITHIN A RADIUS OF 5 KILOMETRES FROM PLACE OF BUSINESS SITUATED AT 1 PLEIN STREET, WOODSTOCK TO POINTS WITHIN THE REPUBLIC OF SOUTH AFRICA AND RETURN.

OP.8386787. (2) RIDER S.A. ID NO 201533928407. (3) DISTRICT: CAPE TOWN. POSTAL ADDRESS: P.O. BOX 357, WOODSTOCK, 7925. (4) NEW APPLICATION. (5) 1 X 6 PASSENGERS. (6) THE CONVEYANCE OF OTHER. (7) AUTHORITY: THE PROVISION OF CHARTER SERVICES BY MEANS OF PRE-BOOKING, BY USING A

MOBILE APPLICATION (MOBILE APP) INTERNET OR OTHERWISE;

#### CHARTER SERVICE

-----

FROM PICK UP POINTS WITHIN A RADIUS OF 5 KILOMETRES FROM PLACE OF BUSINESS SITUATED AT 1 PLEIN STREET, WOODSTOCK TO POINTS WITHIN THE REPUBLIC OF SOUTH AFRICA AND RETURN.

OP.8386788. (2) RIDER S.A. ID NO 201533928407. (3) DISTRICT: CAPE TOWN. POSTAL ADDRESS: P.O. BOX 357, WOODSTOCK, 7925. (4) NEW APPLICATION. (5) 1 X 6 PASSENGERS. (6) THE CONVEYANCE OF OTHER. (7) AUTHORITY: THE PROVISION OF CHARTER SERVICES BY MEANS OF PRE-BOOKING, BY USING A MOBILE APPLICATION (MOBILE APP) INTERNET OR OTHERWISE;

#### CHARTER SERVICE

FROM PICK UP POINTS WITHIN A RADIUS OF 5 KILOMETRES FROM PLACE OF BUSINESS SITUATED AT 1 PLEIN STREET, WOODSTOCK TO POINTS WITHIN THE REPUBLIC OF SOUTH AFRICA AND RETURN.

OP.8386789. (2) RIDER S.A. ID NO 201533928407. (3) DISTRICT: CAPE TOWN. POSTAL ADDRESS: P.O. BOX 357, WOODSTOCK, 7925. (4) NEW APPLICATION. (5) 1 X 6 PASSENGERS. (6) THE CONVEYANCE OF OTHER. (7) AUTHORITY: THE PROVISION OF CHARTER SERVICES BY MEANS OF PRE-BOOKING, BY USING A MOBILE APPLICATION (MOBILE APP) INTERNET OR OTHERWISE;

#### CHARTER SERVICE

\_\_\_\_\_

FROM PICK UP POINTS WITHIN A RADIUS OF 5 KILOMETRES FROM PLACE OF BUSINESS SITUATED AT 1 PLEIN STREET, WOODSTOCK TO POINTS WITHIN THE REPUBLIC OF SOUTH AFRICA AND RETURN.

OP.8386790. (2) RIDER S.A. ID NO 201533928407. (3) DISTRICT: CAPE TOWN. POSTAL ADDRESS: P.O. BOX 357, WOODSTOCK, 7925. (4) NEW APPLICATION. (5) 1 X 6 PASSENGERS. (6) THE CONVEYANCE OF OTHER. (7) AUTHORITY:

THE PROVISION OF CHARTER SERVICES BY MEANS OF PRE-BOOKING, BY USING A MOBILE APPLICATION (MOBILE APP) INTERNET OR OTHERWISE;

CHARTER SERVICE

FROM PICK UP POINTS WITHIN A RADIUS OF 5 KILOMETRES FROM PLACE OF BUSINESS SITUATED AT 1 PLEIN STREET, WOODSTOCK TO POINTS WITHIN THE REPUBLIC OF SOUTH AFRICA AND RETURN.

OP.8386791. (2) RIDER S.A. ID NO 201533928407. (3) DISTRICT: CAPE TOWN. POSTAL ADDRESS: P.O. BOX 357, WOODSTOCK, 7925. (4) NEW APPLICATION. (5) 1 X 6 PASSENGERS. (6) THE CONVEYANCE OF OTHER. (7) AUTHORITY: THE PROVISION OF CHARTER SERVICES BY MEANS OF PRE-BOOKING, BY USING A MOBILE APPLICATION (MOBILE APP) INTERNET OR OTHERWISE;

CHARTER SERVICE

FROM PICK UP POINTS WITHIN A RADIUS OF 5 KILOMETRES FROM PLACE OF BUSINESS SITUATED AT 1 PLEIN STREET, WOODSTOCK TO POINTS WITHIN THE REPUBLIC OF SOUTH AFRICA AND RETURN.

OP.8386792. (2) RIDER S.A. ID NO 201533928407. (3) DISTRICT: CAPE TOWN. POSTAL ADDRESS: P.O. BOX 357, WOODSTOCK, 7925. (4) NEW APPLICATION. (5) 1 X 6 PASSENGERS. (6) THE CONVEYANCE OF OTHER. (7) AUTHORITY: THE PROVISION OF CHARTER SERVICES BY MEANS OF PRE-BOOKING, BY USING A MOBILE APPLICATION (MOBILE APP) INTERNET OR OTHERWISE;

#### CHARTER SERVICE

FROM PICK UP POINTS WITHIN A RADIUS OF 5 KILOMETRES FROM PLACE OF BUSINESS SITUATED AT 1 PLEIN STREET, WOODSTOCK TO POINTS WITHIN THE REPUBLIC OF SOUTH AFRICA AND RETURN.

OP.8386793. (2) CLOSEL JASON MALOLM TURNBUL ID NO 8810055059087. (3) DISTRICT: GANYESA. POSTAL ADDRESS: LOFF UNIT B17, HERON CRESCENT, CENTURY CITY, 8001. (4) NEW APPLICATION. (5) 1 X 5 PASSENGERS. (6) THE CONVEYANCE OF OTHER. (7) AUTHORITY: METERED TAXI SERVICE

FROM THE HOLDERS PLACE OF BUSINESS SITUATED AT LOFT UNIT, B17 HERON CRESCENT, CENTURY CITY, CAPE TOWN TO PLACES WITHIN A RADIUS OF 35 KILOMETRES AND RETURN.

OP.8386796. (2) SAUDI THULANI T ID NO 7511125458082. (3) DISTRICT: WYNBERG. POSTAL ADDRESS: CODETA SOLOMON TSHUKU AVE, SITE C, KHAYELITSHA, 7784. (4) NEW APPLICATION. (5) 1 X 15 PASSENGERS. (6) THE CONVEYANCE OF TAXI PASSENGERS. (7) AUTHORITY: R81 VRYGROND - FISH HOEK

FROM VRYGROND AVENUE LEFT INTO PRINCE GEORGE RIGHT INTO SUNRISE CIRCLE (R310) BECOMING ROYAL ROAD, LEFT INTO BEACH ROAD, BECOMING ATLANTIC ROAD, LEFT INTO MAIN ROAD (M4) ALONG MAIN ROAD, LEFT INTO BEACH ROAD TO FISH HOEK TAXI RANK AND RETURN FROM FISH HOEK TAXI RANK RIGHT STATION ROAD RIGHT INTO MAIN ROAD FOLLOW THE SAME ROUTE TO VRYGROND. THE HOLDER OF THIS OPERATING LICENCE IS ALLOWED TO DROP AND PICK UP PASSENGERS ON THE WESTERN SIDE OF MUIZENBERG STATION.

R82 VRYGROND - KHAYELITHSA

FROM VRYGROND AVENUE LEFT INTO PRINCE GEORGE DRIVE (M5) LEFT TO BADEN POWELL DRIVE LEFT INTO SWARTKLIP ROAD RIGHT INTO STEVE BIKO STREET RIGHT INTO BUKWAYO ROAD RIGHT INTO NCUMO ROAD RIGHT INTO FUNZA ROAD LEFT INTO OSCAR MPETHA ROAD RIGHT INTO TAMBO ROAD RIGHT STEVE TSHWETE ROAD LEFT INTO WALTER SISULU ROAD LEFT INTO FUTHUKA ROAD LEFT INTO LANSDOWNE ROAD LEFT INTO PAMA ROAD RIGHT INTO MEW WAY ROAD RIGHT INTO LANSDOWNE ROAD LEFT INTO SWARTKLIP ROAD RIGHT INTO BADEN POWELL DRIVE RIGHT INTO PRINCE GEORGE DRIVE RIGHT INTO VRYGROND AVENUE. R83 VRYGROND - UMTATA

FROM VRYGROND AVENUE LEFT INTO PRINCE GEORGE DRIVE LEFT INTO BADEN POWELL DRIVE LEFT N2 LEFT ONTO R300 RAMP ONTO N1 TO BEAUFORT WEST, GRAAF REINET, CRADOCK, SADA, QUEENSTOWN, LADY FRERE, COFIMVABA, TSOMO, ENGCOBO, DORDRECHT, INDWE, ELLIOT, UGIE, MACLEAR, TSOLO, QUMBA, MOUNT FRERE, MOUNT FLETCHER, MATATIELE, KOKSTAD, PEARSTON, ADELAIDE, FORT BEAUFORT, ALICE, PEDDIE, KING WILLIAMS, TOWN, EAST LONDON, BUTTERWORTH, CENTANE, IDUTYWA, WILLOWVALE TO UMTATA AND RETURN VIA THE SAME ROUTE.

OP.8386799. (2) HIGH RISE TRAVEL ID NO 201409249907. (3) DISTRICT: CAPE TOWN. POSTAL ADDRESS: 62 ROYAL WINSOR, MILNERTON, MILNERTON, 7441. (4) NEW APPLICATION. (5) 1 X 26 PASSENGERS. (6) THE CONVEYANCE OF OTHER. (7) AUTHORITY: CHARTER SERVICE

FROM PICK UP POINTS WITHIN A RADIUS OF 50 KILOMETRES FROM PLACE OF BUSINESS SITUATED AT 62 ROYAL WINDSORS, MILNERTON RIDGE TO POINTS WITHIN THE REPUBLIC OF SOUTH AFRICA AND RETURN.

OP.8386800. (2) HIGH RISE TRAVEL ID NO 201409249907. (3) DISTRICT: CAPE TOWN. POSTAL ADDRESS: 62 ROYAL WINSOR, MILNERTON, MILNERTON, 7441. (4) NEW APPLICATION. (5) 1 X 28 PASSENGERS. (6) THE CONVEYANCE OF OTHER. (7) AUTHORITY: CHARTER SERVICE

#### -----

FROM PICK UP POINTS WITHIN A RADIUS OF 50 KILOMETRES FROM PLACE OF BUSINESS SITUATED AT 62 ROYAL WINDSORS, MILNERTON RIDGE TO POINTS WITHIN THE REPUBLIC OF SOUTH AFRICA AND RETURN.

OP.8386812. (2) OTTO JAN VALENTYN JV ID NO 6604155246088. (3) DISTRICT: MOORREESBURG. POSTAL ADDRESS: PAUL KRUGER STRAAT 1, HOOIKRAAL, MOORREESBERG, 7310. (4) NEW APPLICATION. (5) 1 X 16 PASSENGERS. (6) THE CONVEYANCE OF OTHER. (7) AUTHORITY: CHARTER

FROM PICK UP POINTS WITHIN A RADIUS OF 50 KILOMETRES FROM PLACE OF BUSINESS SITUATED AT NO 1 PAUL STREET, MOORREESBURG TO POINTS WITHIN THE REPUBLIC OF SOUTH AFRICA AND RETURN.

OP.8386813. (2) OTTO JAN VALENTYN JV ID NO 6604155246088. (3) DISTRICT: MOORREESBURG. POSTAL ADDRESS: PAUL KRUGER STRAAT 1, HOOIKRAAL, MOORREESBERG, 7310. (4) NEW APPLICATION. (5) 1 X 16 PASSENGERS. (6) THE CONVEYANCE OF OTHER. (7) AUTHORITY: CHARTER

FROM PICK UP POINTS WITHIN A RADIUS OF 50 KILOMETRES FROM PLACE OF BUSINESS SITUATED AT NO 1 PAUL STREET, MOORREESBURG TO POINTS WITHIN THE REPUBLIC OF SOUTH AFRICA AND RETURN.

OP.8386820. (2) JOHNSON WILLIAM ANDREW WA ID NO 5302205097087. (3) DISTRICT: WYNBERG. POSTAL ADDRESS: 16 ALIBAM STREET, COLORADO STREET, MITCHELLS PLAIN, 7785. (4) NEW APPLICATION. (5) 1 X 4 PASSENGERS. (6) THE CONVEYANCE OF OTHER. (7) AUTHORITY: CHARTER

FROM PICK UP POINTS WITHIN A RADIUS OF 50 KILOMETRES FROM PLACE OF BUSINESS SITUATED AT NO 16 ALABAMA ROAD, COLORADO PARK, MITCHELLS PLAIN TO POINTS WITHIN THE REPUBLIC OF SOUTH AFRICA AND RETURN.

OP.8386821. (2) GERTSE FLOORS FLORENCE FF ID NO 6610255635088. (3) DISTRICT: BELLVILLE. POSTAL ADDRESS: 37 SACKS CIRCLE, UNIT 9, JABLO PARK,BELLVILLE SOUTH, 7530 C/O E ARIEFDIEN 8 SIDNEY ROAD, WYNBERG, 7800. (4) NEW APPLICATION. (5) 1 X 60 PASSENGERS. (6) THE CONVEYANCE OF OTHER. (7) AUTHORITY: CHARTER

-----

FROM PICK UP POINTS WITHIN A RADIUS OF 35 KILOMETRES FROM PLACE OF BUSINESS SITUATED AT UNIT 9, JABLO PARK, 2 SACKS CIRCLE, BELLVILLE SOUTH TO POINTS WITHIN THE REPUBLIC OF SOUTH AFRICA AND RETURN.

OP.8386831. (2) NOMANDELA LIHLE L L ID NO 9602265783088. (3) DISTRICT: WYNBERG. POSTAL ADDRESS: 20256, PHASE 5 LOWER CROSS ROADS, PHILLIPPI, 7750 C/O DENVER/LUCY APOLLIS BLUEGUM STREET 10, KUILSRIVIER, 7580. (4) NEW APPLICATION. (5) 1 X 6 PASSENGERS. (6) THE CONVEYANCE OF OTHER. (7) AUTHORITY: CHARTER SERVICE

FROM PICK UP POINTS WITHIN A RADIUS OF 35 KILOMETRES FROM PLACE OF BUSINESS WHICH IS SITUATED AT 20256 PHASE 5 LOWER CROSS ROADS PHILIPPI TO POINTS

WITHIN THE REPUBLIC OF SOUTH AFRICA AND RETURN ALONG THE SAME ROUTE. OP.8386850. (2) WALDECK PIETER P ID NO 5811195196089. (3) DISTRICT: KUILSRIVIER. POSTAL

ADDRESS: 11 COLOMBAR CLOSE, NORTHPINE, BRACKENFELL, 7560. (4) NEW APPLICATION. (5) 1 X 15 PASSENGERS. (6) THE CONVEYANCE OF OTHER. (7) AUTHORITY: CHARTER SERVICE

-----

FROM PICK UP POINTS SITUATED WITHIN A RADIUS OF 35 KILOMETRES FROM PLACE OF BUSINESS SITUATED AT 11 COLOMBAR CLOSE, NORTHPINE POINTS WITHIN THE REPUBLIC OF SOUTH AFRICA AND RETURN. STAFF SERVICE THE CONVEYANCE OF STAFF FROM THEIR PLACES OF RESIDENCE SITUATED IN NORTHPINE, MATROOSFONTEIN, RAVENSMEAD, KRAAIFONTEIN AND GOODWOOD TO THEIR PLACE OF EMPLOYMENT NAMELY IMPERIAL TOYOTA BRACKENFELL AND RETURN. TIMETABLE PICK UP : 06H00 - 07H00 DROP OFF : 18H00 - 22H00 OP.8386861. (2) HLATI NYATHELA WATERMAN NW ID NO 5609295861085. (3) DISTRICT: WYNBERG. POSTAL ADDRESS: 5 PIKOKO STREET, BONGWENI, KHAYELITSHA, 7784. (4) NEW APPLICATION. (5) 1 X 13 PASSENGERS. (6) THE CONVEYANCE OF OTHER. (7) AUTHORITY: SCHOLAR THE CONVEYANCE OF LEARNERS FROM THEIR RESIDENCES SITUATED IN SITE C BONGWENI, KWEZI, MANDALAY AND MONTCLAIRE TO THEIR RESPECTIVE SCHOOLS NAMELY NTLANGANISO SECONDARY AND ZOLA BUSINESS SCHOOL AND RETURN. TIME TABLE MORNING 06H30 - 08H00 AFTERNOON 12H40 - 16H00 OP.8386995. (2) NTSHWANTI PA PA ID NO 8104240412082. (3) DISTRICT: MALMESBURY. POSTAL ADDRESS: 24 KORT STRAAT, MALMESBURY, 7300 C/O H.M. MBEWU P.O. BOX 88, KHAYELITSHA, 7783. (4) ADDITIONAL AUTHORITY, PERMIT NO. 1876111/0 FROM NTSHWANTI PA PA (15 X PASSENGERS, DISTRICT: MALMESBURY). (5) 1 X 15 PASSENGERS. (6) THE CONVEYANCE OF TAXI PASSENGERS. (7) AUTHORITY: Permit No. 1876111/0 ADDITIONAL AUTHORITY SCHOLAR THE CONVEYANCE OF LEARNERS FROM THEIR RESIDENCES SITUATED IN ATLANTIS TO THEIR RESPECTIVE SCHOOLS NAMELY ILINGELETH SECONDARY, SIPHUMEZE EDUCARE CENTRE AND NAPHAKADE PRIMARY AND RETURN. TIME TABLE MORNING 06H00 - 08H00 AFTERNOON 15H00 - 16H00 CHARTER FROM PICK UP POINTS WITHIN A RADIUS OF 40 KILOMETRES FROM PLACE OF BUSINESS SITUATED AT NO 24 KORT STREET, MALMESBURY TO POINTS WITHIN THE REPUBLIC OF SOUTH AFRICA AND RETURN. OP.8386997. (2) NTSHWANTI PA PA ID NO 8104240412082. (3) DISTRICT: MALMESBURY. POSTAL ADDRESS: 24 KORT STRAAT, MALMESBURY, 7300 C/O H.M. MBEWU P.O. BOX 88, KHAYELITSHA, 7783. (4) NEW APPLICATION. (5) 1 X 15 PASSENGERS. (6) THE CONVEYANCE OF OTHER. (7) AUTHORITY: CHARTER FROM PICK UP POINTS WITHIN A RADIUS OF 35 KILOMETRES FROM PLACE OF BUSINESS SITUATED AT NO 24 KORT STREET, MALMESBURY TO POINTS WITHIN THE REPUBLIC OF SOUTH AFRICA AND RETURN.

## MAHIKENG

Address to which representations must be submitted: Transport, Roads & Community Safety, Private Bag X2181, Mahikeng, 2745, and the respective applicant.

Adres waarheen vertoë gerig moet word: Vervoer, Paaie & Gemeenskaapsveiligheid, Privaat Sak X2181, Mahikeng, 2745, en die betrokke applikant.

Full particulars in respect of each application are open to inspection at the Local Road Transportation Board's office.

Volle besonderhede ten opsigte van elke aansoek lê ter insae by die Plaaslike Padvervoerraad se kantoor.

1

# NWNATGAZ00004

1)	AONWN/A1488132)	Pule Daniel Medupe 6701045707087	<ol> <li>3) 1951 Phuthadichaba, Lekwatemane Taxi A</li> </ol>	BLOEMHOF, BLOEMHOF, 2660
4) 6)	not available	New OL	5) 1 x 22 (Seating) Gazette Number:	NWNATGAZ00004 (09 Aug 2017)
7.1	.1.1. Bloemhof (Bloe		'LETETA05(6201BB61009S10048	836)From Bloemhof
7.1		emhof) (Origin), Bloemfontein (Destination) - BRCN i rank ,Hoopstad ,Bulfontein to Bloemfontein taxi ran		16998)From
7.1		emhof) (Origin), Welkom (Destination) - BRCNWLE ,Wesselsbron to Welkom taxi rank and back.	ETETA13(6201BB7100MF1021700	2)From Bloemhof taxi
ĺ	AONWN/A1665602) not available	RED PEACH HOLDINGS (PTY)LTD 2014/222979/07 New OL	<ul> <li>3) HOUSE NO. 39008, VILLAGE, 2747</li> <li>5) 1 x 13 (Seating) Gazette Number:</li> </ul>	KRAAIPAN, MOFUFUTSO NWNATGAZ00004 (09 Aug 2017)
,	.) Proposed List of Rout	tes		(,,,,,,,,,,,,,,,,,,,,,,,,,,,,,,,,,,,,,,
7.1	<ol> <li>Charter service</li> <li>Mafikeng (Mm: Mahikeng to all The conveyance mutual purpose "« Wed, "« Fune "« Fune "« Relig</li> </ol>	abatho) (Origin), Mafikeng (Destination) - BRCNW( l provinces within the borders of Republic of South A e of such party may be undertaken if the undertakers of attending one or more of the following dings	frica . forward and return journey as a unit	,
1)	AONWN/A1685652)	MOTLHOIWA JACOB MOLAWA 6703095522085	3) 4278 EXTENSION 4 BLOEMHOF, 2660	, BOITUMELONG LOCATION,
4) 6)	not available	New OL	5) 1 x 4 (Seating) Gazette Number:	NWNATGAZ00004 (09 Aug 2017)
	.) Proposed List of Rout 1.) Minibus taxi-type			
7.1	BRCNWOTHE	emhof) (Origin), Hoopstad (Hoopstad) (Destination) R774(6201BB7201BF10235596)FROM BLOEMHO BACK WITH THE SAME ROUTE.		TAD (VAN ZYL
4)	AONWN/A1699132) not available	Gobusamang Simon Segolodi 6709156003089 New OL	<ul> <li>3) P.O.Box 295, Kraaip Taxi</li> <li>5) 1 x 15 (Seating) Gazette Number:</li> </ul>	an, Kraaipan, 2747 Tswaing United
6) 7 1	.) Proposed List of Rout	tes	Gazette Number.	NWNATGAZ00004 (09 Aug 2017)
7.1	1.) Charter service		- · · · ·	
7.1.	BRCNWCHAR South Africa. attending one of	Kgobi Rural) (Origin), kraaipan (Setla-Kgobi Rural) KRAAIPAN(620BFB620BFB00236724)From Kraa The conveyance of such party may be undertaken for r more of the following: Weddings, funerals, religiou tainment or recreation.	ipan to all provinces situated within the purpose of forward and return j	ourney as a unit
1)	AONWN/A1792542)	Gaohengwe Johannes Khudunyane 5812026016082	3) P O BOX 624, Taung	g Village, Taung Station, 8584

302	No. 41174	GOVERNMENT GA	AZETTE, 13 OCTOBER 2	2017	
<ul><li>4) not av</li><li>6)</li></ul>	ailable	New OL	5) 1 x 22 (Seating) Gazette Number:	NWNATGAZ00004 (09 Aug 2017)	
7.1.) Proj 7.1.1.)	posed List of Rou Minibus taxi-typ				
7.1.1.1.	Taung (Greater BRCNWCHAF	Taung Rural) (Origin), Taung (Greater Taung Ru TER0250(1201RE1201RE00247704)Conveyence uth Africa and back.		ll Provinces in the	
1) AONV	WN/A1800592)	Teko Patrick Mogapi 5703035565088	3) P O BOX 2072, M Madibogo Thusand	MADIBOGO, MADIBOGO, 2772 D Taxi Association	
<ol> <li>4) LNW1</li> <li>6)</li> </ol>	N/A21862	Additional Authority	5) 1 x 14 (Seating) Gazette Number:	NWNATGAZ00004 (09 Aug 2017)	
7.1.) Proj 7.1.1.)	posed List of Rou Minibus taxi-typ				
7.1.1.1	Madibogo (Mai	fikeng Rural) (Origin), Vryburg Town Rank(Vryb HUTA11(6209YA6000Z510199731)From Madibo	urg) (Destination) - 9go Taxi Rank through Setlagole, Ste	ella to Vryburg Taxi	
7.1.1.2.	<ol> <li>Madibogo (Setla-Kgobi Rural) (Origin), Mafikeng (Mmabatho) (Destination) - BRCNWMATHUTA04(6201CF62053U10042691)From Madibogo Taxi Rank through Setlagole join R27 road enter through Main Str turn right into Warren Street to Mafikeng Taxi Rank and Back.</li> </ol>				
7.1.1.3.	Madibogo (Setla-Kgobi Rural) (Origin), Johannesburg South (Destination) - BRCNWMATHUTA07(6201CF11008Z10042864)From Madibogo taxi rank through Delareyville, Sannieshof, Biesiesvlei, Coligny, Ventersdorp, Randfontein, Krugersdorp, Roodepoort to Park city taxi rank in Johannesburg and back with the same route.				
7.2.) Cur 7.2.1.)	rent List of Route Minibus taxi-typ				
7.2.1.1.	BRCNWMATH	la-Kgobi Rural) (Origin), Mafikeng (Mmabatho) ( HUTA04(6201CF62053U10042691)From Madibc Str turn right into Warren Street to Mafikeng Taxi I	go Taxi Rank through Setlagole join	R27 road enter	
<ol> <li>AONV</li> <li>LNW1</li> </ol>	WN/A1800612) N/A9793	Teko Patrick Mogapi 5703035565088 Additional Authority	3) POBOX 2072, M Madibogo Thusan 5) 1 x 14 (Seating)	MADIBOGO, MADIBOGO, 2772 Taxi Association	
6)		Additional Automy	Gazette Number:	NWNATGAZ00004 (09 Aug 2017)	
7.1.) Proj 7.1.1.)	posed List of Rou Minibus taxi-typ				
7.1.1.1.	BRCNWMATH	la-Kgobi Rural) (Origin), Mafikeng (Mmabatho) ( HUTA03(6201CF62053U10042690)From Madibo Str turn right into Warren Street to Mafikeng Taxi l	go Taxi Rank through Setlagole join	R27 road enter	
7.1.1.2.	BRCNWMATI	la-Kgobi Rural) (Origin), Johannesburg South (De HUTA07(6201CF11008Z10042864)From Madibo rsdorp, Randfontein, Krugersdorp, Roodepoort to I	go taxi rank through Delareyville, Sa		
7.1.1.3.		fikeng Rural) (Origin), Vryburg Town Rank(Vryb HUTA11(6209YA6000Z510199731)From Madibo		ella to Vryburg Taxi	

- 7.2.) Current List of Routes
- 7.2.1.) Minibus taxi-type service
- 7.2.1.1. Madibogo (Setla-Kgobi Rural) (Origin), Mafikeng (Mmabatho) (Destination) -

No. 41174 303

3

BRCNWMATHUTA03(6201CF62053U10042690)From Madibogo Taxi Rank through Setlagole join R27 road enter through Main Str turn right into Warren Street to Mafikeng Taxi Rank and Back.

1)	AONWN/A1822512)	Tumelo Masana Lenkopane 7210175730082	3) P.O. BOX 69, GANY	ESA, GANYESA, 8617
4) 6)	not available	New OL	5) 1 x 9 (Seating) Gazette Number:	NWNATGAZ00004 (09 Aug 2017)
	.) Proposed List of Routes .1.) Charter service	S		
7.1	BRCNWCHART	no Rural) (Origin), Ganyesa (Kagisano Rural) (Desti ER2255(12015Q12015Q00255665)CONVEYANCI IN THE REPUBLIC OF SOUTH AFRICA.		YAI (GANYESA) TO
	AONWN/A1824472)	NOSA TRANSPORT CATERING AND3) PROJECTS 2016/066599/07	2740	ICHTENBURG, LICHTENBURG,
4) 6)	not available	New OL	5) 1 x 22 (Seating) Gazette Number:	NWNATGAZ00004 (09 Aug 2017)
	.) Proposed List of Routes .1.) Charter service	S		
	.1.1. Lichtenburg (Orig all provinces situa The conveyance of	gin), Lichtenburg (Destination) - BRCNWCHARTE ated within the republic of South Africa. of such party may undertake for the purpose of fowar wing:weddings ,funerals ,religious gathering ,sports of	rd and return journey as a unit atten	ding one or
1)	AONWN/A1828422)	NOSA TRANSPORT CATERING AND3) PROJECTS 2016/066599/07	P O BOX 302131, L 2740	ICHTENBURG, LICHTENBURG,
4) 6)	not available	New OL	5) 1 x 22 (Seating) Gazette Number:	NWNATGAZ00004 (09 Aug 2017)
	.) Proposed List of Routes .1.) Charter service	S		
	.1.1. Lichtenburg (Orig all provinces situa The conveyance of	gin), Lichtenburg (Destination) - BRCNWCHARTE ated within the republic of South Africa. of such party may undertake for the purpose of fowar wing:weddings ,funerals ,religious gathering ,sports of	rd and return journey as a unit atten	ding one or
	AONWN/A1829822) not available	Armando Mdhuli 8206175643084 New OL	<ul><li>3) P.O.Box 479, Atamel</li><li>5) 1 x 14 (Seating)</li><li>Gazette Number:</li></ul>	ang, Atamelang, 2732 NWNATGAZ00004 (09 Aug 2017)
	.) Proposed List of Routes .1.) Charter service	5		
	.1.1. Atamelang (Great BRCNWCHART a party may be un	ter Delareyville Rural) (Origin), Atamelang (Greater ER ATA01(6201CC6201CC00235424)From Atame adertaken for purpose of forward and return journey a ls, Religious, Sports, Gatherings, Picnics and similar	elang to all province of RSA. The as a unit attending one or more of the state of t	conveyance of such he following :-
1) 4) 6)	AONWN/A1835572) not available	Tebogo Samuel Mosetlo 84103155760853) New OL	P.O.Box 162, Mareets 5) 1 x 14 (Seating) Gazette Number:	sane, Mareetsane, 2715 NWNATGAZ00004 (09 Aug 2017)
7.1	.) Proposed List of Routes	5		

7.1.1.)	Charter service				
7.1.1.1.	BRCNWCHAR REPUBLIC OF OF FORWARD FUNERALS, RI	fikeng Rural) (Origin), Mareetsane (Mafikeng Rural) (Dest MOSETLO(12051F12051F00250766)FROM MAREETSA SOUTH AFRICA. THE CONVEYANCE OF SUCH PAR AND RETURN JOURNEY AS A UNIT ATTENDING O ELIGIOUS GATHERING, SPORTS AND PICNIC OR AN ENT OR RECREATION.	ANE TO ALL PROVINCES TY MAY BE UNDERTAK NE OR MORE OF THE FO	EN FOR THE PURPOSE DLLOWING : WEDDING,	
1) AON	WN/A1838342)	Gotlhaelamang Justice Chukucwane 7011295866081	3) House no 04Z, Loha	ntlhe, Dryharts Village, 8584	
<ol> <li>4) not av</li> <li>6)</li> </ol>	vailable	New OL	5) 1 x 13 (Seating) Gazette Number:	NWNATGAZ00004 (09 Aug 2017)	
7.1.) Pro 7.1.1.)	posed List of Route Charter service	es			
7.1.1.1.	BRCNWCHAR	Taung Rural) (Origin), Taung (Greater Taung Rural) (Desti TER0230(1201RE1201RE00247702)Conveyence of Chart th Africa and back.		Provinces in the	
1) AON	WN/A1851262)	Lesedi George Molale 6408166008085	<ol> <li>P.O BOX 5871, Har United Taxi associa</li> </ol>	rtwater, Taung, 8570 Greater Taung tion	
4) LNW	N/A107219	Additional Authority	5) 1 x 13 (Seating) Gazette Number:	NWNATGAZ00004 (09 Aug 2017)	
7.1.) Pro 7.1.1.)	posed List of Route Minibus taxi-type				
7.1.1.1.					
7.1.1.2.		k (Origin), Mafikeng Taxi Rank (Destination) - BRCNWG via Vryburg,Setlagole village throught Vryburg road to Ma		(10179693)From	
7.1.1.3.		k (Origin), Kuruman Taxi Rank (Destination) - BRCNWG through Reivilo, turn to Lykso to Kuruman taxi rank and b		0191733)From	
/	rrent List of Routes				
7.2.1.) 7.2.1.1.	0	service k (Origin), Mafikeng Taxi Rank (Destination) - BRCNWG via Vryburg,Setlagole village throught Vryburg road to Ma		X10179693)From	
<i>,</i>	WN/A1851282)	Lesedi George Molale 6408166008085	United Taxi associat	twater, Taung, 8570 Greater Taung tion	
4) LNW 6)	N/A98777	Additional Authority	5) 1 x 13 (Seating) Gazette Number:	NWNATGAZ00004 (09 Aug 2017)	
7.1.) Proj 7.1.1.)	posed List of Route Minibus taxi-type				
7.1.1.1.	BRCNWGTUT	k (Origin), Vryburg Town Rank(Vryburg) (Destination) - A12(6000RK6000Z510170000)From Taung taxi rank turn rg taxi rank and back.	right into N18 through Pudu	imoe village,Dryharts	
7.1.1.2.		k (Origin), Mafikeng Taxi Rank (Destination) - BRCNWG via Vryburg,Setlagole village throught Vryburg road to Ma		(10179693)From	
7.1.1.3.		k (Origin), Kuruman Taxi Rank (Destination) - BRCNWG through Reivilo, turn to Lykso to Kuruman taxi rank and b		0191733)From	

# 7.2.) Current List of Routes 7.2.1.) Minibus taxi-type

### Minibus taxi-type service

Taung Taxi Rank (Origin), Mafikeng Taxi Rank (Destination) - BRCNWGTUTA085(6000RK6000YX10179693)From Taung taxi rank via Vryburg,Setlagole village throught Vryburg road to Mafikeng taxi rank and back. 7.2.1.1.

1) AON	WN/A1851302)	Kealeboga Page Makau 70102955590843)	P.o Box 6146, Witk Bahurutshe Taxi As	leigat, Zeerust, 2888 Kopanang
4) LNW 6)	/N/A123350	Additional Authority	5) 1 x 14 (Seating) Gazette Number:	NWNATGAZ00004 (09 Aug 2017)
7.1.) Pro 7.1.1.)	oposed List of Route Minibus taxi-type			
7.1.1.1.	Zeerust (Zeerust	) (Origin), Rustenburg (Destination) - BRCNWKOBAT co, Swaartruggens to Rustenburg taxi rank and back wit		4)From Zeerust taxi
7.1.1.2.	Zeerrust taxi ran	) (Origin), Johannesburg South (Destination) - BRCNW k, Groot Marico, Swaartruggens, Koster, Derby, Magal ki rank and back with the same route.		
7.1.1.3.	BRCNWKOBA	igat (Zeerust Rural) (Origin), Zeerust Rural (Destinatio FA05(6201F56100N600042662)From Moshana, Rietpa weu, Ntsweletsoku, Lehurutshe complex, to Zeerust Tav	n, Driefontein, Borakalalo, Poo	osedumane,
7.2.) Cu 7.2.1.)	rrent List of Routes Minibus taxi-type	service		
7.2.1.1.	BRCNWKOBA	igat (Zeerust Rural) (Origin), Zeerust Rural (Destinatio ΓΑ05(6201F56100N600042662)From Moshana, Rietpa weu, Ntsweletsoku, Lehurutshe complex, to Zeerust Ta	n, Driefontein, Borakalalo, Poo	osedumane,
1) AON	WN/A1851432)	Kealeboga Page Makau 70102955590843)	P.o Box 6146, Witk Bahurutshe Taxi As	leigat, Zeerust, 2888 Kopanang sociation
4) LNW 6)	/N/A123339	Additional Authority	5) 1 x 13 (Seating) Gazette Number:	NWNATGAZ00004 (09 Aug 2017)
7.1.) Pro 7.1.1.)	pposed List of Route Minibus taxi-type			
7.1.1.1.	Zeerrust taxi ran	) (Origin), Johannesburg South (Destination) - BRCNW k, Groot Marico, Swaartruggens, Koster, Derby, Magal ki rank and back with the same route.		
7.1.1.2.		) (Origin), Rustenburg (Destination) - BRCNWKOBAT co, Swaartruggens to Rustenburg taxi rank and back wit		4)From Zeerust taxi
7.1.1.3.	Zeerust (Origin) Ottoshoop to Ma	Mafikeng (Destination) - BRCNWKOBATA29(6100) fikeng taxi rank and back.	V56100OI10050062)From Zeer	rust taxi rank via
7.2.) Cu	rrent List of Routes			
7.2.1.)	Minibus taxi-type		1. 1	
7.2.1.1.		) (Origin), Rustenburg (Destination) - BRCNWKOBAT co, Swaartruggens to Rustenburg taxi rank and back wit		4)From Zeerust taxi
1) AON	WN/A1853132)	S olomon Ledi Maepa 6106295636087	3) 3914 Unit D, Extens	
/	/N/A127895	Additional Authority	Ngobi-Cyferskuil Ta 5) 1 x 13 (Seating)	
6)			Gazette Number:	NWNATGAZ00004 (09 Aug 2017)

7.1.) Pro 7.1.1.)	posed List of Routes Minibus taxi-type s	ervice			
7.1.1.1.	Ngobi Taxi Rank (Origin), Bela-Bela (Moretele Rural) (Destination) - BRCNWNGOBI01(6000ZH620AJU00047702)From Ngobi taxi rank through Swartboom, Dipetlwane, Tlounane, Voyenteen, Olverton, Cyferskuil, Radium R101 Transactie, Slaagboom, Lebotlwane, Mmukubyane, Tlholwe Bollatlokwe, Jambo, R516, Bham Bazaar to Bela - Bela taxi rank and back.				
7.1.1.2.	<ul> <li>Ngobi (Moretele Rural) (Origin), Kopanong Shopping Complex (Destination) - BRCNWNGOBI02(6201K46001DE00047801)From Ngobi taxi rank through Transactie, Swartboom, Dipetloane, Voiteen, Olverton Cyferskuil, Valman, Tloonane, Pienarsrivier, Radium, R101, Carousel, Babelegi, to Kopanong taxi rank and back.</li> </ul>				
7.2.) Cu 7.2.1.)	rrent List of Routes Minibus taxi-type s	ervice			
7.2.1.1.	BRCNWNGOBI0	Rural) (Origin), Kopanong Shopping Complex (Destina 2(6201K46001DE00047801)From Ngobi taxi rank thr ill, Valman, Tloonane, Pienarsrivier, Radium, R101, Ci	ough Transactie, Swartboom, I		
1) AON	WN/A1857532)	Modisakgtla Arthur Phologantsweng 6711185701089	3) 3369 sello maphalle,	HUHUDI, VRYBURG, 8601	
<ol> <li>4) not av</li> <li>6)</li> </ol>	vailable	New OL	5) 1 x 8 (Seating) Gazette Number:	NWNATGAZ00004 (09 Aug 2017)	
7.1.) Pro 7.1.1.)	posed List of Routes Charter service				
7.1.1.1.	Vryburg (Vryburg BRCNWCHATEI	t) (Origin), Vryburg (Vryburg) (Destination) - R0587(62015Y62015Y00239956)CONVEYENCE OF IC OF SOUTH AFRICA.	CHATER FROM VRYBURG	TO ALL PROVINCES	
1) AON	WN/A1863142)	MJ Hamese 4805165746080	3) 2324 ZONE 7 GAR	ANKUWA, PRETORIA, 0208	
,		Additional Authority	Mothutlung Hoekfontein And Dist Taxi Association 5) 1 x 13 (Seating) Gazette Number: NWNATGAZ00004 (09 Aug 2017)		
7.1.) Pro 7.1.1.)	posed List of Routes Minibus taxi-type s				
7.1.1.1	Mothutlung Taxi I Mothotlung throug Park, Wonderboon street taxi rank and ALTERNATIVE: From Mothotlung	Rank(Brits) (Origin), Pretoria (Destination) - BRCNWI gh Hoekfontein,Kgwara road,De Wildt Bridge,Rosslyn n,DF Malan,Boom str,Schubart str,Paul Kruger str,And d back. through Hoekfontein,Kgwara road,De Wildt Bridge,Ro	road,Pretoria North,Park Town ries str,Vermeulen str,Du Toit, osslyn road,Mabopane Highwa	n,Capital Beatrix into Bloed y,DF Malan	
	ALTERNATIVE: From Mothotlung	part str,Paul Kruger str,Andries str,Vermeulen str,Du T through Hoekfontein,Kgwara str,De Wildt Bridge,Ros Malan dr,Boom str,Schubart str,Paul Kruger str,Andrig	slyn road,Hornsneck road,Van	der	
		through Hoekfontein,Kgwara road,De Wildt Bridge,Ro s str,Schubart str,Paul Kruger str,Andries str,Paul str,Vo			
7.1.1.2.	BRCNWMOHDT	) (Origin), Ga-Rankuwa Zone15 (Ga Rankuwa) (Destin A02(6205PA12062610046905)From Mothotlung Taxi lane street,Zone 1 to George Mokhari Hospital and bac	Rank through Hoekfontein Jea	alousdown turn left to	
		ank through jealousdown into Kgwara,Zone 16,LM Ma and back.	ngope road, YMCA, Molotlegi	Road to George	
		ank turn left into Kwgara road through Sakkies to Geor	ge Mokhari hospital and back.		

7.2.) Cur 7.2.1.)	rent List of Routes Minibus taxi-type s	ervice				
7.2.1.1.	Mothutlung (Brits) (Origin), Ga-Rankuwa Zone15 (Ga Rankuwa) (Destination) - BRCNWMOHDTA02(6205PA12062610046905)From Mothotlung Taxi Rank through Hoekfontein Jealousdown turn left to Kgwara road to Pilane street,Zone 1 to George Mokhari Hospital and back. ALTERNATIVE:					
	Mothotlung taxi rank through jealousdown into Kgwara,Zone 16,LM Mangope road,YMCA, Molotlegi Road to George Mokhari hospital and back. ALTERNATIVE:					
		ank turn left into Kwgara road through Sakkies to Geo	orge Mokhari hospital and back.			
1) AON	WN/A1865382)	Papi Donald Seokolo 8502156000082	3) P O Box 462, Ganya	esa, Ganyesa, 8613 Kagisano Taxi		
4) LNW	N/A137782	Additional Authority	Association 5) 1 x 15 (Seating) Gazette Number:	NWNATGAZ00004 (09 Aug 2017)		
7.1.) Pro	posed List of Routes					
7.1.1.) 7.1.1.1.		o Rural) (Origin), PRETORIA BOSMAN STATION				
		(62015Q1001SX10191306)From Ganyesa taxi rank t er, Rustenburg, Brits to Pretoria taxi rank and back.	hrough Vryburg, Delareyville, S	Sanieshof,		
7.1.1.2.	Tlakgameng (Kagisano Rural) (Origin), Rustenburg Taxi Rank(Rustenburg) (Destination) - BRCNWKAGISANO010(62015U6000YJ10146051)From Tlakgameng taxi rank to Rustenburg taxi rank and back					
7.1.1.3.	Tlakgameng (Kagisano Rural) (Origin), Vryburg (Vryburg) (Destination) - BRCNWKAGISANO8(62015U62015Y10049156)From Tlakgameng - Ganyesa taxi rank to Vryburg taxi rank and back with the same route.					
7.2.) Cur 7.2.1.)	rent List of Routes Minibus taxi-type s	ervice				
7.2.1.1.		isano Rural) (Origin), Vryburg (Vryburg) (Destination NO8(62015U62015Y10049156)From Tlakgameng - te.		axi rank and back		
1) AON	WN/A1866862)	Mbikelelo Piet Koek 7010065346084		, MADIBOGO, 2772 Madibogo		
4) LNW 6)	N/A108908	Additional Authority	Thusano Taxi Assoc 5) 1 x 13 (Seating) Gazette Number:	NWNATGAZ00004 (09 Aug 2017)		
7.1.) Proj 7.1.1.)	posed List of Routes Minibus taxi-type s					
7.1.1.)	Madibogo (Mafik BRCNWMATHU	eng Rural) (Origin), Rustenburg Taxi Rank(Rustenbu TA10(6209YA6000YJ10199729)From Madibogo Ta urg Taxi Rank and back.		annieshof, Lichenburg,		
	alternative:					
	From Madibogo T	axi Rank through setlagole, Mafikeng, Zeerust, Swar	truggens, to Rustenburg Taxi R	ank and Back.		
7.1.1.2.	BRCNWMATHU	Kgobi Rural) (Origin), Johannesburg South (Destinati TA07(6201CF11008Z10042864)From Madibogo tax orp, Randfontein, Krugersdorp, Roodepoort to Park ci	i rank through Delareyville, Sa			
7.1.1.3.		Kgobi Rural) (Origin), Delareyville (Delareyville) (Da TA05(6201CF6201CP10042740)From Madibogo tax		and back.		

7.2.) Current List of Routes

7.2.1.1.	Minibus taxi-type Madibogo (Mafi	keng Rural) (Origin), Rustenburg Taxi Rank(Rustenb	urg) (Destination) -	
7.2.1.1.	BRCNWMATH	UTA10(6209YA6000YJ10199729)From Madibogo 7 burg Taxi Rank and back.		annieshof, Lichenburg,
	alternative:			
	From Madibogo	Taxi Rank through setlagole, Mafikeng, Zeerust, Swa	artruggens, to Rustenburg Taxi R	ank and Back.
1) AON	WN/A1866892)	Lekitlane Jeremia Moya 76010655830883)	· · · · · · · · · · · · · · · · · · ·	DIBOGO, MAFIKENG, 2772
) LNW	N/A97169	Additional Authority	Madibogo Thusano 5) 1 x 13 (Seating) Gazette Number:	Taxi Association NWNATGAZ00004 (09 Aug 2017)
7.1.) Pro 7.1.1.)	posed List of Route Minibus taxi-type			
7.1.1.1.	BRCNWMATH	keng Rural) (Origin), Rustenburg Taxi Rank(Rustenb UTA10(6209YA6000YJ10199729)From Madibogo 7 burg Taxi Rank and back.		annieshof, Lichenburg,
	alternative:			
	From Madibogo	Taxi Rank through setlagole, Mafikeng, Zeerust, Swa	artruggens, to Rustenburg Taxi R	ank and Back.
7.1.1.2.	BRCNWMATH	-Kgobi Rural) (Origin), Johannesburg South (Destina UTA07(6201CF11008Z10042864)From Madibogo ta dorp, Randfontein, Krugersdorp, Roodepoort to Park	xi rank through Delareyville, Sa	
7.1.1.3.		-Kgobi Rural) (Origin), Delareyville (Delareyville) (I UTA05(6201CF6201CP10042740)From Madibogo ta		and back.
7.2.) Cur 7.2.1.)	rrent List of Routes Minibus taxi-type	service		
7.2.1.1.	BRCNWMATH	keng Rural) (Origin), Rustenburg Taxi Rank(Rustenb UTA10(6209YA6000YJ10199729)From Madibogo T burg Taxi Rank and back.		annieshof, Lichenburg,
	alternative:			
	From Madibogo	Taxi Rank through setlagole, Mafikeng, Zeerust, Swa	artruggens, to Rustenburg Taxi R	ank and Back.
I) AON	WN/A1868662)	MMAPALENTWA SOLOMON	/	TLAGOLE, RATLOU LOCAL MUN,
4) not av 6)	vailable	KHUMOENG 6703015931085 New OL	2773 5) 1 x 21 (Seating) Gazette Number:	NWNATGAZ00004 (09 Aug 2017)
	posed List of Route Scheduled service			
7.1.1.) 7.1.1.1.	Setlagole (Setla- BRCNWCHART BOUNDRIES O AND RETURN	Kgobi Rural) (Origin), Setlagole (Setla-Kgobi Rural) FERSET(62016562016500208907)FROM SETLAGO F RSA ,THE CONVEYANCE OF SUCH PARTY M JOURNEY AS A UNIT ATTENDING ONE OR MC INERALS,RELIGIOUS GATHERINGS OR ANY SI	DLE TO ALL PROVINCES SITU AY UNDERTAKE FOR THE P DRE OF THE FOLLOWING :	URPOSE OF FOWARD

<ol> <li>AONWN/A</li> <li>not available</li> </ol>		Palesa Lucia Nicodemus 90062904400883) New OL	3246 Cocktail Str, Un 5) 1 x 22 (Seating)	nit 10, Mmabatho, 2735
6)			Gazette Number:	NWNATGAZ00004 (09 Aug 2017)
7.1.) Proposed 7.1.1.) Char	List of Routes ter service			
	•	ichtenburg) (Origin), Itsoseng Zone2 (Lichtenburg) (De	,	
		CODEMUS(12053212053200252954)FROM HOUSE THIN THE REPUBLIC OF SOUTH AFRICA. THE CO		
		OR THE PURPOSE OF FORWARD AND RETURN OLLOWING :- WEDDING, FUNERALS, RELIGIOU		
		GANIZED ENTERTAINMENT OR RECREATION.	5 GATHERING, SI OKTS AI	ND FICKIC OK ANT
1) AONWN/A	1869162)	Lehlogonolo Golly Mokoena 5706265604089	<ol> <li>P.O.Box 24432, Mah Taxi Association</li> </ol>	ikeng, Mahikeng, 2745 Seweding
<ul><li>4) LNWN/A10</li><li>6)</li></ul>	)9202	Replacement of Vehicle	5) 1 x 22 (Seating) Gazette Number:	NWNATGAZ00004 (09 Aug 2017)
0)			Gazette Number.	NWINATOA200004 (09 Aug 2017)
7.1.) Proposed 7.1.1.) Mini	List of Routes bus taxi-type se	ervice		
		tho) (Origin), Johannesburg Other (Johannesburg South		
		05(62053U12059J10042945)From Mafikeng taxi rank I R503 or Majemantsho, Bethel, Itsoseng when turn righ		
thro	ough Koster R5	6 Magaliesberg or Coligny, Venterdorp N14 then turn i		
stra	ignt to park Cit	y rank and back.		
1) AONWN/A	1872032)	Ikgopoleng Johannes Makgetla		ENG, MAFIKENG, 2745 Bophirima
4) LNWN/A79	026	5001016413083 Additional Authority	Long and Local Dis 5) 1 x 13 (Seating)	stance Taxi Association
6)			Gazette Number:	NWNATGAZ00004 (09 Aug 2017)
7.1.) Proposed	List of Routes			
7.1.1.) Mini	bus taxi-type se			
		tho) (Origin), Randfontein Rural (Destination) - BRCN c along mandela drive through robinson street along R5		
stre	et along Biessi	esvlei/ Coligny turn left into R47 through Makokskraal	up to Ventersdorp join Botha	street turn left into
	ar Avenue and h the same rout	turn right into Suitherlaan Avenue and turn left into sta e.	ation road and right into Randfo	ontein and back
7112	filmana (Marcal	tha) (Origin) Lightanhung Taui Daulu(Lightan)	actination)	
BR	CNWBOLLDI	tho) (Origin), Lichtenburg Taxi Rank(Lichtenburg) (De A045(62053U6100BX10042811)From Bradfordpark i	n Mafikeng into Hatchard stree	
		n R52 turn right into Vryburg road turn left into Lotlhal ugh Bodibe turn right into Mangope street turn left at It		
		me road turn right into Thusong road up to R52 turn rig		
7.1.1.3. Ma	fikeng (Mmaba	tho) (Origin), Johannesburg South (Destination) -		
BR	CNWBOLLDT	A053(62053U11008Z10042862)From Mafikeng taxi r nville through Ranfontein to Johannesburg taxi rank ar		burg and Coligny
ven	uusuurp, Cali	sivine mough Ramonem to Johannesoung taxi falik al	iu oack.	
7.2.) Current L 7.2.1.) Mini	ist of Routes bus taxi-type se	ervice		
,	21	tho) (Origin), Randfontein Rural (Destination) - BRCN	WBOLLDTA018(62053U110	00HW10042537)From
Ma	fikeng taxi rank	along mandela drive through robinson street along R5	2 up to Lichtenburg town turn	right into Buiten

Markeng (Winabatho) (Orgin), Raidtohem Rufa (Destination) - BRETWBOLED (ACT8020500) (10011W1004255) (1001 Marikeng taxi rank along mandela drive through robinson street along R52 up to Lichtenburg town turn right into Buiten street along Biessiesvlei/ Coligny turn left into R47 through Makokskraal up to Ventersdorp join Botha street turn left into Lazar Avenue and turn right into Suitherlaan Avenue and turn left into station road and right into Randfontein and back with the same route.

1) AONWN/A1877572)	Kalahari Cleaning Services and Logistics3) 2007/177350/23	13 Andries Chappine	e Street, Vryburg, Vryburg, 8601
<ul><li>4) not available</li><li>6)</li></ul>	New OL	5) 1 x 22 (Seating) Gazette Number:	NWNATGAZ00004 (09 Aug 2017)
7.1.) Proposed List of Routes 7.1.1.) Charter service			
7.1.1.1. Vryburg (Vryburg) BRCNWCHATER	(Origin), Vryburg (Vryburg) (Destination) - 0587(62015Y62015Y00239956)CONVEYENCE OF C OF SOUTH AFRICA.	CHATER FROM VRYBURG	TO ALL PROVINCES
<ol> <li>AONWN/A1878492)</li> <li>not available</li> </ol>	ERNEST PULE TAU 6701125655081 New OL	/ /	TSWATER, HARTSWATER, 8570
<ul><li>4) not available</li><li>6)</li></ul>		5) 1 x 22 (Seating) Gazette Number:	NWNATGAZ00004 (09 Aug 2017)
7.1.) Proposed List of Routes 7.1.1.) Charter service			
BRCNWOTHER9	r Taung Rural) (Origin), Magogong (Greater Taung Ru 921(6201R86201R800235674)CONVEYENCE OF CI CES IN THE REPUBLIC OF SOUTH AFRICA AND	HATER SERVICE FROM MA	AGOGONG VILLAGE
1) AONWN/A1878512) 4) not available N	ERNEST PULE TAU 6701125655081 New OL	<ol> <li>P.O. BOX193, HAR</li> <li>1 x 22 (Seating)</li> </ol>	TSWATER, HARTSWATER, 8570
6)		Gazette Number:	NWNATGAZ00004 (09 Aug 2017)
<ul><li>7.1.) Proposed List of Routes</li><li>7.1.1.) Charter service</li></ul>			
BRCNWOTHER9	r Taung Rural) (Origin), Magogong (Greater Taung Ru 921(6201R86201R800235674)CONVEYENCE OF Cl CES IN THE REPUBLIC OF SOUTH AFRICA AND	HATER SERVICE FROM MA	AGOGONG VILLAGE
1) AONWN/A1879672)	Thomas Tsakane Chauke 69010260130893)	146 Angola, Ratsiep United Taxi Associa	an, Ratsiepa, 0416 Makapanstad tion
4) LNWN/A104518 A 6)	Additional Authority	5) 1 x 16 (Seating) Gazette Number:	NWNATGAZ00004 (09 Aug 2017)
7.1.) Proposed List of Routes 7.1.1.) Minibus taxi-type se	rvice		
7.1.1.1. Moretele Taxi Ran BRCNWMAUTAI Mmatlhoale, Norik	k (Origin), Blood Street Taxi Rank(Pretoria) (Destinati 5(60012210012C10195426)From Moretele Taxi Rank ie,swartdam, Moeka,Ratiepan,Motla, Soutpan, Soshan mstreet,Andries street,vermeulen str, du Toits str, into	t through Ga-Habedi , Dikebu guve, Onderstepoort, Wonder	
BRCNWMAUT03	ural) (Origin), Mabopane (Pretoria Rural) (Destination (6204RB12062J10046497)From Dertig Taxi Rank thro Soutpan, Soshanguve to Mabopane Taxi Rank and back	ough Mathibestad, Makapansta	ad, Swartdam,
<ul><li>7.2.) Current List of Routes</li><li>7.2.1.) Minibus taxi-type se</li></ul>	rvice		
7.2.1.1. Dertig (Moretele R BRCNWMAUT03	ural) (Origin), Mabopane (Pretoria Rural) (Destination (6204RB12062J10046497)From Dertig Taxi Rank thro Soutpan, Soshanguve to Mabopane Taxi Rank and back	ough Mathibestad, Makapansta	ad, Swartdam,
1) AONWN/A1880782)	Malefyane Maria Masilo 51040306760893)	P O Box 4581, Brits, United Long Distance	, Brits, 0250 Brits Johannesburg ee Taxi Operators

5) 1 x 13 (Seating) Gazette Number:

4) LNWN/A22349
 6)

Additional Authority

NWNATGAZ00004 (09 Aug 2017)

7.1.) Pro 7.1.1.)	posed List of Routes Minibus taxi-type service		
7.1.1.1.	Brits (Brits) (Origin), Johannesburg South (Destination) - BRCNWBJU rank turn left into R511 road through Dorinrantjie into Diersloot taxi ran Randburg mall taxi rank, Jan smuts ave, turn left empire road, claim stree route.	ık, Big ben taxi rank, main road	Bryanston,
7.1.1.2.	De- wildt (Brits Rural) (Origin), Quartz and Leyds (MDN rank) (Quartz BRCNWBJULDTO03(120AHK1000FV10246550)From De-Wildt taxi Dorentjie- Diepsloot taxi rank- Randburg Mall taxi rank, turn right into Street, right into Quarts Street taxi rank and back on same route	rank turn right into R523, turn l	
	ALTERNATIVE		
	From De-Wildt taxi rank turn left into R523,turn left into R511 Doreran Olifantsfontein Road- R562, turn right into N1-M1, turn left into Harrov Claim Street, turn left into Claim Street, turn right into Quarts Street tax	v Road, turn right into Louis Bo	tha Avenue, left into
7.2.) Cur 7.2.1.)	rrent List of Routes Minibus taxi-type service		
7.2.1.1.	Brits (Brits) (Origin), Johannesburg South (Destination) - BRCNWBJU rank turn left into R511 road through Dorinrantjie into Diersloot taxi ran Randburg mall taxi rank, Jan smuts ave, turn left empire road, claim stre route.	ık, Big ben taxi rank, main road	Bryanston,
1) AON	WN/A1880952) MOLEFI MOSES DHLAMINI	3) 13517 BOINELLO S	TR., IKAGENG,
4) LNW 6)	7511295304082 N/A93575 Additional Authority	POTCHEFSTROOM 5) 1 x 15 (Seating) Gazette Number:	I, 2531 Interstate NWNATGAZ00004 (09 Aug 2017)
7.1.) Pro 7.1.1.)	posed List of Routes Minibus taxi-type service		
7.1.1.1.	Ikageng (Potchefstroom) (Origin), Potchefstroom (Destination) - BRCN Ikageng and all extentions to:- Industrial site, Miederpark, Paryslane, Vo Camp, Boskop(Naschem) to Potchefstroom terminus and return.		
7.1.1.2.	Potchefstroom (Origin), Ventersdorp (Destination) - BRCNWINTERST Potchefstroom taxi rank to Ventersdorp taxi rank and return.	CATE24(6100HJ6100AM100478	896)From
	rrent List of Routes Minibus taxi-type service		
7.2.1.1.	Potchefstroom (Origin), Ventersdorp (Destination) - BRCNWINTERST Potchefstroom taxi rank to Ventersdorp taxi rank and return.	CATE24(6100HJ6100AM100478	896)From
1) AON	WN/A1884222) Tau Jappie Sekhu 6802245817088		Section, Makapakstad, Makapanstad United Taxi
4) LNW 6)	N/A130349 Additional Authority	Association 5) 1 x 15 (Seating) Gazette Number:	NWNATGAZ00004 (09 Aug 2017)
7.1.) Pro 7.1.1.)	posed List of Routes Minibus taxi-type service		
7.1.1.1.	Dertig (Moretele Rural) (Origin), Mabopane (Pretoria Rural) (Destinatio BRCNWMAUT03(6204RB12062J10046497)From Dertig Taxi Rank th Moeka, Montle & Soutpan, Soshanguve to Mabopane Taxi Rank and ba	rough Mathibestad, Makapansta	ıd, Swartdam,

7.1.1.2.	<ol> <li>Moretele Taxi Rank (Origin), Blood Street Taxi Rank(Pretoria) (Destination) - BRCNWMAUTA15(60012210012C10195426)From Moretele Taxi Rank through Ga-Habedi , Dikebu,Lekgolo,Moema, Mmatlhoale, Norikie,swartdam, Moeka,Ratiepan,Motla, Soutpan, Soshanguve, Onderstepoort, Wonderboom into Paul Kruger street,Boommstreet,Andries street,vermeulen str, du Toits str, into Bloed taxi rank and back.</li> </ol>				
7.2.) Cui 7.2.1.)	rrent List of Route Minibus taxi-typ				
7.2.1.1.	BRCNWMAU	le Rural) (Origin), Mabopane (Pretoria Rural) (De I03(6204RB12062J10046497)From Dertig Taxi I & Soutpan, Soshanguve to Mabopane Taxi Rank	Rank through Mathibestad, Mak	kapanstad, Swartdam,	
1) AON	WN/A1884232)	Tau Jappie Sekhu 6802245817088		neng Section, Makapakstad, I, 0404 Makapanstad United Taxi	
4) LNW 6)	N/A109789	Additional Authority	5) 1 x 15 (Seatin Gazette Number:		7)
7.1.) Pro 7.1.1.)	posed List of Rout Minibus taxi-typ				
7.1.1.1.	Makapanstad ta Wonderboom, i	Moretele Rural) (Origin), Pretoria (Destination) - I ixi rank through Swartdamstad, Moeka, Ratjiepan into Paul Kruger street, Boom street, Andries street i rank and back.	e, Motla, Soutpan, Soshanguve,	, Onderstepoort,	
7.1.1.2.	7.1.1.2. Makapanstad (Moretele Rural) (Origin), Hammanskraal (Destination) - brcnwmauta14(62056O11007210047751)From Makapanstad taxi rank through Mathibastad, Dertig, Dan House, Bosplaas, Majaneng, Themba City, Jubilee Hospital, Kopanong to Hammanskraal taxi rank and back.				
/	rrent List of Route				
7.2.1.) 7.2.1.1.	Makapanstad ta Wonderboom, i	e service Moretele Rural) (Origin), Pretoria (Destination) - I ixi rank through Swartdamstad, Moeka, Ratjiepan into Paul Kruger street, Boom street, Andries stree i rank and back.	e, Motla, Soutpan, Soshanguve,	, Onderstepoort,	
1) AON	WN/A1884242)	Tau Jappie Sekhu 6802245817088		neng Section, Makapakstad, I, 0404 Makapanstad United Taxi	
4) LNW 6)	N/A130348	Additional Authority	5) 1 x 15 (Seatin Gazette Number:	ng)	7)
7.1.) Pro 7.1.1.)	posed List of Rout Minibus taxi-typ				
7.1.1.1.	BRCNWMAU	e Rural) (Origin), Mabopane (Pretoria Rural) (De T03(6204RB12062J10046497)From Dertig Taxi F & Soutpan, Soshanguve to Mabopane Taxi Rank	ank through Mathibestad, Mak	kapanstad, Swartdam,	
7.1.1.2.	7.1.1.2. Makapanstad (Moretele Rural) (Origin), Hammanskraal (Destination) - brenwmauta14(62056O11007210047751)From Makapanstad taxi rank through Mathibastad, Dertig, Dan House, Bosplaas, Majaneng, Themba City, Jubilee Hospital, Kopanong to Hammanskraal taxi rank and back.				
7.2.) Cur 7.2.1.)	rrent List of Route Minibus taxi-typ				
7.2.1.1.	Makapanstad (M Makapanstad ta	Moretele Rural) (Origin), Hammanskraal (Destina Ixi rank through Mathibastad, Dertig, Dan House, ammanskraal taxi rank and back.			

1) AONWN/A1885272) Matlaka	la Lena Moseswa 54102302600813)	1072 Bopalamo Stree 2680 Lekwatemane T	et, Utlwanang Location, Christiana, axi Association	
<ul><li>4) LNWN/A78506 Additional .</li><li>6)</li></ul>	Authority	5) 1 x 15 (Seating) Gazette Number:	NWNATGAZ00004 (09 Aug 2017)	
7.1.) Proposed List of Routes 7.1.1.) Minibus taxi-type service				
7.1.1.1. Christiana (Christiana) (Origin	ı), Johannesburg Taxi Rank (Destination) - )0Z310215390)From Crstiana taxi rank tu g taxi rank and back.	rn into N12 via Bloemhof Wol	maranstad Klersdorp	
7.1.1.2. Christiana (Origin), Pampiers Jankemdorp to Pampierstad	ad (Destination) - BRCNWLETETA013(6 and back.	100329100GI10217003)From (	Christaina taxi rank	
	NU (Christiana/Bloemhof Rural) (Destina 201BA00046975)From Christiana to Utlw			
<ul><li>7.2.) Current List of Routes</li><li>7.2.1.) Minibus taxi-type service</li></ul>				
	NU (Christiana/Bloemhof Rural) (Destina 201BA00046975)From Christiana to Utlw			
,,,	Madisha 5411055709087	Makapanstad United	MAKAPANSTAD, 0407 Taxi Association	
<ul><li>4) LNWN/A130041 Additional .</li><li>6)</li></ul>	Authority	5) 1 x 15 (Seating) Gazette Number:	NWNATGAZ00004 (09 Aug 2017)	
<ul><li>7.1.) Proposed List of Routes</li><li>7.1.1.) Minibus taxi-type service</li></ul>				
Makapanstad taxi rank throug	) (Origin), Pretoria (Destination) - BRCNW n Swartdamstad, Moeka, Ratjiepane, Motla er street, Boom street, Andries street, Verm	, Soutpan, Soshanguve, Onders	stepoort,	
BRCNWMAUTA15(6001221 Mmatlhoale, Norikie,swartdar	Blood Street Taxi Rank(Pretoria) (Destinat 0012C10195427)From Moretele Taxi Ranh n, Moeka,Ratiepan,Motla, Soutpan, Soshan Idries street,vermeulen str, du Toits str, into	t through Ga-Habedi ,Dikebu,I guve, Onderstepoort, Wonderb		
<ul><li>7.2.) Current List of Routes</li><li>7.2.1.) Minibus taxi-type service</li></ul>				
Makapanstad taxi rank throug	) (Origin), Pretoria (Destination) - BRCNW n Swartdamstad, Moeka, Ratjiepane, Motla r street, Boom street, Andries street, Vermo.	, Soutpan, Soshanguve, Onders	stepoort,	
, , ,	Irene Makoloi 6304121163083	Association	Taung, 8580 Redirile Taxi	
4)LNWN/A26978Amendmen6)	of Koute	5) 1 x 15 (Seating) Gazette Number:	NWNATGAZ00004 (09 Aug 2017)	
<ul><li>7.1.) Proposed List of Routes</li><li>7.1.1.) Minibus taxi-type service</li></ul>				
	er Taung Rural) (Origin), Taung Station (G 209T000044912)1.1 From Magogong Vill			
1.2 From Magogong village T	axi Rank at Modutung, Diplankeng,			

Gamoduana, Maphoitsile village to Taung Taxi Rank and back.

- 1.3 From Magogong village Taxi Rank at Maphoitsi,Gamoduana, Modutung, Diplankeng village to Hartswater Taxi Rank and back with the same route.
- 7.1.1.2. Magogong (Greater Taung Rural) (Origin), Hartswater (Hartswater) (Destination) -BRCNWRTA017(6201R89201R510049798)From Magogong village, Maphoitsile, Modutung to Hartswater and back.
- 7.1.1.3. Magogong (Greater Taung Rural) (Origin), Rustenburg Taxi Rank(Rustenburg) (Destination) -BRCNWREDI25(6201R86000YJ10217327)From Magogong village Maphoitsile turn right join N18 Tsung ,Vryburg,Derlareyville,Sannieshof,Lictenburg,Koster to Rustenburg taxi rank and back.
- 7.1.1.4. Maphoitsile (Greater Taung Rural) (Origin), JOHANNESBURG PARK CITY MAIN TAXI RANK (Destination) -BRCNWREDI29(6201RB1001S010217946)From Maphoitsile,Magogong village turn left join N18 turn left over the bridge to christiana join N12 through Bloemhof,Wolmaranstad Klersdorp,Pochefstroom to Johannesburg Park Station taxi rank and back.

#### 7.2.) Current List of Routes

#### 7.2.1.) Minibus taxi-type service

- 7.2.1.1. Magogong-Diplankeng (Greater Taung Rural) (Origin), Taung Station (Greater Taung Rural) (Destination) -BRCNWREDITA01(6201R76209T000044912)1.1 From Magogong Village to Taung Taxi Rank and back.
  - 1.2 From Magogong village Taxi Rank at Modutung, Diplankeng, Gamoduana, Maphoitsile village to Taung Taxi Rank and back.
  - 1.3 From Magogong village Taxi Rank at Maphoitsi,Gamoduana, Modutung, Diplankeng village to Hartswater Taxi Rank and back with the same route.

#### 1) AONWN/A1888042) TP MANYE 5605115466089

4) LNWN/A21970 Additional Authority

3) 5180 MABALANE STR, KAGISO 2, KAGISO, 1754 Brits Local & Long Distance Taxi Operators
5) 1 x 22 (Seating) Gazette Number: NWNATGAZ00004 (09 Aug 2017)

#### 7.1.) Proposed List of Routes

6)

- 7.1.1.) Minibus taxi-type service
- 7.1.1.1. Brits Taxi Rank (Origin), MALAMULELE TAXI RANK (Destination) -BRCNWBLALDTO014(6000Z85001CW10204239)From Brits main taxi rank, join (R511), turn into R566 to Rosslyn R101, Hammanskraal, Pienaars rivier, Bele-bela, Modimolle,Mookgopong, Mokopane, polokwane taxi rank, join N1 to Mathoks, turn into R587, via Elim turn into Makhado via Thoho-ya-ndou to Malamulele taxi rank and back.

#### alternative

from Brits main taxi rank (R511) into R566 toward Rosslyn join N1 to Polokwane taxi rank, proceed to R81 to Dikgale, Sekgopo, moeketsi, Maphalla, Belleville to Giyane to Malamulele taxi rank and back.

7.1.1.2. Brits (Brits) (Origin), Krugersdorp (Destination) - BRCNWBLADTO04(6205P71100B410046600)From Brits Main taxi rank to Krugersdorp through Crocodile street, Hendrick Verwoerd, R566,R11,Silkaatsnek,Mount Amanzi,Damdoryn,Cosmos,Sangiro,Magaliespark,Skeerpoort,Hartebeeshoek,Gamajamela,Shumburg,Steyns Chicken farm,Skotipola,Hekpoort,De-Box,Cyara,Hekpoort West,Hadeco flowers,Mogalegate,Festive,Halfway,Kromdraai,Oaktree,Sterkfontein,Munseville,Robert Broom,Fountain street,Krugersdorp station,Krugersdorp taxi rank and back.

7.1.1.3. Brits (Origin), Pretoria (Destination) - BRCNWBLALDTO012(6100251100HM10049708)From Brits main taxi rank or Hyper Drank through R511,R514,Van der Hoff road,Boom street,Prinsloo streeet,Bloed street proceed to Bazaar taxi rank and back. ALTERNATIVE:

From Brits main taxi rank or Hyper Drank taxi rank through R511,proceed to street to Pelindaba,R104,Bosman street,Vermeulen street,Van der Waldt street,Bloed street to Bazzar taxi rank and back. ALTERNATIVE: Through R511, turn left into N4,Pelindaba plaza,Struben street,Rebecca street,Staat Aritilery road,M1,Asiatic Bazaar

street into Bazaar taxi rank and back. ALTERNATIVE: Through Hendrik Verwoerd,R511,R513,into M17,R80,Dr DF Malan into Bazaar street to Bazzar taxi rank and back. ALTERNATIVE: Through R511,Dekroon, R566,M17,into Van Der Hof street,Bazaar taxi rank,to Boom Street,Prinsloo street,Bloed street,to Bazaar taxi rank and back.

#### 7.2.) Current List of Routes

7.2.1.) Minibus taxi-type service

7.2.1.1. Brits (Brits) (Origin), Krugersdorp (Destination) - BRCNWBLADTO04(6205P71100B410046600)From Brits Main taxi rank to Krugersdorp through Crocodile street, Hendrick Verwoerd, R566,R11,Silkaatsnek,Mount Amanzi,Damdoryn,Cosmos,Sangiro,Magaliespark,Skeerpoort,Hartebeeshoek,Gamajamela,Shumburg,Steyns Chicken farm,Skotipola,Hekpoort,De-Box,Cyara,Hekpoort West,Hadeco flowers,Mogalegate,Festive,Halfway,Kromdraai,Oaktree,Sterkfontein,Munseville,Robert Broom,Fountain street,Krugersdorp station,Krugersdorp taxi rank and back.

7.2.1.2. Brits (Origin), Pretoria (Destination) - BRCNWBLALDTO012(6100251100HM10049708)From Brits main taxi rank or Hyper Drank through R511,R514,Van der Hoff road,Boom street,Prinsloo streeet,Bloed street proceed to Bazaar taxi rank and back.

ALTERNATIVE:

From Brits main taxi rank or Hyper Drank taxi rank through R511,proceed to street to Pelindaba,R104,Bosman street,Vermeulen street,Van der Waldt street,Bloed street to Bazzar taxi rank and back. ALTERNATIVE:

Through R511, turn left into N4,Pelindaba plaza,Struben street,Rebecca street,Staat Aritilery road,M1,Asiatic Bazaar street into Bazaar taxi rank and back.

ALTERNATIVE:

Through Hendrik Verwoerd,R511,R513,into M17,R80,Dr DF Malan into Bazaar street to Bazzar taxi rank and back. ALTERNATIVE:

Through R511,Dekroon, R566,M17,into Van Der Hof street,Bazaar taxi rank,to Boom Street,Prinsloo street,Bloed street,to Bazaar taxi rank and back.

- 1) AONWN/A1888782) Ernest Makhubela 5209205571088
- 4) LNWN/A19243 Replacement of Vehicle

3) P.O. Box 2991, BRITS, BRITS, 0250 Brits Local & Long Distance Taxi Operators
5) 1 x 22 (Seating) Gazette Number: NWNATGAZ00004 (09 Aug 2017)

 2324 ZONE 7, GARANKUWA, PRETORIA, 0208 Mothutlung Hoekfontein And Dist Taxi Association

NWNATGAZ00004 (09 Aug 2017)

5) 1 x 14 (Seating)

Gazette Number:

7.1.) Proposed List of Routes

6)

7.1.1.) Minibus taxi-type service

7.1.1.1 Brits (Origin), Pretoria (Destination) - BRCNWBLALDTO012(6100251100HM10049708)From Brits main taxi rank or Hyper Drank through R511,R514,Van der Hoff road,Boom street,Prinsloo street,Bloed street proceed to Bazaar taxi rank and back. ALTERNATIVE: From Brits main taxi rank or Hyper Drank taxi rank through R511,proceed to street to Pelindaba,R104,Bosman street,Vermeulen street,Van der Waldt street,Bloed street to Bazzar taxi rank and back. ALTERNATIVE:

Through R511, turn left into N4, Pelindaba plaza, Struben street, Rebecca street, Staat Aritilery road, M1, Asiatic Bazaar street into Bazaar taxi rank and back.

ALTERNATIVE:

Through Hendrik Verwoerd,R511,R513,into M17,R80,Dr DF Malan into Bazaar street to Bazzar taxi rank and back. ALTERNATIVE:

Through R511,Dekroon, R566,M17,into Van Der Hof street,Bazaar taxi rank,to Boom Street,Prinsloo street,Bloed street,to Bazaar taxi rank and back.

1) AONWN/A	1890182)	MJ Hamese 4805165746080	
------------	----------	-------------------------	--

4) LNWN/A94043 Additional Authority

6)

- 7.1.) Proposed List of Routes
- 7.1.1.) Minibus taxi-type service
- 7.1.1.1 Hoekfontein (Hoekfontein) (Origin), Brits (Destination) BRCNWMOHDTA01(6000MN61002500046557)From Hoekfontein taxi rank through Ben store, Damonsville fourays stop abatour Industrial site to Brits taxi rank and back.
- 7.1.1.2. Mothutlung (Brits) (Origin), Ga-Rankuwa Zone15 (Ga Rankuwa) (Destination) -

6)

4)

6)

BRCNWMOHDTA02(6205PA12062610046905)From Mothotlung Taxi Rank through Hoekfontein Jealousdown turn left to Kgwara road to Pilane street, Zone 1 to George Mokhari Hospital and back. ALTERNATIVE: Mothotlung taxi rank through jealousdown into Kgwara, Zone 16, LM Mangope road, YMCA, Molotlegi Road to George Mokhari hospital and back. ALTERNATIVE: Mothotlung taxi rank turn left into Kwgara road through Sakkies to George Mokhari hospital and back. 7.2.) Current List of Routes 7.2.1.) Minibus taxi-type service Hoekfontein (Hoekfontein) (Origin), Brits (Destination) - BRCNWMOHDTA01(6000MN61002500046557)From 7211 Hoekfontein taxi rank through Ben store, Damonsville fourays stop abatour Industrial site to Brits taxi rank and back. 1) AONWN/A1891842) 3) 492 Tselakgopo str, Christiana, Christiana, 2680 Mosimanegape Bernett Blood 7509145374081 Lekwatemane Taxi Association 5) 1 x 15 (Seating) 4) LNWN/A43425 Additional Authority Gazette Number: NWNATGAZ00004 (09 Aug 2017) 7.1.) Proposed List of Routes 7.1.1.) Minibus taxi-type service 7.1.1.1. Christiana (Christiana) (Origin), Johannesburg Taxi Rank (Destination) -BRCNWLETETA(6201B71000Z310215390)From Crstiana taxi rank turn into N12 via Bloemhof Wolmaranstad Klersdorp Pochefstroom to Johannesburg taxi rank and back. Molelema (Greater Taung Rural) (Origin), Klerksdorp (Destination) - BRCNWLETETA08(6201V061009S10166433)From 7.1.1.2. Thari Idi Supermarket Molelema village, District Taung to Klerksdorp taxi rank and back. Christiana (Origin), Christiana NU (Christiana/Bloemhof Rural) (Destination) -7113 BRCNWLETETA04(6100326201BA00046975)From Christiana to Utlwanang and back. 7.2.) Current List of Routes Minibus taxi-type service 7.2.1.) 7.2.1.1. Molelema (Greater Taung Rural) (Origin), Klerksdorp (Destination) - BRCNWLETETA08(6201V061009S10166433)From Thari Idi Supermarket Molelema village, District Taung to Klerksdorp taxi rank and back. 1) AONWN/A1895912) JOHANNES ABUNI MATLOU 3) P O BOX 2050, SUPINGSTAD, SUPINGSTAD, 2886 6903025853085 New OL 5) 1 x 13 (Seating) not available Gazette Number: NWNATGAZ00004 (09 Aug 2017) 7.1.) Proposed List of Routes 7.1.1.) Charter service 7.1.1.1. Supingstad (Zeerust Rural) (Origin), Supingstad (Zeerust Rural) (Destination) -BRCNWCHARMATLOU(1201F81201F800256089)FROM 149A BOSHIBIDUNG SECTION SUPINGSTAD TO ALL PROVINCES WITHIN THE REPUBLIC OF SOUTH AFRICA. THE CONVEYANCE OF SUCH PARTY MAY BE UNDERTAKEN TO AND FROM JOURNEY AS A UNIT ATTENDING WEDDINGS, RELIGIOUS GATHERING, FUNERALS, SPORTS, PICNIC OR ANY SIMILAR ORGANISED ENTERTAINMENT OR RECREATION.

1)	AONWN/A1897732)	Alphons Kurata Makhoba 77061659100893)	3B Boiketlong Estates	3B Boiketlong Estates, Unit 3, Mmabatho, 2735	
			Bophirima Long and	Local Distance Taxi Association	
4)	LNWN/A10831	Additional Authority	5) 1 x 15 (Seating)		
6)			Gazette Number:	NWNATGAZ00004 (09 Aug 2017)	

7.1.) Proposed List of Routes

7.1.1.) Minibus taxi-type service

Bradford park taxi rank (Origin), Durban Metro (Destination) - BRCNWBOLLDTA90(60024Y21004R10207394)From 7.1.1.1.

Mahikeng Bradford Park taxi rank in Mahikeng, proceed to R503 Lichtenburg through Coligny, via Klerksdorp, proceed to R76 Kroonstad through Bethlehem, N3 Harrismith, Pietermaritzburg to Durban and back.

- 7.1.1.2. Bradford park taxi rank (Origin), polokwane (Destination) BRCNWBOLLDTA91(60024Y5100P710207395)From Mahikeng Bradford Park Taxi rank into Mandela Drive, turn left into R49, oTTOSHOOP, join N4 through Zeerust, proceed through Swartruggens through Rustenburg, proceed to R566 through Rosslyn to Warmbad or Modimolle,Mokgopong, Mokopane, Polokwane (Moria)and back with the same route.
- 7.1.1.3. Mafikeng Rural (Origin), Signal Hill (Mmabatho) (Destination) BRCNWBOLLDTA002(6100CG62052900042350)From station road mafikeng next to shoprite store.Proceed and turn right to mandela drive and proceed to signall hill,lonely park.from lonely park you load off back along quickly street at golfview in mafikeng and pass through mandela drive to station road at mafikeng where you off load and load back
- 7.2.) Current List of Routes
- 7.2.1.) Minibus taxi-type service
- 7.2.1.1. Mafikeng Rural (Origin), Signal Hill (Mmabatho) (Destination) BRCNWBOLLDTA002(6100CG62052900042350)From station road mafikeng next to shoprite store.Proceed and turn right to mandela drive and proceed to signall hill,lonely park.from lonely park you load off back along quickly street at golfview in mafikeng and pass through mandela drive to station road at mafikeng where you off load and load back

<ol> <li>AON</li> <li>not av</li> </ol>	WN/A1898932) James Tebele Mogale 5301045845085 railable New OL	<ol> <li>P/Box 240, Ganye</li> <li>1 x 13 (Seating)</li> </ol>	sa, Ganyesa, 8613 RAS NUMBER
6)		Gazette Number:	NWNATGAZ00004 (09 Aug 2017)
7.1.) Pro 7.1.1.)	posed List of Routes Minibus taxi-type service		
7.1.1.1.	Vryburg (Origin), Ganyesa (Kagisano Rural) (Destination) - BRCNV Taxi rank, vry street, Moffat Str proceed to Market Street, Molopo St same route.		
7.1.1.2.	Vryburg (Origin), Vryburg (Destination) - BRCNWNAMTA129(610 Vry street, left into De kok street till military base, turn right and left Extension 25 and 28 and back.	,	5 6

- 7.1.1.3. Vryburg Town Rank(Vryburg) (Origin), RANDFONTEIN MAIN TAXI RANK (Destination) BRCNW NAMTA001(6000Z51001G510191292)From Vryburg taxi rank through Delareyville, Sannieshof, Biesiesvlei, Coligny, Ventersdorp, Brandvlei to Randfontein taxi rank and back.
- 1) AONWN/A1898982)
   Gladstone Mlungisi Yanta 50060157690883)
   172 Boitumelo Street, CHRISTIANA, CHRISTIANA, CHRISTIANA, 2680 Lekwatemane Taxi Association

   4) not available
   New OL
   5) 1 x 13 (Seating)

   6)
   Gazette Number:
   NWNATGAZ00004 (09 Aug 2017)

7.1.) Proposed List of Routes

7.1.) Proposed List of Routes

7.1.1.) Minibus taxi-type service

- 7.1.1.1. Boitumelong (Christiana/Bloemhof Rural) (Origin), Bloemhof (Destination) -BRCNWLETETA06(620AHI61001H00052699)1. From Boitumelong to Bloemhof Taxi Rank and back. 2. From Bleomhof, Wolmaranstad, Klerksdorp Taxi Rank and back. 3. From Bloemhof, Wolmaranstad, Klerksdorp, Stilfontein, Potchefstroom to Johannesburg Taxi Rank and back. 4. From Bloemhof Taxi Rank to Kimberly via Christiana, Warrenton and back with the same route.
- 7.1.1.2. Christiana (Origin), Christiana NU (Christiana/Bloemhof Rural) (Destination) -BRCNWLETETA04(6100326201BA00046975)From Christiana to Utlwanang and back.
- 1) AONWN/A1899282) Matlala David Lenkopane 54042953530893)

4) LNWN/A5611 Replacement of Vehicle

6)

P.O.Box 2439, Vryburg, Vryburg, 8600 RAS NUMBER 5) 1 x 22 (Seating) Gazette Number: NWNATGAZ00004 (09 Aug 2017)

No. 41174 **317** 

Minibus taxi-type service

7.1.1.)

7.1.1.1.	Vryburg Town Rank(Vryburg) (Origin), Tlakgameng (Kagisano Rural) (Destination) - BRCNWVTA018(6000Z562015U10155025)From Vryburg taxi rank to Tlaakgameng and back.				
7.1.1.2.	Vryburg (Origin), Morokweng (Kagisano Rural) (Destination) - BRCNWVTA04(6100M062015K10045015)From Vryburg Taxi Rank, Vry Street,Moffat Street,Market Street, Molopo Street through Ganyesa(R314) to Morokweng and Back .				
7.1.1.3.	Vryburg Taxi R	i), Johannesburg North (Roodepoort) (Destination) - BRC ank Vry Street, Moffat Street, turn right to Market Street, s chestroom to Johannesburg and back.			
1) AON	WN/A1900202)	THABO MOTSHWAEDI 73122559900893)	BOX 2439, VRYBU NUMBER	JRG, VRYBURG, 8600 RAS	
4) LNW 6)	N/A132091	Additional Authority	5) 1 x 15 (Seating) Gazette Number:	NWNATGAZ00004 (09 Aug 2017)	
7.1.) Pro 7.1.1.)	posed List of Rout Minibus taxi-type				
7.1.1.1.		I), Vryburg (Destination) - BRCNWNAMTA129(6100M0 nto De kok street till military base, turn right and left betw d 28 and back.			
7.1.1.2.	Vryburg Town I taxi rank to Pret	Rank(Vryburg) (Origin), Pretoria (Destination) - BRCNV oria and back	FA019(6000Z51100HM1015	4880)From Vryburg	
7.1.1.3.	Vryburg Town I BRCNWVTA01	Rank(Vryburg) (Origin), Tlakgameng (Kagisano Rural) (I 18(6000Z562015U10155025)From Vryburg taxi rank to T	Destination) - 'laakgameng and back.		
7.2.1.) 7.2.1.1.		), Vryburg (Destination) - BRCNWNAMTA129(6100M0 nto De kok street till military base, turn right and left betw			
1) AON	WN/A1904122)	Sello Johannes Motabogi 70111163720873)	P O Box 103, Taung Association	g, Taung, 8580 Redirile Taxi	
4) LNW 6)	N/A125365	Additional Authority	5) 1 x 16 (Seating) Gazette Number:	NWNATGAZ00004 (09 Aug 2017)	
/	posed List of Rout Minibus taxi-type				
7.1.1.1.	BRCNWRTA09 1.1 From Shalen Kgomotso, S	r Taung Rural) (Origin), Taung Station (Greater Taung Ru 2(6201S96209T000044973) 1g Village, Madipelesa Rietfontein,Mmamutla, Seoding, Sekhing turn right into Kolong street turn 1pierstad Taxi Rank and back.	ıral) (Destination) -		
		ng Village Madipelesa, Mmamutla through Barkley aberley and back.			
		ng Village, Madipelesa, Gataote, Mmamutla,Majeng, via Jankempdorp, Hartswater to Taung Taxi Rank			
		elesa Taxi Rank to Shaleng, Rietfontein,Seoding, Jankempdorp Taxi Rank and back.			
7.1.1.2.	BRCNWREDI2 road turn right	eater Taung Rural) (Origin), JOHANNESBURG PARK C 0(6201S81001S010217319)From Madipelesa taxi rank join N18 turn over the bridge christiana join N12 throu to Johannesburg Park Station taxi rank and back.	turn right into Kolong street	et join Pietstrydom	

7113 Madipelesa (Greater Taung Rural) (Origin), Rustenburg Taxi Rank(Rustenburg) (Destination) -BRCNWEEDI22(6201S86000Y)10217324)From Matipelesa taxi rank turn right into Kolong street join Pietstrydom road turn left join N18 under the bridge through Taung ,Vryburg,Derlareyville Sannishof,Lichtenburg ,Koster to Rustenburg taxi rank and back 7.2.) Current List of Routes 7.2.1.) Minibus taxi-type service Shaleng (Greater Taung Rural) (Origin), Taung Station (Greater Taung Rural) (Destination) - BRCNWRTA09(6201S96209T000044973) 7.2.1.1. From Shaleng Village, Madipelesa Rietfontein, Mmamutla, Kgomotso, Seoding, Sekhing turn right into Kolong street turn left into Pampierstad Taxi Rank and back. 1.2 From Shaleng Village Madipelesa, Mmamutla through Barkley West to Kimberley and back. 1.3 From Shaleng Village, Madipelesa, Gataote, Mmamutla, Majeng, Warrenton, via Jankempdorp, Hartswater to Taung Taxi Rank and back. 1.4 From Madipelesa Taxi Rank to Shaleng, Rietfontein, Seoding, Ganspan to Jankempdorp Taxi Rank and back AONWN/A1904762) E.T MOKOATSI 8709135389086 3) 5620 DELLOI STREET, BENONI, EKURHULENI, 1852 1) 4) not available New OL 5) 1 x 13 (Seating) 6) Gazette Number: NWNATGAZ00004 (09 Aug 2017) 7.1.) Proposed List of Routes 7.1.1.) Charter service Vryburg (Vryburg) (Origin), Vryburg (Vryburg) (Destination) -BRCNWCHATER0587(62015Y62015Y00239956)CONVEYENCE OF CHATER FROM VRYBURG TO ALL PROVINCES 7.1.1.1 IN THE REPUBLIC OF SOUTH AFRICA. 1) AONWN/A1906602) Derek Cross 8008105635085 3) Box 1201, Mahikeng, Mahikeng, 2745 Tswaing United Taxi 5) 1 x 15 (Seating) 4) LNWN/A134587 Additional Authority Gazette Number: NWNATGAZ00004 (09 Aug 2017) 6) 7.1.) Proposed List of Routes 7.1.1.) Minibus taxi-type service 7.1.1.1 Delareyville Taxi Rank(Delareyville) (Origin), Rustenburg Taxi Rank(Rustenburg) (Destination) -BRCNWTUTA24(6000YW6000YJ10197323)From Delareyville Taxi Rank via Sannieshof, Biesvlei, join R52 through Lichtenburg, Koster to Rustenburg Taxi Rank and back. 7.1.1.2. Delareyville (Delareyville) (Origin), Mafikeng Rural (Destination) - BRCNWTUTA02(6201CP6100CG10042899)From Delareyville taxi rank through Geysdorp, Middleton b,c through Khunwana/ Kraaipan passes through Gold reef Mine join Vryburg and Mafikeng tarred road and proceed straight along Mafikeng robots to Bradford taxi rank off load and load return back with the same Delareyville (Delareyville) (Origin), Randfontein (Destination) - BRCNWTUTA07(6201CP1100HV10042904)From 7.1.1.3. Delareyville taxi rank joined route P34/4 to Biesiesvlei and join D433 then join D147 Coligny joined R47, to Ranfontein Taxi Rank and back. 7.2.) Current List of Routes 7.2.1.) Minibus taxi-type service 7.2.1.1 Delareyville (Delareyville) (Origin), Mafikeng Rural (Destination) - BRCNWTUTA02(6201CP6100CG10042899)From Delareyville taxi rank through Geysdorp, Middleton b,c through Khunwana/ Kraaipan passes through Gold reef Mine join Vryburg and Mafikeng tarred road and proceed straight along Mafikeng robots to Bradford taxi rank off load and load return back with the same . (ngobi taxi association) : lebotloane to bela - bela from lebotloane taxi rank through little, tlholwe, bollantlokwe, slagboom, mmukubyane, transactie, ngobi, jambo, r516, bham bazaar to bela- bela and back alternative from lebotloane taxi rank through little, tlholwe, mmukubyane, slagboom, transactie, ngobi, jambo, r516, bham bazaar to bela- bela and back. (lekwa teemane taxi association ): Boemhof to hoopstad From Bloemhof taxi rank to Hoopstad taxi rank and back

1) AONWN/A1022322) Zibilon Sefati Sekwele 6305205949081

 PO Box 2126, Letlhabile, Letlhabile, 0264 Letlhabile Brits United Local & Long Distance Taxi Association

4) LNWN 6)	/A65252	Additional Authority		5) 1 x 15 (Seating) Gazette Number:	Nwnatgaz00003 (26 Apr 2017)	
	<ul><li>7.1.) Proposed List of Routes</li><li>7.1.1.) Minibus taxi-type service</li></ul>					
7.1.1.1.						
7.1.1.2.		) (Origin), Erasmusrand (Pretoria) (Destinati ınk through Oskraal, Kgabalatsane, Hebron, k.				
	ent List of Routes Minibus taxi-type	service				
7.2.1.1.		) (Origin), Erasmusrand (Pretoria) (Destinati ınk through Oskraal, Kgabalatsane, Hebron, k.				
1) AONW	/N/A1438932)	Alpheus Mphula Mashao 5901017069	00833)		pile, Letlhabile, 0264 Letlhabile Long Distance Taxi Association	
4) LNWN 6)	/A8490	Additional Authority		5) 1 x 16 (Seating) Gazette Number:	Nwnatgaz00003 (26 Apr 2017)	
	osed List of Route Minibus taxi-type					
7.1.1.1.						
7.1.1.2.	through Mamoga	) (Origin), Brits (Destination) - BRCNWLT aleskraal, Landbou KleinfonteinSchool,Klein s Industrial site until Brits taxi rank and bacl	nfontein, Rashooj			
7.1.1.3.	bus taxi rank to l	gin), Mabopane (Pretoria Rural) (Destinatio Mabopane station rank through R566, De Wi ck B,C, Lebanon and Beirut to Mabopane sta	ildt, Ramogodi, Z	Lone 4,16,Leah Mangope h	ighway, Hebron,	
· · · ·	ent List of Routes Minibus taxi-type	service				
7.2.1.1.	Brits (Brits) (Ori bus taxi rank to 1	gin), Mabopane (Pretoria Rural) (Destinatio Mabopane station rank through R566, De Wa ck B,C, Lebanon and Beirut to Mabopane sta	ildt, Ramogodi, Z	Cone 4,16,Leah Mangope h	ighway, Hebron,	
7.2.1.2.	through Mamoga	) (Origin), Brits (Destination) - BRCNWLT aleskraal, Landbou KleinfonteinSchool,Klein s Industrial site until Brits taxi rank and bacl	nfontein, Rashoop			
1) AONW	/N/A1649822)	CYPRIAN MADODA ZONDO		3) 32 STATION PLACE	E, ELLATON, KLERKSDORP, 2471	
<ol> <li>4) not ava</li> <li>6)</li> </ol>	ilable	6704255538085 New OL		5) 1 x 15 (Seating) Gazette Number:	Nwnatgaz00003 (26 Apr 2017)	
7.1.) Proposed List of Routes 7.1.1.) Charter service						
,,						

2

7.1.1.1. Klerksdorp (Orkney) (Origin), Klerksdorp (Orkney) (Destination) - BRCNWCHATTER01(62017A62017A00208916) The conveyance of organised groups from all points within the North West province to all points within the RSA borders. The conveyance for such groups may only be undertaken if a group undertakes the forward and return journey as a unit with the soul mutual purpose of attending one of the following:-> Wedding > Funeral > Religious gathering > Sports or any similar kind of organised entertainment 1) AONWN/A1649832) CYPRIAN MADODA ZONDO 3) 32 STATION PLACE, ELLATON, KLERKSDORP, 2471 6704255538085 5) 1 x 13 (Seating) 4) not available New OL Nwnatgaz00003 (26 Apr 2017) Gazette Number: 6) 7.1.) Proposed List of Routes 7.1.1.) Charter service 7.1.1.1. Klerksdorp (Orkney) (Origin), Klerksdorp (Orkney) (Destination) - BRCNWCHATTER01(62017A62017A00208916)The conveyance of organised groups from all points within the North West province to all points within the RSA borders. The conveyance for such groups may only be undertaken if a group undertakes the forward and return journey as a unit with the soul mutual purpose of attending one of the following:-> Wedding > Funeral > Religious gathering > Sports or any similar kind of organised entertainment 1) AONWN/A1652882) Hendrik Kgangetsile Tloboro 3) 22 Teengs Street, Neserhof, Klerksdorp, 2571 5703115855086 4) not available New OL 5) 1 x 13 (Seating) 6) Gazette Number: Nwnatgaz00003 (26 Apr 2017) 7.1.) Proposed List of Routes 7.1.1.) Charter service 7.1.1.1. Klerksdorp (Orkney) (Origin), Klerksdorp (Orkney) (Destination) - BRCNWCHATTER01(62017A62017A00208916) The conveyance of organised groups from all points within the North West province to all points within the RSA borders. The conveyance for such groups may only be undertaken if a group undertakes the forward and return journey as a unit with the soul mutual purpose of attending one of the following:-> Wedding > Funeral > Religious gathering > Sports or any similar kind of organised entertainment 1) AONWN/A1670042) 19470 EXT 19, JOUBERTON, KLERKSDORP, 2574 Nonyameko Eunice Nolukhanyiso Mcimeli3) 6409180315084 4) not available New OL 5) 1 x 15 (Seating) Nwnatgaz00003 (26 Apr 2017) 6) Gazette Number: 7.1.) Proposed List of Routes 7.1.1.) Charter service Jouberton (Klerksdorp) (Origin), Jouberton (Klerksdorp) (Destination) -7.1.1.1. BRCNWCHATTER04(62017662017600224553)The conveyance of organised groups from all points within the North West province to all points within the RSA borders. The conveyance for such groups may only be undertaken if a group undertakes the forward and return journey as a unit with the soul mutual purpose of attending one of the following:-> Wedding > Funeral > Religious gathering > Sports or any similar kind of organised entertainment

3) Box 2190, Hartswater, HARTSWATER, 8570 Redirile

Nwnatgaz00003 (26 Apr 2017)

Taxi Association

5) 1 x 22 (Seating)

Gazette Number:

- 1) AONWN/A1689682) Thapelo Erens Seeco 8510095737086
- 4) LNWN/A22530 Additional Authority
- 6)

7.1.) Proposed List of Routes

- 7.1.1.) Minibus taxi-type service
- 7.1.1.1. Shaleng (Greater Taung Rural) (Origin), Taung Station (Greater Taung Rural) (Destination) -
  - BRCNWRTA09(6201S96209T000044973)
    - 1.1 From Shaleng Village, Madipelesa Rietfontein, Mmamutla, Kgomotso, Seoding, Sekhing turn right into Kolong street turn left into Pampierstad Taxi Rank and back.
    - 1.2 From Shaleng Village Madipelesa, Mmamutla through Barkley West to Kimberley and back.
    - 1.3 From Shaleng Village, Madipelesa, Gataote, Mmamutla, Majeng, Warrenton, via Jankempdorp, Hartswater to Taung Taxi Rank and back.
    - 1.4 From Madipelesa Taxi Rank to Shaleng, Rietfontein, Seoding, Ganspan to Jankempdorp Taxi Rank and back.
- 7.1.1.2. Madipelesa (Greater Taung Rural) (Origin), JOHANNESBURG PARK CITY MAIN TAXI RANK (Destination) -BRCNWREDI20(6201S81001S010217319)From Madipelesa taxi rank turn right into Kolong street join Pietstrydom road turn right join N18 turn over the bridge christiana join N12 through Bloemhof, Wolmaranstad ,Klerksdorp Pochefstroom to Johannesburg Park Station taxi rank and back.
- 7.1.1.3. Madipelesa (Greater Taung Rural) (Origin), Rustenburg Taxi Rank(Rustenburg) (Destination) -BRCNWREDI22(6201S86000YJ10217324)From Madipelesa taxi rank turn right into Kolong street join Pietstrydom road turn left join N18 under the bridge through Taung ,Vryburg,Derlareyville Sannishof,Lichtenburg ,Koster to Rustenburg taxi rank and back
- 7.2.) Current List of Routes
- 7.2.1.) Minibus taxi-type service
- 7.2.1.1. Shaleng (Greater Taung Rural) (Origin), Taung Station (Greater Taung Rural) (Destination) -BRCNWRTA09(6201S96209T000044973)
   1.1 From Shaleng Village, Madipelesa Rietfontein, Mmamutla,
  - Kgomotso, Seoding, Sekhing turn right into Kolong street turn left into Pampierstad Taxi Rank and back.
  - From Shaleng Village Madipelesa, Mmamutla through Barkley West to Kimberley and back.
  - 1.3 From Shaleng Village, Madipelesa, Gataote, Mmamutla, Majeng, Warrenton, via Jankempdorp, Hartswater to Taung Taxi Rank and back.
  - 1.4 From Madipelesa Taxi Rank to Shaleng, Rietfontein, Seoding, Ganspan to Jankempdorp Taxi Rank and back.

1)	AONWN/A1697472)	JULIUSHOFFNEY KRUGER 6004155029081	<ol> <li>59 UITSIG STR, MI 2570</li> </ol>	EDERPARK, POTCHEFSTROOM,
4) 6)	not available	New OL	5) 1 x 15 (Seating) Gazette Number:	Nwnatgaz00003 (26 Apr 2017)

7.1.) Proposed List of Routes

7.1.1.) Charter service

7.1.1.1. Potchefstroom (Potchefstroom) (Origin), Potchefstroom (Potchefstroom) (Destination) -BRCNWCHATTERPOT02(62014562014500216833)The conveyance of organised groups from all points within the North West Province to all points within the RSA Borders.

The conveyance of such groups may only be undertaken if a group undertakes the forward and return journey as a unit with the soul mutual purpose of attending one of the following :-> Wedding > Funeral > Religious gathering > Sports or any similar kind of organised entertainment 1) AONWN/A1698112) JULIUSHOFFNEY KRUGER 3) 59 UITSIG STR, MIEDERPARK, POTCHEFSTROOM, 6004155029081 2570 5) 1 x 15 (Seating) not available New OL Gazette Number: Nwnatgaz00003 (26 Apr 2017) 7.1.) Proposed List of Routes Charter service 7.1.1.) Potchefstroom (Potchefstroom) (Origin), Potchefstroom (Potchefstroom) (Destination) -7.1.1.1. BRCNWCHATTER03(62014562014500209041)The conveyance of organised groups from all points within the North West province to all points within the RSA borders. The conveyance for such groups may only be undertaken if a group undertakes the forward and return journey as a unit with the soul mutual purpose of attending one of the following: > Wedding > Funeral > Religious gathering > Sports or any similar kind of organised entertainment 1) AONWN/A1705132) ISAAC FREDERICK APPELS 3) 11 GEORGE STR, ALABAMA, KLERKSDORP, 2571 5105225132085 5) 1 x 15 (Seating) not available New OL Gazette Number: Nwnatgaz00003 (26 Apr 2017) 7.1.) Proposed List of Routes 7.1.1.) Charter service 7.1.1.1. Alabama (Klerksdorp) (Origin), Alabama (Klerksdorp) (Destination) -BRCNWALCHATTER01(62017562017500237733)The conveyance of passengers and their personal effects on pre-arranged trips from pick up points within the North West Province to places within the RSA and return 3) 11 GEORGE STR, ALABAMA, KLERKSDORP, 2571 1) AONWN/A1705142) ISAAC FREDERICK APPELS 5105225132085 not available New OL 5) 1 x 15 (Seating) Gazette Number: Nwnatgaz00003 (26 Apr 2017) 7.1.) Proposed List of Routes 7.1.1.) Charter service 7.1.1.1. Alabama (Klerksdorp) (Origin), Alabama (Klerksdorp) (Destination) -BRCNWALCHATTER01(62017562017500237733)The conveyance of passengers and their personal effects on pre-arranged trips from pick up points within the North West Province to places within the RSA and return 1) AONWN/A1706132) Prince Mooketsi Pitso 6912265361089 3) 659 SEISO STR., IKAGENG, POTCHEFSTROOM, 2531 New OL 5) 1 x 22 (Seating) not available Gazette Number: Nwnatgaz00003 (26 Apr 2017) 7.1.) Proposed List of Routes 7.1.1.) Charter service 7.1.1.1. Potchefstroom (Potchefstroom) (Origin), Potchefstroom (Potchefstroom) (Destination) -BRCNWPOTCHATTER01(62014562014500235258)The conveyance of passengers and their personal effects on pre-arranged trips from pick up points within the North West Province to places within the RSA and return

4)

6)

4)

6)

4)

6)

4)

6)

3) P.o Box 1201, Mmabatho, Mmabatho, 2745 Bophirima Long and Local Distance Taxi Association

Nwnatgaz00003 (26 Apr 2017)

5) 1 x 15 (Seating) Gazette Number:

- 1) AONWN/A1718332) Tebogo Wageng 6008025960086
- 4) LNWN/A119994 Additional Authority
- 6)
- 7.1.) Proposed List of Routes
- 7.1.1.) Minibus taxi-type service
- 7.1.1.1. Mafikeng (Mmabatho) (Origin), Kimberley Station (Kimberley) (Destination) -BRCBOLDTA63(62053U920AHH10047047)From Mafikeng taxi rank near Spar Supermarket turn left into main street then right into station road and left into main street proceed into R27 via Madibe, Stellagole, Stella and Vryburg proceed into R47 via Taung, Hartswater, Jan Kempdorp and Warrenton proceed until R29 to Kimberly.
- 7.1.1.2 Mafikeng (Mmabatho) (Origin), Kuruman-Mothibistad Rural (Destination) -BRCNWBOLLDTA028(62053U9100B810042516)From Mafikeng taxi rank through Lekoko village, Setlagole village Stella through Vryburg town to Kuruman and back
- Mafikeng Rural (Origin), Zeerust (Destination) BRCNWBOLLDTA044(6100CG6100N510042810)From Mafikeng taxi 7113 rank you pass through Buurman, Slurry through ottoshop village till you reach Zeerust town and back with the same route
- 7.2.) Current List of Routes
- 7.2.1.) Minibus taxi-type service
- Mafikeng Rural (Origin), Zeerust (Destination) BRCNWBOLLDTA044(6100CG6100N510042810)From Mafikeng taxi 7.2.1.1. rank you pass through Buurman, Slurry through ottoshop village till you reach Zeerust town and back with the same route
- 1) AONWN/A1722442) SA Kube 5711255897081 3) Box 3291, MMABATHO, MMABATHO, 0000 not available New OL 5) 1 x 15 (Seating) 4) Nwnatgaz00003 (26 Apr 2017) 6) Gazette Number:
- 7.1.) Proposed List of Routes
- 7.1.1.) Charter service
- 7.1.1.1. Bodibe (Lichtenburg Rural) (Origin), Bodibe (Lichtenburg Rural) (Destination) -BRCNWCHARTERBODIBE(62017N62017N00236619)From Bodibe to all provinces situated within the republic of South Africa. The conveyance of such party may be undertake for the purpose of forward and return journey as a unit attending one or more of the following: weddings, funerals, religious gathering, sports or any similar kind of organised entertainment or recreation.
- 1) AONWN/A1722842)

not available

Mvula Alfred Moshiwane 63050558850883) Box 6165, Mmabatho, MMABATHO, 2746 Bophirima Long and Local Distance Taxi Association 5) 1 x 15 (Seating)

Gazette Number:

6)

4)

7.1.) Proposed List of Routes

- Minibus taxi-type service 7.1.1.)
- 7.1.1.1. Mafikeng (Mmabatho) (Origin), Kimberley Station (Kimberley) (Destination) -BRCBOLDTA63(62053U920AHH10047047)From Mafikeng taxi rank near Spar Supermarket turn left into main street then right into station road and left into main street proceed into R27 via Madibe, Setlagole, Stella and Vryburg proceed into R47 via Taung, Hartswater, Jan Kempdorp and Warrenton proceed until R29 to Kimberly.
- 1) AONWN/A1725982) SA Kube 5711255897081

New OL

New OL

- 4) not available
- 6)
- 7.1.) Proposed List of Routes
- Charter service 7.1.1.)

3) Box 3291, MMABATHO, MMABATHO, 0000 5) 1 x 22 (Seating) Gazette Number: Nwnatgaz00003 (26 Apr 2017)

Nwnatgaz00003 (26 Apr 2017)

5

This gazette is also available free online at www.gpwonline.co.za

7.1.1.1. Bodibe (Lichtenburg Rural) (Origin), Bodibe (Lichtenburg Rural) (Destination) -BRCNWCHARTERBODIBE(62017N62017N00236619)From Bodibe to all provinces situated within the republic of South Africa. The conveyance of such party may be undertake for the purpose of forward and return journey as a unit attending one or more of the following: weddings, funerals, religious gathering, sports or any similar kind of organised entertainment or recreation. 1) AONWN/A1725992) 3) Box 3291, MMABATHO, MMABATHO, 0000 SA Kube 5711255897081 5) 1 x 22 (Seating) not available 4) New OL 6) Gazette Number: Nwnatgaz00003 (26 Apr 2017) 7.1.) Proposed List of Routes 7.1.1.) Charter service 7.1.1.1. Bodibe (Lichtenburg Rural) (Origin), Bodibe (Lichtenburg Rural) (Destination) -BRCNWCHARTERBODIBE(62017N62017N00236619) From Bodibe to all provinces situated within the republic of South Africa. The conveyance of such party may be undertake for the purpose of forward and return journey as a unit attending one or more of the following: weddings, funerals, religious gathering, sports or any similar kind of organised entertainment or recreation. 1) AONWN/A1726792) Galeboe Ernest Lekgetho 47020955400813) P.O.Box 7102, Mmabatho, Mmabatho, 2745 Bophirima Long and Local Distance Taxi Association 4) LNWN/A110386 Additional Authority 5) 1 x 15 (Seating) Gazette Number: Nwnatgaz00003 (26 Apr 2017) 6) 7.1.) Proposed List of Routes 7.1.1.) Minibus taxi-type service Mafikeng (Mmabatho) (Origin), Kimberley Station (Kimberley) (Destination) -7.1.1.1 BRCBOLDTA63(62053U920AHH10047047)From Mafikeng taxi rank near Spar Supermarket turn left into main street then right into station road and left into main street proceed into R27 via Madibe, Setlagole, Stella and Vryburg proceed into R47 via Taung, Hartswater, Jan Kempdorp and Warrenton proceed until R29 to Kimberly. 7.1.1.2 Mafikeng (Mmabatho) (Origin), Kuruman-Mothibistad Rural (Destination) -BRCNWBOLLDTA028(62053U9100B810042516)From Mafikeng taxi rank through Lekoko village, Setlagole village Stella through Vryburg town to Kuruman and back 7.2.) Current List of Routes 7.2.1.) Minibus taxi-type service Mafikeng (Mmabatho) (Origin), Kuruman-Mothibistad Rural (Destination) -7211 BRCNWBOLLDTA028(62053U9100B810042516)From Mafikeng taxi rank through Lekoko village, Setlagole village Stella through Vryburg town to Kuruman and back 1) AONWN/A1727192) JOSEPH MOTLOGELWA Mphamo 3) PO BOX 5309, MMABATHO, MMABATHO, 2735 6907095843082 5) 1 x 22 (Seating) 4) not available New OL Gazette Number: Nwnatgaz00003 (26 Apr 2017) 6) 7.1.) Proposed List of Routes 7.1.1.) Charter service 7.1.1.1. Madibogo (Setla-Kgobi Rural) (Origin), Madibogo (Setla-Kgobi Rural) (Destination) -BRCNWCHARTERMADIBOGO(6201CF6201CF00236242)From Madibogo to all provinces of RSA. The conveyance of such a party may be undertaken forward and return journey as a unit with the sole mutual purposes of attending one or more of the following: Weddings, Funerals, Religious Gathering, Sports, Picnics or any similar kind of organised entertainment or recreation. 1) AONWN/A1730032) TSOSAM EXECUTIVE PASSENGER 3) house NO: 5530, unit 14, Mmabatho, 2735 SERVICES 2007/104565/23 not available New OL 5) 1 x 13 (Seating) 4) Nwnatgaz00003 (26 Apr 2017) 6) Gazette Number:

# 7.1.) Proposed List of Routes

7.1.1.) Tourist service

7.1.1.1. Mafikeng (Origin), Mafikeng (Destination) - BRCNWTOURS1(6100OI6100OI00173717)FROM MAFIKENG TO ALL PLACES SITUATED WITHIN THE BOUNDARIES OF SOUTH AFRICA AND BACK

1) AONV	WN/A1731232)	Makatane Albert Boikanyo		ville, Delaryville, 2770 Tswaing	
4) LNW1 6)	N/A112950	6205125795087 Additional Authority	United Taxi 5) 1 x 14 (Seating) Gazette Number:	Nwnatgaz00003 (26 Apr 2017)	
7.1.) Proj 7.1.1.)	posed List of Rout Minibus taxi-type				
7.1.1.1.	1.1.1.1 Delareyville (Delareyville) (Origin), Klerksdorp (Destination) - BRCNWTUTA05(6201CP61009S10042902)From Delareyville taxi rank turn right visser str left into vissagie str, right into general delarey str, left into duplessis str proceed along R507 until Ottosdal proceed along voortreek str along R507 through, Haatebeesfontein to Klersdorp park off load and return				
7.1.1.2.	7.1.1.2. Delareyville (Delareyville) (Origin), Randfontein (Destination) - BRCNWTUTA07(6201CP1100HV10042904)From Delareyville taxi rank joined route P34/4 to Biesiesvlei and join D433 then join D147 Coligny joined R47, to Ranfontein Taxi Rank and back.				
7.1.1.3.	BRCNWTUTA	(Greater Delareyville Rural) (Origin), Mafikeng 22(620BH16000YX10196052)From Vrischgewa ahikeng taxi rank and back		kspan, Bethel,	
7.2.) Cur 7.2.1.)	rrent List of Routes Minibus taxi-type				
7.2.1.1.	BRCNWTUTA	(Greater Delareyville Rural) (Origin), Mafikeng 22(620BH16000YX10196052)From Vrischgewaa ahikeng taxi rank and back		kspan, Bethel,	
1) AONV	WN/A1733202)	Lenyatso James Chongarero	3) 2426 Reatlegile, Blo	emhof, Bloemhof, 2660	
<ol> <li>4) not av</li> <li>6)</li> </ol>	vailable	7411055427084 New OL	Lekwatemane Taxi A 5) 1 x 15 (Seating) Gazette Number:	Association Nwnatgaz00003 (26 Apr 2017)	
7.1.) Proj 7.1.1.)	posed List of Rout Minibus taxi-type				
7.1.1.1.	BRCNWLETET Bleomhof, Wolr	hristiana/Bloemhof Rural) (Origin), Bloemhof (E 'A06(620AHI61001H00052699)1. From Boitum naranstad, Klerksdorp Taxi Rank and back. 3. o Johannesburg Taxi Rank and back. 4. From B ie same route.	elong to Bloemhof Taxi Rank and bac From Bloemhof, Wolmaranstad, Klerk	sdorp, Stilfontein,	
1) AONV	WN/A1734382)	Natala Moshiwane 6509015586088		atho, Mmabatho, 2735 Bophirima tance Taxi Association	
<ul><li>4) not av</li><li>6)</li></ul>	vailable	New OL	5) 1 x 13 (Seating) Gazette Number:	Nwnatgaz00003 (26 Apr 2017)	
7.1.) Proj 7.1.1.)	posed List of Rout Minibus taxi-type				
7.1.1.1.	BRCBOLDTA6 then right into st	batho) (Origin), Kimberley Station (Kimberley) ( 3(62053U920AHH10047047)From Mafikeng tay ation road and left into main street proceed into I ing, Hartswater, Jan Kempdorp and Warrenton p	xi rank near Spar Supermarket turn left R27 via Madibe, Setlagole, Stella and V		

1) AONWN/A1734412) Dilotletswe Simon Motete 77090753420883)

4) LNWN/A96807 Additional Authority

P.O.Box 167, Atamelang, Atamelang, 2732 Tswaing United Taxi
5) 1 x 15 (Seating) Gazette Number: Nwnatgaz00003 (26 Apr 2017)

7.1.) Proposed List of Routes

6)

- 7.1.1.) Minibus taxi-type service
- 7.1.1.1 Delareyville (Delareyville) (Origin), Randfontein (Destination) BRCNWTUTA07(6201CP1100HV10042904)From Delareyville taxi rank joined route P34/4 to Biesiesvlei and join D433 then join D147 Coligny joined R47, to Ranfontein Taxi Rank and back.
- 7.1.1.2. Delareyville (Delareyville) (Origin), Mafikeng Rural (Destination) BRCNWTUTA02(6201CP6100CG10042899)From Delareyville taxi rank through Geysdorp, Middleton b,c through Khunwana/ Kraaipan passes through Gold reef Mine join Vryburg and Mafikeng tarred road and proceed straight along Mafikeng robots to Bradford taxi rank off load and load return back with the same.
- 7.1.1.3. Delareyville (Delareyville) (Origin), Klerksdorp (Destination) BRCNWTUTA05(6201CP61009S10042902)From Delareyville taxi rank turn right visser str left into vissagie str, right into general delarey str, left into duplessis str proceed along R507 until Ottosdal proceed along voortreek str along R507 through, Haatebeesfontein to Klersdorp park off load and return
- 7.2.) Current List of Routes
- 7.2.1.) Minibus taxi-type service
- 7.2.1.1. Delareyville (Delareyville) (Origin), Mafikeng Rural (Destination) BRCNWTUTA02(6201CP6100CG10042899)From Delareyville taxi rank through Geysdorp, Middleton b,c through Khunwana/ Kraaipan passes through Gold reef Mine join Vryburg and Mafikeng tarred road and proceed straight along Mafikeng robots to Bradford taxi rank off load and load return back with the same.

)	AONWN/A1735642)	Alphons Kurata Makhoba 77061659100893)	3B Boiketlong Estates	s, Unit 3, Mmabatho, 2735
			Bophirima Long and	Local Distance Taxi Association
)	LNWN/A10831	Additional Authority	5) 1 x 13 (Seating)	
)		-	Gazette Number:	Nwnatgaz00003 (26 Apr 2017)

7.1.) Proposed List of Routes

1)

4) 6)

- 7.1.1.) Minibus taxi-type service
- 7.1.1.1. Mafikeng Rural (Origin), Signal Hill (Mmabatho) (Destination) BRCNWBOLLDTA002(6100CG62052900042350)From station road mafikeng next to shoprite store.Proceed and turn right to mandela drive and proceed to signall hill,lonely park.from lonely park you load off back along quickly street at golfview in mafikeng and pass through mandela drive to station road at mafikeng where you off load and load back
- 7.1.1.2. Bradford park taxi rank (Origin), Durban Metro (Destination) BRCNWBOLLDTA90(60024Y21004R10207394)From Mahikeng Bradford Park taxi rank in Mahikeng, proceed to R503 Lichtenburg through Coligny, via Klerksdorp, proceed to R76 Kroonstad through Bethlehem, N3 Harrismith, Pietermaritzburg to Durban and back.
- 7.1.1.3. Bradford park taxi rank (Origin), polokwane (Destination) BRCNWBOLLDTA91(60024Y5100P710207395)From Mahikeng Bradford Park Taxi rank into Mandela Drive, turn left into R49, oTTOSHOOP, join N4 through Zeerust, proceed through Swartruggens through Rustenburg, proceed to R566 through Rosslyn to Warmbad or Modimolle,Mokgopong, Mokopane, Polokwane (Moria)and back with the same route.
- 7.2.) Current List of Routes

7.2.1.) Minibus taxi-type service

- 7.2.1.1. Mafikeng Rural (Origin), Signal Hill (Mmabatho) (Destination) BRCNWBOLLDTA002(6100CG62052900042350)From station road mafikeng next to shoprite store.Proceed and turn right to mandela drive and proceed to signall hill,lonely park from lonely park you load off back along quickly street at golfview in mafikeng and pass through mandela drive to station road at mafikeng where you off load and load back
- 1) AONWN/A1735702)

Alphons Kurata Makhoba 77061659100893)

3B Boiketlong Estates, Unit 3, Mmabatho, 2735 Bophirima Long and Local Distance Taxi Association

<b>328</b> No. 41174	328	No.	41174
----------------------	-----	-----	-------

<ul><li>4) not available</li><li>N</li></ul>	New OL	5) 1 x 21 (Seating) Gazette Number:	Nwnatgaz00003 (26 Apr 2017)				
<ul><li>7.1.) Proposed List of Routes</li><li>7.1.1.) Minibus taxi-type se</li></ul>	rvice						
<ul> <li>7.1.1.) Minibus taxi-type service</li> <li>7.1.1.1. Mafikeng Taxi Rank (Origin), Langa Taxi Rank (Destination) - BRCNWBOLLDTA92(6000YX40013910207396)From Mahikeng taxi rank near Spar Market, turn left into Main Street, proceed into R27 via Madibe, Setlagole, Stella and Vruburg and proceed into R47 via Taung, Hartswater, Jan Kempdorp, Warrenton, proceed into N12 to Victoria West and Three Sisters, proceed into N1 to Beaufort West, Lainsburg, Touws River, Worcester, Paarl, Bellville into Cape Town, Langa taxi rank and back.</li> </ul>							
1) AONWN/A1737312)	Obakeng Freddy Morweng 8107275487085	<ol> <li>3) 13 Sasu Villias, Hend 2570</li> </ol>	lrick Potgieter Street, Klerksdorp,				
<ul><li>4) not available</li><li>M</li><li>M</li><li>M</li><li>M</li><li>M</li><li>M</li><li>M</li><li>M</li><li>M</li><li>M</li><li>M</li><li>M</li><li>M</li><li>M</li><li>M</li><li>M</li><li>M</li><li>M</li><li>M</li><li>M</li><li>M</li><li>M</li><li>M</li><li>M</li><li>M</li><li>M</li><li>M</li><li>M</li><li>M</li><li>M</li><li>M</li><li>M</li><li>M</li><li>M</li><li>M</li><li>M</li><li>M</li><li>M</li><li>M</li><li>M</li><li>M</li><li>M</li><li>M</li><li>M</li><li>M</li><li>M</li><li>M</li><li>M</li><li>M</li><li>M</li><li>M</li><li>M</li><li>M</li><li>M</li><li>M</li><li>M</li><li>M</li><li>M</li><li>M</li><li>M</li><li>M</li><li>M</li><li>M</li><li>M</li><li>M</li><li>M</li><li>M</li><li>M</li><li>M</li><li>M</li><li>M</li><li>M</li><li>M</li><li>M</li><li>M</li><li>M</li><li>M</li><li>M</li><li>M</li><li>M</li><li>M</li><li>M</li><li>M</li><li>M</li><li>M</li><li>M</li><li>M</li><li>M</li><li>M</li><li>M</li><li>M</li><li>M</li><li>M</li><li>M</li><li>M</li><li>M</li><li>M</li><li>M</li><li>M</li><li>M</li><li>M</li><li>M</li><li>M</li><li>M</li><li>M</li><li>M</li><li>M</li><li>M</li><li>M</li><li>M</li><li>M</li><li>M</li><li>M</li><li>M</li><li>M</li><li>M</li><li>M</li><li>M</li><li>M</li><li>M</li><li>M</li><li>M</li><li>M</li><li>M</li><li>M</li><li>M</li><li>M</li><li>M</li><li>M</li><li>M</li><li>M</li><li>M</li><li>M</li><li>M</li><li>M</li><li>M</li><li>M</li><li>M</li><li>M</li><li>M</li><li>M</li><li>M</li><li>M</li><li>M</li><li>M</li><li>M</li><li>M</li><li>M</li><li>M</li><li>M</li><li>M</li><li>M</li><li>M</li><li>M</li><li>M</li><li>M</li><li>M</li><li>M</li><li>M</li><li>M</li><li>M</li><li>M</li><li>M</li><li>M</li><li>M</li><li>M</li><li>M</li><li>M</li><li>M</li><li>M</li><li>M</li><li>M</li><li>M</li><li>M</li><li>M</li><li>M</li><li>M</li><li>M</li><li>M</li><li>M</li><li>M</li><li>M</li><li>M</li><li>M</li><li>M</li><li>M</li><li>M</li><li>M</li><li>M</li><li>M</li><li>M</li><li>M</li><li>M</li><li>M</li><li>M</li><li>M</li><li>M</li><li>M</li><li>M</li><li>M</li><li>M</li><li>M<!--</td--><td>New OL</td><td>5) 1 x 9 (Seating) Gazette Number:</td><td>Nwnatgaz00003 (26 Apr 2017)</td></li></ul>	New OL	5) 1 x 9 (Seating) Gazette Number:	Nwnatgaz00003 (26 Apr 2017)				
<ul><li>7.1.) Proposed List of Routes</li><li>7.1.1.) Charter service</li></ul>							
BRCNWKLERKC							
1) AONWN/A1737972)	THE BIYANA'S TRAVEL & TOURISM (PTY) LTD 201211600407	<ol> <li>3) 1096 EXT 2, LEKHE 2710</li> </ol>	LOHA STR, VENTERSDORP,				
<ul><li>4) not available</li><li>M</li><li>M</li></ul>	lew OL	5) 1 x 15 (Seating) Gazette Number:	Nwnatgaz00003 (26 Apr 2017)				
<ul><li>7.1.) Proposed List of Routes</li><li>7.1.1.) Charter service</li></ul>							
7.1.1.1. Tshing (Ventersdorp) (Origin), Tshing (Ventersdorp) (Destination) - BRCNWTSHINCHATTER01(6204U66204U600239209)The conveyance of passengers and their personal effects on pre-arranged trips from pick up points within the North West Province to places within the RSA and return							
<ol> <li>AONWN/A1738682)</li> <li>not available</li> </ol>	David Tshepo Lofu 8306255530084 New OL	<ul><li>3) 3040 Ext 4, Tshing L</li><li>5) 1 x 15 (Seating)</li></ul>	oc, Ventersdorp, 2710				
<ul><li>6)</li><li>7.1.) Proposed List of Routes</li></ul>		Gazette Number:	Nwnatgaz00003 (26 Apr 2017)				
7.1.1.) Charter service	m) (Origin) Tshing (Ventersdom) (Destination) -						
7.1.1.1 Tshing (Ventersdorp) (Origin), Tshing (Ventersdorp) (Destination) - BRCNWTSHINCHATTER01(6204U66204U600239209)The conveyance of passengers and their personal effects on pre-arranged trips from pick up points within the North West Province to places within the RSA and return							
1) AONWN/A1740232)	Mbuti Phineas Makutle 67030370310883)		THO, MMABATHO, 2735 Bophirima				
<ul><li>4) not available</li><li>M</li><li>M</li><li>M</li><li>M</li><li>M</li><li>M</li><li>M</li><li>M</li><li>M</li><li>M</li><li>M</li><li>M</li><li>M</li><li>M</li><li>M</li><li>M</li><li>M</li><li>M</li><li>M</li><li>M</li><li>M</li><li>M</li><li>M</li><li>M</li><li>M</li><li>M</li><li>M</li><li>M</li><li>M</li><li>M</li><li>M</li><li>M</li><li>M</li><li>M</li><li>M</li><li>M</li><li>M</li><li>M</li><li>M</li><li>M</li><li>M</li><li>M</li><li>M</li><li>M</li><li>M</li><li>M</li><li>M</li><li>M</li><li>M</li><li>M</li><li>M</li><li>M</li><li>M</li><li>M</li><li>M</li><li>M</li><li>M</li><li>M</li><li>M</li><li>M</li><li>M</li><li>M</li><li>M</li><li>M</li><li>M</li><li>M</li><li>M</li><li>M</li><li>M</li><li>M</li><li>M</li><li>M</li><li>M</li><li>M</li><li>M</li><li>M</li><li>M</li><li>M</li><li>M</li><li>M</li><li>M</li><li>M</li><li>M</li><li>M</li><li>M</li><li>M</li><li>M</li><li>M</li><li>M</li><li>M</li><li>M</li><li>M</li><li>M</li><li>M</li><li>M</li><li>M</li><li>M</li><li>M</li><li>M</li><li>M</li><li>M</li><li>M</li><li>M</li><li>M</li><li>M</li><li>M</li><li>M</li><li>M</li><li>M</li><li>M</li><li>M</li><li>M</li><li>M</li><li>M</li><li>M</li><li>M</li><li>M</li><li>M</li><li>M</li><li>M</li><li>M</li><li>M</li><li>M</li><li>M</li><li>M</li><li>M</li><li>M</li><li>M</li><li>M</li><li>M</li><li>M</li><li>M</li><li>M</li><li>M</li><li>M</li><li>M</li><li>M</li><li>M</li><li>M</li><li>M</li><li>M</li><li>M</li><li>M</li><li>M</li><li>M</li><li>M</li><li>M</li><li>M</li><li>M</li><li>M</li><li>M</li><li>M</li><li>M</li><li>M</li><li>M</li><li>M</li><li>M</li><li>M</li><li>M</li><li>M</li><li>M</li><li>M</li><li>M</li><li>M</li><li>M</li><li>M</li><li>M</li><li>M</li><li>M</li><li>M</li><li>M</li><li>M</li><li>M</li><li>M</li><li>M</li><li>M</li><li>M</li><li>M</li><li>M</li><li>M</li><li>M</li><li>M</li><li>M</li><li>M</li><li>M</li><li>M</li><li>M</li><li>M</li><li>M</li><li>M</li><li>M</li><li>M</li><li>M</li><li>M</li><li>M</li><li>M</li><li>M</li><li>M</li><li>M</li><li>M</li><li>M</li><li>M<!--</td--><td>vew OL</td><td>5) 1 x 15 (Seating) Gazette Number:</td><td>tance Taxi Association Nwnatgaz00003 (26 Apr 2017)</td></li></ul>	vew OL	5) 1 x 15 (Seating) Gazette Number:	tance Taxi Association Nwnatgaz00003 (26 Apr 2017)				
<ul><li>7.1.) Proposed List of Routes</li><li>7.1.1.) Minibus taxi-type set</li></ul>	rvice						
7.1.1.1. Mafikeng (Mmabat	tho) (Origin), Kuruman (Destination) - BRCNWBOLLD" ekoko, Setlagole, Madibogo, Stell, Vruburg, Taung to Ku		035)From Mafikeng				
1) AONWN/A1740292)	Ntshayitshayi Willington Ngese 5706066820082		eng, Mafikeng, 2745 Bophirima tance Taxi Association				

<ol> <li>4) not available</li> <li>6)</li> </ol>	New OL	5) 1 x 22 (Seating) Gazette Number:	Nwnatgaz00003 (26 Apr 2017)			
	7.1.) Proposed List of Routes					
7.1.1.) Minibus taxi-type		059/(2052)1110010 41004	2000)Earna Marfilana			
taxi rank turn thr	batho) (Origin), Pretoria (Destination) - BRCNWBOLLDTA ough Mandela drive proceed through Lichtenburg R52 Kos an satation /Pretoria					
1) AONWN/A1741182)	Solomon Kgotlaetsile Kgotleng 7411105894085		Village, Mahikeng, Mahikeng, g and Local Distance Taxi			
<ul><li>4) not available</li><li>6)</li></ul>	New OL	5) 1 x 15 (Seating) Gazette Number:	Nwnatgaz00003 (26 Apr 2017)			
<ul><li>7.1.) Proposed List of Route</li><li>7.1.1.) Minibus taxi-type</li></ul>	service					
Mahikeng Bradfo	xi rank (Origin), Durban Metro (Destination) - BRCNWBO ord Park taxi rank in Mahikeng, proceed to R503 Lichtenbu nrough Bethlehem, N3 Harrismith, Pietermaritzburg to Durb	rg through Coligny, via Kler				
1) AONWN/A1741202)	Boikanyo Monty Galeemelwe 6312145957083	Bophirima Long and	TKENG, MAFIKENG, 2745 Local Distance Taxi Association			
<ul><li>4) not available</li><li>6)</li></ul>	New OL	5) 1 x 15 (Seating) Gazette Number:	Nwnatgaz00003 (26 Apr 2017)			
7.1.) Proposed List of Route 7.1.1.) Minibus taxi-type						
7.1.1.1. Bradford park tax Mahikeng Bradfo	xi rank (Origin), Durban Metro (Destination) - BRCNWBO ord Park taxi rank in Mahikeng, proceed to R503 Lichtenbu	rg through Coligny, via Kler				
K/6 Kroonstad th	nrough Bethlehem, N3 Harrismith, Pietermaritzburg to Dur	ban and back.				
<ol> <li>AONWN/A1741732)</li> <li>not available</li> </ol>	Elias Motsumi Maimane 58030455850823) New OL		teng, Mahikeng, 2745 Bophirima tance Taxi Association			
<ul><li>6)</li></ul>	New OL	Gazette Number:	Nwnatgaz00003 (26 Apr 2017)			
<ul><li>7.1.) Proposed List of Route</li><li>7.1.1.) Minibus taxi-type</li></ul>						
7.1.1.1. Mafikeng (Mmat	batho) (Origin), Johannesburg South (Destination) -					
BRCNWBOLLD vendersdorp, Car	VTA053(62053U11008Z10042862)From Mafikeng taxi ran tonville through Ranfontein to Johannesburg taxi rank and	k through Thusong, Lichtenb back.	ourg and Coligny			
1) AONWN/A1741762)	JOHANNES THABO BUTHELEZI 6401315767081	<ol> <li>P.O.Box 535, Ratshid and Local Distance</li> </ol>	i, Mahikeng, 2745 Bophirima Long Taxi Association			
<ul><li>4) not available</li><li>6)</li></ul>	New OL	5) 1 x 15 (Seating) Gazette Number:	Nwnatgaz00003 (26 Apr 2017)			
<ul><li>7.1.) Proposed List of Routes</li><li>7.1.1.) Minibus taxi-type service</li></ul>						
7.1.1.1. Mafikeng (Mmat	oatho) (Origin), Randfontein Rural (Destination) - BRCNW					
street along Biess Lazar Avenue an	nk along mandela drive through robinson street along R52 u siesvlei/ Coligny turn left into R47 through Makokskraal up d turn right into Suitherlaan Avenue and turn left into statio	to Ventersdorp join Botha s	street turn left into			
with the same rou	ute.					

GOVERNMENT GAZETTE, 13 OCTOBER 2017 330 No. 41174 1) AONWN/A1741862) Ramo Coaches 201644107707 3) 6435 NEW AREA, IKAGENG LOCATION, POTCHEFSTROOM, 2531 5) 1 x 40 (Seating) 4) not available New OL Nwnatgaz00003 (26 Apr 2017) Gazette Number: 6) 7.1.) Proposed List of Routes Charter service 7.1.1.) 7.1.1.1. Potchefstroom (Potchefstroom) (Origin), Potchefstroom (Potchefstroom) (Destination) -BRCNWPOTCHATTER01(62014562014500235258)The conveyance of passengers and their personal effects on pre-arranged trips from pick up points within the North West Province to places within the RSA and return 1) AONWN/A1741872) Ramo Coaches 201644107707 3) 6435 NEW AREA, IKAGENG LOCATION, POTCHEFSTROOM, 2531 New OL 5) 1 x 60 (Seating) 4) not available 6) Gazette Number: Nwnatgaz00003 (26 Apr 2017) 7.1.) Proposed List of Routes 7.1.1.) Charter service Potchefstroom (Potchefstroom) (Origin), Potchefstroom (Potchefstroom) (Destination) -7.1.1.1. BRCNWPOTCHATTER01(62014562014500235258)The conveyance of passengers and their personal effects on pre-arranged trips from pick up points within the North West Province to places within the RSA and return 1) AONWN/A1742492) Ofentse Dailey Chibikila 66050257260843) Box 2991, Brits, Brits, 0250 5) 1 x 15 (Seating) 4) not available New OL Nwnatgaz00003 (26 Apr 2017) 6) Gazette Number: 7.1.) Proposed List of Routes 7.1.1.) Charter service Brits (Brits) (Origin), Brits (Brits) (Destination) - brenwcharterservice01(6205P76205P700227980)From Brits to all places 7.1.1.1. situated within the boundaries of Republic of South Africa and back. 1) AONWN/A1742542) N Sobinta 6801220463082 3) Box 899, Marikana West, RUSTENBURG, 0300 not available New OL 5) 1 x 22 (Seating) 4) Gazette Number: Nwnatgaz00003 (26 Apr 2017) 6) 7.1.) Proposed List of Routes 7.1.1.) Charter service 7.1.1.1. Brits (Brits) (Origin), Brits (Brits) (Destination) - BRCNWCHARTER SERVICE04(6205P76205P700239802)From Bokfontein to all places situated within the boundaries of 63 Republic of South Africa and back. 1) AONWN/A1742552) N Sobinta 6801220463082 3) Box 899, Marikana West, RUSTENBURG, 0300 4) not available New OL 5) 1 x 22 (Seating)

6) Gazette Number: Nwnatgaz00003 (26 Apr 2017)
7.1.) Proposed List of Routes
7.1.1.) Charter service
7.1.1. Brits (Brits) (Origin), Brits (Brits) (Destination) - BRCNWCHARTER SERVICE04(6205P76205P700239802)From Bokfontein to all places situated within the boundaries of63 Republic of South Africa and back.

1)	AONWN/A1742802)	Johannes Busisiwe Khohlakala	3) P.O.Box 496, DELAREYVILLE, DELAREYVILLE, 2770
		6804215627083	Madibogo Thusano Taxi Association
4)	LNWN/A88071	Additional Authority	5) 1 x 14 (Seating)
6)		-	Gazette Number: Nwnatgaz00003 (26 Apr 2017)

<ul> <li>1.1.1. Madibogo (Setla-Kgobi Rural) (Origin), Delareyville (Delareyville) (Destination) - BRCNWMATHUTA05(6201CF6201CP10042740)From Madibogo taxi rank to Delareyville taxi rank and back.</li> <li>7.2.) Current List of Routes</li> <li>7.2.1.) Minibus taxi-type service</li> <li>7.2.1.1. Madibogo (Setla-Kgobi Rural) (Origin), Delareyville (Delareyville) (Destination) - BRCNWMATHUTA05(6201CF6201CP10042740)From Madibogo taxi rank to Delareyville taxi rank and back.</li> <li>1) AONWN/A1742862) Gaseitsiwe Victor Mashabe</li> <li>3) P.O. Box 18, Mafikeng, Mafikeng, 2745 Seweding Taxi Association</li> <li>3) P.O. Box 18, Mafikeng, Mafikeng, 2745 Seweding Taxi Association</li> <li>4) LNWN/A22506 Additional Authority</li> <li>5) 1 x 15 (Seating)</li> <li>6) Gazette Number: Nwnatgaz00003 (26 Apr 2017)</li> <li>7.1.1. Mafikeng (Mmabatho) (Origin), Johannesburg Other (Johannesburg South) (Destination) - BRCNWSEWETA05(62053U12059J10042945)From Mafikeng taxi rank turn right into Mandela road either to proceed through Rooigrond R503 or Majemantsho, Bethel, Itsoseng when turn right at Thusong to Lichtenburg either to proceed through Rooigrond R503 or Majemantsho, Bethel, Itsoseng when turn right to Krugerdorp, Roodepoort proceeding straight to park City rank and back.</li> <li>7.1.1.2. Mmabatho Unit13 (Mmabatho) (Origin), Mafikeng Rural (Destination) - BRCNWSEWETA02(6202576100CG00042949)From Unit 13, 14, 15 to Mafikeng town via Seweding village and tarred road through Makgobistad and Seweding Gravel road joining Vryburg road to Mafikeng town and back with the same route.</li> <li>7.2.1. Minibus taxi-type service</li> <li>7.2.1. Minibus taxi-type service</li> <li>7.2.1. Minibus taxi-type service</li> <li>7.2.1. Minibus taxi-type service</li> </ul>					
<ul> <li>Minibus taxi-type service</li> <li>Madibogo (Setla-Kgobi Rural) (Origin), Delareyville (Delareyville) (Destination) - BRCNWMATHUTA05(6201CF6201CP10042740)From Madibogo taxi rank to Delareyville taxi rank and back.</li> <li>AONWN/A1742862) Gascitsiwe Victor Mashabe 7306076064082</li> <li>LNWN/A22506 Additional Authority</li> <li>Matikeng, Mafikeng, 2745 Seweding Taxi Association</li> <li>LNWN/A22506 Additional Authority</li> <li>1 to Statistical Contes</li> <li>Minibus taxi-type service</li> <li>Minibus taxi-type service</li> <li>Mafikeng (Mmabatho) (Origin), Johannesburg Other (Johannesburg South) (Destination) - BRCNWSEWETA05(62053U12059110042945)From Mafikeng taxi rank turn right into Mandela road either to proceed through Rooigrond R503 or Majemantsho, Bethel, Itsoseng when turn right at Thusong to Lichtenburg either to proceed through Rooigrond R503 or Majemantsho, Bethel, Itsoseng when turn right to Krugerdorp, Roodepoort proceeding straight to park City rank and back.</li> <li>Mmabatho Unit13 (Mmabatho) (Origin), Mafikeng Rural (Destination) - BRCNWSEWETA02(6205276100CG00042949)From Unit 13, 14, 15 to Mafikeng town via Seweding village and tarred road through Rokyebistad and Seweding Gravel road joining Vryburg road to Mafikeng town and back with the same route.</li> <li>Current List of Routes</li> <li>Minibus taxi-type service</li> <li>Minibus taxi-type service</li> <li>Minibus taxi-type service</li> </ul>					
<ul> <li>BRCNWMATHUTA05(6201CF6201CP10042740)From Madibogo taxi rank to Delareyville taxi rank and back.</li> <li>AONWN/A1742862) Gaseitsiwe Victor Mashabe 7306076064082</li> <li>LNWN/A22506 Additional Authority 5) 1 x 15 (Seating) Gazette Number: Nwnatgaz00003 (26 Apr 2017)</li> <li>Proposed List of Routes</li> <li>1.1.1 Mafikeng (Mmabatho) (Origin), Johannesburg Other (Johannesburg South) (Destination) - BRCNWSEWETA05(62053212059110042945)From Mafikeng taxi rank turn right into Mandela road either to proceed through Rooigrond R503 or Majemantsho, Bethel, Itsoseng when turn right at Thusong to Lichtenburg either to proceed through Koster R56 Magaliesberg or Coligny, Venterdorp N14 then turn right to Krugerdorp, Roodepoort proceeding straight to park City rank and back.</li> <li>Minibus taxi-type service</li> <li>Minabatho Unit13 (Mmabatho) (Origin), Mafikeng Rural (Destination) - BRCNWSEWETA02(6205276100CG00042949)From Unit 13, 14, 15 to Mafikeng town via Seweding village and tarred road frough Makgobistad and Seweding Gravel road joining Vryburg road to Mafikeng town and back with the same route.</li> <li>Current List of Routes</li> <li>Current List of Routes</li> <li>Minibus taxi-type service</li> <li>Minibus taxi-type service</li> <li>Minibus taxi-type service</li> </ul>					
7306076064082       Association         4) LNWN/A22506       Additional Authority       5) 1 x 15 (Seating)         6)       Gazette Number:       Nwnatgaz00003 (26 Apr 2017)         7.1.) Proposed List of Routes       Number:       Nwnatgaz00003 (26 Apr 2017)         7.1.1.)       Minibus taxi-type service       Number:       Nwnatgaz00003 (26 Apr 2017)         7.1.1.       Mafkeng (Mmabatho) (Origin), Johannesburg Other (Johannesburg South) (Destination) -       BRCNWSEWETA05(62053U12059J10042945)From Mafikeng taxi rank turn right into Mandela road either to proceed through Rooigrond R503 or Majemantsho, Bethel, Itsoseng when turn right at Thusong to Lichtenburg either to proceed through Koster R56 Magaliesberg or Coligny, Venterdorp N14 then turn right to Krugerdorp, Roodepoort proceeding straight to park City rank and back.         7.1.1.2.       Mmabatho Unit13 (Mmabatho) (Origin), Mafikeng Rural (Destination) -         BRCNWSEWETA02(6205276100CG00042949)From Unit 13, 14, 15 to Mafikeng town via Seweding village and tarred road through Makgobistad and Seweding Gravel road joining Vryburg road to Mafikeng town and back with the same route.         7.2.)       Current List of Routes         7.2.1.)       Minibus taxi-type service         7.2.1.1.       Mmabatho Unit13 (Mmabatho) (Origin), Mafikeng Rural (Destination) -					
<ul> <li>6) Gazette Number: Nwnatgaz00003 (26 Apr 2017)</li> <li>7.1.) Proposed List of Routes</li> <li>7.1.1. Mafikeng (Mmabatho) (Origin), Johannesburg Other (Johannesburg South) (Destination) - BRCNWSEWETA05(62053U12059J10042945)From Mafikeng taxi rank turn right into Mandela road either to proceed through Rooigrond R503 or Majemantsho, Bethel, Itsoseng when turn right at Thusong to Lichtenburg either to proceed through Koster R56 Magaliesberg or Coligny, Venterdorp N14 then turn right to Krugerdorp, Roodepoort proceeding straight to park City rank and back.</li> <li>7.1.1.2. Mmabatho Unit13 (Mmabatho) (Origin), Mafikeng Rural (Destination) - BRCNWSEWETA02(6205276100CG00042949)From Unit 13, 14, 15 to Mafikeng town via Seweding village and tarred road through Makgobistad and Seweding Gravel road joining Vryburg road to Mafikeng town and back with the same route.</li> <li>7.2.) Current List of Routes</li> <li>7.2.1.1. Mmabatho Unit13 (Mmabatho) (Origin), Mafikeng Rural (Destination) -</li> <li>7.2.1.1. Mmabatho Unit13 (Mmabatho) (Origin), Mafikeng Rural (Destination) -</li> </ul>					
<ul> <li>7.1.1.) Minibus taxi-type service</li> <li>7.1.1.1. Mafikeng (Mmabatho) (Origin), Johannesburg Other (Johannesburg South) (Destination) - BRCNWSEWETA05(62053U12059J10042945)From Mafikeng taxi rank turn right into Mandela road either to proceed through Rooigrond R503 or Majemantsho, Bethel, Itsoseng when turn right at Thusong to Lichtenburg either to proceed through Koster R56 Magaliesberg or Coligny, Venterdorp N14 then turn right to Krugerdorp, Roodepoort proceeding straight to park City rank and back.</li> <li>7.1.1.2. Mmabatho Unit13 (Mmabatho) (Origin), Mafikeng Rural (Destination) - BRCNWSEWETA02(6205276100CG00042949)From Unit 13, 14, 15 to Mafikeng town via Seweding village and tarred road through Makgobistad and Seweding Gravel road joining Vryburg road to Mafikeng town and back with the same route.</li> <li>7.2.) Current List of Routes</li> <li>7.2.1.1. Minibus taxi-type service</li> <li>7.2.1.1. Mmabatho Unit13 (Mmabatho) (Origin), Mafikeng Rural (Destination) -</li> </ul>					
<ul> <li>BRCNWSEWETA05(62053U12059J10042945)From Mafikeng taxi rank turn right into Mandela road either to proceed through Rooigrond R503 or Majemantsho, Bethel,Itsoseng when turn right at Thusong to Lichtenburg either to proceed through Koster R56 Magaliesberg or Coligny, Venterdorp N14 then turn right to Krugerdorp, Roodepoort proceeding straight to park City rank and back.</li> <li>7.1.1.2. Mmabatho Unit13 (Mmabatho) (Origin), Mafikeng Rural (Destination) - BRCNWSEWETA02(6205276100CG00042949)From Unit 13, 14, 15 to Mafikeng town via Seweding village and tarred road through Makgobistad and Seweding Gravel road joining Vryburg road to Mafikeng town and back with the same route.</li> <li>7.2.) Current List of Routes</li> <li>7.2.1. Minibus taxi-type service</li> <li>7.2.1. Minabatho Unit13 (Mmabatho) (Origin), Mafikeng Rural (Destination) -</li> </ul>					
<ul> <li>BRCNWSEWETA02(6205276100CG00042949)From Unit 13, 14, 15 to Mafikeng town via Seweding village and tarred road through Makgobistad and Seweding Gravel road joining Vryburg road to Mafikeng town and back with the same route.</li> <li>7.2.) Current List of Routes</li> <li>7.2.1.) Minibus taxi-type service</li> <li>7.2.1.1. Mmabatho Unit13 (Mmabatho) (Origin), Mafikeng Rural (Destination) -</li> </ul>					
<ul><li>7.2.1.) Minibus taxi-type service</li><li>7.2.1.1. Mmabatho Unit13 (Mmabatho) (Origin), Mafikeng Rural (Destination) -</li></ul>					
7.2.1.1. Mmabatho Unit13 (Mmabatho) (Origin), Mafikeng Rural (Destination) - BRCNWSEWETA02(6205276100CG00042949)From Unit 13, 14, 15 to Mafikeng town via Seweding village and tarred road through Makgobistad and Seweding Gravel road joining Vryburg road to Mafikeng town and back with the same route.					
1) AONWN/A1743642)Staff Ditsamma Monnawabokone 64030657140813) House No. 144, Radithuso, Radithuso, 2738 Bophirima Long and Local Distance Taxi Association					
4)LNWN/A15008Additional Authority5)1 x 15 (Seating)6)Gazette Number:Nwnatgaz00003 (26 Apr 2017)					
<ul><li>7.1.) Proposed List of Routes</li><li>7.1.1.) Minibus taxi-type service</li></ul>					
<ul> <li>7.1.1.1. Mafikeng Rural (Origin), Zeerust (Destination) - BRCNWBOLLDTA044(6100CG6100N510042810)From Mafikeng taxi rank you pass through Buurman, Slurry through ottoshop village till you reach Zeerust town and back with the same route.</li> </ul>					
7.1.1.2.Lichtenburg (Lichtenburg) (Origin), Johannesburg South (Destination) - BRCNWBOLLDTA054(62017W11008Z10042863)From Lichtenburg to Johannesburg Taxi Rank.					
7.1.1.3. Uitkyk (Mafikeng Rural) (Origin), Rustenburg (Destination) - BRCNWBOLLDTA048(62051J6100IN10042815)Uitkyk to Rustenbrug and back.					
<ul><li>7.2.) Current List of Routes</li><li>7.2.1.) Minibus taxi-type service</li></ul>					
<ul> <li>7.2.1.) Mafikeng Rural (Origin), Zeerust (Destination) - BRCNWBOLLDTA044(6100CG6100N510042810)From Mafikeng taxi rank you pass through Buurman, Slurry through ottoshop village till you reach Zeerust town and back with the same</li> </ul>					

route.

7.2.1.2. Uitkyk (Mafikeng Rural) (Origin), Rustenburg (Destination) - BRCNWBOLLDTA048(62051J6100IN10042815)Uitkyk to Rustenbrug and back.

1) AON	WN/A1744272)	Meshack Lodi Kobue 8404125696084	,	, Ngobi, 0408 Ngobi-Cyferskuil Taxi
<ul><li>4) LNW</li><li>6)</li></ul>	N/A127820	Additional Authority	Association 5) 1 x 15 (Seating) Gazette Number:	Nwnatgaz00003 (26 Apr 2017)
7.1.) Pro 7.1.1.)	posed List of Routes Minibus taxi-type s			
7.1.1.1.	BRCNWNGOBI	Rural) (Origin), Kopanong Shopping Complex (Des )2(6201K46001DE00047801)From Ngobi taxi rank uil, Valman, Tloonane, Pienarsrivier, Radium, R101	through Transactie, Swartboom, D	
7.1.1.2.	Ngobi taxi rank th	(Origin), Bela-Bela (Moretele Rural) (Destination) urough Swartboom, Dipetlwane, Tlounane, Voyente tlwane, Mmukubyane, Tlholwe Bollatlokwe, Jambo	en, Olverton, Cyferskuil, Radium I	R101 Transactie,
7.2.) Cur 7.2.1.)	rrent List of Routes Minibus taxi-type s	revice		
7.2.1.1.	BRCNWNGOBI	Rural) (Origin), Kopanong Shopping Complex (Des 02(6201K46001DE00047801)From Ngobi taxi rank uil, Valman, Tloonane, Pienarsrivier, Radium, R101	through Transactie, Swartboom, D	
,	WN/A1744972)	Ramangena Elias Letlhaka 6412245891081	Ngobi-Cyferskuil Ta	vane village, Radium, 0483 xi Association
<ul><li>4) LNW</li><li>6)</li></ul>	N/A116445	Additional Authority	5) 1 x 13 (Seating) Gazette Number:	Nwnatgaz00003 (26 Apr 2017)
7.1.) Pro 7.1.1.)	posed List of Routes Minibus taxi-type s			
7.1.1.1.	BRCNWNGOBI	Rural) (Origin), Kopanong Shopping Complex (Des )2(6201K46001DE00047801)From Ngobi taxi rank uil, Valman, Tloonane, Pienarsrivier, Radium, R101	through Transactie, Swartboom, D	
7.1.1.2.	Ngobi taxi rank th	(Origin), Bela-Bela (Moretele Rural) (Destination) rrough Swartboom, Dipetlwane, Tlounane, Voyente tlwane, Mmukubyane, Tlholwe Bollatlokwe, Jambo	en, Olverton, Cyferskuil, Radium I	R101 Transactie,
7.2.) Cur 7.2.1.)	rrent List of Routes Minibus taxi-type s	ervice		
7.2.1.1.	BRCNWNGOBI	Rural) (Origin), Kopanong Shopping Complex (Des )2(6201K46001DE00047801)From Ngobi taxi rank uil, Valman, Tloonane, Pienarsrivier, Radium, R101	through Transactie, Swartboom, D	
1) AON	WN/A1746052)	MM Mootane 7001015397087	3) P.O.Box 716, Makap Makapanstad United	anstad, Makapanstad, 0407 Taxi Association
<ol> <li>4) LNW</li> <li>6)</li> </ol>	N/A130195	Additional Authority	5) 1 x 15 (Seating) Gazette Number:	Nwnatgaz00003 (26 Apr 2017)

BRCNWMAUTA18(6002411001T810195453)From Marcusville taxi rank through mathibestad, Dertig, Danhouse, Temba

- City to Hammanskraal Kopanong taxi rank and back. Makapanstad (Moretele Rural) (Origin), Hammanskraal (Destination) - brcnwmauta14(62056O11007210047751)From 7.1.1.2. Makapanstad taxi rank through Mathibastad, Dertig, Dan House, Bosplaas, Majaneng, Themba City, Jubilee Hospital, Kopanong to Hammanskraal taxi rank and back. 7.2.) Current List of Routes 7.2.1.) Minibus taxi-type service 7.2.1.1. Marcusville Taxi Rank (Origin), KOPANONG TAXI RANK (Destination) -BRCNWMAUTA18(60024I1001T810195453)From Marcusville taxi rank through mathibestad, Dertig, Danhouse, Temba City to Hammanskraal Kopanong taxi rank and back. 1) AONWN/A1746062) MM Mootane 7001015397087 3) P.O.Box 716, Makapanstad, Makapanstad, 0407 Makapanstad United Taxi Association 5) 1 x 15 (Seating) LNWN/A67428 Additional Authority 4) 6) Gazette Number: Nwnatgaz00003 (26 Apr 2017) 7.1.) Proposed List of Routes 7.1.1.) Minibus taxi-type service 7.1.1.1 Dertig (Moretele Rural) (Origin), Mabopane (Pretoria Rural) (Destination) -BRCNWMAUT03(6204RB12062J10046497)From Dertig Taxi Rank through Mathibestad, Makapanstad, Swartdam, Moeka, Montle & Soutpan, Soshanguve to Mabopane Taxi Rank and back. Makapanstad (Moretele Rural) (Origin), Pretoria (Destination) - BRCNWMAUTA05(62056O6201GD00046583)From 7.1.1.2. Makapanstad taxi rank through Swartdamstad, Moeka, Ratjiepane, Motla, Soutpan, Soshanguve, Onderstepoort, Wonderboom, into Paul Kruger street, Boom street, Andries street, Vermeulen street, Du toit street, Bloed street into bloed street taxi rank and back. 7.2.) Current List of Routes 7.2.1.) Minibus taxi-type service 7.2.1.1 Makapanstad (Moretele Rural) (Origin), Pretoria (Destination) - BRCNWMAUTA05(62056O6201GD00046583)From Makapanstad taxi rank through Swartdamstad, Moeka, Ratjiepane, Motla, Soutpan, Soshanguve, Onderstepoort, Wonderboom, into Paul Kruger street, Boom street, Andries street, Vermeulen street, Du toit street, Bloed street into bloed street taxi rank and back. 1) AONWN/A1746082) MM Mootane 7001015397087 3) P.O.Box 716, Makapanstad, Makapanstad, 0407 Makapanstad United Taxi Association 4) LNWN/A93901 Additional Authority 5) 1 x 15 (Seating) Nwnatgaz00003 (26 Apr 2017) 6) Gazette Number: 7.1.) Proposed List of Routes 7.1.1.) Minibus taxi-type service Makapanstad (Moretele Rural) (Origin), MARABASTAD MAIN TAXI RANK (Destination) -7111 BRCNWMAUTA010(62056O62056O00046621)Makapanstad Taxi Rank through Swartdamstad, Moeka, Ratsiepan, Motla, Soutpan, Soshanguve, Onderstepoort, Wonerboom into Paul Kruger street, Boom street, Andries street, Vermeulen street, Du toit street, Bloed street into Bloed street taxi rank and back. 7.1.1.2 Moretele (Moretele Rural) (Origin), Mabopane (Pretoria Rural) (Destination) -BRCNWMAUTA07(6201JT12062J10046584)From Moretele taxi rank through Dikebu, Lekgolo, Moema, Mmatlhoale, Mmoroki, Swartdam, Moeka, Motla, Soutpan to Mabopane station taxi rank and back.
- 7.2.) Current List of Routes

7.1.) Proposed List of Routes

Minibus taxi-type service

Marcusville Taxi Rank (Origin), KOPANONG TAXI RANK (Destination) -

7.1.1.)

7.1.1.1.

# 7.2.1.) Minibus taxi-type service

7.2.1.1. Moretele (Moretele Rural) (Origin), Mabopane (Pretoria Rural) (Destination) -BRCNWMAUTA07(6201JT12062J10046584)From Moretele taxi rank through Dikebu, Lekgolo, Moema, Mmatlhoale, Mmoroki, Swartdam, Moeka, Motla, Soutpan to Mabopane station taxi rank and back.

	WN/A1747602) N/A25257	Mbulaheni Christopher Nefale 5506205461081 Amendment of Route	· · · · · ·					
71) Pro	7.1.) Proposed List of Routes							
7.1.1.)	Minibus taxi-type	service						
7.1.1.1.	Brits (Brits) (Origin), Brits Rural (Destination) - BRCNWBLADTOO11(6205P761002600047784)From Brits taxi rank to R27 to R512 proceed to R104 Damdoryn, turn right to R560, turn left at Cosmos return to R560 proceed and turn left to R512 to Broederstroom return and proceed with R560 to Skeerpoort to Hekpoort and back with R560 to Magaliespark to Brits.							
	ALTERNATIVE From Brits main taxi rank turn left to R511 proceed and turn right on R513 to Damdoryn,Cosmos,Magaliespark,Broederstroom,Skeerpoort to Hekpoort and back.							
7.1.1.2.	.2. Brits (Brits) (Origin), Pietersburg Central (Pietersburg) (Destination) - BRCNWBLADTO01(6205P752090G10046586)From Brits taxi rank district Brits to Louis Trichardt via Pietersburg and back to Brits with the same route.							
7.2.) Cur 7.2.1.)	rent List of Routes Minibus taxi-type	service						
7.2.1.1.	<ul> <li>Brits (Brits) (Origin), Pietersburg Central (Pietersburg) (Destination) -</li> <li>BRCNWBLADTO01(6205P752090G10046586)From Brits taxi rank district Brits to Louis Trichardt via Pietersburg and back to Brits with the same route.</li> </ul>							
7.2.1.2.	2.1.2. Brits (Brits) (Origin), Brits Rural (Destination) - BRCNWBLADTOO11(6205P761002600047784)From Brits taxi rank to R27 to R512 proceed to R104 Damdoryn, turn right to R560, turn left at Cosmos return to R560 proceed and turn left to R512 to Broederstroom return and proceed with R560 to Skeerpoort to Hekpoort and back with R560 to Magaliespark to Brits.							
		taxi rank turn left to R511 proceed and turn right on F os,Magaliespark,Broederstroom,Skeerpoort to Hekpo						
/	WN/A1748572)	Mpho Mofamane 5905035484083	3) 10116, Sephai, JERIO	СНО, 0250				
<ol> <li>4) not av</li> <li>6)</li> </ol>	vailable	New OL	5) 1 x 15 (Seating) Gazette Number:	Nwnatgaz00003 (26 Apr 2017)				
7.1.) Pro 7.1.1.)	posed List of Route Charter service	S						
7.1.1.1.		gin), Brits (Brits) (Destination) - brenwchaterservice0 ithin the boundries of Republic of South Africa and b		Sephai to all				
1) AON	WN/A1748872)	EDWARD OTUKILE MATHUMO 5008145629083	3) P.O. DINOKANA, S 2865	EFERELLA SECTION, ZEERUST,				
<ul><li>4) not av</li><li>6)</li></ul>	vailable	New OL	5) 1 x 14 (Seating) Gazette Number:	Nwnatgaz00003 (26 Apr 2017)				
7.1.) Pro 7.1.1.)	posed List of Route Charter service	S						
7.1.1.1.		(Origin), Zeerust (Zeerust) (Destination) - TERZEERUST(62016T62016T00215230)FROM ZEE	ERUST TO ALL PROVICES OF	RSA ,THE				

CONVEYANCE OF SUCH A PARTY MAY BE UNDERTAKEN FORWARD AND RETURN JOURNEY AS A UNIT WITH THE SOLE MUTUAL PURPOSES OF ATTENDING ONE OR MORE OF THE FOLLOWING: WEDDINGS, FUNERALS, RELIGIOUS GATHERING, SPORTS, PICNICS OR ANY SIMILAR KIND OF ORGANISED ENTERTAINMEMNT OR RECRATION.

/	WN/A1750742) vailable	Andries Fortuin 6706065946085 New OL	<ul><li>3) 2939 Ext. 2, Boikhuts</li><li>5) 1 x 15 (Seating)</li><li>Gazette Number:</li></ul>	so, Lichtenburg, 2740 Nwnatgaz00003 (26 Apr 2017)		
7.1.) Pro 7.1.1.)	posed List of Rout Charter service	es				
7.1.1.1.	BRCNWCHAR Africa. The co	burg Rural) (Origin), Bodibe (Lichtenburg Rural) (Destina TERBODIBE(62017N62017N00236619)From Bodibe to nveyance of such party may be undertake for the purpose of he following: weddings, funerals, religious gathering, spor	all provinces situated within the forward and return journey a	as a unit attending		
1) AON	WN/A1751552)	Gaobusiwe Sakaria Motswamere 7208125515082	<ol> <li>PO Box 2299, Letsop Taxi</li> </ol>	va, Ottosdal, 2610 Tswaing United		
4) LNW 6)	/N/A101109	Additional Authority	5) 1 x 13 (Seating) Gazette Number:	Nwnatgaz00003 (26 Apr 2017)		
7.1.) Pro 7.1.1.)	posed List of Rout Minibus taxi-type					
7.1.1.1.		dal) (Origin), Rustenburg Taxi Rank(Rustenburg) (Destina 30(6201AU6000YJ10202085)From Ottosdal through Lich		Taxi Rank and		
7.1.1.2.	7.1.1.2. Ottosdal (Ottosdal) (Origin), JOHANNESBURG PARK CITY MAIN TAXI RANK (Destination) - BRCNWTUTA35(6201AU1001S010224562)From Ottosdal, Klerksdorp, Pochefstroom, Randfontein, Lenasia to Johannesburg Parkstation and back.					
7.1.1.3.	7.1.1.3. Letsopa (Ottosdal) (Origin), Ottosdal (Destination) - BRCNWTUTA14(6201AT6100G800045453)Letsopa to Ottosdal and back and Tswaing district .					
7.2.) Cu 7.2.1.)	rrent List of Routes Minibus taxi-type					
7.2.1.1.	Letsopa (Ottosdal) (Origin), Ottosdal (Destination) - BRCNWTUTA14(6201AT6100G800045453)Letsopa to Ottosdal and back and Tswaing district .					
,	WN/A1752432)	Mantja Letia Sehlabaka 55051706950873)	Thusano Taxi Associ	Madibogo, 3022 Madibogo ation		
4) LNW 6)	/N/A126191	Additional Authority	5) 1 x 13 (Seating) Gazette Number:	Nwnatgaz00003 (26 Apr 2017)		
<ul><li>7.1.) Proposed List of Routes</li><li>7.1.1.) Minibus taxi-type service</li></ul>						
7.1.1.1.	1.1. Madibogo (Setla-Kgobi Rural) (Origin), Klerksdorp (Destination) - BRCNWMATHUTA02(6201CF62017A10042688)From Madibogo through Delaryville, Ottosdal, Haartebeesfontein turn right in to main street and left into North street to Klerksdorp Taxi Rank and back.					
7.1.1.2.		Setla-Kgobi Rural) (Origin), Delareyville (Destination) - IUTA06(62016461004010042746)From Madibogopan thr	ough Madibogo to Delareyvill	e taxi rank and back.		
7.1.1.3.						

- 7.2.) Current List of Routes7.2.1.) Minibus taxi-type service
- Madibogo-Pan (Setla-Kgobi Rural) (Origin), Delareyville (Destination) -BRCNWMATHUTA06(62016461004010042746)From Madibogopan through Madibogo to Delareyville taxi rank and back. 7.2.1.1.

1) AON	WN/A1753822)	Karabo Seroto Sepoteng Moloisane 8811155261086	<ol> <li>PO BOX19, MAGA Ngobi-Cyferskuil Ta</li> </ol>	LISBURG, MAGALISBURG, 2001
4) LNW 6)	N/A86259	Additional Authority	5) 1 x 15 (Seating) Gazette Number:	Nwnatgaz00003 (26 Apr 2017)
7.1.) Pro 7.1.1.)	posed List of Routes Minibus taxi-type se	ervice		
7.1.1.1.	Ngobi taxi rank thi	Origin), Bela-Bela (Moretele Rural) (Destination rough Swartboom, Dipetlwane, Tlounane, Voyen lwane, Mmukubyane, Tlholwe Bollatlokwe, Jaml	teen, Olverton, Cyferskuil, Radium	R101 Transactie,
7.1.1.2.	BRCNWNGOBI02	tural) (Origin), Kopanong Shopping Complex (D 2(6201K46001DE00047801)From Ngobi taxi rar il, Valman, Tloonane, Pienarsrivier, Radium, R10	k through Transactie, Swartboom, I	
7.2.) Cur 7.2.1.)	rrent List of Routes Minibus taxi-type se	ervice		
7.2.1.1.	Ngobi taxi rank thi	Origin), Bela-Bela (Moretele Rural) (Destination rough Swartboom, Dipetlwane, Tlounane, Voyen lwane, Mmukubyane, Tlholwe Bollatlokwe, Jamb	teen, Olverton, Cyferskuil, Radium	R101 Transactie,
,	WN/A1753832)	Karabo Seroto Sepoteng Moloisane 8811155261086	Ngobi-Cyferskuil Ta	LISBURG, MAGALISBURG, 2001 xi Association
4) LNW 6)	N/A127905	Additional Authority	5) 1 x 13 (Seating) Gazette Number:	Nwnatgaz00003 (26 Apr 2017)
7.1.) Pro 7.1.1.)	posed List of Routes Minibus taxi-type se	ervice		
7.1.1.1.	Ngobi taxi rank thi	Origin), Bela-Bela (Moretele Rural) (Destination rough Swartboom, Dipetlwane, Tlounane, Voyen lwane, Mmukubyane, Tlholwe Bollatlokwe, Jamb	teen, Olverton, Cyferskuil, Radium	R101 Transactie,
7.1.1.2.	BRCNWNGOBIO	tural) (Origin), Kopanong Shopping Complex (D 2(6201K46001DE00047801)From Ngobi taxi rar il, Valman, Tloonane, Pienarsrivier, Radium, R10	k through Transactie, Swartboom, I	
7.2.) Cur 7.2.1.)	rrent List of Routes Minibus taxi-type se	ervice		
7.2.1.1.	BRCNWNGOBI02	ural) (Origin), Kopanong Shopping Complex (D 2(6201K46001DE00047801)From Ngobi taxi rar il, Valman, Tloonane, Pienarsrivier, Radium, R10	k through Transactie, Swartboom, I	
1) AON	WN/A1754712)	SELALEDI SIMON APHANE 5605165857088		ILDT, TSHWANE, 0251 Letlhabile Long Distance Taxi Association

<ol> <li>4) LNWN/A11010</li> <li>6)</li> </ol>	Additional Authority	5) 1 x 14 (Seating) Gazette Number:	Nwnatgaz00003 (26 Apr 2017)

- 7.1.) Proposed List of Routes
- Minibus taxi-type service 7.1.1.)
- 7.1.1.1. Brits (Brits) (Origin), Brits (Brits) (Destination) - BRCNWBULLDTA03(6205P76205P700046628)From Brits taxi rank via Lospenfontein, Geluk, Bethanie, Modikoe and Barseba taxi rank and back to Brits.
- Brits (Brits) (Origin), Mabopane (Pretoria Rural) (Destination) BRCNWBULLDTA05(6205P712062J10046653)From Brits 7.1.1.2 bus taxi rank to Mabopane station rank through R566, De Wildt, Ramogodi, Zone 4,16,Leah Mangope highway, Hebron, Morula sun, Block B,C, Lebanon and Beirut to Mabopane station taxi rank and back using the same route.
- Brits (Origin), Pretoria (Destination) BRCNWLTA08(6100251100HM10046909)From Brits taxi rank to Burgersford 7.1.1.3. through Pretoria, Groblestaal, Jane Furse till Burgersford and back taxi rank and back.
- 7.2.) Current List of Routes
- 7.2.1.) Minibus taxi-type service
- 7.2.1.1. Brits (Brits) (Origin), Mabopane (Pretoria Rural) (Destination) - BRCNWBULLDTA05(6205P712062J10046653)From Brits bus taxi rank to Mabopane station rank through R566, De Wildt, Ramogodi, Zone 4,16,Leah Mangope highway, Hebron, Morula sun, Block B,C, Lebanon and Beirut to Mabopane station taxi rank and back using the same route.
- Brits (Brits) (Origin), Brits (Brits) (Destination) BRCNWBULLDTA03(6205P76205P700046628)From Brits taxi rank via 7.2.1.2. Lospenfontein, Geluk, Bethanie, Modikoe and Barseba taxi rank and back to Brits.

1)	AONWN/A1758642)	Thapelo Simon Seanyane 65110159110843)
----	-----------------	--

4) LNWN/A126306 Additional Authority 6)

Box 212, Magogoe Village, MAFIKENG, 2745 Bophirima Long and Local Distance Taxi Association 5) 1 x 13 (Seating) Gazette Number: Nwnatgaz00003 (26 Apr 2017)

- 7.1.) Proposed List of Routes
- 7.1.1.) Minibus taxi-type service
- Bradford park taxi rank (Origin), Durban Metro (Destination) BRCNWBOLLDTA89(60024Y21004R10207393)From 7.1.1.1 Mahikeng Bradford Park taxi rank in Mahikeng, proceed to R503 Lichtenburg through Coligny, via Klerksdorp, proceed to R76 Kroonstad through Bethlehem, N3 Harrismith, Pietermaritzburg to Durban and back.
- 7.1.1.2 Bradford park taxi rank (Origin), polokwane (Destination) - BRCNWBOLLDTA91(60024Y5100P710207395)From Mahikeng Bradford Park Taxi rank into Mandela Drive, turn left into R49, oTTOSHOOP, join N4 through Zeerust, proceed through Swartruggens through Rustenburg, proceed to R566 through Rosslyn to Warmbad or Modimolle, Mokgopong, Mokopane, Polokwane (Moria) and back with the same route.
- Mafikeng Taxi Rank (Origin), Langa Taxi Rank (Destination) BRCNWBOLLDTA92(6000YX40013910207396)From 7.1.1.3 Mahikeng taxi rank near Spar Market, turn left into Main Street, proceed into R27 via Madibe, Setlagole, Stella and Vruburg and proceed into R47 via Taung, Hartswater, Jan Kempdorp, Warrenton, proceed into N12 to Victoria West and Three Sisters, proceed into N1 to Beaufort West, Lainsburg, Touws River, Worcester, Paarl, Bellville into Cape Town, Langa taxi rank and back.
- 7.2.) Current List of Routes
- 7.2.1.) Minibus taxi-type service
- 7.2.1.1. Bradford park taxi rank (Origin), polokwane (Destination) - BRCNWBOLLDTA91(60024Y5100P710207395)From Mahikeng Bradford Park Taxi rank into Mandela Drive, turn left into R49, oTTOSHOOP, join N4 through Zeerust, proceed through Swartruggens through Rustenburg, proceed to R566 through Rosslyn to Warmbad or Modimolle, Mokgopong, Mokopane, Polokwane (Moria) and back with the same route.
- 1) AONWN/A1758772) Tefo Edwin Motsogi 6801165793089 New OL
- not available 4)
- 6)
- 7.1.) Proposed List of Routes
- Unscheduled service 7.1.1.)

3) P.O BOX 134, BRITS, BRITS, 0250 5) 1 x 9 (Seating) Nwnatgaz00003 (26 Apr 2017) Gazette Number:

bloed street taxi rank and back.

7.1.1.1. Brits (Brits) (Origin), Brits (Brits) (Destination) - brenwcharterservice01(6205P76205P700227980)From Brits to all places situated within the boundaries of Republic of South Africa and back.

1) AON	WN/A1762112)	Peter George Ukhwezi Khandisa	3) 6422 Maphongo Str	eet, Ikageng, Potchefstroom, 2539
<ul><li>4) not a</li><li>6)</li></ul>	vailable	7811135324088 New OL	5) 1 x 15 (Seating) Gazette Number:	Nwnatgaz00003 (26 Apr 2017)
7.1.) Pro 7.1.1.)	oposed List of Rout Charter service	tes		
7.1.1.1.	BRCNWPOTC	(Potchefstroom) (Origin), Potchefstroom (Potchefstroo HATTER01(62014562014500235258)The conveyance ps from pick up points within the North West Province	e of passengers and their persona	
1) AON	WN/A1766932)	M Mogale 4604295500081		abile, Letlhabile, 0264 Letlhabile & Long Distance Taxi Association
<ul><li>4) LNW</li><li>6)</li></ul>	VN/A95723	Additional Authority	5) 1 x 13 (Seating) Gazette Number:	Nwnatgaz00003 (26 Apr 2017)
7.1.) Pro 7.1.1.)	oposed List of Rout Minibus taxi-typ			
7.1.1.1.	Brits (Brits) (O BRCNWBULL and turn left thr and	rigin), Ga-Rankuwa Zone16 (Ga Rankuwa) (Destinatio DTA07(6205P712061Z10046906)From Brits taxi ranl ough Ramogodi (Hoekfontein)to Ga-rankuwa Hospita	k through Mmakau, Jealous dowr	
- 1 1 0		ne 16 back to Brits using the same route.		
7.1.1.2.		Pretoria (Destination) - BRCNWLTA08(6100251100H a, Groblestaal, Jane Furse till Burgersford and back tax		k to Burgersford
7.1.1.3.		t (Origin), Rietgat (Brits Rural) (Destination) - BRCN amogaleskraal, Letlhabile, Maboloka to Rietgat(Letlha		57)From Brits taxi
7.2.) Cu 7.2.1.)	rrent List of Route Minibus taxi-typ			
7.2.1.1.	Brits Taxi Rank	(Origin), Rietgat (Brits Rural) (Destination) - BRCNV amogaleskraal, Letlhabile, Maboloka to Rietgat(Letlha		57)From Brits taxi
7.2.1.2.		Pretoria (Destination) - BRCNWLTA08(6100251100H a, Groblestaal, Jane Furse till Burgersford and back tax		k to Burgersford
1) AON	IWN/A1768002)	Moneri Evelyn Matshanda 50121907700813)	P.O Box 273. Maka	panstad, Makapanstad, 0404
	VN/A125184	Additional Authority	Makapanstad United 5) 1 x 15 (Seating) Gazette Number:	
7.1.) Pro 7.1.1.)	oposed List of Rout Minibus taxi-typ			
7.1.1.1	Makapanstad (M BRCNWMAU	Voretele Rural) (Origin), Lebotloane (Moretele Rural) T01(62056O6201JV00046495)From Makapanstad taxi abedi, Bedwang, Slaagboom, Bollantlokwe, Thiolwe, I	i rank through Tladistad, Moema	
7.1.1.2.	Makapanstad ta	Moretele Rural) (Origin), Pretoria (Destination) - BRC ixi rank through Swartdamstad, Moeka, Ratjiepane, Mo nto Paul Kruger street, Boom street, Andries street, Ve	otla, Soutpan, Soshanguve, Onder	rstepoort,

# 7.2.) Current List of Routes 7.2.1.) Minibus taxi-type

Minibus taxi-type service

7.2.1.1. Makapanstad (Moretele Rural) (Origin), Lebotloane (Moretele Rural) (Destination) -BRCNWMAUT01(62056O6201JV00046495)From Makapanstad taxi rank through Tladistad, Moema Lekgolo, Dikabu, Moretele, Ga habedi, Bedwang, Slaagboom, Bollantlokwe, Thiolwe, Littie, Lebotloane and back with the same route.

1) AON	WN/A1769022)	Frans Kebaabetswe Letsebe	3) p.o.box 184, Bedwa	
4) LNW 6)	N/A127894	9005126061084 Additional Authority	Ngobi-Cyferskuil T 5) 1 x 15 (Seating) Gazette Number:	axi Association Nwnatgaz00003 (26 Apr 2017)
7.1.) Pro 7.1.1.)	posed List of Rout Minibus taxi-type			
7.1.1.1.	Ngobi taxi rank	ak (Origin), Bela-Bela (Moretele Rural) (Destination through Swartboom, Dipetlwane, Tlounane, Voyer potlwane, Mmukubyane, Tlholwe Bollatlokwe, Jam	teen, Olverton, Cyferskuil, Radium	R101 Transactie,
7.1.1.2.	BRCNWNGOE	e Rural) (Origin), Kopanong Shopping Complex (E BI02(6201K46001DE00047801)From Ngobi taxi ra skuil, Valman, Tloonane, Pienarsrivier, Radium, R1	nk through Transactie, Swartboom,	
7.2.) Cu 7.2.1.)	rrent List of Routes Minibus taxi-type			
7.2.1.1.	BRCNWNGOE	e Rural) (Origin), Kopanong Shopping Complex (E BI02(6201K46001DE00047801)From Ngobi taxi ra skuil, Valman, Tloonane, Pienarsrivier, Radium, R1	nk through Transactie, Swartboom,	
,	WN/A1770262)	Thomo Ambros Maoto 7301145647082	Brits United Local	abile, LETLHABILE, 0264 Letlhabile & Long Distance Taxi Association
4) LNW 6)	N/A105616	Additional Authority	5) 1 x 15 (Seating) Gazette Number:	Nwnatgaz00003 (26 Apr 2017)
7.1.) Pro 7.1.1.)	posed List of Rout Minibus taxi-type			
7.1.1.1.		: (Origin), Rietgat (Brits Rural) (Destination) - BRC amogaleskraal, Letlhabile, Maboloka to Rietgat(Let		957)From Brits taxi
7.1.1.2.	BRCNWLEB08	polokwane pick `n pay taxi rank (Pietersburg) (Dest 8(610025520AJX10058054)From Brits through ind h till Polokwane taxi rank and back.		ighway, join n1
7.1.1.3.	bus taxi rank to	rigin), Mabopane (Pretoria Rural) (Destination) - B Mabopane station rank through R566, De Wildt, R ock B,C, Lebanon and Beirut to Mabopane station ta	amogodi, Zone 4,16,Leah Mangope	highway, Hebron,
7.2.) Cur 7.2.1.)	rrent List of Routes Minibus taxi-type			
7.2.1.1.	Brits (Brits) (Or bus taxi rank to	rigin), Mabopane (Pretoria Rural) (Destination) - Bl Mabopane station rank through R566, De Wildt, R bek B,C, Lebanon and Beirut to Mabopane station ta	amogodi, Zone 4,16,Leah Mangope	highway, Hebron,

Brits Taxi Rank (Origin), Rietgat (Brits Rural) (Destination) - BRCNWLEB07(6000Z86201FN00057957)From Brits taxi 7.2.1.2. rank through Mamogaleskraal, Letlhabile, Maboloka to Rietgat(Letlhakaneng) and back.

1) AON	WN/A1772822)	Dokotela Wilson Musekwa	3) P O Box 2291 Bri	ts, Brits, 0250 Brits Local & Long
5110185390087		Distance Taxi Operators		
4) LINWI 6)	N/A93217	Additional Authority	5) 1 x 13 (Seating) Gazette Number:	Nwnatgaz00003 (26 Apr 2017)
71) Pro	posed List of Route	25		
7.1.1.)	Minibus taxi-type			
7.1.1.1.				
7.2.) Cur 7.2.1.)	rent List of Routes Minibus taxi-type			
7.2.1.1.	7.2.1.1. Brits (Brits) (Origin), Thabazimbi (Destination) - BRCBLADTO09(6205P75100KO10046605)From Brits Mini taxi rank corner, Mcclean and Kooperasie street join Pienaar street, turn left to Hendrick verwoerd street to R511 to Klipkop, Sandrift, Kameeldrift, Atlanta, Koedoeskop until R510, turn to Thabazimbi through Jordan street turn left to Van der byl street to Thabazimbi taxi rank and back with the same route. ALTERNATIVE ROUTE From Brits mini rank through Landbou,Rashoop,Kleinfontein,Klipvoor,Sandrift,Beestekraal,Slaagkraal,Atlanta,Koedoesskop,Northam,to Thabazimbi and back to Brits.			
1) AONV	WN/A1779422)	Simon Ramokobisane Tlharesengwe 7811125327083	, , , , , , , , , , , , , , , , , , , ,	svlei, Biesiesvlei, 2755 Bophirima stance Taxi Association
<ol> <li>4) LNW1</li> <li>6)</li> </ol>	N/A126294	Additional Authority	5) 1 x 14 (Seating) Gazette Number:	Nwnatgaz00003 (26 Apr 2017)
7.1.) Proj 7.1.1.)	posed List of Route Minibus taxi-type			
7.1.1.1.	Mafikeng Taxi Rank (Origin), Langa Taxi Rank (Destination) - BRCNWBOLLDTA92(6000YX40013910207396)From Mahikeng taxi rank near Spar Market, turn left into Main Street, proceed into R27 via Madibe, Setlagole, Stella and Vruburg and proceed into R47 via Taung, Hartswater, Jan Kempdorp, Warrenton, proceed into N12 to Victoria West and Three Sisters, proceed into N1 to Beaufort West, Lainsburg, Touws River, Worcester, Paarl, Bellville into Cape Town, Langa taxi rank and back.			le, Stella and Victoria West and
7.1.1.2.	Bradford park taxi rank (Origin), polokwane (Destination) - BRCNWBOLLDTA91(60024Y5100P710207395)From Mahikeng Bradford Park Taxi rank into Mandela Drive, turn left into R49, oTTOSHOOP, join N4 through Zeerust, proceed through Swartruggens through Rustenburg, proceed to R566 through Rosslyn to Warmbad or Modimolle,Mokgopong, Mokopane, Polokwane (Moria)and back with the same route.			

- 7.1.1.3. Bradford park taxi rank (Origin), Durban Metro (Destination) BRCNWBOLLDTA90(60024Y21004R10207394)From Mahikeng Bradford Park taxi rank in Mahikeng, proceed to R503 Lichtenburg through Coligny, via Klerksdorp, proceed to R76 Kroonstad through Bethlehem, N3 Harrismith, Pietermaritzburg to Durban and back.
- 7.2.) Current List of Routes
- 7.2.1.) Minibus taxi-type service
- 7.2.1.1. Mafikeng Taxi Rank (Origin), Langa Taxi Rank (Destination) BRCNWBOLLDTA92(6000YX40013910207396)From Mahikeng taxi rank near Spar Market, turn left into Main Street, proceed into R27 via Madibe, Setlagole, Stella and Vruburg and proceed into R47 via Taung, Hartswater, Jan Kempdorp, Warrenton, proceed into N12 to Victoria West and Three Sisters, proceed into N1 to Beaufort West, Lainsburg, Touws River, Worcester, Paarl, Bellville into Cape Town, Langa taxi rank and back.

1) AONWN/A1781672)

LEBOGANG MOKOTEDI 80073055060883)

PO BOX 703, Pomfret, Pomfret, 8619 Kagisano Taxi Association

# STAATSKOERANT, 13 OKTOBER 2017

No. 41174 341

4) LNW 6)	N/A95327	Additional Authority	5) 1 x 15 (Seating) Gazette Number:	Nwnatgaz00003 (26 Apr 2017)	
7.1.) Pro 7.1.1.)	posed List of Rout Minibus taxi-type				
7.1.1.1.		o Rural) (Origin), Vryburg (Vryburg) (Destination) - BR urg taxi rank and back.	CNWKAGISAN012(6201596	2015Y10166437)From	
7.1.1.2.		ano Rural) (Origin), Pietersburg (Destination) - BRCNW 1k via Vryburg, R47, R375, Krugersdorp, R28,N1 to Piet		)H410169943)From	
7.1.1.3.		ano Rural) (Origin), Mafikeng (Destination) - BRCNWK ak via Vryburg to Mafikeng taxi rank and back.	AGISANO016(62015Q6100C	0110170268)From	
7.2.) Cur 7.2.1.)	rent List of Routes Minibus taxi-type				
7.2.1.1.		o Rural) (Origin), Vryburg (Vryburg) (Destination) - BR urg taxi rank and back.	CNWKAGISAN012(6201596	2015Y10166437)From	
,	WN/A1781682)	LEBOGANG MOKOTEDI 80073055060883)	Association	ret, Pomfret, 8619 Kagisano Taxi	
<ol> <li>4) not av</li> <li>6)</li> </ol>	vailable	New OL	5) 1 x 15 (Seating) Gazette Number:	Nwnatgaz00003 (26 Apr 2017)	
7.1.) Pro 7.1.1.) 7.1.1.1.				010510191307)From	
	WN/A1782502) railable	KEVIN PULE SEROKE 66022856020893) New OL	339B, BLOCK B, I 5) 1 x 15 (Seating) Gazette Number:	BAKERVILLE, LICHTENBURG, 2745 Nwnatgaz00003 (26 Apr 2017)	
7.1.) Pro 7.1.1.)	posed List of Rout Charter service	es			
7.1.1.1					
1) AON	WN/A1784382)	Daniel Molefe 6108165577086	<ol> <li>Box 2991, Brits, BR Distance Taxi Opera</li> </ol>	ITS, 0250 Brits Local & Long ttors	
4) LNW 6)	N/A112444	Additional Authority	5) 1 x 15 (Seating) Gazette Number:	Nwnatgaz00003 (26 Apr 2017)	
7.1.) Pro 7.1.1.)	posed List of Rout Minibus taxi-type				
7.1.1.1.	Brits Taxi Rank BRCNWBLALI R101, Hamman	(Origin), MALAMULELE TAXI RANK (Destination) - DTO014(6000Z85001CW10204239)From Brits main tax skraal, Pienaars rivier, Bele-bela, Modimolle,Mookgopor tto R587, via Elim turn into Makhado via Thoho-ya-ndou	i rank, join (R511), turn into R ng, Mokopane, polokwane taxi	rank, join N1 to	
	alternative				
		taxi rank (R511) into R566 toward Rosslyn join N1 to Petsi, Maphalla, Belleville to Giyane to Malamulele taxi ra		R81 to Dikgale,	

7.1.1.2.	Brits (Brits) (Origin), Pietersburg Central (Pietersburg) (Destination) - BRCNWBLADTO01(6205P752090G10046586)From Brits taxi rank district Brits to Louis Trichardt via Pietersburg and back to Brits with the same route.				
7.2.) Cur 7.2.1.)	rrent List of Routes Minibus taxi-type s	service			
7.2.1.1.		gin), Pietersburg Central (Pietersburg) (Destination) - O01(6205P752090G10046586)From Brits taxi rank di a the same route.	strict Brits to Louis Trichardt v	via Pietersburg and	
1) AON	WN/A1785312)	Velile David Motlhatlhego 79090458420803)	Box 1044, Madibog Thusano Taxi Asso	go, Madibogo, 2772 Madibogo	
4) LNW 6)	N/A110862	Additional Authority	5) 1 x 14 (Seating) Gazette Number:	Nwnatgaz00003 (26 Apr 2017)	
7.1.) Pro 7.1.1.)	posed List of Routes Minibus taxi-type s				
7.1.1.1.	BRCNWMATHU	Kgobi Rural) (Origin), Mafikeng (Mmabatho) (Destin JTA04(6201CF62053U10042691)From Madibogo Ta: turn right into Warren Street to Mafikeng Taxi Rank a	ki Rank through Setlagole join	R27 road enter	
7.1.1.2.		teng Rural) (Origin), Vryburg Town Rank(Vryburg) (I UTA11(6209YA6000Z510199731)From Madibogo Ta		lla to Vryburg Taxi	
7.1.1.3.	1.1.3. Madibogo (Setla-Kgobi Rural) (Origin), Johannesburg South (Destination) - BRCNWMATHUTA07(6201CF11008Z10042864)From Madibogo taxi rank through Delareyville, Sannieshof, Biesiesvlei, Coligny, Ventersdorp, Randfontein, Krugersdorp, Roodepoort to Park city taxi rank in Johannesburg and back with the same route.				
7.2.) Cur 7.2.1.)	rrent List of Routes Minibus taxi-type s	service			
7.2.1.1.	BRCNWMATHU	Kgobi Rural) (Origin), Mafikeng (Mmabatho) (Destin JTA04(6201CF62053U10042691)From Madibogo Ta: turn right into Warren Street to Mafikeng Taxi Rank a	ki Rank through Setlagole join	R27 road enter	
1) AON	WN/A1786102)	Kesenogile Sarah Nkacha 63122310320803)		go, Madibogo, 8655 Madibogo	
4) LNW 6)	N/A6966	Additional Authority	Thusano Taxi Assoc 5) 1 x 13 (Seating) Gazette Number:	ciation Nwnatgaz00003 (26 Apr 2017)	
7.1.) Pro 7.1.1.)	<ul><li>7.1.) Proposed List of Routes</li><li>7.1.1.) Minibus taxi-type service</li></ul>				
7.1.1.1.	<ol> <li>Madibogo (Setla-Kgobi Rural) (Origin), Johannesburg South (Destination) - BRCNWMATHUTA07(6201CF11008Z10042864)From Madibogo taxi rank through Delareyville, Sannieshof, Biesiesvlei, Coligny, Ventersdorp, Randfontein, Krugersdorp, Roodepoort to Park city taxi rank in Johannesburg and back with the same route.</li> </ol>				
7.1.1.2.		Kgobi Rural) (Origin), Delareyville (Delareyville) (De JTA05(6201CF6201CP10042740)From Madibogo tax		and back.	
7.1.1.3.	Madibogo (Setla-Kgobi Rural) (Origin), Klerksdorp (Destination) - BRCNWMATHUTA02(6201CF62017A10042688)From Madibogo through Delaryville, Ottosdal, Haartebeesfontein turn right in to main street and left into North street to Klerksdorp Taxi Rank and back.				

- 7.2.) Current List of Routes7.2.1.) Minibus taxi-type service

7.2.1.1. Madibogo (Setla-Kgobi Rural) (Origin), Klerksdorp (Destination) - BRCNWMATHUTA02(6201CF62017A10042688)From Madibogo through Delaryville, Ottosdal, Haartebeesfontein turn right in to main street and left into North street to Klerksdorp Taxi Rank and back.

1) AON	WN/A1786152)	Kesenogile Sarah Nkacha 63122310320803)	P/Box 580, Madibog	o, Madibogo, 8655 Madibogo	
4) LNW	N/A120703	Additional Authority	Thusano Taxi Associ 5) 1 x 13 (Seating) Gazette Number:	ation Nwnatgaz00003 (26 Apr 2017)	
7.1.) Proj 7.1.1.)	posed List of Routes Minibus taxi-type se	ervice			
7.1.1.1.		Kgobi Rural) (Origin), Klerksdorp (Destination) - BRCN Delaryville, Ottosdal, Haartebeesfontein turn right in ank and back.			
7.1.1.2.	BRCNWMATHU	Kgobi Rural) (Origin), Johannesburg South (Destination TA07(6201CF11008Z10042864)From Madibogo taxi ra orp, Randfontein, Krugersdorp, Roodepoort to Park city	ank through Delareyville, San		
7.1.1.3.		etla-Kgobi Rural) (Origin), Delareyville (Destination) - TA06(62016461004010042746)From Madibogopan thr	ough Madibogo to Delareyvil	le taxi rank and back.	
7.2.) Cur 7.2.1.)	rent List of Routes Minibus taxi-type se	ervice			
7.2.1.1.		tla-Kgobi Rural) (Origin), Delareyville (Destination) - TA06(62016461004010042746)From Madibogopan thr	ough Madibogo to Delareyvil	le taxi rank and back.	
1) AON	WN/A1790322)	Intlafatso Maring Maruping 6607090551082	NUMBER	udi Location, Vryburg, 8601 RAS	
<ul><li>4) LNW1</li><li>6)</li></ul>	N/A132072	Additional Authority	5) 1 x 15 (Seating) Gazette Number:	Nwnatgaz00003 (26 Apr 2017)	
7.1.) Proj 7.1.1.)	posed List of Routes Minibus taxi-type se	ervice			
7.1.1.1.	Vryburg Town Ra taxi rank to Pretori	nk(Vryburg) (Origin), Pretoria (Destination) - BRCNVT ia and back	FA019(6000Z51100HM10154	880)From Vryburg	
7.1.1.2.		nk(Vryburg) (Origin), Tlakgameng (Kagisano Rural) (E 6000Z562015U10155025)From Vryburg taxi rank to T			
7.1.1.3.	7.1.1.3. Vryburg (Origin), Vryburg (Destination) - BRCNWNAMTA129(6100M06100M000193548)From Vryburg taxi rank turn into Vry street, left into De kok street till military base, turn right and left between old military base and provincial hospital to Extension 25 and 28 and back.				
7.2.) Cur 7.2.1.)	rent List of Routes Minibus taxi-type se	ervice			
7.2.1.1.	Vryburg (Origin),	Vryburg (Destination) - BRCNWNAMTA129(6100M0 De kok street till military base, turn right and left betw			
1) AON	WN/A1792452)	MOLEKO SOLOMON MOLEKO 4210175233080	3) P.O. BOX 568, DEL 2770	AREYVILLE, DELAREYVILLE,	
<ol> <li>4) not av</li> <li>6)</li> </ol>	ailable	New OL	5) 1 x 13 (Seating) Gazette Number:	Nwnatgaz00003 (26 Apr 2017)	
7.1.) Proj	posed List of Routes				

# **344** No. 41174

# 7.1.1.) Charter service

7.1.1.1. Vrischgewaagdt (Greater Delareyville Rural) (Origin), Vrischgewaagdt (Greater Delareyville Rural) (Destination) -BRCNWCHARTERVRIS01(620BH1620BH100235441)From Vrischgewaagd to all provinces situated within the RSA. The conveyance of such party may be undertaken for the purpose of forward and return journey as a unit attending one or more of the following: Wedding, Funerals, Religious, Sports, Gatherings, Picnics and similar kind of organised entertainment or recreation.

1) AONWN/A1792982)	Gaonakgosi Edwin Motsage	3) P O Box 882, Taung	Station, Taung, 9700 Greater
	8109155667083	Taung United Taxi as	ssociation
4) LNWN/A96174	Amendment of Route	5) 1 x 14 (Seating)	
6)		Gazette Number:	Nwnatgaz00003 (26 Apr 2017)

7.1.) Proposed List of Routes

7.1.1.) Minibus taxi-type service

7.1.1.1. Taung Taxi Rank (Origin), Hartswater Taxi Rank (Destination) - BRCNWGTUTA026(6000RK9001DF10166945)From Taung taxi rank turn left to road N18 pass Magogong station,Pokwane taxi rank turn back left to DF Malan street to Hartswater taxi rank back.

- 7.1.1.2. Taung Taxi Rank (Origin), Kimberley Taxi Rank (Destination) BRCNWGTUTA35(6000RK90011V10166962)From Taung taxi rank,via Hartswater, Jankempsdorp,Warrenton to Kimberly taxi rank and back.
- 7.1.1.3. Taung Taxi Rank (Origin), Bloemfontein (Destination) BRCNWGTUTA110(6000RK71001G10191731)From Taung taxi rank through Hartswater, Jankemp dorp, Christiana, Hertzogville, Dealsville to Bloemfontein taxi rank and back.

# 7.2.) Current List of Routes

- 7.2.1.) Minibus taxi-type service
- 7.2.1.1. Taung Taxi Rank (Origin), Bloemfontein (Destination) BRCNWGTUTA110(6000RK71001G10191731)From Taung taxi rank through Hartswater, Jankemp dorp, Christiana, Hertzogville, Dealsville to Bloemfontein taxi rank and back.
- 7.2.1.2. Taung Taxi Rank (Origin), Kimberley Taxi Rank (Destination) BRCNWGTUTA35(6000RK90011V10166962)From Taung taxi rank, via Hartswater, Jankempsdorp, Warrenton to Kimberly taxi rank and back.
- 7.2.1.3. Taung Taxi Rank (Origin), Pampierstad Taxi Rank (Destination) BRCNWGUTA013(6000RK90011U10166965)From Taung taxi rank turn left to N18 via Magogong station and turn right to DF Malan street, to Hartswater taxi rank to Phokwane taxi rank, to Pampierstad taxi rank and back with the same route.

1)	AONWN/A1795762)	BUTINYANA SIMON MOEPANG
		4710095206082
4)	LNWN/A120465	Additional Authority

3) PO BOX 2457, TAUNG, TAUNG, 8580 Greater Taung United Taxi association
5) 1 x 21 (Seating) Gazette Number: Nwnatgaz00003 (26 Apr 2017)

7.1.) Proposed List of Routes

6)

7.1.1.) Minibus taxi-type service

- 7.1.1.1 Taung Taxi Rank (Origin), Randfontein (Destination) BRCNWGTUTA06(6000RK1100HV10166571)Route 1: From Taung taxi rank via Manthestad proceed to Matshneg to road R506 to Schweizer Reneke, turn right to R504 to Wolmaranstad turn left to N12 to Klerksdorp.
   Route 2. From Taung taxi rank via Manthestad proceed to Matshneg to road R506 to Schweizer Reneke, turn right to R504 to R504 to Wolmaranstad turn left N12 Klerksdorp, Potchefstroom, Carletonville, Finsburg to Randfontein and back
- 7.1.1.2. Taung Taxi Rank (Origin), Klerksdorp Taxi Rank(Klerksdorp) (Destination) -BRCNWGTUTA081(6000RK6000XZ10179690)From Taung taxi rank through Taung hospital, Matsheng, Schweizer-Reneke, Wolmaranstad to Klerksdorp taxi rank.
- 7.1.1.3. Taung Taxi Rank (Origin), Johannesburg Taxi Rank (Destination) BRCNWGTUTA087(6000RK1000Z310179694)From Taung taxi rank,Potchefstroom,Western area taxi rank,Roodepoort taxi rank,Krugersdorp taxi rank.Lenasia taxi rank to Johannesburg taxi rank and back.
- 7.2.) Current List of Routes
- 7.2.1.) Minibus taxi-type service

7.2.1.1.	2.1.1. Taung Taxi Rank (Origin), Randfontein (Destination) - BRCNWGTUTA06(6000RK1100HV10166571)Route 1: From Taung taxi rank via Manthestad proceed to Matshneg to road R506 to Schweizer Reneke, turn right to R504 to Wolmaranstad turn left to N12 to Klerksdorp. Route 2. From Taung taxi rank via Manthestad proceed to Matshneg to road R506 to Schweizer Reneke, turn rigght to R504 to Wolmaranstad turn left N12 Klerksdorp, Potchefstroom, Carletonville, Finsburg to Randfontein and back					
7.2.1.2.	BRCNWGTUT	ak (Origin), Klerksdorp Taxi Rank(Klerksdorp) (Des A081(6000RK6000XZ10179690)From Taung taxi r eke, Wolmaranstad to Klerksdorp taxi rank.		eng,		
1) AONV	WN/A1796172)	Shirilela Samuel Khoza 58060259300873)	P.O Box 650, Makap Makapanstad United	panstad, Makapanstad, 0404		
4) LNW1 6)	N/A130306	Additional Authority	5) 1 x 15 (Seating) Gazette Number:	Nwnatgaz00003 (26 Apr 2017)		
7.1.) Proj 7.1.1.)	posed List of Rout Minibus taxi-type					
7.1.1.1.	Dertig (Moretel BRCNWMAU)	e Rural) (Origin), Mabopane (Pretoria Rural) (Destii 103(6204RB12062J10046497)From Dertig Taxi Rar & Soutpan, Soshanguve to Mabopane Taxi Rank an	nk through Mathibestad, Makapanst	ad, Swartdam,		
7.1.1.2.	BRCNWMAU Mmatlhoale, No	Rank (Origin), Blood Street Taxi Rank(Pretoria) (De FA15(60012210012C10195426)From Moretele Taxi prikie,swartdam, Moeka,Ratiepan,Motla, Soutpan, S pommstreet,Andries street,vermeulen str, du Toits st	Rank through Ga-Habedi , Dikebu oshanguve, Onderstepoort, Wonder			
7.2.) Cur 7.2.1.)	rent List of Routes Minibus taxi-type					
7.2.1.1	Moretele Taxi F BRCNWMAUT Mmatlhoale, No	Rank (Origin), Blood Street Taxi Rank(Pretoria) (De FA15(60012210012C10195426)From Moretele Taxi orikie,swartdam, Moeka,Ratiepan,Motla, Soutpan, S oommstreet,Andries street,vermeulen str, du Toits st	Rank through Ga-Habedi , Dikebu oshanguve, Onderstepoort, Wonder			
<ol> <li>AONV</li> <li>not av</li> <li>6)</li> </ol>	WN/A1798682) vailable	James Pule Landman 7505105773080 New OL	<ul><li>3) PO Box 1748, Vrybi</li><li>5) 1 x 22 (Seating)</li><li>Gazette Number:</li></ul>	urg, Vryburg, 8600 Nwnatgaz00003 (26 Apr 2017)		
7.1.) Proj 7.1.1.)	posed List of Rout Charter service	es				
7.1.1.1.	BRCNWCHAT	ano Rural) (Origin), Ganyesa (Kagisano Rural) (Des ER2457(62015Q62015Q00238856)CONVEYENCI REPUBLIC OF SOUTH AFRICA.		TO ALL PROVINCES		
1) AONV	WN/A1799222)	Metsing Isaac Magajane 55070158680853)	587 Kgomongwe Str Lichtenburg, 2740	reet, Boikhutso Township,		
<ol> <li>4) not av</li> <li>6)</li> </ol>	ailable	New OL	5) 1 x 21 (Seating) Gazette Number:	Nwnatgaz00003 (26 Apr 2017)		
7.1.) Proj 7.1.1.)	posed List of Rout Charter service	es				
7.1.1.1.	all provinces sit The conveyance	rigin), Lichtenburg (Destination) - BRCNWCHART uated within the republic of South Africa. e of such party may undertake for the purpose of fow owing:weddings ,funerals ,religious gathering ,sport	ard and return journey as a unit atte	ending one or		
1) AONV	WN/A1800202)	Abraham Stemmer Mabena	3) POBOX804, Hamm	anskraal, Hammanskraal, 0401		

4) LNWN/A109951 6)	7508235529083 Additional Authority	Makapanstad Unite 5) 1 x 15 (Seating) Gazette Number:	d Taxi Association Nwnatgaz00003 (26 Apr 2017)			
7.1.) Proposed List of Rou						
7.1.1.1. Makapanstad ( Makapanstad t Wonderboom,	7.1.1.) Minibus taxi-type service					
BRCNWMAU	oretele Rural) (Origin), Mabopane (Pretoria Rural) ( T04(62056J12062J10046501)From Ratsiepane taxi k with the same route.		nguve to Mabopane			
7.2.) Current List of Route 7.2.1.) Minibus taxi-typ						
BRCNWMAU	oretele Rural) (Origin), Mabopane (Pretoria Rural) ( T04(62056J12062J10046501)From Ratsiepane taxi k with the same route.		nguve to Mabopane			
1) AONWN/A1800622)	Teko Patrick Mogapi 5703035565088	Madibogo Thusano	IADIBOGO, MADIBOGO, 2772 Taxi Association			
<ul><li>4) LNWN/A12137</li><li>6)</li></ul>	Additional Authority	5) 1 x 13 (Seating) Gazette Number:	Nwnatgaz00003 (26 Apr 2017)			
7.1.) Proposed List of Rou 7.1.1.) Minibus taxi-typ						
BRCNWMAT	la-Kgobi Rural) (Origin), Mafikeng (Mmabatho) (D HUTA03(6201CF62053U10042690)From Madibog Str turn right into Warren Street to Mafikeng Taxi R	go Taxi Rank through Setlagole join	R27 road enter			
BRCNWMAT	la-Kgobi Rural) (Origin), Johannesburg South (Des HUTA07(6201CF11008Z10042864)From Madibog rsdorp, Randfontein, Krugersdorp, Roodepoort to Pa	o taxi rank through Delareyville, Sa				
	tfikeng Rural) (Origin), Vryburg Town Rank(Vrybu HUTA11(6209YA6000Z510199731)From Madibog 		lla to Vryburg Taxi			
7.2.) Current List of Route 7.2.1.) Minibus taxi-typ						
<ul> <li>7.2.1.) Minibus taxi-type service</li> <li>7.2.1.1 Madibogo (Setla-Kgobi Rural) (Origin), Mafikeng (Mmabatho) (Destination) - BRCNWMATHUTA03(6201CF62053U10042690)From Madibogo Taxi Rank through Setlagole join R27 road enter through Main Str turn right into Warren Street to Mafikeng Taxi Rank and Back.</li> </ul>						
1) AONWN/A1801642)	Madiki Iim Mashaga 4511085220096	2) Deckye 1650 Versh	ırg, Vryburg, 8600 RAS NUMBER			
<ol> <li>AONWN/A1801642)</li> <li>LNWN/A78937</li> <li>6)</li> </ol>	Modihi Jim Machogo 4511085329086 Additional Authority	5) 1 x 13 (Seating) Gazette Number:	Nwnatgaz00003 (26 Apr 2017)			
7.1.) Proposed List of Rou 7.1.1.) Minibus taxi-typ						
7.1.1.1. Vryburg Town	Rank(Vryburg) (Origin), Dithakwaneng (Naledi Ru )21(6000Z5620B3N00156436)From Vryburg taxi ra	, , , , , , , , , , , , , , , , , , , ,				
	in), Johannesburg North (Roodepoort) (Destination) Rank Vry Street, Moffat Street,turn right to Market S					

Klerksdorp, Potchestroom to Johannesburg and back.

- 7.1.1.3. Vryburg (Origin), Vryburg (Destination) - BRCNWVTA01(6100M06100M000041818)From Huhudi Township Segawana street Hoofman Galeng street, Mosiapoa street, Oliva-Tambo street, Chris Naidoo street, Mandela Drive, voortreeker, Nelson street, Market street, Warrenweg street, Edwin - Frylinck street Spring bok street, Gemsbok street, proceed Ganyesa road street Molopo street Noord Street Moffat street to Vryburg taxi rank.
- 7.2.) Current List of Routes
- 7.2.1.) Minibus taxi-type service
- Vryburg (Origin), Vryburg (Destination) BRCNWVTA01(6100M06100M000041818)From Huhudi Township Segawana 7211 street Hoofman Galeng street, Mosiapoa street, Oliva-Tambo street, Chris Naidoo street, Mandela Drive, voortreeker, Nelson street, Market street, Warrenweg street, Edwin - Frylinck street Spring bok street, Gemsbok street, proceed Ganyesa road street Molopo street Noord Street Moffat street to Vryburg taxi rank.
- 1) AONWN/A1802132) Moses Semamai 6110065666084 3) 117 Voyi street, Huhudi, Vryburg, 8600 RAS NUMBER 4) LNWN/A75328 Additional Authority 6)
  - 5) 1 x 13 (Seating) Gazette Number: Nwnatgaz00003 (26 Apr 2017)

- 7.1.) Proposed List of Routes
- 7.1.1.) Minibus taxi-type service
- Vryburg (Origin), Vryburg (Destination) BRCNWVTA01(6100M06100M000041818)From Huhudi Township Segawana 7111 street Hoofman Galeng street, Mosiapoa street, Oliva-Tambo street, Chris Naidoo street, Mandela Drive, voortreeker, Nelson street, Market street, Warrenweg street, Edwin - Frylinck street Spring bok street, Gemsbok street, proceed Ganyesa road street Molopo street Noord Street Moffat street to Vryburg taxi rank.
- Vryburg Town Rank(Vryburg) (Origin), Pretoria (Destination) BRCNVTA019(6000Z51100HM10154880)From Vryburg 7.1.1.2 taxi rank to Pretoria and back
- 7.1.1.3 Vryburg Town Rank(Vryburg) (Origin), Tlakgameng (Kagisano Rural) (Destination) -BRCNWVTA018(6000Z562015U10155025)From Vryburg taxi rank to Tlaakgameng and back.
- 7.2.) Current List of Routes
- 7.2.1.) Minibus taxi-type service
- Vryburg (Origin), Vryburg (Destination) BRCNWVTA01(6100M06100M000041818)From Huhudi Township Segawana 7211 street Hoofman Galeng street, Mosiapoa street, Oliva-Tambo street, Chris Naidoo street, Mandela Drive, voortreeker, Nelson street, Market street, Warrenweg street, Edwin - Frylinck street Spring bok street, Gemsbok street, proceed Ganyesa road street Molopo street Noord Street Moffat street to Vryburg taxi rank.
- 1) AONWN/A1802712) Mojalefa Ben Bogatsu 6005155908083
- 4) LNWN/A110377 Additional Authority
- 6)

Almalgamated Taxi Association 5) 1 x 13 (Seating) Gazette Number: Nwnatgaz00003 (26 Apr 2017)

3) Box 78, Mareetsane, Mareetsane, 2716 Southern

- 7.1.) Proposed List of Routes
- 7.1.1.) Minibus taxi-type service
- Mareetsane (Mafikeng Rural) (Origin), Randburg Taxi Rank (Destination) -7.1.1.1. BRCNWSATA09(62051F1000ZB10200049)Mareetsane via Goedgevonden, Enelsrust, Deelpaan, Sannieshof,  $Biesisvlei, Coligny, Botonstyl, Vendersdorp, Klerkskraal, branvlei, \ Toronton, Pineheaven, Littleforce, Harnedue, Vedyl \ to \ Status and \ Statu$ Randburg Taxi Rank and back
- 7.1.1.2 Mareetsane (Mafikeng Rural) (Origin), Rustenburg Taxi Rank(Rustenburg) (Destination) -BRCNWSATA11(62051F6000YJ10200053)Mareetsane via Goedgevonden, Uitkyk, Gelukspan, Kalpan, Springbokpan, Itsoseng, Thusong, Lichtenburg, koster to Rustenburg taxi rank and back.
- Mareetsane (Mafikeng Rural) (Origin), Klerksdorp Taxi Rank(Klerksdorp) (Destination) -7.1.1.3 BRCNWSATA12(62051F6000XZ10200057)From Mareetsane via Goedgevonden, Enelsrust, Deelpan, Sannieshof, Kleinharts, Ottosdal, Haartebeesfontein, Alabama to Klerksdorp taxi rank and back.

7.2.) Current List of Routes

7.2.1.) Minibus taxi-type service

7.2.1.1. Mareetsane (Mafikeng Rural) (Origin), Klerksdorp Taxi Rank(Klerksdorp) (Destination) -BRCNWSATA12(62051F6000XZ10200057)From Mareetsane via Goedgevonden, Enelsrust, Deelpan, Sannieshof, Kleinharts, Ottosdal, Haartebeesfontein, Alabama to Klerksdorp taxi rank and back.

1)	AONW	VN/A1803282)	Thataone Justice Ramagapu 7703285536084	3) House No 730, Matlo	ding, Matloding, 2745
4) 6)	not ava	ailable	New OL	5) 1 x 22 (Seating) Gazette Number:	Nwnatgaz00003 (26 Apr 2017)
		oosed List of Routes Charter service			
7.1	.1.1.	brenwchartlogage Africa. The conveyance o	eng Rural) (Origin), Logageng (Mafikeng Rung(620B2P620B2P00224423)From Logagen f such party may undertake for the purpose or ving:weddings ,funerals ,religious gathering	ng to all provinces situated within the repul of foward and return journey as a unit atten	ding one or
		recration			
ĺ		VN/A1807372)	Eunice Makwatse Ntsimane 6004220848085	3) P.O.Box 1293, Bela Ngobi-Cyferskuil Tax	
4) 6)	LNWN	∛/A90199	Additional Authority	5) 1 x 15 (Seating) Gazette Number:	Nwnatgaz00003 (26 Apr 2017)
	/ 1	osed List of Routes Minibus taxi-type s			
	.1.1.	Ngobi (Moretele I BRCNWNGOBI0	Rural) (Origin), Kopanong Shopping Compl 2(6201K46001DE00047801)From Ngobi ta iil, Valman, Tloonane, Pienarsrivier, Radiur	xi rank through Transactie, Swartboom, D	
7.1	.1.2.	Ngobi taxi rank th	(Origin), Bela-Bela (Moretele Rural) (Destii rough Swartboom, Dipetlwane, Tlounane, V Iwane, Mmukubyane, Tlholwe Bollatlokwe	Voyenteen, Olverton, Cyferskuil, Radium R	101 Transactie,
	/	ent List of Routes Minibus taxi-type s	ervice		
7.2	.1.1.	Ngobi taxi rank th	(Origin), Bela-Bela (Moretele Rural) (Destin rough Swartboom, Dipetlwane, Tlounane, V Iwane, Mmukubyane, Tlholwe Bollatlokwe.	Voyenteen, Olverton, Cyferskuil, Radium R	101 Transactie,
1)	AONW	VN/A1808192)	L A Moeng 5311095460081	3) 543 Ext 1, Paardekraa	
4) 6)	LNWN	J/A130435	Additional Authority	Ngobi-Cyferskuil Tax 5) 1 x 15 (Seating) Gazette Number:	Nwnatgaz00003 (26 Apr 2017)
	· •	osed List of Routes Minibus taxi-type s	ervice		
	.1.1.	Ngobi Taxi Rank Ngobi taxi rank th	(Origin), Bela-Bela (Moretele Rural) (Destii rough Swartboom, Dipetlwane, Tlounane, V lwane, Mmukubyane, Tlholwe Bollatlokwe	Voyenteen, Olverton, Cyferskuil, Radium R	101 Transactie,
7.1	.1.2.		Rural) (Origin), Kopanong Shopping Compl 2(6201K46001DE00047801)From Ngobi ta		ipetloane, Voiteen,

Olverton Cyferskuil, Valman, Tloonane, Pienarsrivier, Radium, R101, Carousel, Babelegi, to Kopanong taxi rank and back.

- 7.2.) Current List of Routes
- 7.2.1.) Minibus taxi-type service
- 7.2.1.1. Ngobi Taxi Rank (Origin), Bela-Bela (Moretele Rural) (Destination) BRCNWNGOBI01(6000ZH620AJU00047702)From Ngobi taxi rank through Swartboom, Dipetlwane, Tlounane, Voyenteen, Olverton, Cyferskuil, Radium R101 Transactie, Slaagboom, Lebotlwane, Mmukubyane, Tlholwe Bollatlokwe, Jambo, R516, Bham Bazaar to Bela - Bela taxi rank and back.

1) AONWN/A1808212)	S olomon Ledi Maepa 6106295636087	<ol> <li>3914 Unit D, Exten Ngobi-Cyferskuil T</li> </ol>			
<ol> <li>4) LNWN/A112421</li> <li>6)</li> </ol>	Additional Authority	5) 1 x 13 (Seating) Gazette Number:	Nwnatgaz00003 (26 Apr 2017)		
<ul><li>7.1.) Proposed List of Routes</li><li>7.1.1.) Minibus taxi-type service</li></ul>					

- 7.1.1.1 Ngobi Taxi Rank (Origin), Bela-Bela (Moretele Rural) (Destination) BRCNWNGOBI01(6000ZH620AJU00047702)From Ngobi taxi rank through Swartboom, Dipetlwane, Tlounane, Voyenteen, Olverton, Cyferskuil, Radium R101 Transactie, Slaagboom, Lebotlwane, Mmukubyane, Tlholwe Bollatlokwe, Jambo, R516, Bham Bazaar to Bela - Bela taxi rank and back.
- 7.1.1.2. Ngobi (Moretele Rural) (Origin), Kopanong Shopping Complex (Destination) -BRCNWNGOBI02(6201K46001DE00047801)From Ngobi taxi rank through Transactie, Swartboom, Dipetloane, Voiteen, Olverton Cyferskuil, Valman, Tloonane, Pienarsrivier, Radium, R101, Carousel, Babelegi, to Kopanong taxi rank and back.
- 7.2.) Current List of Routes
- 7.2.1.) Minibus taxi-type service

7.2.1.1. Ngobi (Moretele Rural) (Origin), Kopanong Shopping Complex (Destination) -BRCNWNGOBI02(6201K46001DE00047801)From Ngobi taxi rank through Transactie, Swartboom, Dipetloane, Voiteen, Olverton Cyferskuil, Valman, Tloonane, Pienarsrivier, Radium, R101, Carousel, Babelegi, to Kopanong taxi rank and back.

- 1) AONWN/A1808252) Digang Martha Noraka 57092809120813)
- 4) LNWN/A8229 Additional Authority

P O Box 459, Bloemhof, Bloemhof, 2660 Lekwatemane Taxi Association 5) 1 x 15 (Seating) Gazette Number: Nwnatgaz00003 (26 Apr 2017)

7.1.) Proposed List of Routes

6)

7.1.1.) Minibus taxi-type service

7.1.1.1. Boitumelong (Christiana/Bloemhof Rural) (Origin), Bloemhof (Destination) -BRCNWLETETA06(620AHI61001H00052699)1. From Boitumelong to Bloemhof Taxi Rank and back. 2. From Bleomhof, Wolmaranstad, Klerksdorp Taxi Rank and back. 3. From Bloemhof, Wolmaranstad, Klerksdorp, Stilfontein, Potchefstroom to Johannesburg Taxi Rank and back. 4. From Bloemhof Taxi Rank to Kimberly via Christiana,Warrenton and back with the same route.

7.1.1.2. Boitumelong (Christiana/Bloemhof Rural) (Origin), Bloemhof (Destination) -BRCNWLETETA01(6201BB620AHI00046611)From Boitumelong Taxi Rank to Bloemhof Taxi Rank and back.

7.2.) Current List of Routes

7.2.1.) Minibus taxi-type service

7.2.1.1. Boitumelong (Christiana/Bloemhof Rural) (Origin), Bloemhof (Destination) -BRCNWLETETA01(6201BB620AHI00046611)From Boitumelong Taxi Rank to Bloemhof Taxi Rank and back.

1) AON	WN/A1808522)	Gaolatlhwe Hermanus Tsatsimpe 6502045634085	3) House No 6922, Exte	nsion 39, Mmabatho, 2745	
<ul><li>4) not av</li><li>6)</li></ul>	vailable N	ew OL	5) 1 x 15 (Seating) Gazette Number:	Nwnatgaz00003 (26 Apr 2017)	
7.1.) Pro 7.1.1.)	posed List of Routes Charter service				
7.1.1.1.	BRCNWCHARTEF LICHTENBURG TO PARTY MAY BE U ATEENDING ONE	ourg) (Origin), Lichtenburg (Lichtenburg) (Destination) · RTSATSIMPE(12017V12017W00247092)FROM PLAC O ALL PROVINCES SITUATED WITHIN THE REPU JNDERTAKE FOR THE PURPOSE OF FORWARD A OR MORE OF TEH FOLLOWING :- WEDDING, FUI SIMILAR KIND OF ORGANISED ENTERTAINMEN	E OF BUSINESS AT HOU BLIC OF RSA. THE CON ND RETURN JOURNEY A NERALS, RELIGIOUS EV	IVEYANCE OF SUCH	
1) AON	WN/A1809772)	I MATHONSI 7304205653081	<ol> <li>563 BLOCK F, SOSI Makapanstad United</li> </ol>	HANGUVE, PRETORIA, 0152 Taxi Association	
4) LNW 6)	N/A67830 A	dditional Authority	5) 1 x 22 (Seating) Gazette Number:	Nwnatgaz00003 (26 Apr 2017)	
7.1.) Pro 7.1.1.)	posed List of Routes Minibus taxi-type ser	vice			
7.1.1.1.	Makapanstad taxi ra	tele Rural) (Origin), Pretoria (Destination) - BRCNWM. nk through Swartdamstad, Moeka, Ratjiepane, Motla, So Paul Kruger street, Boom street, Andries street, Vermeulo k and back.	outpan, Soshanguve, Onders	tepoort,	
7.1.1.2.	BRCNWMAUT03(	ral) (Origin), Mabopane (Pretoria Rural) (Destination) - 6204RB12062J10046497)From Dertig Taxi Rank throug outpan, Soshanguve to Mabopane Taxi Rank and back.	h Mathibestad, Makapansta	d, Swartdam,	
7.2.) Cur 7.2.1.)	rrent List of Routes Minibus taxi-type ser	vice			
7.2.1.1.	BRCNWMAUT03(	ral) (Origin), Mabopane (Pretoria Rural) (Destination) - 6204RB12062J10046497)From Dertig Taxi Rank throug outpan, Soshanguve to Mabopane Taxi Rank and back.	h Mathibestad, Makapansta	d, Swartdam,	
1) AON	WN/A1810232)	PJ Mashamaite 5306285623084	3) P.O.Box 144, Mpheb		
4) LNW 6)	N/A109649 A	dditional Authority	Ngobi-Cyferskuil Taz 5) 1 x 14 (Seating) Gazette Number:	ki Association Nwnatgaz00003 (26 Apr 2017)	
7.1.) Pro 7.1.1.)	posed List of Routes Minibus taxi-type ser	vice			
7.1.1.1.					
7.1.1.2.	1.1.2. Ngobi Taxi Rank (Origin), Bela-Bela (Moretele Rural) (Destination) - BRCNWNGOBI01(6000ZH620AJU00047702)From Ngobi taxi rank through Swartboom, Dipetlwane, Tlounane, Voyenteen, Olverton, Cyferskuil, Radium R101 Transactie, Slaagboom, Lebotlwane, Mmukubyane, Tlholwe Bollatlokwe, Jambo, R516, Bham Bazaar to Bela - Bela taxi rank and back.				
7.2.) Cur 7.2.1.)	rrent List of Routes Minibus taxi-type ser	vice			
7.2.1.1.	Ngobi (Moretele Ru BRCNWNGOBI02(	ral) (Origin), Kopanong Shopping Complex (Destination 6201K46001DE00047801)From Ngobi taxi rank throug, Valman, Tloonane, Pienarsrivier, Radium, R101, Carou	h Transactie, Swartboom, D		

back.

1) AONWN/A1810242) PJ Mashamaite 5306285623084 3) P.O.Box 144, Mphebatho, TEMBA, 0407 Ngobi-Cyferskuil Taxi Association LNWN/A109648 Additional Authority 5) 1 x 15 (Seating) 4) Gazette Number: Nwnatgaz00003 (26 Apr 2017) 6) 7.1.) Proposed List of Routes 7.1.1.) Minibus taxi-type service Ngobi (Moretele Rural) (Origin), Kopanong Shopping Complex (Destination) -7.1.1.1. BRCNWNGOBI02(6201K46001DE00047801)From Ngobi taxi rank through Transactie, Swartboom, Dipetloane, Voiteen, Olverton Cyferskuil, Valman, Tloonane, Pienarsrivier, Radium, R101, Carousel, Babelegi, to Kopanong taxi rank and back. Ngobi Taxi Rank (Origin), Bela-Bela (Moretele Rural) (Destination) - BRCNWNGOBI01(6000ZH620AJU00047702)From 7.1.1.2. Ngobi taxi rank through Swartboom, Dipetlwane, Tlounane, Voyenteen, Olverton, Cyferskuil, Radium R101 Transactie, Slaagboom, Lebotlwane, Mmukubyane, Tlholwe Bollatlokwe, Jambo, R516, Bham Bazaar to Bela - Bela taxi rank and back. 7.2.) Current List of Routes 7.2.1.) Minibus taxi-type service 7.2.1.1. Ngobi Taxi Rank (Origin), Bela-Bela (Moretele Rural) (Destination) - BRCNWNGOBI01(6000ZH620AJU00047702)From Ngobi taxi rank through Swartboom, Dipetlwane, Tlounane, Voyenteen, Olverton, Cyferskuil, Radium R101 Transactie, Slaagboom, Lebotlwane, Mmukubyane, Tlholwe Bollatlokwe, Jambo, R516, Bham Bazaar to Bela - Bela taxi rank and back. 1) AONWN/A1811132) Salophy Kedibone Moledi 51031805610833) 2659 Zone 2, Ga-rankuwa, Ga-rankuwa, 0108 Klipgat Taxi Association 5) 1 x 13 (Seating) 4) LNWN/A85147 Additional Authority Nwnatgaz00003 (26 Apr 2017) 6) Gazette Number: 7.1.) Proposed List of Routes 7.1.1.) Minibus taxi-type service Klipgat (Brits Rural) (Origin), Akasia (Northern Pretoria) (Destination) - BRCNWKGT01(62062N1201GG10166763)From 7.1.1.1 Klipgat taxi rank load/offload at (Bhekie, Tsebe, Odi Hospital) turn right into Mangope highway load and offload at Midas, turn left into M20, Erasmus, load and offload Rosslyn until Akasia and back. Brits Rural (Origin), Mabopane (Destination) - BRCNWKGTA07(6100261100CC10192222)KLIPGAT - MABOPANE 7.1.1.2. From Klipgat taxi rank through Bheki, Tsebe, turn left towards Odi Prison, Block U Lebanon, Beirut into Mabopane Station taxi rank and back. ALTERNATIVE From Klipgat taxi rank through Bheki Tsebe, Odi Hospital turn left into Mangope Highway, Morula Sun, Morula View, Block D, Sun Valley turn left M17 into Mabopane Station taxi rank and back 7.2.) Current List of Routes 7.2.1.) Minibus taxi-type service 7.2.1.1 Klipgat (Brits Rural) (Origin), Akasia (Northern Pretoria) (Destination) - BRCNWKGT01(62062N1201GG10166763)From Klipgat taxi rank load/offload at (Bhekie, Tsebe, Odi Hospital) turn right into Mangope highway load and offload at Midas, turn left into M20, Erasmus, load and offload Rosslyn until Akasia and back. 1) AONWN/A1812742) Muriel Matilda Morake 5909140764082 3) 3645 block A, Letlhabile, Letlhabile, 0264 Letlhabile Brits United Local & Long Distance Taxi Association 4) LNWN/A125170 Additional Authority 5) 1 x 14 (Seating) 6) Gazette Number: Nwnatgaz00003 (26 Apr 2017) 7.1.) Proposed List of Routes

# 7.1.1.) Minibus taxi-type service

7.1.1.1. Letlhabile (Brits) (Origin), Erasmusrand (Pretoria) (Destination) - BRCNWLTA02(6205PB1205NY10046536)From Letlhabile taxi rank through Oskraal, Kgabalatsane, Hebron, Garankuwa Zone (15), Industrial side, Mangope high way till Erasmus taxi rank.

7.1.1.2. Letlhabile taxi Rank (Origin), Bloed Street Taxi Rank(Pretoria) (Destination) -BRCNWLEB02(6000Z910010010057912)Form Letlhabile taxi rank through Oskraal ,Maboloka,Kgabalatsane,Hebron ,Erusmus through M20, Rosslyn, Wonder Park and Joins PWV 9 (MABOPANE HIGHWAY), Pretoria North, Marabastad, into Schbart street or Andreis street left into Vermeulen street left into Du toit street or Beatrix street into Bloed street taxi rank and back.

- 7.2.) Current List of Routes
- 7.2.1.) Minibus taxi-type service
- 7.2.1.1. Letlhabile (Brits) (Origin), Erasmusrand (Pretoria) (Destination) BRCNWLTA02(6205PB1205NY10046536)From Letlhabile taxi rank through Oskraal, Kgabalatsane, Hebron, Garankuwa Zone (15), Industrial side, Mangope high way till Erasmus taxi rank.

1) AONWN/A1814772)	E .M Matsho 7908225641080	<ol> <li>P.O.Box 80, Radium, Ngobi, 0483 Ngobi-Cyferskuil Taxi Association</li> </ol>
<ul><li>4) LNWN/A109652</li><li>6)</li></ul>	Additional Authority	5) 1 x 15 (Seating) Gazette Number: Nwnatgaz00003 (26 Apr 2017)

- 7.1.) Proposed List of Routes
- 7.1.1.) Minibus taxi-type service
- 7.1.1.1. Ngobi Taxi Rank (Origin), Bela-Bela (Moretele Rural) (Destination) BRCNWNGOBI01(6000ZH620AJU00047702)From Ngobi taxi rank through Swartboom, Dipetlwane, Tlounane, Voyenteen, Olverton, Cyferskuil, Radium R101 Transactie, Slaagboom, Lebotlwane, Mmukubyane, Tlholwe Bollatlokwe, Jambo, R516, Bham Bazaar to Bela - Bela taxi rank and back.
- 7.1.1.2. Ngobi (Moretele Rural) (Origin), Kopanong Shopping Complex (Destination) -BRCNWNGOBI02(6201K46001DE00047801)From Ngobi taxi rank through Transactie, Swartboom, Dipetloane, Voiteen, Olverton Cyferskuil, Valman, Tloonane, Pienarsrivier, Radium, R101, Carousel, Babelegi, to Kopanong taxi rank and back.
- 7.2.) Current List of Routes
- 7.2.1.) Minibus taxi-type service
- 7.2.1.1. Ngobi (Moretele Rural) (Origin), Kopanong Shopping Complex (Destination) -BRCNWNGOBI02(6201K46001DE00047801)From Ngobi taxi rank through Transactie, Swartboom, Dipetloane, Voiteen, Olverton Cyferskuil, Valman, Tloonane, Pienarsrivier, Radium, R101, Carousel, Babelegi, to Kopanong taxi rank and back.

1)	AONWN/A1820132)	KEIKANTSEMANG BRENDA MOTSOENENG 8206160450081	3) 3549 ZONE 3, ITSO	OSENG, DITSOBOTLA, 2744
4) 6)	not available	New OL	5) 1 x 7 (Seating) Gazette Number:	Nwnatgaz00003 (26 Apr 2017)
7	) <b>D</b> 11'' ( <b>CD</b> (			

7.1.) Proposed List of Routes

7.1.1.) Charter service

7.1.1.1 Itsoseng Zone1 (Lichtenburg) (Origin), Itsoseng Zone1 (Lichtenburg) (Destination) -BRCNWCHARTERITSO(62017M62017M00236616)From Itsoseng to all provinces situated within the republic of South Africa. The conveyance of such party may undertake for the purpose of forward and return journey as a unit attending one or more of the following : wedding, funerals, religious gathering, sports or any similar kind of organised entertainment or recreation.

Mokaimang Alfred Borake 52122656850873)

1) AONWN/A1822332)

4) LNWN/A16186 Additional Authority

Boshoff Str 25, La' Hoff, Klerksdorp, 2571 Utlwanang Greater Transport Long Distance Taxi Association 5) 1 x 13 (Seating)

6)			Gazette Number:	Nwnatgaz00003 (26 Apr 2017)
7.1.) Prop 7.1.1.)	oosed List of Routes Minibus taxi-type s			
7.1.1.1.		in), Odendaalsrus (Odendaalsrus) (Destination) - BR unk to Odendaalsrus taxi rank and return.	CNWUGTA02(61009S7204WA1	0046105)From
7.1.1.2.		Rank(Klerksdorp) (Origin), Potchefstroom Taxi Ran 9(6000XZ60011A10046929)From Klerksdorp taxi r		return.
7.1.1.3.	1 ( 0	in), Bloemfontein (Destination) - BRCNWUGTA23 axi rank and return.	(61009S71001G10047904)From K	lerksdorp taxi rank
7.1.1.4.		in), Potchefstroom (Via Point 1), Vereeniging Rural 7(61009S1100AP10046092)From Klerksdorp taxi ra		ing taxi rank and
7.2.) Curr 7.2.1.)	rent List of Routes Minibus taxi-type s	service		
7.2.1.1.		in), Potchefstroom (Via Point 1), Vereeniging Rural 7(61009S1100AP10046092)From Klerksdorp taxi ra		ing taxi rank and
1) AONV	WN/A1822882)	Khasamola William Maluleka		Elandsrand, Brits, 0250 Brits
4) LNWN 6)	N/A112446	5601085437085 Additional Authority	Local & Long Distan 5) 1 x 16 (Seating) Gazette Number:	Nwnatgaz00003 (26 Apr 2017)
7.1.) Prop 7.1.1.)	posed List of Routes Minibus taxi-type s			
7.1.1.1.				
	alternative			
		axi rank R511 turn into R566 Proceed to Rosslyn to Moeketsi, Maphalla, Belleville to Giyani, Proceed t		ed to R81
7.1.1.2.	1.1.2. Brits (Brits) (Origin), Thabazimbi (Destination) - BRCBLADTO09(6205P75100KO10046605)From Brits Mini taxi rank corner, Mcclean and Kooperasie street join Pienaar street, turn left to Hendrick verwoerd street to R511 to Klipkop, Sandrift, Kameeldrift, Atlanta, Koedoeskop until R510, turn to Thabazimbi through Jordan street turn left to Van der byl street to Thabazimbi taxi rank and back with the same route. ALTERNATIVE ROUTE From Brits mini rank through Landbou,Rashoop,Kleinfontein,Klipvoor,Sandrift,Beestekraal,Slaagkraal,Atlanta,Koedoesskop,Northam,to Thabazimbi and back to Brits.			
7.2.) Curr 7.2.1.)	rent List of Routes Minibus taxi-type s	service		
7.2.1.1.	Brits Taxi Rank (( BRCNWBLALD) R101,Hammanskr	Origin), Malamulele (NP343 Rural) (Destination) - TO015(6000Z85208NQ10212641)From Brits main raal,Pienaars rivier,Bela-Bela,Modimolle,Mookgopo n turn to Makhado to Thoho-ya ndou to Malamulele	ong, Mokopane, Polokwane taxi ra	
	alternative			
		axi rank R511 turn into R566 Proceed to Rosslyn to Moeketsi, Maphalla, Belleville to Giyani, Proceed t		ed to R81

# GOVERNMENT GAZETTE, 13 OCTOBER 2017

1) AONWN/	A1823472)	Palesa MMapadi Mongaula	3) Box 834, Brits, Brits,	0250
<ol> <li>4) not availab</li> <li>6)</li> </ol>	ble N	7811050387086 ew OL	5) 1 x 8 (Seating) Gazette Number:	Nwnatgaz00003 (26 Apr 2017)
	d List of Routes arter service			
7.1.1.1. Bi	rits (Origin), Brits	(Destination) - BRCNWSPECIALTEMP09(61002561( DM MABOLOKA TO ALL PLACES SITUATED WIT CK.		
SI	EE ATTACH LIS	Γ OF PASSENGERS		
1) AONWN/.		Petrus Mosipidi Makhutle 77092155670813)	United Long Distance	Brits, 0250 Brits Johannesburg e Taxi Operators
4) LNWN/A9 6)	95555 A	dditional Authority	5) 1 x 13 (Seating) Gazette Number:	Nwnatgaz00003 (26 Apr 2017)
	d List of Routes nibus taxi-type ser	vice		
ra Ra	nk turn left into R	), Johannesburg South (Destination) - BRCNWBJULD 511 road through Dorinrantjie into Diersloot taxi rank, I rank, Jan smuts ave, turn left empire road, claim street,	Big ben taxi rank, main road	Bryanston,
B] D	RCNWBJULDTO orentjie- Diepsloo	al) (Origin), Quartz and Leyds (MDN rank) (Quartz & 1 03(120AHK1000FV10246550)From De-Wildt taxi rani t taxi rank- Randburg Mall taxi rank, turn right into Jan arts Street taxi rank and back on same route	k turn right into R523, turn le	
A	LTERNATIVE			
0	lifantsfontein Road	rank turn left into R523,turn left into R511 Dorerantjie d- R562, turn right into N1-M1, turn left into Harrow Ro ft into Claim Street, turn right into Quarts Street taxi ran	oad, turn right into Louis Bot	ha Avenue, left into
7.2.) Current 7.2.1.) Mir	List of Routes nibus taxi-type ser	vice		
ra Ra	nk turn left into R	), Johannesburg South (Destination) - BRCNWBJULD 511 road through Dorinrantjie into Diersloot taxi rank, I rank, Jan smuts ave, turn left empire road, claim street,	Big ben taxi rank, main road	Bryanston,
1) AONWN/	A1825452)	M Molefe 5102095589080	<ol> <li>Box 4581, Brits, Brits Long Distance Taxi O</li> </ol>	s, 0250 Brits Johannesburg United
4) LNWN/A2 6)	24314 A	dditional Authority	5) 1 x 15 (Seating) Gazette Number:	Nwnatgaz00003 (26 Apr 2017)
	d List of Routes nibus taxi-type ser	vice		
ra Ra	nk turn left into R	), Johannesburg South (Destination) - BRCNWBJULD 511 road through Dorinrantjie into Diersloot taxi rank, I rank, Jan smuts ave, turn left empire road, claim street,	Big ben taxi rank, main road	Bryanston,
Bl	RCNWBJULDTO orentjie- Diepsloo	al) (Origin), Quartz and Leyds (MDN rank) (Quartz & 1 03(120AHK1000FV10246550)From De-Wildt taxi ranl t taxi rank- Randburg Mall taxi rank, turn right into Jan arts Street taxi rank and back on same route	k turn right into R523, turn le	

# ALTERNATIVE

From De-Wildt taxi rank turn left into R523,turn left into R511 Dorerantjie Diepsloot taxi rank turn left and short right into Olifantsfontein Road- R562, turn right into N1-M1, turn left into Harrow Road, turn right into Louis Botha Avenue,left into Claim Street, turn left into Claim Street, turn right into Quarts Street taxi rank and bank on the same route

- 7.2.) Current List of Routes
- 7.2.1.) Minibus taxi-type service
- 7.2.1.1. Brits (Brits) (Origin), Johannesburg South (Destination) BRCNWBJULDTO01(6205P711008Z10046610)From Brits taxi rank turn left into R511 road through Dorinrantjie into Diersloot taxi rank, Big ben taxi rank, main road Bryanston, Randburg mall taxi rank, Jan smuts ave, turn left empire road, claim street, Quarts street return and pick up the same route.

1) AONWN/A1825482)	M Molefe 5102095589080	3) Box 4581, Brits, Brits, 0250 Brits Johannesburg United
		Long Distance Taxi Operators
4) LNWN/A95345	Additional Authority	5) 1 x 13 (Seating)
6)		Gazette Number: Nwnatgaz00003 (26 Apr 2017)

- 7.1.) Proposed List of Routes
- 7.1.1.) Minibus taxi-type service
- 7.1.1.1. Brits (Brits) (Origin), Johannesburg South (Destination) BRCNWBJULDTO01(6205P711008Z10046610)From Brits taxi rank turn left into R511 road through Dorinrantjie into Diersloot taxi rank, Big ben taxi rank, main road Bryanston, Randburg mall taxi rank, Jan smuts ave, turn left empire road, claim street, Quarts street return and pick up the same route.
- 7.1.1.2. De- wildt (Brits Rural) (Origin), Quartz and Leyds (MDN rank) (Quartz & Leyds) (Destination) -BRCNWBJULDT003(120AHK1000FV10246550)From De-Wildt taxi rank turn right into R523, turn left into R511 Dorentjie- Diepsloot taxi rank- Randburg Mall taxi rank, turn right into Jan Smuts Avenue turn left into Empire Road-Claim Street, right into Quarts Street taxi rank and back on same route

#### ALTERNATIVE

From De-Wildt taxi rank turn left into R523,turn left into R511 Dorerantjie Diepsloot taxi rank turn left and short right into Olifantsfontein Road- R562, turn right into N1-M1, turn left into Harrow Road, turn right into Louis Botha Avenue,left into Claim Street, turn left into Claim Street, turn right into Quarts Street taxi rank and bank on the same route

#### 7.2.) Current List of Routes

7.2.1.) Minibus taxi-type service

7.2.1.1. Brits (Brits) (Origin), Johannesburg South (Destination) - BRCNWBJULDTO01(6205P711008Z10046610)From Brits taxi rank turn left into R511 road through Dorinrantjie into Diersloot taxi rank, Big ben taxi rank, main road Bryanston, Randburg mall taxi rank, Jan smuts ave, turn left empire road, claim street, Quarts street return and pick up the same route.

1) AONWN/A1826702)	Eerwaard Lekalakala 4407305253083	, , ,	anie, Bethanie, 0023 Brits	
4) LNWN/A15540	Additional Authority	5) 1 x 22 (Seating)	ted Long Distance Taxi Operators	
6)		Gazette Number:	Nwnatgaz00003 (26 Apr 2017)	
<ul><li>7.1.) Proposed List of Routes</li><li>7.1.1.) Minibus taxi-type service</li></ul>				

- 7.1.1.1. Brits (Brits) (Origin), Johannesburg South (Destination) BRCNWBJULDTO01(6205P711008Z10046610)From Brits taxi rank turn left into R511 road through Dorinrantjie into Diersloot taxi rank, Big ben taxi rank, main road Bryanston, Randburg mall taxi rank, Jan smuts ave, turn left empire road, claim street, Quarts street return and pick up the same route.
- 7.1.1.2. De- wildt (Brits Rural) (Origin), Quartz and Leyds (MDN rank) (Quartz & Leyds) (Destination) -BRCNWBJULDTO03(120AHK1000FV10246550)From De-Wildt taxi rank turn right into R523, turn left into R511 Dorentjie- Diepsloot taxi rank- Randburg Mall taxi rank, turn right into Jan Smuts Avenue turn left into Empire Road-Claim

Street, right into Quarts Street taxi rank and back on same route

# ALTERNATIVE

From De-Wildt taxi rank turn left into R523,turn left into R511 Dorerantjie Diepsloot taxi rank turn left and short right into Olifantsfontein Road- R562, turn right into N1-M1, turn left into Harrow Road, turn right into Louis Botha Avenue,left into Claim Street, turn left into Claim Street, turn right into Quarts Street taxi rank and bank on the same route

- 7.2.) Current List of Routes
- 7.2.1.) Minibus taxi-type service
- 7.2.1.1. Brits (Brits) (Origin), Johannesburg South (Destination) BRCNWBJULDTO01(6205P711008Z10046610)From Brits taxi rank turn left into R511 road through Dorinrantjie into Diersloot taxi rank, Big ben taxi rank, main road Bryanston, Randburg mall taxi rank, Jan smuts ave, turn left empire road, claim street, Quarts street return and pick up the same route.

1)	AONWN/A1826722)	Eerwaard Lekalakala 4407305253083	3) P.O. Box 38, Bethar	ie, Bethanie, 0023 Brits
			Johannesburg United	d Long Distance Taxi Operators
4)	LNWN/A95346	Additional Authority	5) 1 x 15 (Seating)	
6)			Gazette Number:	Nwnatgaz00003 (26 Apr 2017)

- 7.1.) Proposed List of Routes
- 7.1.1.) Minibus taxi-type service

7.1.1.1. Brits (Brits) (Origin), Johannesburg South (Destination) - BRCNWBJULDTO01(6205P711008Z10046610)From Brits taxi rank turn left into R511 road through Dorinrantjie into Diersloot taxi rank, Big ben taxi rank, main road Bryanston, Randburg mall taxi rank, Jan smuts ave, turn left empire road, claim street, Quarts street return and pick up the same route.

7.1.1.2. De- wildt (Brits Rural) (Origin), Quartz and Leyds (MDN rank) (Quartz & Leyds) (Destination) -BRCNWBJULDT003(120AHK1000FV10246550)From De-Wildt taxi rank turn right into R523, turn left into R511 Dorentjie- Diepsloot taxi rank- Randburg Mall taxi rank, turn right into Jan Smuts Avenue turn left into Empire Road-Claim Street, right into Quarts Street taxi rank and back on same route

#### ALTERNATIVE

From De-Wildt taxi rank turn left into R523,turn left into R511 Dorerantjie Diepsloot taxi rank turn left and short right into Olifantsfontein Road- R562, turn right into N1-M1, turn left into Harrow Road, turn right into Louis Botha Avenue, left into Claim Street, turn left into Claim Street, turn right into Quarts Street taxi rank and bank on the same route

#### 7.2.) Current List of Routes

- 7.2.1.) Minibus taxi-type service
- 7.2.1.1. Brits (Brits) (Origin), Johannesburg South (Destination) BRCNWBJULDTO01(6205P711008Z10046610)From Brits taxi rank turn left into R511 road through Dorinrantjie into Diersloot taxi rank, Big ben taxi rank, main road Bryanston, Randburg mall taxi rank, Jan smuts ave, turn left empire road, claim street, Quarts street return and pick up the same route.

1)	AONWN/A1826732)	Eerwaard Lekalakala 4407305253083	3) P.O. Box 38, Bethanie	e, Bethanie, 0023 Brits
4) 6)	LNWN/A24504	Additional Authority	Johannesburg United 5) 1 x 14 (Seating) Gazette Number:	Long Distance Taxi Operators Nwnatgaz00003 (26 Apr 2017)

### 7.1.) Proposed List of Routes

- 7.1.1.) Minibus taxi-type service
- 7.1.1.1. Brits (Brits) (Origin), Johannesburg South (Destination) BRCNWBJULDTO01(6205P711008Z10046610)From Brits taxi rank turn left into R511 road through Dorinrantjie into Diersloot taxi rank, Big ben taxi rank, main road Bryanston, Randburg mall taxi rank, Jan smuts ave, turn left empire road, claim street, Quarts street return and pick up the same route.
- 7.1.1.2. De- wildt (Brits Rural) (Origin), Quartz and Leyds (MDN rank) (Quartz & Leyds) (Destination) -BRCNWBJULDTO03(120AHK1000FV10246550)From De-Wildt taxi rank turn right into R523, turn left into R511

Dorentjie- Diepsloot taxi rank- Randburg Mall taxi rank, turn right into Jan Smuts Avenue turn left into Empire Road-Claim Street, right into Quarts Street taxi rank and back on same route

#### ALTERNATIVE

From De-Wildt taxi rank turn left into R523,turn left into R511 Dorerantjie Diepsloot taxi rank turn left and short right into Olifantsfontein Road- R562, turn right into N1-M1, turn left into Harrow Road, turn right into Louis Botha Avenue,left into Claim Street, turn left into Claim Street, turn right into Quarts Street taxi rank and bank on the same route

#### 7.2.) Current List of Routes

- 7.2.1.) Minibus taxi-type service
- 7.2.1.1. Brits (Brits) (Origin), Johannesburg South (Destination) BRCNWBJULDTO01(6205P711008Z10046610)From Brits taxi rank turn left into R511 road through Dorinrantjie into Diersloot taxi rank, Big ben taxi rank, main road Bryanston, Randburg mall taxi rank, Jan smuts ave, turn left empire road, claim street, Quarts street return and pick up the same route.

1)	AONWN/A1827532)	Lebohang Joseph Matowane	3) P.O Box 4581, Brits, Brits, 0250 Brits Johannesburg
		5110305388086	United Long Distance Taxi Operators
4)	LNWN/A95300	Additional Authority	5) 1 x 13 (Seating)
6)			Gazette Number: Nwnatgaz00003 (26 Apr 2017)

7.1.) Proposed List of Routes

- 7.1.1.) Minibus taxi-type service
- 7.1.1.1. Brits (Brits) (Origin), Johannesburg South (Destination) BRCNWBJULDTO01(6205P711008Z10046610)From Brits taxi rank turn left into R511 road through Dorinrantjie into Diersloot taxi rank, Big ben taxi rank, main road Bryanston, Randburg mall taxi rank, Jan smuts ave, turn left empire road, claim street, Quarts street return and pick up the same route.
- 7.1.1.2. De- wildt (Brits Rural) (Origin), Quartz and Leyds (MDN rank) (Quartz & Leyds) (Destination) -BRCNWBJULDTO03(120AHK1000FV10246550)From De-Wildt taxi rank turn right into R523, turn left into R511 Dorentjie- Diepsloot taxi rank- Randburg Mall taxi rank, turn right into Jan Smuts Avenue turn left into Empire Road-Claim Street, right into Quarts Street taxi rank and back on same route

ALTERNATIVE

From De-Wildt taxi rank turn left into R523,turn left into R511 Dorerantjie Diepsloot taxi rank turn left and short right into Olifantsfontein Road- R562, turn right into N1-M1, turn left into Harrow Road, turn right into Louis Botha Avenue,left into Claim Street, turn left into Claim Street, turn right into Quarts Street taxi rank and bank on the same route

#### 7.2.) Current List of Routes

- 7.2.1.) Minibus taxi-type service
- 7.2.1.1. Brits (Brits) (Origin), Johannesburg South (Destination) BRCNWBJULDTO01(6205P711008Z10046610)From Brits taxi rank turn left into R511 road through Dorinrantjie into Diersloot taxi rank, Big ben taxi rank, main road Bryanston, Randburg mall taxi rank, Jan smuts ave, turn left empire road, claim street, Quarts street return and pick up the same route.

1)	AONWN/A1827932)	M Molefe 5102095589080	3) Box 4581, Brits, Brits, 0250 Brits Johannesburg United
4) 6)	LNWN/A22060	Additional Authority	Long Distance Taxi Operators 5) 1 x 15 (Seating) Gazette Number: Nwnatgaz00003 (26 Apr 2017)

- 7.1.) Proposed List of Routes
- 7.1.1.) Minibus taxi-type service
- 7.1.1.1. Brits (Brits) (Origin), Johannesburg South (Destination) BRCNWBJULDTO01(6205P711008Z10046610)From Brits taxi rank turn left into R511 road through Dorinrantjie into Diersloot taxi rank, Big ben taxi rank, main road Bryanston, Randburg mall taxi rank, Jan smuts ave, turn left empire road, claim street, Quarts street return and pick up the same route.
- 7.1.1.2. De- wildt (Brits Rural) (Origin), Quartz and Leyds (MDN rank) (Quartz & Leyds) (Destination) -

BRCNWBJULDTO03(120AHK1000FV10246550)From De-Wildt taxi rank turn right into R523, turn left into R511 Dorentjie- Diepsloot taxi rank- Randburg Mall taxi rank, turn right into Jan Smuts Avenue turn left into Empire Road-Claim Street, right into Quarts Street taxi rank and back on same route

#### ALTERNATIVE

From De-Wildt taxi rank turn left into R523,turn left into R511 Dorerantjie Diepsloot taxi rank turn left and short right into Olifantsfontein Road- R562, turn right into N1-M1, turn left into Harrow Road, turn right into Louis Botha Avenue,left into Claim Street, turn left into Claim Street, turn right into Quarts Street taxi rank and bank on the same route

- 7.2.) Current List of Routes
- 7.2.1.) Minibus taxi-type service
- 7.2.1.1. Brits (Brits) (Origin), Johannesburg South (Destination) BRCNWBJULDTO01(6205P711008Z10046610)From Brits taxi rank turn left into R511 road through Dorinrantjie into Diersloot taxi rank, Big ben taxi rank, main road Bryanston, Randburg mall taxi rank, Jan smuts ave, turn left empire road, claim street, Quarts street return and pick up the same route.

1) AONWN/A1828042)	Oupa George Kale 5908205863086		ekeng, Ngobi, 0408 Ngobi-Cyferskuil
4) LNWN/A109633	Additional Authority	Taxi Association 5) 1 x 15 (Seating)	
6)		Gazette Number:	Nwnatgaz00003 (26 Apr 2017)
71) Proposed List of Rout	es		

7.1.1.) Minibus taxi-type service

7.1.1.1. Ngobi (Moretele Rural) (Origin), Kopanong Shopping Complex (Destination) -BRCNWNGOBI02(6201K46001DE00047801)From Ngobi taxi rank through Transactie, Swartboom, Dipetloane, Voiteen, Olverton Cyferskuil, Valman, Tloonane, Pienarsrivier, Radium, R101, Carousel, Babelegi, to Kopanong taxi rank and back.

- 7.1.1.2. Ngobi Taxi Rank (Origin), Bela-Bela (Moretele Rural) (Destination) BRCNWNGOBI01(6000ZH620AJU00047702)From Ngobi taxi rank through Swartboom, Dipetlwane, Tlounane, Voyenteen, Olverton, Cyferskuil, Radium R101 Transactie, Slaagboom, Lebotlwane, Mmukubyane, Tlholwe Bollatlokwe, Jambo, R516, Bham Bazaar to Bela - Bela taxi rank and back.
- 7.2.) Current List of Routes
- 7.2.1.) Minibus taxi-type service
- 7.2.1.1. Ngobi (Moretele Rural) (Origin), Kopanong Shopping Complex (Destination) -BRCNWNGOBI02(6201K46001DE00047801)From Ngobi taxi rank through Transactie, Swartboom, Dipetloane, Voiteen, Olverton Cyferskuil, Valman, Tloonane, Pienarsrivier, Radium, R101, Carousel, Babelegi, to Kopanong taxi rank and back.

1) AONWN/A1829302)	Ntwana Petrus Nthomeletsa	3) 800 Lebitsa, Vryburg	Vryburg, 8600 RAS NUMBER
	5406155461084		
4) LNWN/A75842	Additional Authority	5) 1 x 13 (Seating)	
6)		Gazette Number:	Nwnatgaz00003 (26 Apr 2017)

7.1.) Proposed List of Routes

- 7.1.1.) Minibus taxi-type service
- 7.1.1.1. Vryburg (Origin), Johannesburg North (Roodepoort) (Destination) BRCNWVTA05(6100M012060P10045027)From Vryburg Taxi Rank Vry Street, Moffat Street,turn right to Market Street, set down Delareyville, Ottosdal,Hartebeesfontein, Klerksdorp, Potchestroom to Johannesburg and back.
- 7.1.1.2. Vryburg Town Rank(Vryburg) (Origin), Dithakwaneng (Naledi Rural) (Destination) -BRCNWVTA021(6000Z5620B3N00156436)From Vryburg taxi rank to Dithakwaneng and back.
- 7.1.1.3. Vryburg (Origin), Vryburg (Destination) BRCNWVTA01(6100M06100M000041818)From Huhudi Township Segawana street Hoofman Galeng street, Mosiapoa street, Oliva-Tambo street, Chris Naidoo street, Mandela Drive, voortreeker, Nelson street, Market street, Warrenweg street, Edwin Frylinck street Spring bok street, Gemsbok street, proceed Ganyesa road street Molopo street Noord Street Moffat street to Vryburg taxi rank.

#### 7.2.) Current List of Routes

#### 7.2.1.) Minibus taxi-type service

7211 Vryburg Town Rank(Vryburg) (Origin), Dithakwaneng (Naledi Rural) (Destination) -BRCNWVTA021(6000Z5620B3N00156436)From Vryburg taxi rank to Dithakwaneng and back.

1)	AONWN/A1829872)	Matshigo Lea Sookane 47072806370893)	P.O.BOX 24, Jerich	o, Jericho, 0189 Maboloka Jericho		
			Taxi Operators			
4)	LNWN/A107503	Additional Authority	5) 1 x 15 (Seating)			
6)			Gazette Number:	Nwnatgaz00003 (26 Apr 2017)		
7.1	.) Proposed List of Route	roposed List of Routes				

- 7.1.1.) Minibus taxi-type service
- 7.1.1.1. Jericho (Brits Rural) (Origin), BLOED STREET TAXI RANK (Destination) -BRCNWNMABOLOKA05(6201FO10010510052952)FROM (D2330) GARASI, JERICHO, MABOLOKA (P63/1) LETLHABILE, OSKRAAL, RABOKALA, KGABALATSANE, (P63/1) ERASMUS, THROUGH (M20) JOINING PWV6 (MABOPANE HIGHWAY) BREMMER STREET, CLAREMONT, WILEM STREET, MOOT STREET, D.F. MALAN DRIVE, BOOM STREET, SCHUBBART STREET, VERMEULEN STREET, LEFT INTO DU TOIT STREET, JOINING BLOED STREET INTO THE BLOED STREET TAXI RANK AND BACK.

#### ALTERNATIVE 1

(M20)(M17) ROSSLYN INDUSTRIAL SITE AND TAXI RANK JOINING LEFT INTO R566 THROUGH ONDERSTEPOORT TURN RIGHT INTO PUAL KRUGER STREET, WONDERBOOM STATION LEFT INTO BOOM STREET, RIGHT INTO BLOED STREET, THEN INTO THE BLOED STREET TAXI RANK AND BACK.

#### ALTERNATIVE 2

(M20)(M17), THROUGH ROSSLYN PROCEED TO VETERNESS, CHANTELL, WONDERPARK, NINAPARK, THERESA CONNECTING GERRIT MARTIZ STREET AND RACHEAL DE BEER AND BACK.

#### ALTERNATIVE 3

FROM JERICHO THROUGH MABOLOKA, LETLHABILE, BRITS OLD ROAD, JOIN R566 TURN RIGHT INTO (17) THROUGH HOORNSNEK RIGHT INTO VADER HOF ROAD JOIN D.F MALAN INTO BOOM STREET, PROCEED STRAIGHT UP TO BLOED STREET , AND PRINSLOO STREET RIGHT INTO BLOED STREET , THEN INTO BLOED STREET TAXI RANK AND BACK.

- 7.1.1.2 Garassai Village (Brits Rural) (Origin), Erasmus (Brits Rural) (Destination) -BRCNWMABOLOKA03(620AHQ62062F00046685)From (D2330) Garasai village, Bulfontein, (P6311) Borakalalo G/R (Z609) Sephai, (Z623)(P631) Legonyane, (Z613) Vaalboschloot, (D1841) Gatsogwe (D634) Koedoespoort, (P6311) Jericho taxi rank, Madinyane, (D617) Letlhakaneng, (P6311) Maboloka (Z606/608) through (P6311)Letlhabile, Oskraal, Rabokala, Kgabalatsane, Hebron taxi rank, (P6211) Garankuwa industrial site, (P6311) to Erasmus taxi rank and back with the same route.
- 7.2.) Current List of Routes
- 7.2.1.) Minibus taxi-type service
- Garassai Village (Brits Rural) (Origin), Erasmus (Brits Rural) (Destination) -7211 BRCNWMABOLOKA03(620AHQ62062F00046685)From (D2330) Garasai village, Bulfontein, (P6311) Borakalalo G/R (Z609) Sephai, (Z623)(P631) Legonyane, (Z613) Vaalboschloot, (D1841) Gatsogwe (D634) Koedoespoort, (P6311) Jericho taxi rank, Madinyane, (D617) Letlhakaneng, (P6311) Maboloka (Z606/608) through (P6311)Letlhabile, Oskraal, Rabokala, Kgabalatsane, Hebron taxi rank, (P6211) Garankuwa industrial site, (P6311) to Erasmus taxi rank and back with the same route.
- AONWN/A1834282) Hans Ntseki Mokone 5604185829086 1) New OL

4) not available

6)

- 7.1.) Proposed List of Routes
- 7.1.1.) Charter service

3) P.O.Box 572, Morula, Morula, 0196 5) 3 x 16 (Seating) Gazette Number: Nwnatgaz00003 (26 Apr 2017)

,					
7.1.1.1.	Brits (Brits) (Origin), Brits (Brits) (Destination) - BRCNWSPECIALTEMP221(6205P76205P700210445)CONVEYANCE OF PASSENGERS FROM MADIDI TO ALL PLACES SITUATED WITHIN A BOUNDARIES OF REPUBLIC OF SOUTH AFRICA AND BACK.				
7.1.1.2.	Brits (Brits) (Origin), Brits (Brits) (Destination) - BRCNWSPECIALTEMP221(6205P76205P700210445)CONVEYANCE OF PASSENGERS FROM MADIDI TO ALL PLACES SITUATED WITHIN A BOUNDARIES OF REPUBLIC OF SOUTH AFRICA AND BACK.				
7.1.1.3.	Brits (Brits) (Origin), Brits (Brits) (Destination) - BRCNWSPECIALTI OF PASSENGERS FROM MADIDI TO ALL PLACES SITUATED W AFRICA AND BACK.				
<ol> <li>AON</li> <li>not av</li> <li>6)</li> </ol>	WN/A1834392) Hans Ntseki Mokone 5604185829086 vailable New OL	<ul> <li>3) P.O.Box 572, Morula, Morula, 0196</li> <li>5) 4 x 25 (Seating)</li> <li>Gazette Number: Nwnatgaz00003 (26 Apr 2017)</li> </ul>			
7.1.) Pro 7.1.1.)	posed List of Routes Charter service				
7.1.1.1.	Brits (Brits) (Origin), Brits (Brits) (Destination) - BRCNWSPECIALTI OF PASSENGERS FROM MADIDI TO ALL PLACES SITUATED W AFRICA AND BACK.				
7.1.1.2.	Brits (Brits) (Origin), Brits (Brits) (Destination) - BRCNWSPECIALTEMP221(6205P76205P700210445)CONVEYANCE OF PASSENGERS FROM MADIDI TO ALL PLACES SITUATED WITHIN A BOUNDARIES OF REPUBLIC OF SOUTH AFRICA AND BACK.				
7.1.1.3.	Brits (Brits) (Origin), Brits (Brits) (Destination) - BRCNWSPECIALTEMP221(6205P76205P700210445)CONVEYANCE OF PASSENGERS FROM MADIDI TO ALL PLACES SITUATED WITHIN A BOUNDARIES OF REPUBLIC OF SOUTH AFRICA AND BACK.				
7.1.1.4.	Brits (Brits) (Origin), Brits (Brits) (Destination) - BRCNWSPECIALTI OF PASSENGERS FROM MADIDI TO ALL PLACES SITUATED W AFRICA AND BACK.				
1) AON	WN/A1835372) Rathipa Joseph Maloba 69010562640813)	P.O Box 38, Bethanie, Brits, 0270 Brits Johannesburg United Long Distance Taxi Operators			
<ol> <li>4) LNW</li> <li>6)</li> </ol>	N/A22036 Additional Authority	5) 1 x 15 (Seating) Gazette Number: Nwnatgaz00003 (26 Apr 2017)			
7.1.) Pro 7.1.1.)	posed List of Routes Minibus taxi-type service				
7.1.1.1.	De-wildt (Brits Rural) (Origin), Quartz and Leyds (MDN rank) (Quartz BRCNWBJULDTO03(120AHK1000FV10246550)From De-Wildt taxi	rank turn right into R523, turn left into R511			

ALTERNATIVE

Street, right into Quarts Street taxi rank and back on same route

From De-Wildt taxi rank turn left into R523,turn left into R511 Dorerantjie Diepsloot taxi rank turn left and short right into Olifantsfontein Road- R562, turn right into N1-M1, turn left into Harrow Road, turn right into Louis Botha Avenue,left into Claim Street, turn left into Claim Street, turn right into Quarts Street taxi rank and bank on the same route

Dorentjie- Diepsloot taxi rank- Randburg Mall taxi rank, turn right into Jan Smuts Avenue turn left into Empire Road-Claim

7.1.1.2. Brits (Brits) (Origin), Johannesburg South (Destination) - BRCNWBJULDTO01(6205P711008Z10046610)From Brits taxi rank turn left into R511 road through Dorinrantjie into Diersloot taxi rank, Big ben taxi rank, main road Bryanston, Randburg mall taxi rank, Jan smuts ave, turn left empire road, claim street, Quarts street return and pick up the same route.

7.2.) Current List of Routes

- 7.2.1.) Minibus taxi-type service
- 7.2.1.1. Brits (Brits) (Origin), Johannesburg South (Destination) BRCNWBJULDTO01(6205P711008Z10046610)From Brits taxi rank turn left into R511 road through Dorinrantjie into Diersloot taxi rank, Big ben taxi rank, main road Bryanston,

5) 1 x 65 (Seating) Gazette Number:

3) 3 Newton Road, Ferrobank, WITBANK, 1035

3) Box 2991, Brits, Brits, 0250 Brits Local & Long Distance

Nwnatgaz00003 (26 Apr 2017)

Taxi Operators

5) 1 x 15 (Seating) Gazette Number: Nwnatgaz00003 (26 Apr 2017)

Randburg mall taxi rank, Jan smuts ave, turn left empire road, claim street, Quarts street return and pick up the same route.

- 1) AONWN/A1853802) MIDBANK 0004131070022
- 4) not available New OL
- 6)
- 7.1.) Proposed List of Routes
- 7.1.1.) Unscheduled service
- 7.1.1.1. Brits Rural (Origin), Tlhabane (Rustenburg) (Destination) BRCNWMIDBANK20(6100266204YB10233192)XTRATA ROUTE

THE CONVEYANCE OF EMPLOYEES OF XTRATA SOUTH AFRICA (PTY) LTD, RHOVAN MINE, ALLOYS DIVISIONS, IT TERMS OF THE CONTRACT BETWEEN XTRATA SOUTH AFRICA (PTY) LTD RHOVAN MINE, ALLOYS DIVISIONS AND MIDBANK BUS SERVICES (PTY LTD) BETWEEN ELANDSRAND (BRITS) AND XTRATA RHOVAN MINE, BETHANI ALONG THABAZIMBI ROAD.

#### SAMACOR ROUTE

THE CONVEYANCE OF EMPLOYEES OF SAMACOR MINE SOUTH AFRICA (PTY)LTD AND THEIR PERSONAL EFFECT IN TERMS OF THE CONTRACT BETWEEN SAMACOR MINE (PTY)LTD AND MIDBANK BUS SERVICES (PTY LTD) BETWEEN THE HOSTELS OF SAMACOR MINE (PTY) LTD AS WELL AS PLACES OF RESIDENCE OF EMPLOYEES SITUATED AT SAMACOR (MOONOOI) BETHANI, SEGWAELANE, BAPONG, TORNADO, MAJAKANENG, BUFFESPOORT, MILLS, PHOTSANENG, MATEBELENG, RUSTENBURG FERNCREST HOSPITAL IN TLHABANE AND BACK.

THE ABOVE SRVICES ALSO PROVIDES A CHARTER SERVICES FOR THE SURROUNDING COMMUNITIES FOR SCHOOL EVENTS.

- 1) AONWN/A1854202) D Ndlovu 6201017088087
- 4) LNWN/A90191 Amendment of Route

6)

7.1.) Proposed List of Routes

7.1.1.) Minibus taxi-type service

- 7.1.1.1. Brits (Brits) (Origin), Pietersburg Central (Pietersburg) (Destination) -BRCNWBLADTO01(6205P752090G10046586)From Brits taxi rank district Brits to Louis Trichardt via Pietersburg and back to Brits with the same route.
- 7.2.) Current List of Routes
- 7.2.1.) Minibus taxi-type service
- 7.2.1.1. Brits (Brits) (Origin), Pietersburg Central (Pietersburg) (Destination) -BRCNWBLADTO01(6205P752090G10046586)From Brits taxi rank district Brits to Louis Trichardt via Pietersburg and back to Brits with the same route.

#### Application for new route (by maboloka taxi associatio) Brits to ponda maria

from brits taxi rank pick through R511 join R101 pienaars rivier, joining N1 mookgopong, mokopane, polokwane R 81, dikgale, moeketsi, giyane, malamolela, seselemane to pondo maria (sibasa) rank and back.

#### alternative route

from brits taxi rank R511 hammanskraal, maubane R101, carousel, peinaars river, warmbath,nystroom join N1 to nyl plaza, polokwane, paled mall R71 makanye, boyne, heniesburg, tzaneen to pindo maria and back.

#### PORT ELIZABETH

Address to which representations must be submitted: The Secretary, Local Road Transportation Board, Private Bag X6010, Port Elizabeth, 6056, and the respective applicant.

Adres waarheen vertoë gerig moet word: Die Sekretaris, Plaaslike Padvervoerraad, Privaat Sak X6010, Port Elizabeth, 6056, en die betrokke applikant.

Full particulars in respect of each application are open to inspection at the Local Road Transportation Board's office.

Volle besonderhede ten opsigte van elke aansoek lê ter insae by die Plaaslike Padvervoerraad se kantoor.

## GGECWD270

6020

5) 1 x 39 (Seating) + 80 (Standing)

3) 48 STANFORD ROAD, KORSTEN, PORT ELIZABETH,

Gazette Number: GGECWD270 (13 Oct 2017)

1) AOECWDLB1396 2) SPECTRUM ALERT ITS (PTY) LTD 48 201727292207

(drop off and pick up at Cleary Park Shopping Centre).

- 4) not available New OL
- 6)
- 7.1.) Proposed List of Routes
- 7.1.1.) Scheduled service
- 7.1.1.1. Cleary Park (Nelson Mandela Rural) (Origin), RUSSELL (PE-Central) (Destination) -ECBRCWDBUS037(1209PK132FT100260075)Pick up from Norman Middleton Road (Cleary Park Mall) turn left into Parker Street, turn right into Standford Road (drop off and pick up at 3rd Avenue, Hartebees Street, Gail Road, Springbok Road, Aubrey Road, Livingstone Hospital, Newbolt Road, Cottrell Street). Proceed straight into Harrower Road (drop off and pick up at Gibaud Road, Brock Road). Turn left into Fettes Road (drop off and pick up at NMBM Stadium). Proceed to Theale Street, turn right into Govan Mbeki Avenue (drop off and pick up at Law Courts, Pier 14, Post Office). Turn left into Holland Street, turn left into Strand Street and proceed straight to Russell Road. Turn right into Russell Road, turn right into Govan Mbeki and proceed straight to the CBD Terminal (drop off and pick up at Lillian Diedericks) and return via Govan Mbeki (drop off and pick up at Post Office, Pier 14 and Law Courts) turn left into Theale Street and proceed into Fettes Road (drop off and pick up at NMBM Stadium), turn right into Harrower Road(drop off and pick up at Brock Road, Gibaud Road,). Proceed straight to Standford Road(drop off and pick up at Cottrell Street, Newbolt Road, Livingstone Hospital, Aubrey Road, Springbok Road, Gail Road, Hartebees Street and 3rd Avenue). Turn left into Norman Middleton

1) AOECWDLB1396 49	2) SPECTRUM ALERT ITS (PTY) LTD 201727292207	3) 48 STANFORD ROAD, KORSTEN, PORT ELIZABETH 6020	١,
<ol> <li>4) not available</li> <li>6)</li> </ol>	New OL	5) 1 x 39 (Seating) + 80 (Standing) Gazette Number: GGECWD270 (13 Oct 2017)	

7.1.) Proposed List of Routes

7.1.1.) Scheduled service

7.1.1.1. Cleary Park (Nelson Mandela Rural) (Origin), RUSSELL (PE-Central) (Destination) -ECBRCWDBUS037(1209PK132FT100260075)Pick up from Norman Middleton Road (Cleary Park Mall) turn left into Parker Street, turn right into Standford Road (drop off and pick up at 3rd Avenue, Hartebees Street, Gail Road, Springbok Road, Aubrey Road, Livingstone Hospital, Newbolt Road, Cottrell Street). Proceed straight into Harrower Road (drop off and pick up at Gibaud Road, Brock Road). Turn left into Fettes Road (drop off and pick up at NMBM Stadium). Proceed to Theale Street, turn right into Govan Mbeki Avenue (drop off and pick up at Law Courts, Pier 14, Post Office). Turn left into Holland Street, turn left into Strand Street and proceed straight to Russell Road. Turn right into Russell Road, turn right into Govan Mbeki and proceed straight to the CBD Terminal (drop off and pick up at Lillian Diedericks) and return via Govan Mbeki (drop off and pick up at Post Office, Pier 14 and Law Courts) turn left into Theale Street and proceed into Fettes Road (drop off and pick up at NMBM Stadium), turn right into Harrower Road(drop off and pick up at Brock Road, Gibaud Road,). Proceed straight to Standford Road(drop off and pick up at Cottrell Street, Newbolt Road, Livingstone Hospital, Aubrey Road, Springbok Road, Gail Road, Hartebees Street and 3rd Avenue). Turn left into Norman Middleton (drop off and pick up at Cleary Park Shopping Centre).

1) AOECWDLB1396 50	2) SPECTRUM ALERT ITS (PTY) LTD 201727292207	3) 48 STANFORD ROA 6020	AD, KORSTEN, PORT ELIZABETH,
<ol> <li>4) not available</li> <li>6)</li> </ol>	New OL	5) 1 x 39 (Seating) + 80 Gazette Number: GG	0 (Standing) GECWD270 (13 Oct 2017)

- 7.1.) Proposed List of Routes
- 7.1.1.) Scheduled service

7.1.1.1. Cleary Park (Nelson Mandela Rural) (Origin), RUSSELL (PE-Central) (Destination) -

ECBRCWDBUS037(1209PK132FT100260075)Pick up from Norman Middleton Road (Cleary Park Mall) turn left into Parker Street, turn right into Standford Road (drop off and pick up at 3rd Avenue, Hartebees Street, Gail Road, Springbok Road, Aubrey Road, Livingstone Hospital, Newbolt Road, Cottrell Street). Proceed straight into Harrower Road (drop off and pick up at Gibaud Road, Brock Road). Turn left into Fettes Road (drop off and pick up at NMBM Stadium). Proceed to Theale Street, turn right into Govan Mbeki Avenue (drop off and pick up at Law Courts, Pier 14, Post Office). Turn left into Holland Street, turn left into Strand Street and proceed straight to Russell Road. Turn right into Russell Road, turn right into Govan Mbeki and proceed straight to the CBD Terminal (drop off and pick up at Lillian Diedericks) and return via Govan Mbeki (drop off and pick up at Post Office, Pier 14 and Law Courts) turn left into Theale Street and proceed into Fettes Road (drop off and pick up at NMBM Stadium), turn right into Harrower Road(drop off and pick up at Brock Road, Gibaud Road,). Proceed straight to Standford Road(drop off and pick up at Cottrell Street, Newbolt Road, Livingstone Hospital, Aubrey Road, Springbok Road, Gail Road, Hartebees Street and 3rd Avenue). Turn left into Norman Middleton (drop off and pick up at Cleary Park Shopping Centre).

1) AOECWDLB1396 51	2) SPECTRUM ALERT ITS (PTY) LTD 201727292207	<ol> <li>48 STANFORD ROAD, KORSTEN, PORT ELIZABETH, 6020</li> </ol>
4) not available	New OL	5) 1 x 39 (Seating) + 80 (Standing)
6)		Gazette Number: GGECWD270 (13 Oct 2017)

7.1.) Proposed List of Routes

7.1.1.) Scheduled service

7.1.1.1. Cleary Park (Nelson Mandela Rural) (Origin), RUSSELL (PE-Central) (Destination) -

ECBŔCWDBUS037(1209PK132FT100260075)Pick up from Norman Middleton Road (Cleary Park Mall) turn left into Parker Street, turn right into Standford Road (drop off and pick up at 3rd Avenue, Hartebees Street, Gail Road, Springbok Road, Aubrey Road, Livingstone Hospital, Newbolt Road, Cottrell Street). Proceed straight into Harrower Road (drop off and pick up at Gibaud Road, Brock Road). Turn left into Fettes Road (drop off and pick up at NMBM Stadium). Proceed to Theale Street, turn right into Govan Mbeki Avenue (drop off and pick up at Law Courts, Pier 14, Post Office). Turn left into Holland Street, turn left into Strand Street and proceed straight to Russell Road. Turn right into Russell Road, turn right into Govan Mbeki and proceed straight to the CBD Terminal (drop off and pick up at Lillian Diedericks) and return via Govan Mbeki (drop off and pick up at Post Office, Pier 14 and Law Courts) turn left into Theale Street and proceed into Fettes Road (drop off and pick up at NMBM Stadium), turn right into Harrower Road(drop off and pick up at Brock Road, Gibaud Road,). Proceed straight to Standford Road(drop off and pick up at Cottrell Street, Newbolt Road, Livingstone Hospital, Aubrey Road, Springbok Road, Gail Road, Hartebees Street and 3rd Avenue). Turn left into Norman Middleton (drop off and pick up at Cleary Park Shopping Centre).

1) AOECWDLB139	6 2) SPECTRUM ALERT ITS (PTY) LTD	3) 48 STANFORD	ROAD, KORSTEN, PORT ELIZABETH,
52	201727292207	6020	
<ol><li>not available</li></ol>	New OL	5) 1 x 39 (Seating)	+ 80 (Standing)
6)		Gazette Number:	GGECWD270 (13 Oct 2017)

7.1.) Proposed List of Routes

7.1.1.) Scheduled service

7.1.1.1. Cleary Park (Nelson Mandela Rural) (Origin), RUSSELL (PE-Central) (Destination) -

ECBRCWDBUS037(1209PK132FT100260075)Pick up from Norman Middleton Road (Cleary Park Mall) turn left into Parker Street, turn right into Standford Road (drop off and pick up at 3rd Avenue, Hartebees Street, Gail Road, Springbok Road, Aubrey Road, Livingstone Hospital, Newbolt Road, Cottrell Street). Proceed straight into Harrower Road (drop off and pick up at Gibaud Road, Brock Road). Turn left into Fettes Road (drop off and pick up at NMBM Stadium). Proceed to Theale Street, turn right into Govan Mbeki Avenue (drop off and pick up at Law Courts, Pier 14, Post Office). Turn left into Holland Street, turn left into Strand Street and proceed straight to Russell Road. Turn right into Russell Road, turn right into Govan Mbeki and proceed straight to the CBD Terminal (drop off and pick up at Lillian Diedericks) and return via Govan Mbeki (drop off and pick up at Post Office, Pier 14 and Law Courts) turn left into Theale Street and proceed into Fettes Road (drop off and pick up at NMBM Stadium), turn right into Harrower Road(drop off and pick up at Brock Road, Gibaud Road,). Proceed straight to Standford Road(drop off and pick up at Cottrell Street, Newbolt Road, Livingstone Hospital, Aubrey Road, Springbok Road, Gail Road, Hartebees Street and 3rd Avenue). Turn left into Norman Middleton (drop off and pick up at Cleary Park Shopping Centre).

1) AOECWDLB1396	2) SPECTRUM ALERT ITS (PTY) LTD	3) 48 STANFORD ROAD, KORSTEN, PORT ELIZABET	Ή,
53	201727292207	6020	
<ol><li>not available</li></ol>	New OL	5) 1 x 39 (Seating) + 80 (Standing)	
6)		Gazette Number: GGECWD270 (13 Oct 2017)	

- 7.1.) Proposed List of Routes
- 7.1.1.) Scheduled service

7.1.1.1. Cleary Park (Nelson Mandela Rural) (Origin), RUSSELL (PE-Central) (Destination) -

ECBRCWDBUS037(1209PK132FT100260075)Pick up from Norman Middleton Road (Cleary Park Mall) turn left into Parker Street, turn right into Standford Road (drop off and pick up at 3rd Avenue, Hartebees Street, Gail Road, Springbok Road, Aubrey Road, Livingstone Hospital, Newbolt Road, Cottrell Street). Proceed straight into Harrower Road (drop off and pick up at Gibaud Road, Brock Road). Turn left into Fettes Road (drop off and pick up at NMBM Stadium). Proceed to Theale Street, turn right into Govan Mbeki Avenue (drop off and pick up at Law Courts, Pier 14, Post Office). Turn left into Holland Street, turn left into Strand Street and proceed straight to Russell Road. Turn right into Russell Road, turn right into Govan Mbeki and proceed straight to the CBD Terminal (drop off and pick up at Lillian Diedericks) and return via Govan Mbeki (drop off and pick up at Post Office, Pier 14 and Law Courts) turn left into Theale Street and proceed into Fettes Road (drop off and pick up at NMBM Stadium), reter street Road (drop off and pick up at Courts) turn left into Theale Street and proceed into Fettes Road (drop off and pick up at NMBM Stadium), turn right into Harrower Road(drop off and pick up at Brock Road, Gibaud Road,). Proceed straight to Standford Road(drop off and pick up at Cottrell Street, Newbolt Road, Livingstone Hospital, Aubrey Road, Springbok Road, Gail Road, Hartebees Street and 3rd Avenue). Turn left into Norman Middleton

(drop off and pick up at Cleary Park Shopping Centre).

.....

.....

1) AOECWDLB1396 54	<ol> <li>SPECTRUM ALERT ITS (PTY) LTD 201727292207</li> </ol>	<ol> <li>48 STANFORD ROAD, KORSTEN, PORT ELIZABETH, 6020</li> </ol>
4) not available	New OL	5) 1 x 39 (Seating) + 80 (Standing)
6)		Gazette Number: GGECWD270 (13 Oct 2017)
7.1.) Proposed List o 7.1.1.) Scheduled se		
ECBRCWDI Parker Stree Road, Aubre and pick up to Theale St into Holland right into Go Govan Mbel Fettes Road Gibaud Roa Hospital, Au	et, turn right into Standford Road (drop off an ey Road, Livingstone Hospital, Newbolt Roa at Gibaud Road, Brock Road). Turn left into treet, turn right into Govan Mbeki Avenue (d Street, turn left into Strand Street and proce ovan Mbeki and proceed straight to the CBD ki (drop off and pick up at Post Office, Pier 1 I (drop off and pick up at NMBM Stadium), tr d,). Proceed straight to Standford Road(dro	(PE-Central) (Destination) - from Norman Middleton Road (Cleary Park Mall) turn left into nd pick up at 3rd Avenue, Hartebees Street, Gail Road, Springbok d, Cottrell Street). Proceed straight into Harrower Road (drop off Fettes Road (drop off and pick up at NMBM Stadium). Proceed rop off and pick up at Law Courts, Pier 14, Post Office). Turn left eed straight to Russell Road. Turn right into Russell Road, turn Terminal (drop off and pick up at Lillian Diedericks) and return via 4 and Law Courts) turn left into Theale Street and proceed into urn right into Harrower Road(drop off and pick up at Brock Road, p off and pick up at Cottrell Street, Newbolt Road, Livingstone rtebees Street and 3rd Avenue). Turn left into Norman Middleton
	2) SPECTRUM ALERT ITS (PTY) LTD	3) 48 STANFORD ROAD, KORSTEN, PORT ELIZABETH,
55 4) not available	201727292207 New OL	6020 5) 1 x 39 (Seating) + 80 (Standing)
6)		Gazette Number: GGECWD270 (13 Oct 2017)
7.1.) Proposed List o 7.1.1.) Scheduled se		
,	(Nelson Mandela Rural) (Origin), RUSSELL	(PE-Central) (Destination) -
Parker Stree Road, Aubre and pick up to Theale St into Holland right into Go Govan Mbel Fettes Road Gibaud Roa Hospital, Au	et, turn right into Standford Road (drop off al ey Road, Livingstone Hospital, Newbolt Roa at Gibaud Road, Brock Road). Turn left into treet, turn right into Govan Mbeki Avenue (d Street, turn left into Strand Street and proce ovan Mbeki and proceed straight to the CBD ki (drop off and pick up at Post Office, Pier 1 I (drop off and pick up at NMBM Stadium), tr d,). Proceed straight to Standford Road(dro	from Norman Middleton Road (Cleary Park Mall) turn left into nd pick up at 3rd Avenue, Hartebees Street, Gail Road, Springbok d, Cottrell Street). Proceed straight into Harrower Road (drop off Fettes Road (drop off and pick up at NMBM Stadium). Proceed rop off and pick up at Law Courts, Pier 14, Post Office). Turn left sed straight to Russell Road. Turn right into Russell Road, turn Terminal (drop off and pick up at Lillian Diedericks) and return via 4 and Law Courts) turn left into Theale Street and proceed into urn right into Harrower Road(drop off and pick up at Brock Road, p off and pick up at Cottrell Street, Newbolt Road, Livingstone rtebees Street and 3rd Avenue). Turn left into Norman Middleton
1) AOECWDLB1396 56	2) SPECTRUM ALERT ITS (PTY) LTD 201727292207	3) 48 STANFORD ROAD, KORSTEN, PORT ELIZABETH, 6020
<ol> <li>4) not available</li> <li>6)</li> </ol>	New OL	5) 1 x 39 (Seating) + 80 (Standing) Gazette Number: GGECWD270 (13 Oct 2017)
7.1.) Proposed List o 7.1.1.) Scheduled se		
ECBRCWDI Parker Stree Road, Aubre and pick up to Theale St into Holland right into Go Govan Mbeł	et, turn right into Standford Road (drop off an ey Road, Livingstone Hospital, Newbolt Roa at Gibaud Road, Brock Road). Turn left into treet, turn right into Govan Mbeki Avenue (d Street, turn left into Strand Street and proce ovan Mbeki and proceed straight to the CBD ki (drop off and pick up at Post Office, Pier 1	(PE-Central) (Destination) - from Norman Middleton Road (Cleary Park Mall) turn left into nd pick up at 3rd Avenue, Hartebees Street, Gail Road, Springbok d, Cottrell Street). Proceed straight into Harrower Road (drop off Fettes Road (drop off and pick up at NMBM Stadium). Proceed rop off and pick up at Law Courts, Pier 14, Post Office). Turn left ted straight to Russell Road. Turn right into Russell Road, turn Terminal (drop off and pick up at Lillian Diedericks) and return via 4 and Law Courts) turn left into Theale Street and proceed into urn right into Harrower Road(drop off and pick up at Brock Road, 3

Gibaud Road,). Proceed straight to Standford Road(drop off and pick up at Cottrell Street, Newbolt Road, Livingstone Hospital, Aubrey Road, Springbok Road, Gail Road, Hartebees Street and 3rd Avenue). Turn left into Norman Middleton (drop off and pick up at Cleary Park Shopping Centre).

1) AOECWDLB1396 2) SPECTRUM ALERT ITS (PTY) LTD 57 201727292207	3) 48 STANFORD ROAD, KORSTEN, PORT ELIZABETH, 6020		
4) not available New OL	5) 1 x 39 (Seating) + 80 (Standing)		
6)	Gazette Number: GGECWD270 (13 Oct 2017)		
7.1.) Proposed List of Routes			
7.1.1.) Scheduled service			
Parker Street, turn right into Standford Road (drop off a Road, Aubrey Road, Livingstone Hospital, Newbolt Roa and pick up at Gibaud Road, Brock Road). Turn left into to Theale Street, turn right into Govan Mbeki Avenue (d into Holland Street, turn left into Strand Street and proc right into Govan Mbeki and proceed straight to the CBD Govan Mbeki (drop off and pick up at Post Office, Pier Fettes Road (drop off and pick up at NMBM Stadium), t Gibaud Road,). Proceed straight to Standford Road(dro	L (PE-Central) (Destination) - from Norman Middleton Road (Cleary Park Mall) turn left into ind pick up at 3rd Avenue, Hartebees Street, Gail Road, Springbok ad, Cottrell Street). Proceed straight into Harrower Road (drop off o Fettes Road (drop off and pick up at NMBM Stadium). Proceed drop off and pick up at Law Courts, Pier 14, Post Office). Turn left eed straight to Russell Road. Turn right into Russell Road, turn O Terminal (drop off and pick up at Lillian Diedericks) and return via 14 and Law Courts) turn left into Theale Street and proceed into turn right into Harrower Road(drop off and pick up at Brock Road, op off and pick up at Cottrell Street, Newbolt Road, Livingstone artebees Street and 3rd Avenue). Turn left into Norman Middleton		
1) AOECWDLB1396 2) SPECTRUM ALERT ITS (PTY) LTD 58 201727292207	3) 48 STANFORD ROAD, KORSTEN, PORT ELIZABETH, 6020		
4) not available New OL	5) 1 x 39 (Seating) + 80 (Standing)		
6)	Gazette Number: GGECWD270 (13 Oct 2017)		
<ul><li>7.1.) Proposed List of Routes</li><li>7.1.1.) Scheduled service</li></ul>			
7.1.1.1. Cleary Park (Nelson Mandela Rural) (Origin), RUSSELL (PE-Central) (Destination) - ECBRCWDBUS037(1209PK132FT100260075)Pick up from Norman Middleton Road (Cleary Park Mall) turn left into Parker Street, turn right into Standford Road (drop off and pick up at 3rd Avenue, Hartebees Street, Gail Road, Springbok Road, Aubrey Road, Livingstone Hospital, Newbolt Road, Cottrell Street). Proceed straight into Harrower Road (drop off and pick up at Gibaud Road, Brock Road). Turn left into Fettes Road (drop off and pick up at NMBM Stadium). Proceed to Theale Street, turn right into Govan Mbeki Avenue (drop off and pick up at Law Courts, Pier 14, Post Office). Turn left into Holland Street, turn left into Strand Street and proceed straight to Russell Road. Turn right into Russell Road, turn right into Govan Mbeki and proceed straight to the CBD Terminal (drop off and pick up at Lillian Diedericks) and return via Govan Mbeki (drop off and pick up at Post Office, Pier 14 and Law Courts) turn left into Theale Street and proceed into Fettes Road (drop off and pick up at NMBM Stadium), turn right into Harrower Road(drop off and pick up at Brock Road, Gibaud Road,). Proceed straight to Standford Road(drop off and pick up at Cottrell Street, Newbolt Road, Livingstone Hospital, Aubrey Road, Springbok Road, Gail Road, Hartebees Street and 3rd Avenue). Turn left into Norman Middleton (drop off and pick up at Cleary Park Shopping Centre).			
1) AOECWDLB1396 2) SPECTRUM ALERT ITS (PTY) LTD 59 201727292207	3) 48 STANFORD ROAD, KORSTEN, PORT ELIZABETH, 6020		
4) not available New OL	5) 1 x 39 (Seating) + 80 (Standing)		
6)	Gazette Number: GGECWD270 (13 Oct 2017)		
<ul><li>7.1.) Proposed List of Routes</li><li>7.1.1.) Scheduled service</li></ul>			
Parker Street, turn right into Standford Road (drop off a Road, Aubrey Road, Livingstone Hospital, Newbolt Roa and pick up at Gibaud Road, Brock Road). Turn left into	L (PE-Central) (Destination) - from Norman Middleton Road (Cleary Park Mall) turn left into ind pick up at 3rd Avenue, Hartebees Street, Gail Road, Springbok ad, Cottrell Street). Proceed straight into Harrower Road (drop off p Fettes Road (drop off and pick up at NMBM Stadium). Proceed drop off and pick up at Law Courts, Pier 14, Post Office). Turn left		

4

into Holland Street, turn left into Strand Street and proceed straight to Russell Road. Turn right into Russell Road, turn right into Govan Mbeki and proceed straight to the CBD Terminal (drop off and pick up at Lillian Diedericks) and return via

Govan Mbeki (drop off and pick up at Post Office, Pier 14 and Law Courts) turn left into Theale Street and proceed into Fettes Road (drop off and pick up at NMBM Stadium), turn right into Harrower Road(drop off and pick up at Brock Road, Gibaud Road,). Proceed straight to Standford Road(drop off and pick up at Cottrell Street, Newbolt Road, Livingstone Hospital, Aubrey Road, Springbok Road, Gail Road, Hartebees Street and 3rd Avenue). Turn left into Norman Middleton (drop off and pick up at Cleary Park Shopping Centre).

<ol> <li>AOECWDLB1396</li> <li>60</li> <li>4) not available</li> <li>6)</li> </ol>	<ul> <li>3 2) SPECTRUM ALERT ITS (PTY) LTD 201727292207 New OL</li> </ul>	<ol> <li>3) 48 STANFORD ROAD, KORSTEN, PORT ELIZABETH, 6020</li> <li>5) 1 x 39 (Seating) + 80 (Standing)</li> <li>Gazette Number: GGECWD270 (13 Oct 2017)</li> </ol>
7.1.) Proposed List 7.1.1.) Scheduled s		(PE-Central) (Destination) -
ECBRCWD Parker Stre Road, Aubr and pick up to Theale S into Holland right into G Govan Mbe Fettes Roa Gibaud Roa Hospital, Au	DBUS037(1209PK132FT100260075)Pick up set, turn right into Standford Road (drop off a rey Road, Livingstone Hospital, Newbolt Roa o at Gibaud Road, Brock Road). Turn left into Street, turn right into Govan Mbeki Avenue (d d Street, turn left into Strand Street and proc ovan Mbeki and proceed straight to the CBE ski (drop off and pick up at NMBM Stadium), t ad,). Proceed straight to Standford Road(drog	from Norman Middleton Road (Cleary Park Mall) turn left into nd pick up at 3rd Avenue, Hartebees Street, Gail Road, Springbok d, Cottrell Street). Proceed straight into Harrower Road (drop off Fettes Road (drop off and pick up at NMBM Stadium). Proceed rop off and pick up at Law Courts, Pier 14, Post Office). Turn left eed straight to Russell Road. Turn right into Russell Road, turn Terminal (drop off and pick up at Lillian Diedericks) and return via 4 and Law Courts) turn left into Theale Street and proceed into urn right into Harrower Road(drop off and pick up at Brock Road, p off and pick up at Cottrell Street, Newbolt Road, Livingstone rtebees Street and 3rd Avenue). Turn left into Norman Middleton
1) AOECWDLB1396 61	5 2) SPECTRUM ALERT ITS (PTY) LTD 201727292207	3) 48 STANFORD ROAD, KORSTEN, PORT ELIZABETH, 6020
<ol> <li>4) not available</li> <li>6)</li> </ol>	New OL	5) 1 x 39 (Seating) + 80 (Standing) Gazette Number: GGECWD270 (13 Oct 2017)
7.1.) Proposed List (7.1.1.) Scheduled s		
ECBRCWD Parker Stre Road, Aubr and pick up to Theale S into Holland right into G Govan Mbe Fettes Roa Gibaud Roa Hospital, Au	et, turn right into Standford Road (drop off a ey Road, Livingstone Hospital, Newbolt Roa o at Gibaud Road, Brock Road). Turn left into treet, turn right into Govan Mbeki Avenue (d d Street, turn left into Strand Street and proc ovan Mbeki and proceed straight to the CBD eki (drop off and pick up at Post Office, Pier d (drop off and pick up at NMBM Stadium), t ad,). Proceed straight to Standford Road(dro	(PE-Central) (Destination) - from Norman Middleton Road (Cleary Park Mall) turn left into nd pick up at 3rd Avenue, Hartebees Street, Gail Road, Springbok d, Cottrell Street). Proceed straight into Harrower Road (drop off Fettes Road (drop off and pick up at NMBM Stadium). Proceed rop off and pick up at Law Courts, Pier 14, Post Office). Turn left eed straight to Russell Road. Turn right into Russell Road, turn Terminal (drop off and pick up at Lillian Diedericks) and return via 4 and Law Courts) turn left into Theale Street and proceed into urn right into Harrower Road(drop off and pick up at Brock Road, p off and pick up at Cottrell Street, Newbolt Road, Livingstone rtebees Street and 3rd Avenue). Turn left into Norman Middleton
1) AOECWDLB1396 62	6 2) SPECTRUM ALERT ITS (PTY) LTD 201727292207	3) 48 STANFORD ROAD, KORSTEN, PORT ELIZABETH, 6020
<ul><li>4) not available</li><li>6)</li></ul>	New OL	5) 1 x 39 (Seating) + 80 (Standing) Gazette Number: GGECWD270 (13 Oct 2017)
7.1.) Proposed List 7.1.1.) Scheduled s		
ECBRCWD		- (PE-Central) (Destination) - from Norman Middleton Road (Cleary Park Mall) turn left into nd pick up at 3rd Avenue, Hartebees Street, Gail Road, Springbok

Parker Street, turn right into Standford Road (drop off and pick up at 3rd Avenue, Hartebees Street, Gail Road, Springbok Road, Aubrey Road, Livingstone Hospital, Newbolt Road, Cottrell Street). Proceed straight into Harrower Road (drop off and pick up at Gibaud Road, Brock Road). Turn left into Fettes Road (drop off and pick up at NMBM Stadium). Proceed to Theale Street, turn right into Govan Mbeki Avenue (drop off and pick up at Law Courts, Pier 14, Post Office). Turn left

into Holland Street, turn left into Strand Street and proceed straight to Russell Road. Turn right into Russell Road, turn right into Govan Mbeki and proceed straight to the CBD Terminal (drop off and pick up at Lillian Diedericks) and return via Govan Mbeki (drop off and pick up at Post Office, Pier 14 and Law Courts) turn left into Theale Street and proceed into Fettes Road (drop off and pick up at NMBM Stadium), turn right into Harrower Road(drop off and pick up at Brock Road, Gibaud Road,). Proceed straight to Standford Road(drop off and pick up at Cottrell Street, Newbolt Road, Livingstone Hospital, Aubrey Road, Springbok Road, Gail Road, Hartebees Street and 3rd Avenue). Turn left into Norman Middleton (drop off and pick up at Cleary Park Shopping Centre).

1) AOECWDLB1396 63	2) SPECTRUM ALERT ITS (PTY) LTD 201727292207	3) 48 STANFORD ROAD, KORSTEN, PORT ELIZABETH, 6020
<ol> <li>4) not available</li> <li>6)</li> </ol>	New OL	5) 1 x 39 (Seating) + 80 (Standing) Gazette Number: GGECWD270 (13 Oct 2017)

7.1.) Proposed List of Routes

7.1.1.) Scheduled service

7.1.1.1. Cleary Park (Nelson Mandela Rural) (Origin), RUSSELL (PE-Central) (Destination) -

ECBRCWDBUS037(1209PK132FT100260075)Pick up from Norman Middleton Road (Cleary Park Mall) turn left into Parker Street, turn right into Standford Road (drop off and pick up at 3rd Avenue, Hartebees Street, Gail Road, Springbok Road, Aubrey Road, Livingstone Hospital, Newbolt Road, Cottrell Street). Proceed straight into Harrower Road (drop off and pick up at Gibaud Road, Brock Road). Turn left into Fettes Road (drop off and pick up at NMBM Stadium). Proceed to Theale Street, turn right into Govan Mbeki Avenue (drop off and pick up at Law Courts, Pier 14, Post Office). Turn left into Holland Street, turn left into Strand Street and proceed straight to Russell Road. Turn right into Russell Road, turn right into Govan Mbeki and proceed straight to the CBD Terminal (drop off and pick up at Lillian Diedericks) and return via Govan Mbeki (drop off and pick up at Post Office, Pier 14 and Law Courts) turn left into Theale Street and proceed into Fettes Road (drop off and pick up at NMBM Stadium), turn right into Harrower Road(drop off and pick up at Brock Road, Gibaud Road,). Proceed straight to Standford Road(drop off and pick up at Cottrell Street, Newbolt Road, Livingstone Hospital, Aubrey Road, Springbok Road, Gail Road, Hartebees Street and 3rd Avenue). Turn left into Norman Middleton (drop off and pick up at Cleary Park Shopping Centre).

1) AOECWDLB1396 64	2) SPECTRUM ALERT ITS (PTY) LTD 201727292207	3) 48 STANFORD ROAD, KORSTEN, PORT ELIZABETH, 6020
• •	New OL	5) 1 x 39 (Seating) + 80 (Standing) Gazette Number: GGECWD270 (13 Oct 2017)

7.1.) Proposed List of Routes

7.1.1.) Scheduled service

7.1.1.1. Cleary Park (Nelson Mandela Rural) (Origin), RUSSELL (PE-Central) (Destination) -

ECBRCWDBUS037(1209PK132FT100260075)Pick up from Norman Middleton Road (Cleary Park Mall) turn left into Parker Street, turn right into Standford Road (drop off and pick up at 3rd Avenue, Hartebees Street, Gail Road, Springbok Road, Aubrey Road, Livingstone Hospital, Newbolt Road, Cottrell Street). Proceed straight into Harrower Road (drop off and pick up at Gibaud Road, Brock Road). Turn left into Fettes Road (drop off and pick up at NMBM Stadium). Proceed to Theale Street, turn right into Govan Mbeki Avenue (drop off and pick up at Law Courts, Pier 14, Post Office). Turn left into Holland Street, turn left into Streat and proceed straight to Russell Road. Turn right into Russell Road, turn right into Govan Mbeki and proceed straight to the CBD Terminal (drop off and pick up at Lillian Diedericks) and return via Govan Mbeki (drop off and pick up at Post Office, Pier 14 and Law Courts) turn left into Theale Street and proceed into Fettes Road (drop off and pick up at NMBM Stadium), turn right into Harrower Road(drop off and pick up at Brock Road, Gibaud Road,). Proceed straight to Standford Road(drop off and pick up at Cottrell Street, Newbolt Road, Livingstone Hospital, Aubrey Road, Springbok Road, Gail Road, Hartebees Street and 3rd Avenue). Turn left into Norman Middleton (drop off and pick up at Cleary Park Shopping Centre).

1) AOECWDLB1396 2) SPECTRUM ALEF	T ITS (PTY) LTD 3) 48 STANFORD ROAD, KORSTEN, PORT ELIZABETH,
65 201727292207	6020
<ol> <li>4) not available New OL</li> <li>6)</li> </ol>	5) 1 x 39 (Seating) + 80 (Standing) Gazette Number: GGECWD270 (13 Oct 2017)

7.1.) Proposed List of Routes

7.1.1.) Scheduled service

7.1.1.1. Cleary Park (Nelson Mandela Rural) (Origin), RUSSELL (PE-Central) (Destination) -ECBRCWDBUS037(1209PK132FT100260075)Pick up from Norman Middleton Road (Cleary Park Mall) turn left into Parker Street, turn right into Standford Road (drop off and pick up at 3rd Avenue, Hartebees Street, Gail Road, Springbok Road, Aubrey Road, Livingstone Hospital, Newbolt Road, Cottrell Street). Proceed straight into Harrower Road (drop off

and pick up at Gibaud Road, Brock Road). Turn left into Fettes Road (drop off and pick up at NMBM Stadium). Proceed to Theale Street, turn right into Govan Mbeki Avenue (drop off and pick up at Law Courts, Pier 14, Post Office). Turn left into Holland Street, turn left into Strand Street and proceed straight to Russell Road. Turn right into Russell Road, turn right into Govan Mbeki and proceed straight to the CBD Terminal (drop off and pick up at Lillian Diedericks) and return via Govan Mbeki (drop off and pick up at Post Office, Pier 14 and Law Courts) turn left into Theale Street and proceed into Fettes Road (drop off and pick up at NMBM Stadium), turn right into Harrower Road(drop off and pick up at Brock Road, Gibaud Road,). Proceed straight to Standford Road(drop off and pick up at Cottrell Street, Newbolt Road, Livingstone Hospital, Aubrey Road, Springbok Road, Gail Road, Hartebees Street and 3rd Avenue). Turn left into Norman Middleton (drop off and pick up at Cleary Park Shopping Centre).

1) AOECWDLB1396	2) SPECTRUM ALERT ITS (PTY) LTD	3) 48 STANFORD ROAD, KORSTEN, PORT ELIZABETH,
66	201727292207	6020
<ol><li>not available</li></ol>	New OL	5) 1 x 39 (Seating) + 80 (Standing)
6)		Gazette Number: GGECWD270 (13 Oct 2017)

7.1.) Proposed List of Routes

7.1.1.) Scheduled service

7.1.1.1. Cleary Park (Nelson Mandela Rural) (Origin), RUSSELL (PE-Central) (Destination) -

ECBRCWDBUS037(1209PK132FT100260075)Pick up from Norman Middleton Road (Cleary Park Mall) turn left into Parker Street, turn right into Standford Road (drop off and pick up at 3rd Avenue, Hartebees Street, Gail Road, Springbok Road, Aubrey Road, Livingstone Hospital, Newbolt Road, Cottrell Street). Proceed straight into Harrower Road (drop off and pick up at Gibaud Road, Brock Road). Turn left into Fettes Road (drop off and pick up at NMBM Stadium). Proceed to Theale Street, turn right into Govan Mbeki Avenue (drop off and pick up at Law Courts, Pier 14, Post Office). Turn left into Holland Street, turn left into Strand Street and proceed straight to Russell Road. Turn right into Russell Road, turn right into Govan Mbeki and proceed straight to the CBD Terminal (drop off and pick up at Lillian Diedericks) and return via Govan Mbeki (drop off and pick up at Post Office, Pier 14 and Law Courts) turn left into Theale Street and proceed into Fettes Road (drop off and pick up at NMBM Stadium), turn right into Harrower Road(drop off and pick up at Brock Road, Gibaud Road,). Proceed straight to Standford Road(drop off and pick up at Cottrell Street, Newbolt Road, Livingstone Hospital, Aubrey Road, Springbok Road, Gail Road, Hartebees Street and 3rd Avenue). Turn left into Norman Middleton (drop off and pick up at Cleary Park Shopping Centre).

1) AOECWDLB1396	2) SPECTRUM ALERT ITS (PTY) LTD	3) 48 STANFORD ROAD, KORSTEN, PORT ELIZABETH	Η,
67	201727292207	6020	
<ol><li>not available</li></ol>	New OL	5) 1 x 39 (Seating) + 80 (Standing)	
6)		Gazette Number: GGECWD270 (13 Oct 2017)	

7.1.) Proposed List of Routes

7.1.1.) Scheduled service

7.1.1.1. Cleary Park (Nelson Mandela Rural) (Origin), RUSSELL (PE-Central) (Destination) -

ECBRCWDBUS037(1209PK132FT100260075)Pick up from Norman Middleton Road (Cleary Park Mall) turn left into Parker Street, turn right into Standford Road (drop off and pick up at 3rd Avenue, Hartebees Street, Gail Road, Springbok Road, Aubrey Road, Livingstone Hospital, Newbolt Road, Cottrell Street). Proceed straight into Harrower Road (drop off and pick up at Gibaud Road, Brock Road). Turn left into Fettes Road (drop off and pick up at NMBM Stadium). Proceed to Theale Street, turn right into Govan Mbeki Avenue (drop off and pick up at Law Courts, Pier 14, Post Office). Turn left into Holland Street, turn left into Strand Street and proceed straight to Russell Road. Turn right into Russell Road, turn right into Govan Mbeki and proceed straight to the CBD Terminal (drop off and pick up at Lillian Diedericks) and return via Govan Mbeki (drop off and pick up at Post Office, Pier 14 and Law Courts) turn left into Theale Street and proceed into Fettes Road (drop off and pick up at NMBM Stadium). Proceed into Fettes Road (drop off and pick up at NMBM Stadium), turn right into Harrower Road(drop off and pick up at Brock Road, Gibaud Road,). Proceed straight to Standford Road(drop off and pick up at Cottrell Street, Newbolt Road, Livingstone Hospital, Aubrey Road, Springbok Road, Gail Road, Hartebees Street and 3rd Avenue). Turn left into Norman Middleton (drop off and pick up at Cleary Park Shopping Centre).

,	, , , , , , , , , , , , , , , , , , , ,	3) 48 STANFORD ROAD, KORSTEN, PORT ELIZABETH,
68	201727292207	6020
<ol><li>not available</li></ol>	New OL	5) 1 x 39 (Seating) + 80 (Standing)
6)		Gazette Number: GGECWD270 (13 Oct 2017)

7.1.) Proposed List of Routes

7.1.1.) Scheduled service

7.1.1.1. Cleary Park (Nelson Mandela Rural) (Origin), RUSSELL (PE-Central) (Destination) -

ECBRCWDBUS037(1209PK132FT100260075)Pick up from Norman Middleton Road (Cleary Park Mall) turn left into

Parker Street, turn right into Standford Road (drop off and pick up at 3rd Avenue, Hartebees Street, Gail Road, Springbok Road, Aubrey Road, Livingstone Hospital, Newbolt Road, Cottrell Street). Proceed straight into Harrower Road (drop off and pick up at Gibaud Road, Brock Road). Turn left into Fettes Road (drop off and pick up at NMBM Stadium). Proceed to Theale Street, turn right into Govan Mbeki Avenue (drop off and pick up at Law Courts, Pier 14, Post Office). Turn left into Holland Street, turn left into Strand Street and proceed straight to Russell Road. Turn right into Russell Road, turn right into Govan Mbeki and proceed straight to Russell Road. Turn right into Russell Road, turn right into Govan Mbeki and proceed straight to the CBD Terminal (drop off and pick up at Lillian Diedericks) and return via Govan Mbeki (drop off and pick up at Post Office, Pier 14 and Law Courts) turn left into Theale Street and proceed into Fettes Road (drop off and pick up at NMBM Stadium), turn right into Harrower Road(drop off and pick up at Brock Road, Gibaud Road,). Proceed straight to Standford Road(drop off and pick up at Cottrell Street, Newbolt Road, Livingstone Hospital, Aubrey Road, Springbok Road, Gail Road, Hartebees Street and 3rd Avenue). Turn left into Norman Middleton (drop off and pick up at Cleary Park Shopping Centre).

1) AOECWDLB1396 69	6 2) SPECTRUM ALERT ITS (PTY) LTD 201727292207	3) 48 STANFORD ROAD, KORSTEN, PORT ELIZABETH, 6020
4) not available	New OL	5) 1 x 39 (Seating) + 80 (Standing)
6)		Gazette Number: GGECWD270 (13 Oct 2017)

- 7.1.) Proposed List of Routes
- 7.1.1.) Scheduled service
- 7.1.1.1. Cleary Park (Nelson Mandela Rural) (Origin), RUSSELL (PE-Central) (Destination) -

ECBRCWDBUS037(1209PK132FT100260075)Pick up from Norman Middleton Road (Cleary Park Mall) turn left into Parker Street, turn right into Standford Road (drop off and pick up at 3rd Avenue, Hartebees Street, Gail Road, Springbok Road, Aubrey Road, Livingstone Hospital, Newbolt Road, Cottrell Street). Proceed straight into Harrower Road (drop off and pick up at Gibaud Road, Brock Road). Turn left into Fettes Road (drop off and pick up at NMBM Stadium). Proceed to Theale Street, turn right into Govan Mbeki Avenue (drop off and pick up at Law Courts, Pier 14, Post Office). Turn left into Holland Street, turn left into Strand Street and proceed straight to Russell Road. Turn right into Russell Road, turn right into Govan Mbeki and proceed straight to the CBD Terminal (drop off and pick up at Lillian Diedericks) and return via Govan Mbeki (drop off and pick up at Post Office, Pier 14 and Law Courts) turn left into Theale Street and proceed into Fettes Road (drop off and pick up at NMBM Stadium), turn right into Harrower Road(drop off and pick up at Brock Road, Gibaud Road,). Proceed straight to Standford Road(drop off and pick up at Cottrell Street, Newbolt Road, Livingstone Hospital, Aubrey Road, Springbok Road, Gail Road, Hartebees Street and 3rd Avenue). Turn left into Norman Middleton (drop off and pick up at Cleary Park Shopping Centre).

1) AOECWDLB1396 70	<ol> <li>SPECTRUM ALERT ITS (PTY) LTD 201727292207</li> </ol>	3) 48 STANFORD 6020	ROAD, KORSTEN, PORT ELIZABETH,
4) not available	New OL	5) 1 x 39 (Seating)	+ 80 (Standing)
6)		Gazette Number:	GGECWD270 (13 Oct 2017)
7.1.) Proposed List o	f Routes		
7.1.1.) Scheduled se	ervice		
ECBRCWDF Parker Stree Road, Aubre and pick up to Theale St into Holland right into Go Govan Mbel Fettes Road Gibaud Roa Hospital, Au	ey Road, Livingstone Hospital, Newbolt Roa at Gibaud Road, Brock Road). Turn left into reet, turn right into Govan Mbeki Avenue (d Street, turn left into Strand Street and proce ovan Mbeki and proceed straight to the CBD ki (drop off and pick up at Post Office, Pier 1 I (drop off and pick up at NMBM Stadium), tu d,). Proceed straight to Standford Road(dro	from Norman Middlei nd pick up at 3rd Ave Id, Cottrell Street). Pro Defetes Road (drop of rop off and pick up at eed straight to Russe O Terminal (drop off au 14 and Law Courts) tu urn right into Harrowe p off and pick up at C	ton Road (Cleary Park Mall) turn left into enue, Hartebees Street, Gail Road, Springbok oceed straight into Harrower Road (drop off off and pick up at NMBM Stadium). Proceed t Law Courts, Pier 14, Post Office). Turn left ell Road. Turn right into Russell Road, turn nd pick up at Lillian Diedericks) and return via urn left into Theale Street and proceed into er Road(drop off and pick up at Brock Road,

1) AOECWDLB1396 2) SPECTRUM ALERT ITS (PTY) LTD 71 201727292207	3) 48 STANFORD ROAD, KORSTEN, PORT ELIZABETH, 6020
<ul><li>4) not available New OL</li><li>6)</li></ul>	5) 1 x 39 (Seating) + 80 (Standing) Gazette Number: GGECWD270 (13 Oct 2017)
7.1.) Proposed List of Routes	

7.1.1.) Scheduled service

7.1.1.1. Cleary Park (Nelson Mandela Rural) (Origin), RUSSELL (PE-Central) (Destination) -

ECBRCWDBUS037(1209PK132FT100260075)Pick up from Norman Middleton Road (Cleary Park Mall) turn left into Parker Street, turn right into Standford Road (drop off and pick up at 3rd Avenue, Hartebees Street, Gail Road, Springbok Road, Aubrey Road, Livingstone Hospital, Newbolt Road, Cottrell Street). Proceed straight into Harrower Road (drop off and pick up at Gibaud Road, Brock Road). Turn left into Fettes Road (drop off and pick up at NMBM Stadium). Proceed to Theale Street, turn right into Govan Mbeki Avenue (drop off and pick up at Law Courts, Pier 14, Post Office). Turn left into Holland Street, turn left into Strand Street and proceed straight to Russell Road. Turn right into Russell Road, turn right into Govan Mbeki and proceed straight to the CBD Terminal (drop off and pick up at Lillian Diedericks) and return via Govan Mbeki (drop off and pick up at Post Office, Pier 14 and Law Courts) turn left into Theale Street and proceed into Fettes Road (drop off and pick up at NMBM Stadium), turn right into Harrower Road(drop off and pick up at Brock Road, Gibaud Road,). Proceed straight to Standford Road(drop off and pick up at Cottrell Street, Newbolt Road, Livingstone Hospital, Aubrey Road, Springbok Road, Gail Road, Hartebees Street and 3rd Avenue). Turn left into Norman Middleton (drop off and pick up at Cleary Park Shopping Centre).

1) AOECWDLB1396 72	5 2) SPECTRUM ALERT ITS (PTY) LTD 201727292207	<li>3) 48 STANFORD ROAD, KORSTEN, PORT ELIZABETH, 6020</li>
4) not available	New OL	5) 1 x 39 (Seating) + 80 (Standing)
6)		Gazette Number: GGECWD270 (13 Oct 2017)

7.1.) Proposed List of Routes

7.1.1.) Scheduled service

7.1.1.1. Cleary Park (Nelson Mandela Rural) (Origin), RUSSELL (PE-Central) (Destination) -

ECBRCWDBUS037(1209PK132FT100260075)Pick up from Norman Middleton Road (Cleary Park Mall) turn left into Parker Street, turn right into Standford Road (drop off and pick up at 3rd Avenue, Hartebees Street, Gail Road, Springbok Road, Aubrey Road, Livingstone Hospital, Newbolt Road, Cottrell Street). Proceed straight into Harrower Road (drop off and pick up at Gibaud Road, Brock Road). Turn left into Fettes Road (drop off and pick up at NMBM Stadium). Proceed to Theale Street, turn right into Govan Mbeki Avenue (drop off and pick up at Law Courts, Pier 14, Post Office). Turn left into Holland Street, turn left into Strand Street and proceed straight to Russell Road. Turn right into Russell Road, turn right into Govan Mbeki and proceed straight to the CBD Terminal (drop off and pick up at Lillian Diedericks) and return via Govan Mbeki (drop off and pick up at Post Office, Pier 14 and Law Courts) turn left into Theale Street and proceed into Fettes Road (drop off and pick up at Street and proceed into Holland Street and proceed into Holland Street and proceed into Govan Mbeki (drop off and pick up at Post Office, Pier 14 and Law Courts) turn left into Theale Street and proceed into Fettes Road (drop off and pick up at NMBM Stadium), turn right into Harrower Road(drop off and pick up at Brock Road, Gibaud Road,). Proceed straight to Standford Road(drop off and pick up at Cottrell Street, Newbolt Road, Livingstone Hospital, Aubrey Road, Springbok Road, Gail Road, Hartebees Street and 3rd Avenue). Turn left into Norman Middleton (drop off and pick up at Cleary Park Shopping Centre).

## PRETORIA

### NATIONAL TRANSPORT COMMISSION, PRETORIA NASIONALE VERVOERKOMMISSIE, PRETORIA

Address to which representations must be submitted: The Director-General: Transport, Division of Road Transportation, Private Bag X193, Pretoria, 0001, and the respective applicant.

Adres waarheen vertoë gerig moet word: Die Direkteur-generaal: Vervoer, Afdeling Padvervoer, Privaat Sak X193, Pretoria, 0001, en die betrokke applikant.

1) AONPTR1157395 2) SEASONS IN AFRICA TRANSFERS	
2008/018608/07	3) P.O. BOX 26001, NELSPRUIT, NELSPRUIT, 1200
4) not available New OL 6)	5) 1 x 6 (Seating) Gazette Number: NPTR201731 (12 Sep 2017)
7.1.) Proposed List of Routes	
7.1.1.) Tourist service	
7.1.1.1. Nelspruit (Nelspruit) (Origin), Nelspruit (Nelspruit) (Des tourists from place of business in Nelspruit, Mpumalan boundaries of RSA and return.	stination) - tourist15(1207RO1207RO00258446)The conveyance of ga to places of tourist interest or tourist attractions within the
1) AONPTR1157396 2) SEASONS IN AFRICA TRANSFERS 2008/018608/07	3) P.O. BOX 26001, NELSPRUIT, NELSPRUIT, 1200
4) not available New OL	5) 1 x 13 (Seating)
6)	Gazette Number: NPTR201731 (12 Sep 2017)
7.1.) Proposed List of Routes 7.1.1.) Tourist service	
7.1.1.1. Nelspruit (Nelspruit) (Origin), Nelspruit (Nelspruit) (Destourists from place of business in Nelspruit, Mpumalan boundaries of RSA and return.	stination) - tourist16(1207RO1207RO00258447)The conveyance of ga to places of tourist interest or tourist attractions within the
1) AONPTR1157492 2) JOHANNES PETRUS MATTHEE 5510025098081	3) 536 26th AVE, VILLIERIA, PRETORIA, 0186
4) not available New OL	5) 1 x 13 (Seating)
6)	Gazette Number: NPTR201731 (12 Sep 2017)
7.1.) Proposed List of Routes 7.1.1.) Tourist service	
7.1.1.1. Villieria (Pretoria) (Origin), Villieria (Pretoria) (Destinati	on) - zxsdc(1205NX1205NX00257402)The conveyance of tourists ia, Pretoria to places of tourist interest or tourist attractions within
7.1.1.1. Villieria (Pretoria) (Origin), Villieria (Pretoria) (Destinati from place of business situated at 536-26th Ave, Villier	
7.1.1.1. Villieria (Pretoria) (Origin), Villieria (Pretoria) (Destinati from place of business situated at 536-26th Ave, Villier the boundaries of RSA and return.	<ul> <li>a, Pretoria to places of tourist interest or tourist attractions within</li> <li>3) 17 DROSERA CRESCENT, LOTUS GARDENS, PRETORIA, 0008</li> <li>5) 1 x 19 (Seating)</li> </ul>
<ul> <li>7.1.1.1. Villieria (Pretoria) (Origin), Villieria (Pretoria) (Destinati from place of business situated at 536-26th Ave, Villier the boundaries of RSA and return.</li> <li>1) AONPTR1157566 2) TIMITY TRAVEL 2005/065601/23</li> <li>4) not available New OL</li> <li>6)</li> </ul>	<ul> <li>a, Pretoria to places of tourist interest or tourist attractions within</li> <li>3) 17 DROSERA CRESCENT, LOTUS GARDENS, PRETORIA, 0008</li> </ul>
<ul> <li>7.1.1.1. Villieria (Pretoria) (Origin), Villieria (Pretoria) (Destinati from place of business situated at 536-26th Ave, Villier the boundaries of RSA and return.</li> <li>1) AONPTR1157566 2) TIMITY TRAVEL 2005/065601/23</li> <li>4) not available New OL</li> </ul>	<ul> <li>a, Pretoria to places of tourist interest or tourist attractions within</li> <li>3) 17 DROSERA CRESCENT, LOTUS GARDENS, PRETORIA, 0008</li> <li>5) 1 x 19 (Seating)</li> </ul>
<ul> <li>7.1.1.1. Villieria (Pretoria) (Origin), Villieria (Pretoria) (Destinati from place of business situated at 536-26th Ave, Villier the boundaries of RSA and return.</li> <li>1) AONPTR1157566 2) TIMITY TRAVEL 2005/065601/23</li> <li>4) not available New OL</li> <li>6)</li> <li>7.1.1 Proposed List of Routes</li> <li>7.1.1.1 Johannesburg Other (Johannesburg South) (Origin), J</li> </ul>	<ul> <li>a, Pretoria to places of tourist interest or tourist attractions within</li> <li>3) 17 DROSERA CRESCENT, LOTUS GARDENS, PRETORIA, 0008</li> <li>5) 1 x 19 (Seating)</li> <li>Gazette Number: NPTR201731 (12 Sep 2017)</li> </ul>
<ul> <li>7.1.1.1. Villieria (Pretoria) (Origin), Villieria (Pretoria) (Destinati from place of business situated at 536-26th Ave, Villier the boundaries of RSA and return.</li> <li>1) AONPTR1157566 2) TIMITY TRAVEL 2005/065601/23</li> <li>4) not available New OL</li> <li>6)</li> <li>7.1.1 Proposed List of Routes</li> <li>7.1.1.1 Johannesburg Other (Johannesburg South) (Origin), J kloikjn(12059J12059J00256844)The conveyance of to</li> </ul>	<ul> <li>a, Pretoria to places of tourist interest or tourist attractions within</li> <li>3) 17 DROSERA CRESCENT, LOTUS GARDENS, PRETORIA, 0008</li> <li>5) 1 x 19 (Seating)</li> <li>Gazette Number: NPTR201731 (12 Sep 2017)</li> </ul> Obtain esburg Other (Johannesburg South) (Destination) - urists from place of business situated at 17 Drosera Crescent, actions within the boundaries of RSA and return. 3) P O BOX 1319, NELSPRUIT, MPUMALANGA, 1200
<ul> <li>7.1.1.1. Villieria (Pretoria) (Origin), Villieria (Pretoria) (Destinati from place of business situated at 536-26th Ave, Villier the boundaries of RSA and return.</li> <li>1) AONPTR1157566 2) TIMITY TRAVEL 2005/065601/23</li> <li>4) not available New OL</li> <li>6)</li> <li>7.1.1. Proposed List of Routes</li> <li>7.1.1.1. Johannesburg Other (Johannesburg South) (Origin), J kloikjn(12059J12059J00256844)The conveyance of to Lotus Garden to places of tourist interest or tourist attraction</li> </ul>	<ul> <li>a, Pretoria to places of tourist interest or tourist attractions within</li> <li>3) 17 DROSERA CRESCENT, LOTUS GARDENS, PRETORIA, 0008</li> <li>5) 1 x 19 (Seating)</li> <li>Gazette Number: NPTR201731 (12 Sep 2017)</li> </ul>
<ul> <li>7.1.1.1 Villieria (Pretoria) (Origin), Villieria (Pretoria) (Destinati from place of business situated at 536-26th Ave, Villier the boundaries of RSA and return.</li> <li>1) AONPTR1157566 2) TIMITY TRAVEL 2005/065601/23</li> <li>4) not available New OL</li> <li>6)</li> <li>7.1.) Proposed List of Routes</li> <li>7.1.1.1 Johannesburg Other (Johannesburg South) (Origin), J kloikjn(12059J12059J00256844)The conveyance of to Lotus Garden to places of tourist interest or tourist attraction</li> <li>1) AONPTR1157600 2) Buscor (Pty) Ltd 2000/018878/07</li> <li>4) not available New OL</li> <li>6)</li> <li>7.1.) Proposed List of Routes</li> </ul>	<ul> <li>a, Pretoria to places of tourist interest or tourist attractions within</li> <li>3) 17 DROSERA CRESCENT, LOTUS GARDENS, PRETORIA, 0008</li> <li>5) 1 x 19 (Seating)</li> <li>Gazette Number: NPTR201731 (12 Sep 2017)</li> </ul> Obtain burg Other (Johannesburg South) (Destination) - urists from place of business situated at 17 Drosera Crescent, actions within the boundaries of RSA and return. 3) P O BOX 1319, NELSPRUIT, MPUMALANGA, 1200 5) 1 x 54 (Seating)
<ul> <li>7.1.1.1 Villieria (Pretoria) (Origin), Villieria (Pretoria) (Destinati from place of business situated at 536-26th Ave, Villier the boundaries of RSA and return.</li> <li>1) AONPTR1157566 2) TIMITY TRAVEL 2005/065601/23</li> <li>4) not available New OL</li> <li>6)</li> <li>7.1.1 Proposed List of Routes</li> <li>7.1.1.1 Johannesburg Other (Johannesburg South) (Origin), J kloikjn(12059J12059J00256844)The conveyance of to Lotus Garden to places of tourist interest or tourist attraction</li> <li>1) AONPTR1157600 2) Buscor (Pty) Ltd 2000/018878/07</li> <li>4) not available New OL</li> </ul>	<ul> <li>a, Pretoria to places of tourist interest or tourist attractions within</li> <li>3) 17 DROSERA CRESCENT, LOTUS GARDENS, PRETORIA, 0008</li> <li>5) 1 x 19 (Seating)</li> <li>Gazette Number: NPTR201731 (12 Sep 2017)</li> </ul> Obtain burg Other (Johannesburg South) (Destination) - urists from place of business situated at 17 Drosera Crescent, actions within the boundaries of RSA and return. 3) P O BOX 1319, NELSPRUIT, MPUMALANGA, 1200 5) 1 x 54 (Seating)
<ul> <li>7.1.1.1 Villieria (Pretoria) (Origin), Villieria (Pretoria) (Destinati from place of business situated at 536-26th Ave, Villier the boundaries of RSA and return.</li> <li>1) AONPTR1157566 2) TIMITY TRAVEL 2005/065601/23</li> <li>4) not available New OL</li> <li>6)</li> <li>7.1.1 Proposed List of Routes</li> <li>7.1.1.1 Johannesburg Other (Johannesburg South) (Origin), J kloikjn(12059J12059J00256844)The conveyance of to Lotus Garden to places of tourist interest or tourist attra</li> <li>1) AONPTR1157600 2) Buscor (Pty) Ltd 2000/018878/07</li> <li>4) not available New OL</li> <li>6)</li> <li>7.1.1 Proposed List of Routes</li> <li>7.1.1.1 Source Transformed Places of Tourist Interest or Tourist attra</li> <li>1) AONPTR1157600 2) Buscor (Pty) Ltd 2000/018878/07</li> <li>4) not available New OL</li> <li>6)</li> <li>7.1.1 Proposed List of Routes</li> <li>7.1.1.1 Centurion (Centurion) (Origin), Centurion (Centurion) (</li> </ul>	<ul> <li>a, Pretoria to places of tourist interest or tourist attractions within</li> <li>3) 17 DROSERA CRESCENT, LOTUS GARDENS, PRETORIA, 0008</li> <li>5) 1 x 19 (Seating)</li> <li>Gazette Number: NPTR201731 (12 Sep 2017)</li> <li>bhannesburg Other (Johannesburg South) (Destination) - urists from place of business situated at 17 Drosera Crescent, actions within the boundaries of RSA and return.</li> <li>3) P O BOX 1319, NELSPRUIT, MPUMALANGA, 1200</li> <li>5) 1 x 54 (Seating)</li> <li>Gazette Number: NPTR201731 (12 Sep 2017)</li> </ul>
<ul> <li>7.1.1.1 Villieria (Pretoria) (Origin), Villieria (Pretoria) (Destinati from place of business situated at 536-26th Ave, Villier the boundaries of RSA and return.</li> <li>1) AONPTR1157566 2) TIMITY TRAVEL 2005/065601/23</li> <li>4) not available New OL</li> <li>6)</li> <li>7.1.) Proposed List of Routes</li> <li>7.1.1.1 Johannesburg Other (Johannesburg South) (Origin), J kloikjn(12059J12059J00256844)The conveyance of to Lotus Garden to places of tourist interest or tourist attra</li> <li>1) AONPTR1157600 2) Buscor (Pty) Ltd 2000/018878/07</li> <li>4) not available New OL</li> <li>6)</li> <li>7.1.) Proposed List of Routes</li> <li>7.1.1.1 Johannesburg Other (Johannesburg South) (Origin), J kloikjn(12059J12059J00256844)The conveyance of to Lotus Garden to places of tourist interest or tourist attra</li> <li>1) AONPTR1157600 2) Buscor (Pty) Ltd 2000/018878/07</li> <li>4) not available New OL</li> <li>6)</li> <li>7.1.) Proposed List of Routes</li> <li>7.1.1. Centurion (Centurion) (Origin), Centurion (Centurion) ( of tourists from place of business situated at 1007 Ergen</li> </ul>	<ul> <li>a, Pretoria to places of tourist interest or tourist attractions within</li> <li>3) 17 DROSERA CRESCENT, LOTUS GARDENS, PRETORIA, 0008</li> <li>5) 1 x 19 (Seating)</li> <li>Gazette Number: NPTR201731 (12 Sep 2017)</li> <li>bhannesburg Other (Johannesburg South) (Destination) - urists from place of business situated at 17 Drosera Crescent, actions within the boundaries of RSA and return.</li> <li>3) P O BOX 1319, NELSPRUIT, MPUMALANGA, 1200</li> <li>5) 1 x 54 (Seating)</li> <li>Gazette Number: NPTR201731 (12 Sep 2017)</li> </ul>

374 No. 41174 GOVERNMENT GAZ	ZETTE, 13 OCTOBER 2017
4) not available New OL 6)	5) 1 x 54 (Seating) Gazette Number: NPTR201731 (12 Sep 2017)
7.1.) Proposed List of Routes 7.1.1.) Tourist service	
7.1.1.1. Centurion (Centurion) (Origin), Centurion (Centurion)	(Destination) - klmjn(1205MG1205MG00255266)The conveyance gon Avenue, Lyttelton, Centurion in Gauteng to places of tourist RSA and return.
1) AONPTR1157602 2) Buscor (Pty) Ltd 2000/018878/07 4) not available New OL 6)	3) P O BOX 1319, NELSPRUIT, MPUMALANGA, 1200 5) 1 x 54 (Seating) Gazette Number: NPTR201731 (12 Sep 2017)
7.1.) Proposed List of Routes 7.1.1.) Tourist service	
7.1.1.1. Centurion (Centurion) (Origin), Centurion (Centurion) conveyance of tourists from place of business situated of tourist interest or tourist attractions within the bound	d at 1007 Ergon Avenue, Lyttelton, Centurion in Gauteng to places
1) AONPTR1157603 2) Buscor (Pty) Ltd 2000/018878/07 4) not available New OL 6)	3) P O BOX 1319, NELSPRUIT, MPUMALANGA, 1200 5) 1 x 54 (Seating) Gazette Number: NPTR201731 (12 Sep 2017)
7.1.) Proposed List of Routes 7.1.1.) Tourist service	
	(Destination) - loikjnh(1205MG1205MG00255268)The conveyance gon Avenue, Lyttelton, Centurion in Gauteng to places of tourist RSA and return.
1) AONPTR1157604 2) Buscor (Pty) Ltd 2000/018878/07 4) not available New OL 6)	3) P O BOX 1319, NELSPRUIT, MPUMALANGA, 1200 5) 1 x 54 (Seating) Gazette Number: NPTR201731 (12 Sep 2017)
7.1.) Proposed List of Routes 7.1.1.) Tourist service	
7.1.1.1. Centurion (Centurion) (Origin), Centurion (Centurion) of tourists from place of business situated at 1007 Erg interest or tourist attractions within the boundaries of	(Destination) - gvfdx(1205MG1205MG00255269)The conveyance gon Avenue, Lyttelton, Centurion in Gauteng to places of tourist RSA and return.
1) AONPTR1157605 2) Buscor (Pty) Ltd 2000/018878/07 4) not available New OL 6)	3) P O BOX 1319, NELSPRUIT, MPUMALANGA, 1200 5) 1 x 54 (Seating) Gazette Number: NPTR201731 (12 Sep 2017)
7.1.) Proposed List of Routes 7.1.1.) Tourist service	
7.1.1.1. Centurion (Centurion) (Origin), Centurion (Centurion) of tourists from place of business situated at 1007 Erg interest or tourist attractions within the boundaries of	(Destination) - vcxdsa(1205MG1205MG00255270)The conveyance gon Avenue, Lyttelton, Centurion in Gauteng to places of tourist RSA and return.
1) AONPTR1157606 2) Buscor (Pty) Ltd 2000/018878/07 4) not available New OL 6)	3) P O BOX 1319, NELSPRUIT, MPUMALANGA, 1200 5) 1 x 54 (Seating) Gazette Number: NPTR201731 (12 Sep 2017)
7.1.) Proposed List of Routes	
	2

## 7.1.1.) Tourist service

7.1.1.1. Centurion (Centurion) (Origin), Centurion (Centurion) (Destination) - fcdxs(1205MG1205MG00255271)The conveyance of tourists from place of business situated at 1007 Ergon Avenue, Lyttelton, Centurion in Gauteng to places of tourist interest or tourist attractions within the boundaries of RSA and return.

1) AONPTR1157607 2) Buscor (Pty) Ltd 2000/018878/07 4) not available New OL 6)	3) P O BOX 1319, NELSPRUIT, MPUMALANGA, 1200 5) 1 x 61 (Seating) Gazette Number: NPTR201731 (12 Sep 2017)
7.1.) Proposed List of Routes 7.1.1.) Tourist service	
	(Destination) - hgbvft(1205MG1205MG00255273)The conveyance gon Avenue, Lyttelton, Centurion in Gauteng to places of tourist RSA and return.
1) AONPTR1157608 2) Buscor (Pty) Ltd 2000/018878/07 4) not available New OL 6)	3) P O BOX 1319, NELSPRUIT, MPUMALANGA, 1200 5) 1 x 52 (Seating) Gazette Number: NPTR201731 (12 Sep 2017)
7.1.) Proposed List of Routes 7.1.1.) Tourist service	
7.1.1.1. Centurion (Centurion) (Origin), Centurion (Centurion)	(Destination) - jhnbgf(1205MG1205MG00255274)The conveyance on Avenue, Lyttelton, Centurion in Gauteng to places of tourist RSA and return.
1) AONPTR1157609 2) Buscor (Pty) Ltd 2000/018878/07 4) not available New OL 6)	3) P O BOX 1319, NELSPRUIT, MPUMALANGA, 1200 5) 1 x 29 (Seating) Gazette Number: NPTR201731 (12 Sep 2017)
7.1.) Proposed List of Routes 7.1.1.) Tourist service	
7.1.1.1. Centurion (Centurion) (Origin), Centurion (Centurion)	(Destination) - jnhmbj(1205MG1205MG00255275)The conveyance jon Avenue, Lyttelton, Centurion in Gauteng to places of tourist RSA and return.
1) AONPTR1157610 2) Buscor (Pty) Ltd 2000/018878/07 4) not available New OL 6)	3) P O BOX 1319, NELSPRUIT, MPUMALANGA, 1200 5) 1 x 29 (Seating) Gazette Number: NPTR201731 (12 Sep 2017)
7.1.) Proposed List of Routes 7.1.1.) Tourist service	
	(Destination) - zxscd(1205MG1205MG00255276)The conveyance on Avenue, Lyttelton, Centurion in Gauteng to places of tourist RSA and return.
1) AONPTR1157611 2) Buscor (Pty) Ltd 2000/018878/07 4) not available New OL 6)	<ul> <li>3) P O BOX 1319, NELSPRUIT, MPUMALANGA, 1200</li> <li>5) 1 x 29 (Seating)</li> <li>Gazette Number: NPTR201731 (12 Sep 2017)</li> </ul>
7.1.) Proposed List of Routes 7.1.1.) Tourist service	
7.1.1.1. Centurion (Centurion) (Origin), Centurion (Centurion)	(Destination) - szsa(1205MG1205MG00255653)The conveyance of Avenue, Lyttelton, Centurion in Gauteng to places of tourist RSA and return.
	3

---

1) ACNPTR1157612 2) Buscor (Pty) Ltd 2000/1887807       3) P O BCX 1319, NELSPRUIT, MPUMALANGA, 1200         3) not available       New OL       S) 1 x 28 (Sealing)         6)       Gazette Number:       NPTR201731 (12 Sep 2017)         7.1.1) Proposed List of Roules       7.1.1.1. Centurion (Centurion) (Origin), Centurion (Centurion) (Destination) - zxcs(1205MG1205MG00255683)The conveyance of tourist interest or tourist attractions within the boundaries of RSA and return.         1) AONPTR1157613 2) Buscor (Pty) Ltd 2000/1887807       3) P O BCX 1319, NELSPRUIT, MPUMALANGA, 1200         6)       9) 1 x 29 (Sealing)         6)       Gazette Number:         71.1.1       Centurion (Centurion) (Origin), Centurion (Centurion) (Destination) - kurn(1205MG1205MG00255675)The conveyance of tourist interest or tourist attractions within the boundaries of RSA and return.         71.1.1       Centurion (Critin), Centurion (Centurion) (Destination) - kurn(1205MG1205MG00255675)The conveyance of tourist interest or tourist attractions within the boundaries of RSA and return.         1) AONPTR1157614 2) Buscor (Pty) Ltd 2000/1887807       3) P O BOX 1319, NELSPRUIT, MPUMALANGA, 1200         6)       1 X 28 (Seating)         71.1.1       Tourist service         71.1       Tour		
<ul> <li>7.1.1. Tourist service</li> <li>7.1.1. Centurion (Christion) (Origin), Centurion (Centurion) (Destination) - zxcs(1205MG1205MG0255663)The conveyance of tourist startactions within the boundaries of RSA and return.</li> <li>1) AONPTR1157613 2) Buscor (Pty) Ltd 2000/18878/07</li> <li>3) P O BOX 1319, NELSPRUIT, MPUMALANGA, 1200</li> <li>5) 1 x 29 (Seating)</li> <li>6) Gazette Number: NPTR201731 (12 Sep 2017)</li> <li>7.1.) Proposed List of Routes</li> <li>7.1.1. Centurion (Centurion) (Origin), Centurion (Centurion) (Destination) - Ikinn(1205MG1205MG00255675)The conveyance of tourist interest or tourist attractions within the boundaries of RSA and return.</li> <li>1) AONPTR1157614 2) Buscor (Pty) Ltd 2000/18878/07</li> <li>3) P O BOX 1319, NELSPRUIT, MPUMALANGA, 1200</li> <li>6) Gazette Number: NPTR201731 (12 Sep 2017)</li> <li>7.1.) Proposed List of Routes</li> <li>7.1.1. Centurion (Centurion) (Origin), Centurion (Centurion) (Destination) - Ikinn(1205MG1205MG00255675)The conveyance of tourist interest or tourist attractions within the boundaries of RSA and return.</li> <li>1) AONPTR1157614 2) Buscor (Pty) Ltd 2000/18878/07</li> <li>3) P O BOX 1319, NELSPRUIT, MPUMALANGA, 1200</li> <li>5) 1 x 29 (Seating)</li> <li>Gazette Number: NPTR201731 (12 Sep 2017)</li> <li>7.1.1 Centurion (Origin), Centurion (Centurion) (Destination) - zxaac(1205MG1205MG00255679)The conveyance of tourist from place of business situated at 1007 Ergon Avenue, Lyttetion, Centurion in Gauleng to places of tourist interest or tourist attractions within the boundaries of RSA and return.</li> <li>1) AONPTR1157615 2) Buscor (Pty) Ltd 2000/018878/07</li> <li>3) P O BOX 1319, NELSPRUIT, MPUMALANGA, 1200</li> <li>5) 1 x 29 (Seating)</li> <li>Gazette Number: NPTR201731 (12 Sep 2017)</li> <li>7.1.1) Froposed List of Routes</li> <li>7.1.1) Tourist service</li> <li>7.1.1) Tourist service<!--</td--><td>4) not available New OL</td><td>5) 1 x 29 (Seating)</td></li></ul>	4) not available New OL	5) 1 x 29 (Seating)
<ul> <li>taurists from place of business situated at 1007 Ergon Avenue, Lyttelton, Centurion in Gauteng to places of tourist interest or tourist attractions within the boundaries of RSA and return.</li> <li>AONPTR1157613 2) Buscor (Pty) Ltd 2000/018878/07</li> <li>P O BOX 1319, NELSPRUIT, MPUMALANGA, 1200</li> <li>S a 28 (Seating)</li> <li>Gazette Number: NPTR201731 (12 Sep 2017)</li> <li>T.1.1 Centurion (Centurion) (Origin), Centurion (Centurion) (Destination) - Ikirm(1205MG1205MG00255675)The conveyance of tourist interest or tourist attractions within the boundaries of RSA and return.</li> <li>AONPTR1157614 2) Buscor (Pty) Ltd 2000/018878/07</li> <li>P O BOX 1319, NELSPRUIT, MPUMALANGA, 1200</li> <li>A rot available New OL</li> <li>A conversa attractions within the boundaries of RSA and return.</li> <li>AONPTR1157614 2) Buscor (Pty) Ltd 2000/018878/07</li> <li>P O BOX 1319, NELSPRUIT, MPUMALANGA, 1200</li> <li>A rot available New OL</li> <li>A conversa attractions within the boundaries of RSA and return.</li> <li>AONPTR1157615 2) Buscor (Pty) Ltd 2000/018878/07</li> <li>P O BOX 1319, NELSPRUIT, MPUMALANGA, 1200</li> <li>A rot available New OL</li> <li>A conversa attractions within the boundaries of RSA and return.</li> <li>AONPTR1157615 2) Buscor (Pty) Ltd 2000/018878/07</li> <li>P O BOX 1319, NELSPRUIT, MPUMALANGA, 1200</li> <li>A rot available New OL</li> <li>A not available New OL</li> <li>A rot available New OL</li> <li>A not available New OL</li> <li>A rot available New OL</li> <li>A not available New OL</li> <li>A not available New OL</li> <li>A not available New OL</li> <li>A rot available New OL</li> <li>A not available New OL</li> <li>A rot available New OL</li></ul>		
<ul> <li>a) not available</li> <li>New OL</li> <li>b) 1 x 29 (Seating)</li> <li>Gazette Number:</li> <li>NPTR201731 (12 Sep 2017)</li> <li>7.1.) Proposed List of Routes</li> <li>7.1.1.1. Centurion (Centurion) (Origin), Centurion (Centurion) (Destination) - Ikirm(1205MG1205MG00255675)The conveyance of tourist attractions within the boundaries of RSA and return.</li> <li>AONPTR1157614 2) Buscor (Pty) Ltd 2000/018878/07</li> <li>3) P O BOX 1319, NELSPRUIT, MPUMALANGA, 1200</li> <li>5) 1 x 29 (Seating)</li> <li>Gazette Number:</li> <li>NPTR201731 (12 Sep 2017)</li> <li>7.1.1. Centurion (Centurion) (Origin), Centurion (Centurion) (Destination) - zxaaz(1205MG1205MG00255679)The conveyance of tourist interest or tourist attractions within the boundaries of RSA and return.</li> <li>7.1.1. Centurion (Centurion) (Origin), Centurion (Centurion) (Destination) - zxaaz(1205MG1205MG00255679)The conveyance of tourist interest or tourist attractions within the boundaries of RSA and return.</li> <li>1) AONPTR1157615 2) Buscor (Pty) Ltd 2000/018878/07</li> <li>3) P O BOX 1319, NELSPRUIT, MPUMALANGA, 1200</li> <li>5) 1 x 29 (Seating)</li> <li>Gazette Number:</li> <li>NPTR201731 (12 Sep 2017)</li> <li>7.1.1. Tourist service</li> <li>7.1.1.1. Centurion (Centurion) (Origin), Centurion (Centurion) (Destination) - zxsax(1205MG1205MG00255681)The conveyance of tourist interest or tourist attractions within the boundaries of RSA and return.</li> <li>1) AONPTR1157616 2) Buscor (Pty) Ltd 2000/018878/07</li> <li>3) P O BOX 1319, NELSPRUIT, MPUMALANGA, 1200</li> <li>5) 1 x 29 (Seating)</li> <li>Gazette Number:</li> <li>NPTR201731 (12 Sep 2017)</li> <li>7.1.1. Centurion (Centurion) (Origin), Centurion (Centurion) (Destination) - zxsax(1205MG1205MG00255681)The conveyance of tourist interest or tourist attractions within the boundaries of RSA and return.</li> <li>1) AONPTR1157616 2) Buscor (Pty) Ltd 2000/018878/07</li> <li>3) P O B</li></ul>	tourists from place of business situated at 1007 Ergon	Avenue, Lyttetton, Centurion in Gauteng to places of tourist
7.1.1.       Tourist service         7.1.1.       Centurion (Centurion) (Origin), Centurion (Centurion) (Destination) - Ikimn(1205MG1205MG00255675)The conveyance of tourist interest or tourist attractions within the boundaries of RSA and return.         1)       AONPTR1157614 2)       Buscor (Pty) Ltd 2000/018878/07       3) P O BOX 1319, NELSPRUIT, MPUMALANGA, 1200         4) not available       New OL       5) 1 x 29 (Seating)       Gazette Number:       NPTR201731 (12 Sep 2017)         7.1.1.       Fourist service       7.1.1.       Fourist service       New OL       5) 1 x 29 (Seating)         7.1.1.1       Tourist service       Fourist form place of business situated at 1007 Ergon Avenue, Lyttelton, Centurion in Gauteng to places of tourist interest or tourist attractions within the boundaries of RSA and return.         1) AONPTR1157615 2)       Buscor (Pty) Ltd 2000/018878/07       3) P O BOX 1319, NELSPRUIT, MPUMALANGA, 1200         6)       5) 1 x 29 (Seating)       Gazette Number:       NPTR201731 (12 Sep 2017)         7.1.1       Proposed List of Routes       7.1.1, Tourist service       3) P O BOX 1319, NELSPRUIT, MPUMALANGA, 1200         7.1.1.       Proturion (Centurion) (Origin), Centurion (Centurion) (Destination) - zxsax(1205MG1205MG00255681)The conveyance of fourists from place of business situated at 1007 Ergon Avenue, Lyttelton, Centurion in Gauteng to places of tourist interest or tourist attractions within the boundaries of RSA and return.         1) AONPTR1157616 2)       Bu	4) not available New OL	5) 1 x 29 (Seating)
of tourists from place of business situated at 1007 Ergon Avenue, Lyttelton, Centurion in Gauteng to places of tourist interest or tourist attractions within the boundaries of RSA and return.         1) AONPTR1157614 2) Buscor (Pty) Ltd 2000/018878/07       3) P O BOX 1319, NELSPRUIT, MPUMALANGA, 1200         4) not available       New OL       5) 1 x 29 (Seating)         6)       Gazette Number:       NPTR201731 (12 Sep 2017)         7.1.) Forposed List of Routes       7.1.1. Centurion (Centurion) (Origin), Centurion (Centurion) (Destination) - zxaaz(1205MG1205MG00255679)The conveyance of tourists from place of business situated at 1007 Ergon Avenue, Lyttelton, Centurion in Gauteng to places of tourist interest or tourist attractions within the boundaries of RSA and return.         1) AONPTR1157615 2) Buscor (Pty) Ltd 2000/018878/07       3) P O BOX 1319, NELSPRUIT, MPUMALANGA, 1200         6)       5) 1 x 29 (Seating)         6)       Gazette Number:         71.1.) Tourist service       3) P O BOX 1319, NELSPRUIT, MPUMALANGA, 1200         71.1.) Forposed List of Routes       71.1.1         71.1.1. Centurion (Centurion) (Origin), Centurion (Centurion) (Destination) - zxsax(1205MG1205MG00255681)The conveyance of tourist attractions within the boundaries of RSA and return.         1) AONPTR1157616 2) Buscor (Pty) Ltd 2000/018878/07       3) P O BOX 1319, NELSPRUIT, MPUMALANGA, 1200         6)       5) 1 x 29 (Seating)         71.1.) Forposed List of Routes       71.1.1. Centurion (Centurion) (Origin), Centurion (Centurion) (De		
<ul> <li>4) not available New OL</li> <li>5) 1 x 29 (Seating)</li> <li>Gazette Number: NPTR201731 (12 Sep 2017)</li> <li>7.1.) Proposed List of Routes</li> <li>7.1.1.) Tourist service</li> <li>7.1.1. Centurion (Centurion) (Origin). Centurion (Centurion) (Destination) - zxaz(1205MG1205MG00255679)The conveyance of tourists from place of business situated at 1007 Ergon Avenue, Lyttelton, Centurion in Gauteng to places of tourist interest or tourist attractions within the boundaries of RSA and return.</li> <li>1) AONPTR1157615 2) Buscor (Pty) Ltd 2000/018878/07</li> <li>3) P O BOX 1319, NELSPRUIT, MPUMALANGA, 1200</li> <li>5) 1 x 29 (Seating)</li> <li>6)</li> <li>Gazette Number: NPTR201731 (12 Sep 2017)</li> <li>7.1.) Proposed List of Routes</li> <li>7.1.1. Centurion (Centurion) (Origin). Centurion (Centurion) (Destination) - zxsax(1205MG1205MG00255681)The conveyance of tourists from place of business situated at 1007 Ergon Avenue, Lyttletton, Centurion in Gauteng to places of tourist interest or tourist attractions within the boundaries of RSA and return.</li> <li>1) AONPTR1157616 2) Buscor (Pty) Ltd 2000/018878/07</li> <li>3) P O BOX 1319, NELSPRUIT, MPUMALANGA, 1200</li> <li>5) 1 x 29 (Seating)</li> <li>6)</li> <li>3) P O BOX 1319, NELSPRUIT, MPUMALANGA, 1200</li> <li>5) 1 x 29 (Seating)</li> <li>6)</li> <li>7.1.1. Centurion (Centurion) (Origin). Centurion (Centurion) (Destination) - zxsax(1205MG1205MG00255682)The conveyance of tourist attractions within the boundaries of RSA and return.</li> <li>1) AONPTR1157616 2) Buscor (Pty) Ltd 2000/018878/07</li> <li>3) P O BOX 1319, NELSPRUIT, MPUMALANGA, 1200</li> <li>5) 1 x 29 (Seating)</li> <li>6)</li> <li>7.1.1.1. Centurion (Origin). Centurion (Centurion) (Destination) - mzasx(1205MG1205MG00255682)The conveyance of tourist strom place of business situated at 1007 Ergon Avenue, Lyttletton, Centurion in Gauteng to places of tourist interest or tourist attractions within the boundaries of RSA and return.</li> <li>1) AONPTR1157617 2) Buscor (Pty) Ltd 2000/018878/07</li> &lt;</ul>	of tourists from place of business situated at 1007 Erg	on Avenue, Lyttelton, Centurion in Gauteng to places of tourist
<ul> <li>7.1.1.) Tourist service</li> <li>7.1.1.1. Centurion (Centurion) (Origin), Centurion (Centurion) (Destination) - zxaaz(1205MG1205MG00255679)The conveyance of tourists from place of business situated at 1007 Ergon Avenue, Lyttelton, Centurion in Gauteng to places of tourist interest or tourist attractions within the boundaries of RSA and return.</li> <li>1) AONPTR1157615 2) Buscor (Pty) Ltd 2000/018878/07 3) P O BOX 1319, NELSPRUIT, MPUMALANGA, 1200 5) 1 x 29 (Seating) Gazette Number: NPTR201731 (12 Sep 2017)</li> <li>7.1.) Proposed List of Routes</li> <li>7.1.1. Centurion (Centurion) (Origin), Centurion (Centurion) (Destination) - zxsax(1205MG1205MG00255681)The conveyance of tourists from place of business situated at 1007 Ergon Avenue, Lyttelton, Centurion in Gauteng to places of tourist interest or tourist attractions within the boundaries of RSA and return.</li> <li>1) AONPTR1157616 2) Buscor (Pty) Ltd 2000/018878/07 3) P O BOX 1319, NELSPRUIT, MPUMALANGA, 1200 5) 1 x 29 (Seating) Gazette Number: NPTR201731 (12 Sep 2017)</li> <li>7.1.) Proposed List of Routes</li> <li>7.1.1. Centurion (Centurion) (Origin), Centurion (Centurion) (Destination) - mzasx(1205MG1205MG00255682)The conveyance of tourists from place of business situated at 1007 Ergon Avenue, Lyttelton, Centurion in Gauteng to places of tourist interest or tourist service</li> <li>7.1.1. Centurion (Centurion) (Origin), Centurion (Centurion) (Destination) - mzasx(1205MG1205MG00255682)The conveyance of tourists from place of business situated at 1007 Ergon Avenue, Lyttelton, Centurion in Gauteng to places of tourist interest or tourist attractions within the boundaries of RSA and return.</li> <li>1) AONPTR1157617 2) Buscor (Pty) Ltd 2000/018876/07 3) P O BOX 1319, NELSPRUIT, MPUMALANGA, 1200 5) 1 x 29 (Seating) Gazette Number: NPTR201731 (12 Sep 2017)</li> <li>1) AONPTR1157617 2) Buscor (Pty) Ltd 2000/018876/07 3) P O BOX 1319, NELSPRUIT, MPUMALANGA, 1200 5) 1 x 29 (Seating) Gazette Number: NPTR201731 (12 Sep 2017)</li> </ul>	4) not available New OL	5) 1 x 29 (Seating)
of tourists from place of business situated at 1007 Ergon Avenue, Lyttelton, Centurion in Gauteng to places of tourist interest or tourist attractions within the boundaries of RSA and return.         1) AONPTR1157615 2) Buscor (Pty) Ltd 2000/018878/07       3) P O BOX 1319, NELSPRUIT, MPUMALANGA, 1200         4) not available       New OL       5) 1 x 29 (Seating)         6)       Gazette Number:       NPTR201731 (12 Sep 2017)         7.1.) Proposed List of Routes       7.1.1. Centurion (Centurion) (Origin), Centurion (Centurion) (Destination) - zxsax(1205MG1205MG00255681)The conveyance of tourists from place of business situated at 1007 Ergon Avenue, Lyttelton, Centurion in Gauteng to places of tourist interest or tourist attractions within the boundaries of RSA and return.         1) AONPTR1157616 2) Buscor (Pty) Ltd 2000/018878/07       3) P O BOX 1319, NELSPRUIT, MPUMALANGA, 1200         4) not available       New OL       5) 1 x 29 (Seating)         6)       Gazette Number:       NPTR201731 (12 Sep 2017)         7.1.) Proposed List of Routes       3) P O BOX 1319, NELSPRUIT, MPUMALANGA, 1200         5) 1 x 29 (Seating)       Gazette Number:       NPTR201731 (12 Sep 2017)         7.1.1. Centurion (Centurion) (Origin), Centurion (Centurion) (Destination) - mzasx(1205MG1205MG00255682)The conveyance of tourists from place of business situated at 1007 Ergon Avenue, Lyttelton, Centurion in Gauteng to places of tourist interest or tourist attractions within the boundaries of RSA and return.         1) AONPTR1157617 2) Buscor (Pty) Ltd 2000/018878/07       3) P O BOX 131		
<ul> <li>4) not available New OL</li> <li>5) 1 x 29 (Seating)</li> <li>Gazette Number: NPTR201731 (12 Sep 2017)</li> <li>7.1.) Proposed List of Routes</li> <li>7.1.1. Tourist service</li> <li>7.1.1.1. Centurion (Centurion) (Origin), Centurion (Centurion) (Destination) - zxsax(1205MG1205MG00255681)The conveyance of tourists from place of business situated at 1007 Ergon Avenue, Lyttelton, Centurion in Gauteng to places of tourist interest or tourist attractions within the boundaries of RSA and return.</li> <li>1) AONPTR1157616 2) Buscor (Pty) Ltd 2000/018878/07 3) P O BOX 1319, NELSPRUIT, MPUMALANGA, 1200</li> <li>4) not available New OL</li> <li>5) 1 x 29 (Seating)</li> <li>6) Gazette Number: NPTR201731 (12 Sep 2017)</li> <li>7.1.) Proposed List of Routes</li> <li>7.1.1. Centurion (Centurion) (Origin), Centurion (Centurion) (Destination) - mzasx(1205MG100255682)The conveyance of tourists from place of business situated at 1007 Ergon Avenue, Lyttelton, Centurion in Gauteng to places of tourist interest or tourist attractions within the boundaries of RSA and return.</li> <li>1) AONPTR1157617 2) Buscor (Pty) Ltd 2000/018878/07 3) P O BOX 1319, NELSPRUIT, MPUMALANGA, 1200</li> <li>4) not available New OL</li> <li>1) AONPTR1157617 2) Buscor (Pty) Ltd 2000/018878/07 3) P O BOX 1319, NELSPRUIT, MPUMALANGA, 1200</li> <li>5) 1 x 29 (Seating)</li> <li>6) Gazette Number: NPTR201731 (12 Sep 2017)</li> </ul>	of tourists from place of business situated at 1007 Erg	on Avenue, Lyttelton, Centurion in Gauteng to places of tourist
<ul> <li>7.1.1.) Tourist service</li> <li>7.1.1.1. Centurion (Centurion) (Origin), Centurion (Centurion) (Destination) - zxsax(1205MG1205MG00255681)The conveyance of tourists from place of business situated at 1007 Ergon Avenue, Lyttelton, Centurion in Gauteng to places of tourist interest or tourist attractions within the boundaries of RSA and return.</li> <li>1) AONPTR1157616 2) Buscor (Pty) Ltd 2000/018878/07 3) P O BOX 1319, NELSPRUIT, MPUMALANGA, 1200 5) 1 x 29 (Seating)</li> <li>6) Gazette Number: NPTR201731 (12 Sep 2017)</li> <li>7.1.9 Proposed List of Routes</li> <li>7.1.1.1. Centurion (Centurion) (Origin), Centurion (Centurion) (Destination) - mzasx(1205MG1205MG00255682)The conveyance of tourists from place of business situated at 1007 Ergon Avenue, Lyttelton, Centurion in Gauteng to places of tourist interest or tourist attractions within the boundaries of RSA and return.</li> <li>1) AONPTR1157617 2) Buscor (Pty) Ltd 2000/018878/07 3) P O BOX 1319, NELSPRUIT, MPUMALANGA, 1200 5) 1 x 29 (Seating)</li> <li>6) 3) P O BOX 1319, NELSPRUIT, MPUMALANGA, 1200 5) 1 x 29 (Seating)</li> <li>6) 3) P O BOX 1319, NELSPRUIT, MPUMALANGA, 1200 5) 1 x 29 (Seating)</li> <li>6) 3) P O BOX 1319, NELSPRUIT, MPUMALANGA, 1200 5) 1 x 29 (Seating)</li> <li>6) 3) P O BOX 1319, NELSPRUIT, MPUMALANGA, 1200 5) 1 x 29 (Seating)</li> <li>6) 3) P O BOX 1319, NELSPRUIT, MPUMALANGA, 1200 5) 1 x 29 (Seating)</li> <li>6) 3) P O BOX 1319, NELSPRUIT, MPUMALANGA, 1200 5) 1 x 29 (Seating)</li> <li>6) 3) P O BOX 1319, NELSPRUIT, MPUMALANGA, 1200 5) 1 x 29 (Seating)</li> <li>6) 3) A D BOX 1319, NELSPRUIT, MPUMALANGA, 1200 5) 1 x 29 (Seating)</li> <li>6) 3) A D BOX 1319, NELSPRUIT, MPUMALANGA, 1200 5) 1 x 29 (Seating)</li> <li>6) 3) 4 x 29 (Seating)</li> <li>6) 4 x 29 (Seating)</li> </ul>	4) not available New OL	5) 1 x 29 (Seating)
of tourists from place of business situated at 1007 Ergon Avenue, Lyttelton, Centurion in Gauteng to places of tourist interest or tourist attractions within the boundaries of RSA and return.         1) AONPTR1157616 2) Buscor (Pty) Ltd 2000/018878/07       3) P O BOX 1319, NELSPRUIT, MPUMALANGA, 1200         4) not available       New OL       5) 1 x 29 (Seating)         6)       Gazette Number:       NPTR201731 (12 Sep 2017)         7.1.1.       Centurion (Centurion) (Origin), Centurion (Centurion) (Destination) - mzasx(1205MG1205MG00255682)The conveyance of tourists from place of business situated at 1007 Ergon Avenue, Lyttelton, Centurion in Gauteng to places of tourist interest or tourist attractions within the boundaries of RSA and return.         1) AONPTR1157617 2) Buscor (Pty) Ltd 2000/018878/07       3) P O BOX 1319, NELSPRUIT, MPUMALANGA, 1200         6)       3) P O BOX 1319, NELSPRUIT, MPUMALANGA, 1200         7) AONPTR1157617 2) Buscor (Pty) Ltd 2000/018878/07       3) P O BOX 1319, NELSPRUIT, MPUMALANGA, 1200         6)       Gazette Number:       NPTR201731 (12 Sep 2017)		
<ul> <li>4) not available New OL</li> <li>5) 1 x 29 (Seating)</li> <li>Gazette Number: NPTR201731 (12 Sep 2017)</li> <li>7.1.) Proposed List of Routes</li> <li>7.1.1.) Tourist service</li> <li>7.1.1.1. Centurion (Centurion) (Origin), Centurion (Centurion) (Destination) - mzasx(1205MG1205MG00255682)The conveyance of tourists from place of business situated at 1007 Ergon Avenue, Lyttelton, Centurion in Gauteng to places of tourist interest or tourist attractions within the boundaries of RSA and return.</li> <li>1) AONPTR1157617 2) Buscor (Pty) Ltd 2000/018878/07</li> <li>4) not available New OL</li> <li>5) 1 x 29 (Seating)</li> <li>Gazette Number: NPTR201731 (12 Sen 2017)</li> </ul>	of tourists from place of business situated at 1007 Erg	on Avenue, Lyttelton, Centurion in Gauteng to places of tourist
<ul> <li>7.1.1.) Tourist service</li> <li>7.1.1.1. Centurion (Centurion) (Origin), Centurion (Centurion) (Destination) - mzasx(1205MG1205MG00255682)The conveyance of tourists from place of business situated at 1007 Ergon Avenue, Lyttelton, Centurion in Gauteng to places of tourist interest or tourist attractions within the boundaries of RSA and return.</li> <li>1) AONPTR1157617 2) Buscor (Pty) Ltd 2000/018878/07</li> <li>4) not available New OL</li> <li>5) 1 x 29 (Seating)</li> <li>6) Gazette Number: NPTR201731 (12 Sen 2017)</li> </ul>	4) not available New OL	5) 1 x 29 (Seating)
of tourists from place of business situated at 1007 Ergon Avenue, Lyttelton, Centurion in Gauteng to places of tourist interest or tourist attractions within the boundaries of RSA and return.         1) AONPTR1157617 2) Buscor (Pty) Ltd 2000/018878/07       3) P O BOX 1319, NELSPRUIT, MPUMALANGA, 1200         4) not available       New OL       5) 1 x 29 (Seating)         6)       Gazette Number:       NPTR201731 (12 Sen 2017)		
4) not available       New OL       5) 1 x 29 (Seating)         6)       Gazette Number:       NPTR201731 (12 Sen 2017)	of tourists from place of business situated at 1007 Erg	on Avenue, Lyttelton, Centurion in Gauteng to places of tourist
4	4) not available New OL	5) 1 x 29 (Seating)

No. 41174 377

~,	Gazotto Hambor, Hit Hao Hot (12 Gop 2011)
7.1.) Proposed List of Routes 7.1.1.) Tourist service	
	n (Centurion) (Destination) - mnzxa(1205MG1205MG00255683)The conveyance ad at 1007 Ergon Avenue, Lyttelton, Centurion in Gauteng to places of tourist youndaries of RSA and return.
1) AONPTR1157618 2) Buscor (Pty) Ltd 2000/0 4) not available New OL 6)	018878/07 3) P O BOX 1319, NELSPRUIT, MPUMALANGA, 1200 5) 1 x 19 (Seating) Gazette Number: NPTR201731 (12 Sep 2017)
7.1.) Proposed List of Routes 7.1.1.) Tourist service	
	n (Centurion) (Destination) - szxderef(1205MG1205MG00255702)The siness situated at 1007 Ergon Avenue, Lyttelton, Centurion in Gauteng to places ithin the boundaries of RSA and return.
) AONPTR1157619 2) Buscor (Pty) Ltd 2000/0 ) not available New OL ;)	018878/07 3) P O BOX 1319, NELSPRUIT, MPUMALANGA, 1200 5) 1 x 39 (Seating) Gazette Number: NPTR201731 (12 Sep 2017)
<ul><li>'.1.) Proposed List of Routes</li><li>'.1.1.) Tourist service</li></ul>	
7.1.1.1. Centurion (Centurion) (Origin), Centurior	n (Centurion) (Destination) - awqsxx(1205MG1205MG00255703)The conveyance ad at 1007 Ergon Avenue, Lyttelton, Centurion in Gauteng to places of tourist oundaries of RSA and return.
) AONPTR1157620 2) Buscor (Pty) Ltd 2000/0 ) not available New OL i)	018878/07 3) P O BOX 1319, NELSPRUIT, MPUMALANGA, 1200 5) 1 x 39 (Seating) Gazette Number: NPTR201731 (12 Sep 2017)
<ul><li>7.1.) Proposed List of Routes</li><li>7.1.1.) Tourist service</li></ul>	
	n (Centurion) (Destination) - azsxqa(1205MG1205MG00255705)The conveyance ed at 1007 Ergon Avenue, Lyttelton, Centurion in Gauteng to places of tourist oundaries of RSA and return.
) AONPTR1157621 2) Buscor (Pty) Ltd 2000/0	018878/07 3) P O BOX 1319, NELSPRUIT, MPUMALANGA, 1200 5) 1 x 60 (Seating)
3) 7.1.) Proposed List of Routes	Gazette Number: NPTR201731 (12 Sep 2017)
7.1.1.) Tourist service	n (Centurion) (Destination) - xzsxa(1205MG1205MG00255707)The conveyance
7.1.1.1. Centurion (Centurion) (Origin), Centurior of tourists from place of business situate interest or tourist attractions within the b	ed at 1007 Ergon Avenue, Lyttelton, Centurion in Gauteng to places of tourist oundaries of RSA and return.
of tourists from place of business situate	oundaries of RSA and return.
of tourists from place of business situate interest or tourist attractions within the b ) AONPTR1157623 2) Buscor (Pty) Ltd 2000/0 4) not available New OL	018878/07 3) P O BOX 1319, NELSPRUIT, MPUMALANGA, 1200 5) 1 x 60 (Seating)

....

of tourists from place of business situated at 1007 Ergon Avenue, Lyttelton, Centurion in Gauteng to places of tourist interest or tourist attractions within the boundaries of RSA and return.

1) AONPTR1157624 2) Buscor (Pty) Ltd 2000/018878/07	3) P O BOX 1319, NELSPRUIT, MPUMALANGA, 1200
<ol> <li>4) not available</li> <li>New OL</li> <li>6)</li> </ol>	5) 1 x 60 (Seating) Gazette Number: NPTR201731 (12 Sep 2017)
7.1.) Proposed List of Routes 7.1.1.) Tourist service	
	Destination) - hgbvfc(1205MG1205MG00255712)The conveyance on Avenue, Lyttelton, Centurion in Gauteng to places of tourist ISA and return.
1) AONPTR1157625 2) Buscor (Pty) Ltd 2000/018878/07 4) not available New OL 6)	3) P O BOX 1319, NELSPRUIT, MPUMALANGA, 1200 5) 1 x 60 (Seating) Gazette Number: NPTR201731 (12 Sep 2017)
<ul><li>7.1.) Proposed List of Routes</li><li>7.1.1.) Tourist service</li></ul>	
	Destination) - dcxzas(1205MG1205MG00255714)The conveyance on Avenue, Lyttelton, Centurion in Gauteng to places of tourist SA and return.
1) AONPTR1157626 2) Buscor (Pty) Ltd 2000/018878/07 4) not available New OL 6)	3) P O BOX 1319, NELSPRUIT, MPUMALANGA, 1200 5) 1 x 59 (Seating) Gazette Number: NPTR201731 (12 Sep 2017)
<ul><li>7.1.) Proposed List of Routes</li><li>7.1.1.) Tourist service</li></ul>	
	Destination) - fdcxvb(1205MG1205MG00255715)The conveyance on Avenue, Lyttelton, Centurion in Gauteng to places of tourist SA and return.
1) AONPTR1157627 2) Buscor (Pty) Ltd 2000/018878/07 4) not available New OL	3) P O BOX 1319, NELSPRUIT, MPUMALANGA, 1200 5) 1 x 60 (Seating)
6)	Gazette Number: NPTR201731 (12 Sep 2017)
<ul><li>7.1.) Proposed List of Routes</li><li>7.1.1.) Tourist service</li></ul>	
7.1.1.1. Centurion (Centurion) (Origin), Centurion (Centurion) ( of tourists from place of business situated at 1007 Erg interest or tourist attractions within the boundaries of F	Destination) - gvcfdx(1205MG1205MG00255717)The conveyance on Avenue, Lyttelton, Centurion in Gauteng to places of tourist SSA and return.
1) AONPTR1157628 2) Buscor (Pty) Ltd 2000/018878/07 4) not available New OL	3) P O BOX 1319, NELSPRUIT, MPUMALANGA, 1200 5) 1 x 57 (Seating)
6)	Gazette Number: NPTR201731 (12 Sep 2017)
<ul><li>7.1.) Proposed List of Routes</li><li>7.1.1.) Tourist service</li></ul>	
	(Destination) - fcdxsb(1205MG1205MG00255718)The conveyance on Avenue, Lyttelton, Centurion in Gauteng to places of tourist RSA and return.

1) AONPTR1157629 2) Buscor (Pty) Ltd 2000/018878/07 4) not available New OL 6)	3) P O BOX 1319, NELSPRUIT, MPUMALANGA, 1200 5) 1 x 57 (Seating) Gazette Number: NPTR201731 (12 Sep 2017)
7.1.) Proposed List of Routes 7.1.1.) Tourist service	
	Destination) - fcvbg(12012812012800255757)The conveyance of Avenue, Lyttelton, Centurion in Gauteng to places of tourist SA and return.
1) AONPTR1157630 2) Buscor (Pty) Ltd 2000/018878/07 4) not available New OL 6)	3) P O BOX 1319, NELSPRUIT, MPUMALANGA, 1200 5) 1 x 49 (Seating) Gazette Number: NPTR201731 (12 Sep 2017)
<ul><li>7.1.) Proposed List of Routes</li><li>7.1.1.) Tourist service</li></ul>	
	Destination) - oplkmk(1205MG1205MG00255761)The conveyance n Avenue, Lyttelton, Centurion in Gauteng to places of tourist SA and return.
1) AONPTR1157631 2) Buscor (Pty) Ltd 2000/018878/07 4) not available New OL 6)	3) P O BOX 1319, NELSPRUIT, MPUMALANGA, 1200 5) 1 x 49 (Seating) Gazette Number: NPTR201731 (12 Sep 2017)
<ul><li>7.1.) Proposed List of Routes</li><li>7.1.1.) Tourist service</li></ul>	
	Destination) - loknhg(1205MG1205MG00255765)The conveyance n Avenue, Lyttelton, Centurion in Gauteng to places of tourist SA and return.
1) AONPTR1157632 2) Buscor (Pty) Ltd 2000/018878/07 4) not available New OL 6)	3) P O BOX 1319, NELSPRUIT, MPUMALANGA, 1200 5) 1 x 49 (Seating) Gazette Number: NPTR201731 (12 Sep 2017)
<ul><li>7.1.) Proposed List of Routes</li><li>7.1.1.) Tourist service</li></ul>	
	Destination) - zxsazx(1205MG1205MG00255834)The conveyance n Avenue, Lyttelton, Centurion in Gauteng to places of tourist SA and return.
1) AONPTR1157633 2) Buscor (Pty) Ltd 2000/018878/07 4) not available New OL 6)	<ul> <li>3) P O BOX 1319, NELSPRUIT, MPUMALANGA, 1200</li> <li>5) 1 x 49 (Seating)</li> <li>Gazette Number: NPTR201731 (12 Sep 2017)</li> </ul>
<ul><li>7.1.) Proposed List of Routes</li><li>7.1.1.) Tourist service</li></ul>	
	Destination) - gvfcdxs(1205MG1205MG00255836)The conveyance n Avenue, Lyttelton, Centurion in Gauteng to places of tourist SA and return.
1) AONPTR1157634 2) Buscor (Pty) Ltd 2000/018878/07 4) not available New OL 6)	3) P O BOX 1319, NELSPRUIT, MPUMALANGA, 1200 5) 1 x 49 (Seating) Gazette Number: NPTR201731 (12 Sep 2017)
7.1.) Proposed List of Routes	

#### 7.1.1.) Tourist service

7.1.1.1. Centurion (Centurion) (Origin), Centurion (Centurion) (Destination) - erds(1205MG1205MG00255838)The conveyance of tourists from place of business situated at 1007 Ergon Avenue, Lyttelton, Centurion in Gauteng to places of tourist interest or tourist attractions within the boundaries of RSA and return.

1) AONPTR1157635 2) Buscor (Pty) Ltd 2000/018878/07 4) not available New OL 6)	3) P O BOX 1319, NELSPRUIT, MPUMALANGA, 1200 5) 1 x 49 (Seating) Gazette Number: NPTR201731 (12 Sep 2017)
<ul><li>7.1.) Proposed List of Routes</li><li>7.1.1.) Tourist service</li></ul>	
	Destination) - xzsxd(1205MG1205MG00255839)The conveyance on Avenue, Lyttelton, Centurion in Gauteng to places of tourist RSA and return.
1) AONPTR1157636 2) Buscor (Pty) Ltd 2000/018878/07 4) not available New OL 6)	3) P O BOX 1319, NELSPRUIT, MPUMALANGA, 1200 5) 1 x 15 (Seating) Gazette Number: NPTR201731 (12 Sep 2017)
7.1.) Proposed List of Routes 7.1.1.) Tourist service	
	Destination) - xszadc(1205MG1205MG00255841)The conveyance on Avenue, Lyttelton, Centurion in Gauteng to places of tourist RSA and return.
<ol> <li>AONPTR1157637 2) Buscor (Pty) Ltd 2000/018878/07</li> <li>not available New OL</li> <li>7.1.) Proposed List of Routes</li> </ol>	3) P O BOX 1319, NELSPRUIT, MPUMALANGA, 1200 5) 1 x 53 (Seating) Gazette Number: NPTR201731 (12 Sep 2017)
<ul><li>7.1.1.) Tourist service</li><li>7.1.1.1. Centurion (Centurion) (Origin), Centurion (Centurion)</li></ul>	(Destination) - sazxsw(1205MG1205MG00255842)The conveyance on Avenue, Lyttelton, Centurion in Gauteng to places of tourist RSA and return.
1) AONPTR1157638 2) Buscor (Pty) Ltd 2000/018878/07 4) not available New OL 6)	3) P O BOX 1319, NELSPRUIT, MPUMALANGA, 1200 5) 1 x 29 (Seating) Gazette Number: NPTR201731 (12 Sep 2017)
7.1.) Proposed List of Routes 7.1.1.) Tourist service	
	(Destination) - mnjnbl(1205MG1205MG00255855)The conveyance on Avenue, Lyttelton, Centurion in Gauteng to places of tourist RSA and return.
1) AONPTR1157639 2) Buscor (Pty) Ltd 2000/018878/07 4) not available New OL 6)	3) P O BOX 1319, NELSPRUIT, MPUMALANGA, 1200 5) 1 x 29 (Seating) Gazette Number: NPTR201731 (12 Sep 2017)
7.1.) Proposed List of Routes 7.1.1.) Tourist service	
7.1.1.1. Centurion (Centurion) (Origin), Centurion (Centurion) of tourists from place of business situated at 1007 Erg interest or tourist attractions within the boundaries of f	(Destination) - yhjbvc(1205MG1205MG00255857)The conveyance on Avenue, Lyttelton, Centurion in Gauteng to places of tourist RSA and return.

1) AONPTR1157640 2) Buscor (Pty) Ltd 2000/018878/07 4) not available New OL 6)	3) P O BOX 1319, NELSPRUIT, MPUMALANGA, 1200 5) 1 x 49 (Seating) Gazette Number: NPTR201731 (12 Sep 2017)
7.1.) Proposed List of Routes 7.1.1.) Tourist service	
	(Destination) - hbgvf(1205MG1205MG00255858)The conveyance jon Avenue, Lyttelton, Centurion in Gauteng to places of tourist RSA and return.
1) AONPTR1157641 2) Buscor (Pty) Ltd 2000/018878/07 4) not available New OL 6)	3) P O BOX 1319, NELSPRUIT, MPUMALANGA, 1200 5) 1 x 29 (Seating) Gazette Number: NPTR201731 (12 Sep 2017)
7.1.) Proposed List of Routes 7.1.1.) Tourist service	
7.1.1.1. Centurion (Centurion) (Origin), Centurion (Centurion)	(Destination) - nbzas(1205MG1205MG00256092)The conveyance on Avenue, Lyttelton, Centurion in Gauteng to places of tourist RSA and return.
1) AONPTR1157642 2) Buscor (Pty) Ltd 2000/018878/07 4) not available New OL 6)	3) P O BOX 1319, NELSPRUIT, MPUMALANGA, 1200 5) 1 x 29 (Seating) Gazette Number: NPTR201731 (12 Sep 2017)
7.1.) Proposed List of Routes 7.1.1.) Tourist service	
	(Destination) - xczsxd(1205MG1205MG00256096)The conveyance jon Avenue, Lyttelton, Centurion in Gauteng to places of tourist RSA and return.
1) AONPTR1157643 2) Buscor (Pty) Ltd 2000/018878/07 4) not available New OL 6)	3) P O BOX 1319, NELSPRUIT, MPUMALANGA, 1200 5) 1 x 54 (Seating) Gazette Number: NPTR201731 (12 Sep 2017)
7.1.) Proposed List of Routes 7.1.1.) Tourist service	
	(Destination) - zxcvfr(1205MG1205MG00256108)The conveyance on Avenue, Lyttelton, Centurion in Gauteng to places of tourist RSA and return.
1) AONPTR1157644 2) Buscor (Pty) Ltd 2000/018878/07 4) not available New OL 6)	3) P O BOX 1319, NELSPRUIT, MPUMALANGA, 1200 5) 1 x 33 (Seating) Gazette Number: NPTR201731 (12 Sep 2017)
7.1.) Proposed List of Routes 7.1.1.) Tourist service	
7.1.1.1. Centurion (Centurion) (Origin), Centurion (Centurion)	(Destination) - xzctrf(1205MG1205MG00256109)The conveyance on Avenue, Lyttelton, Centurion in Gauteng to places of tourist RSA and return.
1) AONPTR1157645 2) Buscor (Pty) Ltd 2000/018878/07 4) not available New OL	3) P O BOX 1319, NELSPRUIT, MPUMALANGA, 1200 5) 1 x 33 (Seating)
5)	Gazette Number NPTR201731 (12 Sen 2017)


	Outono Humbon - HE FILCTION (12 OUP 2011)
7.1.) Proposed List of Routes	
7.1.1.) Tourist service	
	(Destination) - xzcrtf(1205MG1205MG00256110)The conveyance gon Avenue, Lyttelton, Centurion in Gauteng to places of tourist RSA and return.
1) AONPTR1157646 2) Buscor (Pty) Ltd 2000/018878/07	3) P O BOX 1319, NELSPRUIT, MPUMALANGA, 1200
4) not available New OL 6)	5) 1 x 31 (Seating) Gazette Number: NPTR201731 (12 Sep 2017)
7.1.) Proposed List of Routes 7.1.1.) Tourist service	
	(Destination) - xcvf(1205MG1205MG00256097)The conveyance of n Avenue, Lyttelton, Centurion in Gauteng to places of tourist RSA and return.
1) AONPTR1157647 2) Buscor (Pty) Ltd 2000/018878/07	3) P O BOX 1319, NELSPRUIT, MPUMALANGA, 1200
4) not available New OL 6)	5) 1 x 31 (Seating) Gazette Number: NPTR201731 (12 Sep 2017)
7.1.) Proposed List of Routes 7.1.1.) Tourist service	
7.1.1.1. Centurion (Centurion) (Origin), Centurion (Centurion) conveyance of tourists from place of business situate of tourist interest or tourist attractions within the boun	d at 1007 Ergon Avenue, Lyttelton, Centurion in Gauteng to places
1) AONPTR1157648 2) Buscor (Pty) Ltd 2000/018878/07 4) not available New OL 6)	3) P O BOX 1319, NELSPRUIT, MPUMALANGA, 1200 5) 1 x 52 (Seating) Gazette Number: NPTR201731 (12 Sep 2017)
7.1.) Proposed List of Routes 7.1.1.) Tourist service	
7.1.1.1. Centurion (Centurion) (Origin), Centurion (Centurion)	(Destination) - zxcgbv(1205MG1205MG00256100)The conveyance gon Avenue, Lyttelton, Centurion in Gauteng to places of tourist RSA and return.
4) not available New OL	3) P O BOX 1319, NELSPRUIT, MPUMALANGA, 1200 5) 1 x 52 (Seating) Gazette Number: NPTR201731 (12 Sep 2017)
4) not available New OL 6) 7.1.) Proposed List of Routes	5) 1 x 52 (Seating)
<ul> <li>Froposed List of Routes</li> <li>Tourist service</li> <li>Tourist (Centurion)</li> </ul>	5) 1 x 52 (Seating) Gazette Number: NPTR201731 (12 Sep 2017) (Destination) - cxctgbv(1205MG1205MG00256102)The conveyance gon Avenue, Lyttelton, Centurion in Gauteng to places of tourist
<ul> <li>4) not available New OL</li> <li>6)</li> <li>7.1.) Proposed List of Routes</li> <li>7.1.1.) Tourist service</li> <li>7.1.1.1. Centurion (Centurion) (Origin), Centurion (Centurion) of tourists from place of business situated at 1007 Erg interest or tourist attractions within the boundaries of</li> <li>1) AONPTR1157650 2) Buscor (Pty) Ltd 2000/018878/07</li> <li>4) not available New OL</li> </ul>	5) 1 x 52 (Seating) Gazette Number: NPTR201731 (12 Sep 2017) (Destination) - cxctgbv(1205MG1205MG00256102)The conveyance gon Avenue, Lyttelton, Centurion in Gauteng to places of tourist
<ul> <li>4) not available New OL</li> <li>6)</li> <li>7.1.) Proposed List of Routes</li> <li>7.1.1.) Tourist service</li> <li>7.1.1.1. Centurion (Centurion) (Origin), Centurion (Centurion) of tourists from place of business situated at 1007 Err interest or tourist attractions within the boundaries of</li> <li>1) AONPTR1157650 2) Buscor (Pty) Ltd 2000/018878/07</li> <li>4) not available New OL</li> <li>6)</li> <li>7.1.) Proposed List of Routes</li> </ul>	<ul> <li>5) 1 x 52 (Seating) Gazette Number: NPTR201731 (12 Sep 2017)</li> <li>(Destination) - cxctgbv(1205MG1205MG00256102)The conveyance gon Avenue, Lyttelton, Centurion in Gauteng to places of tourist RSA and return.</li> <li>3) P O BOX 1319, NELSPRUIT, MPUMALANGA, 1200</li> <li>5) 1 x 59 (Seating)</li> </ul>
<ul> <li>4) not available New OL</li> <li>6)</li> <li>7.1.) Proposed List of Routes</li> <li>7.1.1.) Tourist service</li> <li>7.1.1.1. Centurion (Centurion) (Origin), Centurion (Centurion) of tourists from place of business situated at 1007 Err interest or tourist attractions within the boundaries of</li> <li>1) AONPTR1157650 2) Buscor (Pty) Ltd 2000/018878/07</li> <li>4) not available New OL</li> <li>6)</li> <li>7.1.) Proposed List of Routes</li> <li>7.1.1.) Tourist service</li> </ul>	<ul> <li>5) 1 x 52 (Seating) Gazette Number: NPTR201731 (12 Sep 2017)</li> <li>(Destination) - cxctgbv(1205MG1205MG00256102)The conveyance gon Avenue, Lyttelton, Centurion in Gauteng to places of tourist RSA and return.</li> <li>3) P O BOX 1319, NELSPRUIT, MPUMALANGA, 1200</li> <li>5) 1 x 59 (Seating)</li> </ul>

tourists from place of business situated at 1007 Ergon Avenue, Lyttelton, Centurion in Gauteng to places of tourist interest or tourist attractions within the boundaries of RSA and return.

1) AONPTR1157651         2) Buscor (Pty) Ltd 2000/018878/07           4) not available         New OL	3) P O BOX 1319, NELSPRUIT, MPUMALANGA, 1200 5) 1 x 59 (Seating)
6)	Gazette Number: NPTR201731 (12 Sep 2017)
<ul><li>7.1.) Proposed List of Routes</li><li>7.1.1.) Tourist service</li></ul>	
	) (Destination) - xzsdg(1205MG1205MG00256104)The conveyance rgon Avenue, Lyttelton, Centurion in Gauteng to places of tourist RSA and return.
1) AONPTR1157652 2) Buscor (Pty) Ltd 2000/018878/07	3) P O BOX 1319, NELSPRUIT, MPUMALANGA, 1200
<ul><li>4) not available New OL</li><li>6)</li></ul>	5) 1 x 59 (Seating) Gazette Number: NPTR201731 (12 Sep 2017)
<ul><li>7.1.) Proposed List of Routes</li><li>7.1.1.) Tourist service</li></ul>	
	) (Destination) - vcxdsh(1205MG1205MG00256105)The conveyance rgon Avenue, Lyttelton, Centurion in Gauteng to places of tourist RSA and return.
1) AONPTR1157657 2) WATHALE DEVELOPMENT	3) 24 RUTHIN ROAD EVANSPARK, ORMONDE,
4) not available New OL ENTERPRISE (PTY) LTD 2015/0394	5) 1 x 15 (Seating)
6)	Gazette Number: NPTR201731 (12 Sep 2017)
7.1.) Proposed List of Routes 7.1.1.) Tourist service	
	Johannesburg South) (Destination) - of tourists from place of business situated at 24 Ruthin Road nterest or tourist attractions within the boundaries of RSA and return.
1) AONPTR1157667 2) CAPRICORN PASSENGER LINER 2011/019340/23	3) 33 CONCORD CRESCENT UNITS, CONCORD PARD, AIRPORT CITY, 7525
4) not available New OL	5) 1 x 13 (Seating)
6)	Gazette Number: NPTR201731 (12 Sep 2017)
<ul><li>7.1.) Proposed List of Routes</li><li>7.1.1.) Tourist service</li></ul>	
7.1.1.1. Airport Industria (City of Cape Town) (Origin), Airport CAPR2(1209TH1209TH00255230)The conveyance of business situated at Unit 33 Concorde Crescent, Con attractions within the boundaries of RSA and return.	t Industria (City of Cape Town) (Destination) - of tourists from pick up points within a radius of 35km from place of ncorde Park, Airport City to places of tourist interest or tourist
7.1.2.) Charter service	
	f persons and their personal effects on pre-arranged trips from pick less situated at Unit 33 Concorde Crescent, Concorde Park, Airport
1) AONPTR1157668 2) CAPRICORN PASSENGER LINER 2011/019340/23	3) 33 CONCORD CRESCENT UNITS, CONCORD PARD, AIRPORT CITY, 7525

# **CONTINUES ON PAGE 386 - PART 4**

This gazette is also available free online at www.gpwonline.co.za



4) not av 6)	vailable	New OL		5) 1 x 31 (Seating) Gazette Number:	NPTR201731 (12 Sep 2017)
	oposed List Tourist serv				
7.1.1.1.	vcdx(1209 business s	TH1209TH00256122	ncorde Crescent, Conco	rists from pick up poil	Town) (Destination) - nts within a radius of 35km from place of / to places of tourist interest or tourist
7.1.2.)	Charter serv	vice			
7.1.2.1.	CPR5(120 PICK UP F UNIT 5, CO	9TH1209TH0025523 OINTS WITHIN 100	KILOMETRES FROM F PORT CITY (WESTER	USINESS PEOPLE A	Town) (Destination) - AND THEIR PERSONAL EFFECTS FROM S SITUATED AT 33 CONCORD CRESENT, WITHIN THE BOUNDARIES OF THE
		2011/019340/2	PASSENGER LINER 3	AIRPORT CITY	
4) not a 6)	vallable	New OL		5) 1 x 33 (Seating) Gazette Number:	NPTR201731 (12 Sep 2017)
,	oposed List Tourist serv				
7.1.1.1.	CPR6(120 business s	9TH1209TH0025523	ncorde Crescent, Conco	urists from pick up po	Town) (Destination) - pints within a radius of 35km from place of y to places of tourist interest or tourist
7.1.2.)	Charter ser	vice			
7.1.2.1.	CPR7(120 up points v	9TH1209TH0025523	own) (Origin), Airport In 5)The conveyance of p m from 33 Concorde Cro	ersons and their pers	Town) (Destination) - onal effects on pre-arranged trips from pick rk, Airport City to places within the
		2011/019340/2	PASSENGER LINER 3	AIRPORT CITY	•
<ol> <li>4) not a</li> <li>6)</li> </ol>	vailable	New OL		5) 1 x 36 (Seating) Gazette Number:	
7.1.) Pr	oposed List Tourist serv				
7.1.1.1.	CPR8(120 business s	9TH1209TH0025523 ituated at Unit 33 Co		urists from pick up po	Town) (Destination) - oints within a radius of 35km from place of y to places of tourist interest or tourist
7.1.2.)	Charter ser	vice			
7.1.2.1	CPR9(120 up points v	9TH1209TH0025523	m from place of busines	ersons and their pers	Town) (Destination) - onal effects on pre-arranged trips from pick corde Crescent, Concorde Park, Airport City
,		2015/163483/0	ROPERTY (PTY) LTD 7	EKURHULENI,	, EAST RAND, BOKSBURG, 1460
4) not a	valiadie	New OL		5) 1 x 7 (Seating)	12

6)	Gazette Number: NPTR201731 (12 Sep 2017)		
7.1.) Proposed List of Routes 7.1.1.) Tourist service			
	ohannesburg Other (Johannesburg South) (Destination) - tourists from place of business situated at 52 First Street, st interest or tourist attractions within the boundaries of RSA and		
1) AONPTR1157767 2) TOP SHOT PROPERTY (PTY) LTD 2015/163483/07	3) PO BOX 26815, EAST RAND, BOKSBURG, EKURHULENI, 1460		
4) not available New OL 6)	5) 1 x 22 (Seating) Gazette Number: NPTR201731 (12 Sep 2017)		
<ul><li>7.1.) Proposed List of Routes</li><li>7.1.1.) Tourist service</li></ul>			
	ohannesburg Other (Johannesburg South) (Destination) - tourists from place of business situated at 52 First Street, st interest or tourist attractions within the boundaries of RSA and		
1) AONPTR1157768 2) TOP SHOT PROPERTY (PTY) LTD 2015/163483/07	3) PO BOX 26815, EAST RAND, BOKSBURG, EKURHULENI, 1460		
4) not available New OL 6)	5) 1 x 22 (Seating) Gazette Number: NPTR201731 (12 Sep 2017)		
7.1.) Proposed List of Routes 7.1.1.) Tourist service			
7.1.1.1. Johannesburg Other (Johannesburg South) (Origin), J TSPP3(12059J12059J00255250)The conveyance of to	ohannesburg Other (Johannesburg South) (Destination) - ourists from place of business situated at 52 First Street, Boksburg or tourist attractions within the boundaries of RSA and return.		
1) AONPTR1157796 2) CITI HOPPER CC 2003/092763/23	3) P.O. BOX 118, GATESVILLE, INTERNATIONAL AIRPORT, 7764		
4) not available New OL 6)	5) 1 x 13 (Seating) Gazette Number: NPTR201731 (12 Sep 2017)		
7.1.) Proposed List of Routes 7.1.1.) Tourist service			
<ul> <li>7.1.1.1. Bishop Lavis (Arnold Wilhelm) (Origin), Bishop Lavis (Arnold Wilhelm) (Destination) - tourist2(1200QT1200QT00258322)The conveyance of tourists from pick up points within a radius of 40km from place of business situated at 113303 Terminal Entrone Road, Airport, Bishop Levis to places of tourist interest or tourist attractions within the Western Cape Province and return.</li> </ul>			
7.1.2.) Charter service			
7.1.2.1. Bishop Lavis (Arnold Wilhelm) (Origin), Bishop Lavis (Arnold Wilhelm) (Destination) - charter2(1200QT1200QT00258321)The conveyance of persons and their personal effects on pre-arranged trips from pick up points within a radius of 40km from place of business situated at 113303 Terminal Entrone Road, Airport, Bishop Lavis to places within the Western Cape Province and return.			
1) AONPTR1157930 2) POGISO'S TOURS CC 2006/170487/	233) 20 MATHERS ROAD, REGENTS PARK EXT 13, JOHANNESBURG, 2197		
4) not available New OL 6)	5) 1 x 4 (Seating) Gazette Number: NPTR201731 (12 Sep 2017)		
7.1.) Proposed List of Routes			

#### 7.1.1.) Tourist service

7.1.1.1. Kibler Park (Johannesburg South) (Origin), Kibler Park (Johannesburg South) (Destination) -PT100(12059K12059K00255238)The conveyance of tourists from 11 Marie Road, Kibler Park, Johannesburg in Gauteng to places of tourist interest or tourist attractions within the boundaries of RSA and return.

1) AONPTR115793	1 2) POGISO'S TOURS CC 2006/170487/2	33) 20 MATHERS F JOHANNESBU	
4) not available	New OL	5) 1 x 4 (Seating)	10, 2107
6)		Gazette Number:	NPTR201731 (12 Sep 2017)
7.1.) Proposed List 7.1.1.) Tourist servi			
POG4(120)	(Johannesburg South) (Origin), Kibler Park 59K12059K00255240)The conveyance of to	urists from place of b	ousiness situated at 11 Marie Road, Kibler
Park in Gau	uteng to places of tourist interest or tourist at	tractions within the b	ooundaries of RSA and return.
1) AONPTR115793	2 2) POGISO'S TOURS CC 2006/170487/2	33) 20 MATHERS F JOHANNESBU	
4) not available 6)	New OL	5) 1 x 4 (Seating) Gazette Number:	NPTR201731 (12 Sep 2017)
7.1.) Proposed List	of Routes		
7.1.1.) Tourist servi	ice		
POG6(120	(Johannesburg South) (Origin), Kibler Park 59K12059K00255242)The conveyance of to f tourist interest or tourist attractions within t	urists from 11 Marie	Road, Kibler Park, Johannesburg in Gauteng
1) AONPTR115796	4 2) SARAH LOUISE WEAVER 8105300498184	3) P.O. BOX 5063	3, WATERFRONT, 8002
4) not available	New OL	5) 1 x 6 (Seating)	
6)		Gazette Number:	NPTR201731 (12 Sep 2017)
7.1.) Proposed List 7.1.1.) Tourist serv			
7.1.1.1. Durbanville	e (City of Cape Town) (Origin), Durbanville (	City of Cape Town) (I	Destination) -
business s	AX7120AX700255821)The conveyance of to ituated at 8 La Rhone, Sunbird Crescent, Du s of RSA and return.		oints within a radius of 35km from place of f tourist interest or tourist attractions within the
1) AONPTR115797	5 2) TASTE THE CAPE TRAVEL AND TO 2010/069798/23	UB\$\$ P O BOX 2746,	, CLAREINCH, CAPE TOWN, 7740
4) not available	New OL	5) 1 x 4 (Seating)	
6)		Gazette Number:	NPTR201731 (12 Sep 2017)
7.1.) Proposed List of Routes 7.1.1.) Tourist service			
7.1.1.1. Lakeside (Fish Hoek) (Origin), Lakeside (Fish Hoek) (Destination) - TCCT(1200LV1200LV00255227)The conveyance of			
tourists from place of business situated at 40 Baronie Avenue, Lakeside to places of tourist interest or tourist attractions within the Western Cape Province and return.			
,	5 2) KOMMALONG B AND B TOURS CC 2000/008246/23	EKURHULENI,	
<ol> <li>4) not available</li> <li>6)</li> </ol>	New OL	5) 1 x 13 (Seating Gazette Number:	) NPTR201731 (12 Sep 2017)
			14

### 7.1.) Proposed List of Routes

7.1.1.) Tourist service

7.1.1.1. Johannesburg South (Origin), Johannesburg South (Destination) - KOMMA1(11008Z1008Z00255245)The conveyance of tourists from pick up points within Gauteng Province to places of tourist interest or tourist attractions within the boundaries of RSA and return.

1) AONPTR11580(	05 2) BUDZASHA SAFARIS AND TOURS	3) P.O. BOX 661, I	MALELANE 1320
	(PTY) LTD) 2015/166188/07	•	
<ol> <li>4) not available</li> <li>6)</li> </ol>	New OL	5) 1 x 10 (Seating) Gazette Number:	
7.1.) Proposed List	of Routes		
7.1.1.) Tourist serv			
sxzcfre(12	tional Park (Kruger Park) (Origin), Kruger Na 012812012800255751)The conveyance of to abondvewni to places of tourist interest or tou	ourists from place of t	ousiness situated at Stand No.346 Langeloop
1) AONPTR115800	06 2) BUDZASHA SAFARIS AND TOURS (PTY) LTD) 2015/166188/07	3) P.O. BOX 661,	MALELANE, 1320
4) not available	New OL	5) 1 x 10 (Seating)	
6)		Gazette Number:	NPTR201731 (12 Sep 2017)
7.1.) Proposed List 7.1.1.) Tourist serv			
scfretb(12	tional Park (Kruger Park) (Origin), Kruger Na 012812012800255752)The conveyance of to abondvewni to places of tourist interest or tou	ourists from place of b	usiness situated at Stand No.346 Langeloop
1) AONPTR115800	9 2) Daniel Jakobus Maree 691003519708	0 3) 39 ZAMBESI RO KRAAIFONTEIN	
4) not available	New OL	5) 1 x 8 (Seating)	a, 7370
6)		Gazette Number:	NPTR201731 (12 Sep 2017)
7.1.) Proposed List 7.1.1.) Tourist serv			
THE CON SITUATED	ook (Brackenfell) (Origin), Bonnie Brook (Bra VEYANCE OF TOURISTS FROM PICK UP I O AT 39 ZAMBEZI ROAD,BONNIE BROOK, IONS WITHIN THE BOUNDARIES OF THE	POINTS WITHIN 50 KRAAIFONTEIN TO	KILOMETRES FROM PLACE OF BUSINESS PLACES OF TOURIST INTEREST OR
1) AONPTR115801	0 2) GEORGINA KATE PROUT 7605121232184	3) P.O. BOX 432, I	FRABSCHHOEK, 7690
4) not available	New OL	5) 1 x 8 (Seating)	
6)		Gazette Number:	NPTR201731 (12 Sep 2017)
7.1.) Proposed List 7.1.1.) Tourist serv			
7.1.1.1. Stellenbos conveyand	ch (Stellenbosch) (Origin), Stellenbosch (Ste	at Le Bonheur, Cottag	on) - tourist6(1200GG1200GG00258358)The ge Four, R44 Stellenbosch to places of tourist
1) AONPTR115801	8 2) ULYSSES TOURS AND SAFARIS 1996/026719/23	3) P.O BOX 7699,	CENTURION, TSHWANE, 0046
4) not available	New OL	5) 1 x 4 (Seating)	
			15
			10

.....

6)	Gazette Number: NPTR201731 (12 Sep 2017)
7.1.) Proposed List of Routes 7.1.1.) Tourist service	
7.1.1.1. Centurion (Centurion) (Origin), Centurion (Centurion) ( conveyance of tourists from place of business situated of tourist interest or tourist attractions within the bounds	at 5 Johannes Drive Hennopspark, Centurion in Gauteng to places
1) AONPTR1158019 2) ULYSSES TOURS AND SAFARIS 1996/026719/23	3) P.O BOX 7699, CENTURION, TSHWANE, 0046
4) not available New OL 6)	5) 1 x 23 (Seating) Gazette Number: NPTR201731 (12 Sep 2017)
7.1.) Proposed List of Routes 7.1.1.) Tourist service	
7.1.1.1. Centurion (Centurion) (Origin), Centurion (Centurion) (	at 5 Johannes Drive Hennopspark, Centurion in Gauteng to places
1) AONPTR1158037 2) MBOMBELA EXPERIENCE (PTY) LT 2014/247677/07	D 3) P.O. BOX 5666, MSOGWABA, MPUMALANGA, 1215
4) not available New OL 6)	5) 1 x 7 (Seating) Gazette Number: NPTR201731 (12 Sep 2017)
7.1.) Proposed List of Routes 7.1.1.) Tourist service	
7.1.1.1. Kanyamazane (Nelspruit) (Origin), Kanyamazane (Nels conveyance of tourists from place of business situated Mpumalanga to places of tourist interest or tourist attra	at 1455 Entokozweni X3, Kanyamazane, Nelspruit in
1) AONPTR1158076 2) LUDWIG ALEXANDER VAN DER WESTHUIZEN 6911015016084	3) 4 BIRKENHEAD ROAD, SORMERSET WEST, CAPE TOWN, 7130
<ul><li>4) not available New OL</li><li>6)</li></ul>	5) 1 x 13 (Seating) Gazette Number: NPTR201731 (12 Sep 2017)
7.1.) Proposed List of Routes 7.1.1.) Tourist service	
	t West (City of Cape Town) (Destination) - tourists from place of business situated at 4 Birkenhead Road, st interest or tourist attractions within the boundaries of RSA and
1) AONPTR1158079 2) ADAM KONE 6805156482180	3) 70B, 10TH AVENUE, BEZVALLEY, JOHANNESBURG, 2094
<ul><li>4) not available New OL</li><li>6)</li></ul>	5) 1 x 13 (Seating) Gazette Number: NPTR201731 (12 Sep 2017)
7.1.) Proposed List of Routes 7.1.1.) Tourist service	
7.1.1.1. MARIE (Kibler Park) (Origin), MARIE (Kibler Park) (De tourists from place of business situated at 10 Avenue E tourist interest or tourist attractions within the boundari	stination) - AKONE1(1205Y21205Y200255228)The conveyance of Bez-valley, Johannesburg East-Rand in Gauteng to places of es of RSA and return.
1) AONPTR1158087 2) SAGS TOURS (PTY) LTD 2013/140051/07	3) MARINER'S PLACES, MARINER'S WAY, GORDON'S BAY, 7140

....

...

...

....

4) nota 6)	vailable	New OL	5) 1 x 13 (Seating) Gazette Number:	NPTR201731 (12 Sep 2017)
,	oposed List o Tourist servic			
7.1.1.1.	tourism1(120 business situ	y (City of Cape Town) (Origin), Gordons Bay 00M31200M300257475)The conveyance of uated at 04 Mariners Place, Mariners Way, o pundaries of RSA and return.	tourists from pick up	points within a radius of 50km from place of
1) AON	PTR1158088	2) SAGS TOURS (PTY) LTD 2013/140051/07	3) MARINER'S PL/ BAY, 7140	ACES, MARINER'S WAY, GORDON'S
4) not a 6)	vailable	New OL	5) 1 x 4 (Seating) Gazette Number:	NPTR201731 (12 Sep 2017)
'	oposed List o			
,	tourism2(120 business situ	y (City of Cape Town) (Origin), Gordons Bay	tourists from pick up	points within a radius of 50km from place of
1) AONI	PTR1158115	2) NATHAN DANIEL BAILEY 7510055172085	3) SS MUIR ROAD CAPE TOWN, 7	, NIGHBURY PARK, KUILSRIVER, 580
4) not a 6)	vailable	New OL	5) 1 x 8 (Seating) Gazette Number:	NPTR201731 (12 Sep 2017)
,	oposed List o Tourist servic			
7.1.1.1.	tourist12(120 business situ	ity of Cape Town) (Origin), Kuilsriver (City o 09NH1209NH00258442)The conveyance of uated at 55 Muir Road, Highbury Park, Kuils be and return.	tourists from pick up	points within a radius of 35km from place of
1) AONI	PTR1158189	2) HYLTON ROSS TOURS 2000/007686/	/037) P. O. BOX 287, 7420	PAARDEN EILAND, CAPE TOWN,
4) nota 6)	vailable	New OL	5) 1 x 4 (Seating) Gazette Number:	NPTR201731 (12 Sep 2017)
,	oposed List o Tourist servic			
7.1.1.1. Johannesburg Other (Johannesburg South) (Origin), Johannesburg Other (Johannesburg South) (Destination) - jmnhbk(137DM4137DM400256146)The conveyance of tourists from place of business situated at 93 Maple Street, Pomona, Kempton Park to places of tourist interest or tourist attractions within the boundaries of RSA and return.				
1) AON	PTR1158190	2) HYLTON ROSS TOURS 2000/007686,	/037) P. O. BOX 287, 7420	PAARDEN EILAND, CAPE TOWN,
4) not av 6)	vailable	New OL	5) 1 x 4 (Seating) Gazette Number:	NPTR201731 (12 Sep 2017)
	7.1.) Proposed List of Routes 7.1.1.) Tourist service			
7.1.1.1. Johannesburg Other (Johannesburg South) (Origin), Johannesburg Other (Johannesburg South) (Destination) - kmnhv(12059J12059J00256147)The conveyance of tourists from place of business situated at 93 Maple Street, Pomona, Kempton Park to places of tourist interest or tourist attractions within the boundaries of RSA and return.				

1) AONPTR1158192 2) DIVE THE BIG 5 CC 1996/021825/23 4) not available New OL	3) PO BOX 2209, WHITE RIVER, WHITE RIVER, 1240 5) 1 x 13 (Seating)	
6)	Gazette Number: NPTR201731 (12 Sep 2017)	
7.1.) Proposed List of Routes		
7.1.1.) Tourist service		
7.1.1.1. White River (White River) (Origin), White River (White conveyance of tourists from White River to places of to and return.	urist interest or tourist attractions within the boundaries of RSA	
1) AONPTR1158242 2) KIKA TRANSPORT AND LOGISTICS 2008/044756/23	3) P.O. Box 911-010, ROSSLYN, 0200	
4) not available New OL	5) 1 x 8 (Seating)	
6)	Gazette Number: NPTR201731 (12 Sep 2017)	
7.1.) Proposed List of Routes 7.1.1.) Tourist service		
7.1.1.1. Rosslyn (Northern Pretoria) (Origin), Rosslyn (Northern TOURISM20(1205UT1205UT00258453)The conveyan interest or tourist attractions within the boundaries of R	ce of tourists from points within Gauteng to places of tourist	
1) AONPTR1158253 2) TOP TOURS KNYSNA 1999/011285/	233) P.O. BOX 182, GROOT BRAAK RIVER, GEORGE,	
	6525	
<ul><li>4) not available New OL</li><li>6)</li></ul>	5) 1 x 7 (Seating) Gazette Number: NPTR201731 (12 Sep 2017)	
7.1.) Proposed List of Routes 7.1.1.) Tourist service		
7.1.1.1. George (George) (Origin), George (George) (Destination tourists from place of business situated at 66A Laing S attractions within the boundaries of RSA and return.	on) - tourism15(12003V12003V00258444)The conveyance of treet, George Industria to places of tourist interest or tourist	
7.1.2.) Charter service		
7.1.2.1. George (George) (Origin), George (George) (Destination persons and their personal effects on pre-arranged trip Industria to places within the boundaries of RSA and references of RSA and ref	s from place of business situated at 66A Laing Street, George	
1) AONPTR1158254 2) FOREIGN SETTLER CC 1996/05266		
4) not available New OL	5) 1 x 4 (Seating) Gazette Number: NPTR201731 (12 Sep 2017)	
6)	Gazette Number: NPTR201731 (12 Sep 2017)	
7.1.) Proposed List of Routes		
7.1.1.) Tourist service		
7.1.1.1. Table View (Killarney) (Origin), Table View (Killarney) (Destination) - tourist25(1200RH1200RH00258465)The conveyance of tourists from pick up points within a radius of 20km from place of business situated at 120 Raatz Drive, Table View to places of tourist interest or tourist attractions within the Western Cape and Eastern Cape and return.		
7.1.2.) Charter service		
7.1.2.1. Kenilworth (Heideveld) (Origin), Kenilworth (Heideveld conveyance of persons and their personal effects on p place of business situated at 39 Bell Road, Kenilworth	re-arranged trips from pick up points within a radius of 35km from	
1) AONPTR1158262 2) TASNEEM BREY 7305100117080	3) 16 SANDPIPER ROAD, GRASSY PARK, CAPE TOWN, 7941	
4) LNPTR1157177 Additional Authority	5) 1 x 8 (Seating)	
	10	

6)		Gazette Number:	NPTR201731 (12 Sep 2017)				
7.1.) Proposed List of Routes 7.1.1.) Tourist service							
7.1.1.1.	Grassy Park (City of Cape Town) (Origin), Grassy Park LKO94(120AWV120AWV00245274)THE CONVEYANC GRASSY PARK IN THE WESTERN CAPE PROVINCE ATTRACTIONS WITHIN THE BOUNDARIES OF RSA	CE OF TOURISTS FF TO PLACES OF TO	ROM PLACE OF BUSINESS SITUATED AT				
-	7.2.) Current List of Routes 7.2.1.) Tourist service						
7.2.1.1.	Grassy Park (City of Cape Town) (Origin), Grassy Park LKO94(120AWV120AWV00245274)THE CONVEYANC GRASSY PARK IN THE WESTERN CAPE PROVINCE ATTRACTIONS WITHIN THE BOUNDARIES OF RSA	E OF TOURISTS FF TO PLACES OF TO	OM PLACE OF BUSINESS SITUATED AT				
1) AON 4) not a 6)	PTR1158263 2) SORAYA ISMAIL 6701100182085 vailable New OL	3) 59 PLUTO ROA 5) 1 x 22 (Seating) Gazette Number:	D, SURREY ESTATE, ATHLONE, 7764 NPTR201731 (12 Sep 2017)				
,	oposed List of Routes Tourist service						
-	Surrey (Heideveld) (Origin), Surrey (Heideveld) (Destination tourists from pick up points within a radius of 30km from Athlone to places of tourist interest or tourist attractions	place of business si	tuated at No 59 Pluto Road, Surrey Eastate,				
7.1.2.)	Charter service						
7.1.2.1. Surrey (Heideveld) (Origin), Surrey (Heideveld) (Destination) - Ikijnm(1200MW1200MW00257280)The conveyance of persons and their personal effects on pre-arranged trips from pick up points within a radius of 30km from 59 Pluto Road, Surrey Estate, Athlone to places within the boundaries of RSA and return.							
1) AON 4) not a 6)	PTR1158264 2) SORAYA ISMAIL 6701100182085 vailable New OL	3) 59 PLUTO ROA 5) 1 x 22 (Seating) Gazette Number:	D, SURREY ESTATE, ATHLONE, 7764 NPTR201731 (12 Sep 2017)				
7.1.) Proposed List of Routes 7.1.1.) Tourist service							
7.1.1.1.	Surrey (Heideveld) (Origin), Surrey (Heideveld) (Destina tourists from pick up points within a radius of 30km from Athlone to places of tourist interest or tourist attractions	place of business si	tuated at No 59 Pluto Road, Surrey Eastate,				
7.1.2.)	Charter service						
7.1.2.1.	Surrey (Heideveld) (Origin), Surrey (Heideveld) (Destina persons and their personal effects on pre-arranged trips Surrey Estate, Athlone to places within the boundaries of	from pick up points	W1200MW00257395)The conveyance of within a radius of 30km from 59 Pluto Road,				
1) AONPTR1158265 2) SORAYA ISMAIL 6701100182085 3) 59 PLUTO ROAD, SURREY ESTATE, ATHLONE, 7764							
4) not a 6)		5) 1 x 22 (Seating) Gazette Number:	NPTR201731 (12 Sep 2017)				
7.1.) Proposed List of Routes 7.1.1.) Tourist service							
7.1.1.1.	1.1.1. Surrey (Heideveld) (Origin), Surrey (Heideveld) (Destination) - kyuhjh(1200MW1200MW00257401)The conveyance of tourists from pick up points within a radius of 30km from place of business situated at No 59 Pluto Road, Surrey Eastate, Athlone to places of tourist interest or tourist attractions within the boundaries of RSA and return.						
			19				

....

#### 7.1.2.) Charter service

7.1.2.1. Surrey (Heideveld) (Origin), Surrey (Heideveld) (Destination) - jhnb(1200MW1200MW00257400)The conveyance of persons and their personal effects on pre-arranged trips from pick up points within a radius of 30km from 59 Pluto Road, Surrey Estate, Athlone to places within the boundaries of RSA and return.

1) AONPTR1158281 2) SSRA TRADING (PTY) LTD 2015/036544/07	3) 53 SURREY STREET, GOODWOOD, 7460
4) not available New OL	5) 1 x 4 (Seating)
5)	Gazette Number: NPTR201731 (12 Sep 2017)
7.1.) Proposed List of Routes	
7.1.1.) Tourist service	
	l (City of Cape Town) (Destination) - ourists from place of business situated at 53 Surrey Street, or tourist attractions within the Western Cape Province and return.
I) AONPTR1158282 2) KEEGAN STEWARD 92031651130	086 3) 52 RICHMOND ROAD, WEST BEACH BLOUBERG, CAPE TOWN, 7441
4) not available New OL	5) 1 x 9 (Seating)
6)	Gazette Number: NPTR201731 (12 Sep 2017)
7.1.) Proposed List of Routes 7.1.1.) Tourist service	
7.1.1.1. Hazyview (Hazyview) (Origin), Hazyview (Hazyview tourists from place of business situated at 300 Jorer tourist interest or tourist attractions within the bound	<ul> <li>(Destination) - tourist7(12011J12011J00258371)The conveyance of ntaal Avenue, Hazyview, 442 in Mpumalanga Province to places of laries of RSA and return.</li> </ul>
1) AONPTR1158306 2) TRAVEL ILIOS TRAVEL PTY LTD 2005/026657/07	3) PO BOX 2557, CLAREINCH, CAPE TOWN, 7740
4) not available New OL	5) 1 x 6 (Seating)
6)	Gazette Number: NPTR201731 (12 Sep 2017)
7.1.) Proposed List of Routes 7.1.1.) Tourist service	
7.1.1.1. Johannesburg Other (Johannesburg South) (Origin) tourist11(12059J12059J00258430)The conveyance tourist attractions within the boundaries of RSA and	of tourists from Gauteng Province to places of tourist interest or
1) AONPTR1158307 2) TRAVEL ILIOS TRAVEL PTY LTD 2005/026657/07	3) PO BOX 2557, CLAREINCH, CAPE TOWN, 7740
4) not available New OL	5) 1 x 4 (Seating)
6)	Gazette Number: NPTR201731 (12 Sep 2017)
7.1.) Proposed List of Routes 7.1.1.) Tourist service	
7.1.1.1. Johannesburg Other (Johannesburg South) (Origin) tourism12(12059J12059J00258431)The conveyand tourist attractions within the boundaries of RSA and	ce of tourists from Gauteng Province to places of tourist interest or
1) AONPTR1158308 2) TRAVEL ILIOS TRAVEL PTY LTD 2005/026657/07	3) PO BOX 2557, CLAREINCH, CAPE TOWN, 7740
4) not available New OL	5) 1 x 9 (Seating)
6)	Gazette Number: NPTR201731 (12 Sep 2017)
	20

#### 7.1.) Proposed List of Routes

- 7.1.1.) Tourist service
- 7.1.1.1. Johannesburg Other (Johannesburg South) (Origin), Johannesburg Other (Johannesburg South) (Destination) tourism13(12059J12059J00258432)The conveyance of tourists from Gauteng Province to places of tourist interest or tourist attractions within the boundaries of RSA and return.

C	harter1(120	OOJ1200OJ00258308)The cor	Salt River (Ebenezer / Hout Bay) (Destination) - nveyance of persons and their personal effects on pre-arranged trips er Road, Salt River to places within the boundaries of RSA and return	i from I.	
	narter servic				
to	ourist1(1200	OJ1200OJ00258304)The con	Salt River (Ebenezer / Hout Bay) (Destination) - veyance of tourists from place of business situated at 94 Voortrekke rrist attractions within the boundaries of RSA and return.	r Road,	
.1.1.) To	ourist service	•			
.1.) Prop	osed List of	Routes			
) not ava )	ilable	New OL	5) 1 x 13 (Seating) Gazette Number: NPTR201731 (12 Sep 2017)		
) AONPT	R1158314	2) HYLTON ROSS TOURS 2	2000/007686/037 P. O. BOX 287, PAARDEN EILAND, CAPE TOWN 7420		
С	harter4(120	0OJ1200OJ00258351)The cor	Salt River (Ebenezer / Hout Bay) (Destination) - nveyance of persons and their personal effects on pre-arranged trips er Road, Salt River to places within the boundaries of RSA and return		
.1.2.) Ch	narter servic	e			
to	<ol> <li>Salt River (Ebenezer / Hout Bay) (Origin), Salt River (Ebenezer / Hout Bay) (Destination) - tourist4(1200OJ1200OJ00258349)The conveyance of tourists from place of business situated at 94 Voortrekker Road, Salt River to place of tourist interest or tourist attractions within the boundaries of RSA and return.</li> </ol>				
	osed List of ourist service				
) (1) Bron	oood Lint of	Paulas	Gazette Number: NPTR201731 (12 Sep 2017)		
) not ava	ilable	New OL	7420 5) 1 x 13 (Seating)		
) AONPT	rr1158313	2) HYLTON ROSS TOURS 2	2000/007686/09) P. O. BOX 287, PAARDEN EILAND, CAPE TOWN	1	
			nveyance of persons and their personal effects on pre-arranged trips e to places within the boundaries of RSA and return.	s from pick	
.1.2.1. C	Cape Town C	CBD (City of Cape Town) (Orig	gin), Cape Town CBD (City of Cape Town) (Destination) -		
12) CF	harter servic	٩			
to	ourist3(1209	SS1209SS00258323)The con	gin), Cape Town CBD (City of Cape Town) (Destination) - nveyance of tourists from pick up points within the Western Cape Pro ns within the boundaries of RSA and return.	vince to	
, ,	osed List of ourist service				
)		<b>D</b>	Gazette Number: NPTR201731 (12 Sep 2017)		
) not ava	ailable	1946/02166/07 New OL	5) 1 x 4 (Seating)		

<b>396</b> No. 41174	GOVERNMENT GAZ	ETTE, 13 OCTOBER 2017			
1) AONDTD1158222	2) MOZEE TRANSPORT CC	3) P.O BOX 9432, KEMPTON GATE, EKURHULENI,			
	2006/191732/23	1617			
<ol> <li>4) not available</li> <li>6)</li> </ol>	New OL	5) 1 x 4 (Seating) Gazette Number: NPTR201731 (12 Sep 2017)			
7.1.) Proposed List of 7.1.) Tourist servio					
<ul> <li>7.1.1.) Fourist service</li> <li>7.1.1.) Johannesburg Other (Johannesburg South) (Origin), Johannesburg Other (Johannesburg South) (Destination) - tourism30(12059J12059J00258498) The conveyance of tourists from pick up points within Gauteng to places of tourist interest or tourist attractions within the boundaries of RSA and return.</li> </ul>					
1) AONPTR1158329	2) CAPE EXPLORER TOURS AND TRA (PTY) LTD 2016/534864/07	VB), THE LEGACY, 145 MAIN ROAD, GREEN POINT, 8005			
<ol> <li>4) not available</li> <li>6)</li> </ol>	New OL	5) 1 x 4 (Seating) Gazette Number: NPTR201731 (12 Sep 2017)			
7.1.) Proposed List ( 7.1.1.) Tourist servio					
<ul> <li>7.1.1.) Fourist service</li> <li>7.1.1.) Green Point (Ebenezer / Hout Bay) (Origin), Green Point (Ebenezer / Hout Bay) (Destination) - tourist8(1200OE1200OE00258405)The conveyance of tourists from place of business situated at 145 Main Road, Green Point, Cape Town to places of tourist interest or tourist attractions within the boundaries of RSA and return.</li> </ul>					
1) AONPTR1158341	2) VUTOLEKA TRANSPORT AND PROJECTS CC 2011/080338/23	3) P.O.BOX 5517, TAUNG, TAUNG, 8584			
4) not available 6)	New OL	5) 1 x 13 (Seating) Gazette Number: NPTR201731 (12 Sep 2017)			
7.1.) Proposed List ( 7.1.1.) Tourist servi					
conveyance	Imabatho) (Origin), Lokaleng (Mmabatho) ( e of tourists from pick up points within Taung of RSA and return.	Destination) - tourism31(12052D12052D00258515)The g to places of tourist interest or tourist attractions within the			
1) AONPTR1158345	5 2) CRUISER LINE-VHUPO TOURS CC 2003/011569/23	3) 11749 MAMPURU STREET, ORLANDO, JOHANNESBURG, 1804			
<ol> <li>4) not available</li> <li>6)</li> </ol>	New OL	5) 1 x 28 (Seating) Gazette Number: NPTR201731 (12 Sep 2017)			
7.1.) Proposed List					
<ul> <li>7.1.1.) Tourist service</li> <li>7.1.1.1. Soweto Other (Diepkloof / Meadowlands) (Origin), Soweto Other (Diepkloof / Meadowlands) (Destination) - tourist26(12058V12058V00258468)The conveyance of tourists from place of business situated at 11749 Mampuru Street, Olando West, Soweto in Gauteng to places of tourist interest or tourist attractions within the boundaries of RSA and return.</li> </ul>					
1) AONPTR1158355	5 2) TRAVEL ILIOS TRAVEL PTY LTD 2005/026657/07	3) PO BOX 2557, CLAREINCH, CAPE TOWN, 7740			
4) not available 6)	New OL	5) 1 x 6 (Seating) Gazette Number: NPTR201731 (12 Sep 2017)			
<ul><li>7.1.) Proposed List of Routes</li><li>7.1.1.) Tourist service</li></ul>					
7.1.1.1. Epping Industria (Arnold Wilhelm) (Origin), Epping Industria (Arnold Wilhelm) (Destination) - tourist9(1200PW1200PW00258424)The conveyance of tourists from pick up points within a radius of 40km from place of business situated at 17 Bofor Circle, Epping Idustrial, Epping to places of tourist interest or tourist attractions within the 22					

boundaries of RSA and return.

23

1) AONPTR1158367 2) BUBUKA AFRICA TOURS 3) POSNET SUITE 93, PRIVATE BAG X26, TOKAI, 7966 2015/146040/07 4) not available New OL 5) 1 x 4 (Seating) Gazette Number: NPTR201731 (12 Sep 2017) 6) 7.1.) Proposed List of Routes 7.1.1.) Tourist service 7.1.1.1. Plumstead (City of Cape Town) (Origin), Plumstead (City of Cape Town) (Destination) tourist27(120AWW120AWW00258469)The conveyance of tourists from pick up points within a radius of 35km from place of business situated at 15 Avenue Roven, Plumstead to places of tourist interest or tourist attractions within the boundaries of RSA and return. 1) AONPTR1158392 2) KURT SAFARI 2007/105756/23 3) P.O. BOX 377, KIEPERSOL, KIEPRESOL, 1241 4) not available New OL 5) 1 x 13 (Seating) Gazette Number: NPTR201731 (12 Sep 2017) 6) 7.1.) Proposed List of Routes 7.1.1.) Tourist service 7.1.1.1. Hazyview (Hazyview) (Origin), Hazyview (Hazyview) (Destination) - tourist31(12011J12011J00258472) The conveyance of tourists from Hazyview in Mpumalanga Province to places of tourist interest or tourist attractions within the boundaries of Mpumalanga Province, OR Tambo and Limpopo Province and return. 1) AONPTR1158399 2) CAH HYMNS CHRISTOPHER 3) P.O. BOX 261, CONSTANTIA, CAPE TOWN, 7848 ALEXANDER HENRY 5801155186089 4) not available New OL 5) 1 x 20 (Seating) Gazette Number: NPTR201731 (12 Sep 2017) 6) 7.1.) Proposed List of Routes 7.1.1.) Tourist service 7.1.1.1. PRESTWICH (Cape Central) (Origin), PRESTWICH (Cape Central) (Destination) tourist29(130J7S130J7S00258470)The conveyance of tourists from pick up points within a radius of 20km from place of business situated at Prestwich Street, Cape Town to places of tourist interest or tourist attractions within the boundaries of RSA and return. 1) AONPTR1158439 2) HYLTON ROSS TOURS 2000/007686/09/ P. O. BOX 287, PAARDEN EILAND, CAPE TOWN, 7420 4) not available 5) 1 x 13 (Seating) New OL Gazette Number: NPTR201731 (12 Sep 2017) 6) 7.1.) Proposed List of Routes 7.1.1.) Tourist service 7.1.1.1. Hazyview (Hazyview) (Origin), Hazyview (Hazyview) (Destination) - TOURISM21(12011J12011J00258454) The conveyance of tourists from place of business situated at 781 Goshawk Ridge, Hazyview to places of tourist interest or tourist attractions within the boundaries of RSA and return. 7.1.2.) Charter service 7.1.2.1. Hazyview (Hazyview) (Origin), Hazyview (Hazyview) (Destination) - charter21(12011J12011J00258455) The conveyance of persons and their personal effects on pre-arranged trips from place of business situated at 781 Goshawk Ridge, Hazyview to places within the boundaries of RSA and return. 1) AONPTR1158440 2) HYLTON ROSS TOURS 2000/007686/09/ P. O. BOX 287, PAARDEN EILAND, CAPE TOWN, 7420 4) not available New OI 5) 1 x 13 (Seating)

Gazette Number: NPTR201731 (12 Sep 2017)

Gazette Number: NPTR201731 (12 Sep 2017)

6)

7.1.) Proposed List of Routes

- 7.1.1.) Tourist service
- 7.1.1.1. Hazyview (Hazyview) (Origin), Hazyview (Hazyview) (Destination) tourist222(12011J12011J00258457)The conveyance of tourists from place of business situated at 781 Goshawk Ridge, Hazyview to places of tourist interest or tourist attractions within the boundaries of RSA and return.
- 7.1.2.) Charter service
- 7.1.2.1. Hazyview (Hazyview) (Origin), Hazyview (Hazyview) (Destination) charter22(12011J12011J00258458)The conveyance of persons and their personal effects on pre-arranged trips from place of business situated at 781 Goshawk Ridge, Hazyview to places within the boundaries of RSA and return.

			PROPERTY IN THE REAL PARTY AND
 1) AONPTR1158441	2) HYLTON ROSS TOURS 2000/007686/	037)	P. O. BOX 287, PAARDEN EILAND, CAPE TOWN,
			7420
<ol> <li>not available</li> </ol>	New OL	5)	1 x 13 (Seating)

6)

7.1.) Proposed List of Routes

7.1.1.) Tourist service

- 7.1.1.1. Hazyview (Hazyview) (Origin), Hazyview (Hazyview) (Destination) tourist23(12011J12011J00258460)The conveyance of tourists from place of business situated at 781 Goshawk Ridge, Hazyview to places of tourist interest or tourist attractions within the boundaries of RSA and return.
- 7.1.2.) Charter service
- 7.1.2.1. Hazyview (Hazyview) (Origin), Hazyview (Hazyview) (Destination) charter23(12011J12011J00258459)The conveyance of persons and their personal effects on pre-arranged trips from place of business situated at 781 Goshawk Ridge, Hazyview to places within the boundaries of RSA and return.

 1) AONPTR1158442	2) HYLTON ROSS TOURS 2000/007686/	037) P. O. BOX 28 7420	37, PAARDEN EILAND, CAPE TOWN,
<ol> <li>4) not available</li> <li>6)</li> </ol>	New OL	5) 1 x 13 (Seati Gazette Number	ng) r: NPTR201731 (12 Sep 2017)
7.1.) Proposed List o 7.1.1.) Tourist servic			

7.1.1.1. Hazyview (Hazyview) (Origin), Hazyview (Hazyview) (Destination) - tourist24(12011J12011J00258461)The conveyance of tourists from place of business situated at 781 Goshawk Ridge, Hazyview to places of tourist interest or tourist attractions within the boundaries of RSA and return.

7.1.2.) Charter service

7.1.2.1. Hazyview (Hazyview) (Origin), Hazyview (Hazyview) (Destination) - charter24(12011J12011J00258462)The conveyance of persons and their personal effects on pre-arranged trips from place of business situated at 781 Goshawk Ridge, Hazyview to places within the boundaries of RSA and return.

1) AONPTR1158447 2) CHRISTOPHER JOHN TROMP 7312035002080	3) 1 FAURE CLOSE, DIEP RIVER, CAPE TOWN, 7800
4) not available New OL	5) 1 x 8 (Seating)
6)	Gazette Number: NPTR201731 (12 Sep 2017)

7.1.) Proposed List of Routes

7.1.1.) Tourist service

7.1.1.1. Tokai (Fish Hoek) (Origin), Tokai (Fish Hoek) (Destination) - tourist30(1200KT1200KT00258471)The conveyance of tourists from pick up points within a radius of 35km from place of business situated at 18 Norfolk heights, Main Road, Tokai to places of tourist interest or tourist attractions within the boundaries of RSA and return.

5) 1 x 20 (Seating)

3) P.O BOX 542, RASLOUW, PRETORIA, 0109

Gazette Number: NPTR201731 (12 Sep 2017)

1) AONPTR1158452 2) S AND B TOURS 2014/022352/07 4) not available New OL

6)

- 7.1.) Proposed List of Routes
- 7.1.1.) Tourist service
- 7.1.1.1. Johannesburg Other (Johannesburg South) (Origin), Johannesburg Other (Johannesburg South) (Destination) tourist17(12059J12059J00258450)The conveyance of tourists from points within Gauteng to places of tourist interest or tourist attractions within the boundaries of RSA and return.

# PRETORIA

### NATIONAL TRANSPORT COMMISSION, PRETORIA NASIONALE VERVOERKOMMISSIE, PRETORIA

Address to which representations must be submitted: The Director-General: Transport, Division of Road Transportation, Private Bag X193, Pretoria, 0001, and the respective applicant.

Adres waarheen vertoë gerig moet word: Die Direkteur-generaal: Vervoer, Afdeling Padvervoer, Privaat Sak X193, Pretoria, 0001, en die betrokke applikant.

1) AONPTR1156723 2) RASETHEBE JOSTIN MOLEBATSI 6501016872088	3) P.O Box 4082, MANDELA VILLAGE, HAMMANSKRAAL, 0400
4) not available New OL 6)	5) 1 x 21 (Seating) Gazette Number: NPTR201732 (18 Sep 2017)
7.1.) Proposed List of Routes	
7.1.1.) Tourist service	
7.1.1.1. Suiderberg (Pretoria) (Origin), Suiderberg (Pretoria) (D CONVEYANCE OF TOURISTS FROM 20260 MORUL TOURIST INTEREST OR TOURIST ATTRACTIONS V	ENG MALL LESETLHENG, RUSTERNBURG TO PLACES OF
7.1.2.) Charter service	
7.1.2.1. Suiderberg (Pretoria) (Origin), Suiderberg (Pretoria) (D CONVOYENCE OF PERSONS AND THEIR PERSON MORULENG MALL LESETLHENG, RUSTERNBURG ATTRACTION WITHIN THE BOUNDARIES OF GAUT	AL EFFECTS ON PRE-ARRANGED TRIPS FROM 20260 TO PLACES OF TOURIST INTEREST OR TOURIST
1) AONPTR1156797 2) DP DRUMMOND DAVID PATRICK 6608125232086	3) 33 FALCON CRESCENT, PARKLANDS, 7441
4) not available New OL 6)	5) 1 x 8 (Seating) Gazette Number: NPTR201732 (18 Sep 2017)
<ul><li>7.1.) Proposed List of Routes</li><li>7.1.1.) Tourist service</li></ul>	
	y of Cape Town) (Destination) - CE OF TOURISTS FROM METROPOLITAN AREA OF CAPE URIST ATTRACTIONS WITHIN THE WESTERN CAPE
1) AONPTR1156798 2) DP DRUMMOND DAVID PATRICK 6608125232086	3) 33 FALCON CRESCENT, PARKLANDS, 7441
<ul><li>4) not available New OL</li><li>6)</li></ul>	5) 1 x 6 (Seating) Gazette Number: NPTR201732 (18 Sep 2017)
7.1.) Proposed List of Routes 7.1.1.) Tourist service	
7.1.1.1. Parklands (City of Cape Town) (Origin), Parklands (City KMJ215(1209JN1209JN00240698)THE CONVEYANC TOWN TO PLACES OF TOURIST INTEREST OR TOU PROVINCE AND RETURN.	y of Cape Town) (Destination) - E OF TOURISTS FROM METROPOLITAN AREA OF CAPE JRIST ATTRACTIONS WITHIN THE WESTERN CAPE
1) AONPTR1157029 2) FAADIEL'S TOURS AND TRANSFER 2009/088022/23	S3) 5 FINN ROAD, ZEEKOEVLEI, CAPE TOWN, 7941
4) not available New OL 6)	5) 1 x 9 (Seating) Gazette Number: NPTR201732 (18 Sep 2017)
<ul><li>7.1.) Proposed List of Routes</li><li>7.1.1.) Tourist service</li></ul>	
	ntral (Ebenezer / Hout Bay) (Destination) - ′ANCE OF TOURISTS FROM CAPE TOWN TO PLACES OF RACTIONS WITHIN THE BOUNDARIES OF SOUTH AFRICA
7.1.2.) Staff service	
	ntral (Ebenezer / Hout Bay) (Destination) - ′ANCE OF WORKERS/STAFF MEMBERS OF UCT'S SHUTTLE FROM WOTK IN AND AROUND THE MAGESTERIAL DISTRICT

OF THE CITY OF CAPE TOWN

- 7.1.3.) Scholar Transport
- 7.1.3.1. Cape Central (Ebenezer / Hout Bay) (Origin), Cape Central (Ebenezer / Hout Bay) (Destination) -FAD240317(1200OG1200OG00247442)THE CONVEYANCE OF THE LEARNERS OF MEMBERS OF PARLIAMENT AND SESSIONAL OFFICIALS FROM CAPE TOWN'S THREE(3)PARLIAMENTARY VILLAGES TO AND FROM SCHOOLS IN AND AROUND THE MAGESTERIAL DISTRICT OF THE CITY OF CAPE TOWN.

7.1.4.) Charter service

7.1.4.1. Cape Central (Ebenezer / Hout Bay) (Origin), Cape Central (Ebenezer / Hout Bay) (Destination) -FAADIELS240317(1200OG1200OG00247439)THE CONVEYANCE OF PERSONS AND THEIR PERSONAL EFFECTS ON PRE-ARRANGED TRIPS FROM PICK UP POINTS WITHIN THE CITY OF CAPE TOWN TO PLACES WITHIN THE BOUNDARIES OF SOUTH AFRICA AND RETURN.

5) 2 x 12 (Seating)

Gazette Number: NPTR201732 (18 Sep 2017)

1) AONPTR1157030 2) FAADIEL'S TOURS AND TRANSFERS 3) 5 FINN ROAD, ZEEKOEVLEI, CAPE TOWN, 7941 2009/088022/23

4) not available New OL

6)

7.1.) Proposed List of Routes

7.1.1.) Tourist service

- 7.1.1.1. Cape Central (Ebenezer / Hout Bay) (Origin), Cape Central (Ebenezer / Hout Bay) (Destination) -FTTA170324(1200OG1200OG00247465)THE CONVEYANCE OF TOURISTS FROM CAPE TOWN TO PLACES OF TOURIST INTEREST OR TOURIST ATTRACTIONS WITHIN THE BOUNDARIES OF THE REPUBLIC OF SOUTH AFRICA AND RETURN.
- 7.1.1.2. Cape Central (Ebenezer / Hout Bay) (Origin), Cape Central (Ebenezer / Hout Bay) (Destination) -FTTA170324(1200OG1200OG00247465)THE CONVEYANCE OF TOURISTS FROM CAPE TOWN TO PLACES OF TOURIST INTEREST OR TOURIST ATTRACTIONS WITHIN THE BOUNDARIES OF THE REPUBLIC OF SOUTH AFRICA AND RETURN.
- 7.1.2.) Staff service
- 7.1.2.1. Cape Central (Ebenezer / Hout Bay) (Origin), Cape Central (Ebenezer / Hout Bay) (Destination) -240317FTAT(1200OG1200OG00247463)THE CONVEYANCE OF WORKERS/STAFF MEMBERS OF UCT'S SHUTTLE SERVICE AND TWO OCEANS AQUARIUM TO AND FROM WOTK IN AND AROUND THE MAGESTERIAL DISTRICT OF THE CITY OF CAPE TOWN
- 7.1.2.2. Cape Central (Ebenezer / Hout Bay) (Origin), Cape Central (Ebenezer / Hout Bay) (Destination) -240317FTAT(1200OG1200OG00247463)THE CONVEYANCE OF WORKERS/STAFF MEMBERS OF UCT'S SHUTTLE SERVICE AND TWO OCEANS AQUARIUM TO AND FROM WOTK IN AND AROUND THE MAGESTERIAL DISTRICT OF THE CITY OF CAPE TOWN
- 7.1.3.) Scholar Transport
- 7.1.3.1 Cape Central (Ebenezer / Hout Bay) (Origin), Cape Central (Ebenezer / Hout Bay) (Destination) -TTF2403(1200OG1200OG00247462)THE CONVEYANCE OF THE LEARNERS OF MEMBERS OF PARLIAMENT AND SESSIONAL OFFICIALS FROM CAPE TOWN'S THREE(3)PARLIAMENTARY VILLAGES TO AND FROM SCHOOLS IN AND AROUND THE MAGESTERIAL DISTRICT OF THE CITY OF CAPE TOWN
- 7.1.3.2. Cape Central (Ebenezer / Hout Bay) (Origin), Cape Central (Ebenezer / Hout Bay) (Destination) -TTF2403(1200OG1200OG00247462)THE CONVEYANCE OF THE LEARNERS OF MEMBERS OF PARLIAMENT AND SESSIONAL OFFICIALS FROM CAPE TOWN'S THREE(3)PARLIAMENTARY VILLAGES TO AND FROM SCHOOLS IN AND AROUND THE MAGESTERIAL DISTRICT OF THE CITY OF CAPE TOWN
- 7.1.4.) Charter service
- 7.1.4.1. Cape Central (Ebenezer / Hout Bay) (Origin), Cape Central (Ebenezer / Hout Bay) (Destination) -FTT(1200OG1200OG00247461)THE CONVEYANCE OF PERSONS AND THEIR PERSONAL EFFECTS ON PRE ARRANGED TRIPS FROM CAPE TOWN TO PLACES WITHIN THE BOUNDARIES OF SOUTH AFRICA AND RETURN.
- 7.1.4.2. Cape Central (Ebenezer / Hout Bay) (Origin), Cape Central (Ebenezer / Hout Bay) (Destination) -

FTT(1200OG1200OG00247461)THE CONVEYANCE OF PERSONS AND THEIR PERSONAL EFFECTS ON PRE ARRANGED TRIPS FROM CAPE TOWN TO PLACES WITHIN THE BOUNDARIES OF SOUTH AFRICA AND RETURN.

1) AON	PTR1157062	<ol> <li>RONEL COOPER TOURS CC 2006/144826/23</li> </ol>	3) P O BOX 22250	, FISH HOEK, FISH HOEK, 7974
	vailable	New OL	5) 1 x 7 (Seating)	
6)			Gazette Number:	NPTR201732 (18 Sep 2017)
'	roposed List o Tourist servio			
7.1.1.1.	CONVEYAN	Fish Hoek) (Origin), Fish Hoek (Fish Hoek) ICE OF TOURISTS FROM FISH HOEK IN OR TOURIST ATTRACTIONS WITHIN THE	THE WESTERN CAP	
7.1.2.)	Charter servi	ce		
7.1.2.1.	CONVEYAN		L EFFECTS ON PRI	7NPTRRCT(1200LP1200LP00244799)THE E-ARRANGED TRIPS FROM FISH HOEK IN OF SOUTH AFRICA AND RETURN.
1) AON	PTR1157198	2) ISMAIL ROBINSON 6408075090083	3) 35 BILSTON RC	DAD, CRAWFORD, CAPE TOWN, 7780
4) not a 6)	vailable	New OL	5) 2 x 13 (Seating) Gazette Number:	
'	oposed List o Charter servi			
7.1.1.1	CONVEYAN	eideveld) (Origin), Crawford (Heideveld) (D ICE OF PERSONS AND THEIR PERSONA WFORD TO PLACES WITHIN THE WEST	LEFFECTS ON PRI	E-ARRANGED TRIPS FROM BILSTON
7.1.1.2.	CONVEYAN	eideveld) (Origin), Crawford (Heideveld) (D ICE OF PERSONS AND THEIR PERSONA WFORD TO PLACES WITHIN THE WEST	LEFFECTS ON PRI	E-ARRANGED TRIPS FROM BILSTON
1) AON	PTR1157365	2) IDUBE ELIHLE TOURS CC	3) 19 SEDER ROA	D, RANDPARKRIDGE,
		2007/080193/23	JOHANNESBUR	
4) not a 6)	Ivaliable	New OL	5) 1 x 6 (Seating) Gazette Number:	NPTR201732 (18 Sep 2017)
'	oposed List o Tourist servic			
7.1.1.1.	njmhb(1205	rive, Randburg in Gauteng Province to place	urists from place of b	Destination) - usiness situated at Corner Ryder Street and or tourist attractions within the boundaries of
1) AON	PTR1157366	2) IDUBE ELIHLE TOURS CC 2007/080193/23	3) 19 SEDER ROA JOHANNESBUR	D, RANDPARKRIDGE, RG, 2144
4) not a 6)	vailable	New OL	5) 1 x 6 (Seating) Gazette Number:	NPTR201732 (18 Sep 2017)
,	oposed List o			
,	Tourist servic		adtes / Deesbastic) ()	
7.1.1.1	gcbvfx(1205	rive, Randburg in Gauteng Province to plac	ourists from place of	Destination) - business situated at Comer Ryder Street and or tourist attractions within the boundaries of
				3

Gazette Number: NPTR201732 (18 Sep 2017)     Gazette Number: NPTR201732 (18 Sep 2017)     Conveyance of courists from picku p points within a radius of 15km from picke of Dusiness situated at no 3A Bedford Road     Lakeside to piaces of hours interest or iourist attractions within Western Cape and return.     AONPTR1157570 2) SABLE TOURS 2009(047353/23 3) PO Box 1, Hoedspruit, 1380     Ind available New OL     Soft Routes     Soft Routes     New OL     Soft Routes     New OL     Soft Routes     Soft Routes     New OL     Soft Routes     Soft Routes     New OL     Soft Routes     Soft Route     Soft Routes     Soft Routes     Soft Routes     Soft Routes     Soft Routes     Soft Route     Soft Routes     Soft Routes     Soft Routes     Soft Routes     Soft Routes     Soft Routes     Soft Route     Soft Routes     Soft Route     Soft Routes     Soft Route     Soft Ro				
<ul> <li>b) not available New OL (1) Proposed List of Routes</li> <li>(1.1) Proposed List of Routes</li> <li>(1.1.) Tourist service</li> <li>(1.1.) Service</li> <li>(1.1.) Proposed List of Routes</li> <li>(1.1.) Hoodspruit (Inderest or Iourist attractions within Western Cape and return.</li> <li>(1.1.) Hoodspruit (Datameters provide the additional provided the addited the additional provided the additio</li></ul>	1) AONPTR115756			
Gazette Number: NPTR201732 (18 Sep 2017)     Gazette Number: NPTR201732 (18 Sep 2017)     Conveyance of courists from picku p points within a radius of 15km from picke of Dusiness situated at no 3A Bedford Road     Lakeside to piaces of hours interest or iourist attractions within Western Cape and return.     AONPTR1157570 2) SABLE TOURS 2009(047353/23 3) PO Box 1, Hoedspruit, 1380     Ind available New OL     Soft Routes     Soft Routes     New OL     Soft Routes     New OL     Soft Routes     Soft Routes     New OL     Soft Routes     Soft Routes     New OL     Soft Routes     Soft Route     Soft Routes     Soft Routes     Soft Routes     Soft Routes     Soft Routes     Soft Route     Soft Routes     Soft Routes     Soft Routes     Soft Routes     Soft Routes     Soft Routes     Soft Route     Soft Routes     Soft Route     Soft Routes     Soft Route     Soft Ro	<ol> <li>not available</li> </ol>			
<ul> <li>1.1.1 Tourist service</li> <li>1.1.1. Simons Town (Fish Hoek) (Origin), Simons Town (Fish Hoek) (Destination) - Kfikhj (1200L01200L00249625)The conveyance of business situated at no 3A Bedford Road Lakeside to places of tourist interest or tourist attractions within Western Cape and return.</li> <li>AONPTR1157570 2) SABLE TOURS 2006/047353/23 3) PO Box 1, Hoedspruit, 1380 (5) 1 x 6 (Seating) (5) 1 x 7 (Seating) (5</li></ul>	S)			
conveyance of lourist interest or tourist attractions within Western Cape and return.         AONPTR1157570 2)       SABLE TOURS 2006/047353/23       3) PO Box 1, Hoedspruit, 1380         b) not available       New OL       5) 1 x 6 (Seating)         Gazette Number:       NPTR201732 (18 Sep 2017)         1.)       Proposed List of Routes         1.1.1       Hoedspruit (Drakensberg Rural) (Origin), Hoedspruit (Drakensberg Rural) (Destination) -         offt(1/2005/12005/002505041)The conveyance of tourist interest or tourist attractions within the place of business situated at 7Loerie Guest houses in Hoedspruit to places of tourist interest or tourist attractions within the boundaries of RSA and return.         c) AONPTR1157590 2) R DAVIDOWITZ ROBERT S000/022 (18 Sep 2017)       3) 41 DUNCAN ROAD, Unknown, SEA POINT, 8005 S000/13000502 (11)         c) not available       New OL       5) 1 x 8 (Seating) (Gazette Number:         1.1.1       Sea Point (Chy of Cape Town) (Origin), Sea Point (City of Cape Town) (Destination) -         HOJQI (200A27120A220023033)The conveyance of overseas clemis of Frymer Bywater Mackay to places of interest or tourist attractions from pickup points studed within a ratius of 20KM of place of business situated at no 13 Clifford Road, Sea Point to points situated within the Western Cape Province and return.         AONPTR1157654 2) TOURVEST HOLDINGS PTY LTD       3) P.O BOX 4712, CRESTA, JOHANNESBURG, 2118 (20030715/07)         1.1       Sandton (Northoliff) (Origin), Sandton (Northoliff) (Destination) - vfoctx(12061K102052541)The conv				
not available       New OL       5) 1 x 6 (Seating)         Gazette Number:       NPTR201732 (18 Sep 2017)         1.1)       Fourist service         1.1.1       Thourist service         1.1.1       Hoedspruit (Drakensberg Rural) (Origin), Hoedspruit (Drakensberg Rural) (Destination) - gftrt(1200512002508137084) The conveyance of tourist interest or tourist attractions within the place of business situated at TLoerie Guest houses in Hoedspruit to places of tourist interest or tourist attractions within the boundaries of RSA and return.         AONPTR1157590 2)       R DAVIDOWIT2 ROBERT 5806195005082       3) 41 DUNCAN ROAD, Unknown, SEA POINT, 8005 5806195005082         1) not available       New OL       5) 1 x 8 (Seating) Gazette Number:       NPTR201732 (18 Sep 2017)         1) Proposed List of Routes	conveyand	e of tourists from pick up points within a ra	lius of 15km from place of business situated at no 3A Bedford	Road
Gazette Number: NPTR201732 (18 Sep 2017)     Gazette Number: NPTR201732 (18 Sep 2017)     Gazette Number: NPTR201732 (18 Sep 2017)     Control Set	) AONPTR115757	0 2) SABLE TOURS 2006/047353/23	3) PO Box 1, Hoedspruit, 1380	
<ul> <li>(1) Proposed List of Routes         <ul> <li>(1) Proposed List of Routes             <li>(1.1) Tourist service             </li> <li>(1.1) AONPTR1157590 2) R DAVIDOWITZ ROBERT                  <ul></ul></li></li></li></li></li></li></li></ul></li></ul>	) not available	New OL	5) 1 x 6 (Seating)	
<ul> <li>1.1.1 Tourist service</li> <li>1.1.1. Hoedspruit (Drakensberg Rural) (Origin), Hoedspruit (Drakensberg Rural) (Destination) - gftf(1/2005/2109C025084)17he conveyance of tourists from pick up points within the place of business situated at 7Loerie Guest houses in Hoedspruit to places of tourist interest or tourist attractions within the boundaries of RSA and return.</li> <li>AONPTR1157590 2) R DAVIDOWITZ ROBERT 5806195005082</li> <li>a) 41 DUNCAN ROAD, Unknown, SEA POINT, 8005 5806195005082</li> <li>b) to tavailable New OL</li> <li>c) 1 x 8 (Seating) Gazette Number: NPTR201732 (18 Sep 2017)</li> <li>f) Proposed List of Routes</li> <li>f.1.1. Sea Point (City of Cape Town) (Origin), Sea Point (City of Cape Town) (Destination) - HDJG(1200X2120X2020539)The conveyance of overseas clients of Frymer Bywater Mackay to places of interest or tourist attractions from pickup points situated within a radius of 20KM of place of business situated at no 13 Clifford Road, Sea Point to points situated within a radius of 20KM of place of business situated at no 13 Clifford Road, Sea Point to points situated within the Western Cape Province and return.</li> <li>AONPTR1157654 2) TOURVEST HOLDINGS PTY LTD 2006/003719/07</li> <li>f) not available New OL</li> <li>f) 1 x 9 (Seating) Gazette Number: NPTR201732 (18 Sep 2017)</li> <li>f) Proposed List of Routes</li> <li>f) Tourist service</li> <li>f) Fourist service</li> <li>f) Courst service</li> <li>f) GANPTR1157707 2) GOTT DARREN MICHEAL 7003065041086</li> <li>f) I x 18 (Seating) Gazette Number: NPTR201732 (18 Sep 2017)</li> <li>f) Proposed List of Routes</li> <li>f) runst service</li> <li>f) ru</li></ul>	i)		Gazette Number: NPTR201732 (18 Sep 2017)	
<ul> <li>1.1.1 Tourist service</li> <li>1.1.1 Hoedspruit (Drakensberg Rural) (Origin), Hoedspruit (Drakensberg Rural) (Destination) - gftr(1/2005/12005/0205041)The conveyance of tourists from pick up points within the place of business situated at 7.Loerie Guest houses in Hoedspruit to places of tourist interest or tourist attractions within the boundaries of RSA and return.</li> <li>AONPTR1157590 2) R DAVIDOWITZ ROBERT 3) 41 DUNCAN ROAD, Unknown, SEA POINT, 8005 5806195005082 501 x 8 (Seating) Gazette Number: NPTR201732 (18 Sep 2017)</li> <li>AONPTR1157690 2) R DAVIDOWITZ ROBERT 3) 41 DUNCAN ROAD, Unknown, SEA POINT, 8005 5806195005082 501 x 8 (Seating) Gazette Number: NPTR201732 (18 Sep 2017)</li> <li>Proposed List of Routes .</li> <li>Tourist service .</li> <li>Sea Point (City of Cape Town) (Origin), Sea Point (City of Cape Town) (Destination) - HDJG(1200A2120A20205339)The conveyance of overseas clients of Frymer Bywater Mackay to places of interest or tourist attractions from pickup points situated within a radius of 20KM of place of business situated at no 13 Clifford Road, Sea Point to points situated within a radius of 20KM of place of business situated at no 13 Clifford Road, Sea Point to points situated within a radius of 20KM of place of business situated at no 13 Clifford Road, Sea Point to points situated within the Western Cape Province and return.</li> <li>AONPTR1157654 2) TOURVEST HOLDINGS PTY LTD 3) P.O BOX 4712, CRESTA, JOHANNESBURG, 2118 2008/003719/07</li> <li>I) not available New OL 5) 1 x 9 (Seating) Gazette Number: NPTR201732 (18 Sep 2017)</li> <li>Tourist service</li></ul>	1.) Proposed List	of Routes		
1.1.1. Hoedspruit (Drakensberg Rural) (Origin), Hoedspruit (Drakensberg Rural) (Destination) -       gftrt(1209C51209C500250841)The conveyance of fourists from pick up points within the place of business situated at T. Coerie Guest houses in Hoedspruit to places of tourist interest or tourist attractions within the boundaries of RSA and return.         ) AONPTR1157590 2) R DAVIDOWITZ ROBERT 5806195005082       3) 41 DUNCAN ROAD, Unknown, SEA POINT, 8005 5806195005082         ) not available       New OL       5) 1 x 8 (Seating) Gazette Number: NPTR201732 (18 Sep 2017)         .1.1 Sea Point (Clty of Cape Town) (Origin), Sea Point (City of Cape Town) (Destination) - HDJG(120AX2120AX200250339)The conveyance of overseas clients of Fymer Bywater Mackay to places of interest or tourist attractions from pickup points situated within a radius of 20KM of place of business situated at no 13 Clifford Road, Sea Point to points situated within the Western Cape Province and return.         ) AONPTR1157654 2) TOURVEST HOLDINGS PTY LTD 2008003719/07       3) P.O BOX 4712, CRESTA, JOHANNESBURG, 2118 2008/03719/07         ) not available       New OL       5) 1 x 9 (Seating) Gazette Number: NPTR201732 (18 Sep 2017)         .1.1.1. Sandton (Northolff) (Origin), Sandton (Northolff) (Destination) - vfcdx(12061K12061K00252541)The conveyance of tourist interest or tourist attractions within the boundaries of RSA and return.         ) AONPTR1157707 2): COTT DARREN MICHEAL 7003065041086       3) G1 RIVER PLACE MEWS, NIGHTINGALE WAY, PINELANDS, 7405         ) not available       New OL       5) 1 x 18 (Seating) Gazette Number: NPTR201732 (18 Sep 2017)         .1.1.1. Proposed List of Rou				
5806195005082         ) not available       New OL       5) 1 x 8 (Seating) Gazette Number: NPTR201732 (18 Sep 2017)         (1.) Proposed List of Routes	gfrtr(12090 7Loerie Gu	C51209C500250841)The conveyance of to	irists from pick up points within the place of business situated	
Gazette Number:       NPTR201732 (18 Sep 2017)         (1.) Proposed List of Routes       (1.1) Tourist service         (1.1.1) Sea Point (City of Cape Town) (Origin), Sea Point (City of Cape Town) (Destination) - HDJG(120AX2120AX2100Z50339)The conveyance of overseas clients of Frymer Bywater Mackay to places of interest or tourist attractions from pickup points situated within a radius of 20KM of place of business situated at no 13 Clifford Road, Sea Point to points situated within the Western Cape Province and return.         AONPTR1157654 2)       TOURVEST HOLDINGS PTY LTD 2008/003719/07       3) P.O BOX 4712, CRESTA, JOHANNESBURG, 2118         ) AONPTR1157654 2)       TOURVEST HOLDINGS PTY LTD 2008/003719/07       3) P.O BOX 4712, CRESTA, JOHANNESBURG, 2118         ) AONPTR1157654 2)       TOURVEST HOLDINGS PTY LTD 2008/003719/07       3) P.O BOX 4712, CRESTA, JOHANNESBURG, 2118         ) AONPTR11577654 2)       TOURVEST HOLDINGS PTY LTD 2008/003719/07       3) P.O BOX 4712, CRESTA, JOHANNESBURG, 2118         ) AONPTR1157707 2)       Gotta       Sandton (Northcliff) (Destination) - vfodx(12061K12061K00252541)The conveyance of tourists from pick up points within Gauteng Province to places of tourist interest or tourist attractions within the boundaries of RSA and return.         ) AONPTR1157707 2)       GOTT DARREN MICHEAL 7003065041086       3) G1 RIVER PLACE MEWS, NIGHTINGALE WAY, PINELANDS, 7405         ) not available       New OL       5) 1 x 18 (Seating) Gazette Number: NPTR201732 (18 Sep 2017)         1.) Proposed List of Routes       11 x 19 (Reating) Gazette Numbe	) AONPTR115759		3) 41 DUNCAN ROAD, Unknown, SEA POINT, 8005	
<ul> <li>(1.) Proposed List of Routes</li> <li>(1.1.) Tourist service</li> <li>(1.1.) Sea Point (City of Cape Town) (Origin), Sea Point (City of Cape Town) (Destination) - HDJG(120AX2120AX200250339)The conveyance of overseas clients of Frymer Bywater Mackay to places of interest or tourist attractions from pickup points situated within a radius of 20KM of place of business situated at no 13 Clifford Road, Sea Point to points situated within the Western Cape Province and return.</li> <li>AONPTR1157654 2) TOURVEST HOLDINGS PTY LTD 2008/003719/07</li> <li>and available New OL</li> <li>(1.1.) Tourist service</li> <li>(1.1.) Tourist service</li> <li>(1.1.) Sandton (Northcliff) (Origin), Sandton (Northcliff) (Destination) - vfcdx(12061K12061K00252541)The conveyance of tourists from pick up points within Gauteng Province to places of tourist interest or tourist attractions within the boundaries of RSA and return.</li> <li>(1.1.) AONPTR1157707 2) GOTT DARREN MICHEAL 7003065041086</li> <li>(1.1.) Tourist service</li> <li>(1.1.) Proposed List of Routes</li> <li>(1.1.) Tourist service</li> <li>(1.1.) Tourist service</li> <li>(1.1.) Tourist service</li> <li>(1.1.) Tourist service</li> <li>(1.1.1.) Proposed List of Routes</li> <li>(1.1.1.) Tourist service</li> <li>(1.1.1.) Proposed List of Routes</li> <li>(1.1.1.) Pinelands (Ndabeni) (Origin), Pinelands (Ndabeni) (Destination) - jnmbhg(12000X12000X00252095)The conveyance of tourists from pick up points within a radius of 40km from place of business situated at G1 River Place Mews, Nightingale</li> </ul>	l) not available	New OL	5) 1 x 8 (Seating)	
<ul> <li>1.1.) Tourist service</li> <li>1.1.1. Sea Point (City of Cape Town) (Origin), Sea Point (City of Cape Town) (Destination) - HDJG(120AX2120AX200250339)The conveyance of overseas clients of Frymer Bywater Mackay to places of interest or tourist attractions from pickup points situated within a radius of 20KM of place of business situated at no 13 Clifford Road, Sea Point to points situated within the Western Cape Province and return.</li> <li>AONPTR1157654 2) TOURVEST HOLDINGS PTY LTD 2008/003719/07</li> <li>AONPTR1157767 2) GOTT DARREN MICHEAL 7003065041086</li> <li>AONPTR1157707 3) GOTT DARREN MICHEAL 7003065041086</li> <li>AONPTR1157707 4) GOTT DARREN MICHEAL 7003065041086</li> <li>AONPTR1157707 5) GOTT DARREN MICHEAL 7003065041086</li> <li>AONPTR1157707 7) GOTT DARREN MICHEAL 7003065041086</li> <li>AONPTR1157707 7) GOTT DARREN MICHEAL 7003065041086</li> <li>AONPTR1157707 7) GOTT DARREN MICHEAL 7003065041086</li> <li>AONPTR201732 (18 Sep 2017)</li> </ul>	)		Gazette Number: NPTR201732 (18 Sep 2017)	
2008/003719/07         ) not available       New OL         5) 1 x 9 (Seating)         Gazette Number:       NPTR201732 (18 Sep 2017)         1.1) Proposed List of Routes         .1.1.) Tourist service         .1.1.1. Sandton (Northcliff) (Origin), Sandton (Northcliff) (Destination) - vfcdx(12061K12061K00252541)The conveyance of tourists from pick up points within Gauteng Province to places of tourist interest or tourist attractions within the boundaries of RSA and return.         AONPTR1157707 2)       GOTT DARREN MICHEAL 7003065041086         9)       New OL         5)       1 x 18 (Seating)         9)       Gazette Number:         NPTR201732 (18 Sep 2017)         .1.1.1. Proposed List of Routes         .1.1.1. Pinelands (Ndabeni) (Origin), Pinelands (Ndabeni) (Destination) - jnmbhg(1200QX1200QX00252095)The conveyance of tourists from pick up points within a radius of 40km from place of business situated at G1 River Place Mews, Nightingale	.1.1.) Tourist serv .1.1.1. Sea Point HDJG(120 tourist attra	ice (City of Cape Town) (Origin), Sea Point (Ci AX2120AX200250339)The conveyance of actions from pickup points situated within a	overseas clients of Frymer Bywater Mackay to places of intere radius of 20KM of place of business situated at no 13 Clifford	
<ul> <li>not available New OL 5) 1 x 9 (Seating) Gazette Number: NPTR201732 (18 Sep 2017)</li> <li>7.1.) Proposed List of Routes</li> <li>7.1.1. Tourist service</li> <li>7.1.1. Sandton (Northcliff) (Origin), Sandton (Northcliff) (Destination) - vfcdx(12061K12061K00252541)The conveyance of tourists from pick up points within Gauteng Province to places of tourist interest or tourist attractions within the boundaries of RSA and return.</li> <li>7.1.2.2.2.2.2.2.2.2.2.2.2.2.2.2.2.2.2.2.</li></ul>	) AONPTR115765		3) P.O BOX 4712, CRESTA, JOHANNESBURG, 2118	
<ul> <li>Gazette Number: NPTR201732 (18 Sep 2017)</li> <li>Forposed List of Routes</li> <li>Tourist service</li> <li>Sandton (Northcliff) (Origin), Sandton (Northcliff) (Destination) - vfcdx(12061K12061K00252541)The conveyance of tourists from pick up points within Gauteng Province to places of tourist interest or tourist attractions within the boundaries of RSA and return.</li> <li>AONPTR1157707 2) GOTT DARREN MICHEAL 7003065041086</li> <li>not available New OL</li> <li>1 x 18 (Seating)</li> <li>Gazette Number: NPTR201732 (18 Sep 2017)</li> <li>Proposed List of Routes</li> <li>Tourist service</li> <li>Tourist service</li> <li>And Pinelands (Ndabeni) (Origin), Pinelands (Ndabeni) (Destination) - jnmbhg(1200QX1200QX00252095)The conveyance of tourists from pick up points within a radius of 40km from place of business situated at G1 River Place Mews, Nightingale</li> </ul>	) not available		5) 1 x 9 (Seating)	
<ul> <li>Proposed List of Routes</li> <li>1.1.) Tourist service</li> <li>1.1.1. Sandton (Northcliff) (Origin), Sandton (Northcliff) (Destination) - vfcdx(12061K12061K00252541)The conveyance of tourists from pick up points within Gauteng Province to places of tourist interest or tourist attractions within the boundaries of RSA and return.</li> <li>AONPTR1157707 2) GOTT DARREN MICHEAL 3) G1 RIVER PLACE MEWS, NIGHTINGALE WAY, 7003065041086 5) 1 x 18 (Seating)</li> <li>not available New OL 5) 1 x 18 (Seating)</li> <li>Gazette Number: NPTR201732 (18 Sep 2017)</li> <li>Proposed List of Routes</li> <li>1.1.1 Pinelands (Ndabeni) (Origin), Pinelands (Ndabeni) (Destination) - jnmbhg(1200QX1200QX00252095)The conveyance of tourists from pick up points within a radius of 40km from place of business situated at G1 River Place Mews, Nightingale</li> </ul>	i)			
tourists from pick up points within Gauteng Province to places of tourist interest or tourist attractions within the boundaries of RSA and return.         AONPTR1157707 2)       GOTT DARREN MICHEAL 7003065041086       3)       G1 RIVER PLACE MEWS, NIGHTINGALE WAY, PINELANDS, 7405         ) not available       New OL       5)       1 x 18 (Seating) Gazette Number:       NPTR201732 (18 Sep 2017)         (1.1.1)       Proposed List of Routes       .1.1.1       Pinelands (Ndabeni) (Origin), Pinelands (Ndabeni) (Destination) - jnmbhg(1200QX1200QX00252095)The conveyance of tourists from pick up points within a radius of 40km from place of business situated at G1 River Place Mews, Nightingale	7.1.) Proposed List 7.1.1.) Tourist serv	ice		
7003065041086       PINELANDS, 7405         ) not available       New OL         5) 1 x 18 (Seating)         (Sazette Number:         NPTR201732 (18 Sep 2017)         (1.1) Proposed List of Routes         (1.1.1) Tourist service         (1.1.1.1) Pinelands (Ndabeni) (Origin), Pinelands (Ndabeni) (Destination) - jnmbhg(1200QX1200QX00252095)The conveyance of tourists from pick up points within a radius of 40km from place of business situated at G1 River Place Mews, Nightingale	tourists fro	m pick up points within Gauteng Province t		
<ul> <li>Gazette Number: NPTR201732 (18 Sep 2017)</li> <li>7.1.) Proposed List of Routes</li> <li>7.1.) Tourist service</li> <li>7.1.1. Pinelands (Ndabeni) (Origin), Pinelands (Ndabeni) (Destination) - jnmbhg(1200QX1200QX00252095)The conveyance of tourists from pick up points within a radius of 40km from place of business situated at G1 River Place Mews, Nightingale</li> </ul>	) AONPTR115770	7003065041086		
<ul> <li>7.1.) Proposed List of Routes</li> <li>7.1.1.) Tourist service</li> <li>7.1.1.1. Pinelands (Ndabeni) (Origin), Pinelands (Ndabeni) (Destination) - jnmbhg(1200QX1200QX00252095)The conveyance of tourists from pick up points within a radius of 40km from place of business situated at G1 River Place Mews, Nightingale</li> </ul>	) not available	New OL		
.1.1.1. Pinelands (Ndabeni) (Origin), Pinelands (Ndabeni) (Destination) - jnmbhg(1200QX1200QX00252095)The conveyance of tourists from pick up points within a radius of 40km from place of business situated at G1 River Place Mews, Nightingale				
Δ	7.1.1.1. Pinelands	(Ndabeni) (Origin), Pinelands (Ndabeni) (D		
			4	

Way, Pinelands to places of tourist interest or tourist attractions within the boundaries of RSA and return.

1) AONPTR1157708 2	C) GOTT DARREN MICHEAL 7003065041086	3) G1 RIVER PLAC PINELANDS, 74	CE MEWS, NIGHTINGALE WAY, 405
4) not available 1 6)	New OL	5) 1 x 4 (Seating) Gazette Number:	NPTR201732 (18 Sep 2017)
7.1.) Proposed List of I 7.1.1.) Tourist service	Koutes		
tourists from p	abeni) (Origin), Pinelands (Ndabeni) (Des ick up points within a radius of 40km from is to places of tourist interest or tourist attr	place of business si	
7.1.2.) Charter service	•		
persons and th	neir personal effects on pre-arranged trips	from pick up points	QX1200QX00252103)The conveyance of within a radius of 40km from place of s within the boundaries of RSA and return.
1) AONPTR1157734 2	) NKMJ INVESTMENT CC 1996/056209/	/23) P.O BOX 10104 2001	, VONAVALLEY, JOHANNESBURG,
4) not available	lew OL	5) 1 x 52 (Seating)	
6)		Gazette Number:	NPTR201732 (18 Sep 2017)
7.1.) Proposed List of F 7.1.1.) Tourist service	Routes		
conveyance o		is of 40km from place	tion) - ghnvfd(1206LS1206LS00252034)The e of business situated at 17 Abingtong Circle, ries of RSA and return.
7.1.2.) Charter service			
conveyance of			tion) - kmnjhy(1206LS1206LS00252033)The 22 Fairlight Road, Queensburgh to places
1) AONPTR1157786 2	) HYLTON ROSS TOURS 2000/007686,	/037) P. O. BOX 287, 7420	PAARDEN EILAND, CAPE TOWN,
4) not available	lew OL	5) 1 x 53 (Seating)	
6)		Gazette Number:	NPTR201732 (18 Sep 2017)
7.1.) Proposed List of I 7.1.1.) Tourist service	Routes		
7.1.1.1. Salt River (Eb nfvjg(12000J	enezer / Hout Bay) (Origin), Salt River (Eb 2000J00251934)The conveyance of tour ctions within the boundaries of RSA and re	ists from pick up poir	(Destination) - nts within the RSA to places of tourist interest
7.1.2.) Charter service			
lmknb(12000.	enezer / Hout Bay) (Origin), Salt River (Eb I1200OJ00251936)The conveyance of pe in the RSA to places within the boundaries	rsons and their perso	(Destination) - onal effects on pre-arranged trips from pick
1) AONPTR1157787 2	) HYLTON ROSS TOURS 2000/007686,	/03) P. O. BOX 287, 7420	PAARDEN EILAND, CAPE TOWN,
,	lew OL	5) 1 x 53 (Seating)	
6)		Gazette Number:	NPTR201732 (18 Sep 2017)
			5

- 7.1.) Proposed List of Routes
- 7.1.1.) Tourist service

7.1.1.1. Salt River (Ebenezer / Hout Bay) (Origin), Salt River (Ebenezer / Hout Bay) (Destination) xzxc(1200OJ1200OJ00251941)The conveyance of tourists from pick up points within the RSA to places of tourist interest or tourist attractions within the boundaries of RSA and return.

7.1.2.) Charter service

7.1.2.1. Salt River (Ebenezer / Hout Bay) (Origin), Salt River (Ebenezer / Hout Bay) (Destination) cdxz(1200OJ1200OJ00251942)The conveyance of persons and their personal effects on pre-arranged trips from pick up points within the RSA to places within the boundaries of RSA and return.

1) AUNPTR/15/90	9 2) BRENDAN JOSEPH 8611045014087	3) 5 SHANGRI-LA, 8001	SEYMOUR AVENUE, VREDEHOEK,
4) not available	New OL	5) 1 x 13 (Seating)	
6)		Gazette Number:	NPTR201732 (18 Sep 2017)
7.1.) Proposed List	of Routes		
7.1.1.) Tourist serv	ice		
cxvzawsx( business s	(Ebenezer / Hout Bay) (Origin), Vredehoek ( 1200L91200L900254554)The conveyance of ituated at No 5 Shangrila, Seymour Avenue, within the Western Cape return.	f tourists from pick up	points within a radius of 35km from place of
7.1.2.) Charter serv	vice		
NPTRCHA from pick u	: (Ebenezer / Hout Bay) (Origin), Vredehoek ( RT1(1200L91200L900253245)The conveyar ip points within a radius of 35km from place of I, Cape Town to places within Western Cape	nce of persons and th of business situated a	eir personal effects on pre-arranged trips
1) AONPTR115793	5 2) OUTLOOK SAFARIS (PTY) LTD 2015/026024/07	3) 1 AMBLES DE	AVENUE, LAKEFIELD, BENONI, 1501
<ol> <li>not available</li> </ol>	New OL	5) 1 x 10 (Seating)	
6)		Gazette Number:	NPTR201732 (18 Sep 2017)
7.1.) Proposed List 7.1.1.) Tourist serv			
OSPL001( 24 SAVVA	Park (Kempton Park/Tembisa) (Origin), Kemp 1205LY1205LY00258977)THE CONVEYANG NAH ROAD, KEMPTON PARK (GAUTENG) HE BOUNDARIES OF THE REPUBLIC OF S	CE OF TOURISTS FE TO PLACES OF TOU	ROM PLACE OF BUSINESS SITUATED AT URIST INTEREST OR ATTRACTIONS
1) AONPTR115793	6 2) OUTLOOK SAFARIS (PTY) LTD 2015/026024/07	3) 1 AMBLES DE	AVENUE, LAKEFIELD, BENONI, 1501
4) not available	New OL	5) 1 x 10 (Seating)	
6)		Gazette Number:	NPTR201732 (18 Sep 2017)
	of Routes		
7.1.) Proposed List			
7.1.1.) Tourist serv	ice	ten Dark (Komaten D	
7.1.1.) Tourist serv 7.1.1.1. Kempton P OSPL003( 24 SAVVA		CE OF TOURISTS FE TO PLACES OF TOU	ROM PLACE OF BUSINESS SITUATED AT URIST INTEREST OR ATTRACTIONS
7.1.1.) Tourist serv 7.1.1.1. Kempton F OSPL003( 24 SAVVA WITHIN TH	ice ?ark (Kempton Park/Tembisa) (Origin), Kemp 1205LY1205LY00258979)THE CONVEYAN( NAH ROAD, KEMPTON PARK (GAUTENG)	CE OF TOURISTS FE TO PLACES OF TOU	ROM PLACE OF BUSINESS SITUATED AT URIST INTEREST OR ATTRACTIONS RETURN.

9909517070019 4) not available New OL	5) 1 x 10 (Seating) Gazette Number: NPTR201732 (18 Sep 2017)
6) 7.1.) Proposed List of Routes	Gazette Number. NPTRZ01752 (16 Sep 2017)
7.1.1.) Tourist service	
7.1.1.1. Hoedspruit (Drakensberg Rural) (Origin), Hoedspruit ( mnhbg(1209C51209C500254407)The conveyance of places of tourist interest or tourist attractions within th	tourists from Hoedspruit in Mopani District in Limpopo Province to
1) AONPTR1158162 2) Fatgaya Gallow 6509150249088	3) 31 Chat Street, Rocklands, Mitchell's Plain, 7798
<ol> <li>not available New OL</li> <li>6)</li> </ol>	5) 1 x 13 (Seating) Gazette Number: NPTR201732 (18 Sep 2017)
7.1.) Proposed List of Routes 7.1.1.) Tourist service	
7.1.1.1. Rocklands (Mitchells Plain) (Origin), Rocklands (Mitchells Plain) (Origin), Rocklands (Mitchells MJHGFER(1200RK1200RK00257620)The conveyand	ells Plain) (Destination) - ce of tourists from pick up points within a radius of 50km from place Mitchell's Plain to places of tourist interest or tourist attractions
1) AONPTR1158163 2) Fatgaya Gallow 6509150249088	3) 31 Chat Street, Rocklands, Mitchell's Plain, 7798
<ul><li>4) not available New OL</li><li>6)</li></ul>	5) 1 x 13 (Seating) Gazette Number: NPTR201732 (18 Sep 2017)
7.1.) Proposed List of Routes 7.1.1.) Tourist service	
7.1.1.1. Rocklands (Mitchells Plain) (Origin), Rocklands (Mitch ASVFTYLOP(1200RK1200RK00257621)The conveya	ells Plain) (Destination) - ance of tourists from pick up points within a radius of 50km from ands, Mitchell's Plain to places of tourist interest or tourist
1) AONPTR1158164 2) Fatgaya Gallow 6509150249088 4) not available New OL 6)	<ul> <li>3) 31 Chat Street, Rocklands, Mitchell's Plain, 7798</li> <li>5) 1 x 13 (Seating)</li> <li>Gazette Number: NPTR201732 (18 Sep 2017)</li> </ul>
7.1.) Proposed List of Routes 7.1.1.) Tourist service	
7.1.1.1. Rocklands (Mitchells Plain) (Origin), Rocklands (Mitchells Plain) (Origin), Rocklands (Mitchells YHGDERT(1200RK1200RK00257622)The conveyand	ells Plain) (Destination) - ce of tourists from pick up points within a radius of 50km from place Mitchell's Plain to places of tourist interest or tourist attractions
1) AONPTR1158181 2) WINE FLIES (PTY) LTD 2011/10874	2/03) TRAVEL CENTRE, BEST WESTERN N SUITES HOTEL, CNR CONSTITUTION AND DE VILLIERS, CAPE TOWN, 7925
4) not available New OL 6)	5) 1 x 13 (Seating) Gazette Number: NPTR201732 (18 Sep 2017)
7.1.) Proposed List of Routes 7.1.1.) Tourist service	
CORNER OF DE VILLIERS & CONSTITUTION STRE	bem (Ebenezer / Hout Bay) (Destination) - CE OF TOURISTS FROM PLACE OF BUSINESS SITUATED AT EETS, ZONNEBLOEM (CAPE TOWN) TO PLACES OF TOURIST DARIES OF THE REPUBLIC OF SOUTH AFRICA AND RETURN.
	7

1) AONPTR1158182 2) WINE FLIES (PTY) LTD 2011/108742/03) TRAVEL CENTRE, BEST WESTERN N SUITES HOTEL, CNR CONSTITUTION AND DE VILLIERS, CAPE TOWN, 7925 5) 1 x 13 (Seating) 4) not available New OL Gazette Number: NPTR201732 (18 Sep 2017) 6) 7.1.) Proposed List of Routes 7.1.1.) Tourist service 7.1.1.1. Zonnebloem (Ebenezer / Hout Bay) (Origin), Zonnebloem (Ebenezer / Hout Bay) (Destination) -WFPL2(1200OF1200OF00258914)THE CONVEYANCE OF TOURISTS FROM PLACE OF BUSINESS SITUATED AT CORNER OF DE VILLIERS & CONSTITUTION STREETS, ZONNEBLOEM (CAPE TOWN) TO PLACES OF TOURIST INTEREST OR ATTRACTIONS WITHIN THE BOUNDARIES OF THE REPUBLIC OF SOUTH AFRICA AND RETURN. 1) AONPTR1158217 2) Buscor (Pty) Ltd 2000/018878/07 3) P O BOX 1319, NELSPRUIT, MPUMALANGA, 1200 4) LGPGP0176061 Additional Authority 5) 1 x 29 (Seating) Gazette Number: NPTR201732 (18 Sep 2017) 6) 7.1.) Proposed List of Routes 7.1.1.) Tourist service 7.1.1.1. Lyttleton Manor (Centurion) (Origin), Lyttleton Manor (Centurion) (Destination) - BUSC01(1205MP1205MP00255407) THE CONVEYANCE OF TOURISTS FROM PLACE OF BUSINESS SITUATED AT 1007 ERGON AVENUE, LYTTELTON (GAUTENG PROVINCE) TO PLACES OF TOURIST INTEREST OR ATTRACTIONS WITHIN THE BOUNDARIES OF THE REPUBLIC OF SOUTH AFRICA AND RETURN. 7.1.2.) Charter service 7.1.2.1. Area of Operation - The conveyance : Charter type service. National Route code: Board route code: Destination: To points with a common destination within the boundaries of the Republic of South Africa and back to points within the province of Gauteng. Origin: From points situated within the Province of Gauteng. Description: Trips must be between points situated within the Province of Gauteng to points with a common destination within the boundaries of the Republic of South Africa and transporting the same group back to the starting points within the Province of Gauteng. Time Tables: Pre-arranged trips. Service conditions imposed by the : 1. This operating license is subject to all relevant provisions of the National Land Transport Act 05 of 2009, the National Land Transport Regulations of 2009, the Regulations of Gauteng Public Transport Regulatory Entity of 2011, National Road Traffic Act 93 of 1996, Regulations in terms of the National Road Traffic Act, 1996 and all the by-laws relevant to the local authority within the applicant's area of operation. 2. A valid certificate of fitness (COF) must be submitted to the Gauteng Provincial Regulatory Entity on an annual basis, that is, one year from the date of issue. 3. The vehicle that was approved for the operations shall not be altered without the approval of the Gauteng Provincial Regulatory Entity. 4. The distinguishing mark issued with the operating licence must be displayed on the vehicle at all times in the manner prescribed. 5. This service is for the conveyance of groups of passengers on pre-arranged trips including special events with a chauffer driven vehicle. 6. A "special event" means a cultural, marriage, funerals, religious, sporting (supporters or participants), recreational event, or any entertainment, conference, exhibition or show, which is to occur or be held on a specific day or a number of specific consecutive days at a predetermined venue or venues. 7. The vehicle must be marked in the prescribed manner. 8. In the case of a long distance service the holder must keep in the vehicle a complete passenger list as prescribed. namely, name of passenger, contact person, contact number and address. 9. The authority and conditions contained herein may be reviewed at any time.

NOTE: THESE CONDITIONS MUST BE DISPLAYED WITHIN THE VEHICLE AT ALL TIMES.

- GPBRCCHARTER(12059J12059J00204008)The conveyance : Charter type service.

National Route code:

Board route code:

Destination: To points with a common destination within the boundaries of the Republic of South Africa and back to points within the province of Gauteng.

Origin: From points situated within the Province of Gauteng.

Description: Trips must be between points situated within the Province of Gauteng to points with a common destination within the boundaries of the Republic of South Africa and transporting the same group back to the starting points within

the Province of Gauteng.

Time Tables: Pre-arranged trips.

Service conditions imposed by the :

1. This operating license is subject to all relevant provisions of the National Land Transport Act 05 of 2009, the National Land Transport Regulations of 2009, the Regulations of Gauteng Public Transport Regulatory Entity of 2011, National Road Traffic Act 93 of 1996, Regulations in terms of the National Road Traffic Act, 1996 and all the by-laws relevant to the local authority within the applicant's area of operation.

2. A valid certificate of fitness (COF) must be submitted to the Gauteng Provincial Regulatory Entity on an annual basis, that is, one year from the date of issue.

3. The vehicle that was approved for the operations shall not be altered without the approval of the Gauteng Provincial Regulatory Entity.

4. The distinguishing mark issued with the operating licence must be displayed on the vehicle at all times in the manner prescribed.

5. This service is for the conveyance of groups of passengers on pre-arranged trips including special events with a chauffer driven vehicle.

6. A "special event" means a cultural, marriage, funerals, religious, sporting (supporters or participants), recreational event, or any entertainment, conference, exhibition or show, which is to occur or be held on a specific day or a number of specific consecutive days at a predetermined venue or venues.

7. The vehicle must be marked in the prescribed manner.

8. In the case of a long distance service the holder must keep in the vehicle a complete passenger list as prescribed,

namely, name of passenger, contact person, contact number and address.

9. The authority and conditions contained herein may be reviewed at any time.

NOTE: THESE CONDITIONS MUST BE DISPLAYED WITHIN THE VEHICLE AT ALL TIMES.

7.2.) Current List of Routes

7.2.1.) Charter service

7.2.1.1. Area of Operation - The conveyance : Charter type service.

National Route code: Board route code:

Destination: To points with a common destination within the boundaries of the Republic of South Africa and back to points within the province of Gauteng.

Origin: From points situated within the Province of Gauteng.

Description: Trips must be between points situated within the Province of Gauteng to points with a common destination within the boundaries of the Republic of South Africa and transporting the same group back to the starting points within the Province of Gauteng.

Time Tables: Pre-arranged trips.

Service conditions imposed by the :

1. This operating license is subject to all relevant provisions of the National Land Transport Act 05 of 2009, the National Land Transport Regulations of 2009, the Regulations of Gauteng Public Transport Regulatory Entity of 2011, National Road Traffic Act 93 of 1996, Regulations in terms of the National Road Traffic Act, 1996 and all the by-laws relevant to the local authority within the applicant's area of operation.

2. A valid certificate of fitness (COF) must be submitted to the Gauteng Provincial Regulatory Entity on an annual basis, that is, one year from the date of issue.

3. The vehicle that was approved for the operations shall not be altered without the approval of the Gauteng Provincial Regulatory Entity.

4. The distinguishing mark issued with the operating licence must be displayed on the vehicle at all times in the manner prescribed.

5. This service is for the conveyance of groups of passengers on pre-arranged trips including special events with a chauffer driven vehicle.

6. A "special event" means a cultural, marriage, funerals, religious, sporting (supporters or participants), recreational event, or any entertainment, conference, exhibition or show, which is to occur or be held on a specific day or a number of specific consecutive days at a predetermined venue or venues.

7. The vehicle must be marked in the prescribed manner.

8. In the case of a long distance service the holder must keep in the vehicle a complete passenger list as prescribed, namely, name of passenger, contact person, contact number and address.

The authority and conditions contained herein may be reviewed at any time.

NOTE: THESE CONDITIONS MUST BE DISPLAYED WITHIN THE VEHICLE AT ALL TIMES.

- GPBRCCHARTER(12059J12059J00204008)The conveyance : Charter type service.

National Route code:

Board route code:

Destination: To points with a common destination within the boundaries of the Republic of South Africa and back to points within the province of Gauteng.

Origin: From points situated within the Province of Gauteng.

Description: Trips must be between points situated within the Province of Gauteng to points with a common destination within the boundaries of the Republic of South Africa and transporting the same group back to the starting points within the Province of Gauteng.

Time Tables: Pre-arranged trips.

Service conditions imposed by the :

1. This operating license is subject to all relevant provisions of the National Land Transport Act 05 of 2009, the National Land Transport Regulations of 2009, the Regulations of Gauteng Public Transport Regulatory Entity of 2011, National Road Traffic Act 93 of 1996, Regulations in terms of the National Road Traffic Act, 1996 and all the by-laws relevant to the local authority within the applicant's area of operation.

2. A valid certificate of fitness (COF) must be submitted to the Gauteng Provincial Regulatory Entity on an annual basis, that is, one year from the date of issue.

3. The vehicle that was approved for the operations shall not be altered without the approval of the Gauteng Provincial Regulatory Entity.

4. The distinguishing mark issued with the operating licence must be displayed on the vehicle at all times in the manner prescribed.

5. This service is for the conveyance of groups of passengers on pre-arranged trips including special events with a chauffer driven vehicle.

6. A "special event" means a cultural, marriage, funerals, religious, sporting (supporters or participants), recreational event, or any entertainment, conference, exhibition or show, which is to occur or be held on a specific day or a number of specific consecutive days at a predetermined venue or venues.

7. The vehicle must be marked in the prescribed manner.

8. In the case of a long distance service the holder must keep in the vehicle a complete passenger list as prescribed, namely, name of passenger, contact person, contact number and address.

9. The authority and conditions contained herein may be reviewed at any time.

NOTE: THESE CONDITIONS MUST BE DISPLAYED WITHIN THE VEHICLE AT ALL TIMES.

O BOX 1319, NELSPRUIT, MPUMALANGA, 1200
x 29 (Seating)
ette Number: NPTR201732 (18 Sep 2017)

7.1.) Proposed List of Routes

7.1.1.) Tourist service

7.1.1.1. Lyttleton Manor (Centurion) (Origin), Lyttleton Manor (Centurion) (Destination) -NPTRBUSCOR001(1205MP1205MP00255495)THE CONVEYANCE OF TOURISTS FROM PLACE OF BUSINESS SITUATED AT 1007 ERGON AVENUE, LYTTELTON (GAUTENG PROVINCE) TO PLACES OF TOURIST INTEREST OR ATTRACTIONS WITHIN THE BOUNDARIES OF THE REPUBLIC OF SOUTH AFRICA AND RETURN.

#### 7.1.2.) Charter service

7.1.2.1. Area of Operation - The conveyance : Charter type service.

National Route code:

Board route code:

Destination: To points with a common destination within the boundaries of the Republic of South Africa and back to points within the province of Gauteng.

Origin: From points situated within the Province of Gauteng.

Description: Trips must be between points situated within the Province of Gauteng to points with a common destination within the boundaries of the Republic of South Africa and transporting the same group back to the starting points within the Province of Gauteng.

Time Tables: Pre-arranged trips.

Service conditions imposed by the :

1. This operating license is subject to all relevant provisions of the National Land Transport Act 05 of 2009, the National Land Transport Regulations of 2009, the Regulations of Gauteng Public Transport Regulatory Entity of 2011, National Road Traffic Act 93 of 1996, Regulations in terms of the National Road Traffic Act, 1996 and all the by-laws relevant to the local authority within the applicant's area of operation.

2. A valid certificate of fitness (COF) must be submitted to the Gauteng Provincial Regulatory Entity on an annual basis, that is, one year from the date of issue.

3. The vehicle that was approved for the operations shall not be altered without the approval of the Gauteng Provincial Regulatory Entity.

4. The distinguishing mark issued with the operating licence must be displayed on the vehicle at all times in the manner prescribed.

5. This service is for the conveyance of groups of passengers on pre-arranged trips including special events with a chauffer driven vehicle.

6. A "special event" means a cultural, marriage, funerals, religious, sporting (supporters or participants), recreational event, or any entertainment, conference, exhibition or show, which is to occur or be held on a specific day or a number of specific consecutive days at a predetermined venue or venues.

7. The vehicle must be marked in the prescribed manner.

8. In the case of a long distance service the holder must keep in the vehicle a complete passenger list as prescribed, namely, name of passenger, contact person, contact number and address.

9. The authority and conditions contained herein may be reviewed at any time.

NOTE: THESE CONDITIONS MUST BE DISPLAYED WITHIN THE VEHICLE AT ALL TIMES.

- GPBRCCHARTER(12059J12059J00204008)The conveyance : Charter type service.

National Route code:

Board route code:

Destination: To points with a common destination within the boundaries of the Republic of South Africa and back to points within the province of Gauteng.

Origin: From points situated within the Province of Gauteng.

Description: Trips must be between points situated within the Province of Gauteng to points with a common destination within the boundaries of the Republic of South Africa and transporting the same group back to the starting points within the Province of Gauteng.

Time Tables: Pre-arranged trips.

Service conditions imposed by the :

1. This operating license is subject to all relevant provisions of the National Land Transport Act 05 of 2009, the National Land Transport Regulations of 2009, the Regulations of Gauteng Public Transport Regulatory Entity of 2011, National Road Traffic Act 93 of 1996, Regulations in terms of the National Road Traffic Act, 1996 and all the by-laws relevant to the local authority within the applicant's area of operation.

2. A valid certificate of fitness (COF) must be submitted to the Gauteng Provincial Regulatory Entity on an annual basis, that is, one year from the date of issue.

3. The vehicle that was approved for the operations shall not be altered without the approval of the Gauteng Provincial Regulatory Entity.

4. The distinguishing mark issued with the operating licence must be displayed on the vehicle at all times in the manner prescribed.

5. This service is for the conveyance of groups of passengers on pre-arranged trips including special events with a chauffer driven vehicle.

6. A "special event" means a cultural, marriage, funerals, religious, sporting (supporters or participants), recreational event, or any entertainment, conference, exhibition or show, which is to occur or be held on a specific day or a number of specific consecutive days at a predetermined venue or venues.

7. The vehicle must be marked in the prescribed manner.

8. In the case of a long distance service the holder must keep in the vehicle a complete passenger list as prescribed, namely, name of passenger, contact person, contact number and address.

9. The authority and conditions contained herein may be reviewed at any time.

NOTE: THESE CONDITIONS MUST BE DISPLAYED WITHIN THE VEHICLE AT ALL TIMES.

7.2.) Current List of Routes

7.2.1.) Charter service

7.2.1.1. Area of Operation - The conveyance : Charter type service.

National Route code:

Board route code:

Destination: To points with a common destination within the boundaries of the Republic of South Africa and back to points within the province of Gauteng.

Origin: From points situated within the Province of Gauteng.

Description: Trips must be between points situated within the Province of Gauteng to points with a common destination within the boundaries of the Republic of South Africa and transporting the same group back to the starting points within the Province of Gauteng.

Time Tables: Pre-arranged trips.

Service conditions imposed by the :

1. This operating license is subject to all relevant provisions of the National Land Transport Act 05 of 2009, the National Land Transport Regulations of 2009, the Regulations of Gauteng Public Transport Regulatory Entity of 2011, National Road Traffic Act 93 of 1996, Regulations in terms of the National Road Traffic Act, 1996 and all the by-laws relevant to the local authority within the applicant's area of operation.

2. A valid certificate of fitness (COF) must be submitted to the Gauteng Provincial Regulatory Entity on an annual basis, that is, one year from the date of issue.

3. The vehicle that was approved for the operations shall not be altered without the approval of the Gauteng Provincial Regulatory Entity.

4. The distinguishing mark issued with the operating licence must be displayed on the vehicle at all times in the manner prescribed.

5. This service is for the conveyance of groups of passengers on pre-arranged trips including special events with a chauffer driven vehicle.

6. A "special event" means a cultural, marriage, funerals, religious, sporting (supporters or participants), recreational event, or any entertainment, conference, exhibition or show, which is to occur or be held on a specific day or a number of specific consecutive days at a predetermined venue or venues.

7. The vehicle must be marked in the prescribed manner.

8. In the case of a long distance service the holder must keep in the vehicle a complete passenger list as prescribed, namely, name of passenger, contact person, contact number and address.

9. The authority and conditions contained herein may be reviewed at any time.

NOTE: THESE CONDITIONS MUST BE DISPLAYED WITHIN THE VEHICLE AT ALL TIMES.

- GPBRCCHARTER(12059J12059J00204008)The conveyance : Charter type service.

National Route code:

Board route code:

Destination: To points with a common destination within the boundaries of the Republic of South Africa and back to points within the province of Gauteng.

Origin: From points situated within the Province of Gauteng.

Description: Trips must be between points situated within the Province of Gauteng to points with a common destination within the boundaries of the Republic of South Africa and transporting the same group back to the starting points within the Province of Gauteng.

Time Tables: Pre-arranged trips.

Service conditions imposed by the :

1. This operating license is subject to all relevant provisions of the National Land Transport Act 05 of 2009, the National Land Transport Regulations of 2009, the Regulations of Gauteng Public Transport Regulatory Entity of 2011, National Road Traffic Act 93 of 1996, Regulations in terms of the National Road Traffic Act, 1996 and all the by-laws relevant to the local authority within the applicant's area of operation.

2. A valid certificate of fitness (COF) must be submitted to the Gauteng Provincial Regulatory Entity on an annual basis, that is, one year from the date of issue.

3. The vehicle that was approved for the operations shall not be altered without the approval of the Gauteng Provincial Regulatory Entity.

4. The distinguishing mark issued with the operating licence must be displayed on the vehicle at all times in the manner prescribed.

5. This service is for the conveyance of groups of passengers on pre-arranged trips including special events with a chauffer driven vehicle.

6. A "special event" means a cultural, marriage, funerals, religious, sporting (supporters or participants), recreational event, or any entertainment, conference, exhibition or show, which is to occur or be held on a specific day or a number of specific consecutive days at a predetermined venue or venues.

5) 1 x 29 (Seating)

3) P O BOX 1319, NELSPRUIT, MPUMALANGA, 1200

Gazette Number: NPTR201732 (18 Sep 2017)

7. The vehicle must be marked in the prescribed manner.

8. In the case of a long distance service the holder must keep in the vehicle a complete passenger list as prescribed, namely, name of passenger, contact person, contact number and address.

9. The authority and conditions contained herein may be reviewed at any time.

NOTE: THESE CONDITIONS MUST BE DISPLAYED WITHIN THE VEHICLE AT ALL TIMES.

- 1) AONPTR1158221 2) Buscor (Pty) Ltd 2000/018878/07
- 4) LGPGP0176059 Additional Authority

6)

7.1.) Proposed List of Routes

7.1.1.) Tourist service

7.1.1.1. Lynnwood Manor (Pretoria) (Origin), Lynnwood Manor (Pretoria) (Destination) -NPTRBUSCOR002(12050I12050I00255500)THE CONVEYANCE OF TOURISTS FROM PLACE OF BUSINESS SITUATED AT 1007 ERGON AVENUE, LYTTELTON (GAUTENG PROVINCE) TO PLACES OF TOURIST INTEREST

OR ATTRACTIONS WITHIN THE BOUNDARIES OF THE REPUBLIC OF SOUTH AFRICA AND RETURN.

7.1.2.) Charter service

7.1.2.1. Area of Operation - The conveyance : Charter type service.

National Route code:

Board route code:

Destination: To points with a common destination within the boundaries of the Republic of South Africa and back to points within the province of Gauteng.

Origin: From points situated within the Province of Gauteng.

Description: Trips must be between points situated within the Province of Gauteng to points with a common destination within the boundaries of the Republic of South Africa and transporting the same group back to the starting points within the Province of Gauteng.

Time Tables: Pre-arranged trips.

Service conditions imposed by the :

1. This operating license is subject to all relevant provisions of the National Land Transport Act 05 of 2009, the National Land Transport Regulations of 2009, the Regulations of Gauteng Public Transport Regulatory Entity of 2011, National Road Traffic Act 93 of 1996, Regulations in terms of the National Road Traffic Act, 1996 and all the by-laws relevant to the local authority within the applicant's area of operation.

2. A valid certificate of fitness (COF) must be submitted to the Gauteng Provincial Regulatory Entity on an annual basis, that is, one year from the date of issue.

3. The vehicle that was approved for the operations shall not be altered without the approval of the Gauteng Provincial Regulatory Entity.

4. The distinguishing mark issued with the operating licence must be displayed on the vehicle at all times in the manner prescribed.

5. This service is for the conveyance of groups of passengers on pre-arranged trips including special events with a chauffer driven vehicle.

6. A "special event" means a cultural, marriage, funerals, religious, sporting (supporters or participants), recreational event, or any entertainment, conference, exhibition or show, which is to occur or be held on a specific day or a number of specific consecutive days at a predetermined venue or venues.

7. The vehicle must be marked in the prescribed manner.

8. In the case of a long distance service the holder must keep in the vehicle a complete passenger list as prescribed, namely, name of passenger, contact person, contact number and address.

9. The authority and conditions contained herein may be reviewed at any time.

NOTE: THESE CONDITIONS MUST BE DISPLAYED WITHIN THE VEHICLE AT ALL TIMES.

- GPBRCCHARTER(12059J12059J00204008)The conveyance : Charter type service.

National Route code:

Board route code:

Destination: To points with a common destination within the boundaries of the Republic of South Africa and back to points within the province of Gauteng.

Origin: From points situated within the Province of Gauteng.

Description: Trips must be between points situated within the Province of Gauteng to points with a common destination within the boundaries of the Republic of South Africa and transporting the same group back to the starting points within the Province of Gauteng.

Time Tables: Pre-arranged trips.

Service conditions imposed by the :

1. This operating license is subject to all relevant provisions of the National Land Transport Act 05 of 2009, the National Land Transport Regulations of 2009, the Regulations of Gauteng Public Transport Regulatory Entity of 2011, National Road Traffic Act 93 of 1996, Regulations in terms of the National Road Traffic Act, 1996 and all the by-laws relevant to the local authority within the applicant's area of operation.

2. A valid certificate of fitness (COF) must be submitted to the Gauteng Provincial Regulatory Entity on an annual basis, that is, one year from the date of issue.

3. The vehicle that was approved for the operations shall not be altered without the approval of the Gauteng Provincial Regulatory Entity.

4. The distinguishing mark issued with the operating licence must be displayed on the vehicle at all times in the manner prescribed.

5. This service is for the conveyance of groups of passengers on pre-arranged trips including special events with a chauffer driven vehicle.

6. A "special event" means a cultural, marriage, funerals, religious, sporting (supporters or participants), recreational event, or any entertainment, conference, exhibition or show, which is to occur or be held on a specific day or a number of specific consecutive days at a predetermined venue or venues.

7. The vehicle must be marked in the prescribed manner.

8. In the case of a long distance service the holder must keep in the vehicle a complete passenger list as prescribed,

namely, name of passenger, contact person, contact number and address.

9. The authority and conditions contained herein may be reviewed at any time.

NOTE: THESE CONDITIONS MUST BE DISPLAYED WITHIN THE VEHICLE AT ALL TIMES.

#### 7.2.) Current List of Routes

7.2.1.) Charter service

7.2.1.1. Area of Operation - The conveyance : Charter type service.

National Route code:

Board route code:

Destination: To points with a common destination within the boundaries of the Republic of South Africa and back to points within the province of Gauteng.

Origin: From points situated within the Province of Gauteng.

Description: Trips must be between points situated within the Province of Gauteng to points with a common destination within the boundaries of the Republic of South Africa and transporting the same group back to the starting points within the Province of Gauteng.

Time Tables: Pre-arranged trips.

Service conditions imposed by the :

1. This operating license is subject to all relevant provisions of the National Land Transport Act 05 of 2009, the National Land Transport Regulations of 2009, the Regulations of Gauteng Public Transport Regulatory Entity of 2011, National Road Traffic Act 93 of 1996, Regulations in terms of the National Road Traffic Act, 1996 and all the by-laws relevant to the local authority within the applicant's area of operation.

2. A valid certificate of fitness (COF) must be submitted to the Gauteng Provincial Regulatory Entity on an annual basis, that is, one year from the date of issue.

3. The vehicle that was approved for the operations shall not be altered without the approval of the Gauteng Provincial Regulatory Entity.

4. The distinguishing mark issued with the operating licence must be displayed on the vehicle at all times in the manner prescribed.

5. This service is for the conveyance of groups of passengers on pre-arranged trips including special events with a chauffer driven vehicle.

6. A "special event" means a cultural, marriage, funerals, religious, sporting (supporters or participants), recreational event, or any entertainment, conference, exhibition or show, which is to occur or be held on a specific day or a number of specific consecutive days at a predetermined venue or venues.

7. The vehicle must be marked in the prescribed manner.

8. In the case of a long distance service the holder must keep in the vehicle a complete passenger list as prescribed, namely, name of passenger, contact person, contact number and address.

9. The authority and conditions contained herein may be reviewed at any time.

NOTE: THESE CONDITIONS MUST BE DISPLAYED WITHIN THE VEHICLE AT ALL TIMES.

- GPBRCCHARTER(12059J12059J00204008)The conveyance : Charter type service.

National Route code:

Board route code:

Destination: To points with a common destination within the boundaries of the Republic of South Africa and back to points within the province of Gauteng.

Origin: From points situated within the Province of Gauteng.

Description: Trips must be between points situated within the Province of Gauteng to points with a common destination within the boundaries of the Republic of South Africa and transporting the same group back to the starting points within the Province of Gauteng.

Time Tables: Pre-arranged trips.

Service conditions imposed by the :

1. This operating license is subject to all relevant provisions of the National Land Transport Act 05 of 2009, the National Land Transport Regulations of 2009, the Regulations of Gauteng Public Transport Regulatory Entity of 2011, National Road Traffic Act 93 of 1996, Regulations in terms of the National Road Traffic Act, 1996 and all the by-laws relevant to the local authority within the applicant's area of operation.

2. A valid certificate of fitness (COF) must be submitted to the Gauteng Provincial Regulatory Entity on an annual basis, that is, one year from the date of issue.

3. The vehicle that was approved for the operations shall not be altered without the approval of the Gauteng Provincial Regulatory Entity.

4. The distinguishing mark issued with the operating licence must be displayed on the vehicle at all times in the manner prescribed.

This service is for the conveyance of groups of passengers on pre-arranged trips including special events with a chauffer driven vehicle.

6. A "special event" means a cultural, marriage, funerals, religious, sporting (supporters or participants), recreational event, or any entertainment, conference, exhibition or show, which is to occur or be held on a specific day or a number of specific consecutive days at a predetermined venue or venues.

7. The vehicle must be marked in the prescribed manner.

8. In the case of a long distance service the holder must keep in the vehicle a complete passenger list as prescribed, namely, name of passenger, contact person, contact number and address.

9. The authority and conditions contained herein may be reviewed at any time.

NOTE: THESE CONDITIONS MUST BE DISPLAYED WITHIN THE VEHICLE AT ALL TIMES.

- 1) AONPTR1158223 2) Buscor (Pty) Ltd 2000/018878/07
- 4) LGPGP01104168 Additional Authority

3) P O BOX 1319, NELSPRUIT, MPUMALANGA, 1200
5) 1 x 54 (Seating)
Gazette Number: NPTR201732 (18 Sep 2017)

7.1.) Proposed List of Routes

7.1.1.) Tourist service

6)

- 7.1.1.1. Lynnwood Manor (Pretoria) (Origin), Lynnwood Manor (Pretoria) (Destination) -NPTRBUSCOR003(1205OI1205OI00255511)THE CONVEYANCE OF TOURISTS FROM PLACE OF BUSINESS SITUATED AT 1007 ERGON AVENUE, LYTTELTON (GAUTENG PROVINCE) TO PLACES OF TOURIST INTEREST OR ATTRACTIONS WITHIN THE BOUNDARIES OF THE REPUBLIC OF SOUTH AFRICA AND RETURN.
- 7.1.2.) Charter service
- 7.1.2.1. Pretoria (Origin), Pretoria (Destination) GPBRCCHARTER02(1100HM1100HM00210425)THE CONVEYANCE OF : CHARTER TYPE SERVICES.

NATIONAL ROUTE CODE:

BOARD ROUTE CODE: GPBRCCHARTER02

DESTINATION: To points with a common destination within the boundaries of the Republic of South Africa and back to points within the province of Gauteng.

ORIGIN: From points situated within the Province of Gauteng.

DESCRIPTION: Trips must be between points situated within the Province of Gauteng to points with a common destination within the boundaries of the Republic of South Africa and transporting the same group back to the starting points within the Province of Gauteng.

TIME-TABLE: Pre-arranged trips.

SERVICE CONDITIONS IMPOSED BY GAUTENG PROVINCIAL REGULATORY ENTITY :

1. This operating license is subject to all relevant provisions of the National Land Transport Act 05 of 2009, the National Land Transport Regulations of 2009, the Regulations of Gauteng Public Transport Regulatory Entity of 2011, National Road Traffic Act 93 of 1996, Regulations in terms of the National Road Traffic Act, 1996 and all the by-laws relevant to the local authority within the applicant's area of operation.

2. A valid certificate of fitness (COF) must be submitted to the Gauteng Provincial Regulatory Entity on an annual basis, that is, one year from the date of issue.

3. The vehicle that was approved for the operations shall not be altered without the approval of the Gauteng Provincial Regulatory Entity.

4. The distinguishing mark issued with the operating licence must be displayed on the vehicle at all times in the manner

prescribed.

5. This service is for the conveyance of groups of passengers on pre-arranged trips including special events with a chauffer driven vehicle.

6. A "special event" means a cultural, marriage, funerals, religious, sporting (supporters or participants), recreational event, or any entertainment, conference, exhibition or show, which is to occur or be held on a specific day or a number of specific consecutive days at a predetermined venue or venues.

7. The vehicle must be marked in the prescribed manner.

8. In the case of a long distance service the holder must keep in the vehicle a complete passenger list as prescribed, namely, name of passenger, contact person, contact number and address.

9. The authority and conditions contained herein may be reviewed at any time.

NOTE: THESE CONDITIONS MUST BE DISPLAYED WITHIN THE VEHICLE AT ALL TIMES.

7.2.) Current List of Routes

7.2.1.) Charter service

7.2.1.1. Pretoria (Origin), Pretoria (Destination) - GPBRCCHARTER02(1100HM1100HM00210425)THE CONVEYANCE OF CHARTER TYPE SERVICES.

NATIONAL ROUTE CODE:

BOARD ROUTE CODE: GPBRCCHARTER02

DESTINATION: To points with a common destination within the boundaries of the Republic of South Africa and back to points within the province of Gauteng.

ORIGIN: From points situated within the Province of Gauteng.

DESCRIPTION: Trips must be between points situated within the Province of Gauteng to points with a common destination within the boundaries of the Republic of South Africa and transporting the same group back to the starting points within the Province of Gauteng.

TIME-TABLE: Pre-arranged trips.

SERVICE CONDITIONS IMPOSED BY GAUTENG PROVINCIAL REGULATORY ENTITY :

1. This operating license is subject to all relevant provisions of the National Land Transport Act 05 of 2009, the National Land Transport Regulations of 2009, the Regulations of Gauteng Public Transport Regulatory Entity of 2011, National Road Traffic Act 93 of 1996, Regulations in terms of the National Road Traffic Act, 1996 and all the by-laws relevant to the local authority within the applicant's area of operation.

2. A valid certificate of fitness (COF) must be submitted to the Gauteng Provincial Regulatory Entity on an annual basis, that is, one year from the date of issue.

3. The vehicle that was approved for the operations shall not be altered without the approval of the Gauteng Provincial Regulatory Entity.

4. The distinguishing mark issued with the operating licence must be displayed on the vehicle at all times in the manner prescribed.

5. This service is for the conveyance of groups of passengers on pre-arranged trips including special events with a chauffer driven vehicle.

6. A "special event" means a cultural, marriage, funerals, religious, sporting (supporters or participants), recreational event, or any entertainment, conference, exhibition or show, which is to occur or be held on a specific day or a number of specific consecutive days at a predetermined venue or venues.

7. The vehicle must be marked in the prescribed manner.

8. In the case of a long distance service the holder must keep in the vehicle a complete passenger list as prescribed, namely, name of passenger, contact person, contact number and address.

9. The authority and conditions contained herein may be reviewed at any time.

NOTE: THESE CONDITIONS MUST BE DISPLAYED WITHIN THE VEHICLE AT ALL TIMES.

1) AONPTR1158225 2) Buscor (Pty) Ltd 2000/018878/07	3) P O BOX 1319, NELSPRUIT, MPUMALANGA, 1200
4) LGPGP0192593 Additional Authority	5) 1 x 54 (Seating)
6)	Gazette Number: NPTR201732 (18 Sep 2017)

7.1.) Proposed List of Routes

7.1.1.) Tourist service

7.1.1.1. Lyttleton Manor (Centurion) (Origin), Lyttleton Manor (Centurion) (Destination) -NPTRBUSCOR005(1205MP1205MP00255519)THE CONVEYANCE OF TOURISTS FROM PLACE OF BUSINESS SITUATED AT 1007 ERGON AVENUE, LYTTELTON (GAUTENG PROVINCE) TO PLACES OF TOURIST INTEREST OR ATTRACTIONS WITHIN THE BOUNDARIES OF THE REPUBLIC OF SOUTH AFRICA AND RETURN.

7.1.2.) Charter service

7.1.2.1. Pretoria (Origin), Pretoria (Destination) - GPBRCCHARTER02(1100HM1100HM00210425)THE CONVEYANCE OF : CHARTER TYPE SERVICES. NATIONAL ROUTE CODE: BOARD ROUTE CODE:GPBRCCHARTER02 DESTINATION: To points with a common destination within the boundaries of the Republic of South Africa and back to points within the province of Gauteng.

ORIGIN: From points situated within the Province of Gauteng.

DESCRIPTION: Trips must be between points situated within the Province of Gauteng to points with a common destination within the boundaries of the Republic of South Africa and transporting the same group back to the starting points within the Province of Gauteng.

TIME-TABLE: Pre-arranged trips.

SERVICE CONDITIONS IMPOSED BY GAUTENG PROVINCIAL REGULATORY ENTITY :

1. This operating license is subject to all relevant provisions of the National Land Transport Act 05 of 2009, the National Land Transport Regulations of 2009, the Regulations of Gauteng Public Transport Regulatory Entity of 2011, National Road Traffic Act 93 of 1996, Regulations in terms of the National Road Traffic Act, 1996 and all the by-laws relevant to the local authority within the applicant's area of operation.

2. A valid certificate of fitness (COF) must be submitted to the Gauteng Provincial Regulatory Entity on an annual basis, that is, one year from the date of issue.

3. The vehicle that was approved for the operations shall not be altered without the approval of the Gauteng Provincial Regulatory Entity.

4. The distinguishing mark issued with the operating licence must be displayed on the vehicle at all times in the manner prescribed.

5. This service is for the conveyance of groups of passengers on pre-arranged trips including special events with a chauffer driven vehicle.

6. A "special event" means a cultural, marriage, funerals, religious, sporting (supporters or participants), recreational event, or any entertainment, conference, exhibition or show, which is to occur or be held on a specific day or a number of specific consecutive days at a predetermined venue or venues.

7. The vehicle must be marked in the prescribed manner.

8. In the case of a long distance service the holder must keep in the vehicle a complete passenger list as prescribed, namely, name of passenger, contact person, contact number and address.

9. The authority and conditions contained herein may be reviewed at any time.

NOTE: THESE CONDITIONS MUST BE DISPLAYED WITHIN THE VEHICLE AT ALL TIMES.

7.2.) Current List of Routes

7.2.1.) Charter service

7.2.1.1. Pretoria (Origin), Pretoria (Destination) - GPBRCCHARTER02(1100HM1100HM00210425)THE CONVEYANCE OF CHARTER TYPE SERVICES.

NATIONAL ROUTE CODE:

BOARD ROUTE CODE:GPBRCCHARTER02

DESTINATION: To points with a common destination within the boundaries of the Republic of South Africa and back to points within the province of Gauteng.

ORIGIN: From points situated within the Province of Gauteng.

DESCRIPTION: Trips must be between points situated within the Province of Gauteng to points with a common destination within the boundaries of the Republic of South Africa and transporting the same group back to the starting points within the Province of Gauteng.

TIME-TABLE: Pre-arranged trips.

SERVICE CONDITIONS IMPOSED BY GAUTENG PROVINCIAL REGULATORY ENTITY :

1. This operating license is subject to all relevant provisions of the National Land Transport Act 05 of 2009, the National Land Transport Regulations of 2009, the Regulations of Gauteng Public Transport Regulatory Entity of 2011, National Road Traffic Act 93 of 1996, Regulations in terms of the National Road Traffic Act, 1996 and all the by-laws relevant to the local authority within the applicant's area of operation.

2. A valid certificate of fitness (COF) must be submitted to the Gauteng Provincial Regulatory Entity on an annual basis, that is, one year from the date of issue.

3. The vehicle that was approved for the operations shall not be altered without the approval of the Gauteng Provincial Regulatory Entity.

4. The distinguishing mark issued with the operating licence must be displayed on the vehicle at all times in the manner prescribed.

5. This service is for the conveyance of groups of passengers on pre-arranged trips including special events with a chauffer driven vehicle.

6. A "special event" means a cultural, marriage, funerals, religious, sporting (supporters or participants), recreational event, or any entertainment, conference, exhibition or show, which is to occur or be held on a specific day or a number of specific consecutive days at a predetermined venue or venues.

7. The vehicle must be marked in the prescribed manner.

8. In the case of a long distance service the holder must keep in the vehicle a complete passenger list as prescribed,

namely, name of passenger, contact person, contact number and address.

9. The authority and conditions contained herein may be reviewed at any time. NOTE: THESE CONDITIONS MUST BE DISPLAYED WITHIN THE VEHICLE AT ALL TIMES.

1) AONPTR1158227 2) Buscor (Pty) Ltd 2000/018878/07

4) LGPGP01111035 Additional Authority

3) P O BOX 1319, NELSPRUIT, MPUMALANGA, 12005) 1 x 54 (Seating)

6)

Gazette Number: NPTR201732 (18 Sep 2017)

#### 7.1.) Proposed List of Routes

#### 7.1.1.) Tourist service

7.1.1.1. Lynnwood Manor (Pretoria) (Origin), Lynnwood Manor (Pretoria) (Destination) -NPTRBUSCOR006(12050I12050I00255523)THE CONVEYANCE OF TOURISTS FROM PLACE OF BUSINESS SITUATED AT 1007 ERGON AVENUE, LYTTELTON (GAUTENG PROVINCE) TO PLACES OF TOURIST INTEREST OR ATTRACTIONS WITHIN THE BOUNDARIES OF THE REPUBLIC OF SOUTH AFRICA AND RETURN.

# 7.1.2.) Charter service

- 7.1.2.1. Pretoria (Origin), Pretoria (Destination) GPBRCCHARTER02(1100HM1100HM00210425)THE CONVEYANCE OF : CHARTER TYPE SERVICES.
  - NATIONAL ROUTE CODE:

## BOARD ROUTE CODE:GPBRCCHARTER02

DESTINATION: To points with a common destination within the boundaries of the Republic of South Africa and back to points within the province of Gauteng.

ORIGIN: From points situated within the Province of Gauteng.

DESCRIPTION: Trips must be between points situated within the Province of Gauteng to points with a common destination within the boundaries of the Republic of South Africa and transporting the same group back to the starting points within the Province of Gauteng.

TIME-TABLE: Pre-arranged trips.

SERVICE CONDITIONS IMPOSED BY GAUTENG PROVINCIAL REGULATORY ENTITY :

1. This operating license is subject to all relevant provisions of the National Land Transport Act 05 of 2009, the National Land Transport Regulations of 2009, the Regulations of Gauteng Public Transport Regulatory Entity of 2011, National Road Traffic Act 93 of 1996, Regulations in terms of the National Road Traffic Act, 1996 and all the by-laws relevant to the local authority within the applicant's area of operation.

2. A valid certificate of fitness (COF) must be submitted to the Gauteng Provincial Regulatory Entity on an annual basis, that is, one year from the date of issue.

3. The vehicle that was approved for the operations shall not be altered without the approval of the Gauteng Provincial Regulatory Entity.

4. The distinguishing mark issued with the operating licence must be displayed on the vehicle at all times in the manner prescribed.

5. This service is for the conveyance of groups of passengers on pre-arranged trips including special events with a chauffer driven vehicle.

6. A "special event" means a cultural, marriage, funerals, religious, sporting (supporters or participants), recreational event, or any entertainment, conference, exhibition or show, which is to occur or be held on a specific day or a number of specific consecutive days at a predetermined venue or venues.

7. The vehicle must be marked in the prescribed manner.

8. In the case of a long distance service the holder must keep in the vehicle a complete passenger list as prescribed, namely, name of passenger, contact person, contact number and address.

9. The authority and conditions contained herein may be reviewed at any time.

NOTE: THESE CONDITIONS MUST BE DISPLAYED WITHIN THE VEHICLE AT ALL TIMES.

7.2.) Current List of Routes

#### 7.2.1.) Charter service

7.2.1.1. Pretoria (Origin), Pretoria (Destination) - GPBRCCHARTER02(1100HM1100HM00210425)THE CONVEYANCE OF : CHARTER TYPE SERVICES.

NATIONAL ROUTE CODE:

#### BOARD ROUTE CODE: GPBRCCHARTER02

DESTINATION: To points with a common destination within the boundaries of the Republic of South Africa and back to points within the province of Gauteng.

ORIGIN: From points situated within the Province of Gauteng.

DESCRIPTION: Trips must be between points situated within the Province of Gauteng to points with a common destination within the boundaries of the Republic of South Africa and transporting the same group back to the starting points within the Province of Gauteng.

TIME-TABLE: Pre-arranged trips.

SERVICE CONDITIONS IMPOSED BY GAUTENG PROVINCIAL REGULATORY ENTITY :

1. This operating license is subject to all relevant provisions of the National Land Transport Act 05 of 2009, the National Land Transport Regulations of 2009, the Regulations of Gauteng Public Transport Regulatory Entity of 2011, National Road Traffic Act 93 of 1996, Regulations in terms of the National Road Traffic Act, 1996 and all the by-laws relevant to the local authority within the applicant's area of operation.

2. A valid certificate of fitness (COF) must be submitted to the Gauteng Provincial Regulatory Entity on an annual basis, that is, one year from the date of issue.

3. The vehicle that was approved for the operations shall not be altered without the approval of the Gauteng Provincial Regulatory Entity.

4. The distinguishing mark issued with the operating licence must be displayed on the vehicle at all times in the manner prescribed.

5. This service is for the conveyance of groups of passengers on pre-arranged trips including special events with a chauffer driven vehicle.

6. A "special event" means a cultural, marriage, funerals, religious, sporting (supporters or participants), recreational event, or any entertainment, conference, exhibition or show, which is to occur or be held on a specific day or a number of specific consecutive days at a predetermined venue or venues.

7. The vehicle must be marked in the prescribed manner.

8. In the case of a long distance service the holder must keep in the vehicle a complete passenger list as prescribed, namely, name of passenger, contact person, contact number and address.

9. The authority and conditions contained herein may be reviewed at any time.

NOTE: THESE CONDITIONS MUST BE DISPLAYED WITHIN THE VEHICLE AT ALL TIMES.

1) AONPTR1158228 2) Buscor (Pty) Ltd 2000/018878/07	3) P O BOX 1319, NELSPRUIT, MPUMALANGA, 1200
4) LGPGP01111044 Additional Authority	5) 1 x 54 (Seating)
6)	Gazette Number: NPTR201732 (18 Sep 2017)

6)

7.1.) Proposed List of Routes

7.1.1.) Tourist service

7.1.1.1. Lyttleton Manor (Centurion) (Origin), Lyttleton Manor (Centurion) (Destination) -NPTRBUSCOR007(12050112050100255531)THE CONVEYANCE OF TOURISTS FROM PLACE OF BUSINESS SITUATED AT 1007 ERGON AVENUE, LYTTELTON (GAUTENG PROVINCE) TO PLACES OF TOURIST INTEREST OR ATTRACTIONS WITHIN THE BOUNDARIES OF THE REPUBLIC OF SOUTH AFRICA AND RETURN.

7.1.2.) Charter service

7.1.2.1. Pretoria (Origin), Pretoria (Destination) - GPBRCCHARTER02(1100HM1100HM00210425)THE CONVEYANCE OF : CHARTER TYPE SERVICES.

NATIONAL ROUTE CODE:

BOARD ROUTE CODE: GPBRCCHARTER02

DESTINATION: To points with a common destination within the boundaries of the Republic of South Africa and back to points within the province of Gauteng.

ORIGIN: From points situated within the Province of Gauteng.

DESCRIPTION: Trips must be between points situated within the Province of Gauteng to points with a common destination within the boundaries of the Republic of South Africa and transporting the same group back to the starting points within the Province of Gauteng.

TIME-TABLE: Pre-arranged trips.

SERVICE CONDITIONS IMPOSED BY GAUTENG PROVINCIAL REGULATORY ENTITY :

1. This operating license is subject to all relevant provisions of the National Land Transport Act 05 of 2009, the National Land Transport Regulations of 2009, the Regulations of Gauteng Public Transport Regulatory Entity of 2011, National Road Traffic Act 93 of 1996, Regulations in terms of the National Road Traffic Act, 1996 and all the by-laws relevant to the local authority within the applicant's area of operation.

2. A valid certificate of fitness (COF) must be submitted to the Gauteng Provincial Regulatory Entity on an annual basis. that is, one year from the date of issue.

3. The vehicle that was approved for the operations shall not be altered without the approval of the Gauteng Provincial Regulatory Entity.

4. The distinguishing mark issued with the operating licence must be displayed on the vehicle at all times in the manner prescribed.

5. This service is for the conveyance of groups of passengers on pre-arranged trips including special events with a chauffer driven vehicle.

6. A "special event" means a cultural, marriage, funerals, religious, sporting (supporters or participants), recreational event, or any entertainment, conference, exhibition or show, which is to occur or be held on a specific day or a number of specific consecutive days at a predetermined venue or venues.

7. The vehicle must be marked in the prescribed manner.

8. In the case of a long distance service the holder must keep in the vehicle a complete passenger list as prescribed, namely, name of passenger, contact person, contact number and address.

9. The authority and conditions contained herein may be reviewed at any time.

NOTE: THESE CONDITIONS MUST BE DISPLAYED WITHIN THE VEHICLE AT ALL TIMES.

7.2.) Current List of Routes

7.2.1.) Charter service

7.2.1.1. Pretoria (Origin), Pretoria (Destination) - GPBRCCHARTER02(1100HM1100HM00210425)THE CONVEYANCE OF CHARTER TYPE SERVICES. NATIONAL ROUTE CODE:

BOARD ROUTE CODE: GPBRCCHARTER02

DESTINATION: To points with a common destination within the boundaries of the Republic of South Africa and back to points within the province of Gauteng.

ORIGIN: From points situated within the Province of Gauteng.

DESCRIPTION: Trips must be between points situated within the Province of Gauteng to points with a common destination within the boundaries of the Republic of South Africa and transporting the same group back to the starting points within the Province of Gauteng.

TIME-TABLE: Pre-arranged trips.

SERVICE CONDITIONS IMPOSED BY GAUTENG PROVINCIAL REGULATORY ENTITY :

1. This operating license is subject to all relevant provisions of the National Land Transport Act 05 of 2009, the National Land Transport Regulations of 2009, the Regulations of Gauteng Public Transport Regulatory Entity of 2011, National Road Traffic Act 93 of 1996, Regulations in terms of the National Road Traffic Act, 1996 and all the by-laws relevant to the local authority within the applicant's area of operation.

2. A valid certificate of fitness (COF) must be submitted to the Gauteng Provincial Regulatory Entity on an annual basis, that is, one year from the date of issue.

3. The vehicle that was approved for the operations shall not be altered without the approval of the Gauteng Provincial Regulatory Entity.

4. The distinguishing mark issued with the operating licence must be displayed on the vehicle at all times in the manner prescribed.

5. This service is for the conveyance of groups of passengers on pre-arranged trips including special events with a chauffer driven vehicle.

6. A "special event" means a cultural, marriage, funerals, religious, sporting (supporters or participants), recreational event, or any entertainment, conference, exhibition or show, which is to occur or be held on a specific day or a number of specific consecutive days at a predetermined venue or venues.

7. The vehicle must be marked in the prescribed manner.

8. In the case of a long distance service the holder must keep in the vehicle a complete passenger list as prescribed,

namely, name of passenger, contact person, contact number and address. 9. The authority and conditions contained herein may be reviewed at any time.

NOTE: THESE CONDITIONS MUST BE DISPLAYED WITHIN THE VEHICLE AT ALL TIMES.

1) AONPTR1158230 2) Buscor (Pty) Ltd 2000/018878/07	3) P O BOX 1319, NELSPRUIT, MPUMALANGA, 1200
4) LGPGP01111043 Additional Authority	5) 1 x 54 (Seating)
6)	Gazette Number: NPTR201732 (18 Sep 2017)

6)

7.1.) Proposed List of Routes

7.1.1.) Tourist service

7.1.1.1. Lynnwood Manor (Pretoria) (Origin), Lynnwood Manor (Pretoria) (Destination) -NPTRBUSCOR008(1205OI1205OI00255544)THE CONVEYANCE OF TOURISTS FROM PLACE OF BUSINESS SITUATED AT 1007 ERGON AVENUE, LYTTELTON (GAUTENG PROVINCE) TO PLACES OF TOURIST INTEREST OR ATTRACTIONS WITHIN THE BOUNDARIES OF THE REPUBLIC OF SOUTH AFRICA AND RETURN.

7.1.2.) Charter service

7.1.2.1. Pretoria (Origin), Pretoria (Destination) - GPBRCCHARTER02(1100HM1100HM00210425)THE CONVEYANCE OF CHARTER TYPE SERVICES.

NATIONAL ROUTE CODE:

BOARD ROUTE CODE: GPBRCCHARTER02

DESTINATION: To points with a common destination within the boundaries of the Republic of South Africa and back to points within the province of Gauteng.

ORIGIN: From points situated within the Province of Gauteng.

DESCRIPTION: Trips must be between points situated within the Province of Gauteng to points with a common destination within the boundaries of the Republic of South Africa and transporting the same group back to the starting points within the Province of Gauteng.

TIME-TABLE: Pre-arranged trips.

SERVICE CONDITIONS IMPOSED BY GAUTENG PROVINCIAL REGULATORY ENTITY :

1. This operating license is subject to all relevant provisions of the National Land Transport Act 05 of 2009, the National Land Transport Regulations of 2009, the Regulations of Gauteng Public Transport Regulatory Entity of 2011, National Road Traffic Act 93 of 1996, Regulations in terms of the National Road Traffic Act, 1996 and all the by-laws relevant to the local authority within the applicant's area of operation.

2. A valid certificate of fitness (COF) must be submitted to the Gauteng Provincial Regulatory Entity on an annual basis, that is, one year from the date of issue.

3. The vehicle that was approved for the operations shall not be altered without the approval of the Gauteng Provincial Regulatory Entity.

4. The distinguishing mark issued with the operating licence must be displayed on the vehicle at all times in the manner prescribed.

5. This service is for the conveyance of groups of passengers on pre-arranged trips including special events with a chauffer driven vehicle.

6. A "special event" means a cultural, marriage, funerals, religious, sporting (supporters or participants), recreational event, or any entertainment, conference, exhibition or show, which is to occur or be held on a specific day or a number of specific consecutive days at a predetermined venue or venues.

7. The vehicle must be marked in the prescribed manner.

8. In the case of a long distance service the holder must keep in the vehicle a complete passenger list as prescribed,

namely, name of passenger, contact person, contact number and address.

9. The authority and conditions contained herein may be reviewed at any time.

NOTE: THESE CONDITIONS MUST BE DISPLAYED WITHIN THE VEHICLE AT ALL TIMES.

7.2.) Current List of Routes

#### 7.2.1.) Charter service

7.2.1.1. Pretoria (Origin), Pretoria (Destination) - GPBRCCHARTER02(1100HM1100HM00210425)THE CONVEYANCE OF CHARTER TYPE SERVICES.

NATIONAL ROUTE CODE:

BOARD ROUTE CODE:GPBRCCHARTER02

DESTINATION: To points with a common destination within the boundaries of the Republic of South Africa and back to points within the province of Gauteng.

ORIGIN: From points situated within the Province of Gauteng.

DESCRIPTION: Trips must be between points situated within the Province of Gauteng to points with a common destination within the boundaries of the Republic of South Africa and transporting the same group back to the starting points within the Province of Gauteng.

TIME-TABLE: Pre-arranged trips.

SERVICE CONDITIONS IMPOSED BY GAUTENG PROVINCIAL REGULATORY ENTITY :

1. This operating license is subject to all relevant provisions of the National Land Transport Act 05 of 2009, the National Land Transport Regulations of 2009, the Regulations of Gauteng Public Transport Regulatory Entity of 2011, National Road Traffic Act 93 of 1996, Regulations in terms of the National Road Traffic Act, 1996 and all the by-laws relevant to the local authority within the applicant's area of operation.

2. A valid certificate of fitness (COF) must be submitted to the Gauteng Provincial Regulatory Entity on an annual basis, that is, one year from the date of issue.

3. The vehicle that was approved for the operations shall not be altered without the approval of the Gauteng Provincial Regulatory Entity.

4. The distinguishing mark issued with the operating licence must be displayed on the vehicle at all times in the manner prescribed.

5. This service is for the conveyance of groups of passengers on pre-arranged trips including special events with a chauffer driven vehicle.

6. A "special event" means a cultural, marriage, funerals, religious, sporting (supporters or participants), recreational event, or any entertainment, conference, exhibition or show, which is to occur or be held on a specific day or a number of specific consecutive days at a predetermined venue or venues.

7. The vehicle must be marked in the prescribed manner.

8. In the case of a long distance service the holder must keep in the vehicle a complete passenger list as prescribed, namely, name of passenger, contact person, contact number and address.

9. The authority and conditions contained herein may be reviewed at any time.

NOTE: THESE CONDITIONS MUST BE DISPLAYED WITHIN THE VEHICLE AT ALL TIMES.

- 1) AONPTR1158232 2) Buscor (Pty) Ltd 2000/018878/07
- 4) LGPGP01111052 Additional Authority6)

3) P O BOX 1319, NELSPRUIT, MPUMALANGA, 1200
 5) 1 x 54 (Seating)
 Gazette Number: NPTR201732 (18 Sep 2017)

7.1.) Proposed List of Routes

7.1.1.) Tourist service

7.1.1.1. Lynnwood Manor (Pretoria) (Origin), Lynnwood Manor (Pretoria) (Destination) -NPTRBUSCOR009(12050I12050I00255546)THE CONVEYANCE OF TOURISTS FROM PLACE OF BUSINESS SITUATED AT 1007 ERGON AVENUE, LYTTELTON (GAUTENG PROVINCE) TO PLACES OF TOURIST INTEREST OR ATTRACTIONS WITHIN THE BOUNDARIES OF THE REPUBLIC OF SOUTH AFRICA AND RETURN.

7.1.2.) Charter service

7.1.2.1 Pretoria (Origin), Pretoria (Destination) - GPBRCCHARTER02(1100HM1100HM00210425)THE CONVEYANCE OF CHARTER TYPE SERVICES.

NATIONAL ROUTE CODE:

BOARD ROUTE CODE: GPBRCCHARTER02

DESTINATION: To points with a common destination within the boundaries of the Republic of South Africa and back to points within the province of Gauteng.

ORIGIN: From points situated within the Province of Gauteng.

DESCRIPTION: Trips must be between points situated within the Province of Gauteng to points with a common destination within the boundaries of the Republic of South Africa and transporting the same group back to the starting points within the Province of Gauteng.

TIME-TABLE: Pre-arranged trips.

SERVICE CONDITIONS IMPOSED BY GAUTENG PROVINCIAL REGULATORY ENTITY :

1. This operating license is subject to all relevant provisions of the National Land Transport Act 05 of 2009, the National Land Transport Regulations of 2009, the Regulations of Gauteng Public Transport Regulatory Entity of 2011, National Road Traffic Act 93 of 1996, Regulations in terms of the National Road Traffic Act, 1996 and all the by-laws relevant to the local authority within the applicant's area of operation.

2. A valid certificate of fitness (COF) must be submitted to the Gauteng Provincial Regulatory Entity on an annual basis, that is, one year from the date of issue.

3. The vehicle that was approved for the operations shall not be altered without the approval of the Gauteng Provincial Regulatory Entity.

4. The distinguishing mark issued with the operating licence must be displayed on the vehicle at all times in the manner prescribed.

5. This service is for the conveyance of groups of passengers on pre-arranged trips including special events with a chauffer driven vehicle.

6. A "special event" means a cultural, marriage, funerals, religious, sporting (supporters or participants), recreational event, or any entertainment, conference, exhibition or show, which is to occur or be held on a specific day or a number of specific consecutive days at a predetermined venue or venues.

7. The vehicle must be marked in the prescribed manner.

8. In the case of a long distance service the holder must keep in the vehicle a complete passenger list as prescribed, namely, name of passenger, contact person, contact number and address.

9. The authority and conditions contained herein may be reviewed at any time.

NOTE: THESE CONDITIONS MUST BE DISPLAYED WITHIN THE VEHICLE AT ALL TIMES.

7.2.) Current List of Routes

7.2.1.) Charter service

7.2.1.1. Pretoria (Origin), Pretoria (Destination) - GPBRCCHARTER02(1100HM1100HM00210425)THE CONVEYANCE OF CHARTER TYPE SERVICES.

NATIONAL ROUTE CODE:

BOARD ROUTE CODE: GPBRCCHARTER02

DESTINATION: To points with a common destination within the boundaries of the Republic of South Africa and back to points within the province of Gauteng.

ORIGIN: From points situated within the Province of Gauteng.

DESCRIPTION: Trips must be between points situated within the Province of Gauteng to points with a common destination within the boundaries of the Republic of South Africa and transporting the same group back to the starting points within the Province of Gauteng.

TIME-TABLE: Pre-arranged trips.

SERVICE CONDITIONS IMPOSED BY GAUTENG PROVINCIAL REGULATORY ENTITY :

1. This operating license is subject to all relevant provisions of the National Land Transport Act 05 of 2009, the National Land Transport Regulations of 2009, the Regulations of Gauteng Public Transport Regulatory Entity of 2011, National Road Traffic Act 93 of 1996, Regulations in terms of the National Road Traffic Act, 1996 and all the by-laws relevant to the local authority within the applicant's area of operation.

2. A valid certificate of fitness (COF) must be submitted to the Gauteng Provincial Regulatory Entity on an annual basis, that is, one year from the date of issue.

3. The vehicle that was approved for the operations shall not be altered without the approval of the Gauteng Provincial Regulatory Entity.

4. The distinguishing mark issued with the operating licence must be displayed on the vehicle at all times in the manner prescribed.

5. This service is for the conveyance of groups of passengers on pre-arranged trips including special events with a chauffer driven vehicle.

6. A "special event" means a cultural, marriage, funerals, religious, sporting (supporters or participants), recreational event, or any entertainment, conference, exhibition or show, which is to occur or be held on a specific day or a number of specific consecutive days at a predetermined venue or venues.

7. The vehicle must be marked in the prescribed manner.

8. In the case of a long distance service the holder must keep in the vehicle a complete passenger list as prescribed, namely, name of passenger, contact person, contact number and address.

9. The authority and conditions contained herein may be reviewed at any time.

NOTE: THESE CONDITIONS MUST BE DISPLAYED WITHIN THE VEHICLE AT ALL TIMES.

1)	AONPTR1158233	2) Buscor (Pty) Ltd 2000/018878/07	3) P O BOX 1319,	NELSPRUIT, MPUMALANGA, 1200
4)	LGPGP0199016	Additional Authority	5) 1 x 54 (Seating)	
6)			Gazette Number:	NPTR201732 (18 Sep 2017)

7.1.) Proposed List of Routes

#### 7.1.1.) Tourist service

7.1.1.1. Lyttleton Manor (Centurion) (Origin), Lyttleton Manor (Centurion) (Destination) -NPTRBUSCOR010(1205MP1205MP00255551)THE CONVEYANCE OF TOURISTS FROM PLACE OF BUSINESS SITUATED AT 1007 ERGON AVENUE, LYTTELTON (GAUTENG PROVINCE) TO PLACES OF TOURIST INTEREST OR ATTRACTIONS WITHIN THE BOUNDARIES OF THE REPUBLIC OF SOUTH AFRICA AND RETURN.

#### 7.1.2.) Charter service

7.1.2.1 Pretoria (Origin), Pretoria (Destination) - GPBRCCHARTER02(1100HM1100HM00210425)THE CONVEYANCE OF : CHARTER TYPE SERVICES.

# NATIONAL ROUTE CODE:

BOARD ROUTE CODE: GPBRCCHARTER02

DESTINATION: To points with a common destination within the boundaries of the Republic of South Africa and back to points within the province of Gauteng.

ORIGIN: From points situated within the Province of Gauteng.

DESCRIPTION: Trips must be between points situated within the Province of Gauteng to points with a common destination within the boundaries of the Republic of South Africa and transporting the same group back to the starting points within the Province of Gauteng.

TIME-TABLE: Pre-arranged trips.

SERVICE CONDITIONS IMPOSED BY GAUTENG PROVINCIAL REGULATORY ENTITY :

1. This operating license is subject to all relevant provisions of the National Land Transport Act 05 of 2009, the National Land Transport Regulations of 2009, the Regulations of Gauteng Public Transport Regulatory Entity of 2011, National Road Traffic Act 93 of 1996, Regulations in terms of the National Road Traffic Act, 1996 and all the by-laws relevant to the local authority within the applicant's area of operation.

2. A valid certificate of fitness (COF) must be submitted to the Gauteng Provincial Regulatory Entity on an annual basis, that is, one year from the date of issue.

3. The vehicle that was approved for the operations shall not be altered without the approval of the Gauteng Provincial Regulatory Entity.

4. The distinguishing mark issued with the operating licence must be displayed on the vehicle at all times in the manner prescribed.

5. This service is for the conveyance of groups of passengers on pre-arranged trips including special events with a chauffer driven vehicle.

6. A "special event" means a cultural, marriage, funerals, religious, sporting (supporters or participants), recreational event, or any entertainment, conference, exhibition or show, which is to occur or be held on a specific day or a number of specific consecutive days at a predetermined venue or venues.

7. The vehicle must be marked in the prescribed manner.

8. In the case of a long distance service the holder must keep in the vehicle a complete passenger list as prescribed, namely, name of passenger, contact person, contact number and address.

9. The authority and conditions contained herein may be reviewed at any time.

NOTE: THESE CONDITIONS MUST BE DISPLAYED WITHIN THE VEHICLE AT ALL TIMES.

7.2.) Current List of Routes

#### 7.2.1.) Charter service

7.2.1.1. Pretoria (Origin), Pretoria (Destination) - GPBRCCHARTER02(1100HM1100HM00210425)THE CONVEYANCE OF CHARTER TYPE SERVICES.

NATIONAL ROUTE CODE:

BOARD ROUTE CODE: GPBRCCHARTER02

DESTINATION: To points with a common destination within the boundaries of the Republic of South Africa and back to points within the province of Gauteng.

ORIGIN: From points situated within the Province of Gauteng.

DESCRIPTION: Trips must be between points situated within the Province of Gauteng to points with a common destination within the boundaries of the Republic of South Africa and transporting the same group back to the starting points within the Province of Gauteng.

TIME-TABLE: Pre-arranged trips.

SERVICE CONDITIONS IMPOSED BY GAUTENG PROVINCIAL REGULATORY ENTITY :

1. This operating license is subject to all relevant provisions of the National Land Transport Act 05 of 2009, the National Land Transport Regulations of 2009, the Regulations of Gauteng Public Transport Regulatory Entity of 2011, National Road Traffic Act 93 of 1996, Regulations in terms of the National Road Traffic Act, 1996 and all the by-laws relevant to the local authority within the applicant's area of operation.

2. A valid certificate of fitness (COF) must be submitted to the Gauteng Provincial Regulatory Entity on an annual basis, that is, one year from the date of issue.

3. The vehicle that was approved for the operations shall not be altered without the approval of the Gauteng Provincial Regulatory Entity.

4. The distinguishing mark issued with the operating licence must be displayed on the vehicle at all times in the manner prescribed.

5. This service is for the conveyance of groups of passengers on pre-arranged trips including special events with a

22

chauffer driven vehicle.

6. A "special event" means a cultural, marriage, funerals, religious, sporting (supporters or participants), recreational event, or any entertainment, conference, exhibition or show, which is to occur or be held on a specific day or a number of specific consecutive days at a predetermined venue or venues.

7. The vehicle must be marked in the prescribed manner.

8. In the case of a long distance service the holder must keep in the vehicle a complete passenger list as prescribed,

namely, name of passenger, contact person, contact number and address.

9. The authority and conditions contained herein may be reviewed at any time.

NOTE: THESE CONDITIONS MUST BE DISPLAYED WITHIN THE VEHICLE AT ALL TIMES.

 1) AONPTR1158235 2) Buscor (Pty) Ltd 2000/018878/07
 3) P O BOX 1319, NELSPRUIT, MPUMALANGA, 1200

 4) LGPGP0196348 Additional Authority
 5) 1 x 54 (Seating)

 6)
 Gazette Number: NPTR201732 (18 Sep 2017)

#### 7.1.) Proposed List of Routes

7.1.1.) Tourist service

7.1.1.1. Lyttleton Manor (Centurion) (Origin), Lyttleton Manor (Centurion) (Destination) -

NPTRBUSCOR011(1205MP1205MP00255572)THE CONVEYANCE OF TOURISTS FROM PLACE OF BUSINESS SITUATED AT 1007 ERGON AVENUE, LYTTELTON (GAUTENG PROVINCE) TO PLACES OF TOURIST INTEREST OR ATTRACTIONS WITHIN THE BOUNDARIES OF THE REPUBLIC OF SOUTH AFRICA AND RETURN.

- 7.1.2.) Charter service
- 7.1.2.1. Pretoria (Origin), Pretoria (Destination) GPBRCCHARTER02(1100HM1100HM00210425)THE CONVEYANCE OF : CHARTER TYPE SERVICES.
  - NATIONAL ROUTE CODE:

BOARD ROUTE CODE:GPBRCCHARTER02

DESTINATION: To points with a common destination within the boundaries of the Republic of South Africa and back to points within the province of Gauteng.

ORIGIN: From points situated within the Province of Gauteng.

DESCRIPTION: Trips must be between points situated within the Province of Gauteng to points with a common destination within the boundaries of the Republic of South Africa and transporting the same group back to the starting points within the Province of Gauteng.

TIME-TABLE: Pre-arranged trips.

SERVICE CONDITIONS IMPOSED BY GAUTENG PROVINCIAL REGULATORY ENTITY :

1. This operating license is subject to all relevant provisions of the National Land Transport Act 05 of 2009, the National Land Transport Regulations of 2009, the Regulations of Gauteng Public Transport Regulatory Entity of 2011, National Road Traffic Act 93 of 1996, Regulations in terms of the National Road Traffic Act, 1996 and all the by-laws relevant to the local authority within the applicant's area of operation.

2. A valid certificate of fitness (COF) must be submitted to the Gauteng Provincial Regulatory Entity on an annual basis, that is, one year from the date of issue.

3. The vehicle that was approved for the operations shall not be altered without the approval of the Gauteng Provincial Regulatory Entity.

4. The distinguishing mark issued with the operating licence must be displayed on the vehicle at all times in the manner prescribed.

5. This service is for the conveyance of groups of passengers on pre-arranged trips including special events with a chauffer driven vehicle.

6. A "special event" means a cultural, marriage, funerals, religious, sporting (supporters or participants), recreational event, or any entertainment, conference, exhibition or show, which is to occur or be held on a specific day or a number of specific consecutive days at a predetermined venue or venues.

7. The vehicle must be marked in the prescribed manner.

8. In the case of a long distance service the holder must keep in the vehicle a complete passenger list as prescribed, namely, name of passenger, contact person, contact number and address.

9. The authority and conditions contained herein may be reviewed at any time.

NOTE: THESE CONDITIONS MUST BE DISPLAYED WITHIN THE VEHICLE AT ALL TIMES.

#### 7.2.) Current List of Routes

7.2.1.) Charter service

7.2.1.1. Pretoria (Origin), Pretoria (Destination) - GPBRCCHARTER02(1100HM1100HM00210425)THE CONVEYANCE OF : CHARTER TYPE SERVICES.

NATIONAL ROUTE CODE:

BOARD ROUTE CODE: GPBRCCHARTER02

DESTINATION: To points with a common destination within the boundaries of the Republic of South Africa and back to points within the province of Gauteng.

ORIGIN: From points situated within the Province of Gauteng.

DESCRIPTION: Trips must be between points situated within the Province of Gauteng to points with a common destination within the boundaries of the Republic of South Africa and transporting the same group back to the starting points within the Province of Gauteng.

TIME-TABLE: Pre-arranged trips.

SERVICE CONDITIONS IMPOSED BY GAUTENG PROVINCIAL REGULATORY ENTITY :

1. This operating license is subject to all relevant provisions of the National Land Transport Act 05 of 2009, the National Land Transport Regulations of 2009, the Regulations of Gauteng Public Transport Regulatory Entity of 2011, National Road Traffic Act 93 of 1996, Regulations in terms of the National Road Traffic Act, 1996 and all the by-laws relevant to the local authority within the applicant's area of operation.

2. A valid certificate of fitness (COF) must be submitted to the Gauteng Provincial Regulatory Entity on an annual basis, that is, one year from the date of issue.

3. The vehicle that was approved for the operations shall not be altered without the approval of the Gauteng Provincial Regulatory Entity.

4. The distinguishing mark issued with the operating licence must be displayed on the vehicle at all times in the manner prescribed.

5. This service is for the conveyance of groups of passengers on pre-arranged trips including special events with a chauffer driven vehicle.

6. A "special event" means a cultural, marriage, funerals, religious, sporting (supporters or participants), recreational event, or any entertainment, conference, exhibition or show, which is to occur or be held on a specific day or a number of specific consecutive days at a predetermined venue or venues.

5) 1 x 49 (Seating)

3) P O BOX 1319, NELSPRUIT, MPUMALANGA, 1200

Gazette Number: NPTR201732 (18 Sep 2017)

7. The vehicle must be marked in the prescribed manner.

8. In the case of a long distance service the holder must keep in the vehicle a complete passenger list as prescribed, namely, name of passenger, contact person, contact number and address.

9. The authority and conditions contained herein may be reviewed at any time.

NOTE: THESE CONDITIONS MUST BE DISPLAYED WITHIN THE VEHICLE AT ALL TIMES.

- 1) AONPTR1158236 2) Buscor (Pty) Ltd 2000/018878/07
- 4) LGPGP01118705 Additional Authority

6)

7.1.) Proposed List of Routes

7.1.1.) Tourist service

7.1.1.1. Lyttleton Manor (Centurion) (Origin), Lyttleton Manor (Centurion) (Destination) -NPTRBUSCOR012(1205MP1205MP00255576)THE CONVEYANCE OF TOURISTS FROM PLACE OF BUSINESS SITUATED AT 1007 ERGON AVENUE, LYTTELTON (GAUTENG PROVINCE) TO PLACES OF TOURIST INTEREST OR ATTRACTIONS WITHIN THE BOUNDARIES OF THE REPUBLIC OF SOUTH AFRICA AND RETURN.

7.1.2.) Charter service

7.1.2.1. Pretoria (Origin), Pretoria (Destination) - GPBRCCHARTER02(1100HM1100HM00210425)THE CONVEYANCE OF CHARTER TYPE SERVICES.

NATIONAL ROUTE CODE:

BOARD ROUTE CODE: GPBRCCHARTER02

DESTINATION: To points with a common destination within the boundaries of the Republic of South Africa and back to points within the province of Gauteng.

ORIGIN: From points situated within the Province of Gauteng.

DESCRIPTION: Trips must be between points situated within the Province of Gauteng to points with a common destination within the boundaries of the Republic of South Africa and transporting the same group back to the starting points within the Province of Gauteng.

TIME-TABLE: Pre-arranged trips.

SERVICE CONDITIONS IMPOSED BY GAUTENG PROVINCIAL REGULATORY ENTITY :

1. This operating license is subject to all relevant provisions of the National Land Transport Act 05 of 2009, the National Land Transport Regulations of 2009, the Regulations of Gauteng Public Transport Regulatory Entity of 2011, National Road Traffic Act 93 of 1996, Regulations in terms of the National Road Traffic Act, 1996 and all the by-laws relevant to the local authority within the applicant's area of operation.

2. A valid certificate of fitness (COF) must be submitted to the Gauteng Provincial Regulatory Entity on an annual basis, that is, one year from the date of issue.

3. The vehicle that was approved for the operations shall not be altered without the approval of the Gauteng Provincial Regulatory Entity.

4. The distinguishing mark issued with the operating licence must be displayed on the vehicle at all times in the manner prescribed.

5. This service is for the conveyance of groups of passengers on pre-arranged trips including special events with a chauffer driven vehicle.

6. A "special event" means a cultural, marriage, funerals, religious, sporting (supporters or participants), recreational event, or any entertainment, conference, exhibition or show, which is to occur or be held on a specific day or a number of specific consecutive days at a predetermined venue or venues.

7. The vehicle must be marked in the prescribed manner.

8. In the case of a long distance service the holder must keep in the vehicle a complete passenger list as prescribed,

namely, name of passenger, contact person, contact number and address.

9. The authority and conditions contained herein may be reviewed at any time.

NOTE: THESE CONDITIONS MUST BE DISPLAYED WITHIN THE VEHICLE AT ALL TIMES.

#### 7.2.) Current List of Routes

#### 7.2.1.) Charter service

- 7.2.1.1. Pretoria (Origin), Pretoria (Destination) GPBRCCHARTER02(1100HM1100HM00210425)THE CONVEYANCE OF CHARTER TYPE SERVICES.
  - NATIONAL ROUTE CODE:

BOARD ROUTE CODE:GPBRCCHARTER02

DESTINATION: To points with a common destination within the boundaries of the Republic of South Africa and back to points within the province of Gauteng.

ORIGIN: From points situated within the Province of Gauteng.

DESCRIPTION: Trips must be between points situated within the Province of Gauteng to points with a common destination within the boundaries of the Republic of South Africa and transporting the same group back to the starting points within the Province of Gauteng.

TIME-TABLE: Pre-arranged trips.

SERVICE CONDITIONS IMPOSED BY GAUTENG PROVINCIAL REGULATORY ENTITY :

1. This operating license is subject to all relevant provisions of the National Land Transport Act 05 of 2009, the National Land Transport Regulations of 2009, the Regulations of Gauteng Public Transport Regulatory Entity of 2011, National Road Traffic Act 93 of 1996, Regulations in terms of the National Road Traffic Act, 1996 and all the by-laws relevant to the local authority within the applicant's area of operation.

2. A valid certificate of fitness (COF) must be submitted to the Gauteng Provincial Regulatory Entity on an annual basis, that is, one year from the date of issue.

3. The vehicle that was approved for the operations shall not be altered without the approval of the Gauteng Provincial Regulatory Entity.

4. The distinguishing mark issued with the operating licence must be displayed on the vehicle at all times in the manner prescribed.

5. This service is for the conveyance of groups of passengers on pre-arranged trips including special events with a chauffer driven vehicle.

6. A "special event" means a cultural, marriage, funerals, religious, sporting (supporters or participants), recreational event, or any entertainment, conference, exhibition or show, which is to occur or be held on a specific day or a number of specific consecutive days at a predetermined venue or venues.

7. The vehicle must be marked in the prescribed manner.

8. In the case of a long distance service the holder must keep in the vehicle a complete passenger list as prescribed, namely, name of passenger, contact person, contact number and address.

The authority and conditions contained herein may be reviewed at any time.

NOTE: THESE CONDITIONS MUST BE DISPLAYED WITHIN THE VEHICLE AT ALL TIMES.

1) AONPTR1158237 2) Buscor (Pty) Ltd 2000/018878/07	3) P O BOX 1319, NELSPRUIT, MPUMALANGA, 1200
4) LGPGP01118704 Additional Authority	5) 1 x 29 (Seating)
6)	Gazette Number: NPTR201732 (18 Sep 2017)

7.1.) Proposed List of Routes

7.1.1.) Tourist service

- 7.1.1.1. Lyttleton Manor (Centurion) (Origin), Lyttleton Manor (Centurion) (Destination) -NPTRBUSCOR013(1205MP1205MP00255579)THE CONVEYANCE OF TOURISTS FROM PLACE OF BUSINESS SITUATED AT 1007 ERGON AVENUE, LYTTELTON (GAUTENG PROVINCE) TO PLACES OF TOURIST INTEREST OR ATTRACTIONS WITHIN THE BOUNDARIES OF THE REPUBLIC OF SOUTH AFRICA AND RETURN.
- 7.1.2.) Charter service

7.1.2.1. Pretoria (Origin), Pretoria (Destination) - GPBRCCHARTER02(1100HM1100HM00210425)THE CONVEYANCE OF CHARTER TYPE SERVICES.

NATIONAL ROUTE CODE:

BOARD ROUTE CODE: GPBRCCHARTER02

DESTINATION: To points with a common destination within the boundaries of the Republic of South Africa and back to points within the province of Gauteng.

ORIGIN: From points situated within the Province of Gauteng.

DESCRIPTION: Trips must be between points situated within the Province of Gauteng to points with a common destination within the boundaries of the Republic of South Africa and transporting the same group back to the starting points within the Province of Gauteng.

TIME-TABLE: Pre-arranged trips.

SERVICE CONDITIONS IMPOSED BY GAUTENG PROVINCIAL REGULATORY ENTITY :

1. This operating license is subject to all relevant provisions of the National Land Transport Act 05 of 2009, the National Land Transport Regulations of 2009, the Regulations of Gauteng Public Transport Regulatory Entity of 2011, National Road Traffic Act 93 of 1996, Regulations in terms of the National Road Traffic Act, 1996 and all the by-laws relevant to the local authority within the applicant's area of operation.

2. A valid certificate of fitness (COF) must be submitted to the Gauteng Provincial Regulatory Entity on an annual basis, that is, one year from the date of issue.

3. The vehicle that was approved for the operations shall not be altered without the approval of the Gauteng Provincial Regulatory Entity.

4. The distinguishing mark issued with the operating licence must be displayed on the vehicle at all times in the manner prescribed.

5. This service is for the conveyance of groups of passengers on pre-arranged trips including special events with a chauffer driven vehicle.

6. A "special event" means a cultural, marriage, funerals, religious, sporting (supporters or participants), recreational event, or any entertainment, conference, exhibition or show, which is to occur or be held on a specific day or a number of specific consecutive days at a predetermined venue or venues.

7. The vehicle must be marked in the prescribed manner.

8. In the case of a long distance service the holder must keep in the vehicle a complete passenger list as prescribed, namely, name of passenger, contact person, contact number and address.

9. The authority and conditions contained herein may be reviewed at any time.

NOTE: THESE CONDITIONS MUST BE DISPLAYED WITHIN THE VEHICLE AT ALL TIMES.

7.2.) Current List of Routes

7.2.1.) Charter service

7.2.1.1. Pretoria (Origin), Pretoria (Destination) - GPBRCCHARTER02(1100HM1100HM00210425)THE CONVEYANCE OF CHARTER TYPE SERVICES.

NATIONAL ROUTE CODE:

BOARD ROUTE CODE: GPBRCCHARTER02

DESTINATION: To points with a common destination within the boundaries of the Republic of South Africa and back to points within the province of Gauteng.

ORIGIN: From points situated within the Province of Gauteng.

DESCRIPTION: Trips must be between points situated within the Province of Gauteng to points with a common destination within the boundaries of the Republic of South Africa and transporting the same group back to the starting points within the Province of Gauteng.

TIME-TABLE: Pre-arranged trips.

SERVICE CONDITIONS IMPOSED BY GAUTENG PROVINCIAL REGULATORY ENTITY :

1. This operating license is subject to all relevant provisions of the National Land Transport Act 05 of 2009, the National Land Transport Regulations of 2009, the Regulations of Gauteng Public Transport Regulatory Entity of 2011, National Road Traffic Act 93 of 1996, Regulations in terms of the National Road Traffic Act, 1996 and all the by-laws relevant to the local authority within the applicant's area of operation.

2. A valid certificate of fitness (COF) must be submitted to the Gauteng Provincial Regulatory Entity on an annual basis, that is, one year from the date of issue.

3. The vehicle that was approved for the operations shall not be altered without the approval of the Gauteng Provincial Regulatory Entity.

4. The distinguishing mark issued with the operating licence must be displayed on the vehicle at all times in the manner prescribed.

5. This service is for the conveyance of groups of passengers on pre-arranged trips including special events with a chauffer driven vehicle.

6. A "special event" means a cultural, marriage, funerals, religious, sporting (supporters or participants), recreational event, or any entertainment, conference, exhibition or show, which is to occur or be held on a specific day or a number of specific consecutive days at a predetermined venue or venues.

5) 1 x 33 (Seating)

3) P O BOX 1319, NELSPRUIT, MPUMALANGA, 1200

Gazette Number: NPTR201732 (18 Sep 2017)

7. The vehicle must be marked in the prescribed manner.

8. In the case of a long distance service the holder must keep in the vehicle a complete passenger list as prescribed, namely, name of passenger, contact person, contact number and address.

The authority and conditions contained herein may be reviewed at any time.

NOTE: THESE CONDITIONS MUST BE DISPLAYED WITHIN THE VEHICLE AT ALL TIMES.

<ol> <li>AONPTR1158238</li> </ol>	2)	Buscor (P	tv) Ltd	2000/018878/07

4) LGPGP0176060 Additional Authority

6)

7.1.) Proposed List of Routes

7.1.1.) Tourist service

7.1.1.1. Lyttleton Manor (Centurion) (Origin), Lyttleton Manor (Centurion) (Destination) -

NPTRBUSCOR015(1205MP1205MP00255580)THE CONVEYANCE OF TOURISTS FROM PLACE OF BUSINESS SITUATED AT 1007 ERGON AVENUE, LYTTELTON (GAUTENG PROVINCE) TO PLACES OF TOURIST INTEREST OR ATTRACTIONS WITHIN THE BOUNDARIES OF THE REPUBLIC OF SOUTH AFRICA AND RETURN.

#### 7.1.2.) Charter service

7.1.2.1: Area of Operation - The conveyance : Charter type service.

National Route code:

Board route code: Destination: To points with a common destination within the boundaries of the Republic of South Africa and back to points within the province of Gauteng.

Origin: From points situated within the Province of Gauteng.

Description: Trips must be between points situated within the Province of Gauteng to points with a common destination within the boundaries of the Republic of South Africa and transporting the same group back to the starting points within the Province of Gauteng.

Time Tables: Pre-arranged trips.

Service conditions imposed by the :

1. This operating license is subject to all relevant provisions of the National Land Transport Act 05 of 2009, the National Land Transport Regulations of 2009, the Regulations of Gauteng Public Transport Regulatory Entity of 2011, National Road Traffic Act 93 of 1996, Regulations in terms of the National Road Traffic Act, 1996 and all the by-laws relevant to the local authority within the applicant's area of operation.

2. A valid certificate of fitness (COF) must be submitted to the Gauteng Provincial Regulatory Entity on an annual basis, that is, one year from the date of issue.

3. The vehicle that was approved for the operations shall not be altered without the approval of the Gauteng Provincial Regulatory Entity.

4. The distinguishing mark issued with the operating licence must be displayed on the vehicle at all times in the manner prescribed.

5. This service is for the conveyance of groups of passengers on pre-arranged trips including special events with a chauffer driven vehicle.

6. A "special event" means a cultural, marriage, funerals, religious, sporting (supporters or participants), recreational event, or any entertainment, conference, exhibition or show, which is to occur or be held on a specific day or a number of specific consecutive days at a predetermined venue or venues.

7. The vehicle must be marked in the prescribed manner.

8. In the case of a long distance service the holder must keep in the vehicle a complete passenger list as prescribed,

namely, name of passenger, contact person, contact number and address.

9. The authority and conditions contained herein may be reviewed at any time.

NOTE: THESE CONDITIONS MUST BE DISPLAYED WITHIN THE VEHICLE AT ALL TIMES.

- GPBRCCHARTER(12059J12059J00204008)The conveyance : Charter type service.

National Route code:

Board route code:

Destination: To points with a common destination within the boundaries of the Republic of South Africa and back to points within the province of Gauteng.

Origin: From points situated within the Province of Gauteng.

Description: Trips must be between points situated within the Province of Gauteng to points with a common destination within the boundaries of the Republic of South Africa and transporting the same group back to the starting points within the Province of Gauteng.

Time Tables: Pre-arranged trips.

Service conditions imposed by the :

1. This operating license is subject to all relevant provisions of the National Land Transport Act 05 of 2009, the National Land Transport Regulations of 2009, the Regulations of Gauteng Public Transport Regulatory Entity of 2011, National Road Traffic Act 93 of 1996, Regulations in terms of the National Road Traffic Act, 1996 and all the by-laws relevant to the local authority within the applicant's area of operation.

2. A valid certificate of fitness (COF) must be submitted to the Gauteng Provincial Regulatory Entity on an annual basis, that is, one year from the date of issue.

3. The vehicle that was approved for the operations shall not be altered without the approval of the Gauteng Provincial Regulatory Entity.

4. The distinguishing mark issued with the operating licence must be displayed on the vehicle at all times in the manner prescribed.

5. This service is for the conveyance of groups of passengers on pre-arranged trips including special events with a chauffer driven vehicle.

6. A "special event" means a cultural, marriage, funerals, religious, sporting (supporters or participants), recreational event, or any entertainment, conference, exhibition or show, which is to occur or be held on a specific day or a number of specific consecutive days at a predetermined venue or venues.

7. The vehicle must be marked in the prescribed manner.

8. In the case of a long distance service the holder must keep in the vehicle a complete passenger list as prescribed, namely, name of passenger, contact person, contact number and address.

9. The authority and conditions contained herein may be reviewed at any time.

NOTE: THESE CONDITIONS MUST BE DISPLAYED WITHIN THE VEHICLE AT ALL TIMES.

7.2.) Current List of Routes

7.2.1.) Charter service

7.2.1.1. Area of Operation - The conveyance : Charter type service.

National Route code:

Board route code:

Destination: To points with a common destination within the boundaries of the Republic of South Africa and back to points within the province of Gauteng.

Origin: From points situated within the Province of Gauteng.

Description: Trips must be between points situated within the Province of Gauteng to points with a common destination within the boundaries of the Republic of South Africa and transporting the same group back to the starting points within the Province of Gauteng.

Time Tables: Pre-arranged trips.

Service conditions imposed by the :

1. This operating license is subject to all relevant provisions of the National Land Transport Act 05 of 2009, the National Land Transport Regulations of 2009, the Regulations of Gauteng Public Transport Regulatory Entity of 2011, National Road Traffic Act 93 of 1996, Regulations in terms of the National Road Traffic Act, 1996 and all the by-laws relevant to the local authority within the applicant's area of operation.

2. A valid certificate of fitness (COF) must be submitted to the Gauteng Provincial Regulatory Entity on an annual basis, that is, one year from the date of issue.

3. The vehicle that was approved for the operations shall not be altered without the approval of the Gauteng Provincial Regulatory Entity.

4. The distinguishing mark issued with the operating licence must be displayed on the vehicle at all times in the manner prescribed.

5. This service is for the conveyance of groups of passengers on pre-arranged trips including special events with a chauffer driven vehicle.

6. A "special event" means a cultural, marriage, funerals, religious, sporting (supporters or participants), recreational event, or any entertainment, conference, exhibition or show, which is to occur or be held on a specific day or a number of specific consecutive days at a predetermined venue or venues.

7. The vehicle must be marked in the prescribed manner.

8. In the case of a long distance service the holder must keep in the vehicle a complete passenger list as prescribed, namely, name of passenger, contact person, contact number and address.

9. The authority and conditions contained herein may be reviewed at any time.

NOTE: THESE CONDITIONS MUST BE DISPLAYED WITHIN THE VEHICLE AT ALL TIMES.

- GPBRCCHARTER(12059J12059J00204008)The conveyance : Charter type service.

National Route code:

Board route code:

Destination: To points with a common destination within the boundaries of the Republic of South Africa and back to points within the province of Gauteng.

Origin: From points situated within the Province of Gauteng.

Description: Trips must be between points situated within the Province of Gauteng to points with a common destination within the boundaries of the Republic of South Africa and transporting the same group back to the starting points within the Province of Gauteng.

Time Tables: Pre-arranged trips.

Service conditions imposed by the :

1. This operating license is subject to all relevant provisions of the National Land Transport Act 05 of 2009, the National Land Transport Regulations of 2009, the Regulations of Gauteng Public Transport Regulatory Entity of 2011, National Road Traffic Act 93 of 1996, Regulations in terms of the National Road Traffic Act, 1996 and all the by-laws relevant to the local authority within the applicant's area of operation.

2. A valid certificate of fitness (COF) must be submitted to the Gauteng Provincial Regulatory Entity on an annual basis, that is, one year from the date of issue.

3. The vehicle that was approved for the operations shall not be altered without the approval of the Gauteng Provincial Regulatory Entity.

4. The distinguishing mark issued with the operating licence must be displayed on the vehicle at all times in the manner prescribed.

5. This service is for the conveyance of groups of passengers on pre-arranged trips including special events with a chauffer driven vehicle.

6. A "special event" means a cultural, marriage, funerals, religious, sporting (supporters or participants), recreational event, or any entertainment, conference, exhibition or show, which is to occur or be held on a specific day or a number of specific consecutive days at a predetermined venue or venues.

7. The vehicle must be marked in the prescribed manner.

8. In the case of a long distance service the holder must keep in the vehicle a complete passenger list as prescribed, namely, name of passenger, contact person, contact number and address.

9. The authority and conditions contained herein may be reviewed at any time.

NOTE: THESE CONDITIONS MUST BE DISPLAYED WITHIN THE VEHICLE AT ALL TIMES.

AONPTR1158239 2) Buscor (Pty) Ltd 2000/018878/07
 4) LGPGP0199015 Additional Authority

3) P O BOX 1319, NELSPRUIT, MPUMALANGA, 1200 5) 1 x 33 (Seating) 6) Gazette Number: NPTR201732 (18 Sep 2017)

#### 7.1.) Proposed List of Routes

- 7.1.1.) Tourist service
- 7.1.1.1. Lyttleton Manor (Centurion) (Origin), Lyttleton Manor (Centurion) (Destination) -NPTRBUSCOR018(1205MP1205MP00255581)THE CONVEYANCE OF TOURISTS FROM PLACE OF BUSINESS SITUATED AT 1007 ERGON AVENUE, LYTTELTON (GAUTENG PROVINCE) TO PLACES OF TOURIST INTEREST OR ATTRACTIONS WITHIN THE BOUNDARIES OF THE REPUBLIC OF SOUTH AFRICA AND RETURN.
- 7.1.2.) Charter service
- 7.1.2.1. Pretoria (Origin), Pretoria (Destination) GPBRCCHARTER02(1100HM1100HM00210425)THE CONVEYANCE OF : CHARTER TYPE SERVICES.
  - NATIONAL ROUTE CODE:

BOARD ROUTE CODE: GPBRCCHARTER02

DESTINATION: To points with a common destination within the boundaries of the Republic of South Africa and back to points within the province of Gauteng.

ORIGIN: From points situated within the Province of Gauteng.

DESCRIPTION: Trips must be between points situated within the Province of Gauteng to points with a common destination within the boundaries of the Republic of South Africa and transporting the same group back to the starting points within the Province of Gauteng.

TIME-TABLE: Pre-arranged trips.

SERVICE CONDITIONS IMPOSED BY GAUTENG PROVINCIAL REGULATORY ENTITY :

1. This operating license is subject to all relevant provisions of the National Land Transport Act 05 of 2009, the National Land Transport Regulations of 2009, the Regulations of Gauteng Public Transport Regulatory Entity of 2011, National Road Traffic Act 93 of 1996, Regulations in terms of the National Road Traffic Act, 1996 and all the by-laws relevant to the local authority within the applicant's area of operation.

2. A valid certificate of fitness (COF) must be submitted to the Gauteng Provincial Regulatory Entity on an annual basis, that is, one year from the date of issue.

3. The vehicle that was approved for the operations shall not be altered without the approval of the Gauteng Provincial Regulatory Entity.

4. The distinguishing mark issued with the operating licence must be displayed on the vehicle at all times in the manner prescribed.

5. This service is for the conveyance of groups of passengers on pre-arranged trips including special events with a chauffer driven vehicle.

6. A "special event" means a cultural, marriage, funerals, religious, sporting (supporters or participants), recreational event, or any entertainment, conference, exhibition or show, which is to occur or be held on a specific day or a number of specific consecutive days at a predetermined venue or venues.

7. The vehicle must be marked in the prescribed manner.

8. In the case of a long distance service the holder must keep in the vehicle a complete passenger list as prescribed,

namely, name of passenger, contact person, contact number and address.

9. The authority and conditions contained herein may be reviewed at any time.

NOTE: THESE CONDITIONS MUST BE DISPLAYED WITHIN THE VEHICLE AT ALL TIMES.

7.2.) Current List of Routes

#### 7.2.1.) Charter service

7.2.1.1. Pretoria (Origin), Pretoria (Destination) - GPBRCCHARTER02(1100HM1100HM00210425)THE CONVEYANCE OF CHARTER TYPE SERVICES.

NATIONAL ROUTE CODE:

BOARD ROUTE CODE: GPBRCCHARTER02

DESTINATION: To points with a common destination within the boundaries of the Republic of South Africa and back to points within the province of Gauteng.

ORIGIN: From points situated within the Province of Gauteng.

DESCRIPTION: Trips must be between points situated within the Province of Gauteng to points with a common destination within the boundaries of the Republic of South Africa and transporting the same group back to the starting points within the Province of Gauteng.

TIME-TABLE: Pre-arranged trips.

SERVICE CONDITIONS IMPOSED BY GAUTENG PROVINCIAL REGULATORY ENTITY :

1. This operating license is subject to all relevant provisions of the National Land Transport Act 05 of 2009, the National Land Transport Regulations of 2009, the Regulations of Gauteng Public Transport Regulatory Entity of 2011, National Road Traffic Act 93 of 1996, Regulations in terms of the National Road Traffic Act, 1996 and all the by-laws relevant to the local authority within the applicant's area of operation.

2. A valid certificate of fitness (COF) must be submitted to the Gauteng Provincial Regulatory Entity on an annual basis, that is, one year from the date of issue.

3. The vehicle that was approved for the operations shall not be altered without the approval of the Gauteng Provincial Regulatory Entity.

4. The distinguishing mark issued with the operating licence must be displayed on the vehicle at all times in the manner prescribed.

5. This service is for the conveyance of groups of passengers on pre-arranged trips including special events with a chauffer driven vehicle.

6. A "special event" means a cultural, marriage, funerals, religious, sporting (supporters or participants), recreational event, or any entertainment, conference, exhibition or show, which is to occur or be held on a specific day or a number of specific consecutive days at a predetermined venue or venues.

7. The vehicle must be marked in the prescribed manner.

8. In the case of a long distance service the holder must keep in the vehicle a complete passenger list as prescribed, namely, name of passenger, contact person, contact number and address.

9. The authority and conditions contained herein may be reviewed at any time.

NOTE: THESE CONDITIONS MUST BE DISPLAYED WITHIN THE VEHICLE AT ALL TIMES.

1) AONPTR115827	1 2) BRIAN LAWRENCE GOUGH PALMER 4608235035082	R 3) P.O. BOX 2645	, PINEGOWRIE, 2123
4) not available 6)	New OL	5) 1 x 6 (Seating) Gazette Number:	NPTR201732 (18 Sep 2017)
7.1.) Proposed List 7.1.1.) Tourist servi			
RTUIYOU( Blairgowrie	Sandton / Rosebank) (Origin), Randburg (S 1205HG1205HG00258976)The conveyance , Randburg to places of tourist interest or tou ga Province and return.	of tourists from the p	place of business situated at 23 Susman Ave,
1) AONPTR115831	6 2) THOMSONS INDABA SAFARIS KZN (PTY) LTD 2003/013929/09	3) P O BOX 294, H	ILUHLUWE, HLUHLUWE, 3960
4) not available 6)	New OL	5) 1 x 10 (Seating) Gazette Number:	NPTR201732 (18 Sep 2017)
7.1.) Proposed List 7.1.1.) Tourist servi			
TOURISTS HLUHLUW	tro (Origin), Durban Metro (Destination) - TIS FROM PLACE OF BUSINESS SITUATED E(KWAZULU NATAL) TO PLACES OF TOU IES OF THE REPUBLIC OF SOUTH AFRIC	AT PORTION 7, MSI JRIST INTEREST OF	NENE ESTATE, D553,
1) AONPTR115831	7 2) THOMSONS INDABA SAFARIS KZN (PTY) LTD 2003/013929/09	3) P O BOX 294, H	ILUHLUWE, HLUHLUWE, 3960
4) not available 6)	New OL	5) 1 x 10 (Seating) Gazette Number:	NPTR201732 (18 Sep 2017)
7.1.) Proposed List 7.1.1.) Tourist servi			
TOURISTS HLUHLUW	tro (Origin), Durban Metro (Destination) - MI FROM PLACE OF BUSINESS SITUATED E(KWAZULU NATAL) TO PLACES OF TOU IES OF THE REPUBLIC OF SOUTH AFRIC	AT PORTION 7, MSI JRIST INTEREST OF	NENE ESTATE, D553,
1) AONPTR1158318	8 2) THOMSONS INDABA SAFARIS KZN (PTY) LTD 2003/013929/09	3) P O BOX 294, H	ILUHLUWE, HLUHLUWE, 3960
4) not available 6)	New OL	5) 1 x 10 (Seating) Gazette Number:	NPTR201732 (18 Sep 2017)
7.1.) Proposed List ( 7.1.1.) Tourist servi			
	tro (Origin), Durban Metro (Destination) - PF FROM PLACE OF BUSINESS SITUATED		
		,	30

# HLUHLUWE(KWAZULU NATAL) TO PLACES OF TOURIST INTEREST OR ATTRACTIONS WITHIN THE BOUNDARIES OF THE REPUBLIC OF SOUTH AFRICA AND RETURN.

1) AONPTR115831	19 2) THOMSONS INDABA SAFARIS KZN (PTY) LTD 2003/013929/09	3) P O BOX 294, H	HLUHLUWE, HLUHLUWE, 3960
4) not available	NewOL	5) 1 x 10 (Seating)	)
6)		Gazette Number:	NPTR201732 (18 Sep 2017)
7.1.) Proposed List 7.1.1.) Tourist serv			
7.1.1.1. Durban Me	etro (Origin), Durban Metro (Destination) - TIS	S005(11004R11004F	R00258962)THE CONVEYANCE OF
HLUHLUW	S FROM PLACE OF BUSINESS SITUATED VE(KWAZULU NATAL) TO PLACES OF TOU RIES OF THE REPUBLIC OF SOUTH AFRIC	<b>JRIST INTEREST OF</b>	
1) AONPTR115832	20 2) THOMSONS INDABA SAFARIS KZN (PTY) LTD 2003/013929/09	3) P O BOX 294, H	HLUHLUWE, HLUHLUWE, 3960
4) not available	New OL	5) 1 x 10 (Seating)	)
6)		Gazette Number:	NPTR201732 (18 Sep 2017)
7.1.) Proposed List	of Routes		
7.1.1.) Tourist serv	vice		
TOURISTS	etro (Origin), Durban Metro (Destination) - EE S FROM PLACE OF BUSINESS SITUATED VE(KWAZULU NATAL) TO PLACES OF TOU RIES OF THE REPUBLIC OF SOUTH AFRIC	AT PORTION 7, MSI IRIST INTEREST OF	NENE ESTATE, D553,
1) AONPTR115832	23 2) GLENN ROBIN WARE BABB	3) PO BOX 315, M	UIZENBERG, CAPE TOWN, 7950
	4306045054084 New OL	E) 1 x 4 (Cooting)	
<ol> <li>not available</li> <li>6)</li> </ol>	New OL	5) 1 x 4 (Seating) Gazette Number:	NPTR201732 (18 Sep 2017)
7.1.) Proposed List 7.1.1.) Tourist serv 7.1.1.1. Muizopher		a (Hillotor ( Schooply)	really (Destination)
ASEWPLC place of bu	of (Inistal / Schapphan) (Origin), Muzeriber DIU(1200LX1200LX00257614)The conveyand usiness situated at No.1 Penrose Road, Muiz s of RSA and return along the same route.	ce of tourists from pic	k up points within a radius of 35km from
1) AONPTR115832	24 2) MOZEE TRANSPORT CC	3) P.O BOX 9432, 1617	KEMPTON GATE, EKURHULENI,
4) not available	2006/191732/23 New OL	5) 1 x 4 (Seating)	
6)		Gazette Number:	NPTR201732 (18 Sep 2017)
7.1.) Proposed List 7.1.1.) Tourist serv			
tourism30(	ourg Other (Johannesburg South) (Origin), Jo 12059J12059J00258498)The conveyance of tourist attractions within the boundaries of RS	f tourists from pick up	
	0 2) RILANCO SA (PTY) LTD 2013/043800		
<ol> <li>not available</li> <li>6)</li> </ol>	New OL	5) 1 x 53 (Seating) Gazette Number:	) NPTR201732 (18 Sep 2017)
		Sazelle Mullipel.	n 11201702 (10 Sep 2017)
7.1.) Proposed List	of Routes		
			31

#### 7.1.1.) Tourist service

7.1.1.1. Durban Metro (Origin), Durban Metro (Destination) - TIS001(11004R1004R00258934)THE CONVEYANCE OF TOURISTS FROM PLACE OF BUSINESS SITUATED AT PORTION 7, MSINENE ESTATE, D553, HLUHLUWE(KWAZULU NATAL) TO PLACES OF TOURIST INTEREST OR ATTRACTIONS WITHIN THE BOUNDARIES OF THE REPUBLIC OF SOUTH AFRICA AND RETURN.

<ol> <li>AONPTR115835</li> <li>not available</li> <li>6)</li> </ol>	6 2) Fatgaya Gallow 6509150249088 New OL	<ul><li>3) 31 Chat Street,</li><li>5) 1 x 13 (Seating)</li><li>Gazette Number:</li></ul>	Rocklands, Mitchell's Plain, 7798 NPTR201732 (18 Sep 2017)
7.1.) Proposed List 7.1.1.) Tourist serv			
conveyanc	(Mitchells Plain) (Origin), Rocklands (Mitche e of tourists from pick up points within a radii Mitchell's Plain to places of tourist interest o	us of 50km from plac	
<ol> <li>AONPTR115835</li> <li>not available</li> <li>)</li> </ol>	7 2) Fatgaya Gallow 6509150249088 New OL	<ul><li>3) 31 Chat Street,</li><li>5) 1 x 13 (Seating)</li><li>Gazette Number:</li></ul>	Rocklands, Mitchell's Plain, 7798 NPTR201732 (18 Sep 2017)
7.1.) Proposed List 7.1.1.) Tourist servi			
ASEDROL place of bu	(Mitchells Plain) (Origin), Rocklands (Mitche KG(1200RK1200RK00257618)The conveya siness situated at No 31 Chat street, Rockla within the boundaries of RSA and return.	nce of tourists from p	ick up points within a radius of 50km from
<ol> <li>AONPTR1158356</li> <li>not available</li> <li>6)</li> </ol>	8 2) Fatgaya Gallow 6509150249088 New OL	<ul><li>3) 31 Chat Street,</li><li>5) 1 x 13 (Seating)</li><li>Gazette Number:</li></ul>	Rocklands, Mitchell's Plain, 7798 NPTR201732 (18 Sep 2017)
7.1.) Proposed List 7.1.1.) Tourist servi			
ASLKUYTF place of bu	(Mitchells Plain) (Origin), Rocklands (Mitche RED(1200RK1200RK00257619)The conveya siness situated at No 31 Chat street, Rockla within the boundaries of RSA and return.	ance of tourists from	pick up points within a radius of 50km from
·	5 2) BUBUKA AFRICA TOURS 2015/146040/07	3) POSNET SUITE	E 93, PRIVATE BAG X26, TOKAI, 7966
<ol> <li>not available</li> <li>6)</li> </ol>	New OL	5) 1 x 7 (Seating) Gazette Number:	NPTR201732 (18 Sep 2017)
7.1.) Proposed List 7.1.1.) Tourist servi			
KJHTRFD( place of bu	(City of Cape Town) (Origin), Plumstead (Ci 120AWW120AWW00257615)The conveyan siness situated at 15 Avenue Roven, Plumst of RSA and return.	ce of tourists from pic	ck up points within a radius of 35km from
	6 2) BUBUKA AFRICA TOURS 2015/146040/07		E 93, PRIVATE BAG X26, TOKAI, 7966
<ol> <li>4) not available</li> <li>6)</li> </ol>	New OL	5) 1 x 6 (Seating) Gazette Number:	NPTR201732 (18 Sep 2017)
			32

- 7.1.) Proposed List of Routes
- 7.1.1.) Tourist service
- 7.1.1.1. Plumstead (City of Cape Town) (Origin), Plumstead (City of Cape Town) (Destination) AFRGALK(120AWW120AWW00257616)The conveyance of tourists from pick up points within a radius of 35km from place of business situated at 15 Avenue Roven, Plumstead to places of tourist interest or tourist attractions within the boundaries of RSA and return.

1) AONPTR1158395	5 2) K2015360021 2015/360021/07	3) 13 SAXENBUR 7441	G WAY, EDGEMEAD, CAPE TOWN,
<ol> <li>not available</li> <li>6)</li> </ol>	New OL	5) 1 x 9 (Seating) Gazette Number:	NPTR201732 (18 Sep 2017)
7.1.) Proposed List ( 7.1.1.) Tourist servi			
CONVEYAI TOWN) TO	(Killarney) (Origin), Edgemead (Killarney) (E NCE OF TOURISTS FROM PLACE OF BUS PLACES OF TOURIST INTEREST OR AT AFRICA AND RETURN.	SINESS SITUATED /	AT 13 SXENBURG WAY EDGEMEAD(CAPE
1) AONPTR1158396	2) K2015360021 2015/360021/07	3) 13 SAXENBUR 7441	G WAY, EDGEMEAD, CAPE TOWN,
<ol> <li>not available</li> <li>6)</li> </ol>	New OL	5) 1 x 4 (Seating) Gazette Number:	NPTR201732 (18 Sep 2017)
7.1.) Proposed List ( 7.1.1.) Tourist service			
CONVEYAI TOWN) TO	(Killarney) (Origin), Edgemead (Killarney) (D NCE OF TOURISTS FROM PLACE OF BUS PLACES OF TOURIST INTEREST OR AT AFRICA AND RETURN.	SINESS SITUATED	AT 13 SXENBURG WAY EDGEMEAD(CAPE
1) AONPTR1158397	2) K2015360021 2015/360021/07	3) 13 SAXENBUR 7441	G WAY, EDGEMEAD, CAPE TOWN,
<ol> <li>not available</li> <li>6)</li> </ol>	New OL	5) 1 x 8 (Seating) Gazette Number:	NPTR201732 (18 Sep 2017)
7.1.) Proposed List ( 7.1.1.) Tourist servio			
CONVEYAN TOWN) TO	(Killarney) (Origin), Edgemead (Killarney) (E NCE OF TOURISTS FROM PLACE OF BUS PLACES OF TOURIST INTEREST OR AT AFRICA AND RETURN.	SINESS SITUATED	AT 13 SXENBURG WAY EDGEMEAD(CAPE
1) AONPTR1158400	2) AFRICAN END TOURISM ASSISTAN 2004/007840/23	CB) 19 CHAVONNE TOWN, 7530	STREET, WELGEMOED, CAPE
<ol> <li>4) not available</li> <li>6)</li> </ol>	New OL	5) 1 x 19 (Seating) Gazette Number:	NPTR201732 (18 Sep 2017)
7.1.) Proposed List (			
7.1.1.) Tourist servic	ce I (Langeberg) (Origin), Welgemoed (Langeb	era) (Destination) - 4	ENA001(1200T51200T500258070)THE
CONVEYAN TO PLACES		SINESS SITUATED	AT 19 CHAVONNE STREET, WELGEMOED

<b>434</b> No. 41174	GOVERNMENT GA	ZETTE, 13 OCTOBER 2017
1) AONPTR115840	1 2) WILD ROUTES AFRICA (PTY) LTD 2016/258107/07	<ol> <li>47 SEATIDE DRIVE, TONGAAT, KWA-ZULUNATAL, 4400</li> </ol>
<ol> <li>4) not available</li> <li>6)</li> </ol>	New OL	5) 1 x 8 (Seating) Gazette Number: NPTR201732 (18 Sep 2017)
7.1.) Proposed List 7.1.1.) Tourist serv		
7.1.1.1. Seatides (I conveyanc	Durban Metro) (Origin), Seatides (Durban Me	etro) (Destination) - GTUHYIJKM(1202HA1202HA00258973)The Kwazulu-Natal, 4400 to places of tourist interest or tourist n.
1) AONPTR115840	6 2) BUNGY BUS CC 2008/090213/23	3) 4 WELTENVREDEN DRIVE, CONSTATIA, CAPE TOWN, 7806
<ol> <li>4) not available</li> <li>6)</li> </ol>	New OL	5) 1 x 6 (Seating) Gazette Number: NPTR201732 (18 Sep 2017)
7.1.) Proposed List		
AFRLPJH( place of bu	(City of Cape Town) (Origin), Plumstead (C 120AWW120AWW00257601)The conveyan	ce of tourists from pick up points within a radius of 30km from tantiaberg Close Plumstead to places of tourist interest or tourist
1) AONPTR115840	7 2) AFRICAN KOMBI TOURS 2007/120168/23	3) 29 COGNAC ROAD, TABLE VIEW, CAPE TOWN, 7441
<ol> <li>not available</li> <li>6)</li> </ol>	New OL	5) 1 x 8 (Seating) Gazette Number: NPTR201732 (18 Sep 2017)
7.1.) Proposed List 7.1.1.) Tourist servi		
conveyance	e of tourists from pick up points within a radi	Destination) - AMTRVBD(1200RH1200RH00257599)The us of 50km from place of business situated at 25 Donkin Street, actions within the boundaries of RSA and return.
,	1 2) SJH THOMAS STEVEN JAMES HARCOURT 5808285094083	3) UNIT 8 SANTOS PARK, 414 VOORTREKKER ROAD, MAITLAND, 7405
<ol> <li>not available</li> <li>6)</li> </ol>	New OL	5) 1 x 13 (Seating) Gazette Number: NPTR201732 (18 Sep 2017)
7.1.) Proposed List 7.1.1.) Tourist servi		
AFDESRL	K(131F3U131F3U00257610)The conveyanc	EVE TSHWETE (Khayelitsha-Macassar) (Destination) - e of tourists from pick up points within a radius of 35km from place nte, Bellville to points within the RSA and return.
1) AONPTR1158414	4 2) SOUTHSUN TOURS 2008/210076/23	3) 46 HAYWOOD ROAD, RONDEBOSCH, CAPE TOWN, 7780
<ol> <li>4) not available</li> <li>6)</li> </ol>	New OL	5) 1 x 7 (Seating) Gazette Number: NPTR201732 (18 Sep 2017)
7.1.) Proposed List 7.1.1.) Tourist servi		
7.1.1.1. Rondebosc conveyance	ch (Heideveld) (Origin), Rondebosch (Heidev	reld) (Destination) - FDEWRPLKJ(1200O21200O200257608)The us of 46km from the place of business situated at 46 Haywood RSA and return

7.1.2.) Charter service

....

----

35

7.1.2.1.	ASLKOIQW pick up poin	n (Heideveld) (Origin), Rondebosch East (He (1200O21200ME00257607)The conveyance ts within a radius of 45km from the place of to points within the RSA and return	e of persons and their	personal effects on pre-arranged trips from
1) AON	PTR1158425	2) INTERCAPE FERREIRA MAINLINER 1994/005758/07	3) 732 OLG JOHAN CENTURION, 00	
4) notav 6)	vailable	New OL	5) 1 x 53 (Seating) Gazette Number:	NPTR201732 (18 Sep 2017)
,	oposed List o Tourist servic			
7.1.1.1	OF TOURIS	TS FROM PICK UP POINTS WITHIN 100 K	ILOMETRES FROM	003511003500258473)THE CONVEYANCE PLACE OF BUSINESS SITUATED AT IN THE BOUNDARIES OF THE REPUBLIC
7.1.2.)	Charter servi	ce		
7.1.2.1 <sub>5</sub>	WCINTCPC PRE-ARRAN	Town (Origin), City of Cape Town (Destinat HRT1(11003511003500258474)CONVEYA NGED TRIPS FROM PICK UP POINTS WIT AT	NCE OF PEOPLE AN HIN 100 KILOMETRI	
1) AONI	PTR1158465	2) INKOSISG PROJECT INVESTMENTS PTY LTD 2014/245564/07	3) PO BOX 1527, K	ANYAMAZANE, NELSPRUIT, 1214
4) not av 6)	vailable	New OL	5) 1 x 10 (Seating) Gazette Number:	NPTR201732 (18 Sep 2017)
	oposed List o Tourist servic			
7.1.1.1.	IPI001(1201 KRUGER N/	nal Park (Kruger Park) (Origin), Kruger Nati 2812012800258966)THE CONVEYANCE C ATIONAL PARK TO PLACES OF TOURIST AND RETURN.	F TOURISTS FROM	PLACE OF BUSINESS SITUATED AT
1) AONI	PTR1158475	<ol> <li>EL VEA COACHES (PTY) LTD 2015/222596/07</li> </ol>	3) P O BOX 34077,	NORTHDENE, KZN, 4064
4) not av 6)	vailable	New OL	5) 1 x 35 (Seating) Gazette Number:	NPTR201732 (18 Sep 2017)
,	oposed List o Tourist servic			
7.1.1.1.	CONVEYAN 4093 IN DUR	Durban Metro) (Origin), Shallcross (Durban ICE OF TOURISTS FROM PLACE OF BUS RBAN (KWAZULU-NATAL) TO PLACES OF ES OF THE REPUBLIC OF SOUTH AFRIC/	INESS SITUATED A	T 24A CHILTERN ROAD, SHALLCRÓSS,
1) AONI	PTR1158476	2) EL VEA COACHES (PTY) LTD 2015/222596/07	3) P O BOX 34077,	NORTHDENE, KZN, 4064
4) not av 6)	vailable	New OL	5) 1 x 44 (Seating) Gazette Number:	NPTR201732 (18 Sep 2017)
,	oposed List o Fourist servic			

7.1.1.1. Shallcross (Durban Metro) (Origin), Shallcross (Durban Metro) (Destination) - ELVC002(12064Y12064Y00258925)THE CONVEYANCE OF TOURISTS FROM PLACE OF BUSINESS SITUATED AT 26A CHILTERN ROAD, SHALLCROSS, 4093 IN DURBAN (KWAZULU NATAL) TO PLACES OF TOURIST INTEREST OR ATTRACTIONS WITHIN THE BOUNDARIES OF THE REPUBLIC OF SOUTH AFRICA AND RETURN.

1) AONPTR1158534	4 2) KINGDOM TOURS AND TRANSFERS 2007/167225/23	3) 28 GELAND RO	AD, GRASSY PARK, 7941
<ol><li>not available</li></ol>	New OL	5) 1 x 13 (Seating)	
6)		Gazette Number:	NPTR201732 (18 Sep 2017)
7.1.) Proposed List			
7.1.1.) Tourist servi	ce		
tourism32(1	k (Hillstar / Schaapkraal) (Origin), Grassy Pa 2000012000000258646)The conveyance urist interest or tourist attractions within the v	of tourists from place	of business situated at Grassy Park to
7.1.2.) Charter serv	ice		
charter27(1	k (Hillstar / Schaapkraal) (Origin), Grassy Pa 200OO1200OO00258648)The conveyance siness situated at Grassy Park to places with	of persons and their	personal effects on pre-arranged trips from
	<ul> <li>5 2) KINGDOM TOURS AND TRANSFERS 2007/167225/23</li> </ul>		
	2) KINGDOM TOURS AND TRANSFERS		
1) AONPTR1158535	5 2) KINGDOM TOURS AND TRANSFERS 2007/167225/23	3) 28 GELAND RO	
<ol> <li>AONPTR1158538</li> <li>not available</li> </ol>	5 2) KINGDOM TOURS AND TRANSFERS 2007/167225/23 New OL	<ul> <li>3) 28 GELAND RO</li> <li>5) 1 x 4 (Seating)</li> </ul>	AD, GRASSY PARK, 7941
<ol> <li>AONPTR1158535</li> <li>not available</li> <li>6)</li> </ol>	5 2) KINGDOM TOURS AND TRANSFERS 2007/167225/23 New OL	<ul> <li>3) 28 GELAND RO</li> <li>5) 1 x 4 (Seating)</li> </ul>	AD, GRASSY PARK, 7941
<ol> <li>AONPTR1158535</li> <li>not available</li> <li>7.1.) Proposed List of 7.1.1.) Tourist servio</li> <li>7.1.1.1. Grassy Part tourist32(12)</li> </ol>	5 2) KINGDOM TOURS AND TRANSFERS 2007/167225/23 New OL of Routes ce k (Hillstar / Schaapkraal) (Origin), Grassy Pa	5 3) 28 GELAND RO 5) 1 x 4 (Seating) Gazette Number: ark (Hillstar / Schaapk	AD, GRASSY PARK, 7941 NPTR201732 (18 Sep 2017)
<ol> <li>AONPTR1158535</li> <li>not available</li> <li>7.1.) Proposed List of 7.1.1.) Tourist servio</li> <li>7.1.1.1. Grassy Part tourist32(12)</li> </ol>	<ul> <li>5 2) KINGDOM TOURS AND TRANSFERS 2007/167225/23 New OL</li> <li>of Routes ce k (Hillstar / Schaapkraal) (Origin), Grassy Pa 2000012000000258656)The conveyance of terest or tourist attractions within the Wester</li> </ul>	5 3) 28 GELAND RO 5) 1 x 4 (Seating) Gazette Number: ark (Hillstar / Schaapk	AD, GRASSY PARK, 7941 NPTR201732 (18 Sep 2017) traal) (Destination) -

charter29(12000O12000O00258655) The conveyance of persons and their personal effects on pre-arranged trips from

place of business situated at Grassy Park to places within the Western Cape Province and return.

This gazette is also available free online at www.gpwonline.co.za

This gazette is also available free online at www.gpwonline.co.za

# WARNING!!!

# To all suppliers and potential suppliers of goods to the Government Printing Works

The Government Printing Works would like to warn members of the public against an organised syndicate(s) scamming unsuspecting members of the public and claiming to act on behalf of the Government Printing Works.

One of the ways in which the syndicate operates is by requesting quotations for various goods and services on a quotation form with the logo of the Government Printing Works. Once the official order is placed the syndicate requesting upfront payment before delivery will take place. Once the upfront payment is done the syndicate do not deliver the goods and service provider then expect payment from Government Printing Works.

Government Printing Works condemns such illegal activities and encourages service providers to confirm the legitimacy of purchase orders with GPW SCM, prior to processing and delivery of goods.

To confirm the legitimacy of purchase orders, please contact:

Renny Chetty (012) 748-6375 (Renny.Chetty@gpw.gov.za),

Anna-Marie du Toit (012) 748-6292 (Anna-Marie.DuToit@gpw.gov.za) and

Siraj Rizvi (012) 748-6380 (Siraj.Rizvi@gpw.gov.za)

Printed by and obtainable from the Government Printer, Bosman Street, Private Bag X85, Pretoria, 0001 Contact Centre Tel: 012-748 6200. eMail: info.egazette@gpw.gov.za Publications: Tel: (012) 748 6053, 748 6061, 748 6065