

KwaZulu-Natal Province KwaZulu-Natal Provinsie

ISIFUNDAZWE SAKWAZULU-NATALI

### Provincial Gazette • Provinsiale Koerant • Igazethi Yesifundazwe


(Registered at the post office as a newspaper) • (As 'n nuusblad by die poskantoor geregistreer) (Irejistiwee njengephephandaba eposihhovisi)

Vol: 17

PIETERMARITZBURG 6 JULY 2023 6 JULIE 2023

No: 2569

Part 1 of 6



2 No. 2569

### Contents

No.		zette Io.	Page No
	MUNICIPAL NOTICES • MUNISIPALE KENNISGEWINGS	10.	140.
314	Local Government: Municipal Property Rates Act, 2004: Umsinga Municipality: Municipal Property Rates By- Law and Resolution levying property rates for the Financial Year 1 July 2023 to 30 June 2024	2569	3
315	Waste Management By-Laws: Jozini Local Municipality	2569	8
316	Local Government: Municipal Property Rates Act (6/2004): Resolution on levying property rates in terms of section 14 of the Act, for the Financial Year 1 July 2023 to 30 June 2024	2569	45
317	Promotion of Administrative Justice Act (3/2000) as amended: Notice of publication and invitation to comment on the proposed amendment to the KZN Gaming Rules of 2013	2569	47
318	Spatial Planning and Land Use Management Act (16/2013): Ray Nkonyeni Local Municipality: Final Spatial Development Framework 2023-2027	2569	49
319	Municipal Finance Management Act (56/2003): Dr Nkosazana Dlamini-Zuma Municipality: Final budget, tariffs of charges and final budget related policies for 2023/2024	2569	50
320	Municipal Property Rates Act (6/2004): Dr Nkosazana Dlamini-Zuma Municipality: Public notice calling for inspection of the 1st Supplementary Valuation Roll and lodging of objections	2569	61
321	Local Government: Municipal Property Rates Act, 2004: Greater Kokstad Municipality: Resolution levying property rates for the financial year 1 July 2023 to 30 June 2024	2569	62
322	Local Government: Municipal Systems Act(32/2000): Umuziwabantu Local Municipality: Reviewed Standing Rules and Orders of Council and Committees of Council Bylaw: 2022/2023	2569	64
323	Local Government: Municipal Property Rates Act, 2004: Umshwathi Local Municipality: Resolution levying property rates for the financial year 1 July 2024 to 30 June 2024	2569	124
	PROVINCIAL NOTICES • PROVINSIALE KENNISGEWINGS		
520	Road Carrier Permits: KwaZulu-Natal	2569	130

#### No. 2569 3

#### MUNICIPAL NOTICES • MUNISIPALE KENNISGEWINGS

#### MUNICIPAL NOTICE 314 OF 2023



UMsinga municipality, is hereby, in terms of section 6 of the Local Government: Municipal Property Rates Act, 2004, has by the way of Resolution No. **006/2023 SFC** adopted the Municipality's Property Rates By-law set out hereunder.

#### MUNICIPAL PROPERTY RATES BY-LAW

#### PREAMBLE

WHEREAS section 229(1), of the Constitution requires a municipality to impose rates on property and surcharges on fees for the services provided by or on behalf of the municipality;

AND WHEREAS section 13 of the Municipality Systems Act read with section 162 of the Constitution requires a municipality to promulgate municipal by-laws by publishing them in the gazette of the relevant province;

AND WHEREAS section 6 of the Local Government: Municipal Property Rates Act, 2004 requires a municipality to adopt by-laws to give effect to the implementation of its property rates policy, the by-laws may differentiate between the different categories of properties and different categories of owners of properties liable for the payment of rates;

**NOW THEREFORE BE IT ENACTED** by the Council of UMsinga Municipality, as follows:

#### 1. **DEFINITION**

In this by-law, any word or expression to which a meaning has been assigned in the Local Government: Municipal Property Rates Act, 2004(Act No.6 of 2004), shall bear the same meaning unless the context indicates otherwise.

- i) Municipality`s means Umsinga Municipality;
- ii) **Property Rates Act`s** means the Local Government: Municipal Property Rates Act, 2004 (Act No. 6 of 2004)

#### 2. OBJECTS

The object of this by-law is to give effect to the implementation of the municipality's Rates Policy as contemplated in section 6 of the Municipal Property Rates.

#### 3. THE RATES POLICY

The municipality prepared and adopted a Rates Policy as contemplated in terms of the provisions of section3(1) of the Municipal Property Rates Act. The Rates Policy outlines the municipality's rating practices; therefore, it is not necessary for this By-law to restate and repeat the same thing.

The Rates Policy is hereby incorporated by reference in this By-law. All amendments to the Rates Policy as the Council may approve from time to time, shall be deemed to be likewise incorporated.

The municipality does not levy rates other than in terms of its Rates Policy and the annual promulgated resolution levying rates which reflects the cent amount in the Rand rate for each category of rateable property.

The Rates Policy is available at:

- Municipal offices
- Municipal website
- Soft copies

#### 4. CATEGORIES OF RATEABLE PROPERTIES

The Rates Policy provides for categories of rateable properties determined in terms of section 8 of the Act.

## 5. CATEGORIES OF PROPERTIES AND CATEGORIES OF OWNERS OF PROPERTIES.

The Rates Policy provides for categories of properties and categories of owners of properties for the purposes of granting relief measures (exemptions, reductions and rebates) in terms of section 15 of the Act.

#### 6. ENFORCEMENT OF THE RATES POLICY

The municipality's Rates Policy is enforced through the municipality's Credit Control and Debt Collection Policy and any further enforcement mechanisms stipulated in the Act and the Municipality's Rates Policy.

27/06/2023

#### SL SOKHELA MUNICIPAL MANAGER

#### **UMSINGA MUNICIPALITY (KZ244)**



#### MUNICIPAL NOTICE NO: 007 of 2023

# RESOLUTION LEVYING PROPERTY RATES FOR THE FINANCIAL YEAR 1 JULY 2023 TO 30 JUNE 2024

Notice is hereby given in terms of section 14(1) and (2) of the Local Government: Municipal Property Rates Act, 2004; that at its meeting of 21 June 2023, the Council resolved by way of council resolution number **006/2023 SFC**, to levy the rates on property reflected in the schedule below with effect from 1 July 2023.

Category of property	Rate Ratio	Cent amount in the Rand rate determined for the relevant property category (Decimal)
Agricultural properties	0.25	0.003531
Business and commercial	2.00	0.028247
Industrial properties	2.00	0.028247
Municipal properties	0	0
Place of worship	0	0
Public Benefit Organization	0.25	0.003531
Public Service Infrastructure	0.25	0.003531
Public Service Purposes	2.20	0.031071
Residential Properties	1:1	0.014123
Vacant Properties	2.00	0.028247

#### **EXEMPTIONS, REDUCTIONS AND REBATES**

"In terms of section 15 of the Local Government: Municipal Property Rates Act, 2004"

**Residential Properties:** For all residential properties, the municipality will not levy a rate on the first R55 000-00 of the property's market value. The R55 000-00 is inclusive of the R15 000-00 statutory impermissible rate as per section 17(1)(h) of the Municipal Property Rates Act.

#### Rates relief in respect of a category of owners of property are as follows:

- 1. Indigent owners: Fully Exempted
- 2. Child headed households: Fully Exempted
- Owners who are dependent on Pension or Social Grants for their livelihood: R100 000 Reduction in market value of property
- 4. Developers own property within municipality: 40%
- 5. Bed Breakfast, Guest Houses Back Packer Lodges: 25% Rebate on rates payable
- 6. Communal land: 100 Rebate
- 7. Land Reform Beneficiaries: Fully Exempted
- 8. Businesses used with lease on ITB owned land: 25% Rebate
- 9. Newly ratable properties phased in over 3years: 75%, 50% and 25%

Full details of the Council resolution and rebates, reductions and exemptions specific to each category of owners of properties or owners of a specific category of properties as determined through criteria in the municipality's rates policy are available for inspection on the municipality's offices, website (<u>www.umsinga.gov.za</u>) and public libraries within the municipality's jurisdiction.

#### UMSINGA MUNICIPALITY KZ244

NAME: SL SOKHELA DESIGNATION: MUNICIPAL MANAGER UMSINGA MUNICIPAL OFFICES R33 MAIN ROAD TUGELA FERRY 3010 TEL: 033 4938000 FAX: 033 493 0757/033 493 0766

#### **MUNICIPAL NOTICE 315 OF 2023**



# JOZINI LOCAL MUNICIPALITY WASTE MANAGEMENT BY – LAWS

1

#### TABLE OF CONTENT

Preamble

#### **CHAPTER 1: DEFINITIONS, OBJECTIVES AND PRINCIPLES**

- 1. Definitions
- 2. Objectives of the by-laws
- 3. Scope of application
- 4. Principles
- 5. General duty of care

#### **CHAPTER 2: WASTE MANAGEMENT PLANS**

- 6. preparations of waste management plans
- 7. content of waste management plans
- 8. Annual Reporting

#### **CHAPTER 3: WASTE MANAGEMENT**

9. Waste categories

- 10. Determination of waste category
- 11. preliminary determination of waste categories of waste management

12. Giving effect to determination of categories of waste and waste management objectives

- 13. General duty in respect of waste management
- 14. Two types of waste
- 15. Generation of hazardous waste
- 16. Storage of waste
- 17. collection and disposal of hazardous waste
- 18. Municipal Duties
- 19. Receptacles
- 20. Provision of Receptacles
- 21. Preservation of the receptacles
- 22. Collection of waste
- 23. Frequency and Volume
- 24. Communal collection
- 25. Transportation of waste
- 26. Burning of waste
- 27. Preparation and approval of a building waste plan
- 28. Deposit and demonstrating with the building waste management plan
- 29.Generation and management of building waste
- 30. Storage of building waste
- 31. Collection and disposal of building waste
- Part 5 Tyres, disused vehicles or machinery and scrap metal
- 32. Storage and disposal
- Part 6- Proprietary rights
- 33. Proprietary rights of waste
- 34. Right of entry to the waste management property
- 35. Access to the disposal site.
- 36. Prohibition of unauthorized disposal

- 37. On-site disposal
- 38. Accumulating waste
- 39. Prohibition of littering
- 40. Prohibition of dumping and abandoning articles

#### **CHAPTER4: WASTE MANAGEMENT SYSTEM**

- 41. Establishment of information system
- 42. Purpose of information system
- 43. Provision of information
- 44. Registration and provision of information
- 45. Registration and reporting to the waste management information system
- 46. Formation of the local waste management forum
- 47. composition of the forum
- 48. The role of the forum
- 49. Meetings of the forum

#### **CHAPTER 5: MUNICIPAL SERVICES**

- 50. Accessibility to municipal services
- 51. The provision of municipal services
- 52. Services provider/ contractor
- 53. Charges and fees
- 54. Agreement of service and liability to pay for municipal service
- 55. Determination of tariffs and charges
- 56. Indigent households

#### CHAPTER 6: RECYCLING OF WASTE

- 57. Reduction, Re-use, Recycling and Recovery of waste
- 58. Obligation to separate waste into recyclables and non-recyclables
- 59. Storage, separation and collection of recyclable domestic waste

#### **CHAPTER 7: LICENCE AND CONTACTS**

- 60. Waste transport registration
- 61. Registration
- 62. Supervision

#### **CHAPTER 8: COMPLIANCE AND ENFORCEMENT**

- 63. Notice
- 64. Serving of the notice

#### **CHAPTER 09: ADMISTRATIVE MATTERS**

- 65. Exemption
- 66. Appeal
- 67. Offence
- 68. Repeal
- 69.Penalties
- 70. Short tittle and Commitment

#### JOZINI LOCAL MUNICIPALITY WASTE MANAGEMENT BY - LAWS

Jozini Local Municipality hereby publishes the Waste Management By-laws set out below, promulgated by the municipality in terms of section 156(2) of

the Constitution of the Republic of South Africa, 1996 and section 9(3)(a) -(d) of the National Environmental Management: Waste Act, 2008.

#### Preamble

**WHEREAS** the "Municipality" has the Constitutional obligation to provide services including refuse removal, collection, and disposal.

**AND WHEREAS** poor waste management practices can have adverse impact on the environment in and beyond Municipal boundaries.

**AND WHEREAS** the "Municipality" is committed to ensure that all residents, organisations, institutions, businesses, visitors or tourist and public bodies can access services from a legitimate waste service provider.

**AND WHEREAS** the "Municipality" wishes to regulate waste collection, separation, storage, processing, treatment, recycling, reuse, and disposal of waste including littering and illegal dumping and the regulation of facilities used for the management of waste, with the aim of avoiding.

or minimising the generation and impact of waste.

**AND WHEREAS** the "Municipality" promotes the waste hierarchy approach as outlined in the National Waste Management Strategy.

#### CHAPTER 1: DEFINITIONS, OBJECTIVES AND PRINCIPLES

#### 1. Definitions

For these by-laws, any word or expressions to which the meaning has been assigned in the Local Government: Municipal Systems Act, 2000 (Act No. 32 of 2000) and the National Environmental Management: Waste Act, 2000 (Act 59 of 2008), as amended from time to time or its corresponding replacement shall bear the same meaning in these by-laws and unless the context indicates otherwise:

**Approved waste receptacle** - means a disposable or reusable receptacle for temporary storage of waste, approved of by the relevant local municipality in which waste is placed for the purpose of storing, accumulating, handling, transporting, treating or disposing of that waste and includes approved bins, bin-liners, wrappers and skips.

Authorised official - means any authorised official of Jozini Local municipality and other officials from Governmental spheres who have been authorised or designated to administer, implement and enforce the provisions of these by-laws, or any employee of a service provider acting within the scope of the powers, functions and duties assigned to the service provider for the purpose of the by-laws.

**Business Waste** – means that emanates from premises that are used wholly or mainly for commercial, retail, wholesale, entertainment, or government administration.

**Commence** – means the start of any physical activity, including site preparation or any other activity on the site in furtherance of a waste management activity but as long as investigation or feasibility study does not constitute a waste management activity.

**Constitution** – means the constitution of Republic of South Africa, 1996.

**Container** –means a disposable or re-useable vessel in which waste is placed for the purposes of storing, accumulating, handling, transporting, treating or disposing of that waste and includes bins, bin-liners and skips.

**Damage to the environment -** means any pollution, degradation or harm to the environment, whether visible or not.

**Disposal** – means the burial, deposit, discharge, abandoning, dumping, placing or release of any waste into or onto any land.

**Domestic Waste** – means waste excluding hazardous waste, that emanates from premises that are used wholly or mainly for residential, educational, health care, sport or recreation purposes.

**Dump -** means to dispose of waste in a manner other than one permitted by law and includes, without derogating from the generality of the foregoing, to deposit, discharge, spill or release waste, whether or not the waste is in a container or receptacle, in or at any place whatsoever whether publicly or privately owned, including but not limited to vacant land, rivers, waste water, catchments and sewage and storm water systems, but excludes littering.

 $\ensuremath{\textit{Environment}}$  - means the surroundings within which humans exist made up of –

(a) the land, water and atmosphere of the earth;

(b) micro-organisms, plant and animal life;

(c) any part or combination of (a) and (b) and the inter-relationships among and between them; and

(d) the physical, chemical, aesthetic and cultural properties and conditions of the foregoing that influence public health and wellbeing.

**General waste -** means waste that does not impose an immediate hazard or threat to health or to the environment and includes –

- (a) domestic waste;
- (b) building waste;
- (c) general business waste;
- (d) inert waste.

Generator of waste - means any person who generates or produces waste.

**Hazardous Waste** - means any waste that contains organic or inorganic elements or compounds that may, owing to the inherent physical, chemical or toxicological characteristics of that waste, have a detrimental impact on health and the environment.

Holder of Waste - means any person who imports, generates, stores, accumulates, transports, processes, treats, or exports waste or disposes of waste.

**Incineration** –means any method, technique or process to convert waste to flue gases and residues by means of oxidation.

Inert Waste means waste that -

- a) does not undergo any significant physical, chemical or biological transformation after disposal.
- b) Does not burn, react physically or chemically biodegrade or otherwise adversely affect any other matter or environment with which it may come into contact;
- c) Does not impact negatively on the environment because of its pollutant content and because the toxicity of its leachate is insignificant.

**Integrated Waste Management Plan** – means a plan prepared in terms of section 5 of the act or the by-law. I will see below as I read but if it is from the waste act you will need to say so.

**Minimisation –** when used in relation to waste, means the avoidance of the amount and toxicity of waste that is generated and in the event where waste is generated, the reduction of the amount and toxicity of waste that is disposed of.

**Municipality** -means a municipality established, in terms of the local government; municipal structures Act 1998, (Act No: 117 of 1998).

**Municipal System Act** – means the Local Government Municipal Systems Act, 2000 (Act No;32 of 2000).

**Municipal waste collection services-** means a service provided exclusively by the local municipalities or their service providers to collect domestic waste, general business waste and food waste in accordance with the provisions of the Local Government: Municipal Systems Act, 2000 (Act No. 32 of 2000) and which, in the case of general business waste, extends only to waste deposited in bin liners, waste bins and any waste container approved by local municipalities.

**National Environmental Management Act** –means the National Environmental Management Act, 1998 (Act No;32 of 2000).

**Nuisance -** means any injury, harm, damage, inconvenience or annoyance to any person which is caused in any way whatsoever by the improper handling or management of waste, including but not limited to the storage, placement, collection, transport or disposal of waste or by littering.

**Organic waste-** means waste of biological origin which can be broken down, within a reasonable period of time, into its base compounds by micro-organisms and other living things and/or by other forms of treatment.

**Prescribed fee-** means a tariff for the municipal waste disposal services which the municipality may set for the provision of such services to the users thereof and includes a surcharge on such tariff.

**Recovery** – means the controlled extraction of a material or the retrieval of energy from waste to produce a product

**Recycle** – means a process where waste is reclaimed for further use, which process involves the separation of waste from a waste stream for further use and the processing of that separated material as a product or raw material.

**Re- use** – means to utilise articles from the waste stream again for a similar or different purpose without changing the form or properties of the articles.

**Storage** – means the accumulation of waste in a manner that does not constitute treatment or disposal of that waste.

7

Tariff- means the charge to users for the provision of municipal waste disposal services

as promulgated in terms of tariff policy by-laws adopted under section 75 of the Local Government: Municipal Systems Act, 2000 (Act 32 of 2000).

**Waste** – means any substance whether or not that substance can be reduced, re-used, recycled and recovered –

- a) That must be treated or disposed of or;
- b) That is identified as a waste by the minister by notice in the Gazette.
- c) That is surplus, unwanted, rejected, discarded, abandoned or disposed of.

**Waste disposal facility** – means any site or premise used for the accumulation of waste with the purpose of disposing of that waste at that site or on that premise.

#### 2. Objectives of the by-laws

1)The objectives of these by-laws are to -

a) give effect to the rights contained in Section 24 of the Constitution by regulating waste management within the area of Jozini Local Municipality jurisdiction;

b) provide an effective, legal and administrative framework, within Jozini Local Municipality which can manage and regulate waste management activities; c)To ensure that people are aware of the impact of waste on their health, wellbeing and their environment.

d)To protect the health, wellbeing and the environment by providing reasonable measures for-

- i) Avoiding and minimising the generation of waste;
- ii) Reducing, re-using, recycling and recovering waste;
- iii) Promoting and ensuring effective delivery of waste services;

e) promote and ensure an effective delivery of municipal waste services and commercial services; and

f) enhance sustainable development within the area of jurisdiction of Jozini Local Municipality

2) In pursuing the objectives of these by-laws, and in particular the objectives set out in sub-section (1), Jozini Local Municipality must, within its area of jurisdiction-

- a) promote and ensure an environmentally responsible municipal waste service and commercial service; and
- b) promote the effective resourcing, planning and delivery of the municipal waste services and commercial services;
- c) promote the reuse and recycling of waste;
- d) endeavour to ensure compliance with the provision of these by-laws.

#### 3. Scope of application

(1) These by-laws must be read with any applicable provisions of the National Environmental Management: Waste Act, 2008 (Act No. 59 of 2008).

(2) In the event of any conflict with any other by-law which directly or indirectly, within the jurisdiction of the municipality, regulates waste management, the provisions of this by-law shall prevail to the extent of the inconsistency.

(3) The by-laws do not override any other national and provincial waste related legislation.

#### 4. Principles of the by-law

(1) Any person exercising a power in accordance with these by-laws must, at all times, seek to promote the waste management hierarchy approach as outlined in the National Environmental Management: Waste Act, 2008 (Act No. 59 of 2008) and the National Waste Management Strategy, which is in the following order of priority:

(a) promoting waste avoidance and minimisation;

(b) waste reuse;

(c) recycling, recovery;

(d) waste treatment; and

(e) disposal.

(2) The by-laws seek to promote sustainable development and environmental justice through fair and reasonable measures for the management of waste within Jozini Local Municipality area of jurisdiction.

3) The by-laws promote participation of all municipal residents, waste generators and holders of waste, including local municipalities in the promotion of responsible citizenship by ensuring sound waste management practices within residential business and industrial environments.

#### 5. General duty of care

(1) Every person has a duty to manage any waste generated by his or her activities or the activities of those persons working under his or her direction in such a manner that the waste does not cause harm to human health or damage to the environment. In particular, the person must ensure that:

(a) waste generation is avoided and where such waste cannot be avoided, minimise the toxicity and amounts of waste;

(b) waste is reduced, reused, recycled or recovered;

(c) where waste must be disposed of, the waste is treated and disposed in an environmentally sound manner;

(d) the waste is managed in such a manner that it does not endanger health or the environment or cause a nuisance through noise, odour or visual impacts.(2) Any person subject to the duty imposed in subsection (1) may be required

by the Municipality or an authorised official to take measures to ensure compliance with the duty.

(3) The measures referred to in subsection (2), that a person may be required to undertake include

(a) investigation, assessment and evaluation of the impact that their activities, the process or a situation have on the environment;

(b) informing and educating employees about the environmental risks of their work and the manner in which their tasks must be performed in order to avoid causing damage to the environment;

(c) ceasing, modifying or controlling any act, process, situation or activity which causes damage to the environment;

(d) containing or preventing the movement of pollutants or other causes of damage to the environment;

(e) eliminating or mitigating any source of damage to the environment; or (f) the rehabilitating the effects of the damage to the environment.

#### CHAPTER 2: WASTE MANAGEMENT PLANS

#### 6.Preparation of Waste Management plans

1)In preparation of integrated waste management plans in accordance to the provisions of the national and provincial legislation, Jozini Local Municipality may, by notice published in the provincial gazette, require present or future generators or holders of specified waste streams or local municipalities to prepare waste management plans.

2) A notice referred to in sub-section

(1) shall specify the prescribed form and format required for the waste management plan and submission date for it.

(3) Any person who is required by Jozini Local Municipality to prepare a waste management plan may be required to review and update the plan and to submit an amended plan at intervals specified by Jozini Local Municipality.

#### 7. Contents of waste management plans

Any waste management plan required in terms of this by-law must include at least –

(1) an assessment of the quantity and type of waste that is or will be generated.

(2) a description of the waste management services the producer will require;(3) the full details of the sites or areas where waste will be generated, stored, treated or disposed of;

(4) a description of how the waste generator separates or intends to separate recyclable and non-recyclable material,

including the targets set for recycling;

(5) the waste minimisation or pollution prevention practices and plans of such waste generator;

(6) the methods of disposal or treating such waste;

(7) a reporting plan on the implementation of the waste management plan;

(8) details of the person responsible for the implementation of the waste management plan; and

(9) any further information that Jozini Local Municipality or the responsible local Municipality may require in writing.

#### 8. Annual reporting

Any person who is required by Jozini Local Municipality to prepare a waste management plan must, after submission of the waste management plan, annually report on its progress made with the implementation thereof, which report will be in the required format specified by Jozini Local Municipality from time to time.

#### **CHAPTER 3: WASTE MANAGEMENT**

### Part 1: Categories of Waste

#### 9. Waste categories

1)The system for categorising waste must take into account any national waste classification system established in terms of the National Environmental Management: Waste Act, 2008 (Act No. 59 of 2008) and determine thereby – (a) which waste classes are allowed on municipal waste disposal facilities; and (b) establish controls regarding the collection, storage, transport and disposal of waste categories.

#### 10. Determination of waste Category

1) As soon as the municipality has prescribed the system for minimising waste, it must by notice in the provincial gazette determine:

(a) the procedure to determine waste categories in accordance with the prescribed waste categorisation system; and

(b) set objectives for the minimisation and management of waste for the categories prescribed.

(2) A notice must state the requirements for achieving the waste management and minimisation objectives and the dates from which the objectives will apply.

(3) Before determining the waste management or minimisation objectives, Jozini Local Municipality must –

(a) publish a notice in the relevant gazette and local media setting out -

(i) the proposed waste management or minimisation objectives for the specified category of waste;

(ii) the dates from which specific objectives will apply;

(iii) the requirements for complying with the objectives.

(b) consider what further steps, if any, are appropriate to bring the contents of the notice to the attention of interested and affected parties and take those steps which Jozini Local Municipality considers to be appropriate; and

(c) consider all comments received on or before the dates specified in the notice.

### 11. Preliminary determination of categories of waste and waste management objectives

The local municipalities may make a preliminary determination of the categories of waste or waste management's objectives until –

(1) a system for categorising waste has been prescribed; or

(2) waste management or minimisation objectives have been determined.

# 12. Giving effect to determination of categories of waste and waste management objectives

Local municipalities must give effect to any determination of a category of waste and the waste management and minimisation objectives as determined in terms of this by-law and any requirements for complying with the waste management and minimisation objectives when exercising any power or performing any duty in terms of this by-law.

#### 13. General Duty in respect of waste Management

- 1) A holder of waste must within the holder's power, take all reasonable measures to-
  - a) Avoid generation of waste and where such generation cannot be avoided, to minimise the toxicity and amounts of waste that are generated;
  - b) Reduce, re-use, recycle and recover waste
  - c) Where waste must be disposed of. Ensure that waste is treated and disposed of in an environmentally sound manner;
  - d) Prevent any employee or any person under his or supervision from contravening the environmental management waste Act, 2008.
  - e) Prevent the waste from being used for unauthorised purpose.

#### Part 2: Management of Certain Type of Waste

**14.** For the purposes of the waste management By-laws, there are two types of waste:

- a) General Waste
- **b)** Hazardous Waste

#### Hazardous and Healthcare Risk Waste 15.Generation of hazardous waste

(1) Any person who will carry on an activity which will generate hazardous waste (other than the generator of minimum quantities of such waste within a household pursuant to the normal operation of a household) must, before carrying on that activity –

(a) prepare a waste management plan setting out what provision is made for managing, storing, treating, collecting, transporting and disposing of hazardous waste generated from such activities;

(b) provide proof that all waste management services will be provided by an accredited service provider.

2) A waste management plan must be submitted to the respective municipality or its authorised official for approval before the activities which will generate waste are carried out. I am adding respective

(3) If the waste identified in sub-section (1) is being generated as a result of activities which commenced prior to the commencement of these by-laws, the generator must prepare a waste management plan and submit it to the municipality or its authorised official for approval within 180 days of the commencement of these by-laws.

(4) The waste management plan must be renewed and updated regularly as determined by the municipality.

(5) It is an offence to carry on an activity which generates hazardous waste without an approved waste management plan.

#### 16. Storage of Waste

#### 1)Storage of general Waste

- a) Any person who generates general waste that is collected by a municipality must place the waste in a container approved, designated or provided by the municipality for that purpose an in a location approved or authorised by the municipality.
- b) Waste that is re-usable, recyclable, or recoverable and that is intended to be reduced, re-used, recycled or recovered in accordance to the environmental management waste act of 2008 or these by-laws need not to be placed in a container contemplated in (a).

#### 2) Storage of hazardous waste

(a) Any person carrying on an activity which generates hazardous waste, must ensure that such waste generated in the premises are kept and stored there until it is collected by an accredited service provider from the premises.

(b) Hazardous waste stored on any premises must be stored in such a manner that it does not become a nuisance or cause harm to human health or damage to the environment and in accordance with the requirements of any applicable legislation relating thereto.

(c) Any person who stores hazardous waste must at least take steps to ensure that –

(i) the containers in which this waste is stored are intact and not corroded or any other way rendered unfit for the safe storage of this waste;

(ii) adequate measures are taken to prevent accidental spillage or leaking;(iii) in the event of a spillage or leak contemplated, a spill kit must be available to ensure an immediate response to the incident;

(iv) the waste cannot be blown off or washed away;

(v) nuisances such as odour, visual impacts and breeding of vectors do not arise;

(vi) pollution of the environment and harm to health are prevented; and (vii) the waste is collected by an accredited service provider within a reasonable time after the generation thereof, but at least within 30 days.

#### 17. Collection and disposal of hazardous waste

(1) Only an accredited service provider may transport hazardous waste and must do so in accordance with the conditions of an accreditation permit issued to him, as well as the requirements of any relevant SANS codes in respect of the type of vehicle, the markings and manner of construction of such vehicle, procedures for safety and cleanliness, documentation relating to the source, transportation and disposal of such waste and subject to the requirements of any other legislation. (2) A person accredited to collect and dispose of hazardous waste must inform the Municipality at intervals stipulated in the accreditation permit of its removal of hazardous waste, the date of such removal, the quantity of the waste removed, the composition of the waste removed and the waste disposal or treatment facility at which the waste has been disposed of.

(3) Any person carrying on an activity which generates hazardous waste must ensure that such waste is disposed of or treated at an appropriately licensed waste disposal facility or waste treatment facility.

#### Part 3: Provisions for General Waste

#### 18. Municipal Duties

- a) The municipality reserves the right to determine the size and types of receptacles to be used.
- b) The municipality may, where special receptacles are necessary, prescribe special receptacles for the reception and storage of such types of refuse as it may specify and may by written notice to be served on the owner of property require him or her to provide at his or her own expense such number of special receptacles as are specified in the notice, and the he or she must comply with the notice.
- c) No person may dispose of any refuse by placing it anywhere else than in a receptacle or other container provided or approved by the municipality.

d) Where a receptacle is supplied free of charge, or at a tariff determined by the municipality, such receptacle remains the property of the municipality and the owner of the property –

(i) is liable to the municipality for the loss or damage to such receptacle; and

(ii) must keep the said receptacle in a clean and sanitary condition.

e) The owner or occupier of the property must ensure that any waste which is blown off the property by wind is promptly retrieved.

#### 19. Receptacles

(1) Receptacles for storage of non-reusable and non-recyclable waste must be easily distinguishable from those for storage of recyclable waste

(2) Receptacles for storage of non-recyclable waste at households must be:(i) fit for the storage of waste;

(ii) such that pollution of the environment and harm to health are prevented;

(iii) rigid and durable to within reason prevent accidental tipping, accidental spillage and leaking;

(iv) intact and not corroded or worn out;

(v) covered to ensure that animals and insects cannot enter and that the waste cannot be blown away

(vi) not bigger than 2401

#### 20. Provision of Receptacle

1) A receptacle provided by the municipality may not be used for any purpose other than the storage of waste.

14

2)The municipality may -

(a) provide plastic bags or bins, which must meet the standards set by national or provincial legislation; and

(b) authorise the use of bins and lids constructed of rubber or other material where the design and construction meet the standards set by national or provincial legislation.

#### 21. Preservation of the Receptacle

1)The owner or occupier of property has a responsibility to ensure that the receptacle in which the waste is being disposed, is in terms of this By-law, in the area provided and must –

(a) ensure that the receptacle is at all times maintained in good order and repair and in a clean and hygienic condition; every approved receptacle on the premises is kept closed and safe when waste is being deposited in it or discharged from it.

(b) ensure that the receptacle is suitably weighted, closed and anchored so that it cannot be inadvertently overturned;

(c) it must be kept in a manner or condition in that it is not affected by the weather or hindered with by animals.

(d) ensure that the receptacle is protected against unauthorised disturbance or interference.

(2) A person who contravenes a provision of subsection (1) commits an offence.

#### 22. Collection of Waste

No person may collect waste for removal from premises unless such person is-

- a) a municipality or municipal service provider
- b) authorised by law to collect that waste, where authorisation is required; or
- c) not prohibited from collecting that waste.
- (1) The Municipality may -

(a) only collect waste stored in approved receptacles;

(b) set collection schedules for both commercial and residential properties for reasons of health, safety or environmental protection.

(c) collect waste outside the set schedule on request by any person and at a fixed tariff agreed to by both parties prior to collection.

(d) the maximum amount of waste that may be placed for collection without the provision of an additional service or payment of an additional prescribed fee.

(e) identify waste streams which may not be collected by the Municipality or which are unsuitable for collection; and where such a case exists, advice the owner of alternatives.

(f) Where the collection of a particular kind of waste is not regarded by the municipality as a municipal service in terms of this by-law, the owner of the waste must arrange for

the collection and transport of the waste, as often as may be necessary to prevent undue accumulation therefrom, to a waste disposal or processing site under the control of the municipality.

(g) In the event of any additional collection being required by the owner of property, the collection will be subject to the approval of the municipality and each additional collection must be paid for by the owner of property from which the waste is collected at the fixed tariff.

(h) A person requiring commercial services must ensure that the waste collector is registered with the municipality to collect and dispose of the category of waste and such person must take reasonable steps to ensure that the relevant waste is collected and disposed of in terms of this by-law.

(i) The municipality may, having regard to the avoidance of nuisance and the convenience of collection of waste, indicate a position within or outside the property where the receptacle must be placed for the collection and removal of the waste, and the receptacle must then be placed in that position at the times and for such period as the municipality may require.

(j) The municipality may stipulate separate times on which particular categories of waste are to be collected.

#### 23. Frequency and volume

(3) In relation to the municipal service, the Council may determine:

(a) the quantities of waste that will be collected;

(b) which residential or commercial premises require an increased frequency of the municipal service for reasons of health, safety or environmental protection;

(c) the maximum amount of waste that may be placed for collection without the provision of an additional service or payment of an additional prescribed fee; and

(d)requirements for the provision of waste storage areas and access to such areas in respect of premises which are constructed or reconstructed after the commencement of these By-laws.

(4) The Council may provide, or instruct a generator of waste to provide, an approved receptacle for the storage of domestic waste, general business waste and dailies pending collection, or the Council may provide such receptacle which remains the property of the Council.

(5) In providing the municipal service, the Council may determine or designate:

(a) collection schedules;

(b)locations for placing approved receptacles for collection; and

(c)waste items that are unsuitable for collection and if certain waste is determined to be unsuitable for collection, a process for collection or disposal of such waste should be recommended to the generator or holder of the waste.

(6) The Council may require a generator of domestic waste, general business waste and municipal dailies to compact that portion of the waste that is compactable, if the quantity of relevant waste generated on premises requires

daily removal of more than the equivalent of eight 240-litre bins and if, in the opinion of the Council, the major portion of such waste is compactable.

(7)A holder or generator of domestic waste, general business waste and dailies or an occupier of premises where such waste is stored may elect to compact any volume of waste referred to in subsection (6), and place it into an approved waste receptacle or wrapper, provided—(a)the capacity of the wrapper does not exceed 85 litres and the mass of the wrapper and contents does not exceed 35 kilograms; and(b)after the waste has been compacted and put into an approved waste receptacle or wrapper, the receptacle or wrapper must be stored in a manner which prevents damage to the receptacle or wrapper or any nuisance arising until it is collected.

(8) The Council may at any time review any decision taken by it in terms of subsection (6).

(9) The Council must in writing notify every generator of domestic waste, general business waste and dailies of any decision taken in terms of subsection(4) or (5) relating to his or her premises.

(10) Non-receipt of a notice contemplated in subsection (9), does not affect the application of any provision of these By-laws nor the liability to pay any prescribed fee provided for in these By-laws.

#### 24. Communal collection

(1) The Council shall in high density areas where a sustainable, formalised domestic waste collection service can be rendered, collect the refuse of individual households on a weekly basis.

(2) The Council shall place appropriate bulk receptacles at central communal collection points determined by the Council as suitable for communal collection.

(3) Communal collection points will be clearly demarcated areas.

(4) The bulk receptacles will be in accordance with the Council's specifications and its location will as far as possible—

(a) Allow secure and easy access to the community;

(b)Prevent windblown litter;

(c)Allow easy access for the Council's waste collection vehicles

(5) The waste will as far as reasonably possible be collected once per week or within twenty-four hours of the bulk receptacle being reported full to the Council.

(6) Waste separation at source will be encouraged in respect of communal collection by providing separate bulk receptacles for non-recyclable and recyclable waste at the communal collection points should the Council determine it to be viable.

#### 25. Transportation of waste

1) Anyone transporting waste within the jurisdiction the municipality, must be abided by this by-law:

(a)No person may provide a commercial service as a transporter of waste for disposal within an area owned by or under control of the municipality unless the person has first registered with the municipality as a waste collector.

17

(b) ensure that waste is transported or deposited at a waste transfer station, recycling facility and/or disposal facility licensed to accept such waste

(c) must maintain the receptacle, vehicle or conveyance in a clean, sanitary and roadworthy condition at all times;

(d) must ensure that the receptacle, vehicle or conveyance in which the waste is carried is of a type, design, adequate size and constructed for the type of waste being transported, the vehicle must be approved by the municipality;

(e)must remove the waste in such a manner that will prevent any nuisance resulting therefrom or the escape of the contents or materials therein;

(f) may not cause or permit any waste being transported to become detached, leak or fall from the receptacle, vehicle or conveyance transporting it, except at a waste disposal facility;

g) All transportation of waste must comply with the National Road Traffic Act, 1996 (Act No. 93 of 1996).

(2) A person who contravenes a provision of subsection (1) commits an offence.

3) Any person who transports waste for gain must adhere to the requirements as set out in section 25 of the National Environmental Management: Waste Act, 2008 (Act No. 59 of 2008).

#### 26.Burning of waste

(1) No person may burn waste except at:

(a) an authorised incinerator operated by the municipality;

(b) a place designated by the municipality for such purpose.

(2) A person who contravenes a provision of subsection (1) commits an offence.

#### Part 4 – Building waste – New and demolished buildings

#### 27. Preparation and approval of a building waste management plan

(1) When any site development plan is submitted to the Council for its approval, the person making the submission must simultaneously submit:

(a) a building waste management plan setting out the manner in which all building waste and other waste to be generated in the course of construction will be managed, treated, collected, transported and disposed of; and

(b)proof that all necessary waste management services for the construction activities will be provided by an accredited service provider.

(2) The building waste management plan referred to in subsection

(1)(a) must be referred to the Council for approval.

(3) No site development plan may be approved before the building waste management plan has been approved by the Council.

(4) The owner or developer shall, if no comment from the Council is received by the 15th day after submission of the integrated building waste management plan, approach the relevant office of the Council for a directive.

### 28. Deposit and demonstrating compliance with the building waste management plan

(1) When submitting a building waste management plan for approval, the owner of the land or the developer must pay a refundable deposit of an amount determined by the Council or authorised official in terms of a formula that will be set from time to time, and which amount would be sufficient to cover the costs of cleaning-up or managing building waste if the building waste management plan is not complied with.

(2) A deposit paid in terms of subsection

(1) may only be refunded by the Council if the Council or an authorised official is satisfied that the building waste management plan has been complied with and the owner of the land or the developer has requested the refund.

(3) The request for a refund should be made to the Council in writing and be accompanied by documentation proving compliance with the building waste management plan.

(4) The deposit paid in terms of subsection (1) will be forfeited to the Council if it has not been claimed by the owner of the land or the developer within 24 months of payment or such extended period as the depositee may request on application.

(5) No interest will be payable by the Council on the amount of any deposit held by it in terms of this section.

#### 29. Generation and management of building waste

All generators of building waste must ensure that—

(a) no additions or alteration of any structure should be done without making provision for waste that will be generated from the site;

(b)recyclable and non-recyclable waste is separated;

(c)non-recyclable waste is treated or disposed of in an environmentally sound manner;

(d)until disposal, all building waste, together with the containers used for the storage, collection or disposal thereof, is kept on the premises on which the waste was generated;

(e) the premises on which the building waste is generated, do not become unsightly and no nuisance is caused by accumulated building waste;

(f) any building waste which is blown off or washed away from the premises is promptly retrieved, stored in receptacles or containers;

(g)any structure necessary to contain the building waste is constructed; and(h)any instruction from the Council regarding the management and storage of building waste, including any structures to be constructed is adhered to.

#### 30. Storage of building waste

(1) No person may place building waste on a pavement or sidewalk unless such waste is placed in a skip.

(2) The prohibition in subsection (1) does not apply to the storage of building material which one will utilise in the construction of the building.

19

(3) Every receptacle used for the storage and removal of building waste must-

(a) have clearly marked on it the name, address and telephone number of the person in control of that receptacle;

(b)be fitted with reflecting chevrons or reflectors which must completely outline the front and the back thereof; and

(c)be properly closed at all times other than when actually receiving or being emptied of waste so that no displacement of its contents can occur.

(4) An owner or occupier or any person responsible for the new development, renovations or alterations to a building and new private dwellings must submit to the Council an integrated waste management plan including such information as Council requires prior to the start of the development and also during the development, if so requested by the Council.

(5) Once a container or receptacle is full, it must be disposed of within seven days.

#### 31. Collection and disposal of building waste

(1) The owner or occupier of premises on which building waste is generated or the developer must ensure that the waste is collected and transported by an accredited service provider.

(2) All building waste must be disposed of at an appropriately licensed waste disposal facility, unless—

(a) the Council has given written consent for the building waste to be used for the purpose of land reclamation and all other authorisations required for this have been obtained; or

(b) the building waste will be re-used or recycled by an accredited service provider; or(c) the building waste will be treated at a licensed waste treatment facility.

(3) Any consent given in terms of subsection (2)

(a) must be subject to such conditions as the Council may deem necessary: Provided that in giving or refusing its consent or in laying down conditions, the Council must have regard to—(a) the safety of the public;

(b) the sustainability of the area including the drainage thereof;

(c) the expected manner and times of depositing the waste at the site;

(d) the levelling of the site;

(e) the control of dust; and

(f) any other relevant factors

(4) Every waste generator, building contractor or waste removal contractor is obliged, when depositing waste at a waste disposal site, to obtain and retain for a period of 12 months a weigh bill from the authorised official at the waste disposal site confirming the nature and weight of building waste collected.

(5) It shall be presumed, until the contrary has been proven, that building waste has been disposed contrary to the provisions of this section if the waste generator, building contractor or waste removal contractor is unable to produce a weigh bridge certificate or certificates confirming that—

(a) the building waste was disposed of at an approved waste disposal site; or

(b) an amount of building waste was disposed of at a waste disposal site which could be reasonably expected to been generated from the building operations concerned as determined by the designated representative of the Council.

(6) Any person who directly or indirectly generates building waste or the owner of the property on which such waste is generated shall not store such waste in containers provided by the Council for residential waste and shall remove and dispose of it at a licensed crushing plant or landfill site or any other licensed building waste disposal facility.

(7) When plans are submitted to the Council for its approval in terms of the National Building Regulations and Building Standards Act, 1977 (Act No. 107 of 1977), the person submitting same must submit simultaneously therewith—

(a) an integrated waste management plan setting out what provision is made for collection and disposal of the building and other waste;

(b)what provisions are made to store the waste on their property; or(c)provide a permit to store the waste on the Council's property.

(8) Contaminated building or other waste where the contamination agent is hazardous or dangerous must be deposited at a licensed waste disposal facility for the treatment and disposal of hazardous waste.

(9) The owner of the facility where the building rubble is disposed of shall provide a monthly report to the waste management officer of the mass of such waste deposited at such facility.

(10) The waste generator or the owner of the property on which waste is generated who deposits or stores waste on the property of the Council may be fined for failure to have or produce a permit for such deposit or storage.

(11) When the building control officer or authorised official inspects the property where the building works have been undertaken to check that it has been built in accordance with the approved plans, he or she shall also check if all the building waste has been disposed of.

(12) The owner of the property referred to in subsection (11) will be required to provide the building control officer or authorised official with proof of a weighbridge certificate that he or she has disposed of the full mass of the building rubble at a licensed waste disposal facility for that category of waste prior to an occupancy certificate or any final approvals being granted.

### Part 5 – Tyres, disused vehicles or machinery and scrap metal 32. Storage and disposal

(1) No owner or occupier of premises with an operational area in excess of the statutory determined limit may temporarily accumulate, store or stockpile waste tyres, disused, scrapped, dismantled or recovered vehicles or machinery or scrap metal unless the waste management activity is managed in accordance with the national standards or licensed in terms of national legislation, whichever is applicable.

(2) Waste tyres, disused, scrapped or dismantled vehicles or machinery and scrap metal are not accepted at the Council's own waste handling or waste disposal facilities and any person having to dispose of any of these materials

must dispose thereof at a waste disposal facility as directed by the Council and in terms of the conditions as determined for such waste disposal facility.

(3) The Council may enter the premises of any person involved in the storage and stockpiling of waste tyres, disused vehicles or machinery or scrap metal and request proof of any plans including its integrated waste management plan, licences or other applicable documents to verify compliance with applicable legislation.

#### 33. Management of formal, informal and mobile saloon waste.

1. The owner of formal, informal and mobile hair salon should be responsible for salon waste.

2. The owner of formal, informal and mobile salons should have plan of managing salon waste from the generation to the disposal point.

3. the handling of salon waste should be in the manner of handling the type of salon waste, meaning that you cannot dispose hair as a paper therefore, hair waste must be always in tied plastic before it disposed in the bin.

4. reduce, re-use, recycle and upcycle the salon waste as much as you can.

5. Choose the salon products that are eco-friendly.

#### 34. Management of animal waste

1. any person who is handling the animal carcasses that may decay or cause odour should comply with the safely disposal of carcass to prevent the biohazard to other animals and humans. The person who is handling the carcass should consult municipality for proper disposal of dead animal.

#### **PART 6: PROPRIETARY RIGHTS**

#### 33. Proprietary rights of waste

(1) Waste dumped at a disposal site, becomes the property of the municipality and no person who is not duly authorised by the municipality to do so may remove or interfere with such waste.

(2) A person who contravenes subsection (1) commits an offence.

#### 34. Right of Entry to The Waste Management Property

1) Any duly authorised employee of the municipality is entitled to enter, during normal working hours, property in respect of which the municipality's waste management services are rendered –

(a) generally for ensuring that the provisions of this By-law are complied with.

(b) for collecting and overseeing the collection of waste;

(c) for inspecting the means of access to the property to ensure that the receptacles are kept in a manner required by the municipality and convenient for the collectors.

(2) An owner or occupier of property may not –

(a) deny an authorised employee of the municipality access to the property in the commencement of his or her duties;

(b) omit or refuse to give to an employee of the municipality any information lawfully required for the proper discharge of the employee's duties, or supply false information. (3) A person who contravenes a provision of subsection (2) commits an offence.

### Disposal of Waste

#### 35.Access to disposal site

(1) Only a person appointed who has been appointed to dump waste and has paid the prescribed fees or who is in possession of written permission issued by the municipality that permits him or her to dump such waste at a disposal site and a person who has obtained the written consent of the municipality to recycle any materials or objects on such a site, is entitled to enter the disposal site or to be on the site.

(2) Notwithstanding anything to the contrary contained in this by-law, any employee of the municipality or anybody acting on behalf of the municipality and duly authorised thereto, may enter a disposal site at any time in exercising his or her duties.

(3) A person making use of the disposal site or entering the disposal site, do so at his or her own risk and the municipality accepts no responsibility for the safety of such person or any damages or losses sustained by such person.

(4) A person who enters a disposal site or who is found on such a site in contravention of the provisions of this section commits an offence.

#### 36.Prohibition of Unauthorised Disposal

1)No person may -

- a) Dispose of waste or knowingly or negligently cause or permit waste to be disposed of in or on any land, waterbody or any facility unless that waste is authorised by law; or
- b) Dispose of waste in a manner that is likely to cause pollution of the environment or harm to health and well-being.
- 2) Subsection (1) needs to be complied with if
  - a) The waste was generated as a result of normal household activities and
    - i) The municipality does not render a waste collection service in that area
    - ii) The most environmentally and economically feasible option for the management of the waste was adopted; or
    - iii) The disposal of the waste done to protect human life or as a result of an emergency beyond that person control.

#### 37.On-site disposal

1)The Municipality may, as it deems fit in an area where a municipal waste management service is not already provided, after consultation with the concerned community, declare an area(s) as demarcated for on-site disposal of general waste.

(2) A declaration contemplated in subsection (1) must be published in a provincial gazette and may include but not limited to—

(a) time frames for such a declaration;

(b) minimum standards to be adhered to for on-site disposal; and

(c) quantity of waste that may be disposed.

(3) The Municipality has a right to inspect the areas contemplated in subsection (1) on a regular basis.

#### 38. Accumulating waste

(1) Every owner and occupier of premises must keep those premises clean and free from any waste which is likely to cause a nuisance, harm to human health or damage to the environment.

(2) If waste accumulates on premises so as to constitute a nuisance, or in such a way that it is likely that nuisance will be created, harm to human health or damage to the environment may be caused, the Council may at the owner's or occupier's cost remove the waste or cause the waste to be removed.

(3) Where the Council removes such waste, the owner of the premises or occupier shall be liable for the tariff charge of collecting and removing the waste.

#### 39. Littering

1) The Municipality, or owner of premises in the case of privately owned land, must take reasonable steps to ensure that sufficient and appropriate receptacles are provided for the discarding of litter by the public, in any place to which the public has access.

2)In any public place where a receptacle has been placed for the depositing of litter, the Municipality may put up notices about littering.

3) Prohibition of littering

(1) No person may –

(a) cause litter;

(b) sweep any waste into a gutter, onto a road reserve or onto any other public place;

(c) disturb anything in, or remove anything from any receptacle which has been placed for the purposes of collecting litter in such a manner as to cause the contents of the receptacle to spill or fall onto the ground around it; and

(d) allow any person under his control to do any of the acts contemplated in paragraphs (a), (b) or (c) above.

4) Any person handling waste within the Municipality, either through storage, collection, transportation, recycling or disposal must-

(a) take reasonable measures to prevent nuisance, injury, harm, damage, annoyance or inconvenience to any person and the environment;

(b) take measures to remedy any spillages, harm, damage or nuisance referred to in sub-section (a) above;

(c) at their own cost, clean any waste causing nuisance to any person or the environment;

(d) ensure compliance to the notices contemplated in terms of this by-law; the Municipality may clean or remedy waste causing nuisance to any person or the environment, at the Municipality's cost and claim such cost from the offender.

#### 40. Prohibition of dumping and abandoning articles

(1) No person may deposit or permit the depositing of any waste, whether for gain or otherwise, upon any land or in any building of which he or she is the owner or occupier except if such deposit is made in accordance with the provisions of these By-laws.

(2) Subject to any provision to the contrary contained in these By-laws, no person may leave any article or allow any article under his or her control to be left at a place with the intention of abandoning it.

(3) No person may dump waste.

(4) Any person found guilty of dumping shall be liable for a fine or imprisonment as set out in this By-law.

(5) The Council may take such measures as are necessary to remove and dispose of waste which has been dumped and the person responsible for dumping the waste shall, in addition to any penalties imposed in terms of this By-law, be liable for the Council's costs in removing and disposing of the waste.

#### **CHAPTER 4: WASTE MANAGEMENT INFORMATION SYSTEM**

#### 41. Establishment of the information system

1) The municipality must establish and maintain a waste management information system for collection, analysis and recording on how waste is managed within the municipal area, the information must include –

a) data on the quantity and the type or classification of waste generated, stored, transported, treated, transformed, reduced, re-used, recycled, recovered and disposed of and -

b) A register of –

i) Waste management activities that have been licenced:

ii) the holders of waste management licences authorised to commence the waste management activities recorded

iii) the locations where these waste management activities are or may be conducted.

c) The information system may include any information connected with the management of waste within the municipal area.

#### 42. Purpose of the information System

The purpose of the information system is to assist Jozini Local Municipality to – a) facilitate effective waste management within its area of jurisdiction.

a) gather information and undertake strategic planning regarding potential and actual waste generators, service providers and licensees and accredited permit holders.

b) provide information to waste generators, service providers, licensees and the local community in order to facilitate monitoring of the performance of the municipality, service providers and licensees, and, where applicable, waste generators.

d) furnish information as required by law to the provincial or national government.

e) identify specific data collection methods and the medium and format to be used for purposes of collecting waste management information.

#### 43. Provision of information

1)The municipality may require any waste generator, licensee, service provider or person involved in or associated with the provision of the municipal service or any commercial service within the municipal area to furnish information to the Council which may reasonably be required for the information system, and which may concern-

a) waste handling, waste treatment and waste disposal facilities;

b) quantities and classes of waste generated

c)significant sources of waste generation and the identification of the generators of waste

d)management of waste by waste generators

e) markets for waste by class of waste or category

2) The municipality may determine when and how often information must be furnished.

#### 44. Registration and provision of waste information

(1) Any person who conducts an activity, which has been identified in terms of provincial and/or national waste information system must, upon request, present to the Municipality proof that such an activity is registered and reporting the required information.

(2) The Municipality may, at its own discretion and as reasonably possible, require any facility, person of activity to register and report to the Municipality any other information for the purpose of facilitating effective waste management within its jurisdiction.

3)Registration on the waste information system is subject to the payment of a registration fee the relevant municipality. Such fee is to be published by notice in the provincial gazette and will be applicable from the date of its publication.

#### 45. Registration and Reporting to the Waste Management Information System

1) Any person conducting an existing activity as set out in this By-law or a waste management activity as listed in Annexure 1 of the National Waste Management Regulations, must apply to the Local Municipality in which they are conducting such activities to be registered on the waste management information system within ninety (90) days of the coming into operation of these by-laws.

(2) Any person commencing such an activity after the promulgation of the bylaws must apply to be registered on the waste management information system thirty (30) after the commencement of such activity.

(3) Where a person conducts more than one activity in different facilities, such activities must be registered individually.

(4) Registration on the waste information system is subject to the payment of a registration fee to the participating local municipality. Such fee is to be published by notice in the provincial gazette and will be applicable from the date of its publication.

5) A registered person must notify the responsible local municipality of any changes in respect of that person's registration certificate within thirty (30) days of such change occurring.

6) If a registered person transfers ownership of the business or no longer undertakes the activity which caused that person to register, the registered person must notify the responsible local municipality in writing within thirty (30) days prior to the business being transferred or the activity being discontinued. 7) Any person who conducts an activity, which has been identified in terms of

local, provincial and/or national waste information systems must, upon request, present to the responsible municipality proof that such an activity is registered and the required information is reported.

8) A person conducting an activity as contemplated in sub-section (1) of this section, must report accurately on waste quantities and the types of wastes and on any other information as may be required by the responsible municipality on a timeframe stated by the municipality to the Waste Management Information System and keep record of all such information for a period of 5(five) years.

#### Part 2: Establishment of a Local Municipal Waste Management Forum 46. Formation of a Local Municipal Waste Management Forum

(1) Jozini Local Municipality, in pursuance of section 28 of the Intergovernmental Relations Framework Act, 2005 (Act No. 13 of 2005) is to establish a Local Municipal Waste Management Forum to promote and facilitate integrated waste management services between the Jozini Local Municipality and local waste management affected and interested stakeholders.

#### 47. Composition of the Local Municipal Waste Management Forum

- 1. A local Municipal Waste Management Forum shall consist of
  - a) The waste management officer of the local municipality;
  - b) The waste management officers of the local health institutions
  - c) In the event of no waste management officer being appointed, a duly authorised official appointed by the municipal manager Jozini local municipalities.
  - d) uMkhanyakude District Municipality: Environmental Management Coordinator
  - e) Department of Environment, Forestry and Fisheries (DEFF): Local Government Support
  - f) Department of Economic Development, Tourism and Environmental Affairs: Control Waste Officer
  - g) Department of Health: Waste Officers
  - h) KZN Ezemvelo-Wildlife: Environmental Management Officer
  - i) Department of Water Affairs (DWA)
  - j) ISimangaliso Wetlands Park Authority
  - k) Jozini Tax Association
  - I) Jozini Business Chamber

(2) The waste management officer or authorised official of Jozini Local Municipality will be the chairperson of the forum.

(3) The chairperson may invite any other person to the meeting not mentioned in sub-section

#### 48. Role of the Local Municipal Waste Management Forum

(1) The role of the local municipal waste management forum is to serve as a consultative forum local municipality and the stakeholders to discuss and consult each other on matters of mutual interest, including –

(a) the implementation of national and provincial policy and legislation relating to waste management services affecting local government interests in the district.

(b) the provision of waste management services in the local municipality.

(c) the coordination and alignment of such waste management services in the local municipality.

(d) planning and development of waste management strategies and the regulation of waste management services in the local municipality.

(e) to coordinate and align the functions of the various authorised officials appointed by Jozini local municipality in exercising their powers under these by-laws.

(f) to settle any specific disputes relating to waste management services without resorting to judicial proceedings.

(g) any other matter of strategic importance to waste management services which affect the interests of the local municipality.

#### 49. Meetings of the municipal waste management forum

(1) The chairperson of the local municipal waste management forum -

(a) convenes a meeting of the forum; and

(b) determines the agenda for the meeting of the forum.

(2) Suggestions for inclusion in the agenda for a meeting may be submitted by local municipal waste forum members to the chairperson.

3)The chairperson of Jozini local municipal waste management forum presides at meetings of the forum, but if that chairperson is absent form a meeting, the members present must elect another member to preside at the meeting.

4)The forum must meet with service providers and accredited permit holders and other role players concerned with the development of waste management services in the district at least once a year to coordinate the effective provision of services and planning in the district.

5) Jozini Local Municipality will be for providing administrative and other support services to the forum.

#### CHAPTER 5: MUNICIPAL SERVICES

#### 50. Accessibility to Municipal Services

1) Jozini Local municipalities has a duty to progressively ensuring efficient, affordable, economical and sustainable access to municipal waste collection services.

2)The duty referred to in subsection (1) is subject to -

28

(a) the obligation of the members of the local community to pay the prescribed fee, for the provision of the municipal service, which must be in accordance with any nationally prescribed norms and standards for rates and tariffs.

b) the right of the municipality to differentiate between categories of users and geographical areas when setting service standards and levels of service for the provision of the municipal service, without compromising service equity.

c) any regulations or other guidelines issued in terms of the National Environmental Management: Waste Act, 2000 (Act 59 of 2008) relating to waste collection, storage and transport.

3)The Jozini Local Municipality has a duty to progressively ensure efficient, affordable, economical and sustainable access to the municipal waste disposal services as defined in sub- section 1 of these by-laws.

(4) The duty referred to in sub-section (3) is subject to -

(a) local municipality adopting a tariff which must reflect the costs reasonably associated with rendering the service of transportation, establishment, operation and management of such bulk waste transfer facilities and waste disposal sites as may be required, including capital, operating, maintenance, administration replacement closure, rehabilitation and post closure monitoring costs and interest charges.

b) A participating local municipality making use of waste disposal services is liable for the payment of prescribed fees for such services and is not exempted from or entitled to a reduction of such prescribed fees due to non-usage, partial or limited use of such services.

5) The local municipality in accordance and subject to the provisions of this Bylaw provide, to users of the service at a cost prescribed by the municipality – (a) for the collection of waste on a regular basis, except waste in its area, which is situated at a place which is so isolated or inaccessible that the cost of collecting it would be unreasonably high; and

(b) access to facilities for the recovery and disposal of waste.

6)The Jozini Local municipality must notify all local municipalities and users of waste management services of any decisions taken in terms of this By-law.

#### 51. The Provision of the Municipal Services

1)In relation to the local municipal services, the municipality may determine:

a) which residential or commercial premises require an increased frequency of the municipal service for reasons of health, safety or environmental protection.

b) requirements for the provision of waste storage areas and access to such areas in respect of premises which are constructed or reconstructed after the commencement of these By-laws.

2)The municipality may provide, or instruct a generator of waste to provide, an approved receptacle for the storage of domestic waste and business waste pending collection or the municipality may provide such receptacle which remains the property of the municipality.

3)The municipality must in writing notify every generator of domestic waste and business waste of any decision taken in terms of subsection (1) or (2) relating to his or her premises.

4)Non-receipt of a notice contemplated in subsection (3), does not affect the application of any provision of these By-laws nor the liability to pay any prescribed fee provided for in these By-laws.

5) In providing the municipal service, the municipality may determine or designate-

(a) locations for placing approved receptacles for collection;

(b) which types of waste generated by the occupier of any premises are separable for the purposes of recycling and the conditions for their separation, storage or collection; and

(c) which waste items are unsuitable for collection because they do not constitute domestic waste, and if waste is determined to be unsuitable for collection, a process for collection of such waste should be recommended to the owner of the waste.

(d) the right of the local municipality is to differentiate between different categories of users, services, service tariffs, geographical and other matters in accordance to its local municipalities as long as the differentiation does not amount to unfair discrimination.

### **52. Service Providers/Contractors**

(1) Local municipalities may discharge any of their obligations by entering into a service delivery agreement with a service provider in terms of the Local Government: Municipal Systems Act, 2000(Act No. 32 of 2000) or in terms of a Public Private Partnership Agreement as contemplated in section 120 of the Local Government: Municipal Finance Management Act, 2003 (Act No. 56 of 2003).

2)Service providers must provide services in accordance with the relevant service delivery agreement or Public Private Partnership Agreement and must at all times accord with the provisions of these by-laws.

3) Any reference in these by-laws to "the local municipality or service provider" should be read as the local municipality if it has not entered into a service delivery agreement and should be read as service provider if the local municipality has entered into a service delivery agreement.

4)Service providers must provide services in accordance with the relevant service delivery agreement or Public Private Partnership Agreement and must at all times accord with the provisions of these by-laws.

### 53. Charges and fees

(a) The local municipality may fix the charges payable for the removal of waste from property or the disposal of waste at a disposal site controlled by the municipality.

(b) Should a person fail to pay the fee on the date determined by the municipality, the municipality may apply the debt collection procedures provided for it in its Customer Care and Revenue Management By-laws.

### 54. Agreement of service and Liability to pay for municipal service

(1) The Council shall render a service for the collection of business and domestic refuse from premises at a prescribed fee and the owner or occupier premises shall make use of the refuse collection service provided by the Council.

(2) The occupier of premises or, in the case premises being occupied by more than one occupier, the owner of such premises on which business or domestic waste is generated, shall where a collection service is available, within seven days after such occupation or where there are changes in such occupation notify the Council in writing—

(a)that the premises are occupied by one or more occupiers; and (b)whether the collection service is for business or domestic purposes.

(3) If the applicant for services in terms of subsection

(2) is not the owner, the Council shall require any owner to be bound jointly and severally as surety and co-principal debtor with the consumer, for payment of any prescribed fees payable to the Council in terms of this bylaw.
(4) The refuse collection service rendered in terms of subsection

(1) shall be in accordance with the agreement for services concluded with the Council; which agreement shall, subject to terms, conditions and prescribed fees determined by the Council, be amended in writing to make provision for an increase in the frequency and/or volume of the refuse removal service rendered should it be required by the Council in giving effect to this bylaw or in response to a request by the owner or occupier of residential or business premises.

(5) An owner or occupier of premises may contract with an accredited service provider to collect its refuse but shall not be entitled to exemption from or a reduction in the prescribed fee determined by the Council merely on the grounds that no or limited use is made of the service rendered by the Council

(6) An owner or occupier of premises is liable to pay the Council the prescribed fee for the provision of refuse collection services on the due date for payment stipulated in the account and is not entitled to exemption from, or reduction of the amount of such fee by reason of not making use or of making partial or limited use of the service, failing which the Council will deal with the matter in accordance with its Credit Control and Debt Collection Bylaws.

(7) Non-receipt of an account does not relieve the person concerned of the liability to pay a prescribed fee before or on the due date.

(8) Availability tariffs may be charged on vacant plots, as determined by the Council from time to time.

(9) The Council will determine which waste items are unsuitable for collection because they do not constitute domestic waste or business waste or could be classified as bulky waste, and waste is determined to be unsuitable for collection, a process for removal and disposal of such waste shall be

recommended by the Council to the owner of the waste or occupier of the premises.

(10) If the Council's scheduled refuse collection services are interrupted for whatever reasons, the Council will resume the service as soon as reasonably possible and address backlogs as a matter of priority.

(11) Complaints about the refuse collection service will be dealt with in accordance with the Council's Customer Care Policy.

(12) The owner or occupier of the premises must notify the Council in writing when the removal of refuse is no longer required in which case the prescribed fees shall be payable until the end of the calendar month following after the month in which the notice is received unless subsection (5) applies.

### 55. Determination of tariffs and charges

(1)The waste management service tariffs and charges will be determined in terms of the Tariff Policy and Tariff By-law of the Council in compliance with Section 74 of the Local Government: Municipal Systems Act (Act 32 of 2000) and National Environmental Management: Waste Act (Act 59 of 2008): National Pricing Strategy, as amended.(2)The applicable tariff in respect of service rendered by the Council may be adjusted by the Council from time to time in accordance with applicable legislation and policy.

### 56. Indigent households

(1) The Council will differentiate between households based on indigence but not service level in accordance with the National Policy for Provision of Basic Refuse Removal for Indigent Households 2010 and other applicable policies and legislation.

(2) The Council will provide basic refuse removal services within the bounds of its financial stability and capability.

(3) The Council must review and amend the qualification criteria for indigent support for basic refuse removal services on a regular basis as provided and when necessary.

(4) Indigent households must formally apply using the municipal system as specified and will qualify for such support according to the specified criteria or principles as laid down by the Council.

(5) Furnishing false information in the application referred to in subsection

(4) above is an offence liable on conviction to a penalty as provided for in this by-law.

(6) Indigent households registered for the free basic refuse removal services must be re-evaluated after a given period of time as specified by the Council.

### CHAPTER 6: RECYCLING OF WASTE

### 57. Reduction, Re-use, Recycling and Recovery of Waste

(a) Reuse, recycling or recovery of waste must be undertaken in a manner which complies with the Waste Act and any other applicable law.

(b) All persons must ensure that waste is avoided, or where it cannot altogether be avoided, minimised, reused, recycled or recovered wherever possible and disposed in an environmentally sound manner.

(c) Any person who is undertaking the reduction, reuse, recycling or recovery of waste, including scrap metal dealers, waste treatment facilities and formalised recycling groups must before be undertaking that activity make sure that the activity is less harmful to the environment than disposal of such waste.

d) Reduction, reuse, recycling and recovering of waste should result in less environmental harm.

e) all the street vendors of vegetables and fruits should be responsible for the recycling of organic waste are generating and organic waste should be recycled to farmers for composting.

F) All formal and informal (street vendors) selling food should be responsible for food waste and should be used to feeding other domestic animals such dogs or for pig farming to control food waste that remains in commercial areas such as skop bones.

### 58. Obligation to Separate Waste into Recyclables and Non-recyclables

1)The Municipality may require any person or owner of premises to separate their waste and use different receptacles provided by the Municipality or service provider.

2) In cases where the Municipality, service provider or industry has provided separate receptacles for recyclable material, no person may use other receptacles for recyclable material.

(3) The local Municipality may prescribe, by notice published in a provincial gazette, that from a prescribed date generators or holders of particular categories of waste must, for purpose of recycling, separate those categories of waste and must store, dispose of or treat the separated waste in the manner prescribed in the notice.

(4) Failure to comply with a notice published pursuant to sub-section (3) is an offence.

### 59. Storage, Separation and Collection of Recyclable Domestic Waste

1) Any person who is undertaking any activity involving reduction, re-use, recycling or recovery of waste including scrap dealers, by-back centres and formalised recycling groups must before be undertaking that activity, make sure that the activity is less harmful to the environment than the disposal of such waste and must notify the Municipality of an intention to undertake such an activity in writing.

2) Any person undertaking the activities contemplated in subsection (1) must adhere to the requirements set out in national or provincial legislation.

### CHAPTER 7: LICENCE AND CONTRACTS 60.Waste Transporter Registration

(1) No person may provide a commercial service as a transporter of waste for disposal within an area owned by or under control of the municipality unless the person has first registered with the municipality as a waste collector.

(2) A person who wishes to register as a transporter of waste must, subject to the provisions of the municipality, submit the required application form and, where applicable, substantiating documentation to the municipality for consideration.

(3) The municipality may, for the purposes of considering an application, require additional information.

(4) After consideration of the application for registration, the municipality must –

(a) approve the application subject to such conditions it may deem necessary, and issue proof of registration; or

(b) reject the application and supply reasons for the rejection.

## 61. Registration

(1) A person who wishes to register as a transporter of waste must provide the municipality with the following information at least 14 days before initiating a service:

(a) his or her name, residential and postal address, and if a company or close corporation, its registration number, names of its directors or members and the address of its registered head office;

(b) a description of the nature of the waste management services provided or intended to be provided;

(c) a specification of the scope of the service, including -

(i) the number of clients served or intended to be served at the time of registration;

(ii) the geographical area of operation; and

(iii) the disposal facilities owned or intended to be utilised for the disposal of waste collected.

(2) A person making use of the services of a transporter of waste must satisfy himself or herself that the contractor is registered with the municipality as a transporter of waste and that such transporter of waste may collect and dispose of the category of waste that the person intends to dispose of.

3) A registered transporter of waste must -

(a) when issued with a weighbridge receipt, keep such weighbridge receipt for 12 months as proof of safe disposal of the waste that has been collected; and

(b) provide his or her commercial clients with a receipt of the amounts and types of waste that have been collected for subsequent waste treatment or disposal.

(4) A person who contravenes the provisions of sub-section 3 commits an offence, and such person may be deregistered as a transporter of waste.

### 62. Supervision of registered waste transporters

(1) An authorised official of the municipality-

(a) may inspect the activities of a registered waste transporter and is entitled to enter the workplace of the transporter.

(b) may request to view the transporters weighbridge receipts for the previous 12-month period as proof of safe disposal; and

(c) must keep a register recording each inspection that has been undertaken. (2) If a registered transporter fails to comply with the provisions of the municipality at three inspections over a period of two years, the authorised official may recommend that the municipality deregister such transporter of waste, provided that the consecutive inspections occur at not less than four month intervals.

## CHAPTER 8: COMPLIANCE AND ENFORCEMENT

### 63. Notice of compliance and representations

(1) If a person is contravening a provision of this By-law, an official may in writing issue a compliance notice and serve it on the person concerned to take remedial measures.

(2) A notice must state -

(a) the name and residential and postal address of the affected person;

(b) the nature of the contravention, nuisance, harm to human health or damage to the

environment that the affected person is causing or is likely to cause;

(c) in sufficient detail to enable compliance with the notice, the measures required

to remedy the nuisance, harm to human health or damage to the environment;

(d) that the person must within a specified time period take measures to comply with

the notice, to diligently continue with the measures, and to complete the measures before a specific date; and

(e) that failure to comply with the requirements of the notice within the period contemplated in paragraph (d) is an offence; and that written representations may, within the time period stipulated under paragraph (d), be made to the municipality at a specified place.

(3) If a person fails to comply within the stipulated time period with the requirements stipulated in the notice –

(a) the municipality may perform the steps required in the notice, and should the municipality incur any costs as a result of performing such steps, it may recover any reasonable costs irrespective of criminal proceedings have been or not been instituted against a person; and

(b) the person commits an offence.

4)The municipality may conduct further investigations to verify the facts if necessary, and the results of the investigation must be made available to the person, who must be given an opportunity of making a further response if he or she so wishes, and the municipality must also consider the further response.

5) The municipality must, after consideration of the representations and response, if there be such a response, make an order in writing and serve a copy of it on the person.

(6) The order contemplated in subsection (5) must -

(a) set out the findings of the municipality;

(b) confirm, alter or set aside in whole or in part, the notice of compliance; and (c) specify a period within which the person must comply with the notice/order made by the municipality.

(7) If the notice of compliance is confirmed, in whole or in part, or is altered but not set aside, the municipality will inform the person that he or she –

(a) must discharge the obligations set out in the notice; or

(b) may elect to be tried in court.

## 64. Serving of the compliance Notice

(1) Any notice or other document that is served on a person in terms of this Bylaw, is regarded as having been served –

(a) when it has been delivered to that person personally;

(b) when it has been left at that person's place of residence or business in the Republic with a person apparently over the age of sixteen years.

(c)when it has been posted by registered or certified mail to that person's last know residential or business address in the Republic and an acknowledgment of the posting thereof from the postal service is obtained.

(d) in the event of a body corporate, when it has been delivered at the registered office of the business property of such body corporate.

(2) Service of a copy shall be deemed to be service of the original.

(3) Any legal process is effectively and sufficiently served on the municipality when it is delivered to the municipal manager or a person in attendance at the municipal manager's office.

## CHAPTER 9: ADMINISTRATIVE MATTERS

### 65. Exemptions

(1) Any person may by means of a written application, in which the reasons are given in full, apply to the Municipality for exemption from any provision of this by-law.

2) The Municipality may -

(a) grant an exemption in writing and the conditions in terms of which, if any, and the period for which such exemption is granted be stipulated therein;

(b) alter or cancel any exemption or condition in an exemption; or

(c) refuse to grant an exemption.

(3) In order to consider an application in terms of subsection (1), the municipality may obtain the input or comments of the owners or occupants of surrounding premises.

(4) An exemption does not take effect before the applicant has undertaken in writing to comply with all conditions imposed by the municipality under subsection (2), however, if an activity is commenced before such undertaking has been submitted to the Municipality, the exemption lapses.

(5) If any condition of an exemption is not complied with, the exemption lapses immediately.

### 66. Appeal

A person whose rights are affected by a decision delegated by the municipality may appeal against that decision by giving written notice of the appeal and the reasons therefore in terms of section 62 of the Local Government: Municipal Systems Act, Act 32 of 2000 to the municipal manager within 21 days of the date of the notification of the decision.

### 67. Offences

(1) Any person who –

(a) obstructs or hinders the Municipality in exercising the powers or performance of functions

or duties as outlined in this by-laws;

(b) contravenes or fails to comply with any provision of these by-laws; or

(c) fails to comply with the terms of a notice served upon him or her in terms of these by-laws,

shall be guilty of an offence.

### 68. Repeal

The provisions of any by-laws previously promulgated by the municipality or by any of the disestablished municipalities now incorporated in the municipality, are hereby repealed as far as they relate to matters provided for in this By-law.

### 79. Penalties

A person who has committed an offence in terms of this by-law is liable upon conviction to a fine or imprisonment or to both fine and imprisonment and, in the case of a continuing offence, to an additional fine or an additional period of imprisonment or to such additional imprisonment without the option of a fine or to both such additional fine and imprisonment for each day on which such offence is continued and, a further amount equal to any costs and expenses found by the court to have been incurred by the municipality as result of such contravention or failure.

### 70. Short title and commencement

(1) These by-laws are called Waste Management By-laws of Jozini Local Municipality, and take effect on the date determined by the Municipality in the provincial gazette.

### MUNICIPAL NOTICE 316 OF 2023



### RICHMOND LOCAL MUNICIPALITY

# RESOLUTION ON LEVYING PROPERTY RATES IN TERMS OF SECTION 14 OF THE LOCAL GOVERNMENT: MUNICIPAL PROPERTY RATES ACT, 2004. (ACT NO. 6 of 2004). FOR THE FINANCIAL YEAR 1 JULY 2023 TO 30 JUNE 2024

### MUNICIPAL NOTICE NO: 6.2-30052023 of 2023

Date: 30 May 2023

Notice is hereby given in terms of section 14(1) and (2) of the Local Government: Municipal Property Rates Act, 2004; that the Council resolved on 30 May 2023 by way of council resolution number 6.2-30052023, to levy the rates on property reflected in the schedule below with effect from 1 July 2023.

Category of property	Cent amount in the Rand determined for the
	relevant property category
Residential Property	0.0088122 c/R
Business, Commercial Property	0.0177909 c/R
Industrial Property	0.0177909 c/R
Vacant Land	0.0267906 c/R
Agricultural Property	0.0022030 c/R
Public Service Purposes	0.0177909 c/R
Public Service Infrastructure	0.0022030 c/R
Public Benefit Organisation Property	0.0022030 c/R
Place of Worship S17(I)	0.0022030 c/R
Municipal	0.0022030 c/R
Protected area S17 ('E)	0.0022030 c/R
Communal Property	0.0022030 c/R

Full details of the Council resolution and rebates, reductions, exemptions and exclusion specific to each category of owners of properties or owners of a specific category of properties as determined through criteria in the municipality's rates policy are available for inspection on the municipality's office, website (www.richmond.gov.za) and public libraries within the municipality's jurisdiction.

### General:

- Rates will be payable monthly in ten (10) equal instalments with the first instalment payable on 30 September 2023 and the last instalment payable on 30 June 2024.
- 2. The final date for payment of Annual rates will be 28 February 2024.
- 3. The date on which the determination of rates comes into operation is 1 July 2023.
- Any arrear rates will be subject to legal action as per the municipality's Debt Collection and Credit Control Policy.
- Any rates that are not paid on the due date will be subject to interest at the rate of 1.25% per month or part thereof.
- A collection fee of 10% will be raised on the amount outstanding as at 1 April 2024 for annual rates and 1 June 2024 for monthly rates.
- 7. The date on which the notice was first displayed on the Municipal Notice Board is 8<sup>th</sup> June 2023.

### AMENDMENTS TO TARRIFS 2023/2024 FINANCIAL YEAR

Notice is hereby given in terms of section 75A (3)(b) of the Local Government Municipal Systems Act (Act 32 of 2000), that the Richmond Municipal Council by resolution taken 30 May 2023 resolved to amend its tariffs in respect of the following:

- 1. Refuse Removal
- 2. Building Plan Fees
- 3. Cemetery Fees
- 4. Dogs
- 5. Drainage Plan Fees
- 6. Encroachments
- 7. Hire of Municipal Halls, Kitchen Equipment and Fittings
- 8. Library Fees
- 9. Sanitary Services
- 10. Town Planning Fees
- 11. Miscellaneous

The proposed amendments are available for inspection at the municipal offices during normal working hours and will be displayed on the municipal notice board at the municipal offices, library and halls.

The date at which this notice was first displayed on the municipal on the municipal notice board is 8<sup>th</sup> June 2023. The above tariffs are excluding Value Added Tax and will come into operation on 1<sup>st</sup> July 2023.

### **B E MSWANE: MUNICIPAL MANAGER**

57 SHEPSTONE STREET, RICHMOND 3780

2

### **MUNICIPAL NOTICE 317 OF 2023**



# NOTICE OF PUBLICATION AND INVITATION TO COMMENT ON THE PROPOSED AMENDEMENT TO THE KZN GAMING RULES OF 2013

- In terms of section 4(1)(b) and 4(3) of the Promotion of Administrative Justice Act, 2000 (Act No. 3 of 2000) as amended, notice is hereby given of the proposed Amendments to Gaming Rules of 2013.
- A copy of the proposed Amendment is available at the offices of the Board at KZNGBB House 1 George McFarlane Lane, Redlands Estate, Wembley, Pietermaritzburg or on the Board's website at <u>www.kzngbb.org.za</u>
- Interested persons are hereby invited to submit written comments and/or representations in respect of any aspect of the proposed amendments by no later than 16h00 on the 21<sup>st</sup> of July 2023. Representations must contain at least the following information:
  - (a) The exact part of the proposed amendments to which the representations relate;
  - (b) The ground(s) on which representations are made; and
  - (c) The name, address and telephone number of the person submitting the representations.

Any representations that do not contain all of the above information will not be considered by the Board.

Representations should be addressed to:

The Chief Executive Officer KZNGBB House,	The Chief Executive Officer 18 <sup>th</sup> of Floor,
1 George McFarlane Lane,	The Marine Building,
Redlands Estate, Wembley, Pietermaritzburg,	22 Dorothy Nyembe Street Durban
3200	4000
Or Mailto: mbazanas@kzngbb.org.za	Or Mailtto: mbazanas@kzngbb.org.za

### **GENERAL EXPLANATORY NOTE:**

[ ] Words in bold type in square brackets indicate omissions from existing enactments Words underlined with a solid line indicate insertions in existing enactments

### SCHEDULE

### Amendment of Rule 1.1

1. Rule 1.1 of the Rules is hereby amended : -

(a) by the substitution for the heading of Rule 1.1 for the following heading:

"1.1 Promulgation, Amendment, Modification, **[and]** Repeal <u>and Recovery of</u> <u>Costs</u>"

(b) by insertion, in Rule 1.1, of subrule (4), subrule (5) and subrule (6) after subrule (3):

<u>"(4) The Board may levy a fee, on a cost recovery basis and in accordance with a tariff</u> <u>determined by the Board, on a licensee or registrant for any service rendered by the</u> <u>Board at a special instance and request of a licensee or registrant.</u>

(5) A licensee or registrant who applies for any approval in terms of these Rules shall be liable for all direct expenses incurred by the Board in respect of any investigations or certification or verification undertaken by the Board, including the costs of time spent by the Board on the application or certification or verification which cost shall be in accordance with a tariff determined by the Board: Provided that the Board may require such licensee or registrant to lodge with it such security, as the Board may determine, before conducting any investigation or certification or verification.

### Amendment of Rule 19.2

2. Rule 19.2 of these Rules is hereby amended by the substitution of Rule 19.2 for the following

\_

<u>"(1)</u> These Rules must be applicable to all applicants, bingo licensees, manufacturers, suppliers, and maintenance providers within the bingo industry.

(2) The provisions of Part 3 of these Rules shall apply with necessary changes to any bingo hall or bingo licensee that operates limited payout machines under the authority of a bingo licence issued in terms of the KwaZulu-Natal Gambling Act, 1996 (Act No. 10 of 1996)."

### Short Tile

3. These amendment Rules shall be called KwaZulu-Natal Gaming Amendment Rules of 2022.

### MUNICIPAL NOTICE 318 OF 2023

### RAY NKONYENI LOCAL MUNICIPALITY

### FINAL SPATIAL DEVELOPMENT FRAMEWORK 2023-2027

Notice is hereby given in terms of section 20(1) of the Spatial Planning and Land Use Management Act, 2013 (Act 16 of 2013) (hereinafter referred to as SPLUMA), that council of Ray Nkonyeni Municipality has adopted the Final Spatial Development Framework (SDF) during the council meeting held on 30 May 2023. The Spatial Development Framework guides the Municipality in the implementation of its vision, mission and developmental objectives contained in the Ray Nkonyeni Integrated Development Plan (IDP).

An SDF is described by the Local Government Municipal System Act, 2000 (Act 32 of 2000), as a component of the Integrated Development Plan which municipalities are obligated to adopt as contemplated in section 25(1) of the said Act. A municipality is also obliged to adopt such SDF for purposes of the provisions of SPLUMA. The SDF details the spatial policies, strategies and implementation mechanism that may or may have not been carried over from previous SDFs, as well as those that have been amended or added. It also includes those components as contemplated in section 21 of SPLUMA.

Copies of the Final Spatial Development Framework are available at the following Municipal Offices, Libraries, and the Ray Nkonyeni Municipality website (www.rnm.gov.za)

PLACE	VENUE	ADDRESS
Municipal Offices	Main Office	10 Connor Street
	Uvongo	666 Crescent Road
	Ezinqoleni	Main Harding Road
Libraries	Hibberdene Library	124 Minerva Crescent
	Margate Library	North Avenue Margate
	Port Shepstone Civic Centre	10 Connor Street
	Gamalakhe Library	Ray Nkonyeni Road, Gamalakhe
	Port Edward	354 Owen Ellis Dr, North Sand Bluff

Written comments may be submitted in writing for the attention of Ms. Nelisiwe Sithole by email (<u>Nelisiwe.Sithole@rnm.gov.za</u>) or Ms. Lindelwa Ndlela (<u>Lindelwa.Ndlela@rnm.gov.za</u>) within 60 days from the date of publication of this notice.

K J ZULU MUNICIPAL MANAGER P.O. Box 5 PORT SHEPSTONE, 4240

### **MUNICIPAL NOTICE 319 OF 2023**



### DR NKOSAZANA DLAMINI-ZUMA MUNICIPALITY PUBLIC NOTICE FINAL BUDGET, TARIFFS OF CHARGES AND FINAL BUDGET RELATED POLICIES FOR 2023/2024

Notice is hereby given in terms of Chapter 4 the Municipal Systems Act, No. 32 of 2000, read with Section 22 of the Municipal Finance Management Act, No. 56 of 2003 and in terms of Section 16(1) of the MFMA that states that the Municipal Council must for each financial year approve an annual budget before the start of the financial year.

The Honorable Mayor of Dr Nkosazana Dlamini Municipality tabled the Final Budget for 2023/2024 to the Municipality's council meeting that was held on the **30<sup>th</sup> May 2023**.

The 2023/2024 Final Budget, tariffs for all charges and budget related policies would be available for public and state holders viewing at our offices, Main Street Creighton, 32 Arbuckle Street Himeville, Municipal Libraries and on the website at <u>www.ndz.gov.za</u>, Twitter: NDZMunicipality and on our Facebook: Dr Nkosazana Dlamini-Zuma Municipality.

2023/2024	2024/2025	2025/2026
DRAFT BUDGET	BUDGET YEAR	BUDGET YEAR
51 563 959	54 090 593	56 632 851
4 421 331	4 637 976	4 855 961
1 112 762	1 167 287	1 222 150
552 475	579 547	606 785
202 347 000	211 943 000	208 681 000
11 491 036	12 054 096	12 620 639
5 088 986	5 338 346	5 589 248
276 577 549	289 810 845	290 208 634
93 451 421	98 017 116	102 623 921
12 483 886	13 095 596	13 711 089
16 301 869	17 600 661	18 404 392
61 146 868	63 656 488	65 634 638
15 620 253	16 385 645	17 155 773
65 788 659	69 012 304	72 255 882
264 792 956	277 767 810	289 785 695
31 779 000	33.078.000	34 431 000
		54 574 676
, , ,		89 005 676
91 /94 000	63 202 810	89 005 070
7 561 005	7 000 000	7 314 000
356 586 956	362 970 620	378 791 371
	DRAFT BUDGET           51 563 959           4 421 331           1 112 762           552 475           202 347 000           11 491 036           5 088 986           276 577 549           93 451 421           12 483 886           16 301 869           61 146 868           15 620 253           65 788 659           264 792 956           31 779 000           60,015,000           91 794 000	DRAFT BUDGET         BUDGET YEAR           51 563 959         54 090 593           4 421 331         4 637 976           1 112 762         1 167 287           552 475         579 547           202 347 000         211 943 000           11 491 036         12 054 096           5 088 986         5 338 346           276 577 549         289 810 845           93 451 421         98 017 116           12 483 886         13 095 596           16 301 869         17 600 661           61 146 868         63 656 488           15 620 253         16 385 645           65 788 659         69 012 304           264 792 956         277 767 810           31 779 000         33 078 000           60,015,000         52 124 810           91 794 000         85 202 810

#### ANNEXURE 2: PUBLIC NOTICE

#### PUBLIC NOTICE ON FINAL TARIFFS OF CHARGES FOR 2023/2024

Notice is hereby given in terms of the Local Government Municipal Systems Act No. 32 of 2000 and Municipal Property Rates Act No.6 of 2004, that the Final Budget of the Dr Nkosazana Dlamini Zuma Municipality for 2023/2024 in terms of the Local Government Municipal Finance Management Act No. 56 of 2003.

FINAL TARIFFS Dr Nkosazana Dr Nkosazana Dlamini Dlamini Zuma Goods /Service Zuma Municipality Tariffs 2022/2023 Municipality Tariffs 2023/2024 1,84 RAT01: RESIDENTIAL PROPERTIES 1,75 RAT02: BUSINESS, COMMERCIAL, INDUSTRIAL PROPERTIES 2,79 2 94 RAT03: AGRICULTURAL PROPERTIES 0,46 0,44 1,84 RAT04: PUBLIC SERVICE PURPOSES 1,75 RAT05: PUBLIC SERVICE INFRASTRUCTURE 0,44 0,46 RAT06: PUBLIC BENEFIT ORGANISATION 0,44 0,46 RAT10: RESIDENTIAL SMALL HOLDING 1,75 1,84 RAT12: VACANT LAND 1,75 1,84 UNAUTHORISED USE OF RESIDENTIALLY ZONED PROPERTIES 5,25 5,53 UNAUTHORISED USE - BUSINESS, COMMERCIAL, INDUSTRIAL PROPERTIES 8,37 8,81 MULTIPURPOSE\* \*Multiple properties will be rated according to the multiple purposes as defined in the Act. This is defined as properties that have multiple use categories; however, all the categories will be billed on the same stand and account REFUSE REMOVAL 804 Government Housing 764 Residential Properties 4 542 4 783 1 4 9 2 1 571 Residential Properties: Creighton, Bulwer and Donnybrook 4 542 4 783 Tourism & Hospitality Urban properties Agriculture & Residential smallholding properties 4 5 4 2 4 783 107 187 112 868 Bulk Refuse Goods /Service Business and other properties are billed for the sum of the business within each Centre/Mall/Property. **Business & Other properties** Commercial 5 944 6 2 5 9 23 190 24 4 19 Large "Significant volume of waste and difficult to handle" Medium 11 474 12 082 Small 5 615 5 913 299 315 Garden Refuse (per load)

llegal Dumping		
All illegal dumping will be charge R3 000 as a fine	3 000	5 000
ROAD ENDOWMENTS		
		1
1. 90-200 sqm	2 235	2 353
2. 201 – 400 sqm	4 471	4 708
3. 401 – 800 sqm	7 822	8 237
>801 sqm	11 175	11 767
CEMETERY		
1 Indigent burial fee	327	344,33
2 burial fees	873	919,27
3 ashes burial fee	109	114,78
4 cemetery fees	1 089	1 147
HALL HIRE ALL FORMER KSM		
1 Funerals (R18 per hour)	156	164
1 Funerals (R18 per hour) 2 Contests (R31 per hour)	269	283
1 Funerals (R18 per hour) 2 Contests (R31 per hour) 3 Functions (R72 per hour)	269 626	283 659
1 Funerals (R18 per hour)	269	283
1 Funerals (R18 per hour) 2 Contests (R31 per hour) 3 Functions (R72 per hour)	269 626	283 659
1 Funerals (R18 per hour) 2 Contests (R31 per hour) 3 Functions (R72 per hour) 4 Deposit	269 626	283 659
1 Funerals (R18 per hour) 2 Contests (R31 per hour) 3 Functions (R72 per hour) 4 Deposit Creighton Hall Deposit R500,00	269 626	283 659
1 Funerals (R18 per hour) 2 Contests (R31 per hour) 3 Functions (R72 per hour) 4 Deposit Creighton Hall	269 626 558	283 659 588
I Funerals (R18 per hour)     Contests (R31 per hour)     S Functions (R72 per hour)     Deposit     Creighton Hall     Deposit R500,00     Functions (R154 per hour)	269 626 558 1 333	283 659 588 1 1 404
I Funerals (R18 per hour)     Contests (R31 per hour)     J Functions (R72 per hour)     Deposit     Deposit     Deposit R500,00     Functions (R154 per hour)     Commercial Use (R123 per hour)	269 626 558 1 333	283 659 588 1 1 404
1 Funerals (R18 per hour) 2 Contests (R31 per hour) 3 Functions (R72 per hour) 4 Deposit Creighton Hall Deposit R500,00 Functions (R154 per hour) Commercial Use (R123 per hour) Goods /Service	269 626 558 1 333 1 064	283 659 588 1404 1120

Functions (R154 per hour)	1 333	1 404
Religious Services Whole Day (R102 per hour)	883	929,80
Religious Services Sunday Mornings (R21 per hour)	184	193,75
Bulwer Hall		
Deposit R1 000,00		
Commercial Use (R406 per hour)	3 524	3 711
Commercial Use/Associations (R307 per hour)	2 667	2 808
Governmental Use (R307 per hour)	2 667	2 808
Concerts (R406 per hour)	3 518	3 704
Rehearsal (R50 per hour)	441	464
Functions (R307 per hour)	2 667	2 808
Religious Services Whole Day (R211 per hour)	1 831	1 928
Religious Services Sunday Mornings (Re102 per hour)	883	930
Bulwer Library Facility Room		
Deposit R500,00	I	1
Commercial Use (R21 per hour)	184	193,75
		· · · · ·
Government Departments (R21 per hour) Other Community Halls	184	193,75
Other Community Halls	184	193,75
Other Community Halls Deposit R100.00		
Other Community Halls Deposit R100.00 Weddings (R86 per hour)	746	786
Other Community Halls Deposit R100.00 Weddings (R86 per hour)		
Other Community Halls Deposit R100.00 Weddings (R86 per hour) Commercial Use (R86 per hour)	746	786
Other Community Halls Deposit R100.00 Weddings (R86 per hour) Commercial Use (R86 per hour) Goods /Service	746	786
Other Community Halls Deposit R100.00 Weddings (R86 per hour) Commercial Use (R86 per hour) Goods /Service Governmental Use (R43 per hour)	746 746	786 786
Other Community Halls Deposit R100.00 Weddings (R86 per hour) Commercial Use (R86 per hour) Goods /Service Governmental Use (R43 per hour) Concerts (R35 per hour)	746 746 374	786 786 394
Other Community Halls Deposit R100.00 Weddings (R86 per hour) Commercial Use (R86 per hour) Goods /Service Governmental Use (R43 per hour) Concerts (R35 per hour) Rehearsal (R9 per hour)	746 746 746 374 300	786 786 394 316
Other Community Halls Deposit R100.00 Weddings (R86 per hour) Commercial Use (R86 per hour) Goods /Service Governmental Use (R43 per hour) Concerts (R35 per hour) Rehearsal (R9 per hour) Functions (R86 per hour)	746 746 746 374 300 74	786 786 786 394 316 78
Other Community Halls Deposit R100.00 Weddings (R86 per hour) Commercial Use (R86 per hour) Goods /Service Governmental Use (R43 per hour) Concerts (R35 per hour) Rehearsal (R9 per hour) Functions (R86 per hour) Religious Services Whole Day (R17 per hour)	746 746 746 374 300 74 74 746	786 786 786 394 316 78 786
Other Community Halls Deposit R100.00 Weddings (R86 per hour) Commercial Use (R86 per hour) Goods /Service Governmental Use (R43 per hour) Concerts (R35 per hour) Rehearsal (R9 per hour) Functions (R86 per hour) Religious Services Whole Day (R17 per hour)	746 746 374 300 74 746 149	786 786 394 316 78 786 157
Other Community Halls Deposit R100.00 Weddings (R86 per hour) Commercial Use (R86 per hour) Goods /Service Governmental Use (R43 per hour) Concerts (R35 per hour) Rehearsal (R9 per hour) Functions (R86 per hour) Functions (R86 per hour) Religious Services Whole Day (R17 per hour) Religious Services Sunday Mornings (R14 per hour) PERMITS	746 746 374 300 74 746 149	786 786 394 316 78 786 157
Other Community Halls Deposit R100.00 Weddings (R86 per hour) Commercial Use (R86 per hour) Goods /Service Governmental Use (R43 per hour) Concerts (R35 per hour) Rehearsal (R9 per hour) Functions (R86 per hour) Religious Services Whole Day (R17 per hour) Religious Services Sunday Mornings (R14 per hour)	746 746 746 374 300 74 746 149 119	786 786 394 316 78 786 157 125
Other Community Halls         Deposit R100.00         Weddings (R86 per hour)         Commercial Use (R86 per hour)         Goods /Service         Governmental Use (R43 per hour)         Concerts (R35 per hour)         Rehearsal (R9 per hour)         Functions (R86 per hour)         Religious Services Whole Day (R17 per hour)         Religious Services Sunday Mornings (R14 per hour)         PERMITS         1 Vendor permits         2 Taxi permits	746 746 746 374 300 74 74 746 149 119 119 95	786 786 786 394 316 78 786 157 125 125
Other Community Halls Deposit R100.00 Weddings (R86 per hour) Commercial Use (R86 per hour) Goods /Service Governmental Use (R43 per hour) Concerts (R35 per hour) Rehearsal (R9 per hour) Functions (R86 per hour) Religious Services Whole Day (R17 per hour) Religious Services Sunday Mornings (R14 per hour) PERMITS 1 Vendor permits	746 746 746 374 300 74 74 746 149 119 119 95	786 786 786 394 316 78 786 157 125 125

Black and white printing A4	1	1
Colour printing A3	6	6
Colour printing A4	4	4
Black and white photocopies A3	2	2
Black and white photocopies A4	1	1
Colour photocopies A3	6	6
Colour photocopies A4	4	4
Lost card	5	5
Laminating A3	12	12
Laminating A4	6	6
Envelops A4	2	2
Envelops A5	1	1
Envelops A3	5	5
PLOT CLEARING		
1 Firebreaks / Plot clearing	1 389	1 463
SPECIAL REMOVAL		
1 Rubble collection per load	619	651,81
1 Valuation roll printed conv		
1 Valuation roll printed copy		
	364	383
2 Valuation roll printed copy	380	400
2 Valuation roll printed copy		
2 Valuation roll printed copy 3 Valuation appeal / reasoning fee CLEARING CERTIFICATE	380	400 193
2 Valuation roll printed copy 3 Valuation appeal / reasoning fee	380	400
2 Valuation roll printed copy 3 Valuation appeal / reasoning fee  CLEARING CERTIFICATE  1 Certificate cost  MISCELLANEOUS CHARGES	380 183 128	400 193 200
2 Valuation roll printed copy 3 Valuation appeal / reasoning fee CLEARING CERTIFICATE 1 Certificate cost MISCELLANEOUS CHARGES 1. Refuse Bags (20's)	380 183 128 43	400 193 200 45
2 Valuation roll printed copy 3 Valuation appeal / reasoning fee  CLEARING CERTIFICATE  1 Certificate cost  MISCELLANEOUS CHARGES  1. Refuse Bags (20's) 2. Refuse Bags (50's)	380 183 128 128 43 84	400 193 200 45 88
2 Valuation roll printed copy 3 Valuation appeal / reasoning fee CLEARING CERTIFICATE 1 Certificate cost MISCELLANEOUS CHARGES 1. Refuse Bags (20's) 2. Refuse Bags (50's)	380 183 128 43	400 193 200 45
2 Valuation roll printed copy 3 Valuation appeal / reasoning fee CLEARING CERTIFICATE 1 Certificate cost MISCELLANEOUS CHARGES 1. Refuse Bags (20's) 2. Refuse Bags (50's) Tender Document	380 183 128 128 43 84	400 193 200 45 88
2 Valuation roll printed copy 3 Valuation appeal / reasoning fee CLEARING CERTIFICATE 1 Certificate cost MISCELLANEOUS CHARGES 1. Refuse Bags (20's) 2. Refuse Bags (50's) Tender Document Quotes document	380           183           128           128           43           84           476	400 193 200 200 45 88 as advertised
2 Valuation roll printed copy 3 Valuation appeal / reasoning fee CLEARING CERTIFICATE 1 Certificate cost MISCELLANEOUS CHARGES 1. Refuse Bags (20's) 2. Refuse Bags (50's) Tender Document	380           183           128           128           43           84           476	400 193 200 200 45 88 as advertised
2 Valuation roll printed copy 3 Valuation appeal / reasoning fee  CLEARING CERTIFICATE  1 Certificate cost  I Certificate cost  I. Refuse Bags (20's)  2. Refuse Bags (50's)  Tender Document  Quotes document  BUILDING CONTROL CHARGES  Erecting a building prior to local authority's approval (charge per day as per NBR)  Failing to comply with notice prohibiting erection of a building (charge per day as per NBR)	380         183         128         128         43         84         476         174         100	400 193 200 200 45 88 as advertised as advertised as advertised
2 Valuation roll printed copy 3 Valuation appeal / reasoning fee  CLEARING CERTIFICATE  1 Certificate cost  MISCELLANEOUS CHARGES  1. Refuse Bags (20's) 2. Refuse Bags (50's) Tender Document Quotes document  BUILDING CONTROL CHARGES  Erecting a building prior to local authority's approval (charge per day as per NBR)	380       183       128       128       43       43       174	400 193 200 200 45 88 as advertised as advertised

Failing to maintain any mechanical equipment or service installation in connection with a building condition	1 063	1 119
Failing to comply with notice to comply with regulation	3 183	3 352
Perform trade of plumbing without being trained plumber etc.	1 133	1 193
Carry out of plumbing work by a person other than a trained plumber, or exempted person	3 000	3 000
Trained plumber cases or permits non-trained plumber to practice the trade of plumbing etc.	3 000	3 000
No notice given of intention to erect or demolish a building	3 000	3 000
Goods /Service		
No notice given that tranches/drains are ready for inspections	3 000	3 000
Construction of foundation before approval of trenches and excavations	4 000	4 000
Owner backfills or enclose drainage installation before inspection, testing and approval	2 500	2 500
Using of building for purpose other than the purpose on the approved plan or for a purpose which causes a change in ne class of occupancy	_	
Deviates from approved plan	1 063	1 119
Fails to cease work after notification of Council to do so	3 183	3 352
Fails to comply with Notice to erect building in accordance with regulation	1 063	1 119
Failing to provide protection of the edge of a balcony, bridge, flat roof or similar place	1 593	1 677
Access to swimming pool not controlled	3 000	3 000
Demolishing a building without permission from Local Council	159	159
eaving a building in cause of demolition in a state dangerous to the public or any adjoining property	3 184	3 353
Fail to erect a fence, hoarding or barricade	2 126	2 239
Fail to confine any work of erection or demolition within the boundaries of site	1 063	1 119
Fails to observe conditions imposed by Local Authority	1 063	1 119
Construct any pit latrine without the permission of the local Authority	1 063	1 1 1 9
Goods /Service (THIS FALLS UNDER BUILDING CONTROL CHARGES)		
Fail to observe conditions imposed to Local Authority	1 063	1 119
Fail to limit dust arising from work etc.	1 063	1 119
failing to comply with a notice to cut into or lay open work or to carry out tests	1 063	1 119
Failing to comply with a notice to remove rubble, rubbish and/or debris from a building site	1 063	1 119
railing to comply with a notice to remove surplus material and matter from the site or land or public street or arising om building or demolition work	1 063	1 119
Erecting or demolishing a building without providing sanitary facilities for employees	1 063	1 119
Fail to provide drainage installation	1 063	1 119
fail to lay, alter or extend any drain etc.	3 184	3 353
Permit sewerage to enter any street	3 184	3 353
Cause or permit storm water to enter any drainage installation on any site	1 063	1 119
Discharge or cause discharge of any water from a swimming pool etc. or any public street etc.	1 063	1 119

Goods /Service

ail to seal opening permanently disconnected drain	1 063	1 119
		1
INDUSTRIAL/COMMERCIAL (THIS FALLS UNDER BUILDING CONTROL CHARGES)		
Interfere with any sewer or connecting sewer		
Fail to seal opening to piper or drain etc.	1 063	1 119
Fail to notify municipality of disconnecting of any drainage installation	1 064	1 120
Interfere with any sewer or connecting sewer	1 065	1 121
Break into or interfere with any drainage installation etc.	1 066	1 122
Put into use any drainage installation before inspection etc.	1 067	1 124
Construct any pit latrine without the permission of the municipality	1 068	1 125
Fail to provide sufficient fire extinguishers etc.	2 122	2 234
Cause or permit any escape route to be rendered less effective etc.	2 122	2 234
TOWN PLANNING		
Goods /Service		
Copies of Document A1 (per page)	44	46
Establishment of a Township	4 960	5 223
Extension of a Township	4 960	5 223
Amendment of Cancelation of a general plan of a township	4 960	5 223
Extension of the validity of time for an approved township	936	986
Amendment to a layout plan	1 653	1 741
Phasing of approved layout	4 023	4 236
Cancellation of phasing of layout	3 016	3 176
I AND USE SCHEMES		
LAND USE SCHEMES		
LAND USE SCHEMES Adoption of a land use scheme	4 960	4 960
Adoption of a land use scheme	4 960 4 960	4 960 4 960
Adoption of a land use scheme Amendment of a land use scheme		
Adoption of a land use scheme Amendment of a land use scheme Development situated outside of a scheme	4 960	4 960
Adoption of a land use scheme Amendment of a land use scheme Development situated outside of a scheme Adding a new area into a scheme	4 960 33 624	4 960 33 624
Adoption of a land use scheme Amendment of a land use scheme Development situated outside of a scheme	4 960 33 624 3 016	4 960 33 624 3 016
Adoption of a land use scheme Amendment of a land use scheme Development situated outside of a scheme Adding a new area into a scheme Residential	4 960 33 624 3 016 2 221	4 960 33 624 3 016 2 221
Adoption of a land use scheme Amendment of a land use scheme Development situated outside of a scheme Adding a new area into a scheme Residential Commercial <5000m2	4 960 33 624 3 016 2 221 6 057	4 960 33 624 3 016 2 221 6 057
Adoption of a land use scheme Amendment of a land use scheme Development situated outside of a scheme Adding a new area into a scheme Residential Commercial <5000m2 Commercial >5000m2	4 960 33 624 3 016 2 221 6 057 8 044	4 960 33 624 3 016 2 221 6 057 8 044

Rezoning property size >500m2	2 104	2 216
5000m2 - 5ha	4 211	4 434
5 ha to 10ha	6 318	6 653
	0.518	0 033
Goods /Service		
>10ha	12 061	12 700
Rezoning	1 995	2 101
Special consent	1 653	1 741
all sites less than 300m2 within councils' jurisdiction	703	740
All other special consent land uses as indicated in all schemes/site development plan	40 232	42 364
Cancellation of consent	4 022	4 235
Municipal Land to other use		
Home Business	504	531
Issue of a zoning Certificate	61	64
RESTRICTIVE CONDITIONS		
Removal of restrictive conditions of title	2 245	2 364
All sites less than 300m2 within Council's jurisdiction	401	422
All other special consent land uses as indicated in all schemes	604	636
SUBDIVISION AND CONSOLIDATIONS		
Subdivision basic fee	998	
	778	1 051
Subdivision per erven in addition to basic fee	100	1 051 105,3
Subdivision per erven in addition to basic fee Amendment of existing subdivision Consolidation	100	105,3
Amendment of existing subdivision	100 642	105,3 676,03
Amendment of existing subdivision Consolidation	100 642 998	105,3 676,03 1 051
Amendment of existing subdivision Consolidation Consolidation – 5 or more stands in addition to basic fee	100 642 998	105,3 676,03 1 051
Amendment of existing subdivision Consolidation Consolidation – 5 or more stands in addition to basic fee Goods /Service RELAXATIONS	100 642 998	105,3 676,03 1 051
Amendment of existing subdivision Consolidation Consolidation – 5 or more stands in addition to basic fee Goods /Service RELAXATIONS Building line relaxation	100 642 998 100	105,3 676,03 1 051 105,3
Amendment of existing subdivision Consolidation Consolidation – 5 or more stands in addition to basic fee Goods /Service RELAXATIONS Building line relaxation Building line relaxation Middle/higher cost houses	100 642 998 100 424	105,3 676,03 1 051 105,3 446
Amendment of existing subdivision Consolidation Consolidation – 5 or more stands in addition to basic fee Goods /Service RELAXATIONS Building line relaxation Building line relaxation Middle/higher cost houses Building line relaxation Lower cost houses	100 642 998 100 424 979	105,3 676,03 1 051 105,3 446 1031
Amendment of existing subdivision Consolidation Consolidation – 5 or more stands in addition to basic fee Goods /Service	100 642 998 100 424 979 4 355	105,3 676,03 1 051 105,3 446 1031 4586
Amendment of existing subdivision Consolidation Consolidation – 5 or more stands in addition to basic fee Goods /Service RELAXATIONS Building line relaxation Building line relaxation Middle/higher cost houses Building line relaxation Lower cost houses Relaxation of a height restriction	100           642           998           100           424           979           4355           424	105,3 676,03 1 051 105,3 446 1031 4586 446
Amendment of existing subdivision Consolidation Consolidation – 5 or more stands in addition to basic fee Goods /Service RELAXATIONS Building line relaxation Building line relaxation Middle/higher cost houses Building line relaxation Lower cost houses Relaxation of a height restriction Municipal servitude	100           642           998           100           424           979           4355           424           223	105,3           676,03           1 051           105,3           105,3           446           1031           4586           446           235
Amendment of existing subdivision Consolidation Consolidation – 5 or more stands in addition to basic fee Goods /Service RELAXATIONS Building line relaxation Building line relaxation Middle/higher cost houses Building line relaxation Lower cost houses Relaxation of a height restriction Municipal servitude ill sites less than 300m2 within councils' jurisdiction	100           642           998           100           424           979           4355           424           223           705	105,3 676,03 1 051 105,3 446 1031 4586 446 235 742

Permanent closure		
Temporary Closure – Street (exclude funeral)	1 995	2 101
Temporary closure – Park	300	316
OTHER FEES	300	316
Preparation of Service Level Agreements	1 582	1 666
Minimum charge that can be imposed by Municipal Court	39 141	41 215
Goods /Service		
Social Housing Max. 50 m2 (Council Project)		
Minor Building Works (as per MBW schedule)	677	713
Minimum Plan fee for architectural area $\leq 100 \text{ m2}$	689	726
Building Plan Applications: Architectural Area Of:		
$\geq 100 \mathrm{m}^2$ to $\leq 1000 \mathrm{m}^2$	18	18
$\geq$ 1000 m <sup>2</sup>	12	12
Amended plans with no increase in floor area	678	714
Re-submission of lapsed plans without any alterations	678	714
Swimming pools (only)	418	440
Boundary Wall Exceeding 1.80 M in height (above NGL)	238	251
Retaining Walls up to 1.80 M in height (above NGL)	238	251
Retaining Walls Exceeding 1.80 M in height (above NGL)	238	251
Preliminary plans for comment (25 % of applicable fee)		
INSPECTIONS: Per inspection	316	333
Re-inspection fees (on request)	384	404
Temporary buildings for each 6-month period during construction phase onsite used, with Council approval (maximum 18 months)	2 376	2502
Goods /Service		
POUND FEES		
Transport fee	AA- Rates	
All-inclusive pound fee which includes	R17/day or part thereof for any pig, sheep or goat	R18/day or part thereof for any pig sheep or goat
a. the pound fees	R54/day or part thereof for any other animal	R56/day or part thereof for any othe animal
b. a tending fee		
c. dipping or spraying fees		
d. wound dressing costs and fees		
e. medication costs and fees		
f. veterinarian fees		

OUTDOOR ADVERTISING		
ALL APPLICATIONS SHALL BE IN TERMS OF THE DR NKOSAZANA DLAMINI ZUMA MUNICIPALITY'S OUTDOOR ADVERTISING POLICY AND BY-LAWS. ALL FEES LISTED BELOW ARE GUIDING FEES. OUTDOOR ADVERTISING WILL BE GOING OUT ON TENDER AND FEES MAY VARY ONCE A SERVICE PROVIDER IS APPOINTED	2022/23 (INCL VAT)	2023/24 (INCL VAT)

Non-p	ermane	nt signs			
	General advertisements of a commercial nature:				
	(aa)	Up to 50 posters, or part thereof (R19.00 each)	R1 296	R1 365	
(i)	(bb)	Each poster thereafter, an additional	R27	R28	
	(cc)	Refundable deposit (refer to note below)	R599	R631	
	Gener	al advertisements for awareness campaigns with no commercial content or logo:			
	(aa)	Up to 50 posters, or part thereof (R8.90 each)	R608	R640	
(ii)	(bb)	Each poster thereafter, an additional	R15	R16	
	(cc)	Refundable deposit (refer to note below)	R358	R377	
(iii)		al advertisements for non-profit organizations (subject to the submission of an NPO cate from the relevant authority - e.g., government)			
	(aa)	Up to 50 posters, or part thereof (R1.20 each)	R82	R86	
	(bb)	Each poster thereafter, an additional	R3	R3	
	(cc)	Refundable deposit (refer to note below)	R358	R377	
	Election advertisements, per party/per candidate:				
(iv)	(aa)	Posters	R1 632	R1 718	
	(bb)	Refundable deposit (refer to note below)	R958	R1 009	
(v)	Non-el	ection advertisements/general promotions:			
(.)	(aa)	Application fee	R1 631	R1 717	

		) TAX MUST BE ADDED TO ALL TARIFFS LISTED BELOW (EXCEPT TO FINES, EPOSITS, INTEREST CHARGES OR WERE INDICATED AS INCLUSIVE OF VALUE		
ADDED TAX)			2022/23 (INCL VAT)	2023/24 (INCL VAT)
	(bb)	Refundable deposit (refer to note below)	R957	R1 008
(vi)	Banners:			
	(aa)	Per banner	R347	R365
	(bb)	Refundable deposit (refer to note below)	R239	R252
(vii)	) Flags:			
	(aa)	Per banner	R347	R365

		(bb)	Refundable deposit (refer to note below)	R239	R252
(*	(vii) Advertising vehicles				
		(aa)	Per vehicle	R3 547	R3 735
		(bb)	Refundable deposit (refer to note below)	R598	R630
(v	viii)	Privat	e sale signs		
		(aa)	Application fee	R859	R905
		(bb)	Refundable deposit (refer to note below)	R358	R377
(i	ix)	Construction signs			
		(aa)	Application fee	R874	R920
		(bb)	Refundable deposit (refer to note below)	R358	R377
NOTE	: Dep	osits pa	id will be refunded provided that all posters <u>and banners have been removed to the satisfact</u> i	ion of the <u>Municipality's</u>	Building Inspectorate.

	E ADDED TAX MUST BE ADDED TO ALL TARIFFS LISTED BELOW (EXCEPT TO FINES, ABLE DEPOSITS, INTEREST CHARGES OR WERE INDICATED AS INCLUSIVE OF VALUE ADDED TAX)	2022/23 (INCL VAT)	2023/24 (INCL VAT)
(i)	Application fee - first 5sqm	R430	R453
(ii)	Additional - per sqm	R122	R128
(iii)	Monthly display fee per sign	R89	R94
(iv)	Annual display fee per sign	R812	R855

#### Due dates for rates and refuse

- 1.1 That the final date for payment of annual rates be fixed at 30 September 2023 with a 3.2% discount for full payment upfront.
- 1.2 That rates and refuse are payable over a period of twelve equal instalments with the first instalments payable on or before the last day of August 2023. Thereafter each monthly instalment must be paid on or before the last working day of each month. Interest/penalties will accrue at 18% per annum, straight-line, if an instalment is not paid by the last working day of the month.
- 1.3 All other tariffs of charges for services rendered by the municipality will be increased by 5,3% unless other increase below 5,3% has been indicated in this document or budget document.

The municipality will assist those who require assistance in the determination of rates payables. Budget and Rates related enquiries should be directed to: The Office of the Municipal Manager for the attention of: The Chief Financial Officer Mr MP Mtungwa, on e-mail: mtungwap@ndz.gov.za.

Mr NC Vezi

**Municipal Manager** 

Dr Nkosazana Dlamini Zuma Municipality

### **MUNICIPAL NOTICE 320 OF 2023**



## DR NKOSAZANA DLAMINI ZUMA MUNICIPALITY

**Municipal Notice** 

### PUBLIC NOTICE CALLING FOR INSPECTION OF THE 1<sup>st</sup> SUPPLEMENTARY VALUATION ROLL AND LODGING OF OBJECTIONS

In terms of the Municipal Property Rates Act, 2004 (Act No. 6 of 2004), hereinafter referred to as the "Act", it is advised that the  $1^{st}$  Supplementary Valuation roll for the financial years 01 July 2022 to 30 June 2027 is open for public inspection at

- Main Municipal offices in Creighton and Himeville
- Library at Bulwer
- Library at Creighton
- Library at Underberg

during office hours from 03rd April 2023 to 31st May 2023.

An invitation is hereby made in terms of section 49(1)(a)(ii) and 78(2) of the Act that any owner of property or other person who so desires should lodge an objection with the Municipal Manager in respect of any matter reflected in, or omitted from, the <u>supplementary</u> valuation roll <u>within the above-mentioned</u> <u>period</u>.

Attention is specifically drawn to the fact that in terms of section 50(2) of the Act an objection must be in relation to a specific individual property and not against the valuation roll as such. The form for the lodging of an objection is obtainable from the Municipal Offices.

Within the above-mentioned period, the completed forms must be returned to the following address: Municipal Manager, "Supplementary Valuation Roll", Dr Nkosazana Dlamini Zuma Municipality, P.O. Box 62, Creighton, 3263. Completed forms can also be handed in at Main Road, Creighton or 32 Arbuckle Street, Himeville.

For enquiries please phone Ms T Piper (039) 8331038 or by email: <u>pipert@ndz.gov.za</u>

Municipal Manager Municipal Offices

### MUNICIPAL NOTICE 321 OF 2023

### Notice No. 173-2022/2023

Date 22/06/2023

### **GREATER KOKSTAD MUNICIPALITY**



### MUNICIPAL NOTICE NO: 173-2022/2023

# RESOLUTION LEVYING PROPERTY RATES FOR THE FINANCIAL YEAR 1 JULY 2023 TO 30 JUNE 2024

Notice is hereby given in terms of section 14(1) and (2) of the Local Government: Municipal Property Rates Act, 2004; that at its meeting of 26 May 2023, the Council resolved by way of council, to levy the rates on property reflected in the schedule below with effect from 1 JULY 2023.

Category of property	Rate Ratio	Cent amount in the Rand rate determined for the relevant property category
Residential Properties	1:1	0.011823
Organ of State – Public Service	1:3	0.038302
Business & Commercial	1:1.7	0.020800
Industrial	1:1.7	0.020800
Agriculture	1:0.25	0.002939
Public Service Infrastructure	1:0.25	0.002939
Municipal		Exempt
Place of Worship		Exempt
Public Benefit Organization	1:0.25	0.002939

### **EXEMPTIONS, REDUCTIONS AND REBATES**

"In terms of section 15 of the Local Government: Municipal Property Rates Act, 2004"

**Residential Properties:** For all residential properties, the municipality will not levy a rate on the first R 40 000 of the property's market value. The R 40 000 is inclusive of the R15 000 statutory impermissible rate as per section 17(1)(h) of the Municipal Property Rates Act.

### Rebates in respect of a category of owners of property are as follows:

Indigent owners: ...

Child headed households:

Owners who are dependent on Pension or Social Grants for their livelihood

Owners of properties situated within an area affected by a disaster or any other serious adverse social or economic conditions.

Owners of residential properties with a market value lower than amount determined by the Municipality; and

Owners of properties who are temporarily without income.

...

Full details of the Council resolution and rebates, reductions and exemptions specific to each category of owners of properties or owners of a specific category of properties as determined through criteria in the municipality's rates policy are available for inspection on the municipality's offices, website (<u>www.kokstad.gov.za</u>) and public libraries within the municipality's jurisdiction.

### GREATER KOKSTAD MUNICIPALITY

MUNICIPAL MANAGER: MR SIPHO ZWANE ADAM KOK THE III BUILDING, 75 HOPE STREET KOKSTAD 4700 CONTACTS: 039797 6600 64 No. 2569

MUNICIPAL NOTICE 322 OF 2023

# UMUZIWABANTU LOCAL MUNICIPALITY



# REVIEWED STANDING RULES AND ORDERS OF COUNCIL AND COMMITTEES OF COUNCIL BYLAW

2022/2023

This gazette is also available free online at www.gpwonline.co.za

## REVIEWED RULES AND ORDERS OF UMUZIWABANTU MUNICIPAL COUNCIL AND COMMITTEES OF THE COUNCIL BY- LAW

Be it enacted by the Council of the Umuziwabantu Local Municipality, in terms of section 156(2) of the Constitution of the Republic of South Africa, 1996, read with section 11(3)(m) of the Local Government: Municipal Systems Act, 2000 (Act No. 32 of 2000), Local Government: Municipal Structures Act, No. 117 of 1998, as amended (01 November 2021), as follows:

### **ARRANGEMENT OF SECTIONS**

Section

### **CHAPTER 1**

1. Definitions

### **CHAPTER 2**

### APPLICATION AND INTERPRETATION OF RULES AND ORDERS

- 2. Application of these Rules and Orders
- 3. Interpretation of these Rules and Orders

### **CHAPTER 3**

### FREQUENCY, ADMISSION OF PUBLIC AND NOTICE OF MEETINGS

- 4. Council meetings
- 5. Admission to the Meeting Venues
- 6. Admission of public
- 7. Notice to attend an ordinary council meeting
- 8. Special meetings
- 9. Serving of notices and agenda
- 10. non-receipt of notice

# CHAPTER 4 QUORUM

11. Quorum

12. Cancellation and adjournment in absence of quorum

## CHAPTER 5 ATTENDANCE

13. Attendance

14. Leave of absence

15. Non-attendance

# CHAPTER 6 ADJOURNMENT

- 16. Adjourned meeting
- 17. Continuation meeting

## CHAPTER 7

### PROCEEDINGS

- 18. Speaker and chairpersons of meetings
- 19. Minu8tes
- 20. Order of business
- 21. Confirmation of minutes of previous meeting
- 22. Deputations
- 23. Reports
- 24. Motions
- 25. Questions
- 26. Supply of information to councillors
- 27. General matters of an urgent nature
- 28. Interpretation
- 29. In-committee

## **CHAPTER 8**

## VOTING

30. Decisions by voting

31. Method of voting

32. Dissenting votes and Abstention

## **CHAPTER 9**

## **REVOCATION OF COUNCIL AND COMMITTEE RESOLUTIONS**

33. Revocation of council resolutions

## **CHAPTER 10**

### DEBATE

- 34. Opportunity to speak
- 35. Relevance
- 36. Length of speeches
- 37. Councillors to speak only once
- 38. Precedence of the speaker or chairperson
- 39. Points of order
- 40. Explanation

# CHAPTER 11

### CONDUCT

- 41. General conduct
- 42. Misconduct and Disorderly Conduct of a Councillor or persons other than Councillors.

# CHAPTER 12

### COMMITTEES

- 43. Rules Committee
- 44. Own rules
- 45. The chairperson

## **CHAPTER 13**

### **PECUNIARY INTEREST**

46. Declaration of pecuniary interest

### **CHAPTER 14**

# 47. STANDING RULES AND ORDERS OF VIRTUAL MEETINGS OF UMUZIWABANTU LOCAL MUNICIPAL COUNCIL AND ITS COMMITTEES

### **CHAPTER 15**

### **BREACH AND SANCTIONS**

48. Breach

49. Sanction

### **CHAPTER 16**

### **GENERAL PROVISIONS**

- 50. Suspension of a rule or order
- 51. Adoption as by-law
- 52. Repeal of existing Rules and Orders
- 53. Short title and commencement

### SCHEDULES

- Schedule 1 CODE OF CONDUCT FOR COUNCILLORS
- Schedule 2 **DEFINITIONS**
- Schedule 3 INFRINGEMENTS AND CIVIL FINES
- Schedule 4 CLARIFICATION: A POINT OF ORDER (SECTION 39)
- Schedule 5 PRIVILEGES AND IMMUNITIES

# CHAPTER 1 DEFINITIONS

### 1. Definitions

In these Rules and Orders, unless inconsistent with the context -

Authorised Person" means an official of the municipality authorised by the Municipal Manager to perform a specific task in terms of these Rules and Orders; "By-Law" means legislation passed by the council of a municipality; "Calendar Day" means a twenty-four-hour day as denoted on the calendar; "Chairperson" means a councillor elected in a permanent or acting capacity to control and conduct any meeting of a committee of council; "Constitution" means the Constitution of the Republic of South Africa, 1996 "Council" means —

- (a) The Umuziwabantu Local Municipality, exercising its legislative and executive authority through its municipal council;
- (b) Its successor-in-title;
- (c) A structure or person exercising a delegated power or carrying out an instruction, where any power in these Rules and Orders has been delegated or sub-delegated, or an instruction given, as contemplated in section 59 of the Systems Act; and
- (d) A service provider fulfilling a responsibility under these Rules and Orders;

"Code of Conduct" means the Code of Conduct for Councillors contained in Schedule 7 of [Schedule 7 added by s. 36 of Act 3 of 2021 (wef 1 November 2021)] read together with Schedule 1 to the Municipal Systems Act, No. 32 of 2000, as amended;

"**Contact details**" means a physical address, postal address, electronic mail address, telephone number, facsimile number, cellular phone number and any other links in terms of any form of technology.

"Councillor" means a member of the Umuziwabantu Local Municipal Council;

"Day" means any ordinary day other than a Saturday, Sunday or Public Holiday,

except where otherwise stated;

"**Deputation**" means a person or group of persons who wish to appear personally before the council or a committee of the council in order to address the council or committee of the council;

**"Executive Committee"** means the council's executive committee established in terms of section 43 of the Structures Act;

"In-Committee" means any council or committee meeting (whether conducted virtually or otherwise) at which the public and/or officials of the municipality are excluded;

"Integrated Development Plan" means a single, inclusive and strategic plan for the development of the municipality and applicable in terms of Chapter 5 of the Systems Act;

**"Majority"** means most councillors, calculated from the total number of Council compliment (*which is a total number of 21 in the council term started in 2021*).

**"Mayor"** means a councilor elected as the mayor of the municipality in terms of section 48 of the Structures Act;

"Meeting" means a meeting of the council or any one of its committees;

**"Municipality**" means the Umuziwabantu Local Municipality established in terms of section 155(6) of the Constitution, 1996, and established by and under sections 11 and 12 of the Structures Act, read with sections 3, 4 and 5 of the KwaZulu-Natal Determination of Types of Municipality Act, 2000 (Act No. 7 of 2000);

**"Municipal Asset"** means any movable, immovable, corporeal, incorporeal, tangible and intangible property to which the municipality holds title;

**"Municipal Manager"** means the person appointed as municipal manager in terms of applicable legislation and includes any person acting in that capacity;

"**Public**" includes the media and means any person residing within the Republic of South Africa;

"Notice of Motion" means the instrument by which councillors may bring items on to the agenda of a council meeting in terms of section 24 of these Rules and Orders;

"**Peace Officer**" means any person declared as a Peace Officer in terms of the Criminal Procedure Act No. 51 of 1977;

"**Point of Order**" means the pointing out of any deviation from or anything contrary to, the conduct and or any other irregularity in the proceedings of a meeting;

"**Precincts**" means the council chamber and all places of meeting, the areas to which the public are allowed access and all other venues where the meetings of the council or a committee of the council are conducted;

"**Public**" includes the media and means any person residing within the Republic of South Africa;

"Service Delivery Agreement" means an agreement between a municipality and an institution or person mentioned in section 76(b) of the Systems Act in terms of which a municipal service is provided by that institution or person, either for its own account or on behalf of the municipality;

**"Speaker**" means the chairperson of the council elected in terms of section 36 of the Structures Act and includes any acting speaker when he or she is elected to perform the functions of the speaker;

"Structures Act" means the Local Government: Municipal Structures Act, 1998 (Act No. 117 of 1998, as amended, wef. from 01 November 2021)

**"Systems Act**" means the Local Government: Municipal Systems Act, 2000 (Act No. 32 of 2000), as amended;

"**Rules**" means these Rules and Orders as adopted by council and/or as publicised on the provincial gazette;

"Virtual meetings or sittings" mean meetings or sittings of Council or its Committees conducted by any form of technology.

**"Table"** means to submit a report or any official document to the council or a committee of council for consideration at a meeting of the council or a committee of council of which notice has been given in terms of these Rules and Orders.

### CHAPTER 2

### APPLICATION AND INTERPRETATION OF RULES AND ORDERS

### Application of this by-law these Rules and Orders

2.1 The rules of order contained herein apply to all meetings of the municipal council and any committee of the municipal council as well as any other committee of councillors established within the municipality unless the terms of reference for a specific structure explicitly excludes the application of the rules for such structure.

- 2.2 These Rules and Orders governs the proceedings of the council and committees (including during virtual meetings convened by Council) of the council which bind and must be complied with by
  - (a) All councillors;
  - (b) Any member of the public while present in the precincts;
  - (c) Any deputation addressing the council or a committee of the council;
  - (d) Any municipal official of the municipality; and
  - (e) Traditional Leaders participating in Council and its committees in terms of section 81 of the Municipal Structures Act.

### Interpretation of these Rules and Orders

- 3.1 Any interpretation of these Rules and Orders must be made having due regard to the supremacy of the Constitution, national, provincial and municipal legislation, the rule of law and the rules of natural justice.
- 3.2 The ruling of the speaker or chairperson with regard to the interpretation of this these Rules and Orders at a meeting of the council or committee of the council will, subject to sections 3.5 and 3.6, be final and binding.
- 3.3 The ruling of the speaker or chairperson with regard to the interpretation of these Rules at a virtual meeting of the Council or a committee of the council will be final and binding, subject to further applicable Rules and legislation.
- 3.4 The interpretation and the ruling of the speaker or chairperson on any of this these Rules and Orders must be recorded in the minutes of the council or committee meeting.
- 3.4 The municipal manager must keep a register of the rulings and legal opinions.
- 3.5 Any councillor may request the municipal manager, in writing within five (5) days from a ruling made in terms of section 3.2, to obtain clarity on the interpretation and ruling and to report to the council or committee of the council.
- 3.6 The council or committee of the council may after consideration of the report in terms of section 3(e) confirm, amend or substitute the ruling of the speaker or

chairperson, subject to any rights which any third party may have accrued as a result of the ruling and all decisions effecting the rights of others must be in writing and reasons must be recorded of such decisions.

- 3.7 These Rules in respect of the virtual meetings shall remain in force for at least the period of the National State of Disaster and may be extended beyond this period by the Municipal Council for application to all virtual meetings, from time to time thereafter.
- 3.8 Where there is a conflict between Rules and Orders adopted by the Council (particularly for contact and virtual meetings) the applicable laws in this regard shall prevail in all (contact or virtual) meetings.

# CHAPTER 3

# FREQUENCY, ADMISSION TO MEETINGS, ADMISSION OF PUBLIC AND NOTICE OF MEETINGS

### Council meetings

- 4.1 The council must hold an ordinary meeting of the council not less than once in every three months.
- 4.2 The speaker must convene all meetings of the council in accordance with section4.1 and subject to section 6.

### Admission to the meetings

# 5.1 Admission to council or committee meetings

- 5.1.1The following are prohibited/not allowed in the meeting venues (during or after the meetings):
  - a) Eating
  - b) Drinking (except water)
  - c) Smoking
  - d) Weapons (except for Law enforcement Members, i.e Traffic Officers &/or SAPS members and Members from SANDAF).
  - 5.1.2Members of the council together with members of the public attending any council or committee meetings must accord the meeting the dignity it deserves by dressing appropriately as per Rule 41.1(d) and **must not** wear any attire which could be

ascribed to a political party.

## 5.2 Admission of public

- 5.2.1 All meetings of the council and those of its committees are open to the public, and the council or committee of the council may not exclude the public from a meeting, other than when the council or committee, due to the nature of the business being transacted or when the disclosure of any matter may be prejudicial to the interests of the municipality, deems it reasonable and justifiable to do so having due regard to the principles of an open and democratic society.
- 5.2.2 Members of the public must register with the municipality, prior to a meeting, of their intention to attend for logistic arrangements.
- 5.2.3The council or a committee of the council, may not for any reason whatsoever, exclude the public when considering, voting or noting any of the following matters–
  - (a) A draft by-law tabled in the council;
  - (b) A budget tabled in the council;
  - (c) The municipality's integrated development plan, or any amendment of the plan, or any amendment of the plan tabled in council;
  - (d) The municipality's performance management system, or any amendment of the system, tabled in council;
  - (e) The decision to enter into a service delivery agreement;
  - (f) Any reports on an award in terms of supply chain management policy;
  - (g) The disposal or acquisition of municipal capital asset;
  - (h) Any other matter prescribed by legislation.

### 5.3 Public notice of meetings of municipal councils

5.3.1 The municipal manager of a municipality must give notice to the public, in a manner determined by the municipal council, of the time, date and venue of every-5.3.1 ordinary and special meeting of the council;
5.3.2 ordinary or special meeting of the council that was postponed; and 5.3.3 urgent meeting of the council, except when time constraints make this impossible.

# Notice to attend an ordinary council meeting

6.1 Meetings of municipal councils;

- 6.1.1 The speaker of a municipal council decides when and where the council meets subject to section 18, at least once every three months, through a duly signed "Notice of Council Meeting", stating the date, place and time of the meeting, and accompanied by or containing the agenda of the proposed meeting.
- 6.1.2The municipal manager of a municipality or, in the absence of the municipal manager, a person designated by the MEC for local government in the province, must call the first meeting of the council of that municipality within 14 days after the council has been declared elected or, if it is a district council, after all the members to be appointed by local councils, have been appointed.
- 6.1.3If the majority of the councillors of the municipality requests the speaker in writing to convene a council meeting, the speaker must convene a meeting at a time set out in the request
- 6.1.4 If the speaker or acting speaker **refuses/fails** to call a meeting of the council as requested in terms of 6.1.3, the municipal manager, or in the absence **or refusal/failure** by the municipal manager, a person designated by the MEC for local government in the province, may call and chair the meeting (i.e.i.t.o. Sec 29 1A of the LG: MStr. Act, as amended).
- 6.1.5 Notice to attend a meeting in terms of section 6.1 must be given at least -
  - (a) Five (5) calendar days prior to an ordinary meeting; and
  - (b) Two (2) calendar days prior to a special meeting.

### **Special meetings**

- 7.1 The speaker must call a special meeting of the council
  - (a) For the purpose of pertinent or urgent council business; or
  - (b) At the request of a majority of the councillors of the municipality.
- 7.2 A special meeting must be held in compliance with section 6. 1.5 (b) and/or in terms of section 7.1 and may be convened by no later than four days from the date of receipt of a request.
- 7.3 A request for the calling of a special meeting, as contemplated in section 7(1) (b), must: –
  - (a) Be signed by no less than the majority of councillors of the municipality; and
  - (b) Be accompanied by -
    - (i) A duly signed notice of motion; and
    - (ii) A written statement/report/motivation by the councillor signing the notice of motion giving reasons as to why the intended business of the special meeting is urgent and cannot wait for an ordinary meeting of the council.

(c) If the speaker fails to convene a meeting in terms of this section, the municipal manager must convene such meeting and conduct an election of an acting speaker in terms of section 41 of the Structures Act.

### Serving of notices and agenda

- 8.1 Notice to attend a meeting or any other official communication from the council, must be delivered to one of the following means
  - (a) Official e-mail address; or
  - (b) By a short message service

(c) Or – under exceptional circumstances: domicile within the area of jurisdiction of the municipality; provided that contact details must be supplied by each councillor to the municipal manager in writing within two days of a councillor's election and, thereafter, whenever the councillor wishes to change either domicile and at which address the councillor will accept service and or receipt of any notice to attend a meeting and any other official communication from the council.

### 8.2 Circulation of the agenda

- 8.2.1 All documentation relevant to any council or committee meeting, except special meetings convened in terms of section 7, must be issued to councillors at least three (03) calendar days prior to an ordinary council or committee meeting and one (01) calendar day prior to a special council or special committee meeting.
- 8.3 All councillors must inform the Speaker and/or administration of any change of his contact details within three days of such change.
- 8.4 Subject to section 5.3, notice to attend a meeting must be displayed on the public notice boards of the municipality.

### Non-receipt of notice

9.1 If a member has not received relevant documentation (agenda) timeously, such member must bring it to the attention of the Accounting Officer, 24 hours prior the meeting/session.

- 9.2 A councillor may request an explanation regarding the non-receipt of a notice to attend a meeting.
- 9.3 Non-receipt of a notice to attend a meeting will not affect the validity of any meeting or proceedings of council or any of its committees.

# CHAPTER 4 QUORUM

## Quorum

- 10.1.1 Notwithstanding that there may be vacancies, the quorum of a council must be majority of the total number of councillors determined in accordance with the municipality's establishment notice, before a vote may be taken on any matter.
- 10.1.2 Notwithstanding 10.1.1, the Speaker/designee, shall confirm that a quorum is present, and declares the meeting open, and may adjourn the meeting, necessitated by any extenuating (justifying) circumstances.
- 10.1.3 Subject to a quorum, the failure of any councillor to vote will not invalidate the proceedings of the council meeting.
- 10.2.1 Notwithstanding that there may be vacancies, most of the number of councillors appointed to a committee of council must be present at a meeting of the committee before a vote may be taken on any matter.
- 10.2.2 Subject to a quorum, the failure of any councilor to vote will not invalidate the proceedings of the committee meeting.

# Cancellation and adjournment in absence of quorum

- a) Cancellation
- 11.1 No meeting may take place, if no quorum is present fifteen (15) minutes after the time at which a meeting was due to commence, unless it is **unanimously agreed** by the councillors present to allow further time not exceeding a further fifteen (15) minutes for a quorum, where after if no quorum is present, the meeting must be

cancelled.

### b) Adjournment

- 11.2 The Speaker/designee upon determination that there is quorum, may adjourn the meeting necessitated by any extenuating (justifying) circumstances.
- 11.3 If during discussion on an item at any meeting of council or any of its committees the attention of the speaker or chairperson is called to the number of councillors present, he or she must –
  - (a) Count the councillors present;
  - (b) If it is found that there is no quorum, the speaker or chairperson must adjourn the meeting and allow an interval of fifteen minutes for a quorum to become present;
  - (c) If a quorum becomes present after the adjournment then the meeting must continue;
  - (d) If no quorum becomes present after the adjournment then the chairperson or speaker must forthwith adjourn the meeting.
- 11.3 When a meeting is adjourned as a result of no quorum, the meeting will be reconvened **WITHIN five (05)** days as a continuation meeting.

# CHAPTER 5 ATTENDANCE

### Attendance

- 12.1 All councillors **must punctually** attend and **remain in attendance** at each meeting of the council and a committee of which that councillor is a member except when–
  - (a) Leave of absence is granted in terms of section 13;
  - (b) That councillor is required to withdraw in terms of section 46(b); or
  - (c) That councillor is absent with the permission of the speaker or chairperson.
- 12.2 Each councillor attending any meeting of the council or a committee of the council must sign an attendance register provided for that purpose.

- 12.3 The attendance register must be filed in the office of the municipal manager.
- 12.4 Any councillor who is entitled to leave of absence in terms of section 13 and no longer requires such leave, is entitled to attend, participate and vote in the meeting from which leave of absence was granted and sign the attendance register.

# Leave of absence

- 13.1 Leave of absence must not be granted by the speaker or chairperson in such a manner that more than the number required for a quorum will at any one time be compromised.
- 13.2 If a councillor
  - (a) Is unable to attend a meeting of which notice had been given; or
  - (b) Is unable to remain in attendance at a meeting; or
  - (c) Will arrive after the stipulated commencement time of a meeting.

He or she will, as soon as is reasonably possible and prior to that meeting, lodge with the Speaker/designee and/or administration a written application for leave of absence from the whole or any part of the meeting concerned, which application must provide reasonable and bona fide reasons for the application and show good cause for the granting of the application.

- 13.3 In the case where the member has submitted to administration, the administration must as soon as possible inform the speaker or chairperson of the meeting concerned of any application for leave of absence received.
- 13.4 The speaker or chairperson of the meeting concerned must as soon as possible consider an application for leave of absence and **either grant or reject** the application with reasons and immediately inform the municipal manager/designee of his decision.
- 13.5 The municipal manager/designee must as soon as is reasonably possible, inform a councillor who has applied for leave of absence of the speaker or chairperson's decision.
- 13.6 A councillor will be deemed absent without leave from the meeting concerned where an application for leave of absence has not been granted and he or she –
  (a) Failed to attend a meeting; or

- (b) Failed to remain in attendance at a meeting.
- 13.7 Where a councillor fails to remain in attendance at a meeting
  - (a) Without being granted permission to do so; or
  - (b) Without obtaining permission from the speaker or chairperson to leave prior to the close of the meeting,

The time of leaving must be recorded in the minutes of the meeting and that councillor will be deemed to have been absent without leave at that meeting.

- 13.8 Where a councillor arrives late at a meeting, without obtaining permission to do so, the time of arrival and the reasons for the late attendance must be recorded in the minutes of the meeting and the councillor may attend the meeting and sign the attendance register in terms of section 12.2.
- 13.9 Leave of absence for two or more consecutive council or committee meetings must be sanctioned by the council or the relevant committee.

# Non-attendance

- 14.1.1 Subject to compliance with the procedure set out in section 13 and the provisions of item 4(2) of Schedule 1 of the Systems Act, a councillor who is absent without good cause from a meeting, of which notice has been given, will be liable to pay a fine equivalent to one week's remuneration, which fine may be deducted from remuneration due to the councillor concerned.
- 14.1.2 A councillor who is absent from three or more consecutive meetings of a municipal council, or from three or more consecutive meetings of a committee, which that councillor is required to attend in terms of item 3 of Schedule 1 of the Systems Act, must be removed from office as a councillor in accordance with section 14(2) (e) of the Systems Act.
- 14.1.3 Proceedings for the imposition of a fine or the removal of a councillor must be conducted in accordance with a uniform standing procedure which each municipal council must adopt.
- 14.2 Where a councillor has been absent without obtaining leave from a meeting-
  - (a) The Rules Committee as contemplated in section 43 of the Rules and Orders of Council or the speaker or chairperson as the case may be, must invite the councillor to provide a formal explanation setting out the reasons for the councillor's absenteeism from the meeting;

- (b) The speaker or chairperson must consider the explanation and decide whether or not the councillor was absent with good cause, providing appropriate reasons for the decision;
- (c) The councillor may appeal in writing to the speaker's or chairperson's decision within seven days of receipt of such decision.
- (d) The council or committee, as the case may be, must -
  - (i) Allow the councillor an opportunity to make representations, oral or written;
  - (ii) Consider the councillor's appeal, together with any comments from the speaker or chairperson of the meeting concerned; and
  - (iii) Make a finding as to whether the councillor was absent with or without good cause.
- 14.3 The municipal manager must keep a record of all incidents in respect of which councillors have been found to be absent or deemed to be absent without leave and without good cause and must submit a written report to the speaker whenever a councillor is absent from three or more consecutive meetings which that councillor was required to attend.
- 14.4 Where the speaker receives a report in terms of section 14.3, the speaker must submit the report to council and direct that the matter be investigated in accordance with Item 14 of the Code of Conduct for Councillors.

# CHAPTER 6 ADJOURNMENT

# **Adjourned meetings**

15. Subject to section 11.3, a council or committee meeting may, by majority vote, be adjourned to **another hour or day but no later than ten (10) days** after the original meeting.

# **Continuation meeting**

16.1 When a meeting is adjourned, notice of the continuation meeting must be served in terms of section 8 of the Rules and Orders of Council.

16.2 No business will be transacted at a continuation meeting except such as is specified in the notice of the meeting, which was adjourned.

# CHAPTER 7 PROCEEDINGS

### Speaker and chairpersons of meetings

- 17.1 At every meeting of the council, the speaker and/or structure of Council, the chairperson or if he or she is absent, an acting speaker/chairperson, will be the chairperson and will perform the duties stipulated in terms of section 37 of the Structures Act and must ensure that each councillor when taking office is given a copy of these Rules and Orders and the Code of Conduct for Councillors.
- 17.2 The speaker and chairperson of council and committee meetings -
  - (a) Must maintain order during meetings;
  - (b) Must ensure compliance in the council with the Code of Conduct for Councillors; and
  - (c) Must ensure that meetings are conducted in accordance with these Rules and Orders.
- 17.3 If the speaker or chairperson of the council or committee of the council is absent or not available to perform the functions of speaker or chairperson, or during a vacancy, the council or committee under the direction of the municipal manager/designee must elect another councillor to act as speaker or chairperson as the case may be.
- 17.4 No meeting of the council or a committee of the council may commence or continue unless a speaker/chairperson or designee presides at a meeting.

## Minutes

- 18.1 The proceedings of every council meeting must be accurately and electronically recorded and retained in accordance with the Archives and Record Service of South Africa Act, 43 of 1996.
- 18.2 Written minutes of the proceedings of each council and committee meeting must

contain an accurate record of the resolutions adopted by council at such meeting.

- 18.3 The approved minutes of every meeting of a council or committee other than incommittee meetings must be available to the public.
- 18.4 Where the municipal manager is of the opinion that any resolution or proceeding of a council or committee meeting may be in contravention of any law or by-law, he or she must advise the council or committee accordingly and full details of such opinion must be recorded in the minutes.

# Order of business

19.1 The order of business at every meeting of the council or its executive committee or committee of council, as may be applicable, is as follows:

Council	Executive Committee	Committee	
Estimated time for the meeting: five (05) hours	Estimated time for the meeting: three (03) hours	Estimated time for the meeting: two (02) hours	
Opening: Moment of	Opening: Moment of	Opening: Moment of	
reflection	reflection	reflection	
Notice of the meeting	<ul> <li>Notice of the meeting</li> </ul>	<ul> <li>Notice of the meeting</li> </ul>	
Granted leave of absence	<ul> <li>Applications for leave</li> </ul>	<ul> <li>Applications for leave</li> </ul>	
and/or Apologies	of absence and/or	of absence and/or	
• Acceptance of the agenda	Apologies	Apologies	
<ul> <li>Declaration of interest</li> </ul>	<ul> <li>Acceptance of the</li> </ul>	<ul> <li>Acceptance of the</li> </ul>	
Communication by the	agenda	agenda	
Speaker/Chairperson.	Declaration of interest	<ul> <li>Declaration of interest</li> </ul>	
• <u>Announcements</u>	<ul> <li>Communication by</li> </ul>	<ul> <li>Communication by</li> </ul>	
Deputations/Presentations	the Speaker/	the	
Confirmation of minutes	Chairperson.	Speaker/Chairperson.	
<ul><li>from the previous meeting</li><li>Outstanding matters</li></ul>	<ul> <li><u>Announcements</u></li> </ul>	<ul> <li><u>Announcements</u></li> </ul>	
Submission of reports	<ul> <li>Deputations/</li> </ul>	<ul> <li>Deputation/</li> </ul>	
from Council	Presentations	Presentations	
representatives from	<ul> <li>Confirmation of</li> </ul>	<ul> <li>Confirmation of</li> </ul>	
	minutes from	minutes from	

	District municipality, other		previous minutes		previous minutes
	IGR Structures and/or	•	Outstanding matters	•	Outstanding matters
	related.	•	Reports from Portfolio	•	Reports for noting
•	Reports of the Executive		Committees	•	Reports for
	Committee /Mayor, under	•	Reports from Audit		consideration
	the sections:		Committee	•	In-Committee reports
	recommendations to the	•	Reports for noting	•	Notice of Motion
	council, decisions under	•	Reports for	•	Urgent reports
	delegated authority and		consideration		allowed only with the
	decisions of the Executive	•	In-Committee reports		consensus of the
	Committee	•	Urgent reports		chairperson; and
•	Reports from MPAC		allowed- only with the		
•	Report from the Audit		consensus of the		
	Committee.		chairperson; and		
•	Reports on ward				
	committees/ consolidated				
	report on ward committees				
•	Report on SALGA activities/other external				
	recognised Bodies in				
•	Local Government. Input by the Traditional				
	Leader/s.				
•	Reports for noting.				
•	Reports for consideration				
•	Reports - In-Committee;				
•	Notice of Motion.				
•	Questions of which Notice				
•	has been given. Urgent reports - allowed				
	only with the consensus of				
	the chairperson; and General matters of an				
•	urgent nature.				

19.2 The speaker or chairperson may, in consultation with the members, at any stage bring forward any business that is on the agenda paper.

### Confirmation of minutes of previous meeting

- 20.1 The minutes of every meeting must be confirmed at the next ordinary meeting of that council or committee and must be signed by the speaker or chairperson.
- 20.2 No motion or discussion will be allowed upon the minutes of a previous meeting, other than relating to the accuracy of those minutes.

# Deputations

- 21.1 A deputation wishing to address the council or a committee of council must submit a correspondence to the Speaker/Chairperson through the municipal manager in which is set out the representations it wishes to make.
- 21.2 A request by a deputation to address the council or a committee of the council must be approved by the speaker or relevant chairperson.
- 21.3 The municipal manager must submit the memorandum to the council or a committee of the council, which may receive the deputation.
- 21.4 Any matter requiring consideration arising from a deputation, will not be further considered by the council or committee until the deputation has withdrawn provided that questions of clarity may be permitted.
- 21.5 A member of the public, other than a deputation, who wishes to speak at a council or committee meeting, must obtain the permission of the speaker or chairperson to do so, prior to the commencement of the meeting.
- 21.6 When speaking at a council or committee meeting, a member of the public and a deputation must comply with any directions or orders given by the speaker or chairperson.
- 21.7 If a member of council, or the public or a deputation conducts himself/herself in a disorderly, disruptive or unruly manner at any time, the speaker or chairperson must direct that that member to leave the meeting, and if such member refuses, the Speaker shall adjourn the meeting and then the said member must leave the meeting and/or be escorted/removed by Law enforcement from the precincts.
- 21.8 Any member of the public or deputation who fails or refuses to comply with the speaker's or chairperson's directions in terms of rule 21.7, 21.8, and rule 41.1(f)

& (g) will be guilty of an offence and liable on conviction to a fine as provided for in terms of Chapter 15, schedule 3 of the Rules.

## Reports

- 22.1 Any report submitted to the council or a committee of the council must, with the exception of a report tabled and/or accepted by the speaker or chairperson *(in consultation with the members)* as a matter of urgency, be provided to councillors in terms of section 8 of the Rules and Orders of Council.
- 22.2 The speaker or chairperson must allow debate in accordance with sections 34, 35, 36, 37, 38, 39 and 40 of the Rules and Orders of Council on any report submitted to the council or a committee of the council, at the meeting at which that report is submitted and if the debate is incomplete or does not take place for any reason whatsoever, then the debate in respect of that report must be held at the next meeting.

### Motions

- 23.1 No subject will be brought before council or a committee of council by a councillor except by way of notice of motion.
- 23.2 A notice of motion must -
  - (a) Be in writing; and
  - (b) Be signed by the councillor submitting it and by another councillor as seconder;
  - (c) Be specific
  - (d) Refer to not more than one matter per motion, and
  - (e) Be not more than three motions per meeting.
- 23.3 A councillor submitting a motion must move such motion and will have the right of reply.
- 23.4 A motion will lapse if the councillor and seconder who submitted it is not present at the meeting when such motion is being debated.

## Questions

24.1 A councillor may put a question requiring a written reply from any political or

**municipal office bearer** of the municipality concerning any matter related to the effective performance of the municipality's functions and the exercise of its powers, provided that written notice of the question has been lodged with the speaker or chairperson and the municipal manager/designee at least seven (7) days prior to the council or committee meeting and the municipal manager must ensure that the councilor receives a written reply from that political or municipal office bearer, at the council or committee meeting.

24.2 If after a question has been replied to, a councillor is of the opinion that the reply is not clear and is ambiguous, he or she may, with the consent of the speaker or chairperson, request a follow-up question.

### Supply of information to a councillor

- 25.1 No councillor may approach or communicate with any officer of the municipal administration concerning the business of the municipality other than when exercising his rights or liberties as an ordinary member of the public.
- 25.2 A councillor may approach and communicate with the municipal manager or any head of department or any officer of the municipal administration specifically designated by the municipal manager or by the head of department concerned for this purpose, in order to obtain such information as he or she may reasonably require for the proper performance of his duties as a councillor.

### General matters of an urgent nature

- 26.1 General items of an urgent nature may be placed on an agenda by the municipal manager, and any member of the council with the prior consent of the speaker or chairperson in consultation with the members, which consent will not be unreasonably withheld.
- 26.2 Prior to adoption, councillors must be afforded reasonable time to peruse and consider any report or official documents submitted to the council.

### Interpretation

27. If a majority of councillors present so resolve, an interpreter may be used in

meetings of the council and committees of the council.

### In-committee

- 28.1.1 Members of Council are required to remain in attendance for the duration of the meeting, unless permitted to be excused by the Speaker/Chairperson, who will take into consideration the quorum of the meeting.
- 28.1.2 Subject to section 5 of the Rules and Orders of Council, the council or a committee of council may, at any time, resolve to proceed in-committee.
- 28.1.2 The public will be excluded from any in-committee meetings.
- 28.1.3 The members of Council and officials **may** be excluded/ excused from any in-committee meetings where they have direct interest.
- 28.1.4 The **Municipal Manager** or **any other official/s** exempted from this section by the speaker or chairperson, **will** not be excluded from any in-committee meeting.
- 28.1.5 All proceedings in-committee must be recorded in terms of section 18.1 and 18.2 and must be confidential.
- 28.1.6 Unauthorized disclosure of any confidential matter must be dealt with in terms of the Code of Conduct of Councillors and Code of Conduct for municipal staff members.
- 28.2 The Council will be in Committee when discussing any of the following matters:
  - (a) A trade secret or confidential commercial information of any supplier of the municipality or any person rendering a service to the municipality;
  - (b) Personal and private information of any councillor (with the exception of the provisions of Schedule 7: Code of Conduct for Councillors) or an employee of the municipality;
  - The intention of the municipality to purchase or acquire land or buildings;
  - (d) The price a municipality may offer for the purchase or acquisition of land or buildings;
  - (e) Any report addressing legal proceedings that the municipality is involved in or contemplating instituting or defending;
  - (f) Disciplinary proceedings or proposed disciplinary proceedings against any employee, as provided for by legislation;

- (g) Any matter that might not be disclosed in terms of legislation;
- (h) Consideration of the minutes of previous In Committee discussions.
- 28.3 A councillor may, when an item in the agenda is put to order, other than a matter referred to in 28.2 above, and provided it is not a matter that is required in law to be dealt with in open council, propose with motivation, that the matter be further dealt with In Committee. The ruling of the Speaker in this regard will be final and no further discussion will be allowed.

# CHAPTER 8 VOTING

### **Decisions by voting**

- 29.1 A quorum must be present in order for a vote to be taken.
- 29.2 All questions concerning the following matters must be determined by a decision taken by the council with a supporting vote of a **majority** of the number of councillors determined in accordance with the municipality's establishment notice
  - (a) The passing of by-laws;
  - (b) The approval of IDP and budgets;
  - (c) The imposition of rates and other taxes, levies and duties;
  - (d) The raising of loans;
  - (e) The rescission of a council resolution within **three (03)** months of the taking thereof; and
  - (f) Any other matter prescribed by legislation.
- 29.3 All other questions before the council must be decided by a majority of the votes cast by the councillors present.
- 29.4 If on any matter there is an equality of votes, the speaker or chairperson may exercise a casting vote in addition to a deliberative vote as a councillor, provided that a speaker or chairperson will not exercise a casting vote during the election of any office bearer of council and when Council considers matters listed in section 162 of the Constitution.

### Method of voting

- 30.1 Voting will be by a show of hands unless the law prescribes otherwise, or the council or committee by resolution of a majority of the councillors present resolves to proceed with a secret written ballot.
- 30.2 During the taking of a vote no councillor may leave the council chamber or committee room.
- 30.3 The Council Whip and Administration will count the votes cast and will record the result of voting, but the speaker or chairperson will announce the results.

## **Dissenting votes and Abstention**

- 31.1 A councillor may request that his dissenting vote be recorded as evidence of how he or she voted on the motion.
- 31.2 A member may abstain from voting without leaving the chamber.

## CHAPTER 9

# REVOCATION OF COUNCIL, EXECUTICE COMMITTEE RESOLUTIONS/ AND COMMITTEE RECOMMENDATIONS

## **Revocation of Council and Exco resolutions**

- 32.1 Approval to revoke or alter a resolution of council may not be delegated to any person or committee.
- 32.2 Prior notice of an intention to move a motion for the revocation or alteration of a council resolution must be given.
- 32.3 Any revocation or alteration of a council resolution must be made within a period of three months as provided for in section 29(2)(e).

# CHAPTER 10 DEBATE

Opportunity to speak.

- 33.1 A councillor may only speak when so directed by the speaker or chairperson.
- 33.2 A councillor may indicate a desire to speak by raising his hand and awaiting the direction of the speaker or chairperson, which direction must not be withheld.
- 33.3 Councillors and officials must direct their address to the speaker or chairperson.

### Relevance

34. Every speaker must restrict him or herself strictly to the matter under consideration.

### Length of speeches

35. Other than the delivery of the mayoral report or the presentation of the estimates of income and expenditure, no speech will exceed three (3) minutes in length **without** the consent of the speaker or chairperson.

### Councillors to speak only once.

36. A councillor may not speak **more than once on any motion** or proposal provided that the mover of the motion may speak to the motion, will have the right of reply and the reply will be confined to answering previous speakers and will not introduce any new matter into the debate.

## Precedence of the speaker or chairperson

**37.** Whenever the speaker or chairperson rises during a debate, any councillor then speaking or offering to speak must seat himself and the councillor must be silent, so that the speaker or chairperson may be heard without interruption.

### Points of order

- 38.1 Any councillor may raise a point of order at any time by standing to draw the attention of the speaker or chairperson.
- 38.2 Any member will only be allowed to raise one point of order and one point of

personal explanation during the council meeting. Only one point of order on the same matter will be allowed.

38.3 The ruling of the speaker or chairperson on a point of order will be final and will not be open to discussion.

### Explanation

**39.** Any councillor may speak in explanation, provided that such explanation is confined to some material part of the discussion, which may have been misunderstood.

# CHAPTER 11 CONDUCT

## **General conduct**

- 41.1 The Speaker or the chairperson of the meeting in the event of a meeting other than a council meeting shall:
  - a) Maintain order during meetings.
  - b) Ensure compliance with the Code of Conduct for Councillors during meetings.
  - c) Ensure that meetings are conducted in accordance with the Council's Rules and Orders.
  - d) Ensure that members conduct themselves in a dignified and orderly manner during meetings are dressed appropriately for the dignity of the meeting and ensure that no political party attire or regalia is acceptable within the Council Chamber.
  - e) Ensure that members of the public attending meetings are seated in areas designated for that purpose.
  - f) Ensure that members of the public attending meetings conduct themselves in an orderly manner and obey any ruling made by the Speaker or chairperson of the meeting.

- g) Ensure that any councillor or member of the public refusing to comply with the ruling of the Speaker or chairperson leaves the meeting.
- h) Ensure that Council conduct its business in the highest decorum and integrity that the occasion deserves.
- i) Ensure adherence to the code of conduct (j) Ensure adherence to the rule of law and the by-laws of the municipality.
- j) Ensure that all members do not use offensive or objectionable language; and
- Ensure that members do not use a cellular phone during, bring a firearm or any dangerous weapon into, a meeting of council or any of its committees.

# Misconduct and Disorderly Conduct of a Councillor or persons other than Councillors

- 42.1 The speaker may order a councillor to withdraw and apologies for any word, statement, opinion or gesture made by that councillor.
- 42.2 If a councillor or councillors behave improperly during a meeting of council or any of its committees, the speaker must direct the councillor or councillors to conduct himself or themselves properly and, if speaking, to stop speaking and resume his seat or seats.
- 42.3 In the event of persistent disregard of the directions of the speaker, the speaker must direct such councillor or councillors to retire from the meeting and remove himself or themselves from the place of meeting until the item under discussion has been finalized.
- 42.4 In the event that any misconduct by a councillor or councillors prejudices the proceedings of the council or committee the speaker or chairperson must adjourn the meeting and any such misconduct by a councillor or councillors must be dealt with in terms of these Rules and Orders and the Code of Conduct.

- 42.5 Where a councillor refuses to retire from a meeting or in the event of more than one councillor having to be ejected from the meeting, and such councillor/s refuse/s to leave the meeting, the Speaker shall request an authorised official to facilitate the removal of such councillor/s from the chamber. If this cannot be done orderly, the chairperson of a meeting may adjourn proceedings for a period not exceeding 15 minutes, in order for the relevant councillors to retire or to be ejected from the venue of the meeting. If, at the resumption of proceedings, the councillor/s have not left / been ejected, the meeting may be adjourned for another 10 minutes to address the situation. The chairperson may rule that after the second adjournment the meeting will re-convene at another venue and any councillor/s ordered to retire or so evicted or ordered to be evicted will be refused entry to the alternative venue. The authorised official of the council will ensure that such councillor/s do/es not enter such an alternative venue.
- 42.6 Any person, other than a councillor, who misconducts himself or herself, behaves in an unseemly manner or interrupts the proceedings of the council or any committee at any meeting shall, if the Speaker or chairperson so directs, be removed from the chamber or the venue where the meeting is being held. If the person refuses to leave, the authorised official will be responsible to remove such person from the meeting. The chairperson may exclude such person from further admittance to the council chamber or the meeting venue for such period as it may be deemed fit

# CHAPTER 12 COMMITTEES

# **Rules Committee**

43.1 The municipal council may by resolution of a majority of councillors establish a special committee to be known as the Rules Committee to investigate and make findings on any alleged breaches of the Code of Conduct of Councillors, including sanctions for non-attendance at meetings and to make recommendations regarding any other matter concerning these Rules and Orders.

43.2 The Rules Committee will consist of the speaker, the mayor and one representative of each political party represented on the council, such representative to be nominated from time to time by each political party.

# **Own rules**

44.1 These Rules and Orders are applicable to all Committees of the Council. No Committee of the Council may determine its own rules.

### The chairperson

- 45.1 The chairperson of a committee must-
  - (a) Preside at every meeting of the committee at which he or she is present; and
  - (b) Be entitled to vote in the first instance and in the case of an equality of votes in addition to his deliberative vote, will give a second or casting vote.
- 45.2 In his absence, the acting or deputy chairperson will have the same powers and rights of voting as those possessed by the chairperson.

# CHAPTER 13 PECUNIARY INTEREST

### **Declaration of pecuniary interest**

- 46.1 A councillor or official must disclose to the municipal council, or to any committee of which that councillor is a member or part of the meeting, any direct or indirect personal or private business interest that that councillor, or any spouse, partner or business associate of that councillor may have in any matter before the council or committee.
- 46.2 The councillor or official making a declaration must withdraw from the proceedings of the council or committee unless the council or committee decides that the councillor's or officials direct or indirect interest in that matter is trivial or irrelevant.
- 46.3 A councillor or official who, or whose spouse, partner, business associate or

close family member, acquired or stands to acquire any direct benefit from a contract concluded with the municipality, must disclose full particulars of the benefit of which the councillor is aware at the first meeting of the council at which it is possible for the councillor to make disclosure.

- 46.4 The disclosure of interests in terms of section 46.1 and benefit in terms of section 46.3 does not apply to an interest or benefit which a councillor or official, or a spouse, partner, business associate or close family member, has or acquires in common with other residents of the municipality.
- 46.5 When elected or appointed, a councillor or official must within 60 days or as soon as possible thereafter declare in writing to the municipal manager the financial interests referred to in item 7 of schedule 1 of the Systems Act.

# **CHAPTER 14**

# 47. STANDING RULES AND ORDERS OF VIRTUAL MEETINGS OF UMUZIWABANTU LOCAL MUNICIPAL COUNCIL AND ITS COMMITTEES

Be it enacted by the Council of the Umuziwabantu Local Municipality, in terms of section 156(2) of the Constitution of the Republic of South Africa, 1996, read with section 11(3)(m) of the Local Government: Municipal Systems Act, 2000 (Act No. 32 of 2000), as follows:

## Object

 The purpose of these Rules is to enable the Municipal Council and its Committees to hold virtual meetings and sittings using technological platforms in terms of applicable legislation, as the current Rules do not make provision for virtual council or committee meetings, voting mechanism applicable to such matters, provision for public access to such meetings and other ancillary matters.

### Notice of Council or Committee meetings

**2.** (1) The council must hold an ordinary meeting of the council not less than once in every three months, subject to applicable legislation.

(2) The Chairperson of Council or a Committee of Council must convene all virtual meetings of the council or committee in accordance with the procedure prescribed in the Rules and Orders of the Council reviewed and adopted, subject to the following rules:

(a) It shall be the responsibility of the Chairperson of the virtual meeting to issue a duly signed notice, containing the agenda of the proposed virtual meeting and its annexures;

(b) The particulars of the virtual meeting must include the date, time and form (teleconference or videoconferencing) of meeting;

(c) All documents of the virtual meeting shall be distributed by any form of electronic communication to which members have access;

(d) The Notice to attend a virtual meeting must be given at least -

(i) Five (5) calendar days prior to an ordinary virtual meeting; and

(ii) two (2) calendar days prior to a special virtual meeting.

(e) The speaker may call a special virtual meeting of the council for the purpose of pertinent or urgent council business or at the request of a majority of the councillors of the municipality.

(f) A special virtual meeting must be held no later than four days from the date of receipt of a request.

(g) A request for the calling of a special virtual meeting, must comply with the requirements prescribed in Rules and Orders, reviewed and adopted by the Council on December 2022.

# Service of notices and agenda

- 3.(1) The Notice to attend a virtual meeting or any other official communication from the council, must be delivered to
  - (a) an e-mail address;
  - (b) by a short message service; or
  - (c) by a WhatsApp message;

Provided that contact details **must** be submitted by each councillor to the municipal

manager, in writing, by electronic means, within two days of adoption of these Rules, where such details have changed.

(2) Subject to in-committee meetings, notices of virtual meetings must be displayed on the municipal website, including details of a continuation meeting.

# Non-receipt of notice

- **4.** (1) A councillor may request an investigation regarding the non-receipt of a notice to attend a virtual meeting.
  - (2) The findings of the investigation must be tabled at the next council meeting.

(3) Non-receipt of a notice to attend a virtual meeting will not affect the validity of any meeting or proceedings of council or any of its committees.

## **Technical Support**

5. (1) The Municipal Manager is responsible for providing technical support to the Municipal Council and each Committee of Council.

(2) The Municipal Manager must for this purpose designate Technical Support Teams comprising of at least one secretarial official and one ICT Official for the Municipal Council and each Committee.

(3) The Technical Support Teams must perform pre-conference testing at least a day before each meeting.

(4) The Technical Support Team must be always available during the meetings.

(5) During meetings the system should be treated as "live" even when there are no images appearing on the screen(s).

(6) The Municipal Manager must ensure that the system has the capacity to and is able to record all meetings.

# Admission of the public

**6.** (1)The Council and Committees of Council must facilitate public involvement on matters before it by electronic means.

(2) The council or a committee of the council, may not for any reason whatsoever, exclude the public when considering, voting or noting any of the following matters –

PROVINSIALE KOERANT, 6 JULIE 2023

(a) a draft by-law tabled in the council;

(b) a budget tabled in the council;

(c) the municipality's integrated development plan, or any amendment of the plan, or any amendment of the plan tabled in council;

(d) the municipality's performance management system, or any amendment of the system, tabled in council;

(e) the decision to enter into a service delivery agreement;

(f) any reports on an award in terms of supply chain management policy;

(g) the disposal or acquisition of municipal capital asset; and

(h) any other matter prescribed by legislation.

(3) Members of the public are entitled to request a link to join the proceedings of open virtual council and committee meetings.

(4) Virtual meetings may also be publicized through live streaming on social media, community radio or via video capable screens mounted outside the council chamber or any other place accessible to the public provided such places allow members of the public to observe social distance, with no more than five people watching the proceedings at any given time.

(5) Where the municipal council or committee deems it necessary to hold incommittee proceedings, the Chairperson shall declare the meeting closed to the public and command the Technical Support Team to switch off public access to the proceedings, subject to applicable legislation.

# Quorum

7. (1)(a) Notwithstanding that there may be vacancies, the quorum of a council must be fifty percent plus one of the total number of councillors determined in accordance with the municipality's establishment notice, before a vote may be taken on any matter.
(b) Subject to a quorum, the failure of any councillor to vote will not invalidate the proceedings of the council meeting.

# **Decisions by voting**

8. (1) A quorum must be present in order for a vote to be taken.

(2) All questions concerning the following matters must be determined by a decision taken by the council with a supporting vote of a majority of the number of councillors determined in accordance with the municipality's establishment notice –

- (a) the passing of by-laws;
- (b) the approval of budgets;
- (c) the imposition of rates and other taxes, levies and duties;
- (d) the raising of loans;
- (e) the rescission of a council resolution within 6 months of the taking thereof; &
- (f) any other matter prescribed by legislation.
- (3) All other questions before the council must be decided by a majority of the votes cast by the councillors present either electronically or by voice.

(4) If on any matter there is an equality of votes, the speaker or chairperson may exercise a casting vote in addition to a deliberative vote as a councillor, provided that a speaker or chairperson will not exercise a casting vote during the election of any office bearer of council and when Council considers matters listed in section 160(2) of the Constitution, namely:

- (a) the passing of by-laws;
- (b) the approval of budgets;
- (c) the imposition of rates and other taxes, levies and duties;
- (d) the raising of loans;

(e) consideration and appointment of Senior Managers (Municipal Manager & Managers appointment in terms of Section 56 of Municipal Systems Act, as amended; and

(f) any other matter prescribed by legislation.

- (5) For the purposes of voting, the Municipal Manager must maintain a system that is capable of verifying the votes of delegates cast either electronically or by voice.
- (6) Traditional Leaders participating in Council shall be afforded with an opportunity to address the Council on a matter before a vote is undertaken.
- (7) Voting shall be in accordance with this Rule unless if the law prescribes otherwise, or the council or committee by resolution of a majority of the councillors present, resolve to proceed with a secret vote.
- (8) Where a vote is undertaken in secret, each Councillor must be contacted directly by the municipal manager or his nominee, and each vote must be recorded in

writing for record purposes, provided that the breach of confidentiality shall result in disciplinary processes.

- (9) During the taking of a vote, no councillor may leave the electronic platform used for the virtual meeting.
- (10) The municipal manager or his nominee must confirm the votes cast and record the result, but the speaker or chairperson will announce the result.
- (11) A councillor shall be entitled to verify with the municipal manager, his/her secret vote cast.

### **Dissenting votes and Abstention**

- **9.** (1) A councillor may request that his dissenting vote be recorded as evidence of how he or she voted on the motion.
  - (2) A member may abstain from voting without leaving the virtual meeting.

# **Minutes and Records**

10.(1) The proceedings of every council meeting must be accurately and electronically recorded and retained in accordance with the Archives and Record Service of South Africa Act, 43 of 1996.

(2) The correctness of the minutes of the Council or Committee meeting must be considered at the next meeting, failing which, at the following meeting.

(3) The approved minutes of every meeting of a council or committee other than incommittee meetings must be available to the public on request within a reasonable period following the meeting.

(4) Where the municipal manager is of the opinion that any resolution or proceeding of a council or committee meeting may be in contravention of any law or by-law, he or she must advise the council or committee accordingly and full details of such opinion must be recorded in the minutes.

# Attendance

- **11.** (1) All councillors must punctually attend and remain in attendance at each virtual meeting of the council or committee of which that councillor is a member except when
  - (a) leave of absence is granted in terms of the adopted Rules and Orders reviewed & adopted by the Council; and

(b)that councillor is required to withdraw in terms of Rules and Orders reviewed

& adopted by the Council.

(2) Applications for leave of absence must be submitted to the chairperson and the secretariat by electronic means at the disposal of each member in line with the timeframes specified in the adopted Rules and Orders adopted by the Council.

(3) The Speaker must confirm attendance of councillors at the beginning of the virtual meeting and prior to each adjournment.

(4) Attendance must be recorded and filed in the office of the municipal manager.

(5) Any councillor who is entitled to leave of absence in terms of the Rules and no longer requires such leave, is entitled to attend, participate and vote in the virtual meeting from which leave of absence was granted.

(6) Leave of absence must be processed in terms of the process outlined in the Rules and Orders adopted by the Council.

(7) A councillor will be deemed absent without leave from the virtual meeting concerned where an application for leave of absence is made at the meeting or has not been granted and he or she –

(a) failed to attend a virtual meeting;

(b) failed to remain in attendance at a virtual meeting; or

(c) arrives late at the virtual meeting.

(8) Application for leave of absence for two or more consecutive virtual council or committee meetings must be sanctioned by the council.

(9) Non-attendance must be processed in terms of the process outlined in the Rules and Orders adopted by Council.

### Adjourned meetings

**12.** A virtual council or committee meeting may, by majority vote, be adjourned, based on good cause, to another day or hour but no later than 14 days after the original meeting.

### **Continuation meetings**

**13.**(1) When a virtual meeting is adjourned, the notice of the continuation meeting must be served in terms of these Rules.

(2) No other business will be transacted at a continuation meeting except such as is specified in the notice of the meeting, which was adjourned.

# **General conduct**

- **14.** (1) The Speaker or chairperson of a committee must:
  - a) maintain order during meetings;
  - b) ensure compliance with the Code of Conduct for Councillors during meetings;
  - c) ensure that meetings are conducted in accordance with the Council's Rules and Orders;
  - d) ensure that members conduct themselves in a dignified and orderly manner during meetings and are dressed for the dignity of the meeting when attending video conference meetings
  - e) ensure that no person wears political party attire or regalia during video conference council or committee meetings;
  - f) ensure that members of the public attending meetings conduct themselves in an orderly manner and obey any ruling made by the Speaker or chairperson of the meeting;
  - g) direct that any councillor or member of the public refusing to comply with the ruling of the Speaker or chairperson leaves the meeting;
  - h) ensure that Council conduct its business in the highest decorum and integrity that the occasion deserves; and
  - i) ensure that all members do not use offensive or objectionable language.

# Misconduct and Disorderly Conduct of a Councillor or persons other than Councillors

**15. (1)** The speaker may order a councillor to withdraw and apologise for any word, statement, opinion or gesture made by that councillor.

(2) If a councillor or councillors behaves improperly during a virtual meeting of council or any of its committees, the speaker must direct the councillor or councillors to conduct himself or themselves properly and, if speaking, to stop speaking.

(3) In the event of persistent disregard of the directions of the speaker, the speaker must direct such councillor or councillors to retire from the meeting and to remove himself until the item under discussion has been finalised.

(4) Where a councillor refuses to retire from a meeting, the Speaker may direct that the councillor be removed from the virtual platform of the meeting.

(5) Any person, other than a councillor, who misconducts himself or herself, behaves

unseemly, must, if the Speaker or chairperson so directs, be removed from the virtual platform of the meeting.

# CHAPTER 15 BREACH AND SANCTIONS

### Breach

48. Any councillor who fails or refuses to obey these Rules and Orders of Council, or any resolution of Council, may be guilty of a breach of the Code of Conduct for Councillors and the Code of Conduct for Members.

## Sanction

49. Where it is alleged that a councillor or official has breached these Rules and Orders, the council must, in terms of Item 13 & 14 of the Code of Conduct and disciplinary procedures, authorise an investigation into the alleged breach and may impose a sanction in keeping with Schedule 1 of the Local Government: Municipal Systems Act, 2002, as amended, schedule 7 of Municipal Structures Act, as amended or the Uniform Standing procedure.

# CHARPTER 16 GENERAL PROVISIONS

### Suspension of a rule or order

- 50.1 In instances of urgency or where a council considers that adherence to a section would be unreasonable and would prejudice the operation of a meeting of the council, then the council may with the approval of the majority of the number of councillors of the municipality and for the duration of that meeting, temporarily relax the provisions of a section, provided that:
  - (a) Such relaxation must not be in contravention of any national or provincial legislation or any by-law of the municipality;

- (b) No Rule may be relaxed when the removal of any political office bearer is before the council.
- (c) The suspension or relaxation of the section relates to an item on the agenda for the meeting of the council or committee of the council; and
- (d) Section 23 of the Rules and Orders of Council must not be suspended; and
- (e) The reasons for the suspension of the section are recorded in the minutes of the meeting.

## Adoption as by-law

51. These Rules and Orders must be adopted as a by-law of the Umuziwabantu Local Municipality.

# **Repeal of existing Rules and Orders**

52. The council's existing Rules and Orders are hereby repealed.

# Short title and commencement

53. These Rules and Orders shall be called Umuziwabantu Local Municipal Standing Rules and Orders (for both Contact/physical and Virtual Meetings of the Umuziwabantu Local Municipal Council and its Committees and shall become operational upon adoption by the Council.

# SCHEDULE 1 CODE OF CONDUCT FOR COUNCILLORS [Schedule 7 added by s. 36 of Act 3 of 2021 (wef 1 November 2021).]

### Preamble

Councillors are elected to represent local communities on municipal councils, to ensure that municipalities have structured mechanisms of accountability to local communities, and to meet the priority needs of communities by providing services equitably, effectively and sustainably within the means of the municipality. In fulfilling this role, councillors must be accountable to local communities and report back at least quarterly to constituencies on council matters, including the performance of the municipality in terms of established indicators. In order to ensure that councillors fulfil their obligations to their communities and support the achievement by the municipality of its objectives set out in section 19, the following Code of Conduct is established.

### 1 Definitions

In this Schedule 'partner' means a person who permanently lives with another person in a manner as if married.

### 2 General conduct of councillors

A councillor must-

(a) perform the functions of office in good faith, honestly and in a transparent manner; and(b) at all times act in the best interest of the municipality and in such a way that the credibility and integrity of the municipality are not compromised.

### 3 Voting at meetings

A councillor may not vote in favour of or agree to a resolution which is before the council or a committee of the council, which conflicts with any legislation applicable to local government.

### 4. Attendance at meetings

A councillor must attend each meeting of the municipal council and of a committee of which that councillor is a member, except when-

(a) leave of absence is granted in terms of an applicable law or as determined by the rules and orders of the council; or

(b) that councillor is required in terms of this Code to withdraw from the meeting.

#### 5 Sanctions for non-attendance of meetings

(1) A municipal council may impose a fine as determined by the standing rules and orders of the municipal council on a councillor for-

(a) not attending a meeting which that councillor is required to attend in terms of item 4; or

(b) failing to remain in attendance at such a meeting.

(2) A councillor who is absent from three or more consecutive meetings of a municipal council, or from three or more consecutive meetings of a committee, which that councillor is required to attend in terms of item 4, must be removed from office as a councillor.

(3) (a) Proceedings for the imposition of a fine or the removal of a councillor must be conducted in accordance with a uniform standing procedure which each municipal council must adopt for the purposes of this item.

(b) The uniform standing procedure must comply with the rules of natural justice.

### 6 Disclosure of interests

(1) A councillor must-

(a) disclose to the municipal council, or to any committee of which that councillor is a member, any direct or indirect personal or private business interest that that Copyright Juta and Company (Pty) Ltd councillor, or any spouse, partner or business associate of that councillor may have in any matter before the council or the committee; and

(b) withdraw from the proceedings of the council or committee when that matter is considered by the council or committee, unless the council or committee decides that the councillor's direct or indirect interest in the matter is trivial or irrelevant.

(2) A councillor who, or whose spouse, partner, business associate or close family member, acquired or stands to acquire any direct benefit from a contract concluded with the municipality, must disclose full particulars of the benefit of which the councillor is aware at the first meeting of the municipal council.

(3) This section does not apply to an interest or benefit which a councillor, or a s spouse, partner, business associate or close family member, has or acquires in common with other residents of the municipality.

### 7 Personal gain

(1) A councillor may not use the position or privileges of a councillor, or confidential information obtained as a councillor, for private gain or to improperly benefit another person.

(2) No councillor may be a party to or beneficiary under a contract for the provision of goods or services to any municipality or any municipal entity established by a municipality.

### 8 Declaration of interests

(1) When elected or appointed, a councillor must within 60 days declare in writing to the municipal manager the following financial interests held by that councillor:

(a) Shares and securities in any company;

(b) membership of any close corporation;

(c) interest in any trust;

(d) directorships;

(e) partnerships;

(f) other financial interests in any business undertaking;

(g) employment and remuneration;

(h) interest in property;

(i) pension; and

(j) subsidies, grants and sponsorships by any organisation.

(2) Any change in the nature or detail of the financial interests of a councillor must be declared in writing to the municipal manager annually.

(3) Gifts received by a councillor above a prescribed amount must also be declared in accordance with subitem (1). (

4) The municipal council must determine which of the financial interests referred in subitem

(1) must be made public having regard to the need for confidentiality and the public

## 9 Full-time councillors

A councillor who is a full-time councillor may not undertake any other paid work except with the consent of a municipal council which consent shall not unreasonably be withheld.

#### 10 Rewards, gifts and favours

A councillor may not request, solicit or accept any reward, gift or favour for

(a) voting or not voting in a particular manner on any matter before the municipal council or before a committee of which that councillor is a member;

(b) persuading the council or any committee in regard to the exercise of any power, function or duty;(c) making a representation to the council or any committee of the council; or(d) disclosing privileged or confidential information.

### 11 Unauthorised disclosure of information

(1) A councillor may not, without the permission of the municipal council or a committee, disclose any privileged or confidential information of the council or committee to any unauthorised person. (2) For the purpose of this item 'privileged or confidential information' includes any information-

(a) determined by the municipal council or committee to be privileged or confidential;

(b) discussed in closed session by the council or committee;

(c) disclosure of which would violate a person's right to privacy; or

(d) declared to be privileged, confidential or secret in terms of law.

(3) This item does not derogate from the right of any person to access to information in terms of national legislation.

#### 12 Interference in administration

A councillor may not, except as provided by law-

(a) interfere in the management or administration of any department of the municipal council, unless mandated by the council;

(b) give or purport to give any instruction to any employee of the council, except when authorised to do so;

(c) obstruct or attempt to obstruct the implementation of any decision of the council or a committee by an employee of the council; or

(d) encourage or participate in any conduct which would cause or contribute to maladministration in the council.

### 13 Municipal property

A councillor may not use, take, acquire or benefit from any property or asset owned, controlled or managed by the municipality to which that councillor has no right.

#### 14 Councillor in arrears

A councillor may not be in arrears to the municipality for rates and service charges for a period longer than three months.

#### 15 Breaches of Code

(1) If the speaker of a municipal council, on reasonable suspicion, is of the opinion that a provision of this Code has been breached, the speaker must-

(a) authorise an investigation of the facts and circumstances of the alleged breach;

(b) give the councillor a reasonable opportunity to reply in writing regarding the alleged breach; and (c) report the matter to a meeting of the municipal council after paragraphs (a) and (b) have been complied with.

(2) A report in terms of subitem (1) (c) is open to the public.

(3) The speaker must report the outcome of the investigation to the MEC for local government in the province concerned.

(4) The speaker must ensure that each councillor, when taking office, is given a copy of this Code and that a copy of the Code is available in every room or place where the council meets.(5) If the speaker of council is the alleged perpetrator, or the speaker refuses to authorise an investigation, the council must establish a special committee, as contemplated in Item 16 (1) (b), to investigate and make a finding on any alleged breach of this Code.

#### 16 Investigation of breach

(1) A municipal council may-

(a) investigate and make a finding on any alleged breach of a provision of this Code; or

- (b) establish a special committee-
- (i) to investigate and make a finding on any alleged breach of this Code; and
- (ii) to make appropriate recommendations to the council.

(2) If the council or a special committee finds that a councillor has breached a provision of this Code, the council may-

(a) issue a formal warning to the councillor;

(b) reprimand the councillor;

(c) request the MEC for local government in the province to suspend the councillor for a certain period; (d) fine the councillor; or

(e) request the MEC to remove the councillor from office.

(3) The speaker must inform the MEC for local government in the province concerned within

14 days of the finding and sanction decided on by the council.

(4) (a) Any councillor who has been warned, reprimanded or fined in terms of paragraph (a), (b) or (d) of subitem (2) may within 14 days of having been notified of the decision of council appeal to the MEC for local government in writing setting out the reasons on which the appeal is based.(b) A copy of the appeal must be provided to the council by the MEC.

(c) The council may within 14 days of receipt of the appeal referred to in paragraph (b) make any representation pertaining to the appeal to the MEC for local government in writing.

(d) The MEC for local government may, after having considered the appeal, confirm, set aside or vary the decision of the council and inform the councillor and the council of the outcome of the appeal.

(5) The MEC for local government may appoint a person or a committee to investigate any alleged breach of a provision of this Code and to make a recommendation as to the appropriate sanction in terms of subitem (2) if a municipal council does not conduct an investigation contemplated in subitem (1) and the MEC for local government considers it necessary.

(6) The Commissions Act, 1947 (Act 8 of 1947), or, where appropriate, applicable provincial legislation, may be applied to an investigation in terms of subitem (4).

(7) If the MEC is of the opinion that the councillor has breached a provision of this Code, and that such contravention warrants a suspension or removal from office, the MEC may-

(a) suspend the councillor for a period and on conditions determined by the MEC; or

(b) remove the councillor from office.

(8) Any investigation in terms of this item and any action by the MEC in terms of subitem (7) must be in accordance with section 3 of the Promotion of Administrative Justice Act, 2000 (Act 3 of 2000).

#### 17 Application of Code to traditional leaders

(1) Items 1, 2, 6, 7, 10 (b) to (d), 11, 12, 13, 15 and 16 (1) apply to a traditional leader who participates or has participated in the proceedings of a municipal council in terms of section 81.
(2) These items must be applied to the traditional leader in the same way they apply to councillors.

(3) If a municipal council or a special committee in terms of item 16 (1) finds that a traditional leader has breached a provision of this Code, the council may-

(a) issue a formal warning to the traditional leader; or

(b) request the MEC for local government in the province to suspend or cancel the traditional leader's right to participate in the proceedings of the council.

(4) The MEC for local government may appoint a person or a committee to investigate any alleged breach of a provision of this Code and to make a recommendation on whether the right of the traditional leader to participate in the proceedings of the municipal council should be suspended or cancelled.

(5) The Commissions Act, 1947 (Act 8 of 1947), may be applied to an investigation in terms of subitem (4).

(6) If the MEC is of the opinion that the traditional leader has breached a provision of this Code,

and that such breach warrants a suspension or cancellation of the traditional leader's right to participate in the council's proceedings, the MEC may-

(a) suspend that right for a period and on conditions determined by the MEC; or

(b) cancel that right.

(7) Any investigation in terms of this item and any action by the MEC in terms of subitem (6)

must be in accordance with the rules of natural justice.

(8) The suspension or cancellation of a traditional leader's right to participate in the proceedings of a council does not affect that traditional leader's right to address the council in terms of section 81 (3).

## SCHEDULE 2

## DEFINITIONS

Unless the context indicates otherwise:-

"administrative decision" means a decision that:-

- (a) Implements policy or legislation;
- (b) Has a legal effect; and
- (c) Constitutes a legally binding determination of rights.
- "Code of Conduct" means the Code of Conduct for Councillors contained in Schedule 1 of the Act:
- "MEC" means the KwaZulu Natal Member of the Executive Council for local Government and any successor-in-title to the position; and
- "the Act" means the Local Government: Municipal Systems Act, 2000 (act No. 32 of 2000) as amended.

# 1. LEGISLATIVE PROVISION

# PREAMBLE TO SCHEDULE 1 OF THE CODE OF CONDUCT

The Preamble to the Code of Conduct provides as follows:

"Councillors are elected to represent local communities on Municipal Councils, to ensure that Municipalities have structured mechanisms of accountability to local communities, and to meet the priority needs of communities by providing services equitably, effectively and sustainably within the means of the municipality. In fulfilling this role Councillors must be accountable to local communities and report back at least quarterly to constituencies on Council matters, including the performance of the municipality in terms of established indicators. In order to ensure that Councillors fulfill their obligations to their communities, and support the achievement by the municipality of its objectives set out in section 19 of the Municipal Structures Act, the following Code of Conduct is established."

# 2. ITEM 13 OF THE CODE OF CONDUCT

Item 13 of the Code of Conduct provides as follows: Duty of Chairpersons of Municipal Councils

- If the Chairperson of a Municipal Council, on reasonable suspicion, is of the opinion that a provision of this Code has been breached, the Chairperson much;
  - a. Authorize an investigation of the facts and circumstances of the alleged breach;
  - b. Give the Councillor a reasonable opportunity to reply in writing regarding the
  - c. alleged breach; and
  - d. Report the matter to a meeting of the Municipal Council after paragraphs a. and b. have been complied with
- (2) A report in terms of sub-item (1)(c) is open to the public;
- (3) The Chairperson must report the outcome of the investigation to the MEC for local government in the province concerned;
- (4) The Chairperson must ensure that each Councillor when taking office is given a copy of this Code and that a copy of the Code is available in every room or place where the Council meets.

# 3. ITEM 14 OF THE CODE OF CONDUCT

Item 14 of the Code of Conduct provides as follows "Breaches of Code"

- (1) A municipal council may:-
  - a. Investigate and make a finding on any alleged breach of a provision of the Code; or
  - b. Establish a Special Committee:-
  - i. To investigate and make a finding on any alleged breach of this Code; and
  - ii. To make appropriate recommendations to the Council.
- (2) If the Council or a Special Committee finds that a Councillor has breached a provision of this Code, the Council may;-

- a. Issue a formal warning to the Councillor;
- b. Reprimand the Councillor;
- c. Request the MEC for local government in the province to suspend the Councillor for a period;
- d. Fine a Councillor; and
- e. Request the MEC to remove the Councillor from office.
- (3) Any Councillor who has been warned, reprimanded or fined in terms of paragraph (b) or
   (d) of sub-item (2);
  - May within 14 days of having been notified of the decision of Council appeal to the MEC for Local Government in writing setting out the reasons on which the appeal is based;
  - b. A copy of the appeal must be provided to the Council;
  - c. The Council may within 14 days of receipt of the appeal referred to in paragraph (b) make any representation pertaining to the appeal to the MEC for Local Government in writing;
  - d. The MEC for Local Government may, after having considered the appeal, confirm, set aside or vary the decision of the Council and inform the Councillor and the Council of the outcome of the appeal.
- (4) The MEC for Local Government may appoint a person or a committee to investigate an alleged breach of a provision of this Code and to make a recommendation on whether the Councillor should be suspended or removed from office;
- (5) The Commission Act, 1947 (Act No. 8 of 1947), or, where appropriate, applicable provincial legislation, may be applied to an investigation in terms of sub-item (4);
- (6) If the MEC is of the opinion that the Councillor has breached a provision of this Code, and that such contravention warrants a suspension or removal from office, the MEC may:
  - a. Suspend the Councillor for a period and on conditions determined by the MEC, or
  - b. Remove the Councillor from office.
- (7) Any investigation in terms of this item must be in accordance with the Rules of natural justice.

# 4. APPLICATION OF ITEM 13 OF THE CODE OF CONDUCT

(1) The obligation of the Chairperson of the Municipal Council in terms of item 13(1) of the Code of Conduct to authorize an investigation of the facts and circumstances of an alleged breach does not preclude that Chairperson from conducting the investigation personally;

- (2) When an investigation of an alleged breach has been completed, the Chairperson of the Municipal Council must notify the Councillor in writing of the allegations against him or her and give the Councilor in writing of the allegations against him or her and give the Councillor an opportunity to respond to the said allegations in writing;
- (3) The written notification must at least contain the following: The specific item or items alleged to have been breached;
- a. The time period for a written response; and
- b. The right to request any relevant documentation or information.
- (4) A period of 14 (fourteen) days is a reasonable period to allow for a response from the Councillor concerned;
- (5) The Chairperson of the Municipal Council must report the matter to the first meeting of the Municipal Council once an investigation has been authorized and a Councillor has been given an opportunity to respond to the allegations against him or her;
- (6) The outcome of the said investigation and the Council's decision on the matter must be reported to the MEC, which report, together with the Council's resolution on the matter, must be forwarded to the MEC within fourteen days of the Council's decision.

## 5. APPLICATION FOR ITEM 14 OF THE CODE OF CONDUCT

- Should Council decide to establish a Special Committee to investigate matter and make recommendations, the following must be taken into account when the Special Committee is constituted;
  - a. The Committee must comprise, as far as possible, of fellow Councillors;
  - b. The Committee must not be one of the Council's Standing Committees;
  - c. Any person involved in the preliminary investigation must not be a member of the Committee
  - d. The Council must strive to have equitable political representation on the Committee; and
  - e. The Committee itself must elect a Chairperson;
- (2) Prior to a hearing taking place, the Councillor must be notified in writing of the intention to conduct a hearing;
- (3) The Councillor must be given at least 21 (twenty one) days written notice of the hearing;
- (4) The notification to attend the hearing must contain, at least, the following:
  - a. The alleged breach;
  - b. The time, date and venue of the hearing;

- c. The Councillor's right; and
- d. The implications of a failure to attend the hearing.
- (5) A hearing must be conducted by the Special Committee;
- (6) Both parties must be given the opportunity to present their case;
- (7) The hearing must open to the public;
- (8) The hearing must be recorded and such record must contain all particulars related to the hearing including:
  - a. The names of the parties and their representatives;
  - b. The names of the witnesses;
  - c. The plea;
  - d. The evidence led;
  - e. The finding; and
  - f. Any recommended sanction.
- (9) At the end of the hearing the Special Committee must consider all the evidence and make an appropriate finding and recommendation to Council;
- (10) The Council must consider the finding and recommendation of the Special Committee and make a decision as to an appropriate sanction;
- (11) The Council must consider ay mitigating and extenuating circumstances prior to the imposition of a sanction;
- (12) The Council should be consistent with regard to the sanction imposed for similar breaches;
- (13) When deciding on a sanction, Council may consider sanctions imposed for similar breaches at other municipalities;
- (14) The Council should endeavour to ensure that the sanction is proportionate to the breach;
- (15) The Councillor must be notified in writing of the decision of the Council and the said notice must at least contain the following information:
  - a. Whether or not the Councillor has been found guilty of the alleged breach;
  - b. The grounds on which such finding was made;
  - c. The sanction to be imposed; and
  - d. The Councillor's right to appeal to the MEC;
- (16) The Chairperson of the Municipal Council must notify the Councillor of the sanction imposed, if any, within seven days of the decision of the Council.

# ADMINISTRATIVE JUSTICE

### 6. PRINCIPLES OF ADMINISTRATIVE JUSTICE

All administrative decisions of a municipality must comply with the provision of the Promotion of Administrative Justice Act, 2000 (Act No. 3 of 2000), and before taking an administrative decision that affects an individual, the municipality must do the following;

- (1) Give adequate notice of the proposed administrative decision, by timeously informing the affected person of the decision it proposes taking;
- (2) Allow the affected person a reasonable opportunity to make representations in writing
- (3) Give the affected person a clear statement of the administrative decision;
- (4) Give the affected person an opportunity to present and dispute information and arguments, by personally debating the decision with the decision-making body within the Council;
- (5) Inform the affected person of their right to representation;
- (6) Inform the affected person that they have a right to ask for reasons for the decision taken; and
- (7) Advise the affected person of any internal appeal procedures available to him or her and inform the person of their right to appeal to a court of law.

# 7. RULES AND PRINCIPLES OF NATURAL JUSTICE

- (1) The rules of natural justice are common law rules applicable to all administrative and quasijudicial enquiries and hearings, focusing primarily on procedural protection, in that they require a fair procedure to be followed;
- (2) The two basic principles that are fundamental to the rules of natural justice, are the following; a. The affected individual must be given the opportunity to state his or her case before the intended prejudicial action is taken, which is referred to as the audi alteram pertem rule, and this implies that:
  - i. Sufficient and timeous notice of the intended action must be given;
  - ii. Reasonable time must be given to prepare a defence;
  - iii. The affected individual must be given a proper opportunity to be heard; and
  - iv. The charge, including any potentially prejudicial fact and consideration, must be communicated to the individual concerned, to allow the rebuttal thereof.
  - b. The investigation and the hearing must be conducted with impartiality, which is referred to as the nemoiudex in sua causa principle, so as to ensure the absence of bias or interest, whether pecuniary or personal, on the part of the decision maker.

# **SCHEDULE 3**

# INFRINGEMENTS AND CIVIL FINES

ORIGINAL: INFRINGEN	GINAL: INFRINGEMENTS AND				
CIVIL FINES		RULES CO	MMITTEE		
Colum 1 Infringement	Colum 2 Maximum Civil Fine/s	1 <sup>s⊤</sup> BREACH	2 <sup>ND</sup> BREACH	3 <sup>RD</sup> BREACH	
	(ORIGINAL CIVIL FINES BY COGTA)				
<ul> <li>(1) Not attending a meeting which the Councillor concerned was required to attend (without apology and/or leave of absence).</li> <li>(2) Failure to remain in attendance at a meeting which the Councillon</li> </ul>	2 weeks' salary 2 weeks' salary	Verbal warning Verbal warning	Final written warning Final written warning	R500 R250	
which the Councillor concerned was required to attend (without being excused by the chair).					
<ul> <li>(3) Failure to withdraw from the proceedings of the Municipal Council or a Committee when a matter in which the Councillor concerned or any spouse, partner or business associate of that Councillor may have any direct or indirect personal or private business interest is considered by the Council or Committee concerned decided that the direct or indirect interest in the matter is trivial or irrelevant.</li> </ul>	1 month's salary	Be escalated to Council, for determination as provided for by legislation			
(4) Failure to disclose full particulars of the benefit of which the Councillor is aware at the first meeting of the Municipal Council at which it is possible for the Councillor to make the disclosure, where his or her spouse, partner, business associate or close family member, has acquired or stood to acquire any direct benefit from a contract concluded with the Municipality	1 month's salary		to Council, for by legislation.	determination as	
(5) Without the prior consent of the Municipal Council, being a party to or	1 month's salary	Be escalated provided for I		determination as	

beneficiary under a				
contract for the provision of goods, works or				
services to the				
Municipality.				
(6) Without the prior consent of the Municipal Council	1 month's	Be escalated	to Council, for determination as	
being a party to or	salary	provided for b	by legislation.	
beneficiary under a	<b>,</b>			
contract involving the				
performance of any work otherwise than as a				
Councillor for the				
Municipality				
(7) Requesting, soliciting or accepting any reward, gift	1 month's		to Council, for determination for by legislation.	
or favour for voting or not	salary		or by registration.	
voting in a particular	-			
manner on any matter before the Municipal				
Council or before a				
Committee of which that				
Councillor is a member.(8) Requesting, soliciting or	1 month's	Re escalated	to Council, for Council for	
accepting any reward, gift	1 monur s		as provided for by legislation.	
or favour for persuading	salary			
the Municipality in regard to the exercise of any				
power, function or duty				
(9) Requesting, soliciting or	1 month's		to Council, for Council for	
accepting any reward, gift or favour for making a	salary	determination	as provided for by legislation.	
representation to the				
Municipality	0 111	Pe esseleted	to Council for Council for	
(10)Requesting, soliciting or accepting ant reward, gift	6 month's		to Council, for Council for as provided for by legislation.	
or favour for disclosing	salary			
privileged or confidential information				
(11)Interfering in the	3 month's	Final written	Be escalated to Council for	
management or		warning.	determination as provided for	
administration of the Municipal Administration	salary	5	by legislation.	
unless mandated by				
resolution of the Municipal				
Council (12)Using the position or	6 month's	Be escalated	to Council, for Council for	
privileges of a Council for		determination as provided for by legislation.		
private gain or to improperly benefit another	salary			
person				
(13)Using privileged or	6 month's		to Council, for Council for	
confidential information obtained as a Councillor	salary	determination	as provided for by legislation.	
for private gain or to	Galary			
improperly benefit another				
person				

(14)Without the permission of the Municipal Council or of the Committee concerned disclosing any privileged or confidential information of the Municipality in any matter whatsoever.	6 weeks' salary	Be escalated to Council, for Council for determination as provided for by legislation.         Final       Be escalated to Council, for			
(15)Giving or purporting to give any instruction to any employee of the Municipality except when authorized to do so by resolution of the Municipal Council	3 weeks' salary	Final written warning.	determination by legislation	as provided for	
(16)Obstructing or attempting to obstruct the implementation of any decision of the Municipal Council or a Committee by an employee of the Municipality	6 weeks' salary	determinatior		or by legislation.	
(17)Encouraging, soliciting or participating in any conduct which would cause or contribute to maladministration in the Municipality.	3 weeks' salary	Final written warning Be escalated to Council, fo determination as provided by legislation.		as provided for	
(18)Using, taking, acquiring or benefitting from taking advantage of any property or asset owned, controlled, or managed by the Municipality to which the Councillor concerned has no right.	6 weeks' salary	Be escalated to Council, for Council for determination as provided for by legislation.			
(19)Assaulting any person on municipal premises or on municipal business or using vulgar/abusive language.	3 month's salary	provided for b	by legislation.	determination as	
(20)Stealing any property from municipal premises.	5 month's salary	provided for b	by legislation.	determination as	
(21)Malicious injury to municipal property.	3 weeks' salary	Be escalated provided for b	by legislation.	determination as	
(22)Being under the influence of alcohol or intoxicating drugs or partaking of alcohol or intoxicating drugs at any meeting of the Council or Committee of the Council.	2 weeks' salary	Verbal warning	Final written warning	Be escalated to Council, for determination as provided for by legislation.	
(23)Failing to fall silent when the Presiding Officer, Speaker or Chairperson speaks or rises during a meeting.	2 weeks' salary	Verbal warning	Final written warning	Be escalated to Council, for determination as provided for by legislation.	

(24)Failing to obey any ruling, order or directive of the Presiding Officer, Speaker or Chairperson at any meeting of the Council or any Committee of the Council.	2 weeks' salary	Verbal warning	Final written warning	Be escalated to Council, for determination as provided for by legislation.
(25) Failing to leave the Chamber or Committee room when ordered to do so by the Presiding Officer, Speaker or Chairperson.	2 weeks' salary	Verbal warning	Final written warning	Be escalated to Council, for determination as provided for by legislation.
<ul> <li>(26)Failure by a Councillor to declare to the Municipal Manager in writing his/her financial interests in terms of Schedule 7 of Local Government: Municipal Structures Act, Act No. 117 of 1998, as amended (1 Nov 2021).</li> </ul>	2 weeks' salary	Final written warning.		to Council, for as provided for

### **SCHEDULE 4**

# **CLARIFICATION: A POINT OF ORDER (SECTION 39)**

**Definition:** It is in fact an appeal to the Chairperson for his or her ruling on a matter concerning the conduct of a meeting. The Chairperson's decision is final and in any event he has discretion to accept the point of order or not.

# **Clarification:**

- A point of order is a question raised with a view of calling attention to any departure from the prescribed modes of proceeding in debates;
- (2) A Councillor whether he has spoken on the matter under discussion or not, may rise to a point of order or in explanation;
- Such explanation shall be confined to some material part of the discussion which may have been misunderstood;
- (4) A Councillor so rising shall be entitled to be heard forthwith;
- (5) He must state the point clearly and confine himself strictly to the matter under discussion;
- (6) The ruling of the Chairperson on a point of order, or on the admissibility of a personal explanation shall be final and not open for debate or discussion;
- (7) If a member challenges the ruling of the Chairperson on any point of order, the Chairperson shall direct him to conduct himself properly and to discontinue his speech and resume his seat;

### Summary:

- (1) A point of order can be put at any time during the meeting;
- (2) A point of order can be put regarding:
  - a. Bad language;
  - b. A standing rule not complied with;
  - c. An amendment rule not complied with;
  - d. An amendment that is ultra vires;
  - e. A matter pertaining to the good order; or
  - f. An explanation required.
- (3) A point of order must be phrased as a question.

# SCHEDULE 5 PRIVILEGES AND IMMUNITIES

- (1) Provincial legislation in terms of Section 161 of the Constitution of the Republic of South Africa, 1996, must provide at least.
  - (a) That Councillors have freedom of speech in a Municipal Council and in its committees, subject to the relevant Council's rules and orders as envisaged in Section 160(6) of the Constitution of the Republic of South Africa, 1996; and
  - (b) That Councillors are not liable to civil or criminal proceedings, arrest, imprisonment or damages for:
    - i. Anything that they have said in produced before or submitted to the Council or any of its committees; or
    - ii. Anything revealed as a result of anything that they have said in, produced before or submitted to the Council or any of its committees.
- (2) Until Provincial legislation contemplated in subsection (1) has been enacted, the privileges referred to in paragraphs (a) and (b) of subsection (1) will apply to all Municipal Councils in the Province.

Thus, signed at Harding, on 06<sup>th</sup> day of December 2022.

CLLR P. N. SHEBI THE SPEAKER CLLR S. L. ZUNGU HW, THE MAYOR MR W. T. GUMEDE MUNICIPAL MANAGER

Page 60 of 60

#### **MUNICIPAL NOTICE 323 OF 2023**



#### UMSHWATHI LOCAL MUNICIPALITY

### RESOLUTION LEVYING PROPERTY RATES FOR THE FINANCIAL YEAR 1 JULY 2023 TO 30 JUNE 2024

Notice is hereby given in terms of Section 14(1) of the Local Government Municipal Property Rates Act, of 2004 hereinafter that UMshwathi council at its meeting held on the **25 May 2023**, the Council resolved by way of council resolution number **C2047**, to levy the rates on properties reflected in the schedule below with effect from **01 July 2023**.

Category of Property	Rate Ratio	Cent amount in the Rand rate determined for the relevant property category
Residential	1.00	0.021635038
Business and Commercial	1.00	0.021635038
Industrial	1.00	0.021635038
Agricultural	0.25	0.005408758
Agricultural Smallholding	0.25	0.005408758
Public Service Infrastructure	0.25	0.005408758
Municipal	1.00	0.021635038
Public Benefit Organization	1.00	0.021635038
Communal Property	0.25	0.005408758
Place of Worship	1.00	0.021635038
Public Service Purposes	1.00	0.021635038

#### EXEMPTIONS, REDUCTIONS AND REBATES

**Residential Properties:** For all residential properties, the municipality will not levy a rate on the first R 15 000 of the property's market value. The R 15 000 is inclusive of the R 15 000 statutory impermissible rate as per section 17(1)(h) of the Municipal Property Rates Act.

#### Rebates in respect of a category of owners of property are as follows:

Indigent owners as per the Indigent Policy Child headed households as per the Indigent Policy Owners who are dependent on Pension or Social Grants for their livelihood as per Indigent Policy Agricultural property owners are granted a rebate of 52% Agricultural Smallholding a rebate of 52% Public Service Infrastructure a rebate of 100% Public Benefit Organization a rebate of 100% Municipal Properties a rebate of 100% Communal Properties a rebate of 30% (Residential) 52% (Agricultural) Place of Worship a rebate of 100% Residential 30% Rural Residential is 63%

Full details of the Council resolution and rebates, reductions and exemptions specific to each category of owners of properties or owners of a specific category of properties as determined through criteria in the municipality's rates policy are available for inspections on the municipality's offices, website www.umshwathi.gov.za and public libraries within the municipality's jurisdiction.

Mr. NM MABASO MUNICIPAL MANAGER Private Bag X29 Wartburg, 3250 NOTICE NO. P2022/23/30

This gazette is also available free online at www.gpwonline.co.za

# CONTINUES ON PAGE 130 OF BOOK 2

Printed by and obtainable from the Government Printer, Bosman Street, Private Bag X85, Pretoria, 0001. Contact Centre Tel: 012-748 6200. eMail: info.egazette@gpw.gov.za Publications: Tel: (012) 748 6053, 748 6061, 748 6065

This gazette is also available free online at www.gpwonline.co.za



KwaZulu-Natal Province KwaZulu-Natal Provinsie

Isifundazwe saKwaZulu-Natali

# Provincial Gazette • Provinsiale Koerant • Igazethi Yesifundazwe


(Registered at the post office as a newspaper) • (As 'n nuusblad by die poskantoor geregistreer) (Irejistiwee njengephephandaba eposihhovisi)

Vol: 17

PIETERMARITZBURG 6 JULY 2023 6 JULIE 2023

No: 2569

Part 2 of 6



a

# PROVINCIAL NOTICES • PROVINSIALE KENNISGEWINGS

# **PROVINCIAL NOTICE 520 OF 2023**

		<b>transport</b> Department: Transport Province of KwaZulu-Natal		GAZETTE LGKZNG10-2023-JUN REGION: ALL
1)	Application Nun	nber: APP0107149	2)	Gazette Number: LGKZNG10-2023-JUN
3)	ID NO. 48070153	IDLANGAMANDLA 856086 IWEZI LOCAL AND LONG DISTANCE TA	4)	Applicant Address: P O BOX 520 PONGOLA 3170
5)	Existing Licence ID NO. NOT APP	B Holder: NOT APPLICABLE PLICABLE	6)	Existing Licence Holder Address: NOT APPLICABLE
7)	Type of applicat	ion: ADD AUTHORISATIONS/ROUTES	8)	Operating Licence Number: LGKZN0803001264
9) 11)	Vehicle Type: M Region: ZULUL4		10)	1 X 15 (SEATED) + 0 (STANDING)
12.1	FROM PONGOL/ KWALUBISI PIC/ ITSHELEJUBA P PASSENGERS, ( PASSENGERS, F	( UP AND DROP PASSENGERS, PROCEED WITH N2 TO ICK UP AND DROP PASSENGERS CONTINUE WITH N2 CONTINUE WITH D1867 TO KHIPHUNYAWO PICK UP A	D MÁDANYINI P D GODLWAYO F 2, LEAVE N2 AN ND DROP PASS RANK DROP AN	ICK UP AND DROP PASSENGERS, PROCEED WITH N2 TO PICK UP AND DROP PASSENGERS, PROCEED WITH N2 TO D TURN LEFT TO D1867 TO BELGRADE PICK UP AND DROP SENGERS, LEAVE D1867 AND TURN LEFT TO D1869 PICK AND DROP D PICK PASSENGERS RETURN TO PONGOLA USING THE SAME

		<b>transport</b> Department: Transport Province of KwaZulu-Natal		GAZETTE LGKZNG10-2023-JUN REGION: ALL
1)	Application Nun	nber: APP0118392	2)	Gazette Number: LGKZNG10-2023-JUN
3)		119083 IMEROY TAXI ASSOCIATION	4)	Applicant Address: PO BOX 2011 POMEROY KWA ZULU NATAL 3020
5)	ID NO. NOT APP		6)	Existing Licence Holder Address: NOT APPLICABLE
7)	<i>y</i> , ,,	ion: ADD AUTHORISATIONS/ROUTES	8)	Operating Licence Number: LGKZN0203000946
9)	Vehicle Type: M		10)	1 X 14 (SEATED) + 0 (STANDING)
11)	Region: UMZIN	(ATHI		
12.1	ALTERNATIVE 1 TO WILSON STR LANDMAN STRE HATTINGSPRUIT FROM NEWCAS R103 TO VILLER M2, FROM M2 OI ANDERSON STF COMMISSIONEF	IEET, DUNDEE, FROM WILSON ŠT TURN LEFT INTO VÍCTOR; ET (R68), FROM KARL LANDMAN STREET FOLLOW R68, FR FOLLOW R621 TO DANNHAUSER, FROM DANNHAUSER FO TLE TURN LEFT ONTO R34 (MEMEL), FOLLOW R34 TO MEME S, FROM VILLERS TURN RIGHT ONTO N3, FOLLOW N3 TO F FF. RAMP ONTO SIEMERT ROAD (M31), FROM SIMERT ROAL IEET, FROM ANDERSON STREET TO NUGGET STREET, FROM S STREET TURN RIGHT INTO RISSIK STREET (M9), FROM RIS	I RIGHT A STREE OM R68 LLOW R EL, FOLL IEIDELBI D (M31) F M NUGO SSIK STR	INTO R33 POMEROY FOLLOW R33 TO HELPMEKAAR, FOLLOW R33
	ALTERNATIVE 2 TO WILSON STR LANDMAN STRE HATTINGSPRUIT BYPASS, FROM STREET, FROM TO STANDERTO STREET, FROM HEILDELBURG, J	EET, DUNDEE, FROM WILSON STREET TURN LEFT INTO VIO ET (R68), FROM KARL LANDMAN STREET FOLLOW R68, FRO FOLLOW R621 TO DANNHAUSER, FROM DANNHAUSER FO NEWCASTLE BYPASS FOLLOW N11 TO VOLKSRUS (LAINGS JOUBERT STREET TURN RIGHT INTO DAN PIENAAR STREET DN (BOTHA STREET), FROM BOTHA STREET TURN LEFT INT KROG STREET EXIT STANDERTON ON R23 FOLLOW R23 PA	CTORIA S DM R68 1 LLOW R NEK STF T (R543), O LOMB S GREY FOLLOW	/ N3 TO JOHANNESBURG, FROM N3 TURN LEFT ONTO M2, FROM M2

	<b>transport</b> Department:         Transport         Province of KwaZulu-Natal		GAZETTE LGKZNG10-2023-JUN REGION: ALL		
1)	Application Number: APP0119363	2)	Gazette Number: LGKZNG10-2023-JUN		
3)	Applicant: T MDLETSHE ID NO. 7811235577080 Association: POMEROY TAXI ASSOCIATION	4)	Applicant Address: PO BOX 2011 POMEROY		
5)	Existing Licence Holder: NOT APPLICABLE ID NO. NOT APPLICABLE	6)	3020 Existing Licence Holder Address: NOT APPLICABLE		
7)	Type of application: ADD AUTHORISATIONS/ROUTES	8)	Operating Licence Number: LGKZN0203000283		
9)	Vehicle Type: MINIBUS	10)	1 X 15 (SEATED) + 0 (STANDING)		
11)	Region: UMZINYATHI				
12.1	KZNNRCBC601NS115122 - FROM POMEROY TAXI RANK (SHEPSTONE S' LOAD AND LOAD, ENTANYEZULU OFF LOAD AND LOAD, STRAIGHT TO N RIGHT TO KWALIDIMBI OFF LOAD AND LOAD AND RETURN USING THE S	ACHIJANE F	ROAD OFF LOAD AND LOAD, MKHAMU OFF LOAD AND LOAD, TURN		
12.2	KZNNRCBC601NS115153 - FROM POMEROY TAXI RANK TURN RIGHT INTO R33, FOLLOW R33 PASS BHOVINI TURN LEFT TO P32 OFF LOAD AND LOAD, PASS MOZANE OFF LOAD AND LOAD, KWAMAYITHANQAZE OFF LOAD AND LOAD, FOLLOW HELPMEKAAR ROAD (P32) AND TURN LEFT P361 PASS DOUGLUS OFF LOAD AND LOAD, STRAIGHT TO ELENGE OFF LOAD AND LOAD AND RETURN BACK USING THE SAME ROUTE.				
12.3	KZNNRCBC601NS115184 - POMEROY TO EMTHALENI FROM POMEROY TAXI RANK TURN LEFT INTO R33, FOLLOW R33 AND T D2287 TO STARS OFF LOAD AND LOAD, PASS EMTHALENI OFF LOAD AN	URN LEFT D	2287, PASS GORDIN OFF LOAD AND LOAD, GO STRAIGHT WITH D RETURN USING THE SAME ROUTE.		
12.4	KZNNRCBC601NS115215 - FROM POMEROY TAXI RANK TURN LEFT INT PICK AND DROP, FOLLOW P281 PASS KWASHANGASE PICK AND DROP KWAMNYOVU PICK AND DROP, PASS EZWENI, PASS KWANOGEJANE, K DROP AND RETURN USING THE SAME ROUTE.	FOLLOW P2	81 PASS GUNJANE OFF LOAD AND LOAD, FOLLOW P281 PASS		
12.5	KZNNRCBC601NS115246 - POMEROY TO EMZENI FROM POMEROY TAXI RANK (SHEPSTONE STREET) TURN LEFT INTO R LOAD, FOLLOW P281 TO KWASHANGASE PICK AND DROP, FOLLOW P28 AND RETURN USING THE SAME ROUTE.	33, FOLLOW 31 PASS KWA	R33 THEN TURN RIGHT INTO P281 PASS ESTHUBINI OFFLOAD AND MNYOVU OFFLOAD AND LOAD, PASS EMZWENI PICK AND DROP		
12.6	KZNNRCBC601NS115277 - FROM POMEROY TAXI RANK (SHEPSTONE S PASS GWAMANDA PICK AND DROP, PASS MAKHANKANE PICK AND DR D1273 FOLLOW D1273 PASS EMBONGOLWENI PICK AND DROP, PASS E KWATHISINI PICK AND DROP, PASS KWATHUSINI UP TO KWANOCOMBC	OP, PAŚS MO SKHALENI P	AWENI PICK AND DROP, PASS CHWAKA THEN TURN LEFT INTO		
12.7	KZNNRCBC601NS115308 - FROM POMEROY TAXI RANK (SHEPSTONE STREET) TURN LEFT INTO R33 FOLLOW R33 UP TO ROAD FOUR PICK AND DROP GWAMANDA PICK AND DROP, PASS MAKHANKANE PICK AND DROP, PASS MQAWENI PICK AND DROP, PASS CHWAKA THEN TURN LEFT INTO D1273 FOLLOW D1273 PASS EMBONGOLWENI PICK AND DROP, PASS ESKHALENI THAN TURN RIGHT TO KWAGXOBANYAWO PICK AND DROP AND RETURN USING THE SAME ROUTE.				
12.8	KZPRERC2802420 - POMEROY TO OTHAME FROM POMEROY TAXI RANK (SHEPSTONE STREE) TURN LEFT INTO R33 FOLLOW R33 TO ROAD FOUR PICK AND DROP, FOLLOW GWAMANDA PICK AND DROP, PASS MAKHANKANE PICK AND DROP, PASS MQAWENI PICK AND DROP, PASS CHWAKA THEN TURN LEFT INTO D1273 FOLLOW D1273 PASS EMBONGOLWENI PASS ESIKHALENI PICK AND DROP FOLLOW D1273 THEN TURN RIGHT KWADUMA PICK AND DROP PASS OSIZWENI PICK AND DROP PASS EMAWELE PICK AND DROP UP TO OTHAME PICK AND DROP AND RETURN BACK USING THE SAME ROUTE.				
12.9	KZPRERC2802469 - POMERCY TO GREYTOWN FROM GREYTOWN TAXI RANK (SHEPSTONE STREET) TURN LEFT INTO R33 FOLLOW R33 PASS TUGELA FERRY PASS KOPI, PASS KEATES DRIFT, PASS NGOME AND DROP OFF, FOLLOW R33 THEN TURN RIGHT INTO R74, FOLLOW R74 AND TURN LEFT INTO BELL STREET AND TURN LEFT INTO SARGEANT STREET UP TO GREYTOWN TAXI RANK DROP OFF AND PICK UP AND RETURN USING THE SAME ROUTE.				
12.10	KZPRERC2802371 - POMEROY TO EMAHLABA FROM POMEROY TAXI RANK (SHEPSTONE STREET) TURN LEFT INTO R GWAMANDA PICK AND DROP PASS MAKHANKANE THEN TURN LEFT P3 EMAHLABA PICK AND DROP AND RETURN BACK USING THE SAME ROU	65 PASS NTI	R33 TO ROUD FOUR PICK AND DROP TURN LEFT INTO P365 LI PICK AND DROP PASS EHAWINI, EMNGENI, EMAZABELA,		

		<b>transport</b> Department: Transport Province of KwaZulu-Natal		GAZETTE LGKZNG10-2023-JUN REGION: ALL
1)	Application Nun	nber: APP0119489	2)	Gazette Number: LGKZNG10-2023-JUN
3)	Applicant: MM Z ID NO. 68102953 Association: IKH		4)	Applicant Address: P O BOX 1796 PONGOLA 3170
5)	Existing Licence ID NO. NOT APP	B Holder: NOT APPLICABLE LICABLE	6)	Existing Licence Holder Address: NOT APPLICABLE
7)	Type of applicat	ion: ADD AUTHORISATIONS/ROUTES	8)	Operating Licence Number: LGKZN0803000047
9)	Vehicle Type: M	INIBUS	10)	1 X 15 (SEATED) + 0 (STANDING)
11)	Region: ZULULA	ND		
12.1	FROM PONGOLA KWALUBISI PICA ITSHELEJUBA PI PASSENGERS, C PASSENGERS, F	( UP AND DROP PASSENGERS, PROCEED WITH N2 TC CK UP AND DROP PASSENGERS CONTINUE WITH N2, CONTINUE WITH D1867 TO KHIPHUNYAWO PICK UP AN	) MÁDANYINI P ) GODLWAYO F , LEAVE N2 ANI ND DROP PASS ANK DROP ANI	ICK UP AND DROP PASSENGERS, PROCEED WITH N2 TO PICK UP AND DROP PASSENGERS, PROCEED WITH N2 TO D TURN LEFT TO D1867 TO BELGRADE PICK UP AND DROP SENGERS, LEAVE D1867 AND TURN LEFT TO D1869 PICK AND DROP D PICK PASSENGERS RETURN TO PONGOLA USING THE SAME

ð		transport Department:		GAZETTE LGKZNG10-2023-JUN
Z		Transport Province of KwaZulu-Natal		REGION: ALL
	SAULT SAULT			
1)	••	nber: APP0120531	2)	Gazette Number: LGKZNG10-2023-JUN
3)	Applicant: NF N ID NO. 45111204 Association: PC		4)	Applicant Address: PO BOX 2011 POMEROY
5)	Existing Licence ID NO. NOT APP	B Holder: NOT APPLICABLE PLICABLE	6)	3020 Existing Licence Holder Address: NOT APPLICABLE
7)	Type of applicat	ion: ADD AUTHORISATIONS/ROUTES	8)	Operating Licence Number: LGKZN0203000945
9)	Vehicle Type: M		10)	1 X 15 (SEATED) + 0 (STANDING)
11)	Region: UMZIN	Ϋ́ATHI		
12.1	LOAD AND LOAD RIGHT TO KWAL	), ENTANYEZULU OFF LOAD AND LOAD, STRAIGHT TO IDIMBI OFF LOAD AND LOAD AND RETURN USING THE	) MACHIJANE F E SAME ROUTE	
12.2	KZNNRCBC601NS115153 - FROM POMEROY TAXI RANK TURN RIGHT INTO R33, FOLLOW R33 PASS BHOVINI TURN LEFT TO P32 OFF LOAD AND LOAD, PASS MOZANE OFF LOAD AND LOAD, KWAMAYITHANQAZE OFF LOAD AND LOAD, FOLLOW HELPMEKAAR ROAD (P32) AND TURN LEFT P361 PASS DOUGLUS OFF LOAD AND LOAD, STRAIGHT TO ELENGE OFF LOAD AND LOAD AND RETURN BACK USING THE SAME ROUTE.			
12.3	KZNNRCBC601NS115184 - POMEROY TO EMTHALENI FROM POMEROY TAXI RANK TURN LEFT INTO R33, FOLLOW R33 AND TURN LEFT D2287, PASS GORDIN OFF LOAD AND LOAD, GO STRAIGHT WITH D2287 TO STARS OFF LOAD AND LOAD, PASS EMTHALENI OFF LOAD AND LOAD AND RETURN USING THE SAME ROUTE.			
12.4	KZNNRCBC601NS115215 - FROM POMEROY TAXI RANK TURN LEFT INTO R33, FOLLOW R33, TURN RIGHT INTO P281, FOLLOW P281 PASS ESTHUBINI PICK AND DROP, FOLLOW P281 PASS KWASHANGASE PICK AND DROP, FOLLOW P281 PASS GUNJANE OFF LOAD AND LOAD, FOLLOW P281 PASS KWAMNYOVU PICK AND DROP, PASS EZWENI, PASS KWANOGEJANE, KWAKHATHELA OFF LOAD AND LOAD UP TO EMANGWENI, ESDIBE PICK AND DROP AND RETURN USING THE SAME ROUTE.			
12.5	KZNNRCBC601NS115246 - POMEROY TO EMZENI FROM POMEROY TAXI RANK (SHEPSTONE STREET) TURN LEFT INTO R33, FOLLOW R33 THEN TURN RIGHT INTO P281 PASS ESTHUBINI OFFLOAD AND LOAD, FOLLOW P281 TO KWASHANGASE PICK AND DROP, FOLLOW P281 PASS KWAMNYOVU OFFLOAD AND LOAD, PASS EMZWENI PICK AND DROP AND RETURN USING THE SAME ROUTE.			
12.6	KZNNRCBC601NS115277 - ROM POMEROY TAXI RANK (SHEPSTONE STREET) TURN LEFT INTO R33 FOLLOW R33 TO ROAD FOUR PICK AND DROP, PASS GWAMANDA PICK AND DROP, PASS MAKHANKANE PICK AND DROP, PASS MQAWENI PICK AND DROP, PASS CHWAKA THEN TURN LEFT INTO D1273 FOLLOW D1273 PASS EMBONGOLWENI PICK AND DROP, PASS ESNAKENI PICK AND DROP PASS ESDAKENI PICK AND DROP, PASS KWATHISINI PICK AND DROP, PASS KWATHUSINI UP TO KWANOCOMBOSHE PICK AND DROP AND RETURN BACK USING THE SAME ROUTE.			
12.7	GWAMANDA PIC	K AND DROP, PASS MAKHANKANE PICK AND DROP, F PASS EMBONGOLWENI PICK AND DROP, PASS ESKHA	PASS MQAWEN	N LEFT INTO R33 FOLLOW R33 UP TO ROAD FOUR PICK AND DROP II PICK AND DROP, PASS CHWAKA THEN TURN LEFT INTO D1273 JRN RIGHT TO KWAGXOBANYAWO PICK AND DROP AND RETURN
12.8	FROM POMERO AND DROP, PAS PASS EMBONGO	S MAKHANKANE PICK AND DROP, PASS MQAWENI PIC	CK AND DROP 01273 THEN TU	33 TO ROAD FOUR PICK AND DROP, FOLLOW GWAMANDA PICK PASS CHWAKA THEN TURN LEFT INTO D1273 FOLLOW D1273 JRN RIGHT KWADUMA PICK AND DROP PASS OSIZWENI PICK AND RN BACK USING THE SAME ROUTE.
12.9	FROM GREYTON PASS NGOME A		R74, FOLLOW	V R33 PASS TUGELA FERRY PASS KOPI, PASS KEATES DRIFT, R74 AND TURN LEFT INTO BELL STREET AND TURN LEFT INTO TURN USING THE SAME ROUTE.
12.10	FROM POMERO GWAMANDA PIC		P365 PASS NTI	R33 TO ROUD FOUR PICK AND DROP TURN LEFT INTO P365 LI PICK AND DROP PASS EHAWINI, EMNGENI, EMAZABELA,
12.11	ALTERNATIVE 1 TO WILSON STR LANDMAN STRE HATTINGSPRUIT FROM NEWCAS R103 TO VILLER M2, FROM M2 OI ANDERSON STR COMMISSIONER	EET, DUNDEE, FROM WILSON ST TURN LEFT INTO VI ET (R68), FROM KARL LANDMAN STREET FOLLOW R6 FOLLOW R621 TO DANNHAUSER, FROM DANNHAUSI TLE TURN LEFT ONTO R34 (MEMEL), FOLLOW R34 TO S, FROM VILLERS TURN RIGHT ONTO N3, FOLLOW N3 FF- RAMP ONTO SIEMERT ROAD (M31), FROM SIMERT IEET, FROM ANDERSON STREET TO NUGGET STREET S TREET TURN RIGHT ONTO SISK STREET (M9), FRO	TURN RIGHT I CTORIA STREE 38, FROM R68 ER FOLLOW R6 MEMEL, FOLLOW R6 3 TO HEIDELBU ROAD (M31) F F, FROM NUGG DM RISSIK STR	ROY TO JOHANNESBURG: INTO R33 POMEROY FOLLOW R33 TO HELPMEKAAR, FOLLOW R33 ET (R68), FROM VICTORIA STREET TURN RIGHT INTO KARL TURN RIGHT INTO R621, FOLLOW R621 TO HATTINGSPRUIT, FROM 521 TO N11 TURN RIGHT ONTO N11 FOLLOW N11 TO NEWCASTLE, DW R34 TO VREDE, FOLLOW R34 TO COMELIA (R103), FOLLOW JRG, FOLLOW N3 TO JOHANNESBURG, FROM N3 TURN LEFT ONTO OLLOW INTO END STREET, FROM END STREET OFF RAMP ONTO OLLOW INTO END STREET, FROM END STREET OFF RAMP ONTO COLLOW LEFT INTO COMMISSIONER STREET (R24), FROM LEET (M9) TURN RIGHT INTO DEVILLERS STREET, FROM DEVILLERS RD STREET JOHANNESBURG RAILWAY STATION TAXI RANK.
	ALTERNATIVE 2 TO WILSON STR LANDMAN STRE HATTINGSPRUIT BYPASS, FROM STREET, FROM TO STANDERTO STREET, FROM, HEILDELBURG, J	EET, DUNDEE, FROM WILSON STREET TURN LEFT IŃ ET (R88), FROM KARL LANDMAN STREET FOLLOW R6 F FOLLOW R621 TO DANHAUSER, FROM DANNHAUSI NEWCASTLE BYPASS FOLLOW N11 TO VOLKSRUS (L/ JOUBERT STREET TURN RIGHT INTO DAN PIENAAR S NI (BOTHA STREET, FROM BOTHA STREET TURN LEF KROG STREET EXIT STANDERTON ON R23 FOLLOW F	TO VICTORIA S 8, FROM R68 T ER FOLLOW R6 AINGSNEK STF TREET (R543), FT INTO LOMB, 23 PAS GREY1 URG, FOLLOW	NTO R33 POMEROY, FOLLOW R33 TO HELPMEKAAR, FOLLOW R33 STREET (R68), FROM VICTORIA STREET TURN RIGHT INTO KARL URN RIGHT INTO R621 FOLLOW R621 TO HATTINGSPRUIT, FROM 621 TO N11, TURN RIGHT N11, FOLLOW N11TO NEWCASTLE KEET), FROM LAINGSNEK STREET TURN LEFT INTO JOUBERT FROM DAM PIENAAR STREET TURN RIGHT ONTO R23 FOLLOW R22 AARD STREET, FROM LOMBAARD STREET TURN LEFT INTO KROG LINGSTAD, FOLLOW R23 PASS BALFOUR, FOLLOW R23 TO (N 33 TO JOHANNESBURG, FROM N3 TURN LEFT ONTO M2, FROM M2 D END STREET

		<b>transport</b> Department: Transport Province of KwaZulu-Natal		GAZETTE LGKZNG10-2023-JUN REGION: ALL
1)	Application Nun	nber: APP0120598	2)	Gazette Number: LGKZNG10-2023-JUN
3)	Applicant: S KH ID NO. 56110553 Association: PC		4)	Applicant Address: PO BOX 2011 POMEROY 3020
5)	Existing Licence ID NO. NOT APP	e <b>Holder:</b> NOT APPLICABLE <sup>2</sup> LICABLE	6)	Existing Licence Holder Address: NOT APPLICABLE
7)	Type of applicat	ion: ADD AUTHORISATIONS/ROUTES	8)	Operating Licence Number: LGKZN0203000187
9)	Vehicle Type: M	INIBUS	10)	1 X 15 (SEATED) + 0 (STANDING)
11)	Region: UMZINY	/ATHI		
12.1	LOAD AND LOAD		CHIJANE I	N LEFT INTO R33, TURN RIGHT P363(EMZWENI) PASS EMSITHA OFF ROAD OFF LOAD AND LOAD, MKHAMU OFF LOAD AND LOAD, TURN E.
12.2	2 KZNNRCBC601NS115153 - FROM POMEROY TAXI RANK TURN RIGHT INTO R33, FOLLOW R33 PASS BHOVINI TURN LEFT TO P32 OFF LOAD AND LOAD, PASS MOZANE OFF LOAD AND LOAD, KWAMAYITHANQAZE OFF LOAD AND LOAD, FOLLOW HELPMEKAAR ROAD (P32) AND TURN LEFT P361 PASS DOUGLUS OFF LOAD AND LOAD, STRAIGHT TO ELENGE OFF LOAD AND LOAD AND RETURN BACK USING THE SAME ROUTE.			
12.3	FROM POMERO	IS115184 - POMEROY TO EMTHALENI Y TAXI RANK TURN LEFT INTO R33, FOLLOW R33 AND TUR S OFF LOAD AND LOAD, PASS EMTHALENI OFF LOAD AND		2287, PASS GORDIN OFF LOAD AND LOAD, GO STRAIGHT WITH D RETURN USING THE SAME ROUTE.
12.4	FROM POMERO LOAD, FOLLOW			R33 THEN TURN RIGHT INTO P281 PASS ESTHUBINI OFFLOAD AND AMNYOVU OFFLOAD AND LOAD, PASS EMZWENI PICK AND DROP
12.5	PASS GWAMANI D1273 FOLLOW	IS115277 - FROM POMEROY TAXI RANK (SHEPSTONE STRI DA PICK AND DROP, PASS MAKHANKANE PICK AND DROP, D1273 PASS EMBONGOLWENI PICK AND DROP, PASS ESK K AND DROP, PASS KWATHUSINI UP TO KWANOCOMBOSH	, PASS MO HALENI P	
12.6	GWAMANDA PIC	XK AND DROP, PASS MAKHANKANE PICK AND DROP, PASS PASS EMBONGOLWENI PICK AND DROP, PASS ESKHALEN	MQAWE	N LEFT INTO R33 FOLLOW R33 UP TO ROAD FOUR PICK AND DROP NI PICK AND DROP, PASS CHWAKA THEN TURN LEFT INTO D1273 JRN RIGHT TO KWAGXOBANYAWO PICK AND DROP AND RETURN
12.7	KZPRERC2802420 - POMEROY TO OTHAME FROM POMEROY TAXI RANK (SHEPSTONE STREE) TURN LEFT INTO R33 FOLLOW R33 TO ROAD FOUR PICK AND DROP, FOLLOW GWAMANDA PICK AND DROP, PASS MAKHANKANE PICK AND DROP, PASS MQAWENI PICK AND DROP, PASS CHWAKA THEN TURN LEFT INTO D1273 FOLLOW D1273 PASS EMBONGOLWENI PASS ESIKHALENI PICK AND DROP FOLLOW D1273 THEN TURN RIGHT KWADUMA PICK AND DROP PASS OSIZWENI PICK AND DROP PASS EMAWELE PICK AND DROP UP TO OTHAME PICK AND DROP AND RETURN BACK USING THE SAME ROUTE.			
12.8	KZPRERC2802469 - POMEROY TO GREYTOWN FROM GREYTOWN TAXI RANK (SHEPSTONE STREET) TURN LEFT INTO R33 FOLLOW R33 PASS TUGELA FERRY PASS KOPI, PASS KEATES DRIFT, PASS NGOME AND DROP OFF, FOLLOW R33 THEN TURN RIGHT INTO R74, FOLLOW R74 AND TURN LEFT INTO BELL STREET AND TURN LEFT INTO SARGEANT STREET UP TO GREYTOWN TAXI RANK DROP OFF AND PICK UP AND RETURN USING THE SAME ROUTE.			
12.9	KZPRERC2802371 - POMEROY TO EMAHLABA FROM POMEROY TAXI RANK (SHEPSTONE STREET) TURN LEFT INTO R33 FOLLOW R33 TO ROUD FOUR PICK AND DROP TURN LEFT INTO P365 GWAMANDA PICK AND DROP PASS MAKHANKANE THEN TURN LEFT P365 PASS NTILI PICK AND DROP PASS EHAWINI, EMNGENI, EMAZABELA, EMAHLABA PICK AND DROP AND RETURN BACK USING THE SAME ROUTE.			
12.10	PICK AND DROP KWAMNYOVU PI	, FOLLOW P281 PASS KWASHANGASE PICK AND DROP, FO	OLLOW P2	DW R33, TURN RIGHT INTO P281, FOLLOW P281 PASS ESTHUBINI 281 PASS GUNJANE OFF LOAD AND LOAD, FOLLOW P281 PASS LA OFF LOAD AND LOAD UP TO EMANGWENI, ESDIBE PICK AND

		transport Department: Transport Province of KwaZulu-Natal		GAZETTE LGKZNG10-2023-JUN REGION: ALL	
1)	Application Nun	nber: APP0120904	2)	Gazette Number: LGKZNG10-2023-JUN	
3)	ID NO. IT000601	DLI FREEMAN_NDHLELA TRUST /2016N MEROY TAXI ASSOCIATION	4)	Applicant Address: P.O BOX 2443 POMEROY	
5)	Existing Licence ID NO. NOT APF	B Holder: NOT APPLICABLE PLICABLE	6)	3020 Existing Licence Holder Address: NOT APPLICABLE	
7)	Type of applicat	ion: ADD AUTHORISATIONS/ROUTES	8)	Operating Licence Number: LGKZN0203000070	
9)	Vehicle Type: M	INIBUS	10)	1 X 15 (SEATED) + 0 (STANDING)	
11)	Region: UMZINY	/ATHI			
12.1	LOAD AND LOAD		O MACHIJANE F	N LEFT INTO R33, TURN RIGHT P363(EMZWENI) PASS EMSITHA OFF ROAD OFF LOAD AND LOAD, MKHAMU OFF LOAD AND LOAD, TURN E.	
12.2	KZNNRCBC601NS115153 - FROM POMEROY TAXI RANK TURN RIGHT INTO R33, FOLLOW R33 PASS BHOVINI TURN LEFT TO P32 OFF LOAD AND LOAD, PASS MOZANE OFF LOAD AND LOAD, KWAMAYITHANQAZE OFF LOAD AND LOAD, FOLLOW HELPMEKAAR ROAD (P32) AND TURN LEFT P361 PASS DOUGLUS OFF LOAD AND LOAD, STRAIGHT TO ELENGE OFF LOAD AND LOAD AND RETURN BACK USING THE SAME ROUTE.				
12.3	KZNNRCBC601NS115184 - POMEROY TO EMTHALENI FROM POMEROY TAXI RANK TURN LEFT INTO R33, FOLLOW R33 AND TURN LEFT D2287, PASS GORDIN OFF LOAD AND LOAD, GO STRAIGHT WITH D2287 TO STARS OFF LOAD AND LOAD, PASS EMTHALENI OFF LOAD AND LOAD AND RETURN USING THE SAME ROUTE.				
12.4	FROM POMERO LOAD, FOLLOW			R33 THEN TURN RIGHT INTO P281 PASS ESTHUBINI OFFLOAD AND MMNYOVU OFFLOAD AND LOAD, PASS EMZWENI PICK AND DROP	
12.5	PASS GWAMANI D1273 FOLLOW	DA PICK AND DROP, PASS MAKHANKANÈ PICK AND I D1273 PASS EMBONGOLWENI PICK AND DROP, PAS	DROP, PASS MO S ESKHALENI P	N LEFT INTO R33 FOLLOW R33 TO ROAD FOUR PICK AND DROP, JAWENI PICK AND DROP, PASS CHWAKA THEN TURN LEFT INTO ICK AND DROP PASS ESDAKENI PICK AND DROP, PASS ND DROP AND RETURN BACK USING THE SAME ROUTE.	
12.6	GWAMANDA PIC	K AND DROP, PASS MAKHANKANE PICK AND DROP, PASS EMBONGOLWENI PICK AND DROP, PASS ESKH	PASS MQAWEN	N LEFT INTO R33 FOLLOW R33 UP TO ROAD FOUR PICK AND DROP II PICK AND DROP, PASS CHWAKA THEN TURN LEFT INTO D1273 JRN RIGHT TO KWAGXOBANYAWO PICK AND DROP AND RETURN	
12.7	KZPRERC2802420 - POMEROY TO OTHAME FROM POMEROY TAXI RANK (SHEPSTONE STREE) TURN LEFT INTO R33 FOLLOW R33 TO ROAD FOUR PICK AND DROP, FOLLOW GWAMANDA PICK AND DROP, PASS MAKHANKANE PICK AND DROP, PASS MQAWENI PICK AND DROP, PASS CHWAKA THEN TURN LEFT INTO D1273 FOLLOW D1273 PASS EMBONGOLWENI PASS ESIKHALENI PICK AND DROP FOLLOW D1273 THEN TURN RIGHT KWADUMA PICK AND DROP PASS OSIZWENI PICK AND DROP PASS EMAWELE PICK AND DROP UP TO OTHAME PICK AND DROP AND RETURN BACK USING THE SAME ROUTE.				
12.8	KZPRERC2802371 - POMEROY TO EMAHLABA FROM POMEROY TAXI RANK (SHEPSTONE STREET) TURN LEFT INTO R33 FOLLOW R33 TO ROUD FOUR PICK AND DROP TURN LEFT INTO P365 GWAMANDA PICK AND DROP PASS MAKHANKANE THEN TURN LEFT P365 PASS NILI PICK AND DROP PASS EHAWINI, EMNGENI, EMAZABELA, EMAHLABA PICK AND DROP AND RETURN BACK USING THE SAME ROUTE.				
12.9	PICK AND DROP KWAMNYOVU PI	KZNIRCBC601NS115215 - FROM POMEROV TAXI RANK TURN LEFT INTO R33, FOLLOW R33, TURN RIGHT INTO P281, FOLLOW P281 PASS ESTHUBINI PICK AND DROP, FOLLOW P281 PASS KWASHANGASE PICK AND DROP, FOLLOW P281 PASS GUNJANE OFF LOAD AND LOAD, FOLLOW P281 PASS KWANNYOVU PICK AND DROP, PASS EZWENI, PASS KWANNOGEJANE, KWAKHATHELA OFF LOAD AND LOAD UP TO EMANGWENI, ESDIBE PICK AND DROP AND RETURN USING THE SAME ROUTE.			
12.10	FROM GREYTON PASS NGOME A	39 - POMEROY TO GREYTOWN WN TAXI RANK (SHEPSTONE STREET) TURN LEFT IN ND DROP OFF, FOLLOW R33 THEN TURN RIGHT INTC EET UP TO GREYTOWN TAXI RANK DROP OFF AND P	R74, FOLLOW	V R33 PASS TUGELA FERRY PASS KOPI, PASS KEATES DRIFT, R74 AND TURN LEFT INTO BELL STREET AND TURN LEFT INTO ETURN USING THE SAME ROUTE.	

		<b>transport</b> Department: Transport Province of KwaZulu-Natal		GAZETTE LGKZNG10-2023-JUN REGION: ALL
1)	Application Nur	nber: APP0131554	2)	Gazette Number: LGKZNG10-2023-JUN
3)	ID NO. 73071953	THEMBA SITHOLE 553083 IWEZI LOCAL AND LONG DISTANCE TA	4)	Applicant Address: P O BOX 1553 PONGOLA 3170
5)	Existing Licence ID NO. NOT APP	B Holder: NOT APPLICABLE PLICABLE	6)	Existing Licence Holder Address: NOT APPLICABLE
7)	Type of applicat	ion: ADD AUTHORISATIONS/ROUTES	8)	Operating Licence Number: LGKZN0803000015
9)	Vehicle Type: M	INIBUS	10)	1 X 15 (SEATED) + 0 (STANDING)
11)	Region: ZULULA	ND		
12.1	KZPRERC2796981 - PONGOLA TO NTUMBANE (KWAMASHAYA TAXI RANK) FROM PONGOLA TAXI RANK, TURN RIGHT INTO N2 AND PROCEED TO MAANYINI PICK UP AND DROP PASSENGERS, PROCEED WITH N2 TO KWALUBISI PICK UP AND DROP PASSENGERS, PROCEED WITH N2 TO GODLWAYO PICK UP AND DROP PASSENGERS, PROCEED WITH N2 TO ITSHELEJUBA PICK UP AND DROP PASSENGERS CONTINUE WITH N2, LEAVE N2 AND TURN LEFT TO D1867 TO BELGRADE PICK UP AND DROP PASSENGERS, CONTINUE WITH D1867 TO KHIPHUNYAWO PICK UP AND DROP PASSENGERS, LEAVE D1867 AND TURN LEFT TO D1869 PICK AND DROP PASSENGERS, PROCEED AND TURN RIGHT TO KWAMASHAYA TAXI RANK DROP AND PICK PASSENGERS RETURN TO PONGOLA USING THE SAME ROUTE AND PICKING AND DROPPING PASSENGERS ALONG THE ROUTE.			

	transport           Department:           Transport           Province of KwaZulu-Natal		GAZETTE LGKZNG10-2023-JUN REGION: ALL		
1)	Application Number: APP0131555	2)	Gazette Number: LGKZNG10-2023-JUN		
3)	Applicant: SIZO THEMBA SITHOLE ID NO. 7307195353083 Association: IKHWEZI LOCAL AND LONG DISTANCE TA	4)	Applicant Address: P O BOX 1553 PONGOLA 3170		
5)	Existing Licence Holder: NOT APPLICABLE ID NO. NOT APPLICABLE	6)	Existing Licence Holder Address: NOT APPLICABLE		
7)	Type of application: ADD AUTHORISATIONS/ROUTES	8)	Operating Licence Number: LGKZN0803000013		
9)	Vehicle Type: MINIBUS	10)	1 X 15 (SEATED) + 0 (STANDING)		
11)	Region: ZULULAND				
12.1	KZPRERC2796981 - PONGOLA TO NTUMBANE (KWAMASHAYA TAXI RANK) FROM PONGOLA TAXI RANK, TURN RIGHT INTO N2 AND PROCEED TO MADANYINI PICK UP AND DROP PASSENGERS, PROCEED WITH N2 TO KWALUBISI PICK UP AND DROP PASSENGERS, PROCEED WITH N2 TO GODLWAYO PICK UP AND DROP PASSENGERS, PROCEED WITH N2 TO ITSHELEJUBA PICK UP AND DROP PASSENGERS CONTINUE WITH N2, LEAVE N2 AND TURN LEFT TO D1867 TO BELGRADE PICK UP AND DROP PASSENGERS, CONTINUE WITH D1867 TO KHIPHUNYAWO PICK UP AND DROP PASSENGERS, LEAVE D1867 AND TURN LEFT TO D1869 PICK AND DROP PASSENGERS, PROCEED AND TURN RIGHT TO KWAMASHAYA TAXI RANK DROP AND PICK PASSENGERS RETURN TO PONGOLA USING THE SAME ROUTE AND PICKING AND DROPPING PASSENGERS ALONG THE ROUTE.				

		<b>transport</b> Department: Transport Province of KwaZulu-Natal		GAZETTE LGKZNG10-2023-JUN REGION: ALL
1)	Application Num	iber: APP0131557	2)	Gazette Number: LGKZNG10-2023-JUN
3)	ID NO. 73071953	THEMBA SITHOLE 53083 IWEZI LOCAL AND LONG DISTANCE TA	4)	Applicant Address: P O BOX 1553 PONGOLA 3170
5)	Existing Licence ID NO. NOT APP	Holder: NOT APPLICABLE LICABLE	6)	Existing Licence Holder Address: NOT APPLICABLE
7)	Type of applicat	ion: ADD AUTHORISATIONS/ROUTES	8)	Operating Licence Number: LGKZN0803000094
9) 11)	Vehicle Type: MI Region: ZULULA		10)	1 X 14 (SEATED) + 0 (STANDING)
12.1	KZPRERC2796981 - PONGOLA TO NTUMBANE (KWAMASHAYA TAXI RANK) FROM PONGOLA TAXI RANK, TURN RIGHT INTO N2 AND PROCEED TO MADANYINI PICK UP AND DROP PASSENGERS, PROCEED WITH N2 TO KWALUBISI PICK UP AND DROP PASSENGERS, PROCEED WITH N2 TO GODLWAYO PICK UP AND DROP PASSENGERS, PROCEED WITH N2 TO ITSHELEJUBA PICK UP AND DROP PASSENGERS CONTINUE WITH N2, LEAVE N2 AND TURN LEFT TO D1867 TO BELGRADE PICK UP AND DROP PASSENGERS, CONTINUE WITH D1867 TO KHIPHUNYAWO PICK UP AND DROP PASSENGERS, LEAVE D1867 AND TURN LEFT TO D1869 PICK AND DROP PASSENGERS, PROCEED AND TURN RIGHT TO KWAMASHAYA TAXI RANK DROP AND PICK PASSENGERS RETURN TO PONGOLA USING THE SAME ROUTE AND PICKING AND DROPPING PASSENGERS ALONG THE ROUTE.			

	transport           Department:           Transport           Province of KwaZulu-Natal		GAZETTE LGKZNG10-2023-JUN REGION: ALL		
1)	Application Number: APP0132865	2)	Gazette Number: LGKZNG10-2023-JUN		
3)	Applicant: NE MATHE ID NO. 5408070795083 Association: IKHWEZI LOCAL AND LONG DISTANCE TA	4)	Applicant Address: P. O. BOX 79 JOZINI 3969		
5)	Existing Licence Holder: NOT APPLICABLE ID NO. NOT APPLICABLE	6)	Existing Licence Holder Address: NOT APPLICABLE		
7)	Type of application: ADD AUTHORISATIONS/ROUTES	8)	Operating Licence Number: LGKZN0803000581		
9)	Vehicle Type: MINIBUS	10)	1 X 15 (SEATED) + 0 (STANDING)		
11)	Region: ZULULAND				
12.1	KZPRERC2796981 - PONGOLA TO NTUMBANE (KWAMASHAYA TAXI RANK) FROM PONGOLA TAXI RANK, TURN RIGHT INTO N2 AND PROCEED TO MADANYINI PICK UP AND DROP PASSENGERS, PROCEED WITH N2 TO KWALUBISI PICK UP AND DROP PASSENGERS, PROCEED WITH N2 TO GODLWAYO PICK UP AND DROP PASSENGERS, PROCEED WITH N2 TO ITSHELEJUBA PICK UP AND DROP PASSENGERS CONTINUE WITH N2, LEAVE N2 AND TURN LEFT TO D1867 TO BELGRADE PICK UP AND DROP PASSENGERS, CONTINUE WITH D1867 TO KHIPHUNYAWO PICK UP AND DROP PASSENGERS, LEAVE D1867 AND TURN LEFT TO D1869 PICK AND DROP PASSENGERS, PROCEED AND TURN RIGHT TO KWAMASHAYA TAXI RANK DROP AND PICK PASSENGERS RETURN TO PONGOLA USING THE SAME ROUTE AND PICKING AND DROPPING PASSENGERS ALONG THE ROUTE.				

		<b>transport</b> Department: Transport Province of KwaZulu-Natal		GAZETTE LGKZNG10-2023-JUN REGION: ALL
1)	Application Nun	nber: APP0140730	2)	Gazette Number: LGKZNG10-2023-JUN
3)	Applicant: MH Z ID NO. 74112754 Association: IKH		4)	Applicant Address: P O BOX 1714 PONGOLA
				3170
5)	Existing Licence ID NO. NOT APP	• Holder: NOT APPLICABLE LICABLE	6)	Existing Licence Holder Address: NOT APPLICABLE
7)	Type of applicat	ion: ADD AUTHORISATIONS/ROUTES	8)	Operating Licence Number: LGKZN0803001266
9)	Vehicle Type: M	INIBUS	10)	1 X 15 (SEATED) + 0 (STANDING)
11)	Region: ZULULA	ND		
12.1	FROM PONGOLA KWALUBISI PICA ITSHELEJUBA PI PASSENGERS, C PASSENGERS, F	( UP AND DROP PASSENGERS, PROCEED WITH N2 TO CK UP AND DROP PASSENGERS CONTINUE WITH N2 CONTINUE WITH D1867 TO KHIPHUNYAWO PICK UP A	D MÁDANYINI P D GODLWAYO F 2, LEAVE N2 AN ND DROP PASS RANK DROP AN	ICK UP AND DROP PASSENGERS, PROCEED WITH N2 TO PICK UP AND DROP PASSENGERS, PROCEED WITH N2 TO D TURN LEFT TO D1867 TO BELGRADE PICK UP AND DROP SENGERS, LEAVE D1867 AND TURN LEFT TO D1869 PICK AND DROP D PICK PASSENGERS RETURN TO PONGOLA USING THE SAME

	transport           Department:           Transport           Province of KwaZulu-Natal		GAZETTE LGKZNG10-2023-JUN REGION: ALL		
1)	Application Number: APP0142167	2)	Gazette Number: LGKZNG10-2023-JUN		
3)	Applicant: VP KHUMALO ID NO. 6210045377081 Association: IKHWEZI LOCAL AND LONG DISTANCE TA	4)	Applicant Address: P O BOX 1207 PONGOLA 3170		
5)	Existing Licence Holder: NOT APPLICABLE ID NO. NOT APPLICABLE	6)	Existing Licence Holder Address: NOT APPLICABLE		
7)	Type of application: ADD AUTHORISATIONS/ROUTES	8)	Operating Licence Number: LGKZN0802000154		
9)	Vehicle Type: MIDIBUS	10)	1 X 22 (SEATED) + 0 (STANDING)		
11)	Region: ZULULAND				
12.1	1 KZPRERC2796981 - PONGOLA TO NTUMBANE (KWAMASHAYA TAXI RANK) FROM PONGOLA TAXI RANK, TURN RIGHT INTO N2 AND PROCEED TO MADAVINI PICK UP AND DROP PASSENGERS, PROCEED WITH N2 TO KWALUBISI PICK UP AND DROP PASSENGERS, PROCEED WITH N2 TO GODLWAYO PICK UP AND DROP PASSENGERS, PROCEED WITH N2 TO ITSHELEJUBA PICK UP AND DROP PASSENGERS CONTINUE WITH N2, LEAVE N2 AND TURN LEFT TO D1867 TO BELGRADE PICK UP AND DROP PASSENGERS, CONTINUE WITH D1867 TO KHIPHUNYAWO PICK UP AND DROP PASSENGERS, LEAVE D1867 AND TURN LEFT TO D1869 PICK AND DROP PASSENGERS, PROCEED AND TURN RIGHT TO KWAMASHAYA TAXI RANK DROP AND PICK PASSENGERS RETURN TO PONGOLA USING THE SAME ROUTE AND PICKING AND DROPPING PASSENGERS ALONG THE ROUTE.				

		<b>transport</b> Department: Transport		GAZETTE LGKZNG10-2023-JUN
	And	Province of KwaZulu-Natal		REGION: ALL
1)	Application Nur	nber: APP0142334	2)	Gazette Number: LGKZNG10-2023-JUN
3)	Applicant: ME Z ID NO. 4904155 Association: PC		4)	Applicant Address: PO BOX 205 POMEROY 3010
5)	Existing Licenc ID NO. NOT APP	e Holder: NOT APPLICABLE PLICABLE	6)	Existing Licence Holder Address: NOT APPLICABLE
7)	Type of applica	tion: ADD AUTHORISATIONS/ROUTES	8)	Operating Licence Number: LGKZN0203001070
9)	Vehicle Type: N		10)	1 X 14 (SEATED) + 0 (STANDING)
11) 12.1	Region: UMZIN	YATHI 0053076 - APPROVED ROUTES POMEROY TAXI ASS		
	ALTERNATIVE TO WILSON STF LANDMAN STRE HATTINGSPRUI FROM NEWCAS R103 TO VILLEF M2, FROM M2 O ANDERSON STF COMMISSIONEF STREET TURN I	1 FROM: POMEROY TAXI RANK (SHEPSTONE STREE REET, DUNDEE, FROM WILSON ST TURN LEFT INTO EET (R68), FROM KARL LANDMAN STREET FOLLOW T FOLLOW R621 TO DANNHAUSER, FROM DANNHAL TLE TURN LEFT ONTO R34 (MEMEL), FOLLOW R34 T S, FROM VILLERS TURN RIGHT ONTO N3, FOLLOW FF- RAMP ONTO SIEMERT ROAD (M31), FROM SIME REET, FROM ANDERSON STREET TO NUGGET STRE & STREET TURN RIGHT INTO RISSIK STREET (M9), F	T) TURN RIGHT II VICTORIA STREE R68, FROM R68 T JSER FOLLOW R6 TO MEMEL, FOLLOW N3 TO HEIDELBU RT ROAD (M31) F ET, FROM NUGG ROM RISSIK STR	NTO R33 POMEROY FOLLOW R33 TO HELPMEKAAR, FOLLOW R33 T (R68), FROM VICTORIA STREET TURN RIGHT INTO KARL URN RIGHT INTO R621, FOLLOW R621 TO HATTINGSPRUIT, FROM 21 TO N11 TURN RIGHT ONTO N11 FOLLOW N11 TO NEWCASTLE, JW R34 TO VREDE, FOLLOW R34 TO COMELIA (R103), FOLLOW IRG, FOLLOW N3 TO JOHANNESBURG, FROM N3 TURN LEFT ONTO OLLOW INTO END STREET, FROM END STREET OFF RAMP ONTO ET STREET TURN LEFT INTO COMMISSIONER STREET (R24), FROM EET (M9) TURN RIGHT INTO DEVILLERS STREET, FROM DEVILLERS RD STREET JOHANNESBURG RAILWAY STATION TAXI RANK.
	ALTERNATIVE : TO WILSON STF LANDMAN STRE HATTINGSPRUI BYPASS, FROM STREET, FROM TO STANDERT STREET, FROM HEILDELBURG,	2 FROM POMEROY TAXI RANK (SHEPSTONE STREE REET, DUNDEE, FROM WILSON STREET TURN LEFT EET (R68), FROM KARL LANDMAN STREET FOLLOW I T FOLLOW R621 TO DANNHAUSER, FROM DANNHAU NEWCASTLE BYPASS FOLLOW N11 TO VOLKSRUS JOUBERT STREET TURN RIGHT INTO DAN PIENAAF DN (BOTHA STREET), FROM BOTHA STREET TURN KROG STREET EXIT STANDERTON ON R23 FOLLOV	INTO VICTORIA S R68, FROM R68 T JSER FOLLOW R6 (LAINGSNEK STR & STREET (R543), LEFT INTO LOMBA V R23 PAS GREYL SBURG, FOLLOW	ITO R33 POMEROY, FOLLOW R33 TO HELPMEKAAR, FOLLOW R33 TREET (R68), FROM VICTORIA STREET TURN RIGHT INTO KARL URN RIGHT INTO R621 FOLLOW R621 TO HATTINGSPRUIT, FROM 21 TO N11, TURN RIGHT N11, FOLLOW N11TO NEWCASTLE EET), FROM LAINGSNEK STREET TURN LEFT INTO JOUBERT FROM DAN PIENAAR STREET TURN RIGHT ONTO R23 FOLLOW R23 VARD STREET, FROM LOMBAARD STREET TURN LEFT INTO KROG INGSTAD, FOLLOW R23 PASS BALFOUR, FOLLOW R23 TO N3 TO JOHANNESBURG, FROM N3 TURN LEFT ONTO M2, FROM M2 END STREET
12.2	FROM POMERC	NS115184 - POMEROY TO EMTHALENI Y TAXI RANK TURN LEFT INTO R33, FOLLOW R33 AM S OFF LOAD AND LOAD, PASS EMTHALENI OFF LOA		2287, PASS GORDIN OFF LOAD AND LOAD, GO STRAIGHT WITH D RETURN USING THE SAME ROUTE.
12.3	KZNINRCBC601NS115215 - FROM POMEROY TAXI RANK TURN LEFT INTO R33, FOLLOW R33, TURN RIGHT INTO P281, FOLLOW P281 PASS ESTHUBINI PICK AND DROP, FOLLOW P281 PASS KWASHANGASE PICK AND DROP, FOLLOW P281 PASS GUNJANE OFF LOAD AND LOAD, FOLLOW P281 PASS KWAMNYOVU PICK AND DROP, PASS EZWENI, PASS KWANOGEJANE, KWAKHATHELA OFF LOAD AND LOAD UP TO EMANGWENI, ESDIBE PICK AND DROP AND RETURN USING THE SAME ROUTE.			
12.4	FROM POMERC	IS115246 - POMEROY TO EMZENI Y TAXI RANK (SHEPSTONE STREET) TURN LEFT INI P281 TO KWASHANGASE PICK AND DROP, FOLLOW SING THE SAME ROUTE.	TO R33, FOLLOW / P281 PASS KWA	R33 THEN TURN RIGHT INTO P281 PASS ESTHUBINI OFFLOAD AND MNYOVU OFFLOAD AND LOAD, PASS EMZWENI PICK AND DROP
12.5	PASS GWAMAN D1273 FOLLOW	DA PICK AND DROP, PASS MAKHANKANÈ PICK AND D1273 PASS EMBONGOLWENI PICK AND DROP, PAS	DROP, PASS MQ SS ESKHALENI PI	I LEFT INTO R33 FOLLOW R33 TO ROAD FOUR PICK AND DROP, AWENI PICK AND DROP, PASS CHWAKA THEN TURN LEFT INTO CK AND DROP PASS ESDAKENI PICK AND DROP, PASS UD DROP AND RETURN BACK USING THE SAME ROUTE.
12.6	GWAMANDA PIO	CK AND DROP, PASS MAKHANKANE PICK AND DROF PASS EMBONGOLWENI PICK AND DROP, PASS ESK	P, PASS MQAWEN	I LEFT INTO R33 FOLLOW R33 UP TO ROAD FOUR PICK AND DROP II PICK AND DROP, PASS CHWAKA THEN TURN LEFT INTO D1273 IRN RIGHT TO KWAGXOBANYAWO PICK AND DROP AND RETURN
12.7	FROM POMERC AND DROP, PAS PASS EMBONG	S MAKHANKANE PICK AND DROP, PASS MQAWENI	PICK AND DROP, V D1273 THEN TU	33 TO ROAD FOUR PICK AND DROP, FOLLOW GWAMANDA PICK PASS CHWAKA THEN TURN LEFT INTO D1273 FOLLOW D1273 RN RIGHT KWADUMA PICK AND DROP PASS OSIZWENI PICK AND RN BACK USING THE SAME ROUTE.
12.8	FROM GREYTO PASS NGOME A SARGEANT STR	ND DROP OFF, FOLLOW R33 THEN TÚRN RIGHT INT EET UP TO GREYTOWN TAXI RANK DROP OFF AND	O R74, FOLLOW	/ R33 PASS TUGELA FERRY PASS KOPI, PASS KEATES DRIFT, R74 AND TURN LEFT INTO BELL STREET AND TURN LEFT INTO TURN USING THE SAME ROUTE.
12.9	FROM POMERO GWAMANDA PIO		T P365 PASS NTII	R33 TO ROUD FOUR PICK AND DROP TURN LEFT INTO P365 I PICK AND DROP PASS EHAWINI, EMNGENI, EMAZABELA,
12.10	LOAD AND LOA RIGHT TO KWAI	D, ENTANYEZULU OFF LOAD AND LOAD, STRAIGHT IDIMBI OFF LOAD AND LOAD AND RETURN USING T	TO MACHIJANE R THE SAME ROUTE	
12.11	PASS MOZANE		AD AND LOAD, FO	OW R33 PASS BHOVINI TURN LEFT TO P32 OFF LOAD AND LOAD, DLLOW HELPMEKAAR ROAD (P32) AND TURN LEFT P361 PASS RETURN BACK USING THE SAME ROUTE.

	transport         Department:         Transport         Province of KwaZulu-Natal		GAZETTE LGKZNG10-2023-JUN REGION: ALL		
1)	Application Number: APP0149665	2)	Gazette Number: LGKZNG10-2023-JUN		
3)	Applicant: C NCUBE ID NO. 7806105464088 Association: IKHWEZI LOCAL AND LONG DISTANCE TA	4)	Applicant Address: P O BOX 520 PONGOLA 3170		
5)	Existing Licence Holder: NOT APPLICABLE ID NO. NOT APPLICABLE	6)	Existing Licence Holder Address: NOT APPLICABLE		
7)	Type of application: ADD AUTHORISATIONS/ROUTES	8)	Operating Licence Number: LGKZN0803001295		
9)	Vehicle Type: MINIBUS	10)	1 X 15 (SEATED) + 0 (STANDING)		
11)	Region: ZULULAND				
12.1	1 KZPRERC2796981 - PONGOLA TO NTUMBANE (KWAMASHAYA TAXI RANK) FROM PONGOLA TAXI RANK, TURN RIGHT INTO N2 AND PROCEED TO MADANYINI PICK UP AND DROP PASSENGERS, PROCEED WITH N2 TO KWALUBISI PICK UP AND DROP PASSENGERS, PROCEED WITH N2 TO GODL WAYO PICK UP AND DROP PASSENGERS, PROCEED WITH N2 TO ITSHELEJUBA PICK UP AND DROP PASSENGERS CONTINUE WITH N2, LEAVE N2 AND TURN LEFT TO D1867 TO BELGRADE PICK UP AND DROP PASSENGERS, CONTINUE WITH D1867 TO KHIPHUNYAWO PICK UP AND DROP PASSENGERS, LEAVE D1867 AND TURN LEFT TO D1869 PICK AND DROP PASSENGERS, PROCEED AND TURN RIGHT TO KWAMASHAYA TAXI RANK DROP AND PICK PASSENGERS RETURN TO PONGOLA USING THE SAME ROUTE AND PICKING AND DROPPING PASSENGERS ALONG THE ROUTE.				

		<b>transport</b> Department: Transport Province of KwaZulu-Natal		GAZETTE LGKZNG10-2023-JUN REGION: ALL
1)	Application Nun	nber: APP0149667	2)	Gazette Number: LGKZNG10-2023-JUN
3)	Applicant: C NC ID NO. 78061054 Association: IKH		4)	Applicant Address: PO BOX 520 PONGOLA 3170
5)	Existing Licence ID NO. NOT APP	9 Holder: NOT APPLICABLE LICABLE	6)	Existing Licence Holder Address: NOT APPLICABLE
7)	Type of applicat	ion: ADD AUTHORISATIONS/ROUTES	8)	Operating Licence Number: LGKZN0803000475
9)	Vehicle Type: M	INIBUS	10)	1 X 15 (SEATED) + 0 (STANDING)
11)	Region: ZULULA	ND		
12.1	FROM PONGOLA KWALUBISI PICA ITSHELEJUBA PI PASSENGERS, C PASSENGERS, F	( UP AND DROP PASSENGERS, PROCEED WITH N2 TC CK UP AND DROP PASSENGERS CONTINUE WITH N2, CONTINUE WITH D1867 TO KHIPHUNYAWO PICK UP AN	) MÁDANYINI P ) GODLWAYO F , LEAVE N2 ANI ND DROP PASS ANK DROP ANI	ICK UP AND DROP PASSENGERS, PROCEED WITH N2 TO PICK UP AND DROP PASSENGERS, PROCEED WITH N2 TO D TURN LEFT TO D1867 TO BELGRADE PICK UP AND DROP SENGERS, LEAVE D1867 AND TURN LEFT TO D1869 PICK AND DROP D PICK PASSENGERS RETURN TO PONGOLA USING THE SAME

	transport         Department:         Transport         Province of KwaZulu-Natal		GAZETTE LGKZNG10-2023-JUN REGION: ALL
1)	Application Number: APP0149853	2)	Gazette Number: LGKZNG10-2023-JUN
3)	Applicant: TI THIKAZI ID NO. 5210050502087 Association: IKHWEZI LOCAL AND LONG DISTANCE TA	4)	Applicant Address: P O BOX 520 PONGOLA 3170
5)	Existing Licence Holder: NOT APPLICABLE ID NO. NOT APPLICABLE	6)	Existing Licence Holder Address: NOT APPLICABLE
7)	Type of application: ADD AUTHORISATIONS/ROUTES	8)	Operating Licence Number: LGKZN0803000881
9)	Vehicle Type: MINIBUS	10)	1 X 15 (SEATED) + 0 (STANDING)
11)	Region: ZULULAND		
12.1	KZPRERC2796981 - PONGOLA TO NTUMBANE (KWAMASHAYA TAXI RAY FROM PONGOLA TAXI RANK, TURN RIGHT INTO N2 AND PROCEED TO KWALUBISI PICK UP AND DROP PASSENGERS, PROCEED WITH N2 TO ITSHELEJUBA PICK UP AND DROP PASSENGERS CONTINUE WITH N2, PASSENGERS, CONTINUE WITH D1867 TO KHIPHUNYAWO PICK UP AN PASSENGERS, PROCEED AND TURN RIGHT TO KWAMASHAYA TAXI RA ROUTE AND PICKING AND DROPPING PASSENGERS ALONG THE ROUT	MÁDANYINI F GODLWAYO LEAVE N2 AN D DROP PASS NK DROP AN	PICK UP AND DROP PASSENGERS, PROCEED WITH N2 TO D TURN LEFT TO D1867 TO BELGRADE PICK UP AND DROP SENGERS, LEAVE D1867 AND TURN LEFT TO D1869 PICK AND DROP

		<b>transport</b> Department: Transport Province of KwaZulu-Natal		GAZETTE LGKZNG10-2023-JUN REGION: ALL
1)	Application Nun	nber: APP0149870	2)	Gazette Number: LGKZNG10-2023-JUN
3)	Applicant: DA T ID NO. 45011254 Association: IKH		4)	Applicant Address: P O BOX 308 PONGOLA 3170
5)	Existing Licence ID NO. NOT APP	B Holder: NOT APPLICABLE PLICABLE	6)	Existing Licence Holder Address: NOT APPLICABLE
7)	Type of applicat	ion: ADD AUTHORISATIONS/ROUTES	8)	Operating Licence Number: LGKZN0803001591
9)	Vehicle Type: M	INIBUS	10)	1 X 15 (SEATED) + 0 (STANDING)
11)	Region: ZULULA	ND		
12.1	FROM PONGOLA KWALUBISI PICA ITSHELEJUBA PI PASSENGERS, C PASSENGERS, F	( UP AND DROP PASSENGERS, PROCEED WITH N2 TO ICK UP AND DROP PASSENGERS CONTINUE WITH N2, CONTINUE WITH D1867 TO KHIPHUNYAWO PICK UP AN	MÁDANYINI P GODLWAYO F LEAVE N2 ANI ND DROP PASS ANK DROP ANI	ICK UP AND DROP PASSENGERS, PROCEED WITH N2 TO PICK UP AND DROP PASSENGERS, PROCEED WITH N2 TO D TURN LEFT TO D1867 TO BELGRADE PICK UP AND DROP SENGERS, LEAVE D1867 AND TURN LEFT TO D1869 PICK AND DROP D PICK PASSENGERS RETURN TO PONGOLA USING THE SAME

		<b>transport</b> Department: Transport Province of KwaZulu-Natal		GAZETTE LGKZNG10-2023-JUN REGION: ALL
1)	Application Nun	nber: APP0149754	2)	Gazette Number: LGKZNG10-2023-JUN
3)	Applicant: BQ L ID NO. 85060604 Association: NC	199082	4)	Applicant Address: P.O BOX10053 MARBURG 4240
5)	Existing Licence ID NO. NOT APP	e Holder: NOT APPLICABLE LICABLE	6)	Existing Licence Holder Address: NOT APPLICABLE
7)	Type of applicat	ion: NEW OPERATING LICENCE	8)	Operating Licence Number: NOTAVAILABLE
9)	Vehicle Type: M	INIBUS	10)	1 X 15 (SEATED) + 0 (STANDING)
11)	Region: UGU-O	GWINI		
12.1	LUSHABA RESIE THE TRANSPOR APPLICANTS'S F CHILDREN WHIC ARE YONDELEL DI116 ROAD GG AND TURN RIGH KHAN AND APHH OLWETHU GUMI GENISIS AND MI TAKE RIGHT TO TO DROP LUKH/ LEFT AND JOIN' PROCEED BY T/ PRIMARY SCHO SIYAMBULELO M OSCAR BORCHE ROAD TO DROP ON THE RIGHT H GOING BACK US MITCHELL ROAE IN THE AFTERN( IN THE AFTERN(	CILLECT FROM MY HOUSE OKUHLE LUSHABA, SIPHE A QAYISO, AMANDA LUSHABA, ASANELEJAMA, ANDISWA I MURCHISON PASS LINDOKUHLE TUCK SHOP ON THE RIK ELELE ZANGWA IN THEIR HOMES THEN I PROCEED TO TU EDE AND YONELA JACA IN THEIR HOME, THEN I PROCEED TO TU EDE AND YONELA JACA IN THEIR HOME, PROCEED TO TU EDE AND YONELA JACA IN THEIR HOME, PROCEED TO TU EDE AND YONELA JACA IN THEIR HOME, PROCEED TO TU EDE AND YONELA JACA IN THEIR HOME, PROCEED TO TU EDE AND YONELA JACA IN THEIR HOME, PROCEED TO TU EDE AND YONELA JACA IN THEIR HOME, PROCEED TO TU EDE AND YONELA JACA IN THEIR HOME, PROCEED TO TU EDE AND YONELA JACA IN THEIR HOME, PROCEED TO TU EDE AND YONELA JACA IN THEIR HOME, PROCEED TO TU EDE AND YONELA DA TO PORT SHEPSTONE, AT MERL WATTERSON STREET TO DEEP VALE ROAD AT MARBURG KING LEFT TO JOIN WIMPY ROAD TO DROP ESINAKO MA OL THEN PROCEED BACK TO ORANGE GROVE OSCAR BC KIKHUNGO, AYETHABA ZUNGU AND OLWETHU GUMEDE TO S ROAD AND TAKE LEFT HAND SIDE ON THE ROBOTI PR TO OKUHLE LUSHABA AND YONELLA ANDS TO TJ PR HAND SIDE ON MEMORIAL ROAD TO PORT SHEPSTONE PI ING MEMORIAL ROAD NO INCLEI A TAKE RIGHT TO JOIN I J TO DROP AMANDA LUSHABA AND YONELA JACA AT POG	IEPSTONE ELELE LUS DLOMO AN SHT AND F LA AT HIS I RN RIGHT OIN THE D U AT HIS I WOOD RC T TAKE LEF T TAKE LEF T TO PROP DLALA, MH PRCHERS I TO DROP DLALA, MH DRCHERS O R A ANG OCEED AN IND PRIM RIMARY T RAYNOLD RT SHEPST RIMARY T	, THE FIRST NINE CHILDREN IN THE TRANSPORT ARE MY FOUR HABA, ESINAKO MADLALA AND SIMPHIVE NAKIN, THE OTHER FIVE ID LUKHANYO GQWARU FROM THEIR HOME, I PROCEED WITH PICK SIYAM BULELO MKHUNGO AT HIS HOME, NTHE T-JUCTION HOME, CHULUMANCI MDITSHWA AT HIS HOME, NGCEBO, NGCWETI AT THE CORNER ROAD OF EZITENDENI EZINSTHA AND I PICK UP 11116 ROAD AND PASS EZIPHAKAMISE CRECHE, PASS THE HOUSE ON THE LEFT, PROCEED ON D1116 AT THE END OF D1116 I DBOT I TURN TO LEFT TO ROAD GOING TO MERLWOOD PRIMARY TT TO JOIN THE N2 ROAD AND AT THE MARBURG ROBOT I TURN SIMPHIWE NAKIN, NGCEBO KHAN AND SIPHELLE LUSHABA. I HLELIMEMELA AND CHULUMANCI MDITSHWATO MARBURG ROAD TO DROP APHELELE ZANGWA, NGCWETI KHAN, ER PRIMARY SCHOOL, I PROCEED BACK TO ORANGE GROVE ND JOIN ANDREASEN STREET THEN TAKE RIGHT TO ALBERSVILLE ARY, I THEN PROCEED ON THE ALBERSTVILLE ROAD AND TURN STREET AND CROSS TWO ROBOT THE TURN RIGHT ON THE STORE SAND CANDS AND ELSJAMA THEN DO U-TURN STREET AND CROSS TWO ROBOT THE TURN RIGHT ON THE FONE SENIOR PRIMARY SCHOOL, I FINISH AT 7HOO. TO MURCHISON USING THE VERY SAME ROUTE THAT I WAS USING

		<b>transport</b> Department: Transport Province of KwaZulu-Natal		GAZETTE LGKZNG10-2023-JUN REGION: ALL
1)	Application Nun	nber: APP0149973	2)	Gazette Number: LGKZNG10-2023-JUN
3)	Applicant: TS M ID NO. 63122104 Association: IKH		4)	Applicant Address: P O BOX 2235 PONGOLA 3170
5)	Existing Licence ID NO. NOT APP	B Holder: NOT APPLICABLE PLICABLE	6)	Existing Licence Holder Address: NOT APPLICABLE
7)	Type of applicat	ion: ADD AUTHORISATIONS/ROUTES	8)	Operating Licence Number: LGKZN0803001566
9)	Vehicle Type: M	INIBUS	10)	1 X 15 (SEATED) + 0 (STANDING)
11)	Region: ZULULA	ND		
12.1	FROM PONGOLA KWALUBISI PICA ITSHELEJUBA PI PASSENGERS, C PASSENGERS, F	K UP AND DROP PASSENGERS, PROCEED WITH N2 TO ICK UP AND DROP PASSENGERS CONTINUE WITH N2 CONTINUE WITH D1867 TO KHIPHUNYAWO PICK UP A	D MÁDANYINI P D GODLWAYO F I, LEAVE N2 ANI ND DROP PASS RANK DROP ANI	ICK UP AND DROP PASSENGERS, PROCEED WITH N2 TO PICK UP AND DROP PASSENGERS, PROCEED WITH N2 TO D TURN LEFT TO D1867 TO BELGRADE PICK UP AND DROP SENGERS, LEAVE D1867 AND TURN LEFT TO D1869 PICK AND DROP D PICK PASSENGERS RETURN TO PONGOLA USING THE SAME

	transport Department: Transport Province of KwaZulu-Natal		GAZETTE LGKZNG10-2023-JUN REGION: ALL
1)	Application Number: APP0149974	2)	Gazette Number: LGKZNG10-2023-JUN
3)	Applicant: TS MALINGA ID NO. 6312210479088 Association: IKHWEZI LOCAL AND LONG DISTANCE TA	4)	Applicant Address: P O BOX 2235 PONGOLA 3170
5)	Existing Licence Holder: NOT APPLICABLE ID NO. NOT APPLICABLE	6)	Existing Licence Holder Address: NOT APPLICABLE
7)	Type of application: ADD AUTHORISATIONS/ROUTES	8)	Operating Licence Number: LGKZN0803001414
9)	Vehicle Type: MINIBUS	10)	1 X 15 (SEATED) + 0 (STANDING)
11)	Region: ZULULAND		
12.1	KZPRERC2796981 - PONGOLA TO NTUMBANE (KWAMASHAYA TAXI RAM FROM PONGOLA TAXI RANK, TURN RIGHT INTO N2 AND PROCEED TO D KWALUBISI PICK UP AND DROP PASSENGERS, PROCEED WITH N2 TO ITSHELEJUBA PICK UP AND DROP PASSENGERS CONTINUE WITH N2, I PASSENGERS, CONTINUE WITH D1867 TO KHIPHUNYAWO PICK UP ANI PASSENGERS, PROCEED AND TURN RIGHT TO KWAMASHAYA TAXI RA ROUTE AND PICKING AND DROPPING PASSENGERS ALONG THE ROUT	MÁDANYINI P GODLWAYO I LEAVE N2 AN D DROP PASS NK DROP AN	PICK UP AND DROP PASSENGERS, PROCEED WITH N2 TO D TURN LEFT TO D1867 TO BELGRADE PICK UP AND DROP SENGERS, LEAVE D1867 AND TURN LEFT TO D1869 PICK AND DROP

	i the second second	<b>transport</b> Department: Fransport <b>Province of KwaZulu-Natal</b>		GAZETTE LGKZNG10-2023-JUN REGION: ALL
1)	Application Numb	er: APP0149980	2)	Gazette Number: LGKZNG10-2023-JUN
3)	Applicant: BH NK ID NO. 580107548 Association: IKHV		4)	Applicant Address: PO BOX 520 PONGOLA
				3170
5)	Existing Licence I ID NO. NOT APPL	Holder: NOT APPLICABLE ICABLE	6)	Existing Licence Holder Address: NOT APPLICABLE
7)	Type of application	n: ADD AUTHORISATIONS/ROUTES	8)	Operating Licence Number: LGKZN0803000369
9)	Vehicle Type: MID	IBUS	10)	1 X 22 (SEATED) + 0 (STANDING)
11)	Region: ZULULAN	D		
12.1	FROM PONGOLA KWALUBISI PICK U ITSHELEJUBA PIC PASSENGERS, CC PASSENGERS, PR	JP AND DROP PASSENGERS, PROCEED WITH N2 TO K UP AND DROP PASSENGERS CONTINUE WITH N2, INTINUE WITH D1867 TO KHIPHUNYAWO PICK UP AN	MÁDANYINI P GODLWAYO F LEAVE N2 ANI ND DROP PASS ANK DROP ANI	ICK UP AND DROP PASSENGERS, PROCEED WITH N2 TO PICK UP AND DROP PASSENGERS, PROCEED WITH N2 TO D TURN LEFT TO D1867 TO BELGRADE PICK UP AND DROP SENGERS, LEAVE D1867 AND TURN LEFT TO D1869 PICK AND DROP D PICK PASSENGERS RETURN TO PONGOLA USING THE SAME

	<b>transport</b> Department:         Transport         Province of KwaZulu-Natal		GAZETTE LGKZNG10-2023-JUN REGION: ALL
1)	Application Number: APP0149982	2)	Gazette Number: LGKZNG10-2023-JUN
3)	Applicant: BH NKOSI ID NO. 5801075484085 Association: IKHWEZI LOCAL AND LONG DISTANCE TA	4)	Applicant Address: PO BOX 520 PONGOLA
			3170
5)	Existing Licence Holder: NOT APPLICABLE ID NO. NOT APPLICABLE	6)	Existing Licence Holder Address: NOT APPLICABLE
7)	Type of application: ADD AUTHORISATIONS/ROUTES	8)	Operating Licence Number: LGKZN0803000029
9)	Vehicle Type: MIDIBUS	10)	1 X 22 (SEATED) + 0 (STANDING)
11)	Region: ZULULAND		
12.1	KZPRERC2796981 - PONGOLA TO NTUMBANE (KWAMASHAYA TAXI RAI FROM PONGOLA TAXI RANK, TURN RIGHT INTO N2 AND PROCEED TO KWALUBISI PICK UP AND DROP PASSENGERS, PROCEED WITH N2 TO ITSHELEJUBA PICK UP AND DROP PASSENGERS CONTINUE WITH N2, PASSENGERS, CONTINUE WITH D1867 TO KHIPHUNYAWO PICK UP AN PASSENGERS, CONTINUE WITH D1867 TO KHIPHUNYAWO PICK UP AN PASSENGERS, CONTINUE WITH D1867 TO KHIPHUNYAWO PICK UP AN PASSENGERS, PROCEED AND TURN RIGHT TO KWAMASHAYA TAXI RA ROUTE AND PICKING AND DROPPING PASSENGERS ALONG THE ROUT	MÁDANYINI P GODLWAYO F LEAVE N2 AN D DROP PASS ANK DROP AN	PICK UP AND DROP PASSENGERS, PROCEED WITH N2 TO D TURN LEFT TO D1867 TO BELGRADE PICK UP AND DROP SENGERS, LEAVE D1867 AND TURN LEFT TO D1869 PICK AND DROP

		<b>transport</b> Department: Transport Province of KwaZulu-Natal		GAZETTE LGKZNG10-2023-JUN REGION: ALL
1)	Application Nun	nber: APP0149992	2)	Gazette Number: LGKZNG10-2023-JUN
3)	Applicant: BH N ID NO. 58010754 Association: IKH		4)	Applicant Address: PO BOX 1124 PONGOLA
				3170
5)	Existing Licence ID NO. NOT APP	• Holder: NOT APPLICABLE LICABLE	6)	Existing Licence Holder Address: NOT APPLICABLE
7)	Type of applicat	ion: ADD AUTHORISATIONS/ROUTES	8)	Operating Licence Number: LGKZN0803000651
9)	Vehicle Type: M	INIBUS	10)	1 X 15 (SEATED) + 0 (STANDING)
11)	Region: ZULULA	ND		
12.1	FROM PONGOLA KWALUBISI PICA ITSHELEJUBA PI PASSENGERS, C PASSENGERS, F	( UP AND DROP PASSENGERS, PROCEED WITH N2 T CK UP AND DROP PASSENGERS CONTINUE WITH N2 CONTINUE WITH D1867 TO KHIPHUNYAWO PICK UP A	o Mádanyini P o godlwayo I 2, leave N2 An ND drop Pass Rank drop An	ICK UP AND DROP PASSENGERS, PROCEED WITH N2 TO PICK UP AND DROP PASSENGERS, PROCEED WITH N2 TO D TURN LEFT TO D1867 TO BELGRADE PICK UP AND DROP SENGERS, LEAVE D1867 AND TURN LEFT TO D1869 PICK AND DROP D PICK PASSENGERS RETURN TO PONGOLA USING THE SAME

	transport           Department:           Transport           Province of KwaZulu-Natal		GAZETTE LGKZNG10-2023-JUN REGION: ALL
1)	Application Number: APP0149993	2)	Gazette Number: LGKZNG10-2023-JUN
3)	Applicant: BH NKOSI ID NO. 5801075484085 Association: IKHWEZI LOCAL AND LONG DISTANCE TA	4)	Applicant Address: PO BOX 520 PONGOLA
			3170
5)	Existing Licence Holder: NOT APPLICABLE ID NO. NOT APPLICABLE	6)	Existing Licence Holder Address: NOT APPLICABLE
7)	Type of application: ADD AUTHORISATIONS/ROUTES	8)	Operating Licence Number: LGKZN0803001293
9)	Vehicle Type: MINIBUS	10)	1 X 15 (SEATED) + 0 (STANDING)
11)	Region: ZULULAND		
12.1	KZPRERC2796981 - PONGOLA TO NTUMBANE (KWAMASHAYA TAXI R FROM PONGOLA TAXI RANK, TURN RIGHT INTO N2 AND PROCEED KWALUBISI PICK UP AND DROP PASSENGERS, PROCEED WITH N2 ITSHELEJUBA PICK UP AND DROP PASSENGERS CONTINUE WITH N2 PASSENGERS, CONTINUE WITH D1867 TO KHIPHUNYAWO PICK UP A PASSENGERS, PROCEED AND TURN RIGHT TO KWAMASHAYA TAXI ROUTE AND PICKING AND DROPPING PASSENGERS ALONG THE RO	o Mádanyini F o Godlwayo 2, Leave N2 An and Drop Pass Rank Drop An	PICK UP AND DROP PASSENGERS, PROCEED WITH N2 TO D TURN LEFT TO D1867 TO BELGRADE PICK UP AND DROP SENGERS, LEAVE D1867 AND TURN LEFT TO D1869 PICK AND DROP

		<b>transport</b> Department: Transport Province of KwaZulu-Natal		GAZETTE LGKZNG10-2023-JUN REGION: ALL
1)	Application Nun	nber: APP0150167	2)	Gazette Number: LGKZNG10-2023-JUN
3)	Applicant: BR S ID NO. 58071857 Association: IKH		4)	Applicant Address: P O BOX 520 PONGOLA
				3170
5)	Existing Licence ID NO. NOT APP	• Holder: NOT APPLICABLE LICABLE	6)	Existing Licence Holder Address: NOT APPLICABLE
7)	Type of applicat	ion: ADD AUTHORISATIONS/ROUTES	8)	Operating Licence Number: LGKZN0803001408
9)	Vehicle Type: M	INIBUS	10)	1 X 15 (SEATED) + 0 (STANDING)
11)	Region: ZULULA	ND		
12.1	FROM PONGOLA KWALUBISI PICA ITSHELEJUBA PI PASSENGERS, C PASSENGERS, F	( UP AND DROP PASSENGERS, PROCEED WITH N2 T( CK UP AND DROP PASSENGERS CONTINUE WITH N2 CONTINUE WITH D1867 TO KHIPHUNYAWO PICK UP A	D MÁDANYINI P D GODLWAYO F 2, LEAVE N2 AN ND DROP PASS RANK DROP AN	ICK UP AND DROP PASSENGERS, PROCEED WITH N2 TO PICK UP AND DROP PASSENGERS, PROCEED WITH N2 TO D TURN LEFT TO D1867 TO BELGRADE PICK UP AND DROP SENGERS, LEAVE D1867 AND TURN LEFT TO D1869 PICK AND DROP D PICK PASSENGERS RETURN TO PONGOLA USING THE SAME

	<b>transport</b> Department:         Transport         Province of KwaZulu-Natal		GAZETTE LGKZNG10-2023-JUN REGION: ALL
1)	Application Number: APP0150168	2)	Gazette Number: LGKZNG10-2023-JUN
3)	Applicant: BR SHONGWE ID NO. 5807185753087 Association: IKHWEZI LOCAL AND LONG DISTANCE TA	4)	Applicant Address: P O BOX 520 PONGOLA
			3170
5)	Existing Licence Holder: NOT APPLICABLE ID NO. NOT APPLICABLE	6)	Existing Licence Holder Address: NOT APPLICABLE
7)	Type of application: ADD AUTHORISATIONS/ROUTES	8)	Operating Licence Number: LGKZN0803001205
9)	Vehicle Type: MINIBUS	10)	1 X 15 (SEATED) + 0 (STANDING)
11)	Region: ZULULAND		
12.1	KZPRERC2796981 - PONGOLA TO NTUMBANE (KWAMASHAYA TAXI R. FROM PONGOLA TAXI RANK, TURN RIGHT INTO N2 AND PROCEED TY KWALUBISI PICK UP AND DROP PASSENGERS, PROCEED WITH N2 TI ITSHELEJUBA PICK UP AND DROP PASSENGERS CONTINUE WITH N2 PASSENGERS, CONTINUE WITH D1867 TO KHIPHUNYAWO PICK UP A PASSENGERS, PROCEED AND TURN RIGHT TO KWAMASHAYA TAXI F ROUTE AND PICKING AND DROPPING PASSENGERS ALONG THE RO	o Mádanyini P o Godlwayo I 2, Leave N2 An ND Drop Pass Rank Drop An	PICK UP AND DROP PASSENGERS, PROCEED WITH N2 TO D TURN LEFT TO D1867 TO BELGRADE PICK UP AND DROP SENGERS, LEAVE D1867 AND TURN LEFT TO D1869 PICK AND DROP

	<b>transport</b> Department:         Transport         Province of KwaZulu-Natal		GAZETTE LGKZNG10-2023-JUN REGION: ALL
1)	Application Number: APP0150761	2)	Gazette Number: LGKZNG10-2023-JUN
3)	Applicant: AM HLATSHWAYO ID NO. 7106245362080 Association: IKHWEZI LOCAL AND LONG DISTANCE TA	4)	Applicant Address: P.O. BOX 520 PONGOLA
			3170
5)	Existing Licence Holder: NOT APPLICABLE ID NO. NOT APPLICABLE	6)	Existing Licence Holder Address: NOT APPLICABLE
7)	Type of application: ADD AUTHORISATIONS/ROUTES	8)	Operating Licence Number: LGKZN0803000314
9)	Vehicle Type: MINIBUS	10)	1 X 15 (SEATED) + 0 (STANDING)
11)	Region: ZULULAND		
12.1	2100HB2100HB00052400 - CHARTER SERVICE		
	FROM AUTHORISED TAXI RANK IN IKHWEZI TO POINTS WITHIN THE PASSENGERS EN ROUTE.	E PROVINCE OF	KWAZULU-NATAL ONLY. NO PICKING UP OR SETTING DOWN OF

	<b>transport</b> Department:         Transport         Province of KwaZulu-Natal		GAZETTE LGKZNG10-2023-JUN REGION: ALL
1)	Application Number: APP0150762	2)	Gazette Number: LGKZNG10-2023-JUN
3)	Applicant: SA KHUMALO ID NO. 7203055892080 Association: IKHWEZI LOCAL AND LONG DISTANCE TA	4)	Applicant Address: P.O. BOX 3616 PONGOLA 3170
5)	Existing Licence Holder: NOT APPLICABLE ID NO. NOT APPLICABLE	6)	Existing Licence Holder Address: NOT APPLICABLE
7)	Type of application: ADD AUTHORISATIONS/ROUTES	8)	Operating Licence Number: LGKZN0803000867
9)	Vehicle Type: MINIBUS	10)	1 X 15 (SEATED) + 0 (STANDING)
11)	Region: ZULULAND		
12.1	2100HB2100HB00052400 - CHARTER SERVICE FROM AUTHORISED TAXI RANK IN IKHWEZI TO POINTS WITHIN THE PASSENGERS EN ROUTE.	PROVINCE OF I	KWAZULU-NATAL ONLY. NO PICKING UP OR SETTING DOWN OF

	<b>transport</b> Department:         Transport         Province of KwaZulu-Natal		GAZETTE LGKZNG10-2023-JUN REGION: ALL
1)	Application Number: APP0150763	2)	Gazette Number: LGKZNG10-2023-JUN
3)	Applicant: AM HLATSHWAYO ID NO. 7106245362080 Association: IKHWEZI LOCAL AND LONG DISTANCE TA	4)	Applicant Address: P.O. BOX 520 PONGOLA
5)	Existing Licence Holder: NOT APPLICABLE ID NO. NOT APPLICABLE	6)	3170 Existing Licence Holder Address: NOT APPLICABLE
7)	Type of application: ADD AUTHORISATIONS/ROUTES	8)	Operating Licence Number: LGKZN0803000167
9)	Vehicle Type: MINIBUS	10)	1 X 15 (SEATED) + 0 (STANDING)
11)	Region: ZULULAND		
12.1	2100HB2100HB00052400 - CHARTER SERVICE FROM AUTHORISED TAXI RANK IN IKHWEZI TO POINTS WITHIN THE PASSENGERS EN ROUTE.	PROVINCE OF	KWAZULU-NATAL ONLY. NO PICKING UP OR SETTING DOWN OF

	transport           Department:           Transport           Province of KwaZulu-Natal		GAZETTE LGKZNG10-2023-JUN REGION: ALL
1)	Application Number: APP0150765	2)	Gazette Number: LGKZNG10-2023-JUN
3)	Applicant: SA KHUMALO ID NO. 7203055892080 Association: IKHWEZI LOCAL AND LONG DISTANCE TA	4)	Applicant Address: P.O. BOX 3616 PONGOLA 3170
5)	Existing Licence Holder: NOT APPLICABLE ID NO. NOT APPLICABLE	6)	Existing Licence Holder Address: NOT APPLICABLE
7)	Type of application: ADD AUTHORISATIONS/ROUTES	8)	Operating Licence Number: LGKZN0803000249
9)	Vehicle Type: MINIBUS	10)	1 X 15 (SEATED) + 0 (STANDING)
11)	Region: ZULULAND		
12.1	2100HB2100HB00052400 - CHARTER SERVICE FROM AUTHORISED TAXI RANK IN IKHWEZI TO POINTS WITHIN TH PASSENGERS EN ROUTE.	E PROVINCE OF I	KWAZULU-NATAL ONLY. NO PICKING UP OR SETTING DOWN OF

	De Tra	partment: ansport ovince of KwaZulu-Natal		GAZETTE LGKZNG10-2023-JUN REGION: ALL
1)	Application Number:	APP0150835	2)	Gazette Number: LGKZNG10-2023-JUN
3)	Applicant: TI MAVUS ID NO. 680103048108 Association: IKHWE2		4)	Applicant Address: P O BOX 1346 PONGOLA 3170
5)	Existing Licence Hol ID NO. NOT APPLICA	<b>der:</b> NOT APPLICABLE BLE	6)	Existing Licence Holder Address: NOT APPLICABLE
7)	Type of application:	ADD AUTHORISATIONS/ROUTES	8)	Operating Licence Number: LGKZN0803000633
9)	Vehicle Type: MINIBL	SL	10)	1 X 15 (SEATED) + 0 (STANDING)
11)	Region: ZULULAND			
12.1	FROM PONGOLA TAX KWALUBISI PICK UP A ITSHELEJUBA PICK U PASSENGERS, CONT PASSENGERS, PROC	AND DROP PASSENGERS, PROCEED WITH N2 TO GODI P AND DROP PASSENGERS CONTINUE WITH N2, LEAV INUE WITH D1867 TO KHIPHUNYAWO PICK UP AND DR	LWAYO I 'E N2 AN OP PASS	ICK UP AND DROP PASSENGERS, PROCEED WITH N2 TO PICK UP AND DROP PASSENGERS, PROCEED WITH N2 TO D TURN LEFT TO D1867 TO BELGRADE PICK UP AND DROP SENGERS, LEAVE D1867 AND TURN LEFT TO D1869 PICK AND DROP D PICK PASSENGERS RETURN TO PONGOLA USING THE SAME

	transport         Department:         Transport         Province of KwaZulu-Natal		GAZETTE LGKZNG10-2023-JUN REGION: ALL
1)	Application Number: APP0150836	2)	Gazette Number: LGKZNG10-2023-JUN
3)	Applicant: TI MAVUSO ID NO. 6801030481084 Association: IKHWEZI LOCAL AND LONG DISTANCE TA	4)	Applicant Address: P O BOX 1346 PONGOLA 3170
5)	Existing Licence Holder: NOT APPLICABLE ID NO. NOT APPLICABLE	6)	Existing Licence Holder Address: NOT APPLICABLE
7)	Type of application: ADD AUTHORISATIONS/ROUTES	8)	Operating Licence Number: LGKZN0803000086
9)	Vehicle Type: MINIBUS	10)	1 X 15 (SEATED) + 0 (STANDING)
11)	Region: ZULULAND		
12.1	KZPRERC2796981 - PONGOLA TO NTUMBANE (KWAMASHAYA TAXI FROM PONGOLA TAXI RANK, TURN RIGHT INTO N2 AND PROCEED KWALUBISI PICK UP AND DROP PASSENGERS, PROCEED WITH N2 ITSHELEJUBA PICK UP AND DROP PASSENGERS CONTINUE WITH N PASSENGERS, CONTINUE WITH D1867 TO KHIPHUNYAWO PICK UP PASSENGERS, PROCEED AND TURN RIGHT TO KWAMASHAYA TAXI ROUTE AND PICKING AND DROPPING PASSENGERS ALONG THE R	To Mádanyini F To godlwayo 12, leave N2 An And drop Pass Rank drop An	PICK UP AND DROP PASSENGERS, PROCEED WITH N2 TO D TURN LEFT TO D1867 TO BELGRADE PICK UP AND DROP SENGERS, LEAVE D1867 AND TURN LEFT TO D1869 PICK AND DROP

		<b>transport</b> Department: Transport Province of KwaZulu-Natal		GAZETTE LGKZNG10-2023-JUN REGION: ALL
1)	Application Nun	nber: APP0151238	2)	Gazette Number: LGKZNG10-2023-JUN
3)	Applicant: TD LE ID NO. 84111155 Association: NC	501083	4)	Applicant Address: P O BOX 81242 EMPANGENI 3880
5)	Existing Licence ID NO. NOT APP	Beneficial Holder: NOT APPLICABLE	6)	Existing Licence Holder Address: NOT APPLICABLE
7)	Type of applicat	ion: NEW OPERATING LICENCE	8)	Operating Licence Number: NOTAVAILABLE
9)	Vehicle Type: M	ETERED TAXI	10)	1 X 0-8 (SEATED) + 0 (STANDING)
11)	Region: KING CI	ETSHWAYO		
12.1		05 - FROM WASTE CENTRE WAREHOUSE CC LAK ADIUS AND RETURN.	E SIDE MALL, RICH	IARDS BAY TO VARIOUS DESTINATION POINTS WITHIN A FIFTY (5

		transport Department: Transport Province of KwaZulu-Natal		GAZETTE LGKZNG10-2023-JUN REGION: ALL
1)	Application Nun	nber: APP0151241	2)	Gazette Number: LGKZNG10-2023-JUN
3)	Applicant: MT M ID NO. 59030404 Association: NC	158085	4)	Applicant Address: P O BOX 60254 RICHARDS BAY 3900
5)	Existing Licence ID NO. NOT APP	e Holder: NOT APPLICABLE PLICABLE	6)	Existing Licence Holder Address: NOT APPLICABLE
7)	Type of applicat	ion: NEW OPERATING LICENCE	8)	Operating Licence Number: NOTAVAILABLE
9)	Vehicle Type: O	THER	10)	1 X 0 (SEATED)
11)	Region: KING C	ETSHWAYO		
12.1	MBONAMBI RES FIRST DROP-OF FROM MBONAM RIGHT TO THE M EMPANGENI PR SECOND DROP- FROM REX HAN ROAD THE TURI REX HANDERSC UNTIL I REACH E CONFERENCE O THE LAST DROP SERVICE THE SI	BI RESIDENCE, ODONDOLO RESERVE WARD 24, AAIN ROAD, FROM THERE I REACH THE ROBOT, A MARY SCHOOL IS SITUATED AND THIS IS THE FII OFF DERSON, I TAKE RIGHT TO DAVIES CRESCENT S' N TO THE RIGHT TO JOIN MOTH STREET AND I DF IN ROAD AND GO STRAIGHT UNTIL I REACH THE BYELA STREET ROBOT, I TURN RIGHT TO JOINT I ENTER, THEN TURN RIGHT TO JOINT UKULA STR ENTER, THEN TURN RIGHT TO JOINT UKULA STR EOND ROUTE WHICH IS DETAILED BELOW.	GRACE PRIMARY S I DRIVE STRAIGHT IND AT THE ROBOT RST ZONE WHERE IREET I DRIVE UNT RIVE STRAIGHT UN ROBOT ADJACENT BIYELA STREET AN REET WHERE HIS C GR THIS I DRIVE ST	TO R34 I DRIVE UNTIL I REACH THE ROBOT, AT THE ROBOT I TAKE I TAKE RIGHT SO AS TO GET TO REX HANDERSON ROAD WHERE
12.2	MBONAMBI RES FIRST DROP-OF FROM MBONAM JOIN NGWELEZ/ I DRIVE STRAIGI SECOND DROP- FROM GRANTH/ ROBOT I TAKE F AND I DRIVE STT TAKE RIGHT TO MY SECOND RO PICK-UP ZONES	BI RESIDENCE, ODONDOLO RESERVE WARD 24, ANE ROAD UNTIL I REACH THE ROBOT AND I TAK T AND TAKE MAHOGANY ROAD WHERE GRANTI OFF MIGHT TO JOIN PRESIDENT SWART ROAD AND DF RAIGHT UNTIL I OFF RAMP ON MY LEFT TO JOIN F JOIN NKULULEKO ROAD WHERE SIYAKHANYISA UTE FROM THIS DROP OFF, I DRIVE BACK ON TH DON I ALSO HAVE TWO ROUTES. I MAKE THE SAM	AKHANYISA SCHOC I DRIVE TO R34 EM E LEFT TO DURNFC HAM PARK PRIMAR IOIN DUNFORD R0. RIVE UNTIL I REACH 3102. I DRIVE STRA SCHOOL IS SITUAT E SAME ROUTE BA	DL PANGENI RAIL UNTIL I REACH THE ROBOT WHERE I TAKE LEFT TO SRD ROAD AND I OFF RAMP ON MY RIGHT TO JOIN HIBISCUS ROAD Y SCHOOL IS AND I DROP OFF SOME LEARNERS. AD AND DRIVE STRAIGHT UNTIL I REACH THE ROBOT, AT THE I THE ROBOT WHERE I TAKE RIGHT TO JOIN JOHN ROSS HIGHWAY IGHT AND I OFF RAMP ON MY LEFT TO JOIN ZSM DRIVE THEN ED AND I DROP OFF LEARNERS. THIS IS MY LAST DROP OFF OF CK TO MY RESIDENCE IN ODONDOLO RESERVE WARD 24. THE MORNING. THE DROP-OFF ZONES ARE THE PICK-UP POINTS

		<b>transport</b> Department: Transport Province of KwaZulu-Natal		GAZETTE LGKZNG10-2023-JUN REGION: ALL
1)	Application Nun	nber: APP0151332	2)	Gazette Number: LGKZNG10-2023-JUN
3)	Applicant: FJ BE ID NO. 47013150 Association: NO	044080	4)	Applicant Address: 41 FICUS FERN AQUADENE RICHARDS BAY 3900
5)	Existing Licence ID NO. NOT APF	e <b>Holder:</b> NOT APPLICABLE PLICABLE	6)	Existing Licence Holder Address: NOT APPLICABLE
7)	•• ••	ion: NEW OPERATING LICENCE	8)	Operating Licence Number: NOTAVAILABLE
9) 11)	Vehicle Type: M Region: KING C		10)	1 X 22 (SEATED) + 0 (STANDING)
12.1	PLOT 13130 - EF DEPART FROM I FICUS FERN AN INTO DISSOTIS INTO CYPERUS WATER LILLY, T ARMORACIA AN TURN LEFT INTO ROBOT, TURN L DASIEDAL CONT GANG, CONTINI INTO WEIGELA ( ESSENWOOD C ESSENWOOD C ESSENWOOD C INTO VIA RICHA OVER TO JOHN CASSIANDRA R VILLAGE NO.12) THE SIRCAL TUI ROBOT AT THE WAY STOP CRO LILLY - AT STOP RETURN TO THE (LALA PALM FLA NEXT ROBOT AT FIBROSA CONTI THE STOP TURN INTO AMMANNI/	ID CONTINUE IN TO HAIRBELL MIDEAWAY TO HOUSE NO. DRIFT, TURN RIGHT INTO LFFA LOOP CONTINUE TO HOU WALK CONTINUE AND TURN RIGHT INTO BLUE WATER LI URN RIGHT INTO CYPERUSWALK, TURN LEFT INTO ANCC GLE, STOP AT NO.40 AND E4 ARMORACIA ANGLE TO PICI ) ANCORUS ANCHOR, TURN LEFT INTO VIA AMMANNIA, A EFT INTO ANTELOPE ALLEY, TURN RIGHT INTO BONTEBO TINUE TURN RIGHT INTO ANTELOPE ALLEY, CONTINUE AN UE TURN LEFT INTO ANTELOPE ALLEY, CONTINUE AND UNTINUE OVER THE ROBOT TOWARDS RICHARDIA PRIM. RDIA CONTINUE TO ROBOT TURN LEFT INTO SALIGNA CO ROSS AND DROP OFF THEN CONTINUE WITH THE RETUF JBOT, TURN RIGHT INTO VIA CASSIANDRA, CONTINUE AN RIGHT INTO VIA CASSIANDRA, CONTINUE TO PICK UP RETURN INTO VIA CASSIANDRA, CONTINUE RN RIGHT INTO USAL SISIANDRA, CONTINUE TURN RIGHT INTO BULLION BOULEVARD CONTINUE SOVER, TURN LEFT INTO ARM LILLY CONTINUE, TURN ITUR RIGHT INTO BULLION BOULEVARD CONTINUE TURN RIGHT INTO BULLION BOULEVARD CONTINUE TURN RIGHT INTO ANTELOPE ALLEY, CONTINUE TO THI T TO PICK UP RETURN INTO VIA CASSIANDRA, CONTINUE TURN RIGHT INTO DANTELOPE ALLEY, CONTINUE TO TURN RIGHT INTO BULLION BOULEVARD CONTINUE TURN RIGHT INTO ANTELOPE ALLEY, CONTINUE TO THI T THE ROBOT TURN RIGHT INTO ANTELOPE T THE ROBOT TURN RIGHT INTO ANTELOPE I THE ROBOT TURN RIGHT INTO GIBBUIM CONTINUE TO THIN T THE ROBOT TURN RIGHT INTO GIBBUIM CONTINUE TO THIN I TO STOP AT THE STOP TURN RIGHT INTO ANTELOPI I TO TURN LEFT INTO GIBBUIM CONTINUE TO THIN I THE ROBOT TURN RIGHT INTO DIADAVALLA CONTINUE TO TURN I TO STOP AT FLORATON PRIMARY SCHOOL TO DROPO	THE ROAD 42 AND TU 55 NO.5 & 55 NO.5 & 55 NO.5 & 55 NO.5 & NO.5 & 50 NO TURUS ANCC 4.UP, TURN AT TTHE ROE ND TURN R TAT STOP RETURN TO ARY SCHOO DATINUE T AND TURN TO INTO KR UE TO THE RIGHT INTO NTO VIA MA E ALLEY C E ROBOT A TO BRACK. EFT INTO FI	TO PICK UP AT 68 FICUS FERN CONTINUE TO 84 FICUS FERN TO 86 RN RIGHT, STOP TO PICK UP NO.35 DISSOTIS DRIFT, TURN LEFT ; CONTINUE AND TURN LEFT INTO ANCORUS ANCHOR, TURN LEFT ; W PAT HOUSE NO.37 BLUE WATER LILLY, CONTINUE WITH BLUE R - TURN LEFT INTO BACOPA BEND - TURN LEFT INTO ILEFT INTO BORONIA BEAM, TURN RIGHT INTO BACOPA BEND, OT TURN LEFT INTO MAIN ROAD M231 - CONTINUE TO THE 15T DINTINUE TO HOUSE NO.34 AND NO.52, TURN RIGHT INTO IGHT INTO VIA MAMMALIA CONTINUE TURN LEFT INTO ELAND WEIGELA CONTINUE, TO THE 2ND STOP TURN RIGHT INTO DL DROP OFF AND CONTINUE TO STOP AT THE STOP TURN RIGHT DC DROP OFF AND CONTINUE TO STOP AT THE STOP TURN RIGHT DC DROP OFF AND CONTINUE TO STOP AT THE STOP TURN RIGHT D ROBOT AT THE CROSS OVER THE MAIN ROAD (M231) CONTINUE EFT INTO PIGEON WOOD TO THE FLATS CALLED (CENTRAL LEFT INTO TASSELBERY CONTINUE TO ROBOT CROSS OVER AT UGER RAND TO THE ROBOT, CONTINUE TO THE NEXT 2ND ROBOT CROSS OVER TIMTO VIA VERBENA TO THE NEXT 2 ND ROBOT CROSS OVER TIMTO VIA VERBENA TO THE NEXT 2 ND ROBOT CROSS OVER THE NITO VIA VERBENA TO THE NEXT 3 DDILLE BLL NO.24, RETURN BACK TO TURN RIGHT INTO ARM MMALIA CONTINUE TO THE FLATS CALLED WOUDSIG TO PICK UP DNTINUE, TURN RIGHT INTO MAIN ROAD M231, CONTINUE TO ROBOT TURN RIGHT INTO MAIN ROAD M231, CONTINUE TO AND ROBOT TURN RIGHT INTO MAIN ROAD M231, CONTINUE TO AND ROBOT TURN RIGHT INTO MAIN ROAD M231, CONTINUE TO ANINGAM PRIMARY, DROP OFF AND TURN LEFT INTO IN TO VIA "ENTINUE, TURN RIGHT INTO MAIN ROAD M231, CONTINUE TO ANINGAM M231 CONTINUE TO THE NEXT ROBOT, TURN RIGHT INTO AND ROBOT TURN RIGHT INTO MAIN ROAD M231, CONTINUE TO ANINGAM M231 CONTINUE TO THE NEXT ROBOT, TURN RIGHT INTO AND ROBOT TO THE REAT ROBOT, TURN RIGHT INTO AND ROBOT TO THE NEXT ROBOT, TURN RIGHT INTO AND

		<b>transport</b> Department: Transport Province of KwaZulu-Natal		GAZETTE LGKZNG10-2023-JUN REGION: ALL
1)	Application Nun	nber: APP0151334	2)	Gazette Number: LGKZNG10-2023-JUN
3)	Applicant: FJ BE ID NO. 47013150 Association: NO	44080	4)	Applicant Address: 41 FICUS FERN AQUADENE RICHARDS BAY 3900
5)	Existing Licence ID NO. NOT APP	B Holder: NOT APPLICABLE LICABLE	6)	Existing Licence Holder Address: NOT APPLICABLE
7)	Type of applicat	ion: NEW OPERATING LICENCE	8)	Operating Licence Number: NOTAVAILABLE
9)	Vehicle Type: M	INIBUS	10)	1 X 13 (SEATED) + 0 (STANDING)
11)	Region: KING C	ETSHWAYO		
12.1	41 FICUS FREN. FROM 41 FICUS CONTINUE AND ACORUS ANCHG INTO BACOPA B TURN LEFT INTO TO FISH TALL AT TURN RIGHT INT TURN RIGHT INT TURN LEFT INTO ROBOT, TURN L INTO DASSIEDA LEFT INTO ARM THE 1ST TO TH INTO VA RICHA , CONTINUE TO CONTINUE TO CONTINUE, TUR ROAD1231, CON	TURN LEFT INTO BLUE WATER LILLY TO PICK UP AT R CONTINUE AND TURN LEFT INTO NUOP BEND TUF END CONTINUE TO TURN LEFT INTO VIA AMMANNIA, VIA FIBROSA (BRACKENHAM) TURN LEFT INTO FIC STOP TURN LEFT INTO GIBBUM GROVE CONTINUE / O GIBBUM GROVE, TURN LEFT INTO VIA FIBROSA, TI D ELKHORN GROVE CONTINUE TO NO. 14 AND NO. 39 EX UP IN VIA DAVALIA AT HOUSE NO 00, CONTINUE T EFT INTO ANTELOPE ALLEY CONTINUE, TURN LEFT L CONTINUE AND TURN LEFT INTO RIGHT IN LILLY CONTINUE AND TURN LEFT INTO VERBENA CC E 2ND STOP TURN RIGHT INTO ESSENWOOD CONTIN THE ROBOT CROSSOVER CONTINUE AND INTO WATI N LEFT INTO VIA RICHARDIA AND CONTINUE AND TU	HIPPO FIG, TUR NO.36, CONTIN NU LEFT INTO A TURN LEFT AT I TAIL CONTINU. AND TURN LEFT URN RIGHT INT PICK UP AND TI O THE ROBOT TO O THE ROBOT TO NITO VIA MAMM/ INTINUE TO 3 W NUE TO THE RC OPPIE STOP AT ERBERRY WOO RN LEFT INTO / T TURN RIGHT I TURN RIGHT I	N LEFT INTO, DISSOTIS DRIFT, LEFT INTO CYPERUS WALK IUE TO TURN LEFT INTO CYPERUS WALK, TURN LEFT INTO RMORACIA ANGLE PICK UP AT NO.30, CONTINUE TO TURN LEFT ROBOT INTOMAIN ROAD M231, CONTINUE TO THE LEFT ROBOT, ITOTO GOLD FERN, CONTINUE TO HOUSE NO.57 CONTINUE AND O VIA DAVALIA AND TURN LEFT INTO DICKSONIA CONTINUE TO TURN LEFT INTO TURN LEFT INTO DICKSONIA TURN LEFT INTO 'URN LEFT INTO TURN LEFT INTO DICKSONIA TURN LEFT INTO 'URN LEFT INTO TURN LEFT INTO DICKSONIA TURN LEFT INTO 'URN LEFT INTO TURN LEFT INTO DICKSONIA TURN LEFT INTO 'URN LEFT INTO TURN LEFT INTO BURG CONTINUE TO THE NEXT K BOOG HOUSE NO.23 AND NO.52 CONTINUE TO AND TURN RIGHT ALIA CONTINUE TO TURN LEFT INTO WEIGELA AND CONTINUE OVER 'BOT CROSSOVER CONTINUE THE STOP CROSSOVER TURN RIGH 'HOUSE NO.27 MAKE A U-TURN, TURN RIGHT INTO VIA RIEHARDIA D AND STOP AT ARBORETUM PRIMARY SCHOOL AND DROP OFF ALBIZA CONTINUE TO THE ROBOT, TURN RIGHT INTO THE MAIN NTO VIA AMMANNIA - AQUADENE, TURN RIGHT INTO THE MAIN NTO VIA MAMANIA AQUADENE, TURN RIGHT INTO ACORUS

		transport		GAZETTE
2		Department: Transport <b>Province of KwaZulu-Natal</b>		LGKZNG10-2023-JUN REGION: ALL
	Statute Statute			
1) 3)	Applicant: KJ NH ID NO. 62070103		2) 4)	Gazette Number: LGKZNG10-2023-JUN Applicant Address: H784 NALA ROAD P.O. UMLAZI
5)	Existing Licence ID NO. 52112855	9 Holder: JJ ZITHA 994089	6)	4066 Existing Licence Holder Address: H784 NALA RD P O UMLAZI KWA-ZULU NATAL 4031
7)	Type of applicat	ion: DECEASED TRANSFER AND NEW OPERATING	8)	Operating Licence Number: LGKZN1203001903
9) 11)	Vehicle Type: M Region: NINGIZI		10)	1 X 12 (SEATED) + 0 (STANDING)
12.1		149126 - FROM THE CORNER OF NGQWELE ROAD AND UKH NTO ROAD NO.1204 AND PROCEED TO EZINDONGENI.	IOZI ROA	D (UMLAZI STATION), ALONG NGQWELE ROAD, INTO ROAD
12.2	MANGOSUTHU H	)49128 - FROM CORNER OF NGQWELE ROAD AND UKHOZI   HIGHWAY, RIGHT INTO ROAD NO.1204, LEFT INTO ROAD NC HIGHWAY AND PROCEED TO EZINDONGENI.		MLAZI STATION), ALONG NGQWELE ROAD, LEFT INTO TO ROAD NO.1403, LEFT INTOPHILA NDWANDWE ROAD, LEFT INTO
12.3	NO.1103, RIGHT INTO MQANGAL	INTO MABHUDU ROAD, LEFT INTO MQANGALA ROAD, RIGH	IT INTO I IG MAPH	D (UMLAZI STATION), ALONG NGQWELE ROAD, INTO ROAD IAPHUTHA ROAD, AND RETURN ALONG MAPHITHA ROAD, LEFT UTHA ROAD, LEFT INTO MQANGALA ROAD, RIGHT INTO MABHUDA INDONGENI.
12.4	SOUTH COAST F ROAD TO DALTC ROAD / SYDNEY COAST, LEFT IN RIGHT INTO WO UMLAZI (B) CLAI SOUTH COAST F FROM ENTERING HIMALAYAS OFF INTO TARA ROA SOUTH COAST F	ROAD, INTO EDWIN SWALES VC DRIVE, INTO UMBILO ROAD ON TAXI RANK. ALTERNATIVELY SOUTH COAST ROAD, WES ROAD, INTO DALTON TAXI RANK. (V) CLAIRWOOD: (A) CLAI TO PENDLEBURY ROAD, RIGHT INTO LEISCESTER ROAD, L OD ROAD, INTO ROLAND CHAPMAN DRIVE, RIGHT INTO BL RWOOD MANGOSUTHU HIGHWAY, OLD SOUTH COAST RO/ ROAD, RIGHT INTO MANGOSUTHU HIGHWAY UMLAZI. REST 5 PENDLEBURY ROAD UNTIL REACHING SOUTH COAST RO 5 PENDLEBURY ROAD UNTIL REACHING SOUTH COAST RO AMP INTO SERVICES ROAD RIGHT INTO DURANTA ROAD D, INTO RICHARDSON ROAD INTO WESELEY ROAD LEFT IN ROAD LEFT INTO SOUTH COAST ROAD RIGHT INTO MANGO	), GALE S ILEY ROA RWOOD EFT INT( AMEY ROA AD, SOU RICTION DAD. (VII) D LEFT II TO LIGH ISUTHU I	ERN FREEWAY), LEFT EDWIN SWALES OFF-RAMP, RIGHT INTO ITREET, MOORE ROAD, RIGHT INTO SYDNEY ROAD / WILLIAMS ND, MAYDON ROAD, LEFT INTO MOORE ROAD, INTO WILLIAMS VIA MONTCLAIR - MANGOSUTHU HIGHWAY, LEFT OLD SOUTH P KENYON HOWDEN ROAD, RIGHT INTO MONTCLAIR ROAD, AD, RIGHT INTO SOUTH COAST ROAD, MANGOSUTHU HIGHWAY H COAST ROAD, RIGHT INTO SIRDAR ROAD, AND RETURN ALONG I NO PICKING UP OF PASTO SIRDAR ROAD, AND RETURN ALONG I NO PICKING UP OF PASTO SIRDAR ROAD, AND RETURN ALONG BLUFF MANGOSUTHU HIGHWAY, M4 (SOUTHERN FREEWAY), ITO TARA ROAD INTO GRAYS INN ROAD AND PROCEED RIGHT THOUSE ROAD LEFT INTO BLUFF ROAD (MI6) AND PROCEED TO HIGHWAY AND PROCEED TO STARTING POINT AS PER THE ERS ALONG THE ROUTE OTHER THAT THOSE DESTINATED FOR
12.5	FROM APPROVE	)49518 - CHARTER SERVICE ED TAXI RANK IN UMLAZI (M.N.R. UMLAZI WEST) TO POINTS OF PASSENGERS EN ROUTE.	WITHIN	THE PROVINCE OF KWAZULU-NATAL ONLY. NO PICKING UP OR
12.6	220BG92206LS0	0192412 - CORNER OF NGQWELE ROAD AND UKHOZI ROAD	UMLAZI	STATION? DURBAN (ALTERNATIVE).
	INTO ROAD 1403 HIGHWAY INTO	3, INTO ROAD 1203, RIGHT INTO ROAD NO 1204 AND PROCE	ED TO E	NG NGQWELE ROAD LEFT INTO MANGOSUTHU HIGHWAY RIGHTR ZINDONGENI OFF LOAD AND LOAD LEFT INTO MANGOSUTHU AY TERRACE, RIGHT INTO SHEPTONE STREET, LEFT INTO PINE IN REVERSE.
12.7	220BG9220BGB0	0192413 - CORNER OF NQWELE ROAD AND UKHOZI ROAD	UMLAZI	STATION - DALTON ROAD TAXI RANK.
	INOT ROAD 1204 TO EZINDONGEN INTO SOUTH CO ROAD TO DALTO	I, LEFT INTO ROAD 1203, INTO ROAD 1403, LÉFT INTO PHIL/ NI OFF LOAD AND LOAD, LEFT INTO MANGOSUTHU HIGHW/ AST ROAD INTO EDWIN SWALES VC DRIVE, INTO UMBILO F	A NDWAN AY INTO ROAD, GA EY ROAL	NG NGQWELE ROAD LEFT INTO MANGOSUTHU HIGHWAY, RIGHT IDWE ROAD, LEFT INTO MANGOSUTHU HIGHWAY AND PROCEED W4(SOUTHERN FREEWAY) LEFT INTO EDWIN SWALES OFF RAMP, ALE STREET, MOORE ROAD, RIGHT INTO SYNEY ROAD/WILLIAMS D, MAYDON ROAD, LEFT INTO MOORE ROAD INTO WILLIAMS
12.8	220BG92202JH0	0192415 - CORNER OF NQWELE ROAD AND UKHOZI ROAD U	JMLAZI S	TATION - CLAIRWOOD.
		NER OF NGWELE ROAD AND UKHOZI ROAD (UMLAZI STATI ABE ROAD, RIGHT INTO SOUTH SPINAL ROAD PROCEED T		NG NGQWELE ROAD INTO ROAD 1103, RIGHT INTO SIMELANE ZI CC.
	INTO ROAD 1204 INTO PENDLEBU	AND PROCEED TO EZINDONGENI OFF LOAD AND LOAD. IN	NTO MAN	ROAD, RIGHT INTO ROAD NO 1103, LEFT INTO ROAD NO 1103, LEFT GOSUTHU HIGHWAY, LEFT INTO OLD SOUTH COAST ROAD, LEFT WDEN ROAD, RIGHT IONTO MONCLAIR ROAD, RIGHT INTO WOOD
12.9	220BG9220BGC0	0192418 - CORNER OF NGQWELE ROAD AND UKHOZI ROA	D UMLAZ	I STATION - BLUFF.
	INTO ROAD NO 4 HIGHWAY M4(SC INN ROAD AND F PROCEED TO SC PER FORWARD	103 RIGHT INTO VENI YENI ROAD, RIGHT INTO SOLOMON M JUTHERN FREEWAY), HIMALAYS OFF RAMP INTO SERVICE PROCEED RIGHT INTO TARA ROAD INTO WESLEY ROAD, LE JUTH COAST ROAD, LEFT INTO SOUTH COAST ROAD RIGH ROUTE IN REVERSE.CONDITION: NO PICKING UP OF PASSI	AHLANG S ROAD EFT INTO T INTO M ENGERS	IANGOSUTHU HIGHWAY AND PROCEED TO THE STARING POINT AS ALONG THE ROUTE OTHER THEN THOSE DESTINED FOR UMLAZI.
12.10	220BG92202JB00	)192419 - CORNER OF NQWELE ROAD AND UKHOZI ROAD U	JMLAZI S	TATION – JACOBS.
	ROAD, RIGHT IN (EZINDONGENI) ROAD, LEFT INT COAST ROAD AN	TO UKHOZI ROAD, LEFT INTO MANGOSUTHÙ HIGHWAY AN OFFLOAD AND LOAD, INTO MANGOSUTHU HIGHWAY, M4(S O LANSDOWNE ROAD, RIGHT INTO LERWICK ROAD, LEFT II UD RETURN ALONG THE SAME ROUTE.	D PROCE OUTHER NTO CHA	NG NGQWELE ROAD LEFT INTO ROAD NO 804, INTO ZIHLAHLA ED TO CORNER OF ROAD NO 1202 AND MANGOSUTHU HIGHWAY N FREEWAY), HIMALAYAS ROAD OFF RAMP, RIGHT INTO DURANTA IMBERLAIN ROAD, LEFT INTO BLUFF ROAD, LEFT INTO SOUTH NTO HIMALAYAS ROAD AND CONTINUE AS PER ROUTE (A) ABOVE.

transport GAZETTE Department: LGKZNG10-2023-JUN Transport **REGION: ALL** Province of KwaZulu-Natal 12.11 220BG92206RK00192420 - CORNER OF NQWELE ROAD AND UKHOZI ROAD UMLAZI STATION - PINETOWN FROM THE CORNER OF NGWELE ROAD AND UKHOZI ROAD (UMLAZI STATION) ALONG UKHOZI ROAD, LEFT INTO MAGOSUTHU HIGHWAY AND PROCEED TO CORNER OF ROAD 1202 AND MANGOSUTHU HIGHWAY(EZINDONGENI) OFF LOAD AND LOAD, MANGOSUTHU HIGHWAY, N2 FREEWAY, N3 (WESTERN FREEWAY), M13, LEFT INTO EDEN ROAD OFF RAMP, RIGHT INTO STAPLETON ROAD, LEFT INTO OLD MAIN ROAD, RIGHT INTO ESCOM ROAD, LEFT INTO SHEPSTONE ROAD, RIGHT INTO CROMPTON ROAD, RIGHT INTO HILL STREET AND PROCEED TO TAXI RANK AND RETURN ALONG THE SAME ROUTE IN REVERSE. 220BG92206L700192421 - CORNER OF NQWELE ROAD AND UKHOZI ROAD UMLAZI STATION, SPRINGFIELD PARK 12.12 FROM THE CORNER OF NGWELE ROAD AND UKHOZI ROAD (UMLAZI STATION) ALONG NGQWELE ROAD, RIGHT INTO MANGOSUTHU HIGHWAY, LEFT INTO JOSIAH DLAMINI ROAD, INTO ROAD 1102, LEFT INTO ROAD 1103, RIGHT INTO MANGOSUTHU HIGHWAY AND PROCEED TO EZINDONGENI, OFFLOAD AND LOAD PROCEED FROM MANGOSUTHU HIGHWAY INTO ANS ALONG N2, RIGHT INTO INANDA ROAD (M21) TO SPRINGFIELD INDUSTERIAL AREA, DROPPING OFF PASSENGERS AND PICKING UP AT DESIGNATED TAXI STOPS AND TURN LEFT INTO SEACOW LAKE ROAD AND RETURN ALONG SEACOW LAKE TO INANDA ROAD (M21) AT ROCHDALE PARK INTERSECTION TURN RIGHT INTO INANDA ROAD, LEFT ONTO N2 AND RETURN TO UMLAZI ALONG THE SAME ROUTE IN REVERSE. CONDITIONS: NO PASSENGER MAY BE PICKED UP AT SPRINGFIELD PARK OR ALONG INANDA ROAD AND SEACOW LAKE ROAD OTHER THAN THOSE DESTINED FOR UMLAZI 12.13 220BG92206RK00192422 - CORNER OF NGQWELE ROAD AND UKHOZI ROAD UMLAZI STATION - ALTERNATIVE PINETOWN. FROM CORNER OF NGQWELE ROAD ND UKHOZI ROAD (UMLAZI STATION) ALONG UKHOZI ROADRIGHT INTO MANGOSUTHU HIGHWAY, LEFT INTO JASIAH DLAMINI ROAD, RIGHT INTO MPEVU ROAD, LEFT INTO ROAD 108075 AND RETURN, LEFT INTO MPEVU ROAD, LEFT INTO SOQALABA AVENUE INTO SINQANDU ROAD AND RETURN ALONG ISINQANDU ROAD INTO SOQALABA AVENUE, RIGHT INTO MPEVU ROAD, RIGHT INTO ROAD 1002, LEFT INTO ROAD 1103, RIGHT INTO MANGOSUTHU HIGHWAY AND PROCEED TO EZINDONGENI, OFFLOAD AND LOAD, N2 FREEWAY, N3(WESTERN FREEWAY), M13, LEFT EDEN ROAD OFF RAMP, RIGHT INTO STAPLETON ROAD, LEFT INTO OLD MAIN ROAD, LEFT INTO CROMPTON STREET, RIGHT INTO MIL STREET AND DPOCCEED TO TUE TAVID DE TUIDAU ONC THE SAME POLITE IN PEVERSE INTO HILL STREET AND PROCEED TO THE TAXI RANK AND RETURN ALONG THE SAME ROUTE IN REVERSE 220BG92206R400192423 - CORNER OF NGQWELE ROAD AND UKHOZI ROAD UMLAZI STATION - WESTMEAD (PINETOWN) 12.14 FROM THE CORNER OF NGWELE ROAD AND UKHOZI ROAD (UMLAZI STATION) ALONG NGQWELE ROAD INTO ROAD 1103, LEFT INTO ROAD 1024 AND PROCEED TO EZINDONGENI OFFLOAD AND LOAD. N2 FREEWAY, N3 (WESTERN FREEWAY), RIGHT INTO RICHMOND ROAD, LEFT INTO WESTMEAD ROAD, RIGHT INTO ALBERT ROAD, LEFT INTO ALEXANDRA ROAD, LEFT INTO TRAFFORD ROAD, RIGHT INTO GILLITS ROAD, LEFT INTO RICHMOND ROAD, INTO OLD MAIN ROAD, RIGHT INTO CROMPTON STREET, RIGHT INTO HILL STREET AND PROCEED TO TAXI RANK AND PROCEED TO TAXI RANK AND RETURN ALONG THE SAME ROUTE IN REVERSE 220BG9220BG500192407 - CORNER OF NGQWELE ROAD AND UKHOZI ROAD UMLAZI STATION - EMAWELENI. 12.15 FROM CORNER OF NGOWELE ROAD AND LIKHOZI ROAD (UMLAZI STATION) ALONG NGOWELE ROAD LEFT INTO ROAD 804 INTO ZIHI AHLA ROAD RIGHT INTO UKHOZI ROAD LEFT INTO MANGOSUTHU HIGHWAY AND PROCEED TO CORNER OF ROAD 1202 AND MANGOSUTHU HIGHWAY (EZINDONGENI) OFF LOAD AND LOAD TURN LEFT INTO ROAD NO 2003 AND PROCEED TO EMAWELENI AND RETURN TO UMLAZI STATION ALONG OF THE ROUTES BELOW. 12.16 220BG9220BGA00192408 - CORNER OF NQWELE ROAD AND UKHOZI ROAD UMLAZI STATION - EMSHIYENI HOSPITAL FROM THE CORNER OF NGWELE ROAD AND UKHOZI ROAD (UMLAZI STATION) ALONG UKHOZI ROAD TURN LEFT INTO MANGOSUTHU HIGHWAY AND PROCEED TO CORNER OF ROAD NO 1202 AND MANGOSUTHU HIGHWAY (EZINDONGENI) OFF LOAD AND LOADTURN LEFT INTO THE ROAD LEADING TO MSHIYENI HOSPITAL DROPPING OFF AND PICKING UP PASSENGERS AND RETURN TO UMLAZI STATION ALONG ANY OF THE ROUTE BELOW. 12.17 220BG9220BG600192409 - CORNER OF NGQWELE ROAD AND UKHOZI ROAD UMLAZI STATION - EZIMBUZINI. FROM THE CORNER OF NGWELE ROAD AND UKHOZI ROAD (UMLAZI STATION) ALONG NGQWELE ROAD RIGHT INTO MANGOSUTHU HIGHWAY LEFT INTO JOSAIH DLAMINI ROAD, INTO ROAD NO 1102 LEFT INTO ROAD NO 1103 RIGHT INTO MANGOSUTHU HIGHWAY AND PROCEED TO EZINDONGENI OFF LOAD AND LOAD TURN RIGHT INTO VENI YENI ROAD INTO ROAD NO 12 INTO OLD SOUTH COAST ROAD TO REUNION STATION TO DROP OFF PASSENGERS AND RETURN ALONG OLD SOUTH COAST ROAD INTO ROAD NO 12 AND PROCEED TO EZIMBUZINI TAXI RANK. 220BG921004R00192410 - CORNER OF NQWELE ROAD AND UKHOZI ROAD UMLAZI STATION - DURBAN (PINE STREET TAXI RANK) 12.18 FROM THE CORNER OF NGWELE ROAD AND UKHOZI ROAD (UMLAZI STATION) ALONG UKHOZI ROAD RIGHT INTO MANGOSUTHU HIGHWAY LEFT INTO 12 19 220BG921004R00192411 - CORNER OF NGQWELE ROAD AND UKHOZI ROAD UMLAZI STATION - DURBAN (UNIVERSITY AVENUE TAXI RANK) FROM THE CORNER OF NGWELE ROAD AND UKHOZI ROAD (UMLAZI STATION) ALONG NGQWELE ROAD LEFT INTO ROAD NO 1204 AND PROCEED TO EZINDONGENI OFFLOAD AND LOAD TURN INTO M4 LEFT INTO MOORE ROAD WARWICK AVENUE, ALICE STREET RIGHT INTO GREY STREET, PINE STREET, RUSSEL ROAD, LOPOLD ROAD, MARKET, SERVICE ROAD, UNIVERSITY AVENUE TAXI RANK 12.20 220BG9239BJZ00192416 - CORNER OF NQWELE ROAD AND UKHOZI ROAD UMLAZI STATION - SOUTH COAST ROAD FROM THE CORNER OF NGWELE ROAD AND UKHOZI ROAD (UMLAZI STATION) ALONG NGOWELE ROAD INTO ROAD 1103 RIGHT INTO MABHUDA ROAD, LEFT INTO MQANGALA ROAD, RIGHT INTO MAPHUTHA ROAD AND RETURN ALONG MAPHUTHA ROAD, LEFT INTO MQANGALA ROAD, RIGHT INTO MAPHUTHA ROAD AND RETURN ALONG NAPHUTHA ROAD, RIGHT INTO MABHUDA ROAD, RIGHT INTO ROAD NO 1103, LEFT INTO ROAD NO 1204 AND PROCEED TO EZINDONGENI OFFLOAD AND LOAD INTO MANGOSUTHU HIGHWAY, OLD SOUTH COAST ROAD, SOUTH COAST ROAD, RIGHT INTO SIRDAR ROAD AND RETURN ALONG SOUTH COAST ROAD, RIGHT INTO MANGOSUTHU HIGHWAY TO UMLAZI,RETURN IN REVERSE RESTRICTION: NO PICKING UP OF PASSENGERS WITHIN THE MONTCLAIR AREA FROM ENTERING PENDLEBURY ROAD UNTIL REACHING SOUTH COAST ROAD. 12.21 2202/R2202/R00049123 - 2. FROM CORNER NGQWELE ROAD AND UKHOZI ROAD (UMLAZI STATION), ALONG UKHOZI ROAD, LEFT INTO MANGOSUTHU HIGHWAY, AND PROCEED TO CORNER OF ROAD 1202 AND MANGOSUTHU HIGHWAY (EZINDONGENI). 2202IR2202IR00049124 - FROM THE CORNER OF NGQWELE ROAD AND UKHOZI ROAD (UMLAZI STATION), ALONG NGQWELE ROAD, RIGHT INTO 12.22 MANGOSUTHU HIGHWAY, LEFT INTO JOSIAH DLAMINI ROAD, INTO ROAD NO.1102, LEFT INTO ROAD NO.1103, RIGHT INTO MANGOSUTHU HIGHWAY AND PROCEED TO EZINDONGENI. 12.23 2202IR2202IR00049125 - FROM THE CORNER OF NGQWELE ROAD AND UKHOZI ROAD (UMLAZI STATION), ALONG UKHOZI ROAD, RIGHT INTO MANGOSUTHU HIGHWAY, LEFT INTO JOSIAH DLAMINI ROAD, RIGHT INTO MPEVU ROAD, LEFT INTOROAD NO 108075 AND RETURN, LEFT INTO MPEVU ROAD, LEFT INTO SCOALABA AVENUE, RIGHT INTO MPEVU ROAD, RIGHT INTO ROAD NO 1002, LEFT INTO ROAD NO 1103, RIGHT INTO MANGOSUTHU HIGHWAY AND PROCEED EZINDONGENI. 2202IR2202IR00049127 - FROM THE CORNER OF NGQWELE ROAD AND UKHOZI ROAD (UMLAZI STATION), ALONG NGQWELE ROAD, LEFT INTO MANGOSUTHU HIGHWAY, RIGHT INTO ROAD NO, 1403, INTO ROAD NO, 1203, RIGHT INTO ROAD NO, 1204 AND PROCEED TO EZINDONGENI. 12.24

		<b>transport</b> Department: Transport Province of KwaZulu-Natal	GAZETTE LGKZNG10-2023-JUN REGION: ALL
12.25	2202IR2202IR00 MNAGOSUTHU I MANGOSUTHU I	HIGHWAY, LEFT INTO ROAD NO. 403, RIGHT IN	AND UKHOZI ROAD (UMLAZI STATION), ALONG NGQWELE ROAD, LEFT INTO ITO VENI YENI ROAD, RIGHT INTO SOLOMON MAHLANGU ROAD, LEFT INTO
12.26	(A) EMAWELENI		NTO MANGOSUTHU HIGHWAY THEN: ) RETURN TO UMLAZI STATION ALONG ANY OF THE ROUTES ABOVE.
	(B) UMSHIYENI H LEFT INTO ROAI OF THE ROUTES	D LEADING TO EMSHIYENI HOSPITAL DROPPI	NG OFF AND PICKING UP PASSENGERS AND RETURN TO UMLAZI STATION ALONG ANY
			OUTH COAST ROAD, TO REUNION STATION TO DROP OFF PASSENGERS AND RETURN OCEED TO EZIMBUZINI TAXI RANK.
	RETURN: FROM EZIMBUZ	INI TAXI RANK, INTO ROAD NO 12 INTO VENI Y	ENI, MANGOSUTHU HIGHWAY AND PROCEED ALONG ANY ROUTES (1-9) ABOVE.
12.27		0049134 - UMLAZI TO PINETOWN.	
	11.1- VIA NEW G		
		ROAD, RIGHT INTO ESKIM ROAD, LEFT INTO S	WAY), M13, LEFT INTO EDEN ROAD, OFF-RAMP RIGHT INTO STAPLETON ROAD, LEFT HEPSTONE ROAD, RIGHT INTO CROMPTON STREET, RIGHT INTO HILL STREET AND
	11.2- OLD MAIN	ROAD.	
		D, LEFT INTO CROMPTON STREET, RIGHT INTO	VAY, M13 LEFT INTO EDEN ROAD, OFF-RAMP RIGHT INTO STAPLETON ROAD, LEFT INTO D HILL STREET AND PROCEED TO TAXI RANK.
			VAY, RIGHT INTO RICHMOND ROAD, LEFT INTO WESTMEAD ROAD, RIGHT INTO ALBERT
	ROAD, LEFT INT		ROAD, RIGHT INTO GILLITS ROAD, LEFT INTO RICHMOND ROAD, INTO OLD MAIN ROAD,
12.28		049481 - FROM ALL THE ROUTES (1 – 9) ABOV	
	10. (A.) EMAWEL ABOVE.	ENI: LEFT INTO ROAD NO. 2003 AND PROCEE	D TO EMAWELENI AND RETURN TO UMLAZI STATION ALONG ANY OF THE ROUTES
		ENI HOSPITAL: LEFT INTO A ROAD LEADING TO N ALONG ANY OF THE ROUTES ABOVE.	D EMSHIYENI HOSPITAL DROPPING OFF AND PICKING UP PASSENGERS AND RETURN TO
	OFF PASSENGE		INTO ROAD NO. 12, INTO OLD SOUTH COAST ROAD, TO REUNION STATION TO DROP ROAD, INTO ROAD NO. 12 AND PROCEED TO EZIMBUZINI TAXI RANK.
	RETURN.		
	FROM EZIMBUZ		YENI, MANGOSUTHU HIGHWAY AND PROCEED ALONG ANY OF ROUTES (1-9) ABOVE.
			D WEST STREET, FIELD STREET, PINE STREET
		AVENUE TAXI RANK: INTO M4, LEFT INTO MOO DLD ROAD, MARKET, SERVICE ROAD, UNIVERS	ORE ROAD, WARWICK AVENUE, ALICE STREET, RIGHT INTO GREY STREET, PINE, SITY AVENUE T/R.
	(III) POINT ROAD	): WEST STREET, RIGHT INTO POINT ROAD, RI T OR UNIVERSITY AVENUE TAXI RANK.	IGHT INTO BAY TERRACE, RIGHT INTO SHEPSTONE STREET, LEFT INTO PINE STREET
	DRIVE, INTO UM	IBILO ROAD, GALE STREET, MOORE ROAD, RI	WIN SWALES OFF-RAMP, RIGHT INTO SOUTH COAST ROAD, INTO EDWIN SWALES VC GHT INTO SYDNEY ROAD / WILLIAMS ROAD TO DALTON TAXI RANK. ALTERNATIVELY NTO MOORE ROAD, INTOWILLIAMS ROAD / SYDNEY ROAD, INTO DALTON ROAD TAXI
	LEISCESTER RC	VIA MONTCLAIR - MANGOSUTHU HIGHWAY,	LEFT OLD SOUTH COAST ROAD, LEFT INTO PENDLEBURY ROAD, RIGHT INTO HT INTO MONTCLAIR ROAD, RIGHT INTO WOOD ROAD, INTO ROLAND CHAPMAN DRIVE, D, MANGOSUTHU HIGHWAY UMLAZI.
		) – MANGOSUTHU HIGHWAY, OLD SOUTH COA ROAD, RIGHT INTO MANGOSUTHU HIGHWAY U	AST ROAD, SOUTH COAST ROAD, RIGHT INTO SIRDAR ROAD, AND RETURN ALONG JMLAZI.
	RESTRICTION : COAST ROAD.	NO PICKING UP OF PASSENGERS WITHIN THE	E MONTCLAIR AREA FROM ENTERING PENDLEBURY ROAD UNTIL REACHING SOUTH
	(VI) JACOBS:		
	ROAD, RIGHT IN SOME ROUTE T	ITO LERWICK ROAD, LEFT INTO CHAMBERLAIN O UMLAZI.	MALAYAS ROAD OFF-RAMP, RIGHT INTO DURANTA ROAD, LEFT INTO LANSDOWNE N ROAD, LEFT INTO BLUFF ROAD, LEFT INTO SOUTH COAST ROAD OR RETURN ALONG DAST ROAD, RIGHT INTO HIMALAYAS ROAD, CONTINUE ALONG HIMALAYAS ROAD AND
10.55	CONTINUE AS P	ER ROUTE (A)ABOVE.	
12.29		049122 - M.N.R. UMLAZI WEST TAXI ASSOCIATI	IUN.
	FROM THE COR		(UMLAZI STATION) ALONG NGQWELE ROAD, LEFT INTO ROAD NO 804, INTO ZIHLAHLA HIGHWAY AND PROCEED TO CNR RD 1202 AND MANGOSUTHU HIGHWAY

		<b>transport</b> Department: Transport Province of KwaZulu-Natal		GAZETTE LGKZNG10-2023-JUN REGION: ALL		
1)	Application Nur	nber: APP0153579	2)	Gazette Number: LGKZNG10-2023-JUN		
3)	Applicant: PK N ID NO. 70082604	IZIMANDE	2) 4)	Applicant Address: P O BOX 264 RICHMOND 3780		
5)	Existing Licence ID NO. 5001016 <sup>-</sup>	e Holder: MV NZIMANDE 175088	6)	Existing Licence Holder Address: P O BOX 462 RICHMOND KWAZULU-NATAL		
7)	Type of applicat	tion: DECEASED TRANSFER AND NEW OPERATING	8)	3780 Operating Licence Number: LGKZN0403000063		
9) 11)	Vehicle Type: M Region: UMGUN		10)	1 X 9-16 (SEATED) + 0 (STANDING)		
2.1	2206A02206A000	0051079 - RICHMOND TO ESTON				
12.2	TO ESTON RAN OUTBOUND:FRO RICHMOND RAN	IK OFF P489 (KPX0022). DM ESTON RANK, OFF P489 (KPX0022)ROUTE - PASSING: P2 IK NO. 2 NELSON STREET (KPX0023).		N STREET, CHILLEY STREET, SHEPSTONE STREET, MR5, P24,P21 MR5, SHEPSTONE STREET, CHILLEY STREET, NELSON STREET TO		
12.2	2206A02100H310051081 - RICHMOND TO PIETERMARITZBURG FROM RICHMOND RANK NO.2 NELSON STREET(KPX0023), CHILLEY STREET, DURBAN ROAD, MR5, REGGIE HADEBE(RICHMOND)ROAD, ALEXANDRA ROAD, COLLEGE ROAD, WEST STREET, LANGALIBALELE (LONGMARKET) STREET, CHURCH STREET, BOSHOFF STREET TO PROFESSOR NYEMBEZI (SYMMONS) CENTRE TAX TERMIANL (KPC0093) .FROM:PROFESSOR NYEMBEZI (SYMMONS)CENTRE TAXI TERMINAL(KPC0093),PIETERMARITZ, CHIEF ALBERT LUTHULI (COMMERCIAL) STREET, ALEXANDRA ROAD, REGGIE HADEBE (RICHMOND) ROAD, MR5, DURBAN ROAD, CHILLEY STREET, NELSON STREET TO RICHMOND RANK NO.2 ? NELSON (KPX0023).					
2.3	2100l921004R10	051082 - RICHMOND TO DURBAN				
	INBOUND:	ND RANK NO. 2, NELSON STREET (KPX0023),CHILLEY STREE	יסווס ד			
	ALTERNATIVE ROUTE: NELSON STREET, CHILLEY STREET, SHEPTSONE STREET, MR5, P338, M13,OLD MIAN ROAD, CROMPTON ROAD, M13, N3.					
		CHMOND OUTBOUND: FROM DURBAN, N3, P338, MR5, DURBA				
12.4	RESTRICTIONS: ONLY DROPPING-OFF OF PASSENGERS IS PERMITTED IN PINETOWN, PICKING-UP OF PASSENGERS IS NOT PERMITTED. 2206A02206A000051086 - PHATHENI TO RICHMOND					
	INBOUND FROM STREET.	I PHATHENI TO RICHMOND RANK NO.2-NELSON STREET (KF	PX0023)	D59, MR5, SHEPSTONE STREET, CHILLEY STREET, NELSON		
	OUTBOUND FR PHATHENI.	OM RICHMOND RANK NO. 2-NELSON STREET (KPX0023),NEI	LSON S	TREET, CHILLEY STREET, SHEPSTONE STREET, MR5,D59 TO		
12.5	2206A02206A000	0051088 - NHLAZUKA TO RICHMOND				
		(A, D274,MR5, SHEPSTONE STREET, CHILLEY STREET, NELS ND RANK NO.2-NELSON STREET (KPX0023), CHILLEY STREE		REET TO RICHMOND RANK NO.2-NELSON STREET (KPX0023)		
2.6		0051083 - GENGESHE TO RICHMOND.		STONE STREET, WING, B214 TO WILLAZONA.		
	INBOUND					
	FROM: GENGES	HE ROUTE - PASSING: D684, P121, MR5, SHEPSTONE STRE	ET TO F	RICHMOND RANK NO.1 SHEPSTONE STREET (KPX0024).		
	OUTBOUND					
	FROM: RICHMO	ND RANK NO.1 SHEPSTONE STREET (KPX0024) ROUTE - PA	SSING:	SHEPSTONE STREET, MR5, P121, D684 TO GENGESHE.		
2.7	2206A02206A000	0051085 - NDALENI TO RICHMOND				
	INBOUND FROM	1: NDALENI ROUTE - PASSING: D1229, SHEPSTONE STREET	TO RICH	HMOND RANK NO. 1-SHEPSTONE STREET (KPX0024).		
	OUTBOUND					
	FROM: RICHMOND RANK NO. 1-SHEPSTONE STREET (KPX0024) ROUTE - PASSING: SHEPSTONE STREET, D1229					
2.8	TO NDALENI. 2206A02206A000	0051080 - MASANGAZANE TO RICHMOND.				
2.0	INBOUND: FROM	M MASANGAZANE – P121/D388 (KPX0025) ROUTE PASSING, F RANK NO.1-OFF SHEPSTONE STREET (KPX0023).	P121, Sł	IEPSTONE		
			0023) RC	DUTE PASSING SHEPSTONE, P121 TO MASANGAZANE – P121/D388		
2.9	2206A02206A000	0051087 - SIMOZOMENI TO RICHMOND.				
	INBOUND: FROM	N SIMOZOMENI ROUTE - PASSING D1230, D1229, SHEPSTON	IE STRE	ET TO RICHMOND RANK NO.1-SHEPSTONE STREET (KPX0024).		
	OUTBOUND: FR SIMOZOMENI.	OM RICHMOND RANK NO.1-SHEPSTONE STREET (KPX0024)	ROUTE	- PASSING: SHEPSTONE STREET, D1229, D1231, D1230 TO		



## GAZETTE LGKZNG10-2023-JUN REGION: ALL

12.10 2206A02206A000051084 - MAGODA TO RICHMOND.

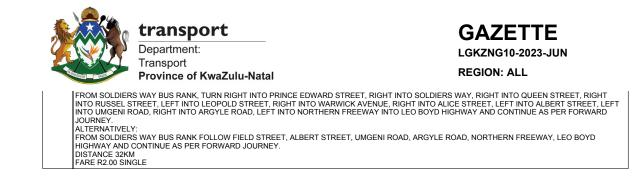
INBOUND: FROM MAGODA ROUTE - PASSING: D1231, D1229, SHEPSTONE STREET TO RICHMOND RANK NO.1 SHEPSTONE STREET (KPX0024). OUTBOUND: FROM RICHMOND RANK NO.1 SHEPSTONE STREET (KPX0024) ROUTE PASSING: SHEPSTONE STREET, D1229, D1231 TO MAGODA.

		transport		GAZETTE		
2		Department:				
2		Transport Province of KwaZulu-Natal		REGION: ALL		
1)	Application Nu	nber: APP0155100	2)	Gazette Number: LGKZNG10-2023-JUN		
3)	Applicant: NC N ID NO. 8207220 Association: BA		4)	Applicant Address: PO BOX 488 MARGATE 4275		
5)	Existing Licence ID NO. NOT API	e Holder: NOT APPLICABLE PLICABLE	6)	Existing Licence Holder Address: NOT APPLICABLE		
7)	Type of applica	tion: NEW OPERATING LICENCE	8)	Operating Licence Number: NOTAVAILABLE		
9)	Vehicle Type: N		10)	1 X 15 (SEATED) + 0 (STANDING)		
11)	Region: UGU-O					
12.1	2206E02206EZ0055165 - 4 PORT EDWARD / XOLO / GCILIMA ROUTE PORT EDWARD TAXI RANK TOWARDS XOLO ROUTE TRIBAL AREA, PORT EDWARD / IZINGOLWENI TAR ROAD, TURN RIGHT PENDUKA TOWARDS GCILIMA AND TOWARDS MARGATE TAXI RANK PROCEED WITH GRAVEL ROAD -PENDUKA MANZAMHLOPHE GRAVEL ROAD PROCEED PASS JABULANI STORE D1095 GRAVEL XOLO SERVICE GRAVEL ROAD PROCEED ALONG TOWARDS GDILIMA, KWAMKHIZA STORE - DROP OFF AND PICK UP TURN LEFT TO D1092 NKONENI, TURN AROUND AT NKONENI / TUTUKA TAXI RANK, TURN RIGHT - OKHUSHWINI GRAVEL ROAD - THOKOTHE ROAD - SERVICE ROAD, DELIHLAZO TAXI RANK, TURN AROUND SAME ROUTE BACK.					
12.2	FROM GCILIMA D203- BHOKOD TURN LEFT R61	SA, STOP AT MHLABULUNGILE SCHOOL, THANE TOWARDS MARGATE, TURN LEFT AT RAMSGAT	MBAMBI HIGH SCHO OKUHLE STORE/SH	OL PICK UP DROP OFF MQADI STOPPING ZONE, TURN RIGHT XKA STORE DROP OFF AND PICK UP, PROCEED ALONG D203, RIGHT AT ALFORD AVENUE, TURN LEFT IN MARINE DRIVE, TURN		
12.3		TAXI RANK, RETURN SAME BACK TO GCILIMA. 0194265 - 8.GCILIMA ROUTE TO MARGATE.				
	STOPPING ZON PROCEED ALO	E TURN RIGHT D203 BHOKODISA, STOP AT MHL	ABULUNGILE SCHOO	INI MBAMBI HIGH SCHOOL PICK UP AND DROP OFF, MQADI DL, THANDOKUHLE / SHAKA STORE DROP OFF AND PICK UP, MSGATE TURN OFF, TURN LEFT IN MARINE DRIVE, TURN RIGHT		
12.4	2206EV2206EZ0	0055166 - GCILIMA TO MARGATE				
	ZONE, TURN RI D203, TURN LEF	GHT D203 - BHODISA, STOP AT MHLABULUNGILE	E SCHOOL, THANDON MSGATE TURN OFF,	/IBAMBI HIGH SCHOOL PICK UP AND DROP OFF, MQADI STOPPING (UHLE / SHAKA STORE DROP OFF AND PICK UP PROCEED ALONG FURN RIGHT AT ALFORD AVENUE, TURN LEFT IN MARINE DRIVE,		
12.5	2206EV2206EZ0	0194264 - MVUTSHINI TO MARGATE.				
	FROM MVUTSHINI STAR POINTS TAXI RANK, PROCEED WITH GRAVEL ROAD TO MANKUNTSHANE PICK UP AT MBHELE BUS STOP, TURN RIGHT TO D1091 AT BANGUNI STORE PICK UP BANGUNI STORE, PROCEED THEN TURN LEFT INTO GRAVEL ROAD OATLANDS TOWARDS GAMALAKHE, TURN RIGHT INTO FASCADALE ROAD TO RAMSGATE PICK UP AND DROP OFF RAMSGATE TURN LEFT WITH R620 TO MARGATE-PROCEED WITH MARINE DRIVE TURN RIGHT TO MARGATE TAXI RANK, SAME ROUTE BACK TO MVUTSHINI.					
12.6	FROM MARGAT SOUTHBROOM, AT GCILIMA PH	TURN RIGHT INTO BUSHY VALE NO.1 PROCEED ATHWA HIGH SCHOOL, TURN ON THE R102MARI KE RAMSGATE TURN OFF ON TOLL ROAD, TURN	ON GRAVEL ROAD NA BEACH. PICK ANI	61 TOWARDS RAMSGATE, USE OLD RAMSGATE ROAD - ROAD AT COME OUT AT BUSHY VALE NO.3 D337 - MARINA BEACH, PICK UP D DROP OFF ZONE AT SOUTHBROOM, TURN LEFT ON THE R102 TO AVENUE, TURN LEFT IN R61 MARINE DRIVE TURN RIGHT INTO		
12.7	2206EZ22067A0	0055168 - MVUSHINI TO MARGATE				
	GRAVEL ROAD INTO GRAVEL F STOP AT MBHE	- OATSLANDS - TOWARDS GAMALAKHE, TURN F OAD, PICK UP AND DROP OFF AT THE STAR PO	RIGHT INTO D1097,TL INTS RANK, MVUTSH	NE DRIVE ,TURN RIGHT INTO FASCADALE ROAD TURN RIGHT INTO IRN LEFT INTO D1091 AT BUNGANI STORE PROCEED STRAIGHT INI STOP - OFF AND PICK UP, WILTON ROAD - PROCEED LEFT IANE ROAD GRAVEL ,TURN AROUND AT MANKUTSHANE RANK		
12.8	2206FG21008S1	0055171 - PORT EDWARD TO PORT SHEPSTONE	-			
	DRIVE - GOLDE SEA PROCEED WITH MARINE D MCDONALDS FA	N MOON, DROP OFF IN MARINE DRIVE - UVONG MARINE DRIVE R61 TOWARDS SHELLY BEACH, 3 IRIVE, STOP AND PICK UP IN MARINE DRIVE (OL RM, STOP AND DROP OFF AT PORT SHEPSTON , TURN LEFT IN BAZELY ROAD, TURN LEFT IN CC	O BUS STOP UVONG STOP AT ABRIE SPIE D DRIVE-IN), PROCE IE TECHNIKON PROC ONNER STREET, TUR	IVE TOWARDS SHELLEY BEACH, MANABA PICK UP ON MARINE O - MARINE DRIVE PICK UP AND DROP OFF AT ST. MICHAEL-ON- S MARINE DRIVE AT PICK UP AND DROP OFF ZONE PROCEED ED WITH MARINE DRIVE-PICK UP AND DROP OFF AT OLD XEED WITH THE R61 - TURN RIGHT AT QUARRY ROAD N RIGHT IN MCARTHUR STREET, TURN RIGHT IN DENNIS O PORT SHEPSTONE TAXI RANK SAME ROUTE BACK.		
12.9	FROM PORT ED PICK UP AND D DROP OFF MAF ALFORD ROAD STOP, PROCEE AT ST MICHAEL DONALDS FARR LEFT IN BAZLEY RYDER STREET	ROP OFF AT MUNSTER, PROCEED TO TRAFALG, INA BEACH PROCEED TOWARDS SOUTHBROOM AND TURN RIGHT WITH ALFORD TO R620, PROC D WITH MARINE DRIVE UVONGO PICK UP AND I S, PROCEED TO SHELLY BEACH STOP AT ABRI I STOP AND DROP OFF PORT SHEPSTONE TECI I ROAD TURN LEFT INTO CORNNER ROAD TURN	AT THE ROBOT TUR AR PICK UP AND DRA M BUS STOP PICK UP EED WITH R620 MAF DROP OFF UVONGO SPIES PICK UP AND HNIKON PROCEED W I RIGHT IN MC ARTHI	N LEFT TO R61 AND PROCEED WITH R61 TOWARDS MUNSTER POF AND PROCEED TOWARDS SAN LAMEER PICK UP AND AND DROP. PROCEED STRAIGHT WITH R61, TURN LEFT TO RINE DRIVE TO MANABA PICK UP AND DROP OFF AT MANABA BUS BUS STOP, PROCEED TO ST MICHAELS PICK UP AND DROP OFF PROCEED WITH MARINE DRIVE TOWARDS MC ITH R61TURN RIGHT AT QUARRY ROAD INTERSECTION TURN JR STREET TURN RIGHT IN DENNIS SHEPSTONE TURN LEFT IN ME ROUTE BACK TO PORT EDWARD.(CHANGE OF STARTING		

transport GAZETTE Department: LGKZNG10-2023-JUN Transport **REGION: ALL** Province of KwaZulu-Natal 12.10 2206FG2206EZ00055162 - MARGATE TO PORT EDWARD FROM MARGATE TAXI RANK TURN LEFT TO MARINE DRIVE, PICK UP AT VILLA DEL SOL, TURN RIGHT ALFORD AVENUE 61 - TURN LEFT R61 TOLL ROAD, PROCEED WITH TOLL THROUGH SOUTHBHROOM, PICK UP AND DROP OFF SOUTHBROOM, PROCEED ALONG R620 TOWARDS PORT EDWARD, PICK UP AND DROPOFF AT SAN LAMEER, PROCEED ON THE R620 TOWARDS TRAFALGAR, PICK AND DROP OFF AT TRAFALGAR PROCEED ON THE R620 TOWARDS MUNSTER, PICK UP AND DROP OFF AT MUNSTER, PROCEED ON THE R620 PICK UP AND DROP OFF AT IZINGOLWENI TURN OFF, PROCEED R620 TOWARDS PORT EDWARDS SAME ROUTE BACK TO MARGATE. 2206FG2206FK00055163 - 2. PORT EDWARD /IZINGOLWENI/BRAEMER/MARGATE ROUTE. 12.11 FROM BRAEMAR ROAD, IZINGOLWENI, PORT EDWARD, TURN LEFT INTO BRAEMAR ROAD, PROCEED ALONG BRAEMAR ROAD TOWARDS IZINGOLWENI, TURN RIGHT - GRAVEL ROAD BRAEMAR/ NZIMANDE ROAD, ENKONENI STORE-DROP OFF AND PICK UP, PROCEED ALONG GRAVEL ROAD- ENKOMENI TOWARDS NZIMANDE, PROCEED ALONG PASS ENTABENI SCHOOL, PROCEED SOMBISI STORE, TURN LEFT D861 TO WOZA PROCEED TO BAMBULA TAXI RANK TONGAAT ROAD TOWARDS PORT EDWARD PROCEED PAST TONGASI SCHOOL, TONGASI TAXI RANK,BALUNA ROAD TURN RIGHT TOWARDS PORT EDWARD TAXI RANK SAME ROUTE BACK. 2206FG20065164 - PORT EDWARD TO WOZA FROM PORT EDWARD TAXI RANK TURN RIGHT INTO MAIN ROAD ROBOTS PROCEED R61 TOLL TOWARDS MARGATE, PROCEED R61 PAST PALM BEACH, TURN LEFT TOWARDS IZINGOLWENI, NZIMAKWE ROAD - TAR ROAD PROCEED TO THE OLD MUNSTER ROAD – MUNSTER SHOPPING CENTRE, TURN RIGHT INTO IZINGOLWENI GRAVEL ROAD PASS ERICO STORE, PICK UP AND DROP OF AT GATE STORE, TONGASI ROAD D1097,TURN RIGHT D0861 - WOZA ROAD PROCEED STRAIGHT ALONG WOZA ROAD, TURN LEFT TO PORT EDWARD TAXI RANK. 12.12 12.13 2206FG2206LS10055170 - 8. LAMONT ROUTE - MARGATE. FROM MANKUTSHANE RANK, TURN RIGHT GRAVEL ROAD D1091, STOP MONDE HIGH SCHOOL PROCEED ALONG D1091 GRAVEL ROAD, DLAMINI STOP PICK AND DROP OFF,MTHOMBOTHI SCHOOL STOPPING ZONE PROCEED ALONG TO LUDIMOLA CLINIC – PICK AND DROP OFF ZONE, LAMONG BIG STOP -S TOP OFF AND PICK UP - DIP TANK, TURN OFF TO SERVICE ROAD NOMWEMBALA, TURN RIGHT TOWARDS SUNDUZA ROAD PROCEED STRJIGHT WITH DINGSTONE GRAVEL ROAD, TURN AROUND AT SUNDUZA TAXI RANK USE THE SAME ROUTE BACK TO MARGATE TAXI RANK AND RETURN. 12.14 2206FG220BGG00194259 - PORT EDWARD TO WOZA / NZIMAKWE ROUTE. FROM PORT EDWARD TAXI RANK TURN RIGHT INTO MAIN ROAD ROBOT, PROCEED R61 TOLL TOWARDS MARGATE , PROCEED R61 PALM BEACH, TURN LEFT TOWARDS IZINGOLWENI. NZIMAKWE ROAD ---TARR ROAD, PROCEED TO MUNSTER ROAD ?MUNSTER SHOPPING CENTRE, TURN RIGHT INTO IZINGOLWENI GRAVEL ROAD PASS JERICHO STORE PICK UP AND DROP OFF AT GATE STORE, THONGASI ROAD D1097, TURN RIGHT D0861-WOZA ROAD, PROCEED STRAIGHT ALONG WOZA ROADD, TURN LEFT TO PORT EDWARD TAXI RANK. 12.15 2206FG220BGG00194260 - PORT EDWARD - XOLO/ GCILIMA ROUTE FROM PORT EDWARD / XOLO/ GCILIMA ROUTEPORT EDWARD TAXI RANK TOWARDS XOLO ROUTE TRIBAL AREA, PORT EDWARD/ IZINGOLWENI TARR ROAD, TURN RIGHT PENDUKA TOWARDS GCILIMA AND MARGATE TAXI RANK, PROCEED WITH GRAVEL ROAD --- PENDUKA MANZAMHLOPHE GRAVEL ROAD, PROCEED PASS JABULANI STORE D1095 GRAVEL XOLO SERVICE GRAVEL ROAD, PROCEED ALONG TOWARDS GCILIMA, KWA MKHIZE STORE ? DROP OFF AND PICK UP, TURN LEFT TO D1092 NKOTHANENI, TURN AROUND AT NKOTHANEN/THUTHUKA TAXI RANK, TURN RIGHT OKHUSHWINI GRAVEL ROAD, THOKOTHE ROAD SERVICE DELIHLAZO TAXI RANK, TURN AROUND SAME BACK. 12.16 220BGG2206EZ00194262 - PORT EDWARD TO MARGATE. FROM PORT EDWARD TAXI RANK TURN RIGHT TO THE ROBOT, AT THE ROBOT TURN LEFT TO R61 AND PROCEED WITH R61 TOWARDS MUNSTER PICK UP AND DROP OFF AT MUNSTER, PROCEED TO TRAFALGAR PICK UP AND DROP OFF AND PROCEED TOWARDS SAN LAMEER PICK UP AND DROP OFF MARINA BEACH PROCEED TOWARDS SOUTHBROOM BUS STOP PICK UP AND DROP OFF, PROCEED STRAIGHT WITH R61, TURN LEFT TO ALFORD ROAD AND TURN RIGHT WITH ALFORD TO R620, PROCEED WITH R620 TO EMOYENI TAXI RANK, SAME ROUTE BACK TO THE RANK. 12.17 220BGG2206FG00194258 - PORT EDWARD / BRAEMAR/IZINGOLWENI/ MARGATE ROUTE STARTING POINT – BREAMER ROAD, IZINGOLWENI, PORT EDWARD TURN LEFT INTO BREAMER ROAD. PROCEED ALONG BREAMER ROAD TOWARDS IZINGOLWENI, TURN RIGHT- GRAVEL ROAD BREAMER /NZIMAKWE ROAD, ENKONENI STORE- DROP OFF AND PICK UP, PROCEED ALONG GRAVEL ROAD – ENKONENI TOWARDS NZIMAKWE, PROCEED ALONG, PASS ENTABENI SCHOOL, PROCEED SOMPISI STORE, TURN LEFT D861 TO WOZA, PROCEED TO BHAMBULA TAXI RANK, THONGASI ROAD TOWARDS PORT EDWARD, PROCEED PASS THONGASI SCHOOL, THONGASI TAXI RANK, BALULA ROAD, TURN RIGHT TOWARDS PORT EDWARD TAXI RANK, SAME ROUTINE BACK. 12.18 220BGY2206EZ00194266 - .LAMONT ROUTE- MARGATE . FROM MANKUNTSHANE RANK, TURN RIGHT GRAVEL ROAD D1091, STOP MLONDE HIGH SCHOOL, PROCEED ALONG D1091 GRAVEL ROAD, DLAMINI STOP PICK UP AND DROP OFF, MTHOMBOTHI SCHOOL STOPPING ZONE, PROCEED ALONG TO LUDIMALA CLINIC --- PICK UP AND DROP OFF ZONE, LAMONT BIG STOP ? DROP OFF AND PICK UP ? DIP TANK, TURN OFF TO SERVICE ROAD NGWEMABALA, TURN TOWARDS SUNDUZA TAXI RANK. USE THE SAME ROUTE BACK TO MARGATE TAXI RANK AND RETURN.

		transport			
	KS	Department:			
		Transport			
ANGOLIKANS S	1.512	Province of KwaZulu-Natal			REGION: ALL
Applica	tion Nun	nber: APP0154432		2)	Gazette Number: LGKZNG10-2023-JUN
ID NO. 1	988/009	ER KALOO AND SONS AMEER KALOO AN 361/23 IT AVAILABLE	ND SONS	4)	Applicant Address: P.O. BOX 19 VERULAM
		Holder: NOT APPLICABLE		6)	4340 Existing Licence Holder Address: NOT APPLICABLE
Type of	applicat	ion: NEW OPERATING LICENCE		8)	Operating Licence Number: 1261225
	Type: B			10)	1 X 36+ (SEATED) + 0 (STANDING)
Region:	ETHEK\	VENI AND ILEMBE			
ALONG TURN F ALONG LEO BC STREE WAYIN ALBER NORTH TOTAL ROUTE PASSE ROAD 1 ROUTE PASSE CHUBB ROAD 1 ROUTE PASSE CHUBB	I COTTON RIGHT ALL: FROAD 2 YND HIGH T, CONTII TO SOLD DISTANC SCHEDU NGERS A KKALOO'S SCHEDU NGERS A VIA BALDI SCHEDU NGERS A SCHEDU NGERS A SCHEDU NGERS A SCHEDU NGERS A SCHEDU	WOOD DRIVE TO JUNCTION WITH MADRONA ONG COTTONWOOD DRIVE TO JUNCTION WIT AND PROCEED INTO AND ALONG ROAD 94 TC WAY, CONTINUE ALONG LEO BOYD HIGHWAY VUE ALONG STANGER STREET INTO ALONG F ERS WAY BUS RANK AND RETURN FROM BU' INTO AND ALONG OLD FORT ROAD, CONTIN E WAY INTO AND ALONG LEO BOYD HIGHWA E: 37 KILOMETERS. LE: ND THEIR PERSONAL EFFECTS: STORE TO VERULAM BUS RANK, VIA HARIPA SE, VERULAM STATION AND RETURN ALL VIA LE: ND THEIR EPRSONAL EFFECTS FROM VERUL EO'S HOUSE, AMOUTI BUS STOP AND RETUR LE: ND THEIR EPRSONAL EFFECTS FROM GUMEI VGE, BALDOE'S HOUSE, VERULAM. LE:	DRIVE, TURN F ITH ROAD 93, TU ITH ROAD 93, TU ITH ROAD 93, TU PRINCE ALTREI S RANK ALONG UE ALONG OLE Y AND CONTINI RSADH'S STOF INANDA ROAD. AM BUS RANK N. DE'S STORE TC	RIGHT A RN RIG TH ROA DNG NO D STREE SOLDIE D FORT I JE AS P RE, PAR TO AME	HASE 3, VERULAM MAGISTERIAL DISTRICT OF INANDA PROCEED LONG MADRONA DRIVE TO JUNCTION WITH COTTONWOOD DRIVE HT ALONG ROAD 93 TO JUNCTION WITH ROAD 2, TURN RIGHT D M4 (398) PROCEED SOUTH ON ROAD M4 (398) INTO AND ALONG RTHERN FREEWAY, CONITNUE INTO AND ALONG STANGER ET, RIGHT ALONG ORDNANCE ROADLEFT INTO SOLDIERS IRS WAYINTO AND ALONG FIELD STREET, CONITNUE ALONG ROAD INTO AND ALONG STANGER STREET INTO AND ALONG ER FORWARD JOURNEY. JK'S STORE, K.P NAICKER'S STORE, CHUBBY'S GARAGE, ERKALOO'S STORE ALONG NORTHCOAST ROAD AND INANDA AM BUS RANK VIA PUCKREE'S STORE, K.P NAICKERS STORE, HUNU'S STORE, ALONG NORTH COAST ROAD AND INANDA ROAD
ROUTE PASSE FORWA FROM Y ROAD,	SCHEDU NGERS A ARD JOUF VERULAM TANAGEF	ILE: ND THEIR PERSONAL EFFECTS BETWEEN VE RNEY: I BUS RANK PROCEED VIA IRELAND STREET, R WAY (UMHLANGA ROCKS TERMINUS) LAGO	ROAD 79, ROAI ON DRIVE, OCE	D MR29 AN WA	VIA UMHLANGA ROCKS ALONG THE FOLLOWING ROUTE: NATIONAL HIGHWAY (N2) MAIN ROAD 398 (R627), LIGHTHOUSE F, RIDGE ROAD, LOIGHTHOUSE ROAD, ACROSS NATIONLA ROAD ISION DRIVE, TURN LEFT INTO WILLIAM CAMBELL DRIVE AND
PROCE RETUR FROM I ACROS (R627) STREE SUBJE	ED ALON IN JOURN LA LUCIA IS NATIOI AND PRO T. CT TO TH	G THIS ROAD TO THE TERMINUS AT LA LUCIA EY: MALL TERMINUS TO VERULAM BUS RANK VIA VAL HIGHWAY (N2) SPUR INTO UMHLANGA RO CEED ALONG MAIN ROAD 398 (R627) NATION. E RESTRICTIONS THAT ON THE FORWARD TF	A MALL. A WILLIAM CAM DCKS VIA ROUT AL HIGHWAY (N RIPS BETWEEN	PBELL [ E MEN] I2) ROA VERUL	DRIVE, ADDISON DRIVE, UMHLANGA ROCKS DRIVE (ROAD 92) IONED IN FORWARD JOURNEY, RETURN TO MAIN ROAD 398 D MR96 ROAD 79 AND IRELAND STREET TO TERMINUS IN IRELAND AM AND LA LUCIA MALL NO PASSENGERS BE SET DOWN
MALL A PASSE	ND VERU	ILAM NO PASSENGERS SHALL BE PICKED UP ND THEIR EPRSONAL EFFECTS: FROM EKUP	BETWEEN THE	SAID R	D ROAD R627 AND ON THE RETURN TRIPS BETWEEN LA LUCIA ESTRICTION POINT AND VERULAM. VERUALM BUS RANK AND RETURN.
FROM I INAND/ LEFT IN RANK / SUBJE PERSO AREA V SUBJE ONE OI (I) A WE (II) A F (IV) A S	EKUPHAK A POLICE NTO IRELI AND RETU CT TO TH E STATIOI NS WHO WITH A RA CT TO TH R MORE ( EDDING JNERAL JNERAL SPORT ME	AMENI STORE SITUATED ON ROAD 93, 3.5 KII STATION, TAFULENI, WYLD MEMORIAL SCHO NND STREET ALONG IRELAND STREET CROS IRN TO EKUPHAKAMENI STORE AS ON THE F E CONDITOON THAT ON THE FORWARD TRIP V AND ON THE RETURN TRIP TO EKUPHAKAM HAVE ORGANISED THEMSELVES INTO A GRO ADIUS OF 160KM (ONE HUNDRED AND SIXTY F E EXPLICIT CONDITION THAT THE CONVEYAM	IOL, PARUKS S' S OVER TODD S ORWARD JOUF S TO VERULAM IENI STORE NO JUP AND THEIR KILOMETERS) F ICE OF SUCH A E RETURN JOU	TORE, C STREET NEY. I NO PA: PASSE PERSC ROM VE GROUI RNEY A	P OF PERSONS MAY ONLY BE UNDERTAKEN IF THE SAME GROUP S A PARTY FOR THE EXCLUSIVE MUTUAL PURPOSE TO ATTEND
PERSO	NS AND	THEIR PERSONAL EFFECTS: E PARK PHASE 3, TRENANCE PARK PHASE 1			HIP VERULAM TO SOLDIERS WAY BUS RANK IN DURBAN.
FROM I PROCE COTTO LINK R AND W MAPLE ALONG ALONG LEFT IN ROSEM	BUS STOI ED ALON NWOOOL OAD TO T EST TO J DRIVE TI MR93 TU BRIDGEI NTO OLEA MARY DRI	POPPOSITE HOUSE NUMBER 13, COTTONWCG G COTTONWOOD DRIVE TO JUNCTION WITH J DRIVE, TURN RIGHT INTO COTTONWOOD DI RENANCE PARK DRIVE, TURN RIGHT INTO M JUNCTION WITH MARULA CIRCLE THEN TURN JRN LEFT INTO TRENANCE DRIVE, MOUNT FINR RIGHT INTO JACARANDA DRIVE (MOUNT FORD DRIVE TURN LEFT INTO KATZKOP DRIV INDER ROAD TURN RIGHT INTO JACARANDA VE TURN RIGHT INTO FAIRVIEW ROAD, ALON.	MADRONA DRI' RIVE, ALONG C ARULA CIRCLE, RIGHT INTIO M. ANANCE DRIVE VIEW TOWNSH E, ALONG KATZ DRIVE CROSS G FAIRVIEW RC	VE, TUR OTTON ALONG ARULA E TURN IP). ALC ZKOP DF OVER M OVER M	PARK PHASE 3, VERULAM, MAGISTERIAL DISTRICT OF INANDA, N RIGHT ALONG MADRONA DRIVE TO JUNCTION WITH WOOD DRIVE TURN RIGHT INTO LINK ROAD, PROCEED ALONG MARULA CIRCLE PROCEED SOUTH THEN EAST AND THEN NORTI CIRCLE ALONG MARULA CIRCLE TURN INTO MAPLE DRIVE ALONG RIGHT INTO ROAD 16, ALONG ROAD 16 TURN RIGHT INTO MR93 NG JACARANDA DRIVE TURN LEFT INTO BRIDGEFORD DRIVE, RIVE TURN LEFT INTO AMORA DRIVE, ALONG AMORA DRIVE TURN R93 INTO ROSEMARY DRIVE (BINDAHAVEN TOWNSHIP) ALONG NG RIGHT INTO TODD STREET, ALONG TODD STREET TURN RIGHT G R79 (OLD NORTH COAST ROAD) TURN RIGHT INTO KISSON





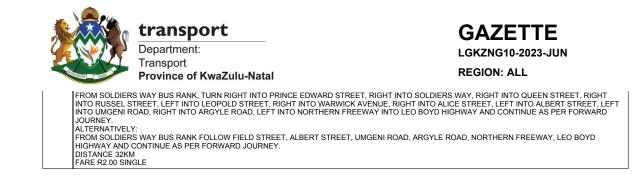
	transport		GAZETTE
	Department: Transport Brasings of Kusztele Notel		LGKZNG10-2023-JUN REGION: ALL
Solit	Province of KwaZulu-Natal		
		2) 4)	Gazette Number: LGKZNG10-2023-JUN Applicant Address: P.O. BOX 19 VERULAM
Existing Licenc ID NO. NOT API	e Holder: NOT APPLICABLE PLICABLE	6)	4340 Existing Licence Holder Address: NOT APPLICABLE
	tion: NEW OPERATING LICENCE	8)	Operating Licence Number: 1277246
Vehicle Type: B Region: ETHEK	WENI AND ILEMBE	10)	1 X 36+ (SEATED) + 0 (STANDING)
PASSENGERS, FROM BUS STC SOLIDERSWAY FROM BUS STC SOLIDERSWAY FROM BUS STC ALONG COTTOI TURN RIGHT AL ALONG ROAD 2 LEO BOYD HIG STREET, CONT WAYINTO SOLL ALBERT STREE NORTHERN FRI TOTAL DISTANC ROUTE SCHEDI PASSENGERS / AMEERKALOO BALDEO'S HOU ROUTE SCHEDI PASSENGERS / CHUBBY'S GAR ROUTE SCHEDI PASSENGERS / CHUBBY'S GAR ROUTE SCHEDI PASSENGERS / FORWARD JOU FROM VERULAI ROAD, TANAGE 92) PROCEED ALOI RETURN JOURE STREET. SUBJECT TO TH BETWEEN VERI MALL AND VERI FROM LA LUCIA ACROSS NATIO (ROZT) AND PROC STREET. SUBJECT TO TH DETWEEN VERI MALL AND VERI FROM EKUPHAL INANDA POLICE LEFT INTO RELI RANK AND PERSONS WHO AREAWITH A R SUBJECT TO TH POLICE STATIO (II) A FULGRIAU (III) A SEIGNS UN ONE OR MORE (I) A WEDDING (III) A FULGRIAU (III) A SEIGNS UN ONE OR MORE (I) A WEDDING (III) A FULGRIAU (III) A SEIGNS UN ONE OR MORE (I) A WEDDING (III) A FULGRIAU (III) A SEIGNS UN ONE OR MORE (III) A SEIGNS UN ONE OR MORE (IIII) A SEIGNS UN ONE OR MORE (IIII) A SEIGNS UN ONE OR MORE (IIIII) A SEIGNS UN ONE OR MORE (IIIIIII) A SEIGNS UN ONE OR MORE (IIIIIIIIIIIIIIIIIIIIIIIIIIIIIIIIIIII	BUS RANK DURBAN (MAGISTERIAL DISTRICT OF DURBAN) POPPOSITE HOUSE 131, COTTONWOOD DRIVE, TRENANC WWOOD DRIVE TO JUNCTION WITH MADRONA DRIVE, TURN ONG COTTONWOOD DRIVE TO JUNCTION WITH ROAD 93, 1 AND PROCEED INTO AND ALONG ROAD 94 TO JUNCTION V WAY, CONTINUE ALONG LEO BOYD HIGHWAY INTO AND A INUE ALONG STANGER STREET INTO ALONG PRINCE ALFR DIERS WAY BUS RANK AND RETURN FROM BUS RANK ALON T INTO AND ALONG OLD FORT ROAD, CONTINUE ALONG OI ZE WAY INTO AND ALONG LEO BOYD HIGHWAY AND CONTI DE: WAY INTO AND ALONG LEO BOYD HIGHWAY AND CONTI DE: WAY INTO AND ALONG LEO BOYD HIGHWAY AND CONTI DE: WAY INTO AND ALONG LEO BOYD HIGHWAY AND CONTI DE: WAY INTO AND ALONG LEO BOYD HIGHWAY AND CONTI DE: WAY INTO AND ALONG LEO BOYD HIGHWAY AND CONTI DE: WAY INTO AND ALONG LEO BOYD HIGHWAY AND CONTI DE: WAY INTO AND ALONG LEO BOYD HIGHWAY AND CONTI DE: WAY INTO AND ALONG LEO BOYD HIGHWAY AND CONTI DE: WAY INTO AND ALONG LEO BOYD HIGHWAY AND CONTI DE: WAY INTO AND ALONG LEO BOYD HIGHWAY AND CONTI DE: WAY INTO AND RETURN. JLE: ND THEIR PERSONAL EFFECTS FROM VERULAM BUS RAN HOUSE, AMOUTI BUS STOP AND RETURN. JLE: ND THEIR PERSONAL EFFECTS: FROM VERULAM BUS RAN HOUSE, AMOUTI BUS STOP AND RETURN. JLE: ND THEIR PERSONAL EFFECTS BETWEEN VERULAM AND I RNEY: ND THEIR PERSONAL EFFECTS: FROM VERULAM MALL AND Y (UMHLANGA ROCKS TERMINUS) LAGOON DRIVE; OL (CROSS ROAD 94 AND TURN LEFT INTO ADDISON DRIVE; OL (CROSS ROAD 94 AND TURN LEFT INTO ADDISON DRIVE; OL (CROSS ROAD 94 AND TURN LEFT INTO ADDISON DRIVE; OL OCEED ALONG MAIN ROAD 398 (R627) NATIONAL HIGHWAY 4E RESTRICTIONS THAT ON THE FORWARD TRIPS BETWEEN JLAM NO PASSENGERS SHALL BE PICKED UP BETWEEN TI ND THEIR EPRSONAL EFFECTS: FROM EKUPHAKAMENI STORE N AND THE INTERSECTION OF THE NATIONAL HIGHWAY ULAM NO PASSENGERS SHALL BE PICKED UP BETWEEN TH MOTHEIN TORE SITUATED ON ROAD 93, 3.5 KILOME	AND RET AND RET PARK F I RIGHT # I R	HASE 3, VERULAM MAGISTERIAL DISTRICT OF INANDA PROCEED LONG MADRONA DRIVE TO JUNCTION WITH ROAD 2, TURN RIGHT HALONG ROAD 93 TO JUNCTION WITH ROAD 2, TURN RIGHT D M4 (398) PROCEED SOUTH ON ROAD M4 (398) INTO AND ALONG RTHERN FREEWAY, CONITNUE INTO AND ALONG STANGER ET, RIGHT ALONG ORDNANCE ROADLEFT INTO SOLDIERS ERS WAYINTO AND ALONG STANGER STREET INTO AND ALONG RES WAYINTO AND ALONG STANGER STREET INTO AND ALONG RES WAYINTO AND ALONG STANGER STREET INTO AND ALONG REF FORWARD JOURNEY. UK'S STORE, K.P NAICKER'S STORE, CHUBBY'S GARAGE, EERKALOO'S STORE ALONG NORTHCOAST ROAD AND INANDA AM BUS RANK VIA PUCKREE'S STORE, K.P NAICKERS STORE, HUNU'S STORE, ALONG NORTH COAST ROAD AND INANDA ROAD VIA UMHLANGA ROCKS ALONG THE FOLLOWING ROUTE: , NATIONAL HIGHWAY (N2) MAIN ROAD 398 (R627), LIGHTHOUSE Y, RIDGE ROAD, LOIGHTHOUSE ROAD, ACROSS NATIONLA ROAD DISION DRIVE, TURN LEFT INTO WILLIAM CAMBELL DRIVE AND DRIVE, ADDISON DRIVE, UMHLANGA ROCKS DRIVE (ROAD 92) ITONED IN FORWARD JOURNEY, RETURN TO MAIN ROAD 398 D MR96 ROAD 79 AND IRELAND STREET TO TERMINUS IN IRELAND AM AND LA LUCIA MALL NO PASSENGERS BE SET DOWN D ROAD R627 AND ON THE RETURN TRIPS BETWEEN LA LUCIA LESTRICTION POINT AND VERULAM. VERUALM BUS RANK AND RETURN. DA POLICE STATION PROCEED NORTH EAST ALONG R93, PASSING HUBBY'S GARAGE, CROSS OVER R102 (ROAD 2/1) THEN TURN 'AND CONTINUE ALONG IRELAND STREET INTO VERULAM BUS SSENGERS BE SET DOWN AT OR BEFORE REACHING INANDA NEGERS MAN AND RETURN. POF PE

transport GAZETTE Department: LGKZNG10-2023-JUN Transport **REGION: ALL** Province of KwaZulu-Natal ROAD TO JUNCTION WITH R102 WITH R102 OR ROAD 2/1, TURN INTO R102 (2/1) LEFT NAD PROCEED SOUTH ON M4 (398) INTO AND ALONG LEO HIGHWAY INTIO AND ALONG NORTHERN FREEWAY THEN LEFT INTO SLIPWAY TO JUNCTION WITH ATHLONE DRIVE TURN RIGHT INTO ATHLONE DRIVE, ALONG ATHLONE DRIVE LEFT INTO NMR AVENUE, ALONG NMR AVENUE TURN RIGHT INTO WALTER GILBERT ROAD, ALONG WLATER GILBERT ROAD TURN INTO UMGENI ROAD, ALONG UMGENI ROAD THEN INTO BEATRICE STREET, CROSS STREET, GREY STREET THEN INTO ALLCE STREET INTO AND ALONG UMGENI ROAD INTO WLATER GILBERT ROAD INTO AND ALONG OMR AVENUE INTO AND ALONG ATHGLONE DRIVE INTO AND ALONG NORTHERN FREEWAY INTO AND ALONG LEO BOYD HIGHWAY AND CONTINUE AS PER FORWARD JOURNEY. NORTHCOAST ROAD INTO UMGENI ROAD ALONG UMGENI ROAD PROCEED INTO SOLDIERS WAY THEN INTO SOLDIERS WAY BUS RANK AND RETURN FROM SOLIDERS WAY BUS RANK INTO AND ALONG FIELD STREET INTI AND ALONG ALBERT STREET INTO AND ALONG UMGENI ROAD INTO AND ALONG ALBERT NTO AND ALONG FIELD STREET INTI AND ALONG ALBERT STREET INTO AND ALONG UMGENI ROAD INTO AND ALONG ALBERT NTO AND ALONG FIELD STREET INTI AND ALONG ALBERT STREET INTO AND ALONG UMGENI ROAD INTO AND ALONG ALBERT STREET INTO AND ALONG FIELD STREET INTI AND ALONG ALBERT ROAD INTO SLIPWAY TO JUNCTION WITH ROAD INTO AND ALONG ALBERT ROAD, TURN RIGHT INTO SLIPWAY TO JUNCTION WITH N2 AND TURN LEFT INTO SLIPWAY TO JUNCTION WITH ROAD 94 AND CONTINUE AS PER FORWARD JOURNEY PROPOSED ADDITIONAL AUTHORITY FIXED SOLED AUTHORITY FROM VERULAM BUS RANK PROCEED TO UMHLANGA ROCKS TERMINUS VIA IRELAND STREET, ROAD 79, ROAD MR96, NATIONAL HIGHWAY N2, ROAD FROM VERULAM BUS RANK PROCEED TO UMHLANGA ROCKS TERMINUS VIA RELAND STREET, ROAD 79, ROAD MR96, NATIONAL HIGHWAY N2, ROAD R627, LIGHTHOUSE ROAD AND TANAGER WAY TO TERMINUS IN TANAGER WAY. PROPOSED ADDITIONAL AUTHORITY ROUTE 1: FROM VERULAM BUS RANK TO UMHLANGA ROCKS VIA OTTAWA, SIBAYA, GATEWAY AND RETURN. FROM VERULAM BUS RANK TURN RIGHT INTO IRELAND STREET ALONG IRELAND STREET PROCEED INTO M27, ALONG M27 TURN RIGHT INTO R79 (OLD NORTH COAST ROAD) TO ARRIVE AT OTTAWA, PICK UP PASSENGERS IN OTTAWA AT BUS STOPS AND CONTINUE ALONG OLD NORTH COAST RANK TO ARRIVE AT JUNCTION R102, PHOENIX HIGHWAY AND M41, TURN LEFT INTO M41, ALONG M41 TURN LEFT INTO N2, NORTH BOUND, ALONG N2 NORTH TURN LEFT INTO SLIPWAY TO SIBAYA DRIVE, ALONG SIBAYA DRIVE ENTER RIGHT INTO SIBAYA CASINO BUS PARKING AREA, PICK UP NAD SET DOWN PASSENGERS TURN AROUND TO ARRIVE AT SIBAYA DRIVE, ALONG SIBAYA DRIVE AT N2 SOUTH BOUND, ALONG N2 SOUTH TURN LEFT INTO SLIPWAY T M41, ALONG M41 TURN LEFT INTO SLIPWAY INTO UMHLANGA ROCKS DRIVE, TURN LEFT INTO M2000, PROCEED TO LIGHT HOSUE ROAD, ROCKS DRIVE ALONG UMHLANGA ROCKS DRIVE AT GATEWAY SET DOWN PASSENGERS AT BUS STOPS AND PROCEED TO LIGHT HOSUE ROAD, ALONG UNCHTHOUSE FORD TURN LEFT INTO M41, ALONG RAY DRIVE AT GATEWAY NET UMHLANGA ROCKS DRIVE AT DANKER DRADK DRADKE PRODED TO LIGHT HOSUE ROAD, ROCKS DRIVE ALONG UMHLANGA ROCKS DRIVE AT GATEWAY SET DOWN PASSENGERS AT BUS STOPS AND PROCEED TO LIGHT HOSUE ROAD, ROCKS DRIVE ALONG VINHLANGA ROCKS DRIVE AT GATEWAY SET DOWN PASSENGERS AT BUS STOPS AND PROCEED TO LIGHT HOSUE ROAD, ROCKS DRIVE ALONG VINHLANGA ROCKS DRIVE AT GATEWAY SET DOWN PASSENGERS AT BUS STOPS AND PROCEED TO LIGHT HOSUE ROAD, ROCKS DRIVE ALONG VINHLANGA ROCKS DRIVE AT GATEWAY SET DOWN PASSENGERS AT BUS STOPS AND PROCEED TO LIGHT HOSUE ROAD, ROCKS DRIVE ALONG VINHLANGA ROCKS DRIVE AT GATEWAY SET DOWN PASSENGERS AT BUS GROCKS DRIVE ANK INTO MAGER WAY, PETIJRD ALONG LIGHTHOUSE ROAD TURN LEFT INTO TANAGER WAY, ALONG TANAGER WAY INTO UMHLANGA ROCKS BUS RANK IN TANAGER WAY, RETURN TO VERULAM BUS RANK VIA TANAGER WAY RIGHT INTO LAGOON DRIVE RIGHT INTO LIGHTHOUSE ROAD AND CONTINUE AS PER FORWARD JOURNEY ROUTE 2: FROM VERULAM BUS RANK TO UMHLANGA ROCKS VIA M27, M4, SIBAYA, GATEWAY AND RETURN ROUTE 2: FROM VERULAM BUS RANK TO UMHLANGA ROCKS VIA M27, M4, SIBAYA, GATEWAY AND RETURN. FROM VERULAM BUS RANK TURN RIGHT INTO IRELAND STREET, ALONG IRELAND SGTREET PROCEED INTO M27, ALONG M27 TURN RIGHT INTO M4, ALONG M4 TURN RIGHT INTO SIBAYA DRIVE, ALONG SIBAYA DRIVE TURN LEFT INTO SIBAYA CASINO BUS PARKING AREA, PICK UP AND SET DOWN PASSENGERS, TURN AROUND TO ARRIVE AT SIBAYA DRIVE, TURN LEFT INTO SIBAYA DRIVE AND ARRIVE AT N2 SOUTH BOUND, ALONG M2 SOUTH TURN LEFT INTO SLIPWAY TO M41, TURN LEFT INTO M41, ALONG M41 TURN LEFT INTO SIBAYA DRIVE AND ARRIVE AT N2 SOUTH BOUND, ALONG M2 SOUTH ROCKS DRIVE AT GATEWAY SET DWON PASSENGERS AT BUS STOP AND PROCEED TO LIGHTHOUSE ROAD ALONG LIGHTHOUSE ROAD TURN LEFT INTO TANAGER WAY, ALONG TANANGER WAY INTO UMHLANGA ROCKS BUS TERMINAL AND RETURN TO VERULAM BUS RANK VIA TANAGER WAY RIGHT INTO LAGOON DRIVE, RIGHT INTO LIGHTHOUSE ROAD AND CONTINUE AS PER FORWARD JOURNEY. CHARTER SERVICE FROM SUB 116 OF FARM INANDA NO.818 TO A PRE-ARRANGED PICK-UP POINT WITHIN THE METROPOLITAN AREA OF ETHEKWINI AND FROM SUCH POINTS TO POINTS WITHIN THE REPUBLIC OF SOUTH AFRICA AND RETURN. PROPOSED ADDITIONAL AUTHORITY EXISTING AUTHORITY PASSENGERS AND THEIR PERSONAL EFFECTS FROM VERULAM BUS RANK TO AMEERR KALOO'S STORE ALONG NORTH COAST ROAD AND INANDA ROAD VIA BALDOES HOUSE AMOUTI BUS STOP AND RETURN EXTENSION FROM AMEER KALOO'S BUS DEPORT AT JUNCTION OF R98 AND D1652, ALONG D1652, TARRED ROAD P100 TO MTHETHEWA'S KRAAL, UMZINYATHI MARKET, ROAD 718 FAYA SOCCER GROUND AT EGUGWINI NYONI SCHOOL QUADI COURT, SEMES STORE AT OGODWENI AREA TO AMEER KALOO'S BUS DEPORT VIA ROAD D1609, D1608, ZM625 AND D1652. ROUTE DESCRIPTION: FROM THE THWAS KRAAL SITUATED SOUTH AND WEST OF UMZINYATHI RIVER AND WEST OF TARRED ROAD P100 PROCEED SOUTH ALONG FROM MTHETHWAS KRAAL SITUATED SOUTH AND WEST OF UMZINYATHI RIVER AND WEST OF TARRED ROAD P100 PROCEED SOUTH ALONG TARRED ROAD P100 AND AT UMZINYATHI MARKET TURN RIGHT INTO ROAD 718, ALONG ROAD 718 TO FAYA SOCCER GROUND NEAR ODLWANIN'S KRAAL AT EGUGWINI, TURN AROUND AND ALONG ROAD 718 TO 9100 TURN RIGHT INTO ROAD P100 ALONG ROAD P100 TURN RIGHT INTO ROAD D1613, ALONG ROAD D1613 TO NYONI SCHOOL, TURN AROUND AND ALONG D1613 TO ROAD P100 HONG ROAD P100 AND ALONG P100 TURN RIGHT INTO ROAD D1613, ALONG ROAD D1613 TO NYONI SCHOOL, TURN AROUND AND ALONG D1613 TO ROAD P100 RIGHT INTO P100 AND ALONG P100 TURN RIGHT INTO D1607 PASSING QADI COURT TURN RIGHT INTO P100 TO SEMES STORE TURN LEFT CROSS OVER BRIDGE INTO D1609 TO JUNCTION WITH D1608 LEFT INTO D1608 ALONG D1608 PROCEED INTO ZM695 TO JUNCTION WITH D1652 TURN RIGHT INTO D1652 TO JUNCTION WITH D1682 TO SEMES STORE TURN RIGHT INTO D1652 TO JUNCTION WITH D1682 TO SEMES STORE TURN RIGHT INTO D1652 TO JUNCTION WITH D1682 TO JUNCTION WITH D1682 TO SEMES STORE TURN RIGHT INTO D1652 TO JUNCTION WITH D1682 TO SEMES STORE TURN RIGHT INTO D1652 TO JUNCTION WITH D1682 TO SEMES STORE TURN RIGHT INTO D1652 TO JUNCTION WITH D1682 TO SEMES STORE TURN RIGHT INTO D1652 TO JUNCTION WITH PICE PROVING SEMESTIC ON TURN RIGHT INTO P100 AND ALONG RES TORE TURN RIGHT INTO D1652 TO JUNCTION WITH PICE PROVING SEMESTICS OF INANDA AND DARD AND THEIR EPRSONAL EFFECTS: FROM POINTS WITHIN THE MAGISTERIAL DISTRICT OF INANDA AND DNDEDWE TO POINTS WITHIN THE REPUBLIC OF SOUTH AFRICA AND RETURN SUBJECT TO THE EXPLICIT CONDITION THAT THE CONVEYANCE OF SUCH GROUO OF PERSONS MAY ONLY BE UNDERTAKEN IF THE SAME GROUP OF PERSONS UNDERTAKE THE FORWARD AND THE RETURN JOURNEY AS A PARTY FOR THE EXCLUSIVE MUTUAL PURPOSE TO ATTEND ONE OR MORE OF THE FOLLOWING OCCASIONS:-MORE OF THE FOLLOWING OCCASIONS:-I. A WEDDING III. A RELIGIOUS GATHERING III. A SPORTS MEETING EITHER AS COMPETITORS OR AS SPECTATORS V. A PICNIC OR ANY OTHER SIMILAR FORM OR ORGANISED AMUSEMENT OR RECREATION. ROUTE SCHEDULE: PASSENGERS AND THEIR PERSONAL EFFECTS FROM NKOSINATHI HIGH SCHOOL WITHIN THE MAGISTERIAL DISTRICT OF NDWEDWE TO UMHLANGA ROCKS VIA LA LUCIA MALL WITHIN THE MAGISTERIAL DISTRICT OF INANDA, ALONG THE FOLLOWING ROUTE FORWARD JOURNEY: DEPART FROM NKOSINATHI HIGH SCHOOL PROCEED NORTH ALONG ZD1608 TO JUNCTION WITH ZM203 LEFT INTO ZM203 THEN PROCEED INTO DEPART FROM NKOSINATHI HIGH SCHOOL PROCEED NORTH ALONG ZD1608 TO JUNCTION WITH ZM203 LEFT INTO ZM203 THEN PROCEED INTO ZM203, ALONG ZM302 TO JUNCTION WITH MR33 TURN RIGHT INTO MR30 LEFT INTO MR30 FROCED INTO WESTHAM DRIVE (PHOENIX) ALONG WESTHAM DRIVE, RICH LINTO HIVE, RIGHT INTO HIVE, RIGHT INTO MR30 LEFT INTO STONEBIDGE DRIVE RIGHT INTO RIGHT INTO TO ADDISON DRIVE, RIGHT INTO MR30 LEFT INTO STONEBIDGE DRIVE RIGHT INTO RIGHT INTO STONEBIDGE DRIVE RIGHT INTO RIGHT INTO STOREBUDGE DRIVE RIGHT INTO RIGHT INTO STOREBUT DRIVE RIGHT INTO ARMSTRONG AVENUE RIGHT INTO STOREBUDGE DRIVE RIGHT INTO STOREBUT LEFT INTO SAGEWOOD WAY RIGHT INTO UNILLANG AROCKS DRIVE LEFT INTO ADDISON DRIVE INTO WILLIAM CAMPBELL DRIVE LEFT INTO ARMSTRONG AVENUE RIGHT INTO FOREST DRIVE (LINK ROAD) LEFT INTO ADDISON DRIVE INTO VILLIAM CAMPBELL DRIVE LEFT INTO ARMSTRONG AVENUE RIGHT INTO FOREST RANK IN TANAGER WAY. RIGHT INTO ADURNEY: RETURN JOURNEY: RETURN JOURNEY: RIGHT RIVE (LINK ROAD) TO ARMSTRONG AVENUE LEFT INTO ARMSTRONG AVENUE RIGHT INTO CAMPBELL DRIVE LEFT INTO ADDISON DRIVE (LINK ROAD) TO ARMSTRONG AVENUE LEFT INTO ARMSTRONG AVENUE RIGHT INTO CAMPBELL DRIVE LEFT INTO ADDISON DRIVE THEN AS PER FORWARD ROUTE IN REVERSE. SUBJECT TO THE RESTRICTION THAT NO PERSONS BE PICKED UP OR SET DOWN WITHIN THE BOUNDARIES OF PHOENIX. PERSONS AND THEIR PERSONAL EFFECTS: FROM VERULAM BUS ROUTE, VERULAM (MAGISTERIAL DISTRICT OF INANDA) TO SOLDIERSWAY BUS RANK, DURBAN) INWARD ROUTE; VERULAM (MAGISTERIAL DISTRICT OF INANDA) TO SOLDIERSWAY BUS RANK, DURBAN) INWARD ROUTE INWARD ROUTE: FROM VERULAM BUS RANK TURN RIGHT INTO IRELAND STREET, ALONG IRELAND STREET TO JUNCTION WITH WICK STREET AND ROAD 93, TURN RIGHT INTO ROAD 93 TO JUNCTION WITH ROAD 2, TURN LEFT INTO ROAD 2 AND PROCEED INTO AND ALONG ROAD 94 TO JUNCTION WITH ROAD M4 (398) PROCEED SOUTH ON M4 (398) INTO AND LAONG M4 (398) INTO AND ALONG LEO BOYD HIGHWAY, CONTINUE ALONG LEO BOYD HIGHWAY INTO AND ALONG NORTHERN FREEWAY, RIGHT INTO ARGYLE ROAD, ALONG ARGYLE ROAD TURN LEFT INTO UMGENI ROAD, PROCEED ALONG UMGENI ROAD TO SOLIDERS WAY, RIGHT INTO ARGYLE ROAD, ALONG ARGYLE ROAD TURN LEFT INTO LOPOLD STREET ALONG LEOPOLD STREET TURN RIGTH INTO WARWICK AVENUE THEN TURN RIGHT INTI ALICE STREET, ALONG ALICE STREET INTO OLD FORT ROAD, ALONG OLD FORT ROAD TURN RIGHT INTO SOLDIERS WAY INTO SOLDIERS WAY BUS RANK. OUTWARD ROUTE:

 Image: strain provided by the strain

K		4		
3		transport		GAZETTE
9		Department: Transport		LGKZNG10-2023-JUN
-	ALL	Province of KwaZulu-Natal		REGION: ALL
1)	Application Nur	nber: APP0154433	2)	Gazette Number: LGKZNG10-2023-JUN
3)	Applicant: AME ID NO. 1988/009 Association: NO		4)	Applicant Address: P.O. BOX 19 VERULAM 4340
5)	Existing Licenc ID NO. NOT APP	e Holder: NOT APPLICABLE PLICABLE	6)	Existing Licence Holder Address: NOT APPLICABLE
7)	Type of applica	tion: NEW OPERATING LICENCE	8)	Operating Licence Number: 1263709
<del>)</del> )	Vehicle Type: B	US	10)	1 X 36+ (SEATED) + 0 (STANDING)
1)	Region: ETHEK	WENI AND ILEMBE		
	ALONG COTTOI TURN RIGHT AL ALONG ROAD 2 LEO BOYD HIG STREET, CONTI WAYINTO SOLD ALBERT STREE NORTHERN FR TOTAL DISTANG ROUTE SCHEDI PASSENGERS A AMEERKALOO'S BALDEO'S HOU ROUTE SCHEDI PASSENGERS A ROAD VIA BALD	IWOOD DRIVE TO JUNCTION WITH MADRONA DRIVE, TUR ONG COTTONWOOD DRIVE TO JUNCTION WITH ROAD 93, AND PROCEED INTO AND ALONG ROAD 94 TO JUNCTION IWAY, CONTINUE ALONG LEO BOYD HIGHWAY INTO AND . NUE ALONG STANGER STREET INTO ALONG PRINCE ALFI IERS WAY BUS RANK AND RETURN FROM BUS RANK ALO T INTO AND ALONG OLD FORT ROAD, CONTINUE ALONG C E WAY INTO AND ALONG LEO BOYD HIGHWAY AND CONT 2E: 37 KILOMETERS. JLE: NND THEIR PERSONAL EFFECTS: S STORE TO VERULAM BUS RANK, VIA HARIPARSADH'S ST SE, VERULAM STATION AND RETURN ALL VIA INANDA RO/ JLE: NND THEIR EPRSONAL EFFECTS FROM VERULAM BUS RAI IEO'S HOUSE, AMOUTI BUS STOP AND RETURN.	N RIGHT A TURN RIG WITH ROA ALONG NC RED STRE NG SOLDI DLD FORT FINUE AS F	2HASE 3, VERULAM MAGISTERIAL DISTRICT OF INANDA PROCEED LONG MADRONA DRIVE TO JUNCTION WITH ROAD 2, TURN RIGHT ALONG ROAD 93 TO JUNCTION WITH ROAD 2, TURN RIGHT AD M4 (398) PROCEED SOUTH ON ROAD M4 (398) INTO AND ALONG WITHERN FREEWAY, CONITNUE INTO AND ALONG STANGER ET, RIGHT ALONG ORDNANCE ROADLEFT INTO SOLDIERS ERS WAYINTO AND ALONG FIELD STREET, CONITNUE ALONG ROAD INTO AND ALONG STANGER STREET INTO AND ALONG PER FORWARD JOURNEY.
	CHUBBY'S GAR ROUTE SCHEDU PASSENGERS A	ND THEIR EPRSONAL EFFECTS FROM GUMEDE'S STORE AGE, BALDOE'S HOUSE, VERULAM. JLE: ND THEIR PERSONAL EFFECTS: FROM VERULAM BUS RA		LAM BUS RANK VIA PUCKREE'S STORE, K.P NAICKERS STORE, HUNU'S STORE, ALONG NORTH COAST ROAD AND INANDA ROAD
	ROUTE SCHEDU PASSENGERS A	AND THEIR PERSONAL EFFECTS BETWEEN VERULAM AND	) LA LUCIA	VIA UMHLANGA ROCKS ALONG THE FOLLOWING ROUTE:
	ROAD, TANAGE 92) PROCEED A	M BUS RANK PROCEED VIA IRELAND STREET, ROAD 79, RU R WAY (UMHLANGA ROCKS TERMINUS) LAGOON DRIVE, C CROSS ROAD 94 AND TURN LEFT INTO ADDISON DRIVE, A VG THIS ROAD TO THE TERMINUS AT LA LUCIA MALL.	DCEAN WA	, NATIONAL HIGHWAY (N2) MAIN ROAD 398 (R627), LIGHTHOUSE Y, RIDGE ROAD, LOIGHTHOUSE ROAD, ACROSS NATIONLA ROAD DISION DRIVE, TURN LEFT INTO WILLIAM CAMBELL DRIVE AND
	FROM LA LUCIA ACROSS NATIO (R627) AND PRO STREET.	MALL TERMINUS TO VERULAM BUS RANK VIA WILLIAM C, NAL HIGHWAY (N2) SPUR INTO UMHLANGA ROCKS VIA RC DCEED ALONG MAIN ROAD 398 (R627) NATIONAL HIGHWAY	OUTE MEN ( (N2) ROA	DRIVE, ADDISON DRIVE, UMHLANGA ROCKS DRIVE (ROAD 92) TIONED IN FORWARD JOURNEY, RETURN TO MAIN ROAD 398 ID MR96 ROAD 79 AND IRELAND STREET TO TERMINUS IN IRELAND
	BETWEEN VERI MALL AND VERI	JLAM NO PASSENGERS SHALL BE PICKED UP BETWEEN 1 AND THEIR EPRSONAL EFFECTS: FROM EKUPHAKAMENI \$	AY (N2) AN THE SAID F	D ROAD R627 AND ON THE RETURN TRIPS BETWEEN LA LUCIA RESTRICTION POINT AND VERULAM.
	FROM EKUPHAI INANDA POLICE LEFT INTO IREL RANK AND RET	KAMENI STORE SITUATED ON ROAD 93, 3.5 KILOMETERS I STATION, TAFULENI, WYLD MEMORIAL SCHOOL, PARUKS AND STREET ALONG IRELAND STREET CROSS OVER TOD URN TO EKUPHAKAMENI STORE AS ON THE FORWARD JC	S STORE, ( D STREET URNEY.	DA POLICE STATION PROCEED NORTH EAST ALONG R93, PASSING CHUBBY'S GARAGE, CROSS OVER R102 (ROAD 2/1) THEN TURN F AND CONTINUE ALONG IRELAND STREET INTO VERULAM BUS SSENGERS BE SET DOWN AT OR BEFORE REACHING INANDA
	PERSONS WHO AREA WITH A R SUBJECT TO TH OF PERSONS U ONE OR MORE (I) A WEDDING (II) A FUNERAL	HAVE ORGANISED THEMSELVES INTO A GROUP AND THI ADIUS OF 160KM (ONE HUNDRED AND SIXTY KILOMETERS E EXPLICIT CONDITION THAT THE CONVEYANCE OF SUC NDERTAKE THE FORWARD JOURNEY AND THE RETURN J OF THE FOLLOWING OCCASIONS:	EIR PERSO 6) FROM V H A GROU	INEGERS BE PICKED UP AFTER PASSING INANDA POLICE STATION. DNAL EFFECTS: FROM VERULAM BUS RANK TO POINTS WITHIN AN ERULAM BUS RANK AND RETURN. P OF PERSONS MAY ONLY BE UNDERTAKEN IF THE SAME GROUP \S A PARTY FOR THE EXCLUSIVE MUTUAL PURPOSE TO ATTEND
	(V) A PICNIC OF	EETING, EITHER AS COMPETITORS OR AS SPECTATORS ANY OTHER SIMILAR FORM OF ORGANISED AMUSEMENT	IS OR REC	REATION.
	FROM TRENAN		W TOWNS	SHIP VERULAM TO SOLDIERS WAY BUS RANK IN DURBAN.
	PROCEED ALON COTTONWOOO LINK ROAD TO AND WEST TO . MAPLE DRIVE T ALONG MR93 TI ALONG BRIDGE LEFT INTO OLE. ROSEMARY DR	P OPPOSITE HOUSE NUMBER 13, COTTONWOOD DRIVE, 7 VG COTTONWOOD DRIVE TO JUNCTION WITH MADRONA I D DRIVE, TURN RIGHT INTO COTTONWOOD DRIVE, ALONG TRENANCE PARK DRIVE, TURN RIGHT INTO MARULA CIRC IUNCTION WITH MARULA CIRCLE THEN TURN RIGHT INTO URN LEFT INTO TRENANCE DRIVE, ALONG TRANANCE DR JRN RIGHT INTO JACARANDA DRIVE (MOUNT VIEW TOWN FORD DRIVE TURN LEFT INTO KATZKOP DRIVE, ALONG K ANDER ROAD TURN RIGHT INTO JACARANDA DRIVE CROS VE TURN RIGHT INTO FAIRVIEW ROAD, ALONG FAIRVIEW	DRIVE, TUP COTTON LE, ALONG MARULA NVE TURN SHIP). ALC ATZKOP D SS OVER M ROAD TU	E PARK PHASE 3, VERULAM, MAGISTERIAL DISTRICT OF INANDA, NN RIGHT ALONG MADRONA DRIVE TO JUNCTION WITH WOOD DRIVE TURN RIGHT INTO LINK ROAD, PROCEED ALONG 3 MARULA CIRCLE PROCEED SOUTH THEN EAST AND THEN NORTH CIRCLE ALONG MARULA CIRCLE TURN INTO MAPLE DRIVE ALONG RIGHT INTO ROAD 16, ALONG ROAD 16 TURN RIGHT INTO MR93 DNG JACARANDA DRIVE TURN LEFT INTO BRIDGEFORD DRIVE, RIVE TURN LEFT INTO AMORA DRIVE, ALONG AMORA DRIVE TURN RRVE TURN LEFT INTO AMORA DRIVE, ALONG AMORA DRIVE TURN RRVI TINTO TODD STREET, ALONG TODD STREET TURN RIGHT INTO TODD STREET, ALONG TODD STREET TURN RIGHT INTO ROSEMARY DRIVE (BRINDAHAVEN TIMONSHIP) ALONG RN RIGHT INTO TODD STREET, ALONG TODD STREET TURN RIGHT INTO ROSEMARY DRIVE (BRINDAHAVEN TIMONSHIP) ALONG





		<b>transport</b> Department: Transport Province of KwaZulu-Natal		GAZETTE LGKZNG10-2023-JUN REGION: ALL		
1)	Application Nu	nber: APP0155105	2)	Gazette Number: LGKZNG10-2023-JUN		
3)	Applicant: NN N ID NO. 5612030 Association: ZA		4)	Applicant Address: PO BOX 2175 MARGATE 4275		
5)	Existing Licenc ID NO. NOT API	e Holder: NOT APPLICABLE PLICABLE	6)	Existing Licence Holder Address: NOT APPLICABLE		
7)	Type of applica	tion: NEW OPERATING LICENCE	8)	Operating Licence Number: NOTAVAILABLE		
9)	Vehicle Type: N	IINIBUS	10)	1 X 15 (SEATED) + 0 (STANDING)		
11)	Region: UGU-O	GWINI				
12.1	2100HE11008Z1	0054980 - 4. PORT SHEPSTONE TO JOHANNESBURG.				
				URN WINKELSPRUIT TO UMBUMBULU TO PIETERMARITZBURG TO TO WANDERERS STREET TAXI RANK JOHANNESBURG AND		
12.2	2100HE21004R1	0054976 - PORT SHEPSTONE TO DURBAN				
	ROAD TO OFF L			IBBERDENE, FAFA, UMKOMAAS, AMANZIMTOTI JOINING JOURNEY JRN TO PORT SHEPSTONE OFFLOAD, UMTHWALUME, HIBBERDENE		
12.3	2100HE3202US	10054979 - PORT SHEPSTONE TO MTATA				
	PORT SHEPSTONE TAXI RANK TO MANDELA DRIVE ALONG N2 IZINGOLWENI- HARDING- KOKSTAD OFF LOAD MT AYLIFF, QUMBU, TSOLO, MT FREE TO UMTATA TO MADERIA STREET, AND RETURN TO PORT SHEPSTONE. OFF LOAD PADDOCK, MURCHISON, BOBOYI, MARBURG BATES DIRECT TO PORT SHEPSTONE TAXI RANK.					
12.4	22067A22066O1	0054977 - 2. PORT SHEPSTONE TO UMZINTO				
	PORT SHEPSTO	ONE TAXI RANK OFF LOAD FAFA, HIBBERDENE DIRECT TO I		N JOINING SEZELA ROAD TO UMZINTO TAXI RANK RETURN TO EPSTONE TAXI RANK.		
12.5	.5 KZPRERC2808202 - PORT SHEPSTONE TO LUSIKISIKI (NEW) FORWARD: FORWAPROVED TAXI RANK PORT SHEPSTONE ALONG RYDER STREET TURN RIGHT INTO NELSON MANDELA DRIVE, PROCEED TURN LEFT INTO QUALITY STREET, PROCEED TURN RIGHT INTO OSCAR NERO STREET AND TURN LEFT N2, PROCEED ALONG R61 NO PICK UP ON THE ROAD, PASS AT BHUKUZINI PROCEED, TURN LEFT INTO APPROVED TAXI RANK LUSIKISIKI. RETURN: FROM APPROVED TAXI RANK LUSIKISIKI TURN LEFT INTO R61 NO PICK UP ON THE ROAD, PROCEED ALONG R61 NO PICK UP AT FLAGSTAFF, BIZANA PROCEED AND PASS AT REBOUDT, LUKHOLO, PELEPELE, SEAVIEW, PORT EDWARD, TONGASI, SOUTH BROOM TURN RIGHT INTO ALFODAVE TURN LEFT INTO R620, PASS MARGATE, PASS SHELLY BEACH TURN LEFT INTO R10 JIZOTSHA ROAD TURN RIGHT INTO R61 PROCEED AND TURN LEFT INTO OSTREET TURN LEFT INTO R57 TURN LEFT INTO APPROVED TAXI RANK PORT EDWARD, TONGASI, SOUTH BROOM TURN RIGHT INTO ALFODAVE TURN LEFT INTO R620, PASS MARGATE, PASS SHELLY BEACH TURN LEFT INTO R103 JIZOTSHA ROAD TURN RIGHT INTO R61 PROCEED AND TURN LEFT INTO APPROVED TAXI RANK PORT EDWARD, TONGASI, SOUTH BROOM TURN SHELT PROCEED AND TURN LEFT INTO RYDER STREET INTO APPROVED TAXI RANK PORT SHEPSTONE AND OFF-LOAD. CONDITION: THERE IS NO PICK UP IN NARGATE ON ROUTE FROM LUSIKISIKI.					
12.6	5 KZPRERC2808251 - PORT SHEPSTONE TO BIZANA (NEW) FORWARD: FORWARD: FORM APPROVED TAXI RANK PORT SHEPSTONE INTO RYDER STREET TURN RIGHT INTO NELSON MANDELA DRIVE, PROCEED TURN LEFT INTO QUALITY STREET AND RIGHT INTO NELSON MANDELA DRIVE, PROCEED TURN LEFT INTO QUALITY STREET AND RIGHT INTO OSCAR NERO STREET, TURN LEFT INTO N2, PROCEED AND TURN RIGHT INTO R01 NO PICK UP OF PASSENGERS ON THE ROUTE, PROCEED ALONG R61 PASS SEA VIEW, REDOUBT, PELEPELE, PROCEED ALONG R61 AND LEFT INTO APPROVED TAXI RANK IN BIZANA AND OFF-LOAD. RETURN: FROM APPROVED TAXI RANK BIZANA INTO R61 PROCEED ALONG R61 NO PICKING UP PASSENGERS BEFORE REACHING PORT SHEPSTONE TAXI RANK LEFT INTO N2 PROCEED TURN RIGHT INTO OSCAR NERO STREET AND TURN LEFT INTO QUALITY STREET, PROCEED TURN RIGHT INTO NELSON MANDELA DRIVE AND TURN LEFT INTO RYDER STREET AND INTO APPROVED TAXI RANK PORT SHEPSTONE AND OFF-LOAD.					
12.7						
12.8	INTO APPROVE KZPRERC28083 FORWARD: FROM APPROV PICK UP ON N2 APPROVED TAX RETURN: FROM APPROV PROCEED PASS	D TAXI RANK PORT SHEPSTONE NO PICKING UP OF PASSE 98 - PORT SHEPSTONE TO KOSTAD (NEW) ED TAXI RANK PORT SHEPSTONE INTO RYDER STREET TU PROCEED AND TURN INTO R56 PROCEED AND JOIN KOKS (I RANK KOKSTAD AND OFF-LOAD PASSENGERS.	RN RIGHT TAD MAIN	DN THE ROUTE TO PORT SHEPSTONE. I INTO NELSON MANDELA DRIVE PROCEED, TURN RIGHT N2 NO N ROAD RIGHT INTO HOPE STREET, PROCEED TURN RIGHT INTO ROAD JOIN R56 NO PICK UP ON THE ROAD TURN LEFT INTO N2,		

		transport Department:		GAZETTE LGKZNG10-2023-JUN
4		Transport Province of KwaZulu-Natal		REGION: ALL
1)	Application Nun	nber: APP0155324	2)	Gazette Number: LGKZNG10-2023-JUN
3)	Applicant: ZD M ID NO. 76102656 Association: TH		4)	Applicant Address: PO BOX 6 HARDING 4680
5)	Existing Licence ID NO. NOT APF	B Holder: NOT APPLICABLE PLICABLE	6)	Existing Licence Holder Address: NOT APPLICABLE
7)	Type of applicat	ion: NEW OPERATING LICENCE	8)	Operating Licence Number: NOTAVAILABLE
9)	Vehicle Type: M		10)	1 X 15 (SEATED) + 0 (STANDING)
11)	Region: UGU-O	GWINI		
12.1	FROM APPROVE	<b>APPROACHING THE LIVINGSTONE / HAWKINS STREET INTE</b>	RSECTIC	ACHING THE INTERSECTION, TURN LEFT INTO LIVINGSTONE IN; TURN RIGHT INTO HAWKINS STREET LEADING TO N2. E LEFT TO UMZIMKULU ROAD AND PROCEED INTO APPROVED
		JGWINI. OFFLOAD, LOAD AND RETURN ALONG THE FORW.		
12.2	22026D22026D00	0052011 - HARDING TO KWA-JALI		
	FROM APPROVED TAXI RANK IN HARDING TURN LEFT TO FIELD STREET UPON REACHING THE INTERSECTION, TURN LEFT INTO LIVINGSTONE STREET UNTIL APPROACHING THE LIVINGSTONE / HAWKINS STREET INTERSECTION; AND TURN RIGHT INTO HAWKINS STREET LEADING TO N2. PROCEED ALONG N2 AND TURN LEFT (WEST), PROCEED UNTIL TURNING TO THE LEFT (WEZA ROAD), PROCEED AGAIN INTO APPROVED TAXI RANK IN KWA-JALI (D862). OFFLOAD, LOAD AND RETURN ALONG THE FORWARD ROUTE IN REVERSE.			
12.3	22026D22026D00052012 - HARDING TO EKHWEZI FROM APPROVED TAXI RANK IN HARDING TURN LEFT TO FIELD STREET UPON REACHING THE INTERSECTION, YOU TURN LEFT INTO LIVINGSTONE STREET UNTIL APPROACHING THE LIVINGSTONE / HAWKINS STREET INTERSECTION; TURN RIGHT INTO HAWKINS STREET LEADING TO N2. PROCEED ALONG N2 AND TURN LEFT (WEST) PROCEEDS INTO APPROVED TAXI RANK IN IKHWEZI (WEZA ROAD). OFFLOAD, LOAD AND RETURN ALONG THE FORWARD ROUTE IN REVERSE.			
12.4	22026D22026D0	0052013 - HARDING TAXI RANK TO WEZA SAWMILL.		
	FROM APPROVED TAXI RANK IN HARDING TURN LEFT TO FIELD STREET UPON REACHING THE INTERSECTION, TURN LEFT INTO LIVINGSTONE STREET UNTIL YOU APPROACH THE LIVINGSTONE / HAWKINS STREET INTERSECTION; TURN RIGHT INTO HAWKINS STREET LEADING TO N2. PROCEED ALONG N2 AND TURN LEFT (WEZA ROAD) INTO APPROVED TAXI RANK IN SAWMILL. OFFLOAD, LOAD AND RETURN ALONG THE FORWARD ROUTE IN REVERSE.			
12.5	22026D22026D00	0052014 - HARDING TAXI RANK TO KWA MBOTHO.		
	STREET UNTIL A	APPROACHING THE LIVINGSTONE / HAWKINS STREET INTE TURN RIGHT (EAST), PROCEED INTO APPROVED TAXI RAN	RSECTIC	ACHING THE INTERSECTION TURN LEFT INTO LIVINGSTONE IN, TURN RIGHT INTO HAWKINS STREET LEADING TO N2. PROCEED AMBOTHO. OFFLOAD, LOAD AND RETURN ALONG THE FORWARD
12.6	22026D22026D00	0052015 - HARDING TO SANTOMBE		
	STREET UNTIL A	NPROACHING LIVINGSTONE / HAWKINS STREET INTERSE TURN RIGHT (EAST), PROCEED INTO APPROVED TAXI RAN	CTION, T	ACHING THE INTERSECTION, TURN LEFT INTO LIVINGSTONE URN RIGHT INTO HAWKINS STREET LEADING TO N2. PROCEED TOMBE. OFFLOAD, LOAD AND RETURN ALONG THE FORWARD
12.7	22026D22026D0	0052016 - HARDING TAXI RANK TO NYUSWA.		
	FROM APPROVED TAXI RANK IN HARDING TURN LEFT TO FIELD STREET UPON REACHING THE INTERSECTION, YOU TURN LEFT INTO LIVINGSTONE STREET UNTIL YOU APPROACH THE LIVINGSTONE / HAWKINS STREET INTERSECTION; TURN RIGHT INTO HAWKINS STREET LEADING TO N2. PROCEED ALONG N2 AND TURN RIGHT (EAST), PROCEED INTO APPROVED TAXI RANK IN NYUSWA. OFFLOAD, LOAD AND RETURN ALONG THE FORWARD ROUTE IN REVERSE.			
12.8	22026D22026D00	0052017 - HARDING TO RIETVLEI		
	STREET UNTIL A ALONG N2 AND	APPROACHING THE LIVINGSTONE/HAWKINS STREET INTER	RSECTION BER) AND	ACHING THE INTERSECTION, TURN LEFT INTO LIVINGSTONE X; TURN RIGHT INTO HAWKINS STREET LEADING TO N2. PROCEED D TURN RIGHT AND PROCEED INTO APPROVED TAXI RANK IN SE.
12.9	22026D22026D00	0052019 - HARDING TO KWA-GQIGQA		
	UNTIL APPROAD		ON, TURN	
12.10	22026D22026D0	0052020 - HARDING TO KWAMACHI		
	22026D22026D20052020 - HARDING TO KWAMACHI FROM APPROVED TAXI RANK IN HARDING TURN TO FIELD STREET UPON REACHING THE LIVINGSTONE / FIELD STREET INTERSECTION, YOU TURN LEFT INTO LIVINGSTONE STREET UNTIL YOU APPROACH THE LIVINGSTONE / HAWKINS STREET YOU TURN TO THE LEFT AND PROCEED WITH BIZANA ROAD UNTIL YOU TURN TO THE LEFT TO KWAMACHI ROAD P58 AND PROCEED INTO APPROVED TAXI RANK. OFFLOAD, LOAD AND RETURN ALONG THE FORWARD ROUTE IN REVERSE.			

		transport		GAZETTE	
9		Department: Transport		LGKZNG10-2023-JUN	
4		Province of KwaZulu-Natal		REGION: ALL	
1)	Application Nur	nber: APP0155326	2)	Gazette Number: LGKZNG10-2023-JUN	
3)	Applicant: ZD M	IBUTHUMA	4)	Applicant Address:	
	ID NO. 76102656 Association: TH	672088 IUTHUKANI TAXI ASSOCIATION (HARDING)		PO BOX 6 HARDING 4680	
5)	Existing Licence ID NO. NOT APP	e Holder: NOT APPLICABLE PLICABLE	6)	Existing Licence Holder Address: NOT APPLICABLE	
7)	Type of applicat	tion: NEW OPERATING LICENCE	8)	Operating Licence Number: NOTAVAILABLE	
9)	Vehicle Type: M		10)	1 X 15 (SEATED) + 0 (STANDING)	
11)	Region: UGU-O				
12.1	22026D22026D0	0052010 - HARDING TAXI RANK TO EGUGWINI.			
	STREET UNTIL A PROCEED ALON	APPROACHING THE LIVINGSTONE / HAWKINS STREET INTI	ERSECTIC RN TO TH	E LEFT TO UMZIMKULU ROAD AND PROCEED INTO APPROVED	
12.2	22026D22026D0	0052011 - HARDING TO KWA-JALI			
	FROM APPROVED TAXI RANK IN HARDING TURN LEFT TO FIELD STREET UPON REACHING THE INTERSECTION, TURN LEFT INTO LIVINGSTONE STREET UNTIL APPROACHING THE LIVINGSTONE / HAWKINS STREET INTERSECTION; AND TURN RIGHT INTO HAWKINS STREET LEADING TO N2. PROCEED ALONG N2 AND TURN LEFT (WEST), PROCEED UNTIL TURNING TO THE LEFT (WEZA ROAD), PROCEED AGAIN INTO APPROVED TAXI RANK IN KWA-JALI (D862), OFFLOAD, LOAD AND RETURN ALONG THE FORWARD ROUTE IN REVERSE.				
12.3	22026D22026D00052012 - HARDING TO EKHWEZI FROM APPROVED TAXI RANK IN HARDING TURN LEFT TO FIELD STREET UPON REACHING THE INTERSECTION, YOU TURN LEFT INTO LIVINGSTONE STREET UNTIL APPROACHING THE LIVINGSTONE / HAWKINS STREET INTERSECTION; TURN RIGHT INTO HAWKINS STREET LEADING TO N2. PROCEED ALONG N2 AND TURN LEFT (WEST) PROCEEDS INTO APPROVED TAXI RANK IN IKHWEZI (WEZA ROAD). OFFLOAD, LOAD AND RETURN ALONG THE FORWARD ROUTE IN REVERSE.				
12.4	22026D22026D0	0052013 - HARDING TAXI RANK TO WEZA SAWMILL.			
	STREET UNTIL	YOU APPROACH THE LIVINGSTONE / HAWKINS STREET IN NG N2 AND TURN LEFT (WEZA ROAD) INTO APPROVED TA)	TERSECT	ACHING THE INTERSECTION, TURN LEFT INTO LIVINGSTONE ION; TURN RIGHT INTO HAWKINS STREET LEADING TO N2. I SAWMILL. OFFLOAD, LOAD AND RETURN ALONG THE FORWARD	
12.5	22026D22026D0	0052014 - HARDING TAXI RANK TO KWA MBOTHO.			
	STREET UNTIL /	APPROACHING THE LIVINGSTONE / HAWKINS STREET INTI TURN RIGHT (EAST), PROCEED INTO APPROVED TAXI RAI	ERSECTIO	ACHING THE INTERSECTION TURN LEFT INTO LIVINGSTONE DN, TURN RIGHT INTO HAWKINS STREET LEADING TO N2. PROCEED AMBOTHO. OFFLOAD, LOAD AND RETURN ALONG THE FORWARD	
12.6	22026D22026D0	0052015 - HARDING TO SANTOMBE			
	STREET UNTIL #	APPROACHING LIVINGSTONE / HAWKINS STREET INTERSE TURN RIGHT (EAST), PROCEED INTO APPROVED TAXI RAI	ECTION, T	ACHING THE INTERSECTION, TURN LEFT INTO LIVINGSTONE URN RIGHT INTO HAWKINS STREET LEADING TO N2. PROCEED ITOMBE. OFFLOAD, LOAD AND RETURN ALONG THE FORWARD	
12.7	22026D22026D0	0052016 - HARDING TAXI RANK TO NYUSWA.			
	FROM APPROVED TAXI RANK IN HARDING TURN LEFT TO FIELD STREET UPON REACHING THE INTERSECTION, YOU TURN LEFT INTO LIVINGSTONE STREET UNTIL YOU APPROACH THE LIVINGSTONE / HAWKINS STREET INTERSECTION; TURN RIGHT INTO HAWKINS STREET LEADING TO N2. PROCEED ALONG N2 AND TURN RIGHT (EAST), PROCEED INTO APPROVED TAXI RANK IN NYUSWA. OFFLOAD, LOAD AND RETURN ALONG THE FORWARD ROUTE IN REVERSE.				
12.8	22026D22026D0	0052017 - HARDING TO RIETVLEI			
	FROM APPROVED TAXI RANK IN HARDING TURN LEFT TO FIELD STREET UPON REACHING THE INTERSECTION, TURN LEFT INTO LIVINGSTONE STREET UNTIL APPROACHING THE LIVINGSTONE/HAWKINS STREET INTERSECTION; TURN RIGHT INTO HAWKINS STREET LEADING TO N2. PROCEED ALONG N2 AND TURN LEFT (WEZA) PROCEED UNTIL YOU JOIN R56 (MANUBER) AND TURN RIGHT AND PROCEED INTO APPROVED TAXI RANK IN RIETVLEI. OFFLOAD, LOAD AND RETURN ALONG THE FORWARD ROUTE IN REVERSE.				
12.9	22026D22026D0	0052019 - HARDING TO KWA-GQIGQA			
	FROM APPROVED TAXI RANK IN HARDING TURN LEFT TO FIELD STREET UPON REACHING THE INTERSECTION, LEFT INTO LIVINGSTONE STREET UNTIL APPROACHING THE LIVINGSTONE / HAWKINS STREET INTERSECTION, TURN RIGHT INTO HAWKINS STREET LADING TO N2. AT HAWKINS STREET TURN LEFT AND PROCEED ALONG BIZANA ROAD UNTIL YOU TURN TO THE LEFT TO KWA-GQIGQA ROAD P327 AND PROCEED INTO APPROVED TAXI RANK. OFFLOAD, LOAD AND RETURN ALONG THE FORWARD ROUTE IN REVERSE.				
12.10	22026D22026D0	0052020 - HARDING TO KWAMACHI			
	LEFT INTO LIVIN ROAD UNTIL YO	IGSTONE STREET UNTIL YOU APPROACH THE LIVINGSTO	NE / HAWI	IG THE LIVINGSTONE / FIELD STREET INTERSECTION, YOU TURN KINS STREET YOU TURN TO THE LEFT AND PROCEED WITH BIZANA O APPROVED TAXI RANK. OFFLOAD, LOAD AND RETURN ALONG	

1)       Application Number: APP0155440       2)       Gazette Number: LGKZNG10-2023-JUN         3)       Applicant: KV NTAKA       4)       Applicant Address: PO BOX 22110         4)       Association: THUTHUKANI TAXI ASSOCIATION (HARDING)       HARDING         5)       Existing Licence Holder: NOT APPLICABLE       6)       Existing Licence Holder Address: NOT APPLICABLE         7)       Type of application: NEW OPERATING LICENCE       8)       Operating Licence Number: NOTAVALL         9)       Vehicle Type: MINIBUS       10)       1 X 15 (SEATED) + 0 (STANDING)         11       Region: UGU-OGWINI       10)       1 X 15 (SEATED) + 0 (STANDING)         12.1       22028D22026000052010 - HARDING TAXI RANK TO EGUGWINI.       FROM APPROVED TAXI RANK IN HARDING TAXI RANK TO EGUGWINI.         12.1       22028D22026000052010 - HARDING TAXI RANK TO EGUGWINI.       FROM APPROVED TAXI RANK IN HARDING TURN LEFT TO FIELD STREET UPON REACHING THE INTERSECTION, TURN LEFT INTERSECTION, TURN RIGHT INTO HAWKINUL ROAD AND PROVED TAXI RANK IN HARDING TURN LEFT TO FIELD STREET UPON REACHING THE INTERSECTION, TURN LEFT INTO HAWKINUL ROAD AND APROVED TAXI RANK IN HARDING TURN LEFT TO FIELD STREET UPON REACHING THE INTERSECTION, TURN LEFT INTO HAWKINUL ROAD AND RETURN ALONG THE FORWARD ROUTE IN REVERSE.         12.2       22028D202028D00052012 - HARDING TO EXH-PORCED UNTIL TURNING TO THE LEFT (WEZA ROAD), PROCEED AGAIN INTO APROVED TAXI RANK IN HARDING TURN LEFT TO FIELD STREET UPON REACHING THE INTERSECTION, TURN LEFT INTO HAWKINS STREET LEATING AD AP	<b>E</b> JUN				
<ul> <li>ID NO. 8110020306089</li> <li>PÖ DOX 22110</li> <li>HARDING</li> <li>Association: THUTHUKANI TAXI ASSOCIATION (HARDING)</li> <li>HARDING</li> <li>Existing Licence Holder: NOT APPLICABLE</li> <li>ID NO. NOT APPLICABLE</li> <li>ID NO. NOT APPLICABLE</li> <li>Type of application: NEW OPERATING LICENCE</li> <li>Operating Licence Number: NOTAVAIL</li> <li>Yehicle Type: MINIBUS</li> <li>10)</li> <li>1 X 15 (SEATED) + 0 (STANDING)</li> <li>Region: UGU-OGWINI</li> <li>22026D2026D00052010 - HARDING TAXI RANK TO EGUGWINI.</li> <li>FROM APPROVED TAXI RANK IN HARDING TURN LEFT TO FIELD STREET UPON REACHING THE INTERSECTION, TURN LEFT INTO HAWKINS STREET INTERSECTION; TURN RIGHT INTO HAWKINS STREET INTERSECTION; ADD TURN RIGHT INTO AWKINS STREET INTERSECTION; ADD TURN RIGHT INTO AWKINS STREET INTERSECTION; ADD TURN RIGHT INTO AWKINS STREET LEAD ADD RETURN ALONG THE FORWARD ROUTE IN REVERSE.</li> <li>20208D20208D0005212 - HARDING TOR KH-WEZI</li> <li>FROM APPROVED TAXI RANK IN HARDING TOR HAUSTON F HAWKINS STREET INTERSECTION; TURN RIGHT INTO HAWKINS STREET LEAD ALONG NEW ADD TURN RIGHT INTO HAWKINS STREET LEAD ALONG NEW AND TURN RIGHT INTO HAWKINS STREET INTERSECTION; TURN RIGHT INTO HAWKINS STREET LEAD ALONG NEW AND TURN RIGHT INTO HAWKINS STREET INTERSECTION; TUR</li></ul>					
5)         Existing Licence Holder: NOT APPLICABLE         6)         Existing Licence Holder Address: NOT APPLICABLE           7)         Type of application: NEW OPERATING LICENCE         8)         Operating Licence Number: NOTAVAIL           9)         Vehicle Type: MINIBUS         10)         1 X 15 (SEATED) + 0 (STANDING)           11)         Region: UGU-OGWINI         10)         1 X 15 (SEATED) + 0 (STANDING)           12.1         22026D22026D00052010 - HARDING TAXI RANK TO EGUGWINI.         FROM APPROVED TAXI RANK IN HARDING TURN LEFT TO FIELD STREET UPON REACHING THE INTERSECTION, TURN LEFT INTERSECTION, TURN RIGHT INTO HAWKINS STREET LEAT PROCEED UNTL APPROACHING THE LIVINGSTONE / HAWKINS STREET INTERSECTION. TURN RIGHT INTO HAWKINS STREET LEAT PROCEED ALONG N2 AND TURN TO THE RIGHT. PROCEED UNTL YOU TURN TO THE LEFT TO EVALUATION OF TAXI RANK IN HARDING TURN LEFT INTO FIELD STREET UPON REACHING THE INTERSECTION, TURN LEFT INTO AND TURN RIGHT INTO HAWKINS STREET INTERSECTION, TURN RIGHT INTO HAWKINS STREET INTERSECTION, AND TURN RIGHT INTO HAWKINS STREET INTERSECTION, AND TURN RIGHT INTO HAWKINS STREET INTERSECTION, TURN RIGHT INTO HAWKINS STREET INTERSECTI					
<ul> <li>9) Vehicle Type: MINIBUS</li> <li>10) 1 X 15 (SEATED) + 0 (STANDING)</li> <li>11) Region: UGU-OGWINI</li> <li>12.1 22026D22026D00052010 - HARDING TAXI RANK TO EGUGWINI.</li> <li>FROM APPROVED TAXI RANK IN HARDING TURN LEFT TO FIELD STREET UPON REACHING THE INTERSECTION, TURN LEFT INTO HAWKINS STREET INTERSECTION; TURN RIGHT INTO HAWKINS STREET LEAL PROCEED ALONG N2 AND TURN TO THE RIGHT, PROCEED UNTIL VOU TURN TO THE LEFT TO UMZIMKULU ROAD AND PROCEED TAXI RANK IN GUGWINI. OFFLOAD, LOAD AND RETURN ALONG THE FORWARD ROUTE IN REVERSE.</li> <li>12.2 22026D22026D00052011 - HARDING TOK WA-JALI</li> <li>FROM APPROVED TAXI RANK IN HARDING TURN LEFT TO FIELD STREET UPON REACHING THE INTERSECTION, TURN RIGHT INTO HAWKINS STREET PROCEED ALING N2 AND TURN THE LIVINGSTONE / HAWKINS STREET INTERSECTION; AND TURN RIGHT INTO HAWKINS STREET PROCEED ALING N2 AND TURN LEFT WIST, PROCEED UNTIL URNING TO THE LEFT (WEZA ROAD), PROCEED AGAIN INTO AP IN KWA-JALI (D862). OFFLOAD, LOAD AND RETURN ALONG THE FORWARD ROUTE IN REVERSE.</li> <li>12.3 22026D202020D0052012 - HARDING TO EKHWEZI FROM APPROVED TAXI RANK IN HARDING TO RUN LEFT TO FIELD STREET UPON REACHING THE INTERSECTION, YOU TURN LEFT STREET URING APPROVED TAXI RANK IN HARDING TORN LENGT NEW STREET INTERSECTION; TURN RIGHT INTO HAWKINS STREET LEAL ALONG N2 AND TURN LEFT WINGSTONE / HAWKINS STREET INTERSECTION; TURN RIGHT INTO HAWKINS STREET LEAL ALONG N2 AND TURN LEFT WINGSTONE / HAWKINS STREET INTERSECTION; TURN RIGHT INTO HAWKINS STREET LEAL ALONG N2 AND TURN LEFT WINGSTONE / HAWKINS STREET INTERSECTION; TURN RIGHT INTO HAWKINS STREET LEAL ALONG N2 AND TURN LEFT INTERSECTION; TURN RIGHT INTO HAWKINS STREET LEAL ALONG N2 AND TURN LEFT INTERSECTION; TURN RIGHT INTO HAWKINS STREET LEAL ALONG N2 AND TURN LEFT INTERSECTION; TURN RIGHT INTO HAWKINS STREET LEAL ALONG N2 AND TURN LEFT INTERSECTION; TURN RIGHT INTO HAWKINS STREET LEAL ALONG N2 AND TURN LEFT INTO STOME / HAWKINS STREET INTERSECTION; TURN RIGHT INTO HAWKINS STREET LEAL ALONG N2</li></ul>					
<ul> <li>11) Region: UGU-OGWINI</li> <li>12.1 22026D22026D00052010 - HARDING TAXI RANK TO EGUGWINI. FROM APPROVED TAXI RANK IN HARDING TURN LEFT TO FIELD STREET UPON REACHING THE INTERSECTION, TURN LEFT INTC STREET UNTIL APPROACHING THE LIVINGSTONE / HAWKINS STREET INTERSECTION, TURN RIGHT INTO HAWKINS STREET LEAD PROCEED ALONG N2 AND TURN TO THE RIGHT, PROCEED UNTIL YOU TURN TO THE LEFT TO UNZINKULU ROAD AND PROCEED TAXI RANK IN GUGWINI. OFFLOAD, LOAD AND RETURN ALONG THE FORWARD ROUTE IN REVERSE.</li> <li>12.2 22026D22026D00052011 - HARDING TURN LEFT TO FIELD STREET UPON REACHING THE INTERSECTION, TURN RIGHT INTO HAWKINS STREET PROCEED ALONG N2 AND TURN LEFT (WEST), PROCEED UNTIL YOU TURN REACHING THE INTERSECTION, TURN RIGHT INTO HAWKINS STREET PROCEED ALONG N2 AND TURN LEFT (WEST), PROCEED UNTIL TURNING TO THE LEFT (WEZA ROAD), PROCEED AGAIN INTO AP IN KWA-JALI (D862). OFFLOAD, LOAD AND RETURN ALONG THE FORWARD ROUTE IN REVERSE.</li> <li>12.3 22026D22026D00052012 - HARDING TO EKHWEZI FROM APPROVED TAXI RANK IN HARDING TURN LEFT TO FIELD STREET UPON REACHING THE INTERSECTION, YOU TURN LEFT STREET UNTIL APPROACHING THE LIVINGSTONE / HAWKINS STREET INTERSECTION, TURN RIGHT INTO HAWKINS STREET LEAT ALONG N2 AND TURN LEFT (WEST) PROCEEDS INTO APPROVED TAXI RANK IN IGHT INTO HAWKINS STREET LEAT ALONG N2 AND TURN LEFT (WEST) PROCEEDS INTO APPROVED TAXI RANK IN IGHT INTO HAWKINS STREET LEAT ALONG N2 AND TURN LEFT (WEST) PROCEEDS INTO APPROVED TAXI RANK IN IGHT INTO HAWKINS STREET LEAT ALONG N2 AND TURN LEFT (WEST) ROUCEEDS INTO APPROVED TAXI RANK IN IGHT INTO HAWKINS STREET LEAT ALONG N2 AND TURN LEFT (WEST) PROCEED ON INTO APPROVED TAXI RANK IN IGHT INTO HAWKINS STREET LEAT ALONG N2 AND TURN LEFT (WEST ARANK TO WEZA SAWMILL.</li> <li>FROM APPROVED TAXI RANK IN HARDING TURN LEFT TO FIELD STREET UPON REACHING THE INTERSECTION, TURN RIGHT INTO HAWKINS STREET LEAT ALONG N2 AND TURN RIGHT (EAST), PROCEED INTO APPROVED TAXI RANK IN SAWMILL. OFFLOAD, LOAD AND RETURN AL ROUTE IN REVERSE.</li> <li>12.5 22026D2026D00052013</li></ul>	ABLE				
<ul> <li>12.1 22026D22026D00052010 - HARDING TAXI RANK TO EGUGWINI.</li> <li>FROM APPROVED TAXI RANK IN HARDING TURN LEFT TO FIELD STREET UPON REACHING THE INTERSECTION, TURN LEFT INTO STREET LINTL APPROACHING THE LUVINGSTONE / HAWKINS STREET INTERSECTION; TURN RIGHT INTO HAWKINS STREET LEAD PROCEED ALONG N2 AND TURN TO THE RIGHT, PROCEED UNTIL YOU TURN TO THE LEFT TO UMZIMKULU ROAD AND PROCEED TAXI RANK IN GUGWINI. OFFLOAD, LOAD AND RETURN ALONG THE FORWARD ROUTE IN REVERSE.</li> <li>12.2 22026D22026D00052011 - HARDING TO KWA-JALI</li> <li>FROM APPROVED TAXI RANK IN HARDING TURN LEFT TO FIELD STREET IUPON REACHING THE INTERSECTION, TURN LEFT INTO HAWKINS STREET INTERSECTION; AND TURN RIGHT INTO HAWKINS STREET INTERSECTION; AND TURN RIGHT INTO HAWKINS STREET PROCEED ALONG N2 AND TURN LEFT (WEST), PROCEED ALONG N2 AND TURN LEFT (WEST), PROCEED ALONG N2 AND TURN LEFT (WEST), PROCEED UNTIL TURNING TO THE LEFT (WEZA ROAD), PROCEED AGAIN INTO AP IN KWA-JALI (D862). OFFLOAD, LOAD AND RETURN ALONG THE FORWARD ROUTE IN REVERSE.</li> <li>12.3 22026D22026D00052012 - HARDING TO EKHWEZI FROM PROVED TAXI RANK IN HARDING TURN LEFT TO FIELD STREET UPON REACHING THE INTERSECTION, YOU TURN LEFT STREET UND REACHING THE INTERSECTION, YOU TURN LEFT STREET UNTL APPROACHING THE LIVINGSTONE / HAWKINS STREET INTERSECTION; TURN RIGHT INTO HAWKINS STREET LEAD AND TURN LEFT (WEST) PROCEEDS INTO APPROVED TAXI RANK IN HARDING TURN LEFT TO FIELD STREET UPON REACHING THE INTERSECTION, YOU TURN LEFT INTO STREET UNTERSECTION, TURN RIGHT INTO HAWKINS STREET LEAD ALONG N2 AND TURN LEFT (WEST) PROCEEDS INTO APPROVED TAXI RANK IN HARDING TAXI RANK TO WEZA SAWMILL.</li> <li>FROM APPROVED TAXI RANK IN HARDING TURN LEFT TO FIELD STREET UPON REACHING THE INTERSECTION, TURN RIGHT INTO HAWKINS STREET LEAD ALONG N2 AND TURN LEFT (WEZA ROAD) INTO APPROVED TAXI RANK IN STREET LEAD ALONG N2 AND TURN LEFT (WEZA ROAD) INTO APPROVED TAXI RANK IN SAMMILL. OFFLOAD, LOAD AND RETURN ALONG YA AND TURN REFE WARD ROUTE IN REVERSE.</li> <li< td=""><td></td></li<></ul>					
<ul> <li>FROM APPROVED TAXI RANK IN HARDING TURN LEFT TO FIELD STREET UPON REACHING THE INTERSECTION, TURN LEFT INTERSECTION; TURN RIGHT INTO HAWKINS STREET LEAD PROCEED ALONG N2 AND TURN TO THE RIGHT, PROCEED UNTIL YOU TURN TO THE LEFT TO UMZIMKULU ROAD AND PROCEED TAXI RANK IN GUGWINI. OFFLOAD, LOAD AND RETURN ALONG THE FORWARD ROUTE IN REVERSE.</li> <li>22026D22026D00052011 - HARDING TO KWA-JALI</li> <li>FROM APPROVED TAXI RANK IN HARDING TURN LEFT TO FIELD STREET UPON REACHING THE INTERSECTION, TURN LEFT INTO HAWKINS STREET INTERSECTION; AND TURN RIGHT INTO HAWKINS STREET PROCEED AUTIL APPROACHING THE LIVINGSTONE / HAWKINS STREET INTERSECTION; AND TURN RIGHT INTO HAWKINS STREET PROCEED AUTIL APPROACHING THE LIVINGSTONE / HAWKINS STREET INTERSECTION; AND TURN RIGHT INTO HAWKINS STREET PROCEED AUTIL APPROACHING THE LIVINGSTONE / HAWKINS STREET INTENSECTION; AND TURN RIGHT INTO HAWKINS STREET PROCEED AUTIL APPROACHING THE LIVINGSTONE / HAWKINS STREET INTENSECTION; AND TURN RIGHT INTO HAWKINS STREET INTERSECTION; AND TURN RIGHT INTO HAWKINS STREET PROCEED AUTIL APPROACHING THE LIVINGSTONE / HAWKINS STREET INTENSECTION; TURN RIGHT INTO HAWKINS STREET INTO APPROVED TAXI RANK IN HARDING TURN LEFT TO FIELD STREET UPON REACHING THE INTERSECTION, YOU TURN LEFT TO FIELD STREET UNTIL APPROACHING THE LIVINGSTONE / HAWKINS STREET INTERSECTION; TURN RIGHT INTO HAWKINS STREET LEAD ALONG N2 AND TURN LEFT (WEST). PROCEEDS INTO APPROVED TAXI RANK IN HARDING TURN LEFT TO FIELD STREET UPON REACHING THE INTERSECTION, TURN LEFT INTO STREET UNTIL APPROACH THE LIVINGSTONE / HAWKINS STREET INTERSECTION; TURN RIGHT INTO HAWKINS STREET LEAD ALONG N2 AND TURN LEFT (WEST, RAOK TO WEZA SAWMILL.</li> <li>FROM APPROVED TAXI RANK IN HARDING TURN LEFT TO FIELD STREET UPON REACHING THE INTERSECTION, TURN LEFT INTO STREET UNTIL APPROACH THE LIVINGSTONE / HAWKINS STREET INTERSECTION; TURN RIGHT INTO HAWKINS STREET LEAD ALONG N2 AND TURN LEFT (WEZA ROAD) INTO APPROVED TAXI RANK IN SAWMILL. OFFLOAD, LOAD AND RETURN AL ROUTE IN REV</li></ul>					
<ul> <li>STREET UNTIL APPROACHING THE LIVINGSTONE / HAWKINS STREET INTERSECTION; TURN RIGHT INTO HAWKINS STREET LEAL PROCEED ALONG N2 AND TURN TO THE RIGHT, PROCEED UNTIL YOU TURN TO THE LEFT TO UMZIMKULU ROAD AND PROCEED TAXI RANK IN GUGWINI. OFFLOAD, LOAD AND RETURN ALONG THE FORWARD ROUTE IN REVERSE.</li> <li>22026D22026D00052011 - HARDING TO KWA-JALI FROM APPROVED TAXI RANK IN HARDING TURN LEFT TO FIELD STREET UPON REACHING THE INTERSECTION, TURN LEFT INTO STREET UNTIL APPROACHING THE LIVINGSTONE / HAWKINS STREET INTERSECTION; AND TURN RIGHT INTO HAWKINS STREET PROCEED ALONG N2 AND TURN LEFT (WEST), PROCEED UNTIL URINING TO THE LEFT (WEZ ROAD), PROCEED AGAIN INTO AP IN KWA-JALI (D862). OFFLOAD, LOAD AND RETURN ALONG THE FORWARD ROUTE IN REVERSE.</li> <li>22026D22026D00052012 - HARDING TO EKHWEZI FROM APPROVED TAXI RANK IN HARDING TURN LEFT TO FIELD STREET UPON REACHING THE INTERSECTION, YOU TURN LEFT STREET UNTIL APPROACHING THE LIVINGSTONE / HAWKINS STREET INTERSECTION; TURN RIGHT INTO HAWKINS STREET LEAI ALONG N2 AND TURN LEFT (WEST) PROCEEDS INTO APPROVED TAXI RANK IN HARDING TURN LEFT TO FIELD STREET UPON REACHING THE INTERSECTION, YOU TURN LEFT STREET UNTIL APPROACHING THE LIVINGSTONE / HAWKINS STREET INTERSECTION; TURN RIGHT INTO HAWKINS STREET LEAI ALONG N2 AND TURN LEFT (WEST) PROCEEDS INTO APPROVED TAXI RANK IN IKHWEZI (WEZA ROAD). OFFLOAD, LOAD AND RE FORWARD ROUTE IN REVERSE.</li> <li>22026D202026D00052013 - HARDING TAXI RANK TO WEZA SAWMILL.</li> <li>FROM APPROVED TAXI RANK IN HARDING TURN LEFT TO FIELD STREET UPON REACHING THE INTERSECTION, TURN LEFT INTERSECTION; TURN RIGHT INTO HAWKINS STREET INTERSECTION; TURN RIGHT INTO HAWKINS STREET LEAI ALONG N2 AND TURN KIN HARDING TURN LEFT TO FIELD STREET INTERSECTION; TURN RIGHT INTO HAWKINS STREET INTERSECTIO</li></ul>	.1 22026D22026D00052010 - HARDING TAXI RANK TO EGUGWINI.				
<ul> <li>FROM APPROVED TAXI RANK IN HARDING TURN LEFT TO FIELD STREET UPON REACHING THE INTERSECTION, TURN LEFT INTO STREET UNTIL APPROACHING THE LIVINGSTONE / HAWKINS STREET INTERSECTION; AND TURN RIGHT INTO HAWKINS STREET PROCEED ALONG NZ AND TURN LEFT (WEST), PROCEED UNTIL TURNING TO THE LEFT (WEZA ROAD), PROCEED AGAIN INTO AP IN KWA-JALI (D862). OFFLOAD, LOAD AND RETURN ALONG THE FORWARD ROUTE IN REVERSE.</li> <li>12.3 2026D20206D0052012 - HARDING TO EKHWEZI FROM APPROVED TAXI RANK IN HARDING TO REHVEZI STREET UNTIL APPROACHING THE LIVINGSTONE / HAWKINS STREET INTERSECTION; TURN RIGHT INTO HAWKINS STREET LONG NZA NAD TURN LEFT (WEST). PROCEEDS INTO APPROVED TAXI RANK IN HARDING TO REHVEZI ALONG NZA NAD TURN LEFT (WEST). PROCEEDS INTO APPROVED TAXI RANK IN HARDING TAXI RANK TO WEZA SAWMILL.</li> <li>12.4 22026D2026D00052013 - HARDING TAXI RANK TO WEZA SAWMILL.</li> <li>FROM APPROVED TAXI RANK IN HARDING TURN LEFT TO FIELD STREET UPON REACHING THE INTERSECTION, TURN LEFT INTO STREET UNTIL YOU APPROACH THE LIVINGSTONE / HAWKINS STREET INTERSECTION; TURN RIGHT INTO HAWKINS STREET LINTERSECTION, TURN RIGHT INTO HAWKINS STREET LINTERSECTION, TURN RIGHT INTO HAWKINS STREET LINTERSECTION, TURN LEFT INTERSECTION, TURN RIGHT INTO HAWKINS STREET LINTERSECTION; TURN RIGHT INTO HAWKINS STREET INTERSECTION, TURN RIGHT INTO HAWKINS STREET LINTERSECTION, TURN RIGHT INTO HAWKINS STREET LINTO STREET UNTIL APPROACHING THE LIVINGSTONE / HAW</li></ul>	DING TO N2.				
<ul> <li>STREET UNTIL APPROACHING THE LIVINGSTONE / HAWKINS STREET INTERSECTION; AND TURN RIGHT INTO HAWKINS STREET PROCEED ALONG N2 AND TURN LEFT (WEZA ROAD), PROCEED AGAIN INTO AP IN KWA-JALI (D862), OFFLOAD, LOAD AND RETURN ALONG THE FORWARD ROUTE IN REVERSE.</li> <li>22026022026000052012 - HARDING TO EKHWEZI FROM APPROVED TAXI RANK IN HARDING TURN LEFT TO FIELD STREET UPON REACHING THE INTERSECTION, YOU TURN LEFT STREET UNITL APPROACHING THE LIVINGSTONE / HAWKINS STREET INTERSECTION, TURN RIGHT INTO HAWKINS STREET LEAT ALONG N2 AND TURN LEFT (WEST) PROCEEDS INTO APPROVED TAXI RANK IN IKHWEZI (WEZA ROAD). OFFLOAD, LOAD AND RE FORWARD ROUTE IN REVERSE.</li> <li>22026022026000052013 - HARDING TAXI RANK TO WEZA SAWMILL.</li> <li>FROM APPROVED TAXI RANK IN HARDING TURN LEFT TO FIELD STREET UPON REACHING THE INTERSECTION, TURN LEFT INTO STREET UNTIL YOU APPROACH THE LIVINGSTONE / HAWKINS STREET INTERSECTION; TURN RIGHT INTO HAWKINS STREET LEFT PROCEED ALONG N2 AND TURN LEFT (WEZA ROAD) INTO APPROVED TAXI RANK IN SAWMILL. OFFLOAD, LOAD AND RETURN AL ROUTE IN REVERSE.</li> <li>22026022026000052013 - HARDING TURN LEFT TO FIELD STREET UPON REACHING THE INTERSECTION, TURN LEFT INTO STREET UPINI TO HAWKINS STREET LIVINGSTONE / HAWKINS STREET INTERSECTION; TURN RIGHT INTO HAWKINS STREET LEFT PROCEED ALONG N2 AND TURN LEFT (WEZA ROAD) INTO APPROVED TAXI RANK IN SAWMILL. OFFLOAD, LOAD AND RETURN AL ROUTE IN REVERSE.</li> <li>22026022026000052014 - HARDING TAXI RANK TO KWA MBOTHO.</li> <li>FROM APPROVED TAXI RANK IN HARDING TURN LEFT TO FIELD STREET UPON REACHING THE INTERSECTION TURN LEFT INTO STREET UPIN REACHING THE INTERSECTION TURN LEFT INTO STREET UNTIL APPROACHING THE LIVINGSTONE / HAWKINS STREET INTERSECTION, TURN RIGHT INTO HAWKINS STREET LEAD ALONG N2 AND TURN RIGHT (EAST), PROCEED INTO APPROVED TAXI RANK IN KWAMBOTHO. OFFLOAD, LOAD AND RETURN ALC ROUTE IN REVERSE.</li> <li>22026022026000052015 - HARDING TURN LEFT TO FIELD STREET UPON REACHING THE INTERSECTION, TURN LEFT INTO STREE</li></ul>					
<ul> <li>FROM APPROVED TAXI RANK IN HARDING TURN LEFT TO FIELD STREET UPON REACHING THE INTERSECTION, YOU TURN LEFT INTO ADVRAD ROUTE IN REVERSE.</li> <li>12.4 22026D22026D00052013 - HARDING TAXI RANK TO WEZA SAWMILL.</li> <li>FROM APPROVED TAXI RANK IN HARDING TURN LEFT TO FIELD STREET UPON REACHING THE INTERSECTION, TURN LEFT INTO STREET UNTIL YOU APPROACH THE LIVINGSTONE / HAWKINS STREET INTERSECTION; TURN RIGHT INTO HAWKINS STREET LEAD ROUTE IN REVERSE.</li> <li>12.5 22026D2026D00052014 - HARDING TAXI RANK TO KWA MBOTHO.</li> <li>FROM APPROVED TAXI RANK IN HARDING TURN LEFT TO FIELD STREET UPON REACHING THE INTERSECTION TURN LEFT INTO STREET UNTIL APPROACHING THE LIVINGSTONE / HAWKINS STREET INTERSECTION, TURN RIGHT INTO HAWKINS STREET LAND AND TURN RIGHT (EAST), PROCEED INTO APPROVED TAXI RANK IN KWAMBOTHO.</li> <li>FROM APPROVED TAXI RANK IN HARDING TURN LEFT TO FIELD STREET UPON REACHING THE INTERSECTION TURN LEFT INTO STREET UNTIL APPROACHING THE LIVINGSTONE / HAWKINS STREET INTERSECTION, TURN RIGHT INTO HAWKINS STREET LAND ALONG NZ AND TURN RIGHT (EAST), PROCEED INTO APPROVED TAXI RANK IN KWAMBOTHO. OFFLOAD, LOAD AND RETURN ALOR ROUTE IN REVERSE.</li> <li>12.6 22026D2026D00052015 - HARDING TO SANTOMBE</li> <li>FROM APPROVED TAXI RANK IN HARDING TURN LEFT TO FIELD STREET UPON REACHING THE INTERSECTION, TURN LEFT INTO STREET UNTIL APPROACHING TO SANTOMBE</li> <li>FROM APPROVED TAXI RANK IN HARDING TURN LEFT TO FIELD STREET UPON REACHING THE INTERSECTION, TURN LEFT INTO AND TURN RIGHT (EAST), PROCEED INTO APPROVED TAXI RANK IN SANTOMBE. OFFLOAD, LOAD AND RETURN ALON ROUTE IN REVERSE.</li> </ul>	LEADING TO N2.				
<ul> <li>FROM APPROVED TAXI RANK IN HARDING TURN LEFT TO FIELD STREET UPON REACHING THE INTERSECTION, TURN LEFT INTO STREET UNTIL YOU APPROACH THE LIVINGSTONE / HAWKINS STREET INTERSECTION; TURN RIGHT INTO HAWKINS STREET LEPPROCEED ALONG N2 AND TURN LEFT (WEZA ROAD) INTO APPROVED TAXI RANK IN SAWMILL. OFFLOAD, LOAD AND RETURN AL ROUTE IN REVERSE.</li> <li>12.5 22026D2000502014 - HARDING TAXI RANK TO KWA MBOTHO.</li> <li>FROM APPROVED TAXI RANK IN HARDING TURN LEFT TO FIELD STREET UPON REACHING THE INTERSECTION TURN LEFT INTO STREET ULINGSTONE / HAWKINS STREET INTERSECTION, TURN RIGHT INTO HAWKINS STREET LEAD ALONG N2 AND TURN RIGHT (EAST), PROCEED INTO APPROVED TAXI RANK IN KWAMBOTHO. OFFLOAD, LOAD AND RETURN ALONG N2 AND TURN RIGHT (EAST), PROCEED INTO APPROVED TAXI RANK IN KWAMBOTHO. OFFLOAD, LOAD AND RETURN ALONG N2 AND TURN RIGHT (EAST), PROCEED INTO APPROVED TAXI RANK IN KWAMBOTHO. OFFLOAD, LOAD AND RETURN ALONG N2 AND TURN RIGHT (EAST), PROCEED INTO APPROVED TAXI RANK IN KWAMBOTHO. OFFLOAD, LOAD AND RETURN ALONG N2 AND TURN RIGHT (EAST), PROCEED INTO APPROVED TAXI RANK IN KWAMBOTHO. OFFLOAD, LOAD AND RETURN ALONG N2 AND TURN RIGHT (EAST), PROCEED INTO APPROVED TAXI RANK IN KWAMBOTHO. OFFLOAD, LOAD AND RETURN ALONG N2 AND TURN RIGHT (EAST), PROCEED INTO APPROVED TAXI RANK IN KWAMBOTHO. OFFLOAD, LOAD AND RETURN ALONG STREET UNTIL APPROACHING TURN LEFT TO FIELD STREET UPON REACHING THE INTERSECTION, TURN LEFT INTO STREET UNTIL APPROACHING IVINGSTONE / HAWKINS STREET INTERSECTION, TURN RIGHT INTO HAWKINS STREET LEAD AND CONG N2 AND TURN RIGHT (EAST), PROCEED INTO APPROVED TAXI RANK IN SANTOMBE. OFFLOAD, LOAD AND RETURN ALONG N2 AND TURN RIGHT (EAST), PROCEED INTO APPROVED TAXI RANK IN SANTOMBE. OFFLOAD, LOAD AND RETURN ALONG ROUTE IN REVERSE.</li> </ul>	DING TO N2. PROCEED				
STREET UNTIL YOU APPROACH THE LIVINGSTONE / HAWKINS STREET INTERSECTION; TURN RIGHT INTO HAWKINS STREET LEA PROCEED ALONG N2 AND TURN LEFT (WEZA ROAD) INTO APPROVED TAXI RANK IN SAWMILL. OFFLOAD, LOAD AND RETURN AL ROUTE IN REVERSE.           12.5         22026D22026D00052014 - HARDING TAXI RANK TO KWA MBOTHO.           FROM APPROVED TAXI RANK IN HARDING TURN LEFT TO FIELD STREET UPON REACHING THE INTERSECTION TURN LEFT INTO STREET UNTIL APPROACHING THE LIVINGSTONE / HAWKINS STREET INTERSECTION, TURN RIGHT INTO HAWKINS STREET LEAD ALONG N2 AND TURN RIGHT (EAST), PROCEED INTO APPROVED TAXI RANK IN KWAMBOTHO. OFFLOAD, LOAD AND RETURN ALO ROUTE IN REVERSE.           12.6         22026D2026D00052015 - HARDING TO SANTOMBE FROM APPROVED TAXI RANK IN HARDING TURN LEFT TO FIELD STREET UPON REACHING THE INTERSECTION, TURN LEFT INTO STREET UNTIL APPROACHING IN LEFT TO FIELD STREET UPON REACHING THE INTERSECTION, TURN LEFT INTO ALONG N2 AND TURN RIGHT (EAST), PROCEED INTO APPROVED TAXI RANK IN SANTOMBE FROM APPROVED TAXI RANK IN HARDING TURN LEFT TO FIELD STREET UPON REACHING THE INTERSECTION, TURN LEFT INTO STREET UNTIL APPROACHING LIVINGSTONE / HAWKINS STREET INTERSECTION, TURN RIGHT INTO HAWKINS STREET LEADING ALONG N2 AND TURN RIGHT (EAST), PROCEED INTO APPROVED TAXI RANK IN SANTOMBE. OFFLOAD, LOAD AND RETURN ALON ROUTE IN REVERSE.					
<ul> <li>FROM APPROVED TAXI RANK IN HARDING TURN LEFT TO FIELD STREET UPON REACHING THE INTERSECTION TURN LEFT INTO STREET UNTIL APPROACHING THE LIVINGSTONE / HAWKINS STREET INTERSECTION, TURN RIGHT INTO HAWKINS STREET LEAD ALONG N2 AND TURN RIGHT (EAST), PROCEED INTO APPROVED TAXI RANK IN KWAMBOTHO. OFFLOAD, LOAD AND RETURN ALOR ROUTE IN REVERSE.</li> <li>22026D22026D00052015 - HARDING TO SANTOMBE</li> <li>FROM APPROVED TAXI RANK IN HARDING TURN LEFT TO FIELD STREET UPON REACHING THE INTERSECTION, TURN LEFT INTO STREET UNTIL APPROACHING LIVINGSTONE / HAWKINS STREET INTERSECTION, TURN RIGHT INTO HAWKINS STREET LEADING ALONG N2 AND TURN RIGHT (EAST), PROCEED INTO APPROVED TAXI RANK IN SANTOMBE. OFFLOAD, LOAD AND RETURN ALON ROUTE IN REVERSE.</li> </ul>	ADING TO N2.				
STREET UNTIL APPROACHING THE LIVINGSTONE / HAWKINS STREET INTERSECTION, TURN RIGHT INTO HAWKINS STREET LEAD ALONG N2 AND TURN RIGHT (EAST), PROCEED INTO APPROVED TAXI RANK IN KWAMBOTHO. OFFLOAD, LOAD AND RETURN ALC ROUTE IN REVERSE. 12.6 22026D2026D00052015 - HARDING TO SANTOMBE FROM APPROVED TAXI RANK IN HARDING TURN LEFT TO FIELD STREET UPON REACHING THE INTERSECTION, TURN LEFT INTO STREET UNTIL APPROACHING LIVINGSTONE / HAWKINS STREET INTERSECTION, TURN RIGHT INTO HAWKINS STREET LEADING ALONG N2 AND TURN RIGHT (EAST), PROCEED INTO APPROVED TAXI RANK IN SANTOMBE. OFFLOAD, LOAD AND RETURN ALON ROUTE IN REVERSE.					
FROM APPROVED TAXI RANK IN HARDING TURN LEFT TO FIELD STREET UPON REACHING THE INTERSECTION, TURN LEFT INTC STREET UNTIL APPROACHING LIVINGSTONE / HAWKINS STREET INTERSECTION, TURN RIGHT INTO HAWKINS STREET LEADING ALONG N2 AND TURN RIGHT (EAST), PROCEED INTO APPROVED TAXI RANK IN SANTOMBE. OFFLOAD, LOAD AND RETURN ALON ROUTE IN REVERSE.	DING TO N2. PROCEED				
STREET UNTIL APPROACHING LIVINGSTONE / HAWKINS STREET INTERSECTION, TURN RIGHT INTO HAWKINS STREET LEADING ALONG N2 AND TURN RIGHT (EAST), PROCEED INTO APPROVED TAXI RANK IN SANTOMBE. OFFLOAD, LOAD AND RETURN ALON ROUTE IN REVERSE.					
12.7 22026D22026D00052016 - HARDING TAXI RANK TO NYUSWA.	TO N2. PROCEED				
FROM APPROVED TAXI RANK IN HARDING TURN LEFT TO FIELD STREET UPON REACHING THE INTERSECTION, YOU TURN LEFT STREET UNTIL YOU APPROACH THE LIVINGSTONE / HAWKINS STREET INTERSECTION; TURN RIGHT INTO HAWKINS STREET LE/ PROCEED ALONG N2 AND TURN RIGHT (EAST), PROCEED INTO APPROVED TAXI RANK IN NYUSWA. OFFLOAD, LOAD AND RETUR FORWARD ROUTE IN REVERSE.	ADING TO N2.				
12.8 22026D22026D00052017 - HARDING TO RIETVLEI					
FROM APPROVED TAXI RANK IN HARDING TURN LEFT TO FIELD STREET UPON REACHING THE INTERSECTION, TURN LEFT INTC STREET UNTIL APPROACHING THE LIVINGSTONE/HAWKINS STREET INTERSECTION; TURN RIGHT INTO HAWKINS STREET LEAD ALONG N2 AND TURN LEFT (WEZA) PROCEED UNTIL YOU JOIN R56 (MANUBER) AND TURN RIGHT AND PROCEED INTO APPROVE RIETVLEI. OFFLOAD, LOAD AND RETURN ALONG THE FORWARD ROUTE IN REVERSE.	NG TO N2. PROCEED				
12.9 22026D22026D00052019 - HARDING TO KWA-GQIGQA					
FROM APPROVED TAXI RANK IN HARDING TURN LEFT TO FIELD STREET UPON REACHING THE INTERSECTION, LEFT INTO LIVIN UNTIL APPROACHING THE LIVINGSTONE / HAWKINS STREET INTERSECTION, TURN RIGHT INTO HAWKINS STREET LEADING TO STREET TURN LEFT AND PROCEED ALONG BIZANA ROAD UNTIL YOU TURN TO THE LEFT TO KWA-GQIGQA ROAD P327 AND PRO APPROVED TAXI RANK. OFFLOAD, LOAD AND RETURN ALONG THE FORWARD ROUTE IN REVERSE.	N2. AT HAWKINS				
12.10 22026D22026D00052020 - HARDING TO KWAMACHI					
FROM APPROVED TAXI RANK IN HARDING TURN TO FIELD STREET UPON REACHING THE LIVINGSTONE / FIELD STREET INTERS LEFT INTO LIVINGSTONE STREET UNTIL YOU APPROACH THE LIVINGSTONE / HAWKINS STREET YOU TURN TO THE LEFT AND PI ROAD UNTIL YOU TURN TO THE LEFT TO KWAMACHI ROAD P58 AND PROCEED INTO APPROVED TAXI RANK. OFFLOAD, LOAD AN THE FORWARD ROUTE IN REVERSE.	ROCEED WITH BIZANA				

		transport		GAZETTE	
9		Department: Transport		LGKZNG10-2023-JUN	
~		Province of KwaZulu-Natal		REGION: ALL	
1)	Application Nur	nber: APP0155452	2)	Gazette Number: LGKZNG10-2023-JUN	
3)	Applicant: MR N ID NO. 76060654 Association: TH		4)	Applicant Address: PO BOX 323 HARDING	
5)	Existing Licenc ID NO. NOT APP	e Holder: NOT APPLICABLE PLICABLE	6)	4680 Existing Licence Holder Address: NOT APPLICABLE	
7)	Type of applica	tion: NEW OPERATING LICENCE	8)	Operating Licence Number: NOTAVAILABLE	
9)	Vehicle Type: N	IINIBUS	10)	1 X 15 (SEATED) + 0 (STANDING)	
11)	Region: UGU-O	GWINI			
12.1	22026D22026D0	0052010 - HARDING TAXI RANK TO EGUGWINI.			
	STREET UNTIL / PROCEED ALON	APPROACHING THE LIVINGSTONE / HAWKINS STREET IN	ITERSECTIC	CHING THE INTERSECTION, TURN LEFT INTO LIVINGSTONE IN; TURN RIGHT INTO HAWKINS STREET LEADING TO N2. E LEFT TO UMZIMKULU ROAD AND PROCEED INTO APPROVED ITE IN REVERSE.	
12.2	22026D22026D0	0052011 - HARDING TO KWA-JALI			
	STREET UNTIL	APPROACHING THE LIVINGSTONE / HAWKINS STREET IN	ITERSECTIC	CHING THE INTERSECTION, TURN LEFT INTO LIVINGSTONE NI: AND TURN RIGHT INTO HAWKINS STREET LEADING TO N2. EFT (WEZA ROAD), PROCEED AGAIN INTO APPROVED TAXI RANK N REVERSE.	
12.3	22026D22026D00052012 - HARDING TO EKHWEZI FROM APPROVED TAXI RANK IN HARDING TURN LEFT TO FIELD STREET UPON REACHING THE INTERSECTION, YOU TURN LEFT INTO LIVINGSTONE STREET UNTIL APPROACHING THE LIVINGSTONE / HAWKINS STREET INTERSECTION; TURN RIGHT INTO HAWKINS STREET LEADING TO N2. PROCEED ALONG N2 AND TURN LEFT (WEST) PROCEEDS INTO APPROVED TAXI RANK IN IKHWEZI (WEZA ROAD). OFFLOAD, LOAD AND RETURN ALONG THE FORWARD ROUTE IN REVERSE.				
12.4	22026D22026D0	0052013 - HARDING TAXI RANK TO WEZA SAWMILL.			
	STREET UNTIL	YOU APPROACH THE LIVINGSTONE / HAWKINS STREET NG N2 AND TURN LEFT (WEZA ROAD) INTO APPROVED T	INTERSECT	CHING THE INTERSECTION, TURN LEFT INTO LIVINGSTONE ON: TURN RIGHT INTO HAWKINS STREET LEADING TO N2. I SAWMILL. OFFLOAD, LOAD AND RETURN ALONG THE FORWARD	
12.5	22026D22026D0	0052014 - HARDING TAXI RANK TO KWA MBOTHO.			
	STREET UNTIL /	APPROACHING THE LIVINGSTONE / HAWKINS STREET IN TURN RIGHT (EAST), PROCEED INTO APPROVED TAXI R	ITERSECTIC	CHING THE INTERSECTION TURN LEFT INTO LIVINGSTONE IN, TURN RIGHT INTO HAWKINS STREET LEADING TO N2. PROCEED IMBOTHO. OFFLOAD, LOAD AND RETURN ALONG THE FORWARD	
12.6	22026D22026D0	0052015 - HARDING TO SANTOMBE			
	STREET UNTIL /	APPROACHING LIVINGSTONE / HAWKINS STREET INTER TURN RIGHT (EAST), PROCEED INTO APPROVED TAXI R	SECTION, T	CHING THE INTERSECTION, TURN LEFT INTO LIVINGSTONE JRN RIGHT INTO HAWKINS STREET LEADING TO N2. PROCEED TOMBE. OFFLOAD, LOAD AND RETURN ALONG THE FORWARD	
12.7	22026D22026D0	0052016 - HARDING TAXI RANK TO NYUSWA.			
	FROM APPROVED TAXI RANK IN HARDING TURN LEFT TO FIELD STREET UPON REACHING THE INTERSECTION, YOU TURN LEFT INTO LIVINGSTONE STREET UNTIL YOU APPROACH THE LIVINGSTONE / HAWKINS STREET INTERSECTION; TURN RIGHT INTO HAWKINS STREET LEADING TO N2. PROCEED ALONG N2 AND TURN RIGHT (EAST), PROCEED INTO APPROVED TAXI RANK IN NYUSWA. OFFLOAD, LOAD AND RETURN ALONG THE FORWARD ROUTE IN REVERSE.				
12.8	22026D22026D0	0052017 - HARDING TO RIETVLEI			
	FROM APPROVED TAXI RANK IN HARDING TURN LEFT TO FIELD STREET UPON REACHING THE INTERSECTION, TURN LEFT INTO LIVINGSTONE STREET UNTIL APPROACHING THE LIVINGSTONE/HAWKINS STREET INTERSECTION; TURN RIGHT INTO HAWKINS STREET LEADING TO N2. PROCEED ALONG N2 AND TURN LEFT (WEZA) PROCEED UNTIL YOU JOIN R56 (MANUBER) AND TURN RIGHT AND PROCEED INTO APPROVED TAXI RANK IN RIETVLEI. OFFLOAD, LOAD AND RETURN ALONG THE FORWARD ROUTE IN REVERSE.				
12.9	22026D22026D0	0052019 - HARDING TO KWA-GQIGQA			
	FROM APPROVED TAXI RANK IN HARDING TURN LEFT TO FIELD STREET UPON REACHING THE INTERSECTION, LEFT INTO LIVINGSTONE STREET UNTIL APPROACHING THE LIVINGSTONE / HAWKINS STREET INTERSECTION, TURN RIGHT INTO HAWKINS STREET LEADING TO N2. AT HAWKINS STREET TURN LEFT AND PROCEED ALONG BIZANA ROAD UNTIL YOU TURN TO THE LEFT TO KWA-GQIGQA ROAD P327 AND PROCEED INTO APPROVED TAXI RANK. OFFLOAD, LOAD AND RETURN ALONG THE FORWARD ROUTE IN REVERSE.				
12.10	22026D22026D0	0052020 - HARDING TO KWAMACHI			
	FROM APPROVED TAXI RANK IN HARDING TO KWAIMACHI FROM APPROVED TAXI RANK IN HARDING TURN TO FIELD STREET UPON REACHING THE LIVINGSTONE / FIELD STREET INTERSECTION, YOU TURN LEFT INTO LIVINGSTONE STREET UNTIL YOU APPROACH THE LIVINGSTONE / HAWKINS STREET YOU TURN TO THE LEFT AND PROCEED WITH BIZANA ROAD UNTIL YOU TURN TO THE LEFT TO KWAMACHI ROAD P58 AND PROCEED INTO APPROVED TAXI RANK. OFFLOAD, LOAD AND RETURN ALONG THE FORWARD ROUTE IN REVERSE.				

		<b>transport</b> Department: Transport Province of KwaZulu-Natal		GAZETTE LGKZNG10-2023-JUN REGION: ALL	
1)	Application Nur	nber: APP0155453	2)	Gazette Number: LGKZNG10-2023-JUN	
3)	Applicant: MR N ID NO. 76060654 Association: TH		4)	Applicant Address: PO BOX 323 HARDING	
5)	Existing Licenc ID NO. NOT APP	e Holder: NOT APPLICABLE PLICABLE	6)	4680 Existing Licence Holder Address: NOT APPLICABLE	
7)	Type of application	tion: NEW OPERATING LICENCE	8)	Operating Licence Number: NOTAVAILABLE	
9)	Vehicle Type: N		2, 10)	1 X 15 (SEATED) + 0 (STANDING)	
11)	Region: UGU-O		,		
12.1		0052010 - HARDING TAXI RANK TO EGUGWINI.			
	FROM APPROVED TAXI RANK IN HARDING TAXI RANK TO EGOGWINI. FROM APPROVED TAXI RANK IN HARDING TURN LEFT TO FIELD STREET UPON REACHING THE INTERSECTION, TURN LEFT INTO LIVINGSTONE STREET UNTIL APPROACHING THE LIVINGSTONE / HAWKINS STREET INTERSECTION; TURN RIGHT INTO HAWKINS STREET LEADING TO N2. PROCEED ALONG N2 AND TURN TO THE RIGHT, PROCEED UNTIL YOU TURN TO THE LEFT TO UMZIMKULU ROAD AND PROCEED INTO APPROVED TAXI RANK IN GUGWINI. OFFLOAD. LOAD AND RETURN ALONG THE FORWARD ROUTE IN REVERSE.				
12.2	22026D22026D0	0052011 - HARDING TO KWA-JALI			
	FROM APPROVED TAXI RANK IN HARDING TURN LEFT TO FIELD STREET UPON REACHING THE INTERSECTION, TURN LEFT INTO LIVINGSTONE STREET UNTIL APPROACHING THE LIVINGSTONE / HAWKINS STREET INTERSECTION; AND TURN RIGHT INTO HAWKINS STREET LEADING TO N2. PROCEED ALONG N2 AND TURN LEFT (WEST), PROCEED UNTIL TURNING TO THE LEFT (WEZA ROAD), PROCEED AGAIN INTO APPROVED TAXI RANK IN KWA-JALI (D862). OFFLOAD, LOAD AND RETURN ALONG THE FORWARD ROUTE IN REVERSE.				
12.3	22026D22026D00052012 - HARDING TO EKHWEZI FROM APPROVED TAXI RANK IN HARDING TURN LEFT TO FIELD STREET UPON REACHING THE INTERSECTION, YOU TURN LEFT INTO LIVINGSTONE STREET UNTIL APPROACHING THE LIVINGSTONE / HAWKINS STREET INTERSECTION; TURN RIGHT INTO HAWKINS STREET LEADING TO N2. PROCEED ALONG N2 AND TURN LEFT (WEST) PROCEEDS INTO APPROVED TAXI RANK IN IKHWEZI (WEZA ROAD). OFFLOAD, LOAD AND RETURN ALONG THE FORWARD ROUTE IN REVERSE.				
12.4	22026D22026D0	0052013 - HARDING TAXI RANK TO WEZA SAWMILL.			
	STREET UNTIL	YOU APPROACH THE LIVINGSTONE / HAWKINS STREET IN NG N2 AND TURN LEFT (WEZA ROAD) INTO APPROVED TA	NTERSECT	ACHING THE INTERSECTION, TURN LEFT INTO LIVINGSTONE ION; TURN RIGHT INTO HAWKINS STREET LEADING TO N2. N SAWMILL. OFFLOAD, LOAD AND RETURN ALONG THE FORWARD	
12.5	22026D22026D0	0052014 - HARDING TAXI RANK TO KWA MBOTHO.			
	STREET UNTIL /	APPROACHING THE LIVINGSTONE / HAWKINS STREET INT TURN RIGHT (EAST), PROCEED INTO APPROVED TAXI RA	TERSECTIO	ACHING THE INTERSECTION TURN LEFT INTO LIVINGSTONE DN, TURN RIGHT INTO HAWKINS STREET LEADING TO N2. PROCEED AMBOTHO. OFFLOAD, LOAD AND RETURN ALONG THE FORWARD	
12.6	22026D22026D0	0052015 - HARDING TO SANTOMBE			
	STREET UNTIL /	APPROACHING LIVINGSTONE / HAWKINS STREET INTERS TURN RIGHT (EAST), PROCEED INTO APPROVED TAXI RA	ECTION, T	ACHING THE INTERSECTION, TURN LEFT INTO LIVINGSTONE URN RIGHT INTO HAWKINS STREET LEADING TO N2. PROCEED ITOMBE. OFFLOAD, LOAD AND RETURN ALONG THE FORWARD	
12.7	22026D22026D0	0052016 - HARDING TAXI RANK TO NYUSWA.			
	STREET UNTIL Y	YOU APPROACH THE LIVINGSTONE / HAWKINS STREET IN	NTERSECT	ACHING THE INTERSECTION, YOU TURN LEFT INTO LIVINGSTONE ION; TURN RIGHT INTO HAWKINS STREET LEADING TO N2. ANK IN NYUSWA. OFFLOAD, LOAD AND RETURN ALONG THE	
12.8	22026D22026D0	0052017 - HARDING TO RIETVLEI			
	FROM APPROVED TAXI RANK IN HARDING TURN LEFT TO FIELD STREET UPON REACHING THE INTERSECTION, TURN LEFT INTO LIVINGSTONE STREET UNTIL APPROACHING THE LIVINGSTONE/HAWKINS STREET INTERSECTION; TURN RIGHT INTO HAWKINS STREET LEADING TO N2. PROCEED ALONG N2 AND TURN LEFT (WEZA) PROCEED UNTIL YOU JOIN R56 (MANUBER) AND TURN RIGHT AND PROCEED INTO APPROVED TAXI RANK IN RIETVLEI. OFFLOAD, LOAD AND RETURN ALONG THE FORWARD ROUTE IN REVERSE.				
12.9	22026D22026D0	0052019 - HARDING TO KWA-GQIGQA			
	UNTIL APPROAD	CHING THE LIVINGSTONE / HAWKINS STREET INTERSECT	TION, TURN JRN TO TH	ACHING THE INTERSECTION, LEFT INTO LIVINGSTONE STREET I RIGHT INTO HAWKINS STREET LEADING TO N2. AT HAWKINS E LEFT TO KWA-GQIGQA ROAD P327 AND PROCEED INTO ITE IN REVERSE.	
12.10	22026D22026D0	0052020 - HARDING TO KWAMACHI			
	LEFT INTO LIVIN ROAD UNTIL YO	IGSTONE STREET UNTIL YOU APPROACH THE LIVINGSTO	ONE / HAW	IG THE LIVINGSTONE / FIELD STREET INTERSECTION, YOU TURN KINS STREET YOU TURN TO THE LEFT AND PROCEED WITH BIZANA O APPROVED TAXI RANK. OFFLOAD, LOAD AND RETURN ALONG	

	transpor	t		GAZETTE	
Q	Department:			LGKZNG10-2023-JUN	
- 4	Transport			REGION: ALL	
	Province of Kw	aZulu-Natal		REGION: ALL	
1)	Application Number: APP0155563	2)		Gazette Number: LGKZNG10-2023-JUN	
3)	Applicant: MS CWELE ID NO. 6212315671086 Association: THUTHUKANI TAXI ASS	4) SOCIATION (HARDING)		Applicant Address: PO BOX 610 HARDING 4680	
5)	Existing Licence Holder: NOT APPLI ID NO. NOT APPLICABLE	CABLE 6)		Existing Licence Holder Address: NOT APPLICABLE	
7)	Type of application: NEW OPERATIN	IG LICENCE 8)		Operating Licence Number: NOTAVAILABLE	
9)	Vehicle Type: MINIBUS	10)		1 X 15 (SEATED) + 0 (STANDING)	
11)	Region: UGU-OGWINI				
12.1	2100HE32019O10150038 - HARDING TO	MATATIELE			
	LIVINGSTONE STREET UNTIL YOU APP	ROACH LIVINGSTONE HAWKINS STREET I D VIA KOKSTAD (OFF LOAD), CEDARVILLE	NTE	ET, UPON REACHING THE INTERSECTION TURN LEFT INTO ERSECTION, TURN RIGHT INTO HAWKINS STREET LEADING TO N2, FF – LOAD ) PROCEED UNTIL YOU REACH MATATIELE TAXI RANK	
12.2	2100HE61002P10150056 - HARDING TO	CARLETONVILLE (NW)			
	LIVINGSTONE STREET UNTIL YOU APP AT N2 JOIN R56, PASS UMZIMKULU, IXO	ROACH LIVINGSTONE /HAWKINS STREET	INTE VILL	UPON REACHING THE INTERSECTION TURN LEFT INTO ERSECTION, TURN RIGHT INTO HAWKINS STREET LEADING TO N2 LERS, VEREENINING (DROP & PASS), JOIN M2 TO CARTONVILLE E THE SAME ROUTE.	
12.3	22026D11008Z10052026 - HARDING TO	JOHANNESBURG			
	21. FROM APPROVED TAXI RANK HARDING PROCEED ALONG HAWKINS STREET INTO N2, JOIN R56, PASS UMZIMKHULU, RICHMOND, THORNVILLE, AND JOIN ALEXANDRA ROAD INTO COMMERCIAL STREET IN PIETERMARITZBURG, JOIN N3 AND PASS HOWICK, MOOI RIVER, HARRISMITH, WARDEN, VILLIERS, HEIDELBERG, BOKSBURG, SPRUIT, ALBERTON AND JOINING M2 TO RISSIK STREET AND TURN RIGHT INTO DE VILLIERS IN JOHANNESBURG PARK CITY TAXI RANK AND PROCEED INTO APPROVED TAXI RANK IN JOHANNESBURG. OFFLOAD, LOAD AND RETURN ALONG THE FORWARD ROUTE IN REVERSE.				
12.4	22026D21004R10052004 - HARDING TAX	KI RANK TO DURBAN.			
	APPROVED TAXI RANK IN HARDING, TURN LEFT TO FIELD STREET UPON REACHING THE INTERSECTION, TURN LEFT INTO LIVINGSTONE STREET UNTIL APPROACHING LIVINGSTONE / HAWKINS STREET INTERSECTION, TURN RIGHT INTO HAWKINS STREET LEADING TO N2. PROCEED ALONG N2 AND TURN TO THE RIGHT (EAST) PROCEED AND TURN LEFT INTO JOYNER ROAD, TURN LEFT INTO PROSPECTON ROAD, TURN RIGHT TO WILCOX ROAD, TURN RIGHT TO OLD MAIN ROAD (TE HUIS), TURN RIGHT TO MOBENI ROAD JOIN HIMALAYAS ROAD (PENDLEBURY ROAD), TO RANK 59A (OFFLOAD & LOAD), (SWINTON ROAD), PROCEED TO N2 UNTIL YOU JOIN SMITH STREET, WARWICK AVENUE, OLD DUTCH ROAD, CENTENARY UNTIL YOU JOIN SMITH STREET, WARWICK AVENUE, OLD DUTCH ROAD, CENTENARY UNTIL YOU REACH RANK B. OFFLOAD, LOAD AND RETURN ALONG THE FORWARD ROUTE IN REVERSE.				
12.5	22026D22024E10052009 - HARDING TAX	KI RANK TO KOKSTAD.			
	STREET UNTIL YOU APPROACH THE LI	VINGSTONE / HAWKINS STREET INTERSE (WEST) JOIN R56 AND PROCEED INTO APP	CTIC	EACHING THE INTERSECTION, TURN LEFT INTO LIVINGSTONE ON TURN RIGHT INTO HAWKINS STREET LEADING TO N2. DVED TAXI RANK IN KOKSTAD TAXI RANK OFFLOAD, LOAD AND	
12.6	22026D22026D00052007 - HARDING TAX	KI RANK TO IZINGOLWENI.			
	FROM APPROVED TAXI RANK IN HARDING, TURN LEFT INTO FIELD STREET UPON REACHING THE INTERSECTION YOU TURN LEFT INTO LIVINGSTONE STREET UNTIL YOU APPROACH THE LIVINGSTONE / HAWKINS STREET INTERSECTION; TURN RIGHT INTO HAWKINS STREET LEADING TO N2. PROCEED ALONG N2AND TURN TO THE RIGHT (EAST) PROCEED UNTIL YOU TURN TO THE RIGHT INTO APPROVED TAXI RANK IN IZINGOLWENI. OFFLOAD, LOAD AND RETURN ALONG THE FORWARD ROUTE IN REVERSE.				
12.7	22026D22026D00052010 - HARDING TAX	KI RANK TO EGUGWINI.			
	STREET UNTIL APPROACHING THE LIV PROCEED ALONG N2 AND TURN TO TH	INGSTONE / HAWKINS STREET INTERSEC	TION THE	CHING THE INTERSECTION, TURN LEFT INTO LIVINGSTONE N; TURN RIGHT INTO HAWKINS STREET LEADING TO N2. E LEFT TO UMZIMKULU ROAD AND PROCEED INTO APPROVED TE IN REVERSE.	
12.8	22026D22026D00052011 - HARDING TO	KWA-JALI			
	STREET UNTIL APPROACHING THE LIV PROCEED ALONG N2 AND TURN LEFT	INGSTONE / HAWKINS STREET INTERSEC	TION E LE	CHING THE INTERSECTION, TURN LEFT INTO LIVINGSTONE N; AND TURN RIGHT INTO HAWKINS STREET LEADING TO N2. EFT (WEZA ROAD), PROCEED AGAIN INTO APPROVED TAXI RANK N REVERSE.	
12.9	STREET UNTIL APPROACHING THE LIV	ING TURN LEFT TO FIELD STREET UPON F INGSTONE / HAWKINS STREET INTERSEC	TION	CHING THE INTERSECTION, YOU TURN LEFT INTO LIVINGSTONE IN; TURN RIGHT INTO HAWKINS STREET LEADING TO N2. PROCEED WEZI (WEZA ROAD). OFFLOAD, LOAD AND RETURN ALONG THE	
12.10	22026D22026D00052013 - HARDING TAX	KI RANK TO WEZA SAWMILL.			
	STREET UNTIL YOU APPROACH THE LI	VINGSTONE / HAWKINS STREET INTERSE	CTIC	CHING THE INTERSECTION, TURN LEFT INTO LIVINGSTONE ON; TURN RIGHT INTO HAWKINS STREET LEADING TO N2. I SAWMILL. OFFLOAD, LOAD AND RETURN ALONG THE FORWARD	
12.11	22026D22026D00052014 - HARDING TAX	KI RANK TO KWA MBOTHO.			
	STREET UNTIL APPROACHING THE LIV	INGSTONE / HAWKINS STREET INTERSEC	TION	CHING THE INTERSECTION TURN LEFT INTO LIVINGSTONE IN, TURN RIGHT INTO HAWKINS STREET LEADING TO N2. PROCEED MBOTHO. OFFLOAD, LOAD AND RETURN ALONG THE FORWARD	

transport GAZETTE Department: LGKZNG10-2023-JUN Transport **REGION: ALL** Province of KwaZulu-Natal 12.12 22026D22026D00052015 - HARDING TO SANTOMBE FROM APPROVED TAXI RANK IN HARDING TURN LEFT TO FIELD STREET UPON REACHING THE INTERSECTION, TURN LEFT INTO LIVINGSTONE STREET UNTIL APPROACHING LIVINGSTONE / HAWKINS STREET INTERSECTION, TURN RIGHT INTO HAWKINS STREET LEADING TO N2. PROCEED ALONG N2 AND TURN RIGHT (EAST), PROCEED INTO APPROVED TAXI RANK IN SANTOMBE. OFFLOAD, LOAD AND RETURN ALONG THE FORWARD ROUTE IN REVERSE 12.13 22026D22026D00052016 - HARDING TAXI RANK TO NYUSWA. FROM APPROVED TAXI RANK IN HARDING TURN LEFT TO FIELD STREET UPON REACHING THE INTERSECTION, YOU TURN LEFT INTO LIVINGSTONE STREET UNTIL YOU APPROACH THE LIVINGSTONE / HAWKINS STREET INTERSECTION; TURN RIGHT INTO HAWKINS STREET LEADING TO N2. PROCEED ALONG N2 AND TURN RIGHT (EAST), PROCEED INTO APPROVED TAXI RANK IN NYUSWA. OFFLOAD, LOAD AND RETURN ALONG THE FORWARD ROUTE IN REVERSE. 22026D22026D00052017 - HARDING TO RIETVLEI 12.14 FROM APPROVED TAXI RANK IN HARDING TURN LEFT TO FIELD STREET UPON REACHING THE INTERSECTION, TURN LEFT INTO LIVINGSTONE STREET UNTIL APPROVED TAA NAME IN THADING TONG TONE IT TO FIELD STREET UNTERSECTION; TURN RIGHT INTO HAWKINS STREET LEADING TO N.2. PROCEED ALONG N2 AND TURN LEFT (WEZA) PROCEED UNTIL YOU JOIN R56 (MANUBER) AND TURN RIGHT AND PROCEED INTO APPROVED TAXI RANK IN RIETVLEI. OFFLOAD, LOAD AND RETURN ALONG THE FORWARD ROUTE IN REVERSE. 12.15 22026D22026D00052019 - HARDING TO KWA-GQIGQA FROM APPROVED TAXI RANK IN HARDING TURN LEFT TO FIELD STREET UPON REACHING THE INTERSECTION, LEFT INTO LIVINGSTONE STREET UNTIL APPROACHING THE LIVINGSTONE / HAWKINS STREET INTERSECTION, TURN RIGHT INTO HAWKINS STREET LEADING TO N2. AT HAWKINS STREET TURN LEFT AND PROCEED ALONG BIZANA ROAD UNTIL YOU TURN TO THE LEFT TO KWA-GQIGQA ROAD P327 AND PROCEED INTO APPROVED TAXI RANK. OFFLOAD, LOAD AND RETURN ALONG THE FORWARD ROUTE IN REVERSE. 12.16 22026D22026D00052020 - HARDING TO KWAMACH FROM APPROVED TAXI RANK IN HARDING TURN TO FIELD STREET UPON REACHING THE LIVINGSTONE / FIELD STREET INTERSECTION. YOU TURN LEFT INTO LIVINGSTONE STREET UNTIL YOU APPROACH THE LIVINGSTONE / HAWKINS STREET YOU TURN TO THE LEFT AND PROCEED WITH BIZAMA ROAD UNTIL YOU TURN TO THE LEFT TO KWAMACHI ROAD P58 AND PROCEED INTO APPROVED TAXI RANK. OFFLOAD, LOAD AND RETURN ALONG THE FORWARD ROUTE IN REVERSE 22026D22026D00052021 - HARDING TO UMZIMKHULU. 12.17 FROM APPROVED TAXI RANK IN HARDING PROCEED ALONG HAWKINS STREET INTO N2, JOIN R56 TO APPROVED TAXI RANK UMZIMKHULU. OFFLOAD. LOAD AND RETURN ALONG THE FORWARD ROUTE IN REVERSE. 12.18 22026D22026D00052022 - HARDING TO BIZANA FROM APPROVED TAXI RANK HARDING PROCEED ALONG HAWKINS STREET INTO N2. PROCEED UNTIL YOU JOIN GUNDRIFT/BIZANA, AND TURN LEFT INTO R56 TO APPROVED TAXI RANK IN BIZANA IN THE EASTERN CAPE. OFFLOAD, LOAD AND RETURN ALONG THE FORWARD ROUTE FORWARD ROUTE IN REVERSE. 22026D22026D00052024 - FROM APPROVED TAXI RANK IN HARDING PROCEED ALONG HAWKINS STREET INTO N2, PROCEED TOWARDS KOKSTAD 12.19 THEN TURN LEFT INTO N2 TOWARDS UMTATA, TURN LEFT INTO R61 (PHAKADE) PROCEED INTO APPROVED TAXI RANK IN FLAGSTAFF OFFLOAD, LOAD AND RETURN ALONG THE FORWARD ROUTE IN REVERSE. ALTERNATIVELY: TURN AT MAGUSHENI (R61) TOWARDS BIZANA. TURN LEFT AND JOIN HARDING ROAD AT THE NOMLACU TURN OFF PROCEED TO HARDING 22026D22026D00052025 - FROM APPROVED TAXI RANK IN HARDING PROCEED ALONG HAWKINS STREET INTO N2, PROCEED AND PASS KOKSTAD AND TURN LEFT TOWARDS UMTATA AND TURN LEFT INTO R61 (PHAKADE) PROCEDD AND TURN RIGHT AT MAGUSHENI AND PROCEED TO FLAGSTAFF (DROP OFF), PROCEED ALONG R61 TO LUSIKISIKI TAXI RANK, OFFLOAD, LOAD AND RETURN ALONG THE FORWARD ROUTE IN REVERSE. ALTERNATIVELY TURN AT MAGUSHENI (R61) TOWARDS BIZANA, TURN LEFT AND JOIN HARDING ROAD AT THE NOMLACU TURN OFF AND PROCEED 12.20 TO HARDING 12.21 22026D22067A10052006 - HARDING TO PORT SHEPSTONE UPON LEAVING HARDING TAXI RANK, TURN LEFT TO FIELD STREET UPON REACHING THE INTERSECTION, TURN LEFT INTO LIVINGSTONE STREET UNTIL APPROACHING THE LIVINGSTONE / HAWKINS STREET INTERSECTION, AND TURN RIGHT INTO HAWKINS STREET LEADING TO N2. PROCEED ALONG N2, TURN TO THE RIGHT (EAST) AND PROCEED TO APPROVED TAXI RANK IN PORT SHEPSTONE. OFFLOAD, LOAD AND RETURN ALONG THE PODULTE IN JUNCTION TO THE RIGHT (EAST) AND PROCEED TO APPROVED TAXI RANK IN PORT SHEPSTONE. OFFLOAD, LOAD AND RETURN ALONG THE PODULTE IN JUNCTION TO THE RIGHT (EAST) AND PROCEED TO APPROVED TAXI RANK IN PORT SHEPSTONE. OFFLOAD, LOAD AND RETURN ALONG THE FORWARD ROUTE IN REVERSE 22026D22068T10052008 - HARDING TAXI RANK TO PIETERMARITZBURG. 12.22 FROM HARDING TAXI RANK, TURN LEFT TO FIELD STREET, UPON REACHING THE INTERSECTION, TURN LEFT INTO LIVINGSTONE STREET UNTIL APPROACHING THE LIVINGSTONE / HAWKINS STREET INTERSECTION AND TURN RIGHT INTO HAWKINS STREET LEADING TO N2. AT N2, TURN TO THE LEFT (WEST) PROCEED UNTIL TURNING RIGHT TO R56. PROCEED ALONG R56 AND PASS UMZIMKULU, IXOPO, RICHMOND, AND AT PIETERMARITZBURG EITHER TURN LEFT INTO COLLEGE ROAD OR TURN LEFT INTO COMMERCIAL ROAD UNTIL JOINING LONGMARKET STREET INTO APPROVED TAXI RANK IN PIETERMARITZBURG. OFFLOAD, LOAD AND RETURN ALONG THE FORWARD ROUTE IN REVERSE. ONLY DROP OFF AT MZIMKHULU, IXOPO AND RICHMOND. 12.23 22026D7204W610052027 - HARDING TO WELKOM FROM APPROVED TAXI RANK IN HARDING PROCEED ALONG HAWKINS STREET INTO N2, JOIN R56, PASS UMZIMKHULU, RICHMOND, THORNVILLE, AND JOIN ALEXANDRA ROAD INTO COMMERCIAL STREET IN PIETERMARITZBURG, JOIN N3 AND PASS HOWICK, MOOI RIVER, HARRISMITH, JOIN N5 AND PASS BETHLEHEM, SENEKAL, WINBURG, JOIN R73 TO VIRGINIA INTO WELKOM TAXI RANK. OFFLOAD, LOAD AND RETURN ALONG THE FORWARD ROUTE IN REVERSE

		transport		GAZETTE
9		Department: Transport		LGKZNG10-2023-JUN
~	Constant of the second se	Province of KwaZulu-Natal		REGION: ALL
1)	Application Nur	nber: APP0155657	2)	Gazette Number: LGKZNG10-2023-JUN
3)	Applicant: WT F ID NO. 68090759 Association: TH		4)	Applicant Address: PO BOX 388 HARDING
5)	Existing Licence ID NO. NOT APP	e Holder: NOT APPLICABLE PLICABLE	6)	4680 Existing Licence Holder Address: NOT APPLICABLE
7)	Type of applicat	tion: NEW OPERATING LICENCE	8)	Operating Licence Number: NOTAVAILABLE
9)	Vehicle Type: M	IINIBUS	10)	1 X 15 (SEATED) + 0 (STANDING)
11)	Region: UGU-O	GWINI		
12.1	22026D22026D0	0052010 - HARDING TAXI RANK TO EGUGWINI.		
	STREET UNTIL A PROCEED ALON	APPROACHING THE LIVINGSTONE / HAWKINS STREET IN	ITERSECTIO	ACHING THE INTERSECTION, TURN LEFT INTO LIVINGSTONE NI, TURN RIGHT INTO HAWKINS STREET LEADING TO N2. E LEFT TO UMZIMKULU ROAD AND PROCEED INTO APPROVED ITE IN REVERSE.
12.2	22026D22026D0	0052011 - HARDING TO KWA-JALI		
	STREET UNTIL A	APPROACHING THE LIVINGSTONE / HAWKINS STREET IN	ITERSECTIO	ACHING THE INTERSECTION, TURN LEFT INTO LIVINGSTONE NI: AND TURN RIGHT INTO HAWKINS STREET LEADING TO N2. EFT (WE2A ROAD), PROCEED AGAIN INTO APPROVED TAXI RANK N REVERSE.
12.3	22026D22026D00052012 - HARDING TO EKHWEZI FROM APPROVED TAXI RANK IN HARDING TURN LEFT TO FIELD STREET UPON REACHING THE INTERSECTION, YOU TURN LEFT INTO LIVINGSTONE STREET UNTIL APPROACHING THE LIVINGSTONE / HAWKINS STREET INTERSECTION; TURN RIGHT INTO HAWKINS STREET LEADING TO N2. PROCEED ALONG N2 AND TURN LEFT (WEST) PROCEEDS INTO APPROVED TAXI RANK IN IKHWEZI (WEZA ROAD). OFFLOAD, LOAD AND RETURN ALONG THE FORWARD ROUTE IN REVERSE.			
12.4	22026D22026D0	0052013 - HARDING TAXI RANK TO WEZA SAWMILL.		
	STREET UNTIL	YOU APPROACH THE LIVINGSTONE / HAWKINS STREET I NG N2 AND TURN LEFT (WEZA ROAD) INTO APPROVED T.	INTERSECT	ACHING THE INTERSECTION, TURN LEFT INTO LIVINGSTONE ION: TURN RIGHT INTO HAWKINS STREET LEADING TO N2. I SAWMILL. OFFLOAD, LOAD AND RETURN ALONG THE FORWARD
12.5	22026D22026D0	0052014 - HARDING TAXI RANK TO KWA MBOTHO.		
	STREET UNTIL /	APPROACHING THE LIVINGSTONE / HAWKINS STREET IN TURN RIGHT (EAST), PROCEED INTO APPROVED TAXI R	ITERSECTIO	ACHING THE INTERSECTION TURN LEFT INTO LIVINGSTONE IN, TURN RIGHT INTO HAWKINS STREET LEADING TO N2. PROCEED IMBOTHO. OFFLOAD, LOAD AND RETURN ALONG THE FORWARD
12.6	22026D22026D0	0052015 - HARDING TO SANTOMBE		
	STREET UNTIL /	APPROACHING LIVINGSTONE / HAWKINS STREET INTER: TURN RIGHT (EAST), PROCEED INTO APPROVED TAXI R	SECTION, T	ACHING THE INTERSECTION, TURN LEFT INTO LIVINGSTONE URN RIGHT INTO HAWKINS STREET LEADING TO N2. PROCEED TOMBE. OFFLOAD, LOAD AND RETURN ALONG THE FORWARD
12.7	22026D22026D0	0052016 - HARDING TAXI RANK TO NYUSWA.		
	FROM APPROVED TAXI RANK IN HARDING TURN LEFT TO FIELD STREET UPON REACHING THE INTERSECTION, YOU TURN LEFT INTO LIVINGSTONE STREET UNTIL YOU APPROACH THE LIVINGSTONE / HAWKINS STREET INTERSECTION; TURN RIGHT INTO HAWKINS STREET LEADING TO N2. PROCEED ALONG N2 AND TURN RIGHT (EAST), PROCEED INTO APPROVED TAXI RANK IN NYUSWA. OFFLOAD, LOAD AND RETURN ALONG THE FORWARD ROUTE IN REVERSE.			
12.8	22026D22026D0	0052017 - HARDING TO RIETVLEI		
	FROM APPROVED TAXI RANK IN HARDING TURN LEFT TO FIELD STREET UPON REACHING THE INTERSECTION, TURN LEFT INTO LIVINGSTONE STREET UNTIL APPROACHING THE LIVINGSTONE/HAWKINS STREET INTERSECTION; TURN RIGHT INTO HAWKINS STREET LEADING TO N2. PROCEED ALONG N2 AND TURN LEFT (WEZA) PROCEED UNTIL YOU JOIN R56 (MANUBER) AND TURN RIGHT AND PROCEED INTO APPROVED TAXI RANK IN RIETVLEI. OFFLOAD, LOAD AND RETURN ALONG THE FORWARD ROUTE IN REVERSE.			
12.9	22026D22026D0	0052019 - HARDING TO KWA-GQIGQA		
	FROM APPROVED TAXI RANK IN HARDING TURN LEFT TO FIELD STREET UPON REACHING THE INTERSECTION, LEFT INTO LIVINGSTONE STREET UNTIL APPROACHING THE LIVINGSTONE / HAWKINS STREET INTERSECTION, TURN RIGHT INTO HAWKINS STREET LEADING TO N2. AT HAWKINS STREET TURN LEFT AND PROCEED ALONG BIZANA ROAD UNTIL YOU TURN TO THE LEFT TO KWA-GQIGQA ROAD P327 AND PROCEED INTO APPROVED TAXI RANK. OFFLOAD, LOAD AND RETURN ALONG THE FORWARD ROUTE IN REVERSE.			
12.10	22026D22026D0	0052020 - HARDING TO KWAMACHI		
	FROM APPROVED TAXI RANK IN HARDING TURN TO FIELD STREET UPON REACHING THE LIVINGSTONE / FIELD STREET INTERSECTION, YOU TURN LEFT INTO LIVINGSTONE STREET UNTIL YOU APPROACH THE LIVINGSTONE / HAWKINS STREET YOU TURN TO THE LEFT AND PROCEED WITH BIZANA ROAD UNTIL YOU TURN TO THE LEFT TO KWAMACHI ROAD P58 AND PROCEED INTO APPROVED TAXI RANK. OFFLOAD, LOAD AND RETURN ALONG THE FORWARD ROUTE IN REVERSE.			

		transport		GAZETTE
2		Department:		
2		Transport		LGKZNG10-2023-JUN
	AND	Province of KwaZulu-Natal		REGION: ALL
1)	Application Nur	nber: APP0155679	2)	Gazette Number: LGKZNG10-2023-JUN
3)	Applicant: MM M ID NO. 87121753		4)	Applicant Address: PO. BOX 32011
		WALUME TAXI ASSOCIATION		MORRISON
5)	Existing Licence	e Holder: NOT APPLICABLE	6)	4226 Existing Licence Holder Address:
•,	ID NO. NOT APP		-,	NOT APPLICABLE
7)	Type of applicat	ion: NEW OPERATING LICENCE	8)	Operating Licence Number: NOTAVAILABLE
9)	Vehicle Type: M		10)	1 X 15 (SEATED) + 0 (STANDING)
11)	Region: UGU-O	GWINI		
12.1	22064C21004R1	0049099 - MTWALUME TO DURBAN METRO		
	MOORE ROAD C		LEFT INTO ETNA LANE A	NG THE N2, INTO M4 (ALBERT LUTHULI FREEWAY), LEFT INTO ND PROCEED TO AN APPROVED TAXI RANK AT THE CORNER OF
	STREET, RIGHT			NGATE ROAD, LEFT INTO WARWICK AVENUE, RIGHT INTO ALICE .UTHULI FREEWAY) ALONG THE M4, INTO THE M2 AND PROCEED
12.2		0049100 - MTWALUME TO PORT SHEPSTON	E	
	RANK (DROP AN INTO REYNOLD		OLD MAIN ROAD, TURN F	HEPSTONE AND HIBBERDENE) LEFT INTO HIBBERDENE SPAR TA RIGHT INTO BAISLY STREET, RIGHT INTO CONNOR STREET, LEFT " SHEPSTONE TAXI RANK.
	OR ALONG MAIN RO OR	OAD, RIGHT INTO ANGLICAN CHURCH ROAD	, LEFT INTO NELSON MA	ANDELA AVENUE, RIGHT INTO PORT SHEPSTONE TAXI RANK.
		RGH ROAD INTO INDUSTRIAL AREA, DROP A	ND PICK AND RETURN I	NTO PORT SHEPSTONE TAXI RANK ALONG THE SAME ROUTE.
	AND INTO ISIPO		STREET, LEFT INTO ACH ERIAL DISTRICT COURT	KEN STREET LEFT INTO DURBAN OLD MAIN ROAD TO HIBBERDEN AT TURTON INTO MTWALUME TAXI RANK.
		OFU ROAD TO MABHELENI SHAYA MOYA TA	XI RANK, DROP AND PIC	K UP, AND RETURN TO MTWALUME TAXI RANK.
		, LEFT INTO CONNOR STREET ALONG RIGH		IGHT INTO PORT SHEPSTONE OLD MAIN ROAD, RIGHT INTO ET INTO PORT SHEPSTONE TAXI RANK AND RETURN ALONG SAM
12.3	22064C22063V0	0047687 - MTWALUME TO HIBBERDENE		
		JME TAXI RANK TO HIBBERDENE LEFT TURI AY ALONG LEFT TURN INTO HIBBERDENE S		AIN ROAD, RIGHT TURN INTO MTWALUME STATION 79 RIGHT TUR
12.4	22064C22066V1	0049101 - MTWALUME TO UMZINTO		
	INTO IFAFA BEA ALONG R104 WE		JRN TO N2 FREEWAY, A	T INTO MTWALUME STATION, NO 79, LEFT INTO N2 FREEWAY, LE LONG N2, LEFT INTO PARK RYNIE AND PROCEED TO UMZINTO
	OR FROM MTWALU UMZINTO MAIN	ME TAXI RANK LEFT INTO AND ALONG UMZI ROAD AND PROCEED RIGHT INTO UMZINTO	INTO OLD MAIN ROAD, LI D TAXI RANK.	EFT INTO ESPERANZA MAIN ROAD TO UMZINTO, RIGHT INTO
		RK RYNIE OLD MAIN ROAD AND PROCEED T IG THE SAME ROUTE TO UMZINTO.	O SCOTTBURGH HOSPI	TAL, RIGHT TURN INTO SCOTTBURGH TAXI RANK, DROP OFF, AN
	INTO N2 FREEW	DAD, R104 FROM UMZINTO, LEFT INTO PARK	NG MTWALUME WEST S	TO N2 FREEWAY, LEFT INTO IFAFA BEACH, R84 DROP AND RETUI IDE OF MTWALUME R79 LEFT INTO PORT SHESPTONE OLD MAIN
	FROM UMZINTO		N INTO HIBBERDENE OL	D MAIN RIGHT INTO MTWALUME TAXI RANK.
12.5		0047685 - MTWALUME TO UMZINTO		
	IFAFA BEACH N		WAY ALONG LEFT TURN	E STATION NO.79,LEFT TURN INTO N2 FREEWAY LEFT TURN INT( INTO PARK RYNIE UMZINTO 104 ALONG WEST OF PARK RYNIE T IK.
	-OR-			
	RIGHT INTO UM SCOTTBURGH H	ZINTO MAIN ROAD ALONG RIGHT TURN INT	O UMZINTO TAXI RANK ( HOSPITAL RIGHT TURN	LEFT TURN INTO ESPERANZA MAIN ROAD TO UMZINTO ALONG DR RIGHT TURN INTO PARK RYNIE OLD MAIN ROAD ALONG INTO SCOTTBURGH TAXI RANK DROP OFF OR ALONG
	BACK INTO N2 F	DAD UMZINTO LEFT TURN INTO PARK RYNIE		O N2 FREEWAY ALONG LEFT TURN INTO IFAFA BEACH 84 DROP JME 79 LEFT TURN INTO PORT SHEPSTONE OLD MAIN ROAD
	-OR- RETURN FROM RANK.	UMZINTO TAXI RANK ALONG MAIN ROAD RI	GHT TURN INTO HIBBER	DENE OLD MAIN ROAD ALONG RIGHT TURNS MTWALUME TAXI

		<b>transport</b> Department: Transport <b>Province of KwaZulu-Natal</b>	GAZETTE LGKZNG10-2023-JUN REGION: ALL
12.6	2206LS22067A1	0047684 - MTWALUME TO PORT SHEPSTONE	
	DROP AND PICH	K UP THEN TURN LEFT INTO PORT SHEPSTONE OLD MAIN RC G LEFT TURN INTO REYNOLD STREET ALONG LEFT TURN INTO	IE AND HIBBERDENE TURN LEFT INTO HIBBERDENE SPAR TAXI RANK JAD ALONG RIGHT TURN INTO BAISLY STREET RIGHT TURN INTO CONNOR O NELSON MANDELA AVENUE ALONG RIGHT TURN INTO PORT
	-OR-		
			IG LEFT TURN INTO NELSON MANDELA AVENUE ALONG RIGHT TURN INTO ES DROP AND PICK BACK INTO PORT SHEPSTONETAXI RANK.

		<b>transport</b> Department: Transport Province of KwaZulu-Natal		GAZETTE LGKZNG10-2023-JUN REGION: ALL	
1)	Application Nun	nber: APP0155834	2)	Gazette Number: LGKZNG10-2023-JUN	
3)	Applicant: MT G ID NO. 81052660	SANSA	2) 4)	Applicant Address: PO BOX 323 HARDING 4680	
5)	Existing Licence ID NO. NOT APP	e Holder: NOT APPLICABLE PLICABLE	6)	Existing Licence Holder Address: NOT APPLICABLE	
7)	•• ••	tion: NEW OPERATING LICENCE	8)	Operating Licence Number: NOTAVAILABLE	
9)	Vehicle Type: M		10)	1 X 15 (SEATED) + 0 (STANDING)	
11)	Region: UGU-O	GWINI			
12.1	22026D22026D00	0052010 - HARDING TAXI RANK TO EGUGWINI.			
	FROM APPROVED TAXI RANK IN HARDING TURN LEFT TO FIELD STREET UPON REACHING THE INTERSECTION, TURN LEFT INTO LIVINGSTONE STREET UNTIL APPROACHING THE LIVINGSTONE / HAWKINS STREET INTERSECTION; TURN RIGHT INTO HAWKINS STREET LEADING TO N2. PROCEED ALONG N2 AND TURN TO THE RIGHT, PROCEED UNTIL YOU TURN TO THE LEFT TO UMZIMKULU ROAD AND PROCEED INTO APPROVED TAXI RANK IN GUGWINI. OFFLOAD, LOAD AND RETURN ALONG THE FORWARD ROUTE IN REVERSE.				
12.2	22026D22026D00	0052011 - HARDING TO KWA-JALI			
	FROM APPROVED TAXI RANK IN HARDING TURN LEFT TO FIELD STREET UPON REACHING THE INTERSECTION, TURN LEFT INTO LIVINGSTONE STREET UNTIL APPROACHING THE LIVINGSTONE / HAWKINS STREET INTERSECTION; AND TURN RIGHT INTO HAWKINS STREET LEADING TO N2. PROCEED ALONG N2 AND TURN LEFT (WEST), PROCEED UNTIL TURNING TO THE LEFT (WEZA ROAD), PROCEED AGAIN INTO APPROVED TAXI RANK IN KWA-JALI (D862), OFFLOAD, LOAD AND RETURN ALONG THE FORWARD ROUTE IN REVERSE.				
12.3	22026D22026D00052012 - HARDING TO EKHWEZI FROM APPROVED TAXI RANK IN HARDING TURN LEFT TO FIELD STREET UPON REACHING THE INTERSECTION, YOU TURN LEFT INTO LIVINGSTONE STREET UNTIL APPROACHING THE LIVINGSTONE / HAWKINS STREET INTERSECTION; TURN RIGHT INTO HAWKINS STREET LEADING TO N2. PROCEED ALONG N2 AND TURN LEFT (WEST) PROCEEDS INTO APPROVED TAXI RANK IN IKHWEZI (WEZA ROAD). OFFLOAD, LOAD AND RETURN ALONG THE FORWARD ROUTE IN REVERSE.				
12.4	22026D22026D00	0052013 - HARDING TAXI RANK TO WEZA SAWMILL.			
	STREET UNTIL Y	YOU APPROACH THE LIVINGSTONE / HAWKINS STREET INT IG N2 AND TURN LEFT (WEZA ROAD) INTO APPROVED TAXI	ERSECTI	CHING THE INTERSECTION, TURN LEFT INTO LIVINGSTONE ON; TURN RIGHT INTO HAWKINS STREET LEADING TO N2. I SAWMILL. OFFLOAD, LOAD AND RETURN ALONG THE FORWARD	
12.5	22026D22026D0	0052014 - HARDING TAXI RANK TO KWA MBOTHO.			
	STREET UNTIL A	APPROACHING THE LIVINGSTONE / HAWKINS STREET INTE TURN RIGHT (EAST), PROCEED INTO APPROVED TAXI RAN	RSECTIC	CHING THE INTERSECTION TURN LEFT INTO LIVINGSTONE IN, TURN RIGHT INTO HAWKINS STREET LEADING TO N2. PROCEED MBOTHO. OFFLOAD, LOAD AND RETURN ALONG THE FORWARD	
12.6	22026D22026D00	0052015 - HARDING TO SANTOMBE			
	STREET UNTIL A	APPROACHING LIVINGSTONE / HAWKINS STREET INTERSE TURN RIGHT (EAST), PROCEED INTO APPROVED TAXI RAN	CTION, T	ACHING THE INTERSECTION, TURN LEFT INTO LIVINGSTONE JRN RIGHT INTO HAWKINS STREET LEADING TO N2. PROCEED TOMBE. OFFLOAD, LOAD AND RETURN ALONG THE FORWARD	
12.7	22026D22026D0	0052016 - HARDING TAXI RANK TO NYUSWA.			
	FROM APPROVED TAXI RANK IN HARDING TURN LEFT TO FIELD STREET UPON REACHING THE INTERSECTION, YOU TURN LEFT INTO LIVINGSTONE STREET UNTIL YOU APPROACH THE LIVINGSTONE / HAWKINS STREET INTERSECTION; TURN RIGHT INTO HAWKINS STREET LEADING TO N2. PROCEED ALONG N2 AND TURN RIGHT (EAST), PROCEED INTO APPROVED TAXI RANK IN NYUSWA. OFFLOAD, LOAD AND RETURN ALONG THE FORWARD ROUTE IN REVERSE.				
12.8	22026D22026D0	0052017 - HARDING TO RIETVLEI			
	STREET UNTIL A ALONG N2 AND	FROM APPROVED TAXI RANK IN HARDING TO REFUTED FROM APPROVED TAXI RANK IN HARDING TURN LEFT TO FIELD STREET UPON REACHING THE INTERSECTION, TURN LEFT INTO LIVINGSTONE STREET UNTIL APPROACHING THE LIVINGSTONE/HAWKINS STREET INTERSECTION; TURN RIGHT INTO HAWKINS STREET LEADING TO N2. PROCEED ALONG N2 AND TURN LEFT (WEZA) PROCEED UNTIL YOU JOIN R56 (MANUBER) AND TURN RIGHT AND PROCEED INTO APPROVED TAXI RANK IN RIETVLEI. OFFLOAD, LOAD AND RETURN ALONG THE FORWARD ROUTE IN REVERSE.			
12.9	22026D22026D00	0052019 - HARDING TO KWA-GQIGQA			
	UNTIL APPROAD	ED TAXI RANK IN HARDING TURN LEFT TO FIELD STREET U CHING THE LIVINGSTONE / HAWKINS STREET INTERSECTIO LEFT AND PROCEED ALONG BIZANA ROAD UNTIL YOU TUR I RANK. OFFLOAD, LOAD AND RETURN ALONG THE FORWA	ON, TURN		
12.10	22026D22026D0	0052020 - HARDING TO KWAMACHI			
	22026D2026D00052020 - HARDING TO KWAMACHI FROM APPROVED TAXI RANK IN HARDING TURN TO FIELD STREET UPON REACHING THE LIVINGSTONE / FIELD STREET INTERSECTION, YOU TURN LEFT INTO LIVINGSTONE STREET UNTIL YOU APPROACH THE LIVINGSTONE / HAWKINS STREET YOU TURN TO THE LEFT AND PROCEED WITH BIZANA ROAD UNTIL YOU TURN TO THE LEFT TO KWAMACHI ROAD P58 AND PROCEED INTO APPROVED TAXI RANK. OFFLOAD, LOAD AND RETURN ALONG THE FORWARD ROUTE IN REVERSE.				

		<b>transport</b> Department: Transport Province of KwaZulu-Natal		GAZETTE LGKZNG10-2023-JUN REGION: ALL
1)	Application Nun	nber: APP0155874	2)	Gazette Number: LGKZNG10-2023-JUN
3)	Applicant: XW M ID NO. 80031556 Association: NC	32082	4)	Applicant Address: 23 KIEKIEPERSOL STREET ARBORETUM RICHARDS BAY 3900
5)	Existing Licence ID NO. NOT APP	Holder: NOT APPLICABLE	6)	Existing Licence Holder Address: NOT APPLICABLE
7)	Type of applicat	ion: NEW OPERATING LICENCE	8)	Operating Licence Number: NOTAVAILABLE
9)	Vehicle Type: M	ETERED TAXI	10)	1 X 0-8 (SEATED) + 0 (STANDING)
11)	Region: KING C	ETSHWAYO		
12.1		36 - FROM 23 KIEKIEPERSOL STREET, ARBORETU ADIUS AND RETURN.	M RICHARDS BAY	TO VARIOUS DESTINATION POINTS WITHIN A FIFTY (50)

		<b>transport</b> Department: Transport Province of KwaZulu-Natal		GAZETTE LGKZNG10-2023-JUN REGION: ALL
1)	Application Nur	nber: APP0155941	2)	Gazette Number: LGKZNG10-2023-JUN
3)	Applicant: RW 2 ID NO. 71062052 Association: UN		4)	Applicant Address: 3270 TO SOBANTU ROAD EXT 1, PHASE 3, CHESTERVILLE 4091
5)	Existing Licence ID NO. NOT APP	e Holder: NOT APPLICABLE PLICABLE	6)	Existing Licence Holder Address: NOT APPLICABLE
7)	Type of applicat	tion: NEW OPERATING LICENCE	8)	Operating Licence Number: NOTAVAILABLE
9)	Vehicle Type: M	IINIBUS	10)	1 X 15 (SEATED) + 0 (STANDING)
11)	Region: UGU-O	GWINI		
12.1	UMGAI TAXI RAI	0053230 - UMGAI TO PORT SHEPSTONE NK INTO ROAD D492, JOIN D492, JOIN R102 DROP ( RETURN ALONG FORWARD ROUTE IN REVERSE.	OFF ONLY, JOIN R	YDEA THEN PROCEED TO PORT SHEPSTONE TAXI RANK.
12.2	FROM UMGAI R	0053227 - UMGAI TO UMZINTO ANK, INTO ROAD D492, INTO ROAD P245, INTO RO/ TE IN REVERSE.	AD P 197, THEN PP	ROCEED TO UMZINTO TAXI RANK. OFFLOAD AND RETURN ALONG
12.3	FROM UMGAI TA	0053228 - UMGAI TO DURBAN (WARWICK AVENUE) XXI RANK INTO D492, JOIN ROAD P197, DROP OFF D ALONG M4 TO WARWICK AVENUE IN DURBAN TA	ONLY, INTO P223	ROAD THEN PROCEED TO SCOTTSBURGH TAXI RANK DROP OFF AD AND RETURN ALONG FORWARD ROUTE IN REVERSE.
12.4	UMGAI TAXI RAI	0053229 - UMGAI TO HIGHFLATS NK INTO D492, JOIN ROAD P245, INTO R612, DROP D AND RETURN ALONG FORWARD ROUTE IN REVE		D49, DROP ONLY AND PROCEED TO HIGHFLATS TAXI RANK.

		<b>transport</b> Department: Transport Province of KwaZulu-Natal		GAZETTE LGKZNG10-2023-JUN REGION: ALL
1)	Application Nun	nber: APP0155943	2)	Gazette Number: LGKZNG10-2023-JUN
3)	Applicant: RW Z ID NO. 71062052 Association: UN		4)	Applicant Address: 3270 TO SOBANTU ROAD EXT 1, PHASE 3, CHESTERVILLE 4091
5)	Existing Licence ID NO. NOT APP	B Holder: NOT APPLICABLE PLICABLE	6)	Existing Licence Holder Address: NOT APPLICABLE
7)	Type of applicat	ion: NEW OPERATING LICENCE	8)	Operating Licence Number: NOTAVAILABLE
9) 11)	Vehicle Type: M Region: UGU-O		10)	1 X 15 (SEATED) + 0 (STANDING)
12.1	2206LS22067A10	0053230 - UMGAI TO PORT SHEPSTONE		
		NK INTO ROAD D492, JOIN D492, JOIN R102 DROP ( RETURN ALONG FORWARD ROUTE IN REVERSE.	OFF ONLY, JOIN R	YDEA THEN PROCEED TO PORT SHEPSTONE TAXI RANK.
12.2	2206LS2206LS00	053227 - UMGAI TO UMZINTO		
	FROM UMGAI RA		AD P 197, THEN PF	ROCEED TO UMZINTO TAXI RANK. OFFLOAD AND RETURN ALONG
12.3	2206LS2206LS00	053228 - UMGAI TO DURBAN (WARWICK AVENUE)		
				ROAD THEN PROCEED TO SCOTTSBURGH TAXI RANK DROP OFF AD AND RETURN ALONG FORWARD ROUTE IN REVERSE.
12.4	2206LS2206LS00	053229 - UMGAI TO HIGHFLATS		
		NK INTO D492, JOIN ROAD P245, INTO R612, DROP AND RETURN ALONG FORWARD ROUTE IN REVE		D49, DROP ONLY AND PROCEED TO HIGHFLATS TAXI RANK.

	Image: style="text-align: center;">transport         Department:         Transport         Province of KwaZulu-Natal		GAZETTE LGKZNG10-2023-JUN REGION: ALL			
1)	Application Number: APP0155957	2)	Gazette Number: LGKZNG10-2023-JUN			
3)	Applicant: EP CELE ID NO. 6805050517081 Association: BEKEZELA TAXI OWNERS ASSOCIATION	2) 4)	Applicant Address: PO BOX 49948 DWESHULA PORT SHEPSTONE 4247			
5)	Existing Licence Holder: NOT APPLICABLE ID NO. NOT APPLICABLE	6)	Existing Licence Holder Address: NOT APPLICABLE			
7)	Type of application: NEW OPERATING LICENCE	8)	Operating Licence Number: NOTAVAILABLE			
9) 11)	Vehicle Type: MINIBUS Region: UGU-OGWINI	10)	1 X 15 (SEATED) + 0 (STANDING)			
12.1	22067A22067A00052413 - ST FAITHS TO PORT SHEPSTONE					
	FROM APPROVED TAXI RANK IN ST FAITHS TURN INTO P68/1 AND PORT SHEPSTONE. OFFLOAD, LOAD AND RETURN ALONG THE FC					
12.2	22067A22067A00052414 - ENQANQALA TO PORT SHEPSTONE					
	FROM APPROVED TAXI RANK IN ENGANGALA TURN INTO D921, PROCEED ALONG D921 AND AT THE T-JUNCTION, TURN RIGHT INTO P68/1. PROCEED ALONG P68/1, INTO P68/1, INTO P68/2, INTO P3-1 INTO APPROVED TAXI RANK IN PORT SHEPSTONE. OFFLOAD, LOAD AND RETURN ALONG THE FORWARD ROUTE IN REVERSE.					
12.3	22067A22067A00052415 - EMVUZANA TO PORT SHEPSTONE					
	FROM APPROVED TAXI RANK IN EMVUZANA INTO A2366 AT THE T-JUNCTION TURN RIGHT INTO D1115 OR INTO D945 AND / OR PROCEED WITH D1115, INTO P68/2. PROCEED ALONG INTO P68/2, INTO P3-1, INTO AN APPROVED TAXI RANK IN PORT SHEPSTONE. OFFLOAD, LOAD AND RETURN ALONG THE FORWARD ROUTE IN REVERSE.					
12.4	22067A22067A00052417 - EMVUZANA TO PORT SHEPSTONE					
	FROM APPROVED TAXI RANK IN EMVUZANA INTO A2366 AT THE T-JUNCTION TURN RIGHT INTOD1115 OR INTO D945 AND / OR PROCEED WITH D1115, INTO P68/2, PROCEED ALONG INTO P68/2, INTO P3-1, INTO AN APPROVED TAXI RANK IN PORT SHEPSTONE. OFFLOAD, LOAD AND RETURN ALONG THE FORWARD ROUTE IN REVERSE.					
12.5	22067A22067A00052418 - NYAMANDE TO PORT SHEPSTONE					
	FROM APPROVED TAXI RANK IN NYAMANDE INTO D859, AT THE T- JUNCTION TURN RIGHT INTO P68/2, PROCEED ALONG P68/2, INTO RETURN ALONG FORWARD ROUTE IN REVERSE.					
12.6	22067A22067A00052419 - ST. FAITHS MISSION TO PORT SHEPSTON FROM APPROVED TAXI RANK IN ST. FAITHS MISSION TURN RIGHT					
	INTO APPROVED TAXI RANK IN PORT SHEPSTONE. OFFLOAD, LOA					
12.7	22067A22067A00052420 - MAHLOMENYAMA TO PORT SHEPSTONE FROM APPROVED TAXI RANK IN MAHLOMENYAMA INTO A2384 INT	O, P68/2, INTO P3	-1, INTO APPROVED TAXI RANK IN PORT SHEPSTONE. OFFLOAD,			
12.8	LOAD AND RETURN ALONG THE FORWARD ROUTE IN REVERSE. 22067A22067A00052421 - NQCAZOLO TO PORT SHEPSTONE					
12.0	APPROVED TAXI RANK IN NQCAZOLO PROCEED ALONG D933 ROA ALONG P68/1 INTO P68/2, INTO P3-1, INTO APPROVED TAXI RANK T ROUTE IN REVERSE.					
12.9	22067A22067A00052422 - EMABHELENI TO PORT SHEPSTONE					
	FROM APPROVED TAX RANK IN EMABHELENI PROCEED ALONG D P68/2, INTO P3-1, INTO APPROVED TAXI RANK IN PORT SHEPSTON	923, INTO D1115, IE. OFFLOAD, LO	INTO A2340 AND AT THE T-JUNCTION, TURN LEFT INTO P68/1, INTO AD AND RETURN ALONG FORWARD ROUTE IN REVERSE.			
12.10	22067A22067A00052423 - MAWULENI TO PORT SHEPSTONE					
	FROM MAWULENI TO PORT SHEPSTONE: FROM APPROVED TAXI F THE T-JUNCTION, TURN RIGHT INTO P68/1, INTO P68/2. PROCEED OFFLOAD, LOAD AND RETURN ALONG FORWARD ROUTE IN REVEI	ALONG P68/2 INT	NI, INTO D859. PROCEED ALONG D859 AND PASS DWESHULU, AT O P3-1, INTO APPROVED TAXI RANK IN PORT SHEPSTONE.			
12.11	2206F12206LS10119263 - GUBHUZA TO DURBAN.					
	FROM GUBHUZA ON ROAD D1054 TO ITS JUNCTION WITH D924 BE WITH N2 (TOLL ROAD) ALONG THE N2 LEFT M4 (CHIEF ALBERT LU INTO WARWICK AVENUE, LEFT INTO ETNA LANE AND PROCEED TO	THULI FREEWAY)	LEFT TO MOORE ROAD OFF RAMP, ALONG MOORE ROAD RIGHT			
	RESTRICTION: RESTRICTED FROM PICKINGUP ON THE INRWARD DURBAN AND RESTRICTEDE FROM SETTING DOWN ON THE OUTW INTERSECTION.					
	2206LS22067A10052412 - ST WILLIAMS TO PORT SHEPSTONE					
12.12	2200L322007A10032412 - 31 WILLIAWS TO FORT SHEPSTONE					

		transport		GAZETTE			
9		Department: Transport		LGKZNG10-2023-JUN			
~		Province of KwaZulu-Natal		REGION: ALL			
1)	Application Nur	nber: APP0155979	2)	Gazette Number: LGKZNG10-2023-JUN			
3)	Applicant: MP C ID NO. 79091653 Association: TH		4)	Applicant Address: PO BOX 317 HARDING 4680			
5)	Existing Licence ID NO. NOT APP	e Holder: NOT APPLICABLE PLICABLE	6)	Existing Licence Holder Address: NOT APPLICABLE			
7)	Type of applicat	tion: NEW OPERATING LICENCE	8)	Operating Licence Number: NOTAVAILABLE			
9)	Vehicle Type: M		10)	1 X 15 (SEATED) + 0 (STANDING)			
11) 12.1	Region: UGU-O	GWINI 0052010 - HARDING TAXI RANK TO EGUGWINI.					
12.1	22020022020000000000000000000000000000						
12.2	FROM APPROVE	APPROACHING THE LIVINGSTONE / HAWKINS STREET INTE	RSECTIO	ACHING THE INTERSECTION, TURN LEFT INTO LIVINGSTONE DN; AND TURN RIGHT INTO HAWKINS STREET LEADING TO N2. .EFT (WEZA ROAD), PROCEED AGAIN INTO APPROVED TAXI RANK			
	IN KWA-JALI (D8	862). OFFLOAD, LOAD AND RETURN ALONG THE FORWARD					
12.3	22026D22026D00052012 - HARDING TO EKHWEZI FROM APPROVED TAXI RANK IN HARDING TURN LEFT TO FIELD STREET UPON REACHING THE INTERSECTION, YOU TURN LEFT INTO LIVINGSTONE STREET UNTIL APPROACHING THE LIVINGSTONE / HAWKINS STREET INTERSECTION; TURN RIGHT INTO HAWKINS STREET LEADING TO N2. PROCEED ALONG N2 AND TURN LEFT (WEST) PROCEEDS INTO APPROVED TAXI RANK IN IKHWEZI (WEZA ROAD). OFFLOAD, LOAD AND RETURN ALONG THE FORWARD ROUTE IN REVERSE.						
12.4	22026D22026D0	0052013 - HARDING TAXI RANK TO WEZA SAWMILL.					
	STREET UNTIL	YOU APPROACH THE LIVINGSTONE / HAWKINS STREET INT NG N2 AND TURN LEFT (WEZA ROAD) INTO APPROVED TAXI	ERSECT	ACHING THE INTERSECTION, TURN LEFT INTO LIVINGSTONE ION; TURN RIGHT INTO HAWKINS STREET LEADING TO N2. N SAWMILL. OFFLOAD, LOAD AND RETURN ALONG THE FORWARD			
12.5	22026D22026D0	0052014 - HARDING TAXI RANK TO KWA MBOTHO.					
	STREET UNTIL A	APPROACHING THE LIVINGSTONE / HAWKINS STREET INTE TURN RIGHT (EAST), PROCEED INTO APPROVED TAXI RAN	RSECTIO	ACHING THE INTERSECTION TURN LEFT INTO LIVINGSTONE DN, TURN RIGHT INTO HAWKINS STREET LEADING TO N2. PROCEED AMBOTHO. OFFLOAD, LOAD AND RETURN ALONG THE FORWARD			
12.6	22026D22026D0	0052015 - HARDING TO SANTOMBE					
	STREET UNTIL A	APPROACHING LIVINGSTONE / HAWKINS STREET INTERSE( TURN RIGHT (EAST), PROCEED INTO APPROVED TAXI RAN	CTION, T	ACHING THE INTERSECTION, TURN LEFT INTO LIVINGSTONE URN RIGHT INTO HAWKINS STREET LEADING TO N2. PROCEED ITOMBE. OFFLOAD, LOAD AND RETURN ALONG THE FORWARD			
12.7	22026D22026D0	0052016 - HARDING TAXI RANK TO NYUSWA.					
	STREET UNTIL	YOU APPROACH THE LIVINGSTONE / HAWKINS STREET INT	ERSECT	ACHING THE INTERSECTION, YOU TURN LEFT INTO LIVINGSTONE ION; TURN RIGHT INTO HAWKINS STREET LEADING TO N2. ANK IN NYUSWA. OFFLOAD, LOAD AND RETURN ALONG THE			
12.8	22026D22026D0	0052017 - HARDING TO RIETVLEI					
	FROM APPROVED TAXI RANK IN HARDING TURN LEFT TO FIELD STREET UPON REACHING THE INTERSECTION, TURN LEFT INTO LIVINGSTONE STREET UNTIL APPROACHING THE LIVINGSTONE/HAWKINS STREET INTERSECTION; TURN RIGHT INTO HAWKINS STREET LEADING TO N2. PROCEED ALONG N2 AND TURN LEFT (WEZA) PROCEED UNTIL YOU JOIN R56 (MANUBER) AND TURN RIGHT AND PROCEED INTO APPROVED TAXI RANK IN RIETVLEI. OFFLOAD, LOAD AND RETURN ALONG THE FORWARD ROUTE IN REVERSE.						
12.9	22026D22026D00052019 - HARDING TO KWA-GQIGQA						
	UNTIL APPROAD	FROM APPROVED TAXI RANK IN HARDING TURN LEFT TO FIELD STREET UPON REACHING THE INTERSECTION, LEFT INTO LIVINGSTONE STREET UNTIL APPROACHING THE LIVINGSTONE / HAWKINS STREET INTERSECTION, TURN RIGHT INTO HAWKINS STREET LEADING TO N2. AT HAWKINS STREET TURN LEFT AND PROCEED ALONG BIZANA ROAD UNTIL YOU TURN TO THE LEFT TO KWA-GOIGQA ROAD P327 AND PROCEED INTO APPROVED TAXI RANK. OFFLOAD, LOAD AND RETURN ALONG THE FORWARD ROUTE IN REVERSE.					
12.10	22026D22026D0	0052020 - HARDING TO KWAMACHI					
	LEFT INTO LIVIN ROAD UNTIL YO	IGSTONE STREET UNTIL YOU APPROACH THE LIVINGSTON	E / HAW	IG THE LIVINGSTONE / FIELD STREET INTERSECTION, YOU TURN KINS STREET YOU TURN TO THE LEFT AND PROCEED WITH BIZANA O APPROVED TAXI RANK. OFFLOAD, LOAD AND RETURN ALONG			

		transport Department: Transport Province of KwaZulu-Natal		GAZETTE LGKZNG10-2023-JUN REGION: ALL
	SAULT SAULT			
1) 3)	Applicant: MP C ID NO. 79091653		2) 4)	Gazette Number: LGKZNG10-2023-JUN Applicant Address: PO BOX 317 HARDING 4680
5)	Existing Licence ID NO. NOT APF	e Holder: NOT APPLICABLE 'LICABLE	6)	Existing Licence Holder Address: NOT APPLICABLE
7)	Type of applicat	ion: NEW OPERATING LICENCE	8)	Operating Licence Number: NOTAVAILABLE
9)	Vehicle Type: M	INIBUS	10)	1 X 15 (SEATED) + 0 (STANDING)
11)	Region: UGU-O	GWINI		
12.1	22026D22026D00	0052010 - HARDING TAXI RANK TO EGUGWINI.		
	STREET UNTIL A	APPROACHING THE LIVINGSTONE / HAWKINS STREET IN	ITERSECTIC	CHING THE INTERSECTION, TURN LEFT INTO LIVINGSTONE N; TURN RIGHT INTO HAWKINS STREET LEADING TO N2. E LEFT TO UMZIMKULU ROAD AND PROCEED INTO APPROVED TE IN REVERSE.
12.2	22026D22026D00	0052011 - HARDING TO KWA-JALI		
	STREET UNTIL A PROCEED ALON	APPROACHING THE LIVINGSTONE / HAWKINS STREET IN	ITERSECTIC	CHING THE INTERSECTION, TURN LEFT INTO LIVINGSTONE N; AND TURN RIGHT INTO HAWKINS STREET LEADING TO N2. EFT (WEZA ROAD), PROCEED AGAIN INTO APPROVED TAXI RANK V REVERSE.
12.3	FROM APPROVE	APPROACHING THE LIVINGSTONE / HAWKINS STREET IN TURN LEFT (WEST) PROCEEDS INTO APPROVED TAXI F	ITERSECTIC	CHING THE INTERSECTION, YOU TURN LEFT INTO LIVINGSTONE N; TURN RIGHT INTO HAWKINS STREET LEADING TO N2. PROCEED WEZI (WEZA ROAD). OFFLOAD, LOAD AND RETURN ALONG THE
12.4	22026D22026D0	0052013 - HARDING TAXI RANK TO WEZA SAWMILL.		
	STREET UNTIL Y	(OU APPROACH THE LIVINGSTONE / HAWKINS STREET IG N2 AND TURN LEFT (WEZA ROAD) INTO APPROVED T	INTERSECTI	CHING THE INTERSECTION, TURN LEFT INTO LIVINGSTONE ON; TURN RIGHT INTO HAWKINS STREET LEADING TO N2. SAWMILL. OFFLOAD, LOAD AND RETURN ALONG THE FORWARD
12.5	22026D22026D00	0052014 - HARDING TAXI RANK TO KWA MBOTHO.		
	STREET UNTIL A	APPROACHING THE LIVINGSTONE / HAWKINS STREET IN TURN RIGHT (EAST), PROCEED INTO APPROVED TAXI R	ITERSECTIC	CHING THE INTERSECTION TURN LEFT INTO LIVINGSTONE N, TURN RIGHT INTO HAWKINS STREET LEADING TO N2. PROCEED MBOTHO. OFFLOAD, LOAD AND RETURN ALONG THE FORWARD
12.6	22026D22026D00	0052015 - HARDING TO SANTOMBE		
	STREET UNTIL A	APPROACHING LIVINGSTONE / HAWKINS STREET INTER TURN RIGHT (EAST), PROCEED INTO APPROVED TAXI R	SECTION, TI	CHING THE INTERSECTION, TURN LEFT INTO LIVINGSTONE JRN RIGHT INTO HAWKINS STREET LEADING TO N2. PROCEED TOMBE. OFFLOAD, LOAD AND RETURN ALONG THE FORWARD
12.7	22026D22026D00	0052016 - HARDING TAXI RANK TO NYUSWA.		
	STREET UNTIL Y	YOU APPROACH THE LIVINGSTONE / HAWKINS STREET	INTERSECTI	CHING THE INTERSECTION, YOU TURN LEFT INTO LIVINGSTONE ON; TURN RIGHT INTO HAWKINS STREET LEADING TO N2. NK IN NYUSWA. OFFLOAD, LOAD AND RETURN ALONG THE
12.8	22026D22026D00	0052017 - HARDING TO RIETVLEI		
	FROM APPROVED TAXI RANK IN HARDING TURN LEFT TO FIELD STREET UPON REACHING THE INTERSECTION, TURN LEFT INTO LIVINGSTONE STREET UNTIL APPROACHING THE LIVINGSTONE/HAWKINS STREET INTERSECTION; TURN RIGHT INTO HAWKINS STREET LEADING TO N2. PROCEED ALONG N2 AND TURN LEFT (WEZA) PROCEED UNTIL YOU JOIN R56 (MANUBER) AND TURN RIGHT AND PROCEED INTO APPROVED TAXI RANK IN RIETVLEI. OFFLOAD, LOAD AND RETURN ALONG THE FORWARD ROUTE IN REVERSE.			
12.9	22026D22026D00	0052019 - HARDING TO KWA-GQIGQA		
	UNTIL APPROAD	CHING THE LIVINGSTONE / HAWKINS STREET INTERSEC	TION, TURN	CHING THE INTERSECTION, LEFT INTO LIVINGSTONE STREET RIGHT INTO HAWKINS STREET LEADING TO N2. AT HAWKINS E LEFT TO KWA-GQIGQA ROAD P327 AND PROCEED INTO TE IN REVERSE.
12.10	22026D22026D0	0052020 - HARDING TO KWAMACHI		
	LEFT INTO LIVIN ROAD UNTIL YO	IGSTONE STREET UNTIL YOU APPROACH THE LIVINGST	ONE / HAWP	G THE LIVINGSTONE / FIELD STREET INTERSECTION, YOU TURN SINS STREET YOU TURN TO THE LEFT AND PROCEED WITH BIZANA ) APPROVED TAXI RANK. OFFLOAD, LOAD AND RETURN ALONG

	bepartme Transport Province			GAZETTE LGKZNG10-2023-JUN REGION: ALL
1)	Application Number: APP0156	3072	2)	Gazette Number: LGKZNG10-2023-JUN
3)	Applicant: RB KHANYILE ID NO. 6812245589082 Association: NOT AVAILABLE		4)	Applicant Address: A1644 MDLULI ROAD MPUMALANGA T/SHIP HAMMARDALE 3699
5)	Existing Licence Holder: NOT ID NO. NOT APPLICABLE	APPLICABLE	6)	Existing Licence Holder Address: NOT APPLICABLE
7)	Type of application: NEW OPE	ERATING LICENCE	8)	Operating Licence Number: NOTAVAILABLE
9)	Vehicle Type: OTHER		10)	1 X 0 (SEATED)
11)	Region: ETHEKWENI AND ILE	MBE		
12.1	HOUSE NO.B694 MDLULI ROAD, STARTING AT 06:00 FROM HOU MDLULI ROAD, I TURN RIGHT T FROM HOUSE NO.C93, NO.L145 FROM HOUSE NO.C93, NO.L02620, NO.100 AND PICK UP 2 CHILDREN FROI HOUSE NO.H2503, NO.C039654 NO.H575 AND NO.H100. AFTER STRAIGHT TO NDABEZITHA RO.	O JOIN MOST OF THE UNNAMED ROA AND NO.L69, I THEN DRIVE STRAIGH 7 AND NO.1009, I THEN MAKE A U-TUF W HOUSE NO.N2028 AND NO.L375 DRI AND NO.H22801. I THEN TURN RIGHT I FINISH ALL MY PICK-UP I THEN MAKI AD WHERE VUKUZIPHATH J.P. SCHOO	NGA TOWNSHIP, ADS AND MY FIRS TI USING THE SA RN AND DRIVE ST IVE STRAIGHT TO TO HLANGANAN TE A U-TURN AND OL IS SITUATED,	HOOL I DRIVE STRAIGHT AND PICK UP 1 CHILD FROM HOUSE NO.A1728 ST PICK UP IS AT KHETHO STORE WHERE I PICK UP 3 CHILDREN ME ROAD AND PICK UP 3 CHILDREN AT OVAMBO BUS STOP TRAIGHT BACK THEN TURN LEFT TO GEORGEDALE MAIN ROAD D BLOKSIN BUS STOP WHERE I PICK UP 3 CHILDREN FROM II ROAD AND PICK UP 3 CHILDREN FROM HOUSE NO.H748, TURN RIGHT TO GEORGEDALE MAIN ROAD THAT LEADS ME I DROP THEM OFF BY THE GATE AT 07:15 AND PARK THE CAR AME ROUTE, I PARK THE VEHICLE AT HOME AT 16:00.

		transport Department: Transport Province of KwaZulu-Natal		GAZETTE LGKZNG10-2023-JUN REGION: ALL		
1)	Application Nun	nber: APP0156147	2)	Gazette Number: LGKZNG10-2023-JUN		
.,	Applicant: MW N ID NO. 58082857 Association: BE		4)	Applicant Address: PO BOX 42781 ST FAITHS PORT SHEPSTONE 4642		
	Existing Licence ID NO. NOT APP	e <b>Holder:</b> NOT APPLICABLE PLICABLE	6)	Existing Licence Holder Address: NOT APPLICABLE		
7)	Type of applicat	ion: NEW OPERATING LICENCE	8)	Operating Licence Number: NOTAVAILABLE		
'	Vehicle Type: M		0) 10)	1 X 15 (SEATED) + 0 (STANDING)		
11)	Region: UGU-O	GWINI				
12.1	22067A22067A00	0052413 - ST FAITHS TO PORT SHEPSTONE				
		ED TAXI RANK IN ST FAITHS TURN INTO P68/1 AND NE. OFFLOAD, LOAD AND RETURN ALONG THE F		CEED ALONG P68/2, INTO P3-1, INTO APPROVED TAXI RANK IN		
2.2		0052414 - ENQANQALA TO PORT SHEPSTONE				
	FROM APPROVED TAXI RANK IN ENGANGALA TO FORT SHEFSTONE FROM APPROVED TAXI RANK IN ENGANGALA TURN INTO D921, PROCEED ALONG D921 AND AT THE T-JUNCTION, TURN RIGHT INTO P68/1. PROCEE ALONG P68/1, INTO P68/2. PROCEED ALONG P68/2, INTO P3-1 INTO APPROVED TAXI RANK IN PORT SHEPSTONE. OFFLOAD, LOAD AND RETURN ALONG THE FORWARD ROUTE IN REVERSE.					
12.3	22067A22067A00	0052415 - EMVUZANA TO PORT SHEPSTONE				
	INTO P68/2. PR0			RIGHT INTO D1115 OR INTO D945 AND / OR PROCEED WITH D1115 NK IN PORT SHEPSTONE. OFFLOAD, LOAD AND RETURN ALONG		
12.4	22067A22067A00052417 - EMVUZANA TO PORT SHEPSTONE					
	FROM APPROVED TAXI RANK IN EMVUZANA INTO A2366 AT THE T-JUNCTION TURN RIGHT INTOD1115 OR INTO D945 AND / OR PROCEED WITH D1115, INTO P68/2, PROCEED ALONG INTO P68/2, INTO P3-1, INTO AN APPROVED TAXI RANK IN PORT SHEPSTONE. OFFLOAD, LOAD AND RETURN ALONG THE FORWARD ROUTE IN REVERSE.					
2.5	22067A22067A00052418 - NYAMANDE TO PORT SHEPSTONE					
	JUNCTION TURN			INTO A2899. PROCEED ALONG A2899 INTO A2900 AND AT THE T- OVED TAX RANK IN PORT SHEPSTONE. OFFLOAD, LOAD AND		
12.6	22067A22067A00	0052419 - ST. FAITHS MISSION TO PORT SHEPSTO	NE			
		ED TAXI RANK IN ST. FAITHS MISSION TURN RIGH D TAXI RANK IN PORT SHEPSTONE. OFFLOAD, LC		A2337, INTO A2337, INTO D1054, INTO A2331, INTO P68/2 INTO P3- ALONG THE FORWARD ROUTE IN REVERSE.		
12.7	22067A22067A00	0052420 - MAHLOMENYAMA TO PORT SHEPSTONE				
		ED TAXI RANK IN MAHLOMENYAMA INTO A2384 IN' JRN ALONG THE FORWARD ROUTE IN REVERSE.	TO, P68/2, INTO P3	-1, INTO APPROVED TAXI RANK IN PORT SHEPSTONE. OFFLOAD,		
2.8	22067A22067A00	0052421 - NQCAZOLO TO PORT SHEPSTONE				
		TO P68/2, INTO P3-1, INTO APPROVED TAXI RANK		NTO D923 AT THE T-JUNCTION TURN LEFT INTO P68/1, PROCEED RT SHEPSTONE. OFFLOAD, LOAD AND RETURN ALONG FORWARE		
2.9	22067A22067A00	0052422 - EMABHELENI TO PORT SHEPSTONE				
	FROM APPROVE P68/2, INTO P3-1	ED TAX RANK IN EMABHELENI PROCEED ALONG D , INTO APPROVED TAXI RANK IN PORT SHEPSTOI	923, INTO D1115, I NE. OFFLOAD, LO	INTO A2340 AND AT THE T-JUNCTION, TURN LEFT INTO P68/1, INT( AD AND RETURN ALONG FORWARD ROUTE IN REVERSE.		
2.10		0052423 - MAWULENI TO PORT SHEPSTONE				
	THE T-JUNCTIO		ALONG P68/2 INT	NI, INTO D859. PROCEED ALONG D859 AND PASS DWESHULU, AT O P3-1, INTO APPROVED TAXI RANK IN PORT SHEPSTONE.		
12.11	2206F12206LS10	119263 - GUBHUZA TO DURBAN.				
	WITH N2 (TOLL I		JTHULI FREEWAY)	ITS JUNCTION WITH P68/1 BECOMING P68/2 TO ITS JUNCTION LEFT TO MOORE ROAD OFF RAMP, ALONG MOORE ROAD RIGHT TNA LANE AND RETURN.		
		ESTRICTEDE FROM SETTING DOWN ON THE OUT		RECEIVING THE UMTENTWENI INTERSECTION UNTIL REACHING FTER LEAVING DURBAN UNTIL PASSING UMTETWENI		
12.12	2206LS22067A10	0052412 - ST WILLIAMS TO PORT SHEPSTONE				
		ED TAXI RANK IN ST WILLIAM TURN INTO D924, AN				

	T T	Pepartment: rransport rrovince of KwaZulu-Natal		GAZETTE LGKZNG10-2023-JUN REGION: ALL	
1)	Application Number	er: APP0156148	2)	Gazette Number: LGKZNG10-2023-JUN	
3)	Applicant: MW MB ID NO. 5808285705 Association: BEKE		4)	Applicant Address: PO BOX 42781 ST FAITHS PORT SHEPSTONE 4642	
5)	Existing Licence H ID NO. NOT APPLIC	older: NOT APPLICABLE CABLE	6)	Existing Licence Holder Address: NOT APPLICABLE	
7)	Type of application	NEW OPERATING LICENCE	8)	Operating Licence Number: NOTAVAILABLE	
9) 11)	Vehicle Type: MINI Region: UGU-OGW		10)	1 X 15 (SEATED) + 0 (STANDING)	
, 12.1	22067A22067A0005	2413 - ST FAITHS TO PORT SHEPSTONE			
	FROM APPROVED	TAXI RANK IN ST FAITHS TURN INTO P68/1 AND IN . OFFLOAD, LOAD AND RETURN ALONG THE FOR	TO P68/2. PRO WARD ROUTE I	CEED ALONG P68/2, INTO P3-1, INTO APPROVED TAXI RANK IN N REVERSE.	
12.2		2414 - ENQANQALA TO PORT SHEPSTONE		-	
	FROM APPROVED TAXI RANK IN ENQANQALA TURN INTO D921, PROCEED ALONG D921 AND AT THE T-JUNCTION, TURN RIGHT INTO P68/1. PROCEED ALONG P68/1, INTO P68/2, PROCEED ALONG P68/2, INTO P3-1 INTO APPROVED TAXI RANK IN PORT SHEPSTONE. OFFLOAD, LOAD AND RETURN ALONG THE FORWARD ROUTE IN REVERSE.				
12.3	22067A22067A0005	2415 - EMVUZANA TO PORT SHEPSTONE			
	FROM APPROVED TAXI RANK IN EMVUZANA INTO A2366 AT THE T-JUNCTION TURN RIGHT INTO D1115 OR INTO D945 AND / OR PROCEED WITH D1115, INTO P68/2. PROCEED ALONG INTO P68/2, INTO P3-1, INTO AN APPROVED TAXI RANK IN PORT SHEPSTONE. OFFLOAD, LOAD AND RETURN ALONG ITHE FORWARD ROUTE IN REVERSE.				
12.4	22067A22067A0005	2417 - EMVUZANA TO PORT SHEPSTONE			
	FROM APPROVED TAXI RANK IN EMVUZANA INTO A2366 AT THE T-JUNCTION TURN RIGHT INTOD1115 OR INTO D945 AND / OR PROCEED WITH D1115, INTO P68/2, PROCEED ALONG INTO P68/2, INTO P3-1, INTO AN APPROVED TAXI RANK IN PORT SHEPSTONE. OFFLOAD, LOAD AND RETURN ALONG THE FORWARD ROUTE IN REVERSE.				
12.5	22067A22067A0005	2418 - NYAMANDE TO PORT SHEPSTONE			
	JUNCTION TURN R			INTO A2899. PROCEED ALONG A2899 INTO A2900 AND AT THE T- IVED TAX RANK IN PORT SHEPSTONE. OFFLOAD, LOAD AND	
12.6	22067A22067A0005	2419 - ST. FAITHS MISSION TO PORT SHEPSTONE			
		TAXI RANK IN ST. FAITHS MISSION TURN RIGHT IN AXI RANK IN PORT SHEPSTONE. OFFLOAD, LOAD		A2337, INTO A2337, INTO D1054, INTO A2331, INTO P68/2 INTO P3-1 ALONG THE FORWARD ROUTE IN REVERSE.	
12.7	22067A22067A0005	2420 - MAHLOMENYAMA TO PORT SHEPSTONE			
		TAXI RANK IN MAHLOMENYAMA INTO A2384 INTO, I ALONG THE FORWARD ROUTE IN REVERSE.	P68/2, INTO P3	-1, INTO APPROVED TAXI RANK IN PORT SHEPSTONE. OFFLOAD,	
12.8	22067A22067A0005	2421 - NQCAZOLO TO PORT SHEPSTONE			
		P68/2, INTO P3-1, INTO APPROVED TAXI RANK TAX		NTO D923 AT THE T-JUNCTION TURN LEFT INTO P68/1, PROCEED RT SHEPSTONE. OFFLOAD, LOAD AND RETURN ALONG FORWARD	
12.9	22067A22067A0005	2422 - EMABHELENI TO PORT SHEPSTONE			
	FROM APPROVED <sup>-</sup> P68/2, INTO P3-1, IN	TAX RANK IN EMABHELENI PROCEED ALONG D923 ITO APPROVED TAXI RANK IN PORT SHEPSTONE.	3, INTO D1115, I OFFLOAD, LO	NTO A2340 AND AT THE T-JUNCTION, TURN LEFT INTO P68/1, INTO AD AND RETURN ALONG FORWARD ROUTE IN REVERSE.	
12.10	22067A22067A0005	2423 - MAWULENI TO PORT SHEPSTONE			
	THE T-JUNCTION, 1		ONG P68/2 INT	NI, INTO D859. PROCEED ALONG D859 AND PASS DWESHULU, AT O P3-1, INTO APPROVED TAXI RANK IN PORT SHEPSTONE.	
12.11	2206F12206LS1011	9263 - GUBHUZA TO DURBAN.			
	WITH N2 (TOLL RO)		ULI FREEWAY)	ITS JUNCTION WITH P68/1 BECOMING P68/2 TO ITS JUNCTION LEFT TO MOORE ROAD OFF RAMP, ALONG MOORE ROAD RIGHT INA LANE AND RETURN.	
				RECEIVING THE UMTENTWENI INTERSECTION UNTIL REACHING FTER LEAVING DURBAN UNTIL PASSING UMTETWENI	
12.12	2206LS22067A1005	2412 - ST WILLIAMS TO PORT SHEPSTONE			
				D923. PROCEED ALONG D923 INTO P68/1. PROCEED ALONG P68/1 ), LOAD AND RETURN ALONG THE FORWARD ROUTE IN REVERSE	

		<b>transport</b> Department: Transport Province of KwaZulu-Natal		GAZETTE LGKZNG10-2023-JUN REGION: ALL		
1)	Application Nun	<b>1ber:</b> APP0156149	2)	Gazette Number: LGKZNG10-2023-JUN		
,	Applicant: MW N ID NO. 58082857 Association: BE		4)	Applicant Address: PO BOX 42781 ST FAITHS PORT SHEPSTONE 4642		
	Existing Licence ID NO. NOT APP	Holder: NOT APPLICABLE	6)	Existing Licence Holder Address: NOT APPLICABLE		
7)	Type of applicat	ion: NEW OPERATING LICENCE	8)	Operating Licence Number: NOTAVAILABLE		
'	Vehicle Type: M		0, 10)	1 X 15 (SEATED) + 0 (STANDING)		
- /	Region: UGU-O		10,			
12.1	22067A22067A00	052413 - ST FAITHS TO PORT SHEPSTONE				
		D TAXI RANK IN ST FAITHS TURN INTO P68/1 AND IN NE. OFFLOAD, LOAD AND RETURN ALONG THE FOF		CEED ALONG P68/2, INTO P3-1, INTO APPROVED TAXI RANK IN IN REVERSE.		
12.2	22067A22067A00	052414 - ENQANQALA TO PORT SHEPSTONE				
	ALONG P68/1, IN			0921 AND AT THE T-JUNCTION, TURN RIGHT INTO P68/1. PROCEEL I RANK IN PORT SHEPSTONE. OFFLOAD, LOAD AND RETURN		
12.3	22067A22067A00052415 - EMVUZANA TO PORT SHEPSTONE					
	INTO P68/2. PR0			RIGHT INTO D1115 OR INTO D945 AND / OR PROCEED WITH D1115 NK IN PORT SHEPSTONE. OFFLOAD, LOAD AND RETURN ALONG		
2.4	22067A22067A00052417 - EMVUZANA TO PORT SHEPSTONE					
	FROM APPROVED TAXI RANK IN EMVUZANA INTO A2366 AT THE T-JUNCTION TURN RIGHT INTOD1115 OR INTO D945 AND / OR PROCEED WITH D1115, INTO P68/2, PROCEED ALONG INTO P68/2, INTO P3-1, INTO AN APPROVED TAXI RANK IN PORT SHEPSTONE. OFFLOAD, LOAD AND RETURN ALONG THE FORWARD ROUTE IN REVERSE.					
12.5	22067A22067A00052418 - NYAMANDE TO PORT SHEPSTONE					
	JUNCTION TURN	ED TAXI RANK IN NYAMANDE INTO D859, AT THE T-JI I RIGHT INTO P68/2, PROCEED ALONG P68/2, INTO F FORWARD ROUTE IN REVERSE.	UNCTION TURN 23-1 INTO APPRO	INTO A2899. PROCEED ALONG A2899 INTO A2900 AND AT THE T- OVED TAX RANK IN PORT SHEPSTONE. OFFLOAD, LOAD AND		
12.6		052419 - ST. FAITHS MISSION TO PORT SHEPSTONE				
		D TAXI RANK IN ST. FAITHS MISSION TURN RIGHT I D TAXI RANK IN PORT SHEPSTONE. OFFLOAD, LOAI		A2337, INTO A2337, INTO D1054, INTO A2331, INTO P68/2 INTO P3-1 ALONG THE FORWARD ROUTE IN REVERSE.		
12.7		052420 - MAHLOMENYAMA TO PORT SHEPSTONE				
		ED TAXI RANK IN MAHLOMENYAMA INTO A2384 INTO JRN ALONG THE FORWARD ROUTE IN REVERSE.	, P68/2, INTO P3	3-1, INTO APPROVED TAXI RANK IN PORT SHEPSTONE. OFFLOAD,		
12.8	22067A22067A00	052421 - NQCAZOLO TO PORT SHEPSTONE				
		TO P68/2, INTO P3-1, INTO APPROVED TAXI RANK TA		NTO D923 AT THE T-JUNCTION TURN LEFT INTO P68/1, PROCEED RT SHEPSTONE. OFFLOAD, LOAD AND RETURN ALONG FORWARD		
12.9	22067A22067A00	052422 - EMABHELENI TO PORT SHEPSTONE				
				INTO A2340 AND AT THE T-JUNCTION, TURN LEFT INTO P68/1, INTO AD AND RETURN ALONG FORWARD ROUTE IN REVERSE.		
12.10	22067A22067A00	052423 - MAWULENI TO PORT SHEPSTONE				
	THE T-JUNCTION		LONG P68/2 INT	ENI, INTO D859. PROCEED ALONG D859 AND PASS DWESHULU, AT TO P3-1, INTO APPROVED TAXI RANK IN PORT SHEPSTONE.		
12.11	2206F12206LS10	119263 - GUBHUZA TO DURBAN.				
	WITH N2 (TOLL F		HULI FREEWAY)	ITS JUNCTION WITH P68/1 BECOMING P68/2 TO ITS JUNCTION LEFT TO MOORE ROAD OFF RAMP, ALONG MOORE ROAD RIGHT TNA LANE AND RETURN.		
				RECEIVING THE UMTENTWENI INTERSECTION UNTIL REACHING AFTER LEAVING DURBAN UNTIL PASSING UMTETWENI		
12.12	2206LS22067A10	052412 - ST WILLIAMS TO PORT SHEPSTONE				
				D923. PROCEED ALONG D923 INTO P68/1. PROCEED ALONG P68/ D. LOAD AND RETURN ALONG THE FORWARD ROUTE IN REVERSE		

	bepartment: Transport Province of KwaZulu-	al		GAZETTE LGKZNG10-2023-JUN REGION: ALL
1)	Application Number: APP0156150	2)		Gazette Number: LGKZNG10-2023-JUN
3)	Applicant: MW MBHELE ID NO. 5808285705084 Association: BEKEZELA TAXI OWNERS ASS	4) Ation		Applicant Address: PO BOX 42781 ST FAITHS PORT SHEPSTONE 4642
5)	Existing Licence Holder: NOT APPLICABLE ID NO. NOT APPLICABLE	6)		Existing Licence Holder Address: NOT APPLICABLE
7)	Type of application: NEW OPERATING LICEN	8)		Operating Licence Number: NOTAVAILABLE
9) 11)	Vehicle Type: MINIBUS Region: UGU-OGWINI	10)		1 X 15 (SEATED) + 0 (STANDING)
12.1	22067A22067A00052413 - ST FAITHS TO PORT SI	STONE		
	FROM APPROVED TAXI RANK IN ST FAITHS TUR PORT SHEPSTONE. OFFLOAD, LOAD AND RETU	TO P68/1 AND INTO P68/2. PR ALONG THE FORWARD ROUT		CEED ALONG P68/2, INTO P3-1, INTO APPROVED TAXI RANK IN N REVERSE.
12.2	22067A22067A00052414 - ENQANQALA TO PORT	PSTONE		
	FROM APPROVED TAXI RANK IN ENQANQALA TURN INTO D921, PROCEED ALONG D921 AND AT THE T-JUNCTION, TURN RIGHT INTO P68/1. PROCEED ALONG P68/1, INTO P68/2. PROCEED ALONG P68/2, INTO P3-1 INTO APPROVED TAXI RANK IN PORT SHEPSTONE. OFFLOAD, LOAD AND RETURN ALONG THE FORWARD ROUTE IN REVERSE.			
12.3	22067A22067A00052415 - EMVUZANA TO PORT S	STONE		
	FROM APPROVED TAXI RANK IN EMVUZANA INTO A2366 AT THE T-JUNCTION TURN RIGHT INTO D1115 OR INTO D945 AND / OR PROCEED WITH D1115, INTO P68/2. PROCEED ALONG INTO P68/2, INTO P3-1, INTO AN APPROVED TAXI RANK IN PORT SHEPSTONE. OFFLOAD, LOAD AND RETURN ALONG ITHE FORWARD ROUTE IN REVERSE.			
12.4	22067A22067A00052417 - EMVUZANA TO PORT S	STONE		
	FROM APPROVED TAXI RANK IN EMVUZANA INTO A2366 AT THE T-JUNCTION TURN RIGHT INTOD1115 OR INTO D945 AND / OR PROCEED WITH D1115, INTO P68/2, PROCEED ALONG INTO P68/2, INTO P3-1, INTO AN APPROVED TAXI RANK IN PORT SHEPSTONE. OFFLOAD, LOAD AND RETURN ALONG THE FORWARD ROUTE IN REVERSE.			
12.5	22067A22067A00052418 - NYAMANDE TO PORT \$	STONE		
				NTO A2899. PROCEED ALONG A2899 INTO A2900 AND AT THE T- IVED TAX RANK IN PORT SHEPSTONE. OFFLOAD, LOAD AND
12.6	22067A22067A00052419 - ST. FAITHS MISSION T	RT SHEPSTONE		
	FROM APPROVED TAXI RANK IN ST. FAITHS MIS INTO APPROVED TAXI RANK IN PORT SHEPSTO			A2337, INTO A2337, INTO D1054, INTO A2331, INTO P68/2 INTO P3- ALONG THE FORWARD ROUTE IN REVERSE.
12.7	22067A22067A00052420 - MAHLOMENYAMA TO F	SHEPSTONE		
	FROM APPROVED TAXI RANK IN MAHLOMENYAI LOAD AND RETURN ALONG THE FORWARD ROU		P3-	1, INTO APPROVED TAXI RANK IN PORT SHEPSTONE. OFFLOAD,
12.8	22067A22067A00052421 - NQCAZOLO TO PORT S	STONE		
				ITO D923 AT THE T-JUNCTION TURN LEFT INTO P68/1, PROCEED T SHEPSTONE. OFFLOAD, LOAD AND RETURN ALONG FORWARD
12.9	22067A22067A00052422 - EMABHELENI TO PORT	PSTONE		
	FROM APPROVED TAX RANK IN EMABHELENI PI P68/2, INTO P3-1, INTO APPROVED TAXI RANK IN	EED ALONG D923, INTO D1115 RT SHEPSTONE. OFFLOAD, L	5, II .OA	NTO A2340 AND AT THE T-JUNCTION, TURN LEFT INTO P68/1, INT( AD AND RETURN ALONG FORWARD ROUTE IN REVERSE.
12.10	22067A22067A00052423 - MAWULENI TO PORT S	STONE		
		/2. PROCEED ALONG P68/2 If		NI, INTO D859. PROCEED ALONG D859 AND PASS DWESHULU, AT O P3-1, INTO APPROVED TAXI RANK IN PORT SHEPSTONE.
12.11	2206F12206LS10119263 - GUBHUZA TO DURBAN			
		F ALBERT LUTHULI FREEWA	Y) I	ITS JUNCTION WITH P68/1 BECOMING P68/2 TO ITS JUNCTION LEFT TO MOORE ROAD OFF RAMP, ALONG MOORE ROAD RIGHT NA LANE AND RETURN.
				RECEIVING THE UMTENTWENI INTERSECTION UNTIL REACHING FTER LEAVING DURBAN UNTIL PASSING UMTETWENI
12.12	2206LS22067A10052412 - ST WILLIAMS TO PORT	PSTONE		
				D923. PROCEED ALONG D923 INTO P68/1. PROCEED ALONG P68/ , LOAD AND RETURN ALONG THE FORWARD ROUTE IN REVERSE

		<b>transport</b> Department: Transport Province of KwaZulu-Natal		GAZETTE LGKZNG10-2023-JUN REGION: ALL		
1)	Application Nun	nber: APP0156159	2)	Gazette Number: LGKZNG10-2023-JUN		
3)	Applicant: DS N ID NO. 68031056	DALWANE	4)	Applicant Address: PO BOX 40803 PORT SHEPSTONE 4240		
5)	Existing Licence ID NO. NOT APF	e Holder: NOT APPLICABLE PLICABLE	6)	Existing Licence Holder Address: NOT APPLICABLE		
7)	Type of applicat	ion: NEW OPERATING LICENCE	8)	Operating Licence Number: NOTAVAILABLE		
9)	Vehicle Type: M	INIBUS	, 10)	1 X 15 (SEATED) + 0 (STANDING)		
11)	Region: UGU-O	GWINI				
12.1	NYANDEZULU T. NDUMENI FARM PROCEED TO PO KWAMAMTOLO S RANK.	TURN OFF DIP TANK, WESELI, BHULUNGA, TH DRT SHEPSTONE USING PARAGRAPH 01 DIRE STORE ROAD A2408, SHIBE TO MASELE, MBEL	A RIVER, DAFELENI S IAFENI KWAHLONGW, CT AND RETURN NYA E MKHIZE, MATOTO 1	STORE ROAD A442, MAPHUMULO, NKOMO, DLANGENI ESIKHALENI, /A, BHEQU, BRIDGE, INSINGIZI SCHOOL D1055 BACK TO P55 ANDEZULU P55 PROCEED TO PORT SHEPSTONE TURN RIGHT TO TURN AROUND PROCEED AND JOIN P55 TO PORT SHEPSTONE TAX		
12.2	22067A22067A00055002 - ESIGQONGWENI TO PORT SHEPSTONE ESIGQOKWENI CRÈCHE, MACHI, TURN RIGHT INTO P55 INYANDEZULU KWANTAKA, BOMELA CHURCH, FAITH MISSION, KWATATA, NQOKO BOTTLE STORE, MDLUNGWANA, SANGWENI, RANK, BETINIA, SPORT GROUND, KLUSNER FARM SETTLEMENT STORE, TURN LEFT IZOTSHA ROBOTS, ZEST, APOSTOLIDEN, MEMEZI, NORWEGIAN CHURCH, KZT JOIN N2 MARBURG AND TURN RIGHT INTO MANDELA DRIVE, BATES, PORT SHEPSTONE TAXI RANK DIRECT AND RETURN.					
12.3	22067A2206EZ00	0055003 - ESIGQONGWENI TO MARGATE				
	FROM ESIGQOKWENI CRÈCHE MACHU TURN RIGHT INTO P55 INYANDEZULU KWANTAKA, BOMELA CHURCH, FAITH MISSION, KWATATA, NQOKO BOTTLE STORE, MDLUNGWANA, SANGWENI RANK, BETINA SPORT GROUND, KLUSNER FARM SETTLEMENT STORE, GO THROUGH IZOTSHA ROBOTS, KWAFOSI, SOUTH COAST MALL, JOIN R620. SHELLY BEACH BUS STOP, UNION MOTORS, ST MITCHEL, UVONGO BUS STOP, DOUGLAS MITCHEL, BIRD PARK DROP OFF, FEDERATED TIMBERS, MANABA, LUCKY LOMATI, MIDAS, TURN LEFT AT ROBOT INTO MARINE DRIVE, MARGATE HOTEL, MARGATE SANDS, TURN RIGHT INTO UPLAND ROAD AND TURN RIGHT INTO ERASMUS ROAD, SAPS, AND TURN LEFT INTO R620 TO MARGATE TAXI RANK DIRECT AND RETURN USING THE SAME ROUTE.					
12.4	FROM SANGWE	0055001 - SANGWENI TO MARGATE NI TAXI RANK TURN LEFT TO ROAD D1014, MZ N AROUND TO P55 TOWARDS, MARGATE DIRI		J GUMBI, MTOLO PICK UP, NKOSI NDWALANE, IZOTSHA RIVER		
12.5		0055000 - NYANDEZULU TO MARGATE				
	TAXI RANK, BET	HANI SPORT GROUND, BUYANI, CROSS ROBO	TS P55, FOSI, SHELLY OP, DOUGLAS MITCH	ELEMBE FLUSNERS FARM, STAND PIPE, MSIKABA A2410, SANGWENI Y BEACH BUS STOP, TURN RIGHT AND JOIN R620. PICK & PAY, HEL BIRD PARK DROP OFF, FEDERATED TIMBERS, MANABA, LUCKYS		
12.6	2206LS22067A10	0054998 - GUGULETHU TO PORT SHEPSTONE				
	CHURCH, FAITH SETTLEMENT S MANDELA DRIVE	CHURCH, KWATATA, NQOKO BOTTLE STORE, TORE, TURN LEFT IZOTSHA ROBOTS, ZEST, AF E GATES, PORT NATAL, TAJ HOTEL, TURN LEF	MDLUNGWANA, SAN POSTODEN, MEMEZI,	O P55 NORTON FARM. NYANDEZULU RANK, KWANTAKA, BOMELA IGWENI RANK, BETENIA, SPORT GROUND, FLUSNER FARM NORWEGIAN CHURCH, KZT, JOIN N2 MARBURG AND TURN RIGHT IT INTO PORT SHEPSTONE RANK DIRECT AND RETURN.		
	`	KING AND DROPPINGS).				
	ALTERNATIVE 1					
	MADLALA, MANS	SFIELD FARM, LAYNETTE ROAD, D178 MCHUNU	J STORE, MBUMBAZI,	55 PADDOCK ROAD, TURN LEFT AT PLANGWENI, MATHANGE, , TURN OFF NORTON FARM, NYANDEZULU TAXI RANK, PROCEED STREET TO PORT SHEPSTONE TAXI RANK DIRECT AND RETURN.		
	ALTERNATIVE 2					
	GUGULETHU D916 OKHALWENI SPORT GROUNDS, COMMUNITY HALL ESIKHALENI, MZINDLE, KWA MAFU, NO1. THINGWANA BRIDGE, MADWALENI, MZINDLE, KWA MAFU, NO. 1 THINGWANA BRIDGE, MADWALENI, KWAMAFU NO.2, RAILWAY TRACKING TURN RIGHT P55 USING ROUTE STATE ON PARAGRAPH 02.					
	ALTERNATIVE 3					
	OF GOD, SANGW OSLO BEACH 01	VENI, BUYANI, CROSS IZOTSHA ROBOTS P55, , OLSO BEACH 02, DAWN VIEW, SHIP WRECK,	FOSI, TURN LEFT MYO HOSPITAL, CORNER	P55 NYANDEZULU, KWANTAKA, BOMELA, KWATATA, ASSEMBLIES 'OLA, DRIVE INN, MC DONALD FARM, NASH GARAGE, BOBOYI RIVER STREET, MCARTHUR STREET REYNOLD STREET, DENNIS E INTO RIDER STREET INTO PORT SHEPSTONE TAXI RANK DIRECT		

		<b>transport</b> Department: Transport Province of KwaZulu-Natal		GAZETTE LGKZNG10-2023-JUN REGION: ALL
1)	Application Nun	nber: APP0156225	2)	Gazette Number: LGKZNG10-2023-JUN
3)	Applicant: MM G ID NO. 49080756 Association: NC	84084	4)	Applicant Address: P O BOX 6096 RICHARDS BAY 3900
5)	Existing Licence ID NO. NOT APP	• Holder: NOT APPLICABLE LICABLE	6)	Existing Licence Holder Address: NOT APPLICABLE
7)	Type of applicat	ion: NEW OPERATING LICENCE	8)	Operating Licence Number: 1276630
9)	Vehicle Type: M	ETERED TAXI	10)	1 X 0-8 (SEATED) + 0 (STANDING)
11)	Region: KING CI	ETSHWAYO		
12.1	KZPRERC291752 RETURN.	1 - FROM 13348 MANDLAZINI, RICHARDS BAY TO	VARIOUS DESTIN	ATION POINTS WITHIN A FIFTY (50KM) KILOMETERS RADIUS AND

	1				
		transport		(	GAZETTE
9		Department: Transport		L	GKZNG10-2023-JUN
~	AND AND A DATE	Province of KwaZulu-Natal		R	EGION: ALL
1)	Application Nun	nber: APP0156231	2)	Gazette Number: L	GKZNG10-2023-JUN
3)	Applicant: ME M ID NO. 76050958 Association: DU		4)	Applicant Address P O BOX 20670 SAVANNAH PARK 3609	
5)	Existing Licence ID NO. NOT APP	Holder: NOT APPLICABLE LICABLE	6)	Existing Licence H NOT APPLICABLE	older Address:
7)	Type of applicat	ion: NEW OPERATING LICENCE	8)	Operating Licence	Number: NOTAVAILABLE
9)	Vehicle Type: M	IDIBUS	10)	1 X 22 (SEATED) +	0 (STANDING)
11)	Region: DURBA	N CENTRAL			
12.1	21004R2206LS00	052001 - DURBAN TO BULWER.			
	INBOUND				
	PROCEED ALON	D TAXI RANK ON ALICE STREET RANK 22, TUR G GREY STREET, TURN RIGHT INTO LEOPOLD HE ROAD TO BULWER.			
	OUTBOUND				
	STREET, LEFT IN	DRIVE ALONG TOWARDS THE N3, TURN RIGHT ITO M13, LEFT INTO N3, LEFT INTO BEREA RO/ G ALICE STREET, LEFT INTO ALBERT STREET	AD NORTH, INTO OLD	DUTCH ROAD, BECOM	NG ALICE STREET, INTO RANK 22, RANK 38,
12.2	2206LS2202C710	052000 - DURBAN TO GREYTOWN.			
	INBOUND				
	PROCEED ALON	D TAXI RANK ON ALICE STREET RANK 22, TUR G GREY STREET, TURN RIGHT INTO LEOPOLD F-RAMP INDICATING PIETERMARITZBURG, TU	STREET, INTO CANN	NONGATE ROAD, RIGHT	INTO N3, PROCEED ALONG THE N3, AND
	OUTBOUND				
	CROMPTON STR	VN RANK, PROCEED ALONG GREYTOWN ROAL REET, LEFT M13, LEFT N3, LEFT BEREA ROAD N G ALICE STREET, LEFT ALBERT STREET, LEFT	NORTH, INTO OLD DU	TCH ROAD, BECOMING	ALICE STREET, INTO RANK 22, RANK 38,
12.3	2206LS22068T10	051999 - DURBAN TO PIETERMARITZBURG			
	INBOUND				
	ALONG GREY ST	D TAXI RANK ON ALICE STREET, TURN RIGHT REET, TURN RIGHT INTO LEOPOLD STREET, I IG PIETERMARITZBURG, TURN LEFT INTO GRE NK.	NTO CANNONGATE F	ROAD, RIGHT INTO N3, A	LONG THE N3, AND ARRIVING AT OFF-
	CONDITIONS				
	PASSENGERS T AREA.	O BE DROPPED OFF ONLY AT DESIGNATED MI	NIBUS TAXI STOPPIN	IG AREA AND NO PICKIN	IG UP OF PASSENGERS IN THE PINETOWN
	OUTBOUND				
	CROMPTON STR	SQUARE RANK, PROCEED ALONG CHURCH ST REET, LEFT INTO M13, LEFT INTO N3, LEFT INTO 38, PROCEED ALONG ALICE STREET, INTO LEI	D BEREA ROAD NOR	TH, INTO OLD DUTCH RO	DAD, BECOMING ALICE STREET, INTO RANK
12.4	2206LS2206LS00	052003 - CHARTER SERVICE.			
	FROM DURBAN ROUTE.	& DISTRICT TAXI RANK TO POINT WITHIN THE I	PROVINCE OF KZN C	NLY. NO PICKING UP OF	R SETTING DOWN OF PASSENGERS EN
12.5	FROM APPROVE M4, RIGHT TO N PASS GLUCKST R541, PASS BAD	0 - DURBAN TO NEPSPRUIT D TAXI RANK NO 22 IN ALICE STREET(JOHANN PROCEED UNTIL REACHING DOKODWENI PL AD, BEFORE VRYHEID TURN LEFT TO R33, PAS PLAAS, RIGHT TO R3G, LEFT TO R40, RIGHT TO SAME ROUTE TO DURBAN.	AZA OFFRAMP AND . SS PAULPIETERSBUR	IOIN R34, PASS GINGINE G, PASS PIET RETIEF,P	DLOVU, PASS ESHOWE, PASS MELMOTH, ASS AMSTERDAM, RIGHT TO N17, LEFT TO
12.6	KZNMT10007900	- FROM 43B OGLE ROAD AUSTERVILLE, TO PO	DINTS WITHIN A RAD	US OF 50 (FIFTY) KILOM	ETERS THEREFROM AND RETURN.

4	Department: Transport Province of KwaZulu-Natal		LGKZNG10-2023-JUN REGION: ALL			
)	Application Number: APP0156265	2)	Gazette Number: LGKZNG10-2023-JUN			
, ;)	Applicant: M NGWABI ID NO. 6707255602082 Association: BEKEZELA TAXI OWNERS ASSOCIATION	4)	Applicant Address: DWESHULA STORE PO DWESHULA 4247			
)	Existing Licence Holder: NOT APPLICABLE ID NO. NOT APPLICABLE	6)	Existing Licence Holder Address: NOT APPLICABLE			
)	Type of application: NEW OPERATING LICENCE	8)	Operating Licence Number: NOTAVAILABLE			
) 1)	Vehicle Type: MINIBUS Region: UGU-OGWINI	10)	1 X 15 (SEATED) + 0 (STANDING)			
2.1	22067A22067A00052413 - ST FAITHS TO PORT SHEPSTONE					
	FROM APPROVED TAXI RANK IN ST FAITHS TURN INTO P68/1 AND INT PORT SHEPSTONE. OFFLOAD, LOAD AND RETURN ALONG THE FORW					
2.2	22067A22067A00052414 - ENQANQALA TO PORT SHEPSTONE FROM APPROVED TAXI RANK IN ENQANQALA TURN INTO D921, PROC ALONG P68/1, INTO P68/2. PROCEED ALONG P68/2, INTO P3-1 INTO AP ALONG THE FORWARD ROUTE IN REVERSE.					
2.3	22067A22067A00052415 - EMVUZANA TO PORT SHEPSTONE					
	FROM APPROVED TAXI RANK IN EMVUZANA INTO A2366 AT THE T-JUN INTO P68/2. PROCEED ALONG INTO P68/2, INTO P3-1, INTO AN APPRO THE FORWARD ROUTE IN REVERSE.	NCTION TURN IVED TAXI RA	RIGHT INTO D1115 OR INTO D945 AND / OR PROCEED WITH D11 NK IN PORT SHEPSTONE. OFFLOAD, LOAD AND RETURN ALONG			
2.4	22067A22067A00052417 - EMVUZANA TO PORT SHEPSTONE					
	FROM APPROVED TAXI RANK IN EMVUZANA INTO A2366 AT THE T-JUNCTION TURN RIGHT INTOD1115 OR INTO D945 AND / OR PROCEED WITH D1115 INTO P68/2, PROCEED ALONG INTO P68/2, INTO P3-1, INTO AN APPROVED TAXI RANK IN PORT SHEPSTONE. OFFLOAD, LOAD AND RETURN ALONG THE FORWARD ROUTE IN REVERSE.					
2.5	22067A22067A00052418 - NYAMANDE TO PORT SHEPSTONE					
	FROM APPROVED TAXI RANK IN NYAMANDE INTO D859, AT THE T-JUN JUNCTION TURN RIGHT INTO P68/2, PROCEED ALONG P68/2, INTO P3- RETURN ALONG FORWARD ROUTE IN REVERSE.					
2.6	22067A22067A00052419 - ST. FAITHS MISSION TO PORT SHEPSTONE					
	FROM APPROVED TAXI RANK IN ST. FAITHS MISSION TURN RIGHT INT INTO APPROVED TAXI RANK IN PORT SHEPSTONE. OFFLOAD, LOAD /					
2.7	22067A22067A00052420 - MAHLOMENYAMA TO PORT SHEPSTONE					
	FROM APPROVED TAXI RANK IN MAHLOMENYAMA INTO A2384 INTO, F LOAD AND RETURN ALONG THE FORWARD ROUTE IN REVERSE.	P68/2, INTO P3	-1, INTO APPROVED TAXI RANK IN PORT SHEPSTONE. OFFLOAD			
2.8	22067A22067A00052421 - NQCAZOLO TO PORT SHEPSTONE					
	APPROVED TAXI RANK IN NQCAZOLO PROCEED ALONG D933 ROAD A ALONG P68/1 INTO P68/2, INTO P3-1, INTO APPROVED TAXI RANK TAXI ROUTE IN REVERSE.					
	22067A22067A00052422 - EMABHELENI TO PORT SHEPSTONE					
2.9	FROM APPROVED TAX RANK IN EMABHELENI PROCEED ALONG D923, P68/2, INTO P3-1, INTO APPROVED TAXI RANK IN PORT SHEPSTONE.		INTO A2340 AND AT THE T-JUNCTION, TURN LEFT INTO P68/1, IN			
2.9		OFFLOAD, LU	AD AND RETURN ALONG FORWARD ROUTE IN REVERSE.			
-	22067A22067A00052423 - MAWULENI TO PORT SHEPSTONE	UFFLUAD, LU	AD AND RETURN ALONG FORWARD ROUTE IN REVERSE.			
-		IK IN MAWULE ONG P68/2 IN	NI, INTO D859. PROCEED ALONG D859 AND PASS DWESHULU, A			
2.9	22067A22067A00052423 - MAWULENI TO PORT SHEPSTONE FROM MAWULENI TO PORT SHEPSTONE: FROM APPROVED TAXI RAN THE T-JUNCTION, TURN RIGHT INTO P68/1, INTO P68/2, PROCEED ALC	IK IN MAWULE ONG P68/2 IN	NI, INTO D859. PROCEED ALONG D859 AND PASS DWESHULU, A			
2.10	22067A22067A00052423 - MAWULENI TO PORT SHEPSTONE FROM MAWULENI TO PORT SHEPSTONE: FROM APPROVED TAXI RAN THE T-JUNCTION, TURN RIGHT INTO P68/1, INTO P68/2. PROCEED ALC OFFLOAD, LOAD AND RETURN ALONG FORWARD ROUTE IN REVERSE	IK IN MAWULE DNG P68/2 IN E. MING D923 TC JLI FREEWAY)	NI, INTO D859. PROCEED ALONG D859 AND PASS DWESHULU, A O P3-1, INTO APPROVED TAXI RANK IN PORT SHEPSTONE. ITS JUNCTION WITH P68/1 BECOMING P68/2 TO ITS JUNCTION LEFT TO MOORE ROAD OFF RAMP, ALONG MOORE ROAD RIGHT			
2.10	22067A22067A00052423 - MAWULENI TO PORT SHEPSTONE FROM MAWULENI TO PORT SHEPSTONE: FROM APPROVED TAXI RAN THE T-JUNCTION, TURN RIGHT INTO F68/1, INTO P68/2. PROCEED ALC OFFLOAD, LOAD AND RETURN ALONG FORWARD ROUTE IN REVERSE 2206F12206LS10119263 - GUBHUZA TO DURBAN. FROM GUBHUZA ON ROAD D1054 TO ITS JUNCTION WITH D924 BECOI WITH N2 (TOLL ROAD) ALONG THE N2 LEFT M4 (CHIEF ALBERT LUTHU	IK IN MAWULE DNG P68/2 INT E. MING D923 TC JLI FREEWAY) HE RANK IN E JRNEY AFTER	NI, INTO D859. PROCEED ALONG D859 AND PASS DWESHULU, A O P3-1, INTO APPROVED TAXI RANK IN PORT SHEPSTONE. ITS JUNCTION WITH P68/1 BECOMING P68/2 TO ITS JUNCTION LEFT TO MOORE ROAD OFF RAMP, ALONG MOORE ROAD RIGH TNA LANE AND RETURN. RECEIVING THE UMTENTWENI INTERSECTION UNTIL REACHING			
2.10	22067A22067A00052423 - MAWULENI TO PORT SHEPSTONE FROM MAWULENI TO PORT SHEPSTONE: FROM APPROVED TAXI RAN THE T-JUNCTION, TURN RIGHT INTO P68/1, INTO P68/2. PROCEED ALC OFFLOAD, LOAD AND RETURN ALONG FORWARD ROUTE IN REVERSE 2206F12206LS10119263 - GUBHUZA TO DURBAN. FROM GUBHUZA ON ROAD D1054 TO ITS JUNCTION WITH D924 BECOM WITH N2 (TOLL ROAD) ALONG THE N2 LEFT M4 (CHIEF ALBERT LUTHU INTO WARWICK AVENUE, LEFT INTO ETNA LANE AND PROCEED TO TH RESTRICTION: RESTRICTED FROM PICKINGUP ON THE INRWARD JOU DURBAN AND RESTRICTED FROM SETTING DOWN ON THE OUTWAR	IK IN MAWULE DNG P68/2 INT E. MING D923 TC JLI FREEWAY) HE RANK IN E JRNEY AFTER	NI, INTO D859. PROCEED ALONG D859 AND PASS DWESHULU, A O P3-1, INTO APPROVED TAXI RANK IN PORT SHEPSTONE. ITS JUNCTION WITH P68/1 BECOMING P68/2 TO ITS JUNCTION LEFT TO MOORE ROAD OFF RAMP, ALONG MOORE ROAD RIGH TNA LANE AND RETURN. RECEIVING THE UMTENTWENI INTERSECTION UNTIL REACHING			

2		transport       Department:       Transport		GAZETTE LGKZNG10-2023-JUN REGION: ALL		
	ALL ALL ALL	Province of KwaZulu-Natal		REGION: ALL		
)	Application Nur	nber: APP0156266	2)	Gazette Number: LGKZNG10-2023-JUN		
)	Applicant: M NO ID NO. 67072550 Association: BE		4)	Applicant Address: DWESHULA STORE PO DWESHULA 4247		
)	Existing Licenc ID NO. NOT APP	e Holder: NOT APPLICABLE PLICABLE	6)	Existing Licence Holder Address: NOT APPLICABLE		
)	Type of application	tion: NEW OPERATING LICENCE	8)	Operating Licence Number: NOTAVAILABLE		
)	Vehicle Type: N	IINIBUS	10)	1 X 15 (SEATED) + 0 (STANDING)		
1)	Region: UGU-O	GWINI				
2.1	22067A22067A0	0052413 - ST FAITHS TO PORT SHEPSTONE				
		ED TAXI RANK IN ST FAITHS TURN INTO P68/1 AND NE, OFFLOAD, LOAD AND RETURN ALONG THE FO		CEED ALONG P68/2, INTO P3-1, INTO APPROVED TAXI RANK IN		
2.2		0052414 - ENQANQALA TO PORT SHEPSTONE		IN NEVENSE.		
	ALONG P68/1, IN			921 AND AT THE T-JUNCTION, TURN RIGHT INTO P68/1. PROCEEL RANK IN PORT SHEPSTONE. OFFLOAD, LOAD AND RETURN		
2.3		0052415 - EMVUZANA TO PORT SHEPSTONE				
	FROM APPROVED TAXI RANK IN EMVUZANA INTO A2366 AT THE T-JUNCTION TURN RIGHT INTO D1115 OR INTO D945 AND / OR PROCEED WITH D1115, INTO P68/2. PROCEED ALONG INTO P68/2, INTO P3-1, INTO AN APPROVED TAXI RANK IN PORT SHEPSTONE. OFFLOAD, LOAD AND RETURN ALONG ITHE FORWARD ROUTE IN REVERSE.					
12.4	22067A22067A00052417 - EMVUZANA TO PORT SHEPSTONE					
	FROM APPROVED TAXI RANK IN EMVUZANA INTO A2366 AT THE T-JUNCTION TURN RIGHT INTOD1115 OR INTO D945 AND / OR PROCEED WITH D111 INTO P68/2, PROCEED ALONG INTO P68/2, INTO P3-1, INTO AN APPROVED TAXI RANK IN PORT SHEPSTONE. OFFLOAD, LOAD AND RETURN ALONG THE FORWARD ROUTE IN REVERSE.					
2.5	22067A22067A0	22067A22067A00052418 - NYAMANDE TO PORT SHEPSTONE				
	JUNCTION TURI			INTO A2899. PROCEED ALONG A2899 INTO A2900 AND AT THE T- VED TAX RANK IN PORT SHEPSTONE. OFFLOAD, LOAD AND		
2.6	22067A22067A0	0052419 - ST. FAITHS MISSION TO PORT SHEPSTON	NE			
		ED TAXI RANK IN ST. FAITHS MISSION TURN RIGHT D TAXI RANK IN PORT SHEPSTONE. OFFLOAD, LO/		A2337, INTO A2337, INTO D1054, INTO A2331, INTO P68/2 INTO P3- ALONG THE FORWARD ROUTE IN REVERSE.		
2.7	22067A22067A0	0052420 - MAHLOMENYAMA TO PORT SHEPSTONE				
		ED TAXI RANK IN MAHLOMENYAMA INTO A2384 INT JRN ALONG THE FORWARD ROUTE IN REVERSE.	O, P68/2, INTO P3	-1, INTO APPROVED TAXI RANK IN PORT SHEPSTONE. OFFLOAD,		
2.8	22067A22067A00052421 - NQCAZOLO TO PORT SHEPSTONE					
		TO P68/2, INTO P3-1, INTO APPROVED TAXI RANK 1		NTO D923 AT THE T-JUNCTION TURN LEFT INTO P68/1, PROCEED RT SHEPSTONE. OFFLOAD, LOAD AND RETURN ALONG FORWARD		
2.9	22067A22067A00052422 - EMABHELENI TO PORT SHEPSTONE					
		FROM APPROVED TAX RANK IN EMABHELENI PROCEED ALONG D923, INTO D1115, INTO A2340 AND AT THE T-JUNCTION, TURN LEFT INTO P68/1, INTO P68/2, INTO P3-1, INTO APPROVED TAXI RANK IN PORT SHEPSTONE. OFFLOAD, LOAD AND RETURN ALONG FORWARD ROUTE IN REVERSE.				
2.10		22067A22067A00052423 - MAWULENI TO PORT SHEPSTONE. OFFLOAD, LOAD AND RETURN ALONG FORWARD ROUTE IN REVERSE.				
	THE T-JUNCTIO		ALONG P68/2 INT	NI, INTO D859. PROCEED ALONG D859 AND PASS DWESHULU, AT O P3-1, INTO APPROVED TAXI RANK IN PORT SHEPSTONE.		
2.11	2206F12206LS10	2206F12206LS10119263 - GUBHUZA TO DURBAN.				
	WITH N2 (TOLL		THULI FREEWAY)	ITS JUNCTION WITH P68/1 BECOMING P68/2 TO ITS JUNCTION LEFT TO MOORE ROAD OFF RAMP, ALONG MOORE ROAD RIGHT INA LANE AND RETURN.		
	RESTRICTION: RESTRICTED FROM PICKINGUP ON THE INRWARD JOURNEY AFTER RECEIVING THE UMTENTWENI INTERSECTION UNTIL REACHING DURBAN AND RESTRICTEDE FROM SETTING DOWN ON THE OUTWARD JOURNEY AFTER LEAVING DURBAN UNTIL PASSING UMTETWENI INTERSECTION.					
	INTERSECTION					
2.12		0052412 - ST WILLIAMS TO PORT SHEPSTONE				

		transport		GAZETTE	
2		Department:			
		Transport		REGION: ALL	
	AND AND	Province of KwaZulu-Natal		REGION. ALL	
1	••	nber: APP0156310	2)	Gazette Number: LGKZNG10-2023-JUN	
- /	Applicant: JM TI ID NO. 58061508	96087	4)	Applicant Address: PO BOX 554	
	Association: ZA	MUKUKHANYA TAXI OWNERS ASSOCIATION		PORT SHEPSTONE 4240	
	Existing Licence ID NO. NOT APP	e Holder: NOT APPLICABLE LICABLE	6)	Existing Licence Holder Address: NOT APPLICABLE	
7)	Type of applicat	ion: NEW OPERATING LICENCE	8)	Operating Licence Number: NOTAVAILABLE	
.,	Vehicle Type: M		10)	1 X 15 (SEATED) + 0 (STANDING)	
,	Region: UGU-O				
12.1		2 - MURCHISON (REHOBOTH) TO PORT SHEPSTONE		RIGHT INTO D412 ESPERANZER DRIVE PICK AND DROP TO	
	REHOBOTH AND ALONG THE WA' AND TURN PROG RYDER STREET CROSS R102 AN MANDELA DRIVE DESCRIBED.	NETURN BACK INTO MAIN HARDING ROAD PROCEED T Y TURN RIGHT INTO RYDER STREET ANOTHER RIGHT IN ZEED TO PASS MARBURG AND TURN LEFT INTO NELSO ANOTHER RIGHT INTO DENNIS SHEPSTONE ROAD AND D TURN LEFT INTO SINCLAIR ROAD PICK AND DROP INT THEN RIGHT INTO RYDER STREET PROCEED INTO PO	TO MARBURO NTO DENNIS N MANDELA LEFT INTO ( TO ORIBI PLA	AND TURD 412 ESPERAIDER DAVE FICK AND DUOP TO S AND TURN LEFT INTO NELSON MANDELA DRIVE PICK AND DROP SHEPSTONE ROAD AND LEFT INTO CORNER STREET PROCEED DRIVE PICK AND DROP ALONG THE WAY TURN RIGHT INTO CORNER STREET PROCEED AND TURN RIGHT INTO BAZLEY IZA THEN PROCEED INTO AIKEN STREET TURN LEFT ON NELSON INE TAXI RANK AND RETURN BACK USING THE SAME ROUTES AS	
12.2	FROM MURCHIS			FT INTO P262 ORIBI FLATS PICK AND DROP PROCEED TO IDWALA	
12.3		JRN AND TURN LEFT INTO MAIN HARDING ROAD PROCE 30 - MURCHISON (MADAKANE) TO PORT SHEPSTONE	ED TO MAR	BURG TURN LEFT TO NELSON MANDELA DRIVE.	
	FROM MURCHISON TAXI RANK TURN RIGHT INTO MAIN HARDING ROAD THEN LEFT INTO D1098 INTO MADAKANE AREA PICK AND DROP ALONG THE WAY AND RETURN BACK INTO HARDING MAIN ROAD TURN RIGHT PROCEED INTO MARBURG PICK AND DROP. TURN LEFT INTO NELSON MANDELA DRIVE PICK AND DROP ALONG THE WAY TURN RIGHT INTO RYDER STREET ANOTHER RIGHT INTO DENNIS SHEPSTONE ROAD LEFT INTO CORNER STREET PROCEED AND TURN RIGHT INTO BAZLEY CROSS R102 AND TURN LEFT INTO SINCLAIR ROAD PICK AND DROP INTO ORIBI PLAZA THEN PROCEED INTO AIKEN STREET TURN LEFT ON NELSON MANDELA DRIVE THEN RIGHT INTO SINCLAIR ROAD PICK AND DROP INTO ORIBI PLAZA THEN PROCEED INTO AIKEN STREET TURN LEFT ON NELSON MANDELA DRIVE THEN RIGHT IN RYDER STREET PROCEED INTO PORT SHEPSTONE TAXI RANK AND RETURN BACK USING THE SAME ROUTES AS DESCRIBED.				
12.4	KZPRERC271720	09 - MURCHISON (JESUS) TO PORT SHEPSTONE			
	FROM MURCHISON TAXI RANK TURN LEFT INTO MAIN HARDING ROAD AND TURN LEFT INTO KWANGWABE PROCEEDING INTO JESUS LOCATION PICK AND DROP INTO SASTI ROAD AND TURN LEFT INTO DAIRY ROAD CROSS 9464 INTO PROTEA ROAD THEN TURN LEFT INTO NELSON MANDELA DRIVE PICK AND DROP ALONG THE WAY TURN RIGHT INTO RYDER STREET ANOTHER RIGHT INTO DENNIS SHEPSTONE ROAD AND LEFT INTO CORNER STREET PROCEED AND TURN RIGHT INTO BAZLEY CROSS R102 AND TURN LEFT INTO SINCLAIR ROAD PICK AND DROP ALOND OR HE HAN RIGHT INTO NELSON MANDELA DRIVE PROCEED INTO AIKEN STREET TURN LEFT ON NELSON MANDELA DRIVE THEN RIGHT INTO RYDER STREET PROCEED INTO PORT SHEPSTONE TAXI RANK AND RETURN BACK USING THE SAME ROUTES AS DESCRIBED.				
12.5	KZPRERC271725	58 - MURCHISON TO (MBOTSHA) TO PORT SHEPSTONE	(ALTERNATI)	/E)	
	FROM MURCHISON TAXI RANK TURN LEFT INTO MAIN HARDING ROAD AND TURN RIGHT INTO D1014 PICK AND DROP PROCEED INTO MBOTSHA PASSING MGANKA AND TURN BACK INTO MAIN HARDING ROAD PROCEED INTO MARBURG TURN LEFT INTO NELSON MANDELA DRIVE AND PICK AND DROP ALONG THE WAY TURN RIGHT INTO RYDER STREET ANOTHER RIGHT INTO DENNIS SHEPSTONE ROAD AND LEFT INTO CORNER STREET PROCEED AND TURN RIGHT INTO BAZLEY CROSS R102 AND TURN LEFT INTO SINCLAIR ROAD PICK AND DROP INTO ORIBI PLAZA THEN PROCEED INTO AIKEN STREET TURN LEFT ON NELSON MANDELA DRIVE THEN RIGHT INTO RYDER STREET PROCEED INTO PORT SHEPSTONE TAXI RANK AND RETURN BACK USING THE SAME ROUTES AS DESCRIBED.				
12.6	KZPRERC271730	07 - MURCHISON TO IZINGOLWENI			
				ONG MAIN HARDING ROAD DROP ALONG THE WAY TURN LEFT NO PASSENGER USING THE SAME ROUTES AS DESCRIBED.	
12.7	KZPRERC271735	56 - MURCHISON TO PORT SHEPSTONE			
	FROM MURCHISON TAXI RANK TURN LEFT INTO MAIN HARDING ROAD PICK AND DROP MAVESHE, CROSS ROADS, NKONKA, KWASTHOLE, KING, MASHEMBENI, GANYAZA, NDUNENI, NOBAMBA, JOJI, ABC, NGWABE, NYENYEZI, MERLEWOOD, MARBURG PROCEED ALONG TURN LEFT INTO NELSON MANDELA DRIVE PICK AND DROP ALONG THE WAY TURN RIGHT INTO RYDER STREET ANOTHER RIGHT INTO DENNIS SHEPSTONE ROAD AND LEFT INTO CORNER STREET PROCEED AND TURN RIGHT INTO BAZLEY CROSS R102 AND TURN LEFT INTO SILCHAIR ROAD PICK AND DROP INTO ORIBI PLAZA THEN PROCEED INTO AIKEN STREET TURN LEFT ON NELSON MANDELA DRIVE THEN RIGHT INTO RYDER STREET PORT SHEPSTONE TAXI RANK AND RETURN BACK USING THE SAME ROUTES AS DESCRIBED WITH PASSENGERS.				
12.8	KZPRERC271740	05 - MURCHISON (ILLOVO MILLS) TO PORT SHEPSTONE			
	FROM MURCHISON TAXI RANK LEFT INTO MAIN HARDING ROAD PROCEED INTO MARBURG PICK AND DROP TURN LEFT INTO LEFT INTO P464 PROCEED INTO ILLOVO MILLS AND TURN LEFT INTO PELICAN ROAD AND TURN RIGHT INTO ALBERSVILLE ROAD AND LEFT INTO MEMORIAL ROAD PROCEED INTO REYNOLDS STREET AND TURN RIGHT INTO NELSON MANDELA DRIVE PICK AND DROP ALONG THE WAY TURN RIGHT INTO RYDER STREET ANOTHER RIGHT INTO DENNIS SHEPSTONE ROAD AND LEFT INTO CORNER STREET PROCEED AND TURN RIGHT INTO BAZLEY CROSS R102 AND TURN LEFT INTO SINCLAIR ROAD PICK AND DROP INTO ORIBI PLAZA THEN PROCEED INTO AIKEN STREET TURN LEFT INTO -NELSON MANDELA DRIVE THEN RIGHT INTO RYDER STREET PROCEED INTO ORIBI PLAZA THEN PROCEED INTO AIKEN STREET TURN LEFT INTO -NELSON MANDELA DRIVE THEN RIGHT INTO RYDER STREET PROCEED INTO PORT SHEPSTONE TAXI RANK AND RETURN BACK USING THE SAME ROUTES AS DESCRIBED.				
12.9		54 - MURCHISON (MKHOLOMBE) TO PORT SHEPSTONE			
	FROM MURCHISON TAXI RANK TURN LEFT INTO MAIN HARDING ROAD AND TURN LEFT INTO MKHOLOMBE RETURN BACK INTO CROSS MAIN HARDING ROAD INTO PALM ROAD (MERLEWOOD) AND TURN RIGHT (UNKNOWN ROAD) BACK INTO MAIN HARDING ROAD PROCEED TO PASS MARBURG AND TURN LEFT INTO NELSON MANDELA DRIVE PICK AND DROP ALONG THE WAY TURN RIGHT INTO RYDER STREET ANOTHER RIGHT INTO DENNIS SHEPSTONE ROAD AND LEFT INTO CORNER STREET PROCEED AND TURN RIGHT INTO BAZLEY CROSS R102 AND TURN LEFT INTO SINCLAIR ROAD PICK AND DROP INTO ORIBI PLAZA THEN PROCEED INTO AIKEN STREET TURN LEFT ON NELSON MANDELA DRIVE THEN RIGHT INTO RYDER STREET PROCEED INTO PORT SHEPSTONE TAXI RANK AND RETURN BACK USING THE SAME ROUTES AS DESCRIBED.				

		<b>transport</b> Department: Transport Province of KwaZulu-Natal		GAZETTE LGKZNG10-2023-JUN REGION: ALL
1)	Application Nun	nber: APP0156324	2)	Gazette Number: LGKZNG10-2023-JUN
3)	Applicant: PZ Cl ID NO. 70010170 Association: IZI		4)	Applicant Address: PO BOX 68 IZINGOLWENI
5)	Existing Licence ID NO. NOT APP	B Holder: NOT APPLICABLE	6)	4260 Existing Licence Holder Address: NOT APPLICABLE
7)	Type of applicat	ion: NEW OPERATING LICENCE	8)	Operating Licence Number: NOTAVAILABLE
9)	Vehicle Type: M	INIBUS	10)	1 X 15 (SEATED) + 0 (STANDING)
11)	Region: UGU-OG	<b>GWINI</b>		
12.1	21008S21004R10050684 - IZINGOLWENI TO DURBAN FROM APPROVED TAXI RANK IN IZINGOLWENI, TURN LEFT INTO N2-22, AND TURN LEFT INTO M4. PROCEED ALONG M4 TO DURBAN APPROVED TAXI RANK, OFFLOAD, LOAD AND RETURN ALONG THE FORWARD ROUTE IN REVERSE.			
12.2	21008S21008S00050687 - IZINGOLWENI TO EDEN STORE FROM IZINGOLWENI TAXI RANK TAKE P284 TO EDEN STORE APPROVED TAXI RANK. OFFLOAD, LOAD AND RETURN ALONG THE FORWARD ROUTE IN REVERSE.			
12.3	21008S21008S00050709 - IZINGOLWENI RURAL TO HARDING FROM IZINGOLWENI TAXI RANK TURN LEFT TO N2-22.PROCEED ALONG N2-22 INTO HARDING TAXI RANK.OFFLOAD, LOAD AND RETURN ALONG THE FORWARD ROUTE IN REVERSE.			
12.4		050719 - IZINGOLWENI TO MARGATE /ENI TAXI RANK TAKE P284 AND TURN LEFT TO P732	2 AND STRAIGHT	TO MARGATE TAXI RANK AND RETURN ALONG THE SAME
12.5		050736 - IZINGOLWENI TO ORIBI FLATS		
		/ENI TAXI RANK TURN TO N2-22 ORIBI FLATS AND RE		THE SAME ROUTE
12.6		1050769 - IZINGOLWENI TO THONJENI / MAHLABATHI		
		ENI TAXI RANK TURN I FET TO N2-22 TURN RIGHT		ONJENI / MAHLABATHINI AND RETURN ALONG THE SAME ROUTE.
12.7		1050773 - IZINGOLWENI TO THUNGWA TAXI RANK.		
	FROM IZINGOLW		ГО D1084 TO TH	UNGWA TAXI RANK. OFFLOAD, LOAD AND RETURN ALONG THE
12.8	21008S2100HE10	0050765 - IZINGOLWENI TO PORT SHEPSTONE TAXI F	RANK.	
	FROM IZINGOLW		-22 STRAIGHT T	HROUGH TO PORT SHEPSTONE TAXI RANK AND RETURN ALONG
12.9		050681 - IZINGOLWENI TO CHIBINI ED TAXI RANK IN IZINGOLWENI TURN RIGHT INTO P2	84,INTO N2,TUR	N LEFT INTO P58, TO CHIBINI TAXI RANK. OFF LOAD, LOAD AND
	RETURN ALONG	THE FORWARD ROUTE IN REVERSE.		
12.10	FROM APPROVE	00050609 - IZINGOLWENI TO GCILIMA BAMBULA ED TAXI RANK IN IZINGOLWENI, INTO P284. PROCEEI GCILIMA TAXI RANK, OFFLOAD, LOAD AND RETURN A	D ALONG P284 II ALONG THE FOR	NTO APPROVED TAXI RANK BAMBULA TAXI RANK, TURN LEFT TO WARD ROUTE IN REVERSE.

		<b>transport</b> Department: Transport Province of KwaZulu-Natal		GAZETTE LGKZNG10-2023-JUN REGION: ALL
	Application Num	nber: APP0156376		Gazette Number: LGKZNG10-2023-JUN
.,			2)	
	Applicant: ME M ID NO. 76050958		4)	Applicant Address: P O BOX 20670
		RBAN & DISTRICT TAXI ASSOCIATION		SAVANNAH PARK
	Fuisting Lines			3609
	ID NO. NOT APP	• Holder: NOT APPLICABLE •LICABLE	6)	Existing Licence Holder Address: NOT APPLICABLE
7)	Type of applicat	ion: NEW OPERATING LICENCE	8)	Operating Licence Number: NOTAVAILABLE
	Vehicle Type: M		0) 10)	1 X 15 (SEATED) + 0 (STANDING)
	Region: DURBA		10)	
12.1		0052001 - DURBAN TO BULWER.		
		DOLLAR TO DOLWEN.		
	INBOUND			
	PROCEED ALON			STREET, AND FROM APPROVED TAXI RANK 38 ON GREY STREET ONGATE ROAD, RIGHT INTO N3, ALONG THE N3, FROM THE N3
	OUTBOUND			
	STREET, LEFT IN	DRIVE ALONG TOWARDS THE N3, TURN RIGHT IN ITO M13, LEFT INTO N3, LEFT INTO BEREA ROAD I G ALICE STREET, LEFT INTO ALBERT STREET, LE	NORTH, INTO OLD	ALONG N3, AND TURN LEFT OLD MAIN ROAD, RIGHT CROMPTON DUTCH ROAD, BECOMING ALICE STREET, INTO RANK 22, RANK 38, TREET, LEFT INTO GREY STREET AND RANK.
12.2	2206LS2202C710	0052000 - DURBAN TO GREYTOWN.		
	INBOUND			
	PROCEED ALON	G GREY STREET, TURN RIGHT INTO LEOPOLD ST	REET, INTO CANN	STREET, AND FROM APPROVED TAXI RANK 38 ON GREY STREET, ONGATE ROAD, RIGHT INTO N3, PROCEED ALONG THE N3, AND N ROAD, PROCEED ALONG GREYTOWN ROAD, INTO GREYTOWN
	OUTBOUND			
	CROMPTON STR		RTH, INTO OLD DUT	CEED ALONG N3, LEFT M13, LEFT OLD MAIN ROAD, RIGHT ICH ROAD, BECOMING ALICE STREET, INTO RANK 22, RANK 38, T GREY STREET AND RANK.
12.3	2206LS22068T10	051999 - DURBAN TO PIETERMARITZBURG		
	INBOUND			
	ALONG GREY ST	REET, TURN RIGHT INTO LEOPOLD STREET, INTO IG PIETERMARITZBURG, TURN LEFT INTO GREYT	CANNONGATE R	AND FROM APPROVED TAXI RANK 38, GREY STREET, PROCEED OAD, RIGHT INTO N3, ALONG THE N3, AND ARRIVING AT OFF- EED UP UNTIL ARRIVING AT MARKET SQUARE ON CHURCH
	CONDITIONS			
	PASSENGERS T AREA.	O BE DROPPED OFF ONLY AT DESIGNATED MINIB	BUS TAXI STOPPIN	G AREA AND NO PICKING UP OF PASSENGERS IN THE PINETOWN
	OUTBOUND			
	CROMPTON STR	REET, LEFT INTO M13, LEFT INTO N3, LEFT INTO BI	EREA ROAD NORT	), PROCEED ALONG N3, LEFT M13, LEFT OLD MAIN ROAD, RIGHT H, INTO OLD DUTCH ROAD, BECOMING ALICE STREET, INTO RANK EFT INTO LORNE STREET, LEFT GREY STREET AND RANK.
12.4	2206LS2206LS00	052003 - CHARTER SERVICE.		
	ROUTE.		OVINCE OF KZN ON	NLY. NO PICKING UP OR SETTING DOWN OF PASSENGERS EN
12.5	FROM APPROVE M4, RIGHT TO N PASS GLUCKST R541, PASS BAD	2 PROCEED UNTIL REACHING DOKODWENI PLAZA AD, BEFORE VRYHEID TURN LEFT TO R33, PASS F	A OFFRAMP AND JO PAULPIETERSBURG	WASABALALA YENGWA STEET, CROSS ARGYLE ROAD AND JOIN DIN R34, PASS GINGINDLOVU, PASS ESHOWE, PASS MELMOTH, 3, PASS PIET RETIEF,PASS AMSTERDAM, RIGHT TO N17, LEFT TO AD, PROCEED UNTIL REACHING NELSPRUIT TAXI RANK AND
12.6	KZNMT10007900	- FROM 43B OGLE ROAD AUSTERVILLE, TO POIN	TS WITHIN A RADIU	JS OF 50 (FIFTY) KILOMETERS THEREFROM AND RETURN.

		<b>transport</b> Department: Transport <b>Province of KwaZulu-Natal</b>		GAZETTE LGKZNG10-2023-JUN REGION: ALL			
1)	Application Nur	nber: APP0156378	2)	Gazette Number: LGKZNG10-2023-JUN			
3)	Applicant: ME N ID NO. 76050958 Association: DU		4)	Applicant Address: P O BOX 20670 SAVANNAH PARK 3609			
5)	Existing Licenc ID NO. NOT APP	e Holder: NOT APPLICABLE PLICABLE	6)	Existing Licence Holder Address: NOT APPLICABLE			
7)	Type of application	tion: NEW OPERATING LICENCE	8)	Operating Licence Number: NOTAVAILABLE			
9)	Vehicle Type: N	IINIBUS	10)	1 X 15 (SEATED) + 0 (STANDING)			
11)	Region: DURBA	N CENTRAL					
12.1	21004R2206LS0	0052001 - DURBAN TO BULWER.					
	INBOUND						
	PROCEED ALON			Y STREET, AND FROM APPROVED TAXI RANK 38 ON GREY STREET NONGATE ROAD, RIGHT INTO N3, ALONG THE N3, FROM THE N3			
	OUTBOUND						
	STREET, LEFT I	DRIVE ALONG TOWARDS THE N3, TURN RIGHT NTO M13, LEFT INTO N3, LEFT INTO BEREA ROA IG ALICE STREET, LEFT INTO ALBERT STREET,	AD NORTH, INTO OLD	ALONG N3, AND TURN LEFT OLD MAIN ROAD, RIGHT CROMPTON D DUTCH ROAD, BECOMING ALICE STREET, INTO RANK 22, RANK 38, STREET, LEFT INTO GREY STREET AND RANK.			
12.2	2206LS2202C71	0052000 - DURBAN TO GREYTOWN.					
	INBOUND						
	PROCEED ALON	IG GREY STREET, TURN RIGHT INTO LEOPOLD	STREET, INTO CANN	' STREET, AND FROM APPROVED TAXI RANK 38 ON GREY STREET, VONGATE ROAD, RIGHT INTO N3, PROCEED ALONG THE N3, AND IN ROAD, PROCEED ALONG GREYTOWN ROAD, INTO GREYTOWN			
	OUTBOUND	OUTBOUND					
	CROMPTON ST		IORTH, INTO OLD DU	DCEED ALONG N3, LEFT M13, LEFT OLD MAIN ROAD, RIGHT JTCH ROAD, BECOMING ALICE STREET, INTO RANK 22, RANK 38, FT GREY STREET AND RANK.			
12.3	2206LS22068T10	0051999 - DURBAN TO PIETERMARITZBURG					
	INBOUND						
	ALONG GREY S	TREET, TURN RIGHT INTO LEOPOLD STREET, II NG PIETERMARITZBURG, TURN LEFT INTO GRE	NTO CANNONGATE F	, AND FROM APPROVED TAXI RANK 38, GREY STREET, PROCEED ROAD, RIGHT INTO N3, ALONG THE N3, AND ARRIVING AT OFF- CEED UP UNTIL ARRIVING AT MARKET SQUARE ON CHURCH			
	CONDITIONS						
	PASSENGERS T AREA.	O BE DROPPED OFF ONLY AT DESIGNATED MI	NIBUS TAXI STOPPIN	NG AREA AND NO PICKING UP OF PASSENGERS IN THE PINETOWN			
	OUTBOUND						
	CROMPTON ST	REET, LEFT INTO M13, LEFT INTO N3, LEFT INTO	BEREA ROAD NORT	3, PROCEED ALONG N3, LEFT M13, LEFT OLD MAIN ROAD, RIGHT TH, INTO OLD DUTCH ROAD, BECOMING ALICE STREET, INTO RANK LEFT INTO LORNE STREET, LEFT GREY STREET AND RANK.			
12.4	2206LS2206LS0	0052003 - CHARTER SERVICE.					
	ROUTE.		PROVINCE OF KZN O	INLY. NO PICKING UP OR SETTING DOWN OF PASSENGERS EN			
12.5	FROM APPROVI M4, RIGHT TO N PASS GLUCKST R541, PASS BAD	2 PROCEED UNTIL REACHING DOKODWENI PLA AD, BEFORE VRYHEID TURN LEFT TO R33, PAS	AZA OFFRAMP AND J S PAULPIETERSBUR	MASABALALA YENGWA STEET, CROSS ARGYLE ROAD AND JOIN JOIN R34, PASS GINGINDLOVU, PASS ESHOWE, PASS MELMOTH, R3, PASS PIET RETIEF, PASS AMSTERDAM, RIGHT TO N17, LEFT TO JAD, PROCEED UNTIL REACHING NELSPRUIT TAXI RANK AND			
12.6	KZNMT10007900	) - FROM 43B OGLE ROAD AUSTERVILLE, TO PC	INTS WITHIN A RADI	IUS OF 50 (FIFTY) KILOMETERS THEREFROM AND RETURN.			

		<b>transport</b> Department: Transport Province of KwaZulu-Natal		GAZETTE LGKZNG10-2023-JUN REGION: ALL
1)	Application Nun	nber: APP0156349	2)	Gazette Number: LGKZNG10-2023-JUN
3)	Applicant: AM K ID NO. 78031359 Association: NC	991081	4)	Applicant Address: 109927 MANZANA FARM OSIZWENI 2952
5)	Existing Licence ID NO. NOT APF	B Holder: NOT APPLICABLE LICABLE	6)	Existing Licence Holder Address: NOT APPLICABLE
7)	Type of applicat	ion: NEW OPERATING LICENCE	8)	Operating Licence Number: NOTAVAILABLE
9)	Vehicle Type: M	INIBUS	10)	1 X 15 (SEATED) + 0 (STANDING)
11)	Region: AMAJU	BA		
12.1	KZPRERC2916394 - SCHOLARS AND THEIR PERSONAL EFFECTS: HOUSE NO.109927 MANZANA OSIZWENI TOWNSHIP TO NOKUKHANYA PRIMARY SCHOOL STARTING POINT HOUSE NO.109927 MANZANA OSIZWENI TOWNSHIP, DRIVE STRAIGHT TO HOUSE NO.109928 MANZANA OSIZWENI TOWNSHIP PICK UP THREE (3) CHILDREN, DRIVE STRAIGHT TO HOUSE NO.109930 MANZANA OSIZWENI TOWNSHIP PICK UP ONE (1) CHILD, DRIVE STRAIGHT TURN RIGHT TO HOUSE NO.10996 MANZANA OSIZWENI TOWNSHIP PICK UP ONE (1) CHILD, DRIVE STRAIGHT REACH STOP SIGN TURN LEFT DRIVE STRAIGHT TO HOUSE NO.10996 MANZANA OSIZWENI TOWNSHIP PICK UP ONE (1) CHILD, DRIVE STRAIGHT REACH STOP SIGN TURN LEFT DRIVE STRAIGHT TO HOUSE NO.10996 MANZANA OSIZWENI TOWNSHIP PICK UP ONE (2) CHILDREN, DRIVE STRAIGHT TURN LEFT DRIVE STRAIGHT TO HOUSE NO.10996 MANZANA OSIZWENI TOWNSHIP PICK UP TWO (2) CHILDREN, DRIVE STRAIGHT TURN LEFT DRIVE STRAIGHT TO HOUSE NO.10996 MANZANA OSIZWENI TOWNSHIP PICK UP TWO (2) CHILDREN, DRIVE STRAIGHT TURN LEFT DRIVE STRAIGHT TO HOUSE NO.205513 MANZANA OSIZWENI TOWNSHIP PICK UP ONE (1) CHILD, DRIVE STRAIGHT TO HOUSE NO.201937 MANZANA BSIZWENI TOWNSHIP PICK UP ONE (1) CHILD, DRIVE STRAIGHT TURN RIGHT DRIVE STRAIGHT TO HOUSE NO.201444 MANZANA OSIZWENI TOWNSHIP PICK UP TWO (2) CHILDREN, DRIVE STRAIGHT TO HOUSE NO.21466 MANZANA OSIZWENI TOWNSHIP PICK UP TWO (2) CHILDREN, DRIVE STRAIGHT TURN RIGHT DRIVE STRAIGHT TO HOUSE NO.110048 MANZANA OSIZWENI TOWNSHIP PICK UP TWO (2) CHILDREN, DRIVE STRAIGHT TURN LEFT DRIVE STRAIGHT TURN RIGHT DRIVE STRAIGHT TO NOKUKHANYA PRIMARY SCHOOL GATE AND DROP OFF ALL LEARNERS. THEN DRIVE BACK HOME. IN THE AFTERNOON I USE THE SAME ROUTE TO COLLECT ALL LEARNERS AND DROP THEM AT THEIR HOMES.			

		<b>transport</b> Department: Transport Province of KwaZulu-Natal		GAZETTE LGKZNG10-2023-JUN REGION: ALL
1)	Application Nun	nber: APP0156507	2)	Gazette Number: LGKZNG10-2023-JUN
3)	Applicant: NK Z ID NO. 84070756 Association: NC	\$98083	4)	Applicant Address: PO BOX 756 MTUBATUBA 3935
5)	Existing Licence ID NO. NOT APF	e <b>Holder:</b> NOT APPLICABLE LICABLE	6)	Existing Licence Holder Address: NOT APPLICABLE
7)	Type of applicat	ion: NEW OPERATING LICENCE	8)	Operating Licence Number: NOTAVAILABLE
9)	Vehicle Type: O	THER	10)	1 X 0 (SEATED)
11)	Region: UMKHA	NYAKUDE		
12.1	ZIKHALI RESIDE THE VEHICLE S' AND PICK UP 2 I ROAD PROCEEL AT T-JUNCTION RESIDENCE ANI PROCEED STRA CROSS ROADS PROCEED STRA STRAIGHT AT T- THEN TURN LEF	EARNERS PROCEED TO SHEZI RESIDENCE AND P ) STRAIGHT AT MATHONSI RESIDENCE PICK UP 3 L TURN RIGHT TO JOIN UNNAMED ROAD PROCEED ) PICK UP 3 LEARNERS PROCEED STRAIGHT PASS IGHT AT THE CROSS ROADS TURN LEFT TO JOIN F AND JOIN P396 PROCEED STRAIGHT AND REACH L IGHT PASS THE CROSS ROADS AND RE-JOINP237 JUNCTION TURN RIGHT TO JOIN EAGLE DRIVE PR T TO JOIN BLUE BELL AVENUE PROCEED AT T-JUN ROP OFF 7 LEARNERS. I RETURN HOME PARK THE	E AREA TURN RIG ICK UP 3 LEARNE EARNERS PROCI TO MNCUBE RESI THE CROSS ROA 8(1B PROCEED S IMFOLOZI PRIMAF PROCEED STRAIG DCEED AT THE CF ICTION TURN RIG	CHT TO JOIN UNNAMED ROAD PROCEED TO MYENI RESIDENCE RS PROCEED AT T-JUNCTION TURN LEFT TO JOIN UNNAMED EED TO NGCOBO RESIDENCE AND PICK UP 1 LEARNER PROCEED DENCE AND PICK UP 3 LEARNERS PROCEED TO LANGA NDS PROCEED AT T-JUNCTION TURN RIGHT TO JOIN 11198 TRAIGHT TILL I REACH P237 PROCEED STRAIGHT PASS THE RY SCHOOL AND DROP OFF 8 LEARNERS MAKE A U TURN GHT AT T-JUNCTION TURN RIGHT TO JOIN R61B PROCEED GSS ROADS TURN LEFT TO JOIN R01B PROCEED HT TO JOIN UNNAMED ROAD PROCEED TO MTUBATUBA HIGH ANT FOR SCHOOL DEPARTURE. I USE THE SAME ROUTE TO DROP

		<b>transport</b> Department: Transport Province of KwaZulu-Natal		GAZETTE LGKZNG10-2023-JUN REGION: ALL
1)	Application Nur	nber: APP0156508	2)	Gazette Number: LGKZNG10-2023-JUN
3)	Applicant: SB H ID NO. 67021054 Association: NC	453083	4)	Applicant Address: P O BOX 3321 MTUBATUBA
				3935
5)	Existing Licence ID NO. NOT APP	e Holder: NOT APPLICABLE PLICABLE	6)	Existing Licence Holder Address: NOT APPLICABLE
7)	Type of applicat	ion: NEW OPERATING LICENCE	8)	Operating Licence Number: NOTAVAILABLE
9)	Vehicle Type: O	THER	10)	1 X 0 (SEATED)
11)	Region: UMKHA	NYAKUDE		
12.1	HLONGWANA R THE VEHICLE S' PROCEED TO H TURN LEFT TO . PROCEED STRA UNNAMED ROAM JUNCTION TURI AND DROP OFF JOIN P237 PRO JOIN P237 PRO THEN TURN LEF UNNAMED ROAM	OUSE NO 2133 AND PICK UP 4 LEARNERS PROCEED TO IOIN UNNAMED ROAD PROCEED TO HOUSE NO 2202 ANI IGHT AT THE CROSS ROADS TURN RIGHT TO JOIN UNN. D PROCEED STRAIGHT TILL I JOIN P237 PROCEED STRAI IMARY SCHOOL DROP OFF 3 LEARNERS PROCEED TO I RIGHT TO JOIN CHURCH AVENUE PROCEED AT T-JUNC 1 LEARNER MAKE A U-TURN PROCEED THEN TURN LEF ZEED STRAIGHT TILL I REACH MTUBA CHRISTIAN ACADE ZEED AT T-JUNCTION TURN RIGHT TO JOIN R61B PROCE T TO JOIN UNNAMED PROCEED THEN TURN LEFT TO JC D PROCEED TO MTUBATUBA HIGH SCHOOL AND DROPC	TOWNSHIP HOUSE N21 D PICK 3 LE. AMED ROAL IGHT AT T-J JMFOLOZI P CTION TURN T TO RE-JOI EMY AND DR EED STRAIG DIN BLUE BE DFF 4 LEARI	WITH 2 LEARNERS TURN RIGHT TO JOIN UNNAMED ROAD 39 AND PICK UP 3 LEARNERS PROCEED STRAIGHT AT T-JUNCTION ARNERS PROCEED TO HOUSE NO.2221, AND PICK UP 3 LEARNERS 9 PROCEED TO HOUSE NO.2221, AND PICK UP 3 LEARNERS 9 ROCEED STRAIGHT AT T-JUNCTION TURN RIGHT TO JOIN UNCTION TURN RIGHT TO JOIN P396 PROCEED STRAIGHT AT RIMARY SCHOOL AND DROP OFF 5 LEARNERS PROCEED AT T- I RIGHT STILL ON CHURCH DRIVE PROCEED TO FIDEM EDUCARE IN CHURCH AVENUE PROCEED AT T-JUNCTION TURN LEFT TO ROP OFF 2 LEARNERS MAKE A U-TURN PROCEED STRAIGHT TILL I HT AT T JUNCTION TURN RIGHT TO JOIN EAGLE DRIVE PROCEED LL AVENUE PROCEED AT T-JUNCTION TURN RIGHT TO JOIN VERS. SE THE SAME ROUTE TO DROP THEM OFF AT THEIR HOMES.

	transport Department: Transport Province of KwaZulu-Natal		GAZETTE LGKZNG10-2023-JUN REGION: ALL
1)	Application Number: APP0156536	2)	Gazette Number: LGKZNG10-2023-JUN
3)	Applicant: OOT MNGADI ID NO. 7603120350081 Association: RICHARDS BAY TAXI ASSOCIATION	4)	Applicant Address: P O BOX 24077 KWA DLANGEZWA 3886
5)	Existing Licence Holder: PB MNGADI ID NO. 7308135620086	6)	Existing Licence Holder Address: P.O. BOX 24077 KWADLANGEZWA
7)	Type of application: DECEASED TRANSFER AND NEW OPERATING LICENCE	8)	3886 Operating Licence Number: LGKZN0703000347
9)	Vehicle Type: MINIBUS	10)	1 X 15 (SEATED) + 0 (STANDING)
11)	Region: KING CETSHWAYO		
12.1	2207W32207W000051543 - RICHARDS BAY TO BRACKENHAM FROM RICHARDSBAY TAXI RANK, JOIN WEST CENTRAL ARTERIAL, PROCEE OFFLOAD PASSENGERS, PASSING WILDENWEIDE, USING ANTELOPE ALLEY AND LOAD PASSENGERS THEN BACK TO THE RICHARDSBAY TAXI RANK. 2207W32207XJ00051536 - RICHARDSBAY TO EMPANGENI	ED TO TH Y, OFFLO	IE LEFT, JOINING R34, ENTERING VELDENVLEI, PASS VERBAN, DAD PASSENGERS, ENTER BRACKENHAM, VIA FIBROS, OFFLOAD
	FROM RICHARDSBAY TAXI RANK, ENTERING WEST CENTRAL ARTERIAL, PF OF THE ROBOT USING TURNER ROAD UNTIL ENTERING EMPANGENI STATI ROAD, GOING TO EMPANGENI A RANK USING R34 IF GOING TO THE RANK #	ON TAXI	RANK, OFFLOAD AND LOAD PASSENGERS, TAKE UP TURNER
12.3	2207W32206LS10051537 - RICHARDSBAY TO DURBAN FROM RICHARDSBAY RANK JOIN WEST ARTERIAL, PROCEED WITH THE SAI STRAIGHT, TURN LEFT, AT THE ROBOT ENTER N2, PROCEED ALONG N2 AN AND PROCEED TO DURBAN STATION RANK, OFFLOAD PASSENGERS AND F	D PASS	BALLITO, PROCEED TO DURBAN, TURN LEFT TO UMNGENI ROAD
12.4	2207W32206YH10051538 - RICHARDSBAY TO NONGOMA VIA ULUNDI FROM RICHARDSBAY RANK JOINING WEST CENTRAL ARTERIAL, CARRY ON JOINING WITH R34, JOIN R66 AT NDUNDULU MOUNTAIN, TURN RIGHT AT R6 UNTIL REACHING MASHONA TURN-OFF, ARRIVING AT NONGOMA TOWN / VI RANK.	6, PROC	CEED STRAIGHT UNTIL REACHING ULUNDI TURN OFF, STRAIGHT
12.5	2207W322074410051539 - RICHARDSBAY TO MTUBATUBA FROM RICHARDSBAY RANK ENTERING AT WEST CENTRAL ARTERIAL, TAKE CARRY ON WITH N2, TURNING TO R618 TO R618 TO MTUBATUBA TAXI RANK REVERSE.	E R34, JO K OFF LO	DINING N2, STRAIGHT TO MTUBA, PASS KWAMBONAMBI TURN OFF, DAD, LOAD AND RETURN ALONG THE FORWARD ROUTE IN
12.6	2207W322077Z10051540 - RICHARDS BAY TO MKUZE FROM RICHARDSBAY RANK ENTERING WEST CENTRAL ARTERIAL, TURNING ENTERING N2, PROCEED STRAIGHT TO MKUZE TAXI RANK OFF LOAD, LOAD		
12.7	2207W32207W200051541 - RICHARDS BAY TO MEERENSEE FROM RICHARDSBAY RANK, ENTER WEST CENTRAL ARTERIAL, TURN RIGH THE JOHN ROSS PARKWAY, PROCEED WITH THE SAME ROAD, PASS SMALL MEERENSEE SUBURB, PASS ROAD LIKE PIENKIE POOL, CRAYFISH CREEK, MEERENSEE STOP & RETURN	LROADS	, E.G. BAYVIEW, BOULEVARD ENTERING THE BEACH, THEN ENTER
12.8	2207W32207W100051542 - RICHARDS BAY TO AQUADENE RICHARDSBAY TAXI RANK TO WEST CENTRAL ARTERIAL, PROCEED LEFT T ARCURUS ANCHOR STREET, ENTER INSIDE AQUADENE SUBURB, OFFLOAD		

	transport         Department:         Transport         Province of KwaZulu-Natal		GAZETTE LGKZNG10-2023-JUN REGION: ALL
1)	Application Number: APP0156538	2)	Gazette Number: LGKZNG10-2023-JUN
3)	Applicant: ZM MBAMBO ID NO. 9304080767087 Association: NOT AVAILABLE	4)	Applicant Address: P/BAG X6612 NEWCASTLE 2940
5)	Existing Licence Holder: NOT APPLICABLE ID NO. NOT APPLICABLE	6)	Existing Licence Holder Address: NOT APPLICABLE
7)	Type of application: NEW OPERATING LICENCE	8)	Operating Licence Number: NOTAVAILABLE
9)	Vehicle Type: MOTORCAR	10)	1 X 6 (SEATED) + 0 (STANDING)
11)	Region: UTHUKELA		
12.1	KZPRERC2917227 - STARTING POINT 0773 OSIZWENI 5KM	RADIUS WITHIN THE ARE	A OF OSIZWENI BLAAUBOSCH AND RETURN.

		<b>transport</b> Department: Transport Province of KwaZulu-Natal		GAZETTE LGKZNG10-2023-JUN REGION: ALL
1)	Application Nur	nber: APP0156539	2)	Gazette Number: LGKZNG10-2023-JUN
3)	Applicant: JE H. ID NO. 84072053 Association: NO	380081	4)	Applicant Address: P.O BOX 51423 OSIZWENI 2952
5)	Existing Licenc ID NO. NOT APP	e Holder: NOT APPLICABLE PLICABLE	6)	Existing Licence Holder Address: NOT APPLICABLE
7)	Type of application	tion: NEW OPERATING LICENCE	8)	Operating Licence Number: NOTAVAILABLE
9)	Vehicle Type: N	IOTORCAR	10)	1 X 4 (SEATED) + 0 (STANDING)
11)	Region: AMAJU	BA		
12.1	KZPRERC29174	23 - FROM 8026 OSIZWENI TO POINTS WITHIN 50K	M RADIUS AND RE	TURN.

大いていて		<b>transport</b> Department: Transport Province of KwaZulu-Natal		GAZETTE LGKZNG10-2023-JUN REGION: ALL
1)	Application Nur	nber: APP0156540	2)	Gazette Number: LGKZNG10-2023-JUN
3)	Applicant: ZM M ID NO. 93040807 Association: NC	767087	4)	Applicant Address: P.O BOX 261 OSIZWENI 2952
5)	Existing Licence ID NO. NOT APP	Holder: NOT APPLICABLE PLICABLE	6)	Existing Licence Holder Address: NOT APPLICABLE
7)	Type of applicat	ion: NEW OPERATING LICENCE	8)	Operating Licence Number: NOTAVAILABLE
9)	Vehicle Type: M	OTORCAR	10)	1 X 4 (SEATED) + 0 (STANDING)
11)	Region: AMAJU	BA		

		<b>transport</b> Department: Transport <b>Province of KwaZulu-Natal</b>		GAZETTE LGKZNG10-2023-JUN REGION: ALL
1)	Application Nur	nber: APP0156542	2)	Gazette Number: LGKZNG10-2023-JUN
3)	Applicant: NC N ID NO. 72090604 Association: NC	446085	4)	Applicant Address: P.O BOX 51729 OSIZWENI 2952
5)	Existing Licence ID NO. NOT APP	e Holder: NOT APPLICABLE PLICABLE	6)	Existing Licence Holder Address: NOT APPLICABLE
7)	Type of applicat	tion: NEW OPERATING LICENCE	8)	Operating Licence Number: NOTAVAILABLE
9)	Vehicle Type: M	IOTORCAR	10)	1 X 4 (SEATED) + 0 (STANDING)
11)	Region: AMAJU	BA		
12.1	KZPRERC29169	82 - STARTING POINT E4296 OSIZWENI 5KM RADIL	JS WITHIN THE AR	EA OF OSIZWENI BLAAUBOSCH AND RETURN.

R	And the second s	Department: Transport <b>Province of KwaZulu-Natal</b>		GAZETTE LGKZNG10-2023-JUN REGION: ALL
1) 4	Application Num	nber: APP0156544	2)	Gazette Number: LGKZNG10-2023-JUN
· I	Applicant: NC N D NO. 72090604 Association: NO	46085	4)	Applicant Address: P.O BOX 51729 OSIZWENI 2952
	Existing Licence D NO. NOT APP	Holder: NOT APPLICABLE	6)	Existing Licence Holder Address: NOT APPLICABLE
7) 1	Гуре of applicat	ion: NEW OPERATING LICENCE	8)	Operating Licence Number: NOTAVAILABLE
9) \	/ehicle Type: M	OTORCAR	10)	1 X 4 (SEATED) + 0 (STANDING)
11) F	Region: AMAJUE	3A		

Application Number: A	DD0150540		
	VFU100040	2)	Gazette Number: LGKZNG10-2023-JUN
Applicant: MP NGEMA D NO. 8109156181084 Association: NOT AVA		4)	Applicant Address: 4109 LISTER FARM MADADENI 2951
		6)	Existing Licence Holder Address: NOT APPLICABLE
ype of application: N	EW OPERATING LICENCE	8)	Operating Licence Number: NOTAVAILABLE
•••	CAR	10)	1 X 4 (SEATED) + 0 (STANDING)
	ssociation: NOT AVA xisting Licence Holde > NO. NOT APPLICAB ype of application: Ni ehicle Type: MOTOR egion: AMAJUBA	ssociation: NOT AVAILABLE xisting Licence Holder: NOT APPLICABLE D NO. NOT APPLICABLE ype of application: NEW OPERATING LICENCE ehicle Type: MOTORCAR egion: AMAJUBA	NO. 8109156181084         ssociation: NOT AVAILABLE         xisting Licence Holder: NOT APPLICABLE       6)         D NO. NOT APPLICABLE       6)         ype of application: NEW OPERATING LICENCE       8)         ehicle Type: MOTORCAR       10)

		<b>transport</b> Department: Transport Province of KwaZulu-Natal		GAZETTE LGKZNG10-2023-JUN REGION: ALL
1)	Application Nur	nber: APP0156552	2)	Gazette Number: LGKZNG10-2023-JUN
3)	Applicant: NC N ID NO. 72090604 Association: NC	146085	4)	Applicant Address: P.O BOX 51729 OSIZWENI 2952
5)	Existing Licence ID NO. NOT APP	e Holder: NOT APPLICABLE PLICABLE	6)	Existing Licence Holder Address: NOT APPLICABLE
7)	Type of applicat	ion: NEW OPERATING LICENCE	8)	Operating Licence Number: NOTAVAILABLE
9)	Vehicle Type: M	OTORCAR	10)	1 X 4 (SEATED) + 0 (STANDING)
11)	Region: AMAJU	BA		
12.1	KZPRERC29169	82 - STARTING POINT E4296 OSIZWENI 5KM RADI	US WITHIN THE AR	EA OF OSIZWENI BLAAUBOSCH AND RETURN.

		<b>transport</b> Department: Transport <b>Province of KwaZulu-Natal</b>		GAZETTE LGKZNG10-2023-JUN REGION: ALL
1)	Application Nur	nber: APP0156557	2)	Gazette Number: LGKZNG10-2023-JUN
3)	Applicant: MP N ID NO. 8109156 Association: NC	181084	4)	Applicant Address: 4109 LISTER FARM MADADENI 2951
5)	Existing Licence ID NO. NOT APP	e Holder: NOT APPLICABLE PLICABLE	6)	Existing Licence Holder Address: NOT APPLICABLE
7)	Type of applicat	tion: NEW OPERATING LICENCE	8)	Operating Licence Number: NOTAVAILABLE
9)	Vehicle Type: M	IOTORCAR	10)	1 X 6 (SEATED) + 0 (STANDING)
11)	Region: AMAJU	BA		
12.1	KZPRERC29171	78 - STARTING POINT 4109 LISTER FARM MADADE	NI 5 KM RADIUS V	VITHIN THE AREA OF OSIZWENI BLAAUBOSCH AND RETURN.

		<b>transport</b> Department: Transport		GAZETTE LGKZNG10-2023-JUN
~	And and a state of the	Province of KwaZulu-Natal		REGION: ALL
1)	1) Application Number: APP0156558		2)	Gazette Number: LGKZNG10-2023-JUN
3)	Applicant: SN H ID NO. 47092253 Association: NE		4)	Applicant Address: KWAHLOPHE AREA WARD 19 HOUSE 985 NDWEDWE 4343
5)	Existing Licenc ID NO. 82031950	e Holder: SR HLOPHE 656089	6)	Existing Licence Holder Address: KWAHLOPHE AREA WARD19 NDWEDWE 4242
7)	Type of application	tion: RENEWAL AND DECEASED TRANSFER	8)	Operating Licence Number: LGKZN1403000847
9)	Vehicle Type: N	IINIBUS	10)	1 X 15 (SEATED) + 0 (STANDING)
11)	Region: GREAT	ER NORTH		
12.1	FROM ANY OF 1 HIGHWAY)-2.1 II WARWICKAVEN BRIDGE, INTO U 850F FIELD STF STREET, RIGHT	NTO NORTH COAST ROAD (R102), PASS CANNAUGHT IUE, LEFT INTO ETNA LANE AND PROCEED TO RANK N IMNGENI ROAD, RIGHT INTO SOLDIERS' WAY, RIGHT I XEET.2.3 INTO NORTH COAST (R102), PASS CANNAUG	P100, RIGHT IN BRIDGE, INTO I NO. 420 IN ETNA NTO QUEEN ST HT BRIDGE, INT D STREET, CON	ITO M27, LEFT INTO MR33/M25, ALONG M25 (KWAMASHU UMGENI ROAD, RIGHT INTO LEOPOLD STREET, RIGHT INTO A LANE.2: INTO NORTH COAST ROAD (R102), PASS CANNAUGHT IREET, RIGHT INTO FIELD STREET AND PROCEED TO RANK NO. TO UMNGENI ROAD, INTO SOLDIERS' WAY, RIGHT INTO QUEEN ITINUE ALONG FIELD STREET, LEFT INTO LEOPOLD STREET,
12.2	FROM MTSHEBI LEFT INTO INDU ROAD OFF-RAM THE N3, PROCE STREET, RIGHT 3.2 ALICE STRE STREET. CONDITIONS: ON FORWARD J IS REACHED, TI	ISTRIAL PARK ROAD/BESTER'S OFF RAMP, DROPPING IP TO DROP OFF PASSENGERS, PROCEED TO JOIN M ED TO JOIN THE N3, ALONG EH N3, INTO OLD DUTCH INTO WARWICK AVENUE, LEFT INTO ETNA LANE AND ET, RIGHT INTO SOLDIERS' WAY, RIGHT INTO QUEEN IOURNEY, PASSENGERS TO BE PICKED UP AND DROF	I,RIGHT INTO M 3 OFF PASSENC 25, ALONG M25, ALONG M25 ROAD, INTO AL PROCEED TO STREET, RIGHT PPED OFF FROI ALONG THE RE	127, LEFT INTO MR93/M25, (KWAMASHU HIGHWAY),ALONG M25, GERS, PROCEED TO JOIN M25, ALONGM25, LEFT INTO MALANDELA , RIGHT INTO THEN2, ALONG EH N2, LEFT INTO AN ON-RAMP TO LICE STREET, RIGHT INTO MARKET ROAD, RIGHT INTO LEOPOLD RANK NO. 420 ON ETNA LANE. T INTO FIELD STREET, AND PROCEED TO RANK 85 ON FIELD M THE POINT OF ORIGIN AND ALONG P100 UNTIL HHLOLOHHOLO MAINDER OF THE ROUTE, (M27, M25 R102) UNTIL REACHING THE
12.3	1.1 ENYONI: FR: 1.2 EZIMPONDW 1.3 GAWULA: RC 1.4 KWAGOQAM 1.5 KWASEME: I 1.6 MZINYATHI: 1.7 MAKHULUSE 1.8 MANTOBELC 1.9 MEME: FROI ALONG P100 TC 1.10 NDWENDW 1.11 NGOZA: FR 1.12 NJOBOYIN' ROAD P100, A L 1.13 SIMAMANE TO MTSHEBHEN	ROM KWASEME, ROAD D1608 TO ROAD P100, A LON. FROM KWASEME ROAD D1608 TO MZINYATHI AND RE SNI: FROM MAKHULUSENI, UNNAMED ROAD, OR, D151 D: FROM MANTOBELO ROAD 1538 INTO ROADP715 TO M MEME, UNKNOWN ROAD BECOMING ROAD P1510, A MTSHEBHENI AND RETURN TE: FROM NOWEDWE, ROAD P715 TO ITS JUNCTION W OM NGOZA TO MTATA ON UNNAMED ROAD, RETURN YE: FROM NJOBOYINYE ON ROAD P102, BECOMING R ONG ROAD P100 TO MTSHEBHENI AND RETURN : FROM SIMAMANE ON ROAD D1513 VIA MANGANGEN UI AND RETURN	ISHEBHENI ANI ENI AND RETUR ETURN N ROAD P716 TI S ROAD P100 TI TURN 4 TO MKHUZE T ROAD P100, A LONG P1510 P/ ITH ROAD P100 TO ROAD D870 OAD P100, INTC I ON ROAD D15	D RETURN N O P100, A LONG ROAD P100 TO MTSHEBHENI AND RETURN O MTSHEBHENI AND RETURN TO ROAD P715 INTO ROAD P100 TO MTSHEBHENI AND RETURN LONG ROAD P100 TO MTSHEBHENI AND RETURN ASS TAFAMASI TO ITS JUNCTION WITH ROAD P100, ALONG P100, D, ALONG P100 TO MTSHEBHENI AND RETURN
12.4	2206LS2206LS0	0048940 - DURBAN TO MTSHEBHENI AND MANYASEN	I (1.1 TO 1.14).	
	RIGHT INTO M2	7 PASS EMTSHEBHENI POLICE STATION, LEFT INTO R	OAD P100 AND	RTH COAST ROAD, INTO KWAMASHU HIGHWAY 9M25), INTO MR93, PROCEED TO ANY OF DESTINATION POINTS (1.1 TO 1.14) ABOVE.
	SPAGHETTI JUN			ATE ROAD, INTO THE WESTERN FREEWAY (N3), RIGHT AT NI POLICE STATION, LEFT INTO P100 AND PROCEED TO ANY
	THE ROUTE (R1 CONDITIONS 2:	URNEY NO PASSENGERS TO BE SET DOWN ALONG T 02, M25, M27, P100) UNTIL REACHING HHOLOHHOLO)		TIL HHOLOHHOLO, BUT PASSENGERS CAN BE PICKED UP ALONG
	2. ON THE IN BO OR FIELD STRE 3. ON THE RETU	DUND TRIP DURBAN, NO PASSENGERS MAY BE PICKE ET TAXI RANK. JRN TRIP TO NDWEDWE, NO PASSENGERS MAY BE SI	D UP EN ROUT	E FROM ENTERING HHOLOHHOLO, UNTIL REACHING ETNA LANE L REACHING HHOLOHHOLO.
	SUPPLIED ON T 5. WITHOUT HA	HE BOARD. VING ENTERED INTO AN AGREEEMENT WITH OTHER (	OPERATORS O	TEN PERMISSION ON THE LANDLORD, A COPY OF WHICH MUST BE N A COMMON ROUTE, AS CONTEMPLATED BY SECTION 88(2)(B) H ROUTE IS NOT PERMITTED. A COPY OF SUCH AGREEMENT
	MUST BE SUPP 6. AT RANKS, W	LIED TO THE BOARD.	(IS THAT CAN B	BE ACCOMODATED IN THE DEMARCATED AREA MAY OCCUPY THE

	transport	GAZETTE
	Department:	LGKZNG10-2023-JUN
	Transport	REGION: ALL
A MARINA BALLING	Province of KwaZulu-Natal	REGION: ALL
2.5 2206OA22	06OA00050072 - INANDA TO INANDA	
1.2. EZIMF 1.3. GAW 1.4. KWAG RETURN 1.5. KWAS 1.6. MZINN 1.7. MAKH RETURN. 1.8. MANT 1.9. MEME TO MTSHF 1.10.NDW 1.11. NGO 0.1.12. NJOE	EME: FROM KWASEME, ROAD D1608 TO ROAD P100, A LONG ROAD (ATHI: FROM KWASEME ROAD D1608 TO MZINYATHI AND RETURR); ULUSENI: FROM MAKHULUSENI, UNNAMED ROAD, OR, D1514 TO M OBELO: FROM MANTOBELO ROAD 1538 INTO ROAD P715 TO ROAD E: FROM MEME, UNKNOWN ROAD BECOMING ROAD P1510, A LONG EBHENI; AND RETURN. EDWE: FROM NDWEDWE, ROAD P715 TO ITS JUNCTION WITH ROAD ZA: FROM NGOZA TO MATATA ON UNNAMED ROAD, RETURN TO RC	SHEBHENI; AND RETURN. J. D P716, ROAD P716 TO P100, A LONG ROAD P100 TO MTSHEBHENI AND D P100 TO MTSHEBHENI; AND RETURN. KHUKUZE TO ROAD P715 INTO ROAD P100 TO MTSHEBHENI; AND P100, A LONG ROAD P100 TO MTSHEBHENI; AND RETURN. P1510 PASS TAFAMASI TO ITS JUNCTION WITH ROAD P100, A LONG P100 D P100, A LONG P100 TO MTSHEBHENI; AND RETURN.

		<b>transport</b> Department: Transport Province of KwaZulu-Natal		GAZETTE LGKZNG10-2023-JUN REGION: ALL
1)	Application Nur	nber: APP0156560	2)	Gazette Number: LGKZNG10-2023-JUN
3)	Applicant: NS B ID NO. 89031509 Association: NO	961081	4)	Applicant Address: P.O BOX 50184 OSIZWENI 2952
)	Existing Licenc ID NO. NOT APP	Holder: NOT APPLICABLE PLICABLE	6)	Existing Licence Holder Address: NOT APPLICABLE
)	Type of applica	ion: NEW OPERATING LICENCE	8)	Operating Licence Number: NOTAVAILABLE
)	Vehicle Type: N	OTORCAR	10)	1 X 6 (SEATED) + 0 (STANDING)
1)	Region: UTHUK	ELA		
11) 12.1		ELA 30 - STARTING POINT 1459 OSIZWENI 5KM RADIU:	S WITHIN THE ARE	A OF OSIZWENI BLAAUBOSCH AND RETURN.

		<b>transport</b> Department: Transport <b>Province of KwaZulu-Natal</b>		GAZETTE LGKZNG10-2023-JUN REGION: ALL
1)	Application Nur	nber: APP0156563	2)	Gazette Number: LGKZNG10-2023-JUN
3)	Applicant: JS ZI ID NO. 88120154 Association: NC	450083	4)	Applicant Address: PRIVATE BAG X6612 NEWCASTLE 2940
5)	Existing Licence ID NO. NOT APP	e Holder: NOT APPLICABLE PLICABLE	6)	Existing Licence Holder Address: NOT APPLICABLE
7)	Type of applicat	tion: NEW OPERATING LICENCE	8)	Operating Licence Number: NOTAVAILABLE
9)	Vehicle Type: M	OTORCAR	10)	1 X 4 (SEATED) + 0 (STANDING)
11)	Region: AMAJU	BA		
12.1	KZPRERC29169	33 - STARTING POINT 2575 OSIZWENI 5 KM RADIU	S WITHIN THE ARE	A OF OSIZWENI BLAAUBOSCH AND RETURN.

	transport           Department:           Transport           Province of KwaZulu-Natal		GAZETTE LGKZNG10-2023-JUN REGION: ALL
1)	Application Number: APP0156567	2)	Gazette Number: LGKZNG10-2023-JUN
3)	Applicant: JM MSEZANE ID NO. 5911285721083 Association: NOT AVAILABLE	4)	Applicant Address: P.O BOX 50738 OSIZWENI 2952
5)	Existing Licence Holder: NOT APPLICABLE ID NO. NOT APPLICABLE	6)	Existing Licence Holder Address: NOT APPLICABLE
7)	Type of application: NEW OPERATING LICENCE	8)	Operating Licence Number: NOTAVAILABLE
9)	Vehicle Type: MOTORCAR	10)	1 X 4 (SEATED) + 0 (STANDING)
11)	Region: AMAJUBA		
12.1	KZPRERC2917129 - STARTING POINT 1806 OSIZWENI 5	KM RADIUS WITHIN THE ARE	A OF OSIZWENI BLAAUBOSCH AND RETURN.

		transport Department: Transport Province of KwaZulu-Natal		GAZETTE LGKZNG10-2023-JUN REGION: ALL
1)	Application Nun	nber: APP0156569	2)	Gazette Number: LGKZNG10-2023-JUN
3)	Applicant: HN S ID NO. 67032310	IBISI	4)	Applicant Address: P.O BOX 436 NQUTHU 3135
5)	Existing Licence ID NO. NOT APP	Be Holder: NOT APPLICABLE PLICABLE	6)	Existing Licence Holder Address: NOT APPLICABLE
7)	Type of applicat	ion: NEW OPERATING LICENCE	8)	Operating Licence Number: LGKZN0203000329
9)	Vehicle Type: M	INIBUS	10)	1 X 12 (SEATED) + 0 (STANDING)
11)	Region: UMZINY	ΆΤΗΙ		
	PASSENGERS M 3. ON THE RETU 4. ENTRY OR RA MUST BE SUPPLED 5. WITHOUT HAY (B) OF ACT 22 O BE SUPPLED T 6. AT RANKS, W THE RANK, EXC 7. RANK PERMIN PARTICULAR M/ 8. THE VEHICLE 9. THE ALLOCAT GOOD FAITH AN DUE TO IT HAVII	IAY BE PICKED UP ON ROUTE FROM LEAVING RN TRIP TO NQUTHU, NO PASSENGERS MAY NKING ON PRIVATE PROPERTY IS NOT PERM JED TO THE BOARD BEFORE UPLIFTING THE I VING ENTERED INTO AN AGREEMENT WITH TH F 2000, PICKING UP OR SETTING DOWN OF PA D THE BOARD. HETHER ON-STREET OR OFF-STREET, ONLY ESS VEHICLES MUST HOLD ELSEWHERE AT D S OR LETTERS OF AUTHORITY MUST BE PRO JOR TOWNS AND CITIES AND IN PARTICULAR MUST BE COVERED BY MOTOR VEHICLE INSU ION OF ANY ROUTE OR PORTION OF HE ROU D SUCH ROUTE WILL BE INVALID SHOULD IT	THE MAGISTERIAL O BE SET DOWN UNTIL ITTED WITHOUT THE OPERATING LICENCE 4E OTHER OPERATOF (SSENGERS ON SUCH THE TAXIS THAT CAN DESIGNATED HOLDING DUCED WHEN UPLIFT (N RESPECT OF INTE TRANCE AS WELL AS TE IS SUBJECT TO TH TRANSPIRE THAT THE OR FALSE INFORMAT	SON A COMMON ROUTE, AS CONTEMPLATED BY SECTION 88 (2) I ROUTE IS NOT PERMITTED. A COPY OF SUCH AGREEMENT MUST BE ACCOMMODATED IN THE DEMARCATED AREA MAY OCCUPY 3 ARREARS. TING, IN RESPECT OF ALL RANKS IN MUNICIPAL ARREARS, IN ER-PROVINCIAL DESTINATIONS. PERSONAL LIABILITY INSURANCE. IE CONDITION THAT HAS BEEN APPROVED AND ALLOCATED IN E ROUTE OR PORTION THEREOF WILL, OR HAS CAUSED CONFLICT ION SUPPLIED TO THE BOARD, OR AS A RESULT OF AN ERROR. IN
2.2	FROM GRACE S	0050412 - GRACE SUB TO NZIMANDE UB RANK, INTO AND ALONG P54, INTO R34, RI	GHT INTO P251 AND F	PROCEED TO NZIMANDE MINE AND RETURN.
12.3		0050413 - GRACE SUB TO NZIMANDE UB RANK, INTO AND ALONG P54, INTO R34, RI	GHT INTO P251 AND F	PROCEED TO NZIMANDE MINE AND RETURN.
12.4	2207GY2206KU10047656 - NQUTU TO DURBAN FROM NQUTHU TAXI RANK INTO AND ALONG R68 TO BABANANGO, RIGHT INTO R34, PASSING THROUGH MELMOTH, RIGHT INTO R66 PASSING THROUGH ESHOWE, PROCEED ALONG R66, RIGHT INTO R102 TO NGINGINDLOVU AND PROCEED TO STANGER ALONG R102, PASSING THROUGH STANGER AND TO N2, RIGHT INTO R1020/N2 AND PROCEED DIRECT TO DURBAN INTO R102 INTO UMNGENI ROAD (R102) SETTING DOWN AT DURBAN STATION AND PROCEED ALONG UMNGENI ROAD INTO SOLDIERS WAY, RIGHT INTO LEOPOLD STREET, LEFT INTO MARKET STREET, RIGHT INTO ALDRET STREET, RIGHT INTO WARWICK AVENUE, INTO UNIVERSITY AVENUE TAXI RANK AND RETURN ALONG WARWICK AVENUE, RIGHT INTO ALDRES STREET, LEFT INTO ALBERT STREET, RIGHT INTO UMNGENI ROAD AND RETURN TO NQUTHU ALONG THE FORWARD ROUTE IN REVERSE.			
12.5	FROM NQUTHU	0047669 - NQUTHU TO EMONDLO TO EMONDLO TAXI RANK ALONG P54,TURN O FURN ALONG THE FORWARD ROUTE IN REVEI	FF AT MASONDO CRO RSE.	DSSING WHICH BECOMES R9 PICKING UP AND DROPPING OFF EN
12.6	2207GY2207J510	0047671 - NQUTHU TO VRYHEID		
	BECOMES R14 A	AND PROCEED TO JUNCTION OF VRYHEID AND	D MELMOTH ROADS V	BECOMES R9,PROCEED ALONG MONDLO/GOBINSIMBI WHICH VHICH BECOMES R43 AND PROCEED TO UTRECHT STREET IN IK AND RETURN ALONG THE FORWARD ROUTE IN REVERSE.
12.7	2207GY2207EP1	0047677 - NQUTHU TO NKANDLA		
		TAXI RANK INTO AND ALONG R68 TO FORT LC ROUTE IN REVERSE.	OUIS,INTO AND ALONO	G P50-3 STRAIGHT TO NKANDLA TAXI RANK AND RETURN ALONG
12.8	FROM NQUTHU LANDMAN, JOIN DAN PIENAAR S KROG STREET I VOSLOORUS TA	ING R68, RIGHT INTO AND LONG N11, BY PASS TREET (R543) INTO AND ALONG R23 TO STAN NTO R23 BY PASSING GREYLINGSTAD AND B/ XI RANK AND PROCEED INTO AND ALONG N1	S NEWCASTLE AND P DERTON,PASSING TH ALFOUR TOWARDS HI 7 TO GERMISTON TA	R33/R68 BYPASS DUNDEE ALONG VICTORIA STREET, INTO KAREI ROCEEDING THROUGH VOLKRUST ALONG JOUBERT STREET INTC ROUGH STANDERTON, ALONG BOTHA STREET, LOMBARD STREET EIDELBERG, TURN RIGHT INTO N3, PROCEED DIRECT INTO KI RANK, OFF LOADING ONLY AND PROCEED DIRECT TO M2 INTO JTHU ALONG THE FORWARD ROUTE IN REVERSE.
12.9	FROM NQUTU T		SING UTRECHT, RIGHT	INTO N11 AND PROCEED AS IN ROUTE (JOHANNESBURG)
12.10	FROM NQUTHU	0047657 - NQUTU TO EMPANGENI TAXI RANK ALONG THE SAME ROUTE AS IN 3/ OMES MAIN ROAD AND PROCEED DIRECT TO	ABOVE, UP TO NKWAL EMPANGENI TAXI RA	INI ALONG R66 AT KWALINI TURN LEFT INTO AND ALONG NK AND RETURN THE FORWARD ROUTE IN REVERSE.
12.11		0047658 - NQUTHU TO DUNDEE		
		TAXI RANK, INTO P36/2 INTO R68, LEFT INTO F JTHU ALONG THE FORWARD ROUTE IN REVE		REET, RIGHT INTO SMITH STREET INTO DUNDEE TAXI RANK AND
12.12	FROM NQUTHU	0047659 - NQUTU TO NONDWENI TAXI RANK TO NONDWENI TAXI RANK ALONG G DOWN PASSENGERS EN ROUTE.	MAIN ROAD (P36-2 AM	ND RETURN ALONG THE FORWARD ROUTE IN REVERSE.(PICKING
12.13		047660 - NONDWENI TO VRYHEID NI INTO ALONG P63-2,LEFT INTO R48(P59-4) A		

12.14

transport

2207GY2206YH10047661 - NQUTHU TO ULUNDI

## Department: Transport Province of KwaZulu-Natal

## GAZETTE

**REGION: ALL** 

FROM NQUTHU TAXI RANK TO ULUNDI TAXI RANK PROCEED ALONG R68 TO BABANANGO ALONG R68, TURN LEFT TO GRAVEL ROAD P432 DOWN TO A T-JUNCTION FROM VRYHEID TO MELMOTH (R34) RIGHT INTO AND R34, LEFT INTO AND ALONG R66 INTO ULUNDI TAXI RANK AND RETURN WITH SOME PASSENGERS ALONG THE FORWARD ROUTE IN RESERVE. 12.15 2207GY2202DH10047662 - NQUTHU TO LADYSMITH FROM NOUTHU TAXI RANK, INTO AND ALONG P36/1 (R68), LEFT INTO R33 TO DUNDEE, PASSING THROUGH DUNDEE ALONG VICTORIA STREET, INTO KAREL LANDMAN STREET, JOINING R68 AND PROCEED ALONG R68, BYPASSING GLENCOE, LEFT INTO ALONG N11-2 TO LADYSMITH. AT THE FIRST ROBOT, TURN LEFT INTO ILLING ROAD, AND PROCEEDS TO ILLING ROAD TAXI RANK AND RETURN ALONG THE FORWARDS ROUTE IN REVERSE 2207GY22068T10047663 - NQUTHU TO PIETERMARITZBURG 12.16 FROM NQUTHU TAXI RANK PROCEED AS PER ROUTE 31 TO LADYSMITH. UPON ENTERING LAD TO PIETERMARITZBURG VIA DUNDEE VIA WHICH BECOMES R33/R68 VIA GLENCOE R1YSMITH TURN LEFT AT THE FIRST TRAFFIC LIGHT INTO AND ALONG R44 INTO P325 BECOMING P544,INTO R103 BYPASSING COLENSO INTO N3 AND PROCEED DIRECT TO PIETERMARITZBURG. ENTERING PIETERMARITZBURG LEFT INTO THE CHURCH STREET OFF-RAMP, RIGHT INTO CHURCH STREET AND PROCEEDS INTO THE APPROVED TAXI RANK OFF CHURCH STREET AND RETURN ALONG THE FORWARD POLITE IN DEVERSE FORWARD ROUTE IN REVERSE 12.17 2207GY2207GY00047664 - NQUTU TO QHUDENI FROM NQUTHU TAXI RANK INTO AND ALONG R68 AND AND TURN RIGHT INTO P16/3 TO P32 KWABALOYI QHUDENI AND RETURN TO NQUTHU WITH ALONG THE FOWARD ROUTE IN REVERSE 2207GY2207GY00047665 - SIBONGILE TO NQUTU FROM SIBONGILE ALONG L1993 INTO R68 AND PROCEED INTO NQUTHU TAXI RANK AND RETURN. 12.18 12.19 2207GY2207GY00047666 - MABULULWANE TO NQUTU FOM MABULULWANE SUB TAXI RANK INTO AND ALONG D1297 INTO R68 AND PROCEED TO NOUTHU TAXI RANK AND RETURN. 2207GY2207GY00047672 - ZICOLE TO NQUTU 12.20 FROM KWAMBATHA TRADING STORE INTO AND ALONG D1347, RIGHT INTO P54 AND PROCEED TO NQUTHU TAXI RANK AND RETURN ALONG THE FORWARD ROUTE IN REVERSE. 2207GY2207GY00047673 - ST. AUGUSTINE TO NQUTU 12.21 FROM AUGUSTINE'S SCHOOL INTO AND ALONG D1361, RIGHT INTO R68 AND PROCEED TO NQUTHU TAXI RANK AND RETURN ALONG THE FORWARD ROUTE IN RESERVE 12.22 2207GY2207GY00047674 - SILUTSHANA TO NQUTU FROM SILUTSHANA SUB RANK INTO AND ALONG R68 TO NOUTHU TAXI RANK AND RETURN ALONG THE FORWARD ROUTE IN RESERVE 2207GY2207GY00047675 - HLATHI DAM TO NQUTU 12.23 FROM HLATHI DAM SUB RANK INTO AND ALONG R68 TO NOUTHU TAXI RANK AND RETURN ALONG THE FORWARD ROUTE IN RESERVE 2207GY2207GY00047676 - ISANDI WANA TO NOUTHU 12.24 FROM ISANDLWANA SUB RANK INTO AND ALONG P58,TURN LEFT INTO R68 AND PROCEED TO NQUTHU TAXI RANK AND RETURN ALONG THE FORWARD ROUTE IN REVERSE. 2207GY2207GY00047678 - NCEPHENI TO NOUTU 12.25 FROM NCEPHENI SUB TAXI RANK INTO AND ALONG P58, TURN INTO R68 AND PROCEED TO NQUTHU TAXI RANK AND RETURN ALONG THE FORWARD ROUTE IN RESERVE. 2207GY2207GY00050375 - MABULULWANE TO NQUTU 12.26 FROM MABULULWANE SUB TAXI RANK INTO AND ALONG D1297 INTO R68 AND PROCEED TO NQUTHU TAXI RANK AND RETURN. 2207GY2207GY00050409 - HLAZAKAZI TO NQUTHO FROM HLAZAKAZI SUB TAXI RANK INTO AND ALONG D1362, INTO R68 AND PROCEED TO NQUTHU TAXI RANK AND RETURN. 12.27 12.28 2207GY2207GY00050410 - MBOKODWENI TO NOUTU FROM MBOKODWE TO NOUTHU INTO AND ALONG L1992, INTO R68 PROCEED TO NOUTHU TAXI RANK AND RETURN. 2207GY2207GY00050411 - GRACE SUB TO NQUTU FROM GRACE SUB RANK INTO AND ALONG P53 TO NQUTHU TAXI RANK AND RETURN. 12.29 2207GY2207GY00050414 - GRACE SUB TO MONDLO FROM GRACE SUB RANK TO MONDLO ALONG P411 AND RETURN. 12.30 2207GY2207GY00050415 - GRACE SUB TO DUNDEE FROM GRACE SUB RANK TO DUNDEE, INTO AND ALONG P54, LEFT INTO AND ALONG P34-2, INTO P33 INTO VICTORIA STREET, RIGHT INTO SMITH STREET, INTO THE DUNDEE TAXI RANK AND RETURN. 12.31 2207GY2207GY00050416 - GRACE SUB TO VRYHEID 12.32 FROM GRACE SUB RANK TO VRYHEID, INTO AND ALONG P54, RIGHT INTO AND ALONG P34-2, INTO KERK -CHURCH STREET, TO THE VRYHEID TAXI RANK AND RETURN, 2207GY2207GY00050417 - GRACE SUB TO KINGSLEY FROM GRACE SUB RANK TO KINGSLEY, INTO AND ALONG P54 TO BLOODRIVER, LEFT INTO P34-2, INTO P33, LEFT INTO KINGSLEY, INTO AN 12.33 APPROVED TAXI RANK AND RETURN. 2207GY2207GY00050418 - GRACE SUB TO UTRECHT FROM GRACE SUB TAXI RANK, INTO AND ALONG P54, INTO R34 (P41), AND PROCEED TO UTRECHT, LEFT INTO UTRECHT TAXI RANK AND RETURN. 12.34

	transport Department: Transport Province of KwaZulu-Natal		GAZETTE LGKZNG10-2023-JUN REGION: ALL
1)	Application Number: APP0156588	2)	Gazette Number: LGKZNG10-2023-JUN
3)	Applicant: NN MSWELI ID NO. 9408125568085 Association: NOT AVAILABLE	4)	Applicant Address: PO BOX 756 MTUBATUBA 3935
5)	Existing Licence Holder: NOT APPLICABLE ID NO. NOT APPLICABLE	6)	Existing Licence Holder Address: NOT APPLICABLE
7)	Type of application: NEW OPERATING LICENCE	8)	Operating Licence Number: NOTAVAILABLE
9) 11)	Vehicle Type: OTHER Region: UMKHANYAKUDE	10)	1 X 0 (SEATED)
12.1	KZPRERC2916835 - SCHOLARS AND THEIR PERSONAL EFFECTS: HOUSE NO.LOT 920 CHURCH AVENUE TO NKOMBOSE HIGH SCHOC THE VEHICLE STARTS AT HOUSE NO.LOT 920 CHURCH AVENUE FNO AT T-JUNCTION TURN RIGHT STILL ON CHURCH AVENUE PROCEED STRAIGHT AT T-JUNCTION TURN LEFT TO JOIN P396 PROCEED AT CROSS ROADS TURN RIGHT TO JOIN SYCAMORE AVENUE PROCEED TURN LEFT TO JOIN RIVERVIEW ROAD PROCEED STRAIGHT AT HO AND PICK 3 LEARNERS PROCEED AT T-JUNCTION TURN LEFT TO J TO RE-JOIN P396 PROCEED STRAIGHT AND REACH UMFOLOZI PRIM PROCEED AT T-JUNCTION TURN RIGHT TO JOIN R61B PROCEED ST CROSS ROADS TURN LEFT TO JOIN UNNAMED ROAD PROCEED ST CROSS ROADS TURN LEFT TO JOIN UNNAMED ROAD PROCEED TH JOIN UNNAMED ROAD PROCEED TO MTUBATUBA HIGH SCHOOL AN PROCEED STRAIGHT AT T-JUNCTION TURN RIGHT TO JOIN UNNAMED ROAD PROCEED TH STRAIGHT AT T-JUNCTION TURN RIGHT TO JOIN UNNAMED ROAD PROCEED TH GHIGH SCHOOL AND DROP OFF 6 LEARNERS. I RETURN HOME PARK THE VEHICLE AND WAIT FOR SCHOOL DEPA	RN LEFT PROCE 1 TO HOUSE NO.LO TJUNCTION TUR ED TO HOUSE NO USE NO.LOT 4013 ION HEATON NIC WARY SCHOOL AI TRAIGHT AT T-JU EN TURN TO JOII UD DROP OFF 5 L PROCEED STRAIG PROCEED THEN T	OT 1003 AND PICK UP 3 LEARNERS MAKE A U-TURN PROCEED N RIGHT TO JOIN HEATON NICHOLLS STREET PROCEED AT TIME J.OT 3614 AND PICK UP 3 LEARNERS PROCEED AT TJUNCTION 2 AND PICK UP 4 LEARNERS PROCEED TO HOUSE NO.LOT 4022 HOLLS STREET PROCEED STRAIGHT AT TJUNCTION TURN LEFT ND DROP OFF 4 LEARNERS PROCEED STRAIGHT TILL JOIN P237 NCTION TURN RIGHT TO JOIN EAGLE DRIVE PROCEED AT THE N BLUE BELL AVENUE PROCEED AT TJUNCTION TURN RIGHT TO EARNERS MAKE A U-TURN PROCEED TO R618 TURN LEFT 3HT AT THE CROSS ROADS TURN LEFT TO JOIN 11801 PROCEED TURN LEFT TO JOIN UNNAMED ROAD PROCEED TO NKOMBOSE

		<b>transport</b> Department: Transport Province of KwaZulu-Natal		GAZETTE LGKZNG10-2023-JUN REGION: ALL		
1)	Application Nun	nber: APP0156603	2)	Gazette Number: LGKZNG10-2023-JUN		
3)	Applicant: ME M ID NO. 85091063 Association: WE		4)	Applicant Address: P.O BOX 110 WEENEN		
5)	Existing Licence ID NO. NOT APF	e Holder: NOT APPLICABLE PLICABLE	6)	3325 Existing Licence Holder Address: NOT APPLICABLE		
7)	Type of applicat	tion: NEW OPERATING LICENCE	8)	Operating Licence Number: NOTAVAILABLE		
9)	Vehicle Type: M	INIBUS	10)	1 X 15 (SEATED) + 0 (STANDING)		
11)	Region: UTHUK	ELA				
12.1	2202DU2202C71	0052756 - WEENEN TO GREYTOWN				
	LEFT ON R74, PI	WEENEN TAXI RANK TURN RIGHT INTO VALLEY STREET, TURN LEFT INTO BOSHOFF STREET, TURN RIGHT INTO ANDRIES PRETORIUS STREET, TURN LEFT ON R74, PROCEED ON R74 TO GREYTOWN, PROCEED ALONG DURBAN STREET, TO GREYTOWN TAXI RANK: OFFLOAD, LOAD AND RETURN ALONG FORWARD ROUTE IN REVERSE				
12.2	2202DU2202DU0	00052758 - WEENEN TAXI RANK TO COLENSO TAXI RANK.				
	PROCEED ON R			HT INTO ANDRIES PRETORIUS STREET, TURN RIGHT INTO R74, OCEED TO COLENSO TAXI RANK, OFF LOAD, LOAD AND RETURN		
12.3	2202DU2202DU0	00052759 - WEENEN TAXI RANK TO SAHLUMBE TAXI RANK	VIA TUGE	ELA ESTATE.		
		TO VALLEY STREET, TURN RIGHT INTO PATTERSON STRI GHT TO SAHLUMBE TAXI RANK, OFF LOAD, LOAD AND RE		RIGHT INTO D280 NKASENI ROAD, TURN LEFT INTO D281 - TUGELA NG FORWARD ROUTE IN REVERSE.		
12.4	2202DU2202DU0	00052761 - WEENEN TAXI RANK TO TUGELA – FERRY TAX	I RANK			
		VALLEY STREET, TURN RIGHT INTO PATTERSON STREET D AND RETURN ALONG FORWARD ROUTE IN REVERSE.	Γ, TURN RI	GHT INTO D280 – NKASENI ROAD, PROCEED TO TUGELA FERRY.		
12.5	2202DU2202DU0 RANK. OFF LOA		STREET A	ND PROCEED STRAIGHT TO THE KWA-NOBAMBA LOCATION TAXI		
12.6	2202DU2202DU0	00052766 - WEENEN TAXI RANK TO MNGWENYA TAXI RAN	к			
				NTO RETIEF STREET, PROCEED OVER THE BRIDGE, OVER THE R74, , OFF LOAD, LOAD AND RETURN ALONG THE FORWARD ROUTE IN		
12.7	2202DU2202DU0	00052769 - WEENEN TAXI RANK TO MHLUMAYO TAXI RANI	ĸ			
	TURN RIGHT IN ROAD, TURN LE	TO VALLEY STREET, TURN RIGHT INTO PATTERSON STRI FT INTO MKHALANDODA ROAD, TURN LEFT INTO MHLUM	EET, TURN AYO ROAD	RIGHT INTO D280, NKASENI ROAD, TURN LEFT INTO D281 TUGELA D, DIRECT AND RETURN.		
12.8	INTO ANDRIES F		OLENSO A	ALLEY STREET,TURN LEFT INTO BOSHOFF STREET,TURN RIGHT AT COLENSO TURN RIGHT ON THE R103 TO LADYSMITH TURN LEFT TAXI RANK.		
12.9	2202DU2202EN0	0052757 - WEENEN TAXI RANK TO ESTCOURT TAXI RANK	(			
	STREET, TURN I R103, INTO HAR	RIGHT INTO R74, PROCEED ALONG R74 TO ESTCOURT BI	RANCH, TL	NTO RETIEF STREET, TURN RIGHT INTO ANDRIES PRETORIUS IRN LEFT ONTO P13, TURN LEFT ONTO R103, PROCEED ALONG INTO ESTCOURT TAXI RANK, OFF LOAD, LOAD AND RETURN		

2		<b>transport</b> Department:		GAZETTE LGKZNG10-2023-JUN
5		Transport <b>Province of KwaZulu-Natal</b>		REGION: ALL
)	Application Nu	mber: APP0156634	2)	Gazette Number: LGKZNG10-2023-JUN
, ;)	Applicant: DJ K ID NO. 7404155 Association: G		4)	Applicant Address: P.O BOX 620 UMTENTWENI KZN
5)	Existing Licence ID NO. NOT API	e Holder: NOT APPLICABLE PLICABLE	6)	4235 Existing Licence Holder Address: NOT APPLICABLE
)	Type of applica	tion: NEW OPERATING LICENCE	8)	Operating Licence Number: NOTAVAILABLE
	Vehicle Type: N	IINIBUS	10)	1 X 15 (SEATED) + 0 (STANDING)
1)	Region: UGU-O	GWINI		
2.1	2206EX22067A0	0055114 - GAMALAKHE TO PORT SHEPSTONE VIA S	HELLY BEACH R	OUTE DESRIPTION:
	PROCEED TO F SHEPSTONE ST LEFT ONTO MB ROAD,TURN RIG	1620, TURN RIGHT ONTO R012, TURN LEFT ONTO BA TREET AND BACK, TURN LEFT ONTO RYDER STREET ANGO VALLEY AND BACK, TURN LEFT ONTO ALBER GHT ONTO N2 AND BACK TO R102, TURN LEFT ONTO RAIGHT TO AIKEN STREET, TURN RIGHT ONTO R102	ZLEY STREET, T F, TURN LEFT ON VILLE ROAD, TUI MAIN HARDING	USING KNOX GORE ROAD, TURN LEFT ONTO MARINE DRIVE, URN RIGHT ONTO REVNOLD STREET, TURN LEFT ONTO DENNIS ITO BAZLEY STREET, TURN LEFT ONTO REYNOLD STREET, TURN RN LEFT ONTO UMZIMKHULU SUGAR MILL ROAD /OLD DURBAN THROUGH ESCOMBE STREET, TURN RIGHT ONTO REYNOLD ONTO R620 BACK TO GAMALAKHE USING THE ROUTE MENTIONED
	PASSENGERS I DRIVE IN NASH SHEPSTONE PF SCHOOL, PORT SHEPSTONE PF	N THE FOLLOWING AREA:- ST MICHAELS, SURF BAY SERVICE STATION, ESAVIDI TECHNICAL COLLEGE, ROVINCIAL HOSPITAL, PORT SHEPSTONE POST OFF SHEPSTONE JUNIOR PRIMARY, PORT SHEPSTONE RIMARY, PORT SHEPSTONE SECONDARY SCHOOL, J	', MYOLA, BEAXH ZEBRA-MBANGC ICE SHOPRITE ( SENIOR PRIMAN JAI HINDU PRIMA	KWAXABA AND THEMBELIHLE PICKING AND DROPPING OFF I TERMINUS, DAWN VIEW, OLD MAC DONALD, SHELLY BEACH, VALLEY, OGWINI REGIONAL OFFICE, PICKS PAY, PORT SHECKERS, O.K. FURNITURE STORE, PORT SHEPSTONE HIGH RY, SUID-NATAL HOERSKOOL, SUID-NATAL PRIMERE SKOOL, PORT RY, R.A. ENGAR PRIMARY, MARBURG PRIMARY, MERLEWOOD IARY AND MERLEWOOD PRE-PRIMARY SCHOOL. DECISION:
2.2	2206EX22067A0	0056412 - GAMALAKHE TO PORT SHEPSTONE ROUT	E DESCRIPTION	:
	FROM GAMALAKHE TOWNSHIP, TURN LEFT ONTO IZOTSHA/ OLD MAIN BUSHVALE ROAD, TURN RIGHT ONTO R102, TURN LEFT ONTO MAIN HARDING ROAD TO ESCOMBE STREET, TURN RIGHT ONTO IZOTSHA/ OLD MAIN BUSHVALE ROAD, TURN RIGHT ONTO R102, TURN LEFT ONTO BAZLEY STREET, TURN RIGHT ONTO N2/R102, TURN LEFT ONTO R620, TURN LEFT ONTO MARINE DRIVE, TURN LEFT TO MARGATE TOWN, TURN RIGHT ONTO ERASMUS ROAD, PROCEED ONTO WARTSKI DRIVE, PROCEED TO ROOSEVELDT ROAD, TURN LEFT TO TO BEDER ROAD, AND TURN RIGHT ONTO BAZLEY STREET, TURN RIGHT ONTO N2/R102, TURN LEFT ONTO R620, TURN LEFT ONTO MARINE DRIVE, TURN LEFT TO TEDDER ROAD, AND BACK, TURN LEFT ONTO BOBSY LOCK ROAD, TURN ONTO LOUIS BOTH AVENUE, TURN LEFT ONTO LINKS ROAD, PROCEED TO BOBBY LOCK ROAD, AND TURN RIGHT ONTO BUSHVALE ROAD OR FROM BOBBY LOCK ROAD TURN RIGHT TO LINKS ROAD, TURN LEFT TO TEDDER ROAD, PROCEED TO ALEXANDER ROAD, TUF LEFT ONTO BUSHVALE ROAD TO GAMALAKHE OR BACK TO PORT SHEPSTONE. STOPPING POINTS: PICK UP AND DROP OF PASSENGERS FROM TH FOLLOWING AREAS:- GAMALAKHE TOWNSHIP, INKULU, QINABOUT, ESIGEDLENI, KWAXABA, EMOOLOMBENI, MARBURG, PORT SHEPSTONE TOWN, ZEBRA / MBANGO VALLEY, OGWINI REGIONAL OFFICE, NASH SERVICE STATION, PORT SHEPSTONE / ESAVIDI TECHNICAL COLLEGE, PORT SHEPSTONE HOSPITAL, PICK 'N PAY, PORT SHEPSTONE POST OFFICE, O.K. FURNITURE, SHOPRITE CHECKERS, OLD MAC DONALD, DAWN VIEW, BEACH TERMINUS, MYOLA, SURF BAY, ST MICHAEL'S SHELLY BEACH, ESKOM, IVUNGU, IKOMITI EZINYONINI, MANABA FEDERATED TIMBERS, BP GARAGE, ENGINE GARAGE, SPAR SUPERMARKET, MANABA, ENKONGWENI, MARGATE TOWN, CHECKERS, SHOPRITE CHECKERS, SHOPRITE TOWN, CHECKERS, SHOPRITE ONIC, CHECKERS, SHOPRITE TO MICHAEL'S SHELLY BEACH. SKOM, IVUNGU, IKOMITI EZINYONINI, MANABA EDERATED TIMBERS, BP GARAGE, ENGINE GARAGE, SPAR SUPERMARKET, MANABA, ENKONGWENI, MARGATE SPORTS SCHOOL, MARGATE PROVINCIAL HOSPITAL, MARGATE PROLICE STATION, PICK 'N PAY, VILLAGE OF HAPPINESS, MARGATE SPORTS SCHOOL, MARGATE POVINCIAL HOSPITAL, MARGATE PROLICE STATION, PICK 'N PAY, VILLAGE OF HAPPINESS, MARGATE SPORTS SCHOOL, MARGATE PROVINC			
2.3				
12.4		0056418 - GAMALAKHE VIA MARGATE TO PORT SHE		
	MARGATE - GAI MARGATE USIN ALEXANDER RC ROAD, PROCEE LEFT ONTO BAI STREET, AND E STREET, TURN ROAD, TURN RI PASSENGERS I CHECKERS, MARGATE AIRP EZINYOWINI, K SERVICE STATI N'PAY, PORT SI SENIOR PRIMA JAIHINDU, MAR	VALAKHE TAXI OWNERS ASSOCIATION TAXIS FROM IG MARINE DRIVE, TURN RIGHT ONTO ERAMUS ROA JAD, TURN RIGHT ONTO TEDDER STREET, PROCEEL D TO ROOSEVELDT STREET, WARSTKI DRIVE, TURI ZLEY STREET, TURN RIGHT ONTO CONNER STREET ACK TO RYDER STREET, TURN RIGHT ONTO ESCON LEFT ONTO MEANUO VALLEY ROAD AND BACK, TUR GHT ONTO N2 AND BACK. TURN LEFT ONTO MAIN H ITE AS MENTIONED ABOVE. STOPPING POINTS: OUF GMT THE FOLLOWING AREAS: CHECKERS, PRIDE A RGATE SPORTS SCHOOL, MARGATE PRE - PRIMAR' ORT, EZIMSIMBINI, /LUSTRE PLATINU, KWAMALAND ONTI, ST MICHAEL'S, SURF BAY, ESKOM, SHELLY BE ON, PORT SHEPSTONE/ESYIDI TECHNICAL COLLEG IEPSTONE HIGH SCHOOL, PORT SHEPSTONE PROV Y, SUID NATAL HOER SKOOL, PORT SHEPSTONE S	I THEIR PICK UP D, PROCEED TC D TO LOUIS BOT N LEFT ONTO RG , TURN LEFT ON MBE STREET, TU RN LEFT ONTO A ARDING ROAD, I TAXIS FROM O ND PRIDE, MAR Y, VILLAGE OF ELA, KWAGXAG SACH, MYOLA, B E, DUWINI REGIG VINCIAL HOSPITA ENIOR PRIMARY OOD PREVPRIMA	POINT IN MARGATE TOWN PICK UP PASSENGERS FROM WARSTKI DRIVE, ROOSEVELDT STREET, TURN RIGHT ONTO HA AVENUE, LINKS ROAD, BOBBY LOCK AND BACK TO PETER 20, PROCEED TO MARINE DRIVE, TURN RIGHT ONTO RIO2, TURN TO REYNOLD STREET, TURN LEFT ONTO DENNIS SHEPSTONE RN LEFT ONTO ROBINSON STREET, TURN LEFT ONTO REYNOLD LBERSVILLE ROAD, TURN LEFT ONTO UMZIMKHULU/OLD DURBAN PROCEED TO ESCOMBE STREET, RETURN TO MARGATE USING UR PICK UP POINTS IN MARGATE PICK UP AND DROP OFF GATE TOWN, MARGATE PRULCE STATION, PICK 'N PAY, SHOPRITE APPINESS, MARGATE PRULCE STATION, PICK 'N PAY, SHOPRITE APPINESS, MARGATE PRULCE STATION, PICK 'N CONSTANT, 4, SOUTH COAST ACADEMY, ENKONGWENI, MANBAA, EACH TERMINUS, DRIVE INN, DAWN VIEWOLD MAC DONALD, NASF DNAL OFFICE, OSLO BEACH, /ZEBRAV UMBAUGO VALLEY, PICK L, PORT SHEPSTONE JUNIOR PRIMARY, PORT SHEPSTONE ', PORT SHEPSTONE PRIMARY, MARBURG SECONDARY, AND

	24	<i>two work</i> out	0 4 7FTTF
A.		transport	GAZETTE
1		Department: Transport	LGKZNG10-2023-JUN
	Concerne Suit	Province of KwaZulu-Natal	REGION: ALL
12.5	2206EX2206EZ0	0055111 - GAMALAKHE TO MARGATE.	
	TURN LEFT ONT PASS SEASLOP MARINE DRIVE, SHEPSTONE ST ONTO MBANGO RIGHT ONTO R1	TO LOUIS BOTHA AVENUE, TURN RIGHT II ES, PROCEED TO WARTSKI DRIVE, THRO TURN RIGHT ONTO R102, TURN LEFT ON REET AND BACK, TURN LEFT ONTO RYDI VALLEY ROAD AND BACK TO ALBERSVIL 102 AND BACK, TURN LEFT ONTO MAIN H/	VALE ROAD, TURN LEFT INTO BOBBY LOCK, TURN RIGHT INTO TEDDER ROAD AND BACK, VTO BOBBY LOCK, TURN, RIGHT ONTO LINKS ROAD, TURN RIGHT ONTO ROOSEVELDT ROAD, UGH ERASMUS ROAD, TURN RIGHT ONTO MARINE DRIVE, PROCEED TO RôzO THROUGH TO TO BAZLEY STREET, TURN LEFT ONTO REYNOLD STREET, TURN LEFT ONTO DENNIS ER STREET, TURN RIGHT ONTO ESCOMBE STREET, TURN LEFT ONTO REYNOLD, TURN L ER STREET, TURN LEFT ONTO ESCOMBE STREET, TURN LEFT ONTO REYNOLD, TURN L ER ROAD, TURN LEFT ONTO UMZIMKHULU SUGAR MILL ROAD PROCEED TO MARBURG, TURN ARDING ROAD OR PROCEED TO R102 AND BACK TO PORT SHEPSTONE.
	STOPPING POIN		
	UP AND DROPP HOSPITAL MARI STATION, VILLA EZINYONINI, IVL SERVICE STATI PAY, PORT SHE SHEPSTONE HI SHEPSTONE PF	ING OFF PASSENGERS IN THE FOLLOWIN GATE SPORT SCHOOL, MARGATE PRE-PF GE OF HAPPINESS, CHECKERS, PICK N P JNGU, IKOMITI ST MICHAEL'S SURF BAY, i ON, PORT SHEPSTONE / ESAVIDI TECHNI PSTONE PROVINCIAL HOSPITAL, PORT S GH SCHOOL, PORT SHEPSTONE JUNIOR RIMARY SCHOOL, PORT SHEPSTONE SEC OL, R.A ENGAR PRIMARY SCHOOL, MERL	GEDLENI, EMQOLOMBENI, ESIKHALENI, THEMBALIHLE AND KWAXABA TO MARGATE, PICKING IG AREA: MARGATE EXTENSION 3&7, EZINSIMBI/ LUSTRE PLATING, MARGATE PRIVATE RIMARY SCHOOL, MARGATE PRIMARY SCHOOL, SOUTH COAST ACADEMY, MARGATE POLICE AY, SHOPRITE CHECKERS, KWAMALANDELA, KWAGXAGXA, ENKONGWENI, MANABA, SHELLY BEACH, MYOLA BEACH TERMINUS, OLD MAC DONALD, DRIVE-IN, DAWN VIEW, NASH CAL COLLEGE, OGWINI REGIONAL OFFICE, OSLO BEACH, ZEBRA/MBANGO VALLEY, PICK 'N HEPSTONE POST OFFICE, SHOPRITE CHECKERS IN PORT SHEPSTONE TOWN, PORT PRIMARY SCHOOL, JAIHINDU PRIMARY SCHOLL, MARBURG SECONDARY SCHOOL, DRAT ONDARY SCHOOL, JAIHINDU PRIMARY SCHOLL, MARBURG SECONDARY SCHOOL, MARBURG EWOOD SECONDARY SCHOOL, MERLEWOOD PRIMARY SCHOOL AND SUID-NATAL PRIMERE
12.6	2206EX2206EZ0	0056417 - GAMALAKHE VIA MARGATE VIA	IVUNGU/ST MICHAEL/SHELLY BEACH/IZOTSHA ROUTE DESCRIPTION:
	ESKOM, SHELLY TO WARSTKI DF LOCK AND BACI ASSOCIATION'S QIMAABOUT, ES HAPPINESS, MA	Y BEACH AND BACK STILL USING MARINE RIVE ONTO ROOSEVELDT STREET PICKIN K, USING THE SAME ROUTE AS MENTION TAXIS PICK UP AND DROP OFF PASSEN( SIGEDLENI, KWAXABA, ST MICHAELS, SHE RIGATE PRIVATE HOSPITAL, MARGATE SI VI, LUSTRE PLATING OR VIA ZOTSHA USII VI, LUSTRE PLATING OR VIA ZOTSHA USII	ITO LAMALIA STRAIGHT TO ST MICHAEL'S, TURN LEFT ONTO MARINE DRIVE, PAST SURF BAY, DRIVE, TURN LEFT INTO MARGATE TOWN, TURN RIGHT ONTO ERASMUS ROAD, PROCEED G UP AND DROPPING OF PASSENGERS, PROCEED ONTO TEDDER STREET, ACROSS BOBBY ED - ABOVE BACK TO GAMALAKHE TOWNSHIP.STOPPING POINTS: MARGATE - GAMALKHE 3ERS FROM GAMALAKHE TOWNSHIP, INKULU, THEMBALIHLE, EMQOLOMBENI, ENSAMUWINI, ILLY BEACH, IVUNGU EZINYONINI, MANABA, ENKONGWENI, MARGATEIN TOWN, VILLAGE OF PORT SCHOOL, MARGATE PRE-PRIMARY, MARGATE PRIMARY, SOUTH COAST ACADEMY, NG BUSHYVALE ROAD ZOTSHA, TURN RIGHT ONTO R39, IE SHELLY BEACH, JOIN MARINE
12.7	KZPRERC27249	3/1 - 1.4 GAMALAKHE TO MARGATE	
	ALTERNATE RO	UTE 2	
	FORWARD JOU	RNEY	
	ALONG D202, TI 5 / VIENNA DR. I UVONGO — TUI OFF EN ROUTE SEASLOPES RD TURN LEFT INTO INTO AND ALOPES RD TURN LEFT INTO COLLING MAD AND ALONG MA ALONG TEDDEF DROP OFF NEX PUBLIC LIBRAR NORTH DR — 2 —82 AND BAC	JRN LEFT INTO AND ALONG HILLSIDE CR 30ND AVE / TURN RIGHT INTO AND ALON NR IGHT INTO AND ALONG WADEBRIDG RETURN TO UVONGO DR TURN RIGHT IN , TURN LEFT INTO AND ALONG BAUHANI/ O AND ALONG AZALEA ST 9, 93, TURN LEF IG WINGATE AVE, TURN LEFT INTO AND ALONG RA 184 44, TURN LEFT INTO AND ALONG ROOSS 89 — 1, TURN RIGHT INTO AND ALONG ROOSS 89 — 1, TURN RIGHT INTO AND ALONG ROOSS 80 — 1, TURN RIGHT INTO AND ALONG ROOSS 100 LEFT INTO AND ALONG ROOSS 80 — 1, TURN RIGHT INTO AND ALONG ROOSS 80 — 1, TURN RIGHT INTO AND ALONG ROOSS 7, TURN RIGHT INTO AND ALONG NORTH 1 TO MARGATE PRIVATE HOSPITAL TURN Y, TURN RIGHT INTO AND ALONG NORTH ICK UP AND DROP OFF NEXT TO VILLAGE K, TURN LEFT INTO AND ALONG NORTH I ALONG WARTSKI DR— PICK UP AND DRO RANK.	ROUTE AS PER 1.4 ABOVE UP TO R620 AT ST MICHAEL'S — ON — SEA, TURN RIGHT INTO AND ESC., NOLANGENI RD 5 — 84, FAIRWAY 1— 17 TO VENICE OR / BERON DR / GRINDEWALD DR G MARINE DR, TURN RIGHT INTO AND ALONG OSTEN DR 28, 32 – PICK UP AND DROP OFF AT E RD, TURN LEFT INTO AND ALONG PIONEER RD /UVONGO DR / D687 — PICK UP AND DROP TO AND ALONG R620 PICK UP AND DROP OFF ALONG R620 — TURN RIGHT INTO AND ALONG A AVE 45, TURN RIGHT ONTO FIR AVE 10, TURN LEFT INTO AND ALONG BAUHANIA AVE 15, TI NTO AND ALONG FLAMBOYANT AVE — PICK UP AND DROP OFF EN ROUTE TURN LEFT LONG ALEXANDER AVE PICK UP AND DROP OFF EN ROUTE — PROCEED INTO AND ALONG FIL YELY RD 36 —42 PICK UP AND DROP OFF EN ROUTE — URN RIGHT INTO AND ALONG GILLY RD 36 —42 PICK UP AND DROP OFF EN ROUTE — TURN RIGHT INTO AND ALONG AWENSKI DR, TURN LEFT INTO AND ALONG VAN NIEKERK ST, TURN RIGHT INTO AND ALONG AVENSKI DR, TURN LEFT INTO AND ALONG AVENSKI DR TO AND ALONG AVE 2 = 26, TURN LEFT INTO AND ALONG AVE 2. — 28 PICKUP AND DROP OFF NEXT OT MARGATE DR 26, TURN LEFT INTO AND ALONG SVEN TURD AND ALONG WARTSKI DR — PICK UP AND ILEFT INTO AND ALONG MUNROE AVE 2 — 28 PICKUP AND DROP OFF NEXT OT MARGATE DR 26, TURN LEFT INTO AND ALONG STURTGUESES DR, TURN LEFT INTO AND ALONG CP HAPPINESS — OR TURN RIGHT INTO AND ALONG REXING AND ALONG AVAND ALONG VARTSKI DR — PICK UP AND DR 27 -2, PROCEED TO URUR RIGHT INTO AND ALONG REXINDS, TO AND ALONG SOF HAPPINESS — OR TURN RIGHT INTO AND ALONG REXIND AND ALONG VALLEY RD, TURN DR 27 -2, PROCEED TO SEAVIEW RD 67 - 24, TURN RIGHT INTO AND ALONG VALLEY RD, TURN PO FF NEXT TO SHOPRITE — TURN RIGHT INTO AND ALONG R620, TURN LEFT INTO
		= MALAKHE TOWNSHIP GENERALLY ALON(	
12.8		33 - 1.5 GAMALAKHE TO SOUTH COAST M	
	FORWARD ROU	TE	
	ROAD, AT THE T ALONG P200, TU PICK UP AND DI	RAFFIC CIRCLE, YIELD LEFT, PROCEED I JRN RIGHT INTO AND ALONG P55, PROCE ROP OFF NEXT TO SOUTH COAST TOYOT	T INTO AND ALONG RAY NKONYENI ROAD, PROCEED INTO AND ALONG RAY NKONYENI NTO AND ALONG D2125 WHICH BECOMES P482, PROCEED WITH P482, TURN LEFT INTO AND ED WITH P55, TURN RIGHT ONTO ROUND ABOUT, TURN LEFT TO SOUTH COAST TOYOTA — A — RETURN AND TURN LEFT ONTO ROUND — ABOUT, TURN RIGHT INTO AND ALONG P55, OP OFF ZONE — PICK UP AND DROP OFF AT SOUTH COAST MALL.
	RETURN JOURN		
12.9		MALAKHE TOWNSHIP GENERALLY ALON 82 - 1.6 GAMALAKHE TO SHELLY BEACH	G THE FORWARD ROUTE IN REVERSE.
	FORWARD JOU		
	FROM APPROVI AT TRAFFIC, CIF ALONG R620 — ZONE.	ED TAXI RANK IN GAMALAKHE TOWNSHIF RCLE YIELD LEFT, PROCEED TO D2125 W PICK UP AND DROP OFF NEXT TO ST MIC	?, TURN LEFT INTO AND ALONG RAY NKONYENI ROAD PROCEED WITH RAY NKONYENI ROAD, HICH BECOMES P482, PROCEED WITH P482, CROSS P200 ONTO D202, TURN LEFT INTO AND 'HAEL'S — ON — SEA, ABRIE SPIES, ESKOM AND AT SHELLY BEACH PICK UP AND DROP OFF
	RETURN JOURN		
	RETURN TO GA	MALAKHE TOWNSHIP GENERALLY FOLLC	WING THE FORWARD ROUTE IN REVERSE.

		transport	
210		transport	GAZETTE
Sh		Department: Transport	LGKZNG10-2023-JUN
	Subrance Sublic	Province of KwaZulu-Natal	REGION: ALL
12.10	KZPRERC27406	31 - 1.7 GAMALAKHE TO EXT 3, 7 & 8	
	FORWARD JOUR	RNEY	
	TRAFFIC CIRCLE PROCEED WITH LEFT INTO AND AVE, TURN LEFT FLAMBOYANT A	E YIELD LEFT, PROCEED INTO AND ALON P200, TURN LEFT INTO AND ALONG BO ALONG WARTSKI DR / ROOSEVELDT ST INTO AND ALONG ALEXANDER AVENUE VE, AZALEA ST 9, 93, BAUHANIA AVE 15,	T INTO AND ALONG RAY NKONYENI ROAD, PROCEED WITH RAY NKONYENI ROAD, AT IG D2125 WHICH BECOMES P482, PROCEED WITH P482, TURN RIGHT INTO AND ALONG P200, BYLLOCK, PROCEED TO SHEPSTONE AVENUE - PICK UP AND DROP OFF EN ROUTE — TURN - PICK UP AND DROP OFF EN ROUTE — TURN RIGHT INTO AND ALONG TEDDER / JELLICOE E, TURN RIGHT INTO AND ALONG WINGATE AVENUE, TURN RIGHT INTO AND ALONG TURN LEFT INTO AND ALONG FIX AVE 10, TURN RIGHT INTO AND ALONG BAUHANIA AVE 45, K UP AND DROP OFF EN ROUTE — TURN RIGHT INTO AND ALONG BAUHANIA AVE 45,
	RETURN ROUTE		
10.11			G THE FORWARD ROUTE IN REVERSE.
12.11	KZPRERC274072	29 - CHARTER SERVICE	
	FROM APPROVE	ED TAXI RANK IN GAMALAKHE TOWNSHI	P TO POINTS WITHIN THE PROVINCE OF KWAZULU — NATAL ONLY.
		SETTING DOWN OF PASSENGERS ALON	IG THE ROUTE.
12.12	KZPRERC27407	78 - 1.1 GAMALAKHE TO MARGATE	
	FORWARD ROU	TE	
	THE TRAFFIC CI BUSHYVALE RD ROUTE TURN LE LEFT INTO AND PROCEED WITH	RCLE YIELD LEFT, PROCEED INTO AND , TURN LEFT INTO AND ALONG BOBBY L EFT INTO AND ALONG LOUIS BOTHA AVE ALONG TEDDER AVE, TURN RIGHT INTO WARTSKI DR PICK UP AND DROP OFF N	P, TURN LEFT INTO AND ALONG RAY NKONYENI RD, PROCEED WITH RAY NKONYENI RD, AT ALONG D2125 WHICH BECOMES P482, PROCEED WITH P482, TURN RIGHT INTO AND ALONG OCK, TURN RIGHT INTO AND ALONG TEDDER AVE AND BACK PICK UP AND DROP OFF EN , TURN RIGHT INTO AND ALONG BOBBY LOCK, TURN RIGHT INTO AND ALONG LINKS RD, TURN AND ALONG ROOSEVELDT ST, PASS SEASLOPE PICK UP AND DROP OFF AT SEASLOPE EXT TO MARGATE HOSPITAL AND SHOPRITE CHECKERS - TURN RIGHT INTO AND ALONG ICK N PAY TURN LEFT INTO MARGATE / EMOYENI TAXI RANK.
	RETURN JOURN	EY	
	RETURN TO GAI	MALAKHE TOWNSHIP GENERALLY ALON	G THE FORWARD ROUTE IN REVERSE.
12.13	KZPRERC274082	27 - 1.2 GAMALAKHE TO PORT SHEPSTO	NE / SHELLY BEACH
	FORWARD ROU	TE	
	WITH R620 PICK OFF NEXT TO PO TURN LEFT INTO SHEPSTONE JU	UP AND DROP OFF ALONG R620 TURN 1 DRT SHEPSTONE HIGH SCHOOL, PORT 3 O AND ALONG REYNOLDT ST, TURN LEF NIOR / SENIOR PRIMARY, SUID NATAL HI	DIST MICHAEL'S USING KNOX GORE RD, TURN LEFT INTO AND ALONG MARINE DR, PROCEED RIGHT INTO AND ALONG R102, TURN LEFT INTO AND ALONG BAZLEY ST PICK UP AND DROP SHEPSTONE HOSPITAL, HIBISCUS HOSPITAL, TURN RIGHT INTO AND ALONG CONNOR ST, FINTO AND ALONG DENNIS SHEPSTONE ST PICK UP AND DROP OFF NEXT TO PORT GH SCHOOL RETURN AND TURN LEFT INTO AND ALONG RYDER ST PICK UP AND DROP OFF TO AND ALONG ESCOMBE ST / NELSON MANDELA DR, TURN RIGHT INTO PORT SHEPSTONE
	RETURN JOURN	EY	
	RETURN TO GAI	MALAKHE TOWNSHIP GENERALLY ALON	G THE FORWARD ROUTE IN REVERSE.
12.14	KZPRERC274087	76 - 1.3 GAMALAKHE TO PORT SHEPSTO	NE
	FORWARD ROU	TE	
	EMQOLOMBENI, INTO AND ALON LEFT INTO AND	NSANGWINI, MADLALA, OKHALWENI, TH G L1025 AND BACK TO D916, AT THE TRA	SHT INTO AND ALONG RAY NKONYENI RD, ( D916) PICK UP AND DROP OFF AT LNKULU, IAFENI, QINABOUT, MSIKABA, RETURN AND PROCEED INTO AND ALONG D916, TURN LEFT AFFIC CIRCLE YIELD LEFT, PROCEED INTO AND ALONG D2125, WHICH BECOMES P482, TURN I ROUTE TURN RIGHT INTO AND ALONG N2, TURN LEFT INTO AND ALONG MAIN HARDING RD
	RETURN JOURN	EY	
	RETURN TO GAI	MALAKHE TOWNSHIP GENERALLY ALON	G THE FORWARD ROUTE IN REVERSE.
12.15		25 - 1.4 GAMALAKHE TO PORT SHEPSTO	
	FORWARD ROU	TE	
	PROCEED TO D2 ROUTE PROCEE HLANGANANI PF LEFT INTO AND NEXT TO JAI HIN BACK PICK UP A AND ALONG DEI RETURN AND TU	2125 WHICH BECOMES P482, PROCEED ED WITH BUSHYVALE RD, TURN LEFT INT IMMARY / MERLEWOOD PRE- PRIMARY, N ALONG UMZIMKHULU SUGAR MILL RD ( ID AND PORT SHEPSTONE SECONDARY IND DROP OFF NEXT TO PORT SHEPSTO INDIS SHEPSTONE ST - PICK UP AND DR JRN LEFT INTO AND ALONG RYDER ST, I	T INTO AND ALONG RAY NKONYENI RD ( D916 ), AT THE TRAFFIC CIRCLE YIELD LEFT, TO LAMALIA, TURN LEFT INTO AND ALONG BUSHYVALE RD PICK UP AND DROP OFF EN O AND ALONG N2 AND BACK PICK UP AND DROP OFF NEXT TO MERLEWOOD SECONDARY, MARBURG SECONDARY, MARBURG PRIMARY, RA ENGAR PRIMARY, JAI HIND PRIMARY TURN '464), TURN RIGHT INTO AND ALONG PELICAN / ALBERSVILLE RD PICK UP AND DROP OFF PROCEED WITH ALBERSVILLE RD, TURN RIGHT INTO AND ALONG MBANGO VALLEY RD AND NIE PRIMARY - TURN RIGHT INTO AND ALONG MEMORIAL / REYNOLDT ST, TURN RIGHT INTO PROF NEXT TO PORT SHEPSTONE JUNIOR / SENIOR PRIMARY, SUID - NATAL HIGH SCHOOL – 'PROCEED INTO PORT SHEPSTONE TAXI RANK.
	RETURN JOURN		
	RETURN TO GAI	MALAKHE TOWNSHIP GENERALLY ALON	G THE FORWARD ROUTE IN REVERSE.

		transport	GAZETTE
2		Department:	
		Transport	LGKZNG10-2023-JUN
	ANNI ANNI	Province of KwaZulu-Natal	REGION: ALL
12.16	KZPRERC27409	74 - 1, 5 GAMALAKHE TO MARGATE / IZOTSHA	IVUNGU /ST MICHAELS / SHELLY BEACH
	FORWARD ROU	TE	
	NSANGWINI, QI AT MSIKABA, TU ONTO D21251 / I ALONG R620 / M ALONG P196 PIC SHELLY BEACH INTO AND ALON CHECKERS, MA TURN RIGHT ON	ABOUT, ESIGEDLENI, KWAXABA, KWAMADLA IRN RIGHT ONTO P55, TURN RIGHT ONTO R62 4482, TURN LEFT ONTO P200 PICK UP AND DR ARINE DR, OR ALTERNATIVELY FROM L2OTS XK UP AND DROP OFF EN ROUTE TURN RIGHT PICK UP AND DROP OFF OPPOSITE ESKOM, S G UPLANDS / ERASMUS RD PICK UP AND DRO RGATE PRIVATE HOSPITAL - PROCEED ONTO	TO AND ALONG D916 - PICK UP COMMUTERS AT LNKULU, GUGULETHU, EMOOLOMBENI, A USING D916, RETURN AND TURN LEFT INTO AND ALONG L1025 PICK UP COMMUTERS ), PROCEED TO MARGATE / EXT 3, 7 & 8 OR ALTERNATIVELY FROM D916 PROCEED DP OFF EN ROUTE TURN RIGHT ONTO R39 / P55 / LZOTSHA RD, TURN RIGHT INTO AND A PROCEED WITH P200, TURN RIGHT INTO AND ALONG N2, TURN LEFT INTO AND ONTO R102, TURN LEFT ONTO R620 – PICK UP AND DROP OFF EN ROUTE PROCEED TO URF BAY, ST MICHAEL'S, LVUNGU, MANABA TURN LEFT ONTO MARINE DR, TURN RIGHT P OFF OPPOSITE OLD PRICE AND PRIDE, MARGATE POLICE STATION, PICK N PAY, WARTSKI / LAWENSKI DR - TURN LEFT ONTO ROOSEVELDT / TEDDER / JELLICOE AVE, E, TURN LEFT ONTO LOUIS BOTHA AVE, TURN RIGHT ONTO LAWENSKI / WARTSKI DR,
	RETURN JOURN	IEY	
	RETURN TO GA D2125 AND D910		FORWARD ROUTE IN REVERSE USING MAINLY R620, R102, P196, P200 AND P482 /
12.17	KZPRERC27413	66 - 1.1 GAMALAKHE TO PORT SHEPSTONE	
	FORWARD JOUI	RNEY	
	TRAFFIC CIRCLI TURN RIGHT IN L 1025, RETURN UP AND DROP C SKOGHEIM — T DROP OFF NEX TURN RIGHT IN WATTLE DR, TU ALONG DEEP V/	E, YIELD LEFT, PROCEED INTO AND ALONG D2 TO AND ALONG RAY NKONYENI ROAD, TURN F AND TURN LEFT INTO AND ALONG 02125, WH OFF NEXT TO IZOTSHA PRIMARY — PROCEED URN LEFT INTO AND ALONG N2 — PICK UP AN TO HLANGANANI PRIMARY — RETURN TO NX TO AND ALONG PINE ST — PICK UP AND DROF RN LEFT INTO AND ALONG PALM DR, N2, PRO ALE RD — PICK UP AND DROP OFF EN ROUTE — PROC PICK UP AND DROP OFF EN ROUTE — PROC	D AND ALONG RAY NKONYENI ROAD ( 0916 PROCEED WITH RAY NKONYENI ROAD, AT 125 OR ALTERNATIVELY, FROM APPROVED TAXI RANK IN GAMALAKHE TOWNSHIP, IGHT INTO AND ALONG 11025 — PICK UP AND DROP OFF EN ROUTE — PROCEED WITH CH BECOMES P482, PROCEED WITH P482, TURN LEFT INTO AND ALONG P200 — PICK WITH P200 — PICK UP AND DROP OFF ALONG P200 EG IZOTSHA, EMNOAMULEZWENI, D DROP OFF NEXT TO MERLEWOOD SECONDARY — PROCEED WITH N2 — PICK UP AND AND TURN LEFT INTO AND ALONG PALM DR. TURN LEFT INTO AND ALONG WATTLE DR, OFF NEXT TO MERLEWOOD SECONDARY — PROCEED WITH N2 — PICK UP AND AND TURN LEFT INTO AND ALONG PALM DR. TURN LEFT INTO AND ALONG WATTLE DR, OFF NEXT TO MERLEWOOD PRIMARY AND MERLEWOOD PRE-PRIMARY — RETURN TO SEED TO MARBURG — PICK UP AND DROP OFF EN ROUTE — TURN LEFT INTO AND ARBURG SECONDARY — RETURN AND TURN LEFT INTO AND ALONG N2, P196 (MAIN EED WITH P196, TURN LEFT INTO AND ALONG SLIPWAY ST, TURN RIGHT INTO PORT
	RETURN JOURN	IEY	
	RD TURN RIGHT OFF NEXT TO H ALONG PINE ST ALONG WATTLE ALONG P200, TL LL 025 PICK UP AND DROP OFF	INTO AND ALONG N2 — PICK UP AND DROP ( LANGANANI PRIMARY — RETURN INTO AND A — PICK UP AND DROP OFF NEXT TO MERLEW DR, PALM DR, N2, AT MARBURG TURN RIGHT JRN RIGHT INTO AND ALONG P482, PROCEED AND DROP OFF ALONG 1.41025 — RETURN AM	T INTO AND ALONG SLIPWAY ST, TURN RIGHT INTO AND ALONG P196 (MAIN HARDING IFF NEXT TO MERLEWOOD SECONDARY — PROCEED WITH N2 — PICK UP AND DROP ONG N2, TURN LEFT INTO AND ALONG PALM DR, WATTLE OR, TURN RIGHT INTO AND DOD PRIMARY AND MERLEWOOD PRE — PRIMARY, RETURN AND TURN LEFT INTO AND INTO AND ALONG P200 — PICK UP AND DROP OFF ALONG P200 — PROCEED INTO AND TO D2125 / RAY NKONYENI ROAD, TURN RIGHT INTO AND ALONG L 025, PROCEED INTO AND D TURN RIGHT INTO AND ALONG D916, TURN LEFT INTO AND ALONG DL 089 — PICK UP TO AND ALONG D916, TURN RIGHT INTO AND ALONG A2413, A2410, A2409, A2408, A2407
12.18	KZPRERC27413	66/1 - 1.1 GAMALAKHE TO PORT SHEPSTONE	
	ALTERNATE RO	UTE 1	
	CRESTON COLL TURN RIGHT IN RETURN INTO A AND ALONG DE SHEPSTONE ST LEFT INTO AND	EGE — PICK UP AND DROP OFF ALONG D440 TO AND ALONG RI 02, TURN LEFT INTO AND AI ND ALONG BAZLEY ST — TURN RIGHT INTO A VNIS SHEPSTONE ST — PICK UP AND DROP C , TURN LEFT INTO AND ALONG VOORTREKKE	E AS PER 1.1 ABOVE UP TO SKOGHEIM, TURN RIGHT INTO AND ALONG D440 TO — TURN LEFT INTO AND ALONG MARINE DR PICK UP AND DROP OFF ALONG R620 — ONG BAZLEY ST PICK UP AND DROP OFF NEXT TO PORT SHEPSTONE HOSPITAL — ND ALONG CONNOR ST, TURN LEFT INTO AND ALONG REYNOLDT ST, TURN LEFT INTO FF NEXT TO PORT SHEPSTONE JUNIOR / SENIOR PRIMARY — PROCEED WITH DENNIS (ST PICK UP AND DROP NEXT TO SUID — NATAL HIGH SCHOOL — RETURN AND TURN NTO AND ALONG RYDER ST — PICK UP AND DROP OFF NEXT TO SHOPRITE AND TOTAL
	RETURN JOURN	IEY	
40.40		MALAKHE TOWNSHIP GENERALLY ALONG THE	FORWARD ROUTE IN REVERSE.
12.19		66/2 - 1.1 GAMALAKHE TO PORT SHEPSTONE	
	ALTERNATE RO		
	WHITE CITY — F EN ROUTE — RE HIND AND PORT	PICK UP AND DROP OFF NEXT TO COVENANT ( ETURN TO WHITE CITY, CROSS P464 AND JOIN	E AS PER 1.1 ABOVE UP TO MARBURG, PROCEED INTO AND ALONG P464, PROCEED TO CHURCH — PROCEED INTO AND ALONG STRELITZIARD ST — PICK UP AND DROP OFF PELICAN ST, TURN RIGHT ONTO ALBERSVILLE RD — PICK UP AND DROP OFF NEXT JAI ALBERSVILLE RD, TURN LEFT INTO AND ALONG MEMORIAL / REYNOLDT ST, TURN AXI RANK
	OR		
	ALTERNATIVEL	(	
	PICK UP AND DE	ROP OFF EN ROUTE - PROCEED WITH DL 014	AS PER 1.1 ABOVE UP TO SKOGHEIM, TURN LEFT INTO AND ALONG D247, DL 014 — AND TURN RIGHT INTO AND ALONG N2 — PICK UP AND DROP OFF EN ROUTE — TURN JPWAY ST, TURN RIGHT INTO PORT SHEPSTONE TAXI RANK.
	RETURN JOURN	IEY	
	RETURN TO GA	MALAKHE TOWNSHIP GENERALLY ALONG THE	FORWARD ROUTE IN REVERSE.

		transport Department: Transport	GAZETTE LGKZNG10-2023-JUN REGION: ALL
	SURA SURA	Province of KwaZulu-Natal	
12.20	KZPRERC274136	56/3 - 1.1 GAMALAKHE TO PORT SHEPSTONE	
	ALTERNATE RO	UTE 3	
	TURN RIGHT INT TO SOUTH COAS LEFT INTO AND TURN LEFT IN NEXT TO RADIO	ST TOYOTA — RETURN ONTO ROUND — ABOUT ALONG R620, TURN LEFT INTO AND ALONG UME TO AND ALONG ENTERPROSE / LALA RD, TURN SUNNY SOUTH, UGU MUNICIPALITY DISASTER I ELL DR, PROCEED INTO AND ALONG DENNIS SH	W ROUTE AS PER 1.1 ABOVE UP TO IZOTSHA, - ABOUT, TURN LEFT ONTO SOUTH COAST TOYOTA — PICK UP AND DROP OFF NEXT TURN RIGHT INTO AND ALONG P55 — PICK UP AND DROP OFF EN ROUTE — TURN ONI ST / HAAKON ST / SANDDUNE LN AND BACK PICK UP AND DROP OFFEN ROUTE RIGHT INTO AND ALONG RANGE RD, LALA RD, ALESUND RD PICK UP AND DROP OFF INANGEMENT CENTRE PROCEED WITH N2, TURN LEFT INTO AND ALONG QUARRY EPSTONE ST, TURN LEFT INTO AND ALONG RYDER ST, PROCEED INTO PORT
	OR		
	ALTERNATIVELY	/	
	OFF ALONG LL O N2 — PICK UP A	25 — TURN RIGHT INTO AND ALONG P55, PROC	S PER 1.1 UP TO D916, TURN RIGHT INTO AND ALONG LL 025 — PICK UP AND DROP EED WITH P55 AND TURN LEFT INTO AND ALONG P200, TURN RIGHT INTO AND ALONG D ALONG MAIN HARDING RD — PICK UP AND DROP OFF ALONG P 196, TURN LEFT ONE TAXI RANK.
	RETURN JOURN	EY	
			GAMALAKHE TOWNSHIP GENERALLY ALONG THE FORWARD ROUTE IN REVERSE.
12.21	KZPRERC274136	56/4 - 1.1 GAMALAKHE TO PORT SHEPSTONE	
	ALTERNATE RO	UTE 4	
	INTO AND ALON AND DROP OFF AND ALONG SE/ INTO AND ALON NITO AND ALON AND ALONG MK INTO AND ALON R102, TURN RIG PICK UP AND DF PICK UP AND DF RYDER ST INTO	G ROBIN RD / STRELITZIA RD / JACARANDA RD, ALONG R620 - TURN LEFT INTO AND ALONG LEW WARD LN 57, KING HARON RD 5, R620, R102 — F G ABINGDON ST — PICK UP AND DROP OFF NES G OLD DURBAN RD OR MGAZI AVENUE, PROCEE UHLWA RD / MDONI RD, TURN RIGHT INTO AND G COMMERCIAL RD, PROCEED AND TURN LEFT HT INTO AND ALONG AIKEN ST — PICK UP AND I 00P OFF ALONG P464 — PROCEED WITH P464, T 00P OFF EN ROUTE TURN LEFT INTO AND ALON PORT SHEPSTONE TAXI RANK.	S PER 1.1 ABOVE UP TO IZOTSHA, TURN RIGHT INTO AND ALONG P55, TURN LEFT ROCCED INTO AND ALONG STOTT ST, TURN LEFT INTO AND ALONG R620 — PICK UP A RD / HARRISON DR, TURN LEFT INTO AND ALONG UMDONI RD 7, TURN RIGHT INTO ICK UP AND DROP OFF NEXT TO PORT SHEPSTONE COUNTRY CLUB — TURN RIGHT TO SPARS SUPERMARKET AND ALONG ABINGDON ST - RETURN AND TURN RIGHT D TO PARK RD OR TURN LEFT INTO AND ALONG MICHWOOD RD, TURN RIGHT ITO AND ALONG RTURN LEFT INTO AND ALONG MICHWOOD RD, TURN RIGHT NTO AND ALONG R102 — PICK UP AND DROP OFF ALONG R102 — PROCEED WITH ROP OFF ALONG AIKEN ST — TURN RIGHT INTO AND ALONG ALDERSVILLE RD — G MEMORIAL / REYNOLDT ST, TURN RIGHT INTO AND ALONG NELSON MANDELA DR /
	RETURN JOURN	EY	
10.00			OWNSHIP GENERALLY ALONG THE FORWARD ROUTE IN REVERSE.
12.22		66/5 - 1.1 GAMALAKHE TO PORT SHEPSTONE	
	PROCEED WITH P196, TURN LEF TURN LEFT INTO ALONG CRESCE	ED TAXI RANK IN GAMALAKHE TOWNSHIP, FOLL P55, TURN LEFT INTO AND ALONG R61, EXIT FR T INTO AND ALONG PROTEA ST, CROSS P464, P ) AND ALONG OCEAN VIEW TO RA ENGAR PRIM NT ST, CROSS P464, TURN LEFT INTO AND ALOI	W ROUTE AS PER 1.1 ABOVE UP TO IZOTSHA, TURN RIGHT INTO AND ALONG P55, EEWAY AT MARBURG, TURN LEFT INTO AND ALONG N2, TURN LEFT INTO AND ALONG ROCEED INTO AND ALONG DAIRY ST, TURN RIGHT INTO AND ALONG FRIESLAND DR, RY — PICK UP AND DROP OFF EN ROUTE — RETURN AND TURN LEFT INTO AND IG DEEP VALE RD / ANDREASON ST — PICK UP AND DROP OFF ALONG ANDREASON ST / P196 / MANDELA EXTENSION AND RYDER ST INTO PORT SHEPSTONE TAXI RANK.
	RETURN JOURN	EY	
10		MALAKHE TOWNSHIP GENERALLY ALONG THE F	DRWARD ROUTE IN REVERSE.
12.23		93 - 1.4 GAMALAKHE TO MARGATE	
	ALTERNATE RO	UTE 1	
	FORWARD JOUR	RNEY	
	TURN LEFT INTO KWAMADLALA – INTO AND ALON ALONG R620, TU TO PAVILLION A FROM APPROVE BUCKINGHAM R	) AND ALONG D916 — PICK UP AND DROP OFF A TURN RIGHT INTO AND ALONG A2407, A2408, A G L1025 — PICK UP AND DROP OFF EN ROUTE F JRN LEFT INTO AND ALONG MARINE DR — TURN ND MARGATE POLICE STATION — TURN LEFT IN ED TAXI RANK IN GAMALAKHE, FOLLOW ROUTE / GN, TURN LEFT INTO AND ALONG MITCHELL / GRÄ	S PER 1.4 ABOVE UP TO D916, TURN LEFT INTO AND ALONG D1089, RETURN AND T GUGULETHU, SANGWENI, OKHALWENI, ENSANGWINI, EMOOLOMBENI, AND 2409, A2410 AND A2413, RETURN AND PROCEED INTO AND ALONG D916, TURN LEFT ROCEED AND TURN RIGHT INTO AND ALONG P55, R620 PICK UP AND DROP OFF RIGHT INTO AND ALONG UPLANDS / ERASMUS ST PICK UP AND DROP OFF NO AND ALONG R620, TURN LEFT INTO EMOYENI TAXI RANK OR ALTERNATIVELY S PER 1.4 ABOVE UP TO P55 (SOUTH COAST MALL), TURN RIGHT INTO AND A P AND DROP OFF ALONG R620 PROCEED WITH R620, TURN LEFT INTO EMOYENI TAXI P AND DROP OFF ALONG R620 PROCEED WITH R620, TURN LEFT INTO EMOYENI TAXI
	RETURN JOURN	EY	
	RETURN TO GAI	MALAKHE GENERALLY ALONG THE FORWARD R	DUTE IN REVERSE.

		<b>transport</b> Department: Transport Province of KwaZulu-Natal	GAZETTE LGKZNG10-2023-JUN REGION: ALL		
12.24	KZPRERC27424	93/2 - 1.4 GAMALAKHE TO MARGATE			
	ALTERNATE RO	UTE 3			
	FORWARD JOUR				
			OUTE AS PER ROUTE 1.4 ABOVE UP TO LAMALIA, TURN RIGHT INTO AND ALONG P200, TURN		
	LEFT INTO AND ALONG WINGATE AVE, TURN RIGHT INTO AND ALONG ALEXANDER AVE, TURN RIGHT INTO AND ALONG JELLICOE / TEDDER AVE – PICK UP AND DROP OFF EN ROUTE – TURN LEFT INTO AND ALONG PREDERICK RD 79, 49, 26, TURN RIGHT INTO AND ALONG CHRISTOPHER RD, TURN RIGHT INTO AND ALONG BONZAIER ST 20, TURN RIGHT INTO AND ALONG REREDERICK RD 79, 49, 26, TURN LEFT INTO AND ALONG VARIBEBECK ST 51, 94, TU LEFT INTO AND ALONG CHRISTOPHER RD, TURN RIGHT INTO AND ALONG PREDERICK RD 79, 49, 26, TURN LIGHT INTO AND ALONG VARIBEBECK ST 51, 94, TU LEFT INTO AND ALONG CHRISTOPHER RD, TURN RIGHT INTO AND ALONG SHEPSTONE AVE – PICK UP AND DROP OFF NEXT TO SEASLOPE, MARGATE SPORTS SCHOOL – TURN LEFT INTO AND ALONG LAWENSKI DR, TURN RIGHT INTO AND ALONG O'RELLY RD, TURN LEFT INTO AND ALONG MARCOURT ST, TURN LEFT INTO AND ALONG KRUEGER RD, TURN LEFT INTO AND ALONG BROWN'S RD, AND BACK TURN RIGHT INTO AND ALONG HARCOURT ST, TURN RIGHT INTO AND ALONG KRUEGER RD, TURN LEFT INTO AND ALONG BROWN'S RD, AND ALONG O'RELLY RD, TURN RIGHT INTO AND ALONG STEYNS RD, PROCEED TO MOURANTE RD, TURN RIGHT INTO AND ALONG HARCOURT ST, TURN RIGHT INTO AND ALONG KRUER RD, TURN RIGHT INTO AND ALONG BROWN'S RD, AND BACK TURN RIGHT INTO AND ALONG HARCOURT ST, TURN RIGHT INTO AND ALONG CREILLY RD, TUR RIGHT INTO AND ALONG GUR RD, TURN RIGHT INTO AND ALONG HARCOURT ST, TURN RIGHT INTO AND ALONG CREILLY RD, TUR RIGHT INTO AND ALONG TURNBULL RD – PICK UP AND DROP OFF EN ROUTE – CROSS R620 AND JOIN NATIONAL RD 197, 185 TO MARINE DR OR ALTERNATIVELY TURN LEFT INTO AND ALONG HARSTEAD RD, TURN LEFT INTO AND ALONG GUR STO A ALONG MARINE DR OR ALTERNATIVELY TURN LEFT INTO AND ALONG BRASMUS RD 5, 45, TURN LEFT INTO AND ALONG CHURCHILL RD 60, TURN LEFT INTO AND ALONG BRASMUS RD 5, 45, TURN LEFT INTO AND ALONG CHURCHILL RD 60, TURN LEFT INTO AND ALONG BRASMUS RD 5, 45, TURN LEFT INTO AND ALONG CHURCHILL RD 60, TURN LEFT INTO AND ALONG BRASMUS RD 5, 45, TURN LEFT INTO AND ALONG CHURCHILL RD 60, TURN LEFT INTO AND ALONG BRASMUS RD 5, 45, TURN LEFT INTO AND ALONG CHURCHILL RD 60,				
	RETURN ROUTE	1			
		MALAKHE GENERALLY ALONG THE FORV	ARD ROUTE IN REVERSE.		
12.25	KZPRERC27424	93/3 - 1.4 GAMALAKHE TO MARGATE			
	ALTERNATE RO	UTE 4			
	FORWARD JOUR	RNEY			
	INTO AND ALON PROCEED WITH LOCK, TURN LEI ONTO QUARRY R620 — PICK UF UPLANDS / ERA	IG P520, TURN RIGHT INTO AND ALONG L I MZOBE RD, TURN LEFT INTO AND ALON FT ONTO LINKS RD / TEDDER AVE, PROC RD — PICK UP AND DROP OFF AT EXTEN 2 AND DROP OFF ALONG R620 - TURN LE SMUS RD — PICK UP AND DROP OFF NEX ROP OFF NEXT TO PICK N PAY — TURN L	OUTE AS PER ROUTE 14 UP TO LAMALIA, TURN RIGHT INTO AND ALONG P200, TURN RIGHT 337, PROCEED TO MZOBE RD — PICK UP AND DROP OFF EN ROUTE — RETURN AND 5 0337 / P520, TURN RIGHT INTO AND ALONG P200, TURN LEFT INTO AND ALONG BOBBY 2ED AND TURN LEFT ONTO ALEXANDER AVE, TURN RIGHT ONTO WINGATE AVE, TURN LEFT SION 8 — RETURN AND TURN LEFT INTO AND ALONG SEASLOPE RD, TURN RIGHT ONTO 7 INTO AND ALONG MARINE DR— PICK UP AND DROP OFF EN ROUTE — TURN RIGHT ONTO 7 TO PAVILLION AND MARGATE POLICE STATION — TURN LEFT INTO AND ALONG R620 — 2FT INTO EMOYENI TAXI RANK.		
	RETURN TO EXT	F 3 & 7, KWANOSITHA AND GAMALAKHE (	ENERALLY ALONG THE FORWARD ROUTE IN REVERSE.		
12.26	KZPRERC27424	93/4 - 1.4 GAMALAKHE TO MARGATE			
	ALTERNATE RO	UTE 5			
	FORWARD JOUR	RNEY			
	FROM GAMALAKHE TAXI RANK, FOLLOW ROUTE AS PER 1.4 UP TO LAMALIA, TURN RIGHT ONTO AND ALONG P200, PICK UP AND DROP OFF M LUSTRE PLATING, EZINSIMBINI, AND CHRISTIAN COLLEGE TURN LEFT INTO AND ALONG PIONEER RD / TOMLEY RD / KEMBLE RD, PROCEED O PIONEER RD, TURN LEFT INTO AND ALONG JULIA RD, TURN RIGHT INTO AND ALONG CHARLES ADAMS RD, TURN LEFT INTO AND ALONG GAPTAN CRANE RD, TURN LEFT INTO AND ALONG CAPTAIN DAVIES RD, TURN RIGHT INTO AND ALONG CHARLES ADAMS RD, TURN LEFT INTO AND ALONG GAPTAN SETTLERS RD, RETURN TO CAPTAIN DAVIES RD, TURN RIGHT INTO AND ALONG JOHN CAVE RD — PICK UP AND DROP OFF EN ROUTE — PR TO CHIDDINGSTONE RD, RETURN TO PIONEER RD, TURN LEFT INTO AND ALONG P35 - PICK UP AND DROP OFF EN ROUTE - PROCEED AND T RIGHT INTO AND ALONG 200, TURN LEFT INTO AND ALONG CP36 - PICK UP AND DROP OFF EN ROUTE - PROCEED AND T				
	RETURN JOURN	IEY			
	RETURN TO GAI	MALAKHE GENERALLY ALONG THE FORV	ARD ROUTE IN REVERSE.		
12.27	KZPRERC27425	91 - 1.2 GAMALAKHE TO PORT SHEPSTON	E		
	FORWARD JOUR	RNEY			
	ROUTE PROCEE AND ALONG QU AND DROP OFF FREEWAY AT M. TURN RIGHT INT ALONG WINGAT AND DROP OFF MIDDLE SCHOO WARTSKI DR — OFF NEXT TO S. — PROCEED WI AND DROP OFF	ED TO MZOBE RD, TURN LEFT INTO AND, ARRY RD (EXTENSION 8) — PICK UP ANI EN ROUTE — RETURN AND PROCEED W ARBURG, TURN LEFT INTO AND ALONG N TO PORT SHEPSTONE TAXI RANK OR ALI E AVENUE, TURN LEFT INTO AND ALONG EN ROUTE — TURN LEFT INTO AND ALONG L — TURN LEFT INTO AND ALONG LOUIS PICK UP AND DROP OFF NEXT TO SEASI ARGATE POLICE STATION AND PAVILLIO I RIGHT INTO AND ALONG R620 — PICK U OUTH FOAST TOYOTA — RETURN AND T TH PS5, TURN LEFT INTO AND ALONG R6 NEXT TO PICK N PAY — TURN LEFT INTO	IT INTO AND ALONG RAY NKONYENI ROAD / S MAVUNDLA RD — PICK UP AND DROP OFF EN LONG D337, P520, P200, TURN RIGHT INTO AND ALONG WINGATE AVENUE, TURN LEFT INTO DROP OFF EN ROUTE — RETURN AND TURN LEFT INTO AND ALONG WINGATE AVENUE, TURN LEFT INTO TH QUARRY RD, TURN LEFT INTO AND ALONG SEASLOPE RD / WINGATE AVENUE / R61, EXIT 2, P196 — PICK UP AND DROP OFF ALONG P196 — TURN LEFT INTO AND ALONG SEIPWAY ST, ERNATIVELY FOLLOW ROUTE AS PER 1.2 ABOVE UP TO QUARRY RD, TURN RIGHT INTO AND ALONG JELLICOE / TEDDER AVENUE / RCH ST / LIONEL ST — PICK UP AND DROP OFF ALONG P196 — TURN LEFT INTO AND ALONG SEIPWAY ST, ERNATIVELY FOLLOW ROUTE AS PER 1.2 ABOVE UP TO QUARRY RD, TURN RIGHT INTO AND ALONG JELLICOE / TEDDER AVENUE PICK UP ANG ROSEVELDT ST / CHRISTOPHER ST / LIONEL ST — PICK UP AND DROP OFF NEXT TO BOTHA AVENUE, TURN RIGHT INTO AND ALONG WARTSKI / LAWENSKI DR, PROCEED WITH DPE, MARGATE HOSPITAL, CHECKERS — PROCEED TO ERASMUS ST — PICK UP AND DROP OFF N - AND DROP OFF ALONG R620 — TURN LEFT INTO AND ALONG P55 — PICK UP AND DROP OFF PICK UP AND DROP OFF ALONG R620 — TURN LEFT INTO AND ALONG ST MALL 20 — PICK UP AND DROP OFF ALONG R620 — TURN RIGHT INTO AND ALONG CH 10 — PICK UP AND DROP OFF ALONG R620 — TURN RIGHT INTO AND ALONG R10 — PICK UP AND DROP OFF ALONG R620 — TURN RIGHT INTO AND ALONG R102 — PICK UP AND DROP OFF ALONG R620 — TURN RIGHT INTO AND ALONG R102 — PICK UP AND DROP OFF ALONG R620 — TURN RIGHT INTO AND ALONG R102 — PICK UP AND LONG R102 — PICK UP AND DROP OFF NEXT TO P.S. POST OFFICE, TOTAL LSON MANDELA DR, TURN RIGHT INTO AND ALONG R102 — PICK UP AND DROP OFF NEXT TO P.S. POST OFFICE, TOTAL LSON MANDELA DR, TURN RIGHT INTO AND ALONG R102 — TICX LEST INTO PORT SHEPSTONE TAXI		

		transport	GAZETTE
22		Department:	LGKZNG10-2023-JUN
		Transport	REGION: ALL
	South Lange Addition	Province of KwaZulu-Natal	REGION. ALL
12.28	KZPRERC27426	89 - 1.2 PORT SHEPSTONE TO GAMALAKHE	
	RETURN JOURN	IEY	
	SHELLY BEACH SLIPWAY ST, TL PICK UP AND DP RIGHT INTO AND UP AND DROP C — TURN LEFT IN POLICE STATIO ALONG TEDDEF LEFT INTO AND OR ALTERNATIN EXT 7, TURN RIC SHEPSTONE OF GAMALAKHE TO	, ST MICHAEL'S, UVONGO, MANABA, MARGA JRN LEFT INTO AND ALONG NELSON MANDI ROP OFF ALONG R102 —TURN LEFT INTO A D ALONG P55 — PICK UP AND DROP OFF NE DFF NEXT TO SOUTH COAST MALL — TURN ITO AND ALONG MARINE DR, TURN RIGHT I N, PAVILLION — PROCEED TO WARTSKI / L/ Z JELLICOE AVENUE, TURN LEFT INTO ANE ALONG QUARRY RD PICK UP AND DROP O' /ELY FROM P/SHEPSTONE T/RANK TURN RI GHT ONTO SEASLOPES / QUARRY RD, PICK R PROCEED INTO AND ALONG P200, TURN F WNSHIP.	IP COMMUTERS HEADING TO OSLO BEACH, SOUTH COAST MALL, SOUTH COAST TOYOTA, TE, MARGATE EXT 3, 7 & 8 KWANOSITHA AND GAMALAKHE, TURN LEFT INTO AND ALONG ELA DR, TURN RIGHT INTO AND ALONG AIKEN ST, TURN RIGHT INTO AND ALONG R102 — ND ALONG R820, PROCEED WITH R820 — PICK UP AND DROP OFF ALONG R820 — TURN XX TO SOUTH COAST TOYOTA — RETURN AND TURN RIGHT INTO AND ALONG P55 — PICK RIGHT INTO AND ALONG R620, PROCEED WITH R820 PICK UP AND DROP OFF ALONG R620 NTO AND ALONG UPLANDS RD / ERASMUS ST PICK UP AND DROP OFF ALONG R620 NTO AND ALONG UPLANDS RD / ERASMUS ST PICK UP AND DROP OFF NEXT TO MARGATE WENSKI DR, TURN LEFT INTO AND ALONG ROOSEVELD ST, TURN RIGHT INTO AND ALONG ALEXANDER AVENUE, TURN RIGHT INTO AND ALONG WINGATE AVENUE. TURN F NEXT TO EXTENSION 8 RETURN AND TURN RIGHT INTO AND ALONG WINGATE AVENUE. GHT ONTO MAIN HARDING RD, TURN LEFT ONTO N2, TURN RIGHT ONTO R61, EXIT R61 AT UP AND DROP OFF, RETURN AND TURN RIGHT ONTO WINGATE RD, RETURN TO PORT IGHT INTO AND ALONG F520 / D337, PROCEED TO MZOBE AND S MAVUNDLA RD INTO
12.29	KZPRERC27427	38 - 1.3 GAMALAKHE TO PORT SHEPSTONE	
	FORWARD JOUI	RNEY	
	PROCEED TO D AVENUE / QUAR JOIN R61, EXIT I —TURN LEFT IN GAMALAKHE, F( ALONG ALEXAM AVENUE — TURI / WARTSKI DR— DROP OFF NEX SHOPRITE, PRIG DR — TURN RIG TRADE DEPOT, ALONG PPOT, ALONG PPOT, NALONG PPOT, PROCEED WITH INTO AND ALON BAZLEY ST — P DENNIS SHEPS WITH RYDER ST	2125 WHICH BECOMES P482, PROCEED TO KRY RD — PICK UP AND DROP OFF AT EXTE FREEWAY AT MARBURG, TURN LEFT INTO A TO AND ALONG SLIPWAY RD TURN RIGHT I DLOW ROUTE AS PER 1.3 ABOVE UP TO Q DER AVENUE, TURN RIGHT INTO AND ALON N RIGHT INTO AND ALONG LINKS RD, TURN PICK UP AND DROP OFF AT SEASLOPE / M T TO MARGATE POLICE STATION / PAVILION ZE AND PRIDE — TURN LEFT INTO AND ALO. HT INTO AND ALONG R620, PROCEED WITH BIRD PARK, UVONGO, ST MICHAEL - 0N — 3 RN LEFT ONTO ROUND ABOUT, PROCEED T URN LEFT INTO AND ALONG R620, PROCEED G BAZLEY ST — PICK UP AND DROP OFF N ICK UP AND DROP OFF ALONG R620 G BAZLEY ST — PICK UP AND DROP OFF N ICK UP AND DROP OFF ALONG BAZLEY ST - TONE ST. TURN LEFT INTO AND ALONG RYL "INTO PORT SHEPSTONE TAXI RANK.	NTO AND ALONG RAY NKONYENI ROAD, PROCEED TO TRAFFIC CIRCLE, YIELD LEFT, LAMALIA, TURN RIGHT INTO AND ALONG POO, TURN LEFT INTO AND ALONG WINGATE AVENUE / SEASLOPE RD, ND ALONG N2, TURN RIGHT INTO AND ALONG P196 — PICK UP AND DROP OFF EN ROUTE NTO PORT SHEPSTONE TAXI RANK RO RALTERNATIVELY FROM APPROVED TAXI RANK IN JARRY RD, TURN RIGHT INTO AND ALONG WINGATE AVENUE, TURN LEFT INTO AND ALONG GILLICOE / TEDDER LEFT INTO AND ALONG WINGATE AVENUE, TURN RIGHT INTO LAWENSKI ARGATE HOSPITAL / CHECKERS — PROCEED INTO AND ALONG GRASMUS RD PICK UP AND LONG BRASMUS RD PICK UP AND I — TURN LEFT INTO AND ALONG UPLANDS RD — PICK UP AND DROP OFF NEXT TO NG MARINE DR, PROCEED WITH MARINE DR — PICK UP AND DROP OFF ALONG MARINE R62,0 PICK UP AND DROP OFF ALONG MARINE R62,0 PICK UP AND DROP OFF ALONG MARINE R64, ABRE SPIES, ESKOM, SHELLY BEACH, PROCEED WITH R620,TURN LEFT INTO AND ALONG CONST A M DALONG PICK UP AND DROP OFF ALONG R620 — TURN RIGHT INTO AND ALONG ST TOYOTA — PICK UP AND DROP OFF ALONG R620 — TURN RIGHT INTO AND ALONG R102, TURN LEFT INTO AND CONST A M DALONG PS5 — PICK UP AND DROP OFF NEXT TO SOUTH COAST TOYOTA — PICK UP AND DROP OFF ALONG R620 — TURN RIGHT INTO AND ALONG R102, TURN LEFT INTO AND ALONG PS5 — PICK UP AND DROP OFF NEXT TO SOUTH COAST MALL — PICK UP AND DROP OFF ALONG R620 — TURN RIGHT INTO AND ALONG R102, TURN LEFT INTO AND ALONG PS5 — PICK UP AND DROP OFF NEXT TO SOUTH COAST MALL — PICK UP AND DROP OFF ALONG R620 — TURN RIGHT INTO AND ALONG R102, TURN LEFT INTO AND ALONG FOR PICK UP AND DROP OFF NEXT TO SOUTH COAST MALL — PICK UP AND DROP OFF ALONG R620 — TURN RIGHT INTO AND ALONG R102, TURN LEFT INTO AND ALONG FOR PICK UP AND DROP OFF NEXT TO SOUTH COAST MALL — PICK UP AND DROP OFF NEXT TO SOUTH COAST MALL — PICK UP AND DROP OFF ALONG R020 — TURN RIGHT INTO AND ALONG FOR PICK UP AND DROP OFF NEXT TO SOUTH COAST MALL — PICK UP AND DROP O
12.30	KZPRERC27427	87 - 1.3 PORT SHEPSTONE TO GAMALAKHE	
	MICHAEL'S — O THE FORWARD INTO AND ALON UP AND DROP C OFF ALONG R62 TOYOTA — RET AND ALONG R63 OFF EN ROUTE STATION, PROC INTO AND ALON AVENUE, TURN QUARRY RD, TL	ED TAXI RANK IN PORT SHEPSTONE, PICK L N SEA, UVONGO, MANABA, MARGATE, EXTE ROUTE IN REVERSE, OR ALTERNATIVELY T G DENNIS SHEPSTONE ST, TURN LEFT INTI 9FF EN ROUTE TURN RIGHT INTO AND ALONG P55 — 1000 URN AND TURN RIGHT INTO AND ALONG P55 — 2000 PROCEED WITH R620 — PICK UP AND DI 0000 URN AND TURN RIGHT INTO AND ALONG UPLANDS 12ED TO WARTSKI / LAWENSKI DR — PICK U G TEDDER / JELLICOE AVENUE, TURN LEFT LEFT INTO AND ALONG QUARRY RD — PICK URN RIGHT INTO AND ALONG WINGATE AVE	IP COMMUTERS HEADING TO OSLO BEACH, SOUTH COAST MALI, SHELLY BEACH, ST ENSION 3, 7 & 8 / GAMALAKHE, TURN LEFT ONTO SLIPWAY ST, RETURN GENERALLY ALONG URN LEFT INTO AND ALONG P10, TURN RIGHT INTO AND ALONG RYDER ST, TURN RIGHT O AND ALONG MC ARTHUR / CONNOR ST, TURN RIGHT INTO AND ALONG P20, TST, TURN RIGHT OF R102, TURN LEFT INTO AND ALONG R620, PROCEED WITH R620 — PICK UP AND DROP TURN LEFT ONTO ROUND — ABOUT -PICK UP AND DROP OFF NEXT TO SOUTH COAST P AND DROP OFF NEXT TO SOUTH COAST MALL — PROCEED WITH P55, TURN RIGHT INTO 800 POFF ALONG R620 — TURN LEFT INTO AND ALONG MARINE DR - PICK UP AND DROP // ERASMUS RD — PICK UP AND DROP OFF NEXT TO PAVILLION / MARGATE POLICE P AND DROP OFF EN ROUTE TURN LEFT INTO AND ALONG SHEPSTONE AVE, TURN RIGHT INTO AND ALONG ALEXANDER AVENUE, TURN RIGHT INTO AND ALONG WINGATE (UP AND DROP OFF NEXT TO EXTENSION & — RETURN AND TURN RIGHT INTO AND ALONG MINGATE (UP AND DROP OFF NEXT TO EXTENSION & — RETURN AND TURN RIGHT INTO AND ALONG SHEPSTONE AVE, TURN G P482, D2125 / D916 TO GAMALAKHE TOWNSHIP.
12.31	KZPRERC27428	36 - 1.4 GAMALAKHE TO MARGATE	
	UP AND DROP O INTO AND ALON ALONG MARINE	ED TAXI RANK IN GAMALAKHE TURN RIGHT )FF EN ROUTE — RETURN AND LEFT INTO / G D202, TURN RIGHT INTO AND ALONG R62 DR— PICK UP AND DROP OFF EN ROUTE – MARGATE POLICE STATION — -PICK UP AN	INTO AND ALONG RAY NKONYENI RD, L1025 — PICK ND ALONG D2125, TURN LEFT INTO AND ALONG D2125, PROCEED TO P482, PROCEED 0, PROCEED WITH R620 — PICK UP AND DROP OFF ALONG R620 —TURN LEFT INTO AND - TURN RIGHT INTO AND ALONG UPLANDS / ERASMUS ST PICK UP AND DROP OFF NEXT D DROP OFF NEXT TO PICK N PAY - TURN LEFT INTO AND ALONG R620 INTO MARGATE
	INETOKIN TO GA	MALAKHE TOWNSHIP GENERALLY ALONG 1	

		<b>transport</b> Department: Transport Province of KwaZulu-Natal	GAZETTE LGKZNG10-2023-JUN REGION: ALL			
12.32	KZPRERC27429	34 - 1.8 GAMALAKHE TO MARGATE BY WAY OF PORT	SHEPSTONE			
	FORWARD JOU	RNEY				
	P200 — PICK UP ONTO MARINE I P196/ MAIN HAR ONTO RYDER S BAZLEY ST - PIC PICK UP & DROI OPPOSITE ZEB/ RIGHT ONTO PE MOTORS ETC - SOUTH COAST & DROP OFF AT ENKONGWENI, RD, PROCEED ( TO ALEX&ER RI COMMUTERS A AVE 10 — PICK FLAMBOYANT A AVE 10 — PICK	2 & DROP OFF AT IZOTSHA, EMNQAMULEZWENI (OR R TO PORT SHEPSTONE) SKOGHEIM - TURN RIGHT DDING RD/ NELSON M&ELA DR - PICK UP & DROP OFF TREET, TURN RIGHT ONTO DENNIS SHEPSTONE/ MI XC UP & DROP OFF OPPOSITE OGWINI WATER SUPP P OFF OPPOSITE BATTERY CENTRE - RETURN TO B& RA, UGU REGIONAL OFFICE, NASH SERVICE STATIOI 5, TURN LEFT ONTO ROUND - ABOUT, PROCEED TO PICK UP & DROP OFF OPPOSITE SOUTH COAST TOY MALL PICK UP & DROP OFF ZONE - PICK UP & DROP SHELLY BEACH, OPPOSITE ESKOM, SURF BAY, ST M TURN LEFT ONTO MARINE DR PICK UP & DROP SHELLY BEACH, OPPOSITE ESKOM, SURF BAY, ST M TURN RIGHT ONTO WINGATE AVE/ SEASLOPE RD, DNTO WARTSK/ LAWENSKI DR, TURN LEFT ONTO ROUND L KWAMASINENGE SETTLEMENT - RETURN TO WING UP & DROP OFF COMMUTERS EN ROUTE — TURN LE VE 3, WATTLE RD, FIR AVE, TURN RIGHT ONTO BAU ITO JELLICOL / TEDDER ST, TURN LEFT ONTO PETE P OFF OPPOSITE MARGATE MIDDLE SCHOOL TURN IN				
12.33	KZPRERC27429	83 - 1.8 MARGATE BY WAY OF PORT SHEPSTONE TO	GAMALAKHE			
	RETURN JOURN		AKHE GENERALLY ALONG THE FORWARD ROUTE IN REVERSE.			
12.34	KZPRERC27430	32 - 1.6 GAMALAKHE TO PORT SHEPSTONE				
	FORWARD JOU	JOURNEY				
12.35	FROM APPROVI FROM MARGAT RIGHT ONTO UP WARTSKI DRIVE AVE, TURN LEF LEFT INTO & AL QUARRY RD, TU AVE TURN RIGH DRT VURN RIGH DRT VURN RIGH DROP NEXT TO CONNOR ST, TU SHEPSTONE JU TURN LEFT INTO	ED TAXI RANK IN GAMALAKHE, MARGATE GAMALAKH E, MARGATE - GAMALAKHE TAXI ASSOCIATION'S TAX 2L&S / ERASMUS RD - PICK UP COMMUTERS OPPOSI E - PICK UP & DROP OFF NEXT TO PICK N PAY, - TURI T INTO & ALONG ALEX&ER AVE - PICK UP & DROP OF ONG QUARRY RD, PROCEED TO EXT & PICKUP & DR INR NIGHT INTO & ALONG WINGATE AVE, TURN LEFT IT INTO & ALONG LOUIS BOTHA AVE, TURN RIGHT IN ? AVE, TURN RIGHT INTO & ALONG ROOSEVELDT ST, RIGATE HOSPITAL, SHOPRITE, PROCEED TO ERASM I INTO & ALONG RE2NOLP ST, TURN LEFT NOT SHEPSTONE HIGH SCHOOL, PORT SHEPSTON	E TAXIS PROCEED TO MARGATE USING ANY APPROVED ROUTE TO MARGATE & IS, PICK UP PASSENGERS FROM MARGATE TOWN USING MARINE DR, TURN TE PRICE & PRIDE, SHOPRITE, MARGATE POLICE STATION, PROCEED TO I LEFT ONTO ROOSEVELDT ST, TURN RIGHT INTO & ALONG TEDDER/ JELLICOE F EN ROUTE - TURN RIGHT INTO & ALONG SEASLOPES / WINGATE AVE, TURN OP OFF BEYOND / AT OR NEAR THE TESTING GROUND, RETURN STILL USING INTO & ALONG ALEX&ER AVE, TURN RIGHT INTO & ALONG JELLICOE / TEDDER TO & ALONG BOBBY LOCK, TURN RIGHT ONTO LINKS RD, TURN LEFT INTO & PROCEED INTO & ALONG WARTSKI DR PICK UP & DROP OFF NEXT TO US ST, TURN LEFT INTO & ALONG UPL&S RD TURN LEFT INTO & ALONG BOBBY LOCK, TURN LEFT INTO & ALONG BAZLEY ST PICK UP & E / HIBISCUS HOSPITAL, UGU WATER SUPPLY - TURN RIGHT INTO & ALONG INTO & ALONG DENNIS SHEPSTONE ST, PICK UP & DOFF OPPOSITE PORT RETURN TO DENNIS SHEPSTONE ST, TURN LEFT INTO & ALONG RYDER ST, RIGHT INTO PORT SHEPSTONE TAXI RANK.			
12.35						
	EXTENSION 3 & ST. TURN LEFT LEFT INTO & AL RIGHT INTO & A ROBOT PROCEI UPL&S RD PICK UP & DROP OFF AVE / SEASLOP REVERSE OR P	ED TAXI RANK IN PORT SHEPSTONE, PICK UP COMM 7 & / OR GAMALAKHE TOWNSHIP, TURN LEFT INTO & INTO & ALONG DENNIS SHEPSTONE ST, TURN RIGH- ONG BAZLEY ST PICK UP & OROP OFF OPPOSITE HIE LONG R102, TURN LEFT INTO & ALONG R620 / MARIN LONG SEASLOPES RD, TURN RIGHT INTO & ALONG EO WITH R620 TO MARGATE TOWN / MARGATE EXT 3 UP & DROP OFF NEXT TO MARGATE POULCE STATIC 'E NROUTE TURN RIGHT INTO & ALONG TEDDER A S RD TURN LEFT INTO & ALONG QUARY RD PICK UI	JTERS HEADING TO OSLO BEACH, SHELLY BEACH, LVUNGU, MANABA, MARGATE, ALONG ESCOMBE ST/ NELSON M&ELA DR, TURN RIGHT INTO & ALONG RYDDER INTO & ALONG REYNOLDT ST, TURN RIGHT INTO & ALONG CONNOR ST, TURN ISCUS / PORT SHEPSTONE HOSPITAL / PORT SHEPSTONE HIGH SCHOOL TURN E DR PICK UP & DROP OFF EN - ROUTE - AT THE 1ST MANABA ROBOT, TURN UNARY RD TO EXTENSION & LOCATION OR ALTERNATIVELY FROM 1ST MANABA , 7 & 8 - TURN LEFT INTO & ALONG MARINE DR, TURN RIGHT INTO & ALONG N PROCEED TO WARTSKI DR, TURN LEFT INTO & ALONG ROOSEVELDT ST PICK ; TURN LEFT INTO & ALONG ALEXER AVE, TURN RIGHT INTO & ALONG WINGATE ? & DROP OFF AT EXTENSION & LOCATION RETURN & TURN FORWARD ROUTE IN ALONG BUSHYVALE RD / P200, TURN LEFT INTO & ALONG P482, PROCEED TO			

K		tuananaut		0.4.35775
2		transport		GAZETTE
9		Department: Transport		LGKZNG10-2023-JUN
~		Province of KwaZulu-Natal		REGION: ALL
1)	Application Nur	nber: APP0156635	2)	Gazette Number: LGKZNG10-2023-JUN
3)	Applicant: DJ K		4)	Applicant Address:
	ID NO. 7404155 Association: GA	AMALAKHE TAXI OWNERS ASSOCIATION		P.O BOX 620 UMTENTWENI KZN
	Eviating Licona			4235 Eviating License Helder Address
5)	ID NO. NOT APP	e Holder: NOT APPLICABLE PLICABLE	6)	Existing Licence Holder Address: NOT APPLICABLE
7)	Type of application: NEW OPERATING LICENCE			Operating Licence Number: NOTAVAILABLE
9)	Vehicle Type: N		10)	1 X 15 (SEATED) + 0 (STANDING)
11)	Region: UGU-O			
12.1		0055114 - GAMALAKHE TO PORT SHEPSTONE VIA SH		
	PROCEED TO R SHEPSTONE ST LEFT ONTO MB ROAD,TURN RIG	620, TURN RIGHT ONTO R012, TURN LEFT ONTO BAZ, REET AND BACK, TURN LEFT ONTO RYDER STREET ANGO VALLEY AND BACK, TURN LEFT ONTO ALBERV, BHT ONTO N2 AND BACK TO R102, TURN LEFT ONTO RAIGHT TO AIKEN STREET, TURN RIGHT ONTO R102/	LEY STREET, T TURN LEFT ON ILLE ROAD, TUP MAIN HARDING	USING KNOX GORE ROAD, TURN LEFT ONTO MARINE DRIVE, URN RIGHT ONTO REYNOLD STREET, TURN LEFT ONTO DENNIS ITO BAZLEY STREET, TURN LEFT ONTO REYNOLD STREET, TURN RN LEFT ONTO UNZIMKHULU SUGAR MILL ROAD /OLD DURBAN THROUGH ESCOMBE STREET, TURN RIGHT ONTO REYNOLD ONTO R620 BACK TO GAMALAKHE USING THE ROUTE MENTIONED
	PASSENGERS I DRIVE IN NASH SHEPSTONE PF SCHOOL, PORT SHEPSTONE PF	N THE FOLLOWING AREA:- ST MICHAELS, SURF BAY, SERVICE STATION, ESAVIDI TECHNICAL COLLEGE, Z QVINCIAL HOSPITAL, PORT SHEPSTONE POST OFFIC SHEPSTONE JUNIOR PRIMARY, PORT SHEPSTONE S RIMARY, PORT SHEPSTONE SECONDARY SCHOOL, JA	MYOLA, BEAXH EBRA-MBANGC CE SHOPRITE C SENIOR PRIMAR AI HINDU PRIMA	KWAXABA AND THEMBELIHLE PICKING AND DROPPING OFF I TERMINUS, DAWN VIEW, OLD MAC DONALD, SHELLY BEACH, I VALLEY, OGWINI REGIONAL OFFICE,PICKS PAY, PORT HECKERS, O.K. FURNITURE STORE, PORT SHEPSTONE HIGH RY, SUID-NATAL HOERSKOOL, SUID-NATAL PRIMERE SKOOL, PORT RY, R.A. ENGAR PRIMARY, MARBURG PRIMARY, MERLEWOOD ARY AND MERLEWOOD PRE-PRIMARY SCHOOL. DECISION:
12.2	2 2206EX22067A00056412 - GAMALAKHE TO PORT SHEPSTONE ROUTE DESCRIPTION:			
	FROM GAMALAKHE TOWNSHIP, TURN LEFT ONTO IZOTSHA/ OLD MAIN BUSHVALE ROAD, TURN RIGHT ONTO R102, TURN LEFT ONTO MAIN HARDING ROAD TO ESCOMBE STREET, TURN RIGHT ONTO AIKEN STREET, TURN LEFT ONTO REYNOLD STREET, TURN LEFT ONTO BAZLEY STREET, TURN RIGHT ONTO AIKEN STREET, TURN LEFT ONTO REYNOLD STREET, TURN LEFT ONTO BAZLEY STREET, TURN RIGHT ONTO R2/R102, TURN LEFT ONTO RE20, TURN LEFT ONTO MARINE DRIVE, TURN LEFT TO MARGATE TOWN, TURN RIGHT ONTO ERASMUS ROAD, TURN CONTO WARTING ROAD, TURN LEFT ONTO TO DEDER ROAD AND BACK, TURN LEFT ONTO BOBY LOCK ROAD, TURN NOTO LOUIS BOTH AVENUE, TURN LEFT ONTO INTO LINKS ROAD, TURN LEFT ONTO TO TO DOBBY LOCK ROAD, AND TURN RIGHT ONTO BUSHVALE ROAD TO GAMALAKHE OR BACK TO PORT SHEPSTONE. STOPPING POINTS: PICK UP AND DROP OF PASSENGERS ROAD, TURN LEFT ONTO BUSHVALE ROAD TO GAMALAKHE OR BACK TO PORT SHEPSTONE. STOPPING POINTS: PICK UP AND DROP OF PASSENGERS ROM THE FOLLOWING AREAS: GAMALAKHE TOWNSHIP, INKULU, QINABOUT, ESIGEDLENI, KWAXABA, EMQQLOMBENI, MARBURG, PORT SHEPSTONE TOWN, ZEBRA' MBANGO VALLEY, OGWINI REGIONAL OFFICE, NASH SERVICE STATION, PORT SHEPSTONE, SOPPITE CHECKERS, OLD MAC DONALD, DAWN VIEW, BEACH TERMINUS, MYOLA, SURF BAY, ST MICHAEL'S SHELLY BEACH. ESKOM, IVUNGU, IKOMITI EZINYONINI, MANABA FEDERATED TIMBERS, BP GARAGE, ENGINE GARAGE, SPAR SUPERMARKET, MANABA, ENKONGWENI, MARGATE TOWN, CHECKERS, SHOPRITE TOWN, CHECKERS, SHOPRITE DOVIN, CHECKERS, SHOPRITE CHECKERS, SHO			
12.3	2206EX22067A0	0056413 - GAMALAKHE TO PORT SHEPSTONE VIA IZC	OTSHA	
12.4	FROM GAMALAKHE TOWNSHIP PROCEED TO LAMALIA, TURN LEFT ONTO IZOTSHA/ BUSHVALE ROAD, PROCEED TO MARBURG, TURN LEFT ONTO HARDING ROAD! N2 AND BACK, TURN LEFT ONTO UMZIMKHULU SUGAR MILL ROAD, TURN RIGHT ONTO ALBERSVILLE ROAD, TURN RIGHT ONTO MBANGO VALLEY ROAD AND BACK, TURN RIGHT ONTO ALBERSVILLE ROAD, PROCEED ONTO REYNOLD STREET, TURN RIGHT ONTO DENNIS PORT SHEPSTONE STREET, PROCEED TO MARINE DRIVE AND BACK, TURN RIGHT ONTO REYNOLD STREET, TURN LEFT ONTO BAZLEY STREET, TURN LEFT ONTO R102, TURN LEFT ONTO R102, TURN LEFT ONTO ALBERSVILLE ROAD, PROCEED ONTO REYNOLD STREET, TURN RIGHT ONTO DENNIS PORT SHEPSTONE STREET, PROCEED TO MARINE DRIVE AND BACK, TURN RIGHT ONTO REYNOLD STREET, TURN LEFT ONTO BAZLEY STREET, TURN LEFT ONTO R102, TURN LEFT ONTO R102, TURN LEFT ONTO AIKEN STREET AND TURN LEFT ONTO ESCOMBE STREET AND BACK TO GAMALAKHE. STOPPING POINTS: GAMALAKHE - MARGATE TAXI OWNERS ASSOCIATION'S TAXIS TRANSPORT PASSENGERS FROM GAMALAKHE TOWNSHIP, IMKULU, QINABOUT, ESIGEDLENI, EMQOLOMBENIAND THEMBALIHLE FULL OF PASSENGERS PICKING AND DROPPING OF PASSENGERS IN FOLLOWING AREA: IZOTSHA, EMNQAMULEZWENI, SKOGHEIM, MARBURG BATES AND PORT SHEPSTONE TOWN, PICK AND DROP OFF LEARNERS AT MARBURG SECONDARY, MELERWOOD SECONDARY, MERLEYWOOD PRIMARY, MERLEWOOD PRE-PRIMARY. MARBURG PRIMARY, R. A ENGAR PRIMARY, PORT SHEPSTONE PRIMARY, JAI HINDU PRIMARY, PORT SHEPSTONE SECONDARY, PORT SHEPSTONE DUNIOR AND SENIOR PRIMARY, SUID-NATAL HOERSKOOL. PORT SHEPSTONE PROVINCIAL HOSPITAL, PORT SHEPSTONE HIGH SCHOOL, PICK 'N PAY, PORT SHEPSTONE POST OFFICE, O.K. FURNITURE, SHOPRITE CHECKERS AND BACK TO GAMALAKHE TOWNSHIP			
12.4	2206EX22067A0	0056418 - GAMALAKHE VIA MARGATE TO PORT SHEP	STONE ROUTE	DESCRIPTION
	MARGATE USIN ALEXANDER RC ROAD, PROCEE LEFT ONTO BA3 STREET, TURN ROAD, TURN RI THE SAME ROU PASSENGERS F CHECKERS, MA MARGATE AIRP EZINYOWINI, KC SERVICE STATI N'PAY, PORT SS SENIOR PRIMAI JAIHINDU, MARI	G MARINE DRIVE, TURN RIGHT ONTO ERAMUS ROAD DAD, TURN RIGHT ONTO TEDDER STREET, PROCEED D TO ROOSEVELDT STREET, WARSTKI DRIVE, TURN LEY STREET, TURN RIGHT ONTO CONNER STREET, ACK TO RYDER STREET, TURN RIGHT ONTO ESCOM LEFT ONTO MBANUO VALLEY ROAD AND BACK, TURN GHT ONTO N2 AND BACK. TURN LEFT ONTO MAIN HA TE AS MENTIONED ABOVE. STOPPING POINTS: OUR "ROM THE FOLLOWING AREAS: CHECKERS, PRIDE AN RGATE SPORTS SCHOOL, MARGATE PRE - PRIMARY ORT, EZIMSIMBINI, /LUSTRE PLATINU, KWAMALANDE WITI, ST MICHAEL'S, SURF BAY, ESKOM, SHELLY BE/ ON, PORT SHEPSTONE/ESYIDI TECHNICAL COLLEGE IEPSTONE HIGH SCHOOL, PORT SHEPSTONE SE	I, PROCEED TO TO LOUIS BOTI LEFT ONTO R6 TURN LEFT ON SE STREET, TU V LEFT ONTO A RDING ROAD, F TAXIS FROM OI DO PRIDE, MAR VILLAGE OF H LA, KWAGXAG3 ACH, MYOLA, BI DUWINI REGIG NCIAL HOSPITA NIOR PRIMARY	POINT IN MARGATE TOWN PICK UP PASSENGERS FROM WARSTKI DRIVE, ROOSEVELDT STREET, TURN RIGHT ONTO HA AVENUE, LINKS ROAD, BOBBY LOCK AND BACK TO PETER 20, PROCEED TO MARINE DRIVE, TURN RIGHT ONTO R102, TURN TO REYNOLD STREET. TURN LEFT ONTO DENNIS SHEPSTONE RN LEFT ONTO ROBINSON STREET, TURN LEFT ONTO REYNOLD LBERSVILLE ROAD, TURN LEFT ONTO UMZIMKHULU/OLD DURBAN PROCEED TO ESCOMBE STREET, RETURN TO MARGATE USING UR PICK UP POINTS IN MARGATE PICK UP AND DROP OFF GATE TOWN, MARGATE POLICE STATION, PICK 'N PAY, SHOPRITE APPINESS, MARGATE PRIVATE HOSPITAL, EXTENSION 387, CA, SOUTH COAST ACADEMY, ENKONGWENI, MANABA, EACH TERMINUS, DRIVE INN, DAWN VIEWOLD MAC DONALD, NASH U, PORT SHEPSTONE JUNIOR PRIMARY, PORT SHEPSTONE , PORT SHEPSTONE PRIMARY, PORT SHEPSTONE SECONDARY, RRY, MERLEWOOD SECONDARY, MARBURG SECONDARY, AND A.

	24	<i>two work</i> out	0 4 7FTTF		
A.		transport	GAZETTE		
1		Department: Transport	LGKZNG10-2023-JUN		
	Concerne Suit	Province of KwaZulu-Natal	REGION: ALL		
12.5	2206EX2206EZ0	0055111 - GAMALAKHE TO MARGATE.			
	TURN LEFT ONT PASS SEASLOP MARINE DRIVE, SHEPSTONE ST ONTO MBANGO RIGHT ONTO R1	TO LOUIS BOTHA AVENUE, TURN RIGHT II ES, PROCEED TO WARTSKI DRIVE, THRO TURN RIGHT ONTO R102, TURN LEFT ON REET AND BACK, TURN LEFT ONTO RYDI VALLEY ROAD AND BACK TO ALBERSVIL 102 AND BACK, TURN LEFT ONTO MAIN H/	VALE ROAD, TURN LEFT INTO BOBBY LOCK, TURN RIGHT INTO TEDDER ROAD AND BACK, VTO BOBBY LOCK, TURN, RIGHT ONTO LINKS ROAD, TURN RIGHT ONTO ROOSEVELDT ROAD, UGH ERASMUS ROAD, TURN RIGHT ONTO MARINE DRIVE, PROCEED TO RôzO THROUGH TO TO BAZLEY STREET, TURN LEFT ONTO REYNOLD STREET, TURN LEFT ONTO DENNIS ER STREET, TURN RIGHT ONTO ESCOMBE STREET, TURN LEFT ONTO REYNOLD, TURN L ER STREET, TURN LEFT ONTO ESCOMBE STREET, TURN LEFT ONTO REYNOLD, TURN L ER ROAD, TURN LEFT ONTO UMZIMKHULU SUGAR MILL ROAD PROCEED TO MARBURG, TURN ARDING ROAD OR PROCEED TO R102 AND BACK TO PORT SHEPSTONE.		
	STOPPING POIN				
	UP AND DROPP HOSPITAL MARI STATION, VILLA EZINYONINI, IVL SERVICE STATI PAY, PORT SHE SHEPSTONE HI SHEPSTONE PF	ING OFF PASSENGERS IN THE FOLLOWIN GATE SPORT SCHOOL, MARGATE PRE-PF GE OF HAPPINESS, CHECKERS, PICK N P JNGU, IKOMITI ST MICHAEL'S SURF BAY, i ON, PORT SHEPSTONE / ESAVIDI TECHNI PSTONE PROVINCIAL HOSPITAL, PORT S GH SCHOOL, PORT SHEPSTONE JUNIOR RIMARY SCHOOL, PORT SHEPSTONE SEC OL, R.A ENGAR PRIMARY SCHOOL, MERL	GEDLENI, EMQOLOMBENI, ESIKHALENI, THEMBALIHLE AND KWAXABA TO MARGATE, PICKING IG AREA: MARGATE EXTENSION 3&7, EZINSIMBI/ LUSTRE PLATING, MARGATE PRIVATE RIMARY SCHOOL, MARGATE PRIMARY SCHOOL, SOUTH COAST ACADEMY, MARGATE POLICE AY, SHOPRITE CHECKERS, KWAMALANDELA, KWAGXAGXA, ENKONGWENI, MANABA, SHELLY BEACH, MYOLA BEACH TERMINUS, OLD MAC DONALD, DRIVE-IN, DAWN VIEW, NASH CAL COLLEGE, OGWINI REGIONAL OFFICE, OSLO BEACH, ZEBRA/MBANGO VALLEY, PICK 'N HEPSTONE POST OFFICE, SHOPRITE CHECKERS IN PORT SHEPSTONE TOWN, PORT PRIMARY SCHOOL, JAIHINDU PRIMARY SCHOLL, MARBURG SECONDARY SCHOOL, DRAT ONDARY SCHOOL, JAIHINDU PRIMARY SCHOLL, MARBURG SECONDARY SCHOOL, MARBURG EWOOD SECONDARY SCHOOL, MERLEWOOD PRIMARY SCHOOL AND SUID-NATAL PRIMERE		
12.6	2206EX2206EZ0	0056417 - GAMALAKHE VIA MARGATE VIA	IVUNGU/ST MICHAEL/SHELLY BEACH/IZOTSHA ROUTE DESCRIPTION:		
	ESKOM, SHELLY TO WARSTKI DF LOCK AND BACI ASSOCIATION'S QIMAABOUT, ES HAPPINESS, MA	Y BEACH AND BACK STILL USING MARINE RIVE ONTO ROOSEVELDT STREET PICKIN K, USING THE SAME ROUTE AS MENTION TAXIS PICK UP AND DROP OFF PASSEN( SIGEDLENI, KWAXABA, ST MICHAELS, SHE KIGATE PRIVATE HOSPITAL, MARGATE SI VI, LUSTRE PLATING OR VIA ZOTSHA USII VI, LUSTRE PLATING OR VIA ZOTSHA USII	ITO LAMALIA STRAIGHT TO ST MICHAEL'S, TURN LEFT ONTO MARINE DRIVE, PAST SURF BAY, DRIVE, TURN LEFT INTO MARGATE TOWN, TURN RIGHT ONTO ERASMUS ROAD, PROCEED G UP AND DROPPING OF PASSENGERS, PROCEED ONTO TEDDER STREET, ACROSS BOBBY ED - ABOVE BACK TO GAMALAKHE TOWNSHIP.STOPPING POINTS: MARGATE - GAMALKHE 3ERS FROM GAMALAKHE TOWNSHIP, INKULU, THEMBALIHLE, EMQOLOMBENI, ENSAMUWINI, ILLY BEACH, IVUNGU EZINYONINI, MANABA, ENKONGWENI, MARGATEIN TOWN, VILLAGE OF PORT SCHOOL, MARGATE PRE-PRIMARY, MARGATE PRIMARY, SOUTH COAST ACADEMY, NG BUSHYVALE ROAD ZOTSHA, TURN RIGHT ONTO R39, IE SHELLY BEACH, JOIN MARINE		
12.7	KZPRERC27249	3/1 - 1.4 GAMALAKHE TO MARGATE			
	ALTERNATE RO	UTE 2			
	FORWARD JOU	RNEY			
	ALONG D202, TI 5 / VIENNA DR. I UVONGO — TUI OFF EN ROUTE SEASLOPES RD TURN LEFT INTO INTO AND ALOPES RD TURN LEFT INTO COLLING MAD AND ALONG MA ALONG TEDDEF DROP OFF NEX PUBLIC LIBRAR NORTH DR — 2 —82 AND BAC	JRN LEFT INTO AND ALONG HILLSIDE CR 30ND AVE / TURN RIGHT INTO AND ALON NR IGHT INTO AND ALONG WADEBRIDG RETURN TO UVONGO DR TURN RIGHT IN , TURN LEFT INTO AND ALONG BAUHANI/ O AND ALONG AZALEA ST 9, 93, TURN LEF IG WINGATE AVE, TURN LEFT INTO AND ALONG RA 184 44, TURN LEFT INTO AND ALONG ROOSS 89 — 1, TURN RIGHT INTO AND ALONG ROOSS 89 — 1, TURN RIGHT INTO AND ALONG ROOSS 80 — 1, TURN RIGHT INTO AND ALONG ROOSS 100 LEFT INTO AND ALONG ROOSS 80 — 1, TURN RIGHT INTO AND ALONG ROOSS 80 — 1, TURN RIGHT INTO AND ALONG ROOSS 7, TURN RIGHT INTO AND ALONG NORTH 1 TO MARGATE PRIVATE HOSPITAL TURN Y, TURN RIGHT INTO AND ALONG NORTH ICK UP AND DROP OFF NEXT TO VILLAGE K, TURN LEFT INTO AND ALONG NORTH I ALONG WARTSKI DR— PICK UP AND DRO RANK.	ROUTE AS PER 1.4 ABOVE UP TO R620 AT ST MICHAEL'S — ON — SEA, TURN RIGHT INTO AND ESC., NOLANGENI RD 5 — 84, FAIRWAY 1— 17 TO VENICE OR / BERON DR / GRINDEWALD DR G MARINE DR, TURN RIGHT INTO AND ALONG OSTEN DR 28, 32 – PICK UP AND DROP OFF AT E RD, TURN LEFT INTO AND ALONG PIONEER RD /UVONGO DR / D687 — PICK UP AND DROP TO AND ALONG R620 PICK UP AND DROP OFF ALONG R620 — TURN RIGHT INTO AND ALONG A AVE 45, TURN RIGHT ONTO FIR AVE 10, TURN LEFT INTO AND ALONG BAUHANIA AVE 15, TI NTO AND ALONG FLAMBOYANT AVE — PICK UP AND DROP OFF EN ROUTE TURN LEFT LONG ALEXANDER AVE PICK UP AND DROP OFF EN ROUTE — PROCEED INTO AND ALONG FIL YELY RD 36 —42 PICK UP AND DROP OFF EN ROUTE — URN RIGHT INTO AND ALONG GILLY RD 36 —42 PICK UP AND DROP OFF EN ROUTE — TURN RIGHT INTO AND ALONG AWENSKI DR, TURN LEFT INTO AND ALONG VAN NIEKERK ST, TURN RIGHT INTO AND ALONG AVENSKI DR, TURN LEFT INTO AND ALONG AVENSKI DR TO AND ALONG AVE 2 = 26, TURN LEFT INTO AND ALONG AVE 2. — 28 PICKUP AND DROP OFF NEXT OT MARGATE DR 26, TURN LEFT INTO AND ALONG SVEN TURD AND ALONG WARTSKI DR — PICK UP AND ILEFT INTO AND ALONG MUNROE AVE 2 — 28 PICKUP AND DROP OFF NEXT OT MARGATE DR 26, TURN LEFT INTO AND ALONG STURTGUESES DR, TURN LEFT INTO AND ALONG CP HAPPINESS — OR TURN RIGHT INTO AND ALONG REXING AND ALONG AVAND ALONG VARTSKI DR — PICK UP AND DR 27 -2, PROCEED TO URUR RIGHT INTO AND ALONG REXINDS, TO AND ALONG SOF HAPPINESS — OR TURN RIGHT INTO AND ALONG REXIND AND ALONG VALLEY RD, TURN DR 27 -2, PROCEED TO SEAVIEW RD 67 - 24, TURN RIGHT INTO AND ALONG VALLEY RD, TURN PO FF NEXT TO SHOPRITE — TURN RIGHT INTO AND ALONG R620, TURN LEFT INTO		
		= MALAKHE TOWNSHIP GENERALLY ALON(			
12.8		33 - 1.5 GAMALAKHE TO SOUTH COAST M			
	FORWARD ROU	TE			
	ROAD, AT THE T ALONG P200, TU PICK UP AND DI	RAFFIC CIRCLE, YIELD LEFT, PROCEED I JRN RIGHT INTO AND ALONG P55, PROCE ROP OFF NEXT TO SOUTH COAST TOYOT	T INTO AND ALONG RAY NKONYENI ROAD, PROCEED INTO AND ALONG RAY NKONYENI NTO AND ALONG D2125 WHICH BECOMES P482, PROCEED WITH P482, TURN LEFT INTO AND ED WITH P55, TURN RIGHT ONTO ROUND ABOUT, TURN LEFT TO SOUTH COAST TOYOTA — A — RETURN AND TURN LEFT ONTO ROUND — ABOUT, TURN RIGHT INTO AND ALONG P55, OP OFF ZONE — PICK UP AND DROP OFF AT SOUTH COAST MALL.		
	RETURN JOURN				
12.9		MALAKHE TOWNSHIP GENERALLY ALON 82 - 1.6 GAMALAKHE TO SHELLY BEACH	G THE FORWARD ROUTE IN REVERSE.		
	FORWARD JOU				
	FROM APPROVI AT TRAFFIC, CIF ALONG R620 — ZONE.	ED TAXI RANK IN GAMALAKHE TOWNSHIF RCLE YIELD LEFT, PROCEED TO D2125 W PICK UP AND DROP OFF NEXT TO ST MIC	?, TURN LEFT INTO AND ALONG RAY NKONYENI ROAD PROCEED WITH RAY NKONYENI ROAD, HICH BECOMES P482, PROCEED WITH P482, CROSS P200 ONTO D202, TURN LEFT INTO AND 'HAEL'S — ON — SEA, ABRIE SPIES, ESKOM AND AT SHELLY BEACH PICK UP AND DROP OFF		
	RETURN JOURN				
	RETURN TO GA	MALAKHE TOWNSHIP GENERALLY FOLLC	WING THE FORWARD ROUTE IN REVERSE.		

		<b>transport</b> Department: Transport Province of KwaZulu-Natal	GAZETTE LGKZNG10-2023-JUN REGION: ALL
12.10	KZPRERC274063	31 - 1.7 GAMALAKHE TO EXT 3, 7 & 8	
	FORWARD JOUF	RNEY	
	TRAFFIC CIRCLE PROCEED WITH LEFT INTO AND AVE, TURN LEFT FLAMBOYANT A	EYIELD LEFT, PROCEED INTO AND ALONG P200, TURN LEFT INTO AND ALONG BOBE ALONG WARTSKI DR / ROOSEVELDT ST — INTO AND ALONG ALEXANDER AVENUE, VE, AZALEA ST 9, 93, BAUHANIA AVE 15, T	INTO AND ALONG RAY NKONYENI ROAD, PROCEED WITH RAY NKONYENI ROAD, AT D2125 WHICH BECOMES P482, PROCEED WITH P482, TURN RIGHT INTO AND ALONG P200, Y LOCK, PROCEED TO SHEPSTONE AVENUE - PICK UP AND DROP OFF EN ROUTE — TURN PICK UP AND DROP OFF EN ROUTE — TURN RIGHT INTO AND ALONG TEDDER / JELLICOE TURN RIGHT INTO AND ALONG WINGATE AVENUE, TURN RIGHT INTO AND ALONG BAUHANIA AVE 10, TURN RIGHT INTO AND ALONG BAUHANIA AVE 45, UP AND DROP OFF EN ROUTE — TURN LEFT TO KWAMASINENGE / EXTENSION 8.
	RETURN ROUTE		
		MALAKHE TOWNSHIP GENERALLY ALONG	THE FORWARD ROUTE IN REVERSE.
12.11	KZPRERC274072	29 - CHARTER SERVICE	
	FROM APPROVE	D TAXI RANK IN GAMALAKHE TOWNSHIP	TO POINTS WITHIN THE PROVINCE OF KWAZULU — NATAL ONLY.
		SETTING DOWN OF PASSENGERS ALONG	THE ROUTE.
12.12		78 - 1.1 GAMALAKHE TO MARGATE	
	FORWARD ROU		
	THE TRAFFIC CI BUSHYVALE RD, ROUTE TURN LE LEFT INTO AND PROCEED WITH	RCLE YIELD LEFT, PROCEED INTO AND AI , TURN LEFT INTO AND ALONG BOBBY LO :FT INTO AND ALONG LOUIS BOTHA AVE, ALONG TEDDER AVE, TURN RIGHT INTO A WARTSKI DR PICK UP AND DROP OFF NE	TURN LEFT INTO AND ALONG RAY NKONYENI RD, PROCEED WITH RAY NKONYENI RD, AT ONG D2125 WHICH BECOMES P482, PROCEED WITH P482, TURN RIGHT INTO AND ALONG X; TURN RIGHT INTO AND ALONG TEDDER AVE AND BACK PICK UP AND DROP OFF EN 'URN RIGHT INTO AND ALONG BOBBY LOCK, TURN RIGHT INTO AND ALONG LINKS RD, TURN ND ALONG ROOSEVELDT ST, PASS SEASLOPE PICK UP AND DROP OFF AT SEASLOPE X TO MARGATE HOSPITAL AND SHOPRITE CHECKERS - TURN RIGHT INTO AND ALONG K N PAY TURN LEFT INTO MARGATE / EMOYENI TAXI RANK.
	RETURN JOURN	EY	
	RETURN TO GAM	MALAKHE TOWNSHIP GENERALLY ALONG	THE FORWARD ROUTE IN REVERSE.
12.13	KZPRERC274082	27 - 1.2 GAMALAKHE TO PORT SHEPSTON	/ SHELLY BEACH
	FORWARD ROU	TE	
	WITH R620 PICK OFF NEXT TO PO TURN LEFT INTO SHEPSTONE JUI	UP AND DROP OFF ALONG R620 TURN RI DRT SHEPSTONE HIGH SCHOOL, PORT SH 0 AND ALONG REYNOLDT ST, TURN LEFT NIOR / SENIOR PRIMARY, SUID NATAL HIG	ST MICHAEL'S USING KNOX GORE RD, TURN LEFT INTO AND ALONG MARINE DR, PROCEED SHT INTO AND ALONG R102, TURN LEFT INTO AND ALONG BAZLEY ST PICK UP AND DROP EPSTONE HOSPITAL, HIBISCUS HOSPITAL, TURN RIGHT INTO AND ALONG CONNOR ST, NTO AND ALONG DENNIS SHEPSTONE ST PICK UP AND DROP OFF NEXT TO PORT H SCHOOL RETURN AND TURN LEFT INTO AND ALONG RYDER ST PICK UP AND DROP OFF O AND ALONG ESCOMBE ST / NELSON MANDELA DR, TURN RIGHT INTO PORT SHEPSTONE
RETURN JOURNEY			
	RETURN TO GAM	MALAKHE TOWNSHIP GENERALLY ALONG	THE FORWARD ROUTE IN REVERSE.
12.14	KZPRERC274087	76 - 1.3 GAMALAKHE TO PORT SHEPSTON	
	FORWARD ROU	TE	
	EMQOLOMBENI, INTO AND ALON LEFT INTO AND	NSANGWINI, MADLALA, OKHALWENI, THA G L1025 AND BACK TO D916, AT THE TRAF	T INTO AND ALONG RAY NKONYENI RD, ( D916) PICK UP AND DROP OFF AT LNKULU, FENI, QINABOUT, MSIKABA, RETURN AND PROCEED INTO AND ALONG D916, TURN LEFT FIC CIRCLE YIELD LEFT, PROCEED INTO AND ALONG D2125, WHICH BECOMES P482, TURN ROUTE TURN RIGHT INTO AND ALONG N2, TURN LEFT INTO AND ALONG MAIN HARDING RD
	RETURN JOURN	EY	
	RETURN TO GAM	MALAKHE TOWNSHIP GENERALLY ALONG	THE FORWARD ROUTE IN REVERSE.
12.15	KZPRERC274092	25 - 1.4 GAMALAKHE TO PORT SHEPSTON	
	FORWARD ROUT	TE	
	PROCEED TO D2 ROUTE PROCEE HLANGANANI PF LEFT INTO AND . NEXT TO JAI HIN BACK PICK UP A AND ALONG DET RETURN AND TU	2125 WHICH BECOMES P482, PROCEED T. D WITH BUSHYVALE RD, TURN LEFT INTC MIMARY / MERLEWOOD PRE- PRIMARY, MA ALONG UMZIMKHULU SUGAR MILL RD (P4 ID AND PORT SHEPSTONE SECONDARY F ND DROP OFF NEXT TO PORT SHEPSTON NNIS SHEPSTONE ST - PICK UP AND DROP JRN LEFT INTO AND ALONG RYDER ST, PF	INTO AND ALONG RAY NKONYENI RD ( D916 ), AT THE TRAFFIC CIRCLE YIELD LEFT, ) LAMALIA, TURN LEFT INTO AND ALONG BUSHYVALE RD PICK UP AND DROP OFF EN AND ALONG N2 AND BACK PICK UP AND DROP OFF NEXT TO MERLEWOOD SECONDARY, RBURG SECONDARY, MABBURG PRIMARY, RA ENGAR PRIMARY, JAI HIND PRIMARY TURN 54), TURN RIGHT INTO AND ALONG PELICAN / ALBERSVILLE RD PICK UP AND DROP OFF ROCEED WITH ALBERSVILLE RD, TURN RIGHT INTO AND ALONG MBANGO VALLEY RD AND E PRIMARY - TURN RIGHT INTO AND ALONG MEMORIAL / REYNOLDT ST, TURN RIGHT INTO OFF NEXT TO PORT SHEPSTONE JUNIOR / SENIOR PRIMARY, SUID - NATAL HIGH SCHOOL – IOCEED INTO PORT SHEPSTONE TAXI RANK.
	RETURN JOURN	EY	
	RETURN TO GAM	MALAKHE TOWNSHIP GENERALLY ALONG	THE FORWARD ROUTE IN REVERSE.

		transport	GAZETTE
2		Department:	
		Transport	LGKZNG10-2023-JUN
	Addition and a south	Province of KwaZulu-Natal	REGION: ALL
12.16	KZPRERC27409	74 - 1, 5 GAMALAKHE TO MARGATE / IZOTSHA	IVUNGU /ST MICHAELS / SHELLY BEACH
	FORWARD ROU	TE	
	NSANGWINI, QIN AT MSIKABA, TU ONTO D21251 / I ALONG R620 / M ALONG R620 / M ALONG P196 PIC SHELLY BEACH INTO AND ALON CHECKERS, MA TURN RIGHT ON	ABOUT, ESIGEDLENI, KWAXABA, KWAMADLAI IRN RIGHT ONTO P55, TURN RIGHT ONTO R62/ 2482, TURN LEFT ONTO P200 PICK UP AND DR ARINE DR, OR ALTERNATIVELY FROM L2OTS X UP AND DROP OFF EN ROUTE TURN RIGHT PICK UP AND DROP OFF OPPOSITE ESKOM, S G UPLANDS / ERASMUS RD PICK UP AND DRO RGATE PRIVATE HOSPITAL - PROCEED ONTO	O AND ALONG D916 - PICK UP COMMUTERS AT LNKULU, GUGULETHU, EMQOLOMBENI, A USING D916, RETURN AND TURN LEFT INTO AND ALONG L1025 PICK UP COMMUTERS PROCEED TO MARGATE / EXT 3, 7 & 8 OR ALTERNATIVELY FROM D916 PROCEED OP OFF EN ROUTE TURN RIGHT ONTO R39 / P55 / LZOTSHA RD, TURN RIGHT INTO AND IA PROCEED WITH P200, TURN RIGHT INTO AND ALONG N2, TURN LEFT INTO AND ONTO R102, TURN LEFT ONTO R620 – PICK UP AND DROP OFF EN ROUTE PROCEED TO JRF BAY, ST MICHAEL'S, LVUNGU, MANABA TURN LEFT ONTO MARINE DR, TURN RIGHT 2 OFF OPPOSITE OLD PRICE AND PRIDE, MARGATE POLICE STATION, PICK N PAY, VARTSKI / LAWENSKI DR - TURN LEFT ONTO ROOSEVELDT / TEDDER / JELICOE AVE, E, TURN LEFT ONTO LOUIS BOTHA AVE, TURN RIGHT ONTO LAWENSKI / WARTSKI DR,
	RETURN JOURN	IEY	
	RETURN TO GAI		FORWARD ROUTE IN REVERSE USING MAINLY R620, R102, P196, P200 AND P482 /
12.17		66 - 1.1 GAMALAKHE TO PORT SHEPSTONE	
	FORWARD JOUR	RNEY	
	TRAFFIC CIRCLE TURN RIGHT IN L 1025, RETURN UP AND DROP C SKOGHEIM — TI DROP OFF NEX TURN RIGHT IN WATTLE DR, TU ALONG DEEP V/	E, YIELD LEFT, PROCEED INTO AND ALONG D2 TO AND ALONG RAY NKONYENI ROAD, TURN F AND TURN LEFT INTO AND ALONG 02125, WH OFF NEXT TO IZOTSHA PRIMARY — PROCEED URN LEFT INTO AND ALONG N2 — PICK UP AN TO HLANGANANI PRIMARY — RETURN TO NX TO AND ALONG PINE ST — PICK UP AND DROF RN LEFT INTO AND ALONG PALM DR, N2, PRO ALE RD — PICK UP AND DROP OFF NAXT TO M – PICK UP AND DROP OFF EN ROUTE — PROC	D AND ALONG RAY NKONYENI ROAD (0916 PROCEED WITH RAY NKONYENI ROAD, AT 125 OR ALTERNATIVELY, FROM APPROVED TAXI RANK IN GAMALAKHE TOWNSHP, GHT INTO AND ALONG 11025 — PICK UP AND DROP OFF EN ROUTE — PROCEED WITH CH BECOMES P482, PROCEED WITH P482, TURN LEFT INTO AND ALONG P200 — PICK VITH P200 — PICK UP AND DROP OFF ALONG P200 EG IZOTSHA, EMNQAMULEZWENI, J DROP OFF NEXT TO MERLEWOOD SECONDARY — PROCEED WITH N2 — PICK UP AND AND TURN LEFT INTO AND ALONG PALM DR. TURN LEFT INTO AND ALONG WATTLE DR, OFF NEXT TO MERLEWOOD SECONDARY — PROCEED WITH N2 — PICK UP AND AND TURN LEFT INTO AND ALONG PALM DR. TURN LEFT INTO AND ALONG WATTLE DR, OFF NEXT TO MERLEWOOD PRIMARY AND MERLEWOOD PRE-PRIMARY — RETURN TO IEED TO MARBURG — PICK UP AND DROP OFF EN ROUTE — TURN LEFT INTO AND ARBURG SECONDARY — RETURN AND TURN LEFT INTO AND ALONG N2, P196 (MAIN IEED WITH P196, TURN LEFT INTO AND ALONG SLIPWAY ST, TURN RIGHT INTO PORT
	RETURN JOURN	IEY	
	RD TURN RIGHT OFF NEXT TO HI ALONG PINE ST ALONG WATTLE ALONG P200, TU LL 025 PICK UP AND DROP OFF	INTO AND ALONG N2 — PICK UP AND DROP C LANGANANI PRIMARY — RETURN INTO AND AI — PICK UP AND DROP OFF NEXT TO MERLEW DR, PALM DR, N2, AT MARBURG TURN RIGHT JRN RIGHT INTO AND ALONG P482, PROCEED AND DROP OFF ALONG 1.41025 — RETURN AN	T INTO AND ALONG SLIPWAY ST, TURN RIGHT INTO AND ALONG P196 (MAIN HARDING FF NEXT TO MERLEWOOD SECONDARY — PROCEED WITH N2 — PICK UP AND DROP ONG N2, TURN LEFT INTO AND ALONG PALM DR, WATTLE OR, TURN RIGHT INTO AND DOD PRIMARY AND MERLEWOOD PRE — PRIMARY, RETURN AND TURN LEFT INTO AND NTO AND ALONG P200 — PICK UP AND DROP OFF ALONG P200 — PROCEED INTO AND O D2125 / RAY NKONYENI ROAD, TURN RIGHT INTO AND ALONG LL 025, PROCEED WITH D TURN RIGHT INTO AND ALONG D916, TURN LEFT INTO AND ALONG DL 089 — PICK UP O AND ALONG 9916, TURN RIGHT INTO AND ALONG DL 089 — PICK UP
12.18	KZPRERC27413	66/1 - 1.1 GAMALAKHE TO PORT SHEPSTONE	
	ALTERNATE RO	UTE 1	
	CRESTON COLL TURN RIGHT INT RETURN INTO A AND ALONG DEI SHEPSTONE ST LEFT INTO AND	EGE — PICK UP AND DROP OFF ALONG D440 TO AND ALONG RI 02, TURN LEFT INTO AND AL ND ALONG BAZLEY ST — TURN RIGHT INTO A WIS SHEPSTONE ST — PICK UP AND DROP O , TURN LEFT INTO AND ALONG VOORTREKKEF	AS PER 1.1 ABOVE UP TO SKOGHEIM, TURN RIGHT INTO AND ALONG D440 TO – TURN LEFT INTO AND ALONG MARINE DR PICK UP AND DROP OFF ALONG R620 — DNG BAZLEY ST – PICK UP AND DROP OFF NEXT TO PORT SHEPSTONE HOSPITAL — ID ALONG CONNOR ST, TURN LEFT INTO AND ALONG REYNOLDT ST, TURN LEFT INTO FF NEXT TO PORT SHEPSTONE JUNIOR / SENIOR PRIMARY — PROCEED WITH DENNIS ST — PICK UP AND DROP NEXT TO SUID — NATAL HIGH SCHOOL — RETURN AND TURN ITO AND ALONG RYDER ST — PICK UP AND DROP OFF NEXT TO SHOPRITE AND TOTAL
	RETURN JOURN	IEY	
10.15		MALAKHE TOWNSHIP GENERALLY ALONG THE	FORWARD ROUTE IN REVERSE.
12.19		66/2 - 1.1 GAMALAKHE TO PORT SHEPSTONE	
	ALTERNATE RO		
	WHITE CITY — F EN ROUTE — RE HIND AND PORT RIGHT INTO AND	PICK UP AND DROP OFF NEXT TO COVENANT ( ETURN TO WHITE CITY, CROSS P464 AND JOIN	AS PER 1.1 ABOVE UP TO MARBURG, PROCEED INTO AND ALONG P464, PROCEED TO HURCH — PROCEED INTO AND ALONG STRELITZIARD ST — PICK UP AND DROP OFF PELICAN ST, TURN RIGHT ONTO ALBERSVILLE RD — PICK UP AND DROP OFF NEXT JAI ALBERSVILLE RD, TURN LEFT INTO AND ALONG MEMORIAL / REYNOLDT ST, TURN AXI RANK
	OR		
	ALTERNATIVELY	(	
	PICK UP AND DF	ROP OFF EN ROUTE - PROCEED WITH DL 014	AS PER 1.1 ABOVE UP TO SKOGHEIM, TURN LEFT INTO AND ALONG D247, DL 014 — AND TURN RIGHT INTO AND ALONG N2 — PICK UP AND DROP OFF EN ROUTE — TURN IPWAY ST, TURN RIGHT INTO PORT SHEPSTONE TAXI RANK.
	RETURN JOURN	IEY	
	RETURN TO GAI	MALAKHE TOWNSHIP GENERALLY ALONG THE	FORWARD ROUTE IN REVERSE.

		<b>transport</b> Department: Transport	GAZETTE LGKZNG10-2023-JUN
	Salarang State	Province of KwaZulu-Natal	REGION: ALL
12.20	KZPRERC274136	66/3 - 1.1 GAMALAKHE TO PORT SHEPSTONE	
	ALTERNATE RO	UTE 3	
	TURN RIGHT INT TO SOUTH COAS LEFT INTO AND TURN LEFT IN NEXT TO RADIO	TO AND ALONG P55, TURN RIGHT ONTO ROUN ST TOYOTA — RETURN ONTO ROUND — ABO ALONG R620, TURN LEFT INTO AND ALONG U TO AND ALONG ENTERPROSE / LALA RD, TUR SUNNY SOUTH, UGU MUNICIPALITY DISASTE ELL DR, PROCEED INTO AND ALONG DENNIS	LOW ROUTE AS PER 1.1 ABOVE UP TO IZOTSHA, D ABOUT, TURN LEFT ONTO SOUTH COAST TOYOTA — PICK UP AND DROP OFF NEXT IT, TURN RIGHT INTO AND ALONG P55 — PICK UP AND DROP OFF EN ROUTE — TURN IDONI ST / HAAKON ST / SANDDUNE LN AND BACK PICK UP AND DROP OFFEN ROUTE N RIGHT INTO AND ALONG RANGE RD, LALA RD, ALESUND RD PICK UP AND DROP OFF MANAGEMENT CENTRE PROCEED WITH N2, TURN LEFT INTO AND ALONG QUARRY SHEPSTONE ST, TURN LEFT INTO AND ALONG RYDER ST, PROCEED INTO PORT
	OR		
	ALTERNATIVELY	/	
	OFF ALONG LL O N2 — PICK UP A	25 — TURN RIGHT INTO AND ALONG P55, PRO	AS PER 1.1 UP TO D916, TURN RIGHT INTO AND ALONG LL 025 — PICK UP AND DROP ICEED WITH P55 AND TURN LEFT INTO AND ALONG P200, TURN RIGHT INTO AND ALONG IND ALONG MAIN HARDING RD — PICK UP AND DROP OFF ALONG P 196, TURN LEFT STONE TAXI RANK.
	RETURN JOURN	EY	
			O GAMALAKHE TOWNSHIP GENERALLY ALONG THE FORWARD ROUTE IN REVERSE.
12.21	KZPRERC274136	66/4 - 1.1 GAMALAKHE TO PORT SHEPSTONE	
	ALTERNATE RO	UTE 4	
	AND DROP OFF AND ALONG SE/ INTO AND ALON INTO AND ALON AND ALONG MK, INTO AND ALONG MK, INTO AND ALON R102, TURN RIG PICK UP AND DF PICK UP AND DF RYDER ST INTO	ALONG R620 - TURN LEFT INTO AND ALONG L AWARD LN 57, KING HARON RD 5, R620, R102 - G ABINGDON ST — PICK UP AND DROP OFF N G OLD DURBAN RD OR MGAZI AVENUE, PROC HUHLWA RJ / MDONI RD, TURN RIGHT INTO A G COMMERCIAL RD, PROCEED AND TURN LEI HT INTO AND ALONG AIKEN ST — PICK UP AN 80P OFF ALONG P464 — PROCEED WITH P464 ROP OFF EN ROUTE TURN LEFT INTO AND ALC PORT SHEPSTONE TAXI RANK.	), PROCEED INTO AND ALONG STOTT ST, TURN LEFT INTO AND ALONG R620 — PICK UP ENA RD / HARRISON DR, TURN LEFT INTO AND ALONG UMDONI RD 7, TURN RIGHT INTO -PICK UP AND DROP OFF NEXT TO PORT SHEPSTONE COUNTRY CLUB — TURN LEFT EXT TO SPAR SUPERMARKET AND ALONG ABINGDON ST - RETURN AND TURN RIGHT EED TO PARK RD OR TURN LEFT INTO AND ALONG MICHWOOD RD, TURN RIGHT INTO VD ALONG RETHMAN DR, R102 OR FROM RETHMAN DR. PROCEED AND TURN RIGHT TT INTO AND ALONG R102 — PICK UP AND DROP OFF ALONG R102 — PROCEED WITH D DROP OFF ALONG AIKEN ST — TURN RIGHT INTO AND ALONG SHOOTER'S HILL — TURN LEFT ONTO PELICAN ST, TURN RIGHT INTO AND ALONG NELSON MANDELA DR / ING MEMORIAL / REYNOLDT ST, TURN RIGHT INTO AND ALONG NELSON MANDELA DR /
	RETURN JOURN	EY	
40.00			TOWNSHIP GENERALLY ALONG THE FORWARD ROUTE IN REVERSE.
12.22		66/5 - 1.1 GAMALAKHE TO PORT SHEPSTONE	
	PROCEED WITH P196, TURN LEF TURN LEFT INTO ALONG CRESCE	ED TAXI RANK IN GAMALAKHE TOWNSHIP, FOI P55, TURN LEFT INTO AND ALONG R61, EXIT T INTO AND ALONG PROTEA ST, CROSS P464 ) AND ALONG OCEAN VIEW TO RA ENGAR PR INT ST, CROSS P464, TURN LEFT INTO AND AL	LOW ROUTE AS PER 1.1 ABOVE UP TO IZOTSHA, TURN RIGHT INTO AND ALONG P55, 'REEWAY AT MARBURG, TURN LEFT INTO AND ALONG N2, TURN LEFT INTO AND ALONG PROCEED INTO AND ALONG DAIRY ST, TURN RIGHT INTO AND ALONG FRIESLAND DR, MARY — PICK UP AND DROP OFF EN ROUTE — RETURN AND TURN LEFT INTO AND ONG DEEP VALE RD / ANDREASON ST — PICK UP AND DROP OFF ALONG ANDREASON DT ST / P196 / MANDELA EXTENSION AND RYDER ST INTO PORT SHEPSTONE TAXI RANK.
	RETURN JOURN	EY	
		MALAKHE TOWNSHIP GENERALLY ALONG THE	FORWARD ROUTE IN REVERSE.
12.23	KZPRERC274249	93 - 1.4 GAMALAKHE TO MARGATE	
	ALTERNATE RO	UTE 1	
	FORWARD JOUR		
	TURN LEFT INTO KWAMADLALA – INTO AND ALON ALONG R620, TU TO PAVILLION A FROM APPROVE BUCKINGHAM R	) AND ALONG D916 — PICK UP AND DROP OF TURN RIGHT INTO AND ALONG A2407, A2408 G L1025 — PICK UP AND DROP OFF EN ROUT JRN LEFT INTO AND ALONG MARINE DR — TU ND MARGATE POLICE STATION — TURN LEFT ED TAXI RANK IN GAMALAKHE, FOLLOW ROUT D, TURN LEFT INTO AND ALONG MITCHELL / C	E AS PER 1.4 ABOVE UP TO D916, TURN LEFT INTO AND ALONG D1089, RETURN AND AT GUGULETHU, SANGWENI, OKHALWENI, ENSANGWINI,EMQOLOMBENI, AND A2409, A2410 AND A2413, RETURN AND PROCEED INTO AND ALONG D916, TURN LEFT PROCEED AND TURN RIGHT INTO AND ALONG P55, R620 PICK UP AND DROP OFF RN RIGHT INTO AND ALONG UPLANDS / ERASMUS ST PICK UP AND DROP OFF NEXT INTO AND ALONG R620, TURN LEFT INTO EMOVENI TAXI RANK OR ALTERNATIVELY E AS PER 1.4 ABOVE UP TO P55 (SOUTH COAST MALL), TURN RIGHT INTO AND ALONG REY / QUEEN ST, TURN RIGHT INTO AND ALONG BUGLE RD, TURN LEFT INTO AND A UP AND DROP OFF ALONG R620 PROCEED WITH R620, TURN LEFT INTO EMOYENI TAXI
	RETURN JOURN	EY	
	RETURN TO GAI	MALAKHE GENERALLY ALONG THE FORWARD	ROUTE IN REVERSE.

		<b>transport</b> Department: Transport Province of KwaZulu-Natal	GAZETTE LGKZNG10-2023-JUN REGION: ALL		
12.24	KZPRERC27424	93/2 - 1.4 GAMALAKHE TO MARGATE			
	ALTERNATE RO	UTE 3			
	FORWARD JOUR				
	LEFT INTO AND PICK UP AND DF AND ALONG BOI LEFT INTO AND	ALONG WINGATE AVE, TURN RIGHT INTO ROP OFF EN ROUTE — TURN LEFT INTO A VZAIER ST 20, TURN RIGHT INTO AND AL ALONG LOUIS BOTHA 8 TO LEONARD RD	COUTE AS PER ROUTE 1.4 ABOVE UP TO LAMALIA, TURN RIGHT INTO AND ALONG P200, TURN O AND ALONG ALEXANDER AVE, TURN RIGHT INTO AND ALONG JELLICOE / TEDDER AVE — ND ALONG PETER RD, TURN RIGHT INTO AND ALONG CHRISTOPHER RD, TURN RIGHT INTO ONG FREDERICK RD 79, 49, 26, TURN LEFT INTO AND ALONG VAN RIEBEECK ST 51, 94, TURN 53, TURN LEFT INTO AND ALONG SHEPSTONE AVE — PICK UP AND DROP OFF NEXT TO		
	AND ALONG HAI ALONG STEYNS RIGHT INTO ANI INTO AND ALON TURN LEFT INTO 29, RIDGE RD 9,	RCOURT ST, TURN LEFT INTO AND ALON RD, PROCEED TO MOURANTE RD, TURN D ALONG WARTSKI / LAWENSKI DR 63, TL G TURNBULL RD — PICK UP AND DROP ( D AND ALONG MARINE DR OR ALTERNAT	ITO AND ALONG LAWENSKI DR, TURN RIGHT INTO AND ALONG O'RELLY RD, TURN LEFT INTO G KRUGER RD, TURN LEFT INTO AND ALONG BROWN'S RD, AND BACK TURN RIGHT INTO AND RIGHT INTO AND ALONG HARCOURT ST, TURN RIGHT INTO AND ALONG O'REILLY RD, TURN IRN RIGHT INTO AND ALONG WINDSOR AVE 1 TO ELGIN PL. CARLSE CRESC, TURN RIGHT JFF EN ROUTE — CROSS R620 AND JOIN NATIONAL RD 197, 185 TO MARINE DR 197, 160, VELY TURN LEFT INTO AND ALONG HOMESTEAD RD, TURN LEFT INTO AND ALONG ASTOR LN 41LL RD 60, TURN LEFT INTO AND ALONG BRASMUS RD 5, 45, TURN LEFT INTO AND ALONG TURN LEFT INTO EMOYENI TAXI RANK.		
	RETURN ROUTE				
	RETURN TO GAI	MALAKHE GENERALLY ALONG THE FORV	/ARD ROUTE IN REVERSE.		
12.25	KZPRERC27424	93/3 - 1.4 GAMALAKHE TO MARGATE			
	ALTERNATE RO	UTE 4			
	FORWARD JOUR	RNEY			
	FROM APPROVED TAXI RANK IN GAMALAKHE, FOLLOW ROUTE AS PER ROUTE 1.4 UP TO LAMALIA, TURN RIGHT INTO AND ALONG P200, TURN RIGHT INTO AND ALONG P520, TURN RIGHT INTO AND ALONG D337, PROCEED TO MZOBE RD — PICK UP AND DROP OFF EN ROUTE — RETURN AND PROCEED JOING P520, TURN LEFT INTO AND ALONG D337, PROCEED TO MZOBE RD — PICK UP AND DROP OFF EN ROUTE — RETURN AND LOCK, TURN LEFT ONTO LINKS RD / TEDDER AVE, PROCEED AND TURN LEFT INTO AND ALONG P200, TURN RIGHT ONTO WINGATE AVE, TURN LEFT ONTO QUARRY RD — PICK UP AND DROP OFF AT EXTENSION 8 — RETURN AND TURN LEFT INTO AND ALONG SEASLOPE RD, TURN RIGHT ONTO UPLANDS / ERASMUS RD — PICK UP AND DROP OFF AT EXTENSION 8 — RETURN AND TURN LEFT INTO AND DROP OFF EN ROUTE — TURN RIGHT ONTO UPLANDS / ERASMUS RD — PICK UP AND DROP OFF AT EXTENSION 8 — RETURN AND MARGATE POLICE STATION — TURN LEFT INTO AND ALONG R620 — PICK UP AND DROP OFF NEXT TO PAVILLION AND MARGATE POLICE STATION — TURN LEFT INTO AND ALONG R620 — PICK UP AND DROP OFF NEXT TO PICK IP AND TURN LEFT INTO AND MARGATE POLICE STATION — TURN LEFT INTO AND ALONG R620 — PICK UP AND DROP OFF NEXT TO PICK UP AND TURN LEFT INTO AND MARGATE POLICE STATION — TURN LEFT INTO AND ALONG R620 — PICK UP AND DROP OFF NEXT TO PICK UP AND TURN LEFT INTO AND MARGATE POLICE STATION — TURN LEFT INTO AND ALONG R620 —				
	RETURN JOURNEY				
	RETURN TO EXT 3 & 7, KWANOSITHA AND GAMALAKHE GENERALLY ALONG THE FORWARD ROUTE IN REVERSE.				
12.26	KZPRERC2742493/4 - 1.4 GAMALAKHE TO MARGATE				
	ALTERNATE RO	ALTERNATE ROUTE 5			
	FORWARD JOUR	RNEY			
	FROM GAMALAKHE TAXI RANK, FOLLOW ROUTE AS PER 1.4 UP TO LAMALIA, TURN RIGHT ONTO AND ALONG P200, PICK UP AND DROP OFF NEXT TO LUSTRE PLATING, EZINSIMBINI, AND CHRISTIAN COLLEGE TURN LEFT INTO AND ALONG PIONEER RD / TOMLEY RD / KEMBLE RD, PROCEED TO PIONEER RD, TURN LEFT INTO AND ALONG JULIA RD, TURN RIGHT INTO AND ALONG CHARLES ADAMS RD, TURN LEFT INTO AND ALONG JOHN CRANE RD, TURN LEFT INTO AND ALONG CAPTAIN DAVIES RD, TURN RIGHT INTO AND ALONG CHARLES ADAMS RD, TURN LEFT INTO AND ALONG JOHN SETTLERS RD, RETURN TO CAPTAIN DAVIES RD, TURN RIGHT INTO AND ALONG BALSTERD RD, TURN LEFT INTO AND ALONG SETTLERS RD, RETURN TO CAPTAIN DAVIES RD, TURN RIGHT INTO AND ALONG P35 - PICK UP AND DROP OFF EN ROUTE – PROCEED TO CHIDDINGSTONE RD, RETURN TO PIONEER RD, TURN LEFT INTO AND ALONG P35 - PICK UP AND DROP OFF EN ROUTE – PROCEED AND TURN RIGHT INTO AND ALONG P200, TURN LEFT INTO AND R30 / MARINE DR. PROCEED TO MARGATE TAXI RANK.				
	RETURN JOURN	EY			
	RETURN TO GAI	MALAKHE GENERALLY ALONG THE FORV	IARD ROUTE IN REVERSE.		
12.27	KZPRERC27425	91 - 1.2 GAMALAKHE TO PORT SHEPSTON	IE		
	FORWARD JOUR	RNEY			
	ROUTE PROCEE AND ALONG QU AND DROP OFF FREEWAY AT M. TURN RIGHT INT ALONG WINGAT AND DROP OFF MIDDLE SCHOO WARTSKI DR — OFF NEXT TO M. OFF NEXT TO S. — PROCEED WI AND DROP OFF	ED TO MZOBE RD, TURN LEFT INTO AND / ARRY RD (EXTENSION 8) — PICK UP ANE EN ROUTE — RETURN AND PROCEED W ARBURG, TURN LEFT INTO AND ALONG N TO PORT SHEPSTONE TAXI RANK OR ALT E AVENUE, TURN LEFT INTO AND ALONG EN ROUTE — TURN LEFT INTO AND ALONG L — TURN LEFT INTO AND ALONG COUIS PICK UP AND DROP OFF NEXT TO SEASI ARGATE POLICE STATION AND PAVILLIO RIGHT INTO AND ALONG R820 — PICK U DUTH COAST TOYOTA — RETURN AND T H P55, TURN LEFT INTO AND ALONG R6	HT INTO AND ALONG RAY NKONYENI ROAD / S MAVUNDLA RD — PICK UP AND DROP OFF EN ALONG D337, P520, P200, TURN RIGHT INTO AND ALONG WINGATE AVENUE, TURN LEFT INTO ) DROP OFF EN ROUTE — RETURN AND TURN LEFT INTO AND ALONG QUARRY RD — PICK UP ITH QUARRY RD, TURN LEFT INTO AND ALONG SEASLOPE RD / WINGATE AVENUE / R61, EXIT 22, P196 — PICK UP AND DROP OFF ALONG P196 — TURN LEFT INTO AND ALONG SLIPWAY ST, ERNATIVELY FOLLOW ROUTE AS PER 1.2 ABOVE UP TO QUARRY RD, TURN RIGHT INTO AND ALEXANDER AVENUE, TURN RIGHT INTO AND ALONG JELLICOE / TEDDER AVENUE PICK UP NG ROOSEVELDT ST / CHRISTOPHER ST / LIONEL ST — PICK UP AND DROP OFF NEXT TO BOTHA AVENUE, TURN RIGHT INTO AND ALONG WARTSKI / LAWENSKI DR, PROCEED WITH OPE, MARGATE HOSPITAL, CHECKERS — PROCEED TO ERASMUS ST — PICK UP AND DROP N — TURN LEFT INTO AND ALONG UPLANDS RD, MARINE DR— PICK UP AND DROP OFF EN P AND DROP OFF ALONG R620 — TURN RIGHT INTO AND ALONG P55 — PICK UP AND DROP URN RIGHT INTO AND ALONG P55 — PICK UP AND DROP OFF NEXT TO SOUTH COAST MALL 20 — PICK UP AND DROP OFF ALONG R620 — TURN RIGHT INTO AND ALONG R102 — PICK UP AND DROP OFF ALONG R620 — TURN RIGHT INTO AND ALONG R102 — PICK UP AND DROP OFF ALONG R620 — TURN RIGHT INTO AND ALONG R102 — PICK UP AND ALONG AIKEN ST — PICK UP AND DROP OFF NEXT TO PS.ST OFFICE, TOTAL LSON MANDELA DR, TURN RIGHT INTO AND ALONG RYDERS TINTO PORT SHEPSTONE TAXI		

		transport	GAZETTE
200		Department:	
1		Transport	LGKZNG10-2023-JUN
	Source State	Province of KwaZulu-Natal	REGION: ALL
12.28	KZPRERC27426	39 - 1.2 PORT SHEPSTONE TO GAMALAKHE	
	RETURN JOURN	EY	
	SHELLY BEACH, SLIPWAY ST, TU PICK UP AND DP RIGHT INTO AND UP AND DROP — TURN LEFT IN POLICE STATIOU ALONG TEDDER LEFT INTO AND OR ALTERNATIV EXT 7, TURN BOR GAMALAKHE TO	ST MICHAEL'S, UVONGO, MANABA, MARGATI RN LEFT INTO AND ALONG NELSON MANDEL 80P OFF ALONG R102 — TURN LEFT INTO AND ) ALONG P55 — PICK UP AND DROP OFF NEX DFF NEXT TO SOUTH COAST MALL — TURN RI ITO AND ALONG MARINE DR, TURN RIGHT INT N, PAVILLION — PROCEED TO WARTSKI / LAW / JELLICOE AVENUE, TURN LEFT INTO AND A ALONG QUARRY RD PICK UP AND DROP OFF /ELY FROM P/SHEPSTONE T/RANK TURN RIGH BHT ONTO SEASLOPES / QUARRY RD, PICK UI PROCEED INTO AND ALONG P200, TURN RIG WNSHIP.	COMMUTERS HEADING TO OSLO BEACH, SOUTH COAST MALL, SOUTH COAST TOYOTA, ; MARGATE EXT 3, 7 & 8 KWANOSITHA AND GAMALAKHE, TURN LEFT INTO AND ALONG A DR, TURN RIGHT INTO AND ALONG AIKEN ST, TURN RIGHT INTO AND ALONG R102 — ALONG R620, PROCEED WITH R620 — PICK UP AND DROP OFF ALONG R620 — TURN IT TO SOUTH COAST TOYOTA — RETURN AND TURN RIGHT INTO AND ALONG P55 PICK GHT INTO AND ALONG R620, PROCEED WITH R620 PICK UP AND DROP OFF ALONG R620 O AND ALONG UPLANDS RD / ERASMUS ST PICK UP AND DROP OFF NEXT TO MARGATE ENSKI DR, TURN LEFT INTO AND ALONG ROOSEVELDT ST, TURN RIGHT INTO AND LONG ALEXANDER AVENUE, TURN RIGHT INTO AND ALONG WINGATE AVENUE, TURN NEXT TO EXTENSION 8 RETURN AND TURN RIGHT INTO AND ALONG WINGATE AVENUE IT ONTO MAIN HARDING RD, TURN LEFT ONTO N2, TURN RIGHT ONTO R61, EXIT R61 AT P AND DROP OFF, RETURN AND TURN RIGHT ONTO WINGATE RD, RETURN TO PORT HT INTO AND ALONG P520 / D337, PROCEED TO MZOBE AND S MAVUNDLA RD INTO
12.29	KZPRERC27427	38 - 1.3 GAMALAKHE TO PORT SHEPSTONE	
	FORWARD JOUR	RNEY	
	PROCEED TO D. AVENUE / QUAR JOIN R61, EXIT I TURN LEFT IN GAMALAKHE, F( ALONG ALEXAN AVENUETURI / WARTSKI DR DROP OFF NEXX SHOPRITE, PRIC DR TURN RIG TRADE DEPOT, ALONG P55, TUI RETURN AND TI RETURN AND TL PROCEED WITH INTO AND ALON BAZLEY ST DENNIS SHEPS WITH RYDER ST	2125 WHICH BECOMES P482, PROCEED TO LA RY RD — PICK UP AND DROP OFF AT EXTENS "REEWAY AT MARBURG, TURN LEFT INTO AND TO AND ALONG SLIPWAY RD TURN RIGHT INTO JLOW ROUTE AS PER 1.3 ABOVE UP TO QUA DER AVENUE, TURN RIGHT INTO AND ALONG INGHT INTO AND ALONG LINKS RD, TURN LE PICK UP AND DROP OFF AT SEASLOPE / MAF TO MARGATE POLICE STATION / PAVILION – JE AND PRIDE — TURN LEFT INTO AND ALONG HT INTO AND ALONG R520, PROCEED WITH R BIRD PARK, UVONGO, ST MICHAEL - ON — SE RN LEFT ONTO ROUND ABOUT, FROCEED TO JRN LEFT ONTO ROUND ABOUT, TURN RIG P55, TURN LEFT INTO AND ALONG R820 — PI G BAZLEY ST — PICK UP AND DROP OFF NEX CK UP AND DROP OFF ALONG BAZLEY ST — ONE ST. TURN LEFT INTO AND ALONG RYDE INTO PORT SHEPSTONE TAXI RANK.	O AND ALONG RAY NKONYENI ROAD, PROCEED TO TRAFFIC CIRCLE, YIELD LEFT, MALIA, TURN RIGHT INTO AND ALONG P200, TURN LEFT INTO AND ALONG WINGATE ION 8 — RETURN AND TURN LEFT INTO AND ALONG WINGATE AVENUE / SEASLOPE RD, D ALONG N2, TURN RIGHT INTO AND ALONG P196 — PICK UP AND DROP OFF EN ROUTE O PORT SHEPSTONE TAXI RANK OR ALTERNATIVELY FROM APPROVED TAXI RANK IN RRY RD, TURN RIGHT INTO AND ALONG WINGATE AVENUE, TURN LEFT INTO AND JELLICOE / TEDDER AVENUE — PICK UP AND DROP OFF ALONG JELLICOE / TEDDER FT INTO AND ALONG BOBY LOCK, LOUIS BOTHA AVENUE, TURN RIGHT INTO LAWENSKI (GATE HOSPITAL / CHECKERS — PROCEED INTO AND ALONG ERASMUS RD PICK UP AND - TURN LEFT INTO AND ALONG WINGATE AVENUE, TURN RIGHT INTO LAWENSKI (GATE HOSPITAL / CHECKERS — PROCEED INTO AND ALONG ERASMUS RD PICK UP AND - TURN LEFT INTO AND ALONG UPLANDS RD — PICK UP AND DROP OFF ALONG MARINE 620 PICK UP AND DROP OFF ALONG R620 IE CROSSROADS, SPAR SUPERMARKET, A, ABRIE SPIES, ESKOM, SHELLY BEACH, PROCEED WITH R620, TURN LEFT INTO AND SOUTH COAST TOYOTA — PICK UP AND DROP OFF NEXT TO SOUTH COAST TOYOTA — TT INTO AND ALONG GOND — PICK UP AND DROP OFF ALONG RATINE 620 PICK UP AND DROP OFF ALONG R620 IE CROSSROADS, SPAR SUPERMARKET, A, ABRIE SPIES, ESKOM, SHELLY BEACH, PROCEED WITH R620, TURN LEFT INTO AND SOUTH COAST TOYOTA — PICK UP AND DROP OFF NEXT TO SOUTH COAST TOYOTA — TT INTO AND ALONG P55 — PICK UP AND DROP OFF NEXT TO SOUTH COAST TOYOTA — TT INTO AND ALONG POFF ALONG R620 — TURN RIGHT INTO AND ALONG R102, TURN LEFT T TO PORT SHEPSTONE HOSPITAL — RETURN AND TURN LEFT INTO AND ALONG CUR HAD DROP OFF NEXT TO SHOPRITE AND TOTAL GARAGE PROCEED UNN LEFT INTO AND ALONG CONNOR / MC ARTHUR ST, TURN RIGHT INTO AND ALONG A ST— PICK UP AND DROP OFF NEXT TO SHOPRITE AND TOTAL GARAGE PROCEED
12.30	KZPRERC27427	37 - 1.3 PORT SHEPSTONE TO GAMALAKHE	
	MICHAEL'S — O THE FORWARD INTO AND ALON UP AND DROP C OFF ALONG R62 TOYOTA — RET AND ALONG R66 OFF EN ROUTE STATION, PROC INTO AND ALON AVENUE, TURN QUARRY RD, TU	ED TAXI RANK IN PORT SHEPSTONE, PICK UP N SEA, UVONGO, MANABA, MARGATE, EXTEN ROUTE IN REVERSE, OR ALTERNATIVELY TUF G DENNIS SHEPSTONE ST, TURN LEFT INTO J FF EN ROUTE TURN RIGHT INTO AND ALONG 0. — TURN RIGHT INTO AND ALONG P55 — TU URN AND TURN RIGHT ONTO P55 — PICK UP 20, PROCEED WITH R620 — PICK UP AND DRC — TURN RIGHT INTO AND ALONG UPLANDS / EED TO WARTSKI / LAWENSKI DR — PICK UP G TEDDER / JELLICOE AVENUE, TURN LEFT IN LEFT INTO AND ALONG WINGATE AVENU	COMMUTERS HEADING TO OSLO BEACH, SOUTH COAST MALI, SHELLY BEACH, ST SION 3, 7 & 8 / GAMALAKHE, TURN LEFT ONTO SLIPWAY ST, RETURN GENERALLY ALONG NL EFT INTO AND ALONG P196, TURN RIGHT INTO AND ALONG BYDER ST, TURN RIGHT IND ALONG MC ARTHUR / CONNOR ST, TURN RIGHT INTO AND ALONG BAZIEY ST — PICK R102, TURN LEFT INTO AND ALONG R620, PROCEED WITH R620 — PICK UP AND DROP RN LEFT ONTO ROUND — ABOUT-PICK UP AND DROP OFF NEXT TO SOUTH COAST IND DROP OFF NEXT TO SOUTH COAST MALL — PROCEED WITH P55, TURN RIGHT INTO O FFF ALONG R620 — TURN LEFT INTO AND ALONG MXINE DR - PICK UP AND DROP ERASMUS RD — PICK UP AND DROP OFF NEXT TO PAVILLION / MARGATE POLICE AND DROP OFF EN ROUTE TURN LEFT INTO AND ALONG MAENTE DR - PICK UP AND DROP ERASMUS RD — PICK UP AND DROP OFF NEXT TO PAVILLION / MARGATE POLICE AND DROP OFF EN ROUTE TURN LEFT INTO AND ALONG SHEPSTONE AVE, TURN RIGHT ITO AND ALONG ALEXANDER AVENUE, TURN RIGHT INTO AND ALONG WINGATE P AND DROP OFF NEXT TO EXTENSION &— RETURN AND TURN RIGHT INTO AND ALONG PL RETURN TO PORT SHEPSTONE CR PROCEED TO GAMALAKHE TOWNSHIP - TURN P482, D2125 / D916 TO GAMALAKHE TOWNSHIP.
12.31	KZPRERC27428	36 - 1.4 GAMALAKHE TO MARGATE	
	UP AND DROP O INTO AND ALON ALONG MARINE TO PAVILLION / TAXI RANK	ED TAXI RANK IN GAMALAKHE TURN RIGHT IN IFF EN ROUTE — RETURN AND LEFT INTO AN G D202, TURN RIGHT INTO AND ALONG R620, DR— PICK UP AND DROP OFF EN ROUTE — 1 MARGATE POLICE STATION — -PICK UP AND 1	TO AND ALONG RAY NKONYENI RD, L1025 — PICK D ALONG D2125, TURN LEFT INTO AND ALONG D2125, PROCEED TO P482, PROCEED PROCEED WITH R820 — PICK UP AND DROP OFF ALONG R620 —TURN LEFT INTO AND URN RIGHT INTO AND ALONG UPLANDS / ERASMUS ST PICK UP AND DROP OFF NEXT DROP OFF NEXT TO PICK N PAY - TURN LEFT INTO AND ALONG R620 INTO MARGATE
	RETURN JOURN		
	RETURN TO GAI	MALAKHE TOWNSHIP GENERALLY ALONG TH	FORWARD ROUTE IN REVERSE.

		transport	GAZETTE		
Q		Department:	LGKZNG10-2023-JUN		
		Transport	DECION: ALL		
	AUTO AUTO	Province of KwaZulu-Natal	REGION: ALL		
12.32	KZPRERC27429	34 - 1.8 GAMALAKHE TO MARGATE BY WAY OF PORT SH	IEPSTONE		
	FORWARD JOU	RNEY			
	P200 — PICK UP ONTO MARINE I P196/ MAIN HAR ONTO RYDER S BAZLEY ST - PIC PICK UP & DROU OPPOSITE ZEB/ RIGHT ONTO PE MOTORS ETC - SOUTH COAST & DROP OFF AT ENKONGWENI, RD, PROCED ( TO ALEX&ER RI COMMUTERS A AVE 10 — PICK FLAMBOYANT A TURN RIGHT ON	* & DROP OFF AT IZOTSHA, EMNQAMULEZWENI (OR AL DR TO PORT SHEPSTONE) SKOGHEIM - TURN RIGHT ON DING RD/ NELSON M&ELA DR - PICK UP & DROP OFF OT TREET, TURN RIGHT ONTO DENNIS SHEPSTONE/ MITCH CK UP & DROP OFF OPPOSITE OGWINI WATER SUPPLY, P OFF OPPOSITE BATTERY CENTRE - RETURN TO BAZL RA, UGU REGIONAL OFFICE, NASH SERVICE STATION, M S, TURN LEFT ONTO ROUND - ABOUT, PROCEED TO SO PICK UP & DROP OFF OPPOSITE SOUTH COAST TOYOT. MALL PICK UP & DROP OFF ZONE - PICK UP & DROP OFF SHELLY BEACH, OPPOSITE ESKOM, SURF BAY, ST MIC - TURN LEFT ONTO MARINE DR PICK UP & DROP OFF IN NTO WARTSKI/ LAWENSKI DR, TURN LEFT ONTO ROOS 0, TURN RIGHT ONTO WINGATE AVE/ SEASLOPE RD, TU T KWAMASINENGE SETTLEMENT - RETURN TO WINGAT UP & DROP OFF COMMUTERS EN ROUTE — TURN LEFT VE 3, WATTLE RD, FIR AVE, TURN RIGHT ONTO BAUHAM	DNTO D916, TURN LEFT ONTO D2125 WHICH BECOMES P482, TURN LEFT ONTO TERNATIVELY TURN RIGHT ONTO D440 TO CRESTON COLLEGE, TURN LEFT TIO N2 AT MARBURG - PICK UP & DROP OFF AT MARBURG - TURN LEFT ONTO PPOSITE BATES, MARBURG CLINIC, BF GARAGE, TAJ HOTEL - TURN RIGHT HELL DR, TURN LEFT ONTO ARTHUR ST/ CONNOR ST, TURN RIGHT ONTO HIBISCUS & PORT SHEPSTONE HOSPITAL, TURN LEFT ONTO COOLEY ST - EY ST, TURN RIGHT ONTO R102, TURN LEFT ONTO R620 - PICK UP & DROP OFF IAC DONALD FARM, DAWN VIEW, BEACH TERMINUS, MYOLA, DR INN - TURN UTH COAST TOYOTA, BMW, HINO, PG GLASS, SIGNL&, MIDAS, GENERAL A - RETURN TO ROUND - ABOUT, TURN RIGHT ONTO P55 - TURN LEFT ONTO F - FETURN & TURN LEFT ONTO P55, TURN RIGHT ONTO MARINE DR - PICK UP HAEL'S ON SEA, SPAR SUPERMARKET, UVONGO BIRD PARK, MANABA, MARGATE TOWN TURN RIGHT ONTO UPL&S RD, TURN RIGHT ONTO TOR ERASMUS EVELDT ST, TURN RIGHT ONTO JELLICOE/ TEDDER ST, PROCEED STRAIGHT RN LEFT ONTO FXTE AVE ONTO BAUHANIA AVE 45, TURN LEFT ONTO FIR ONTO BAUHANIA AVE 15, TURN LEFT ONTO AZALEA ST 9, 93, LEFT ONTO FIR ONTO BAUHANIA AVE 15, TURN LEFT ONTO AZALEA ST 9, 93, LEFT ONTO I/C CHRISTOPHER ST/ PAUL RD/ ARTHUR ST/ LIONEL ST OR VAN RIEBEEK RD. T/ C CHRISTOPHER ST/ PAUL RD/ ARTHUR ST/ LIONEL ST OR VAN RIEBEEK RD. T/ C CHRISTOPHER ST/ PAUL RD/ ARTHUR ST/ LIONEL ST OR VAN RIEBEEK RD. T/ C CHRISTOPHER ST/ PAUL RD/ ARTHUR ST/ LIONEL ST OR VAN RIEBEEK RD. T/ C ONTO LOUIS BOTHA AV		
12.33	KZPRERC27429	83 - 1.8 MARGATE BY WAY OF PORT SHEPSTONE TO GA	MALAKHE		
	RETURN JOURN	IEY			
	FROM MARGAT	E TAXI RANK RETURN TO PORT SHEPSTONE / GAMALAH	KHE GENERALLY ALONG THE FORWARD ROUTE IN REVERSE.		
12.34	KZPRERC27430	32 - 1.6 GAMALAKHE TO PORT SHEPSTONE			
	FORWARD JOURNEY				
	FROM MARGAT RIGHT ONTO UF WARTSKI DRIVE AVE, TURN LEFT LEFT INTO & AL QUARRY RD, TL AVE TURN RIGH DRO TURN RIGHT DROP NEXT TO CONNOR ST, TL SHEPSTONE JU TURN LEFT INTO	E, MARGATE - GAMALAKHE TÁXI ASSOCIATION'S TAXIS, PL&S / ERASMUS RD - PICK UP COMMUTERS OPPOSITE E - PICK UP & DROP OFF NEXT TO PICK N PAY, - TURN LI T INTO & ALONG ALEX&ER AVE - PICK UP & DROP OFF E ONG QUARRY RD, PROCEED TO EXT 8 PICKUP & DROP JRN RIGHT INTO & ALONG WINGATE AVE, TURN LEFT IN TI INTO & ALONG LOUIS BOTHA AVE, TURN RIGHT INTO 8 AVE, TURN RIGHT INTO & ALONG ROOSEVELDT ST, PF ARGATE HOSPITAL, SHOPRITE, PROCEED TO ERASMUS I INTO & ALONG R620 - PICK UP & DROP OFF ALONG R6 PORT SHEPSTONE HIGH SCHOOL, PORT SHEPSTONE / IRN LEFT INTO & ALONG RY / SUID NATAL HIGH SCHOOL NICO / SENIOR PRIMARY / SUID NATAL HIGH SCHOOL D & ALONG RSCOMBE ST / NELSON M&ELA DR, TURN RI	TAXIS PROCEED TO MARGATE USING ANY APPROVED ROUTE TO MARGATE & PICK UP PASSENGERS FROM MARGATE TOWN USING MARINE DR, TURN PRICE & PRIDE, SHOPRITE, MARGATE POLICE STATION, PROCEED TO EFT ONTO ROOSEVELDT ST, TURN RIGHT INTO & ALONG TEDDER'S LLICOE EN ROUTE - TURN RIGHT INTO & ALONG SEASLOPES / WINGATE AVE, TURN OFF BEYOND / AT OR NEAR THE TESTING GROUND, RETURN STILL USING TO & ALONG ALEXXER AVE, TURN RIGHT INTO & ALONG DELLICOE / TEDDER & ALONG BOBBY LOCK, TURN RIGHT NOTO LINKS RD, TURN LEFT INTO & COCEED INTO & ALONG UPLAS RD TURN LEFT INTO & ALONG MARINE 20 TURN RIGHT ONTO R102, TURN LEFT INTO & ALONG MARINE 20 TURN RIGHT ONTO R102, TURN LEFT INTO & ALONG MARINE 20 TURN RIGHT ONTO R102, TURN LEFT INTO & ALONG MARINE 20 ALONG DENNIS SHEPSTONE ST. PICK UP & DROP OFF OPPOSITE PORT ETURN TO DENNIS SHEPSTONE ST, TURN LEFT INTO & ALONG RYDER ST, GHT INTO PORT SHEPSTONE TAXI RANK.		
12.35		81 - 1.6 PORT SHEPSTONE TO GAMALAKHE			
	RETURN JOURN				
	EXTENSION 3 & ST. TURN LEFT LEFT INTO & AL RIGHT INTO & A ROBOT PROCEL UPL&S RD PICK UP & DROP OFF AVE / SEASLOP REVERSE OR P	7 & / OR GAMALAKHE TOWNSHIP, TÜRN LEFT INTO & AI INTO & ALONG DENNIS SHEPSTONE ST, TURN RIGHT IN ONG BAZLEY ST PICK UP & DROP OFF OPPOSITE HIBIS LONG R102, TURN LEFT INTO & ALONG R620 / MARINE I LONG SEASLOPES RD, TURN RIGHT INTO & ALONG QU/ ED WITH R620 TO MARGATE TOWN / MARGATE EXT 3, 7 UP & DROP OFF NEXT TO MARGATE POLICE STATION - E NOUTE TURN RIGHT INTO & ALONG TEDDER AVE, 1 ES RD TURN LEFT INTO & ALONG QUARY RD PICK UP & ALONG QUARY RD PICK UP &	ERS HEADING TO OSLO BEACH, SHELLY BEACH, LVUNGU, MANABA, MARGATE, LONG ESCOMBE ST/ NELSON M&ELA DR, TURN RIGHT INTO & ALONG RYDER ITO & ALONG REYNOLDT ST, TURN RIGHT INTO & ALONG CONNOR ST, TURN CUS / PORT SHEPSTONE HOSPITAL / PORT SHEPSTONE HIGH SCHOOL TURN DR PICK UP & DROP OFF EN - ROUTE - AT THE 1ST MANABA ROBOT, TURN ARY RD TO EXTENSION & LOCATION OR ALTERNATIVELY FROM 1ST MANABA & 8 - TURN LEFT INTO & ALONG MARINE DR, TURN RIGHT INTO & ALONG PROCEED TO WARTSKI DR, TURN LEFT INTO & ALONG ROOSEVELDT ST PICK TURN LEFT INTO & ALOCATION RETURN RIGHT INTO & ALONG WINGATE DROP OFF AT EXTENSION 8 LOCATION RETURN & TURN FORWARD ROUTE IN ONG BUSHYVALE RD / P200, TURN LEFT INTO & ALONG P482, PROCEED TO		

3	Department: Transport		GAZETTE LGKZNG10-2023-JUN		
4	Province of KwaZulu-Natal		REGION: ALL		
1)	Application Number: APP0156667	2)	Gazette Number: LGKZNG10-2023-JUN		
3)	Applicant: NB NTOMBELA ID NO. 7007170325086 Association: MAHLABATHINI-ULUNDI TRANS. ASSOCIATION	4)	Applicant Address: P O BOX 7542 MELMOTH 3835		
5)	Existing Licence Holder: NOT APPLICABLE ID NO. NOT APPLICABLE	6)	Existing Licence Holder Address: NOT APPLICABLE		
7)	Type of application: NEW OPERATING LICENCE	8)	Operating Licence Number: NOTAVAILABLE		
9)	Vehicle Type: MINIBUS	10)	1 X 13 (SEATED) + 0 (STANDING)		
11)	Region: ZULULAND				
12.1	2206YH11008Z10051912 - ULUNDI TO JOHANNESBURG				
	FROM ULUNDI PLAZA TAXI RANK JOIN PRINCESS MAGOGO ROAD AND J PASSING VOLKRUST AND JOIN N3 NORTH AND TURN LEFT INTO VOSLO EAST TURNING INTO RISSIK STREET PROCEED AND TURN RIGHT INTO TAXI RANK, OFF-LOAD AND LOAD. RETURN TO ULUNDI PLAZA TAXI RAN	ORUS TAXI	RANK, OFFLOAD AND REJOIN N3 NORTH. JOIN M1 NORTH INTO M2 S STREET AND TURN LEFT INTO WANDERERS STREET, PARK CITY		
12.2	2206YH21004R10051909 - ULUNDI TO DURBAN				
	FROM ULUNDI PLAZA TAXI RANK JOIN PRINCESS MAGOGO ROAD AND J STRAIGHT INTO N3. PROCEED ALONG N3 UNTIL DURBAN, TURN LEFT IN TURN RIGHT INTO OSBORNE TAXI RANK (DURBAN STATION) OFF-LOAD ARGYLE STREET (M4) NORTH COAST, TURN LEFT INTO UMHLANGA RIDU BALLITO JUNCTION. RETURN TO ULUNDI PLAZA TAXI RANK USING THE S	TO ALICE S AND LOAD, GE INTO N2	STREET AND OFF-LOAD, TURN RIGHT UMNGENI ROAD (R102) AND PROCEED WITH STAMFORT HILL ROAD AND TURN RIGHT INTO NORTH OR PROCEED WITH M4 NORTH AND JOIN N2 NORTH AT		
12.3	2206YH2206Y410051906 - ULUNDI TO MELMOTH				
	FROM ULUNDI PLAZA TAXI RANK JOIN PRINCESS MAGOGO ROAD AND F MELMOTH, TURN LEFT INTO VICTORIA STREET INTO MELMOTH TAXI RA				
12.4	2206YH2206YH00051915 - ULUNDI TO NQUTHU VIA BABANANGO				
	FROM ULUNDI PLAZA TAXI RANK JOIN PRINCESS MAGOGO ROAD AND J TAXI RANK. PROCEED ALONG R68 TO NQUTHU TAXI RANK, OFF-LOAD A ROUTE.	oin R66 SC Nd Load.	OUTH AND JOIN R68 TO BABANANGO, OFF-LOAD AT BABANANGO RETURN BACK TO ULUNDI PLAZA TAXI RANK USING THE SAME		
12.5	2206YH22076I10051908 - ULUNDI TO NONGOMA				
	FROM ULUNDI PLAZA TAXI RANK JOIN PRINCESS MAGOGO ROAD AND F TO NONGOMA, OFF-LOAD AND LOAD. RETURN TO ULUNDI PLAZA TAXI F	ROCEED T	O KIND DINIZULU HIGHWAY, TURN RIGHT INTO R66 AND PROCEED G THE SAME ROUTE.		
12.6	2206YH2207EP10051913 - ULUNDI TO NKANDLA				
	FROM ULUNDI PLAZA TAXI RANK JOIN PRINCESS MAGOGO ROAD AND J PROCEED TO NKANDLA TAXI RANK, OFF-LOAD AND LOAD. RETURN TO				
12.7	2206YH2207J510051907 - ULUNDI TO VRYHEID				
	FROM ULUNDI PLAZA TAXI RANK JOIN PRINCESS MAGOGO ROAD AND F PROCEED ALONG THE ROAD INTO VRYHEID AND JOIN CHURCH STREET STRETCH CRESCENT STREET DIRECT TO THE RAILWAY STATION TAXI F	INTO VRY	HEID PLAZA TAXI RANK, OFF-LOAD AND LOAD. PROCEED TO		
12.8	2206YH2207XJ10051905 - ULUNDI TO EMPANGENI				
	FROM ULUNDI PLAZA TAXI RANK JOIN PRINCESS MAGOGO ROAD AND F BIYELA STREET TO OK TAXI RANK, OFFLOADING AND LOADING , REJOIN PLAZA TAXI RANK USING THE SAME ROUTE.				
12.9	2206YH2209QU10051910 - ULUNDI TO MANDINI				
	FROM ULUNDI PLAZA TAXI RANK JOIN PRINCESS MAGOGO ROAD AND J GINGINDLOVU, TURN RIGHT INTO MANDINI ROAD AND PROCEED TO MA				

		<b>transport</b> Department: Transport Province of KwaZulu-Natal		GAZETTE LGKZNG10-2023-JUN REGION: ALL		
1)	Application Nur	nber: APP0156690	2)	Gazette Number: LGKZNG10-2023-JUN		
3)	Applicant: SV Z ID NO. 82060958	WANE	2) 4)	Applicant Address: 55 MINITOWN HAMMARSDALE 3700		
5)	Existing Licence ID NO. 54011654	e Holder: ZF ZWANE 488086	6)	Existing Licence Holder Address: B875 UNIT 2 EXT MPUMALANGA T/SHIP HAMMARSDALE		
7)	Type of applicat	tion: DECEASED TRANSFER AND NEW OPERATING	8)	3700 Operating Licence Number: LGKZN1503000604		
9) 11)	Vehicle Type: M Region: DURBA		10)	1 X 9-16 (SEATED) + 0 (STANDING)		
12.1	22068T2100H300	0050934 - MOPHELA TO RICHMOND				
	ROAD, TURN LE		LLY STR	CHMOND, TURN RIGHT TO R56 RICHMOND AND IXOPO MAIN IEET, RIGHT INTO NELSON STREET TO APPROVED TAXI RANK IN JRN.		
		NE STREET, RIGHT INTO R56 RICHMOND AND IXOPO MAIN R		N STREET), INTO NELSON STREET, INTO CHILLY STREET, LEFT TO P24, PROCEED TO APPROVED TAXI RANK IN ESTON (P21),		
12.2	22068T2100H300	0050936 - MOPHELA TO PIETERMARITZBURG.				
	FROM MOPHELA	A TO APPROVED TAXI RANK IN BERG STREET RANK NO. 2 -	BELOW	RETIEF STREET.		
	P430, INTO P385 PASSENGERS), CHURCH STREE	5, WHICH BECOMES UITKOMST STREET, CROSS OVER TO V. BACK ONTO R103 TOWARDS UMLAAS ROAD, TURN RIGHT II	AN DE P NTO R60 TREET,	F MEYIWA ROAD AND SANKOTSHE AND MOPHELA ROAD, INTO LANK SQUARE (PICK UP PASSENGERS ONLY, NO OFF LOADING 13, TOWARDS UMLAAS ROAD AND JOIN N3, TURN LEFT INTO TURN LEFT INTO PIETERMARITZ STREET, TURN RIGHT INTO PINE EF AND BERG STREET, DIRECT AND RETURN.		
	FROM APPROVE	ED TAXI RANK IN BERG STREET (RANK NO.2) TO APPROVED	TAXI R	ANK IN MOPHELA.		
	FROM BERG STREET RANK (NO. 2), RIGHT INTO EAST STREET, WHICH BECOMES ECHO ROAD, INTO AND ALONG ORTHMANN ROAD, INTO AND ALON N3, INTO P385 AND INTO P430 AND PROCEED TO APPROVED TAXI RANK IN MOPHELA (AT THE CORNER OF MEYIWA ROAD AND SANKONTSHE AND MOPHELA ROAD), DIRECT AND RETURN.					
12.3	22068T22068T00	0050938 - ESTON TO MID ILLOVO.				
		ED TAXI RANK IN ESTON (P21), TURN INTO R603, MID ILLOVC I STORE, DIRECT AND RETURN	), PROC	EED TO TAXI RANK AT SPAR, PASS ISMONT JABULA STORE AND		
	FROM APPROVED TAXI RANK IN MID ILLOVO, INTO R603, PROCEED TOWARDS APPROVED TAXI RANK IN ESTON (P21), DIRECT AND RETURN					
12.4	22068T2209WC1 INBOUND.	0050935 - ESTON TAXI RANK (P21) TO ISIPINGO				
		ED TAXI RANK AT ESTON (P21) INTO UMBUMBULU ROAD (R6	00) TUE			
				POSITE ISIPINGO RAILWAY STATION, DIRECT AND RETURN		
	OUTBOUND.					
		ED TAXI RANK IN ISIPINGO (OPPOSITE ISIPINGO RAILWAY S` UMBULU ROAD (R603) AND PROCEED TO APPROVED TAXI F		, TURN RIGHT INTO ISIPINGO INTERSECTION AND PROCEED ESTON (P21), DIRECT AND RETURN.		
12.5	220B58220B5900	0165789 - ESTON TAXI RANK TO CAMPERDOWN				
	INGOMANKULU, TO CAMPERDO	KILLARNEY AND THEN TURN RIGHT TO D103 OLD MAIN RO WN TAXI RANK, DROP OFF AND PICK UP PASSENGERS TO E	AD TO C	T R603, PICK UP PASSENGERS AT 1 THALA TREVERTON FARM, AMPERDOWN CROSS OVER TO VANDER PLAK SQUARE PROCEED AXI RANK.		
12.6	22065H2206LS00165791 - MOPHELA TO DURBAN FROM APPROVED TAXI RANK AT MOPHELA TURN LEFT TO MR430 MAIN ROAD, TURN RIGHT TO HAMMARSDALE MAIN ROAD (M50N) PASS HAMMARSDALE INDUSTRIAL AREA PROCEED AND TURN RIGHT TO N3 STRAIGHT TO DURBAN, DROP PASSENGERS AT BRICKFIELD, PROCEED TO TOLLGATE INTO TOLLGATE ROAD. AFTER TOLLGATE ROAD AT THE BUS STOP, DROP PASSENGERS THEN TURN RIGHT TO CENTENARY ROAD DROP PASSENGERS AT BEREA ROAD (STATION) THEN TURN TO SYDNEY ROAD, TURN LEFT TO WEST STRAAT TO THEATRE LANK (STAND NO 137) MOPHELA TAXI RANK OFF AND LOAD PASSENGERS.					
12.7	22065H2206RK0	0165794 - MOPHELA TO PINETOWN				
	GEORGEDALE F	ED TAXI RANK AT MOPHELA TURN LEFT TO MR430 MAIN RO. RIGHT TO N3 TO DURBAN, TURN LEFT TO M13 OFF RAMP TO SERS AT THE BUS STOP OPPOSITE MIDAS (NORTHLANE BUI	PINETO	WN TURN LEFT TO OLD MAIN ROAD, CROSS THE ROBOT THEN		
12.8	220B582206RK0	0165797 - ESTON TO PINETOWN				
	HAMMERSDALE TO M13 OLD MA		OUSTRIA	MR430 PASS MOPHELA, SANKONTSHE, TURN RIGHT TO IL AREA, STRAIGHT TO N3, TURN RIGHT TO DURBAN, TURN LEFT AT THE BUS STOP OPPOSITE MIDAS AT (NORTHLANE BUILDING)		

		transport	GAZETTE
9		Department:	LGKZNG10-2023-JUN
4		Transport Province of KwaZulu-Natal	REGION: ALL
12.9	220B582206LS0	0165804 - ESTON TO DURBAN	
	HAMMERSDALI CROSS TILL GA STREET, THEN	E (M50N) INDUSTRIAL AREA STRAIGHT TO N3 DRIVE TO OFF LC TE ROAD AND DROP PASSENGERSK, THEN TURN LEFT TO SY	T TO MR430 PASS MOPHELA, SANKONTSHE, GEORGEDALE AND JADING AT BRICKFIELD BUS STOP, PROCEED TO TOLL GATE AND THEN DNEY ROAD, TURN LEFT TO WEST STREET, TURN LEFT TO BROOK RANK OFF LOAD AND LOAD PASSENGERS, THEN TURN BACK AND JOIN RANK.
12.10	220B5822068T1	0165806 - ESTON TO PIETERMARITZBURG	
	VANDER PLAN ROAD AND JOII (EMATSHENI) F	SQUARE PROCEED TO CAMPERDOWN TAXI RANK PICK UP A	RIGHT TO D103 OLD MAIN ROAD CAMPERDOWN, CROSS OVER TO ND DROP OFF PASSENGERS, BACK ONTO R103 TOWARDS UMLAAS D R33 TURN RIGHT INTO EAST STREET, RETIEF AND BERG STREET XI RANK IN MOPHELA.
12.11	2100H322068T0	0050937 - ESTON RANK (P21) TO MOPHELA.	
	OUTBOUND: FF TAXI RANK (P4		(D72) MOPHELA ROAD, VIA NJOBOKAZI DRIVE, PROCEED TO MOPHELA
	ALTERNATIVE	Y, TURN RIGHT TO MEYIWA ROAD TO MCOYI AT MPUMALANG	A TAXI RANK, DIRECT AND RETURN.
	INBOUND: FRO	M APPROVED TAXI RANK IN MOPHELA (430), INTO MOPHELA F	ROAD VIA NJOBOKAZI, INTO P489, PROCEED TOWARDS TAXI RANK AT

	transport         Department:         Transport         Province of KwaZulu-Natal		GAZETTE LGKZNG10-2023-JUN REGION: ALL	
1)	Application Number: APP0156744	2)	Gazette Number: LGKZNG10-2023-JUN	
3)	Applicant: KA ZULU ID NO. 5110260567088 Association: VRYHEID TAXI ASSOCIATION	4)	Applicant Address: P O BOX 2119 VRYHEID	
5)	Existing Licence Holder: NOT APPLICABLE ID NO. NOT APPLICABLE	6)	3100 Existing Licence Holder Address: NOT APPLICABLE	
7)	Type of application: NEW OPERATING LICENCE	8)	Operating Licence Number: LGKZN0803001173	
9)	Vehicle Type: MINIBUS	10)	1 X 14 (SEATED) + 0 (STANDING)	
11)	Region: ZULULAND	,		
12.2	FROM VRYHEID PLAZA TAXI RANK TO MSAHWENI TAXI RANK FROM V LEFT INTO R69, CONTINUE AND TURN RIGHT INTO P274, CONTINUE / RANK AND RETURN. 2100M12100M100047987 - VRYHEID PLAZA TO SKOLBERG FROM VRYHEID PLAZA TAXI RANK INTO CHURCH STREET, TURN RIG LEFT INTO SKOLBERG TAXI RANK AND RETURN.	AND PASS MN'	YATHI POST OFFICE AND CONTINUE TO MSAHWENI STORE TAXI	
12.3	2207J62207J500047989 - BHEKUZULU TO VRYHEID FROM BHEKUZULU TAXI RANK TO VRYHEID PLAZAFROM BHEKUZULU TAXI RANK INTO R69, TURN RIGHT INTO STRETCH CRESCENT, CONTINUE WITH THE SAME ROAD AND JOIN CHURCH STREET, CONTINUE WITH SAME ROAD AND TURN LEFT INTO WEST STREET, CONTINUE WITH THE SAME ROAD AND TURN LEFT INTO SOUTH STREET, CONTINUE WITH THE SAME ROAD AND TURN RIGHT INTO STRETCH CRESCENT AND TURN LEFT INTO BHEKUZULU TAXI RANK.			
12.4	2207J52209R300047990 - VRYHEID PLAZA TO ZUNGWINI FROM VRYHEID PLAZA TAXI RANK, INTO UTRECHT STREET, CONTINU TURN LEFT INTO D349 TO ZUNGWINI TAXI RANK AND RETURN. CONDITION: PICKING UP OR SETTING DOWN OF PASSENGERS ONLY PERMITTED			
12.5	2100M12207J500047986 - VRYHEID PLAZA TO DANNY DALTON			
	FROM VRYHEID PLAZA TAXI RANK INTO CHURCH STREET, CONTINUE DALTON AND RETURN ALONG THE SAME ROUTE.	E WITH THE SA	ME ROAD, JOIN R34, CONTINUE WITH THE SAME ROAD, TO DANNY	
12.6	2207J52207I800191940 - VRYHEID PLAZA TAXI RANK TO LAKE SIDE. FROM VRYHEID PLAZA TAXI RANK TURN RIGHT INTO CHURCH STREE WITH THE SAME ROAD AND TURN INTO SOUTH STREET, CONTINUE V TURN RIGHT INTO LAKE SIDE PARK TURN LEFT INTO SECOND STREI CONTINUE WITH THE SAME ROAD AND TURN RIGHT INTO VRYHEID P	WITH THE SAM ET AND COME	E ROAD TURN RIGHT INTO EAST STREET, CONTINUE AND JOIN R34	
12.7	2207J52100M100047988 - VRYHEID PLAZA TO HLOBANE.			
	FROM VRYHEID PLAZA TAXI RANK INTO STRETCH CRESCENT ROAD, TAXI RANK.	TURN LEFT IN	TO R69 AND TURN RIGHT INTO P49 AND PROCEED TO HLOBANE	

## CONTINUES ON PAGE 258 OF BOOK 3

Printed by and obtainable from the Government Printer, Bosman Street, Private Bag X85, Pretoria, 0001. Contact Centre Tel: 012-748 6200. eMail: info.egazette@gpw.gov.za Publications: Tel: (012) 748 6053, 748 6061, 748 6065

This gazette is also available free online at www.gpwonline.co.za



KwaZulu-Natal Province KwaZulu-Natal Provinsie

Isifundazwe saKwaZulu-Natali

## Provincial Gazette • Provinsiale Koerant • Igazethi Yesifundazwe


(Registered at the post office as a newspaper) • (As 'n nuusblad by die poskantoor geregistreer) (Irejistiwee njengephephandaba eposihhovisi)

Vol: 17

PIETERMARITZBURG 6 JULY 2023 6 JULIE 2023

No: 2569

Part 3 of 6



a

		<b>transport</b> Department: Transport Province of KwaZulu-Natal		GAZETTE LGKZNG10-2023-JUN REGION: ALL
1)	Application Nun	nber: APP0156754	2)	Gazette Number: LGKZNG10-2023-JUN
3)	Applicant: SB N ID NO. 90121159 Association: ND		4)	Applicant Address: 62 CORNFIELD CRESCENT NEWLANDS WEST 4037
5)	Existing Licence ID NO. 64040252	• Holder: VS NGCOBO 53087	6)	Existing Licence Holder Address: P O BOX 236 BABANANGO 3850
7)	Type of applicat	ion: NORMAL TRANSFER	8)	Operating Licence Number: LGKZN1403001904
9)	Vehicle Type: M	INIBUS	10)	1 X 15 (SEATED) + 0 (STANDING)
11)	Region: GREAT	ERNORTH		
12.1	2206LS2206LS02053528 - EMKHABELA RANK TO DURBAN FROM EMKHABELA RANK TO DURBAN:EMKHABELA RANK TURN RIGHT INTO NEW ROAD(A3825), PROCEED TO ESKEBHENI AREA INTO OLD ROAD (P259), TURN RIGHT EMATABETULU ROAD (D1610) FROM EMATABETULU ROAD (D1610), TURN RIGHT INTO OLD ROAD (P259), TURN RIGHT INTO (P100), TURN RIGHT EMATABETULU ROAD (D1610) FROM EMATABETULU ROAD (D1610), TURN RIGHT INTO OLD ROAD (P259), TURN RIGHT INTO (P100), TURN RIGHT EMATABETULU ROAD (D1610) FROM EMATABETULU ROAD (D1610), TURN RIGHT INTO OLD ROAD (P259), TURN RIGHT INTO (P100), TURN RIGHT INTO SOLDIERS WAY TAXI RANK. 2.FROM SOLDIERS WAY AND RIGHT INTO SOLDIERS WAY TAXI RANK. 2.FROM SOLDIERS WAY TAXI RANK, TURN RIGHT INTO FIELD STREET INTO ALBERT STREET (R102),INTO UMGENI ROAD (R102),INTO NORTH COAST ROAD (R102),INTO KWAMASHU HIGHWAY,INTO INANDA ROAD (M25),TURN LEFT INTO (D100),TURN LEFT INTO OLD ROAD (P259),TURN LEFT INTO NORTH COAST ROAD (A3825) BACK INTO OLD ROAD (P259),TURN RIGHT INTO EMATABETULU ROAD (D1610),BACK TO EMKHABELA RANK.ALTERNATIVELY 3.FROM SOLDIERS WAY RANK TURN RIGHT INTO FIELD STREET,TURN LEFT INTO LEOPOLD STREET INTO CANONGATE ROAD,INTO N3 FREEWAY,TURN RIGHT INTO N2 FREEWAY,TURN RIGHT INTO FIELD STREET, INTO LEOPOLD STREET INTO CANONGATE ROAD,INTO N3 FREEWAY,TURN RIGHT INTO NEW ROAD (A3825),BACK INTO OLD ROAD(P259) TURN RIGHT INTO EMATABETHULU ROAD (D1610) TO EMKHABELA RANK.			

		transport		GAZETTE
		Department: Transport		LGKZNG10-2023-JUN
	AUGUSTALINE BUILT	Province of KwaZulu-Natal		REGION: ALL
1)	Application Nur	nber: APP0156758	2)	Gazette Number: LGKZNG10-2023-JUN
3)	Applicant: MT Z ID NO. 82042958 Association: DU		4)	Applicant Address: SUITE 32 UMNGENI CENTRE 273 UMNGENI ROAD
5)	Existing Licenc ID NO. NOT APP	e Holder: NOT APPLICABLE PLICABLE	6)	4001 Existing Licence Holder Address: NOT APPLICABLE
7)	Type of application	tion: NEW OPERATING LICENCE	8)	Operating Licence Number: NOTAVAILABLE
9)	Vehicle Type: N		10)	1 X 15 (SEATED) + 0 (STANDING)
11)	Region: DURBA	N CENTRAL		
12.1		0049758 - DURBAN TO JOHANNESBURG ED TAXI RANK IN DURBAN TO WANDERERS STREET	, JOHANNESBUF	RG TO PARK CITY TAXI RANK NO. 2 DIRECT AND RETURN.
	ALONG N3 BY P		VEST JOHANNES	IE, EPSOME ROAD, UMGENI ROAD, LEOPOLD STREET, INTO AND SBURG, INTO AND ALONG HARROW ROAD, ANDERSON STREET, XI RANK JOHANNESBURG AND RETURN.
	RETURN TRIP.			
	AND ALONG M2 LEFT INTO ALBE	EAST, INTO AND ALONG N3 PASSING HARRISMITH, ERT STREET, UMGENI ROAD INTO CRABBE STREET	AND PIETERMA	T, ANDERSON STREET, INTO AND ALONG HARROW ROAD, INTO RITZBURG TO DURBAN, INTO OLD DUTCH ROAD, ALICE STREET, EET TAXI RANK.
12.2	FROM CARTWR			OAD AND JOIN M4 PROCEED TO N2 AT BALLITO, PROCEED ALONG ROAD KRANSKOP TO KRANSKOP TAXI RANK AND RETURN.
	ALONG M4 TO D		GENI ROAD, RIG	3 STANGER, INTO AND ALONG N2, JOIN M4 AT BALLITO, PROCEED HT INTO LEOPOLD STREET, RIGHT INTO WARWICK AVENUE, RIGHT IK.
12.3		0049746 - DURBAN TO MANGUZA ED TAXI RANKS IN DURBAN TO APPROVED TAXI RAN	NKS IN MANGUZ	A DIRECT AND RETURN.
	N2, INTO AND A			DAD AND JOIN M4 PROCEED TO N2 AT BALLITO, INTO AND ALONG ING R22 TO KWANGWANASE, INTO MAIN ROAD KWANGWANASE
	RETURN			
	BALLITO, PROC		TREET, LEFT IN	ND ALONG R38 PASSING JOZINI, INTO AND ALONG N2, JOIN M4 AT TO UMGENI ROAD, RIGHT INTO LEOPOLD STREET, RIGHT INTO RTWRIGHT FLATS TAXI RANK.
12.4		0049751 - DURBAN TO PONGOLA (I RANKS IN DURBAN TO APPROVED TAXI RANKS IN	PONGOLA DIRE	CT AND RETURN.
		IGHT FLATS TAXI RANK, INTO UMGENI ROAD, INTO A NING INTO PONGOLA TAXI RANK AND RETURN.	ARGYLE ROAD J	OIN M4 PROCEED TO N2 AT BALLITO, INTO AND ALONG N2 TO
	RETURN			
	UMGENI ROAD,	A TAXI RANK, INTO AND ALONG N2, JOIN M4 AT BALI RIGHT INTO LEOPOLD STREET, RIGHT INTO WARWI LATS TAXI RANK.	LITO, PROCEED ICK AVENUE, RIG	ALONG M4 TO DURBAN, RIGHT INTO ARGYLE ROAD, LEFT INTO 3HT INTO ALICE STREET LEFT INTO ALBERT STREET, INTO
12.5		0049757 - DURBAN TO FICKSBURG ED TAXI RANK IN DURBAN TO APPROVED TAXI RANH	K IN FICKSBURG	DIRECT AND RETURN
	HARRISMITH IN		OURIESBERG, IN	GHT INTO AND ALONG LEOPOLD STREET INTO AND ALONG N3 TO ITO AND ALONG R26 TO FICKSBURG, INTO MC CABE STREET, INTO
	RETURN TRIP.			
	FICKSBURG, IN			CABE STREET INTO AND ALONG R26, INTO AND ALONG R711 VIA 3AN, INTO OLD DUTCH ROAD, ALICE STREET, LEFT INTO ALBERT
	FROM FICKSBU M13, JOIN N3 AT CARTWRIGHT F		NETOWN INTO A	RS ONLY): ND ALONG OLD MAIN ROAD RIGHT INTO CROMPTON STREET TO ITCH ROAD, ALICE STREET LEFT INTO ALBERT STREET TO
12.6		0049761 - CHARTER SERVICE: DINTS WITHIN THE PROVINCE OF KZN ONLY. NO PICI	KING UP OR SET	TING DOWN OF PASSENGERS EN ROUTE.
12.7	FROM CRABBE			NUE / STAMFORDHILL ROAD INTO ARGYLE ROAD JOIN M4 AND ALONG R618 TO TAXI RANK AT HLABISA AND RETURN.
	ROAD, LEFT INT			T BALLITO, PROCEED ALONG M4 TO DURBAN, RIGHT INTO ARGYLE WICK AVENUE, RIGHT INTO ALICE STREET, LEFT INTO ALBERT

		transport		GAZETTE
22		Department:	-	LGKZNG10-2023-JUN
	N/AL	Transport		
10	ANNIE ANNIE	Province of KwaZulu-Nat	al	REGION: ALL
12.8	21004R2100BF1	0049739 - DURBAN TO LADYSMITH/ E	MNAMBITHI	
			STREET INTO FIRST AVENUE, JOIN EPSOME ROA AT COLENSO JOIN N11 INTO LADYSMITH AND TUP	
	OLD DUTCH RO	OAD, ALICE STREET, LEFT INTO ALBEI	, INTO N11, INTO AND ALONG R103, JOIN N3 AT CC RT STREET, UMGENI ROAD TO CRABBE STREET T	
12.9			OVED TAXI RANK IN MANDINI DIRECT AND RETURN	N
	ALONG N2 UNT		D UMGENI ROAD TURN INTO ARGYLE ROAD AND J DARNALL TO R102, INTO AND ALONG R102 TO R25 TAXI RANK AND RETURN.	
	RETURN TRIP.			
	ALONG R245, IN	TO N2, JOIN M4 AT BALLITO, PROCE	G MAIN ROAD FROM AMATIKULU, INTO R258, INTC ED ALONG M4 TO DURBAN, RIGHT INTO ARGYLE F RIGHT INTO ALICE STREET, LEFT INTO ALBERT S	ROAD, LEFT INTO UMGENI ROAD, RIGHT INTO
12.10	21004R2100F51	0049737 - DURBAN TO NEWCASTLE		
	ALONG N3 AND		: STREET, INTO FIRST AVENUE INTO EPSOME ROA TO AND ALONG R103, INTO AND ALONG N11 TO NE WCASTLE TAXI RANK AND RETURN.	
			R STREET, INTO KIRKLAND STREET, INTO ALLEN S O DURBAN, INTO OLD DUTCH ROAD, ALICE STREE	
12.11			OVED TAXI RANK IN STANGER DIRECT AND RE TUI	RN
			D UMGENI ROAD TURN INTO ARGYLE ROAD AND J CHIEF ALBERT LUTHULI STREET INTO BALCOMBE	
	RETURN TRIP.			
	INTO R214 VIA U	UMHLALI , INTO AND ALONG M4 TO D	INTO BALCOMBE ROAD, INTO CHIEF ALBERT LUTH URBAN, INTO ARGYLE ROAD, LEFT INTO UMGENI T LEFT INTO ALBERT STREET, INTO CARTWRIGHT	ROAD, RIGHT INTO LEOPOLD STREET, RIGHT
12.12		0049749 - DURBAN TO MKUZE ED TAXI RANK IN DURBAN TO APPRC	OVED TAXI RANK IN MKUZE DIRECT AND RETURN.	
			NI ROAD TURN INTO ARGYLE ROAD AND JOIN M4 F ENUE TO MKUZE TAXI RANK AND RETURN.	PROCEED TO N2 AT BALLITO, INTO AND ALONG
	RETURN			
	RIGHT INTO AR		O MAIN ROAD, INTO AND ALONG N2, JOIN M4 AT B AD, RIGHT INTO LEOPOLD STREET, RIGHT INTO W S TAXI RANK.	
12.13		0049743 - DURBAN TO MELMOTH ED TAXI RANKS IN DURBAN TO APPR	ROVED TAXI RANK IN MELMOTH DIRECT AND RETU	JRN.
			ORNE, INTO FIRST AVENUE / STAMFORDHILL ROA ) ALONG R66 TO MELMOTH, INTO AND VICTORIA S	
	RETURN			
	DURBAN, RIGH	T INTO ARGYLE ROAD, LEFT INTO UN	T, INTO AND ALONG R66, INTO AND ALONG N2, JO /IGENI ROAD, RIGHT INTO LEOPOLD STREET, RIGH ROAD TO CRABBE STREET TAXI RANK.	
12.14	21004R22071P1	0049740 - DURBAN TO GINGINDLOVU		
			OVED TAXI RANK IN GINGINDLOVU DIRECT AND RE	
	ROAD JOIN M4	PROCEED TO N2 AT BALLITO, PROCE	XI RANK, INTO OSBORNE STREET, INTO FIRST AV EED ALONG THE N2 TO R258, INTO AND ALONG R REET TO GINGINDLOVU TAXI RANK AND RETURN	258, INTO AND ALONG ROAD R102 TO MAIN
	BALLITO, PROC	EED ALONG M4 TO DURBAN, RIGHT I	NK INTO MAIN STREET, INTO AND ALONG R102, II INTO ARGYLE ROAD, LEFT INTO UMGENI ROAD, R T INTO ALBERT STREET, INTO UMGENI ROAD TO	IGHT INTO LEOPOLD STREET, RIGHT INTO

		transport		GAZETTE
2		Department:		LGKZNG10-2023-JUN
		Transport		
143	ANNUAR ANNUA	Province of KwaZulu-Natal		REGION: ALL
12.15		)049747 - DURBAN TO MTUBATUBA ED TAXI RANK IN DURBAN TO APPROVED TAXI RAN	K IN MTUBATUBA DIRECT AND RETUR	RN
	PROCEED TO N2	CRABBE STREET TAXI RANK, LEFT INTO OSBORNE 2 AT BALLITO, INTO AND ALONG N2 TO BHOBOZA F AD, INTO AND ALONG JOHN ROSS ROAD, INTO AND	OAD (MTUBATUBA) INTO AND ALONG	G BHOBOZA ROAD, INTO AND ALONG
	RETURN TRIP.			
	INTO AND ALON INTO UMGENI R	ITUBATUBA TAXI RANK, INTO AND ALONG NYATHI G BHOBOZA ROAD, INTO AND ALONG N2, JOIN M4 OAD, RIGHT INTO LEOPOLD STREET, RIGHT INTO V TO CRABBE STREET TAXI RANK	AT BALLITO, PROCEED ALONG M4 TO	DURBAN, RIGHT INTO ARGYLE ROAD, LEFT
12.16		049752 - DURBAN TO NONGOMA ED TAXI RANK IN DURBAN TO APPROVED TAXI RAN	K IN NONGOMA .	
	FORWARD TRIP			
	M4 PROCEED TO	CRABBE STREET TAXI RANK LEFT INTO OSBORNE 5 O N2 AT BALLITO, INTO AND ALONG N2 TO R66, INT ASSING ULUNDI TO NONGOMA TAXI RANK AND RE	O AND ALONG R66 BY PASSING ESHO	
	RETURN TRIP.			
	AND ALONG N2, STREET, RIGHT	IONGOMA TAXI RANK, TURN INTO R66 BY PASSING JOIN M4 AT BALLITO, PROCEED ALONG M4 TO DUI INTO WARWICK AVENUE, RIGHT INTO ALICE STRE	RBAN, RIGHT INTO ARGYLE ROAD, LE	FT INTO UMGENI ROAD, RIGHT INTO LEOPOLD
12.17		0049733 - DURBAN TO DUNDEE		
	N3 AND PROCEE	STREET TAXI RANK, INTO OSBORNE STREET, INTO ED ALONG N3 TO R103 AT COLENSO, ALONG R103, ICTORIA STREET TAXI RANK IN DUNDEE AND RETI	JOIN N11 PROCEED TO R692 TO DUN	, UMGENI ROAD INTO LEOPOLD STREET JOIN NDEE INTO AND ALONG R68, INTO DUNDEE
		A STREET TAXI RANK INTO AND ALONG R68, INTO A AND ALONG N3 TO DURBAN, OLD DUTCH ROAD, A		
12.18		0049745 - DURBAN TO BABANANGO ED TAXI RANK IN DURBAN TO APPROVED TAXI RAN	K IN BABANANGO DIRECT AND RETU	RN.
		IGHT FLATS TAXI RANK INTO UMGENI ROAD TURN INTO AND ALONG R66, LEFT INTO AND ALONG R68		
	RETURN TRIP			
	INTO ARGYLE RI INTO ALBERT ST	IGO TAXI RANK INTO AND ALONG R68, INTO AND A OAD, LEFT INTO UMGENI ROAD, RIGHT INTO LEOP TREET, TO CARTWRIGHT FLATS TAXI RANK.		
12.19		1049756 - DURBAN TO VRYHEID ED TAXI RANK IN DURBAN TO APPROVED TAXI RAN	K IN VRYHEID DIRECT AND RETURN	
	BALLITO INTO A	CRABBE STREET TAXI RANK LEFT INTO OSBORNE S ND ALONG N2, TO R66 VIA GINGINDLOVU INTO AND ET AND TURN AT BOCRET STREET TO VRYHEID TA	ALONG R34 VIA MELMOTH AND CON	
	RETURN TRIP.			
	ALONG R66 VIA UMGENI ROAD,	RYHEID TAXI RANK INTO BOCRET STREET, INTO S GINGINDLOVU, INTO AND ALONG N2, JOIN M4 AT B RIGHT INTO LEOPOLD STREET, RIGHT INTO WARW BE STREET TAXI RANK.	ALLITO, PROCEED ALONG M4 TO DUP	RBAN, RIGHT INTO ARGYLE ROAD, LEFT INTO
	NB: RETURN JOI THE RETURN TH WHEREUPON TH AUTHORITY.	URNEY RIP IS THE FORWARD TRIP IN REVERSE SAVE AND HE ROUTE SHALL BE AS CLOSE AS POSSIBLE TO T	EXCEPT WHERE ONE WAY STREETS HAT OF THE FORWARD TRIP AND AS	IN CITY AREAS DO NOT ALLOW THIS PRESCRIBED BY THE RELEVANT LOCAL
12.20	21004R2207TM1	0049736 - DURBAN TO HLUHLUWE		
	N2 AT BALLITO,	STREET TAXI RANK, INTO OSBORNE STREET, INTO INTO AND ALONG N2 TO R22 AT HLUHLUWE INTO N		
	RIGHT INTO ARC	E TAXI RANK, INTO MAIN ROAD, INTO AND ALONG F GYLE ROAD, LEFT INTO UMGENI ROAD, RIGHT INTO ERT STREET, INTO UMGENI ROAD TO CRABBE STRI	LEOPOLD STREET, RIGHT INTO WAR	BALLITO; PROCEED ALONG M4 TO DURBAN, RWICK AVENUE, RIGHT INTO ALICE STREET,
12.21	21004R2207W31	0049734 - DURBAN TO RICHARDS BAY		
	N2 AT BALLITO,	STREET TAXI RANK, INTO OSBORNE STREET, INTO INTO AND ALONG N2 TO R34, INTO AND ALONG R3 RDSBAY TAXI RANK AND RETURN.		
	ALONG N2, JOIN	SBAY TAXI RANK, INTO KRUGER RAND ROAD, INTO I M4 AT BALLITO, PROCEED ALONG M4 TO DURBAN INTO WARWICK AVENUE, RIGHT INTO ALICE STRE	, RIGHT INTO ARGYLE ROAD, LEFT IN	TO UMGENI ROAD, RIGHT INTO LEOPOLD

		transport	GAZETTE
2		Department:	
		Transport	REGION: ALL
	ANALKUNE ANAL	Province of KwaZulu-Natal	REGION. ALL
12.22		0049741 - DURBAN TO EMPANGENI ED TAXI RANK IN DURBAN TO APPROVED TAX	XI RANKS IN EMPANGENI DIRECT AND RETURN.
	N2 AT BALLITO,	STREET TAXI RANK, INTO OSBORNE STREET INTO AND ALONG N2 TO R66, INTO AND ALO OSS HIGHWAY TO EMPANGENI "A" TAXI RANI	, INTO FIRST AVENUE / STAMFORDHILL ROAD INTO ARGYLE ROAD JOIN M4 PROCEED TO NG R66 BY PASSING GINGINDLOVU, INTO ALONG R102 TO EMPANGENI, LEFT INTO AND ( AND RETURN.
	RETURN		
	AND ALONG N2,	, JOIN M4 AT BALLITO, PROCEED ALONG M4 1	OSS HIGHWAY, RIGHT INTO R102, INTO AND ALONG R66 BY PASSING GINGINDLOVU, INTO TO DURBAN, RIGHT INTO ARGYLE ROAD, LEFT INTO UMGENI ROAD, RIGHT INTO LEOPOLD STREET, LEFT INTO ALBERT STREET, INTO UMGENI ROAD TO CRABBE STREET TAXI
	N2 AT BALLITO,		", INTO FIRST AVENUE / STAMFORDHILL ROAD INTO ARGYLE ROAD JOIN M4 PROCEED TO NG R66 BY PASSING GINGINDLOVU INTO AND ALONG R102, INTO AND ALONG TANNER D RETURN.
	RETURN		
	N2, JOIN M4 AT	BALLITO, PROCEED ALONG M4 TO DURBAN,	R ROAD, INTO AND ALONG R102, INTO AND ALONG R66 BY PASSING GINGINDLOVU, INTO RIGHT INTO ARGYLE ROAD, INTO UMGENI ROAD, RIGHT INTO LEOPOLD STREET, RIGHT NTO ALBERT STREET, INTO UMGENI ROAD TO CRABBE STREET TAXI RANK.
12.23		0049760 - DURBAN TO WELKOM.	
	HARRISMITH, IN		.ONG UMGENI ROAD, RIGHT INTO AND ALONG LEOPOLD STREET INTO AND ALONG N3 TO AL, INTO AND ALONG R70 VIA VENTERSBERG, INTO AND ALONG R73 VIA VIRGINIA INTO D TO TAXI RANK IN WELKOM AND RETURN.
	RETURN TRIP.		
	AND ALONG R70		THUSI ROAD, INTO AND ALONG POWER ROAD, INTO AND ALONG R73 VIA VIRGINIA, INTO IA SENEKAL AND BETHLEHEM, INTO HARRISMITH, INTO AND ALONG N3 TO DURBAN, INTO :ET, INTO CARTWRIGHT FLATS TAXI RANK.
	ALTERNATIVEL	Y: VIA PINETOWN ON RETURN TRIPS TO DUR	BAN (DROP PASSENGERS ONLY).
			N INTO AND ALONG OLD MAIN ROAD RIGHT INTO CROMPTON STREET TO M13, JOIN N3 AT LD DUTCH ROAD, ALICE STREET TO CARTWRIGHT FLATS TAXI RANK.
	NB: RETURN JO THE RETURN TH	RIP IS THE FORWARD TRIP IN REVERSE SAVE	E AND EXCEPT WHERE ONE WAY STREETS IN CITY AREAS DO NOT ALLOW THIS WHER HAT OF THE FORWARD TRIP AND AS PRESCRIBED BY THE RELEVANT LOCAL AUTHORITY.
12.24		0049759 - DURBAN TO QWA QWA ED TAXI RANK IN DURBAN TO APPROVED TAX	XI RANK IN QWAQWA DIRECT AND RETURN
			.ONG UMGENI ROAD, INTO AND ALONG LEOPOLD STREET, INTO AND ALONG N3 TO ONG R57 TO PHUTHADITJABA INTO AND ALONG MAMPOI STREET TO QWAQWA TAXI RANK
	ALTERNATIVEL	YINTO AND ALONG N3 TO R74, INTO AND A T TO QWAQWA TAXI RANK AND RETURN.	LONG R74, TO R712, INTO AND ALONG R712, INTO AND ALONG R57 TO PHUTHADITJABA,
	RETURN TRIP.		
	ALONG N3 TO D	DURBAN, INTO OLD DUTCH ROAD, ALICE STRI	20I STREET, INTO AND ALONG R57, INTO AND ALONG R712 TO HARRISMITH, INTO AND EET, LEFT INTO ALBERT STREET, INTO CARTWRIGHT FLATS TAXI RANK.
	ALTERNATIVEL	Y: VIA PINETOWN ON RETURN TRIPS TO DUR	BAN (DROP PASSENGERS ONLY).
	M13, JOIN N3 AT CARTWRIGHT F		TO PINETOWN INTO AND ALONG OLD MAIN ROAD RIGHT INTO CROMPTON STREET TO DURBAN INTO OLD DUTCH ROAD, ALICE STREET LEFT INTO ALBERT STREET TO
12.25	FROM CRABBE PROCEED TO N		T, INTO FIRST AVENUE / STAMFORDHILL ROAD INTO ARGYLE ROAD AND JOIN M4 NTO AND ALONG R66 BY PASSING ESHOWE, INTO AND ALONG R34, RIGHT INTO AND TO ULUNDI TAXI RANK AND RETURN.
	ESHOWE, INTO	AND ALONG N2, JOIN M4 AT BALLITO, PROCE STREET, RIGHT INTO WARWICK AVENUE, RIG	INTO AND ALONG R66, INTO AND ALONG R34, INTO AND ALONG R66 BY PASSING EED ALONG M4 TO DURBAN, RIGHT INTO ARGYLE ROAD, LEFT INTO UMGENI ROAD, RIGHT GHT INTO ALICE STREET, LEFT INTO ALBERT STREET, INTO UMGENI ROAD TO CRABBE
12.26	2206LS22071P10	0053699 - DURBAN TO GINGINDLOVU	
	FROM APPROVE	ED TAXI RANK IN DURBAN TO APPROVED TA:	XI RANK IN GINGINDLOVU DIRECT AND RETURN.
	PROCEED TO N		STREET, INTO FIRST AVENUE/STAMFORDHILL ROAD INTO ARGYLE ROAD JOIN M4 R258, INTO AND ALONG R258, INTO AND ALONG ROAD R102 TO MAIN STREET, DLOVU TAXI RANK AND RETURN.
	RETURN TRIP.		
	DURBAN, RIGHT		, INTO AND ALONG R258, INTO N2, JOIN M4 AT BALLITO; PROCEED ALONG M4 TO DAD, RIGHT INTO LEOPOLD STREET, RIGHT INTO WARWICK AVENUE, RIGHT INTO ALICE O CRABBE STREET TAXI RANK.

		<b>transport</b> Department: Transport Province of KwaZulu-Natal		GAZETTE LGKZNG10-2023-JUN REGION: ALL
12.27		0049748 - DURBAN TO ESHOWE ED TAXI RANK IN DURBAN TO APPROVED	TAXI RANK IN ESHOWE DIRECT AND RETURN	l.
	PROCEED TO N		STREET INTO FIRST AVENUE / STAMFORDHI 66, INTO AND ALONG R66, TO ESHOWE, INTO	
	RETURN			
	BALLITO, PROCI	EED ALONG M4 TO DURBAN, RIGHT INTO	ND ALONG JOHN ROSS HIGHWAY, INTO AND ARGYLE ROAD, LEFT INTO UMGENI ROAD, RI O ALBERT STREET, UMGENI ROAD TO CRABE	
12.28	KZPRERC27280	38 - DURBAN TO STANDERTON.		
	STREET), INTO I INTO LYELL STR MBEKI DRIVE, IN	N3, PASS MOOI RIVER OFF RAMP AND TU REET, LYELL STREET BECOMES N11, PASS		
	RETURN ROUTE			
	TAMBO STREET MENTIONED BE	, LEFT TO N11 OFF RAMP AND TURN LEFT	D MONANI MASIYELA STREET, LEFT TO VRY 3 TO R103, PASS ROOSBOM AND COLENSO O INTO JOHANNES NKOSI (ALICE STREET), LEF	FF RAMP AND LEFT TO N3, PASS ALL PLACES
12.29	KZPRERC27282	83 - DURBAN TO WITBANK.		
	STREET), INTO I	N3, PASS MOOI RIVER OFF RAMP AND TUR REET, LYELL STREET BECOMING N11, PAS	RN RIGHT TO R103, PASS COLENSO, PASS RC S LADYSMITH, PASS NEWCASTLE, PASS CHA	ES INGUCE, RIGHT DAVID WEBSTER (LEOPOLD JOSBOM OFF RAMP AND TURN RIGHT TO N11, IRLESTOWN, PASS VOLKSRUST, PASS O BEAUTY AVENUE, TO DUVAN TAXI RANK IN
	RETURN ROUTE	Ε.		
	AND LEFT TO R	103, PASS ROOSBOM AND COLENSO OFF	STREET, LEFT TO R544, RIGHT TO M35, LEFT RAMP AND LEFT TO N3, LEFT TO OLD DUTCH IGENI ROAD, LEFT TO CRABBE STREET TAXI	ROAD, INTO JOHANNES NKOSI (ALICE
12.30	KZPRERC27285	77 - DURBAN TO VEREENIGING		
	STREET), INTO I	N3, PASS PIETERMARITZBURG, PASS MOO	JE, BECOMES EPSOM ROAD, WHICH BECOMI DI RIVER, PASS HARRISMITH, PASS WARDEN, D VEREENIGING TAXI RANK (RS022) AND RET	ES INGUCE, RIGHT DAVID WEBSTER (LEOPOLD LEFT TO R54, LEFT TO R42, RIGHT TO URN ON THE SAME ROUTE.
	RETURN ROUTE	<u>:</u>		
		EFT TO OLD DUTCH ROAD, INTO JOHANNE		ABOVE MENTIONED PLACES THAT ARE ON THE ALBERT STREET), INTO UMGENI ROAD, LEFT TO

1)       Application Number: APP0156769       2)       Gazette Number: LGKZNG10-2         3)       Applicant: SP ZONDI ID NO. 7712125881089       Applicant Address: 32 UMGENI CENTRE Z73 UMNGENI CENTRE Z73 UMNGENI COAD DURBAN         5)       Existing Licence Holder: NOT APPLICABLE ID NO. NOT APPLICABLE       6)       Existing Licence Holder Addre NOT APPLICABLE         7)       Type of application: NEW OPERATING LICENCE ID NO. NOT APPLICABLE       8)       Operating Licence Number: N NOT APPLICABLE         7)       Type of application: NEW OPERATING LICENCE ID NO. NOT APPLICABLE       8)       Operating Licence Number: N NOT APPLICABLE         7)       Type of application: NEW OPERATING LICENCE ID NO. NOT APPLICABLE       10)       1 X 21 (SEATED) + 0 (STANDIN NOT APPLICABLE         71       Type of application: NEW OPERATING UCENCE       8)       Operating Licence Number: N NOT APPLICABLE         71       Type of application: NEW OPERATING UCENCE       8)       Operating Licence Number: N NOT APPLICABLE         11       Region: DURBAN CENTRAL       10)       1 X 21 (SEATED) + 0 (STANDIN HOUTE: FROM CRABBE STREET / OSBORNE STREET TAXI RANK INTO FIRST AVENUE, EPSOME ROAD, UMGENI ROAD, ALONG N3 BY PASSING PIETERMARTIZBURG, HARRISMITH TO M2 WEST JOHANNESBURG, INTO AND ALONG HARROW TROY STREET, PLAIN STREET, WANDERERS STREET, TO WANDERERS STREET TAXI RANK JOHANNESBURG AND RET RETURN TRIP.         ROUTE: FROM WANDERERS STREET TAXI RANK INTO PLAIN STREET, TROY STREET, ANDERSON STREET, INTO AND A AND ALONG M2 EAST, INTO AND ALON	DIRECT AND RETURN. LEOPOLD STREET, INTO AND ROAD, ANDERSON STREET,
10       NO. 7712125881089       32       UMGENI CENTRE         Association: DURBAN LONG DISTANCE TAXI ASSOCIATION       273 UMGENI ROAD         5)       Existing Licence Holder: NOT APPLICABLE       6)       Existing Licence Holder Address         7)       Type of application: NEW OPERATING LICENCE       8)       Operating Licence Number: N         9)       Vehicle Type: MIDIBUS       10)       1 X 21 (SEATED) + 0 (STANDIN         11)       Region: DURBAN CENTRAL       10)       1 X 21 (SEATED) + 0 (STANDIN         12.1       21004R11008210049758 - DURBAN TO JOHANNESBURG       1 X 21 (SEATED) + 0 (STANDIN         12.1       21004R11008210049758 - DURBAN TO JOHANNESBURG       1 X 21 (SEATED) + 0 (STANDIN         12.1       21004R11008210049758 - DURBAN TO JOHANNESBURG       1 X 21 (SEATED) + 0 (STANDIN         12.1       21004R11008210049758 - DURBAN TO JOHANNESBURG       1 X 21 (SEATED) + 0 (STANDIN         12.1       21004R11008210049758 - DURBAN TO JOHANNESBURG       1 X 21 (SEATED) + 0 (STANDIN         12.1       ROUTE: FROM CRABBE STREET / OSBORNE STREET TAXI RANK INTO FIRST AVENUE, EPSOME ROAD, UMGENI ROAD, ALONG N3 PASSING PHETERMARTIZBURG, HARRISMITH TO M2 WEST JOHANNESBURG, INTO AND ALONG NAROW         100       TROY STREET, PLAIN STREET, WANDERERS STREET TAXI RANK INTO PLAIN STREET, TAXI RANK JOHANNESBURG AND RET         11       ROUTE: FROM WANDERERS STREET TAXI RANK INTO PLAIN STRE	OTAVAILABLE IG) DIRECT AND RETURN. LEOPOLD STREET, INTO AND ROAD, ANDERSON STREET,
5)       Existing Licence Holder: NOT APPLICABLE ID NO. NOT APPLICABLE       6)       Existing Licence Holder Addre NOT APPLICABLE         7)       Type of application: NEW OPERATING LICENCE       8)       Operating Licence Number: N 9)         9)       Vehicle Type: MIDIBUS       10)       1 X 21 (SEATED) + 0 (STANDIN 11)         11)       Region: DURBAN CENTRAL       10)       1 X 21 (SEATED) + 0 (STANDIN 12.1         12.1       21004R11008210049758 - DURBAN TO JOHANNESBURG FROM APPROVED TAXI RANK IN DURBAN TO WANDERERS STREET, JOHANNESBURG TO PARK CITY TAXI RANK NO. 2 I ROUTE: FROM CRABBE STREET / OSBORNE STREET TAXI RANK INTO FIRST AVENUE, EPSOME ROAD, UMGENI ROAD, ALONG N3 BY PASSING PIETERMARTIZBURG, HARRISMITH TO M2 WEST JOHANNESBURG, INTO AND ALONG HARROW TROY STREET, PLAIN STREET, WANDERERS STREET, TO WANDERERS STREET TAXI RANK JOHANNESBURG AND RET RETURN TRIP.         ROUTE: FROM WANDERERS STREET TAXI RANK INTO PLAIN STREET, TROY STREET, ANDERSON STREET, INTO AND ALONG N3 PASSING HARRISMITH, AND PIETERMARITZBURG TO DURBAN, INTO OLD D LEFT INTO ALBERT STREET, UMGENI ROAD INTO CRABBE STREET / OSBORNE STREET TAXI RANK.         12.2       21004R21004R00049732 - DURBAN TO KRANSKOP FROM CARTWRIGHT FLATS TAXI RANK, INTO UMGENI ROAD TURN INTO ARGYLE ROAD AND JOIN M4 PROCEED TO N2	OTAVAILABLE IG) DIRECT AND RETURN. LEOPOLD STREET, INTO AND ROAD, ANDERSON STREET,
9)       Vehicle Type: MIDIBUS       10)       1 X 21 (SEATED) + 0 (STANDIN         11)       Region: DURBAN CENTRAL       10)       1 X 21 (SEATED) + 0 (STANDIN         12.1       21004R11008210049758 - DURBAN TO JOHANNESBURG       FROM APPROVED TAXI RANK IN DURBAN TO WANDERERS STREET, JOHANNESBURG TO PARK CITY TAXI RANK NO. 2 I         ROUTE: FROM CRABBE STREET / OSBORNE STREET TAXI RANK INTO FIRST AVENUE, EPSOME ROAD, UMGENI ROAD, ALONG N3 BY PASSING PIETERMARTIZBURG, HARRISMITH TO M2 WEST JOHANNESBURG, INTO AND ALONG HARROW TROY STREET, PLAIN STREET, WANDERERS STREET, TO WANDERERS STREET TAXI RANK JOHANNESBURG AND RET RETURN TRIP.         ROUTE: FROM WANDERERS STREET TAXI RANK INTO PLAIN STREET, TROY STREET, ANDERSON STREET, INTO AND ALONG N3 PASSING HARRISMITH, AND PIETERMARITZBURG TO DURBAN, INTO OLD D LEFT INTO ALBERT STREET, UMGENI ROAD INTO CRABBE STREET / OSBORNE STREET TAXI RANK.         12.2       21004R21004P30049732 - DURBAN TO KRANSKOP         FROM CARTWRIGHT FLATS TAXI RANK, INTO UMGENI ROAD TURN INTO ARGYLE ROAD AND JOIN M4 PROCEED TO N2	IG) DIRECT AND RETURN. LEOPOLD STREET, INTO AND ROAD, ANDERSON STREET,
9)       Vehicle Type: MIDIBUS       10)       1 X 21 (SEATED) + 0 (STANDIN         11)       Region: DURBAN CENTRAL       10)       1 X 21 (SEATED) + 0 (STANDIN         12.1       21004R11008210049758 - DURBAN TO JOHANNESBURG       FROM APPROVED TAXI RANK IN DURBAN TO WANDERERS STREET, JOHANNESBURG TO PARK CITY TAXI RANK NO. 2 I         ROUTE: FROM CRABBE STREET / OSBORNE STREET TAXI RANK INTO FIRST AVENUE, EPSOME ROAD, UMGENI ROAD, ALONG N3 BY PASSING PIETERMARTIZBURG, HARRISMITH TO M2 WEST JOHANNESBURG, INTO AND ALONG HARROW TROY STREET, PLAIN STREET, WANDERERS STREET, TO WANDERERS STREET TAXI RANK JOHANNESBURG AND RET RETURN TRIP.         ROUTE: FROM WANDERERS STREET TAXI RANK INTO PLAIN STREET, TROY STREET, ANDERSON STREET, INTO AND ALONG N3 PASSING HARRISMITH, AND PIETERMARITZBURG TO DURBAN, INTO OLD D LEFT INTO ALBERT STREET, UMGENI ROAD INTO CRABBE STREET / OSBORNE STREET TAXI RANK.         12.2       21004R21004P30049732 - DURBAN TO KRANSKOP         FROM CARTWRIGHT FLATS TAXI RANK, INTO UMGENI ROAD TURN INTO ARGYLE ROAD AND JOIN M4 PROCEED TO N2	IG) DIRECT AND RETURN. LEOPOLD STREET, INTO AND ROAD, ANDERSON STREET,
11)       Region: DURBAN CENTRAL         12.1       21004R11008Z10049758 - DURBAN TO JOHANNESBURG FROM APPROVED TAXI RANK IN DURBAN TO WANDERERS STREET, JOHANNESBURG TO PARK CITY TAXI RANK NO. 2 I ROUTE: FROM CRABBE STREET / OSBORNE STREET TAXI RANK INTO FIRST AVENUE, EPSOME ROAD, UMGENI ROAD, ALONG N3 BY PASSING PIETERMARTIZBURG, HARRISMITH TO M2 WEST JOHANNESBURG, INTO AND ALONG HARROW TROY STREET, PLAIN STREET, WANDERERS STREET, TO WANDERERS STREET TAXI RANK JOHANNESBURG AND RET RETURN TRIP.         ROUTE: FROM WANDERERS STREET TAXI RANK INTO PLAIN STREET, TROY STREET, ANDERSON STREET, INTO AND ALONG N3 PASSING HARRISMITH, AND PIETERMARITZBURG TO DURBAN, INTO OLD D LEFT INTO ALBERT STREET, UMGENI ROAD INTO CRABBE STREET / OSBORNE STREET TAXI RANK.         12.2       21004R21004R90732 - DURBAN TO KRANSKOP FROM CARTWRIGHT FLATS TAXI RANK, INTO UMGENI ROAD TURN INTO ARGYLE ROAD AND JOIN M4 PROCEED TO N2	DIRECT AND RETURN. LEOPOLD STREET, INTO AND ROAD, ANDERSON STREET,
FROM APPROVED TAXI RANK IN DURBAN TO WANDERERS STREET, JOHANNESBURG TO PARK CITY TAXI RANK NO. 2 I         ROUTE: FROM CRABBE STREET / OSBORNE STREET TAXI RANK INTO FIRST AVENUE, EPSOME ROAD, UMGENI ROAD, ALONG N3 BY PASSING PIETERMARTIZBURG, HARRISMITH TO M2 WEST JOHANNESBURG, INTO AND ALONG HARROW TROY STREET, PLAIN STREET, WANDERERS STREET, TO WANDERERS STREET TAXI RANK JOHANNESBURG AND RET         RETURN TRIP.         ROUTE: FROM WANDERERS STREET TAXI RANK INTO PLAIN STREET, TROY STREET, ANDERSON STREET, INTO AND ALONG N3 PASSING HARRISMITH, AND PIETERMARITZBURG TO DURBAN, INTO OLD D         LEFT INTO ALBERT STREET, TAXI RANK INTO CRABBE STREET / OSBORNE STREET TAXI RANK.         12.2       21004R21004R9004973 - DURBAN TO KRANSKOP         FROM CARTWRIGHT FLATS TAXI RANK, INTO UMGENI ROAD TURN INTO ARGYLE ROAD AND JOIN M4 PROCEED TO N2	LEOPOLD STREET, INTO AND ROAD, ANDERSON STREET,
ALONG N3 BY PASSING PIETERMARTIZEURG, HARRISMITH TO M2 WEST JOHANNESBURG, INTO AND ALONG HARROW TROY STREET, PLAIN STREET, WANDERERS STREET, TO WANDERERS STREET TAXI RANK JOHANNESBURG AND RET RETURN TRIP. ROUTE: FROM WANDERERS STREET TAXI RANK INTO PLAIN STREET, TROY STREET, ANDERSON STREET, INTO AND A AND ALONG M2 EAST, INTO AND ALONG M3 PASSING HARRISMITH, AND PIETERMARITZBURG TO DURBAN, INTO OLD D LEFT INTO ALBERT STREET, UMGENI ROAD INTO CRABBE STREET / OSBORNE STREET TAXI RANK. 12.2 21004R21004R90049732 - DURBAN TO KRANSKOP FROM CARTWRIGHT FLATS TAXI RANK, INTO UMGENI ROAD TURN INTO ARGYLE ROAD AND JOIN M4 PROCEED TO N2	ROAD, ANDERSON STREET,
ROUTE: FROM WANDERERS STREET TAXI RANK INTO PLAIN STREET, TROY STREET, ANDERSON STREET, INTO AND A AND ALONG M2 EAST, INTO AND ALONG N3 PASSING HARRISMITH, AND PIETERMARITZBURG TO DURBAN, INTO OLD D LEFT INTO ALBERT STREET, UMGENI ROAD INTO CRABBE STREET / OSBORNE STREET TAXI RANK. 12.2 21004R21004R90049732 - DURBAN TO KRANSKOP FROM CARTWRIGHT FLATS TAXI RANK, INTO UMGENI ROAD TURN INTO ARGYLE ROAD AND JOIN M4 PROCEED TO N2	
AND ALONG M2 EAST, INTO AND ALONG N3 PASSING HARRISMITH, AND PIETERMARITZBURG TO DURBAN, INTO OLD D LEFT INTO ALBERT STREET, UMGENI ROAD INTO CRABBE STREET / OSBORNE STREET TAXI RANK. 12.2 21004R21004R90049732 - DURBAN TO KRANSKOP FROM CARTWRIGHT FLATS TAXI RANK, INTO UMGENI ROAD TURN INTO ARGYLE ROAD AND JOIN M4 PROCEED TO N2	
FROM CARTWRIGHT FLATS TAXI RANK, INTO UMGENI ROAD TURN INTO ARGYLE ROAD AND JOIN M4 PROCEED TO N2	
FROM KRANSKOP TAXI RANK, INTO MAIN ROAD, INTO AND ALONG R74 BY PASSING STANGER, INTO AND ALONG N2, J ALONG M4 TO DURBAN, RIGHT INTO ARGYLE ROAD, LEFT INTO UMGENI ROAD, RIGHT INTO LEOPOLD STREET, RIGHT INTO ALICE STREET, LEFT INTO ALBERT STREET TO CARTWRIGHT FLATS TAXI RANK.	
12.3 21004R21004R00049746 - DURBAN TO MANGUZA FROM APPROVED TAXI RANKS IN DURBAN TO APPROVED TAXI RANKS IN MANGUZA DIRECT AND RETURN.	
FROM CARTWRIGHT FLATS TAXI RANK INTO UMGENI ROAD TURN INTO ARGYLE ROAD AND JOIN M4 PROCEED TO N2 / N2, INTO AND ALONG R38, INTO AND ALONG R38 BY PASSING JOZINI INTO AND ALONG R22 TO KWANGWANASE, INTO TO KWANGWANSE TAXI RANK AND RETURN.	
RETURN	
FROM KWANGWANASE TAXI RANK INTO MAIN ROAD, INTO AND ALONG R22, INTO AND ALONG R38 PASSING JOZINI, IN BALLITO, PROCEED ALONG M4 TO DURBAN, RIGHT INTO ARGYLE STREET, LEFT INTO UMGENI ROAD, RIGHT INTO LEO WARWICK AVENUE, RIGHT INTO ALICE STREET, LEFT INTO ALBERT STREET, TO CARTWRIGHT FLATS TAXI RANK.	
12.4 21004R21004R00049751 - DURBAN TO PONGOLA APPROVED TAXI RANKS IN DURBAN TO APPROVED TAXI RANKS IN PONGOLA DIRECT AND RETURN.	
FROM CARTWRIGHT FLATS TAXI RANK, INTO UMGENI ROAD, INTO ARGYLE ROAD JOIN M4 PROCEED TO N2 AT BALLITO PONGOLA, TURNING INTO PONGOLA TAXI RANK AND RETURN.	D, INTO AND ALONG N2 TO
RETURN	
FROM PONGOLA TAXI RANK, INTO AND ALONG N2, JOIN M4 AT BALLITO, PROCEED ALONG M4 TO DURBAN, RIGHT INTO UMGENI ROAD, RIGHT INTO LEOPOLD STREET, RIGHT INTO WARWICK AVENUE, RIGHT INTO ALICE STREET LEFT INTO CARTWRIGHT FLATS TAXI RANK.	
12.5 21004R21004R00049757 - DURBAN TO FICKSBURG FROM APPROVED TAXI RANK IN DURBAN TO APPROVED TAXI RANK IN FICKSBURG DIRECT AND RETURN FORWARD TRIP	
ROUTE: FROM CARTWRIGHT FLATS TAXI RANK INTO AND ALONG UMGENI ROAD RIGHT INTO AND ALONG LEOPOLD ST HARRISMITH INTO AND ALONG R712, INTO AND ALONG R711 VIA FOURIESBERG, INTO AND ALONG R26 TO FICKSBURG AND ALONG TOORN STREET TO TAXI RANK IN FICKSBURG AND RETURN.	
RETURN TRIP.	
ROUTE: FROM FICKSBURG TAXI RANK INTO AND ALONG TOORN STREET, INTO MCCABE STREET INTO AND ALONG R2 FICKSBURG, INTO AND ALONG R712 TO HARRISMITH INTO AND ALONG N3 TO DURBAN, INTO OLD DUTCH ROAD, ALICE STREET, INTO CARTWRIGHT FLATS TAXI RANK.	
ALTERNATIVELY: VIA PINETOWN ON RETURN TRIPS TO DURBAN (DROP PASSENGERS ONLY): FROM FICKSBURG TAXI RANKTO N3 INTO AND ALONG M13 TO PINETOWN INTO AND ALONG OLD MAIN ROAD RIGHT M13, JOIN N3 AT PARADISE VALLEY INTO AND ALONG N3 TO DURBAN, INTO OLD DUTCH ROAD, ALICE STREET LEFT IN CARTWRIGHT FLATS TAXI RANK. NO PASSENGERS TO BE PICKED UP IN PINETOWN.	
12.6 21004R21004R00049761 - CHARTER SERVICE: DURBAN TO POINTS WITHIN THE PROVINCE OF KZN ONLY. NO PICKING UP OR SETTING DOWN OF PASSENGERS EN F	

		transport	
4		Transport <b>Province of KwaZulu-Natal</b>	REGION: ALL
12.7		0049753 - DURBAN TO HLABISA	
	FROM CRABBE	STREET TAXI RANK LEFT INTO OSBORNE S 2 AT BALLITO, INTO AND ALONG N2 TO R618	TREET, INTO FIRST AVENUE / STAMFORDHILL ROAD INTO ARGYLE ROAD JOIN M4 3 AT MTUBATUBA, INTO AND ALONG R618 TO TAXI RANK AT HLABISA AND RETURN.
	ROAD, LEFT INT		ID ALONG N2, JOIN M4 AT BALLITO, PROCEED ALONG M4 TO DURBAN, RIGHT INTO ARGYLE REET, RIGHT INTO WARWICK AVENUE, RIGHT INTO ALICE STREET, LEFT INTO ALBERT
12.8	21004R2100BF10	0049739 - DURBAN TO LADYSMITH/ EMNAME	лтн
			T INTO FIRST AVENUE, JOIN EPSOME ROAD, UMGENI ROAD INTO LEOPOLD STREET, JOIN ENSO JOIN N11 INTO LADYSMITH AND TURN AT QUEEN STREET TO LADYSMITH TAXI RANK
			I11, INTO AND ALONG R103, JOIN N3 AT COLENSO, INTO AND ALONG N3 TO DURBAN, INTO EET, UMGENI ROAD TO CRABBE STREET TAXI RANK.
12.9		0049742 - DURBAN TO MANDENI ED TAXI RANK IN DURBAN TO APPROVED TA	XI RANK IN MANDINI DIRECT AND RETURN
	ALONG N2 UNTI		NI ROAD TURN INTO ARGYLE ROAD AND JOIN M4 PROCEED TO N2 AT BALLITO, INTO AND L TO R102, INTO AND ALONG R102 TO R258 INTO MANDINI, INTO AND ALONG MAIN ROAD NNK AND RETURN.
	RETURN TRIP.		
	ALONG R245, IN	TO N2, JOIN M4 AT BALLITO, PROCEED ALO	ROAD FROM AMATIKULU, INTO R258, INTO AND ALONG R102 VIA DARNALL INTO AND NG M4 TO DURBAN, RIGHT INTO ARGYLE ROAD, LEFT INTO UMGENI ROAD, RIGHT INTO INTO ALICE STREET. LEFT INTO ALBERT STREET TO CARTWRIGHT FLATS TAXI RANK.
12.10		0049737 - DURBAN TO NEWCASTLE	
	ALONG N3 AND		T, INTO FIRST AVENUE INTO EPSOME ROAD AND TURN INTO LEOPOLD STREET, INTO AND ALONG R103, INTO AND ALONG N11 TO NEWCASTLE, TURN INTO ALLEN STREET, INTO .E TAXI RANK AND RETURN.
	R103, JOIN N3 A	T COLENSO, INTO AND ALONG N3 TO DURB	ET, INTO KIRKLAND STREET, INTO ALLEN STREET, INTO AND ALONG N11, INTO AND ALONG AN, INTO OLD DUTCH ROAD, ALICE STREET
12.11			XXI RANK IN STANGER DIRECT AND RE TURN
			NI ROAD TURN INTO ARGYLE ROAD AND JOIN M4, INTO AND ALONG M4, INTO R214 VIA ALBERT LUTHULI STREET INTO BALCOMBE ROAD TO KWA DUKUZA/STANGER TAXI RANK
	RETURN TRIP.		
	INTO R214 VIA L INTO WARWICK	JMHLALI , INTO AND ALONG M4 TO DURBAN, AVENUE, RIGHT INTO ALICE STREET LEFT I	ALCOMBE ROAD, INTO CHIEF ALBERT LUTHULI STREET, JOIN THE R102 VIA SHAKASKRAAL, , INTO ARGYLE ROAD, LEFT INTO UMGENI ROAD, RIGHT INTO LEOPOLD STREET, RIGHT INTO ALBERT STREET, INTO CARTWRIGHT FLATS TAXI RANK.
12.12		0049749 - DURBAN TO MKUZE ED TAXI RANK IN DURBAN TO APPROVED TA	XI RANK IN MKUZE DIRECT AND RETURN.
		IGHT FLATS TAXI RANK INTO UMGENI ROAD MKUZE MAIN ROAD, INTO EAGLE AVENUE T	TURN INTO ARGYLE ROAD AND JOIN M4 PROCEED TO N2 AT BALLITO, INTO AND ALONG O MKUZE TAXI RANK AND RETURN.
	RETURN		
	RIGHT INTO ARC		ROAD, INTO AND ALONG N2, JOIN M4 AT BALLITO, PROCEED ALONG M4 TO DURBAN, HT INTO LEOPOLD STREET, RIGHT INTO WARWICK AVENUE, RIGHT INTO ALICE STREET, RANK.
12.13		0049743 - DURBAN TO MELMOTH ED TAXI RANKS IN DURBAN TO APPROVED 1	FAXI RANK IN MELMOTH DIRECT AND RETURN.
			NTO FIRST AVENUE / STAMFORDHILL ROAD INTO ARGYLE ROAD JOIN M4 PROCEED TO N2 3 R66 TO MELMOTH, INTO AND VICTORIA STREET TO MELMOTH TAXI RANK AND RETURN.
	RETURN		
	DURBAN, RIGHT		AND ALONG R66, INTO AND ALONG N2, JOIN M4 AT BALLITO; PROCEED ALONG M4 TO OAD, RIGHT INTO LEOPOLD STREET, RIGHT IN TO WARWICK AVENUE, RIGHT INTO ALICE TO CRABBE STREET TAXI RANK.
12.14		0049740 - DURBAN TO GINGINDLOVU	
	ROAD JOIN M4 F		K, INTO OSBORNE STREET, INTO FIRST AVENUE / STAMFORDHILL ROAD INTO ARGYLE DNG THE N2 TO R258, INTO AND ALONG R258, INTO AND ALONG ROAD R102 TO MAIN O GINGINDLOVU TAXI RANK AND RETURN.
	BALLITO, PROCI	EED ALONG M4 TO DURBAN, RIGHT INTO AF	O MAIN STREET, INTO AND ALONG R102, INTO AND ALONG R258, INTO N2, JOIN M4 AT RGYLE ROAD, LEFT INTO UMGENI ROAD, RIGHT INTO LEOPOLD STREET, RIGHT INTO ALBERT STREET, INTO UMGENI ROAD TO CRABBE STREET TAXI RANK.

		<b>transport</b> Department: Transport <b>Province of KwaZulu-Natal</b>		GAZETTE LGKZNG10-2023-JUN REGION: ALL
12.15			TAXI RANK IN MTUBATUBA DIRECT AND RET	URN
	PROCEED TO N	2 AT BALLITO, INTO AND ALONG N2 TO BI	DSBORNE STREET INTO FIRST AVENUE / STAI HOBOZA ROAD (MTUBATUBA) INTO AND ALON INTO AND ALONG NYATHI ROAD TO MTUBATI	
	RETURN TRIP.			
	INTO AND ALON INTO UMGENI R	G BHOBOZA ROAD, INTO AND ALONG N2		SS ROAD, INTO AND ALONG RIVERVIEW ROAD, TO DURBAN, RIGHT INTO ARGYLE ROAD, LEFT CE STREET, LEFT INTO ALBERT STREET,
12.16		049752 - DURBAN TO NONGOMA ED TAXI RANK IN DURBAN TO APPROVED	TAXI RANK IN NONGOMA .	
	FORWARD TRIP			
	M4 PROCEED TO		O R66, INTO AND ALONG R66 BY PASSING ESI	MFORDHILL ROAD INTO ARGYLE ROAD AND JOIN HOWE, INTO AND ALONG R34, TURN TO R66 TO
	RETURN TRIP.			
	AND ALONG N2,	JOIN M4 AT BALLITO, PROCEED ALONG	M4 TO DURBAN, RIGHT INTO ARGYLE ROAD, I	TO AND ALONG R66 BY PASSING ESHOWE, INTO LEFT INTO UMGENI ROAD, RIGHT INTO LEOPOLD IGENI ROAD, TO CRABBE STREET TAXI RANK.
12.17		0049733 - DURBAN TO DUNDEE		
	N3 AND PROCEE		DNG R103, JOIN N11 PROCEED TO R692 TO DI	D, UMGENI ROAD INTO LEOPOLD STREET JOIN UNDEE INTO AND ALONG R68, INTO DUNDEE
			168, INTO AND ALONG R692, INTO AND ALONG H ROAD, ALICE STREET, LEFT INTO ALBERT S	
12.18		0049745 - DURBAN TO BABANANGO ED TAXI RANK IN DURBAN TO APPROVED	TAXI RANK IN BABANANGO DIRECT AND RET	rurn.
			DAD TURN INTO ARGYLE ROAD AND JOIN M4 F LONG R68 TO TAXI RANK AT BABANANGO AN	PROCEED TO N2 AT BALLITO, INTO AND ALONG ID RETURN.
	RETURN TRIP			
	INTO ARGYLE R INTO ALBERT ST	OAD, LEFT INTO UMGENI ROAD, RIGHT IN TREET, TO CARTWRIGHT FLATS TAXI RAI	NTO LEOPOLD STREET, RIGHT INTO WARWICI	LLITO; PROCEED ALONG M4 TO DURBAN, RIGHT K AVENUE, RIGHT INTO ALICE STREET, LEFT
12.19			TAXI RANK IN VRYHEID DIRECT AND RETURN	N
	BALLITO INTO A		J INTO AND ALONG R34 VIA MELMOTH AND CO	/FORDHILL ROAD JOIN M4 PROCEED TO N2 AT ONTINUE TO VRYHEID EAST ON R34 JOIN
	RETURN TRIP.			
	ALONG R66 VIA UMGENI ROAD,	GINGINDLOVU, INTO AND ALONG N2, JOI		INTO AND ALONG R34 VIA MELMOTH, INTO AND URBAN, RIGHT INTO ARGYLE ROAD, LEFT INTO 'REET, LEFT INTO ALBERT STREET, UMGENI
		RIP IS THE FORWARD TRIP IN REVERSE S	SAVE AND EXCEPT WHERE ONE WAY STREET BIBLE TO THAT OF THE FORWARD TRIP AND A	
12.20	21004R2207TM1	0049736 - DURBAN TO HLUHLUWE		
	N2 AT BALLITO,		REET, INTO FIRST AVENUE / STAMFORDHILL R WE INTO MAIN ROAD HLULUWE, INTO HLULUV	COAD INTO ARGYLE ROAD JOIN M4 PROCEED TO WE TAXI RANK AND RETURN.
	RIGHT INTO ARC		RIGHT INTO LEOPOLD STREET, RIGHT INTO WA	AT BALLITO; PROCEED ALONG M4 TO DURBAN, ARWICK AVENUE, RIGHT INTO ALICE STREET,
12.21	21004R2207W31	0049734 - DURBAN TO RICHARDS BAY		
	N2 AT BALLITO,			ROAD INTO ARGYLE ROAD JOIN M4 PROCEED TO D ALONG BULLION ROAD, INTO KRUGER RAND
	ALONG N2, JOIN	I M4 AT BALLITO, PROCEED ALONG M4 TO	OAD, INTO AND ALONG BULLION ROAD, ALON O DURBAN, RIGHT INTO ARGYLE ROAD, LEFT .ICE STREET, LEFT INTO ALBERT STREET, INT	

		transport	GAZETTE
2		Department:	
		Transport	REGION: ALL
	And	Province of KwaZulu-Natal	REGION. ALL
12.22		0049741 - DURBAN TO EMPANGENI ED TAXI RANK IN DURBAN TO APPROVE	D TAXI RANKS IN EMPANGENI DIRECT AND RETURN.
	N2 AT BALLITO,		REET, INTO FIRST AVENUE / STAMFORDHILL ROAD INTO ARGYLE ROAD JOIN M4 PROCEED TC ) ALONG R66 BY PASSING GINGINDLOVU, INTO ALONG R102 TO EMPANGENI, LEFT INTO AND RANK AND RETURN.
	RETURN		
	AND ALONG N2	, JOIN M4 AT BALLITO, PROCEED ALON	IHN ROSS HIGHWAY, RIGHT INTO R102, INTO AND ALONG R66 BY PASSING GINGINDLOVU, INTO 3 M4 TO DURBAN, RIGHT INTO ARGYLE ROAD, LEFT INTO UMGENI ROAD, RIGHT INTO LEOPOLI ALICE STREET, LEFT INTO ALBERT STREET, INTO UMGENI ROAD TO CRABBE STREET TAXI
	N2 AT BALLITO,		REET, INTO FIRST AVENUE / STAMFORDHILL ROAD INTO ARGYLE ROAD JOIN M4 PROCEED TO ) ALONG R66 BY PASSING GINGINDLOVU INTO AND ALONG R102, INTO AND ALONG TANNER IL AND RETURN.
	RETURN		
	N2, JOIN M4 AT INTO WARWICK	BALLITO, PROCEED ALONG M4 TO DUR AVENUE, RIGHT INTO ALICE STREET, L	NNER ROAD, INTO AND ALONG R102, INTO AND ALONG R66 BY PASSING GINGINDLOVU, INTO BAN, RIGHT INTO ARGYLE ROAD, INTO UMGENI ROAD, RIGHT INTO LEOPOLD STREET, RIGHT LEFT INTO ALBERT STREET, INTO UMGENI ROAD TO CRABBE STREET TAXI RANK.
12.23		10049760 - DURBAN TO WELKOM.	
	HARRISMITH, IN	TO AND ALONG N5 VIA BETHLEHEM, SI	ND ALONG UMGENI ROAD, RIGHT INTO AND ALONG LEOPOLD STREET INTO AND ALONG N3 TC NEKAL, INTO AND ALONG R70 VIA VENTERSBERG, INTO AND ALONG R73 VIA VIRGINIA INTO I ROAD TO TAXI RANK IN WELKOM AND RETURN.
	RETURN TRIP.		
	AND ALONG R7	0 VIA VENTERSBERG, INTO AND ALONG	/ MOTHUSI ROAD, INTO AND ALONG POWER ROAD, INTO AND ALONG R73 VIA VIRGINIA, INTO S VIA SENEKAL AND BETHLEHEM, INTO HARRISMITH, INTO AND ALONG N3 TO DURBAN, INTO STREET, INTO CARTWRIGHT FLATS TAXI RANK.
	ALTERNATIVEL	Y: VIA PINETOWN ON RETURN TRIPS TO	) DURBAN (DROP PASSENGERS ONLY).
			ETOWN INTO AND ALONG OLD MAIN ROAD RIGHT INTO CROMPTON STREET TO M13, JOIN N3 A ITO OLD DUTCH ROAD, ALICE STREET TO CARTWRIGHT FLATS TAXI RANK.
	NO PASSENGER NB: RETURN JO	RS TO BE PICKED UP IN PINETOWN.	
	THE RETURN TH	RIP IS THE FORWARD TRIP IN REVERSE	SAVE AND EXCEPT WHERE ONE WAY STREETS IN CITY AREAS DO NOT ALLOW THIS WHER TO THAT OF THE FORWARD TRIP AND AS PRESCRIBED BY THE RELEVANT LOCAL AUTHORITY
12.24			ED TAXI RANK IN QWAQWA DIRECT AND RETURN
			ND ALONG UMGENI ROAD, INTO AND ALONG LEOPOLD STREET, INTO AND ALONG N3 TO ID ALONG R57 TO PHUTHADITJABA INTO AND ALONG MAMPOI STREET TO QWAQWA TAXI RAN
	<b>ALTERNATIVEL</b>	YINTO AND ALONG N3 TO R74, INTO A T TO QWAQWA TAXI RANK AND RETUR	AND ALONG R74, TO R712, INTO AND ALONG R712, INTO AND ALONG R57 TO PHUTHADITJABA, N.
	RETURN TRIP.		
			MAMPOI STREET, INTO AND ALONG R57, INTO AND ALONG R712 TO HARRISMITH, INTO AND : STREET, LEFT INTO ALBERT STREET, INTO CARTWRIGHT FLATS TAXI RANK.
		Y: VIA PINETOWN ON RETURN TRIPS TO	
	M13, JOIN N3 AT CARTWRIGHT F		M13 TO PINETOWN INTO AND ALONG OLD MAIN ROAD RIGHT INTO CROMPTON STREET TO V3 TO DURBAN INTO OLD DUTCH ROAD, ALICE STREET LEFT INTO ALBERT STREET TO
12.25	2206LS2206YW1	10049731 - DURBAN TO MAHLABATHINI	
	PROCEED TO N	I2 AT BALLITO, INTO AND ALONG N2 TO	'REET, INTO FIRST AVENUE / STAMFORDHILL ROAD INTO ARGYLE ROAD AND JOIN M4 R66, INTO AND ALONG R66 BY PASSING ESHOWE, INTO AND ALONG R34, RIGHT INTO AND IEET TO ULUNDI TAXI RANK AND RETURN.
	ESHOWE, INTO INTO LEOPOLD STREET TAXI R	AND ALONG N2, JOIN M4 AT BALLITO, F STREET, RIGHT INTO WARWICK AVENU ANK.	REET, INTO AND ALONG R66, INTO AND ALONG R34, INTO AND ALONG R66 BY PASSING ROCEED ALONG M4 TO DURBAN, RIGHT INTO ARGYLE ROAD, LEFT INTO UMGENI ROAD, RIGH IE, RIGHT INTO ALICE STREET, LEFT INTO ALBERT STREET, INTO UMGENI ROAD TO CRABBE
12.26		0053699 - DURBAN TO GINGINDLOVU	
	PROCEED TO N		ORNE STREET, INTO FIRST AVENUE/STAMFORDHILL ROAD INTO ARGYLE ROAD JOIN M4 2 TO R258, INTO AND ALONG R258, INTO AND ALONG ROAD R102 TO MAIN STREET, NGINDLOVU TAXI RANK AND RETURN.
	RETURN TRIP.		
	DURBAN, RIGHT		REET, INTO AND ALONG R258, INTO N2, JOIN M4 AT BALLITO; PROCEED ALONG M4 TO ENI ROAD, RIGHT INTO LEOPOLD STREET, RIGHT INTO WARWICK AVENUE, RIGHT INTO ALICE JAD TO CRABBE STREET TAXI RANK.

		transport		GAZETTE
		Department:		LGKZNG10-2023-JUN
		Transport		
	ANUR SAUR	Province of KwaZulu-Natal		REGION: ALL
12.27		0049748 - DURBAN TO ESHOWE ED TAXI RANK IN DURBAN TO APPROVEL	) TAXI RANK IN ESHOWE DIRECT AND RETUR	Ν.
	PROCEED TO N		IE STREET INTO FIRST AVENUE / STAMFORDH R66, INTO AND ALONG R66, TO ESHOWE, INTO	
	RETURN			
	BALLITO, PROCI	EED ALONG M4 TO DURBAN, RIGHT INTO	AND ALONG JOHN ROSS HIGHWAY, INTO ANI DARGYLE ROAD, LEFT INTO UMGENI ROAD, R TO ALBERT STREET, UMGENI ROAD TO CRAB	
12.28	KZPRERC27280	38 - DURBAN TO STANDERTON.		
	STREET), INTO I INTO LYELL STR MBEKI DRIVE, IN	N3, PASS MOOI RIVER OFF RAMP AND TU REET, LYELL STREET BECOMES N11, PAS		
	RETURN ROUTE	<u>.</u>		
	TAMBO STREET MENTIONED BE	, LEFT TO N11 OFF RAMP AND TURN LEF	TO MONANI MASIYELA STREET, LEFT TO VRY FT TO R103, PASS ROOSBOM AND COLENSO 0 D, INTO JOHANNES NKOSI (ALICE STREET), LE	OFF RAMP AND LEFT TO N3, PASS ALL PLACES
12.29	KZPRERC27282	83 - DURBAN TO WITBANK.		
	STREET), INTO I INTO LYELL STR	N3, PASS MOOI RIVER OFF RAMP AND TU REET, LYELL STREET BECOMING N11, PA	JRN RIGHT TO R103, PASS COLENSO, PASS R SS LADYSMITH, PASS NEWCASTLE, PASS CH	IES INGUCE, RIGHT DAVID WEBSTER (LEOPOLD OOSBOM OFF RAMP AND TURN RIGHT TO N11, ARLESTOWN, PASS VOLKSRUST, PASS TO BEAUTY AVENUE, TO DUVAN TAXI RANK IN
	RETURN ROUTE	Ξ.		
	AND LEFT TO R	103, PASS ROOSBOM AND COLENSO OF	STREET, LEFT TO R544, RIGHT TO M35, LEFT F RAMP AND LEFT TO N3, LEFT TO OLD DUTCI INGENI ROAD, LEFT TO CRABBE STREET TAX	H ROAD, INTO JOHANNES NKOSI (ALICE
12.30	KZPRERC27285	77 - DURBAN TO VEREENIGING		
	STREET), INTO I	N3, PASS PIETERMARITZBURG, PASS MC	NUE, BECOMES EPSOM ROAD, WHICH BECOM DOI RIVER, PASS HARRISMITH, PASS WARDEN TO VEREENIGING TAXI RANK (RS022) AND RE	
	RETURN ROUTE	1		
		EFT TO OLD DUTCH ROAD, INTO JOHANN		L ABOVE MENTIONED PLACES THAT ARE ON THE (ALBERT STREET), INTO UMGENI ROAD, LEFT TO

ð	transport Department:		GAZETTE LGKZNG10-2023-JUN
4	Transport Province of KwaZulu-Natal		REGION: ALL
1)	Application Number: APP0156779	2)	Gazette Number: LGKZNG10-2023-JUN
3)	Applicant: SP ZONDI ID NO. 7712125881089 Association: DURBAN LONG DISTANCE TAXI ASSOCIATI	<b>4)</b> ION	Applicant Address: 32 UMGENI CENTRE 273 UMNGENI ROAD DURBAN
5)	Existing Licence Holder: NOT APPLICABLE ID NO. NOT APPLICABLE	6)	4001 Existing Licence Holder Address: NOT APPLICABLE
7)	Type of application: NEW OPERATING LICENCE	8)	Operating Licence Number: NOTAVAILABLE
9)	Vehicle Type: MINIBUS	10)	1 X 15 (SEATED) + 0 (STANDING)
11)	Region: DURBAN CENTRAL		
12.1	21004R11008Z10049758 - DURBAN TO JOHANNESBURG FROM APPROVED TAXI RANK IN DURBAN TO WANDERERS ST	REET, JOHANNESBU	RG TO PARK CITY TAXI RANK NO. 2 DIRECT AND RETURN.
		D M2 WEST JOHANNE	UE, EPSOME ROAD, UMGENI ROAD, LEOPOLD STREET, INTO AND SBURG, INTO AND ALONG HARROW ROAD, ANDERSON STREET, IXI RANK JOHANNESBURG AND RETURN.
	RETURN TRIP.		
	ROUTE: FROM WANDERERS STREET TAXI RANK INTO PLAIN S AND ALONG M2 EAST, INTO AND ALONG N3 PASSING HARRISI LEFT INTO ALBERT STREET, UMGENI ROAD INTO CRABBE STI	MITH, AND PIETERMA	ET, ANDERSON STREET, INTO AND ALONG HARROW ROAD, INTO IRITZBURG TO DURBAN, INTO OLD DUTCH ROAD, ALICE STREET, REET TAXI RANK.
12.2	21004R21004R00049732 - DURBAN TO KRANSKOP FROM CARTWRIGHT FLATS TAXI RANK, INTO UMGENI ROAD N2 INTO AND ALONG R74 BY PASSING STANGER TO KRANSKO		ROAD AND JOIN M4 PROCEED TO N2 AT BALLITO, PROCEED ALONG ROAD KRANSKOP TO KRANSKOP TAXI RANK AND RETURN.
		O UMGENI ROAD, RIC	G STANGER, INTO AND ALONG N2, JOIN M4 AT BALLITO, PROCEED GHT INTO LEOPOLD STREET, RIGHT INTO WARWICK AVENUE, RIGHT NK.
12.3	21004R21004R00049746 - DURBAN TO MANGUZA FROM APPROVED TAXI RANKS IN DURBAN TO APPROVED TAX	XI RANKS IN MANGUZ	A DIRECT AND RETURN.
			OAD AND JOIN M4 PROCEED TO N2 AT BALLITO, INTO AND ALONG ONG R22 TO KWANGWANASE, INTO MAIN ROAD KWANGWANASE
	RETURN		
		YLE STREET, LEFT IN	AND ALONG R38 PASSING JOZINI, INTO AND ALONG N2, JOIN M4 AT ITO UMGENI ROAD, RIGHT INTO LEOPOLD STREET, RIGHT INTO ARTWRIGHT FLATS TAXI RANK.
12.4	21004R21004R00049751 - DURBAN TO PONGOLA APPROVED TAXI RANKS IN DURBAN TO APPROVED TAXI RAN	KS IN PONGOLA DIRE	ECT AND RETURN.
	FROM CARTWRIGHT FLATS TAXI RANK, INTO UMGENI ROAD, PONGOLA, TURNING INTO PONGOLA TAXI RANK AND RETURN		JOIN M4 PROCEED TO N2 AT BALLITO, INTO AND ALONG N2 TO
	RETURN		
	FROM PONGOLA TAXI RANK, INTO AND ALONG N2, JOIN M4 A' UMGENI ROAD, RIGHT INTO LEOPOLD STREET, RIGHT INTO W CARTWRIGHT FLATS TAXI RANK.		ALONG M4 TO DURBAN, RIGHT INTO ARGYLE ROAD, LEFT INTO GHT INTO ALICE STREET LEFT INTO ALBERT STREET, INTO
12.5	21004R21004R00049757 - DURBAN TO FICKSBURG FROM APPROVED TAXI RANK IN DURBAN TO APPROVED TAXI FORWARD TRIP	I RANK IN FICKSBURG	G DIRECT AND RETURN
		VIA FOURIESBERG, II	IGHT INTO AND ALONG LEOPOLD STREET INTO AND ALONG N3 TO NTO AND ALONG R26 TO FICKSBURG, INTO MC CABE STREET, INTO
	RETURN TRIP.		
			CABE STREET INTO AND ALONG R26, INTO AND ALONG R711 VIA BAN, INTO OLD DUTCH ROAD, ALICE STREET, LEFT INTO ALBERT
	ALTERNATIVELY: VIA PINETOWN ON RETURN TRIPS TO DURB FROM FICKSBURG TAXI RANKTO N3 INTO AND ALONG M13 M13, JOIN N3 AT PARADISE VALLEY INTO AND ALONG N3 TO E CARTWRIGHT FLATS TAXI RANK. NO PASSENGERS TO BE PICKED UP IN PINETOWN.	TO PINETOWN INTO A	AND ALONG OLD MAIN ROAD RIGHT INTO CROMPTON STREET TO
12.6	21004R21004R00049761 - CHARTER SERVICE: DURBAN TO POINTS WITHIN THE PROVINCE OF KZN ONLY. N	IO PICKING UP OR SE	TTING DOWN OF PASSENGERS EN ROUTE.

		<b>transport</b> Department: Transport		GAZETTE LGKZNG10-2023-JUN
	And	Province of KwaZul	u-Natal	REGION: ALL
12.7	FROM CRABBE S		O OSBORNE STREET, INTO FIRST AVE	NUE / STAMFORDHILL ROAD INTO ARGYLE ROAD JOIN M4 AND ALONG R618 TO TAXI RANK AT HLABISA AND RETURN.
	ROAD, LEFT INT		O LEOPOLD STREET, RIGHT INTO WAR	T BALLITO, PROCEED ALONG M4 TO DURBAN, RIGHT INTO ARGYLE WICK AVENUE, RIGHT INTO ALICE STREET, LEFT INTO ALBERT
12.8	21004R2100BF10	0049739 - DURBAN TO LADYS	MITH/ EMNAMBITHI	
				JOIN EPSOME ROAD, UMGENI ROAD INTO LEOPOLD STREET, JOIN DYSMITH AND TURN AT QUEEN STREET TO LADYSMITH TAXI RANK
			STREET, INTO N11, INTO AND ALONG R O ALBERT STREET, UMGENI ROAD TO	103, JOIN N3 AT COLENSO, INTO AND ALONG N3 TO DURBAN, INTO CRABBE STREET TAXI RANK.
12.9			ENI APPROVED TAXI RANK IN MANDINI DII	RECT AND RETURN
	ALONG N2 UNTIL	L R245, INTO AND ALONG R24	NK INTO UMGENI ROAD TURN INTO AR 45 VIA DARNALL TO R102, INTO AND AL ANDINI TAXI RANK AND RETURN.	GYLE ROAD AND JOIN M4 PROCEED TO N2 AT BALLITO, INTO AND ONG R102 TO R258 INTO MANDINI, INTO AND ALONG MAIN ROAD
	RETURN TRIP.			
	ALONG R245, IN LEOPOLD STREE	ITO N2, JOIN M4 AT BALLITO, I ET, RIGHT INTO WARWICK AV	PROCEED ALONG M4 TO DURBAN, RIG VENUE, RIGHT INTO ALICE STREET, LE	U, INTO R258, INTO AND ALONG R102 VIA DARNALL INTO AND HT INTO ARGYLE ROAD, LEFT INTO UMGENI ROAD, RIGHT INTO FT INTO ALBERT STREET TO CARTWRIGHT FLATS TAXI RANK.
12.10		0049737 - DURBAN TO NEWCA		
	ALONG N3 AND	PROCEED TO R103 AT COLEM		INTO EPSOME ROAD AND TURN INTO LEOPOLD STREET, INTO AND ALONG N11 TO NEWCASTLE, TURN INTO ALLEN STREET, INTO JRN.
	R103, JOIN N3 A	T COLENSO, INTO AND ALON	IG N3 TO DURBAN, INTO OLD DUTCH R	EET, INTO ALLEN STREET, INTO AND ALONG N11, INTO AND ALONG OAD, ALICE STREET
12.11			GER APPROVED TAXI RANK IN STANGER D	IRECT AND RE TURN
				GYLE ROAD AND JOIN M4, INTO AND ALONG M4, INTO R214 VIA T INTO BALCOMBE ROAD TO KWA DUKUZA/STANGER TAXI RANK
	RETURN TRIP.			
	INTO R214 VIA U	JMHLALI , INTO AND ALONG N	I RANK INTO BALCOMBE ROAD, INTO C 14 TO DURBAN, INTO ARGYLE ROAD, LI STREET LEFT INTO ALBERT STREET, I	HIEF ALBERT LUTHULI STREET, JOIN THE R102 VIA SHAKASKRAAL, EFT INTO UMGENI ROAD, RIGHT INTO LEOPOLD STREET, RIGHT NTO CARTWRIGHT FLATS TAXI RANK.
12.12		0049749 - DURBAN TO MKUZE ED TAXI RANK IN DURBAN TO	E APPROVED TAXI RANK IN MKUZE DIRI	ECT AND RETURN.
			UMGENI ROAD TURN INTO ARGYLE RO GLE AVENUE TO MKUZE TAXI RANK AN	DAD AND JOIN M4 PROCEED TO N2 AT BALLITO, INTO AND ALONG ID RETURN.
	RETURN			
	RIGHT INTO ARC		ENI ROAD, RIGHT INTO LEOPOLD STRE	G N2, JOIN M4 AT BALLITO, PROCEED ALONG M4 TO DURBAN, ET, RIGHT INTO WARWICK AVENUE, RIGHT INTO ALICE STREET,
12.13		0049743 - DURBAN TO MELMO ED TAXI RANKS IN DURBAN TO	OTH O APPROVED TAXI RANK IN MELMOTH	DIRECT AND RETURN.
				AMFORDHILL ROAD INTO ARGYLE ROAD JOIN M4 PROCEED TO N2 O AND VICTORIA STREET TO MELMOTH TAXI RANK AND RETURN.
	RETURN			
	DURBAN, RIGHT	INTO ARGYLE ROAD, LEFT I		AND ALONG N2, JOIN M4 AT BALLITO; PROCEED ALONG M4 TO OLD STREET, RIGHT IN TO WARWICK AVENUE, RIGHT INTO ALICE KI RANK.
12.14		0049740 - DURBAN TO GINGIN		
			APPROVED TAXI RANK IN GINGINDLO	
	ROAD JOIN M4 F	PROCEED TO N2 AT BALLITO,		ET, INTO FIRST AVENUE / STAMFORDHILL ROAD INTO ARGYLE TO AND ALONG R258, INTO AND ALONG ROAD R102 TO MAIN ANK AND RETURN.
	BALLITO, PROCE	EED ALONG M4 TO DURBAN,	RIGHT INTO ARGYLE ROAD, LEFT INTO	ND ALONG R102, INTO AND ALONG R258, INTO N2, JOIN M4 AT ) UMGENI ROAD, RIGHT INTO LEOPOLD STREET, RIGHT INTO UMGENI ROAD TO CRABBE STREET TAXI RANK.

		transport		GAZETTE
2		Department:		
		Transport		
145	And	Province of KwaZulu-Natal		REGION: ALL
12.15		)049747 - DURBAN TO MTUBATUBA ED TAXI RANK IN DURBAN TO APPROVED TAXI RAN	K IN MTUBATUBA DIRECT AND RETU	RN
	PROCEED TO N2	CRABBE STREET TAXI RANK, LEFT INTO OSBORNE 2 AT BALLITO, INTO AND ALONG N2 TO BHOBOZA F ND, INTO AND ALONG JOHN ROSS ROAD, INTO AND	OAD (MTUBATUBA) INTO AND ALONG	G BHOBOZA ROAD, INTO AND ALONG
	RETURN TRIP.			
	INTO AND ALON INTO UMGENI R	ITUBATUBA TAXI RANK, INTO AND ALONG NYATHI G BHOBOZA ROAD, INTO AND ALONG N2, JOIN M4 OAD, RIGHT INTO LEOPOLD STREET, RIGHT INTO V TO CRABBE STREET TAXI RANK	AT BALLITO, PROCEED ALONG M4 TO	D DURBAN, RIGHT INTO ARGYLE ROAD, LEFT
12.16		049752 - DURBAN TO NONGOMA ED TAXI RANK IN DURBAN TO APPROVED TAXI RAN	K IN NONGOMA .	
	FORWARD TRIP			
	M4 PROCEED TO	CRABBE STREET TAXI RANK LEFT INTO OSBORNE S O N2 AT BALLITO, INTO AND ALONG N2 TO R66, INT ASSING ULUNDI TO NONGOMA TAXI RANK AND RE	O AND ALONG R66 BY PASSING ESH	
	RETURN TRIP.			
	AND ALONG N2, STREET, RIGHT	IONGOMA TAXI RANK, TURN INTO R66 BY PASSING JOIN M4 AT BALLITO, PROCEED ALONG M4 TO DU INTO WARWICK AVENUE, RIGHT INTO ALICE STRE	RBAN, RIGHT INTO ARGYLE ROAD, LE	EFT INTO UMGENI ROAD, RIGHT INTO LEOPOLD
12.17		0049733 - DURBAN TO DUNDEE		
	N3 AND PROCEE	STREET TAXI RANK, INTO OSBORNE STREET, INTO ED ALONG N3 TO R103 AT COLENSO, ALONG R103, ICTORIA STREET TAXI RANK IN DUNDEE AND RETI	JOIN N11 PROCEED TO R692 TO DUI	, UMGENI ROAD INTO LEOPOLD STREET JOIN NDEE INTO AND ALONG R68, INTO DUNDEE
		A STREET TAXI RANK INTO AND ALONG R68, INTO A AND ALONG N3 TO DURBAN, OLD DUTCH ROAD, A		
12.18		0049745 - DURBAN TO BABANANGO ED TAXI RANK IN DURBAN TO APPROVED TAXI RAN	K IN BABANANGO DIRECT AND RETU	IRN.
		IGHT FLATS TAXI RANK INTO UMGENI ROAD TURN INTO AND ALONG R66, LEFT INTO AND ALONG R68		
	RETURN TRIP			
	INTO ARGYLE RI INTO ALBERT ST	IGO TAXI RANK INTO AND ALONG R68, INTO AND A OAD, LEFT INTO UMGENI ROAD, RIGHT INTO LEOP TREET, TO CARTWRIGHT FLATS TAXI RANK.		
12.19		1049756 - DURBAN TO VRYHEID ED TAXI RANK IN DURBAN TO APPROVED TAXI RAN	K IN VRYHEID DIRECT AND RETURN	
	BALLITO INTO A	CRABBE STREET TAXI RANK LEFT INTO OSBORNE S ND ALONG N2, TO R66 VIA GINGINDLOVU INTO ANI ET AND TURN AT BOCRET STREET TO VRYHEID TA	ALONG R34 VIA MELMOTH AND COM	
	RETURN TRIP.			
	ALONG R66 VIA UMGENI ROAD,	RYHEID TAXI RANK INTO BOCRET STREET, INTO S GINGINDLOVU, INTO AND ALONG N2, JOIN M4 AT B RIGHT INTO LEOPOLD STREET, RIGHT INTO WARW BE STREET TAXI RANK.	ALLITO, PROCEED ALONG M4 TO DU	RBAN, RIGHT INTO ARGYLE ROAD, LEFT INTO
	NB: RETURN JOI THE RETURN TH WHEREUPON TH AUTHORITY.	URNEY RIP IS THE FORWARD TRIP IN REVERSE SAVE AND HE ROUTE SHALL BE AS CLOSE AS POSSIBLE TO T	EXCEPT WHERE ONE WAY STREETS HAT OF THE FORWARD TRIP AND AS	IN CITY AREAS DO NOT ALLOW THIS PRESCRIBED BY THE RELEVANT LOCAL
12.20	21004R2207TM1	0049736 - DURBAN TO HLUHLUWE		
	N2 AT BALLITO,	STREET TAXI RANK, INTO OSBORNE STREET, INTO INTO AND ALONG N2 TO R22 AT HLUHLUWE INTO I		
	RIGHT INTO ARC	E TAXI RANK, INTO MAIN ROAD, INTO AND ALONG F GYLE ROAD, LEFT INTO UMGENI ROAD, RIGHT INTO ERT STREET, INTO UMGENI ROAD TO CRABBE STR	LEOPOLD STREET, RIGHT INTO WAI	BALLITO; PROCEED ALONG M4 TO DURBAN, RWICK AVENUE, RIGHT INTO ALICE STREET,
12.21	21004R2207W31	0049734 - DURBAN TO RICHARDS BAY		
	N2 AT BALLITO,	STREET TAXI RANK, INTO OSBORNE STREET, INTC INTO AND ALONG N2 TO R34, INTO AND ALONG R3 RDSBAY TAXI RANK AND RETURN.		
	ALONG N2, JOIN	SBAY TAXI RANK, INTO KRUGER RAND ROAD, INTO I M4 AT BALLITO, PROCEED ALONG M4 TO DURBAN INTO WARWICK AVENUE, RIGHT INTO ALICE STRE	I, RIGHT INTO ARGYLE ROAD, LEFT IN	NTO UMGENI ROAD, RIGHT INTO LEOPOLD

		transport	GAZETTE
0		Department:	LGKZNG10-2023-JUN
4	and a second sec	Transport <b>Province of KwaZulu-Natal</b>	REGION: ALL
12.22		0049741 - DURBAN TO EMPANGENI ED TAXI RANK IN DURBAN TO APPROVED TA	XI RANKS IN EMPANGENI DIRECT AND RETURN.
	N2 AT BALLITO,	STREET TAXI RANK, INTO OSBORNE STREE INTO AND ALONG N2 TO R66, INTO AND ALO OSS HIGHWAY TO EMPANGENI "A" TAXI RAN	T, INTO FIRST AVENUE / STAMFORDHILL ROAD INTO ARGYLE ROAD JOIN M4 PROCEED TO ONG R66 BY PASSING GINGINDLOVU, INTO ALONG R102 TO EMPANGENI, LEFT INTO AND IK AND RETURN.
	RETURN		
	AND ALONG N2	, JOIN M4 AT BALLITO, PROCEED ALONG M4	XOSS HIGHWAY, RIGHT INTO R102, INTO AND ALONG R66 BY PASSING GINGINDLOVU, INTO TO DURBAN, RIGHT INTO ARGYLE ROAD, LEFT INTO UMGENI ROAD, RIGHT INTO LEOPOLD E STREET, LEFT INTO ALBERT STREET, INTO UMGENI ROAD TO CRABBE STREET TAXI
	N2 AT BALLITO,		T, INTO FIRST AVENUE / STAMFORDHILL ROAD INTO ARGYLE ROAD JOIN M4 PROCEED TO NG R66 BY PASSING GINGINDLOVU INTO AND ALONG R102, INTO AND ALONG TANNER ND RETURN.
	RETURN		
	N2, JOIN M4 AT INTO WARWICK	BALLITO, PROCEED ALONG M4 TO DURBAN, AVENUE, RIGHT INTO ALICE STREET, LEFT	R ROAD, INTO AND ALONG R102, INTO AND ALONG R66 BY PASSING GINGINDLOVU, INTO , RIGHT INTO ARGYLE ROAD, INTO UMGENI ROAD, RIGHT INTO LEOPOLD STREET, RIGHT INTO ALBERT STREET, INTO UMGENI ROAD TO CRABBE STREET TAXI RANK.
12.23	21004R7100MF1	10049760 - DURBAN TO WELKOM.	
	HARRISMITH, IN	ITO AND ALONG N5 VIA BETHLEHEM, SENEK	LONG UMGENI ROAD, RIGHT INTO AND ALONG LEOPOLD STREET INTO AND ALONG N3 TO (AL, INTO AND ALONG R70 VIA VENTERSBERG, INTO AND ALONG R73 VIA VIRGINIA INTO AD TO TAXI RANK IN WELKOM AND RETURN.
	RETURN TRIP.		
	AND ALONG R7		)THUSI ROAD, INTO AND ALONG POWER ROAD, INTO AND ALONG R73 VIA VIRGINIA, INTO /IA SENEKAL AND BETHLEHEM, INTO HARRISMITH, INTO AND ALONG N3 TO DURBAN, INTO EET, INTO CARTWRIGHT FLATS TAXI RANK.
	ALTERNATIVEL	Y: VIA PINETOWN ON RETURN TRIPS TO DUI	RBAN (DROP PASSENGERS ONLY).
			/N INTO AND ALONG OLD MAIN ROAD RIGHT INTO CROMPTON STREET TO M13, JOIN N3 AT DLD DUTCH ROAD, ALICE STREET TO CARTWRIGHT FLATS TAXI RANK.
	NB: RETURN JC THE RETURN TI	RIP IS THE FORWARD TRIP IN REVERSE SAV	YE AND EXCEPT WHERE ONE WAY STREETS IN CITY AREAS DO NOT ALLOW THIS WHER THAT OF THE FORWARD TRIP AND AS PRESCRIBED BY THE RELEVANT LOCAL AUTHORITY.
12.24		0049759 - DURBAN TO QWA QWA ED TAXI RANK IN DURBAN TO APPROVED TA 2.	XI RANK IN QWAQWA DIRECT AND RETURN
	HARRISMITH FF AND RETURN.	ROM HARRISMITH ALONG R712, INTO AND AL	LONG UMGENI ROAD, INTO AND ALONG LEOPOLD STREET, INTO AND ALONG N3 TO .ONG R57 TO PHUTHADITJABA INTO AND ALONG MAMPOI STREET TO QWAQWA TAXI RANK
	MAMPOI STREE	YINTO AND ALONG N3 TO R74, INTO AND / T TO QWAQWA TAXI RANK AND RETURN.	ALONG R74, TO R712, INTO AND ALONG R712, INTO AND ALONG R57 TO PHUTHADITJABA,
	RETURN TRIP.		
	ALONG N3 TO D	OURBAN, INTO OLD DUTCH ROAD, ALICE STR	IPOI STREET, INTO AND ALONG R57, INTO AND ALONG R712 TO HARRISMITH, INTO AND REET, LEFT INTO ALBERT STREET, INTO CARTWRIGHT FLATS TAXI RANK.
		Y: VIA PINETOWN ON RETURN TRIPS TO DUI	
	M13, JOIN N3 A CARTWRIGHT F		TO PINETOWN INTO AND ALONG OLD MAIN ROAD RIGHT INTO CROMPTON STREET TO D DURBAN INTO OLD DUTCH ROAD, ALICE STREET LEFT INTO ALBERT STREET TO
12.25	FROM CRABBE PROCEED TO N		T, INTO FIRST AVENUE / STAMFORDHILL ROAD INTO ARGYLE ROAD AND JOIN M4 INTO AND ALONG R66 BY PASSING ESHOWE, INTO AND ALONG R34, RIGHT INTO AND TO ULUNDI TAXI RANK AND RETURN.
	ESHOWE, INTO	AND ALONG N2, JOIN M4 AT BALLITO, PROC STREET, RIGHT INTO WARWICK AVENUE, R	; INTO AND ALONG R66, INTO AND ALONG R34, INTO AND ALONG R66 BY PASSING EED ALONG M4 TO DURBAN, RIGHT INTO ARGYLE ROAD, LEFT INTO UMGENI ROAD, RIGHT IGHT INTO ALICE STREET, LEFT INTO ALBERT STREET, INTO UMGENI ROAD TO CRABBE
12.26	2206LS22071P1	0053699 - DURBAN TO GINGINDLOVU	
	FROM APPROV	ED TAXI RANK IN DURBAN TO APPROVED TA	XI RANK IN GINGINDLOVU DIRECT AND RETURN.
	PROCEED TO N		E STREET, INTO FIRST AVENUE/STAMFORDHILL ROAD INTO ARGYLE ROAD JOIN M4 R258, INTO AND ALONG R258, INTO AND ALONG ROAD R102 TO MAIN STREET, IDLOVU TAXI RANK AND RETURN.
	RETURN TRIP.		
	DURBAN, RIGH		T, INTO AND ALONG R258, INTO N2, JOIN M4 AT BALLITO; PROCEED ALONG M4 TO OAD, RIGHT INTO LEOPOLD STREET, RIGHT INTO WARWICK AVENUE, RIGHT INTO ALICE IO CRABBE STREET TAXI RANK.

		<b>transport</b> Department: Transport	GAZETTE LGKZNG10-2023-JUN
		Province of KwaZulu-Natal	REGION: ALL
12.27		1049748 - DURBAN TO ESHOWE ED TAXI RANK IN DURBAN TO APPROVED TAXI RANK IN ESHOWE	DIRECT AND RETURN.
	PROCEED TO N	STREET TAXI RANK, LEFT INTO OSBORNE STREET INTO FIRST A 2 AT BALLITO, CONTINUE ALONG N2 TO R66, INTO AND ALONG F 0 TO ESHOWE TAXI RANK AND RETURN.	VENUE / STAMFORDHILL ROAD INTO ARGYLE ROAD JOIN M4 66, TO ESHOWE, INTO AND ALONG JOHN ROSS HIGHWAY, INTO
	RETURN		
	BALLITO, PROCI		S HIGHWAY, INTO AND ALONG R66, INTO AND ALONG N2, JOIN M4 AT ITO UMGENI ROAD, RIGHT INTO LEOPOLD STREET, RIGHT INTO IGENI ROAD TO CRABBE STREET TAXI RANK.
12.28	KZPRERC27280	38 - DURBAN TO STANDERTON.	
	STREET), INTO I INTO LYELL STR MBEKI DRIVE, IN	N3, PASS MOOI RIVER OFF RAMP AND TURN RIGHT TO R103, PA EET, LYELL STREET BECOMES N11, PASS NEWCASTLE, LEFT T	ROAD, WHICH BECOMES INGUCE, RIGHT DAVID WEBSTER (LEOPOLD SS COLENSO, PASS ROOSBOM OFF RAMP AND TURN RIGHT TO N11, ) ADELADE TAMBO STREET, PASS VOLKSRUST, RIGHT TO GOVAN TREET, RIGHT TO BURGER STREET INTO BURGER STREET INTO
	RETURN ROUTE	i.	
	TAMBO STREET MENTIONED BE		TREET, LEFT TO VRY STREET, LEFT TO R23, RIGHT TO ADELADE BOM AND COLENSO OFF RAMP AND LEFT TO N3, PASS ALL PLACES BI (ALICE STREET), LEFT TO INGCUCE (ALBERT STREET), INTO
12.29	KZPRERC27282	33 - DURBAN TO WITBANK.	
	STREET), INTO I INTO LYELL STR	N3, PASS MOOI RIVER OFF RAMP AND TURN RIGHT TO R103, PA REET, LYELL STREET BECOMING N11, PASS LADYSMITH, PASS N	ROAD, WHICH BECOMES INGUCE, RIGHT DAVID WEBSTER (LEOPOLD SS COLENSO, PASS ROOSBOM OFF RAMP AND TURN RIGHT TO N11, EWCASTLE, PASS CHARLESTOWN, PASS VOLKSRUST, PASS GHT TO R544, RIGHT TO BEAUTY AVENUE, TO DUVAN TAXI RANK IN
	RETURN ROUTE		
	AND LEFT TO R	AXI RANK IN WITBANK, LEFT TO BEAUTY STREET, LEFT TO R544 103, PASS ROOSBOM AND COLENSO OFF RAMP AND LEFT TO N: FO INGCUCE (ALBERT STREET), INTO UMNGENI ROAD, LEFT TO	
12.30	KZPRERC27285	77 - DURBAN TO VEREENIGING	
	STREET), INTO I	E ROAD TAXI RANK, LEFT TO FIRST AVENUE, BECOMES EPSOM 13, PASS PIETERMARITZBURG, PASS MOOI RIVER, PASS HARRI 20G STREET, LEFT TO UNION STREET, TO VEREENIGING TAXI F	
	RETURN ROUTE		
		EFT TO OLD DUTCH ROAD, INTO JOHANNES NKOSI (ALICE STRE	R54, TO N3, PASS ALL ABOVE MENTIONED PLACES THAT ARE ON THE ET), LEFT TO INGUCE (ALBERT STREET), INTO UMGENI ROAD, LEFT TO

	<b>transport</b> Department:         Transport         Province of KwaZulu-Natal		GAZETTE LGKZNG10-2023-JUN REGION: ALL
1)	Application Number: APP0156784	2)	Gazette Number: LGKZNG10-2023-JUN
3)	Applicant: SP ZONDI ID NO. 7712125881089 Association: DURBAN LONG DISTANCE TAXI ASSOCIATION	4)	Applicant Address: 32 UMGENI CENTRE 273 UMNGENI ROAD DURBAN
5)	Existing Licence Holder: NOT APPLICABLE ID NO. NOT APPLICABLE	6)	4001 Existing Licence Holder Address: NOT APPLICABLE
7)	Type of application: NEW OPERATING LICENCE	8)	Operating Licence Number: NOTAVAILABLE
7) 9)	Vehicle Type: MINIBUS	0) 10)	1 X 15 (SEATED) + 0 (STANDING)
11)	Region: DURBAN CENTRAL	10)	
12.1	21004R11008Z10049758 - DURBAN TO JOHANNESBURG		
	FROM APPROVED TAXI RANK IN DURBAN TO WANDERERS STREET,		
	ROUTE: FROM CRABBE STREET / OSBORNE STREET TAXI RANK INTO ALONG N3 BY PASSING PIETERMARTIZBURG, HARRISMITH TO M2 WI TROY STREET, PLAIN STREET, WANDERERS STREET, TO WANDEREN	EST JOHANNES	SBURG, INTO AND ALONG HARROW ROAD, ANDERSON STREET,
	RETURN TRIP.		
	ROUTE: FROM WANDERERS STREET TAXI RANK INTO PLAIN STREET AND ALONG M2 EAST, INTO AND ALONG N3 PASSING HARRISMITH, A LEFT INTO ALBERT STREET, UMGENI ROAD INTO CRABBE STREET / 0	ND PIETERMA	RITZBURG TO DURBAN, INTO OLD DUTCH ROAD, ALICE STREET,
12.2	21004R21004R00049732 - DURBAN TO KRANSKOP FROM CARTWRIGHT FLATS TAXI RANK, INTO UMGENI ROAD TURN IN N2 INTO AND ALONG R74 BY PASSING STANGER TO KRANSKOP, RIG		
	FROM KRANSKOP TAXI RANK, INTO MAIN ROAD, INTO AND ALONG R ALONG M4 TO DURBAN, RIGHT INTO ARGYLE ROAD, LEFT INTO UMG INTO ALICE STREET, LEFT INTO ALBERT STREET TO CARTWRIGHT F	ENI ROAD, RIG	HT INTO LEOPOLD STREET, RIGHT INTO WARWICK AVENUE, RIGHT
12.3	21004R21004R00049746 - DURBAN TO MANGUZA FROM APPROVED TAXI RANKS IN DURBAN TO APPROVED TAXI RANK	KS IN MANGUZ	A DIRECT AND RETURN.
	FROM CARTWRIGHT FLATS TAXI RANK INTO UMGENI ROAD TURN IN N2, INTO AND ALONG R38, INTO AND ALONG R38 BY PASSING JOZINI TO KWANGWANSE TAXI RANK AND RETURN.		
	RETURN		
	FROM KWANGWANASE TAXI RANK INTO MAIN ROAD, INTO AND ALON BALLITO, PROCEED ALONG M4 TO DURBAN, RIGHT INTO ARGYLE ST WARWICK AVENUE, RIGHT INTO ALICE STREET, LEFT INTO ALBERT S	REET, LEFT IN	TO UMGENI ROAD, RIGHT INTO LEOPOLD STREET, RIGHT INTO
12.4	21004R21004R00049751 - DURBAN TO PONGOLA APPROVED TAXI RANKS IN DURBAN TO APPROVED TAXI RANKS IN P		CT AND RETURN
	FROM CARTWRIGHT FLATS TAXI RANK, INTO UMGENI ROAD, INTO AF PONGOLA, TURNING INTO PONGOLA TAXI RANK AND RETURN.		
	RETURN		
	FROM PONGOLA TAXI RANK, INTO AND ALONG N2, JOIN M4 AT BALLI UMGENI ROAD, RIGHT INTO LEOPOLD STREET, RIGHT INTO WARWIC CARTWRIGHT FLATS TAXI RANK.		
12.5	21004R21004R00049757 - DURBAN TO FICKSBURG FROM APPROVED TAXI RANK IN DURBAN TO APPROVED TAXI RANK FORWARD TRIP	IN FICKSBURG	DIRECT AND RETURN
	ROUTE: FROM CARTWRIGHT FLATS TAXI RANK INTO AND ALONG UM HARRISMITH INTO AND ALONG R712, INTO AND ALONG R711 VIA FOI AND ALONG TOORN STREET TO TAXI RANK IN FICKSBURG AND RETU	URIESBERG, IN	
	RETURN TRIP.		
	ROUTE: FROM FICKSBURG TAXI RANK INTO AND ALONG TOORN STR FICKSBURG, INTO AND ALONG R712 TO HARRISMITH INTO AND ALON STREET, INTO CARTWRIGHT FLATS TAXI RANK.		
	ALTERNATIVELY: VIA PINETOWN ON RETURN TRIPS TO DURBAN (DR FROM FICKSBURG TAXI RANKTO N3 INTO AND ALONG M13 TO PINE M13, JOIN N3 AT PARADISE VALLEY INTO AND ALONG N3 TO DURBAN CARTWRIGHT FLATS TAXI RANK. NO PASSENGERS TO BE PICKED UP IN PINETOWN.	ETOWN INTO A	ND ALONG OLD MAIN ROAD RIGHT INTO CROMPTON STREET TO
12.6	21004R21004R00049761 - CHARTER SERVICE:		
	DURBAN TO POINTS WITHIN THE PROVINCE OF KZN ONLY. NO PICK	ING UP UR SE	I HING DOWN OF PASSENGERS EN ROUTE.

		transport	GAZETTE
4		Transport Province of KwaZulu-Natal	REGION: ALL
12.7		0049753 - DURBAN TO HLABISA	
	FROM CRABBE	STREET TAXI RANK LEFT INTO OSBORNE S 2 AT BALLITO, INTO AND ALONG N2 TO R61	TREET, INTO FIRST AVENUE / STAMFORDHILL ROAD INTO ARGYLE ROAD JOIN M4 8 AT MTUBATUBA, INTO AND ALONG R618 TO TAXI RANK AT HLABISA AND RETURN.
	ROAD, LEFT INT		ND ALONG N2, JOIN M4 AT BALLITO, PROCEED ALONG M4 TO DURBAN, RIGHT INTO ARGYLE REET, RIGHT INTO WARWICK AVENUE, RIGHT INTO ALICE STREET, LEFT INTO ALBERT
12.8		0049739 - DURBAN TO LADYSMITH/ EMNAMI	BITHI
			ET INTO FIRST AVENUE, JOIN EPSOME ROAD, UMGENI ROAD INTO LEOPOLD STREET, JOIN LENSO JOIN N11 INTO LADYSMITH AND TURN AT QUEEN STREET TO LADYSMITH TAXI RANK
			N11, INTO AND ALONG R103, JOIN N3 AT COLENSO, INTO AND ALONG N3 TO DURBAN, INTO EET, UMGENI ROAD TO CRABBE STREET TAXI RANK.
12.9			AXI RANK IN MANDINI DIRECT AND RETURN
	ALONG N2 UNTI		ENI ROAD TURN INTO ARGYLE ROAD AND JOIN M4 PROCEED TO N2 AT BALLITO, INTO AND L TO R102, INTO AND ALONG R102 TO R258 INTO MANDINI, INTO AND ALONG MAIN ROAD ANK AND RETURN.
	RETURN TRIP.		
	ALONG R245, IN	TO N2, JOIN M4 AT BALLITO, PROCEED ALC	ROAD FROM AMATIKULU, INTO R258, INTO AND ALONG R102 VIA DARNALI INTO AND DNG M4 TO DURBAN, RIGHT INTO ARGYLE ROAD, LEFT INTO UMGENI ROAD, RIGHT INTO INTO ALICE STREET. LEFT INTO ALBERT STREET TO CARTWRIGHT FLATS TAXI RANK.
12.10		0049737 - DURBAN TO NEWCASTLE	
	ALONG N3 AND		ET, INTO FIRST AVENUE INTO EPSOME ROAD AND TURN INTO LEOPOLD STREET, INTO AND ALONG R103, INTO AND ALONG N11 TO NEWCASTLE, TURN INTO ALLEN STREET, INTO LE TAXI RANK AND RETURN.
	R103, JOIN N3 A	T COLENSO, INTO AND ALONG N3 TO DURE	ET, INTO KIRKLAND STREET, INTO ALLEN STREET, INTO AND ALONG N11, INTO AND ALONG 3AN, INTO OLD DUTCH ROAD, ALICE STREET
12.11			AXI RANK IN STANGER DIRECT AND RE TURN
			ENI ROAD TURN INTO ARGYLE ROAD AND JOIN M4, INTO AND ALONG M4, INTO R214 VIA ALBERT LUTHULI STREET INTO BALCOMBE ROAD TO KWA DUKUZA/STANGER TAXI RANK
	RETURN TRIP.		
	INTO R214 VIA L INTO WARWICK	JMHLALI , INTO AND ALONG M4 TO DURBAN AVENUE, RIGHT INTO ALICE STREET LEFT	ALCOMBE ROAD, INTO CHIEF ALBERT LUTHULI STREET, JOIN THE R102 VIA SHAKASKRAAL, I, INTO ARGYLE ROAD, LEFT INTO UMGENI ROAD, RIGHT INTO LEOPOLD STREET, RIGHT INTO ALBERT STREET, INTO CARTWRIGHT FLATS TAXI RANK.
12.12		0049749 - DURBAN TO MKUZE ED TAXI RANK IN DURBAN TO APPROVED T/	AXI RANK IN MKUZE DIRECT AND RETURN.
		IGHT FLATS TAXI RANK INTO UMGENI ROAE MKUZE MAIN ROAD, INTO EAGLE AVENUE T	D TURN INTO ARGYLE ROAD AND JOIN M4 PROCEED TO N2 AT BALLITO, INTO AND ALONG TO MKUZE TAXI RANK AND RETURN.
	RETURN		
	RIGHT INTO ARC		ROAD, INTO AND ALONG N2, JOIN M4 AT BALLITO, PROCEED ALONG M4 TO DURBAN, HT INTO LEOPOLD STREET, RIGHT INTO WARWICK AVENUE, RIGHT INTO ALICE STREET, RANK.
12.13		0049743 - DURBAN TO MELMOTH ED TAXI RANKS IN DURBAN TO APPROVED "	TAXI RANK IN MELMOTH DIRECT AND RETURN.
			INTO FIRST AVENUE / STAMFORDHILL ROAD INTO ARGYLE ROAD JOIN M4 PROCEED TO N2 G R66 TO MELMOTH, INTO AND VICTORIA STREET TO MELMOTH TAXI RANK AND RETURN.
	RETURN		
	DURBAN, RIGHT		AND ALONG R66, INTO AND ALONG N2, JOIN M4 AT BALLITO; PROCEED ALONG M4 TO ROAD, RIGHT INTO LEOPOLD STREET, RIGHT IN TO WARWICK AVENUE, RIGHT INTO ALICE TO CRABBE STREET TAXI RANK.
12.14		0049740 - DURBAN TO GINGINDLOVU	
	ROAD JOIN M4 F	PROCEED TO N2 AT BALLITO, PROCEED AL	K, INTO OSBORNE STREET, INTO FIRST AVENUE / STAMFORDHILL ROAD INTO ARGYLE ONG THE N2 TO R258, INTO AND ALONG R258, INTO AND ALONG ROAD R102 TO MAIN TO GINGINDLOVU TAXI RANK AND RETURN.
	BALLITO, PROCI	EED ALONG M4 TO DURBAN, RIGHT INTO AI	O MAIN STREET, INTO AND ALONG R102, INTO AND ALONG R258, INTO N2, JOIN M4 AT RGYLE ROAD, LEFT INTO UMGENI ROAD, RIGHT INTO LEOPOLD STREET, RIGHT INTO ALBERT STREET, INTO UMGENI ROAD TO CRABBE STREET TAXI RANK.

		transport		GAZETTE
22		Department:		
		Transport		REGION: ALL
	SUSA SUSA	Province of KwaZulu-Natal		REGION. ALL
12.15			TAXI RANK IN MTUBATUBA DIRECT AND RETU	RN
	PROCEED TO N	2 AT BALLITO, INTO AND ALONG N2 TO BH	SBORNE STREET INTO FIRST AVENUE / STAMI OBOZA ROAD (MTUBATUBA) INTO AND ALONO NTO AND ALONG NYATHI ROAD TO MTUBATUI	
	RETURN TRIP.			
	INTO AND ALON INTO UMGENI R	IG BHOBOZA ROAD, INTO AND ALONG N2,	NYATHI ROAD, INTO AND ALONG JOHN ROSS JOIN M4 AT BALLITO, PROCEED ALONG M4 TO HT INTO WARWICK AVENUE, RIGHT INTO ALICI	DURBAN, RIGHT INTO ARGYLE ROAD, LEFT
12.16		0049752 - DURBAN TO NONGOMA ED TAXI RANK IN DURBAN TO APPROVED '	TAXI RANK IN NONGOMA .	
	FORWARD TRIP	ν.		
	M4 PROCEED TO		R66, INTO AND ALONG R66 BY PASSING ESH	FORDHILL ROAD INTO ARGYLE ROAD AND JOIN OWE, INTO AND ALONG R34, TURN TO R66 TO
	RETURN TRIP.			
	AND ALONG N2,	, JOIN M4 AT BALLITO, PROCEED ALONG M		D AND ALONG R66 BY PASSING ESHOWE, INTO EFT INTO UMGENI ROAD, RIGHT INTO LEOPOLD BENI ROAD, TO CRABBE STREET TAXI RANK.
12.17	21004R2207BP10	0049733 - DURBAN TO DUNDEE		
	N3 AND PROCEE		NG R103, JOIN N11 PROCEED TO R692 TO DUI	, UMGENI ROAD INTO LEOPOLD STREET JOIN NDEE INTO AND ALONG R68, INTO DUNDEE
	FROM VICTORIA COLENSO, INTO TAXI RANK.	A STREET TAXI RANK INTO AND ALONG R6 ) AND ALONG N3 TO DURBAN, OLD DUTCH	8, INTO AND ALONG R692, INTO AND ALONG N ROAD, ALICE STREET, LEFT INTO ALBERT ST	111, INTO AND ALONG R103, JOIN N3 AT REET, UMGENI ROAD TO CRABBE STREET
12.18		0049745 - DURBAN TO BABANANGO ED TAXI RANK IN DURBAN TO APPROVED '	TAXI RANK IN BABANANGO DIRECT AND RETU	IRN.
			AD TURN INTO ARGYLE ROAD AND JOIN M4 PR ONG R68 TO TAXI RANK AT BABANANGO AND	
	RETURN TRIP			
	INTO ARGYLE R		TO LEOPOLD STREET, RIGHT INTO WARWICK	LITO; PROCEED ALONG M4 TO DURBAN, RIGHT AVENUE, RIGHT INTO ALICE STREET, LEFT
12.19			TAXI RANK IN VRYHEID DIRECT AND RETURN	
	BALLITO INTO A		BORNE STREET, INTO FIRST AVENUE, STAMF INTO AND ALONG R34 VIA MELMOTH AND COM YHEID TAXI RANK AND RETURN.	
	RETURN TRIP.			
	ALONG R66 VIA UMGENI ROAD,	GINGINDLOVU, INTO AND ALONG N2, JOIN		ITO AND ALONG R34 VIA MELMOTH, INTO AND RBAN, RIGHT INTO ARGYLE ROAD, LEFT INTO EEET, LEFT INTO ALBERT STREET, UMGENI
		RIP IS THE FORWARD TRIP IN REVERSE SA	AVE AND EXCEPT WHERE ONE WAY STREETS BLE TO THAT OF THE FORWARD TRIP AND AS	
12.20	21004R2207TM1	10049736 - DURBAN TO HLUHLUWE		
	N2 AT BALLITO,		ET, INTO FIRST AVENUE / STAMFORDHILL RO VE INTO MAIN ROAD HLULUWE, INTO HLULUW	AD INTO ARGYLE ROAD JOIN M4 PROCEED TO E TAXI RANK AND RETURN.
	RIGHT INTO ARC		ALONG R22, INTO AND ALONG N2, JOIN M4 AT GHT INTO LEOPOLD STREET, RIGHT INTO WAI BBE STREET TAXI RANK	
12.21	21004R2207W31	10049734 - DURBAN TO RICHARDS BAY		
	N2 AT BALLITO,		ET, INTO FIRST AVENUE / STAMFORDHILL RO LONG R34 (JOHN ROSS HIGHWAY), INTO AND	AD INTO ARGYLE ROAD JOIN M4 PROCEED TO ALONG BULLION ROAD, INTO KRUGER RAND
	ALONG N2, JOIN	M4 AT BALLITO, PROCEED ALONG M4 TO	DAD, INTO AND ALONG BULLION ROAD, ALONG DURBAN, RIGHT INTO ARGYLE ROAD, LEFT IN CE STREET, LEFT INTO ALBERT STREET, INTO	NTO UMGENI ROAD, RIGHT INTO LEOPOLD

		transport		GAZETTE
2		Department:		LGKZNG10-2023-JUN
		Transport		REGION: ALL
	AND AND A	Province of KwaZulu-Nata	I	REGION: ALL
12.22		0049741 - DURBAN TO EMPANGENI ED TAXI RANK IN DURBAN TO APPROV	ED TAXI RANKS IN EMPANGENI DIRECT AND RETU	JRN.
	N2 AT BALLITO,		TREET, INTO FIRST AVENUE / STAMFORDHILL RO. D ALONG R66 BY PASSING GINGINDLOVU, INTO A (I RANK AND RETURN.	
	RETURN			
	AND ALONG N2	, JOIN M4 AT BALLITO, PROCEED ALON	DHN ROSS HIGHWAY, RIGHT INTO R102, INTO AND G M4 TO DURBAN, RIGHT INTO ARGYLE ROAD, LE ALICE STREET, LEFT INTO ALBERT STREET, INTO	FT INTO UMGENI ROAD, RIGHT INTO LEOPOLD
	N2 AT BALLITO,		TREET, INTO FIRST AVENUE / STAMFORDHILL RO. D ALONG R66 BY PASSING GINGINDLOVU INTO AM AIL AND RETURN.	
	RETURN			
	N2, JOIN M4 AT INTO WARWICK	BALLITO, PROCEED ALONG M4 TO DUI AVENUE, RIGHT INTO ALICE STREET,	ANNER ROAD, INTO AND ALONG R102, INTO AND A RBAN, RIGHT INTO ARGYLE ROAD, INTO UMGENI F LEFT INTO ALBERT STREET, INTO UMGENI ROAD	ROAD, RIGHT INTO LEOPOLD STREET, RIGHT
12.23		10049760 - DURBAN TO WELKOM.		
	HARRISMITH, IN	TO AND ALONG N5 VIA BETHLEHEM, S	AND ALONG UMGENI ROAD, RIGHT INTO AND ALOI ENEKAL, INTO AND ALONG R70 VIA VENTERSBER SI ROAD TO TAXI RANK IN WELKOM AND RETURN.	
	RETURN TRIP.			
	AND ALONG R7	0 VIA VENTERSBERG, INTO AND ALON	A / MOTHUSI ROAD, INTO AND ALONG POWER RO/ G N5 VIA SENEKAL AND BETHLEHEM, INTO HARRI: " STREET, INTO CARTWRIGHT FLATS TAXI RANK.	
	ALTERNATIVEL	Y: VIA PINETOWN ON RETURN TRIPS T	O DURBAN (DROP PASSENGERS ONLY).	
			ETOWN INTO AND ALONG OLD MAIN ROAD RIGHT NTO OLD DUTCH ROAD, ALICE STREET TO CARTV	
	NB: RETURN JO THE RETURN TH	RIP IS THE FORWARD TRIP IN REVERS	E SAVE AND EXCEPT WHERE ONE WAY STREETS E TO THAT OF THE FORWARD TRIP AND AS PRESI	
12.24			ED TAXI RANK IN QWAQWA DIRECT AND RETURN	
	HARRISMITH FF AND RETURN.	ROM HARRISMITH ALONG R712, INTO A	AND ALONG UMGENI ROAD, INTO AND ALONG LEC ND ALONG R57 TO PHUTHADITJABA INTO AND AL	ONG MAMPOI STREET TO QWAQWA TAXI RANK
		YINTO AND ALONG N3 TO R74, INTO T TO QWAQWA TAXI RANK AND RETUR	AND ALONG R74, TO R712, INTO AND ALONG R712 RN.	2, INTO AND ALONG R57 TO PHUTHADITJABA,
	RETURN TRIP.			
			MAMPOI STREET, INTO AND ALONG R57, INTO AN E STREET, LEFT INTO ALBERT STREET, INTO CAR	
			O DURBAN (DROP PASSENGERS ONLY).	
	M13, JOIN N3 AT CARTWRIGHT F		6 M13 TO PINETOWN INTO AND ALONG OLD MAIN N3 TO DURBAN INTO OLD DUTCH ROAD, ALICE ST 100 DURBAN INTO OLD DUTCH ROAD, ALICE ST	
12.25		10049731 - DURBAN TO MAHLABATHINI	TREET, INTO FIRST AVENUE / STAMFORDHILL RO	
	PROCEED TO N	2 AT BALLITO, INTO AND ALONG N2 TO	REET, INTO AND ALONG R66 BY PASSING ESHOWE REET TO ULUNDI TAXI RANK AND RETURN.	
	ESHOWE, INTO	AND ALONG N2, JOIN M4 AT BALLITO, I STREET, RIGHT INTO WARWICK AVEN	REET, INTO AND ALONG R66, INTO AND ALONG R: PROCEED ALONG M4 TO DURBAN, RIGHT INTO AR UE, RIGHT INTO ALICE STREET, LEFT INTO ALBER	GYLE ROAD, LEFT INTO UMGENI ROAD, RIGHT
12.26		0053699 - DURBAN TO GINGINDLOVU		
			ED TAXI RANK IN GINGINDLOVU DIRECT AND RET	
	PROCEED TO N	2 AT BALLITO, PROCEED ALONG THE N	30RNE STREET, INTO FIRST AVENUE/STAMFORDH 12 TO R258, INTO AND ALONG R258, INTO AND ALO INGINDLOVU TAXI RANK AND RETURN.	
	RETURN TRIP.			
	DURBAN, RIGHT		TREET, INTO AND ALONG R258, INTO N2, JOIN M4 ENI ROAD, RIGHT INTO LEOPOLD STREET, RIGHT OAD TO CRABBE STREET TAXI RANK.	

		transport	G	AZETTE
Q		Department:	LGP	KZNG10-2023-JUN
		Transport		
10	SAULT SAULT	Province of KwaZulu-Natal	REC	GION: ALL
12.27		)049748 - DURBAN TO ESHOWE ED TAXI RANK IN DURBAN TO APPROVED TAXI F	ANK IN ESHOWE DIRECT AND RETURN.	
	PROCEED TO N	STREET TAXI RANK, LEFT INTO OSBORNE STRE 2 AT BALLITO, CONTINUE ALONG N2 TO R66, INT D TO ESHOWE TAXI RANK AND RETURN.		
	RETURN			
	BALLITO, PROCI	TAXI RANK INTO OSBORNE ROAD, INTO AND AL EED ALONG M4 TO DURBAN, RIGHT INTO ARGYI IUE, RIGHT INTO ALICE STREET, LEFT INTO ALB	E ROAD, LEFT INTO UMGENI ROAD, RIGHT INT	TO LEOPOLD STREET, RIGHT INTO
12.28	KZPRERC27280	38 - DURBAN TO STANDERTON.		
	STREET), INTO I INTO LYELL STR MBEKI DRIVE, IN	E ROAD TAXI RANK, LEFT TO FIRST AVENUE, BE N3, PASS MOOI RIVER OFF RAMP AND TURN RIO REET, LYELL STREET BECOMES N11, PASS NEW ITO R23 PASS PERDEKOP, R23 BECOMES R546, ET INTO BURGER STREET TAXI RANK.	HT TO R103, PASS COLENSO, PASS ROOSBOM CASTLE, LEFT TO ADELADE TAMBO STREET, P	M OFF RAMP AND TURN RIGHT TO N11, PASS VOLKSRUST, RIGHT TO GOVAN
	RETURN ROUTE	i.		
	TAMBO STREET MENTIONED BE	RTON TAXI RANK IN BURGER STREET, INTO MON , LEFT TO N11 OFF RAMP AND TURN LEFT TO R FORE ON N3, LEFT TO OLD DUTCH ROAD, INTO ), LEFT TO CRABBE STREET TAXI RANK.	103, PASS ROOSBOM AND COLENSO OFF RAM	IP AND LEFT TO N3, PASS ALL PLACES
12.29	KZPRERC27282	83 - DURBAN TO WITBANK.		
	STREET), INTO I INTO LYELL STR	E ROAD TAXI RANK, LEFT TO FIRST AVENUE, BE N3, PASS MOOI RIVER OFF RAMP AND TURN RIG REET, LYELL STREET BECOMING N11, PASS LAD ASS ERMELO, PASS HENDRINA, LEFT TO R38, RI	HT TO R103, PASS COLENSO, PASS ROOSBOM YSMITH, PASS NEWCASTLE, PASS CHARLEST	M OFF RAMP AND TURN RIGHT TO N11, OWN, PASS VOLKSRUST, PASS
	RETURN ROUTE	£.		
	AND LEFT TO R	AXI RANK IN WITBANK, LEFT TO BEAUTY STREE 103, PASS ROOSBOM AND COLENSO OFF RAMP TO INGCUCE (ALBERT STREET), INTO UMNGENI	AND LEFT TO N3, LEFT TO OLD DUTCH ROAD,	
12.30	KZPRERC27285	77 - DURBAN TO VEREENIGING		
	STREET), INTO I	E ROAD TAXI RANK, LEFT TO FIRST AVENUE, BE N3, PASS PIETERMARITZBURG, PASS MOOI RIVE ZOG STREET, LEFT TO UNION STREET, TO VER	R, PASS HARRISMITH, PASS WARDEN, LEFT T	O R54, LEFT TO R42, RIGHT TO
	RETURN ROUTE	<u>:</u>		
		GING TAXI RANK (RS022), RIGHT TO GENERAL H EFT TO OLD DUTCH ROAD, INTO JOHANNES NKO T TAXI RANK.		

		transport Department: Transport Province of KwaZulu-Natal		GAZETTE LGKZNG10-2023-JUN REGION: ALL			
1)	Application Nur	nber: APP0156786	2)	Gazette Number: LGKZNG10-2023-JUN			
3)	Applicant: SP Z ID NO. 77121258 Association: DU		4)	Applicant Address: 32 UMGENI CENTRE 273 UMNGENI ROAD DURBAN 4001			
5)	Existing Licence ID NO. NOT APF	Holder: NOT APPLICABLE	6)	Existing Licence Holder Address: NOT APPLICABLE			
7)	•• ••	ion: NEW OPERATING LICENCE	8)	Operating Licence Number: NOTAVAILABLE			
9) 11)	Vehicle Type: M Region: DURBA		10)	1 X 22 (SEATED) + 0 (STANDING)			
12.1	21004R11008Z10	049758 - DURBAN TO JOHANNESBURG		RG TO PARK CITY TAXI RANK NO. 2 DIRECT AND RETURN.			
	ROUTE: FROM C ALONG N3 BY P TROY STREET, I RETURN TRIP.	RABBE STREET / OSBORNE STREET TAXI RANK II ASSING PIETERMARTIZBURG, HARRISMITH TO M2 PLAIN STREET, WANDERERS STREET, TO WANDE	NTO FIRST AVENU 2 WEST JOHANNES RERS STREET TA	IE, EPSOME ROAD, UMGENI ROAD, LEOPOLD STREET, INTO AND SBURG, INTO AND ALONG HARROW ROAD, ANDERSON STREET,			
	AND ALONG M2 LEFT INTO ALBE	EAST, INTO AND ALONG N3 PASSING HARRISMITH RT STREET, UMGENI ROAD INTO CRABBE STREE	H, AND PIETERMAI	RITZBURG TO DURBAN, INTO OLD DUTCH ROAD, ALICE STREET,			
12.2	FROM CARTWR			OAD AND JOIN M4 PROCEED TO N2 AT BALLITO, PROCEED ALONG ROAD KRANSKOP TO KRANSKOP TAXI RANK AND RETURN.			
	ALONG M4 TO D		MGENI ROAD, RIG	S STANGER, INTO AND ALONG N2, JOIN M4 AT BALLITO, PROCEED HT INTO LEOPOLD STREET, RIGHT INTO WARWICK AVENUE, RIGH IK.			
12.3	21004R21004R00049746 - DURBAN TO MANGUZA FROM APPROVED TAXI RANKS IN DURBAN TO APPROVED TAXI RANKS IN MANGUZA DIRECT AND RETURN.						
	FROM CARTWRIGHT FLATS TAXI RANK INTO UMGENI ROAD TURN INTO ARGYLE ROAD AND JOIN M4 PROCEED TO N2 AT BALLITO, INTO AND ALONG N2, INTO AND ALONG R38, INTO AND ALONG R38 BY PASSING JOZINI INTO AND ALONG R22 TO KWANGWANASE, INTO MAIN ROAD KWANGWANASE TO KWANGWANASE TAXI RANK AND RETURN.						
	RETURN						
	BALLITO, PROCI		STREET, LEFT IN	ND ALONG R38 PASSING JOZINI, INTO AND ALONG N2, JOIN M4 AT TO UMGENI ROAD, RIGHT INTO LEOPOLD STREET, RIGHT INTO RTWRIGHT FLATS TAXI RANK.			
12.4	21004R21004R00 APPROVED TAX	21004R21004R00049751 - DURBAN TO PONGOLA APPROVED TAXI RANKS IN DURBAN TO APPROVED TAXI RANKS IN PONGOLA DIRECT AND RETURN.					
		GHT FLATS TAXI RANK, INTO UMGENI ROAD, INTO VING INTO PONGOLA TAXI RANK AND RETURN.	O ARGYLE ROAD J	OIN M4 PROCEED TO N2 AT BALLITO, INTO AND ALONG N2 TO			
	RETURN						
	UMGENI ROAD,			ALONG M4 TO DURBAN, RIGHT INTO ARGYLE ROAD, LEFT INTO SHT INTO ALICE STREET LEFT INTO ALBERT STREET, INTO			
12.5		0049757 - DURBAN TO FICKSBURG ED TAXI RANK IN DURBAN TO APPROVED TAXI RAI	NK IN FICKSBURG	DIRECT AND RETURN			
	HARRISMITH IN		FOURIESBERG, IN	GHT INTO AND ALONG LEOPOLD STREET INTO AND ALONG N3 TO ITO AND ALONG R26 TO FICKSBURG, INTO MC CABE STREET, INTO			
	RETURN TRIP.						
	FICKSBURG, INT			CABE STREET INTO AND ALONG R26, INTO AND ALONG R711 VIA BAN, INTO OLD DUTCH ROAD, ALICE STREET, LEFT INTO ALBERT			
	FROM FICKSBUI M13, JOIN N3 AT CARTWRIGHT F		PINETOWN INTO A	RS ONLY): ND ALONG OLD MAIN ROAD RIGHT INTO CROMPTON STREET TO JTCH ROAD, ALICE STREET LEFT INTO ALBERT STREET TO			
12.6		0049761 - CHARTER SERVICE: INTS WITHIN THE PROVINCE OF KZN ONLY. NO PI	ICKING UP OR SET	TING DOWN OF PASSENGERS EN ROUTE.			
12.7	FROM CRABBE			NUE / STAMFORDHILL ROAD INTO ARGYLE ROAD JOIN M4 AND ALONG R618 TO TAXI RANK AT HLABISA AND RETURN.			
	FROM HLABISA						

		transport		GAZETTE
2		Department:		
		Transport		
	Staticure AND	Province of KwaZulu-Nata	al	REGION: ALL
12.8	21004R2100BF1	0049739 - DURBAN TO LADYSMITH/ EI	MNAMBITHI	
			STREET INTO FIRST AVENUE, JOIN EPSOME ROAD, AT COLENSO JOIN N11 INTO LADYSMITH AND TURN	
	OLD DUTCH RO	AD, ALICE STREET, LEFT INTO ALBER	INTO N11, INTO AND ALONG R103, JOIN N3 AT COLE RT STREET, UMGENI ROAD TO CRABBE STREET TAX	
12.9			VED TAXI RANK IN MANDINI DIRECT AND RETURN	
	ALONG N2 UNTI		UMGENI ROAD TURN INTO ARGYLE ROAD AND JOIN ARNALL TO R102, INTO AND ALONG R102 TO R258 IN FAXI RANK AND RETURN.	
	RETURN TRIP.			
	ALONG R245, IN	ITO N2, JOIN M4 AT BALLITO, PROCEE	S MAIN ROAD FROM AMATIKULU, INTO R258, INTO AN ED ALONG M4 TO DURBAN, RIGHT INTO ARGYLE RO/ RIGHT INTO ALICE STREET, LEFT INTO ALBERT STRI	AD, LEFT INTO UMGENI ROAD, RIGHT INTO
12.10	21004R2100F510	0049737 - DURBAN TO NEWCASTLE		
	ALONG N3 AND		STREET, INTO FIRST AVENUE INTO EPSOME ROAD / O AND ALONG R103, INTO AND ALONG N11 TO NEW /CASTLE TAXI RANK AND RETURN.	
			STREET, INTO KIRKLAND STREET, INTO ALLEN STR DURBAN, INTO OLD DUTCH ROAD, ALICE STREET	EET, INTO AND ALONG N11, INTO AND ALONG
12.11			VED TAXI RANK IN STANGER DIRECT AND RE TURN	
			UMGENI ROAD TURN INTO ARGYLE ROAD AND JOIN CHIEF ALBERT LUTHULI STREET INTO BALCOMBE R	
	RETURN TRIP.			
	INTO R214 VIA U	JMHLALI , INTO AND ALONG M4 TO DU	NTO BALCOMBE ROAD, INTO CHIEF ALBERT LUTHUL JRBAN, INTO ARGYLE ROAD, LEFT INTO UMGENI RO LEFT INTO ALBERT STREET, INTO CARTWRIGHT FL	AD, RIGHT INTO LEOPOLD STREET, RIGHT
12.12		0049749 - DURBAN TO MKUZE ED TAXI RANK IN DURBAN TO APPRO'	VED TAXI RANK IN MKUZE DIRECT AND RETURN.	
			I ROAD TURN INTO ARGYLE ROAD AND JOIN M4 PRO ENUE TO MKUZE TAXI RANK AND RETURN.	DCEED TO N2 AT BALLITO, INTO AND ALONG
	RETURN			
	RIGHT INTO ARC		MAIN ROAD, INTO AND ALONG N2, JOIN M4 AT BALI D, RIGHT INTO LEOPOLD STREET, RIGHT INTO WAR TAXI RANK.	
12.13		0049743 - DURBAN TO MELMOTH ED TAXI RANKS IN DURBAN TO APPRO	OVED TAXI RANK IN MELMOTH DIRECT AND RETURN	۱.
			ORNE, INTO FIRST AVENUE / STAMFORDHILL ROAD I ALONG R66 TO MELMOTH, INTO AND VICTORIA STR	
	RETURN			
	DURBAN, RIGHT	INTO ARGYLE ROAD, LEFT INTO UM	, INTO AND ALONG R66, INTO AND ALONG N2, JOIN I GENI ROAD, RIGHT INTO LEOPOLD STREET, RIGHT I ROAD TO CRABBE STREET TAXI RANK.	
12.14	21004R22071P1	0049740 - DURBAN TO GINGINDLOVU		
	FROM APPROVE	ED TAXI RANK IN DURBAN TO APPRO	VED TAXI RANK IN GINGINDLOVU DIRECT AND RETU	IRN
	ROAD JOIN M4 F	PROCEED TO N2 AT BALLITO, PROCE	(I RANK, INTO OSBORNE STREET, INTO FIRST AVENI ED ALONG THE N2 TO R258, INTO AND ALONG R258 REET TO GINGINDLOVU TAXI RANK AND RETURN.	
	BALLITO, PROC	EED ALONG M4 TO DURBAN, RIGHT I	NK INTO MAIN STREET, INTO AND ALONG R102, INTO NTO ARGYLE ROAD, LEFT INTO UMGENI ROAD, RIGH I INTO ALBERT STREET, INTO UMGENI ROAD TO CR	IT INTO LEOPOLD STREET, RIGHT INTO

		transport		GAZETTE
2		Department:		•••
		Transport		LGKZNG10-2023-JUN
100	ANNUAL CALLS	Province of KwaZulu-Natal		REGION: ALL
12.15		0049747 - DURBAN TO MTUBATUBA ED TAXI RANK IN DURBAN TO APPROVED TAXI RAN	K IN MTUBATUBA DIRECT AND RETUR	RN
	PROCEED TO N2	RABBE STREET TAXI RANK, LEFT INTO OSBORNE 2 AT BALLITO, INTO AND ALONG N2 TO BHOBOZA F AD, INTO AND ALONG JOHN ROSS ROAD, INTO AND	OAD (MTUBATUBA) INTO AND ALONG	BHOBOZA ROAD, INTO AND ALONG
	RETURN TRIP.			
	INTO AND ALON INTO UMGENI R	ITUBATUBA TAXI RANK, INTO AND ALONG NYATHI G BHOBOZA ROAD, INTO AND ALONG N2, JOIN M4 OAD, RIGHT INTO LEOPOLD STREET, RIGHT INTO V TO CRABBE STREET TAXI RANK	AT BALLITO, PROCEED ALONG M4 TO	DURBAN, RIGHT INTO ARGYLE ROAD, LEFT
12.16		049752 - DURBAN TO NONGOMA ED TAXI RANK IN DURBAN TO APPROVED TAXI RAN	K IN NONGOMA .	
	FORWARD TRIP			
	M4 PROCEED TO	CRABBE STREET TAXI RANK LEFT INTO OSBORNE 5 O N2 AT BALLITO, INTO AND ALONG N2 TO R66, INT VASSING ULUNDI TO NONGOMA TAXI RANK AND RE	O AND ALONG R66 BY PASSING ESHO	
	RETURN TRIP.			
	AND ALONG N2, STREET, RIGHT	IONGOMA TAXI RANK, TURN INTO R66 BY PASSING JOIN M4 AT BALLITO, PROCEED ALONG M4 TO DUI INTO WARWICK AVENUE, RIGHT INTO ALICE STRE	RBAN, RIGHT INTO ARGYLE ROAD, LE	FT INTO UMGENI ROAD, RIGHT INTO LEOPOLD
12.17		0049733 - DURBAN TO DUNDEE		
	N3 AND PROCEE	STREET TAXI RANK, INTO OSBORNE STREET, INTO ED ALONG N3 TO R103 AT COLENSO, ALONG R103, ICTORIA STREET TAXI RANK IN DUNDEE AND RETI	JOIN N11 PROCEED TO R692 TO DUN	, UMGENI ROAD INTO LEOPOLD STREET JOIN NDEE INTO AND ALONG R68, INTO DUNDEE
		A STREET TAXI RANK INTO AND ALONG R68, INTO A AND ALONG N3 TO DURBAN, OLD DUTCH ROAD, A		
12.18		0049745 - DURBAN TO BABANANGO ED TAXI RANK IN DURBAN TO APPROVED TAXI RAN	K IN BABANANGO DIRECT AND RETU	RN.
		IGHT FLATS TAXI RANK INTO UMGENI ROAD TURN INTO AND ALONG R66, LEFT INTO AND ALONG R68		
	RETURN TRIP			
	INTO ARGYLE R	IGO TAXI RANK INTO AND ALONG R68, INTO AND A OAD, LEFT INTO UMGENI ROAD, RIGHT INTO LEOP TREET, TO CARTWRIGHT FLATS TAXI RANK.		
12.19		0049756 - DURBAN TO VRYHEID ED TAXI RANK IN DURBAN TO APPROVED TAXI RAN	K IN VRYHEID DIRECT AND RETURN	
	BALLITO INTO A	RABBE STREET TAXI RANK LEFT INTO OSBORNE S ND ALONG N2, TO R66 VIA GINGINDLOVU INTO AND ET AND TURN AT BOCRET STREET TO VRYHEID TA	ALONG R34 VIA MELMOTH AND CON	
	RETURN TRIP.			
	ALONG R66 VIA UMGENI ROAD,	/RYHEID TAXI RANK INTO BOCRET STREET, INTO S GINGINDLOVU, INTO AND ALONG N2, JOIN M4 AT B RIGHT INTO LEOPOLD STREET, RIGHT INTO WARW BE STREET TAXI RANK.	ALLITO, PROCEED ALONG M4 TO DUP	RBAN, RIGHT INTO ARGYLE ROAD, LEFT INTO
	NB: RETURN JOI THE RETURN TR WHEREUPON TH AUTHORITY.	URNEY RIP IS THE FORWARD TRIP IN REVERSE SAVE AND HE ROUTE SHALL BE AS CLOSE AS POSSIBLE TO T	EXCEPT WHERE ONE WAY STREETS HAT OF THE FORWARD TRIP AND AS	IN CITY AREAS DO NOT ALLOW THIS PRESCRIBED BY THE RELEVANT LOCAL
12.20	21004R2207TM1	0049736 - DURBAN TO HLUHLUWE		
	N2 AT BALLITO,	STREET TAXI RANK, INTO OSBORNE STREET, INTO INTO AND ALONG N2 TO R22 AT HLUHLUWE INTO N		
	<b>RIGHT INTO ARC</b>	E TAXI RANK, INTO MAIN ROAD, INTO AND ALONG F GYLE ROAD, LEFT INTO UMGENI ROAD, RIGHT INTO ERT STREET, INTO UMGENI ROAD TO CRABBE STRI	LEOPOLD STREET, RIGHT INTO WAF	BALLITO; PROCEED ALONG M4 TO DURBAN, RWICK AVENUE, RIGHT INTO ALICE STREET,
12.21	21004R2207W31	0049734 - DURBAN TO RICHARDS BAY		
	N2 AT BALLITO,	STREET TAXI RANK, INTO OSBORNE STREET, INTO INTO AND ALONG N2 TO R34, INTO AND ALONG R3 RDSBAY TAXI RANK AND RETURN.		
	ALONG N2, JOIN	SBAY TAXI RANK, INTO KRUGER RAND ROAD, INTO I M4 AT BALLITO, PROCEED ALONG M4 TO DURBAN INTO WARWICK AVENUE, RIGHT INTO ALICE STRE	, RIGHT INTO ARGYLE ROAD, LEFT IN	ITO UMGENI ROAD, RIGHT INTO LEOPOLD

		transport	GAZETTE
4		Department:	LGKZNG10-2023-JUN
4		Transport <b>Province of KwaZulu-Natal</b>	REGION: ALL
12.22		0049741 - DURBAN TO EMPANGENI ED TAXI RANK IN DURBAN TO APPROVED TAX	XI RANKS IN EMPANGENI DIRECT AND RETURN.
	N2 AT BALLITO,	STREET TAXI RANK, INTO OSBORNE STREET INTO AND ALONG N2 TO R66, INTO AND ALO OSS HIGHWAY TO EMPANGENI "A" TAXI RANI	, INTO FIRST AVENUE / STAMFORDHILL ROAD INTO ARGYLE ROAD JOIN M4 PROCEED TO NG R66 BY PASSING GINGINDLOVU, INTO ALONG R102 TO EMPANGENI, LEFT INTO AND < AND RETURN.
	RETURN		
	AND ALONG N2	, JOIN M4 AT BALLITO, PROCEED ALONG M4 1	OSS HIGHWAY, RIGHT INTO R102, INTO AND ALONG R66 BY PASSING GINGINDLOVU, INTO TO DURBAN, RIGHT INTO ARGYLE ROAD, LEFT INTO UMGENI ROAD, RIGHT INTO LEOPOLD STREET, LEFT INTO ALBERT STREET, INTO UMGENI ROAD TO CRABBE STREET TAXI
	N2 AT BALLITO,		, INTO FIRST AVENUE / STAMFORDHILL ROAD INTO ARGYLE ROAD JOIN M4 PROCEED TO NG R66 BY PASSING GINGINDLOVU INTO AND ALONG R102, INTO AND ALONG TANNER D RETURN.
	RETURN		
	N2, JOIN M4 AT INTO WARWICK	BALLITO, PROCEED ALONG M4 TO DURBAN, AVENUE, RIGHT INTO ALICE STREET, LEFT I	R ROAD, INTO AND ALONG R102, INTO AND ALONG R66 BY PASSING GINGINDLOVU, INTO RIGHT INTO ARGYLE ROAD, INTO UMGENI ROAD, RIGHT INTO LEOPOLD STREET, RIGHT NTO ALBERT STREET, INTO UMGENI ROAD TO CRABBE STREET TAXI RANK.
12.23	21004R7100MF1	0049760 - DURBAN TO WELKOM.	
	HARRISMITH, IN		ONG UMGENI ROAD, RIGHT INTO AND ALONG LEOPOLD STREET INTO AND ALONG N3 TO AL, INTO AND ALONG R70 VIA VENTERSBERG, INTO AND ALONG R73 VIA VIRGINIA INTO D TO TAXI RANK IN WELKOM AND RETURN.
	RETURN TRIP.		
	AND ALONG R7		THUSI ROAD, INTO AND ALONG POWER ROAD, INTO AND ALONG R73 VIA VIRGINIA, INTO IA SENEKAL AND BETHLEHEM, INTO HARRISMITH, INTO AND ALONG N3 TO DURBAN, INTO ET, INTO CARTWRIGHT FLATS TAXI RANK.
	ALTERNATIVEL	Y: VIA PINETOWN ON RETURN TRIPS TO DUR	BAN (DROP PASSENGERS ONLY).
			N INTO AND ALONG OLD MAIN ROAD RIGHT INTO CROMPTON STREET TO M13, JOIN N3 AT LD DUTCH ROAD, ALICE STREET TO CARTWRIGHT FLATS TAXI RANK.
	NB: RETURN JO THE RETURN TH	RIP IS THE FORWARD TRIP IN REVERSE SAVE	E AND EXCEPT WHERE ONE WAY STREETS IN CITY AREAS DO NOT ALLOW THIS WHER HAT OF THE FORWARD TRIP AND AS PRESCRIBED BY THE RELEVANT LOCAL AUTHORITY.
12.24		0049759 - DURBAN TO QWA QWA ED TAXI RANK IN DURBAN TO APPROVED TA	KI RANK IN QWAQWA DIRECT AND RETURN
	HARRISMITH FF AND RETURN.	ROM HARRISMITH ALONG R712, INTO AND AL	ONG UMGENI ROAD, INTO AND ALONG LEOPOLD STREET, INTO AND ALONG N3 TO ONG R57 TO PHUTHADITJABA INTO AND ALONG MAMPOI STREET TO QWAQWA TAXI RANK
	MAMPOI STREE	YINTO AND ALONG N3 TO R74, INTO AND A T TO QWAQWA TAXI RANK AND RETURN.	LONG R74, TO R712, INTO AND ALONG R712, INTO AND ALONG R57 TO PHUTHADITJABA,
	RETURN TRIP.		
	ALONG N3 TO D	DURBAN, INTO OLD DUTCH ROAD, ALICE STRI	20I STREET, INTO AND ALONG R57, INTO AND ALONG R712 TO HARRISMITH, INTO AND EET, LEFT INTO ALBERT STREET, INTO CARTWRIGHT FLATS TAXI RANK.
	ALTERNATIVEL	Y: VIA PINETOWN ON RETURN TRIPS TO DUR	BAN (DROP PASSENGERS ONLY).
	M13, JOIN N3 AT CARTWRIGHT F		TO PINETOWN INTO AND ALONG OLD MAIN ROAD RIGHT INTO CROMPTON STREET TO DURBAN INTO OLD DUTCH ROAD, ALICE STREET LEFT INTO ALBERT STREET TO
12.25	FROM CRABBE PROCEED TO N		, INTO FIRST AVENUE / STAMFORDHILL ROAD INTO ARGYLE ROAD AND JOIN M4 NTO AND ALONG R66 BY PASSING ESHOWE, INTO AND ALONG R34, RIGHT INTO AND O ULUNDI TAXI RANK AND RETURN.
	ESHOWE, INTO	AND ALONG N2, JOIN M4 AT BALLITO, PROCE STREET, RIGHT INTO WARWICK AVENUE, RIG	INTO AND ALONG R66, INTO AND ALONG R34, INTO AND ALONG R66 BY PASSING EED ALONG M4 TO DURBAN, RIGHT INTO ARGYLE ROAD, LEFT INTO UMGENI ROAD, RIGHT GHT INTO ALICE STREET, LEFT INTO ALBERT STREET, INTO UMGENI ROAD TO CRABBE
12.26	2206LS22071P1	0053699 - DURBAN TO GINGINDLOVU	
	FROM APPROVE	ED TAXI RANK IN DURBAN TO APPROVED TA	KI RANK IN GINGINDLOVU DIRECT AND RETURN.
	PROCEED TO N		STREET, INTO FIRST AVENUE/STAMFORDHILL ROAD INTO ARGYLE ROAD JOIN M4 R258, INTO AND ALONG R258, INTO AND ALONG ROAD R102 TO MAIN STREET, DLOVU TAXI RANK AND RETURN.
	RETURN TRIP.		
	DURBAN, RIGHT		, INTO AND ALONG R258, INTO N2, JOIN M4 AT BALLITO; PROCEED ALONG M4 TO )AD, RIGHT INTO LEOPOLD STREET, RIGHT INTO WARWICK AVENUE, RIGHT INTO ALICE O CRABBE STREET TAXI RANK.

		<b>transport</b> Department: Transport Province of KwaZulu-Natal		GAZETTE LGKZNG10-2023-JUN REGION: ALL
12.27		0049748 - DURBAN TO ESHOWE ED TAXI RANK IN DURBAN TO APPROVED "	TAXI RANK IN ESHOWE DIRECT AND RETURN.	
	PROCEED TO N		STREET INTO FIRST AVENUE / STAMFORDHII 66, INTO AND ALONG R66, TO ESHOWE, INTO .	
	RETURN			
	BALLITO, PROCI	EED ALONG M4 TO DURBAN, RIGHT INTO A	ND ALONG JOHN ROSS HIGHWAY, INTO AND ARGYLE ROAD, LEFT INTO UMGENI ROAD, RIC O ALBERT STREET, UMGENI ROAD TO CRABB	
12.28	KZPRERC27280	38 - DURBAN TO STANDERTON.		
	STREET), INTO I INTO LYELL STR MBEKI DRIVE, IN	N3, PASS MOOI RIVER OFF RAMP AND TUP REET, LYELL STREET BECOMES N11, PASS		
	RETURN ROUTE			
	TAMBO STREET MENTIONED BE	, LEFT TO N11 OFF RAMP AND TURN LEFT	D MONANI MASIYELA STREET, LEFT TO VRY S TO R103, PASS ROOSBOM AND COLENSO OP INTO JOHANNES NKOSI (ALICE STREET), LEF	F RAMP AND LEFT TO N3, PASS ALL PLACES
12.29	KZPRERC27282	83 - DURBAN TO WITBANK.		
	STREET), INTO I	N3, PASS MOOI RIVER OFF RAMP AND TUR REET, LYELL STREET BECOMING N11, PAS		
	RETURN ROUTE			
	AND LEFT TO R	103, PASS ROOSBOM AND COLENSO OFF	STREET, LEFT TO R544, RIGHT TO M35, LEFT T RAMP AND LEFT TO N3, LEFT TO OLD DUTCH IGENI ROAD, LEFT TO CRABBE STREET TAXI	ROAD, INTO JOHANNES NKOSI (ALICE
12.30	KZPRERC27285	77 - DURBAN TO VEREENIGING		
	STREET), INTO I	N3, PASS PIETERMARITZBURG, PASS MOO	JE, BECOMES EPSOM ROAD, WHICH BECOME DI RIVER, PASS HARRISMITH, PASS WARDEN, D VEREENIGING TAXI RANK (RS022) AND RETU	S INGUCE, RIGHT DAVID WEBSTER (LEOPOLD LEFT TO R54, LEFT TO R42, RIGHT TO JRN ON THE SAME ROUTE.
	RETURN ROUTE	<u>:</u>		
		EFT TO OLD DUTCH ROAD, INTO JOHANNE		ABOVE MENTIONED PLACES THAT ARE ON THE ALBERT STREET), INTO UMGENI ROAD, LEFT TO

		transport		GAZETTE
2		Department:		LGKZNG10-2023-JUN
4		Transport Province of KwaZulu-Natal		REGION: ALL
1)	Application Nun	nber: APP0156791	2)	Gazette Number: LGKZNG10-2023-JUN
	Applicant: SP Z ID NO. 77121258 Association: DU		4)	Applicant Address: 32 UMGENI CENTRE 273 UMNGENI ROAD DURBAN
	Existing Licence ID NO. NOT APF	9 Holder: NOT APPLICABLE PLICABLE	6)	4001 Existing Licence Holder Address: NOT APPLICABLE
7)	Type of applicat	ion: NEW OPERATING LICENCE	8)	Operating Licence Number: NOTAVAILABLE
9)	Vehicle Type: M Region: DURBA		10)	1 X 22 (SEATED) + 0 (STANDING)
12.1		0049758 - DURBAN TO JOHANNESBURG ED TAXI RANK IN DURBAN TO WANDERERS STREET, JO	HANNESBU	RG TO PARK CITY TAXI RANK NO. 2 DIRECT AND RETURN.
	ALONG N3 BY P		ST JOHANNE	JE, EPSOME ROAD, UMGENI ROAD, LEOPOLD STREET, INTO AND SBURG, INTO AND ALONG HARROW ROAD, ANDERSON STREET, XI RANK JOHANNESBURG AND RETURN.
	RETURN TRIP.			
	AND ALONG M2		D PIETERMA	T, ANDERSON STREET, INTO AND ALONG HARROW ROAD, INTO RITZBURG TO DURBAN, INTO OLD DUTCH ROAD, ALICE STREET, REET TAXI RANK.
12.2	21004R21004R00049732 - DURBAN TO KRANSKOP FROM CARTWRIGHT FLATS TAXI RANK, INTO UMGENI ROAD TURN INTO ARGYLE ROAD AND JOIN M4 PROCEED TO N2 AT BALLITO, PROCEED ALONG N2 INTO AND ALONG R74 BY PASSING STANGER TO KRANSKOP, RIGHT INTO MAIN ROAD KRANSKOP TO KRANSKOP TAXI RANK AND RETURN.			
	FROM KRANSKOP TAXI RANK, INTO MAIN ROAD, INTO AND ALONG R74 BY PASSING STANGER, INTO AND ALONG N2, JOIN M4 AT BALLITO, PROCEED ALONG M4 TO DURBAN, RIGHT INTO ARGYLE ROAD, LEFT INTO UMGENI ROAD, RIGHT INTO LEOPOLD STREET, RIGHT INTO WARWICK AVENUE, RIGH INTO ALICE STREET, LEFT INTO ALBERT STREET TO CARTWRIGHT FLATS TAXI RANK.			
12.3		)049746 - DURBAN TO MANGUZA ED TAXI RANKS IN DURBAN TO APPROVED TAXI RANKS	IN MANGUZ	A DIRECT AND RETURN.
	N2, INTO AND AI			DAD AND JOIN M4 PROCEED TO N2 AT BALLITO, INTO AND ALONG NG R22 TO KWANGWANASE, INTO MAIN ROAD KWANGWANASE
	RETURN			
	BALLITO, PROCE		EET, LEFT IN	ND ALONG R38 PASSING JOZINI, INTO AND ALONG N2, JOIN M4 AT TO UMGENI ROAD, RIGHT INTO LEOPOLD STREET, RIGHT INTO ARTWRIGHT FLATS TAXI RANK.
12.4		0049751 - DURBAN TO PONGOLA I RANKS IN DURBAN TO APPROVED TAXI RANKS IN PO	NGOLA DIRE	CT AND RETURN.
		GHT FLATS TAXI RANK, INTO UMGENI ROAD, INTO ARC NING INTO PONGOLA TAXI RANK AND RETURN.	GYLE ROAD J	IOIN M4 PROCEED TO N2 AT BALLITO, INTO AND ALONG N2 TO
	RETURN			
	UMGENI ROAD,			ALONG M4 TO DURBAN, RIGHT INTO ARGYLE ROAD, LEFT INTO GHT INTO ALICE STREET LEFT INTO ALBERT STREET, INTO
12.5		0049757 - DURBAN TO FICKSBURG ED TAXI RANK IN DURBAN TO APPROVED TAXI RANK IN	I FICKSBURG	DIRECT AND RETURN
	HARRISMITH INT		RIESBERG, IN	IGHT INTO AND ALONG LEOPOLD STREET INTO AND ALONG N3 TO NTO AND ALONG R26 TO FICKSBURG, INTO MC CABE STREET, INTO
	RETURN TRIP.			
	FICKSBURG, INT			CABE STREET INTO AND ALONG R26, INTO AND ALONG R711 VIA BAN, INTO OLD DUTCH ROAD, ALICE STREET, LEFT INTO ALBERT
	FROM FICKSBUI M13, JOIN N3 AT CARTWRIGHT FI		OWN INTO A	ERS ONLY): IND ALONG OLD MAIN ROAD RIGHT INTO CROMPTON STREET TO JTCH ROAD, ALICE STREET LEFT INTO ALBERT STREET TO
12.6		0049761 - CHARTER SERVICE: INTS WITHIN THE PROVINCE OF KZN ONLY. NO PICKIN	IG UP OR SE	TTING DOWN OF PASSENGERS EN ROUTE.

		transport	GAZETTE
4		Transport Province of KwaZulu-Natal	REGION: ALL
12.7		0049753 - DURBAN TO HLABISA	I
	FROM CRABBE	STREET TAXI RANK LEFT INTO OSBORNE STF 2 AT BALLITO, INTO AND ALONG N2 TO R618 /	REET, INTO FIRST AVENUE / STAMFORDHILL ROAD INTO ARGYLE ROAD JOIN M4 AT MTUBATUBA, INTO AND ALONG R618 TO TAXI RANK AT HLABISA AND RETURN.
	ROAD, LEFT INT		) ALONG N2, JOIN M4 AT BALLITO, PROCEED ALONG M4 TO DURBAN, RIGHT INTO ARGYLE EET, RIGHT INTO WARWICK AVENUE, RIGHT INTO ALICE STREET, LEFT INTO ALBERT
12.8	-	0049739 - DURBAN TO LADYSMITH/ EMNAMBI	ГНІ
			INTO FIRST AVENUE, JOIN EPSOME ROAD, UMGENI ROAD INTO LEOPOLD STREET, JOIN INSO JOIN N11 INTO LADYSMITH AND TURN AT QUEEN STREET TO LADYSMITH TAXI RANK
			11, INTO AND ALONG R103, JOIN N3 AT COLENSO, INTO AND ALONG N3 TO DURBAN, INTO ET, UMGENI ROAD TO CRABBE STREET TAXI RANK.
12.9		0049742 - DURBAN TO MANDENI ED TAXI RANK IN DURBAN TO APPROVED TAX	(I RANK IN MANDINI DIRECT AND RETURN
	ALONG N2 UNTI		II ROAD TURN INTO ARGYLE ROAD AND JOIN M4 PROCEED TO N2 AT BALLITO, INTO AND TO R102, INTO AND ALONG R102 TO R258 INTO MANDINI, INTO AND ALONG MAIN ROAD IK AND RETURN.
	RETURN TRIP.		
	ALONG R245, IN	TO N2, JOIN M4 AT BALLITO, PROCEED ALON	IOAD FROM AMATIKULU, INTO R258, INTO AND ALONG R102 VIA DARNALL INTO AND G M4 TO DURBAN, RIGHT INTO ARGYLE ROAD, LEFT INTO UMGENI ROAD, RIGHT INTO ITO ALICE STREET. LEFT INTO ALBERT STREET TO CARTWRIGHT FLATS TAXI RANK.
12.10		0049737 - DURBAN TO NEWCASTLE	
	ALONG N3 AND		, INTO FIRST AVENUE INTO EPSOME ROAD AND TURN INTO LEOPOLD STREET, INTO AND LONG R103, INTO AND ALONG N11 TO NEWCASTLE, TURN INTO ALLEN STREET, INTO E TAXI RANK AND RETURN.
	R103, JOIN N3 A	T COLENSO, INTO AND ALONG N3 TO DURBA	F, INTO KIRKLAND STREET, INTO ALLEN STREET, INTO AND ALONG N11, INTO AND ALONG N, INTO OLD DUTCH ROAD, ALICE STREET
12.11		0049750 - DURBAN TO STANGER ED TAXI RANK IN DURBAN TO APPROVED TAX	I RANK IN STANGER DIRECT AND RE TURN
			II ROAD TURN INTO ARGYLE ROAD AND JOIN M4, INTO AND ALONG M4, INTO R214 VIA BERT LUTHULI STREET INTO BALCOMBE ROAD TO KWA DUKUZA/STANGER TAXI RANK
	RETURN TRIP.		
	INTO R214 VIA L INTO WARWICK	JMHLALI , INTO AND ALONG M4 TO DURBAN, I AVENUE, RIGHT INTO ALICE STREET LEFT IN	.COMBE ROAD, INTO CHIEF ALBERT LUTHULI STREET, JOIN THE R102 VIA SHAKASKRAAL, NTO ARGYLE ROAD, LEFT INTO UMGENI ROAD, RIGHT INTO LEOPOLD STREET, RIGHT ITO ALBERT STREET, INTO CARTWRIGHT FLATS TAXI RANK.
12.12		0049749 - DURBAN TO MKUZE ED TAXI RANK IN DURBAN TO APPROVED TAX	(I RANK IN MKUZE DIRECT AND RETURN.
		IGHT FLATS TAXI RANK INTO UMGENI ROAD 1 MKUZE MAIN ROAD, INTO EAGLE AVENUE TO	TURN INTO ARGYLE ROAD AND JOIN M4 PROCEED TO N2 AT BALLITO, INTO AND ALONG MKUZE TAXI RANK AND RETURN.
	RETURN		
	RIGHT INTO ARC		OAD, INTO AND ALONG N2, JOIN M4 AT BALLITO, PROCEED ALONG M4 TO DURBAN, T INTO LEOPOLD STREET, RIGHT INTO WARWICK AVENUE, RIGHT INTO ALICE STREET, INK.
12.13		0049743 - DURBAN TO MELMOTH ED TAXI RANKS IN DURBAN TO APPROVED TA	XI RANK IN MELMOTH DIRECT AND RETURN.
			TO FIRST AVENUE / STAMFORDHILL ROAD INTO ARGYLE ROAD JOIN M4 PROCEED TO N2 R66 TO MELMOTH, INTO AND VICTORIA STREET TO MELMOTH TAXI RANK AND RETURN.
	RETURN		
	DURBAN, RIGHT		ND ALONG R66, INTO AND ALONG N2, JOIN M4 AT BALLITO; PROCEED ALONG M4 TO DAD, RIGHT INTO LEOPOLD STREET, RIGHT IN TO WARWICK AVENUE, RIGHT INTO ALICE D CRABBE STREET TAXI RANK.
12.14		0049740 - DURBAN TO GINGINDLOVU	
	ROAD JOIN M4 F		INTO OSBORNE STREET, INTO FIRST AVENUE / STAMFORDHILL ROAD INTO ARGYLE NG THE N2 TO R258, INTO AND ALONG R258, INTO AND ALONG ROAD R102 TO MAIN ) GINGINDLOVU TAXI RANK AND RETURN.
	BALLITO, PROCI	EED ALONG M4 TO DURBAN, RIGHT INTO ARC	MAIN STREET, INTO AND ALONG R102, INTO AND ALONG R258, INTO N2, JOIN M4 AT GYLE ROAD, LEFT INTO UMGENI ROAD, RIGHT INTO LEOPOLD STREET, RIGHT INTO LBERT STREET, INTO UMGENI ROAD TO CRABBE STREET TAXI RANK.

		transport	GAZETTE	
22		Department:		
		Transport	REGION: ALL	
	Staticure South	Province of KwaZulu-Natal	REGION: ALL	
12.15			KI RANK IN MTUBATUBA DIRECT AND RETURN	
	PROCEED TO N	2 AT BALLITO, INTO AND ALONG N2 TO BHOB	ORNE STREET INTO FIRST AVENUE / STAMFORDHILL ROAD INTO ARGYLE ROAD JO OZA ROAD (MTUBATUBA) INTO AND ALONG BHOBOZA ROAD, INTO AND ALONG O AND ALONG NYATHI ROAD TO MTUBATUBA TAXI RANK AND RETURN.	NN M4
	RETURN TRIP.			
	INTO AND ALON INTO UMGENI R	IG BHOBOZA ROAD, INTO AND ALONG N2, JO	(ATHI ROAD, INTO AND ALONG JOHN ROSS ROAD, INTO AND ALONG RIVERVIEW RO IN M4 AT BALLITO, PROCEED ALONG M4 TO DURBAN, RIGHT INTO ARGYLE ROAD, L INTO WARWICK AVENUE, RIGHT INTO ALICE STREET, LEFT INTO ALBERT STREET,	
12.16		1049752 - DURBAN TO NONGOMA ED TAXI RANK IN DURBAN TO APPROVED TA)	KI RANK IN NONGOMA .	
	FORWARD TRIP	'.		
	M4 PROCEED TO		)RNE STREET, INTO FIRST AVENUE / STAMFORDHILL ROAD INTO ARGYLE ROAD AN 66, INTO AND ALONG R66 BY PASSING ESHOWE, INTO AND ALONG R34, TURN TO R6 ND RETURN.	
	RETURN TRIP.			
	AND ALONG N2,	, JOIN M4 AT BALLITO, PROCEED ALONG M4 T	SSING ULUNDI, INTO AND ALONG R34, INTO AND ALONG R66 BY PASSING ESHOWE O DURBAN, RIGHT INTO ARGYLE ROAD, LEFT INTO UMGENI ROAD, RIGHT INTO LE STREET, LEFT INTO ALBERT STREET, UMGENI ROAD, TO CRABBE STREET TAXI RA	OPOLD
12.17	21004R2207BP1	0049733 - DURBAN TO DUNDEE		
	N3 AND PROCE		; INTO FIRST AVENUE JOIN EPSOME ROAD, UMGENI ROAD INTO LEOPOLD STREET R103, JOIN N11 PROCEED TO R692 TO DUNDEE INTO AND ALONG R68, INTO DUND ) RETURN.	
			NTO AND ALONG R692, INTO AND ALONG N11, INTO AND ALONG R103, JOIN N3 AT DAD, ALICE STREET, LEFT INTO ALBERT STREET, UMGENI ROAD TO CRABBE STREE	ET
12.18		0049745 - DURBAN TO BABANANGO ED TAXI RANK IN DURBAN TO APPROVED TA〉	KI RANK IN BABANANGO DIRECT AND RETURN.	
			TURN INTO ARGYLE ROAD AND JOIN M4 PROCEED TO N2 AT BALLITO, INTO AND AL IG R68 TO TAXI RANK AT BABANANGO AND RETURN.	ONG
	RETURN TRIP			
	INTO ARGYLE R		AND ALONG R66, INTO N2, JOIN M4 AT BALLITO; PROCEED ALONG M4 TO DURBAN, LEOPOLD STREET, RIGHT INTO WARWICK AVENUE, RIGHT INTO ALICE STREET, LE	
12.19		0049756 - DURBAN TO VRYHEID ED TAXI RANK IN DURBAN TO APPROVED TA) 9.	KI RANK IN VRYHEID DIRECT AND RETURN	
	BALLITO INTO A		ORNE STREET, INTO FIRST AVENUE, STAMFORDHILL ROAD JOIN M4 PROCEED TO N O AND ALONG R34 VIA MELMOTH AND CONTINUE TO VRYHEID EAST ON R34 JOIN EID TAXI RANK AND RETURN.	J2 AT
	RETURN TRIP.			
	ALONG R66 VIA UMGENI ROAD,	GINGINDLOVU, INTO AND ALONG N2, JOIN M	NTO STRETCH STREET, INTO R34 WEST, INTO AND ALONG R34 VIA MELMOTH, INTO 4 AT BALLITO, PROCEED ALONG M4 TO DURBAN, RIGHT INTO ARGYLE ROAD, LEFT WARWICK AVENUE, RIGHT INTO ALICE STREET, LEFT INTO ALBERT STREET, UMGE	INTO
		RIP IS THE FORWARD TRIP IN REVERSE SAVE	AND EXCEPT WHERE ONE WAY STREETS IN CITY AREAS DO NOT ALLOW THIS TO THAT OF THE FORWARD TRIP AND AS PRESCRIBED BY THE RELEVANT LOCAL	L
12.20	21004R2207TM1	0049736 - DURBAN TO HLUHLUWE		
	N2 AT BALLITO,		, INTO FIRST AVENUE / STAMFORDHILL ROAD INTO ARGYLE ROAD JOIN M4 PROCE INTO MAIN ROAD HLULUWE, INTO HLULUWE TAXI RANK AND RETURN.	ED TO
	RIGHT INTO ARC		ONG R22, INTO AND ALONG N2, JOIN M4 AT BALLITO; PROCEED ALONG M4 TO DUR T INTO LEOPOLD STREET, RIGHT INTO WARWICK AVENUE, RIGHT INTO ALICE STRE E STREET TAXI RANK	
12.21	21004R2207W31	10049734 - DURBAN TO RICHARDS BAY		
	N2 AT BALLITO,		; INTO FIRST AVENUE / STAMFORDHILL ROAD INTO ARGYLE ROAD JOIN M4 PROCE NG R34 (JOHN ROSS HIGHWAY), INTO AND ALONG BULLION ROAD, INTO KRUGER R	
	ALONG N2, JOIN	M4 AT BALLITO, PROCEED ALONG M4 TO DU	), INTO AND ALONG BULLION ROAD, ALONG R34 (JOHN ROSS HIGHWAY), INTO AND JRBAN, RIGHT INTO ARGYLE ROAD, LEFT INTO UMGENI ROAD, RIGHT INTO LEOPOL STREET, LEFT INTO ALBERT STREET, INTO UMGENI ROAD INTO CRABBE STREET 1	LD

		transport	GAZET	тс
2		Department:		
		Transport		23-JUN
	And And And	Province of KwaZulu-Natal	REGION: ALL	
12.22		0049741 - DURBAN TO EMPANGENI ED TAXI RANK IN DURBAN TO APPROVI	ED TAXI RANKS IN EMPANGENI DIRECT AND RETURN.	
	N2 AT BALLITO,		TREET, INTO FIRST AVENUE / STAMFORDHILL ROAD INTO ARGYLE RO. D ALONG R66 BY PASSING GINGINDLOVU, INTO ALONG R102 TO EMPA I RANK AND RETURN.	
	RETURN			
	AND ALONG N2	, JOIN M4 AT BALLITO, PROCEED ALON	DHN ROSS HIGHWAY, RIGHT INTO R102, INTO AND ALONG R66 BY PAS: G M4 TO DURBAN, RIGHT INTO ARGYLE ROAD, LEFT INTO UMGENI RO ALICE STREET, LEFT INTO ALBERT STREET, INTO UMGENI ROAD TO C	AD, RIGHT INTO LEOPOLD
	N2 AT BALLITO,		TREET, INTO FIRST AVENUE / STAMFORDHILL ROAD INTO ARGYLE RO D ALONG R66 BY PASSING GINGINDLOVU INTO AND ALONG R102, INTO AIL AND RETURN.	
	RETURN			
	N2, JOIN M4 AT INTO WARWICK	BALLITO, PROCEED ALONG M4 TO DUF AVENUE, RIGHT INTO ALICE STREET, I	ANNER ROAD, INTO AND ALONG R102, INTO AND ALONG R66 BY PASSI RBAN, RIGHT INTO ARGYLE ROAD, INTO UMGENI ROAD, RIGHT INTO LE LEFT INTO ALBERT STREET, INTO UMGENI ROAD TO CRABBE STREET	EOPOLD STREET, RIGHT
12.23		10049760 - DURBAN TO WELKOM.		
	HARRISMITH, IN	TO AND ALONG N5 VIA BETHLEHEM, S	IND ALONG UMGENI ROAD, RIGHT INTO AND ALONG LEOPOLD STREE" ENEKAL, INTO AND ALONG R70 VIA VENTERSBERG, INTO AND ALONG 51 ROAD TO TAXI RANK IN WELKOM AND RETURN.	
	RETURN TRIP.			
	AND ALONG R7	0 VIA VENTERSBERG, INTO AND ALONO	N/ MOTHUSI ROAD, INTO AND ALONG POWER ROAD, INTO AND ALONG G N5 VIA SENEKAL AND BETHLEHEM, INTO HARRISMITH, INTO AND ALC STREET, INTO CARTWRIGHT FLATS TAXI RANK.	
	ALTERNATIVEL	Y: VIA PINETOWN ON RETURN TRIPS TO	D DURBAN (DROP PASSENGERS ONLY).	
			ETOWN INTO AND ALONG OLD MAIN ROAD RIGHT INTO CROMPTON ST NTO OLD DUTCH ROAD, ALICE STREET TO CARTWRIGHT FLATS TAXI F	
	NO PASSENGER NB: RETURN JO	RS TO BE PICKED UP IN PINETOWN. DURNEY		
			E SAVE AND EXCEPT WHERE ONE WAY STREETS IN CITY AREAS DO N E TO THAT OF THE FORWARD TRIP AND AS PRESCRIBED BY THE RELE	
12.24			ED TAXI RANK IN QWAQWA DIRECT AND RETURN	
			ND ALONG UMGENI ROAD, INTO AND ALONG LEOPOLD STREET, INTO ND ALONG R57 TO PHUTHADITJABA INTO AND ALONG MAMPOI STREE	
		YINTO AND ALONG N3 TO R74, INTO T TO QWAQWA TAXI RANK AND RETUR	AND ALONG R74, TO R712, INTO AND ALONG R712, INTO AND ALONG F N.	R57 TO PHUTHADITJABA,
	RETURN TRIP.			
			MAMPOI STREET, INTO AND ALONG R57, INTO AND ALONG R712 TO H E STREET, LEFT INTO ALBERT STREET, INTO CARTWRIGHT FLATS TAX	
			O DURBAN (DROP PASSENGERS ONLY).	
	M13, JOIN N3 AT CARTWRIGHT F		S M13 TO PINETOWN INTO AND ALONG OLD MAIN ROAD RIGHT INTO CE N3 TO DURBAN INTO OLD DUTCH ROAD, ALICE STREET LEFT INTO ALE	
12.25	2206LS2206YW1	10049731 - DURBAN TO MAHLABATHINI		
	PROCEED TO N	2 AT BALLITO, INTO AND ALONG N2 TO	TREET, INTO FIRST AVENUE / STAMFORDHILL ROAD INTO ARGYLE RO. R66, INTO AND ALONG R66 BY PASSING ESHOWE, INTO AND ALONG F REET TO ULUNDI TAXI RANK AND RETURN.	
	ESHOWE, INTO	AND ALONG N2, JOIN M4 AT BALLITO, F STREET, RIGHT INTO WARWICK AVENU	REET, INTO AND ALONG R66, INTO AND ALONG R34, INTO AND ALONG ROCEED ALONG M4 TO DURBAN, RIGHT INTO ARGYLE ROAD, LEFT IN JE, RIGHT INTO ALICE STREET, LEFT INTO ALBERT STREET, INTO UMG	ITO UMGENI ROAD, RIGHT
12.26		0053699 - DURBAN TO GINGINDLOVU		
			ED TAXI RANK IN GINGINDLOVU DIRECT AND RETURN.	
	PROCEED TO N		ORNE STREET, INTO FIRST AVENUE/STAMFORDHILL ROAD INTO ARG` 12 TO R258, INTO AND ALONG R258, INTO AND ALONG ROAD R102 TO N INGINDLOVU TAXI RANK AND RETURN.	
	RETURN TRIP.			
	DURBAN, RIGHT		TREET, INTO AND ALONG R258, INTO N2, JOIN M4 AT BALLITO; PROCEE ENI ROAD, RIGHT INTO LEOPOLD STREET, RIGHT INTO WARWICK AVE DAD TO CRABBE STREET TAXI RANK.	

		transport		GAZETTE
02		Department:		LGKZNG10-2023-JUN
		Transport		
	ADDIALON SALIS	Province of KwaZulu-Natal		REGION: ALL
12.27		0049748 - DURBAN TO ESHOWE ED TAXI RANK IN DURBAN TO APPROVE	ED TAXI RANK IN ESHOWE DIRECT AND RETUR	Ν.
	PROCEED TO N		NE STREET INTO FIRST AVENUE / STAMFORDH D R66, INTO AND ALONG R66, TO ESHOWE, INT( N.	
	RETURN			
	BALLITO, PROCI	EED ALONG M4 TO DURBAN, RIGHT INT	O AND ALONG JOHN ROSS HIGHWAY, INTO AN O ARGYLE ROAD, LEFT INTO UMGENI ROAD, R NTO ALBERT STREET, UMGENI ROAD TO CRAE	
12.28	KZPRERC27280	38 - DURBAN TO STANDERTON.		
	STREET), INTO I INTO LYELL STR MBEKI DRIVE, IN	N3, PASS MOOI RIVER OFF RAMP AND REET, LYELL STREET BECOMES N11, PA		
	RETURN ROUTE			
	TAMBO STREET MENTIONED BE	, LEFT TO N11 OFF RAMP AND TURN LE	AD, INTO JOHANNES NKOSI (ALICE STREET), LE	OFF RAMP AND LEFT TO N3, PASS ALL PLACES
12.29	KZPRERC27282	83 - DURBAN TO WITBANK.		
	STREET), INTO I INTO LYELL STR	N3, PASS MOOI RIVER OFF RAMP AND REET, LYELL STREET BECOMING N11, P	TURN RIGHT TO R103, PASS COLENSO, PASS R ASS LADYSMITH, PASS NEWCASTLE, PASS CH	MES INGUCE, RIGHT DAVID WEBSTER (LEOPOLD ROOSBOM OFF RAMP AND TURN RIGHT TO N11, IARLESTOWN, PASS VOLKSRUST, PASS TO BEAUTY AVENUE, TO DUVAN TAXI RANK IN
	RETURN ROUTE	Ε.		
	AND LEFT TO R	103, PASS ROOSBOM AND COLENSO O	Y STREET, LEFT TO R544, RIGHT TO M35, LEFT FF RAMP AND LEFT TO N3, LEFT TO OLD DUTC IMNGENI ROAD, LEFT TO CRABBE STREET TAX	H ROAD, INTO JOHANNES NKOSI (ALICE
12.30	KZPRERC27285	77 - DURBAN TO VEREENIGING		
	STREET), INTO I	N3, PASS PIETERMARITZBURG, PASS N	ENUE, BECOMES EPSOM ROAD, WHICH BECON 1001 RIVER, PASS HARRISMITH, PASS WARDEN , TO VEREENIGING TAXI RANK (RS022) AND RE	
	RETURN ROUTE	1		
		EFT TO OLD DUTCH ROAD, INTO JOHAN		L ABOVE MENTIONED PLACES THAT ARE ON THE (ALBERT STREET), INTO UMGENI ROAD, LEFT TO

1		transport		GAZETTE		
2		Transport		LGKZNG10-2023-JUN REGION: ALL		
	AUGULAUSE SAUG	Province of KwaZulu-Natal				
1) 3)	Application Nur Applicant: TH N	nber: APP0156799	2) 4)	Gazette Number: LGKZNG10-2023-JUN Applicant Address:		
3)	ID NO. 48062656		-,	SUITE 32 UMNGENI CENTRE 273 UMNGENI ROAD 4001		
5)	Existing Licence ID NO. NOT APP	e Holder: NOT APPLICABLE PLICABLE	6)	Existing Licence Holder Address: NOT APPLICABLE		
7)	Type of applicat	tion: NEW OPERATING LICENCE	8)	Operating Licence Number: NOTAVAILABLE		
9)	Vehicle Type: M		10)	1 X 15 (SEATED) + 0 (STANDING)		
11) 12.1	Region: DURBA	N CENTRAL 0049758 - DURBAN TO JOHANNESBURG				
12.1			HANNESBUF	RG TO PARK CITY TAXI RANK NO. 2 DIRECT AND RETURN.		
	ROUTE: FROM CRABBE STREET / OSBORNE STREET TAXI RANK INTO FIRST AVENUE, EPSOME ROAD, UMGENI ROAD, LEOPOLD STREET, INTO AND ALONG N3 BY PASSING PIETERMARTIZBURG, HARRISMITH TO M2 WEST JOHANNESBURG, INTO AND ALONG HARROW ROAD, ANDERSON STREET, TROY STREET, PLAIN STREET, WANDERERS STREET, TO WANDERERS STREET TAXI RANK JOHANNESBURG AND RETURN.					
	RETURN TRIP.					
	AND ALONG M2 LEFT INTO ALBE	EAST, INTO AND ALONG N3 PASSING HARRISMITH, AN RT STREET, UMGENI ROAD INTO CRABBE STREET / OS	D PIETERMA	T, ANDERSON STREET, INTO AND ALONG HARROW ROAD, INTO RITZBURG TO DURBAN, INTO OLD DUTCH ROAD, ALICE STREET, EET TAXI RANK.		
12.2	FROM CARTWR			OAD AND JOIN M4 PROCEED TO N2 AT BALLITO, PROCEED ALONG ROAD KRANSKOP TO KRANSKOP TAXI RANK AND RETURN.		
	ALONG M4 TO D		NI ROAD, RIG	3 STANGER, INTO AND ALONG N2, JOIN M4 AT BALLITO, PROCEED HT INTO LEOPOLD STREET, RIGHT INTO WARWICK AVENUE, RIGHT IK.		
12.3		0049746 - DURBAN TO MANGUZA ED TAXI RANKS IN DURBAN TO APPROVED TAXI RANKS	IN MANGUZ	A DIRECT AND RETURN.		
	N2, INTO AND A			AAD AND JOIN M4 PROCEED TO N2 AT BALLITO, INTO AND ALONG ING R22 TO KWANGWANASE, INTO MAIN ROAD KWANGWANASE		
	RETURN					
	BALLITO, PROC		EET, LEFT IN	ND ALONG R38 PASSING JOZINI, INTO AND ALONG N2, JOIN M4 AT TO UMGENI ROAD, RIGHT INTO LEOPOLD STREET, RIGHT INTO RTWRIGHT FLATS TAXI RANK.		
12.4		0049751 - DURBAN TO PONGOLA II RANKS IN DURBAN TO APPROVED TAXI RANKS IN POI	NGOLA DIRE	CT AND RETURN.		
		IGHT FLATS TAXI RANK, INTO UMGENI ROAD, INTO ARG NING INTO PONGOLA TAXI RANK AND RETURN.	GYLE ROAD J	OIN M4 PROCEED TO N2 AT BALLITO, INTO AND ALONG N2 TO		
	RETURN					
	UMGENI ROAD,			ALONG M4 TO DURBAN, RIGHT INTO ARGYLE ROAD, LEFT INTO 3HT INTO ALICE STREET LEFT INTO ALBERT STREET, INTO		
12.5		0049757 - DURBAN TO FICKSBURG ED TAXI RANK IN DURBAN TO APPROVED TAXI RANK IN	FICKSBURG	DIRECT AND RETURN		
	HARRISMITH IN		RIESBERG, IN	GHT INTO AND ALONG LEOPOLD STREET INTO AND ALONG N3 TO ITO AND ALONG R26 TO FICKSBURG, INTO MC CABE STREET, INTO		
	RETURN TRIP.					
	FICKSBURG, INT			CABE STREET INTO AND ALONG R26, INTO AND ALONG R711 VIA 3AN, INTO OLD DUTCH ROAD, ALICE STREET, LEFT INTO ALBERT		
	FROM FICKSBU M13, JOIN N3 AT CARTWRIGHT F		OWN INTO A	RS ONLY): ND ALONG OLD MAIN ROAD RIGHT INTO CROMPTON STREET TO ITCH ROAD, ALICE STREET LEFT INTO ALBERT STREET TO		
12.6		0049761 - CHARTER SERVICE: NNTS WITHIN THE PROVINCE OF KZN ONLY. NO PICKIN	G UP OR SET	TING DOWN OF PASSENGERS EN ROUTE.		
12.7	FROM CRABBE			NUE / STAMFORDHILL ROAD INTO ARGYLE ROAD JOIN M4 AND ALONG R618 TO TAXI RANK AT HLABISA AND RETURN.		
	ROAD, LEFT INT			T BALLITO, PROCEED ALONG M4 TO DURBAN, RIGHT INTO ARGYLE WICK AVENUE, RIGHT INTO ALICE STREET, LEFT INTO ALBERT		

		transport		GAZETTE
222		Department:	-	LGKZNG10-2023-JUN
	N/AL	Transport		
10	ANNIE ANNIE	Province of KwaZulu-Nat	al	REGION: ALL
12.8	21004R2100BF1	0049739 - DURBAN TO LADYSMITH/ E	MNAMBITHI	
			STREET INTO FIRST AVENUE, JOIN EPSOME ROA AT COLENSO JOIN N11 INTO LADYSMITH AND TUP	
	OLD DUTCH RO	OAD, ALICE STREET, LEFT INTO ALBEI	, INTO N11, INTO AND ALONG R103, JOIN N3 AT CC RT STREET, UMGENI ROAD TO CRABBE STREET T	
12.9			OVED TAXI RANK IN MANDINI DIRECT AND RETURN	N
	ROUTE: FROM CARTWRIGHT FLATS TAXI RANK INTO UMGENI ROAD TURN INTO ARGYLE ROAD AND JOIN M4 PROCEED TO N2 AT BALLITO, INTO AND ALONG N2 UNTIL R245, INTO AND ALONG R245 VIA DARNALL TO R102, INTO AND ALONG R102 TO R258 INTO MANDINI, INTO AND ALONG MAIN ROAD MANDINI TO AMATIKULU RANKING AT THE MANDINI TAXI RANK AND RETURN.			
	RETURN TRIP.			
	ALONG R245, IN	TO N2, JOIN M4 AT BALLITO, PROCE	G MAIN ROAD FROM AMATIKULU, INTO R258, INTC ED ALONG M4 TO DURBAN, RIGHT INTO ARGYLE F RIGHT INTO ALICE STREET, LEFT INTO ALBERT S	ROAD, LEFT INTO UMGENI ROAD, RIGHT INTO
12.10	21004R2100F51	0049737 - DURBAN TO NEWCASTLE		
	ALONG N3 AND		: STREET, INTO FIRST AVENUE INTO EPSOME ROA TO AND ALONG R103, INTO AND ALONG N11 TO NE WCASTLE TAXI RANK AND RETURN.	
			R STREET, INTO KIRKLAND STREET, INTO ALLEN S O DURBAN, INTO OLD DUTCH ROAD, ALICE STREE	
12.11			OVED TAXI RANK IN STANGER DIRECT AND RE TUI	RN
			D UMGENI ROAD TURN INTO ARGYLE ROAD AND J CHIEF ALBERT LUTHULI STREET INTO BALCOMBE	
	RETURN TRIP.			
	INTO R214 VIA U	UMHLALI , INTO AND ALONG M4 TO D	INTO BALCOMBE ROAD, INTO CHIEF ALBERT LUTH URBAN, INTO ARGYLE ROAD, LEFT INTO UMGENI T LEFT INTO ALBERT STREET, INTO CARTWRIGHT	ROAD, RIGHT INTO LEOPOLD STREET, RIGHT
12.12		0049749 - DURBAN TO MKUZE ED TAXI RANK IN DURBAN TO APPRC	OVED TAXI RANK IN MKUZE DIRECT AND RETURN.	
			NI ROAD TURN INTO ARGYLE ROAD AND JOIN M4 F ENUE TO MKUZE TAXI RANK AND RETURN.	PROCEED TO N2 AT BALLITO, INTO AND ALONG
	RETURN			
	RIGHT INTO AR		O MAIN ROAD, INTO AND ALONG N2, JOIN M4 AT B AD, RIGHT INTO LEOPOLD STREET, RIGHT INTO W S TAXI RANK.	
12.13		0049743 - DURBAN TO MELMOTH ED TAXI RANKS IN DURBAN TO APPR	ROVED TAXI RANK IN MELMOTH DIRECT AND RETU	JRN.
			ORNE, INTO FIRST AVENUE / STAMFORDHILL ROA ) ALONG R66 TO MELMOTH, INTO AND VICTORIA S	
	RETURN			
	DURBAN, RIGH	T INTO ARGYLE ROAD, LEFT INTO UN	T, INTO AND ALONG R66, INTO AND ALONG N2, JO /IGENI ROAD, RIGHT INTO LEOPOLD STREET, RIGH ROAD TO CRABBE STREET TAXI RANK.	
12.14	21004R22071P1	0049740 - DURBAN TO GINGINDLOVU		
			OVED TAXI RANK IN GINGINDLOVU DIRECT AND RE	
	ROAD JOIN M4	PROCEED TO N2 AT BALLITO, PROCE	XI RANK, INTO OSBORNE STREET, INTO FIRST AV EED ALONG THE N2 TO R258, INTO AND ALONG R REET TO GINGINDLOVU TAXI RANK AND RETURN	258, INTO AND ALONG ROAD R102 TO MAIN
	BALLITO, PROC	EED ALONG M4 TO DURBAN, RIGHT I	NK INTO MAIN STREET, INTO AND ALONG R102, II INTO ARGYLE ROAD, LEFT INTO UMGENI ROAD, R T INTO ALBERT STREET, INTO UMGENI ROAD TO	IGHT INTO LEOPOLD STREET, RIGHT INTO

		transport		GAZETTE
200		Department:		•••
		Transport		LGKZNG10-2023-JUN
	ALTER ALTER	Province of KwaZulu-Natal		REGION: ALL
12.15		0049747 - DURBAN TO MTUBATUBA ED TAXI RANK IN DURBAN TO APPROVED TAXI RAN	K IN MTUBATUBA DIRECT AND RETU	RN
	PROCEED TO N2	RABBE STREET TAXI RANK, LEFT INTO OSBORNE 2 AT BALLITO, INTO AND ALONG N2 TO BHOBOZA R AD, INTO AND ALONG JOHN ROSS ROAD, INTO AND	OAD (MTUBATUBA) INTO AND ALONG	G BHOBOZA ROAD, INTO AND ALONG
	RETURN TRIP.			
	INTO AND ALON INTO UMGENI R	ITUBATUBA TAXI RANK, INTO AND ALONG NYATHI I G BHOBOZA ROAD, INTO AND ALONG N2, JOIN M4 OAD, RIGHT INTO LEOPOLD STREET, RIGHT INTO V TO CRABBE STREET TAXI RANK	AT BALLITO, PROCEED ALONG M4 TO	D DURBAN, RIGHT INTO ARGYLE ROAD, LEFT
12.16		049752 - DURBAN TO NONGOMA ED TAXI RANK IN DURBAN TO APPROVED TAXI RAN	k in Nongoma .	
	FORWARD TRIP			
	M4 PROCEED TO	CRABBE STREET TAXI RANK LEFT INTO OSBORNE S O N2 AT BALLITO, INTO AND ALONG N2 TO R66, INT ASSING ULUNDI TO NONGOMA TAXI RANK AND RE	O AND ALONG R66 BY PASSING ESHO	
	RETURN TRIP.			
	AND ALONG N2, STREET, RIGHT	IONGOMA TAXI RANK, TURN INTO R66 BY PASSING JOIN M4 AT BALLITO, PROCEED ALONG M4 TO DUP INTO WARWICK AVENUE, RIGHT INTO ALICE STREI	RBAN, RIGHT INTO ARGYLE ROAD, LE	EFT INTO UMGENI ROAD, RIGHT INTO LEOPOLD
12.17	21004R2207BP10	0049733 - DURBAN TO DUNDEE		
	N3 AND PROCEE	STREET TAXI RANK, INTO OSBORNE STREET, INTO ED ALONG N3 TO R103 AT COLENSO, ALONG R103, ICTORIA STREET TAXI RANK IN DUNDEE AND RETU	JOIN N11 PROCEED TO R692 TO DUI	), UMGENI ROAD INTO LEOPOLD STREET JOIN NDEE INTO AND ALONG R68, INTO DUNDEE
		A STREET TAXI RANK INTO AND ALONG R68, INTO A D AND ALONG N3 TO DURBAN, OLD DUTCH ROAD, A		
12.18		0049745 - DURBAN TO BABANANGO ED TAXI RANK IN DURBAN TO APPROVED TAXI RAN	K IN BABANANGO DIRECT AND RETU	JRN.
		IGHT FLATS TAXI RANK INTO UMGENI ROAD TURN INTO AND ALONG R66, LEFT INTO AND ALONG R68		
	RETURN TRIP			
	INTO ARGYLE R	IGO TAXI RANK INTO AND ALONG R68, INTO AND AI OAD, LEFT INTO UMGENI ROAD, RIGHT INTO LEOP( TREET, TO CARTWRIGHT FLATS TAXI RANK.		
12.19		0049756 - DURBAN TO VRYHEID ED TAXI RANK IN DURBAN TO APPROVED TAXI RAN	K IN VRYHEID DIRECT AND RETURN	
	BALLITO INTO A	RABBE STREET TAXI RANK LEFT INTO OSBORNE S ND ALONG N2, TO R66 VIA GINGINDLOVU INTO AND ET AND TURN AT BOCRET STREET TO VRYHEID TA	ALONG R34 VIA MELMOTH AND COM	
	RETURN TRIP.			
	ALONG R66 VIA UMGENI ROAD,	RYHEID TAXI RANK INTO BOCRET STREET, INTO S GINGINDLOVU, INTO AND ALONG N2, JOIN M4 AT B RIGHT INTO LEOPOLD STREET, RIGHT INTO WARW BE STREET TAXI RANK.	ALLITO, PROCEED ALONG M4 TO DU	RBAN, RIGHT INTO ARGYLE ROAD, LEFT INTO
		URNEY RIP IS THE FORWARD TRIP IN REVERSE SAVE AND HE ROUTE SHALL BE AS CLOSE AS POSSIBLE TO T		
12.20	21004R2207TM1	0049736 - DURBAN TO HLUHLUWE		
	N2 AT BALLITO,	STREET TAXI RANK, INTO OSBORNE STREET, INTO INTO AND ALONG N2 TO R22 AT HLUHLUWE INTO N		
	<b>RIGHT INTO ARC</b>	E TAXI RANK, INTO MAIN ROAD, INTO AND ALONG R GYLE ROAD, LEFT INTO UMGENI ROAD, RIGHT INTC RT STREET, INTO UMGENI ROAD TO CRABBE STRE	LEOPOLD STREET, RIGHT INTO WAI	FBALLITO; PROCEED ALONG M4 TO DURBAN, RWICK AVENUE, RIGHT INTO ALICE STREET,
12.21	21004R2207W31	0049734 - DURBAN TO RICHARDS BAY		
	N2 AT BALLITO,	STREET TAXI RANK, INTO OSBORNE STREET, INTO INTO AND ALONG N2 TO R34, INTO AND ALONG R34 RDSBAY TAXI RANK AND RETURN.		
	ALONG N2, JOIN	SBAY TAXI RANK, INTO KRUGER RAND ROAD, INTO I M4 AT BALLITO, PROCEED ALONG M4 TO DURBAN INTO WARWICK AVENUE, RIGHT INTO ALICE STREI	, RIGHT INTO ARGYLE ROAD, LEFT IN	NTO UMGENI ROAD, RIGHT INTO LEOPOLD

		transport	GAZETTE
2		Department:	
		Transport	REGION: ALL
	SUM .	Province of KwaZulu-Natal	
12.22		0049741 - DURBAN TO EMPANGENI ED TAXI RANK IN DURBAN TO APPROVED T/	AXI RANKS IN EMPANGENI DIRECT AND RETURN.
	N2 AT BALLITO,	STREET TAXI RANK, INTO OSBORNE STREE INTO AND ALONG N2 TO R66, INTO AND ALO OSS HIGHWAY TO EMPANGENI "A" TAXI RAN	T, INTO FIRST AVENUE / STAMFORDHILL ROAD INTO ARGYLE ROAD JOIN M4 PROCEED TO DNG R66 BY PASSING GINGINDLOVU, INTO ALONG R102 TO EMPANGENI, LEFT INTO AND IK AND RETURN.
	RETURN		
	AND ALONG N2	JOIN M4 AT BALLITO, PROCEED ALONG M4	ROSS HIGHWAY, RIGHT INTO R102, INTO AND ALONG R66 BY PASSING GINGINDLOVU, INTO TO DURBAN, RIGHT INTO ARGYLE ROAD, LEFT INTO UMGENI ROAD, RIGHT INTO LEOPOLD E STREET, LEFT INTO ALBERT STREET, INTO UMGENI ROAD TO CRABBE STREET TAXI
	N2 AT BALLITO,		T, INTO FIRST AVENUE / STAMFORDHILL ROAD INTO ARGYLE ROAD JOIN M4 PROCEED TO DNG R66 BY PASSING GINGINDLOVU INTO AND ALONG R102, INTO AND ALONG TANNER ND RETURN.
	RETURN		
	N2, JOIN M4 AT INTO WARWICK	BALLITO, PROCEED ALONG M4 TO DURBAN AVENUE, RIGHT INTO ALICE STREET, LEFT	R ROAD, INTO AND ALONG R102, INTO AND ALONG R66 BY PASSING GINGINDLOVU, INTO , RIGHT INTO ARGYLE ROAD, INTO UMGENI ROAD, RIGHT INTO LEOPOLD STREET, RIGHT INTO ALBERT STREET, INTO UMGENI ROAD TO CRABBE STREET TAXI RANK.
12.23		0049760 - DURBAN TO WELKOM.	
	HARRISMITH, IN	ITO AND ALONG N5 VIA BETHLEHEM, SENER	LONG UMGENI ROAD, RIGHT INTO AND ALONG LEOPOLD STREET INTO AND ALONG N3 TO (AL, INTO AND ALONG R70 VIA VENTERSBERG, INTO AND ALONG R73 VIA VIRGINIA INTO AD TO TAXI RANK IN WELKOM AND RETURN.
	RETURN TRIP.		
	AND ALONG R7	VIA VENTERSBERG, INTO AND ALONG N5	)THUSI ROAD, INTO AND ALONG POWER ROAD, INTO AND ALONG R73 VIA VIRGINIA, INTO VIA SENEKAL AND BETHLEHEM, INTO HARRISMITH, INTO AND ALONG N3 TO DURBAN, INTO EET, INTO CARTWRIGHT FLATS TAXI RANK.
	ALTERNATIVEL	Y: VIA PINETOWN ON RETURN TRIPS TO DU	RBAN (DROP PASSENGERS ONLY).
			VN INTO AND ALONG OLD MAIN ROAD RIGHT INTO CROMPTON STREET TO M13, JOIN N3 AT DLD DUTCH ROAD, ALICE STREET TO CARTWRIGHT FLATS TAXI RANK.
	NB: RETURN JO THE RETURN TH	RIP IS THE FORWARD TRIP IN REVERSE SAV	/E AND EXCEPT WHERE ONE WAY STREETS IN CITY AREAS DO NOT ALLOW THIS WHER THAT OF THE FORWARD TRIP AND AS PRESCRIBED BY THE RELEVANT LOCAL AUTHORITY.
12.24			XI RANK IN QWAQWA DIRECT AND RETURN
			LONG UMGENI ROAD, INTO AND ALONG LEOPOLD STREET, INTO AND ALONG N3 TO LONG R57 TO PHUTHADITJABA INTO AND ALONG MAMPOI STREET TO QWAQWA TAXI RANK
	ALTERNATIVEL' MAMPOI STREE	YINTO AND ALONG N3 TO R74, INTO AND T TO QWAQWA TAXI RANK AND RETURN.	ALONG R74, TO R712, INTO AND ALONG R712, INTO AND ALONG R57 TO PHUTHADITJABA,
	RETURN TRIP.		
			IPOI STREET, INTO AND ALONG R57, INTO AND ALONG R712 TO HARRISMITH, INTO AND REET, LEFT INTO ALBERT STREET, INTO CARTWRIGHT FLATS TAXI RANK.
	ALTERNATIVEL	Y: VIA PINETOWN ON RETURN TRIPS TO DU	RBAN (DROP PASSENGERS ONLY).
	M13, JOIN N3 AT CARTWRIGHT F		TO PINETOWN INTO AND ALONG OLD MAIN ROAD RIGHT INTO CROMPTON STREET TO D DURBAN INTO OLD DUTCH ROAD, ALICE STREET LEFT INTO ALBERT STREET TO
12.25	FROM CRABBE PROCEED TO N		T, INTO FIRST AVENUE / STAMFORDHILL ROAD INTO ARGYLE ROAD AND JOIN M4 INTO AND ALONG R66 BY PASSING ESHOWE, INTO AND ALONG R34, RIGHT INTO AND TO ULUNDI TAXI RANK AND RETURN.
	ESHOWE, INTO	AND ALONG N2, JOIN M4 AT BALLITO, PROC STREET, RIGHT INTO WARWICK AVENUE, R	, INTO AND ALONG R66, INTO AND ALONG R34, INTO AND ALONG R66 BY PASSING EED ALONG M4 TO DURBAN, RIGHT INTO ARGYLE ROAD, LEFT INTO UMGENI ROAD, RIGHT IGHT INTO ALICE STREET, LEFT INTO ALBERT STREET, INTO UMGENI ROAD TO CRABBE
12.26	2206LS22071P1	0053699 - DURBAN TO GINGINDLOVU	
	FROM APPROVI	ED TAXI RANK IN DURBAN TO APPROVED T	AXI RANK IN GINGINDLOVU DIRECT AND RETURN.
	PROCEED TO N		E STREET, INTO FIRST AVENUE/STAMFORDHILL ROAD INTO ARGYLE ROAD JOIN M4 R258, INTO AND ALONG R258, INTO AND ALONG ROAD R102 TO MAIN STREET, IDLOVU TAXI RANK AND RETURN.
	RETURN TRIP.		
	DURBAN, RIGHT		T, INTO AND ALONG R258, INTO N2, JOIN M4 AT BALLITO; PROCEED ALONG M4 TO COAD, RIGHT INTO LEOPOLD STREET, RIGHT INTO WARWICK AVENUE, RIGHT INTO ALICE TO CRABBE STREET TAXI RANK.

		transport		GAZETTE	
22		Department:		LGKZNG10-2023-JUN	
		Transport			
	Southease South	Province of KwaZulu-Natal		REGION: ALL	
12.27		1049748 - DURBAN TO ESHOWE ED TAXI RANK IN DURBAN TO APPROVE	D TAXI RANK IN ESHOWE DIRECT AN	D RETURN.	
	PROCEED TO N		R66, INTO AND ALONG R66, TO ESHO	AMFORDHILL ROAD INTO ARGYLE ROAD JOIN M4 DWE, INTO AND ALONG JOHN ROSS HIGHWAY, INTO	C
	RETURN				
	BALLITO, PROCE		O ARGYLE ROAD, LEFT INTO UMGEN	, INTO AND ALONG R66, INTO AND ALONG N2, JOIN I ROAD, RIGHT INTO LEOPOLD STREET, RIGHT INTO I TO CRABBE STREET TAXI RANK.	
12.28	KZPRERC272803	38 - DURBAN TO STANDERTON.			
	STREET), INTO N INTO LYELL STR MBEKI DRIVE, IN	N3, PASS MOOI RIVER OFF RAMP AND T EET, LYELL STREET BECOMES N11, PA	URN RIGHT TO R103, PASS COLENSO SS NEWCASTLE, LEFT TO ADELADE	CH BECOMES INGUCE, RIGHT DAVID WEBSTER (LEC D, PASS ROOSBOM OFF RAMP AND TURN RIGHT TO TAMBO STREET, PASS VOLKSRUST, RIGHT TO GOV IHT TO BURGER STREET INTO BURGER STREET INT	D N11, /AN
	RETURN ROUTE				
	TAMBO STREET MENTIONED BEI	LEFT TO N11 OFF RAMP AND TURN LE	FT TO R103, PASS ROOSBOM AND CO D, INTO JOHANNES NKOSI (ALICE ST	T TO VRY STREET, LEFT TO R23, RIGHT TO ADELAI OLENSO OFF RAMP AND LEFT TO N3, PASS ALL PL/ REET), LEFT TO INGCUCE (ALBERT STREET), INTO	ACES
12.29	KZPRERC272828	33 - DURBAN TO WITBANK.			
	STREET), INTO N INTO LYELL STR	N3, PASS MOOI RIVER OFF RAMP AND T REET, LYELL STREET BECOMING N11, PA	URN RIGHT TO R103, PASS COLENSO ASS LADYSMITH, PASS NEWCASTLE,	CH BECOMES INGUCE, RIGHT DAVID WEBSTER (LEC C), PASS ROOSBOM OFF RAMP AND TURN RIGHT TO PASS CHARLESTOWN, PASS VOLKSRUST, PASS 14, RIGHT TO BEAUTY AVENUE, TO DUVAN TAXI RAM	O N11,
	RETURN ROUTE				
	AND LEFT TO R1		F RAMP AND LEFT TO N3, LEFT TO O	N35, LEFT TO N17, RIGHT TO M35, INTO N11 OFF RA ILD DUTCH ROAD, INTO JOHANNES NKOSI (ALICE REET TAXI RANK.	MP
12.30	KZPRERC27285	77 - DURBAN TO VEREENIGING			
	STREET), INTO N		OOI RIVER, PASS HARRISMITH, PASS	CH BECOMES INGUCE, RIGHT DAVID WEBSTER (LEC 5 WARDEN, LEFT TO R54, LEFT TO R42, RIGHT TO 2) AND RETURN ON THE SAME ROUTE.	OPOLD
	RETURN ROUTE				
		EFT TO OLD DUTCH ROAD, INTO JOHAN		PASS ALL ABOVE MENTIONED PLACES THAT ARE DINGUCE (ALBERT STREET), INTO UMGENI ROAD, L	

		<b>transport</b> Department: Transport Province of KwaZulu-Natal		GAZETTE LGKZNG10-2023-JUN REGION: ALL
1)	Application Nur	nber: APP0156804	2)	Gazette Number: LGKZNG10-2023-JUN
3)	Applicant: TH M ID NO. 4806265 Association: DU		4)	Applicant Address: 32 UMNGENI CENTRE 273 UMNGENI ROAD 4001
5)	Existing Licenc ID NO. NOT APP	e Holder: NOT APPLICABLE PLICABLE	6)	Existing Licence Holder Address: NOT APPLICABLE
7)	Type of applica	tion: NEW OPERATING LICENCE	8)	Operating Licence Number: NOTAVAILABLE
9)	Vehicle Type: N		10)	1 X 15 (SEATED) + 0 (STANDING)
11) 12.1	Region: DURBA	N CENTRAL		
12.1			OHANNESBUR	G TO PARK CITY TAXI RANK NO. 2 DIRECT AND RETURN.
	ALONG N3 BY P		ST JOHANNES	E, EPSOME ROAD, UMGENI ROAD, LEOPOLD STREET, INTO AND BURG, INTO AND ALONG HARROW ROAD, ANDERSON STREET, KI RANK JOHANNESBURG AND RETURN.
	RETURN TRIP.			
	AND ALONG M2		ND PIETERMAR	T, ANDERSON STREET, INTO AND ALONG HARROW ROAD, INTO RITZBURG TO DURBAN, INTO OLD DUTCH ROAD, ALICE STREET, EET TAXI RANK.
12.2	FROM CARTWR			OAD AND JOIN M4 PROCEED TO N2 AT BALLITO, PROCEED ALONG ROAD KRANSKOP TO KRANSKOP TAXI RANK AND RETURN.
	ALONG M4 TO D	OP TAXI RANK, INTO MAIN ROAD, INTO AND ALONG R7 DURBAN, RIGHT INTO ARGYLE ROAD, LEFT INTO UMGE REET, LEFT INTO ALBERT STREET TO CARTWRIGHT FL	NI ROAD, RIG	STANGER, INTO AND ALONG N2, JOIN M4 AT BALLITO, PROCEED HT INTO LEOPOLD STREET, RIGHT INTO WARWICK AVENUE, RIGHT K.
12.3		0049746 - DURBAN TO MANGUZA ED TAXI RANKS IN DURBAN TO APPROVED TAXI RANK	S IN MANGUZA	A DIRECT AND RETURN.
	N2, INTO AND A			AD AND JOIN M4 PROCEED TO N2 AT BALLITO, INTO AND ALONG NG R22 TO KWANGWANASE, INTO MAIN ROAD KWANGWANASE
	RETURN			
	BALLITO, PROC WARWICK AVEN	EED ALONG M4 TO DURBAN, RIGHT INTO ARGYLE STR NUE, RIGHT INTO ALICE STREET, LEFT INTO ALBERT S	REET, LEFT INT	ND ALONG R38 PASSING JOZINI, INTO AND ALONG N2, JOIN M4 AT TO UMGENI ROAD, RIGHT INTO LEOPOLD STREET, RIGHT INTO RTWRIGHT FLATS TAXI RANK.
12.4		0049751 - DURBAN TO PONGOLA (I RANKS IN DURBAN TO APPROVED TAXI RANKS IN PC	ONGOLA DIRE	CT AND RETURN.
		IGHT FLATS TAXI RANK, INTO UMGENI ROAD, INTO AR NING INTO PONGOLA TAXI RANK AND RETURN.	GYLE ROAD J	DIN M4 PROCEED TO N2 AT BALLITO, INTO AND ALONG N2 TO
	RETURN			
	UMGENI ROAD,	A TAXI RANK, INTO AND ALONG N2, JOIN M4 AT BALLIT RIGHT INTO LEOPOLD STREET, RIGHT INTO WARWICH LATS TAXI RANK.	( AVENUE, RIG	ALONG M4 TO DURBAN, RIGHT INTO ARGYLE ROAD, LEFT INTO SHT INTO ALICE STREET LEFT INTO ALBERT STREET, INTO
12.5	21004R21004R0 FROM APPROVI FORWARD TRIF	0049757 - DURBAN TO FICKSBURG ED TAXI RANK IN DURBAN TO APPROVED TAXI RANK II '	N FICKSBURG	DIRECT AND RETURN
	HARRISMITH IN	CARTWRIGHT FLATS TAXI RANK INTO AND ALONG UM TO AND ALONG R712, INTO AND ALONG R711 VIA FOU ORN STREET TO TAXI RANK IN FICKSBURG AND RETU	RIESBERG, IN	GHT INTO AND ALONG LEOPOLD STREET INTO AND ALONG N3 TO TO AND ALONG R26 TO FICKSBURG, INTO MC CABE STREET, INTO
	RETURN TRIP.			
	FICKSBURG, IN	FICKSBURG TAXI RANK INTO AND ALONG TOORN STRE TO AND ALONG R712 TO HARRISMITH INTO AND ALON ARTWRIGHT FLATS TAXI RANK.	EET, INTO MCC G N3 TO DURE	CABE STREET INTO AND ALONG R26, INTO AND ALONG R711 VIA DAN, INTO OLD DUTCH ROAD, ALICE STREET, LEFT INTO ALBERT
	FROM FICKSBU M13, JOIN N3 A <sup>T</sup> CARTWRIGHT F NO PASSENGEF	FPARADISE VALLEY INTO AND ALONG N3 TO DURBAN. LATS TAXI RANK. RS TO BE PICKED UP IN PINETOWN.	TOWN INTO A	RS ONLY): ND ALONG OLD MAIN ROAD RIGHT INTO CROMPTON STREET TO TCH ROAD, ALICE STREET LEFT INTO ALBERT STREET TO
12.6		0049761 - CHARTER SERVICE: DINTS WITHIN THE PROVINCE OF KZN ONLY. NO PICKI	NG UP OR SET	TING DOWN OF PASSENGERS EN ROUTE.
12.7	FROM CRABBE			NUE / STAMFORDHILL ROAD INTO ARGYLE ROAD JOIN M4 IND ALONG R618 TO TAXI RANK AT HLABISA AND RETURN.
	ROAD, LEFT INT			T BALLITO, PROCEED ALONG M4 TO DURBAN, RIGHT INTO ARGYLE WICK AVENUE, RIGHT INTO ALICE STREET, LEFT INTO ALBERT

		transport		GAZETTE
		Department:		LGKZNG10-2023-JUN
		Transport		REGION: ALL
	AND AND	Province of KwaZulu-Nata	11	
12.8		0049739 - DURBAN TO LADYSMITH/ EN		
			STREET INTO FIRST AVENUE, JOIN EPSOME ROAD, AT COLENSO JOIN N11 INTO LADYSMITH AND TURN .	
			INTO N11, INTO AND ALONG R103, JOIN N3 AT COLE IT STREET, UMGENI ROAD TO CRABBE STREET TAX	
12.9			VED TAXI RANK IN MANDINI DIRECT AND RETURN	
	ALONG N2 UNTI		UMGENI ROAD TURN INTO ARGYLE ROAD AND JOIN ARNALL TO R102, INTO AND ALONG R102 TO R258 IN AXI RANK AND RETURN.	
	RETURN TRIP.			
	ALONG R245, IN	ITO N2, JOIN M4 AT BALLITO, PROCEE	: MAIN ROAD FROM AMATIKULU, INTO R258, INTO AN D ALONG M4 TO DURBAN, RIGHT INTO ARGYLE ROA RIGHT INTO ALICE STREET, LEFT INTO ALBERT STR	AD, LEFT INTO UMGENI ROAD, RIGHT INTO
12.10	21004R2100F51	0049737 - DURBAN TO NEWCASTLE		
	ALONG N3 AND		STREET, INTO FIRST AVENUE INTO EPSOME ROAD / O AND ALONG R103, INTO AND ALONG N11 TO NEW( /CASTLE TAXI RANK AND RETURN.	
			STREET, INTO KIRKLAND STREET, INTO ALLEN STR DURBAN, INTO OLD DUTCH ROAD, ALICE STREET	EET, INTO AND ALONG N11, INTO AND ALONG
12.11			VED TAXI RANK IN STANGER DIRECT AND RE TURN	
			UMGENI ROAD TURN INTO ARGYLE ROAD AND JOIN CHIEF ALBERT LUTHULI STREET INTO BALCOMBE RO	
	RETURN TRIP.			
	INTO R214 VIA U	JMHLALI , INTO AND ALONG M4 TO DU	NTO BALCOMBE ROAD, INTO CHIEF ALBERT LUTHUL IRBAN, INTO ARGYLE ROAD, LEFT INTO UMGENI RO LEFT INTO ALBERT STREET, INTO CARTWRIGHT FL	AD, RIGHT INTO LEOPOLD STREET, RIGHT
12.12		0049749 - DURBAN TO MKUZE ED TAXI RANK IN DURBAN TO APPRO\	VED TAXI RANK IN MKUZE DIRECT AND RETURN.	
			I ROAD TURN INTO ARGYLE ROAD AND JOIN M4 PRO NUE TO MKUZE TAXI RANK AND RETURN.	DCEED TO N2 AT BALLITO, INTO AND ALONG
	RETURN			
	RIGHT INTO AR		) MAIN ROAD, INTO AND ALONG N2, JOIN M4 AT BALI D, RIGHT INTO LEOPOLD STREET, RIGHT INTO WAR TAXI RANK.	
12.13		0049743 - DURBAN TO MELMOTH ED TAXI RANKS IN DURBAN TO APPRO	OVED TAXI RANK IN MELMOTH DIRECT AND RETURN	۷.
			DRNE, INTO FIRST AVENUE / STAMFORDHILL ROAD II ALONG R66 TO MELMOTH, INTO AND VICTORIA STR	
	RETURN			
	DURBAN, RIGHT	FINTO ARGYLE ROAD, LEFT INTO UMO	, INTO AND ALONG R66, INTO AND ALONG N2, JOIN I GENI ROAD, RIGHT INTO LEOPOLD STREET, RIGHT I ROAD TO CRABBE STREET TAXI RANK.	
12.14	21004R22071P1	0049740 - DURBAN TO GINGINDLOVU		
			VED TAXI RANK IN GINGINDLOVU DIRECT AND RETU	
	ROAD JOIN M4 I	PROCEED TO N2 AT BALLITO, PROCEE	I RANK, INTO OSBORNE STREET, INTO FIRST AVENU ED ALONG THE N2 TO R258, INTO AND ALONG R258 REET TO GINGINDLOVU TAXI RANK AND RETURN.	
	BALLITO, PROC	EED ALONG M4 TO DURBAN, RIGHT IN	NK INTO MAIN STREET, INTO AND ALONG R102, INTO NTO ARGYLE ROAD, LEFT INTO UMGENI ROAD, RIGH I INTO ALBERT STREET, INTO UMGENI ROAD TO CR	HT INTO LEOPOLD STREET, RIGHT INTO

		transport	GAZETTE
2		Department:	
		Transport	REGION: ALL
	SURVEY SAUE	Province of KwaZulu-Natal	REGION. ALL
12.15			KI RANK IN MTUBATUBA DIRECT AND RETURN
	PROCEED TO N	2 AT BALLITO, INTO AND ALONG N2 TO BHOB	ORNE STREET INTO FIRST AVENUE / STAMFORDHILL ROAD INTO ARGYLE ROAD JOIN M4 OZA ROAD (MTUBATUBA) INTO AND ALONG BHOBOZA ROAD, INTO AND ALONG O AND ALONG NYATHI ROAD TO MTUBATUBA TAXI RANK AND RETURN.
	RETURN TRIP.		
	INTO AND ALON INTO UMGENI R	IG BHOBOZA ROAD, INTO AND ALONG N2, JO	YATHI ROAD, INTO AND ALONG JOHN ROSS ROAD, INTO AND ALONG RIVERVIEW ROAD, IN M4 AT BALLITO, PROCEED ALONG M4 TO DURBAN, RIGHT INTO ARGYLE ROAD, LEFT INTO WARWICK AVENUE, RIGHT INTO ALICE STREET, LEFT INTO ALBERT STREET,
12.16		049752 - DURBAN TO NONGOMA ED TAXI RANK IN DURBAN TO APPROVED TA)	KI RANK IN NONGOMA .
	FORWARD TRIP	<u>'</u>	
	M4 PROCEED TO		)RNE STREET, INTO FIRST AVENUE / STAMFORDHILL ROAD INTO ARGYLE ROAD AND JOIN 66, INTO AND ALONG R66 BY PASSING ESHOWE, INTO AND ALONG R34, TURN TO R66 TO ND RETURN.
	RETURN TRIP.		
	AND ALONG N2,	, JOIN M4 AT BALLITO, PROCEED ALONG M4 T	SSING ULUNDI, INTO AND ALONG R34, INTO AND ALONG R66 BY PASSING ESHOWE, INTO O DURBAN, RIGHT INTO ARGYLE ROAD, LEFT INTO UMGENI ROAD, RIGHT INTO LEOPOLD STREET, LEFT INTO ALBERT STREET, UMGENI ROAD, TO CRABBE STREET TAXI RANK.
12.17	21004R2207BP1	0049733 - DURBAN TO DUNDEE	
	N3 AND PROCE		, INTO FIRST AVENUE JOIN EPSOME ROAD, UMGENI ROAD INTO LEOPOLD STREET JOIN R103, JOIN N11 PROCEED TO R692 TO DUNDEE INTO AND ALONG R68, INTO DUNDEE ) RETURN.
			NTO AND ALONG R692, INTO AND ALONG N11, INTO AND ALONG R103, JOIN N3 AT DAD, ALICE STREET, LEFT INTO ALBERT STREET, UMGENI ROAD TO CRABBE STREET
12.18		0049745 - DURBAN TO BABANANGO ED TAXI RANK IN DURBAN TO APPROVED TA〉	KI RANK IN BABANANGO DIRECT AND RETURN.
			TURN INTO ARGYLE ROAD AND JOIN M4 PROCEED TO N2 AT BALLITO, INTO AND ALONG IG R68 TO TAXI RANK AT BABANANGO AND RETURN.
	RETURN TRIP		
	INTO ARGYLE R		AND ALONG R66, INTO N2, JOIN M4 AT BALLITO; PROCEED ALONG M4 TO DURBAN, RIGHT LEOPOLD STREET, RIGHT INTO WARWICK AVENUE, RIGHT INTO ALICE STREET, LEFT
12.19		0049756 - DURBAN TO VRYHEID ED TAXI RANK IN DURBAN TO APPROVED TA) 9.	KI RANK IN VRYHEID DIRECT AND RETURN
	BALLITO INTO A		ORNE STREET, INTO FIRST AVENUE, STAMFORDHILL ROAD JOIN M4 PROCEED TO N2 AT O AND ALONG R34 VIA MELMOTH AND CONTINUE TO VRYHEID EAST ON R34 JOIN EID TAXI RANK AND RETURN.
	RETURN TRIP.		
	ALONG R66 VIA UMGENI ROAD,	GINGINDLOVU, INTO AND ALONG N2, JOIN M	NTO STRETCH STREET, INTO R34 WEST, INTO AND ALONG R34 VIA MELMOTH, INTO AND 4 AT BALLITO, PROCEED ALONG M4 TO DURBAN, RIGHT INTO ARGYLE ROAD, LEFT INTO WARWICK AVENUE, RIGHT INTO ALICE STREET, LEFT INTO ALBERT STREET, UMGENI
		RIP IS THE FORWARD TRIP IN REVERSE SAVE	E AND EXCEPT WHERE ONE WAY STREETS IN CITY AREAS DO NOT ALLOW THIS TO THAT OF THE FORWARD TRIP AND AS PRESCRIBED BY THE RELEVANT LOCAL
12.20	21004R2207TM1	0049736 - DURBAN TO HLUHLUWE	
	N2 AT BALLITO,		, INTO FIRST AVENUE / STAMFORDHILL ROAD INTO ARGYLE ROAD JOIN M4 PROCEED TO INTO MAIN ROAD HLULUWE, INTO HLULUWE TAXI RANK AND RETURN.
	RIGHT INTO ARC		ONG R22, INTO AND ALONG N2, JOIN M4 AT BALLITO; PROCEED ALONG M4 TO DURBAN, T INTO LEOPOLD STREET, RIGHT INTO WARWICK AVENUE, RIGHT INTO ALICE STREET, E STREET TAXI RANK
12.21	21004R2207W31	10049734 - DURBAN TO RICHARDS BAY	
	N2 AT BALLITO,		; INTO FIRST AVENUE / STAMFORDHILL ROAD INTO ARGYLE ROAD JOIN M4 PROCEED TO NG R34 (JOHN ROSS HIGHWAY), INTO AND ALONG BULLION ROAD, INTO KRUGER RAND
	ALONG N2, JOIN	M4 AT BALLITO, PROCEED ALONG M4 TO DU	), INTO AND ALONG BULLION ROAD, ALONG R34 (JOHN ROSS HIGHWAY), INTO AND JRBAN, RIGHT INTO ARGYLE ROAD, LEFT INTO UMGENI ROAD, RIGHT INTO LEOPOLD STREET, LEFT INTO ALBERT STREET, INTO UMGENI ROAD INTO CRABBE STREET TAXI

		transport	GAZETTE	
2		Department:		
		Transport	REGION: ALL	
	AND AND	Province of KwaZulu-Natal	REGION. ALL	
12.22		0049741 - DURBAN TO EMPANGENI ED TAXI RANK IN DURBAN TO APPROVEI	D TAXI RANKS IN EMPANGENI DIRECT AND RETURN.	
	N2 AT BALLITO,		REET, INTO FIRST AVENUE / STAMFORDHILL ROAD INTO ARGYLE ROAD JOIN M4 PROCEED ALONG R66 BY PASSING GINGINDLOVU, INTO ALONG R102 TO EMPANGENI, LEFT INTO ANI RANK AND RETURN.	
	RETURN			
	FROM EMPANGENI "A" TAXI RANK INTO AND ALONG JOHN ROSS HIGHWAY, RIGHT INTO R102, INTO AND ALONG R66 BY PASSING GINGINDLOVU, INT AND ALONG N2, JOIN M4 AT BALLITO, PROCEED ALONG M4 TO DURBAN, RIGHT INTO ARGYLE ROAD, LEFT INTO UMGENI ROAD, RIGHT INTO LEOPOL STREET, RIGHT INTO WARWICK AVENUE, RIGHT INTO ALICE STREET, LEFT INTO ALBERT STREET, INTO UMGENI ROAD TO CRABBE STREET TAXI RANK.			
	N2 AT BALLITO,		REET, INTO FIRST AVENUE / STAMFORDHILL ROAD INTO ARGYLE ROAD JOIN M4 PROCEED ALONG R66 BY PASSING GINGINDLOVU INTO AND ALONG R102, INTO AND ALONG TANNER L AND RETURN.	
	RETURN			
	N2, JOIN M4 AT INTO WARWICK	BALLITO, PROCEED ALONG M4 TO DURE AVENUE, RIGHT INTO ALICE STREET, LI	NER ROAD, INTO AND ALONG R102, INTO AND ALONG R66 BY PASSING GINGINDLOVU, INT 3AN, RIGHT INTO ARGYLE ROAD, INTO UMGENI ROAD, RIGHT INTO LEOPOLD STREET, RIGH FFT INTO ALBERT STREET, INTO UMGENI ROAD TO CRABBE STREET TAXI RANK.	
12.23		10049760 - DURBAN TO WELKOM.		
	HARRISMITH, IN	TO AND ALONG N5 VIA BETHLEHEM, SE	ID ALONG UMGENI ROAD, RIGHT INTO AND ALONG LEOPOLD STREET INTO AND ALONG N3 NEKAL, INTO AND ALONG R70 VIA VENTERSBERG, INTO AND ALONG R73 VIA VIRGINIA INTO ROAD TO TAXI RANK IN WELKOM AND RETURN.	D D
	RETURN TRIP.			
	AND ALONG R7	0 VIA VENTERSBERG, INTO AND ALONG	' MOTHUSI ROAD, INTO AND ALONG POWER ROAD, INTO AND ALONG R73 VIA VIRGINIA, INT N5 VIA SENEKAL AND BETHLEHEM, INTO HARRISMITH, INTO AND ALONG N3 TO DURBAN, II STREET, INTO CARTWRIGHT FLATS TAXI RANK.	
	ALTERNATIVEL	Y: VIA PINETOWN ON RETURN TRIPS TO	DURBAN (DROP PASSENGERS ONLY).	
			TOWN INTO AND ALONG OLD MAIN ROAD RIGHT INTO CROMPTON STREET TO M13, JOIN N: TO OLD DUTCH ROAD, ALICE STREET TO CARTWRIGHT FLATS TAXI RANK.	3 AT
	NO PASSENGER NB: RETURN JO	RS TO BE PICKED UP IN PINETOWN. DURNEY		
	THE RETURN TH	RIP IS THE FORWARD TRIP IN REVERSE	SAVE AND EXCEPT WHERE ONE WAY STREETS IN CITY AREAS DO NOT ALLOW THIS WHEF TO THAT OF THE FORWARD TRIP AND AS PRESCRIBED BY THE RELEVANT LOCAL AUTHOR	
12.24			D TAXI RANK IN QWAQWA DIRECT AND RETURN	
			ID ALONG UMGENI ROAD, INTO AND ALONG LEOPOLD STREET, INTO AND ALONG N3 TO D ALONG R57 TO PHUTHADITJABA INTO AND ALONG MAMPOI STREET TO QWAQWA TAXI R	ANK
		YINTO AND ALONG N3 TO R74, INTO A ET TO QWAQWA TAXI RANK AND RETURN	ND ALONG R74, TO R712, INTO AND ALONG R712, INTO AND ALONG R57 TO PHUTHADITJAE I.	βA,
	RETURN TRIP.			
	ALONG N3 TO D	OURBAN, INTO OLD DUTCH ROAD, ALICE	/AMPOI STREET, INTO AND ALONG R57, INTO AND ALONG R712 TO HARRISMITH, INTO AND STREET, LEFT INTO ALBERT STREET, INTO CARTWRIGHT FLATS TAXI RANK.	)
		Y: VIA PINETOWN ON RETURN TRIPS TO		
	M13, JOIN N3 AT CARTWRIGHT F		VI13 TO PINETOWN INTO AND ALONG OLD MAIN ROAD RIGHT INTO CROMPTON STREET TO 3 TO DURBAN INTO OLD DUTCH ROAD, ALICE STREET LEFT INTO ALBERT STREET TO	
12.25		10049731 - DURBAN TO MAHLABATHINI	REET, INTO FIRST AVENUE / STAMFORDHILL ROAD INTO ARGYLE ROAD AND JOIN M4	
	PROCEED TO N	I2 AT BALLITO, INTO AND ALONG N2 TO F	SEEL, INTO THIS I AVENDE I STAMITORINE ROAD INTO AND LE ROAD AND STON MA SEE, INTO AND ALONG ROAD STAMITORING ESHOWE, INTO AND ALONG R34, RIGHT INTO AND EET TO ULUNDI TAXI RANK AND RETURN.	
	ESHOWE, INTO INTO LEOPOLD STREET TAXI R	AND ALONG N2, JOIN M4 AT BALLITO, PF STREET, RIGHT INTO WARWICK AVENU ANK.	EET, INTO AND ALONG R66, INTO AND ALONG R34, INTO AND ALONG R66 BY PASSING ROCEED ALONG M4 TO DURBAN, RIGHT INTO ARGYLE ROAD, LEFT INTO UMGENI ROAD, RIG E, RIGHT INTO ALICE STREET, LEFT INTO ALBERT STREET, INTO UMGENI ROAD TO CRABBI E, RIGHT INTO ALICE STREET, LEFT INTO ALBERT STREET, INTO UMGENI ROAD TO CRABBI	
12.26		0053699 - DURBAN TO GINGINDLOVU		
	PROCEED TO N		IRNE STREET, INTO FIRST AVENUE/STAMFORDHILL ROAD INTO ARGYLE ROAD JOIN M4 TO R258, INTO AND ALONG R258, INTO AND ALONG ROAD R102 TO MAIN STREET, IGINDLOVU TAXI RANK AND RETURN.	
	RETURN TRIP.			
	DURBAN, RIGHT		REET, INTO AND ALONG R258, INTO N2, JOIN M4 AT BALLITO; PROCEED ALONG M4 TO NI ROAD, RIGHT INTO LEOPOLD STREET, RIGHT INTO WARWICK AVENUE, RIGHT INTO ALIC AD TO CRABBE STREET TAXI RANK.	Έ

		transport		GAZETTE
02		Department:		LGKZNG10-2023-JUN
		Transport		
	ADDINGUE AND	Province of KwaZulu-Natal		REGION: ALL
12.27		0049748 - DURBAN TO ESHOWE ED TAXI RANK IN DURBAN TO APPROVEI	D TAXI RANK IN ESHOWE DIRECT AND RETU	RN.
	PROCEED TO N			DHILL ROAD INTO ARGYLE ROAD JOIN M4 TO AND ALONG JOHN ROSS HIGHWAY, INTO
	RETURN			
	BALLITO, PROC	EED ALONG M4 TO DURBAN, RIGHT INTO		ND ALONG R66, INTO AND ALONG N2, JOIN M4 AT RIGHT INTO LEOPOLD STREET, RIGHT INTO ABBE STREET TAXI RANK.
12.28	KZPRERC27280	38 - DURBAN TO STANDERTON.		
	STREET), INTO I INTO LYELL STR MBEKI DRIVE, IN	N3, PASS MOOI RIVER OFF RAMP AND T REET, LYELL STREET BECOMES N11, PA	URN RIGHT TO R103, PASS COLENSO, PASS SS NEWCASTLE, LEFT TO ADELADE TAMBO	DMES INGUCE, RIGHT DAVID WEBSTER (LEOPOLD ROOSBOM OFF RAMP AND TURN RIGHT TO N11, STREET, PASS VOLKSRUST, RIGHT TO GOVAN SURGER STREET INTO BURGER STREET INTO
	RETURN ROUTE	<u>.</u>		
	TAMBO STREET MENTIONED BE	, LEFT TO N11 OFF RAMP AND TURN LE	FT TO R103, PASS ROOSBOM AND COLENSO D, INTO JOHANNES NKOSI (ALICE STREET),	RY STREET, LEFT TO R23, RIGHT TO ADELADE OFF RAMP AND LEFT TO N3, PASS ALL PLACES LEFT TO INGCUCE (ALBERT STREET), INTO
12.29	KZPRERC27282	83 - DURBAN TO WITBANK.		
	STREET), INTO I INTO LYELL STR	N3, PASS MOOI RIVER OFF RAMP AND T REET, LYELL STREET BECOMING N11, PA	URN RIGHT TO R103, PASS COLENSO, PASS ASS LADYSMITH, PASS NEWCASTLE, PASS C	DMES INGUCE, RIGHT DAVID WEBSTER (LEOPOLD ROOSBOM OFF RAMP AND TURN RIGHT TO N11, HARLESTOWN, PASS VOLKSRUST, PASS T TO BEAUTY AVENUE, TO DUVAN TAXI RANK IN
	RETURN ROUTE	Ξ.		
	AND LEFT TO R	103, PASS ROOSBOM AND COLENSO OF	/ STREET, LEFT TO R544, RIGHT TO M35, LEI F RAMP AND LEFT TO N3, LEFT TO OLD DUT WNGENI ROAD, LEFT TO CRABBE STREET T/	
12.30	KZPRERC27285	77 - DURBAN TO VEREENIGING		
	STREET), INTO I	N3, PASS PIETERMARITZBURG, PASS M	NUE, BECOMES EPSOM ROAD, WHICH BECO DOI RIVER, PASS HARRISMITH, PASS WARD TO VEREENIGING TAXI RANK (RS022) AND F	
	RETURN ROUTE	1		
		EFT TO OLD DUTCH ROAD, INTO JOHAN		LL ABOVE MENTIONED PLACES THAT ARE ON THE E (ALBERT STREET), INTO UMGENI ROAD, LEFT TO

		<b>transport</b> Department: Transport Province of KwaZulu-Natal		GAZETTE LGKZNG10-2023-JUN REGION: ALL		
1) 3)	Applicant: ST K ID NO. 7805065		2) 4)	Gazette Number: LGKZNG10-2023-JUN Applicant Address: 32 UMNGENI CENTRE 273 UMNGENI ROAD 4001		
5)	Existing Licenc ID NO. NOT APP	e Holder: NOT APPLICABLE PLICABLE	6)	Existing Licence Holder Address: NOT APPLICABLE		
7)	Type of applica	tion: NEW OPERATING LICENCE	8)	Operating Licence Number: NOTAVAILABLE		
7) 9)	Vehicle Type: N		8) 10)	1 X 15 (SEATED) + 0 (STANDING)		
11)	Region: DURBA		10)			
12.1		0049758 - DURBAN TO JOHANNESBURG ED TAXI RANK IN DURBAN TO WANDERERS STREET.	, JOHANNESBUF	RG TO PARK CITY TAXI RANK NO. 2 DIRECT AND RETURN.		
	ROUTE: FROM CRABBE STREET / OSBORNE STREET TAXI RANK INTO FIRST AVENUE, EPSOME ROAD, UMGENI ROAD, LEOPOLD STREET, INTO AND ALONG N3 BY PASSING PIETERMARTIZBURG, HARRISMITH TO M2 WEST JOHANNESBURG, INTO AND ALONG HARROW ROAD, ANDERSON STREET, TROY STREET, PLAIN STREET, WANDERERS STREET, TO WANDERERS STREET TAXI RANK JOHANNESBURG AND RETURN.					
	RETURN TRIP.					
	AND ALONG M2		AND PIETERMA	T, ANDERSON STREET, INTO AND ALONG HARROW ROAD, INTO RITZBURG TO DURBAN, INTO OLD DUTCH ROAD, ALICE STREET, EET TAXI RANK.		
12.2	FROM CARTWR			OAD AND JOIN M4 PROCEED TO N2 AT BALLITO, PROCEED ALONG ROAD KRANSKOP TO KRANSKOP TAXI RANK AND RETURN.		
	ALONG M4 TO D		GENI ROAD, RIG	S STANGER, INTO AND ALONG N2, JOIN M4 AT BALLITO, PROCEED HT INTO LEOPOLD STREET, RIGHT INTO WARWICK AVENUE, RIGHT IK.		
12.3		0049746 - DURBAN TO MANGUZA ED TAXI RANKS IN DURBAN TO APPROVED TAXI RAN	IKS IN MANGUZ	A DIRECT AND RETURN.		
	N2, INTO AND A	IGHT FLATS TAXI RANK INTO UMGENI ROAD TURN II LONG R38, INTO AND ALONG R38 BY PASSING JOZIN ISE TAXI RANK AND RETURN.	NTO ARGYLE RO	AAD AND JOIN M4 PROCEED TO N2 AT BALLITO, INTO AND ALONG NG R22 TO KWANGWANASE, INTO MAIN ROAD KWANGWANASE		
	RETURN					
	BALLITO, PROC		TREET, LEFT IN	ND ALONG R38 PASSING JOZINI, INTO AND ALONG N2, JOIN M4 AT TO UMGENI ROAD, RIGHT INTO LEOPOLD STREET, RIGHT INTO RTWRIGHT FLATS TAXI RANK.		
12.4		0049751 - DURBAN TO PONGOLA (I RANKS IN DURBAN TO APPROVED TAXI RANKS IN	PONGOLA DIRE	CT AND RETURN.		
		IGHT FLATS TAXI RANK, INTO UMGENI ROAD, INTO A NING INTO PONGOLA TAXI RANK AND RETURN.	ARGYLE ROAD J	OIN M4 PROCEED TO N2 AT BALLITO, INTO AND ALONG N2 TO		
	RETURN					
	UMGENI ROAD,			ALONG M4 TO DURBAN, RIGHT INTO ARGYLE ROAD, LEFT INTO GHT INTO ALICE STREET LEFT INTO ALBERT STREET, INTO		
12.5		0049757 - DURBAN TO FICKSBURG ED TAXI RANK IN DURBAN TO APPROVED TAXI RANK ,	( IN FICKSBURG	DIRECT AND RETURN		
	HARRISMITH IN		DURIESBERG, IN	GHT INTO AND ALONG LEOPOLD STREET INTO AND ALONG N3 TO ITO AND ALONG R26 TO FICKSBURG, INTO MC CABE STREET, INTO		
	RETURN TRIP.					
	FICKSBURG, IN			CABE STREET INTO AND ALONG R26, INTO AND ALONG R711 VIA 3AN, INTO OLD DUTCH ROAD, ALICE STREET, LEFT INTO ALBERT		
	FROM FICKSBU M13, JOIN N3 AT CARTWRIGHT F		NETOWN INTO A	RS ONLY): ND ALONG OLD MAIN ROAD RIGHT INTO CROMPTON STREET TO JTCH ROAD, ALICE STREET LEFT INTO ALBERT STREET TO		
12.6		0049761 - CHARTER SERVICE: DINTS WITHIN THE PROVINCE OF KZN ONLY. NO PICI	KING UP OR SET	TING DOWN OF PASSENGERS EN ROUTE.		
12.7	21004R21007X1 FROM CRABBE	0049753 - DURBAN TO HLABISA STREET TAXI RANK LEFT INTO OSBORNE STREET, I	NTO FIRST AVE	NUE / STAMFORDHILL ROAD INTO ARGYLE ROAD JOIN M4 AND ALONG R618 TO TAXI RANK AT HLABISA AND RETURN.		
	ROAD, LEFT INT			T BALLITO, PROCEED ALONG M4 TO DURBAN, RIGHT INTO ARGYLE WICK AVENUE, RIGHT INTO ALICE STREET, LEFT INTO ALBERT		

		transport		GAZETTE
22		Department:	-	LGKZNG10-2023-JUN
		Transport		
10	ANNIE ANNIE	Province of KwaZulu-Nat	al	REGION: ALL
12.8	21004R2100BF1	0049739 - DURBAN TO LADYSMITH/ E	MNAMBITHI	
			STREET INTO FIRST AVENUE, JOIN EPSOME ROA AT COLENSO JOIN N11 INTO LADYSMITH AND TUP	
	OLD DUTCH RO	OAD, ALICE STREET, LEFT INTO ALBEI	, INTO N11, INTO AND ALONG R103, JOIN N3 AT CC RT STREET, UMGENI ROAD TO CRABBE STREET T	
12.9			OVED TAXI RANK IN MANDINI DIRECT AND RETURN	N
	ROUTE: FROM CARTWRIGHT FLATS TAXI RANK INTO UMGENI ROAD TURN INTO ARGYLE ROAD AND JOIN M4 PROCEED TO N2 AT BALLITO, INTO AND ALONG N2 UNTIL R245, INTO AND ALONG R245 VIA DARNALL TO R102, INTO AND ALONG R102 TO R258 INTO MANDINI, INTO AND ALONG MAIN ROAD MANDINI TO AMATIKULU RANKING AT THE MANDINI TAXI RANK AND RETURN.			
	RETURN TRIP.			
	ALONG R245, IN	TO N2, JOIN M4 AT BALLITO, PROCE	G MAIN ROAD FROM AMATIKULU, INTO R258, INTC ED ALONG M4 TO DURBAN, RIGHT INTO ARGYLE F RIGHT INTO ALICE STREET, LEFT INTO ALBERT S	ROAD, LEFT INTO UMGENI ROAD, RIGHT INTO
12.10	21004R2100F51	0049737 - DURBAN TO NEWCASTLE		
	ALONG N3 AND		: STREET, INTO FIRST AVENUE INTO EPSOME ROA TO AND ALONG R103, INTO AND ALONG N11 TO NE WCASTLE TAXI RANK AND RETURN.	
			R STREET, INTO KIRKLAND STREET, INTO ALLEN S O DURBAN, INTO OLD DUTCH ROAD, ALICE STREE	
12.11			OVED TAXI RANK IN STANGER DIRECT AND RE TUI	RN
			D UMGENI ROAD TURN INTO ARGYLE ROAD AND J CHIEF ALBERT LUTHULI STREET INTO BALCOMBE	
	RETURN TRIP.			
	INTO R214 VIA U	UMHLALI , INTO AND ALONG M4 TO D	INTO BALCOMBE ROAD, INTO CHIEF ALBERT LUTH URBAN, INTO ARGYLE ROAD, LEFT INTO UMGENI T LEFT INTO ALBERT STREET, INTO CARTWRIGHT	ROAD, RIGHT INTO LEOPOLD STREET, RIGHT
12.12		0049749 - DURBAN TO MKUZE ED TAXI RANK IN DURBAN TO APPRC	OVED TAXI RANK IN MKUZE DIRECT AND RETURN.	
			NI ROAD TURN INTO ARGYLE ROAD AND JOIN M4 F ENUE TO MKUZE TAXI RANK AND RETURN.	PROCEED TO N2 AT BALLITO, INTO AND ALONG
	RETURN			
	RIGHT INTO AR		O MAIN ROAD, INTO AND ALONG N2, JOIN M4 AT B AD, RIGHT INTO LEOPOLD STREET, RIGHT INTO W S TAXI RANK.	
12.13		0049743 - DURBAN TO MELMOTH ED TAXI RANKS IN DURBAN TO APPR	ROVED TAXI RANK IN MELMOTH DIRECT AND RETU	JRN.
			ORNE, INTO FIRST AVENUE / STAMFORDHILL ROA ) ALONG R66 TO MELMOTH, INTO AND VICTORIA S	
	RETURN			
	DURBAN, RIGH	T INTO ARGYLE ROAD, LEFT INTO UN	T, INTO AND ALONG R66, INTO AND ALONG N2, JO /IGENI ROAD, RIGHT INTO LEOPOLD STREET, RIGH ROAD TO CRABBE STREET TAXI RANK.	
12.14	21004R22071P1	0049740 - DURBAN TO GINGINDLOVU	1	
			OVED TAXI RANK IN GINGINDLOVU DIRECT AND RE	
	ROAD JOIN M4	PROCEED TO N2 AT BALLITO, PROCE	XI RANK, INTO OSBORNE STREET, INTO FIRST AV EED ALONG THE N2 TO R258, INTO AND ALONG R REET TO GINGINDLOVU TAXI RANK AND RETURN	258, INTO AND ALONG ROAD R102 TO MAIN
	BALLITO, PROC	EED ALONG M4 TO DURBAN, RIGHT I	NK INTO MAIN STREET, INTO AND ALONG R102, II INTO ARGYLE ROAD, LEFT INTO UMGENI ROAD, R T INTO ALBERT STREET, INTO UMGENI ROAD TO	IGHT INTO LEOPOLD STREET, RIGHT INTO

		transport		GAZETTE
2		Department:		•••
		Transport		LGKZNG10-2023-JUN
100	ANNUAL SALES	Province of KwaZulu-Natal		REGION: ALL
12.15		0049747 - DURBAN TO MTUBATUBA ED TAXI RANK IN DURBAN TO APPROVED TAXI RAN	K IN MTUBATUBA DIRECT AND RETUR	RN
	ROUTE: FROM CRABBE STREET TAXI RANK, LEFT INTO OSBORNE STREET INTO FIRST AVENUE / STAMFORDHILL ROAD INTO ARGYLE ROAD JOIN M4 PROCEED TO N2 AT BALLITO, INTO AND ALONG N2 TO BHOBOZA ROAD (MTUBATUBA) INTO AND ALONG BHOBOZA ROAD, INTO AND ALONG RIVERVIEW ROAD, INTO AND ALONG JOHN ROSS ROAD, INTO AND ALONG NYATHI ROAD TO MTUBATUBA TAXI RANK AND RETURN.			
	RETURN TRIP.			
	INTO AND ALON INTO UMGENI R	ITUBATUBA TAXI RANK, INTO AND ALONG NYATHI G BHOBOZA ROAD, INTO AND ALONG N2, JOIN M4 OAD, RIGHT INTO LEOPOLD STREET, RIGHT INTO V TO CRABBE STREET TAXI RANK	AT BALLITO, PROCEED ALONG M4 TO	DURBAN, RIGHT INTO ARGYLE ROAD, LEFT
12.16		049752 - DURBAN TO NONGOMA ED TAXI RANK IN DURBAN TO APPROVED TAXI RAN	K IN NONGOMA .	
	FORWARD TRIP			
	M4 PROCEED TO	CRABBE STREET TAXI RANK LEFT INTO OSBORNE 5 O N2 AT BALLITO, INTO AND ALONG N2 TO R66, INT VASSING ULUNDI TO NONGOMA TAXI RANK AND RE	O AND ALONG R66 BY PASSING ESHO	
	RETURN TRIP.			
	AND ALONG N2, STREET, RIGHT	IONGOMA TAXI RANK, TURN INTO R66 BY PASSING JOIN M4 AT BALLITO, PROCEED ALONG M4 TO DUI INTO WARWICK AVENUE, RIGHT INTO ALICE STRE	RBAN, RIGHT INTO ARGYLE ROAD, LE	FT INTO UMGENI ROAD, RIGHT INTO LEOPOLD
12.17		0049733 - DURBAN TO DUNDEE		
	N3 AND PROCEE	STREET TAXI RANK, INTO OSBORNE STREET, INTO ED ALONG N3 TO R103 AT COLENSO, ALONG R103, ICTORIA STREET TAXI RANK IN DUNDEE AND RETI	JOIN N11 PROCEED TO R692 TO DUN	, UMGENI ROAD INTO LEOPOLD STREET JOIN NDEE INTO AND ALONG R68, INTO DUNDEE
		A STREET TAXI RANK INTO AND ALONG R68, INTO A AND ALONG N3 TO DURBAN, OLD DUTCH ROAD, A		
12.18		0049745 - DURBAN TO BABANANGO ED TAXI RANK IN DURBAN TO APPROVED TAXI RAN	K IN BABANANGO DIRECT AND RETU	RN.
		IGHT FLATS TAXI RANK INTO UMGENI ROAD TURN INTO AND ALONG R66, LEFT INTO AND ALONG R68		
	RETURN TRIP			
	INTO ARGYLE R	IGO TAXI RANK INTO AND ALONG R68, INTO AND A OAD, LEFT INTO UMGENI ROAD, RIGHT INTO LEOP TREET, TO CARTWRIGHT FLATS TAXI RANK.		
12.19		0049756 - DURBAN TO VRYHEID ED TAXI RANK IN DURBAN TO APPROVED TAXI RAN	K IN VRYHEID DIRECT AND RETURN	
	BALLITO INTO A	RABBE STREET TAXI RANK LEFT INTO OSBORNE S ND ALONG N2, TO R66 VIA GINGINDLOVU INTO AND ET AND TURN AT BOCRET STREET TO VRYHEID TA	ALONG R34 VIA MELMOTH AND CON	
	RETURN TRIP.			
	ALONG R66 VIA UMGENI ROAD,	RYHEID TAXI RANK INTO BOCRET STREET, INTO S GINGINDLOVU, INTO AND ALONG N2, JOIN M4 AT B RIGHT INTO LEOPOLD STREET, RIGHT INTO WARW BE STREET TAXI RANK.	ALLITO, PROCEED ALONG M4 TO DUP	RBAN, RIGHT INTO ARGYLE ROAD, LEFT INTO
	NB: RETURN JOI THE RETURN TH WHEREUPON TH AUTHORITY.	URNEY RIP IS THE FORWARD TRIP IN REVERSE SAVE AND HE ROUTE SHALL BE AS CLOSE AS POSSIBLE TO T	EXCEPT WHERE ONE WAY STREETS HAT OF THE FORWARD TRIP AND AS	IN CITY AREAS DO NOT ALLOW THIS PRESCRIBED BY THE RELEVANT LOCAL
12.20	21004R2207TM1	0049736 - DURBAN TO HLUHLUWE		
	N2 AT BALLITO,	STREET TAXI RANK, INTO OSBORNE STREET, INTO INTO AND ALONG N2 TO R22 AT HLUHLUWE INTO N		
	<b>RIGHT INTO ARC</b>	E TAXI RANK, INTO MAIN ROAD, INTO AND ALONG F GYLE ROAD, LEFT INTO UMGENI ROAD, RIGHT INTO ERT STREET, INTO UMGENI ROAD TO CRABBE STRI	LEOPOLD STREET, RIGHT INTO WAR	BALLITO; PROCEED ALONG M4 TO DURBAN, RWICK AVENUE, RIGHT INTO ALICE STREET,
12.21		0049734 - DURBAN TO RICHARDS BAY		
	N2 AT BALLITO,	STREET TAXI RANK, INTO OSBORNE STREET, INTO INTO AND ALONG N2 TO R34, INTO AND ALONG R3 RDSBAY TAXI RANK AND RETURN.		
	ALONG N2, JOIN	SBAY TAXI RANK, INTO KRUGER RAND ROAD, INTO I M4 AT BALLITO, PROCEED ALONG M4 TO DURBAN INTO WARWICK AVENUE, RIGHT INTO ALICE STRE	, RIGHT INTO ARGYLE ROAD, LEFT IN	ITO UMGENI ROAD, RIGHT INTO LEOPOLD

		transport	GAZETTE
Q		Department:	LGKZNG10-2023-JUN
4		Transport <b>Province of KwaZulu-Natal</b>	REGION: ALL
12.22		0049741 - DURBAN TO EMPANGENI ED TAXI RANK IN DURBAN TO APPROVED TAX	(I RANKS IN EMPANGENI DIRECT AND RETURN.
	N2 AT BALLITO,	STREET TAXI RANK, INTO OSBORNE STREET INTO AND ALONG N2 TO R66, INTO AND ALON OSS HIGHWAY TO EMPANGENI "A" TAXI RANK	, INTO FIRST AVENUE / STAMFORDHILL ROAD INTO ARGYLE ROAD JOIN M4 PROCEED TO NG R66 BY PASSING GINGINDLOVU, INTO ALONG R102 TO EMPANGENI, LEFT INTO AND ( AND RETURN.
	RETURN		
	AND ALONG N2	, JOIN M4 AT BALLITO, PROCEED ALONG M4 T	DSS HIGHWAY, RIGHT INTO R102, INTO AND ALONG R66 BY PASSING GINGINDLOVU, INTO O DURBAN, RIGHT INTO ARGYLE ROAD, LEFT INTO UMGENI ROAD, RIGHT INTO LEOPOLD STREET, LEFT INTO ALBERT STREET, INTO UMGENI ROAD TO CRABBE STREET TAXI
	N2 AT BALLITO,		, INTO FIRST AVENUE / STAMFORDHILL ROAD INTO ARGYLE ROAD JOIN M4 PROCEED TO NG R66 BY PASSING GINGINDLOVU INTO AND ALONG R102, INTO AND ALONG TANNER ) RETURN.
	RETURN		
	N2, JOIN M4 AT INTO WARWICK	BALLITO, PROCEED ALONG M4 TO DURBAN, F AVENUE, RIGHT INTO ALICE STREET, LEFT IN	ROAD, INTO AND ALONG R102, INTO AND ALONG R66 BY PASSING GINGINDLOVU, INTO RIGHT INTO ARGYLE ROAD, INTO UMGENI ROAD, RIGHT INTO LEOPOLD STREET, RIGHT ITO ALBERT STREET, INTO UMGENI ROAD TO CRABBE STREET TAXI RANK.
12.23	21004R7100MF1	10049760 - DURBAN TO WELKOM.	
	HARRISMITH, IN		ONG UMGENI ROAD, RIGHT INTO AND ALONG LEOPOLD STREET INTO AND ALONG N3 TO L, INTO AND ALONG R70 VIA VENTERSBERG, INTO AND ALONG R73 VIA VIRGINIA INTO D TO TAXI RANK IN WELKOM AND RETURN.
	RETURN TRIP.		
	AND ALONG R7		HUSI ROAD, INTO AND ALONG POWER ROAD, INTO AND ALONG R73 VIA VIRGINIA, INTO A SENEKAL AND BETHLEHEM, INTO HARRISMITH, INTO AND ALONG N3 TO DURBAN, INTO ET, INTO CARTWRIGHT FLATS TAXI RANK.
ALTERNATIVELY: VIA PINETOWN ON RETURN TRIPS TO DURBAN (DROP PASSENGERS ONLY).		3AN (DROP PASSENGERS ONLY).	
			N INTO AND ALONG OLD MAIN ROAD RIGHT INTO CROMPTON STREET TO M13, JOIN N3 AT LD DUTCH ROAD, ALICE STREET TO CARTWRIGHT FLATS TAXI RANK.
	NB: RETURN JC THE RETURN TI	RIP IS THE FORWARD TRIP IN REVERSE SAVE	AND EXCEPT WHERE ONE WAY STREETS IN CITY AREAS DO NOT ALLOW THIS WHER HAT OF THE FORWARD TRIP AND AS PRESCRIBED BY THE RELEVANT LOCAL AUTHORITY.
12.24		0049759 - DURBAN TO QWA QWA ED TAXI RANK IN DURBAN TO APPROVED TAX ?.	I RANK IN QWAQWA DIRECT AND RETURN
			ONG UMGENI ROAD, INTO AND ALONG LEOPOLD STREET, INTO AND ALONG N3 TO NG R57 TO PHUTHADITJABA INTO AND ALONG MAMPOI STREET TO QWAQWA TAXI RANK
	MAMPOI STREE	YINTO AND ALONG N3 TO R74, INTO AND AI T TO QWAQWA TAXI RANK AND RETURN.	LONG R74, TO R712, INTO AND ALONG R712, INTO AND ALONG R57 TO PHUTHADITJABA,
	RETURN TRIP.		
			OI STREET, INTO AND ALONG R57, INTO AND ALONG R712 TO HARRISMITH, INTO AND EET, LEFT INTO ALBERT STREET, INTO CARTWRIGHT FLATS TAXI RANK.
	ALTERNATIVEL	Y: VIA PINETOWN ON RETURN TRIPS TO DURI	3AN (DROP PASSENGERS ONLY).
	M13, JOIN N3 A CARTWRIGHT F		O PINETOWN INTO AND ALONG OLD MAIN ROAD RIGHT INTO CROMPTON STREET TO DURBAN INTO OLD DUTCH ROAD, ALICE STREET LEFT INTO ALBERT STREET TO
12.25	FROM CRABBE PROCEED TO N		, INTO FIRST AVENUE / STAMFORDHILL ROAD INTO ARGYLE ROAD AND JOIN M4 NTO AND ALONG R66 BY PASSING ESHOWE, INTO AND ALONG R34, RIGHT INTO AND O ULUNDI TAXI RANK AND RETURN.
	ESHOWE, INTO	AND ALONG N2, JOIN M4 AT BALLITO, PROCE STREET, RIGHT INTO WARWICK AVENUE, RIG	INTO AND ALONG R66, INTO AND ALONG R34, INTO AND ALONG R66 BY PASSING ED ALONG M4 TO DURBAN, RIGHT INTO ARGYLE ROAD, LEFT INTO UMGENI ROAD, RIGHT SHT INTO ALICE STREET, LEFT INTO ALBERT STREET, INTO UMGENI ROAD TO CRABBE
12.26	2206LS22071P1	0053699 - DURBAN TO GINGINDLOVU	
	FROM APPROV	ED TAXI RANK IN DURBAN TO APPROVED TAX	(I RANK IN GINGINDLOVU DIRECT AND RETURN.
	PROCEED TO N		STREET, INTO FIRST AVENUE/STAMFORDHILL ROAD INTO ARGYLE ROAD JOIN M4 R258, INTO AND ALONG R258, INTO AND ALONG ROAD R102 TO MAIN STREET, ILOVU TAXI RANK AND RETURN.
	RETURN TRIP.		
	DURBAN, RIGH		, INTO AND ALONG R258, INTO N2, JOIN M4 AT BALLITO; PROCEED ALONG M4 TO DAD, RIGHT INTO LEOPOLD STREET, RIGHT INTO WARWICK AVENUE, RIGHT INTO ALICE D CRABBE STREET TAXI RANK.

		<b>transport</b> Department: Transport Province of KwaZulu-Natal		GAZETTE LGKZNG10-2023-JUN REGION: ALL
12.27		0049748 - DURBAN TO ESHOWE ED TAXI RANK IN DURBAN TO APPROVED	TAXI RANK IN ESHOWE DIRECT AND RETURN	l.
	PROCEED TO N		STREET INTO FIRST AVENUE / STAMFORDHI 66, INTO AND ALONG R66, TO ESHOWE, INTO	
	RETURN			
	BALLITO, PROCI	EED ALONG M4 TO DURBAN, RIGHT INTO	ND ALONG JOHN ROSS HIGHWAY, INTO AND ARGYLE ROAD, LEFT INTO UMGENI ROAD, RI O ALBERT STREET, UMGENI ROAD TO CRABE	
12.28	KZPRERC27280	38 - DURBAN TO STANDERTON.		
	STREET), INTO I INTO LYELL STR MBEKI DRIVE, IN	N3, PASS MOOI RIVER OFF RAMP AND TU REET, LYELL STREET BECOMES N11, PASS		
	RETURN ROUTE			
	TAMBO STREET MENTIONED BE	, LEFT TO N11 OFF RAMP AND TURN LEFT	D MONANI MASIYELA STREET, LEFT TO VRY 3 TO R103, PASS ROOSBOM AND COLENSO O INTO JOHANNES NKOSI (ALICE STREET), LEF	FF RAMP AND LEFT TO N3, PASS ALL PLACES
12.29	KZPRERC27282	83 - DURBAN TO WITBANK.		
	STREET), INTO I	N3, PASS MOOI RIVER OFF RAMP AND TUR REET, LYELL STREET BECOMING N11, PAS	RN RIGHT TO R103, PASS COLENSO, PASS RC S LADYSMITH, PASS NEWCASTLE, PASS CHA	ES INGUCE, RIGHT DAVID WEBSTER (LEOPOLD JOSBOM OFF RAMP AND TURN RIGHT TO N11, IRLESTOWN, PASS VOLKSRUST, PASS O BEAUTY AVENUE, TO DUVAN TAXI RANK IN
	RETURN ROUTE	Ε.		
	AND LEFT TO R	103, PASS ROOSBOM AND COLENSO OFF	STREET, LEFT TO R544, RIGHT TO M35, LEFT RAMP AND LEFT TO N3, LEFT TO OLD DUTCH IGENI ROAD, LEFT TO CRABBE STREET TAXI	ROAD, INTO JOHANNES NKOSI (ALICE
12.30	KZPRERC27285	77 - DURBAN TO VEREENIGING		
	STREET), INTO I	N3, PASS PIETERMARITZBURG, PASS MOO	JE, BECOMES EPSOM ROAD, WHICH BECOMI DI RIVER, PASS HARRISMITH, PASS WARDEN, D VEREENIGING TAXI RANK (RS022) AND RET	ES INGUCE, RIGHT DAVID WEBSTER (LEOPOLD LEFT TO R54, LEFT TO R42, RIGHT TO URN ON THE SAME ROUTE.
	RETURN ROUTE	<u>:</u>		
		EFT TO OLD DUTCH ROAD, INTO JOHANNE		ABOVE MENTIONED PLACES THAT ARE ON THE ALBERT STREET), INTO UMGENI ROAD, LEFT TO

		<b>transport</b> Department: Transport Province of KwaZulu-Natal		GAZETTE LGKZNG10-2023-JUN REGION: ALL
1)	Application Nur	nber: APP0156818	2)	Gazette Number: LGKZNG10-2023-JUN
3)	Applicant: ST K ID NO. 7805065 Association: DU		4)	Applicant Address: 32 UMNGENI CENTRE 273 UMNGENI ROAD 4001
5)	Existing Licenc ID NO. NOT APP	e Holder: NOT APPLICABLE <sup>2</sup> LICABLE	6)	Existing Licence Holder Address: NOT APPLICABLE
7)	Type of applica	tion: NEW OPERATING LICENCE	8)	Operating Licence Number: NOTAVAILABLE
9)	Vehicle Type: N		10)	1 X 15 (SEATED) + 0 (STANDING)
11) 12.1	Region: DURBA	N CENTRAL 0049758 - DURBAN TO JOHANNESBURG		
	FROM APPROVE	ED TAXI RANK IN DURBAN TO WANDERERS STREET, J		RG TO PARK CITY TAXI RANK NO. 2 DIRECT AND RETURN.
	ROUTE: FROM CRABBE STREET / OSBORNE STREET TAXI RANK INTO FIRST AVENUE, EPSOME ROAD, UMGENI ROAD, LEOPOLD STREET, INTO AND ALONG N3 BY PASSING PIETERMARTIZBURG, HARRISMITH TO M2 WEST JOHANNESBURG, INTO AND ALONG HARROW ROAD, ANDERSON STREET, TROY STREET, PLAIN STREET, WANDERERS STREET, TO WANDERERS STREET TAXI RANK JOHANNESBURG AND RETURN.			
	RETURN TRIP.			
	ROUTE: FROM WANDERERS STREET TAXI RANK INTO PLAIN STREET, TROY STREET, ANDERSON STREET, INTO AND ALONG HARROW ROAD, INTO AND ALONG M2 EAST, INTO AND ALONG N3 PASSING HARRISMITH, AND PIETERMARITZBURG TO DURBAN, INTO OLD DUTCH ROAD, ALICE STREET, LEFT INTO ALBERT STREET, UMGENI ROAD INTO CRABBE STREET / OSBORNE STREET TAXI RANK.			
12.2	21004R21004R00049732 - DURBAN TO KRANSKOP FROM CARTWRIGHT FLATS TAXI RANK, INTO UMGENI ROAD TURN INTO ARGYLE ROAD AND JOIN M4 PROCEED TO N2 AT BALLITO, PROCEED ALONG N2 INTO AND ALONG R74 BY PASSING STANGER TO KRANSKOP, RIGHT INTO MAIN ROAD KRANSKOP TO KRANSKOP TAXI RANK AND RETURN.			
	ALONG M4 TO D	URBAN, RIGHT INTO ARGYLE ROAD, LEFT INTO UMGE EET, LEFT INTO ALBERT STREET TO CARTWRIGHT FL	INI ROAD, RIG	S STANGER, INTO AND ALONG N2, JOIN M4 AT BALLITO, PROCEED HT INTO LEOPOLD STREET, RIGHT INTO WARWICK AVENUE, RIGHT IK.
12.3		0049746 - DURBAN TO MANGUZA ED TAXI RANKS IN DURBAN TO APPROVED TAXI RANK:	S IN MANGUZ	A DIRECT AND RETURN.
	FROM CARTWRIGHT FLATS TAXI RANK INTO UMGENI ROAD TURN INTO ARGYLE ROAD AND JOIN M4 PROCEED TO N2 AT BALLITO, INTO AND ALONG N2, INTO AND ALONG R38, INTO AND ALONG R38, INTO AND ALONG R38, INTO AND ALONG R38 BY PASSING JOZINI INTO AND ALONG R22 TO KWANGWANASE, INTO MAIN ROAD KWANGWANASE TAXI RANK AND RETURN.			
	RETURN			
	BALLITO, PROC		REET, LEFT IN	ND ALONG R38 PASSING JOZINI, INTO AND ALONG N2, JOIN M4 AT TO UMGENI ROAD, RIGHT INTO LEOPOLD STREET, RIGHT INTO RTWRIGHT FLATS TAXI RANK.
12.4		0049751 - DURBAN TO PONGOLA I RANKS IN DURBAN TO APPROVED TAXI RANKS IN PC	ONGOLA DIRE	CT AND RETURN.
		IGHT FLATS TAXI RANK, INTO UMGENI ROAD, INTO AR NING INTO PONGOLA TAXI RANK AND RETURN.	GYLE ROAD J	OIN M4 PROCEED TO N2 AT BALLITO, INTO AND ALONG N2 TO
	RETURN			
	UMGENI ROAD, CARTWRIGHT F	RIGHT INTO LEOPOLD STREET, RIGHT INTO WARWICH LATS TAXI RANK.		ALONG M4 TO DURBAN, RIGHT INTO ARGYLE ROAD, LEFT INTO 3HT INTO ALICE STREET LEFT INTO ALBERT STREET, INTO
12.5		0049757 - DURBAN TO FICKSBURG ED TAXI RANK IN DURBAN TO APPROVED TAXI RANK II	N FICKSBURG	DIRECT AND RETURN
	HARRISMITH IN		RIESBERG, IN	GHT INTO AND ALONG LEOPOLD STREET INTO AND ALONG N3 TO ITO AND ALONG R26 TO FICKSBURG, INTO MC CABE STREET, INTO
	RETURN TRIP.			
	FICKSBURG, IN			CABE STREET INTO AND ALONG R26, INTO AND ALONG R711 VIA 3AN, INTO OLD DUTCH ROAD, ALICE STREET, LEFT INTO ALBERT
	FROM FICKSBU M13, JOIN N3 AT CARTWRIGHT F		TOWN INTO A	RS ONLY): ND ALONG OLD MAIN ROAD RIGHT INTO CROMPTON STREET TO ITCH ROAD, ALICE STREET LEFT INTO ALBERT STREET TO
12.6		0049761 - CHARTER SERVICE: DINTS WITHIN THE PROVINCE OF KZN ONLY. NO PICKI	NG UP OR SET	TING DOWN OF PASSENGERS EN ROUTE.
12.7	FROM CRABBE			NUE / STAMFORDHILL ROAD INTO ARGYLE ROAD JOIN M4 AND ALONG R618 TO TAXI RANK AT HLABISA AND RETURN.
	ROAD, LEFT INT			T BALLITO, PROCEED ALONG M4 TO DURBAN, RIGHT INTO ARGYLE WICK AVENUE, RIGHT INTO ALICE STREET, LEFT INTO ALBERT

		transport	GA	ZETTE
22		Department:		IG10-2023-JUN
		Transport	DEGIO	
	AUR AUR	Province of KwaZulu-Nata		
12.8		0049739 - DURBAN TO LADYSMITH/ EN		
			STREET INTO FIRST AVENUE, JOIN EPSOME ROAD, UMGENI R AT COLENSO JOIN N11 INTO LADYSMITH AND TURN AT QUEEN	
			INTO N11, INTO AND ALONG R103, JOIN N3 AT COLENSO, INTO RT STREET, UMGENI ROAD TO CRABBE STREET TAXI RANK.	D AND ALONG N3 TO DURBAN, INTO
12.9			VED TAXI RANK IN MANDINI DIRECT AND RETURN	
	ALONG N2 UNTI		UMGENI ROAD TURN INTO ARGYLE ROAD AND JOIN M4 PROC ARNALL TO R102, INTO AND ALONG R102 TO R258 INTO MAND FAXI RANK AND RETURN.	
	RETURN TRIP.			
	ALONG R245, IN	ITO N2, JOIN M4 AT BALLITO, PROCEE	S MAIN ROAD FROM AMATIKULU, INTO R258, INTO AND ALONG ED ALONG M4 TO DURBAN, RIGHT INTO ARGYLE ROAD, LEFT II RIGHT INTO ALICE STREET, LEFT INTO ALBERT STREET TO CA	NTO UMGENI ROAD, RIGHT INTO
12.10	21004R2100F51	0049737 - DURBAN TO NEWCASTLE		
	ALONG N3 AND		STREET, INTO FIRST AVENUE INTO EPSOME ROAD AND TURN O AND ALONG R103, INTO AND ALONG N11 TO NEWCASTLE, T /CASTLE TAXI RANK AND RETURN.	
			STREET, INTO KIRKLAND STREET, INTO ALLEN STREET, INTO DURBAN, INTO OLD DUTCH ROAD, ALICE STREET	) AND ALONG N11, INTO AND ALONG
12.11			VED TAXI RANK IN STANGER DIRECT AND RE TURN	
			UMGENI ROAD TURN INTO ARGYLE ROAD AND JOIN M4, INTO CHIEF ALBERT LUTHULI STREET INTO BALCOMBE ROAD TO KV	
	RETURN TRIP.			
	INTO R214 VIA U	JMHLALI , INTO AND ALONG M4 TO DU	NTO BALCOMBE ROAD, INTO CHIEF ALBERT LUTHULI STREET, JRBAN, INTO ARGYLE ROAD, LEFT INTO UMGENI ROAD, RIGHT LEFT INTO ALBERT STREET, INTO CARTWRIGHT FLATS TAXI	INTO LEOPOLD STREET, RIGHT
12.12		0049749 - DURBAN TO MKUZE ED TAXI RANK IN DURBAN TO APPRO\	VED TAXI RANK IN MKUZE DIRECT AND RETURN.	
			I ROAD TURN INTO ARGYLE ROAD AND JOIN M4 PROCEED TO NUE TO MKUZE TAXI RANK AND RETURN.	N2 AT BALLITO, INTO AND ALONG
	RETURN			
	RIGHT INTO AR		D MAIN ROAD, INTO AND ALONG N2, JOIN M4 AT BALLITO, PRO D, RIGHT INTO LEOPOLD STREET, RIGHT INTO WARWICK AVE TAXI RANK.	
12.13		0049743 - DURBAN TO MELMOTH ED TAXI RANKS IN DURBAN TO APPRO	OVED TAXI RANK IN MELMOTH DIRECT AND RETURN.	
			DRNE, INTO FIRST AVENUE / STAMFORDHILL ROAD INTO ARG\ ALONG R66 TO MELMOTH, INTO AND VICTORIA STREET TO MI	
	RETURN			
	DURBAN, RIGHT	INTO ARGYLE ROAD, LEFT INTO UM	, INTO AND ALONG R66, INTO AND ALONG N2, JOIN M4 AT BAL GENI ROAD, RIGHT INTO LEOPOLD STREET, RIGHT IN TO WAR ROAD TO CRABBE STREET TAXI RANK.	
12.14	21004R22071P1	0049740 - DURBAN TO GINGINDLOVU		
	FROM APPROVI	ED TAXI RANK IN DURBAN TO APPRO	VED TAXI RANK IN GINGINDLOVU DIRECT AND RETURN	
	ROAD JOIN M4 I	PROCEED TO N2 AT BALLITO, PROCEI	(I RANK, INTO OSBORNE STREET, INTO FIRST AVENUE / STAM ED ALONG THE N2 TO R258, INTO AND ALONG R258, INTO ANI REET TO GINGINDLOVU TAXI RANK AND RETURN.	
	BALLITO, PROC	EED ALONG M4 TO DURBAN, RIGHT IN	NK INTO MAIN STREET, INTO AND ALONG R102, INTO AND ALC NTO ARGYLE ROAD, LEFT INTO UMGENI ROAD, RIGHT INTO LE F INTO ALBERT STREET, INTO UMGENI ROAD TO CRABBE STR	EOPOLD STREET, RIGHT INTO

		transport		GAZETTE
22		Department:		
		Transport		REGION: ALL
	Staticure South	Province of KwaZulu-Natal		REGION: ALL
12.15		0049747 - DURBAN TO MTUBATUBA ED TAXI RANK IN DURBAN TO APPROVED TAX 2.	KI RANK IN MTUBATUBA DIRECT AND RETU	IRN
	PROCEED TO N	CRABBE STREET TAXI RANK, LEFT INTO OSB 2 AT BALLITO, INTO AND ALONG N2 TO BHOE AD, INTO AND ALONG JOHN ROSS ROAD, INT	OZA ROAD (MTUBATUBA) INTO AND ALON	
	RETURN TRIP.			
	INTO AND ALON INTO UMGENI R		IN M4 AT BALLITO, PROCEED ALONG M4 TO	S ROAD, INTO AND ALONG RIVERVIEW ROAD, D DURBAN, RIGHT INTO ARGYLE ROAD, LEFT E STREET, LEFT INTO ALBERT STREET,
12.16		049752 - DURBAN TO NONGOMA ED TAXI RANK IN DURBAN TO APPROVED TA	KI RANK IN NONGOMA .	
	FORWARD TRIP	'.		
	M4 PROCEED TO		6, INTO AND ALONG R66 BY PASSING ESH	FORDHILL ROAD INTO ARGYLE ROAD AND JOIN OWE, INTO AND ALONG R34, TURN TO R66 TO
	RETURN TRIP.			
	AND ALONG N2, STREET, RIGHT	, JOIN M4 AT BALLITO, PROCEED ALONG M4 1 INTO WARWICK AVENUE, RIGHT INTO ALICE	O DURBAN, RIGHT INTO ARGYLE ROAD, LE	O AND ALONG R66 BY PASSING ESHOWE, INTO EFT INTO UMGENI ROAD, RIGHT INTO LEOPOLD JENI ROAD, TO CRABBE STREET TAXI RANK.
12.17		0049733 - DURBAN TO DUNDEE		
	N3 AND PROCE	STREET TAXI RANK, INTO OSBORNE STREET ED ALONG N3 TO R103 AT COLENSO, ALONG /ICTORIA STREET TAXI RANK IN DUNDEE ANI	R103, JOIN N11 PROCEED TO R692 TO DU	D, UMGENI ROAD INTO LEOPOLD STREET JOIN NDEE INTO AND ALONG R68, INTO DUNDEE
		A STREET TAXI RANK INTO AND ALONG R68, ) AND ALONG N3 TO DURBAN, OLD DUTCH R(		
12.18		0049745 - DURBAN TO BABANANGO ED TAXI RANK IN DURBAN TO APPROVED TAX	KI RANK IN BABANANGO DIRECT AND RETU	JRN.
		IGHT FLATS TAXI RANK INTO UMGENI ROAD INTO AND ALONG R66, LEFT INTO AND ALON		ROCEED TO N2 AT BALLITO, INTO AND ALONG RETURN.
	RETURN TRIP			
	INTO ARGYLE R	NGO TAXI RANK INTO AND ALONG R68, INTO . ROAD, LEFT INTO UMGENI ROAD, RIGHT INTO TREET, TO CARTWRIGHT FLATS TAXI RANK.		LITO; PROCEED ALONG M4 TO DURBAN, RIGHT AVENUE, RIGHT INTO ALICE STREET, LEFT
12.19		0049756 - DURBAN TO VRYHEID ED TAXI RANK IN DURBAN TO APPROVED TAX 2.	KI RANK IN VRYHEID DIRECT AND RETURN	
	BALLITO INTO A	CRABBE STREET TAXI RANK LEFT INTO OSBO IND ALONG N2, TO R66 VIA GINGINDLOVU INT IET AND TURN AT BOCRET STREET TO VRYH	O AND ALONG R34 VIA MELMOTH AND CO	FORDHILL ROAD JOIN M4 PROCEED TO N2 AT NTINUE TO VRYHEID EAST ON R34 JOIN
	RETURN TRIP.			
	ALONG R66 VIA UMGENI ROAD,		4 AT BALLITO, PROCEED ALONG M4 TO DU	NTO AND ALONG R34 VIA MELMOTH, INTO AND IRBAN, RIGHT INTO ARGYLE ROAD, LEFT INTO REET, LEFT INTO ALBERT STREET, UMGENI
		URNEY RIP IS THE FORWARD TRIP IN REVERSE SAVE HE ROUTE SHALL BE AS CLOSE AS POSSIBLI		
12.20	21004R2207TM1	0049736 - DURBAN TO HLUHLUWE		
	N2 AT BALLITO,	STREET TAXI RANK, INTO OSBORNE STREET INTO AND ALONG N2 TO R22 AT HLUHLUWE		DAD INTO ARGYLE ROAD JOIN M4 PROCEED TO /E TAXI RANK AND RETURN.
	RIGHT INTO ARC	E TAXI RANK, INTO MAIN ROAD, INTO AND AL GYLE ROAD, LEFT INTO UMGENI ROAD, RIGH ERT STREET, INTO UMGENI ROAD TO CRABB	T INTO LEOPOLD STREET, RIGHT INTO WA	FBALLITO; PROCEED ALONG M4 TO DURBAN, RWICK AVENUE, RIGHT INTO ALICE STREET,
12.21	21004R2207W31	10049734 - DURBAN TO RICHARDS BAY		
	N2 AT BALLITO,			DAD INTO ARGYLE ROAD JOIN M4 PROCEED TO ALONG BULLION ROAD, INTO KRUGER RAND
	ALONG N2, JOIN	DSBAY TAXI RANK, INTO KRUGER RAND ROAL MA AT BALLITO, PROCEED ALONG M4 TO DU INTO WARWICK AVENUE, RIGHT INTO ALICE	JRBAN, RIGHT INTO ARGYLE ROAD, LEFT II	

		transport	GAZETTE	
2		Department:		
		Transport	REGION: ALL	
	AND AND	Province of KwaZulu-Natal	REGION. ALL	
12.22		0049741 - DURBAN TO EMPANGENI ED TAXI RANK IN DURBAN TO APPROVEI	D TAXI RANKS IN EMPANGENI DIRECT AND RETURN.	
	N2 AT BALLITO,		REET, INTO FIRST AVENUE / STAMFORDHILL ROAD INTO ARGYLE ROAD JOIN M4 PROCEED ALONG R66 BY PASSING GINGINDLOVU, INTO ALONG R102 TO EMPANGENI, LEFT INTO ANI RANK AND RETURN.	
	RETURN			
	AND ALONG N2	, JOIN M4 AT BALLITO, PROCEED ALONG	IN ROSS HIGHWAY, RIGHT INTO R102, INTO AND ALONG R66 BY PASSING GINGINDLOVU, IN M4 TO DURBAN, RIGHT INTO ARGYLE ROAD, LEFT INTO UMGENI ROAD, RIGHT INTO LEOP LICE STREET, LEFT INTO ALBERT STREET, INTO UMGENI ROAD TO CRABBE STREET TAXI	
	FROM CRABBE STREET TAXI RANK, INTO OSBORNE STREET, INTO FIRST AVENUE / STAMFORDHILL ROAD INTO ARGYLE ROAD JOIN M4 PROCEED TO N2 AT BALLITO, INTO AND ALONG N2 TO R66, INTO AND ALONG R66 BY PASSING GINGINDLOVU INTO AND ALONG R102, INTO AND ALONG TANNER ROAD (EMPANGENI RAIL), TO "B" RANK EMPANGENI RAIL AND RETURN.			
	RETURN			
	N2, JOIN M4 AT INTO WARWICK	BALLITO, PROCEED ALONG M4 TO DURE AVENUE, RIGHT INTO ALICE STREET, LI	NER ROAD, INTO AND ALONG R102, INTO AND ALONG R66 BY PASSING GINGINDLOVU, INT 3AN, RIGHT INTO ARGYLE ROAD, INTO UMGENI ROAD, RIGHT INTO LEOPOLD STREET, RIGH FFT INTO ALBERT STREET, INTO UMGENI ROAD TO CRABBE STREET TAXI RANK.	
12.23		10049760 - DURBAN TO WELKOM.		
	HARRISMITH, IN	TO AND ALONG N5 VIA BETHLEHEM, SE	ID ALONG UMGENI ROAD, RIGHT INTO AND ALONG LEOPOLD STREET INTO AND ALONG N3 NEKAL, INTO AND ALONG R70 VIA VENTERSBERG, INTO AND ALONG R73 VIA VIRGINIA INTO ROAD TO TAXI RANK IN WELKOM AND RETURN.	D D
	RETURN TRIP.			
	AND ALONG R7	0 VIA VENTERSBERG, INTO AND ALONG	' MOTHUSI ROAD, INTO AND ALONG POWER ROAD, INTO AND ALONG R73 VIA VIRGINIA, INT N5 VIA SENEKAL AND BETHLEHEM, INTO HARRISMITH, INTO AND ALONG N3 TO DURBAN, II STREET, INTO CARTWRIGHT FLATS TAXI RANK.	
	ALTERNATIVEL	Y: VIA PINETOWN ON RETURN TRIPS TO	DURBAN (DROP PASSENGERS ONLY).	
			TOWN INTO AND ALONG OLD MAIN ROAD RIGHT INTO CROMPTON STREET TO M13, JOIN N: TO OLD DUTCH ROAD, ALICE STREET TO CARTWRIGHT FLATS TAXI RANK.	3 AT
	NO PASSENGER NB: RETURN JO	RS TO BE PICKED UP IN PINETOWN. DURNEY		
	THE RETURN TH	RIP IS THE FORWARD TRIP IN REVERSE	SAVE AND EXCEPT WHERE ONE WAY STREETS IN CITY AREAS DO NOT ALLOW THIS WHEF TO THAT OF THE FORWARD TRIP AND AS PRESCRIBED BY THE RELEVANT LOCAL AUTHOR	
12.24			D TAXI RANK IN QWAQWA DIRECT AND RETURN	
			ID ALONG UMGENI ROAD, INTO AND ALONG LEOPOLD STREET, INTO AND ALONG N3 TO D ALONG R57 TO PHUTHADITJABA INTO AND ALONG MAMPOI STREET TO QWAQWA TAXI R	ANK
		YINTO AND ALONG N3 TO R74, INTO A ET TO QWAQWA TAXI RANK AND RETURN	ND ALONG R74, TO R712, INTO AND ALONG R712, INTO AND ALONG R57 TO PHUTHADITJAE I.	βA,
	RETURN TRIP.			
	ALONG N3 TO D	OURBAN, INTO OLD DUTCH ROAD, ALICE	/AMPOI STREET, INTO AND ALONG R57, INTO AND ALONG R712 TO HARRISMITH, INTO AND STREET, LEFT INTO ALBERT STREET, INTO CARTWRIGHT FLATS TAXI RANK.	)
		Y: VIA PINETOWN ON RETURN TRIPS TO		
	M13, JOIN N3 AT CARTWRIGHT F		VI13 TO PINETOWN INTO AND ALONG OLD MAIN ROAD RIGHT INTO CROMPTON STREET TO 3 TO DURBAN INTO OLD DUTCH ROAD, ALICE STREET LEFT INTO ALBERT STREET TO	
12.25		10049731 - DURBAN TO MAHLABATHINI	REET, INTO FIRST AVENUE / STAMFORDHILL ROAD INTO ARGYLE ROAD AND JOIN M4	
	PROCEED TO N	I2 AT BALLITO, INTO AND ALONG N2 TO F	SEEL, INTO THIS I AVENDE I STAMITORINE ROAD INTO AND LE ROAD AND STON MA SEE, INTO AND ALONG ROAD STAMITORING ESHOWE, INTO AND ALONG R34, RIGHT INTO AND EET TO ULUNDI TAXI RANK AND RETURN.	
	ESHOWE, INTO INTO LEOPOLD STREET TAXI R	AND ALONG N2, JOIN M4 AT BALLITO, PF STREET, RIGHT INTO WARWICK AVENU ANK.	EET, INTO AND ALONG R66, INTO AND ALONG R34, INTO AND ALONG R66 BY PASSING ROCEED ALONG M4 TO DURBAN, RIGHT INTO ARGYLE ROAD, LEFT INTO UMGENI ROAD, RIG E, RIGHT INTO ALICE STREET, LEFT INTO ALBERT STREET, INTO UMGENI ROAD TO CRABBI E, RIGHT INTO ALICE STREET, LEFT INTO ALBERT STREET, INTO UMGENI ROAD TO CRABBI	
12.26		0053699 - DURBAN TO GINGINDLOVU		
	PROCEED TO N		IRNE STREET, INTO FIRST AVENUE/STAMFORDHILL ROAD INTO ARGYLE ROAD JOIN M4 TO R258, INTO AND ALONG R258, INTO AND ALONG ROAD R102 TO MAIN STREET, IGINDLOVU TAXI RANK AND RETURN.	
	RETURN TRIP.			
	DURBAN, RIGHT		REET, INTO AND ALONG R258, INTO N2, JOIN M4 AT BALLITO; PROCEED ALONG M4 TO NI ROAD, RIGHT INTO LEOPOLD STREET, RIGHT INTO WARWICK AVENUE, RIGHT INTO ALIC AD TO CRABBE STREET TAXI RANK.	Έ

		transport		GAZETTE
22		Department:		
		Transport		
		Province of KwaZulu-Nata	l	REGION: ALL
12.27		)049748 - DURBAN TO ESHOWE ED TAXI RANK IN DURBAN TO APPROV	ED TAXI RANK IN ESHOWE DIRECT AND RETUR	Ν.
	PROCEED TO N		RNE STREET INTO FIRST AVENUE / STAMFORDH D R66, INTO AND ALONG R66, TO ESHOWE, INTO N.	
	RETURN			
	BALLITO, PROCI	EED ALONG M4 TO DURBAN, RIGHT IN	O AND ALONG JOHN ROSS HIGHWAY, INTO AN TO ARGYLE ROAD, LEFT INTO UMGENI ROAD, R INTO ALBERT STREET, UMGENI ROAD TO CRAE	
12.28	KZPRERC27280	38 - DURBAN TO STANDERTON.		
	STREET), INTO I INTO LYELL STR MBEKI DRIVE, IN	N3, PASS MOOI RIVER OFF RAMP AND REET, LYELL STREET BECOMES N11, P		
	RETURN ROUTE			
	FROM STANDERTON TAXI RANK IN BURGER STREET, INTO MONANI MASIYELA STREET, LEFT TO VRY STREET, LEFT TO R23, RIGHT TO ADELADE TAMBO STREET, LEFT TO N11 OFF RAMP AND TURN LEFT TO R103, PASS ROOSBOM AND COLENSO OFF RAMP AND LEFT TO N3, PASS ALL PLACES MENTIONED BEFORE ON N3, LEFT TO CUD DUTCH ROAD, INTO JOHANNES NKOSI (ALICE STREET), LEFT TO INGCUCE (ALBERT STREET), INTO UMNGENI ROAD, LEFT TO CRABBE STREET TAXI RANK.			OFF RAMP AND LEFT TO N3, PASS ALL PLACES
12.29	KZPRERC27282	83 - DURBAN TO WITBANK.		
	FROM OSBORNE ROAD TAXI RANK, LEFT TO FIRST AVENUE, BECOMES EPSOM ROAD, WHICH BECOMES INGUCE, RIGHT DAVID WEBSTER (LEOPOLD STREET), INTO N3, PASS MOOI RIVER OFF RAMP AND TURN RIGHT TO R103, PASS COLENSO, PASS ROOSBOM OFF RAMP AND TURN RIGHT TO N11, INTO LYELL STREET, LYELL STREET BECOMING N11, PASS LADYSMITH, PASS NEWCASTLE, PASS CHARLESTOWN, PASS VOLKSRUST, PASS AMERSFORT, PASS ERMELO, PASS HENDRINA, LEFT TO R38, RIGHT TO R542, RIGHT TO R544, RIGHT TO BEAUTY AVENUE, TO DUVAN TAXI RANK IN WITBANK.			OOSBOM OFF RAMP AND TURN RIGHT TO N11, ARLESTOWN, PASS VOLKSRUST, PASS
	RETURN ROUTE			
	AND LEFT TO R	103, PASS ROOSBOM AND COLENSO C	TY STREET, LEFT TO R544, RIGHT TO M35, LEFT DFF RAMP AND LEFT TO N3, LEFT TO OLD DUTC JMNGENI ROAD, LEFT TO CRABBE STREET TAX	H ROAD, INTO JOHANNES NKOSI (ALICE
12.30	KZPRERC27285	77 - DURBAN TO VEREENIGING		
	STREET), INTO I	N3, PASS PIETERMARITZBURG, PASS N	ENUE, BECOMES EPSOM ROAD, WHICH BECOM MOOI RIVER, PASS HARRISMITH, PASS WARDEN , TO VEREENIGING TAXI RANK (RS022) AND RE	
	RETURN ROUTE			
		EFT TO OLD DUTCH ROAD, INTO JOHA		L ABOVE MENTIONED PLACES THAT ARE ON THE (ALBERT STREET), INTO UMGENI ROAD, LEFT TO

		<b>transport</b> Department: Transport		GAZETTE LGKZNG10-2023-JUN		
	ANGENERAR EALER	Province of KwaZulu-Natal		REGION: ALL		
1)	Application Nur	nber: APP0156822	2)	Gazette Number: LGKZNG10-2023-JUN		
3)	Applicant: ST K ID NO. 78050655 Association: DU		4)	Applicant Address: 32 UMNGENI CENTRE 273 UMNGENI ROAD		
5)	Existing Licenc ID NO. NOT APP	e Holder: NOT APPLICABLE PLICABLE	6)	4001 Existing Licence Holder Address: NOT APPLICABLE		
7)	•• ••		8)	Operating Licence Number: NOTAVAILABLE		
9) 11)	Vehicle Type: N Region: DURBA		10)	1 X 15 (SEATED) + 0 (STANDING)		
12.1	21004R11008Z10	0049758 - DURBAN TO JOHANNESBURG	HANNESBUR	G TO PARK CITY TAXI RANK NO. 2 DIRECT AND RETURN.		
	ALONG N3 BY P	ASSING PIETERMARTIZBURG, HARRISMITH TO M2 WES	T JOHANNES	E, EPSOME ROAD, UMGENI ROAD, LEOPOLD STREET, INTO AND BURG, INTO AND ALONG HARROW ROAD, ANDERSON STREET, (I RANK - OHANNESRI IRG, AND RETLIRN		
	TROY STREET, PLAIN STREET, WANDERERS STREET, TO WANDERERS STREET TAXI RANK JOHANNESBURG AND RETURN. RETURN TRIP.					
	ROUTE: FROM WANDERERS STREET TAXI RANK INTO PLAIN STREET, TROY STREET, ANDERSON STREET, INTO AND ALONG HARROW ROAD, INTO AND ALONG M2 EAST, INTO AND ALONG N3 PASSING HARRISMITH, AND PIETERMARITZBURG TO DURBAN, INTO OLD DUTCH ROAD, ALICE STREET, LEFT INTO ALBERT STREET, UMGENI ROAD INTO CRABBE STREET / OSBORNE STREET TAXI RANK.					
12.2	.2 21004R21004R00049732 - DURBAN TO KRANSKOP FROM CARTWRIGHT FLATS TAXI RANK, INTO UMGENI ROAD TURN INTO ARGYLE ROAD AND JOIN M4 PROCEED TO N2 AT BALLITO, PROCEED ALONG N2 INTO AND ALONG R74 BY PASSING STANGER TO KRANSKOP, RIGHT INTO MAIN ROAD KRANSKOP TO KRANSKOP TAXI RANK AND RETURN.					
	FROM KRANSKOP TAXI RANK, INTO MAIN ROAD, INTO AND ALONG R74 BY PASSING STANGER, INTO AND ALONG N2, JOIN M4 AT BALLITO, PROCEED ALONG M4 TO DURBAN, RIGHT INTO ARGYLE ROAD, LEFT INTO UMGENI ROAD, RIGHT INTO LEOPOLD STREET, RIGHT INTO WARWICK AVENUE, RIGHT INTO ALICE STREET, LEFT INTO ALBERT STREET TO CARTWRIGHT FLATS TAXI RANK.					
12.3		0049746 - DURBAN TO MANGUZA ED TAXI RANKS IN DURBAN TO APPROVED TAXI RANKS	IN MANGUZA	DIRECT AND RETURN.		
	N2, INTO AND A			AD AND JOIN M4 PROCEED TO N2 AT BALLITO, INTO AND ALONG NG R22 TO KWANGWANASE, INTO MAIN ROAD KWANGWANASE		
	RETURN					
	BALLITO, PROC	VANASE TAXI RANK INTO MAIN ROAD, INTO AND ALONG EED ALONG M4 TO DURBAN, RIGHT INTO ARGYLE STRE JUE, RIGHT INTO ALICE STREET, LEFT INTO ALBERT ST	EET, LEFT INT	ND ALONG R38 PASSING JOZINI, INTO AND ALONG N2, JOIN M4 AT 'O UMGENI ROAD, RIGHT INTO LEOPOLD STREET, RIGHT INTO RTWRIGHT FLATS TAXI RANK.		
12.4		0049751 - DURBAN TO PONGOLA (I RANKS IN DURBAN TO APPROVED TAXI RANKS IN POI	NGOLA DIRE	CT AND RETURN.		
		IGHT FLATS TAXI RANK, INTO UMGENI ROAD, INTO ARG NING INTO PONGOLA TAXI RANK AND RETURN.	GYLE ROAD J	DIN M4 PROCEED TO N2 AT BALLITO, INTO AND ALONG N2 TO		
	RETURN					
	UMGENI ROAD,			ALONG M4 TO DURBAN, RIGHT INTO ARGYLE ROAD, LEFT INTO SHT INTO ALICE STREET LEFT INTO ALBERT STREET, INTO		
12.5		0049757 - DURBAN TO FICKSBURG ED TAXI RANK IN DURBAN TO APPROVED TAXI RANK IN ,	FICKSBURG	DIRECT AND RETURN		
	HARRISMITH IN		RIESBERG, IN	GHT INTO AND ALONG LEOPOLD STREET INTO AND ALONG N3 TO TO AND ALONG R26 TO FICKSBURG, INTO MC CABE STREET, INTO		
	RETURN TRIP.					
	FICKSBURG, IN			CABE STREET INTO AND ALONG R26, INTO AND ALONG R711 VIA AN, INTO OLD DUTCH ROAD, ALICE STREET, LEFT INTO ALBERT		
	FROM FICKSBU M13, JOIN N3 AT CARTWRIGHT F	Y: VIA PINETOWN ON RETURN TRIPS TO DURBAN (DROI RG TAXI RANKTO N3 INTO AND ALONG M13 TO PINET F PARADISE VALLEY INTO AND ALONG N3 TO DURBAN, LATS TAXI RANK. RS TO BE PICKED UP IN PINETOWN.	OWN INTO A	RS ONLY): ND ALONG OLD MAIN ROAD RIGHT INTO CROMPTON STREET TO TCH ROAD, ALICE STREET LEFT INTO ALBERT STREET TO		
12.6		0049761 - CHARTER SERVICE: DINTS WITHIN THE PROVINCE OF KZN ONLY. NO PICKIN	G UP OR SET	TING DOWN OF PASSENGERS EN ROUTE.		
12.7	21004R21007X1 FROM CRABBE	0049753 - DURBAN TO HLABISA STREET TAXI RANK LEFT INTO OSBORNE STREET, INTO	D FIRST AVE	NUE / STAMFORDHILL ROAD INTO ARGYLE ROAD JOIN M4 ND ALONG R618 TO TAXI RANK AT HLABISA AND RETURN.		
	ROAD, LEFT INT			T BALLITO, PROCEED ALONG M4 TO DURBAN, RIGHT INTO ARGYLE WICK AVENUE, RIGHT INTO ALICE STREET, LEFT INTO ALBERT		

		transport		GAZETTE
2		Department:		
		Transport		
	Staticure BURN	Province of KwaZulu-Nata	al	REGION: ALL
12.8	21004R2100BF1	0049739 - DURBAN TO LADYSMITH/ E	MNAMBITHI	
			STREET INTO FIRST AVENUE, JOIN EPSOME ROAD AT COLENSO JOIN N11 INTO LADYSMITH AND TURN	
	OLD DUTCH RO	AD, ALICE STREET, LEFT INTO ALBEP	INTO N11, INTO AND ALONG R103, JOIN N3 AT COL RT STREET, UMGENI ROAD TO CRABBE STREET TA	
12.9			VED TAXI RANK IN MANDINI DIRECT AND RETURN	
	ROUTE: FROM CARTWRIGHT FLATS TAXI RANK INTO UMGENI ROAD TURN INTO ARGYLE ROAD AND JOIN M4 PROCEED TO N2 AT BALLITO, INTO AND ALONG N2 UNTIL R245, INTO AND ALONG R245 VIA DARNALL TO R102, INTO AND ALONG R102 TO R258 INTO MANDINI, INTO AND ALONG MAIN ROAD MANDINI TO AMATIKULU RANKING AT THE MANDINI TAXI RANK AND RETURN.			
	RETURN TRIP.			
	ALONG R245, IN	ITO N2, JOIN M4 AT BALLITO, PROCEE	3 MAIN ROAD FROM AMATIKULU, INTO R258, INTO A ED ALONG M4 TO DURBAN, RIGHT INTO ARGYLE RO RIGHT INTO ALICE STREET, LEFT INTO ALBERT STI	DAD, LEFT INTO UMGENI ROAD, RIGHT INTO
12.10	21004R2100F510	0049737 - DURBAN TO NEWCASTLE		
	FROM CRABBE STREET TAXI RANK, INTO OSBORNE STREET, INTO FIRST AVENUE INTO EPSOME ROAD AND TURN INTO LEOPOLD STREET, INTO AND ALONG N3 AND PROCEED TO R103 AT COLENSO INTO AND ALONG R103, INTO AND ALONG N11 TO NEWCASTLE, TURN INTO ALLEN STREET, INTO KIRKLAND STREET, VOORTREKKER STREET TO NEWCASTLE TAXI RANK AND RETURN.			
			STREET, INTO KIRKLAND STREET, INTO ALLEN ST DURBAN, INTO OLD DUTCH ROAD, ALICE STREET	
12.11			VED TAXI RANK IN STANGER DIRECT AND RE TUR	N
			) UMGENI ROAD TURN INTO ARGYLE ROAD AND JO CHIEF ALBERT LUTHULI STREET INTO BALCOMBE F	
	RETURN TRIP.			
	INTO R214 VIA U	JMHLALI , INTO AND ALONG M4 TO DI	NTO BALCOMBE ROAD, INTO CHIEF ALBERT LUTHU JRBAN, INTO ARGYLE ROAD, LEFT INTO UMGENI R F LEFT INTO ALBERT STREET, INTO CARTWRIGHT F	OAD, RIGHT INTO LEOPOLD STREET, RIGHT
12.12		0049749 - DURBAN TO MKUZE ED TAXI RANK IN DURBAN TO APPRO	VED TAXI RANK IN MKUZE DIRECT AND RETURN.	
			II ROAD TURN INTO ARGYLE ROAD AND JOIN M4 PF ENUE TO MKUZE TAXI RANK AND RETURN.	ROCEED TO N2 AT BALLITO, INTO AND ALONG
	RETURN			
	RIGHT INTO ARC	AXI RANK INTO EAGLE AVENUE, INTO GYLE ROAD, LEFT INTO UMGENI ROA ERT STREET TO CARTWRIGHT FLATS	D MAIN ROAD, INTO AND ALONG N2, JOIN M4 AT BA AD, RIGHT INTO LEOPOLD STREET, RIGHT INTO WA 3 TAXI RANK.	LLITO, PROCEED ALONG M4 TO DURBAN, RWICK AVENUE, RIGHT INTO ALICE STREET,
12.13		0049743 - DURBAN TO MELMOTH ED TAXI RANKS IN DURBAN TO APPR	OVED TAXI RANK IN MELMOTH DIRECT AND RETUR	RN.
			DRNE, INTO FIRST AVENUE / STAMFORDHILL ROAD ALONG R66 TO MELMOTH, INTO AND VICTORIA ST	
	RETURN			
	DURBAN, RIGHT	FINTO ARGYLE ROAD, LEFT INTO UM	, INTO AND ALONG R66, INTO AND ALONG N2, JOIN GENI ROAD, RIGHT INTO LEOPOLD STREET, RIGHT ROAD TO CRABBE STREET TAXI RANK.	
12.14		0049740 - DURBAN TO GINGINDLOVU		
	FROM APPROVE	ED TAXI RANK IN DURBAN TO APPRO	VED TAXI RANK IN GINGINDLOVU DIRECT AND RET	URN
	ROAD JOIN M4 F	PROCEED TO N2 AT BALLITO, PROCE	KI RANK, INTO OSBORNE STREET, INTO FIRST AVEI IED ALONG THE N2 TO R258, INTO AND ALONG R25 REET TO GINGINDLOVU TAXI RANK AND RETURN.	
	BALLITO, PROC	EED ALONG M4 TO DURBAN, RIGHT I	NK INTO MAIN STREET, INTO AND ALONG R102, INT NTO ARGYLE ROAD, LEFT INTO UMGENI ROAD, RIG T INTO ALBERT STREET, INTO UMGENI ROAD TO C	GHT INTO LEOPOLD STREET, RIGHT INTO

		transport		GAZETTE
275		Department:		
1		Transport		LGKZNG10-2023-JUN
	ALTER ALTER	Province of KwaZulu-Natal		REGION: ALL
12.15			TAXI RANK IN MTUBATUBA DIRECT AND RETU	JRN
	ROUTE: FROM CRABBE STREET TAXI RANK, LEFT INTO OSBORNE STREET INTO FIRST AVENUE / STAMFORDHILL ROAD INTO ARGYLE ROAD JOIN M4 PROCEED TO N2 AT BALLITO, INTO AND ALONG N2 TO BHOBOZA ROAD (MTUBATUBA) INTO AND ALONG BHOBOZA ROAD, INTO AND ALONG RIVERVIEW ROAD, INTO AND ALONG JOHN ROSS ROAD, INTO AND ALONG NYATHI ROAD TO MTUBATUBA TAXI RANK AND RETURN.			
	RETURN TRIP.			
	INTO AND ALON	IG BHOBOZA ROAD, INTO AND ALONG N2,		S ROAD, INTO AND ALONG RIVERVIEW ROAD, O DURBAN, RIGHT INTO ARGYLE ROAD, LEFT Æ STREET, LEFT INTO ALBERT STREET,
12.16	FROM APPROVE	049752 - DURBAN TO NONGOMA ED TAXI RANK IN DURBAN TO APPROVED 1	TAXI RANK IN NONGOMA .	
	FORWARD TRIP.			
	M4 PROCEED TO		R66, INTO AND ALONG R66 BY PASSING ESH	IFORDHILL ROAD INTO ARGYLE ROAD AND JOIN IOWE, INTO AND ALONG R34, TURN TO R66 TO
	RETURN TRIP.			
	AND ALONG N2, STREET, RIGHT	, JOIN M4 AT BALLITO, PROCEED ALONG M INTO WARWICK AVENUE, RIGHT INTO ALI		O AND ALONG R66 BY PASSING ESHOWE, INTO EFT INTO UMGENI ROAD, RIGHT INTO LEOPOLD GENI ROAD, TO CRABBE STREET TAXI RANK.
12.17		0049733 - DURBAN TO DUNDEE		
	N3 AND PROCEE		NG R103, JOIN N11 PROCEED TO R692 TO DU	), UMGENI ROAD INTO LEOPOLD STREET JOIN INDEE INTO AND ALONG R68, INTO DUNDEE
	FROM VICTORIA COLENSO, INTO TAXI RANK.	NSTREET TAXI RANK INTO AND ALONG RE AND ALONG N3 TO DURBAN, OLD DUTCH	8, INTO AND ALONG R692, INTO AND ALONG I I ROAD, ALICE STREET, LEFT INTO ALBERT ST	N11, INTO AND ALONG R103, JOIN N3 AT IREET, UMGENI ROAD TO CRABBE STREET
12.18		0049745 - DURBAN TO BABANANGO ED TAXI RANK IN DURBAN TO APPROVED 1	TAXI RANK IN BABANANGO DIRECT AND RETU	JRN.
			AD TURN INTO ARGYLE ROAD AND JOIN M4 P ONG R68 TO TAXI RANK AT BABANANGO ANE	ROCEED TO N2 AT BALLITO, INTO AND ALONG ) RETURN.
	RETURN TRIP			
	INTO ARGYLE R		TO LEOPOLD STREET, RIGHT INTO WARWICK	LITO; PROCEED ALONG M4 TO DURBAN, RIGHT AVENUE, RIGHT INTO ALICE STREET, LEFT
12.19			TAXI RANK IN VRYHEID DIRECT AND RETURN	
	BALLITO INTO A		INTO AND ALONG R34 VIA MELMOTH AND CO	FORDHILL ROAD JOIN M4 PROCEED TO N2 AT NTINUE TO VRYHEID EAST ON R34 JOIN
	RETURN TRIP.			
	ALONG R66 VIA UMGENI ROAD,	GINGINDLOVU, INTO AND ALONG N2, JOIN		NTO AND ALONG R34 VIA MELMOTH, INTO AND IRBAN, RIGHT INTO ARGYLE ROAD, LEFT INTO REET, LEFT INTO ALBERT STREET, UMGENI
		RIP IS THE FORWARD TRIP IN REVERSE SA	AVE AND EXCEPT WHERE ONE WAY STREETS BLE TO THAT OF THE FORWARD TRIP AND AS	
12.20	21004R2207TM1	0049736 - DURBAN TO HLUHLUWE		
	N2 AT BALLITO,		EET, INTO FIRST AVENUE / STAMFORDHILL RO VE INTO MAIN ROAD HLULUWE, INTO HLULUW	DAD INTO ARGYLE ROAD JOIN M4 PROCEED TO /E TAXI RANK AND RETURN.
	RIGHT INTO ARC		GHT INTO LEOPOLD STREET, RIGHT INTO WA	T BALLITO; PROCEED ALONG M4 TO DURBAN, RWICK AVENUE, RIGHT INTO ALICE STREET,
12.21	21004R2207W31	0049734 - DURBAN TO RICHARDS BAY		
	N2 AT BALLITO,			DAD INTO ARGYLE ROAD JOIN M4 PROCEED TO ALONG BULLION ROAD, INTO KRUGER RAND
	ALONG N2, JOIN	M4 AT BALLITO, PROCEED ALONG M4 TO	DAD, INTO AND ALONG BULLION ROAD, ALON DURBAN, RIGHT INTO ARGYLE ROAD, LEFT I CE STREET, LEFT INTO ALBERT STREET, INTO	NTO UMGENI ROAD, RIGHT INTO LEOPOLD

		transport	GAZETTE
2		Department:	
4		Transport <b>Province of KwaZulu-Natal</b>	REGION: ALL
1	ANNUAL CONTRACTOR		
12.22		0049741 - DURBAN TO EMPANGENI ED TAXI RANK IN DURBAN TO APPROVED TA	XI RANKS IN EMPANGENI DIRECT AND RETURN.
	N2 AT BALLITO,	STREET TAXI RANK, INTO OSBORNE STREET INTO AND ALONG N2 TO R66, INTO AND ALO OSS HIGHWAY TO EMPANGENI "A" TAXI RANI	T, INTO FIRST AVENUE / STAMFORDHILL ROAD INTO ARGYLE ROAD JOIN M4 PROCEED TO NG R66 BY PASSING GINGINDLOVU, INTO ALONG R102 TO EMPANGENI, LEFT INTO AND K AND RETURN.
	RETURN		
	AND ALONG N2	JOIN M4 AT BALLITO, PROCEED ALONG M4	OSS HIGHWAY, RIGHT INTO R102, INTO AND ALONG R66 BY PASSING GINGINDLOVU, INTO TO DURBAN, RIGHT INTO ARGYLE ROAD, LEFT INTO UMGENI ROAD, RIGHT INTO LEOPOLD STREET, LEFT INTO ALBERT STREET, INTO UMGENI ROAD TO CRABBE STREET TAXI
	N2 AT BALLITO, ROAD (EMPANG		", INTO FIRST AVENUE / STAMFORDHILL ROAD INTO ARGYLE ROAD JOIN M4 PROCEED TO NG R66 BY PASSING GINGINDLOVU INTO AND ALONG R102, INTO AND ALONG TANNER D RETURN.
	RETURN		
	N2, JOIN M4 AT INTO WARWICK	BALLITO, PROCEED ALONG M4 TO DURBAN, AVENUE, RIGHT INTO ALICE STREET, LEFT I	ROAD, INTO AND ALONG R102, INTO AND ALONG R66 BY PASSING GINGINDLOVU, INTO RIGHT INTO ARGYLE ROAD, INTO UMGENI ROAD, RIGHT INTO LEOPOLD STREET, RIGHT NTO ALBERT STREET, INTO UMGENI ROAD TO CRABBE STREET TAXI RANK.
12.23		0049760 - DURBAN TO WELKOM.	
	HARRISMITH, IN		.ONG UMGENI ROAD, RIGHT INTO AND ALONG LEOPOLD STREET INTO AND ALONG N3 TO AL, INTO AND ALONG R70 VIA VENTERSBERG, INTO AND ALONG R73 VIA VIRGINIA INTO D TO TAXI RANK IN WELKOM AND RETURN.
	RETURN TRIP.		
	AND ALONG R7		THUSI ROAD, INTO AND ALONG POWER ROAD, INTO AND ALONG R73 VIA VIRGINIA, INTO IA SENEKAL AND BETHLEHEM, INTO HARRISMITH, INTO AND ALONG N3 TO DURBAN, INTO IET, INTO CARTWRIGHT FLATS TAXI RANK.
	ALTERNATIVEL	Y: VIA PINETOWN ON RETURN TRIPS TO DUR	BAN (DROP PASSENGERS ONLY).
			N INTO AND ALONG OLD MAIN ROAD RIGHT INTO CROMPTON STREET TO M13, JOIN N3 AT LD DUTCH ROAD, ALICE STREET TO CARTWRIGHT FLATS TAXI RANK.
	NB: RETURN JO THE RETURN TH	RIP IS THE FORWARD TRIP IN REVERSE SAVI	E AND EXCEPT WHERE ONE WAY STREETS IN CITY AREAS DO NOT ALLOW THIS WHER HAT OF THE FORWARD TRIP AND AS PRESCRIBED BY THE RELEVANT LOCAL AUTHORITY.
12.24	21004R7203CE1	0049759 - DURBAN TO QWA QWA ED TAXI RANK IN DURBAN TO APPROVED TA:	
			ONG UMGENI ROAD, INTO AND ALONG LEOPOLD STREET, INTO AND ALONG N3 TO ONG R57 TO PHUTHADITJABA INTO AND ALONG MAMPOI STREET TO QWAQWA TAXI RANK
	ALTERNATIVEL	YINTO AND ALONG N3 TO R74, INTO AND A T TO QWAQWA TAXI RANK AND RETURN.	LONG R74, TO R712, INTO AND ALONG R712, INTO AND ALONG R57 TO PHUTHADITJABA,
	RETURN TRIP.		
			20I STREET, INTO AND ALONG R57, INTO AND ALONG R712 TO HARRISMITH, INTO AND EET, LEFT INTO ALBERT STREET, INTO CARTWRIGHT FLATS TAXI RANK.
	ALTERNATIVEL	Y: VIA PINETOWN ON RETURN TRIPS TO DUR	BAN (DROP PASSENGERS ONLY).
	M13, JOIN N3 AT CARTWRIGHT F		TO PINETOWN INTO AND ALONG OLD MAIN ROAD RIGHT INTO CROMPTON STREET TO DURBAN INTO OLD DUTCH ROAD, ALICE STREET LEFT INTO ALBERT STREET TO
12.25	2206LS2206YW1 FROM CRABBE PROCEED TO N	10049731 - DURBAN TO MAHLABATHINI STREET TAXI RANK, INTO OSBORNE STREET	", INTO FIRST AVENUE / STAMFORDHILL ROAD INTO ARGYLE ROAD AND JOIN M4 NTO AND ALONG R66 BY PASSING ESHOWE, INTO AND ALONG R34, RIGHT INTO AND TO ULUNDI TAXI RANK AND RETURN.
	ESHOWE, INTO	AND ALONG N2, JOIN M4 AT BALLITO, PROCE STREET, RIGHT INTO WARWICK AVENUE, RIG	INTO AND ALONG R66, INTO AND ALONG R34, INTO AND ALONG R66 BY PASSING EED ALONG M4 TO DURBAN, RIGHT INTO ARGYLE ROAD, LEFT INTO UMGENI ROAD, RIGHT GHT INTO ALICE STREET, LEFT INTO ALBERT STREET, INTO UMGENI ROAD TO CRABBE
12.26	2206LS22071P1	0053699 - DURBAN TO GINGINDLOVU	
	FROM APPROVI	ED TAXI RANK IN DURBAN TO APPROVED TA	XI RANK IN GINGINDLOVU DIRECT AND RETURN.
	PROCEED TO N		STREET, INTO FIRST AVENUE/STAMFORDHILL ROAD INTO ARGYLE ROAD JOIN M4 R258, INTO AND ALONG R258, INTO AND ALONG ROAD R102 TO MAIN STREET, DLOVU TAXI RANK AND RETURN.
	RETURN TRIP.		
	DURBAN, RIGHT		, INTO AND ALONG R258, INTO N2, JOIN M4 AT BALLITO; PROCEED ALONG M4 TO DAD, RIGHT INTO LEOPOLD STREET, RIGHT INTO WARWICK AVENUE, RIGHT INTO ALICE O CRABBE STREET TAXI RANK.

		<b>transport</b> Department: Transport Province of KwaZulu-Natal	GAZETTE LGKZNG10-2023-JUN REGION: ALL	
12.27	FROM APPROVE	STREET TAXI RANK, LEFT INTO OSBORI	D TAXI RANK IN ESHOWE DIRECT AND RETURN. NE STREET INTO FIRST AVENUE / STAMFORDHILL ROAD INTO ARGYLE ROAD JOIN R66, INTO AND ALONG R66, TO ESHOWE, INTO AND ALONG JOHN ROSS HIGHWA I.	1 M4 Y, INTO
	BALLITO, PROCE	EED ALONG M4 TO DURBAN, RIGHT INTO	D AND ALONG JOHN ROSS HIGHWAY, INTO AND ALONG R66, INTO AND ALONG N2 O ARGYLE ROAD, LEFT INTO UMGENI ROAD, RIGHT INTO LEOPOLD STREET, RIGH NTO ALBERT STREET, UMGENI ROAD TO CRABBE STREET TAXI RANK.	
12.28	FROM OSBORNE STREET), INTO N INTO LYELL STR MBEKI DRIVE, IN	N3, PASS MOOI RIVER OFF RAMP AND T LEET, LYELL STREET BECOMES N11, PA LITO R23 PASS PERDEKOP, R23 BECOME T INTO BURGER STREET TAXI RANK.	ENUE, BECOMES EPSOM ROAD, WHICH BECOMES INGUCE, RIGHT DAVID WEBSTE "URN RIGHT TO R103, PASS COLENSO, PASS ROOSBOM OFF RAMP AND TURN RIG SS NEWCASTLE, LEFT TO ADELADE TAMBO STREET, PASS VOLKSRUST, RIGHT T ES R546, RIGHT TO VRY STREET, RIGHT TO BURGER STREET INTO BURGER STRE	GHT TO N11, O GOVAN
	FROM STANDER TAMBO STREET MENTIONED BEF	RTON TAXI RANK IN BURGER STREET, IN , LEFT TO N11 OFF RAMP AND TURN LE	NTO MONANI MASIYELA STREET, LEFT TO VRY STREET, LEFT TO R23, RIGHT TO A IFT TO R103, PASS ROOSBOM AND COLENSO OFF RAMP AND LEFT TO N3, PASS A INTO JOHANNES NKOSI (ALICE STREET), LEFT TO INGCUCE (ALBERT STREET),	LL PLACES
12.29	KZPRERC272828	33 - DURBAN TO WITBANK.		
	STREET), INTO N INTO LYELL STR	N3, PASS MOOI RIVER OFF RAMP AND T EET, LYELL STREET BECOMING N11, PA	ENUE, BECOMES EPSOM ROAD, WHICH BECOMES INGUCE, RIGHT DAVID WEBSTE 'URN RIGHT TO R103, PASS COLENSO, PASS ROOSBOM OFF RAMP AND TURN RIC ASS LADYSMITH, PASS NEWCASTLE, PASS CHARLESTOWN, PASS VOLKSRUST, P O R38, RIGHT TO R542, RIGHT TO R544, RIGHT TO BEAUTY AVENUE, TO DUVAN TA	GHT TO N11, ASS
	RETURN ROUTE	i.		
	AND LEFT TO R1	103, PASS ROOSBOM AND COLENSO OF	Y STREET, LEFT TO R544, RIGHT TO M35, LEFT TO N17, RIGHT TO M35, INTO N11 C FF RAMP AND LEFT TO N3, LEFT TO OLD DUTCH ROAD, INTO JOHANNES NKOSI (A MNGENI ROAD, LEFT TO CRABBE STREET TAXI RANK.	
12.30	KZPRERC272857	77 - DURBAN TO VEREENIGING		
	STREET), INTO N	13, PASS PIETERMARITZBURG, PASS M	ENUE, BECOMES EPSOM ROAD, WHICH BECOMES INGUCE, RIGHT DAVID WEBSTE OOI RIVER, PASS HARRISMITH, PASS WARDEN, LEFT TO R54, LEFT TO R42, RIGHT TO VEREENIGING TAXI RANK (RS022) AND RETURN ON THE SAME ROUTE.	
	RETURN ROUTE	1		
		EFT TO OLD DUTCH ROAD, INTO JOHAN	NERAL HERTZOG, RIGHT R54, TO N3, PASS ALL ABOVE MENTIONED PLACES THA INES NKOSI (ALICE STREET), LEFT TO INGUCE (ALBERT STREET), INTO UMGENI R	

	Dep Trar	ansport artment: isport <i>r</i> ince of KwaZulu-Natal		GAZETTE LGKZNG10-2023-JUN REGION: ALL
1)	Application Number: A	PP0156823	2)	Gazette Number: LGKZNG10-2023-JUN
3)	Applicant: MB MKHIZE ID NO. 8606115419083 Association: NOT AVA		4)	Applicant Address: PO BOX 690 MTUBATUBA 3935
5)	Existing Licence Hold ID NO. NOT APPLICAE		6)	Existing Licence Holder Address: NOT APPLICABLE
7)	Type of application: N	EW OPERATING LICENCE	8)	Operating Licence Number: NOTAVAILABLE
9)	Vehicle Type: OTHER		10)	1 X 0 (SEATED)
11)	Region: UMKHANYAK	JDE		
12.1	MKHIZE RESIDENCE, IN THE VEHICLE START A RIGHT TO 11996 AND P LEARNERS AT ZINDEL/ SHAMANS RESIDENCE JOIN N2 PROCEED STF AND DROP OFF 1 LEAR LEFT TO RIVERVIEW R	ICK UP 3 LEARNERS AT MKHIZE RESIDEN. RESIDENCE PROCEED AND TURN RIGHT PROCEED AND TURN LEFT TO TJAKA STF AIGHT AND JOIN P237 PROCEED STRAIG NER AND TURN LEFT TO HEATON NICHOI JAD AND REACH UMFOLOZI PRIMARY SCI	SCHOOL LLAGE WITH 3 LEAF CE PROCEED STRA "TO UNNAMED ROA REET AND PICK UP HT AND TURN RIGH LLS STREET THEN I HOOL AND DROP O	RNERS AND TURN LEFT TO UNNAMED ROAD PROCEED AND TURN NGHT AND TURN RIGHT TO UMHLANGA STREET AND PICK UP 4 AD AND RIGHT TO INKWAZO STREET AND PICK UP 3 LEARNERS AT 2 LEARNERS AT GCUMISA RESIDENCE PROCEED STRAIGHT AND T TO P396 PROCEED AND REACH MTUBATUBA PRIMARY SCHOOL RIGHT TO SYCAMORE AVENUE PROCEED STRAIGHT AND TURN FF 8 LEARNERS. SAME ROUTE TO DROP OFF ALL LEARNERS AT THEIR

	transport Department: Transport Province of KwaZulu-Natal		GAZETTE LGKZNG10-2023-JUN REGION: ALL
1)	Application Number: APP0156828	2)	Gazette Number: LGKZNG10-2023-JUN
3)	Applicant: ST KHANYILE ID NO. 7805065558087 Association: DURBAN LONG DISTANCE TAXI ASSOCIATION	4)	Applicant Address: 32 UMNGENI CENTRE 273 UMNGENI ROAD
5)	Existing Licence Holder: NOT APPLICABLE ID NO. NOT APPLICABLE	6)	4001 Existing Licence Holder Address: NOT APPLICABLE
7)	Type of application: NEW OPERATING LICENCE	8)	Operating Licence Number: NOTAVAILABLE
7) 9)	Vehicle Type: MINIBUS	0) 10)	1 X 15 (SEATED) + 0 (STANDING)
11)	Region: DURBAN CENTRAL	,	
12.1	21004R11008Z10049758 - DURBAN TO JOHANNESBURG FROM APPROVED TAXI RANK IN DURBAN TO WANDERERS STREET, JOH	HANNESBUI	RG TO PARK CITY TAXI RANK NO. 2 DIRECT AND RETURN.
	ROUTE: FROM CRABBE STREET / OSBORNE STREET TAXI RANK INTO FI ALONG N3 BY PASSING PIETERMARTIZBURG, HARRISMITH TO M2 WEST TROY STREET, PLAIN STREET, WANDERERS STREET, TO WANDERERS	T JOHANNE	SBURG, INTO AND ALONG HARROW ROAD, ANDERSON STREET,
	RETURN TRIP.		
	ROUTE: FROM WANDERERS STREET TAXI RANK INTO PLAIN STREET, TI AND ALONG M2 EAST, INTO AND ALONG N3 PASSING HARRISMITH, AND LEFT INTO ALBERT STREET, UMGENI ROAD INTO CRABBE STREET / OSI	<b>PIETERMA</b>	RITZBURG TO DURBAN, INTO OLD DUTCH ROAD, ALICE STREET,
12.2	21004R21004R00049732 - DURBAN TO KRANSKOP FROM CARTWRIGHT FLATS TAXI RANK, INTO UMGENI ROAD TURN INTO N2 INTO AND ALONG R74 BY PASSING STANGER TO KRANSKOP, RIGHT		
	FROM KRANSKOP TAXI RANK, INTO MAIN ROAD, INTO AND ALONG R74 I ALONG M4 TO DURBAN, RIGHT INTO ARGYLE ROAD, LEFT INTO UMGEN INTO ALICE STREET, LEFT INTO ALBERT STREET TO CARTWRIGHT FLA	I ROAD, RIG	HT INTO LEOPOLD STREET, RIGHT INTO WARWICK AVENUE, RIGHT
12.3	21004R21004R00049746 - DURBAN TO MANGUZA FROM APPROVED TAXI RANKS IN DURBAN TO APPROVED TAXI RANKS	IN MANGUZ	A DIRECT AND RETURN.
	FROM CARTWRIGHT FLATS TAXI RANK INTO UMGENI ROAD TURN INTO N2, INTO AND ALONG R38, INTO AND ALONG R38 BY PASSING JOZINI IN TO KWANGWANSE TAXI RANK AND RETURN.		
	RETURN		
	FROM KWANGWANASE TAXI RANK INTO MAIN ROAD, INTO AND ALONG BALLITO, PROCEED ALONG M4 TO DURBAN, RIGHT INTO ARGYLE STRE WARWICK AVENUE, RIGHT INTO ALICE STREET, LEFT INTO ALBERT STR	ET, LEFT IN	TO UMGENI ROAD, RIGHT INTO LEOPOLD STREET, RIGHT INTO
12.4	21004R21004R00049751 - DURBAN TO PONGOLA APPROVED TAXI RANKS IN DURBAN TO APPROVED TAXI RANKS IN PON	IGOLA DIRE	CT AND RETURN.
	FROM CARTWRIGHT FLATS TAXI RANK, INTO UMGENI ROAD, INTO ARG' PONGOLA, TURNING INTO PONGOLA TAXI RANK AND RETURN.	YLE ROAD J	OIN M4 PROCEED TO N2 AT BALLITO, INTO AND ALONG N2 TO
	RETURN		
	FROM PONGOLA TAXI RANK, INTO AND ALONG N2, JOIN M4 AT BALLITO UMGENI ROAD, RIGHT INTO LEOPOLD STREET, RIGHT INTO WARWICK A CARTWRIGHT FLATS TAXI RANK.		
12.5	21004R21004R00049757 - DURBAN TO FICKSBURG FROM APPROVED TAXI RANK IN DURBAN TO APPROVED TAXI RANK IN I FORWARD TRIP	FICKSBURG	DIRECT AND RETURN
	ROUTE: FROM CARTWRIGHT FLATS TAXI RANK INTO AND ALONG UMGE HARRISMITH INTO AND ALONG R712, INTO AND ALONG R711 VIA FOUR AND ALONG TOORN STREET TO TAXI RANK IN FICKSBURG AND RETURI	IESBERG, IN	
	RETURN TRIP.		
	ROUTE: FROM FICKSBURG TAXI RANK INTO AND ALONG TOORN STREE FICKSBURG, INTO AND ALONG R712 TO HARRISMITH INTO AND ALONG STREET, INTO CARTWRIGHT FLATS TAXI RANK.	T, INTO MC N3 TO DUR	CABE STREET INTO AND ALONG R26, INTO AND ALONG R711 VIA BAN, INTO OLD DUTCH ROAD, ALICE STREET, LEFT INTO ALBERT
	ALTERNATIVELY: VIA PINETOWN ON RETURN TRIPS TO DURBAN (DROP FROM FICKSBURG TAXI RANKTO N3 INTO AND ALONG M13 TO PINETO M13, JOIN N3 AT PARADISE VALLEY INTO AND ALONG N3 TO DURBAN, II CARTWRIGHT FLATS TAXI RANK. NO PASSENGERS TO BE PICKED UP IN PINETOWN.	OWN INTO A	ND ALONG OLD MAIN ROAD RIGHT INTO CROMPTON STREET TO
12.6	21004R21004R00049761 - CHARTER SERVICE: DURBAN TO POINTS WITHIN THE PROVINCE OF KZN ONLY. NO PICKING	GUP OR SE	TTING DOWN OF PASSENGERS EN ROUTE.
12.7	21004R21007X10049753 - DURBAN TO HLABISA FROM CRABBE STREET TAXI RANK LEFT INTO OSBORNE STREET, INTO PROCEED TO N2 AT BALLITO, INTO AND ALONG N2 TO R618 AT MTUBAT		
	FROM HLABISA TAXI RANK INTO AND ALONG R618, INTO AND ALONG N2 ROAD, LEFT INTO UMGENI ROAD, RIGHT INTO LEOPOLD STREET, RIGHT STREET, UMGENI ROAD TO CRABBE STREET TAXI RANK.		

		transport		GAZETTE
2		Department:	-	
		Transport		
10	State of State	Province of KwaZulu-Nat	tal	REGION: ALL
12.8	21004R2100BF10	0049739 - DURBAN TO LADYSMITH/ B	EMNAMBITHI	
			STREET INTO FIRST AVENUE, JOIN EPSOME ROA AT COLENSO JOIN N11 INTO LADYSMITH AND TUF	
	OLD DUTCH RO.	AD, ALICE STREET, LEFT INTO ALBE	, INTO N11, INTO AND ALONG R103, JOIN N3 AT CC RT STREET, UMGENI ROAD TO CRABBE STREET T	
12.9			OVED TAXI RANK IN MANDINI DIRECT AND RETURN	I
	ALONG N2 UNTI		O UMGENI ROAD TURN INTO ARGYLE ROAD AND J DARNALL TO R102, INTO AND ALONG R102 TO R258 TAXI RANK AND RETURN.	
	RETURN TRIP.			
	ALONG R245, IN	TO N2, JOIN M4 AT BALLITO, PROCE	G MAIN ROAD FROM AMATIKULU, INTO R258, INTO ED ALONG M4 TO DURBAN, RIGHT INTO ARGYLE F RIGHT INTO ALICE STREET, LEFT INTO ALBERT S	ROAD, LEFT INTO UMGENI ROAD, RIGHT INTO
12.10	21004R2100F510	0049737 - DURBAN TO NEWCASTLE		
	ALONG N3 AND	PROCEED TO R103 AT COLENSO IN	ESTREET, INTO FIRST AVENUE INTO EPSOME ROA TO AND ALONG R103, INTO AND ALONG N11 TO NE WCASTLE TAXI RANK AND RETURN.	
			R STREET, INTO KIRKLAND STREET, INTO ALLEN S O DURBAN, INTO OLD DUTCH ROAD, ALICE STREE	
12.11			OVED TAXI RANK IN STANGER DIRECT AND RE TUP	RN
			O UMGENI ROAD TURN INTO ARGYLE ROAD AND J CHIEF ALBERT LUTHULI STREET INTO BALCOMBE	
	RETURN TRIP.			
	INTO R214 VIA L	JMHLALI , INTO AND ALONG M4 TO D	INTO BALCOMBE ROAD, INTO CHIEF ALBERT LUTH DURBAN, INTO ARGYLE ROAD, LEFT INTO UMGENI I T LEFT INTO ALBERT STREET, INTO CARTWRIGHT	ROAD, RIGHT INTO LEOPOLD STREET, RIGHT
12.12		0049749 - DURBAN TO MKUZE ED TAXI RANK IN DURBAN TO APPRO	OVED TAXI RANK IN MKUZE DIRECT AND RETURN.	
			NI ROAD TURN INTO ARGYLE ROAD AND JOIN M4 F 'ENUE TO MKUZE TAXI RANK AND RETURN.	PROCEED TO N2 AT BALLITO, INTO AND ALONG
	RETURN			
	RIGHT INTO ARC	AXI RANK INTO EAGLE AVENUE, INT GYLE ROAD, LEFT INTO UMGENI RO RT STREET TO CARTWRIGHT FLAT	O MAIN ROAD, INTO AND ALONG N2, JOIN M4 AT B AD, RIGHT INTO LEOPOLD STREET, RIGHT INTO W. S TAXI RANK.	ALLITO, PROCEED ALONG M4 TO DURBAN, ARWICK AVENUE, RIGHT INTO ALICE STREET,
12.13		0049743 - DURBAN TO MELMOTH ED TAXI RANKS IN DURBAN TO APPF	ROVED TAXI RANK IN MELMOTH DIRECT AND RETU	JRN.
			ORNE, INTO FIRST AVENUE / STAMFORDHILL ROA D ALONG R66 TO MELMOTH, INTO AND VICTORIA S	
	RETURN			
	DURBAN, RIGHT	INTO ARGYLE ROAD, LEFT INTO UN	T, INTO AND ALONG R66, INTO AND ALONG N2, JOI //GENI ROAD, RIGHT INTO LEOPOLD STREET, RIGH I ROAD TO CRABBE STREET TAXI RANK.	
12.14		0049740 - DURBAN TO GINGINDLOVU		
	FROM APPROVE	ED TAXI RANK IN DURBAN TO APPRO	OVED TAXI RANK IN GINGINDLOVU DIRECT AND RE	TURN
	ROAD JOIN M4 F	PROCEED TO N2 AT BALLITO, PROC	XI RANK, INTO OSBORNE STREET, INTO FIRST AVI EED ALONG THE N2 TO R258, INTO AND ALONG R2 IREET TO GINGINDLOVU TAXI RANK AND RETURN.	258, INTO AND ALONG ROAD R102 TO MAIN
	BALLITO, PROCI	EED ALONG M4 TO DURBAN, RIGHT	ANK INTO MAIN STREET, INTO AND ALONG R102, IN INTO ARGYLE ROAD, LEFT INTO UMGENI ROAD, R FT INTO ALBERT STREET, INTO UMGENI ROAD TO	IGHT INTO LEOPOLD STREET, RIGHT INTO

		<b>transport</b> Department: Transport		GAZETTE LGKZNG10-2023-JUN REGION: ALL
12.15	21004D22074410	Province of KwaZulu-Natal		REGION. ALL
12.15		ED TAXI RANK IN DURBAN TO APPROVE	ED TAXI RANK IN MTUBATUBA DIRECT AND R	ETURN
	PROCEED TO N	2 AT BALLITO, INTO AND ALONG N2 TO	O OSBORNE STREET INTO FIRST AVENUE / S' 9 BHOBOZA ROAD (MTUBATUBA) INTO AND AL ID, INTO AND ALONG NYATHI ROAD TO MTUB/	
	RETURN TRIP.			
	INTO AND ALON INTO UMGENI R	IG BHOBOZA ROAD, INTO AND ALONG I		OSS ROAD, INTO AND ALONG RIVERVIEW ROAD, 14 TO DURBAN, RIGHT INTO ARGYLE ROAD, LEFT ALICE STREET, LEFT INTO ALBERT STREET,
12.16		0049752 - DURBAN TO NONGOMA ED TAXI RANK IN DURBAN TO APPROVI	ED TAXI RANK IN NONGOMA .	
	FORWARD TRIP	».		
	M4 PROCEED T		TO R66, INTO AND ALONG R66 BY PASSING E	TAMFORDHILL ROAD INTO ARGYLE ROAD AND JOIN ESHOWE, INTO AND ALONG R34, TURN TO R66 TO
	RETURN TRIP.			
	AND ALONG N2	, JOIN M4 AT BALLITO, PROCEED ALON	IG M4 TO DURBAN, RIGHT INTO ARGYLE ROAD	INTO AND ALONG R66 BY PASSING ESHOWE, INTO D, LEFT INTO UMGENI ROAD, RIGHT INTO LEOPOLD UMGENI ROAD, TO CRABBE STREET TAXI RANK.
12.17	21004R2207BP1	0049733 - DURBAN TO DUNDEE		
	N3 AND PROCE		LONG R103, JOIN N11 PROCEED TO R692 TO	OAD, UMGENI ROAD INTO LEOPOLD STREET JOIN DUNDEE INTO AND ALONG R68, INTO DUNDEE
			6 R68, INTO AND ALONG R692, INTO AND ALON TCH ROAD, ALICE STREET, LEFT INTO ALBER	NG N11, INTO AND ALONG R103, JOIN N3 AT T STREET, UMGENI ROAD TO CRABBE STREET
12.18		0049745 - DURBAN TO BABANANGO ED TAXI RANK IN DURBAN TO APPROVI	ED TAXI RANK IN BABANANGO DIRECT AND R	ETURN.
			ROAD TURN INTO ARGYLE ROAD AND JOIN M ) ALONG R68 TO TAXI RANK AT BABANANGO /	4 PROCEED TO N2 AT BALLITO, INTO AND ALONG AND RETURN.
	RETURN TRIP			
	INTO ARGYLE R		T INTO LEOPOLD STREET, RIGHT INTO WARW	BALLITO; PROCEED ALONG M4 TO DURBAN, RIGHT IICK AVENUE, RIGHT INTO ALICE STREET, LEFT
12.19			ED TAXI RANK IN VRYHEID DIRECT AND RETU	JRN
	BALLITO INTO A	CRABBE STREET TAXI RANK LEFT INTO ND ALONG N2, TO R66 VIA GINGINDLO ET AND TURN AT BOCRET STREET TO	VU INTO AND ALONG R34 VIA MELMOTH AND	AMFORDHILL ROAD JOIN M4 PROCEED TO N2 AT CONTINUE TO VRYHEID EAST ON R34 JOIN
	RETURN TRIP.			
	ALONG R66 VIA UMGENI ROAD,	GINGINDLOVU, INTO AND ALONG N2, J	JOIN M4 AT BALLITO, PROCEED ALONG M4 TO	IT, INTO AND ALONG R34 VIA MELMOTH, INTO AND DURBAN, RIGHT INTO ARGYLE ROAD, LEFT INTO STREET, LEFT INTO ALBERT STREET, UMGENI
		RIP IS THE FORWARD TRIP IN REVERSE	E SAVE AND EXCEPT WHERE ONE WAY STRE SSIBLE TO THAT OF THE FORWARD TRIP AND	
12.20	21004R2207TM1	10049736 - DURBAN TO HLUHLUWE		
	N2 AT BALLITO,		TREET, INTO FIRST AVENUE / STAMFORDHILI LUWE INTO MAIN ROAD HLULUWE, INTO HLUI	L ROAD INTO ARGYLE ROAD JOIN M4 PROCEED TO LUWE TAXI RANK AND RETURN.
	RIGHT INTO AR		, RIGHT INTO LEOPOLD STREET, RIGHT INTO	4 AT BALLITO; PROCEED ALONG M4 TO DURBAN, WARWICK AVENUE, RIGHT INTO ALICE STREET,
12.21		10049734 - DURBAN TO RICHARDS BAY		
	N2 AT BALLITO,			L ROAD INTO ARGYLE ROAD JOIN M4 PROCEED TO AND ALONG BULLION ROAD, INTO KRUGER RAND
	ALONG N2, JOIN	M4 AT BALLITO, PROCEED ALONG M4		ONG R34 (JOHN ROSS HIGHWAY), INTO AND FT INTO UMGENI ROAD, RIGHT INTO LEOPOLD INTO UMGENI ROAD INTO CRABBE STREET TAXI

		transport	GAZETTE				
		Department:	LGKZNG10-2023-JUN				
4		Transport <b>Province of KwaZulu-Natal</b>	REGION: ALL				
1							
12.22		0049741 - DURBAN TO EMPANGENI ED TAXI RANK IN DURBAN TO APPROVED TA	XI RANKS IN EMPANGENI DIRECT AND RETURN.				
	N2 AT BALLITO,	STREET TAXI RANK, INTO OSBORNE STREE INTO AND ALONG N2 TO R66, INTO AND ALC OSS HIGHWAY TO EMPANGENI "A" TAXI RAN	T, INTO FIRST AVENUE / STAMFORDHILL ROAD INTO ARGYLE ROAD JOIN M4 PROCEED TO ING R66 BY PASSING GINGINDLOVU, INTO ALONG R102 TO EMPANGENI, LEFT INTO AND K AND RETURN.				
	RETURN						
	AND ALONG N2	, JOIN M4 AT BALLITO, PROCEED ALONG M4	IOSS HIGHWAY, RIGHT INTO R102, INTO AND ALONG R66 BY PASSING GINGINDLOVU, INTO TO DURBAN, RIGHT INTO ARGYLE ROAD, LEFT INTO UMGENI ROAD, RIGHT INTO LEOPOLD E STREET, LEFT INTO ALBERT STREET, INTO UMGENI ROAD TO CRABBE STREET TAXI				
	N2 AT BALLITO,		T, INTO FIRST AVENUE / STAMFORDHILL ROAD INTO ARGYLE ROAD JOIN M4 PROCEED TO ING R66 BY PASSING GINGINDLOVU INTO AND ALONG R102, INTO AND ALONG TANNER ID RETURN.				
	RETURN						
	N2, JOIN M4 AT INTO WARWICK	BALLITO, PROCEED ALONG M4 TO DURBAN, AVENUE, RIGHT INTO ALICE STREET, LEFT	R ROAD, INTO AND ALONG R102, INTO AND ALONG R66 BY PASSING GINGINDLOVU, INTO RIGHT INTO ARGYLE ROAD, INTO UMGENI ROAD, RIGHT INTO LEOPOLD STREET, RIGHT INTO ALBERT STREET, INTO UMGENI ROAD TO CRABBE STREET TAXI RANK.				
12.23		10049760 - DURBAN TO WELKOM.					
	HARRISMITH, IN		LONG UMGENI ROAD, RIGHT INTO AND ALONG LEOPOLD STREET INTO AND ALONG N3 TO AL, INTO AND ALONG R70 VIA VENTERSBERG, INTO AND ALONG R73 VIA VIRGINIA INTO AD TO TAXI RANK IN WELKOM AND RETURN.				
	RETURN TRIP.						
	AND ALONG R7		THUSI ROAD, INTO AND ALONG POWER ROAD, INTO AND ALONG R73 VIA VIRGINIA, INTO /IA SENEKAL AND BETHLEHEM, INTO HARRISMITH, INTO AND ALONG N3 TO DURBAN, INTO EET, INTO CARTWRIGHT FLATS TAXI RANK.				
	ALTERNATIVELY: VIA PINETOWN ON RETURN TRIPS TO DURBAN (DROP PASSENGERS ONLY).						
	FROM WELKOMTO N3 INTO AND ALONG M13 TO PINETOWN INTO AND ALONG OLD MAIN ROAD RIGHT INTO CROMPTON STREET TO M13, JOIN N3 AT PARADISE VALLEY INTO AND ALONG N3 TO DURBAN INTO OLD DUTCH ROAD, ALICE STREET TO CARTWRIGHT FLATS TAXI RANK.						
	NB: RETURN JC THE RETURN TI	RIP IS THE FORWARD TRIP IN REVERSE SAV	E AND EXCEPT WHERE ONE WAY STREETS IN CITY AREAS DO NOT ALLOW THIS WHER THAT OF THE FORWARD TRIP AND AS PRESCRIBED BY THE RELEVANT LOCAL AUTHORITY.				
12.24		10049759 - DURBAN TO QWA QWA ED TAXI RANK IN DURBAN TO APPROVED TA 2.	XI RANK IN QWAQWA DIRECT AND RETURN				
			LONG UMGENI ROAD, INTO AND ALONG LEOPOLD STREET, INTO AND ALONG N3 TO .ONG R57 TO PHUTHADITJABA INTO AND ALONG MAMPOI STREET TO QWAQWA TAXI RANK				
	MAMPOI STREE	YINTO AND ALONG N3 TO R74, INTO AND A T TO QWAQWA TAXI RANK AND RETURN.	ALONG R74, TO R712, INTO AND ALONG R712, INTO AND ALONG R57 TO PHUTHADITJABA,				
	RETURN TRIP.						
			POI STREET, INTO AND ALONG R57, INTO AND ALONG R712 TO HARRISMITH, INTO AND EET, LEFT INTO ALBERT STREET, INTO CARTWRIGHT FLATS TAXI RANK.				
	ALTERNATIVEL	Y: VIA PINETOWN ON RETURN TRIPS TO DUP	BAN (DROP PASSENGERS ONLY).				
	M13, JOIN N3 A CARTWRIGHT F		TO PINETOWN INTO AND ALONG OLD MAIN ROAD RIGHT INTO CROMPTON STREET TO DURBAN INTO OLD DUTCH ROAD, ALICE STREET LEFT INTO ALBERT STREET TO				
12.25	FROM CRABBE PROCEED TO N		T, INTO FIRST AVENUE / STAMFORDHILL ROAD INTO ARGYLE ROAD AND JOIN M4 INTO AND ALONG R66 BY PASSING ESHOWE, INTO AND ALONG R34, RIGHT INTO AND TO ULUNDI TAXI RANK AND RETURN.				
	ESHOWE, INTO	AND ALONG N2, JOIN M4 AT BALLITO, PROC STREET, RIGHT INTO WARWICK AVENUE, RI	, INTO AND ALONG R66, INTO AND ALONG R34, INTO AND ALONG R66 BY PASSING EED ALONG M4 TO DURBAN, RIGHT INTO ARGYLE ROAD, LEFT INTO UMGENI ROAD, RIGHT GHT INTO ALICE STREET, LEFT INTO ALBERT STREET, INTO UMGENI ROAD TO CRABBE				
12.26	2206LS22071P1	0053699 - DURBAN TO GINGINDLOVU					
	FROM APPROV	ED TAXI RANK IN DURBAN TO APPROVED TA	XI RANK IN GINGINDLOVU DIRECT AND RETURN.				
	PROCEED TO N		E STREET, INTO FIRST AVENUE/STAMFORDHILL ROAD INTO ARGYLE ROAD JOIN M4 R258, INTO AND ALONG R258, INTO AND ALONG ROAD R102 TO MAIN STREET, DLOVU TAXI RANK AND RETURN.				
	RETURN TRIP.						
	DURBAN, RIGH		T, INTO AND ALONG R258, INTO N2, JOIN M4 AT BALLITO; PROCEED ALONG M4 TO OAD, RIGHT INTO LEOPOLD STREET, RIGHT INTO WARWICK AVENUE, RIGHT INTO ALICE O CRABBE STREET TAXI RANK.				

		<b>transport</b> Department: Transport Province of KwaZulu-Natal		GAZETTE LGKZNG10-2023-JUN REGION: ALL
12.27	FROM APPROVE	STREET TAXI RANK, LEFT INTO OSBOF		
	BALLITO, PROCI	EED ALONG M4 TO DURBAN, RIGHT IN		AND ALONG R66, INTO AND ALONG N2, JOIN M4 AT ), RIGHT INTO LEOPOLD STREET, RIGHT INTO RABBE STREET TAXI RANK.
12.28	FROM OSBORNI STREET), INTO I INTO LYELL STF MBEKI DRIVE, IN	N3, PASS MOOI RIVER OFF RAMP AND REET, LYELL STREET BECOMES N11, P ITO R23 PASS PERDEKOP, R23 BECOM IT INTO BURGER STREET TAXI RANK.	TURN RIGHT TO R103, PASS COLENSO, PAS ASS NEWCASTLE, LEFT TO ADELADE TAMBO	COMES INGUCE, RIGHT DAVID WEBSTER (LEOPOLD IS ROOSBOM OFF RAMP AND TURN RIGHT TO N11, D STREET, PASS VOLKSRUST, RIGHT TO GOVAN BURGER STREET INTO BURGER STREET INTO
	FROM STANDER TAMBO STREET MENTIONED BE	RTON TAXI RANK IN BURGER STREET, , LEFT TO N11 OFF RAMP AND TURN L	EFT TO R103, PASS ROOSBOM AND COLENS AD, INTO JOHANNES NKOSI (ALICE STREET)	/RY STREET, LEFT TO R23, RIGHT TO ADELADE 30 OFF RAMP AND LEFT TO N3, PASS ALL PLACES , LEFT TO INGCUCE (ALBERT STREET), INTO
12.29	KZPRERC27282	33 - DURBAN TO WITBANK.		
	STREET), INTO I INTO LYELL STR	N3, PASS MOOI RIVER OFF RAMP AND REET, LYELL STREET BECOMING N11, F	TURN RIGHT TO R103, PASS COLENSO, PAS PASS LADYSMITH, PASS NEWCASTLE, PASS	COMES INGUCE, RIGHT DAVID WEBSTER (LEOPOLD IS ROOSBOM OFF RAMP AND TURN RIGHT TO N11, CHARLESTOWN, PASS VOLKSRUST, PASS IHT TO BEAUTY AVENUE, TO DUVAN TAXI RANK IN
	RETURN ROUTE	E		
	AND LEFT TO R	103, PASS ROOSBOM AND COLENSO O	Y STREET, LEFT TO R544, RIGHT TO M35, LE FF RAMP AND LEFT TO N3, LEFT TO OLD DU JMNGENI ROAD, LEFT TO CRABBE STREET 1	
12.30	KZPRERC27285	77 - DURBAN TO VEREENIGING		
	STREET), INTO I	N3, PASS PIETERMARITZBURG, PASS M	ENUE, BECOMES EPSOM ROAD, WHICH BEC 1001 RIVER, PASS HARRISMITH, PASS WARI , TO VEREENIGING TAXI RANK (RS022) AND	
	RETURN ROUTE			
		EFT TO OLD DUTCH ROAD, INTO JOHAI		ALL ABOVE MENTIONED PLACES THAT ARE ON THE ICE (ALBERT STREET), INTO UMGENI ROAD, LEFT TO

		<b>transport</b> Department: Transport Province of KwaZulu-Natal		GAZETTE LGKZNG10-2023-JUN REGION: ALL
1)	Application Nur	nber: APP0156832	2)	Gazette Number: LGKZNG10-2023-JUN
3)	Applicant: ST K ID NO. 7805065 Association: DU		4)	Applicant Address: 32 UMNGENI CENTRE 273 UMNGENI ROAD 4001
5)	Existing Licenc ID NO. NOT APP	e Holder: NOT APPLICABLE PLICABLE	6)	Existing Licence Holder Address: NOT APPLICABLE
7)	Type of applica	tion: NEW OPERATING LICENCE	8)	Operating Licence Number: NOTAVAILABLE
9)	Vehicle Type: N		10)	1 X 15 (SEATED) + 0 (STANDING)
11) 12.1	Region: DURBA	N CENTRAL 0049758 - DURBAN TO JOHANNESBURG		
12.1			OHANNESBUR	RG TO PARK CITY TAXI RANK NO. 2 DIRECT AND RETURN.
	ALONG N3 BY P		ST JOHANNES	IE, EPSOME ROAD, UMGENI ROAD, LEOPOLD STREET, INTO AND SBURG, INTO AND ALONG HARROW ROAD, ANDERSON STREET, XI RANK JOHANNESBURG AND RETURN.
	RETURN TRIP.			
	AND ALONG M2		ID PIETERMA	T, ANDERSON STREET, INTO AND ALONG HARROW ROAD, INTO RITZBURG TO DURBAN, INTO OLD DUTCH ROAD, ALICE STREET, EET TAXI RANK.
12.2	FROM CARTWR			OAD AND JOIN M4 PROCEED TO N2 AT BALLITO, PROCEED ALONG ROAD KRANSKOP TO KRANSKOP TAXI RANK AND RETURN.
	ALONG M4 TO D		NI ROAD, RIG	I STANGER, INTO AND ALONG N2, JOIN M4 AT BALLITO, PROCEED HT INTO LEOPOLD STREET, RIGHT INTO WARWICK AVENUE, RIGHT IK.
12.3		0049746 - DURBAN TO MANGUZA ED TAXI RANKS IN DURBAN TO APPROVED TAXI RANKS	S IN MANGUZ	A DIRECT AND RETURN.
	N2, INTO AND A			AD AND JOIN M4 PROCEED TO N2 AT BALLITO, INTO AND ALONG ING R22 TO KWANGWANASE, INTO MAIN ROAD KWANGWANASE
	RETURN			
	BALLITO, PROC WARWICK AVEN	EED ALONG M4 TO DURBAN, RIGHT INTO ARGYLE STR IUE, RIGHT INTO ALICE STREET, LEFT INTO ALBERT ST	EET, LEFT IN	ND ALONG R38 PASSING JOZINI, INTO AND ALONG N2, JOIN M4 AT TO UMGENI ROAD, RIGHT INTO LEOPOLD STREET, RIGHT INTO RTWRIGHT FLATS TAXI RANK.
12.4		0049751 - DURBAN TO PONGOLA I RANKS IN DURBAN TO APPROVED TAXI RANKS IN PO	NGOLA DIRE	CT AND RETURN.
		IGHT FLATS TAXI RANK, INTO UMGENI ROAD, INTO ARG NING INTO PONGOLA TAXI RANK AND RETURN.	GYLE ROAD J	OIN M4 PROCEED TO N2 AT BALLITO, INTO AND ALONG N2 TO
	RETURN			
	UMGENI ROAD, CARTWRIGHT F	RIGHT INTO LEOPOLD STREET, RIGHT INTO WARWICK LATS TAXI RANK.	AVENUE, RIC	ALONG M4 TO DURBAN, RIGHT INTO ARGYLE ROAD, LEFT INTO SHT INTO ALICE STREET LEFT INTO ALBERT STREET, INTO
12.5		0049757 - DURBAN TO FICKSBURG ED TAXI RANK IN DURBAN TO APPROVED TAXI RANK IN	I FICKSBURG	DIRECT AND RETURN
	HARRISMITH IN		RIESBERG, IN	GHT INTO AND ALONG LEOPOLD STREET INTO AND ALONG N3 TO ITO AND ALONG R26 TO FICKSBURG, INTO MC CABE STREET, INTO
1	RETURN TRIP.			
	FICKSBURG, IN			CABE STREET INTO AND ALONG R26, INTO AND ALONG R711 VIA 3AN, INTO OLD DUTCH ROAD, ALICE STREET, LEFT INTO ALBERT
	FROM FICKSBU M13, JOIN N3 A CARTWRIGHT F		FOWN INTO A	RS ONLY): ND ALONG OLD MAIN ROAD RIGHT INTO CROMPTON STREET TO ITCH ROAD, ALICE STREET LEFT INTO ALBERT STREET TO
12.6		0049761 - CHARTER SERVICE: NNTS WITHIN THE PROVINCE OF KZN ONLY. NO PICKIN	IG UP OR SET	TING DOWN OF PASSENGERS EN ROUTE.
12.7	FROM CRABBE			NUE / STAMFORDHILL ROAD INTO ARGYLE ROAD JOIN M4 NND ALONG R618 TO TAXI RANK AT HLABISA AND RETURN.
	ROAD, LEFT INT			T BALLITO, PROCEED ALONG M4 TO DURBAN, RIGHT INTO ARGYLE WICK AVENUE, RIGHT INTO ALICE STREET, LEFT INTO ALBERT

		transport	GA	ZETTE
22		Department:		IG10-2023-JUN
		Transport	DEGIO	
	AUR AUR	Province of KwaZulu-Nata		
12.8		0049739 - DURBAN TO LADYSMITH/ EN		
			STREET INTO FIRST AVENUE, JOIN EPSOME ROAD, UMGENI R AT COLENSO JOIN N11 INTO LADYSMITH AND TURN AT QUEEN	
			INTO N11, INTO AND ALONG R103, JOIN N3 AT COLENSO, INTO RT STREET, UMGENI ROAD TO CRABBE STREET TAXI RANK.	D AND ALONG N3 TO DURBAN, INTO
12.9			VED TAXI RANK IN MANDINI DIRECT AND RETURN	
	ALONG N2 UNTI		UMGENI ROAD TURN INTO ARGYLE ROAD AND JOIN M4 PROC ARNALL TO R102, INTO AND ALONG R102 TO R258 INTO MAND FAXI RANK AND RETURN.	
	RETURN TRIP.			
	ALONG R245, IN	ITO N2, JOIN M4 AT BALLITO, PROCEE	S MAIN ROAD FROM AMATIKULU, INTO R258, INTO AND ALONG ED ALONG M4 TO DURBAN, RIGHT INTO ARGYLE ROAD, LEFT II RIGHT INTO ALICE STREET, LEFT INTO ALBERT STREET TO CA	NTO UMGENI ROAD, RIGHT INTO
12.10	21004R2100F51	0049737 - DURBAN TO NEWCASTLE		
	ALONG N3 AND		STREET, INTO FIRST AVENUE INTO EPSOME ROAD AND TURN O AND ALONG R103, INTO AND ALONG N11 TO NEWCASTLE, T /CASTLE TAXI RANK AND RETURN.	
			STREET, INTO KIRKLAND STREET, INTO ALLEN STREET, INTO DURBAN, INTO OLD DUTCH ROAD, ALICE STREET	) AND ALONG N11, INTO AND ALONG
12.11			VED TAXI RANK IN STANGER DIRECT AND RE TURN	
			UMGENI ROAD TURN INTO ARGYLE ROAD AND JOIN M4, INTO CHIEF ALBERT LUTHULI STREET INTO BALCOMBE ROAD TO KV	
	RETURN TRIP.			
	INTO R214 VIA U	JMHLALI , INTO AND ALONG M4 TO DU	NTO BALCOMBE ROAD, INTO CHIEF ALBERT LUTHULI STREET, JRBAN, INTO ARGYLE ROAD, LEFT INTO UMGENI ROAD, RIGHT LEFT INTO ALBERT STREET, INTO CARTWRIGHT FLATS TAXI	INTO LEOPOLD STREET, RIGHT
12.12		0049749 - DURBAN TO MKUZE ED TAXI RANK IN DURBAN TO APPRO\	VED TAXI RANK IN MKUZE DIRECT AND RETURN.	
			I ROAD TURN INTO ARGYLE ROAD AND JOIN M4 PROCEED TO NUE TO MKUZE TAXI RANK AND RETURN.	N2 AT BALLITO, INTO AND ALONG
	RETURN			
	RIGHT INTO AR		D MAIN ROAD, INTO AND ALONG N2, JOIN M4 AT BALLITO, PRO D, RIGHT INTO LEOPOLD STREET, RIGHT INTO WARWICK AVE TAXI RANK.	
12.13		0049743 - DURBAN TO MELMOTH ED TAXI RANKS IN DURBAN TO APPRO	OVED TAXI RANK IN MELMOTH DIRECT AND RETURN.	
			DRNE, INTO FIRST AVENUE / STAMFORDHILL ROAD INTO ARG\ ALONG R66 TO MELMOTH, INTO AND VICTORIA STREET TO MI	
	RETURN			
	DURBAN, RIGHT	INTO ARGYLE ROAD, LEFT INTO UM	, INTO AND ALONG R66, INTO AND ALONG N2, JOIN M4 AT BAL GENI ROAD, RIGHT INTO LEOPOLD STREET, RIGHT IN TO WAR ROAD TO CRABBE STREET TAXI RANK.	
12.14	21004R22071P1	0049740 - DURBAN TO GINGINDLOVU		
	FROM APPROVI	ED TAXI RANK IN DURBAN TO APPRO	VED TAXI RANK IN GINGINDLOVU DIRECT AND RETURN	
	ROAD JOIN M4 I	PROCEED TO N2 AT BALLITO, PROCEI	(I RANK, INTO OSBORNE STREET, INTO FIRST AVENUE / STAM ED ALONG THE N2 TO R258, INTO AND ALONG R258, INTO ANI REET TO GINGINDLOVU TAXI RANK AND RETURN.	
	BALLITO, PROC	EED ALONG M4 TO DURBAN, RIGHT IN	NK INTO MAIN STREET, INTO AND ALONG R102, INTO AND ALC NTO ARGYLE ROAD, LEFT INTO UMGENI ROAD, RIGHT INTO LE F INTO ALBERT STREET, INTO UMGENI ROAD TO CRABBE STR	EOPOLD STREET, RIGHT INTO

		transport		GAZETTE
22		Department:		
		Transport		REGION: ALL
	Staticure South	Province of KwaZulu-Natal		REGION: ALL
12.15		0049747 - DURBAN TO MTUBATUBA ED TAXI RANK IN DURBAN TO APPROVED TAX 2.	KI RANK IN MTUBATUBA DIRECT AND RETU	IRN
	PROCEED TO N	CRABBE STREET TAXI RANK, LEFT INTO OSB 2 AT BALLITO, INTO AND ALONG N2 TO BHOE AD, INTO AND ALONG JOHN ROSS ROAD, INT	OZA ROAD (MTUBATUBA) INTO AND ALON	
	RETURN TRIP.			
	INTO AND ALON INTO UMGENI R		IN M4 AT BALLITO, PROCEED ALONG M4 TO	S ROAD, INTO AND ALONG RIVERVIEW ROAD, D DURBAN, RIGHT INTO ARGYLE ROAD, LEFT E STREET, LEFT INTO ALBERT STREET,
12.16		049752 - DURBAN TO NONGOMA ED TAXI RANK IN DURBAN TO APPROVED TA	KI RANK IN NONGOMA .	
	FORWARD TRIP	'.		
	M4 PROCEED TO		6, INTO AND ALONG R66 BY PASSING ESH	FORDHILL ROAD INTO ARGYLE ROAD AND JOIN OWE, INTO AND ALONG R34, TURN TO R66 TO
	RETURN TRIP.			
	AND ALONG N2, STREET, RIGHT	, JOIN M4 AT BALLITO, PROCEED ALONG M4 1 INTO WARWICK AVENUE, RIGHT INTO ALICE	O DURBAN, RIGHT INTO ARGYLE ROAD, LE	O AND ALONG R66 BY PASSING ESHOWE, INTO EFT INTO UMGENI ROAD, RIGHT INTO LEOPOLD JENI ROAD, TO CRABBE STREET TAXI RANK.
12.17		0049733 - DURBAN TO DUNDEE		
	N3 AND PROCE	STREET TAXI RANK, INTO OSBORNE STREET ED ALONG N3 TO R103 AT COLENSO, ALONG /ICTORIA STREET TAXI RANK IN DUNDEE ANI	R103, JOIN N11 PROCEED TO R692 TO DU	D, UMGENI ROAD INTO LEOPOLD STREET JOIN NDEE INTO AND ALONG R68, INTO DUNDEE
		A STREET TAXI RANK INTO AND ALONG R68, ) AND ALONG N3 TO DURBAN, OLD DUTCH R(		
12.18		0049745 - DURBAN TO BABANANGO ED TAXI RANK IN DURBAN TO APPROVED TAX	KI RANK IN BABANANGO DIRECT AND RETU	JRN.
		IGHT FLATS TAXI RANK INTO UMGENI ROAD INTO AND ALONG R66, LEFT INTO AND ALON		ROCEED TO N2 AT BALLITO, INTO AND ALONG RETURN.
	RETURN TRIP			
	INTO ARGYLE R	NGO TAXI RANK INTO AND ALONG R68, INTO . ROAD, LEFT INTO UMGENI ROAD, RIGHT INTO TREET, TO CARTWRIGHT FLATS TAXI RANK.		LITO; PROCEED ALONG M4 TO DURBAN, RIGHT AVENUE, RIGHT INTO ALICE STREET, LEFT
12.19		0049756 - DURBAN TO VRYHEID ED TAXI RANK IN DURBAN TO APPROVED TAX 2.	KI RANK IN VRYHEID DIRECT AND RETURN	
	BALLITO INTO A	CRABBE STREET TAXI RANK LEFT INTO OSBO IND ALONG N2, TO R66 VIA GINGINDLOVU INT IET AND TURN AT BOCRET STREET TO VRYH	O AND ALONG R34 VIA MELMOTH AND CO	FORDHILL ROAD JOIN M4 PROCEED TO N2 AT NTINUE TO VRYHEID EAST ON R34 JOIN
	RETURN TRIP.			
	ALONG R66 VIA UMGENI ROAD,		4 AT BALLITO, PROCEED ALONG M4 TO DU	NTO AND ALONG R34 VIA MELMOTH, INTO AND IRBAN, RIGHT INTO ARGYLE ROAD, LEFT INTO REET, LEFT INTO ALBERT STREET, UMGENI
		URNEY RIP IS THE FORWARD TRIP IN REVERSE SAVE HE ROUTE SHALL BE AS CLOSE AS POSSIBLI		
12.20	21004R2207TM1	0049736 - DURBAN TO HLUHLUWE		
	N2 AT BALLITO,	STREET TAXI RANK, INTO OSBORNE STREET INTO AND ALONG N2 TO R22 AT HLUHLUWE		DAD INTO ARGYLE ROAD JOIN M4 PROCEED TO /E TAXI RANK AND RETURN.
	RIGHT INTO ARC	E TAXI RANK, INTO MAIN ROAD, INTO AND AL GYLE ROAD, LEFT INTO UMGENI ROAD, RIGH ERT STREET, INTO UMGENI ROAD TO CRABB	T INTO LEOPOLD STREET, RIGHT INTO WA	FBALLITO; PROCEED ALONG M4 TO DURBAN, RWICK AVENUE, RIGHT INTO ALICE STREET,
12.21	21004R2207W31	10049734 - DURBAN TO RICHARDS BAY		
	N2 AT BALLITO,			DAD INTO ARGYLE ROAD JOIN M4 PROCEED TO ALONG BULLION ROAD, INTO KRUGER RAND
	ALONG N2, JOIN	DSBAY TAXI RANK, INTO KRUGER RAND ROAL MA AT BALLITO, PROCEED ALONG M4 TO DI INTO WARWICK AVENUE, RIGHT INTO ALICE	JRBAN, RIGHT INTO ARGYLE ROAD, LEFT II	

		transport Department: Transport Province of KwaZulu-Nata	al	GAZETTE LGKZNG10-2023-JUN REGION: ALL
12.22	21004R2207XJ10	0049741 - DURBAN TO EMPANGENI	ai	
	FROM APPROVE	ED TAXI RANK IN DURBAN TO APPRO STREET TAXI RANK, INTO OSBORNE	VED TAXI RANKS IN EMPANGENI DIRECT AND RET STREET, INTO FIRST AVENUE / STAMFORDHILL RC ND ALONG R66 BY PASSING GINGINDLOVU, INTO / XXI RANK AND RETURN.	DAD INTO ARGYLE ROAD JOIN M4 PROCEED TO
	RETURN			
	AND ALONG N2,	JOIN M4 AT BALLITO, PROCEED ALC	JOHN ROSS HIGHWAY, RIGHT INTO R102, INTO AN NG M4 TO DURBAN, RIGHT INTO ARGYLE ROAD, L O ALICE STREET, LEFT INTO ALBERT STREET, INT	EFT INTO UMGENI ROAD, RIGHT INTO LEOPOLD
	N2 AT BALLITO,		STREET, INTO FIRST AVENUE / STAMFORDHILL R ND ALONG R66 BY PASSING GINGINDLOVU INTO A RAIL AND RETURN.	
	RETURN			
10.00	N2, JOIN M4 AT INTO WARWICK	BALLITO, PROCEED ALONG M4 TO DI AVENUE, RIGHT INTO ALICE STREET	TANNER ROAD, INTO AND ALONG R102, INTO AND URBAN, RIGHT INTO ARGYLE ROAD, INTO UMGENI 7, LEFT INTO ALBERT STREET, INTO UMGENI ROAE	ROAD, RIGHT INTO LEOPOLD STREET, RIGHT
12.23		0049760 - DURBAN TO WELKOM. CARTWRIGHT FLATS TAXI RANK INTO	) AND ALONG UMGENI ROAD, RIGHT INTO AND ALC	ONG LEOPOLD STREET INTO AND ALONG N3 TO
	HARRISMITH, IN	ITO AND ALONG N5 VIA BETHLEHEM,	SENEKAL, INTO AND ALONG R70 VIA VENTERSBEI USI ROAD TO TAXI RANK IN WELKOM AND RETURN	RG, INTO AND ALONG R73 VIA VIRGINIA INTO
	RETURN TRIP.			
	AND ALONG R70	0 VIA VENTERSBERG, INTO AND ALOI	TIA / MOTHUSI ROAD, INTO AND ALONG POWER RC NG N5 VIA SENEKAL AND BETHLEHEM, INTO HARR RT STREET, INTO CARTWRIGHT FLATS TAXI RANK.	RISMITH, INTO AND ALONG N3 TO DURBAN, INTO
	ALTERNATIVEL	Y: VIA PINETOWN ON RETURN TRIPS	TO DURBAN (DROP PASSENGERS ONLY).	
			NETOWN INTO AND ALONG OLD MAIN ROAD RIGH I INTO OLD DUTCH ROAD, ALICE STREET TO CART	
	NB: RETURN JO THE RETURN TR	RIP IS THE FORWARD TRIP IN REVER	SE SAVE AND EXCEPT WHERE ONE WAY STREET: LE TO THAT OF THE FORWARD TRIP AND AS PRES	
12.24			VED TAXI RANK IN QWAQWA DIRECT AND RETURN	N
			AND ALONG UMGENI ROAD, INTO AND ALONG LE AND ALONG R57 TO PHUTHADITJABA INTO AND A	
	ALTERNATIVELY	YINTO AND ALONG N3 TO R74, INT T TO QWAQWA TAXI RANK AND RETU	O AND ALONG R74, TO R712, INTO AND ALONG R7 <sup>.</sup> JRN.	12, INTO AND ALONG R57 TO PHUTHADITJABA,
	RETURN TRIP.			
			IG MAMPOI STREET, INTO AND ALONG R57, INTO A CE STREET, LEFT INTO ALBERT STREET, INTO CA	
			TO DURBAN (DROP PASSENGERS ONLY).	
	M13, JOIN N3 AT CARTWRIGHT F		NG M13 TO PINETOWN INTO AND ALONG OLD MAIN G N3 TO DURBAN INTO OLD DUTCH ROAD, ALICE S	
12.25	FROM CRABBE	2 AT BALLITO, INTO AND ALONG N2 T	NI STREET, INTO FIRST AVENUE / STAMFORDHILL R( O R66, INTO AND ALONG R66 BY PASSING ESHOW TREET TO ULUNDI TAXI RANK AND RETURN.	
	ESHOWE, INTO	AND ALONG N2, JOIN M4 AT BALLITO STREET, RIGHT INTO WARWICK AVE	STREET, INTO AND ALONG R66, INTO AND ALONG F , PROCEED ALONG M4 TO DURBAN, RIGHT INTO A NUE, RIGHT INTO ALICE STREET, LEFT INTO ALBEI	RGYLE ROAD, LEFT INTO UMGENI ROAD, RIGHT
12.26		0053699 - DURBAN TO GINGINDLOVU		
	ROUTE: FROM C	CRABBE STREET TAXI RANK, INTO OS 2 AT BALLITO, PROCEED ALONG THE	VED TAXI RANK IN GINGINDLOVU DIRECT AND RE SBORNE STREET, INTO FIRST AVENUE/STAMFORD E N2 TO R258, INTO AND ALONG R258, INTO AND AL	HILL ROAD INTO ARGYLE ROAD JOIN M4
	GINGINDLOVU,	CONTINUE ALONG MAIN STREET TO	GINGINDLOVU TAXI RANK AND RETURN.	
	ROUTE: FROM O DURBAN, RIGHT	INTO ARGYLE ROAD, LEFT INTO UM	STREET, INTO AND ALONG R258, INTO N2, JOIN M GENI ROAD, RIGHT INTO LEOPOLD STREET, RIGH ROAD TO CRABBE STREET TAXI RANK.	

		transport		GAZETTE
22		Department:		LGKZNG10-2023-JUN
		Transport		
	And	Province of KwaZulu-Natal		REGION: ALL
12.27		0049748 - DURBAN TO ESHOWE ED TAXI RANK IN DURBAN TO APPROVE	ED TAXI RANK IN ESHOWE DIRECT AND RETUR	N.
	PROCEED TO N		NE STREET INTO FIRST AVENUE / STAMFORD D R66, INTO AND ALONG R66, TO ESHOWE, INT( N.	
	RETURN			
	BALLITO, PROCI	EED ALONG M4 TO DURBAN, RIGHT INT	O AND ALONG JOHN ROSS HIGHWAY, INTO AN O ARGYLE ROAD, LEFT INTO UMGENI ROAD, F NTO ALBERT STREET, UMGENI ROAD TO CRAE	
12.28	KZPRERC27280	38 - DURBAN TO STANDERTON.		
	STREET), INTO I INTO LYELL STR MBEKI DRIVE, IN	N3, PASS MOOI RIVER OFF RAMP AND T REET, LYELL STREET BECOMES N11, PA		
	RETURN ROUTE			
	TAMBO STREET MENTIONED BE	, LEFT TO N11 OFF RAMP AND TURN LE	AD, INTO JOHANNES NKOSI (ALICE STREET), LE	OFF RAMP AND LEFT TO N3, PASS ALL PLACES
12.29	KZPRERC27282	83 - DURBAN TO WITBANK.		
	STREET), INTO I INTO LYELL STR	N3, PASS MOOI RIVER OFF RAMP AND T REET, LYELL STREET BECOMING N11, P	TURN RIGHT TO R103, PASS COLENSO, PASS F ASS LADYSMITH, PASS NEWCASTLE, PASS CH	MES INGUCE, RIGHT DAVID WEBSTER (LEOPOLD ROOSBOM OFF RAMP AND TURN RIGHT TO N11, IARLESTOWN, PASS VOLKSRUST, PASS TO BEAUTY AVENUE, TO DUVAN TAXI RANK IN
	RETURN ROUTE			
	AND LEFT TO R	103, PASS ROOSBOM AND COLENSO OF	Y STREET, LEFT TO R544, RIGHT TO M35, LEFT FF RAMP AND LEFT TO N3, LEFT TO OLD DUTC IMNGENI ROAD, LEFT TO CRABBE STREET TA>	H ROAD, INTO JOHANNES NKOSI (ALICE
12.30	KZPRERC27285	77 - DURBAN TO VEREENIGING		
	STREET), INTO I	N3, PASS PIETERMARITZBURG, PASS N	ENUE, BECOMES EPSOM ROAD, WHICH BECOM 1001 RIVER, PASS HARRISMITH, PASS WARDEN , TO VEREENIGING TAXI RANK (RS022) AND RE	
	RETURN ROUTE	1		
		EFT TO OLD DUTCH ROAD, INTO JOHAN		L ABOVE MENTIONED PLACES THAT ARE ON THE (ALBERT STREET), INTO UMGENI ROAD, LEFT TO

3		<b>transport</b> Department: Transport		GAZETTE LGKZNG10-2023-JUN	
4		Province of KwaZulu-Natal		REGION: ALL	
1)	Application Nur	nber: APP0156837	2)	Gazette Number: LGKZNG10-2023-JUN	
3)	Applicant: ST K ID NO. 78050655 Association: DL		4)	Applicant Address: 32 UMNGENI CENTRE 273 UMNGENI ROAD	
5)	Existing Licence ID NO. NOT APP	e Holder: NOT APPLICABLE PLICABLE	6)	4001 Existing Licence Holder Address: NOT APPLICABLE	
7)	Type of applicat	ion: NEW OPERATING LICENCE	8)	Operating Licence Number: NOTAVAILABLE	
9)	Vehicle Type: M	INIBUS	10)	1 X 15 (SEATED) + 0 (STANDING)	
11)	Region: DURBA	N CENTRAL			
12.1		)049758 - DURBAN TO JOHANNESBURG ED TAXI RANK IN DURBAN TO WANDERERS STREET, JO	HANNESBUR	RG TO PARK CITY TAXI RANK NO. 2 DIRECT AND RETURN.	
	ALONG N3 BY P		T JOHANNES	IE, EPSOME ROAD, UMGENI ROAD, LEOPOLD STREET, INTO AND SBURG, INTO AND ALONG HARROW ROAD, ANDERSON STREET, XI RANK JOHANNESBURG AND RETURN.	
	RETURN TRIP.				
	AND ALONG M2	VANDERERS STREET TAXI RANK INTO PLAIN STREET, T EAST, INTO AND ALONG N3 PASSING HARRISMITH, AND RT STREET, UMGENI ROAD INTO CRABBE STREET / OS	D PIETERMA	T, ANDERSON STREET, INTO AND ALONG HARROW ROAD, INTO RITZBURG TO DURBAN, INTO OLD DUTCH ROAD, ALICE STREET, EET TAXI RANK.	
12.2	FROM CARTWR	0049732 - DURBAN TO KRANSKOP IGHT FLATS TAXI RANK, INTO UMGENI ROAD TURN INT ONG R74 BY PASSING STANGER TO KRANSKOP, RIGHT	O ARGYLE R I INTO MAIN	OAD AND JOIN M4 PROCEED TO N2 AT BALLITO, PROCEED ALONG ROAD KRANSKOP TO KRANSKOP TAXI RANK AND RETURN.	
	FROM KRANSKOP TAXI RANK, INTO MAIN ROAD, INTO AND ALONG R74 BY PASSING STANGER, INTO AND ALONG N2, JOIN M4 AT BALLITO, PROCEED ALONG M4 TO DURBAN, RIGHT INTO ARGYLE ROAD, LEFT INTO UMGENI ROAD, RIGHT INTO LEOPOLD STREET, RIGHT INTO WARWICK AVENUE, RIGHT INTO ALICE STREET, LEFT INTO ALBERT STREET TO CARTWRIGHT FLATS TAXI RANK.				
12.3		0049746 - DURBAN TO MANGUZA ED TAXI RANKS IN DURBAN TO APPROVED TAXI RANKS	IN MANGUZ	A DIRECT AND RETURN.	
	N2, INTO AND A			DAD AND JOIN M4 PROCEED TO N2 AT BALLITO, INTO AND ALONG NG R22 TO KWANGWANASE, INTO MAIN ROAD KWANGWANASE	
	RETURN				
	BALLITO, PROC		EET, LEFT IN	ND ALONG R38 PASSING JOZINI, INTO AND ALONG N2, JOIN M4 AT TO UMGENI ROAD, RIGHT INTO LEOPOLD STREET, RIGHT INTO RTWRIGHT FLATS TAXI RANK.	
12.4		0049751 - DURBAN TO PONGOLA I RANKS IN DURBAN TO APPROVED TAXI RANKS IN PON	NGOLA DIRE	CT AND RETURN.	
		IGHT FLATS TAXI RANK, INTO UMGENI ROAD, INTO ARG NING INTO PONGOLA TAXI RANK AND RETURN.	SYLE ROAD J	OIN M4 PROCEED TO N2 AT BALLITO, INTO AND ALONG N2 TO	
	RETURN				
	UMGENI ROAD,			ALONG M4 TO DURBAN, RIGHT INTO ARGYLE ROAD, LEFT INTO 3HT INTO ALICE STREET LEFT INTO ALBERT STREET, INTO	
12.5		0049757 - DURBAN TO FICKSBURG ED TAXI RANK IN DURBAN TO APPROVED TAXI RANK IN	FICKSBURG	DIRECT AND RETURN	
	HARRISMITH IN		RIESBERG, IN	GHT INTO AND ALONG LEOPOLD STREET INTO AND ALONG N3 TO ITO AND ALONG R26 TO FICKSBURG, INTO MC CABE STREET, INTO	
	RETURN TRIP.				
	FICKSBURG, INT			CABE STREET INTO AND ALONG R26, INTO AND ALONG R711 VIA 3AN, INTO OLD DUTCH ROAD, ALICE STREET, LEFT INTO ALBERT	
	FROM FICKSBU M13, JOIN N3 AT CARTWRIGHT F		OWN INTO A	ERS ONLY): ND ALONG OLD MAIN ROAD RIGHT INTO CROMPTON STREET TO JTCH ROAD, ALICE STREET LEFT INTO ALBERT STREET TO	
12.6		0049761 - CHARTER SERVICE: INTS WITHIN THE PROVINCE OF KZN ONLY. NO PICKIN(	G UP OR SET	TTING DOWN OF PASSENGERS EN ROUTE.	
12.7	FROM CRABBE			NUE / STAMFORDHILL ROAD INTO ARGYLE ROAD JOIN M4 AND ALONG R618 TO TAXI RANK AT HLABISA AND RETURN.	
	ROAD, LEFT INT			T BALLITO, PROCEED ALONG M4 TO DURBAN, RIGHT INTO ARGYLE WICK AVENUE, RIGHT INTO ALICE STREET, LEFT INTO ALBERT	

		transport		GAZETTE
22		Department:	-	LGKZNG10-2023-JUN
		Transport		
10	ANNIE ANNIE	Province of KwaZulu-Nat	al	REGION: ALL
12.8	21004R2100BF1	0049739 - DURBAN TO LADYSMITH/ E	MNAMBITHI	
			STREET INTO FIRST AVENUE, JOIN EPSOME ROA AT COLENSO JOIN N11 INTO LADYSMITH AND TUP	
	OLD DUTCH RO	OAD, ALICE STREET, LEFT INTO ALBEI	, INTO N11, INTO AND ALONG R103, JOIN N3 AT CC RT STREET, UMGENI ROAD TO CRABBE STREET T	
12.9	21004R2100CQ10049742 - DURBAN TO MANDENI FROM APPROVED TAXI RANK IN DURBAN TO APPROVED TAXI RANK IN MANDINI DIRECT AND RETURN FORWARD TRIP.			
	ALONG N2 UNT		D UMGENI ROAD TURN INTO ARGYLE ROAD AND J DARNALL TO R102, INTO AND ALONG R102 TO R25 TAXI RANK AND RETURN.	
	RETURN TRIP.			
	ALONG R245, IN	TO N2, JOIN M4 AT BALLITO, PROCE	G MAIN ROAD FROM AMATIKULU, INTO R258, INTC ED ALONG M4 TO DURBAN, RIGHT INTO ARGYLE F RIGHT INTO ALICE STREET, LEFT INTO ALBERT S	ROAD, LEFT INTO UMGENI ROAD, RIGHT INTO
12.10	21004R2100F51	0049737 - DURBAN TO NEWCASTLE		
	ALONG N3 AND		: STREET, INTO FIRST AVENUE INTO EPSOME ROA TO AND ALONG R103, INTO AND ALONG N11 TO NE WCASTLE TAXI RANK AND RETURN.	
			R STREET, INTO KIRKLAND STREET, INTO ALLEN S O DURBAN, INTO OLD DUTCH ROAD, ALICE STREE	
12.11	1 21004R22027Q10049750 - DURBAN TO STANGER FROM APPROVED TAXI RANK IN DURBAN TO APPROVED TAXI RANK IN STANGER DIRECT AND RE TURN FORWARD TRIP.		RN	
	ROUTE: FROM CARTWRIGHT FLATS TAXI RANK INTO UMGENI ROAD TURN INTO ARGYLE ROAD AND JOIN M4, INTO AND ALONG M4, INTO R214 VIA UMHLALI, JOIN R102 VIA SHAKASKRAAL TURN INTO CHIEF ALBERT LUTHULI STREET INTO BALCOMBE ROAD TO KWA DUKUZA/STANGER TAXI RANK AND RETURN.			
	RETURN TRIP.			
	INTO R214 VIA U	UMHLALI , INTO AND ALONG M4 TO D	INTO BALCOMBE ROAD, INTO CHIEF ALBERT LUTH URBAN, INTO ARGYLE ROAD, LEFT INTO UMGENI T LEFT INTO ALBERT STREET, INTO CARTWRIGHT	ROAD, RIGHT INTO LEOPOLD STREET, RIGHT
12.12		0049749 - DURBAN TO MKUZE ED TAXI RANK IN DURBAN TO APPRC	OVED TAXI RANK IN MKUZE DIRECT AND RETURN.	
			NI ROAD TURN INTO ARGYLE ROAD AND JOIN M4 F ENUE TO MKUZE TAXI RANK AND RETURN.	PROCEED TO N2 AT BALLITO, INTO AND ALONG
	RETURN			
	RIGHT INTO AR		O MAIN ROAD, INTO AND ALONG N2, JOIN M4 AT B AD, RIGHT INTO LEOPOLD STREET, RIGHT INTO W S TAXI RANK.	
12.13		0049743 - DURBAN TO MELMOTH ED TAXI RANKS IN DURBAN TO APPR	ROVED TAXI RANK IN MELMOTH DIRECT AND RETU	JRN.
			ORNE, INTO FIRST AVENUE / STAMFORDHILL ROA ) ALONG R66 TO MELMOTH, INTO AND VICTORIA S	
	RETURN			
	DURBAN, RIGH	T INTO ARGYLE ROAD, LEFT INTO UN	T, INTO AND ALONG R66, INTO AND ALONG N2, JO /IGENI ROAD, RIGHT INTO LEOPOLD STREET, RIGH ROAD TO CRABBE STREET TAXI RANK.	
12.14	21004R22071P1	0049740 - DURBAN TO GINGINDLOVU		
			OVED TAXI RANK IN GINGINDLOVU DIRECT AND RE	
	ROAD JOIN M4	PROCEED TO N2 AT BALLITO, PROCE	XI RANK, INTO OSBORNE STREET, INTO FIRST AV EED ALONG THE N2 TO R258, INTO AND ALONG R REET TO GINGINDLOVU TAXI RANK AND RETURN	258, INTO AND ALONG ROAD R102 TO MAIN
	BALLITO, PROC	EED ALONG M4 TO DURBAN, RIGHT I	NK INTO MAIN STREET, INTO AND ALONG R102, II INTO ARGYLE ROAD, LEFT INTO UMGENI ROAD, R T INTO ALBERT STREET, INTO UMGENI ROAD TO	IGHT INTO LEOPOLD STREET, RIGHT INTO

		transport		GAZETTE	
235		Department:			
R		Transport		LGKZNG10-2023-JUN	
	STATUTE SUIT	Province of KwaZulu-Natal		REGION: ALL	
12.15		)049747 - DURBAN TO MTUBATUBA ED TAXI RANK IN DURBAN TO APPROVED TAXI RAM	IK IN MTUBATUBA DIRECT AND RETU	RN	
	PROCEED TO N2	ROUTE: FROM CRABBE STREET TAXI RANK, LEFT INTO OSBORNE STREET INTO FIRST AVENUE / STAMFORDHILL ROAD INTO ARGYLE ROAD JOIN M4 PROCEED TO N2 AT BALLITO, INTO AND ALONG N2 TO BHOBOZA ROAD (MTUBATUBA) INTO AND ALONG BHOBOZA ROAD, INTO AND ALONG RIVERVIEW ROAD, INTO AND ALONG JOHN ROSS ROAD, INTO AND ALONG NYATHI ROAD TO MTUBATUBA TAXI RANK AND RETURN.			
	RETURN TRIP.				
	INTO AND ALON INTO UMGENI R	ITUBATUBA TAXI RANK, INTO AND ALONG NYATHI G BHOBOZA ROAD, INTO AND ALONG N2, JOIN M4 OAD, RIGHT INTO LEOPOLD STREET, RIGHT INTO TO CRABBE STREET TAXI RANK	AT BALLITO, PROCEED ALONG M4 TO	DURBAN, RIGHT INTO ARGYLE ROAD, LEFT	
12.16		049752 - DURBAN TO NONGOMA ED TAXI RANK IN DURBAN TO APPROVED TAXI RAI	NK IN NONGOMA .		
	FORWARD TRIP				
	M4 PROCEED TO	CRABBE STREET TAXI RANK LEFT INTO OSBORNE O N2 AT BALLITO, INTO AND ALONG N2 TO R66, INT VASSING ULUNDI TO NONGOMA TAXI RANK AND RE	O AND ALONG R66 BY PASSING ESH		
	RETURN TRIP.				
	AND ALONG N2,	NONGOMA TAXI RANK, TURN INTO R66 BY PASSING JOIN M4 AT BALLITO, PROCEED ALONG M4 TO DU INTO WARWICK AVENUE, RIGHT INTO ALICE STRE	RBAN, RIGHT INTO ARGYLE ROAD, LE	EFT INTO UMGENI ROAD, RIGHT INTO LEOPOLD	
12.17	21004R2207BP10	0049733 - DURBAN TO DUNDEE			
	N3 AND PROCEE	STREET TAXI RANK, INTO OSBORNE STREET, INTO ED ALONG N3 TO R103 AT COLENSO, ALONG R103 ICTORIA STREET TAXI RANK IN DUNDEE AND RET	JOIN N11 PROCEED TO R692 TO DU		
		A STREET TAXI RANK INTO AND ALONG R68, INTO A D AND ALONG N3 TO DURBAN, OLD DUTCH ROAD, A			
12.18		0049745 - DURBAN TO BABANANGO ED TAXI RANK IN DURBAN TO APPROVED TAXI RAI	NK IN BABANANGO DIRECT AND RETU	IRN.	
		IGHT FLATS TAXI RANK INTO UMGENI ROAD TURN INTO AND ALONG R66, LEFT INTO AND ALONG R6			
	RETURN TRIP				
	INTO ARGYLE R	IGO TAXI RANK INTO AND ALONG R68, INTO AND A OAD, LEFT INTO UMGENI ROAD, RIGHT INTO LEOF TREET, TO CARTWRIGHT FLATS TAXI RANK.			
12.19		1049756 - DURBAN TO VRYHEID ED TAXI RANK IN DURBAN TO APPROVED TAXI RAM	NK IN VRYHEID DIRECT AND RETURN		
	BALLITO INTO A	CRABBE STREET TAXI RANK LEFT INTO OSBORNE ND ALONG N2, TO R66 VIA GINGINDLOVU INTO AN ET AND TURN AT BOCRET STREET TO VRYHEID T/	D ALONG R34 VIA MELMOTH AND COM		
	RETURN TRIP.				
	ALONG R66 VIA UMGENI ROAD,	/RYHEID TAXI RANK INTO BOCRET STREET, INTO S GINGINDLOVU, INTO AND ALONG N2, JOIN M4 AT E RIGHT INTO LEOPOLD STREET, RIGHT INTO WARV BE STREET TAXI RANK.	BALLITO, PROCEED ALONG M4 TO DU	RBAN, RIGHT INTO ARGYLE ROAD, LEFT INTO	
		URNEY RIP IS THE FORWARD TRIP IN REVERSE SAVE AND HE ROUTE SHALL BE AS CLOSE AS POSSIBLE TO T			
12.20	21004R2207TM1	0049736 - DURBAN TO HLUHLUWE			
	N2 AT BALLITO,	STREET TAXI RANK, INTO OSBORNE STREET, INTO INTO AND ALONG N2 TO R22 AT HLUHLUWE INTO			
	RIGHT INTO ARC	E TAXI RANK, INTO MAIN ROAD, INTO AND ALONG GYLE ROAD, LEFT INTO UMGENI ROAD, RIGHT INT RT STREET, INTO UMGENI ROAD TO CRABBE STR	O LEOPOLD STREET, RIGHT INTO WAI		
12.21	21004R2207W31	0049734 - DURBAN TO RICHARDS BAY			
	N2 AT BALLITO,	STREET TAXI RANK, INTO OSBORNE STREET, INT( INTO AND ALONG N2 TO R34, INTO AND ALONG R3 RDSBAY TAXI RANK AND RETURN.			
	ALONG N2, JOIN	SBAY TAXI RANK, INTO KRUGER RAND ROAD, INT I M4 AT BALLITO, PROCEED ALONG M4 TO DURBAI INTO WARWICK AVENUE, RIGHT INTO ALICE STRE	N, RIGHT INTO ARGYLE ROAD, LEFT IN	NTO UMGENI ROAD, RIGHT INTO LEOPOLD	

		transport		GAZETTE
2		Department:		
		Transport		REGION: ALL
	SUM.	Province of KwaZulu-Natal		
12.22		0049741 - DURBAN TO EMPANGENI ED TAXI RANK IN DURBAN TO APPROVED 1	AXI RANKS IN EMPANGENI DIRECT AND RE	TURN.
	N2 AT BALLITO,	STREET TAXI RANK, INTO OSBORNE STRE INTO AND ALONG N2 TO R66, INTO AND AL OSS HIGHWAY TO EMPANGENI "A" TAXI RA	ONG R66 BY PASSING GINGINDLOVU, INTO	OAD INTO ARGYLE ROAD JOIN M4 PROCEED TO ALONG R102 TO EMPANGENI, LEFT INTO AND
	RETURN			
	AND ALONG N2,	JOIN M4 AT BALLITO, PROCEED ALONG M	4 TO DURBAN, RIGHT INTO ARGYLE ROAD, L	ND ALONG R66 BY PASSING GINGINDLOVU, INTO LEFT INTO UMGENI ROAD, RIGHT INTO LEOPOLD TO UMGENI ROAD TO CRABBE STREET TAXI
	N2 AT BALLITO,		ONG R66 BY PASSING GINGINDLOVU INTO A	OAD INTO ARGYLE ROAD JOIN M4 PROCEED TO AND ALONG R102, INTO AND ALONG TANNER
	RETURN			
	N2, JOIN M4 AT INTO WARWICK	BALLITO, PROCEED ALONG M4 TO DURBA AVENUE, RIGHT INTO ALICE STREET, LEF		) ALONG R66 BY PASSING GINGINDLOVU, INTO I ROAD, RIGHT INTO LEOPOLD STREET, RIGHT D TO CRABBE STREET TAXI RANK.
12.23		0049760 - DURBAN TO WELKOM.		
	HARRISMITH, IN	ITO AND ALONG N5 VIA BETHLEHEM, SENE		ONG LEOPOLD STREET INTO AND ALONG N3 TO ERG, INTO AND ALONG R73 VIA VIRGINIA INTO N.
	RETURN TRIP.			
	AND ALONG R70	VIA VENTERSBERG, INTO AND ALONG N5		OAD, INTO AND ALONG R73 VIA VIRGINIA, INTO RISMITH, INTO AND ALONG N3 TO DURBAN, INTO 
	ALTERNATIVEL	Y: VIA PINETOWN ON RETURN TRIPS TO DI	JRBAN (DROP PASSENGERS ONLY).	
			WN INTO AND ALONG OLD MAIN ROAD RIGH OLD DUTCH ROAD, ALICE STREET TO CART	HT INTO CROMPTON STREET TO M13, JOIN N3 AT TWRIGHT FLATS TAXI RANK.
	NB: RETURN JO			
				S IN CITY AREAS DO NOT ALLOW THIS WHER SCRIBED BY THE RELEVANT LOCAL AUTHORITY.
12.24			AXI RANK IN QWAQWA DIRECT AND RETUR	N
			ALONG UMGENI ROAD, INTO AND ALONG LE ALONG R57 TO PHUTHADITJABA INTO AND A	EOPOLD STREET, INTO AND ALONG N3 TO ALONG MAMPOI STREET TO QWAQWA TAXI RANK
	MAMPOI STREE	YINTO AND ALONG N3 TO R74, INTO ANE T TO QWAQWA TAXI RANK AND RETURN.	ALONG R74, TO R712, INTO AND ALONG R7	'12, INTO AND ALONG R57 TO PHUTHADITJABA,
	RETURN TRIP.			
			MPOI STREET, INTO AND ALONG R57, INTO A REET, LEFT INTO ALBERT STREET, INTO CA	AND ALONG R712 TO HARRISMITH, INTO AND ARTWRIGHT FLATS TAXI RANK.
	ALTERNATIVEL	Y: VIA PINETOWN ON RETURN TRIPS TO DI	JRBAN (DROP PASSENGERS ONLY).	
	M13, JOIN N3 A1 CARTWRIGHT F		3 TO PINETOWN INTO AND ALONG OLD MAIN O DURBAN INTO OLD DUTCH ROAD, ALICE 3	N ROAD RIGHT INTO CROMPTON STREET TO STREET LEFT INTO ALBERT STREET TO
12.25	FROM CRABBE PROCEED TO N			OAD INTO ARGYLE ROAD AND JOIN M4 WE, INTO AND ALONG R34, RIGHT INTO AND
	ESHOWE, INTO	AND ALONG N2, JOIN M4 AT BALLITO, PRO STREET, RIGHT INTO WARWICK AVENUE, I		R34, INTO AND ALONG R66 BY PASSING RRGYLE ROAD, LEFT INTO UMGENI ROAD, RIGHT ERT STREET, INTO UMGENI ROAD TO CRABBE
12.26	2206LS22071P10	0053699 - DURBAN TO GINGINDLOVU		
	FROM APPROVE	ED TAXI RANK IN DURBAN TO APPROVED 1	AXI RANK IN GINGINDLOVU DIRECT AND RE	TURN.
	PROCEED TO N		IE STREET, INTO FIRST AVENUE/STAMFORE D R258, INTO AND ALONG R258, INTO AND A NDLOVU TAXI RANK AND RETURN.	
	RETURN TRIP.			
	DURBAN, RIGHT			14 AT BALLITO; PROCEED ALONG M4 TO IT INTO WARWICK AVENUE, RIGHT INTO ALICE

		<b>transport</b> Department: Transport Province of KwaZulu-Natal		GAZETTE LGKZNG10-2023-JUN REGION: ALL
12.27		0049748 - DURBAN TO ESHOWE ED TAXI RANK IN DURBAN TO APPROVED	TAXI RANK IN ESHOWE DIRECT AND RETURN	l.
	PROCEED TO N		STREET INTO FIRST AVENUE / STAMFORDHI 66, INTO AND ALONG R66, TO ESHOWE, INTO	
	RETURN			
	BALLITO, PROCI	EED ALONG M4 TO DURBAN, RIGHT INTO	ND ALONG JOHN ROSS HIGHWAY, INTO AND ARGYLE ROAD, LEFT INTO UMGENI ROAD, RI O ALBERT STREET, UMGENI ROAD TO CRABE	
12.28	KZPRERC27280	38 - DURBAN TO STANDERTON.		
	STREET), INTO I INTO LYELL STR MBEKI DRIVE, IN	N3, PASS MOOI RIVER OFF RAMP AND TU REET, LYELL STREET BECOMES N11, PASS		
	RETURN ROUTE			
	TAMBO STREET MENTIONED BE	, LEFT TO N11 OFF RAMP AND TURN LEFT	D MONANI MASIYELA STREET, LEFT TO VRY 3 TO R103, PASS ROOSBOM AND COLENSO O INTO JOHANNES NKOSI (ALICE STREET), LEF	FF RAMP AND LEFT TO N3, PASS ALL PLACES
12.29	KZPRERC27282	83 - DURBAN TO WITBANK.		
	STREET), INTO I	N3, PASS MOOI RIVER OFF RAMP AND TUR REET, LYELL STREET BECOMING N11, PAS	RN RIGHT TO R103, PASS COLENSO, PASS RC S LADYSMITH, PASS NEWCASTLE, PASS CHA	ES INGUCE, RIGHT DAVID WEBSTER (LEOPOLD JOSBOM OFF RAMP AND TURN RIGHT TO N11, IRLESTOWN, PASS VOLKSRUST, PASS O BEAUTY AVENUE, TO DUVAN TAXI RANK IN
	RETURN ROUTE	Ε.		
	AND LEFT TO R	103, PASS ROOSBOM AND COLENSO OFF	STREET, LEFT TO R544, RIGHT TO M35, LEFT RAMP AND LEFT TO N3, LEFT TO OLD DUTCH IGENI ROAD, LEFT TO CRABBE STREET TAXI	ROAD, INTO JOHANNES NKOSI (ALICE
12.30	KZPRERC27285	77 - DURBAN TO VEREENIGING		
	STREET), INTO I	N3, PASS PIETERMARITZBURG, PASS MOO	JE, BECOMES EPSOM ROAD, WHICH BECOMI DI RIVER, PASS HARRISMITH, PASS WARDEN, D VEREENIGING TAXI RANK (RS022) AND RET	ES INGUCE, RIGHT DAVID WEBSTER (LEOPOLD LEFT TO R54, LEFT TO R42, RIGHT TO URN ON THE SAME ROUTE.
	RETURN ROUTE	<u>:</u>		
		EFT TO OLD DUTCH ROAD, INTO JOHANNE		ABOVE MENTIONED PLACES THAT ARE ON THE ALBERT STREET), INTO UMGENI ROAD, LEFT TO

	<b>transport</b> Department:         Transport         Province of KwaZulu-Natal		GAZETTE LGKZNG10-2023-JUN REGION: ALL	
1)	Application Number: APP0156840	2)	Gazette Number: LGKZNG10-2023-JUN	
3)	Applicant: DT MANZI ID NO. 6105105806088 Association: DURBAN LONG DISTANCE TAXI ASSOCIATION	4)	Applicant Address: 32 UMNGENI ROAD 273 UMNGENI CENTRE DURBAN	
5)	Existing Licence Holder: NOT APPLICABLE ID NO. NOT APPLICABLE	6)	4001 Existing Licence Holder Address: NOT APPLICABLE	
7)	Type of application: NEW OPERATING LICENCE	8)	Operating Licence Number: NOTAVAILABLE	
') 9)	Vehicle Type: MINIBUS	0) 10)	1 X 15 (SEATED) + 0 (STANDING)	
11)	Region: DURBAN CENTRAL	10)		
12.1	21004R11008Z10049758 - DURBAN TO JOHANNESBURG			
	FROM APPROVED TAXI RANK IN DURBAN TO WANDERERS STREET, J	JOHANNESBUF	RG TO PARK CITY TAXI RANK NO. 2 DIRECT AND RETURN.	
	ROUTE: FROM CRABBE STREET / OSBORNE STREET TAXI RANK INTO ALONG N3 BY PASSING PIETERMARTIZBURG, HARRISMITH TO M2 WE TROY STREET, PLAIN STREET, WANDERERS STREET, TO WANDERER	EST JOHANNES	SBURG, INTO AND ALONG HARROW ROAD, ANDERSON STREET,	
	RETURN TRIP.			
	ROUTE: FROM WANDERERS STREET TAXI RANK INTO PLAIN STREET AND ALONG M2 EAST, INTO AND ALONG N3 PASSING HARRISMITH, A LEFT INTO ALBERT STREET, UMGENI ROAD INTO CRABBE STREET / (	ND PIETERMA	RITZBURG TO DURBAN, INTO OLD DUTCH ROAD, ALICE STREET,	
12.2	21004R21004R00049732 - DURBAN TO KRANSKOP FROM CARTWRIGHT FLATS TAXI RANK, INTO UMGENI ROAD TURN INTO ARGYLE ROAD AND JOIN M4 PROCEED TO N2 AT BALLITO, PROCEED ALONG N2 INTO AND ALONG R74 BY PASSING STANGER TO KRANSKOP, RIGHT INTO MAIN ROAD KRANSKOP TO KRANSKOP TAXI RANK AND RETURN.			
	FROM KRANSKOP TAXI RANK, INTO MAIN ROAD, INTO AND ALONG R ALONG M4 TO DURBAN, RIGHT INTO ARGYLE ROAD, LEFT INTO UMGI INTO ALICE STREET, LEFT INTO ALBERT STREET TO CARTWRIGHT FI	ENI ROAD, RIG	HT INTO LEOPOLD STREET, RIGHT INTO WARWICK AVENUE, RIGHT	
12.3	21004R21004R00049746 - DURBAN TO MANGUZA FROM APPROVED TAXI RANKS IN DURBAN TO APPROVED TAXI RANKS IN MANGUZA DIRECT AND RETURN.			
	FROM CARTWRIGHT FLATS TAXI RANK INTO UMGENI ROAD TURN IN N2, INTO AND ALONG R38, INTO AND ALONG R38 BY PASSING JOZINI TO KWANGWANSE TAXI RANK AND RETURN.			
	RETURN			
	FROM KWANGWANASE TAXI RANK INTO MAIN ROAD, INTO AND ALON BALLITO, PROCEED ALONG M4 TO DURBAN, RIGHT INTO ARGYLE STI WARWICK AVENUE, RIGHT INTO ALICE STREET, LEFT INTO ALBERT S	REET, LEFT IN	TO UMGENI ROAD, RIGHT INTO LEOPOLD STREET, RIGHT INTO	
12.4	21004R21004R00049751 - DURBAN TO PONGOLA APPROVED TAXI RANKS IN DURBAN TO APPROVED TAXI RANKS IN PA			
	FROM CARTWRIGHT FLATS TAXI RANK, INTO UMGENI ROAD, INTO AF PONGOLA, TURNING INTO PONGOLA TAXI RANK AND RETURN.			
	RETURN			
	FROM PONGOLA TAXI RANK, INTO AND ALONG N2, JOIN M4 AT BALLI' UMGENI ROAD, RIGHT INTO LEOPOLD STREET, RIGHT INTO WARWIC CARTWRIGHT FLATS TAXI RANK.			
12.5	21004R21004R00049757 - DURBAN TO FICKSBURG FROM APPROVED TAXI RANK IN DURBAN TO APPROVED TAXI RANK I FORWARD TRIP	IN FICKSBURG	DIRECT AND RETURN	
	ROUTE: FROM CARTWRIGHT FLATS TAXI RANK INTO AND ALONG UM HARRISMITH INTO AND ALONG R712, INTO AND ALONG R711 VIA FOL AND ALONG TOORN STREET TO TAXI RANK IN FICKSBURG AND RETU	JRIESBERG, IN		
	RETURN TRIP.			
	ROUTE: FROM FICKSBURG TAXI RANK INTO AND ALONG TOORN STR FICKSBURG, INTO AND ALONG R712 TO HARRISMITH INTO AND ALON STREET, INTO CARTWRIGHT FLATS TAXI RANK.			
	ALTERNATIVELY: VIA PINETOWN ON RETURN TRIPS TO DURBAN (DR FROM FICKSBURG TAXI RANKTO N3 INTO AND ALONG M13 TO PINE M13, JOIN N3 AT PARADISE VALLEY INTO AND ALONG N3 TO DURBAN CARTWRIGHT FLATS TAXI RANK. NO PASSENGERS TO BE PICKED UP IN PINETOWN.	TOWN INTO A	ND ALONG OLD MAIN ROAD RIGHT INTO CROMPTON STREET TO	
12.6	21004R21004R00049761 - CHARTER SERVICE: DURBAN TO POINTS WITHIN THE PROVINCE OF KZN ONLY. NO PICKI		ITING DOWN OF PASSENGERS EN ROUTE	

		transport			
4		Transport Province of KwaZulu-Natal	REGION: ALL		
12.7	21004R21007X10	0049753 - DURBAN TO HLABISA		Í	
	FROM CRABBE	STREET TAXI RANK LEFT INTO OSBORN	E STREET, INTO FIRST AVENUE / STAMFORDHILL ROAD INTO ARGYLE ROAD JOIN M4 8618 AT MTUBATUBA, INTO AND ALONG R618 TO TAXI RANK AT HLABISA AND RETURN.		
	ROAD, LEFT INT	FROM HLABISA TAXI RANK INTO AND ALONG R618, INTO AND ALONG N2, JOIN M4 AT BALLITO, PROCEED ALONG M4 TO DURBAN, RIGHT INTO ARGYLE ROAD, LEFT INTO UMGENI ROAD, RIGHT INTO LEOPOLD STREET, RIGHT INTO WARWICK AVENUE, RIGHT INTO ALICE STREET, LEFT INTO ALBERT STREET, UMGENI ROAD TO CRABBE STREET TAXI RANK.			
12.8	21004R2100BF10	0049739 - DURBAN TO LADYSMITH/ EMN	AMBITHI		
			REET INTO FIRST AVENUE, JOIN EPSOME ROAD, UMGENI ROAD INTO LEOPOLD STREET, JOI COLENSO JOIN N11 INTO LADYSMITH AND TURN AT QUEEN STREET TO LADYSMITH TAXI RA		
	OLD DUTCH RO	AD, ALICE STREET, LEFT INTO ALBERT S	O N11, INTO AND ALONG R103, JOIN N3 AT COLENSO, INTO AND ALONG N3 TO DURBAN, INT STREET, UMGENI ROAD TO CRABBE STREET TAXI RANK.	0	
12.9			D TAXI RANK IN MANDINI DIRECT AND RETURN		
	ALONG N2 UNTI		IGENI ROAD TURN INTO ARGYLE ROAD AND JOIN M4 PROCEED TO N2 AT BALLITO, INTO AN VALL TO R102, INTO AND ALONG R102 TO R258 INTO MANDINI, INTO AND ALONG MAIN ROAD I RANK AND RETURN.		
	RETURN TRIP.				
	ALONG R245, IN	TO N2, JOIN M4 AT BALLITO, PROCEED	AIN ROAD FROM AMATIKULU, INTO R258, INTO AND ALONG R102 VIA DARNALL INTO AND ALONG M4 TO DURBAN, RIGHT INTO ARGYLE ROAD, LEFT INTO UMGENI ROAD, RIGHT INTO HT INTO ALICE STREET, LEFT INTO ALBERT STREET TO CARTWRIGHT FLATS TAXI RANK.		
12.10		0049737 - DURBAN TO NEWCASTLE			
	ALONG N3 AND		REET, INTO FIRST AVENUE INTO EPSOME ROAD AND TURN INTO LEOPOLD STREET, INTO AN ND ALONG R103, INTO AND ALONG N11 TO NEWCASTLE, TURN INTO ALLEN STREET, INTO STLE TAXI RANK AND RETURN.	1D	
	RETURN FROM NEWCAS R103, JOIN N3 A	TLE TAXI RANK INTO VOORTREKKER ST T COLENSO, INTO AND ALONG N3 TO D	REET, INTO KIRKLAND STREET, INTO ALLEN STREET, INTO AND ALONG N11, INTO AND ALOI JRBAN, INTO OLD DUTCH ROAD, ALICE STREET	٩G	
12.11			D TAXI RANK IN STANGER DIRECT AND RE TURN		
	ROUTE: FROM CARTWRIGHT FLATS TAXI RANK INTO UMGENI ROAD TURN INTO ARGYLE ROAD AND JOIN M4, INTO AND ALONG M4, INTO R214 VIA UMHLALI, JOIN R102 VIA SHAKASKRAAL TURN INTO CHIEF ALBERT LUTHULI STREET INTO BALCOMBE ROAD TO KWA DUKUZA/STANGER TAXI RANK AND RETURN.				
	RETURN TRIP.				
	INTO R214 VIA L INTO WARWICK	JMHLALI , INTO AND ALONG M4 TO DURE AVENUE, RIGHT INTO ALICE STREET LE	D BALCOMBE ROAD, INTO CHIEF ALBERT LUTHULI STREET, JOIN THE R102 VIA SHAKASKRA4 IAN, INTO ARGYLE ROAD, LEFT INTO UMGENI ROAD, RIGHT INTO LEOPOLD STREET, RIGHT FT INTO ALBERT STREET, INTO CARTWRIGHT FLATS TAXI RANK.	۸L,	
12.12		0049749 - DURBAN TO MKUZE ED TAXI RANK IN DURBAN TO APPROVE	D TAXI RANK IN MKUZE DIRECT AND RETURN.		
		IGHT FLATS TAXI RANK INTO UMGENI R MKUZE MAIN ROAD, INTO EAGLE AVENU	DAD TURN INTO ARGYLE ROAD AND JOIN M4 PROCEED TO N2 AT BALLITO, INTO AND ALONG IE TO MKUZE TAXI RANK AND RETURN.	3	
	RETURN				
	RIGHT INTO ARC		AIN ROAD, INTO AND ALONG N2, JOIN M4 AT BALLITO, PROCEED ALONG M4 TO DURBAN, RIGHT INTO LEOPOLD STREET, RIGHT INTO WARWICK AVENUE, RIGHT INTO ALICE STREET, XI RANK.		
12.13		0049743 - DURBAN TO MELMOTH ED TAXI RANKS IN DURBAN TO APPROV	ED TAXI RANK IN MELMOTH DIRECT AND RETURN.		
			IE, INTO FIRST AVENUE / STAMFORDHILL ROAD INTO ARGYLE ROAD JOIN M4 PROCEED TO I DNG R66 TO MELMOTH, INTO AND VICTORIA STREET TO MELMOTH TAXI RANK AND RETURN		
	RETURN				
	DURBAN, RIGHT STREET, LEFT II	INTO ARGYLE ROAD, LEFT INTO UMGE NTO ALBERT STREET, INTO UMGENI RO	TO AND ALONG R66, INTO AND ALONG N2, JOIN M4 AT BALLITO; PROCEED ALONG M4 TO NI ROAD, RIGHT INTO LEOPOLD STREET, RIGHT IN TO WARWICK AVENUE, RIGHT INTO ALIC! AD TO CRABBE STREET TAXI RANK.	Ξ	
12.14		0049740 - DURBAN TO GINGINDLOVU			
	ROAD JOIN M4 F	PROCEED TO N2 AT BALLITO, PROCEED	ANK, INTO OSBORNE STREET, INTO FIRST AVENUE / STAMFORDHILL ROAD INTO ARGYLE ALONG THE N2 TO R258, INTO AND ALONG R258, INTO AND ALONG ROAD R102 TO MAIN ET TO GINGINDLOVU TAXI RANK AND RETURN.		
	BALLITO, PROCI	EED ALONG M4 TO DURBAN, RIGHT INT	INTO MAIN STREET, INTO AND ALONG R102, INTO AND ALONG R258, INTO N2, JOIN M4 AT ) ARGYLE ROAD, LEFT INTO UMGENI ROAD, RIGHT INTO LEOPOLD STREET, RIGHT INTO ITO ALBERT STREET, INTO UMGENI ROAD TO CRABBE STREET TAXI RANK.		

		transport	GAZETTE
2		Department:	
		Transport	REGION: ALL
	AND	Province of KwaZulu-Natal	REGION: ALL
12.15			KI RANK IN MTUBATUBA DIRECT AND RETURN
	PROCEED TO N	2 AT BALLITO, INTO AND ALONG N2 TO BHOB	ORNE STREET INTO FIRST AVENUE / STAMFORDHILL ROAD INTO ARGYLE ROAD JOIN M4 OZA ROAD (MTUBATUBA) INTO AND ALONG BHOBOZA ROAD, INTO AND ALONG O AND ALONG NYATHI ROAD TO MTUBATUBA TAXI RANK AND RETURN.
	RETURN TRIP.		
	INTO AND ALON INTO UMGENI R	IG BHOBOZA ROAD, INTO AND ALONG N2, JO	/ATHI ROAD, INTO AND ALONG JOHN ROSS ROAD, INTO AND ALONG RIVERVIEW ROAD, IN M4 AT BALLITO, PROCEED ALONG M4 TO DURBAN, RIGHT INTO ARGYLE ROAD, LEFT INTO WARWICK AVENUE, RIGHT INTO ALICE STREET, LEFT INTO ALBERT STREET,
12.16		1049752 - DURBAN TO NONGOMA ED TAXI RANK IN DURBAN TO APPROVED TA	(I RANK IN NONGOMA .
	FORWARD TRIP	<u>.</u>	
	M4 PROCEED TO		)RNE STREET, INTO FIRST AVENUE / STAMFORDHILL ROAD INTO ARGYLE ROAD AND JOIN 66, INTO AND ALONG R66 BY PASSING ESHOWE, INTO AND ALONG R34, TURN TO R66 TO ND RETURN.
	RETURN TRIP.		
	AND ALONG N2, STREET, RIGHT	, JOIN M4 AT BALLITO, PROCEED ALONG M4 T INTO WARWICK AVENUE, RIGHT INTO ALICE	SSING ULUNDI, INTO AND ALONG R34, INTO AND ALONG R66 BY PASSING ESHOWE, INTO TO DURBAN, RIGHT INTO ARGYLE ROAD, LEFT INTO UMGENI ROAD, RIGHT INTO LEOPOLD STREET, LEFT INTO ALBERT STREET, UMGENI ROAD, TO CRABBE STREET TAXI RANK.
12.17		0049733 - DURBAN TO DUNDEE	
	N3 AND PROCE		, INTO FIRST AVENUE JOIN EPSOME ROAD, UMGENI ROAD INTO LEOPOLD STREET JOIN R103, JOIN N11 PROCEED TO R692 TO DUNDEE INTO AND ALONG R68, INTO DUNDEE ) RETURN.
			NTO AND ALONG R692, INTO AND ALONG N11, INTO AND ALONG R103, JOIN N3 AT DAD, ALICE STREET, LEFT INTO ALBERT STREET, UMGENI ROAD TO CRABBE STREET
12.18		0049745 - DURBAN TO BABANANGO ED TAXI RANK IN DURBAN TO APPROVED TA〉	KI RANK IN BABANANGO DIRECT AND RETURN.
			TURN INTO ARGYLE ROAD AND JOIN M4 PROCEED TO N2 AT BALLITO, INTO AND ALONG IG R68 TO TAXI RANK AT BABANANGO AND RETURN.
	RETURN TRIP		
	INTO ARGYLE R		AND ALONG R66, INTO N2, JOIN M4 AT BALLITO; PROCEED ALONG M4 TO DURBAN, RIGHT LEOPOLD STREET, RIGHT INTO WARWICK AVENUE, RIGHT INTO ALICE STREET, LEFT
12.19		0049756 - DURBAN TO VRYHEID ED TAXI RANK IN DURBAN TO APPROVED TA) 9.	(I RANK IN VRYHEID DIRECT AND RETURN
	BALLITO INTO A		ORNE STREET, INTO FIRST AVENUE, STAMFORDHILL ROAD JOIN M4 PROCEED TO N2 AT O AND ALONG R34 VIA MELMOTH AND CONTINUE TO VRYHEID EAST ON R34 JOIN EID TAXI RANK AND RETURN.
	RETURN TRIP.		
	ALONG R66 VIA UMGENI ROAD,	GINGINDLOVU, INTO AND ALONG N2, JOIN M	NTO STRETCH STREET, INTO R34 WEST, INTO AND ALONG R34 VIA MELMOTH, INTO AND 4 AT BALLITO, PROCEED ALONG M4 TO DURBAN, RIGHT INTO ARGYLE ROAD, LEFT INTO WARWICK AVENUE, RIGHT INTO ALICE STREET, LEFT INTO ALBERT STREET, UMGENI
		RIP IS THE FORWARD TRIP IN REVERSE SAVE	AND EXCEPT WHERE ONE WAY STREETS IN CITY AREAS DO NOT ALLOW THIS TO THAT OF THE FORWARD TRIP AND AS PRESCRIBED BY THE RELEVANT LOCAL
12.20	21004R2207TM1	0049736 - DURBAN TO HLUHLUWE	
	N2 AT BALLITO,		, INTO FIRST AVENUE / STAMFORDHILL ROAD INTO ARGYLE ROAD JOIN M4 PROCEED TO INTO MAIN ROAD HLULUWE, INTO HLULUWE TAXI RANK AND RETURN.
	RIGHT INTO ARC		ONG R22, INTO AND ALONG N2, JOIN M4 AT BALLITO; PROCEED ALONG M4 TO DURBAN, T INTO LEOPOLD STREET, RIGHT INTO WARWICK AVENUE, RIGHT INTO ALICE STREET, E STREET TAXI RANK
12.21	21004R2207W31	10049734 - DURBAN TO RICHARDS BAY	
	N2 AT BALLITO,		; INTO FIRST AVENUE / STAMFORDHILL ROAD INTO ARGYLE ROAD JOIN M4 PROCEED TO NG R34 (JOHN ROSS HIGHWAY), INTO AND ALONG BULLION ROAD, INTO KRUGER RAND
	ALONG N2, JOIN	M4 AT BALLITO, PROCEED ALONG M4 TO DU	), INTO AND ALONG BULLION ROAD, ALONG R34 (JOHN ROSS HIGHWAY), INTO AND JRBAN, RIGHT INTO ARGYLE ROAD, LEFT INTO UMGENI ROAD, RIGHT INTO LEOPOLD STREET, LEFT INTO ALBERT STREET, INTO UMGENI ROAD INTO CRABBE STREET TAXI

		transport		GAZETTE
2		Department:		
		Transport		REGION: ALL
	SUSTAILUE SUS	Province of KwaZulu-Natal		REGION. ALL
12.22		0049741 - DURBAN TO EMPANGENI ED TAXI RANK IN DURBAN TO APPROVEI	D TAXI RANKS IN EMPANGENI DIRECT AND RETUR	RN.
	N2 AT BALLITO,		REET, INTO FIRST AVENUE / STAMFORDHILL ROA ALONG R66 BY PASSING GINGINDLOVU, INTO AL RANK AND RETURN.	
	RETURN			
	AND ALONG N2	, JOIN M4 AT BALLITO, PROCEED ALONG	IN ROSS HIGHWAY, RIGHT INTO R102, INTO AND / M4 TO DURBAN, RIGHT INTO ARGYLE ROAD, LEF LICE STREET, LEFT INTO ALBERT STREET, INTO I	T INTO UMGENI ROAD, RIGHT INTO LEOPOLD
	N2 AT BALLITO,		REET, INTO FIRST AVENUE / STAMFORDHILL ROA ALONG R66 BY PASSING GINGINDLOVU INTO AND L AND RETURN.	
	RETURN			
	N2, JOIN M4 AT INTO WARWICK	BALLITO, PROCEED ALONG M4 TO DURE AVENUE, RIGHT INTO ALICE STREET, LE	INER ROAD, INTO AND ALONG R102, INTO AND AL IAN, RIGHT INTO ARGYLE ROAD, INTO UMGENI R FT INTO ALBERT STREET, INTO UMGENI ROAD T	DAD, RIGHT INTO LEOPOLD STREET, RIGHT
12.23		10049760 - DURBAN TO WELKOM.		
	HARRISMITH, IN	TO AND ALONG N5 VIA BETHLEHEM, SE	D ALONG UMGENI ROAD, RIGHT INTO AND ALON NEKAL, INTO AND ALONG R70 VIA VENTERSBERG ROAD TO TAXI RANK IN WELKOM AND RETURN.	G LEOPOLD STREET INTO AND ALONG N3 TO 5, INTO AND ALONG R73 VIA VIRGINIA INTO
	RETURN TRIP.			
	AND ALONG R7	0 VIA VENTERSBERG, INTO AND ALONG	MOTHUSI ROAD, INTO AND ALONG POWER ROAI N5 VIA SENEKAL AND BETHLEHEM, INTO HARRISI STREET, INTO CARTWRIGHT FLATS TAXI RANK.	
	ALTERNATIVEL	Y: VIA PINETOWN ON RETURN TRIPS TO	DURBAN (DROP PASSENGERS ONLY).	
			FOWN INTO AND ALONG OLD MAIN ROAD RIGHT II FO OLD DUTCH ROAD, ALICE STREET TO CARTWE	
	NO PASSENGER NB: RETURN JO	RS TO BE PICKED UP IN PINETOWN.		
	THE RETURN TH	RIP IS THE FORWARD TRIP IN REVERSE	SAVE AND EXCEPT WHERE ONE WAY STREETS II TO THAT OF THE FORWARD TRIP AND AS PRESCI	
12.24			) TAXI RANK IN QWAQWA DIRECT AND RETURN	
			D ALONG UMGENI ROAD, INTO AND ALONG LEOF D ALONG R57 TO PHUTHADITJABA INTO AND ALO	
	<b>ALTERNATIVEL</b>	YINTO AND ALONG N3 TO R74, INTO A T TO QWAQWA TAXI RANK AND RETURN	ND ALONG R74, TO R712, INTO AND ALONG R712,	INTO AND ALONG R57 TO PHUTHADITJABA,
	RETURN TRIP.			
			IAMPOI STREET, INTO AND ALONG R57, INTO AND STREET, LEFT INTO ALBERT STREET, INTO CART	
	ALTERNATIVEL	Y: VIA PINETOWN ON RETURN TRIPS TO	DURBAN (DROP PASSENGERS ONLY).	
	M13, JOIN N3 AT CARTWRIGHT F		/13 TO PINETOWN INTO AND ALONG OLD MAIN R 3 TO DURBAN INTO OLD DUTCH ROAD, ALICE STF	
12.25	2206LS2206YW1	10049731 - DURBAN TO MAHLABATHINI		
	PROCEED TO N	2 AT BALLITO, INTO AND ALONG N2 TO F	REET, INTO FIRST AVENUE / STAMFORDHILL ROA 166, INTO AND ALONG R66 BY PASSING ESHOWE, 12T TO ULUNDI TAXI RANK AND RETURN.	
	ESHOWE, INTO	AND ALONG N2, JOIN M4 AT BALLITO, PF STREET, RIGHT INTO WARWICK AVENUE	EET, INTO AND ALONG R66, INTO AND ALONG R34 COCEED ALONG M4 TO DURBAN, RIGHT INTO ARG E, RIGHT INTO ALICE STREET, LEFT INTO ALBERT	SYLE ROAD, LEFT INTO UMGENI ROAD, RIGHT
12.26		0053699 - DURBAN TO GINGINDLOVU		
			TAXI RANK IN GINGINDLOVU DIRECT AND RETU	
	PROCEED TO N		RNE STREET, INTO FIRST AVENUE/STAMFORDHII TO R258, INTO AND ALONG R258, INTO AND ALOI GINDLOVU TAXI RANK AND RETURN.	
	RETURN TRIP.			
	DURBAN, RIGHT		REET, INTO AND ALONG R258, INTO N2, JOIN M4 A NI ROAD, RIGHT INTO LEOPOLD STREET, RIGHT II AD TO CRABBE STREET TAXI RANK.	

	24			• • <b></b> -
		transport		GAZETTE
		Department:		LGKZNG10-2023-JUN
		Transport		REGION: ALL
	SUSIKANG SANK	Province of KwaZulu-Natal		REGION. ALL
12.27		1049748 - DURBAN TO ESHOWE ED TAXI RANK IN DURBAN TO APPROVED TAXI RANI	( IN ESHOWE DIRECT AND RETURN.	
	PROCEED TO N	STREET TAXI RANK, LEFT INTO OSBORNE STREET   2 AT BALLITO, CONTINUE ALONG N2 TO R66, INTO A 0 TO ESHOWE TAXI RANK AND RETURN.		
	RETURN			
	BALLITO, PROCI	TAXI RANK INTO OSBORNE ROAD, INTO AND ALON EED ALONG M4 TO DURBAN, RIGHT INTO ARGYLE F IUE, RIGHT INTO ALICE STREET, LEFT INTO ALBERT	OAD, LEFT INTO UMGENI ROAD, RIG	GHT INTO LEOPOLD STREET, RIGHT INTO
12.28	KZPRERC27280	38 - DURBAN TO STANDERTON.		
	FROM OSBORNE ROAD TAXI RANK, LEFT TO FIRST AVENUE, BECOMES EPSOM ROAD, WHICH BECOMES INGUCE, RIGHT DAVID WEBSTER (LEOPOLD STREET), INTO N3, PASS MOOI RIVER OFF RAMP AND TURN RIGHT TO R103, PASS COLENSO, PASS ROOSBOM OFF RAMP AND TURN RIGHT TO N11, INTO LYELL STREET, LYELL STREET BECOMES N11, PASS NEWCASTLE, LEFT TO ADELADE TAMBO STREET, PASS VOLKSRUST, RIGHT TO GOVAN MBEKI DRIVE, INTO R23 PASS PERDEKOP, R23 BECOMES R546, RIGHT TO VRY STREET, RIGHT TO BURGER STREET INTO BURGER STREET INTO BURGER STREET INTO BURGER STREET TAXI RANK.			
	RETURN ROUTE	<u>.</u>		
	FROM STANDERTON TAXI RANK IN BURGER STREET, INTO MONANI MASIYELA STREET, LEFT TO VRY STREET, LEFT TO R23, RIGHT TO ADELADE TAMBO STREET, LEFT TO N11 OFF RAMP AND TURN LEFT TO R103, PASS ROOSBOM AND COLENSO OFF RAMP AND LEFT TO N3, PASS ALL PLACES MENTIONED BEFORE ON N3, LEFT TO OLD DUTCH ROAD, INTO JOHANNES NKOSI (ALICE STREET), LEFT TO INGCUCE (ALBERT STREET), INTO UMINGENI ROAD, LEFT TO CRABBE STREET TAXI RANK.			
12.29	KZPRERC27282	33 - DURBAN TO WITBANK.		
	STREET), INTO I INTO LYELL STR	E ROAD TAXI RANK, LEFT TO FIRST AVENUE, BECO 13, PASS MOOI RIVER OFF RAMP AND TURN RIGHT LEET, LYELL STREET BECOMING N11, PASS LADYSN ASS ERMELO, PASS HENDRINA, LEFT TO R38, RIGH	TO R103, PASS COLENSO, PASS RO MITH, PASS NEWCASTLE, PASS CHAI	OSBOM OFF RAMP AND TURN RIGHT TO N11, RLESTOWN, PASS VOLKSRUST, PASS
	RETURN ROUTE			
	AND LEFT TO R	AXI RANK IN WITBANK, LEFT TO BEAUTY STREET, L 103, PASS ROOSBOM AND COLENSO OFF RAMP ANI TO INGCUCE (ALBERT STREET), INTO UMNGENI RO.	D LEFT TO N3, LEFT TO OLD DUTCH	ROAD, INTO JOHANNES NKOSI (ALICE
12.30	KZPRERC27285	77 - DURBAN TO VEREENIGING		
	STREET), INTO I	E ROAD TAXI RANK, LEFT TO FIRST AVENUE, BECO N3, PASS PIETERMARITZBURG, PASS MOOI RIVER, ZOG STREET, LEFT TO UNION STREET, TO VEREEN	PASS HARRISMITH, PASS WARDEN,	LEFT TO R54, LEFT TO R42, RIGHT TO
	RETURN ROUTE			
		GING TAXI RANK (RS022), RIGHT TO GENERAL HER` EFT TO OLD DUTCH ROAD, INTO JOHANNES NKOSI T TAXI RANK.		

×	× 100 100			
2		transport		GAZETTE
2		Department: Transport		LGKZNG10-2023-JUN
-	ALTERNA AND	Province of KwaZulu-Natal		REGION: ALL
1)	Application Nur	nber: APP0156849	2)	Gazette Number: LGKZNG10-2023-JUN
3)	Applicant: M NA ID NO. 57021653 Association: DU		4)	Applicant Address: 273 UMNGENI CENTER 32 UMNGENI ROAD DURBAN
5)	Existing Licence ID NO. NOT APP	e Holder: NOT APPLICABLE °LICABLE	6)	4001 Existing Licence Holder Address: NOT APPLICABLE
7)	Type of applicat	tion: NEW OPERATING LICENCE	8)	Operating Licence Number: NOTAVAILABLE
9)	Vehicle Type: M		10)	1 X 15 (SEATED) + 0 (STANDING)
11)	Region: DURBA			
12.1		0049758 - DURBAN TO JOHANNESBURG ED TAXI RANK IN DURBAN TO WANDERERS STREET, JOH	HANNESBUF	RG TO PARK CITY TAXI RANK NO. 2 DIRECT AND RETURN.
	ALONG N3 BY P	CRABBE STREET / OSBORNE STREET TAXI RANK INTO F ASSING PIETERMARTIZBURG, HARRISMITH TO M2 WEST PLAIN STREET, WANDERERS STREET, TO WANDERERS	<b>F JOHANNES</b>	IE, EPSOME ROAD, UMGENI ROAD, LEOPOLD STREET, INTO AND BURG, INTO AND ALONG HARROW ROAD, ANDERSON STREET, XI RANK JOHANNESBURG AND RETURN.
	RETURN TRIP.			
	AND ALONG M2		PIETERMA	T, ANDERSON STREET, INTO AND ALONG HARROW ROAD, INTO RITZBURG TO DURBAN, INTO OLD DUTCH ROAD, ALICE STREET, EET TAXI RANK.
12.2	FROM CARTWR			OAD AND JOIN M4 PROCEED TO N2 AT BALLITO, PROCEED ALONG ROAD KRANSKOP TO KRANSKOP TAXI RANK AND RETURN.
	ALONG M4 TO D		I ROAD, RIG	S STANGER, INTO AND ALONG N2, JOIN M4 AT BALLITO, PROCEED HT INTO LEOPOLD STREET, RIGHT INTO WARWICK AVENUE, RIGHT IK.
12.3		0049746 - DURBAN TO MANGUZA ED TAXI RANKS IN DURBAN TO APPROVED TAXI RANKS I	IN MANGUZ	A DIRECT AND RETURN.
	N2, INTO AND A			)AD AND JOIN M4 PROCEED TO N2 AT BALLITO, INTO AND ALONG NG R22 TO KWANGWANASE, INTO MAIN ROAD KWANGWANASE
	RETURN			
	FROM KWANGWANASE TAXI RANK INTO MAIN ROAD, INTO AND ALONG R22, INTO AND ALONG R38 PASSING JOZINI, INTO AND ALONG N2, JOIN M4 A' BALLITO, PROCEED ALONG M4 TO DURBAN, RIGHT INTO ARGYLE STREET, LEFT INTO UMGENI ROAD, RIGHT INTO LEOPOLD STREET, RIGHT INTO WARWICK AVENUE, RIGHT INTO ALICE STREET, LEFT INTO ALBERT STREET, TO CARTWRIGHT FLATS TAXI RANK.			
12.4		0049751 - DURBAN TO PONGOLA (I RANKS IN DURBAN TO APPROVED TAXI RANKS IN PON	IGOLA DIRE	CT AND RETURN.
		IGHT FLATS TAXI RANK, INTO UMGENI ROAD, INTO ARG' NING INTO PONGOLA TAXI RANK AND RETURN.	YLE ROAD J	OIN M4 PROCEED TO N2 AT BALLITO, INTO AND ALONG N2 TO
	RETURN			
	UMGENI ROAD,			ALONG M4 TO DURBAN, RIGHT INTO ARGYLE ROAD, LEFT INTO GHT INTO ALICE STREET LEFT INTO ALBERT STREET, INTO
12.5		0049757 - DURBAN TO FICKSBURG ED TAXI RANK IN DURBAN TO APPROVED TAXI RANK IN I '	FICKSBURG	DIRECT AND RETURN
	HARRISMITH IN		IESBERG, IN	GHT INTO AND ALONG LEOPOLD STREET INTO AND ALONG N3 TO ITO AND ALONG R26 TO FICKSBURG, INTO MC CABE STREET, INTO
	RETURN TRIP.			
	FICKSBURG, INT			CABE STREET INTO AND ALONG R26, INTO AND ALONG R711 VIA 3AN, INTO OLD DUTCH ROAD, ALICE STREET, LEFT INTO ALBERT
	FROM FICKSBU M13, JOIN N3 AT CARTWRIGHT F		OWN INTO A	RS ONLY): ND ALONG OLD MAIN ROAD RIGHT INTO CROMPTON STREET TO ITCH ROAD, ALICE STREET LEFT INTO ALBERT STREET TO
12.6		0049761 - CHARTER SERVICE: DINTS WITHIN THE PROVINCE OF KZN ONLY. NO PICKING	UP OR SET	TING DOWN OF PASSENGERS EN ROUTE.

2	transport       Department:       Transport	GAZETTE LGKZNG10-2023-JUN			
4	Province of KwaZulu-Natal	REGION: ALL			
2.7	21004R21007X10049753 - DURBAN TO HLABISA FROM CRABBE STREET TAXI RANK LEFT INTO OSBORNE STREET, INTO FIRST AVENUE / STAMFORDHILL ROAD INTO ARGYLE ROAD JOIN M4 PROCEED TO N2 AT BALLITO, INTO AND ALONG N2 TO R618 AT MTUBATUBA, INTO AND ALONG R618 TO TAXI RANK AT HLABISA AND RETURN.				
	FROM HLABISA TAXI RANK INTO AND ALONG R618, INTO AND ALONG N2, JOIN M4 AT BALLITO, PROCEED ALONG M4 TO DURBAN, RIGHT INTO ARGYLI ROAD, LEFT INTO UMGENI ROAD, RIGHT INTO LEOPOLD STREET, RIGHT INTO WARWICK AVENUE, RIGHT INTO ALICE STREET, LEFT INTO ALBERT ISTREET. UMGENI ROAD TO CRABBE STREET TAXI RANK.				
2.8	21004R2100BF10049739 - DURBAN TO LADYSMITH/ EMNAMBITHI				
		RT AVENUE, JOIN EPSOME ROAD, UMGENI ROAD INTO LEOPOLD STREET, JOIN N N11 INTO LADYSMITH AND TURN AT QUEEN STREET TO LADYSMITH TAXI RANH			
	RETURN FROM LADYSMITH TAXI RANK INTO QUEEN STREET, INTO N11, INTO A OLD DUTCH ROAD, ALICE STREET, LEFT INTO ALBERT STREET, UMGE	ND ALONG R103, JOIN N3 AT COLENSO, INTO AND ALONG N3 TO DURBAN, INTO ENI ROAD TO CRABBE STREET TAXI RANK.			
12.9	21004R2100CQ10049742 - DURBAN TO MANDENI FROM APPROVED TAXI RANK IN DURBAN TO APPROVED TAXI RANK IN FORWARD TRIP.	N MANDINI DIRECT AND RETURN			
		URN INTO ARGYLE ROAD AND JOIN M4 PROCEED TO N2 AT BALLITO, INTO AND INTO AND ALONG R102 TO R258 INTO MANDINI, INTO AND ALONG MAIN ROAD ETURN.			
	RETURN TRIP.				
	ALONG R245, INTO N2, JOIN M4 AT BALLITO, PROCEED ALONG M4 TO	M AMATIKULU, INTO R258, INTO AND ALONG R102 VIA DARNALL INTO AND DURBAN, RIGHT INTO ARGYLE ROAD, LEFT INTO UMGENI ROAD, RIGHT INTO E STREET, LEFT INTO ALBERT STREET TO CARTWRIGHT FLATS TAXI RANK.			
12.10	21004R2100F510049737 - DURBAN TO NEWCASTLE				
		RST AVENUE INTO EPSOME ROAD AND TURN INTO LEOPOLD STREET, INTO AND 03, INTO AND ALONG N11 TO NEWCASTLE, TURN INTO ALLEN STREET, INTO NK AND RETURN.			
	RETURN FROM NEWCASTLE TAXI RANK INTO VOORTREKKER STREET, INTO KI R103, JOIN N3 AT COLENSO, INTO AND ALONG N3 TO DURBAN, INTO C	RKLAND STREET, INTO ALLEN STREET, INTO AND ALONG N11, INTO AND ALONG DLD DUTCH ROAD, ALICE STREET			
12.11	21004R22027Q10049750 - DURBAN TO STANGER FROM APPROVED TAXI RANK IN DURBAN TO APPROVED TAXI RANK IN FORWARD TRIP.	N STANGER DIRECT AND RE TURN			
		URN INTO ARGYLE ROAD AND JOIN M4, INTO AND ALONG M4, INTO R214 VIA THULI STREET INTO BALCOMBE ROAD TO KWA DUKUZA/STANGER TAXI RANK			
	RETURN TRIP.	RETURN TRIP.			
		ROAD, INTO CHIEF ALBERT LUTHULI STREET, JOIN THE R102 VIA SHAKASKRAAL YYLE ROAD, LEFT INTO UMGENI ROAD, RIGHT INTO LEOPOLD STREET, RIGHT RT STREET, INTO CARTWRIGHT FLATS TAXI RANK.			
12.12	21004R2206LS00049749 - DURBAN TO MKUZE FROM APPROVED TAXI RANK IN DURBAN TO APPROVED TAXI RANK IN	N MKUZE DIRECT AND RETURN.			
	FROM CARTWRIGHT FLATS TAXI RANK INTO UMGENI ROAD TURN INT N2 RIGHT INTO MKUZE MAIN ROAD, INTO EAGLE AVENUE TO MKUZE T	O ARGYLE ROAD AND JOIN M4 PROCEED TO N2 AT BALLITO, INTO AND ALONG TAXI RANK AND RETURN.			
	RETURN				
	FROM MKUZE TAXI RANK INTO EAGLE AVENUE, INTO MAIN ROAD, INT RIGHT INTO ARGYLE ROAD, LEFT INTO UMGENI ROAD, RIGHT INTO LE LEFT INTO ALBERT STREET TO CARTWRIGHT FLATS TAXI RANK.	O AND ALONG N2, JOIN M4 AT BALLITO, PROCEED ALONG M4 TO DURBAN, EOPOLD STREET, RIGHT INTO WARWICK AVENUE, RIGHT INTO ALICE STREET,			
12.13	21004R2206Y410049743 - DURBAN TO MELMOTH FROM APPROVED TAXI RANKS IN DURBAN TO APPROVED TAXI RANK	IN MELMOTH DIRECT AND RETURN.			
		AVENUE / STAMFORDHILL ROAD INTO ARGYLE ROAD JOIN M4 PROCEED TO N2 IELMOTH, INTO AND VICTORIA STREET TO MELMOTH TAXI RANK AND RETURN.			
	RETURN				
	FROM MELMOTH TAXI RANK INTO VICTORIA STREET, INTO AND ALON DURBAN, RIGHT INTO ARGYLE ROAD, LEFT INTO UMGENI ROAD, RIGH STREET, LEFT INTO ALBERT STREET, INTO UMGENI ROAD TO CRABBE	G R66, INTO AND ALONG N2, JOIN M4 AT BALLITO; PROCEED ALONG M4 TO IT INTO LEOPOLD STREET, RIGHT IN TO WARWICK AVENUE, RIGHT INTO ALICE E STREET TAXI RANK.			
2.14	21004R22071P10049740 - DURBAN TO GINGINDLOVU				
	FROM APPROVED TAXI RANK IN DURBAN TO APPROVED TAXI RANK IN	N GINGINDLOVU DIRECT AND RETURN			
		BORNE STREET, INTO FIRST AVENUE / STAMFORDHILL ROAD INTO ARGYLE 12 TO R258, INTO AND ALONG R258, INTO AND ALONG ROAD R102 TO MAIN DLOVU TAXI RANK AND RETURN.			
		REET, INTO AND ALONG R102, INTO AND ALONG R258, INTO N2, JOIN M4 AT AD, LEFT INTO UMGENI ROAD, RIGHT INTO LEOPOLD STREET, RIGHT INTO TREET. INTO UMGENI ROAD TO CRABBE STREET TAXI RANK			

		transport		GAZETTE
235		Department:		
R		Transport		LGKZNG10-2023-JUN
	STATUTE SUIT	Province of KwaZulu-Natal		REGION: ALL
12.15		0049747 - DURBAN TO MTUBATUBA ED TAXI RANK IN DURBAN TO APPROVED TAXI RAI	NK IN MTUBATUBA DIRECT AND RETU	RN
	ROUTE: FROM CRABBE STREET TAXI RANK, LEFT INTO OSBORNE STREET INTO FIRST AVENUE / STAMFORDHILL ROAD INTO ARGYLE ROAD JOIN M4 PROCEED TO N2 AT BALLITO, INTO AND ALONG N2 TO BHOBOZA ROAD (MTUBATUBA) INTO AND ALONG BHOBOZA ROAD, INTO AND ALONG RIVERVIEW ROAD, INTO AND ALONG JOHN ROSS ROAD, INTO AND ALONG NYATHI ROAD TO MTUBATUBA TAXI RANK AND RETURN.			
	RETURN TRIP.			
	INTO AND ALON INTO UMGENI R	ITUBATUBA TAXI RANK, INTO AND ALONG NYATHI G BHOBOZA ROAD, INTO AND ALONG N2, JOIN M4 OAD, RIGHT INTO LEOPOLD STREET, RIGHT INTO TO CRABBE STREET TAXI RANK	AT BALLITO, PROCEED ALONG M4 TO	DURBAN, RIGHT INTO ARGYLE ROAD, LEFT
12.16		049752 - DURBAN TO NONGOMA ED TAXI RANK IN DURBAN TO APPROVED TAXI RAI	NK IN NONGOMA .	
	FORWARD TRIP			
	M4 PROCEED TO	CRABBE STREET TAXI RANK LEFT INTO OSBORNE O N2 AT BALLITO, INTO AND ALONG N2 TO R66, IN VASSING ULUNDI TO NONGOMA TAXI RANK AND RI	TO AND ALONG R66 BY PASSING ESH	
	RETURN TRIP.			
	AND ALONG N2,	NONGOMA TAXI RANK, TURN INTO R66 BY PASSIN JOIN M4 AT BALLITO, PROCEED ALONG M4 TO DU INTO WARWICK AVENUE, RIGHT INTO ALICE STRE	IRBAN, RIGHT INTO ARGYLE ROAD, LE	EFT INTO UMGENI ROAD, RIGHT INTO LEOPOLD
12.17	21004R2207BP10	0049733 - DURBAN TO DUNDEE		
	N3 AND PROCEE	STREET TAXI RANK, INTO OSBORNE STREET, INTO ED ALONG N3 TO R103 AT COLENSO, ALONG R103 ICTORIA STREET TAXI RANK IN DUNDEE AND RET	, JOIN N11 PROCEED TO R692 TO DU	
		A STREET TAXI RANK INTO AND ALONG R68, INTO A AND ALONG N3 TO DURBAN, OLD DUTCH ROAD, A		
12.18		0049745 - DURBAN TO BABANANGO ED TAXI RANK IN DURBAN TO APPROVED TAXI RAI	NK IN BABANANGO DIRECT AND RETU	JRN.
		IGHT FLATS TAXI RANK INTO UMGENI ROAD TURN INTO AND ALONG R66, LEFT INTO AND ALONG R6		
	RETURN TRIP			
	INTO ARGYLE R	IGO TAXI RANK INTO AND ALONG R68, INTO AND A OAD, LEFT INTO UMGENI ROAD, RIGHT INTO LEOF TREET, TO CARTWRIGHT FLATS TAXI RANK.		
12.19		0049756 - DURBAN TO VRYHEID ED TAXI RANK IN DURBAN TO APPROVED TAXI RAI	NK IN VRYHEID DIRECT AND RETURN	
	BALLITO INTO A	CRABBE STREET TAXI RANK LEFT INTO OSBORNE ND ALONG N2, TO R66 VIA GINGINDLOVU INTO AN ET AND TURN AT BOCRET STREET TO VRYHEID T.	D ALONG R34 VIA MELMOTH AND COI	
	RETURN TRIP.			
	ALONG R66 VIA UMGENI ROAD,	/RYHEID TAXI RANK INTO BOCRET STREET, INTO : GINGINDLOVU, INTO AND ALONG N2, JOIN M4 AT I RIGHT INTO LEOPOLD STREET, RIGHT INTO WARV BE STREET TAXI RANK.	BALLITO, PROCEED ALONG M4 TO DU	RBAN, RIGHT INTO ARGYLE ROAD, LEFT INTO
		URNEY RIP IS THE FORWARD TRIP IN REVERSE SAVE AND HE ROUTE SHALL BE AS CLOSE AS POSSIBLE TO "		
12.20	21004R2207TM1	0049736 - DURBAN TO HLUHLUWE		
	N2 AT BALLITO,	STREET TAXI RANK, INTO OSBORNE STREET, INTO INTO AND ALONG N2 TO R22 AT HLUHLUWE INTO		
	RIGHT INTO ARC	E TAXI RANK, INTO MAIN ROAD, INTO AND ALONG GYLE ROAD, LEFT INTO UMGENI ROAD, RIGHT INT ERT STREET, INTO UMGENI ROAD TO CRABBE STF	O LEOPOLD STREET, RIGHT INTO WA	
12.21	21004R2207W31	0049734 - DURBAN TO RICHARDS BAY		
	N2 AT BALLITO,	STREET TAXI RANK, INTO OSBORNE STREET, INT( INTO AND ALONG N2 TO R34, INTO AND ALONG R3 RDSBAY TAXI RANK AND RETURN.		
	ALONG N2, JOIN	SBAY TAXI RANK, INTO KRUGER RAND ROAD, INT I M4 AT BALLITO, PROCEED ALONG M4 TO DURBA INTO WARWICK AVENUE, RIGHT INTO ALICE STRE	N, RIGHT INTO ARGYLE ROAD, LEFT II	NTO UMGENI ROAD, RIGHT INTO LEOPOLD

		transport	GAZETTE
2		Department:	
		Transport Province of KwaZulu-Natal	REGION: ALL
	SURF.		REGION ALL
12.22		0049741 - DURBAN TO EMPANGENI ED TAXI RANK IN DURBAN TO APPROVED TA	XI RANKS IN EMPANGENI DIRECT AND RETURN.
	N2 AT BALLITO,	STREET TAXI RANK, INTO OSBORNE STREET INTO AND ALONG N2 TO R66, INTO AND ALO OSS HIGHWAY TO EMPANGENI "A" TAXI RAN	, INTO FIRST AVENUE / STAMFORDHILL ROAD INTO ARGYLE ROAD JOIN M4 PROCEED TO NG R66 BY PASSING GINGINDLOVU, INTO ALONG R102 TO EMPANGENI, LEFT INTO AND { AND RETURN.
	RETURN		
	AND ALONG N2	, JOIN M4 AT BALLITO, PROCEED ALONG M4 1	DSS HIGHWAY, RIGHT INTO R102, INTO AND ALONG R66 BY PASSING GINGINDLOVU, INTO TO DURBAN, RIGHT INTO ARGYLE ROAD, LEFT INTO UMGENI ROAD, RIGHT INTO LEOPOLD STREET, LEFT INTO ALBERT STREET, INTO UMGENI ROAD TO CRABBE STREET TAXI
	N2 AT BALLITO,		, INTO FIRST AVENUE / STAMFORDHILL ROAD INTO ARGYLE ROAD JOIN M4 PROCEED TO NG R66 BY PASSING GINGINDLOVU INTO AND ALONG R102, INTO AND ALONG TANNER D RETURN.
	RETURN		
	N2, JOIN M4 AT INTO WARWICK	BALLITO, PROCEED ALONG M4 TO DURBAN, AVENUE, RIGHT INTO ALICE STREET, LEFT I	ROAD, INTO AND ALONG R102, INTO AND ALONG R66 BY PASSING GINGINDLOVU, INTO RIGHT INTO ARGYLE ROAD, INTO UMGENI ROAD, RIGHT INTO LEOPOLD STREET, RIGHT NTO ALBERT STREET, INTO UMGENI ROAD TO CRABBE STREET TAXI RANK.
12.23		0049760 - DURBAN TO WELKOM.	
	HARRISMITH, IN		.ONG UMGENI ROAD, RIGHT INTO AND ALONG LEOPOLD STREET INTO AND ALONG N3 TO AL, INTO AND ALONG R70 VIA VENTERSBERG, INTO AND ALONG R73 VIA VIRGINIA INTO D TO TAXI RANK IN WELKOM AND RETURN.
	RETURN TRIP.		
	AND ALONG R7		IHUSI ROAD, INTO AND ALONG POWER ROAD, INTO AND ALONG R73 VIA VIRGINIA, INTO IA SENEKAL AND BETHLEHEM, INTO HARRISMITH, INTO AND ALONG N3 TO DURBAN, INTO ET, INTO CARTWRIGHT FLATS TAXI RANK.
	ALTERNATIVEL	Y: VIA PINETOWN ON RETURN TRIPS TO DUR	BAN (DROP PASSENGERS ONLY).
			N INTO AND ALONG OLD MAIN ROAD RIGHT INTO CROMPTON STREET TO M13, JOIN N3 AT LD DUTCH ROAD, ALICE STREET TO CARTWRIGHT FLATS TAXI RANK.
	NB: RETURN JO THE RETURN TH	RIP IS THE FORWARD TRIP IN REVERSE SAVE	E AND EXCEPT WHERE ONE WAY STREETS IN CITY AREAS DO NOT ALLOW THIS WHER HAT OF THE FORWARD TRIP AND AS PRESCRIBED BY THE RELEVANT LOCAL AUTHORITY.
12.24		0049759 - DURBAN TO QWA QWA ED TAXI RANK IN DURBAN TO APPROVED TAX	XI RANK IN QWAQWA DIRECT AND RETURN
	HARRISMITH FF AND RETURN.	ROM HARRISMITH ALONG R712, INTO AND ALO	ONG UMGENI ROAD, INTO AND ALONG LEOPOLD STREET, INTO AND ALONG N3 TO ONG R57 TO PHUTHADITJABA INTO AND ALONG MAMPOI STREET TO QWAQWA TAXI RANK
		YINTO AND ALONG N3 TO R74, INTO AND A T TO QWAQWA TAXI RANK AND RETURN.	LONG R74, TO R712, INTO AND ALONG R712, INTO AND ALONG R57 TO PHUTHADITJABA,
	RETURN TRIP.		
			20I STREET, INTO AND ALONG R57, INTO AND ALONG R712 TO HARRISMITH, INTO AND SET, LEFT INTO ALBERT STREET, INTO CARTWRIGHT FLATS TAXI RANK.
	ALTERNATIVEL	Y: VIA PINETOWN ON RETURN TRIPS TO DUR	BAN (DROP PASSENGERS ONLY).
	M13, JOIN N3 AT CARTWRIGHT F		TO PINETOWN INTO AND ALONG OLD MAIN ROAD RIGHT INTO CROMPTON STREET TO DURBAN INTO OLD DUTCH ROAD, ALICE STREET LEFT INTO ALBERT STREET TO
12.25	FROM CRABBE PROCEED TO N		, INTO FIRST AVENUE / STAMFORDHILL ROAD INTO ARGYLE ROAD AND JOIN M4 NTO AND ALONG R66 BY PASSING ESHOWE, INTO AND ALONG R34, RIGHT INTO AND O ULUNDI TAXI RANK AND RETURN.
	ESHOWE, INTO	AND ALONG N2, JOIN M4 AT BALLITO, PROCE STREET, RIGHT INTO WARWICK AVENUE, RIG	INTO AND ALONG R66, INTO AND ALONG R34, INTO AND ALONG R66 BY PASSING EED ALONG M4 TO DURBAN, RIGHT INTO ARGYLE ROAD, LEFT INTO UMGENI ROAD, RIGHT GHT INTO ALICE STREET, LEFT INTO ALBERT STREET, INTO UMGENI ROAD TO CRABBE
12.26	2206LS22071P1	0053699 - DURBAN TO GINGINDLOVU	
			XI RANK IN GINGINDLOVU DIRECT AND RETURN.
	PROCEED TO N		STREET, INTO FIRST AVENUE/STAMFORDHILL ROAD INTO ARGYLE ROAD JOIN M4 R258, INTO AND ALONG R258, INTO AND ALONG ROAD R102 TO MAIN STREET, JLOVU TAXI RANK AND RETURN.
	RETURN TRIP.		
	DURBAN, RIGHT		, INTO AND ALONG R258, INTO N2, JOIN M4 AT BALLITO; PROCEED ALONG M4 TO DAD, RIGHT INTO LEOPOLD STREET, RIGHT INTO WARWICK AVENUE, RIGHT INTO ALICE O CRABBE STREET TAXI RANK.

		<b>transport</b> Department: Transport Province of KwaZulu-Natal		GAZETTE LGKZNG10-2023-JUN REGION: ALL
12.27		)049748 - DURBAN TO ESHOWE ED TAXI RANK IN DURBAN TO APPROVED	TAXI RANK IN ESHOWE DIRECT AND RETURN	I.
	PROCEED TO N		STREET INTO FIRST AVENUE / STAMFORDH 66, INTO AND ALONG R66, TO ESHOWE, INTO	
	RETURN			
	BALLITO, PROCI	EED ALONG M4 TO DURBAN, RIGHT INTO	ND ALONG JOHN ROSS HIGHWAY, INTO ANE ARGYLE ROAD, LEFT INTO UMGENI ROAD, RI O ALBERT STREET, UMGENI ROAD TO CRABI	
12.28	KZPRERC27280	38 - DURBAN TO STANDERTON.		
	STREET), INTO I INTO LYELL STR MBEKI DRIVE, IN	N3, PASS MOOI RIVER OFF RAMP AND TU REET, LYELL STREET BECOMES N11, PAS	RN RIGHT TO R103, PASS COLENSO, PASS RO	ES INGUCE, RIGHT DAVID WEBSTER (LEOPOLD DOSBOM OFF RAMP AND TURN RIGHT TO N11, REET, PASS VOLKSRUST, RIGHT TO GOVAN RGER STREET INTO BURGER STREET INTO
	RETURN ROUTE			
	TAMBO STREET MENTIONED BE	, LEFT TO N11 OFF RAMP AND TURN LEFT	O MONANI MASIYELA STREET, LEFT TO VRY * TO R103, PASS ROOSBOM AND COLENSO C INTO JOHANNES NKOSI (ALICE STREET), LEI	FF RAMP AND LEFT TO N3, PASS ALL PLACES
12.29	KZPRERC27282	83 - DURBAN TO WITBANK.		
	STREET), INTO I	N3, PASS MOOI RIVER OFF RAMP AND TU REET, LYELL STREET BECOMING N11, PAS	RN RIGHT TO R103, PASS COLENSO, PASS R S LADYSMITH, PASS NEWCASTLE, PASS CH	ES INGUCE, RIGHT DAVID WEBSTER (LEOPOLD DOSBOM OFF RAMP AND TURN RIGHT TO N11, ARLESTOWN, PASS VOLKSRUST, PASS FO BEAUTY AVENUE, TO DUVAN TAXI RANK IN
	RETURN ROUTE			
	AND LEFT TO R	103, PASS ROOSBOM AND COLENSO OFF	STREET, LEFT TO R544, RIGHT TO M35, LEFT RAMP AND LEFT TO N3, LEFT TO OLD DUTCH NGENI ROAD, LEFT TO CRABBE STREET TAXI	ROAD, INTO JOHANNES NKOSI (ALICE
12.30	KZPRERC27285	77 - DURBAN TO VEREENIGING		
	STREET), INTO I	N3, PASS PIETERMARITZBURG, PASS MO	UE, BECOMES EPSOM ROAD, WHICH BECOM DI RIVER, PASS HARRISMITH, PASS WARDEN D VEREENIGING TAXI RANK (RS022) AND RET	
	RETURN ROUTE	<u>:</u>		
		EFT TO OLD DUTCH ROAD, INTO JOHANNI		ABOVE MENTIONED PLACES THAT ARE ON THE (ALBERT STREET), INTO UMGENI ROAD, LEFT TO

	transport Department: Transport Province of Kwaz			GAZETTE LGKZNG10-2023-JUN REGION: ALL	
1)	Application Number: APP0156853		2)	Gazette Number: LGKZNG10-2023-JUN	
3)	Applicant: M NALA ID NO. 5702165357084 Association: DURBAN LONG DISTANC		4)	Applicant Address: 273 UMNGENI CENTER 32 UMNGENI ROAD DURBAN	
5)	Existing Licence Holder: NOT APPLIC/ ID NO. NOT APPLICABLE	ABLE	6)	4001 Existing Licence Holder Address: NOT APPLICABLE	
7)	Type of application: NEW OPERATING		8)	Operating Licence Number: NOTAVAILABLE	
7) 9)	Vehicle Type: MINIBUS		o) 10)	1 X 15 (SEATED) + 0 (STANDING)	
11)	Region: DURBAN CENTRAL		10,		
12.1	21004R11008Z10049758 - DURBAN TO JOI				
				RG TO PARK CITY TAXI RANK NO. 2 DIRECT AND RETURN.	
	ROUTE: FROM CRABBE STREET / OSBORNE STREET TAXI RANK INTO FIRST AVENUE, EPSOME ROAD, UMGENI ROAD, LEOPOLD STREET, INTO AND ALONG N3 BY PASSING PIETERMARTIZBURG, HARRISMITH TO M2 WEST JOHANNESBURG, INTO AND ALONG HARROW ROAD, ANDERSON STREET, TROY STREET, PLAIN STREET, WANDERERS STREET, TO WANDERERS STREET TAXI RANK JOHANNESBURG AND RETURN.				
	RETURN TRIP.				
		N3 PASSING HARRISMITH, AND PIET	ERMA	T, ANDERSON STREET, INTO AND ALONG HARROW ROAD, INTO RITZBURG TO DURBAN, INTO OLD DUTCH ROAD, ALICE STREET, ÆET TAXI RANK.	
12.2	21004R21004R00049732 - DURBAN TO KRANSKOP FROM CARTWRIGHT FLATS TAXI RANK, INTO UMGENI ROAD TURN INTO ARGYLE ROAD AND JOIN M4 PROCEED TO N2 AT BALLITO, PROCEED ALONG N2 INTO AND ALONG R74 BY PASSING STANGER TO KRANSKOP, RIGHT INTO MAIN ROAD KRANSKOP TO KRANSKOP TAXI RANK AND RETURN.				
		BYLE ROAD, LEFT INTO UMGENI ROA	D, RIG	S STANGER, INTO AND ALONG N2, JOIN M4 AT BALLITO, PROCEED HT INTO LEOPOLD STREET, RIGHT INTO WARWICK AVENUE, RIGHT IK.	
12.3	21004R21004R00049746 - DURBAN TO MA FROM APPROVED TAXI RANKS IN DURBA		NGUZ	A DIRECT AND RETURN.	
		ONG R38 BY PASSING JOZINI INTO AN		DAD AND JOIN M4 PROCEED TO N2 AT BALLITO, INTO AND ALONG NG R22 TO KWANGWANASE, INTO MAIN ROAD KWANGWANASE	
	RETURN				
		AN, RIGHT INTO ARGYLE STREET, LE	EFT IN	ND ALONG R38 PASSING JOZINI, INTO AND ALONG N2, JOIN M4 AT TO UMGENI ROAD, RIGHT INTO LEOPOLD STREET, RIGHT INTO NRTWRIGHT FLATS TAXI RANK.	
12.4	21004R21004R00049751 - DURBAN TO PO APPROVED TAXI RANKS IN DURBAN TO A			CT AND RETURN.	
	FROM CARTWRIGHT FLATS TAXI RANK, I PONGOLA, TURNING INTO PONGOLA TAX		OAD J	OIN M4 PROCEED TO N2 AT BALLITO, INTO AND ALONG N2 TO	
	RETURN				
				ALONG M4 TO DURBAN, RIGHT INTO ARGYLE ROAD, LEFT INTO SHT INTO ALICE STREET LEFT INTO ALBERT STREET, INTO	
12.5	21004R21004R00049757 - DURBAN TO FIC FROM APPROVED TAXI RANK IN DURBAN FORWARD TRIP		BURG	DIRECT AND RETURN	
		TO AND ALONG R711 VIA FOURIESBE		GHT INTO AND ALONG LEOPOLD STREET INTO AND ALONG N3 TO ITO AND ALONG R26 TO FICKSBURG, INTO MC CABE STREET, INTO	
	RETURN TRIP.				
	FICKSBURG, INTO AND ALONG R712 TO H	ROUTE: FROM FICKSBURG TAXI RANK INTO AND ALONG TOORN STREET, INTO MCCABE STREET INTO AND ALONG R26, INTO AND ALONG R711 VIA FICKSBURG, INTO AND ALONG R712 TO HARRISMITH INTO AND ALONG N3 TO DURBAN, INTO OLD DUTCH ROAD, ALICE STREET, LEFT INTO ALBERT STREET, INTO CARTWRIGHT FLATS TAXI RANK.			
		TO AND ALONG M13 TO PINETOWN I AND ALONG N3 TO DURBAN, INTO C	NTO A	ERS ONLY): ND ALONG OLD MAIN ROAD RIGHT INTO CROMPTON STREET TO JTCH ROAD, ALICE STREET LEFT INTO ALBERT STREET TO	
12.6	21004R21004R00049761 - CHARTER SERV		אם פבי	ITING DOWN OF PASSENGERS EN ROUTE.	
	DUNDAIN TO FOINTS WITHIN THE PROVID	THE OF NEW ONLY. NO FIGNING UP C	JA OEI	THING DOWN OF FAGGENGERG EN ROUTE.	

		transport		
4		Transport Province of KwaZulu-Natal	REGION: ALL	
12.7	21004R21007X10	0049753 - DURBAN TO HLABISA		Í
	FROM CRABBE	STREET TAXI RANK LEFT INTO OSBORN	E STREET, INTO FIRST AVENUE / STAMFORDHILL ROAD INTO ARGYLE ROAD JOIN M4 8618 AT MTUBATUBA, INTO AND ALONG R618 TO TAXI RANK AT HLABISA AND RETURN.	
	ROAD, LEFT INT		) AND ALONG N2, JOIN M4 AT BALLITO, PROCEED ALONG M4 TO DURBAN, RIGHT INTO ARGY STREET, RIGHT INTO WARWICK AVENUE, RIGHT INTO ALICE STREET, LEFT INTO ALBERT K.	ΊE
12.8	21004R2100BF10	0049739 - DURBAN TO LADYSMITH/ EMN	AMBITHI	
			REET INTO FIRST AVENUE, JOIN EPSOME ROAD, UMGENI ROAD INTO LEOPOLD STREET, JOI COLENSO JOIN N11 INTO LADYSMITH AND TURN AT QUEEN STREET TO LADYSMITH TAXI RA	
	OLD DUTCH RO	AD, ALICE STREET, LEFT INTO ALBERT S	O N11, INTO AND ALONG R103, JOIN N3 AT COLENSO, INTO AND ALONG N3 TO DURBAN, INT STREET, UMGENI ROAD TO CRABBE STREET TAXI RANK.	0
12.9			D TAXI RANK IN MANDINI DIRECT AND RETURN	
	ALONG N2 UNTI		IGENI ROAD TURN INTO ARGYLE ROAD AND JOIN M4 PROCEED TO N2 AT BALLITO, INTO AN VALL TO R102, INTO AND ALONG R102 TO R258 INTO MANDINI, INTO AND ALONG MAIN ROAD I RANK AND RETURN.	
	RETURN TRIP.			
	ALONG R245, IN	TO N2, JOIN M4 AT BALLITO, PROCEED	AIN ROAD FROM AMATIKULU, INTO R258, INTO AND ALONG R102 VIA DARNALL INTO AND ALONG M4 TO DURBAN, RIGHT INTO ARGYLE ROAD, LEFT INTO UMGENI ROAD, RIGHT INTO HT INTO ALICE STREET, LEFT INTO ALBERT STREET TO CARTWRIGHT FLATS TAXI RANK.	
12.10		0049737 - DURBAN TO NEWCASTLE		
	ALONG N3 AND		REET, INTO FIRST AVENUE INTO EPSOME ROAD AND TURN INTO LEOPOLD STREET, INTO AN ND ALONG R103, INTO AND ALONG N11 TO NEWCASTLE, TURN INTO ALLEN STREET, INTO STLE TAXI RANK AND RETURN.	1D
	RETURN FROM NEWCAS R103, JOIN N3 A	TLE TAXI RANK INTO VOORTREKKER ST T COLENSO, INTO AND ALONG N3 TO D	REET, INTO KIRKLAND STREET, INTO ALLEN STREET, INTO AND ALONG N11, INTO AND ALOI JRBAN, INTO OLD DUTCH ROAD, ALICE STREET	٩G
12.11			D TAXI RANK IN STANGER DIRECT AND RE TURN	
			IGENI ROAD TURN INTO ARGYLE ROAD AND JOIN M4, INTO AND ALONG M4, INTO R214 VIA EF ALBERT LUTHULI STREET INTO BALCOMBE ROAD TO KWA DUKUZA/STANGER TAXI RANK	
	RETURN TRIP.			
	INTO R214 VIA L INTO WARWICK	JMHLALI , INTO AND ALONG M4 TO DURE AVENUE, RIGHT INTO ALICE STREET LE	D BALCOMBE ROAD, INTO CHIEF ALBERT LUTHULI STREET, JOIN THE R102 VIA SHAKASKRA4 IAN, INTO ARGYLE ROAD, LEFT INTO UMGENI ROAD, RIGHT INTO LEOPOLD STREET, RIGHT FT INTO ALBERT STREET, INTO CARTWRIGHT FLATS TAXI RANK.	۸L,
12.12		0049749 - DURBAN TO MKUZE ED TAXI RANK IN DURBAN TO APPROVE	D TAXI RANK IN MKUZE DIRECT AND RETURN.	
		IGHT FLATS TAXI RANK INTO UMGENI R MKUZE MAIN ROAD, INTO EAGLE AVENU	DAD TURN INTO ARGYLE ROAD AND JOIN M4 PROCEED TO N2 AT BALLITO, INTO AND ALONG IE TO MKUZE TAXI RANK AND RETURN.	3
	RETURN			
	RIGHT INTO ARC		AIN ROAD, INTO AND ALONG N2, JOIN M4 AT BALLITO, PROCEED ALONG M4 TO DURBAN, RIGHT INTO LEOPOLD STREET, RIGHT INTO WARWICK AVENUE, RIGHT INTO ALICE STREET, XI RANK.	
12.13		0049743 - DURBAN TO MELMOTH ED TAXI RANKS IN DURBAN TO APPROV	ED TAXI RANK IN MELMOTH DIRECT AND RETURN.	
			IE, INTO FIRST AVENUE / STAMFORDHILL ROAD INTO ARGYLE ROAD JOIN M4 PROCEED TO I DNG R66 TO MELMOTH, INTO AND VICTORIA STREET TO MELMOTH TAXI RANK AND RETURN	
	RETURN			
	DURBAN, RIGHT STREET, LEFT II	INTO ARGYLE ROAD, LEFT INTO UMGE NTO ALBERT STREET, INTO UMGENI RO	TO AND ALONG R66, INTO AND ALONG N2, JOIN M4 AT BALLITO; PROCEED ALONG M4 TO NI ROAD, RIGHT INTO LEOPOLD STREET, RIGHT IN TO WARWICK AVENUE, RIGHT INTO ALIC! AD TO CRABBE STREET TAXI RANK.	Ξ
12.14		0049740 - DURBAN TO GINGINDLOVU		
	ROAD JOIN M4 F	PROCEED TO N2 AT BALLITO, PROCEED	ANK, INTO OSBORNE STREET, INTO FIRST AVENUE / STAMFORDHILL ROAD INTO ARGYLE ALONG THE N2 TO R258, INTO AND ALONG R258, INTO AND ALONG ROAD R102 TO MAIN ET TO GINGINDLOVU TAXI RANK AND RETURN.	
	BALLITO, PROCI	EED ALONG M4 TO DURBAN, RIGHT INT	INTO MAIN STREET, INTO AND ALONG R102, INTO AND ALONG R258, INTO N2, JOIN M4 AT ) ARGYLE ROAD, LEFT INTO UMGENI ROAD, RIGHT INTO LEOPOLD STREET, RIGHT INTO ITO ALBERT STREET, INTO UMGENI ROAD TO CRABBE STREET TAXI RANK.	

		transport	GAZETTE
2		Department:	
		Transport	REGION: ALL
	AND	Province of KwaZulu-Natal	REGION: ALL
12.15		0049747 - DURBAN TO MTUBATUBA ED TAXI RANK IN DURBAN TO APPROVED TAX 9.	I RANK IN MTUBATUBA DIRECT AND RETURN
	PROCEED TO N	2 AT BALLITO, INTO AND ALONG N2 TO BHOB	ORNE STREET INTO FIRST AVENUE / STAMFORDHILL ROAD INTO ARGYLE ROAD JOIN M4 OZA ROAD (MTUBATUBA) INTO AND ALONG BHOBOZA ROAD, INTO AND ALONG ) AND ALONG NYATHI ROAD TO MTUBATUBA TAXI RANK AND RETURN.
	RETURN TRIP.		
	INTO AND ALON INTO UMGENI R	IG BHOBOZA ROAD, INTO AND ALONG N2, JOI	ATHI ROAD, INTO AND ALONG JOHN ROSS ROAD, INTO AND ALONG RIVERVIEW ROAD, N M4 AT BALLITO, PROCEED ALONG M4 TO DURBAN, RIGHT INTO ARGYLE ROAD, LEFT NTO WARWICK AVENUE, RIGHT INTO ALICE STREET, LEFT INTO ALBERT STREET,
12.16		0049752 - DURBAN TO NONGOMA ED TAXI RANK IN DURBAN TO APPROVED TAX	I RANK IN NONGOMA .
	FORWARD TRIP	,	
	M4 PROCEED TO		RNE STREET, INTO FIRST AVENUE / STAMFORDHILL ROAD INTO ARGYLE ROAD AND JOIN 6, INTO AND ALONG R66 BY PASSING ESHOWE, INTO AND ALONG R34, TURN TO R66 TO ID RETURN.
	RETURN TRIP.		
	AND ALONG N2, STREET, RIGHT	, JOIN M4 AT BALLITO, PROCEED ALONG M4 T INTO WARWICK AVENUE, RIGHT INTO ALICE	SSING ULUNDI, INTO AND ALONG R34, INTO AND ALONG R66 BY PASSING ESHOWE, INTO O DURBAN, RIGHT INTO ARGYLE ROAD, LEFT INTO UMGENI ROAD, RIGHT INTO LEOPOLD STREET, LEFT INTO ALBERT STREET, UMGENI ROAD, TO CRABBE STREET TAXI RANK.
12.17		0049733 - DURBAN TO DUNDEE	
	N3 AND PROCE		INTO FIRST AVENUE JOIN EPSOME ROAD, UMGENI ROAD INTO LEOPOLD STREET JOIN R103, JOIN N11 PROCEED TO R692 TO DUNDEE INTO AND ALONG R68, INTO DUNDEE RETURN.
			NTO AND ALONG R692, INTO AND ALONG N11, INTO AND ALONG R103, JOIN N3 AT AD, ALICE STREET, LEFT INTO ALBERT STREET, UMGENI ROAD TO CRABBE STREET
12.18		0049745 - DURBAN TO BABANANGO ED TAXI RANK IN DURBAN TO APPROVED TAX	I RANK IN BABANANGO DIRECT AND RETURN.
			'URN INTO ARGYLE ROAD AND JOIN M4 PROCEED TO N2 AT BALLITO, INTO AND ALONG G R68 TO TAXI RANK AT BABANANGO AND RETURN.
	RETURN TRIP		
	INTO ARGYLE R		ND ALONG R66, INTO N2, JOIN M4 AT BALLITO; PROCEED ALONG M4 TO DURBAN, RIGHT LEOPOLD STREET, RIGHT INTO WARWICK AVENUE, RIGHT INTO ALICE STREET, LEFT
12.19		0049756 - DURBAN TO VRYHEID ED TAXI RANK IN DURBAN TO APPROVED TAX 2.	I RANK IN VRYHEID DIRECT AND RETURN
	BALLITO INTO A		RNE STREET, INTO FIRST AVENUE, STAMFORDHILL ROAD JOIN M4 PROCEED TO N2 AT O AND ALONG R34 VIA MELMOTH AND CONTINUE TO VRYHEID EAST ON R34 JOIN EID TAXI RANK AND RETURN.
	RETURN TRIP.		
	ALONG R66 VIA UMGENI ROAD,	GINGINDLOVU, INTO AND ALONG N2, JOIN M4	NTO STRETCH STREET, INTO R34 WEST, INTO AND ALONG R34 VIA MELMOTH, INTO AND I AT BALLITO, PROCEED ALONG M4 TO DURBAN, RIGHT INTO ARGYLE ROAD, LEFT INTO VARWICK AVENUE, RIGHT INTO ALICE STREET, LEFT INTO ALBERT STREET, UMGENI
		RIP IS THE FORWARD TRIP IN REVERSE SAVE	AND EXCEPT WHERE ONE WAY STREETS IN CITY AREAS DO NOT ALLOW THIS TO THAT OF THE FORWARD TRIP AND AS PRESCRIBED BY THE RELEVANT LOCAL
12.20	21004R2207TM1	10049736 - DURBAN TO HLUHLUWE	
	N2 AT BALLITO,		INTO FIRST AVENUE / STAMFORDHILL ROAD INTO ARGYLE ROAD JOIN M4 PROCEED TO NTO MAIN ROAD HLULUWE, INTO HLULUWE TAXI RANK AND RETURN.
	RIGHT INTO ARC		ONG R22, INTO AND ALONG N2, JOIN M4 AT BALLITO; PROCEED ALONG M4 TO DURBAN, I INTO LEOPOLD STREET, RIGHT INTO WARWICK AVENUE, RIGHT INTO ALICE STREET, : STREET TAXI RANK
12.21	21004R2207W31	10049734 - DURBAN TO RICHARDS BAY	
	N2 AT BALLITO,		INTO FIRST AVENUE / STAMFORDHILL ROAD INTO ARGYLE ROAD JOIN M4 PROCEED TO IG R34 (JOHN ROSS HIGHWAY), INTO AND ALONG BULLION ROAD, INTO KRUGER RAND
	ALONG N2, JOIN	N M4 AT BALLITO, PROCEED ALONG M4 TO DU	, INTO AND ALONG BULLION ROAD, ALONG R34 (JOHN ROSS HIGHWAY), INTO AND RBAN, RIGHT INTO ARGYLE ROAD, LEFT INTO UMGENI ROAD, RIGHT INTO LEOPOLD STREET, LEFT INTO ALBERT STREET, INTO UMGENI ROAD INTO CRABBE STREET TAXI

		transport		GAZETTE
2		Department:		
		Transport		
	AND ALLER SALES	Province of KwaZulu-Natal		REGION: ALL
12.22		0049741 - DURBAN TO EMPANGENI ED TAXI RANK IN DURBAN TO APPROVED TAX	KI RANKS IN EMPANGENI DIRECT AND RET	URN.
	N2 AT BALLITO,		NG R66 BY PASSING GINGINDLOVU, INTO A	DAD INTO ARGYLE ROAD JOIN M4 PROCEED TO ALONG R102 TO EMPANGENI, LEFT INTO AND
	RETURN			
	AND ALONG N2	ENI "A" TAXI RANK INTO AND ALONG JOHN R , JOIN MA AT BALLITO, PROCEED ALONG MA T INTO WARWICK AVENUE, RIGHT INTO ALICE	O DURBAN, RIGHT INTO ARGYLE ROAD, L	D ALONG R66 BY PASSING GINGINDLOVU, INTO EFT INTO UMGENI ROAD, RIGHT INTO LEOPOLD O UMGENI ROAD TO CRABBE STREET TAXI
	N2 AT BALLITO,	STREET TAXI RANK, INTO OSBORNE STREET INTO AND ALONG N2 TO R66, INTO AND ALOI 3ENI RAIL), TO "B" RANK EMPANGENI RAIL AN	NG R66 BY PASSING GINGINDLOVU INTO A	DAD INTO ARGYLE ROAD JOIN M4 PROCEED TO ND ALONG R102, INTO AND ALONG TANNER
	RETURN			
	N2, JOIN M4 AT INTO WARWICK	BALLITO, PROCEED ALONG M4 TO DURBAN, X AVENUE, RIGHT INTO ALICE STREET, LEFT II	RIGHT INTO ARGYLE ROAD, INTO UMGENI	ALONG R66 BY PASSING GINGINDLOVU, INTO ROAD, RIGHT INTO LEOPOLD STREET, RIGHT TO CRABBE STREET TAXI RANK.
12.23		10049760 - DURBAN TO WELKOM.		
	HARRISMITH, IN	CARTWRIGHT FLATS TAXI RANK INTO AND AL NTO AND ALONG N5 VIA BETHLEHEM, SENEKA WER ROAD TO CONSTANTIA / MOTHUSI ROA	AL, INTO AND ALONG R70 VIA VENTERSBE	
	RETURN TRIP.			
	AND ALONG R7		A SENEKAL AND BETHLEHEM, INTO HARR	DAD, INTO AND ALONG R73 VIA VIRGINIA, INTO ISMITH, INTO AND ALONG N3 TO DURBAN, INTO
	ALTERNATIVEL	Y: VIA PINETOWN ON RETURN TRIPS TO DUR	BAN (DROP PASSENGERS ONLY).	
		1TO N3 INTO AND ALONG M13 TO PINETOWI LEY INTO AND ALONG N3 TO DURBAN INTO O		T INTO CROMPTON STREET TO M13, JOIN N3 AT WRIGHT FLATS TAXI RANK.
	NO PASSENGER NB: RETURN JO	RS TO BE PICKED UP IN PINETOWN. DURNEY		
		RIP IS THE FORWARD TRIP IN REVERSE SAVE DUTE SHALL BE AS CLOSE AS POSSIBLE TO T		S IN CITY AREAS DO NOT ALLOW THIS WHER SCRIBED BY THE RELEVANT LOCAL AUTHORITY.
12.24	21004R7203CE1 FROM APPROVI FORWARD TRIP	10049759 - DURBAN TO QWA QWA ED TAXI RANK IN DURBAN TO APPROVED TAX 2.	KI RANK IN QWAQWA DIRECT AND RETURN	N
		CARTWRIGHT FLATS TAXI RANK INTO AND AL ROM HARRISMITH ALONG R712, INTO AND ALO		OPOLD STREET, INTO AND ALONG N3 TO LONG MAMPOI STREET TO QWAQWA TAXI RANK
	ALTERNATIVEL	YINTO AND ALONG N3 TO R74, INTO AND A ET TO QWAQWA TAXI RANK AND RETURN.	LONG R74, TO R712, INTO AND ALONG R71	12, INTO AND ALONG R57 TO PHUTHADITJABA,
	RETURN TRIP.			
	ALONG N3 TO D	QWAQWA TAXI RANK INTO AND ALONG MAMP DURBAN, INTO OLD DUTCH ROAD, ALICE STRE	EET, LEFT INTO ALBERT STREET, INTO CAP	
		Y: VIA PINETOWN ON RETURN TRIPS TO DUR	,	
	M13, JOIN N3 AT CARTWRIGHT F	(A TAXI RANKTO N3 INTO AND ALONG M13 T T PARADISE VALLEY INTO AND ALONG N3 TO "LATS TAXI RANK. RS TO BE PICKED UP IN PINETOWN.	DURBAN INTO OLD DUTCH ROAD, ALICE S	TREET LEFT INTO ALBERT STREET TO
12.25		10049731 - DURBAN TO MAHLABATHINI STREET TAXI RANK, INTO OSBORNE STREET		
	PROCEED TO N ALONG R66 TO	I2 AT BALLITO, INTO AND ALONG N2 TO R66, I ULUNDI, INTO PRINCESS MAGOGO STREET T	NTO AND ALONG R66 BY PASSING ESHOW O ULUNDI TAXI RANK AND RETURN.	/E, INTO AND ALONG R34, RIGHT INTO AND
	ESHOWE, INTO INTO LEOPOLD STREET TAXI R	STREET, RIGHT INTO WARWICK AVENUE, RIC ANK.	ED ALONG M4 TO DURBAN, RIGHT INTO A	834, INTO AND ALONG R66 BY PASSING RGYLE ROAD, LEFT INTO UMGENI ROAD, RIGHT RT STREET, INTO UMGENI ROAD TO CRABBE
12.26		0053699 - DURBAN TO GINGINDLOVU		
		ED TAXI RANK IN DURBAN TO APPROVED TAX		
	PROCEED TO N	CRABBE STREET TAXI RANK, INTO OSBORNE I2 AT BALLITO, PROCEED ALONG THE N2 TO F CONTINUE ALONG MAIN STREET TO GINGINE	R258, INTO AND ALONG R258, INTO AND AL	
	RETURN TRIP.			
	DURBAN, RIGHT	GINGINDLOVU TAXI RANK INTO MAIN STREET T INTO ARGYLE ROAD, LEFT INTO UMGENI RO NTO ALBERT STREET, INTO UMGENI ROAD T	AD, RIGHT INTO LEOPOLD STREET, RIGH	4 AT BALLITO; PROCEED ALONG M4 TO T INTO WARWICK AVENUE, RIGHT INTO ALICE

		transport		GAZETTE
		Department:		LGKZNG10-2023-JUN
		Transport		
	ANUR SAUR	Province of KwaZulu-Natal		REGION: ALL
12.27		0049748 - DURBAN TO ESHOWE ED TAXI RANK IN DURBAN TO APPROVEL	) TAXI RANK IN ESHOWE DIRECT AND RETUR	Ν.
	PROCEED TO N		IE STREET INTO FIRST AVENUE / STAMFORDH R66, INTO AND ALONG R66, TO ESHOWE, INTO	
	RETURN			
	BALLITO, PROCI	EED ALONG M4 TO DURBAN, RIGHT INTO	AND ALONG JOHN ROSS HIGHWAY, INTO ANI DARGYLE ROAD, LEFT INTO UMGENI ROAD, R TO ALBERT STREET, UMGENI ROAD TO CRAB	
12.28	KZPRERC27280	38 - DURBAN TO STANDERTON.		
	STREET), INTO I INTO LYELL STR MBEKI DRIVE, IN	N3, PASS MOOI RIVER OFF RAMP AND TU REET, LYELL STREET BECOMES N11, PAS		
	RETURN ROUTE	<u>.</u>		
	FROM STANDERTON TAXI RANK IN BURGER STREET, INTO MONANI MASIYELA STREET, LEFT TO VRY STREET, LEFT TO R23, RIGHT TO ADELADE TAMBO STREET, LEFT TO N11 OFF RAMP AND TURN LEFT TO R103, PASS ROOSBOM AND COLENSO OFF RAMP AND LEFT TO N3, PASS ALL PLACES MENTIONED BEFORE ON N3, LEFT TO OLD DUTCH ROAD, INTO JOHANNES NKOSI (ALICE STREET), LEFT TO INGCUCE (ALBERT STREET), INTO UMNOENI ROAD, LEFT TO CRABBE STREET TAXI ROAK.			
12.29	KZPRERC27282	83 - DURBAN TO WITBANK.		
	FROM OSBORNE ROAD TAXI RANK, LEFT TO FIRST AVENUE, BECOMES EPSOM ROAD, WHICH BECOMES INGUCE, RIGHT DAVID WEBSTER (LEOPOLD STREET), INTO N3, PASS MOOI RIVER OFF RAMP AND TURN RIGHT TO R103, PASS COLENSO, PASS ROOSBOM OFF RAMP AND TURN RIGHT TO N11, INTO LYELL STREET, LYELL STREET BECOMING N11, PASS LADYSMITH, PASS NEWCASTLE, PASS CHARLESTOWN, PASS VOLKSRUST, PASS AMERSFORT, PASS ERMELO, PASS HENDRINA, LEFT TO R38, RIGHT TO R542, RIGHT TO R544, RIGHT TO BEAUTY AVENUE, TO DUVAN TAXI RANK IN WITBANK.			OOSBOM OFF RAMP AND TURN RIGHT TO N11, ARLESTOWN, PASS VOLKSRUST, PASS
	RETURN ROUTE	Ξ.		
	AND LEFT TO R	103, PASS ROOSBOM AND COLENSO OF	STREET, LEFT TO R544, RIGHT TO M35, LEFT F RAMP AND LEFT TO N3, LEFT TO OLD DUTCI INGENI ROAD, LEFT TO CRABBE STREET TAX	H ROAD, INTO JOHANNES NKOSI (ALICE
12.30	KZPRERC27285	77 - DURBAN TO VEREENIGING		
	STREET), INTO I	N3, PASS PIETERMARITZBURG, PASS MC	NUE, BECOMES EPSOM ROAD, WHICH BECOM DOI RIVER, PASS HARRISMITH, PASS WARDEN TO VEREENIGING TAXI RANK (RS022) AND RE	
	RETURN ROUTE	1		
		EFT TO OLD DUTCH ROAD, INTO JOHANN		L ABOVE MENTIONED PLACES THAT ARE ON THE (ALBERT STREET), INTO UMGENI ROAD, LEFT TO

		transport		GAZETTE	
9		Department:		LGKZNG10-2023-JUN	
	CARGONICA CARGO	Transport Province of KwaZulu-Natal		REGION: ALL	
1)	Application Nu	mber: APP0156855	2)	Gazette Number: LGKZNG10-2023-JUN	
3)	Applicant: M N/ ID NO. 5702165 Association: DI		4)	Applicant Address: 273 UMNGENI CENTER 32 UMNGENI ROAD DURBAN	
5)	Existing Licenc ID NO. NOT API	e Holder: NOT APPLICABLE PLICABLE	6)	4001 Existing Licence Holder Address: NOT APPLICABLE	
7)	Type of applica	tion: NEW OPERATING LICENCE	8)	Operating Licence Number: NOTAVAILABLE	
9)	Vehicle Type: N	IINIBUS	10)	1 X 15 (SEATED) + 0 (STANDING)	
11)	Region: DURBA				
12.1		0049758 - DURBAN TO JOHANNESBURG ED TAXI RANK IN DURBAN TO WANDERERS STREET, JOHA	NNESBU	RG TO PARK CITY TAXI RANK NO. 2 DIRECT AND RETURN.	
	ROUTE: FROM CRABBE STREET / OSBORNE STREET TAXI RANK INTO FIRST AVENUE, EPSOME ROAD, UMGENI ROAD, LEOPOLD STREET, INTO AND ALONG N3 BY PASSING PIETERMARTIZBURG, HARRISMITH TO M2 WEST JOHANNESBURG, INTO AND ALONG HARROW ROAD, ANDERSON STREET, TROY STREET, PLAIN STREET, WANDERERS STREET, TO WANDERERS STREET TAXI RANK JOHANNESBURG AND RETURN.				
	RETURN TRIP.				
	ROUTE: FROM WANDERERS STREET TAXI RANK INTO PLAIN STREET, TROY STREET, ANDERSON STREET, INTO AND ALONG HARROW ROAD, INTO AND ALONG M2 EAST, INTO AND ALONG N3 PASSING HARRISMITH, AND PIETERMARITZBURG TO DURBAN, INTO OLD DUTCH ROAD, ALICE STREET, LEFT INTO ALBERT STREET, UMGENI ROAD INTO CRABBE STREET / OSBORNE STREET TAXI RANK.				
12.2	21004R21004R00049732 - DURBAN TO KRANSKOP FROM CARTWRIGHT FLATS TAXI RANK, INTO UMGENI ROAD TURN INTO ARGYLE ROAD AND JOIN M4 PROCEED TO N2 AT BALLITO, PROCEED ALONG N2 INTO AND ALONG R74 BY PASSING STANGER TO KRANSKOP, RIGHT INTO MAIN ROAD KRANSKOP TO KRANSKOP TAXI RANK AND RETURN.				
	ALONG M4 TO D		ROAD, RIG	3 STANGER, INTO AND ALONG N2, JOIN M4 AT BALLITO, PROCEED SHT INTO LEOPOLD STREET, RIGHT INTO WARWICK AVENUE, RIGHT NK.	
12.3		0049746 - DURBAN TO MANGUZA ED TAXI RANKS IN DURBAN TO APPROVED TAXI RANKS IN	MANGUZ	A DIRECT AND RETURN.	
	N2, INTO AND A			DAD AND JOIN M4 PROCEED TO N2 AT BALLITO, INTO AND ALONG NG R22 TO KWANGWANASE, INTO MAIN ROAD KWANGWANASE	
	RETURN				
	BALLITO, PROC		Γ, LEFT IN	ND ALONG R38 PASSING JOZINI, INTO AND ALONG N2, JOIN M4 AT TO UMGENI ROAD, RIGHT INTO LEOPOLD STREET, RIGHT INTO ARTWRIGHT FLATS TAXI RANK.	
12.4		0049751 - DURBAN TO PONGOLA KI RANKS IN DURBAN TO APPROVED TAXI RANKS IN PONG	OLA DIRE	CT AND RETURN.	
		IGHT FLATS TAXI RANK, INTO UMGENI ROAD, INTO ARGYL NING INTO PONGOLA TAXI RANK AND RETURN.	E ROAD 、	IOIN M4 PROCEED TO N2 AT BALLITO, INTO AND ALONG N2 TO	
	RETURN				
	UMGENI ROAD, CARTWRIGHT F	RIGHT INTO LEOPOLD STREET, RIGHT INTO WARWICK AV LATS TAXI RANK.		ALONG M4 TO DURBAN, RIGHT INTO ARGYLE ROAD, LEFT INTO GHT INTO ALICE STREET LEFT INTO ALBERT STREET, INTO	
12.5		0049757 - DURBAN TO FICKSBURG ED TAXI RANK IN DURBAN TO APPROVED TAXI RANK IN FIC Y	CKSBURG	DIRECT AND RETURN	
	HARRISMITH IN		SBERG, II	IGHT INTO AND ALONG LEOPOLD STREET INTO AND ALONG N3 TO ITO AND ALONG R26 TO FICKSBURG, INTO MC CABE STREET, INTO	
	RETURN TRIP.				
	ROUTE: FROM FICKSBURG TAXI RANK INTO AND ALONG TOORN STREET, INTO MCCABE STREET INTO AND ALONG R26, INTO AND ALONG R711 VIA FICKSBURG, INTO AND ALONG R712 TO HARRISMITH INTO AND ALONG N3 TO DURBAN, INTO OLD DUTCH ROAD, ALICE STREET, LEFT INTO ALBERT STREET, INTO CARTWRIGHT FLATS TAXI RANK.				
	FROM FICKSBU M13, JOIN N3 A CARTWRIGHT F		VN INTO A	ERS ONLY): IND ALONG OLD MAIN ROAD RIGHT INTO CROMPTON STREET TO JTCH ROAD, ALICE STREET LEFT INTO ALBERT STREET TO	
12.6	21004R21004R00049761 - CHARTER SERVICE: DURBAN TO POINTS WITHIN THE PROVINCE OF KZN ONLY. NO PICKING UP OR SETTING DOWN OF PASSENGERS EN ROUTE.				

		<b>transport</b> Department: Transport	GAZETTE LGKZNG10-2023-JUN		
~		Province of KwaZulu-Natal	REGION: ALL		
12.7	FROM CRABBE		, INTO FIRST AVENUE / STAMFORDHILL ROAD INTO ARGYLE ROAD JOIN M4 TUBATUBA, INTO AND ALONG R618 TO TAXI RANK AT HLABISA AND RETURN.		
	ROAD, LEFT INT		ING N2, JOIN M4 AT BALLITO, PROCEED ALONG M4 TO DURBAN, RIGHT INTO ARGYLE RIGHT INTO WARWICK AVENUE, RIGHT INTO ALICE STREET, LEFT INTO ALBERT		
2.8	21004R2100BF10049739 - DURBAN TO LADYSMITH/ EMNAMBITHI				
	FROM CRABBE N3 AND PROCE AND RETURN.	STREET TAXI RANK, INTO OSBORNE STREET INTO ED ALONG N3, FROM N3 ONTO R103 AT COLENSO	) FIRST AVENUE, JOIN EPSOME ROAD, UMGENI ROAD INTO LEOPOLD STREET, JOIN JOIN N11 INTO LADYSMITH AND TURN AT QUEEN STREET TO LADYSMITH TAXI RANK		
		TH TAXI RANK INTO QUEEN STREET, INTO N11, IN AD, ALICE STREET, LEFT INTO ALBERT STREET, U	TO AND ALONG R103, JOIN N3 AT COLENSO, INTO AND ALONG N3 TO DURBAN, INTO IMGENI ROAD TO CRABBE STREET TAXI RANK.		
12.9		10049742 - DURBAN TO MANDENI ED TAXI RANK IN DURBAN TO APPROVED TAXI RAI 9.	NK IN MANDINI DIRECT AND RETURN		
	ALONG N2 UNTI		AD TURN INTO ARGYLE ROAD AND JOIN M4 PROCEED TO N2 AT BALLITO, INTO AND 2102, INTO AND ALONG R102 TO R258 INTO MANDINI, INTO AND ALONG MAIN ROAD ND RETURN.		
	RETURN TRIP.				
	ALONG R245, IN	ITO N2, JOIN M4 AT BALLITO, PROCEED ALONG M4	FROM AMATIKULU, INTO R258, INTO AND ALONG R102 VIA DARNALL INTO AND I TO DURBAN, RIGHT INTO ARGYLE ROAD, LEFT INTO UMGENI ROAD, RIGHT INTO ALICE STREET, LEFT INTO ALBERT STREET TO CARTWRIGHT FLATS TAXI RANK.		
2.10	21004R2100F51	0049737 - DURBAN TO NEWCASTLE			
	ALONG N3 AND		O FIRST AVENUE INTO EPSOME ROAD AND TURN INTO LEOPOLD STREET, INTO AND G R103, INTO AND ALONG N11 TO NEWCASTLE, TURN INTO ALLEN STREET, INTO I RANK AND RETURN.		
		TLE TAXI RANK INTO VOORTREKKER STREET, INT T COLENSO, INTO AND ALONG N3 TO DURBAN, IN	O KIRKLAND STREET, INTO ALLEN STREET, INTO AND ALONG N11, INTO AND ALONG TO OLD DUTCH ROAD, ALICE STREET		
12.11	21004R22027Q10049750 - DURBAN TO STANGER FROM APPROVED TAXI RANK IN DURBAN TO APPROVED TAXI RANK IN STANGER DIRECT AND RE TURN FORWARD TRIP.				
	ROUTE: FROM CARTWRIGHT FLATS TAXI RANK INTO UMGENI ROAD TURN INTO ARGYLE ROAD AND JOIN M4, INTO AND ALONG M4, INTO R214 VIA UMHLALI, JOIN R102 VIA SHAKASKRAAL TURN INTO CHIEF ALBERT LUTHULI STREET INTO BALCOMBE ROAD TO KWA DUKUZA/STANGER TAXI RANK AND RETURN.				
	RETURN TRIP.	ETURN TRIP.			
	INTO R214 VIA U	JMHLALI, INTO AND ALONG M4 TO DURBAN, INTO	IBE ROAD, INTO CHIEF ALBERT LUTHULI STREET, JOIN THE R102 VIA SHAKASKRAAL ARGYLE ROAD, LEFT INTO UMGENI ROAD, RIGHT INTO LEOPOLD STREET, RIGHT LBERT STREET, INTO CARTWRIGHT FLATS TAXI RANK.		
12.12		0049749 - DURBAN TO MKUZE ED TAXI RANK IN DURBAN TO APPROVED TAXI RAI	NK IN MKUZE DIRECT AND RETURN.		
		IGHT FLATS TAXI RANK INTO UMGENI ROAD TURN MKUZE MAIN ROAD, INTO EAGLE AVENUE TO MKU	I INTO ARGYLE ROAD AND JOIN M4 PROCEED TO N2 AT BALLITO, INTO AND ALONG JZE TAXI RANK AND RETURN.		
	RETURN				
	RIGHT INTO AR		, INTO AND ALONG N2, JOIN M4 AT BALLITO, PROCEED ALONG M4 TO DURBAN, O LEOPOLD STREET, RIGHT INTO WARWICK AVENUE, RIGHT INTO ALICE STREET,		
12.13		0049743 - DURBAN TO MELMOTH ED TAXI RANKS IN DURBAN TO APPROVED TAXI RA	ANK IN MELMOTH DIRECT AND RETURN.		
			IRST AVENUE / STAMFORDHILL ROAD INTO ARGYLE ROAD JOIN M4 PROCEED TO N2 TO MELMOTH, INTO AND VICTORIA STREET TO MELMOTH TAXI RANK AND RETURN.		
	RETURN				
	DURBAN, RIGHT		LONG R66, INTO AND ALONG N2, JOIN M4 AT BALLITO; PROCEED ALONG M4 TO RIGHT INTO LEOPOLD STREET, RIGHT IN TO WARWICK AVENUE, RIGHT INTO ALICE ABBE STREET TAXI RANK.		
2.14	21004R22071P1	0049740 - DURBAN TO GINGINDLOVU			
	FROM APPROVE	ED TAXI RANK IN DURBAN TO APPROVED TAXI RA	NK IN GINGINDLOVU DIRECT AND RETURN		
	ROAD JOIN M4 I		) OSBORNE STREET, INTO FIRST AVENUE / STAMFORDHILL ROAD INTO ARGYLE HE N2 TO R258, INTO AND ALONG R258, INTO AND ALONG ROAD R102 TO MAIN GINDLOVU TAXI RANK AND RETURN.		
	BALLITO, PROC	EED ALONG M4 TO DURBAN, RIGHT INTO ARGYLE	N STREET, INTO AND ALONG R102, INTO AND ALONG R258, INTO N2, JOIN M4 AT ROAD, LEFT INTO UMGENI ROAD, RIGHT INTO LEOPOLD STREET, RIGHT INTO RT STREET, INTO UMGENI ROAD TO CRABBE STREET TAXI RANK.		

		transport		GAZETTE
2		Department:		
1		Transport		LGKZNG10-2023-JUN
10	Source East	Province of KwaZulu-Natal		REGION: ALL
12.15			TAXI RANK IN MTUBATUBA DIRECT AND RETU	JRN
	ROUTE: FROM CRABBE STREET TAXI RANK, LEFT INTO OSBORNE STREET INTO FIRST AVENUE / STAMFORDHILL ROAD INTO ARGYLE ROAD JOIN M4 PROCEED TO N2 AT BALLITO, INTO AND ALONG N2 TO BHOBOZA ROAD (MTUBATUBA) INTO AND ALONG BHOBOZA ROAD, INTO AND ALONG RIVERVIEW ROAD, INTO AND ALONG JOHN ROSS ROAD, INTO AND ALONG NYATHI ROAD TO MTUBATUBA TAXI RANK AND RETURN.			G BHOBOZA ROAD, INTO AND ALONG
	RETURN TRIP.			
	INTO AND ALON	IG BHOBOZA ROAD, INTO AND ALONG N2,		S ROAD, INTO AND ALONG RIVERVIEW ROAD, O DURBAN, RIGHT INTO ARGYLE ROAD, LEFT SE STREET, LEFT INTO ALBERT STREET,
12.16		049752 - DURBAN TO NONGOMA ED TAXI RANK IN DURBAN TO APPROVED '	TAXI RANK IN NONGOMA .	
	FORWARD TRIP			
	M4 PROCEED TO		R66, INTO AND ALONG R66 BY PASSING ESH	IFORDHILL ROAD INTO ARGYLE ROAD AND JOIN IOWE, INTO AND ALONG R34, TURN TO R66 TO
	RETURN TRIP.			
	AND ALONG N2, STREET, RIGHT	, JOIN M4 AT BALLITO, PROCEED ALONG M INTO WARWICK AVENUE, RIGHT INTO ALI		O AND ALONG R66 BY PASSING ESHOWE, INTO EFT INTO UMGENI ROAD, RIGHT INTO LEOPOLD GENI ROAD, TO CRABBE STREET TAXI RANK.
12.17		0049733 - DURBAN TO DUNDEE		
	N3 AND PROCEE		NG R103, JOIN N11 PROCEED TO R692 TO DU	), UMGENI ROAD INTO LEOPOLD STREET JOIN INDEE INTO AND ALONG R68, INTO DUNDEE
	FROM VICTORIA COLENSO, INTO TAXI RANK.	A STREET TAXI RANK INTO AND ALONG RE AND ALONG N3 TO DURBAN, OLD DUTCH	8, INTO AND ALONG R692, INTO AND ALONG I I ROAD, ALICE STREET, LEFT INTO ALBERT ST	N11, INTO AND ALONG R103, JOIN N3 AT IREET, UMGENI ROAD TO CRABBE STREET
12.18		0049745 - DURBAN TO BABANANGO ED TAXI RANK IN DURBAN TO APPROVED 1	TAXI RANK IN BABANANGO DIRECT AND RETU	JRN.
			AD TURN INTO ARGYLE ROAD AND JOIN M4 P ONG R68 TO TAXI RANK AT BABANANGO ANE	ROCEED TO N2 AT BALLITO, INTO AND ALONG ) RETURN.
	RETURN TRIP			
	INTO ARGYLE R		TO LEOPOLD STREET, RIGHT INTO WARWICK	LITO; PROCEED ALONG M4 TO DURBAN, RIGHT AVENUE, RIGHT INTO ALICE STREET, LEFT
12.19			TAXI RANK IN VRYHEID DIRECT AND RETURN	
	BALLITO INTO A		INTO AND ALONG R34 VIA MELMOTH AND CO	FORDHILL ROAD JOIN M4 PROCEED TO N2 AT NTINUE TO VRYHEID EAST ON R34 JOIN
	RETURN TRIP.			
	ALONG R66 VIA UMGENI ROAD,	GINGINDLOVU, INTO AND ALONG N2, JOIN		NTO AND ALONG R34 VIA MELMOTH, INTO AND IRBAN, RIGHT INTO ARGYLE ROAD, LEFT INTO REET, LEFT INTO ALBERT STREET, UMGENI
		RIP IS THE FORWARD TRIP IN REVERSE SA	AVE AND EXCEPT WHERE ONE WAY STREETS BLE TO THAT OF THE FORWARD TRIP AND AS	
12.20	21004R2207TM1	0049736 - DURBAN TO HLUHLUWE		
	N2 AT BALLITO,		EET, INTO FIRST AVENUE / STAMFORDHILL RO VE INTO MAIN ROAD HLULUWE, INTO HLULUW	DAD INTO ARGYLE ROAD JOIN M4 PROCEED TO /E TAXI RANK AND RETURN.
	RIGHT INTO ARC		GHT INTO LEOPOLD STREET, RIGHT INTO WA	T BALLITO; PROCEED ALONG M4 TO DURBAN, RWICK AVENUE, RIGHT INTO ALICE STREET,
12.21	21004R2207W31	0049734 - DURBAN TO RICHARDS BAY		
	N2 AT BALLITO,			DAD INTO ARGYLE ROAD JOIN M4 PROCEED TO ALONG BULLION ROAD, INTO KRUGER RAND
	ALONG N2, JOIN	M4 AT BALLITO, PROCEED ALONG M4 TO	DAD, INTO AND ALONG BULLION ROAD, ALON DURBAN, RIGHT INTO ARGYLE ROAD, LEFT I CE STREET, LEFT INTO ALBERT STREET, INTO	NTO UMGENI ROAD, RIGHT INTO LEOPOLD

		transport	GAZETTE
2		Department:	
		Transport Province of KwaZulu-Natal	REGION: ALL
	SURF.		REGION ALL
12.22		0049741 - DURBAN TO EMPANGENI ED TAXI RANK IN DURBAN TO APPROVED TA	XI RANKS IN EMPANGENI DIRECT AND RETURN.
	N2 AT BALLITO,	STREET TAXI RANK, INTO OSBORNE STREET INTO AND ALONG N2 TO R66, INTO AND ALO OSS HIGHWAY TO EMPANGENI "A" TAXI RAN	, INTO FIRST AVENUE / STAMFORDHILL ROAD INTO ARGYLE ROAD JOIN M4 PROCEED TO NG R66 BY PASSING GINGINDLOVU, INTO ALONG R102 TO EMPANGENI, LEFT INTO AND { AND RETURN.
	RETURN		
	AND ALONG N2	, JOIN M4 AT BALLITO, PROCEED ALONG M4 1	DSS HIGHWAY, RIGHT INTO R102, INTO AND ALONG R66 BY PASSING GINGINDLOVU, INTO TO DURBAN, RIGHT INTO ARGYLE ROAD, LEFT INTO UMGENI ROAD, RIGHT INTO LEOPOLD STREET, LEFT INTO ALBERT STREET, INTO UMGENI ROAD TO CRABBE STREET TAXI
	N2 AT BALLITO,		, INTO FIRST AVENUE / STAMFORDHILL ROAD INTO ARGYLE ROAD JOIN M4 PROCEED TO NG R66 BY PASSING GINGINDLOVU INTO AND ALONG R102, INTO AND ALONG TANNER D RETURN.
	RETURN		
	N2, JOIN M4 AT INTO WARWICK	BALLITO, PROCEED ALONG M4 TO DURBAN, AVENUE, RIGHT INTO ALICE STREET, LEFT I	ROAD, INTO AND ALONG R102, INTO AND ALONG R66 BY PASSING GINGINDLOVU, INTO RIGHT INTO ARGYLE ROAD, INTO UMGENI ROAD, RIGHT INTO LEOPOLD STREET, RIGHT NTO ALBERT STREET, INTO UMGENI ROAD TO CRABBE STREET TAXI RANK.
12.23		0049760 - DURBAN TO WELKOM.	
	HARRISMITH, IN		.ONG UMGENI ROAD, RIGHT INTO AND ALONG LEOPOLD STREET INTO AND ALONG N3 TO AL, INTO AND ALONG R70 VIA VENTERSBERG, INTO AND ALONG R73 VIA VIRGINIA INTO D TO TAXI RANK IN WELKOM AND RETURN.
	RETURN TRIP.		
	AND ALONG R7		IHUSI ROAD, INTO AND ALONG POWER ROAD, INTO AND ALONG R73 VIA VIRGINIA, INTO IA SENEKAL AND BETHLEHEM, INTO HARRISMITH, INTO AND ALONG N3 TO DURBAN, INTO ET, INTO CARTWRIGHT FLATS TAXI RANK.
	ALTERNATIVEL	Y: VIA PINETOWN ON RETURN TRIPS TO DUR	BAN (DROP PASSENGERS ONLY).
			N INTO AND ALONG OLD MAIN ROAD RIGHT INTO CROMPTON STREET TO M13, JOIN N3 AT LD DUTCH ROAD, ALICE STREET TO CARTWRIGHT FLATS TAXI RANK.
	NB: RETURN JO THE RETURN TH	RIP IS THE FORWARD TRIP IN REVERSE SAVE	E AND EXCEPT WHERE ONE WAY STREETS IN CITY AREAS DO NOT ALLOW THIS WHER HAT OF THE FORWARD TRIP AND AS PRESCRIBED BY THE RELEVANT LOCAL AUTHORITY.
12.24		0049759 - DURBAN TO QWA QWA ED TAXI RANK IN DURBAN TO APPROVED TAX	XI RANK IN QWAQWA DIRECT AND RETURN
	HARRISMITH FF AND RETURN.	ROM HARRISMITH ALONG R712, INTO AND AL	ONG UMGENI ROAD, INTO AND ALONG LEOPOLD STREET, INTO AND ALONG N3 TO ONG R57 TO PHUTHADITJABA INTO AND ALONG MAMPOI STREET TO QWAQWA TAXI RANK
		YINTO AND ALONG N3 TO R74, INTO AND A T TO QWAQWA TAXI RANK AND RETURN.	LONG R74, TO R712, INTO AND ALONG R712, INTO AND ALONG R57 TO PHUTHADITJABA,
	RETURN TRIP.		
			20I STREET, INTO AND ALONG R57, INTO AND ALONG R712 TO HARRISMITH, INTO AND SET, LEFT INTO ALBERT STREET, INTO CARTWRIGHT FLATS TAXI RANK.
	ALTERNATIVEL	Y: VIA PINETOWN ON RETURN TRIPS TO DUR	BAN (DROP PASSENGERS ONLY).
	M13, JOIN N3 AT CARTWRIGHT F		TO PINETOWN INTO AND ALONG OLD MAIN ROAD RIGHT INTO CROMPTON STREET TO DURBAN INTO OLD DUTCH ROAD, ALICE STREET LEFT INTO ALBERT STREET TO
12.25	FROM CRABBE PROCEED TO N		, INTO FIRST AVENUE / STAMFORDHILL ROAD INTO ARGYLE ROAD AND JOIN M4 NTO AND ALONG R66 BY PASSING ESHOWE, INTO AND ALONG R34, RIGHT INTO AND O ULUNDI TAXI RANK AND RETURN.
	ESHOWE, INTO	AND ALONG N2, JOIN M4 AT BALLITO, PROCE STREET, RIGHT INTO WARWICK AVENUE, RIG	INTO AND ALONG R66, INTO AND ALONG R34, INTO AND ALONG R66 BY PASSING EED ALONG M4 TO DURBAN, RIGHT INTO ARGYLE ROAD, LEFT INTO UMGENI ROAD, RIGHT GHT INTO ALICE STREET, LEFT INTO ALBERT STREET, INTO UMGENI ROAD TO CRABBE
12.26	2206LS22071P1	0053699 - DURBAN TO GINGINDLOVU	
			XI RANK IN GINGINDLOVU DIRECT AND RETURN.
	PROCEED TO N		STREET, INTO FIRST AVENUE/STAMFORDHILL ROAD INTO ARGYLE ROAD JOIN M4 R258, INTO AND ALONG R258, INTO AND ALONG ROAD R102 TO MAIN STREET, JLOVU TAXI RANK AND RETURN.
	RETURN TRIP.		
	DURBAN, RIGHT		, INTO AND ALONG R258, INTO N2, JOIN M4 AT BALLITO; PROCEED ALONG M4 TO DAD, RIGHT INTO LEOPOLD STREET, RIGHT INTO WARWICK AVENUE, RIGHT INTO ALICE O CRABBE STREET TAXI RANK.

		<b>transport</b> Department: Transport Province of KwaZulu-Nata	1	GAZETTE LGKZNG10-2023-JUN REGION: ALL
12.27	FROM APPROVE	STREET TAXI RANK, LEFT INTO OSBOI	O R66, INTO AND ALONG R66, TO ESHOW	RETURN. NFORDHILL ROAD INTO ARGYLE ROAD JOIN M4 WE, INTO AND ALONG JOHN ROSS HIGHWAY, INTO
	BALLITO, PROCI	EED ALONG M4 TO DURBAN, RIGHT IN		NTO AND ALONG R66, INTO AND ALONG N2, JOIN M4 AT ROAD, RIGHT INTO LEOPOLD STREET, RIGHT INTO O CRABBE STREET TAXI RANK.
12.28	FROM OSBORNI STREET), INTO I INTO LYELL STF MBEKI DRIVE, IN	N3, PASS MOOI RIVER OFF RAMP AND REET, LYELL STREET BECOMES N11, P ITO R23 PASS PERDEKOP, R23 BECOM IT INTO BURGER STREET TAXI RANK.	TURN RIGHT TO R103, PASS COLENSO, PASS NEWCASTLE, LEFT TO ADELADE TA	I BECOMES INGUCE, RIGHT DAVID WEBSTER (LEOPOLD PASS ROOSBOM OFF RAMP AND TURN RIGHT TO N11, AMBO STREET, PASS VOLKSRUST, RIGHT TO GOVAN T TO BURGER STREET INTO BURGER STREET INTO
	FROM STANDER TAMBO STREET MENTIONED BE	RTON TAXI RANK IN BURGER STREET, , LEFT TO N11 OFF RAMP AND TURN L	EFT TO R103, PASS ROOSBOM AND COL DAD, INTO JOHANNES NKOSI (ALICE STR	TO VRY STREET, LEFT TO R23, RIGHT TO ADELADE LENSO OFF RAMP AND LEFT TO N3, PASS ALL PLACES EET), LEFT TO INGCUCE (ALBERT STREET), INTO
12.29	KZPRERC27282	83 - DURBAN TO WITBANK.		
	STREET), INTO I INTO LYELL STR	N3, PASS MOOI RIVER OFF RAMP AND REET, LYELL STREET BECOMING N11,	TURN RIGHT TO R103, PASS COLENSO, PASS LADYSMITH, PASS NEWCASTLE, P	I BECOMES INGUCE, RIGHT DAVID WEBSTER (LEOPOLD PASS ROOSBOM OFF RAMP AND TURN RIGHT TO N11, ASS CHARLESTOWN, PASS VOLKSRUST, PASS , RIGHT TO BEAUTY AVENUE, TO DUVAN TAXI RANK IN
	RETURN ROUTE			
	AND LEFT TO R	103, PASS ROOSBOM AND COLENSO O		35, LEFT TO N17, RIGHT TO M35, INTO N11 OFF RAMP D DUTCH ROAD, INTO JOHANNES NKOSI (ALICE EET TAXI RANK.
12.30	KZPRERC27285	77 - DURBAN TO VEREENIGING		
	STREET), INTO I	N3, PASS PIETERMARITZBURG, PASS I		I BECOMES INGUCE, RIGHT DAVID WEBSTER (LEOPOLD WARDEN, LEFT TO R54, LEFT TO R42, RIGHT TO AND RETURN ON THE SAME ROUTE.
	RETURN ROUTE			
		EFT TO OLD DUTCH ROAD, INTO JOHA		PASS ALL ABOVE MENTIONED PLACES THAT ARE ON THE NGUCE (ALBERT STREET), INTO UMGENI ROAD, LEFT TO

	<b>transport</b> Department:         Transport         Province of KwaZulu-Natal		GAZETTE LGKZNG10-2023-JUN REGION: ALL
1)	Application Number: APP0156858	2)	Gazette Number: LGKZNG10-2023-JUN
3)	Applicant: M NALA ID NO. 5702165357084 Association: DURBAN LONG DISTANCE TAXI ASSOCIATIO	<b>4)</b> N	Applicant Address: 273 UMNGENI CENTER 32 UMNGENI ROAD DURBAN
5)	Existing Licence Holder: NOT APPLICABLE ID NO. NOT APPLICABLE	6)	4001 Existing Licence Holder Address: NOT APPLICABLE
7)	Type of application: NEW OPERATING LICENCE	8)	Operating Licence Number: NOTAVAILABLE
) 9)	Vehicle Type: MINIBUS	10)	1 X 15 (SEATED) + 0 (STANDING)
11)	Region: DURBAN CENTRAL	10)	
12.1	21004R11008Z10049758 - DURBAN TO JOHANNESBURG FROM APPROVED TAXI RANK IN DURBAN TO WANDERERS STR	EET, JOHANNESBUF	RG TO PARK CITY TAXI RANK NO. 2 DIRECT AND RETURN.
	ROUTE: FROM CRABBE STREET / OSBORNE STREET TAXI RANK ALONG N3 BY PASSING PIETERMARTIZBURG, HARRISMITH TO N TROY STREET, PLAIN STREET, WANDERERS STREET, TO WAND	VI2 WEST JOHANNES	JE, EPSOME ROAD, UMGENI ROAD, LEOPOLD STREET, INTO AND BBURG, INTO AND ALONG HARROW ROAD, ANDERSON STREET, XI RANK JOHANNESBURG AND RETURN.
	RETURN TRIP.		
		ITH, AND PIETERMA	T, ANDERSON STREET, INTO AND ALONG HARROW ROAD, INTO RITZBURG TO DURBAN, INTO OLD DUTCH ROAD, ALICE STREET, EET TAXI RANK.
12.2	21004R21004R00049732 - DURBAN TO KRANSKOP FROM CARTWRIGHT FLATS TAXI RANK, INTO UMGENI ROAD TU N2 INTO AND ALONG R74 BY PASSING STANGER TO KRANSKOP		COAD AND JOIN M4 PROCEED TO N2 AT BALLITO, PROCEED ALONG ROAD KRANSKOP TO KRANSKOP TAXI RANK AND RETURN.
		UMGENI ROAD, RIG	S STANGER, INTO AND ALONG N2, JOIN M4 AT BALLITO, PROCEED HT INTO LEOPOLD STREET, RIGHT INTO WARWICK AVENUE, RIGHT IK.
12.3	21004R21004R00049746 - DURBAN TO MANGUZA FROM APPROVED TAXI RANKS IN DURBAN TO APPROVED TAXI	RANKS IN MANGUZ	A DIRECT AND RETURN.
			DAD AND JOIN M4 PROCEED TO N2 AT BALLITO, INTO AND ALONG DNG R22 TO KWANGWANASE, INTO MAIN ROAD KWANGWANASE
	RETURN		
	FROM KWANGWANASE TAXI RANK INTO MAIN ROAD, INTO AND BALLITO, PROCEED ALONG M4 TO DURBAN, RIGHT INTO ARGYI WARWICK AVENUE, RIGHT INTO ALICE STREET, LEFT INTO ALB	LE STREET, LEFT IN	
12.4	21004R21004R00049751 - DURBAN TO PONGOLA APPROVED TAXI RANKS IN DURBAN TO APPROVED TAXI RANKS	S IN PONGOLA DIRE	CT AND RETURN.
	FROM CARTWRIGHT FLATS TAXI RANK, INTO UMGENI ROAD, IN PONGOLA, TURNING INTO PONGOLA TAXI RANK AND RETURN.	TO ARGYLE ROAD J	OIN M4 PROCEED TO N2 AT BALLITO, INTO AND ALONG N2 TO
	RETURN		
	FROM PONGOLA TAXI RANK, INTO AND ALONG N2, JOIN M4 AT I UMGENI ROAD, RIGHT INTO LEOPOLD STREET, RIGHT INTO WA CARTWRIGHT FLATS TAXI RANK.		
12.5	21004R21004R00049757 - DURBAN TO FICKSBURG FROM APPROVED TAXI RANK IN DURBAN TO APPROVED TAXI F FORWARD TRIP	RANK IN FICKSBURG	DIRECT AND RETURN
		A FOURIESBERG, IN	GHT INTO AND ALONG LEOPOLD STREET INTO AND ALONG N3 TO ITO AND ALONG R26 TO FICKSBURG, INTO MC CABE STREET, INTO
	RETURN TRIP.		
	ROUTE: FROM FICKSBURG TAXI RANK INTO AND ALONG TOORI FICKSBURG, INTO AND ALONG R712 TO HARRISMITH INTO AND STREET, INTO CARTWRIGHT FLATS TAXI RANK.	N STREET, INTO MC ALONG N3 TO DUR	CABE STREET INTO AND ALONG R26, INTO AND ALONG R711 VIA BAN, INTO OLD DUTCH ROAD, ALICE STREET, LEFT INTO ALBERT
	ALTERNATIVELY: VIA PINETOWN ON RETURN TRIPS TO DURBAI FROM FICKSBURG TAXI RANKTO N3 INTO AND ALONG M13 TO M13, JOIN N3 AT PARADISE VALLEY INTO AND ALONG N3 TO DU CARTWRIGHT FLATS TAXI RANK. NO PASSENGERS TO BE PICKED UP IN PINETOWN.	) PINETOWN INTO A	ND ALONG OLD MAIN ROAD RIGHT INTO CROMPTON STREET TO
12.6	21004R21004R00049761 - CHARTER SERVICE: DURBAN TO POINTS WITHIN THE PROVINCE OF KZN ONLY. NO	PICKING UP OR SET	ITING DOWN OF PASSENGERS EN ROUTE

F F 5 12.8 2 F N <i>f</i> F F F F		Transport	LGKZNG10-2023-JUN
F F 5 12.8 2 F N <i>f</i> F F F F		Province of KwaZulu-Natal	REGION: ALL
12.8 2 F P F F F F F F	FROM CRABBE S		E STREET, INTO FIRST AVENUE / STAMFORDHILL ROAD INTO ARGYLE ROAD JOIN M4 618 ATI MTUBATUBA, INTO AND ALONG R618 TO TAXI RANK AT HLABISA AND RETURN.
12.8 2 F N F F	FROM HLABISA 1 ROAD, LEFT INTO	TAXI RANK INTO AND ALONG R618, INTO	AND ALONG N2, JOIN M4 AT BALLITO, PROCEED ALONG M4 TO DURBAN, RIGHT INTO ARGYLE STREET, RIGHT INTO WARWICK AVENUE, RIGHT INTO ALICE STREET, LEFT INTO ALBERT
N A F F		049739 - DURBAN TO LADYSMITH/ EMN/	
F			EET INTO FIRST AVENUE, JOIN EPSOME ROAD, UMGENI ROAD INTO LEOPOLD STREET, JOIN OLENSO JOIN N11 INTO LADYSMITH AND TURN AT QUEEN STREET TO LADYSMITH TAXI RANK
	OLD DUTCH ROA	AD, ALICE STREET, LEFT INTO ALBERT S	O N11, INTO AND ALONG R103, JOIN N3 AT COLENSO, INTO AND ALONG N3 TO DURBAN, INTO TREET, UMGENI ROAD TO CRABBE STREET TAXI RANK.
F			TAXI RANK IN MANDINI DIRECT AND RETURN
A	ALONG N2 UNTIL		GENI ROAD TURN INTO ARGYLE ROAD AND JOIN M4 PROCEED TO N2 AT BALLITO, INTO AND IALL TO R102, INTO AND ALONG R102 TO R258 INTO MANDINI, INTO AND ALONG MAIN ROAD RANK AND RETURN.
	RETURN TRIP.		
A	ALONG R245, IN1	TO N2, JOIN M4 AT BALLITO, PROCEED A	IN ROAD FROM AMATIKULU, INTO R258, INTO AND ALONG R102 VIA DARNALI INTO AND LONG M4 TO DURBAN, RIGHT INTO ARGYLE ROAD, LEFT INTO UMGENI ROAD, RIGHT INTO IT INTO ALICE STREET, LEFT INTO ALBERT STREET TO CARTWRIGHT FLATS TAXI RANK.
		049737 - DURBAN TO NEWCASTLE	
A	ALONG N3 AND F		EET, INTO FIRST AVENUE INTO EPSOME ROAD AND TURN INTO LEOPOLD STREET, INTO AND ND ALONG R103, INTO AND ALONG N11 TO NEWCASTLE, TURN INTO ALLEN STREET, INTO STLE TAXI RANK AND RETURN.
F			REET, INTO KIRKLAND STREET, INTO ALLEN STREET, INTO AND ALONG N11, INTO AND ALONG RBAN, INTO OLD DUTCH ROAD, ALICE STREET
F		)049750 - DURBAN TO STANGER D TAXI RANK IN DURBAN TO APPROVEL	TAXI RANK IN STANGER DIRECT AND RE TURN
ι			GENI ROAD TURN INTO ARGYLE ROAD AND JOIN M4, INTO AND ALONG M4, INTO R214 VIA F ALBERT LUTHULI STREET INTO BALCOMBE ROAD TO KWA DUKUZA/STANGER TAXI RANK
F	RETURN TRIP.		
li li	INTO R214 VIA U INTO WARWICK	MHLALI , INTO AND ALONG M4 TO DURB AVENUE, RIGHT INTO ALICE STREET LE	BALCOMBE ROAD, INTO CHIEF ALBERT LUTHULI STREET, JOIN THE R102 VIA SHAKASKRAAL, AN, INTO ARGYLE ROAD, LEFT INTO UMGENI ROAD, RIGHT INTO LEOPOLD STREET, RIGHT TINTO ALBERT STREET, INTO CARTWRIGHT FLATS TAXI RANK.
		1049749 - DURBAN TO MKUZE D TAXI RANK IN DURBAN TO APPROVEL	TAXI RANK IN MKUZE DIRECT AND RETURN.
		GHT FLATS TAXI RANK INTO UMGENI RO MKUZE MAIN ROAD, INTO EAGLE AVENU	AD TURN INTO ARGYLE ROAD AND JOIN M4 PROCEED TO N2 AT BALLITO, INTO AND ALONG E TO MKUZE TAXI RANK AND RETURN.
	RETURN		
F	RIGHT INTO ARG		IN ROAD, INTO AND ALONG N2, JOIN M4 AT BALLITO, PROCEED ALONG M4 TO DURBAN, IGHT INTO LEOPOLD STREET, RIGHT INTO WARWICK AVENUE, RIGHT INTO ALICE STREET, (I RANK.
		1049743 - DURBAN TO MELMOTH ED TAXI RANKS IN DURBAN TO APPROVE	D TAXI RANK IN MELMOTH DIRECT AND RETURN.
			E, INTO FIRST AVENUE / STAMFORDHILL ROAD INTO ARGYLE ROAD JOIN M4 PROCEED TO N2 ING R66 TO MELMOTH, INTO AND VICTORIA STREET TO MELMOTH TAXI RANK AND RETURN.
	RETURN		
E S	DURBAN, RIGHT STREET, LEFT IN	INTO ARGYLE ROAD, LEFT INTO UMGEN ITO ALBERT STREET, INTO UMGENI ROA	TO AND ALONG R66, INTO AND ALONG N2, JOIN M4 AT BALLITO; PROCEED ALONG M4 TO II ROAD, RIGHT INTO LEOPOLD STREET, RIGHT IN TO WARWICK AVENUE, RIGHT INTO ALICE ID TO CRABBE STREET TAXI RANK.
		1049740 - DURBAN TO GINGINDLOVU	TAXI RANK IN GINGINDLOVU DIRECT AND RETURN
			NK, INTO OSBORNE STREET, INTO FIRST AVENUE / STAMFORDHILL ROAD INTO ARGYLE
F	ROAD JOIN M4 P	ROCEED TO N2 AT BALLITO, PROCEED	NN, INTO OSBORNE STREET, INTO FIRST AVENUE? STAMFORDHILL ROAD INTO ARGITE ALONG THE N2 TO R258, INTO AND ALONG R258, INTO AND ALONG ROAD R102 TO MAIN T TO GINGINDLOVU TAXI RANK AND RETURN.
E	BALLITO, PROCE	EED ALONG M4 TO DURBAN, RIGHT INTO	NTO MAIN STREET, INTO AND ALONG R102, INTO AND ALONG R258, INTO N2, JOIN M4 AT ARGYLE ROAD, LEFT INTO UMGENI ROAD, RIGHT INTO LEOPOLD STREET, RIGHT INTO TO ALBERT STREET, INTO UMGENI ROAD TO CRABBE STREET TAXI RANK.

		transport	GAZETTE	
2		Department:		
		Transport	REGION: ALL	
	SULLE SULLE	Province of KwaZulu-Natal	REGION: ALL	
12.15			KI RANK IN MTUBATUBA DIRECT AND RETURN	
	PROCEED TO N	2 AT BALLITO, INTO AND ALONG N2 TO BHOB	DRNE STREET INTO FIRST AVENUE / STAMFORDHILL ROAD INTO ARGYLE ROAD JOI OZA ROAD (MTUBATUBA) INTO AND ALONG BHOBOZA ROAD, INTO AND ALONG D AND ALONG NYATHI ROAD TO MTUBATUBA TAXI RANK AND RETURN.	N M4
	RETURN TRIP.			
	INTO AND ALON INTO UMGENI R	IG BHOBOZA ROAD, INTO AND ALONG N2, JO	ATHI ROAD, INTO AND ALONG JOHN ROSS ROAD, INTO AND ALONG RIVERVIEW RO N M4 AT BALLITO, PROCEED ALONG M4 TO DURBAN, RIGHT INTO ARGYLE ROAD, LE NTO WARWICK AVENUE, RIGHT INTO ALICE STREET, LEFT INTO ALBERT STREET,	
12.16		049752 - DURBAN TO NONGOMA ED TAXI RANK IN DURBAN TO APPROVED TAX	KI RANK IN NONGOMA .	
	FORWARD TRIP			
	M4 PROCEED TO		IRNE STREET, INTO FIRST AVENUE / STAMFORDHILL ROAD INTO ARGYLE ROAD AND 6, INTO AND ALONG R66 BY PASSING ESHOWE, INTO AND ALONG R34, TURN TO R60 ND RETURN.	
	RETURN TRIP.			
	AND ALONG N2, STREET, RIGHT	JOIN M4 AT BALLITO, PROCEED ALONG M4 1 INTO WARWICK AVENUE, RIGHT INTO ALICE	SSING ULUNDI, INTO AND ALONG R34, INTO AND ALONG R66 BY PASSING ESHOWE, O DURBAN, RIGHT INTO ARGYLE ROAD, LEFT INTO UMGENI ROAD, RIGHT INTO LEO STREET, LEFT INTO ALBERT STREET, UMGENI ROAD, TO CRABBE STREET TAXI RAM	POLD
12.17		0049733 - DURBAN TO DUNDEE		
	N3 AND PROCEE		, INTO FIRST AVENUE JOIN EPSOME ROAD, UMGENI ROAD INTO LEOPOLD STREET . R103, JOIN N11 PROCEED TO R692 TO DUNDEE INTO AND ALONG R68, INTO DUNDE RETURN.	
			NTO AND ALONG R692, INTO AND ALONG N11, INTO AND ALONG R103, JOIN N3 AT DAD, ALICE STREET, LEFT INTO ALBERT STREET, UMGENI ROAD TO CRABBE STREE	т
12.18		0049745 - DURBAN TO BABANANGO ED TAXI RANK IN DURBAN TO APPROVED TAX	KI RANK IN BABANANGO DIRECT AND RETURN.	
			FURN INTO ARGYLE ROAD AND JOIN M4 PROCEED TO N2 AT BALLITO, INTO AND ALC G R68 TO TAXI RANK AT BABANANGO AND RETURN.	ONG
	RETURN TRIP			
	INTO ARGYLE R		AND ALONG R66, INTO N2, JOIN M4 AT BALLITO; PROCEED ALONG M4 TO DURBAN, R LEOPOLD STREET, RIGHT INTO WARWICK AVENUE, RIGHT INTO ALICE STREET, LEF	
12.19		)049756 - DURBAN TO VRYHEID ED TAXI RANK IN DURBAN TO APPROVED TA) '.	(I RANK IN VRYHEID DIRECT AND RETURN	
	BALLITO INTO A		RNE STREET, INTO FIRST AVENUE, STAMFORDHILL ROAD JOIN M4 PROCEED TO N2 O AND ALONG R34 VIA MELMOTH AND CONTINUE TO VRYHEID EAST ON R34 JOIN EID TAXI RANK AND RETURN.	2 AT
	RETURN TRIP.			
	ALONG R66 VIA UMGENI ROAD,	GINGINDLOVU, INTO AND ALONG N2, JOIN M	NTO STRETCH STREET, INTO R34 WEST, INTO AND ALONG R34 VIA MELMOTH, INTO 4 AT BALLITO, PROCEED ALONG M4 TO DURBAN, RIGHT INTO ARGYLE ROAD, LEFT I WARWICK AVENUE, RIGHT INTO ALICE STREET, LEFT INTO ALBERT STREET, UMGEN	NTO
		RIP IS THE FORWARD TRIP IN REVERSE SAVE	AND EXCEPT WHERE ONE WAY STREETS IN CITY AREAS DO NOT ALLOW THIS TO THAT OF THE FORWARD TRIP AND AS PRESCRIBED BY THE RELEVANT LOCAL	
12.20	21004R2207TM1	0049736 - DURBAN TO HLUHLUWE		
	N2 AT BALLITO,		, INTO FIRST AVENUE / STAMFORDHILL ROAD INTO ARGYLE ROAD JOIN M4 PROCEE NTO MAIN ROAD HLULUWE, INTO HLULUWE TAXI RANK AND RETURN.	ED TO
	RIGHT INTO ARC		ONG R22, INTO AND ALONG N2, JOIN M4 AT BALLITO; PROCEED ALONG M4 TO DURE T INTO LEOPOLD STREET, RIGHT INTO WARWICK AVENUE, RIGHT INTO ALICE STRE E STREET TAXI RANK	
12.21	21004R2207W31	0049734 - DURBAN TO RICHARDS BAY		
	N2 AT BALLITO,		, INTO FIRST AVENUE / STAMFORDHILL ROAD INTO ARGYLE ROAD JOIN M4 PROCEE NG R34 (JOHN ROSS HIGHWAY), INTO AND ALONG BULLION ROAD, INTO KRUGER R4	
	ALONG N2, JOIN	M4 AT BALLITO, PROCEED ALONG M4 TO DU	N, INTO AND ALONG BULLION ROAD, ALONG R34 (JOHN ROSS HIGHWAY), INTO AND JRBAN, RIGHT INTO ARGYLE ROAD, LEFT INTO UMGENI ROAD, RIGHT INTO LEOPOLI STREET, LEFT INTO ALBERT STREET, INTO UMGENI ROAD INTO CRABBE STREET T/	D AXI

		transport	GAZETTE	
2		Department:		
		Transport	REGION: ALL	
	SUSTAILUE SUS	Province of KwaZulu-Natal	REGION. ALL	
12.22		0049741 - DURBAN TO EMPANGENI ED TAXI RANK IN DURBAN TO APPROVE	D TAXI RANKS IN EMPANGENI DIRECT AND RETURN.	
	N2 AT BALLITO,		REET, INTO FIRST AVENUE / STAMFORDHILL ROAD INTO ARGYLE ROAD JOIN M4 PROCE ALONG R66 BY PASSING GINGINDLOVU, INTO ALONG R102 TO EMPANGENI, LEFT INTO / RANK AND RETURN.	
	RETURN			
	AND ALONG N2	, JOIN M4 AT BALLITO, PROCEED ALONG	HN ROSS HIGHWAY, RIGHT INTO R102, INTO AND ALONG R66 BY PASSING GINGINDLOVU M4 TO DURBAN, RIGHT INTO ARGYLE ROAD, LEFT INTO UMGENI ROAD, RIGHT INTO LEC LLICE STREET, LEFT INTO ALBERT STREET, INTO UMGENI ROAD TO CRABBE STREET TA:	OPOLD
	N2 AT BALLITO,		REET, INTO FIRST AVENUE / STAMFORDHILL ROAD INTO ARGYLE ROAD JOIN M4 PROCE ALONG R66 BY PASSING GINGINDLOVU INTO AND ALONG R102, INTO AND ALONG TANN IL AND RETURN.	
	RETURN			
	N2, JOIN M4 AT INTO WARWICK	BALLITO, PROCEED ALONG M4 TO DURI AVENUE, RIGHT INTO ALICE STREET, LI	NNER ROAD, INTO AND ALONG R102, INTO AND ALONG R66 BY PASSING GINGINDLOVU, BAN, RIGHT INTO ARGYLE ROAD, INTO UMGENI ROAD, RIGHT INTO LEOPOLD STREET, RI EFT INTO ALBERT STREET, INTO UMGENI ROAD TO CRABBE STREET TAXI RANK.	
12.23		10049760 - DURBAN TO WELKOM.		
	HARRISMITH, IN	TO AND ALONG N5 VIA BETHLEHEM, SE	ND ALONG UMGENI ROAD, RIGHT INTO AND ALONG LEOPOLD STREET INTO AND ALONG NEKAL, INTO AND ALONG R70 VIA VENTERSBERG, INTO AND ALONG R73 VIA VIRGINIA IN ROAD TO TAXI RANK IN WELKOM AND RETURN.	N3 TO NTO
	RETURN TRIP.			
	AND ALONG R7	0 VIA VENTERSBERG, INTO AND ALONG	/ MOTHUSI ROAD, INTO AND ALONG POWER ROAD, INTO AND ALONG R73 VIA VIRGINIA, N5 VIA SENEKAL AND BETHLEHEM, INTO HARRISMITH, INTO AND ALONG N3 TO DURBAN STREET, INTO CARTWRIGHT FLATS TAXI RANK.	
	ALTERNATIVEL	Y: VIA PINETOWN ON RETURN TRIPS TO	DURBAN (DROP PASSENGERS ONLY).	
			TOWN INTO AND ALONG OLD MAIN ROAD RIGHT INTO CROMPTON STREET TO M13, JOIN TO OLD DUTCH ROAD, ALICE STREET TO CARTWRIGHT FLATS TAXI RANK.	I N3 AT
	NO PASSENGER NB: RETURN JO	RS TO BE PICKED UP IN PINETOWN.		
	THE RETURN TH	RIP IS THE FORWARD TRIP IN REVERSE	SAVE AND EXCEPT WHERE ONE WAY STREETS IN CITY AREAS DO NOT ALLOW THIS WH TO THAT OF THE FORWARD TRIP AND AS PRESCRIBED BY THE RELEVANT LOCAL AUTH	
12.24			D TAXI RANK IN QWAQWA DIRECT AND RETURN	
			ND ALONG UMGENI ROAD, INTO AND ALONG LEOPOLD STREET, INTO AND ALONG N3 TO D ALONG R57 TO PHUTHADITJABA INTO AND ALONG MAMPOI STREET TO QWAQWA TAX	
		YINTO AND ALONG N3 TO R74, INTO A T TO QWAQWA TAXI RANK AND RETUR!	IND ALONG R74, TO R712, INTO AND ALONG R712, INTO AND ALONG R57 TO PHUTHADITJ N.	JABA,
	RETURN TRIP.			
			VAMPOI STREET, INTO AND ALONG R57, INTO AND ALONG R712 TO HARRISMITH, INTO A STREET, LEFT INTO ALBERT STREET, INTO CARTWRIGHT FLATS TAXI RANK.	ND
	ALTERNATIVEL	Y: VIA PINETOWN ON RETURN TRIPS TO	DURBAN (DROP PASSENGERS ONLY).	
	M13, JOIN N3 AT CARTWRIGHT F		M13 TO PINETOWN INTO AND ALONG OLD MAIN ROAD RIGHT INTO CROMPTON STREET I3 TO DURBAN INTO OLD DUTCH ROAD, ALICE STREET LEFT INTO ALBERT STREET TO	ТО
12.25	2206LS2206YW1	10049731 - DURBAN TO MAHLABATHINI		
	PROCEED TO N	12 AT BALLITO, INTO AND ALONG N2 TO F	REET, INTO FIRST AVENUE / STAMFORDHILL ROAD INTO ARGYLE ROAD AND JOIN M4 R66, INTO AND ALONG R66 BY PASSING ESHOWE, INTO AND ALONG R34, RIGHT INTO AN EET TO ULUNDI TAXI RANK AND RETURN.	D
	ESHOWE, INTO INTO LEOPOLD STREET TAXI R	AND ALONG N2, JOIN M4 AT BALLITO, PI STREET, RIGHT INTO WARWICK AVENU ANK.	EET, INTO AND ALONG R66, INTO AND ALONG R34, INTO AND ALONG R66 BY PASSING ROCEED ALONG M4 TO DURBAN, RIGHT INTO ARGYLE ROAD, LEFT INTO UMGENI ROAD, E, RIGHT INTO ALICE STREET, LEFT INTO ALBERT STREET, INTO UMGENI ROAD TO CRAE	
12.26		0053699 - DURBAN TO GINGINDLOVU		
	PROCEED TO N		ORNE STREET, INTO FIRST AVENUE/STAMFORDHILL ROAD INTO ARGYLE ROAD JOIN M4 2 TO R258, INTO AND ALONG R258, INTO AND ALONG ROAD R102 TO MAIN STREET, IGINDLOVU TAXI RANK AND RETURN.	
	RETURN TRIP.			
	DURBAN, RIGHT		REET, INTO AND ALONG R258, INTO N2, JOIN M4 AT BALLITO; PROCEED ALONG M4 TO NI ROAD, RIGHT INTO LEOPOLD STREET, RIGHT INTO WARWICK AVENUE, RIGHT INTO AI AD TO CRABBE STREET TAXI RANK.	LICE

		transport	GAZETTE
200		Department:	
1		Transport	LGKZNG10-2023-JUN
		Province of KwaZulu-Natal	REGION: ALL
12.27		)049748 - DURBAN TO ESHOWE ED TAXI RANK IN DURBAN TO APPROVED TAXI RANK IN ESHOWE	DIRECT AND RETURN.
	PROCEED TO N	STREET TAXI RANK, LEFT INTO OSBORNE STREET INTO FIRST AV 2 AT BALLITO, CONTINUE ALONG N2 TO R66, INTO AND ALONG R6 D TO ESHOWE TAXI RANK AND RETURN.	
	RETURN		
	BALLITO, PROCI	TAXI RANK INTO OSBORNE ROAD, INTO AND ALONG JOHN ROSS EED ALONG M4 TO DURBAN, RIGHT INTO ARGYLE ROAD, LEFT IN IUE, RIGHT INTO ALICE STREET, LEFT INTO ALBERT STREET, UMO	
12.28	KZPRERC27280	38 - DURBAN TO STANDERTON.	
	STREET), INTO I INTO LYELL STR MBEKI DRIVE, IN		
	RETURN ROUTE	i.	
	TAMBO STREET MENTIONED BE	RTON TAXI RANK IN BURGER STREET, INTO MONANI MASIYELA ST , LEFT TO N11 OFF RAMP AND TURN LEFT TO R103, PASS ROOSB FORE ON N3, LEFT TO OLD DUTCH ROAD, INTO JOHANNES NKOSI , LEFT TO CRABBE STREET TAXI RANK.	OM AND COLENSO OFF RAMP AND LEFT TO N3, PASS ALL PLACES
12.29	KZPRERC27282	83 - DURBAN TO WITBANK.	
	STREET), INTO I INTO LYELL STR	N3, PASS MOOI RIVER OFF RAMP AND TURN RIGHT TO R103, PAS REET, LYELL STREET BECOMING N11, PASS LADYSMITH, PASS NE	OAD, WHICH BECOMES INGUCE, RIGHT DAVID WEBSTER (LEOPOLD S COLENSO, PASS ROOSBOM OFF RAMP AND TURN RIGHT TO N11, WCASTLE, PASS CHARLESTOWN, PASS VOLKSRUST, PASS IHT TO R544, RIGHT TO BEAUTY AVENUE, TO DUVAN TAXI RANK IN
	RETURN ROUTE	<u>.</u>	
	AND LEFT TO R	AXI RANK IN WITBANK, LEFT TO BEAUTY STREET, LEFT TO R544, 103, PASS ROOSBOM AND COLENSO OFF RAMP AND LEFT TO N3, TO INGCUCE (ALBERT STREET), INTO UMNGENI ROAD, LEFT TO C	LEFT TO OLD DUTCH ROAD, INTO JOHANNES NKOSI (ALICE
12.30	KZPRERC27285	77 - DURBAN TO VEREENIGING	
	STREET), INTO I	E ROAD TAXI RANK, LEFT TO FIRST AVENUE, BECOMES EPSOM R N3, PASS PIETERMARITZBURG, PASS MOOI RIVER, PASS HARRISM ZOG STREET, LEFT TO UNION STREET, TO VEREENIGING TAXI RA	
	RETURN ROUTE	:	
		EFT TO OLD DUTCH ROAD, INTO JOHANNES NKOSI (ALICE STREE	854, TO N3, PASS ALL ABOVE MENTIONED PLACES THAT ARE ON THE T), LEFT TO INGUCE (ALBERT STREET), INTO UMGENI ROAD, LEFT TO

		<b>transport</b> Department: Transport Province of KwaZulu-Natal		GAZETTE LGKZNG10-2023-JUN REGION: ALL
1)	Application Num	nber: APP0156872	2)	Gazette Number: LGKZNG10-2023-JUN
3)	Applicant: TJ SH ID NO. 69012854 Association: DU		4)	Applicant Address: SUITE 32 UMNGENI CENTRE 273 UMNGENI ROAD DURBAN
5)	Existing Licence ID NO. NOT APP	9 Holder: NOT APPLICABLE PLICABLE	6)	4001 Existing Licence Holder Address: NOT APPLICABLE
7)	Type of applicat	ion: NEW OPERATING LICENCE	8)	Operating Licence Number: NOTAVAILABLE
7) 9)	Vehicle Type: M		3) 10)	1 X 15 (SEATED) + 0 (STANDING)
11)	Region: DURBAI		10,	
, 12.1		049758 - DURBAN TO JOHANNESBURG		
				RG TO PARK CITY TAXI RANK NO. 2 DIRECT AND RETURN.
	ALONG N3 BY PA		JOHANNES	JE, EPSOME ROAD, UMGENI ROAD, LEOPOLD STREET, INTO AND SBURG, INTO AND ALONG HARROW ROAD, ANDERSON STREET, XI RANK JOHANNESBURG AND RETURN.
	RETURN TRIP.			
	AND ALONG M2	VANDERERS STREET TAXI RANK INTO PLAIN STREET, TR EAST, INTO AND ALONG N3 PASSING HARRISMITH, AND R RT STREET, UMGENI ROAD INTO CRABBE STREET / OSB	PIETERMA	T, ANDERSON STREET, INTO AND ALONG HARROW ROAD, INTO RITZBURG TO DURBAN, INTO OLD DUTCH ROAD, ALICE STREET, IEET TAXI RANK.
12.2	FROM CARTWRI			ROAD AND JOIN M4 PROCEED TO N2 AT BALLITO, PROCEED ALONG ROAD KRANSKOP TO KRANSKOP TAXI RANK AND RETURN.
	ALONG M4 TO D		ROAD, RIG	S STANGER, INTO AND ALONG N2, JOIN M4 AT BALLITO, PROCEED HT INTO LEOPOLD STREET, RIGHT INTO WARWICK AVENUE, RIGHT IK.
12.3		0049746 - DURBAN TO MANGUZA ED TAXI RANKS IN DURBAN TO APPROVED TAXI RANKS IN	MANGUZ	A DIRECT AND RETURN.
	N2, INTO AND AL			DAD AND JOIN M4 PROCEED TO N2 AT BALLITO, INTO AND ALONG NG R22 TO KWANGWANASE, INTO MAIN ROAD KWANGWANASE
	RETURN			
	BALLITO, PROCE		T, LEFT IN	ND ALONG R38 PASSING JOZINI, INTO AND ALONG N2, JOIN M4 AT TO UMGENI ROAD, RIGHT INTO LEOPOLD STREET, RIGHT INTO ARTWRIGHT FLATS TAXI RANK.
12.4		)049751 - DURBAN TO PONGOLA I RANKS IN DURBAN TO APPROVED TAXI RANKS IN PONG	IOLA DIRE	CT AND RETURN.
		GHT FLATS TAXI RANK, INTO UMGENI ROAD, INTO ARGYI NING INTO PONGOLA TAXI RANK AND RETURN.	E ROAD J	OIN M4 PROCEED TO N2 AT BALLITO, INTO AND ALONG N2 TO
	RETURN			
	UMGENI ROAD, I			ALONG M4 TO DURBAN, RIGHT INTO ARGYLE ROAD, LEFT INTO GHT INTO ALICE STREET LEFT INTO ALBERT STREET, INTO
12.5		0049757 - DURBAN TO FICKSBURG ED TAXI RANK IN DURBAN TO APPROVED TAXI RANK IN FI	CKSBURG	DIRECT AND RETURN
	HARRISMITH INT		SBERG, IN	GHT INTO AND ALONG LEOPOLD STREET INTO AND ALONG N3 TO ITO AND ALONG R26 TO FICKSBURG, INTO MC CABE STREET, INTO
	RETURN TRIP.			
	FICKSBURG, INT			CABE STREET INTO AND ALONG R26, INTO AND ALONG R711 VIA BAN, INTO OLD DUTCH ROAD, ALICE STREET, LEFT INTO ALBERT
	FROM FICKSBUF M13, JOIN N3 AT CARTWRIGHT FI NO PASSENGER	PARADISE VALLEY INTO AND ALONG N3 TO DURBAN, IN LATS TAXI RANK. IS TO BE PICKED UP IN PINETOWN.	VN INTO A	ERS ONLY): IND ALONG OLD MAIN ROAD RIGHT INTO CROMPTON STREET TO JTCH ROAD, ALICE STREET LEFT INTO ALBERT STREET TO
12.6		0049761 - CHARTER SERVICE: INTS WITHIN THE PROVINCE OF KZN ONLY. NO PICKING I	JP OR SET	ITING DOWN OF PASSENGERS EN ROUTE.

		<b>transport</b> Department: Transport	GAZETTE LGKZNG10-2023-JUN
~	and the second s	Province of KwaZulu-Natal	REGION: ALL
2.7	FROM CRABBE		INTO FIRST AVENUE / STAMFORDHILL ROAD INTO ARGYLE ROAD JOIN M4 UBATUBA, INTO AND ALONG R618 TO TAXI RANK AT HLABISA AND RETURN.
	ROAD, LEFT INT		NG N2, JOIN M4 AT BALLITO, PROCEED ALONG M4 TO DURBAN, RIGHT INTO ARGYLE RIGHT INTO WARWICK AVENUE, RIGHT INTO ALICE STREET, LEFT INTO ALBERT
2.8		0049739 - DURBAN TO LADYSMITH/ EMNAMBITHI	
			FIRST AVENUE, JOIN EPSOME ROAD, UMGENI ROAD INTO LEOPOLD STREET, JOIN JOIN N11 INTO LADYSMITH AND TURN AT QUEEN STREET TO LADYSMITH TAXI RANH
		TH TAXI RANK INTO QUEEN STREET, INTO N11, INT AD, ALICE STREET, LEFT INTO ALBERT STREET, UN	O AND ALONG R103, JOIN N3 AT COLENSO, INTO AND ALONG N3 TO DURBAN, INTO /IGENI ROAD TO CRABBE STREET TAXI RANK.
2.9		10049742 - DURBAN TO MANDENI ED TAXI RANK IN DURBAN TO APPROVED TAXI RAN 2.	IK IN MANDINI DIRECT AND RETURN
	ALONG N2 UNTI		D TURN INTO ARGYLE ROAD AND JOIN M4 PROCEED TO N2 AT BALLITO, INTO AND 102, INTO AND ALONG R102 TO R258 INTO MANDINI, INTO AND ALONG MAIN ROAD D RETURN.
	RETURN TRIP.		
	ALONG R245, IN	ITO N2, JOIN M4 AT BALLITO, PROCEED ALONG M4	FROM AMATIKULU, INTO R258, INTO AND ALONG R102 VIA DARNALL INTO AND TO DURBAN, RIGHT INTO ARGYLE ROAD, LEFT INTO UMGENI ROAD, RIGHT INTO LICE STREET, LEFT INTO ALBERT STREET TO CARTWRIGHT FLATS TAXI RANK.
2.10	21004R2100F51	0049737 - DURBAN TO NEWCASTLE	
	ALONG N3 AND		) FIRST AVENUE INTO EPSOME ROAD AND TURN INTO LEOPOLD STREET, INTO AND 3 R103, INTO AND ALONG N11 TO NEWCASTLE, TURN INTO ALLEN STREET, INTO RANK AND RETURN.
	RETURN FROM NEWCAS R103, JOIN N3 A	TLE TAXI RANK INTO VOORTREKKER STREET, INTO T COLENSO, INTO AND ALONG N3 TO DURBAN, INT	D KIRKLAND STREET, INTO ALLEN STREET, INTO AND ALONG N11, INTO AND ALONG O OLD DUTCH ROAD, ALICE STREET
2.11		0049750 - DURBAN TO STANGER ED TAXI RANK IN DURBAN TO APPROVED TAXI RAN ?.	IK IN STANGER DIRECT AND RE TURN
			D TURN INTO ARGYLE ROAD AND JOIN M4, INTO AND ALONG M4, INTO R214 VIA LUTHULI STREET INTO BALCOMBE ROAD TO KWA DUKUZA/STANGER TAXI RANK
	RETURN TRIP.		
	INTO R214 VIA L	JMHLALI , INTO AND ALONG M4 TO DURBAN, INTO A	3E ROAD, INTO CHIEF ALBERT LUTHULI STREET, JOIN THE R102 VIA SHAKASKRAAL RGYLE ROAD, LEFT INTO UMGENI ROAD, RIGHT INTO LEOPOLD STREET, RIGHT LBERT STREET, INTO CARTWRIGHT FLATS TAXI RANK.
2.12		0049749 - DURBAN TO MKUZE ED TAXI RANK IN DURBAN TO APPROVED TAXI RAN	K IN MKUZE DIRECT AND RETURN.
	FROM CARTWR N2 RIGHT INTO	IGHT FLATS TAXI RANK INTO UMGENI ROAD TURN MKUZE MAIN ROAD, INTO EAGLE AVENUE TO MKU	INTO ARGYLE ROAD AND JOIN M4 PROCEED TO N2 AT BALLITO, INTO AND ALONG ZE TAXI RANK AND RETURN.
	RETURN		
	RIGHT INTO AR	AXI RANK INTO EAGLE AVENUE, INTO MAIN ROAD, GYLE ROAD, LEFT INTO UMGENI ROAD, RIGHT INTO ERT STREET TO CARTWRIGHT FLATS TAXI RANK.	INTO AND ALONG N2, JOIN M4 AT BALLITO, PROCEED ALONG M4 TO DURBAN, D LEOPOLD STREET, RIGHT INTO WARWICK AVENUE, RIGHT INTO ALICE STREET,
2.13		0049743 - DURBAN TO MELMOTH ED TAXI RANKS IN DURBAN TO APPROVED TAXI RA	- NK IN MELMOTH DIRECT AND RETURN.
	FROM CRABBE AT BALLITO, INT	STREET TAXI RANK, LEFT INTO OSBORNE, INTO FI TO AND ALONG N2 TO R66, INTO AND ALONG R66 T	RST AVENUE / STAMFORDHILL ROAD INTO ARGYLE ROAD JOIN M4 PROCEED TO N2 O MELMOTH, INTO AND VICTORIA STREET TO MELMOTH TAXI RANK AND RETURN.
	RETURN		
	DURBAN, RIGHT		ONG R66, INTO AND ALONG N2, JOIN M4 AT BALLITO; PROCEED ALONG M4 TO IGHT INTO LEOPOLD STREET, RIGHT IN TO WARWICK AVENUE, RIGHT INTO ALICE BBE STREET TAXI RANK.
2.14	21004R22071P1	0049740 - DURBAN TO GINGINDLOVU	
	FROM APPROVE	ED TAXI RANK IN DURBAN TO APPROVED TAXI RAN	IK IN GINGINDLOVU DIRECT AND RETURN
	ROAD JOIN M4 I		OSBORNE STREET, INTO FIRST AVENUE / STAMFORDHILL ROAD INTO ARGYLE E N2 TO R258, INTO AND ALONG R258, INTO AND ALONG ROAD R102 TO MAIN JINDLOVU TAXI RANK AND RETURN.
	BALLITO, PROC	EED ALONG M4 TO DURBAN, RIGHT INTO ARGYLE	STREET, INTO AND ALONG R102, INTO AND ALONG R258, INTO N2, JOIN M4 AT ROAD, LEFT INTO UMGENI ROAD, RIGHT INTO LEOPOLD STREET, RIGHT INTO T STREET, INTO UMGENI ROAD TO CRABBE STREET TAXI RANK.

		transport		GAZETTE
275		Department:		
R		Transport		LGKZNG10-2023-JUN
	STATUTE SUIT	Province of KwaZulu-Natal		REGION: ALL
12.15		0049747 - DURBAN TO MTUBATUBA ED TAXI RANK IN DURBAN TO APPROVED TAXI RAN	IK IN MTUBATUBA DIRECT AND RETU	RN
	PROCEED TO N2	CRABBE STREET TAXI RANK, LEFT INTO OSBORNE 2 AT BALLITO, INTO AND ALONG N2 TO BHOBOZA I AD, INTO AND ALONG JOHN ROSS ROAD, INTO AND	ROAD (MTUBATUBA) INTO AND ALONG	G BHOBOZA ROAD, INTO AND ALONG
	RETURN TRIP.			
	INTO AND ALON INTO UMGENI R	ITUBATUBA TAXI RANK, INTO AND ALONG NYATHI G BHOBOZA ROAD, INTO AND ALONG N2, JOIN M4 OAD, RIGHT INTO LEOPOLD STREET, RIGHT INTO ' TO CRABBE STREET TAXI RANK	AT BALLITO, PROCEED ALONG M4 TO	DURBAN, RIGHT INTO ARGYLE ROAD, LEFT
12.16		049752 - DURBAN TO NONGOMA ED TAXI RANK IN DURBAN TO APPROVED TAXI RAM	IK IN NONGOMA .	
	FORWARD TRIP			
	M4 PROCEED TO	CRABBE STREET TAXI RANK LEFT INTO OSBORNE O N2 AT BALLITO, INTO AND ALONG N2 TO R66, INT VASSING ULUNDI TO NONGOMA TAXI RANK AND RE	O AND ALONG R66 BY PASSING ESH	
	RETURN TRIP.			
	AND ALONG N2,	NONGOMA TAXI RANK, TURN INTO R66 BY PASSING JOIN M4 AT BALLITO, PROCEED ALONG M4 TO DU INTO WARWICK AVENUE, RIGHT INTO ALICE STRE	RBAN, RIGHT INTO ARGYLE ROAD, LE	EFT INTO UMGENI ROAD, RIGHT INTO LEOPOLD
12.17	21004R2207BP10	0049733 - DURBAN TO DUNDEE		
	N3 AND PROCEE	STREET TAXI RANK, INTO OSBORNE STREET, INTO ED ALONG N3 TO R103 AT COLENSO, ALONG R103 ICTORIA STREET TAXI RANK IN DUNDEE AND RET	JOIN N11 PROCEED TO R692 TO DU	
		A STREET TAXI RANK INTO AND ALONG R68, INTO / AND ALONG N3 TO DURBAN, OLD DUTCH ROAD, /		
12.18		0049745 - DURBAN TO BABANANGO ED TAXI RANK IN DURBAN TO APPROVED TAXI RAN	IK IN BABANANGO DIRECT AND RETU	JRN.
		IGHT FLATS TAXI RANK INTO UMGENI ROAD TURN INTO AND ALONG R66, LEFT INTO AND ALONG R66		
	RETURN TRIP			
	INTO ARGYLE R	IGO TAXI RANK INTO AND ALONG R68, INTO AND A OAD, LEFT INTO UMGENI ROAD, RIGHT INTO LEOF TREET, TO CARTWRIGHT FLATS TAXI RANK.		
12.19		0049756 - DURBAN TO VRYHEID ED TAXI RANK IN DURBAN TO APPROVED TAXI RAM	IK IN VRYHEID DIRECT AND RETURN	
	BALLITO INTO A	RABBE STREET TAXI RANK LEFT INTO OSBORNE ND ALONG N2, TO R66 VIA GINGINDLOVU INTO AN ET AND TURN AT BOCRET STREET TO VRYHEID T/	D ALONG R34 VIA MELMOTH AND COM	
	RETURN TRIP.			
	ALONG R66 VIA UMGENI ROAD,	/RYHEID TAXI RANK INTO BOCRET STREET, INTO 5 GINGINDLOVU, INTO AND ALONG N2, JOIN M4 AT E RIGHT INTO LEOPOLD STREET, RIGHT INTO WARV BE STREET TAXI RANK.	BALLITO, PROCEED ALONG M4 TO DU	RBAN, RIGHT INTO ARGYLE ROAD, LEFT INTO
		URNEY RIP IS THE FORWARD TRIP IN REVERSE SAVE AND HE ROUTE SHALL BE AS CLOSE AS POSSIBLE TO T		
12.20	21004R2207TM1	0049736 - DURBAN TO HLUHLUWE		
	N2 AT BALLITO,	STREET TAXI RANK, INTO OSBORNE STREET, INTO INTO AND ALONG N2 TO R22 AT HLUHLUWE INTO		
	RIGHT INTO ARC	E TAXI RANK, INTO MAIN ROAD, INTO AND ALONG I GYLE ROAD, LEFT INTO UMGENI ROAD, RIGHT INTI RT STREET, INTO UMGENI ROAD TO CRABBE STR	D LEOPOLD STREET, RIGHT INTO WAI	
12.21	21004R2207W31	0049734 - DURBAN TO RICHARDS BAY		
	N2 AT BALLITO,	STREET TAXI RANK, INTO OSBORNE STREET, INTO INTO AND ALONG N2 TO R34, INTO AND ALONG R3 RDSBAY TAXI RANK AND RETURN.		
	ALONG N2, JOIN	SBAY TAXI RANK, INTO KRUGER RAND ROAD, INT I M4 AT BALLITO, PROCEED ALONG M4 TO DURBAI INTO WARWICK AVENUE, RIGHT INTO ALICE STRE	N, RIGHT INTO ARGYLE ROAD, LEFT IN	NTO UMGENI ROAD, RIGHT INTO LEOPOLD

		transport	GAZETTE
9		Department:	LGKZNG10-2023-JUN
Ę		Transport <b>Province of KwaZulu-Natal</b>	REGION: ALL
12.22		0049741 - DURBAN TO EMPANGENI ED TAXI RANK IN DURBAN TO APPROVED TAX	I RANKS IN EMPANGENI DIRECT AND RETURN.
	N2 AT BALLITO,	STREET TAXI RANK, INTO OSBORNE STREET, INTO AND ALONG N2 TO R66, INTO AND ALON OSS HIGHWAY TO EMPANGENI "A" TAXI RANK	INTO FIRST AVENUE / STAMFORDHILL ROAD INTO ARGYLE ROAD JOIN M4 PROCEED TO IG R66 BY PASSING GINGINDLOVU, INTO ALONG R102 TO EMPANGENI, LEFT INTO AND AND RETURN.
	RETURN		
	AND ALONG N2	, JOIN M4 AT BALLITO, PROCEED ALONG M4 T	ISS HIGHWAY, RIGHT INTO R102, INTO AND ALONG R66 BY PASSING GINGINDLOVU, INTO O DURBAN, RIGHT INTO ARGYLE ROAD, LEFT INTO UMGENI ROAD, RIGHT INTO LEOPOLD STREET, LEFT INTO ALBERT STREET, INTO UMGENI ROAD TO CRABBE STREET TAXI
	N2 AT BALLITO,		INTO FIRST AVENUE / STAMFORDHILL ROAD INTO ARGYLE ROAD JOIN M4 PROCEED TO IG R66 BY PASSING GINGINDLOVU INTO AND ALONG R102, INTO AND ALONG TANNER RETURN.
	RETURN		
	N2, JOIN M4 AT INTO WARWICK	BALLITO, PROCEED ALONG M4 TO DURBAN, F AVENUE, RIGHT INTO ALICE STREET, LEFT IN	ROAD, INTO AND ALONG R102, INTO AND ALONG R66 BY PASSING GINGINDLOVU, INTO RIGHT INTO ARGYLE ROAD, INTO UMGENI ROAD, RIGHT INTO LEOPOLD STREET, RIGHT ITO ALBERT STREET, INTO UMGENI ROAD TO CRABBE STREET TAXI RANK.
12.23	21004R7100MF1	0049760 - DURBAN TO WELKOM.	
	HARRISMITH, IN		DNG UMGENI ROAD, RIGHT INTO AND ALONG LEOPOLD STREET INTO AND ALONG N3 TO L, INTO AND ALONG R70 VIA VENTERSBERG, INTO AND ALONG R73 VIA VIRGINIA INTO I TO TAXI RANK IN WELKOM AND RETURN.
	RETURN TRIP.		
	AND ALONG R7		HUSI ROAD, INTO AND ALONG POWER ROAD, INTO AND ALONG R73 VIA VIRGINIA, INTO A SENEKAL AND BETHLEHEM, INTO HARRISMITH, INTO AND ALONG N3 TO DURBAN, INTO ET, INTO CARTWRIGHT FLATS TAXI RANK.
	ALTERNATIVEL	Y: VIA PINETOWN ON RETURN TRIPS TO DURE	BAN (DROP PASSENGERS ONLY).
			I INTO AND ALONG OLD MAIN ROAD RIGHT INTO CROMPTON STREET TO M13, JOIN N3 AT D DUTCH ROAD, ALICE STREET TO CARTWRIGHT FLATS TAXI RANK.
	NB: RETURN JC THE RETURN TI	RIP IS THE FORWARD TRIP IN REVERSE SAVE	AND EXCEPT WHERE ONE WAY STREETS IN CITY AREAS DO NOT ALLOW THIS WHER IAT OF THE FORWARD TRIP AND AS PRESCRIBED BY THE RELEVANT LOCAL AUTHORITY.
12.24		0049759 - DURBAN TO QWA QWA ED TAXI RANK IN DURBAN TO APPROVED TAX	I RANK IN QWAQWA DIRECT AND RETURN
	HARRISMITH FF AND RETURN.	ROM HARRISMITH ALONG R712, INTO AND ALC	ONG UMGENI ROAD, INTO AND ALONG LEOPOLD STREET, INTO AND ALONG N3 TO ING R57 TO PHUTHADITJABA INTO AND ALONG MAMPOI STREET TO QWAQWA TAXI RANK
	MAMPOI STREE	YINTO AND ALONG N3 TO R74, INTO AND AI T TO QWAQWA TAXI RANK AND RETURN.	ONG R74, TO R712, INTO AND ALONG R712, INTO AND ALONG R57 TO PHUTHADITJABA,
	RETURN TRIP.		
	ALONG N3 TO D	DURBAN, INTO OLD DUTCH ROAD, ALICE STRE	OI STREET, INTO AND ALONG R57, INTO AND ALONG R712 TO HARRISMITH, INTO AND ET, LEFT INTO ALBERT STREET, INTO CARTWRIGHT FLATS TAXI RANK.
	ALTERNATIVEL	Y: VIA PINETOWN ON RETURN TRIPS TO DURE	AN (DROP PASSENGERS ONLY).
	M13, JOIN N3 A CARTWRIGHT F		O PINETOWN INTO AND ALONG OLD MAIN ROAD RIGHT INTO CROMPTON STREET TO DURBAN INTO OLD DUTCH ROAD, ALICE STREET LEFT INTO ALBERT STREET TO
12.25	FROM CRABBE PROCEED TO N		INTO FIRST AVENUE / STAMFORDHILL ROAD INTO ARGYLE ROAD AND JOIN M4 ITO AND ALONG R66 BY PASSING ESHOWE, INTO AND ALONG R34, RIGHT INTO AND D ULUNDI TAXI RANK AND RETURN.
	ESHOWE, INTO	AND ALONG N2, JOIN M4 AT BALLITO, PROCE STREET, RIGHT INTO WARWICK AVENUE, RIG	NTO AND ALONG R66, INTO AND ALONG R34, INTO AND ALONG R66 BY PASSING ED ALONG M4 TO DURBAN, RIGHT INTO ARGYLE ROAD, LEFT INTO UMGENI ROAD, RIGHT HT INTO ALICE STREET, LEFT INTO ALBERT STREET, INTO UMGENI ROAD TO CRABBE
12.26	2206LS22071P1	0053699 - DURBAN TO GINGINDLOVU	
	FROM APPROV	ED TAXI RANK IN DURBAN TO APPROVED TAX	I RANK IN GINGINDLOVU DIRECT AND RETURN.
	PROCEED TO N		STREET, INTO FIRST AVENUE/STAMFORDHILL ROAD INTO ARGYLE ROAD JOIN M4 258, INTO AND ALONG R258, INTO AND ALONG ROAD R102 TO MAIN STREET, LOVU TAXI RANK AND RETURN.
	RETURN TRIP.		
	DURBAN, RIGH		INTO AND ALONG R258, INTO N2, JOIN M4 AT BALLITO; PROCEED ALONG M4 TO AD, RIGHT INTO LEOPOLD STREET, RIGHT INTO WARWICK AVENUE, RIGHT INTO ALICE CRABBE STREET TAXI RANK.

		<b>transport</b> Department: Transport Province of KwaZulu-Natal		GAZETTE LGKZNG10-2023-JUN REGION: ALL
12.27		)049748 - DURBAN TO ESHOWE ED TAXI RANK IN DURBAN TO APPROVED "	TAXI RANK IN ESHOWE DIRECT AND RETURN	
	PROCEED TO N		STREET INTO FIRST AVENUE / STAMFORDHI 56, INTO AND ALONG R66, TO ESHOWE, INTO	
	RETURN			
	BALLITO, PROCI	EED ALONG M4 TO DURBAN, RIGHT INTO A	ND ALONG JOHN ROSS HIGHWAY, INTO AND ARGYLE ROAD, LEFT INTO UMGENI ROAD, RIC O ALBERT STREET, UMGENI ROAD TO CRABB	
12.28	KZPRERC27280	38 - DURBAN TO STANDERTON.		
	STREET), INTO I INTO LYELL STR MBEKI DRIVE, IN	N3, PASS MOOI RIVER OFF RAMP AND TUP REET, LYELL STREET BECOMES N11, PASS		
	RETURN ROUTE			
	TAMBO STREET MENTIONED BE	, LEFT TO N11 OFF RAMP AND TURN LEFT	D MONANI MASIYELA STREET, LEFT TO VRY S TO R103, PASS ROOSBOM AND COLENSO OF INTO JOHANNES NKOSI (ALICE STREET), LEF	FF RAMP AND LEFT TO N3, PASS ALL PLACES
12.29	KZPRERC27282	83 - DURBAN TO WITBANK.		
	STREET), INTO I	N3, PASS MOOI RIVER OFF RAMP AND TUR REET, LYELL STREET BECOMING N11, PAS	RN RIGHT TO R103, PASS COLENSO, PASS RC S LADYSMITH, PASS NEWCASTLE, PASS CHA	ES INGUCE, RIGHT DAVID WEBSTER (LEOPOLD JOSBOM OFF RAMP AND TURN RIGHT TO N11, RLESTOWN, PASS VOLKSRUST, PASS O BEAUTY AVENUE, TO DUVAN TAXI RANK IN
	RETURN ROUTE			
	AND LEFT TO R	103, PASS ROOSBOM AND COLENSO OFF	STREET, LEFT TO R544, RIGHT TO M35, LEFT T RAMP AND LEFT TO N3, LEFT TO OLD DUTCH IGENI ROAD, LEFT TO CRABBE STREET TAXI	ROAD, INTO JOHANNES NKOSI (ALICE
12.30	KZPRERC27285	77 - DURBAN TO VEREENIGING		
	STREET), INTO I	N3, PASS PIETERMARITZBURG, PASS MOO	JE, BECOMES EPSOM ROAD, WHICH BECOME DI RIVER, PASS HARRISMITH, PASS WARDEN, D VEREENIGING TAXI RANK (RS022) AND RETI	ES INGUCE, RIGHT DAVID WEBSTER (LEOPOLD LEFT TO R54, LEFT TO R42, RIGHT TO URN ON THE SAME ROUTE.
	RETURN ROUTE	<u>:</u>		
		EFT TO OLD DUTCH ROAD, INTO JOHANNE		ABOVE MENTIONED PLACES THAT ARE ON THE ALBERT STREET), INTO UMGENI ROAD, LEFT TO

	Department:		GAZETTE LGKZNG10-2023-JUN
4	Transport Province of KwaZulu-Natal		REGION: ALL
)	Application Number: APP0156876	2)	Gazette Number: LGKZNG10-2023-JUN
)	Applicant: TJ SHEZI ID NO. 6901285459080 Association: DURBAN LONG DISTANCE TAXI ASSOCIATION	4)	Applicant Address: SUITE 32 UMNGENI CENTRE 273 UMNGENI ROAD DURBAN 4001
)	Existing Licence Holder: NOT APPLICABLE ID NO. NOT APPLICABLE	6)	Existing Licence Holder Address: NOT APPLICABLE
)	Type of application: NEW OPERATING LICENCE	8)	Operating Licence Number: NOTAVAILABLE
))		10)	1 X 15 (SEATED) + 0 (STANDING)
1) 2.1	Region: DURBAN CENTRAL 21004R11008Z10049758 - DURBAN TO JOHANNESBURG		
	FROM APPROVED TAXI RANK IN DURBAN TO WANDERERS STREET, JOH		
	ROUTE: FROM CRABBE STREET / OSBORNE STREET TAXI RANK INTO FI ALONG N3 BY PASSING PIETERMARTIZBURG, HARRISMITH TO M2 WEST TROY STREET, PLAIN STREET, WANDERERS STREET, TO WANDERERS	<b>JOHANNES</b>	SBURG, INTO AND ALONG HARROW ROAD, ANDERSON STREET,
	RETURN TRIP.		
	ROUTE: FROM WANDERERS STREET TAXI RANK INTO PLAIN STREET, TH AND ALONG M2 EAST, INTO AND ALONG N3 PASSING HARRISMITH, AND LEFT INTO ALBERT STREET, UMGENI ROAD INTO CRABBE STREET / OSI	PIETERMA	RITZBURG TO DURBAN, INTO OLD DUTCH ROAD, ALICE STREET,
2.2	21004R21004R00049732 - DURBAN TO KRANSKOP FROM CARTWRIGHT FLATS TAXI RANK, INTO UMGENI ROAD TURN INTO N2 INTO AND ALONG R74 BY PASSING STANGER TO KRANSKOP, RIGHT	O ARGYLE R INTO MAIN	ROAD AND JOIN M4 PROCEED TO N2 AT BALLITO, PROCEED ALONG ROAD KRANSKOP TO KRANSKOP TAXI RANK AND RETURN.
	FROM KRANSKOP TAXI RANK, INTO MAIN ROAD, INTO AND ALONG R74 E ALONG M4 TO DURBAN, RIGHT INTO ARGYLE ROAD, LEFT INTO UMGENI INTO ALICE STREET, LEFT INTO ALBERT STREET TO CARTWRIGHT FLAT	I ROAD, RIG	HT INTO LEOPOLD STREET, RIGHT INTO WARWICK AVENUE, RIGH
2.3	21004R21004R00049746 - DURBAN TO MANGUZA FROM APPROVED TAXI RANKS IN DURBAN TO APPROVED TAXI RANKS I	IN MANGUZ	A DIRECT AND RETURN.
	FROM CARTWRIGHT FLATS TAXI RANK INTO UMGENI ROAD TURN INTO N2, INTO AND ALONG R38, INTO AND ALONG R38 BY PASSING JOZINI IN TO KWANGWANSE TAXI RANK AND RETURN.		
	RETURN		
	FROM KWANGWANASE TAXI RANK INTO MAIN ROAD, INTO AND ALONG I BALLITO, PROCEED ALONG M4 TO DURBAN, RIGHT INTO ARGYLE STREI WARWICK AVENUE, RIGHT INTO ALICE STREET, LEFT INTO ALBERT STR	ET, LEFT IN	TO UMGENI ROAD, RIGHT INTO LEOPOLD STREET, RIGHT INTO
2.4	21004R21004R00049751 - DURBAN TO PONGOLA APPROVED TAXI RANKS IN DURBAN TO APPROVED TAXI RANKS IN PON	IGOLA DIRE	CT AND RETURN.
	FROM CARTWRIGHT FLATS TAXI RANK, INTO UMGENI ROAD, INTO ARGY PONGOLA, TURNING INTO PONGOLA TAXI RANK AND RETURN.	YLE ROAD J	OIN M4 PROCEED TO N2 AT BALLITO, INTO AND ALONG N2 TO
	RETURN		
	FROM PONGOLA TAXI RANK, INTO AND ALONG N2, JOIN M4 AT BALLITO, UMGENI ROAD, RIGHT INTO LEOPOLD STREET, RIGHT INTO WARWICK A CARTWRIGHT FLATS TAXI RANK.		
2.5	UMGENI ROAD, RIGHT INTO LEOPOLD STREET, RIGHT INTO WARWICK A	AVENUE, RIC	GHT INTO ALICE STREET LEFT INTO ALBERT STREET, INTO
2.5	UMGENI ROAD, RIGHT INTO LEOPOLD STREET, RIGHT INTO WARWICK A CARTWRIGHT FLATS TAXI RANK. 21004R21004R000049757 - DURBAN TO FICKSBURG FROM APPROVED TAXI RANK IN DURBAN TO APPROVED TAXI RANK IN F	AVENUE, RIG FICKSBURG ENI ROAD RI IESBERG, IN	GHT INTO ALICE STREET LEFT INTO ALBERT STREET, INTO
2.5	UMGENI ROAD, RIGHT INTO LEOPOLD STREET, RIGHT INTO WARWICK A CARTWRIGHT FLATS TAXI RANK. 21004R21004R200049757 - DURBAN TO FICKSBURG FROM APPROVED TAXI RANK IN DURBAN TO APPROVED TAXI RANK IN F FORWARD TRIP ROUTE: FROM CARTWRIGHT FLATS TAXI RANK INTO AND ALONG UMGE HARRISMITH INTO AND ALONG R712, INTO AND ALONG R711 VIA FOURI	AVENUE, RIG FICKSBURG ENI ROAD RI IESBERG, IN	GHT INTO ALICE STREET LEFT INTO ALBERT STREET, INTO
2.5	UMGENI ROAD, RIGHT INTO LEOPOLD STREET, RIGHT INTO WARWICK A CARTWRIGHT FLATS TAXI RANK. 21004R21004R00049757 - DURBAN TO FICKSBURG FROM APPROVED TAXI RANK IN DURBAN TO APPROVED TAXI RANK IN F FORWARD TRIP ROUTE: FROM CARTWRIGHT FLATS TAXI RANK INTO AND ALONG UMGE HARRISMITH INTO AND ALONG R712, INTO AND ALONG R711 VIA FOURI AND ALONG TOORN STREET TO TAXI RANK IN FICKSBURG AND RETURN	FICKSBURG FICKSBURG ENI ROAD RI IESBERG, IN N.	GHT INTO ALICE STREET LEFT INTO ALBERT STREET, INTO
2.5	UMGENI ROAD, RIGHT INTO LEOPOLD STREET, RIGHT INTO WARWICK A CARTWRIGHT FLATS TAXI RANK. 21004R21004P0057 - DURBAN TO FICKSBURG FROM APPROVED TAXI RANK IN DURBAN TO APPROVED TAXI RANK IN F FORWARD TRIP ROUTE: FROM CARTWRIGHT FLATS TAXI RANK INTO AND ALONG UMGE HARRISMITH INTO AND ALONG R712, INTO AND ALONG R711 VIA FOURI AND ALONG TOORN STREET TO TAXI RANK IN FICKSBURG AND RETURN RETURN TRIP. ROUTE: FROM FICKSBURG TAXI RANK INTO AND ALONG TOORN STREE FICKSBURG, INTO AND ALONG R712 TO HARRISMITH INTO AND ALONG I	AVENUE, RIC FICKSBURG ENI ROAD RI IESBERG, IN N. T, INTO MC N3 TO DURI PASSENGE DWN INTO A	GHT INTO ALICE STREET LEFT INTO ALBERT STREET, INTO IDIRECT AND RETURN IGHT INTO AND ALONG LEOPOLD STREET INTO AND ALONG N3 TO ITO AND ALONG R26 TO FICKSBURG, INTO MC CABE STREET, INTO CABE STREET INTO AND ALONG R26, INTO AND ALONG R711 VIA BAN, INTO OLD DUTCH ROAD, ALICE STREET, LEFT INTO ALBERT ERS ONLY): IND ALONG OLD MAIN ROAD RIGHT INTO CROMPTON STREET TO
	UMGENI ROAD, RIGHT INTO LEOPOLD STREET, RIGHT INTO WARWICK A CARTWRIGHT FLATS TAXI RANK. 21004R21004R20049757 - DURBAN TO FICKSBURG FROM APPROVED TAXI RANK IN DURBAN TO APPROVED TAXI RANK IN F FORWARD TRIP ROUTE: FROM CARTWRIGHT FLATS TAXI RANK INTO AND ALONG UMGE HARRISMITH INTO AND ALONG R712, INTO AND ALONG R711 VIA FOURI AND ALONG TOORN STREET TO TAXI RANK IN FICKSBURG AND RETURN RETURN TRIP. ROUTE: FROM FICKSBURG TAXI RANK INTO AND ALONG TOORN STREE FICKSBURG, INTO AND ALONG R712 TO HARRISMITH INTO AND ALONG I STREET, INTO CARTWRIGHT FLATS TAXI RANK. ALTERNATIVELY: VIA PINETOWN ON RETURN TRIPS TO DURBAN (DROP FROM FICKSBURG TAXI RANKTO N3 INTO AND ALONG M13 TO PINETC M13, JOIN N3 AT PARADISE VALLEY INTO AND ALONG N3 TO DURBAN, IN CARTWRIGHT FLATS TAXI RANK.	AVENUE, RIG FICKSBURG ENI ROAD RI ESBERG, IN N. T, INTO MC N3 TO DURI PASSENGE DWN INTO A NTO OLD DU	GHT INTO ALICE STREET LEFT INTO ALBERT STREET, INTO DIRECT AND RETURN GHT INTO AND ALONG LEOPOLD STREET INTO AND ALONG N3 TO ITO AND ALONG R26 TO FICKSBURG, INTO AND ALONG R711 VIA CABE STREET INTO AND ALONG R26, INTO AND ALONG R711 VIA BAN, INTO OLD DUTCH ROAD, ALICE STREET, LEFT INTO ALBERT ERS ONLY): ND ALONG OLD MAIN ROAD RIGHT INTO CROMPTON STREET TO JTCH ROAD, ALICE STREET LEFT INTO ALBERT STREET TO
2.5	UMGENI ROAD, RIGHT INTO LEOPOLD STREET, RIGHT INTO WARWICK A CARTWRIGHT FLATS TAXI RANK. 21004R10049757 - DURBAN TO FICKSBURG FROM APPROVED TAXI RANK IN DURBAN TO APPROVED TAXI RANK IN F FORWARD TRIP ROUTE: FROM CARTWRIGHT FLATS TAXI RANK INTO AND ALONG UMGE HARRISMITH INTO AND ALONG R712, INTO AND ALONG R711 VIA FOURI AND ALONG TOORN STREET TO TAXI RANK IN FICKSBURG AND RETURN RETURN TRIP. ROUTE: FROM FICKSBURG TAXI RANK INTO AND ALONG TOORN STREE FICKSBURG, INTO AND ALONG R712 TO HARRISMITH INTO AND ALONG I STREET, INTO CARTWRIGHT FLATS TAXI RANK. ALTERNATIVELY: VIA PINETOWN ON RETURN TRIPS TO DURBAN (DROP FROM FICKSBURG TAXI RANKTO AND ALONG M3 TO PINETO M13, JOIN N3 AT PARADISE VALLEY INTO AND ALONG M3 TO DURBAN, IN CARTWRIGHT FLATS TAXI RANK. NO PASSENGERS TO BE PICKED UP IN PINETOWN. 21004R21004R00049761 - CHARTER SERVICE:	AVENUE, RIG FICKSBURG ENI ROAD RI ESBERG, IN N. T, INTO MC N3 TO DURI PASSENGE PASSENGE DWN INTO A NTO OLD DU G UP OR SET	GHT INTO ALICE STREET LEFT INTO ALBERT STREET, INTO DIRECT AND RETURN GHT INTO AND ALONG LEOPOLD STREET INTO AND ALONG N3 TO ITO AND ALONG R26 TO FICKSBURG, INTO AND ALONG R711 VIA CABE STREET INTO AND ALONG R26, INTO AND ALONG R711 VIA BAN, INTO OLD DUTCH ROAD, ALICE STREET, LEFT INTO ALBERT ERS ONLY): IND ALONG OLD MAIN ROAD RIGHT INTO CROMPTON STREET TO JTCH ROAD, ALICE STREET LEFT INTO ALBERT STREET TO ITING DOWN OF PASSENGERS EN ROUTE. NUE / STAMFORDHILL ROAD INTO ARGYLE ROAD JOIN M4

		transport		GAZETTE
		Department:		LGKZNG10-2023-JUN
		Transport	-1	REGION: ALL
	ANTION CONTRACTOR	Province of KwaZulu-Nata	11	
12.8		0049739 - DURBAN TO LADYSMITH/ EN		
			STREET INTO FIRST AVENUE, JOIN EPSOME ROAI AT COLENSO JOIN N11 INTO LADYSMITH AND TUR	
			INTO N11, INTO AND ALONG R103, JOIN N3 AT CO RT STREET, UMGENI ROAD TO CRABBE STREET T/	
12.9			VED TAXI RANK IN MANDINI DIRECT AND RETURN	I
	ALONG N2 UNTI		UMGENI ROAD TURN INTO ARGYLE ROAD AND JO ARNALL TO R102, INTO AND ALONG R102 TO R258 FAXI RANK AND RETURN.	
	RETURN TRIP.			
	ALONG R245, IN	ITO N2, JOIN M4 AT BALLITO, PROCEE	S MAIN ROAD FROM AMATIKULU, INTO R258, INTO ED ALONG M4 TO DURBAN, RIGHT INTO ARGYLE R RIGHT INTO ALICE STREET, LEFT INTO ALBERT ST	ROAD, LEFT INTO UMGENI ROAD, RIGHT INTO
12.10	21004R2100F510	0049737 - DURBAN TO NEWCASTLE		
	ALONG N3 AND		STREET, INTO FIRST AVENUE INTO EPSOME ROA O AND ALONG R103, INTO AND ALONG N11 TO NE /CASTLE TAXI RANK AND RETURN.	
			STREET, INTO KIRKLAND STREET, INTO ALLEN S DURBAN, INTO OLD DUTCH ROAD, ALICE STREE	
12.11			VED TAXI RANK IN STANGER DIRECT AND RE TUR	RN
			UMGENI ROAD TURN INTO ARGYLE ROAD AND JC CHIEF ALBERT LUTHULI STREET INTO BALCOMBE	
	RETURN TRIP.			
	INTO R214 VIA U	JMHLALI , INTO AND ALONG M4 TO DU	NTO BALCOMBE ROAD, INTO CHIEF ALBERT LUTH JRBAN, INTO ARGYLE ROAD, LEFT INTO UMGENI F LEFT INTO ALBERT STREET, INTO CARTWRIGHT	ROAD, RIGHT INTO LEOPOLD STREET, RIGHT
12.12		0049749 - DURBAN TO MKUZE ED TAXI RANK IN DURBAN TO APPRO\	VED TAXI RANK IN MKUZE DIRECT AND RETURN.	
			I ROAD TURN INTO ARGYLE ROAD AND JOIN M4 P NUE TO MKUZE TAXI RANK AND RETURN.	PROCEED TO N2 AT BALLITO, INTO AND ALONG
	RETURN			
	RIGHT INTO AR		) MAIN ROAD, INTO AND ALONG N2, JOIN M4 AT BA D, RIGHT INTO LEOPOLD STREET, RIGHT INTO WA TAXI RANK.	
12.13		0049743 - DURBAN TO MELMOTH ED TAXI RANKS IN DURBAN TO APPRO	OVED TAXI RANK IN MELMOTH DIRECT AND RETU	IRN.
			DRNE, INTO FIRST AVENUE / STAMFORDHILL ROAI ALONG R66 TO MELMOTH, INTO AND VICTORIA ST	
	RETURN			
	DURBAN, RIGHT	FINTO ARGYLE ROAD, LEFT INTO UMO	, INTO AND ALONG R66, INTO AND ALONG N2, JOII GENI ROAD, RIGHT INTO LEOPOLD STREET, RIGH ROAD TO CRABBE STREET TAXI RANK.	
12.14	21004R22071P1	0049740 - DURBAN TO GINGINDLOVU		
	FROM APPROVE	ED TAXI RANK IN DURBAN TO APPRON	VED TAXI RANK IN GINGINDLOVU DIRECT AND RE	TURN
	ROAD JOIN M4 I	PROCEED TO N2 AT BALLITO, PROCE	(I RANK, INTO OSBORNE STREET, INTO FIRST AVE ED ALONG THE N2 TO R258, INTO AND ALONG R2 REET TO GINGINDLOVU TAXI RANK AND RETURN.	258, INTO AND ALONG ROAD R102 TO MAIN
	BALLITO, PROC	EED ALONG M4 TO DURBAN, RIGHT IN	NK INTO MAIN STREET, INTO AND ALONG R102, IN NTO ARGYLE ROAD, LEFT INTO UMGENI ROAD, RI T INTO ALBERT STREET, INTO UMGENI ROAD TO (	IGHT INTO LEOPOLD STREET, RIGHT INTO

		transport	G	AZETTE
22		Department:		<b>ZNG10-2023-JUN</b>
		Transport		ION: ALL
	AND	Province of KwaZulu-Natal	REG	ION: ALL
12.15			I RANK IN MTUBATUBA DIRECT AND RETURN	
	PROCEED TO N	2 AT BALLITO, INTO AND ALONG N2 TO BHOB	DRNE STREET INTO FIRST AVENUE / STAMFORDHII OZA ROAD (MTUBATUBA) INTO AND ALONG BHOB( ) AND ALONG NYATHI ROAD TO MTUBATUBA TAXI	OZA ROAD, INTO AND ALONG
	RETURN TRIP.			
	INTO AND ALON INTO UMGENI R	IG BHOBOZA ROAD, INTO AND ALONG N2, JO	ATHI ROAD, INTO AND ALONG JOHN ROSS ROAD, N M4 AT BALLITO, PROCEED ALONG M4 TO DURBA NTO WARWICK AVENUE, RIGHT INTO ALICE STREE	AN, RIGHT INTO ARGYLE ROAD, LEFT
12.16		1049752 - DURBAN TO NONGOMA ED TAXI RANK IN DURBAN TO APPROVED TA	I RANK IN NONGOMA .	
	FORWARD TRIP	<u>.</u>		
	M4 PROCEED TO		RNE STREET, INTO FIRST AVENUE / STAMFORDHII 6, INTO AND ALONG R66 BY PASSING ESHOWE, IN ID RETURN.	
	RETURN TRIP.			
	AND ALONG N2, STREET, RIGHT	, JOIN M4 AT BALLITO, PROCEED ALONG M4 T INTO WARWICK AVENUE, RIGHT INTO ALICE	SSING ULUNDI, INTO AND ALONG R34, INTO AND A O DURBAN, RIGHT INTO ARGYLE ROAD, LEFT INTO STREET, LEFT INTO ALBERT STREET, UMGENI RO	O UMGENI ROAD, RIGHT INTO LEOPOLD
12.17		0049733 - DURBAN TO DUNDEE		
	N3 AND PROCE		, INTO FIRST AVENUE JOIN EPSOME ROAD, UMGEI R103, JOIN N11 PROCEED TO R692 TO DUNDEE IN RETURN.	
			NTO AND ALONG R692, INTO AND ALONG N11, INTO DAD, ALICE STREET, LEFT INTO ALBERT STREET, U	
12.18		0049745 - DURBAN TO BABANANGO ED TAXI RANK IN DURBAN TO APPROVED TA〉	I RANK IN BABANANGO DIRECT AND RETURN.	
			TURN INTO ARGYLE ROAD AND JOIN M4 PROCEED G R68 TO TAXI RANK AT BABANANGO AND RETURI	
	RETURN TRIP			
	INTO ARGYLE R		AND ALONG R66, INTO N2, JOIN M4 AT BALLITO; PR LEOPOLD STREET, RIGHT INTO WARWICK AVENUE	
12.19		0049756 - DURBAN TO VRYHEID ED TAXI RANK IN DURBAN TO APPROVED TA) 9.	I RANK IN VRYHEID DIRECT AND RETURN	
	BALLITO INTO A		RNE STREET, INTO FIRST AVENUE, STAMFORDHIL O AND ALONG R34 VIA MELMOTH AND CONTINUE EID TAXI RANK AND RETURN.	
	RETURN TRIP.			
	ALONG R66 VIA UMGENI ROAD,	GINGINDLOVU, INTO AND ALONG N2, JOIN M	NTO STRETCH STREET, INTO R34 WEST, INTO AND # AT BALLITO, PROCEED ALONG M4 TO DURBAN, R WARWICK AVENUE, RIGHT INTO ALICE STREET, LE	RIGHT INTO ARGYLE ROAD, LEFT INTO
		RIP IS THE FORWARD TRIP IN REVERSE SAVE	AND EXCEPT WHERE ONE WAY STREETS IN CITY TO THAT OF THE FORWARD TRIP AND AS PRESC	
12.20	21004R2207TM1	0049736 - DURBAN TO HLUHLUWE		
	N2 AT BALLITO,		, INTO FIRST AVENUE / STAMFORDHILL ROAD INTO NTO MAIN ROAD HLULUWE, INTO HLULUWE TAXI F	
	RIGHT INTO ARC		ONG R22, INTO AND ALONG N2, JOIN M4 AT BALLIT I INTO LEOPOLD STREET, RIGHT INTO WARWICK A E STREET TAXI RANK	
12.21	21004R2207W31	10049734 - DURBAN TO RICHARDS BAY		
	N2 AT BALLITO,		, INTO FIRST AVENUE / STAMFORDHILL ROAD INTO IG R34 (JOHN ROSS HIGHWAY), INTO AND ALONG	
	ALONG N2, JOIN	M4 AT BALLITO, PROCEED ALONG M4 TO DU	, INTO AND ALONG BULLION ROAD, ALONG R34 (J IRBAN, RIGHT INTO ARGYLE ROAD, LEFT INTO UM STREET, LEFT INTO ALBERT STREET, INTO UMGE	GENI ROAD, RIGHT INTO LEOPOLD

		transport	GAZETTE		
2		Department:			
		Transport	REGION: ALL		
	AND AND	Province of KwaZulu-Natal	REGION. ALL		
12.22		0049741 - DURBAN TO EMPANGENI ED TAXI RANK IN DURBAN TO APPROVEI	D TAXI RANKS IN EMPANGENI DIRECT AND RETURN.		
	N2 AT BALLITO,		REET, INTO FIRST AVENUE / STAMFORDHILL ROAD INTO ARGYLE ROAD JOIN M4 PROCEED TO ALONG R66 BY PASSING GINGINDLOVU, INTO ALONG R102 TO EMPANGENI, LEFT INTO AND RANK AND RETURN.		
	RETURN				
	FROM EMPANGENI "A" TAXI RANK INTO AND ALONG JOHN ROSS HIGHWAY, RIGHT INTO R102, INTO AND ALONG R66 BY PASSING GINGINDLOVU, INTO AND ALONG N2, JOIN M4 AT BALLITO, PROCEED ALONG M4 TO DURBAN, RIGHT INTO ARGYLE ROAD, LEFT INTO UMGENI ROAD, RIGHT INTO LEOPOLD STREET, RIGHT INTO WARWICK AVENUE, RIGHT INTO ALICE STREET, LEFT INTO ALBERT STREET, INTO UMGENI ROAD TO CRABBE STREET TAXI RANK.				
	N2 AT BALLITO,		REET, INTO FIRST AVENUE / STAMFORDHILL ROAD INTO ARGYLE ROAD JOIN M4 PROCEED T( ALONG R66 BY PASSING GINGINDLOVU INTO AND ALONG R102, INTO AND ALONG TANNER IL AND RETURN.		
	RETURN				
	N2, JOIN M4 AT INTO WARWICK	BALLITO, PROCEED ALONG M4 TO DURE AVENUE, RIGHT INTO ALICE STREET, LE	NNER ROAD, INTO AND ALONG R102, INTO AND ALONG R66 BY PASSING GINGINDLOVU, INTO 3AN, RIGHT INTO ARGYLE ROAD, INTO UMGENI ROAD, RIGHT INTO LEOPOLD STREET, RIGHT EFT INTO ALBERT STREET, INTO UMGENI ROAD TO CRABBE STREET TAXI RANK.		
12.23		10049760 - DURBAN TO WELKOM.			
	HARRISMITH, IN	TO AND ALONG N5 VIA BETHLEHEM, SE	ID ALONG UMGENI ROAD, RIGHT INTO AND ALONG LEOPOLD STREET INTO AND ALONG N3 TO NEKAL, INTO AND ALONG R70 VIA VENTERSBERG, INTO AND ALONG R73 VIA VIRGINIA INTO ROAD TO TAXI RANK IN WELKOM AND RETURN.		
	RETURN TRIP.				
	AND ALONG R7	0 VIA VENTERSBERG, INTO AND ALONG	/ MOTHUSI ROAD, INTO AND ALONG POWER ROAD, INTO AND ALONG R73 VIA VIRGINIA, INTO N5 VIA SENEKAL AND BETHLEHEM, INTO HARRISMITH, INTO AND ALONG N3 TO DURBAN, INT( STREET, INTO CARTWRIGHT FLATS TAXI RANK.		
	ALTERNATIVEL	Y: VIA PINETOWN ON RETURN TRIPS TO	DURBAN (DROP PASSENGERS ONLY).		
			TOWN INTO AND ALONG OLD MAIN ROAD RIGHT INTO CROMPTON STREET TO M13, JOIN N3 A TO OLD DUTCH ROAD, ALICE STREET TO CARTWRIGHT FLATS TAXI RANK.		
	NO PASSENGER NB: RETURN JO	RS TO BE PICKED UP IN PINETOWN.			
	THE RETURN TH	RIP IS THE FORWARD TRIP IN REVERSE	SAVE AND EXCEPT WHERE ONE WAY STREETS IN CITY AREAS DO NOT ALLOW THIS WHER TO THAT OF THE FORWARD TRIP AND AS PRESCRIBED BY THE RELEVANT LOCAL AUTHORIT'		
12.24			D TAXI RANK IN QWAQWA DIRECT AND RETURN		
			ID ALONG UMGENI ROAD, INTO AND ALONG LEOPOLD STREET, INTO AND ALONG N3 TO D ALONG R57 TO PHUTHADITJABA INTO AND ALONG MAMPOI STREET TO QWAQWA TAXI RAN		
		YINTO AND ALONG N3 TO R74, INTO A T TO QWAQWA TAXI RANK AND RETURN	ND ALONG R74, TO R712, INTO AND ALONG R712, INTO AND ALONG R57 TO PHUTHADITJABA, J.		
	RETURN TRIP.				
	ALONG N3 TO D	OURBAN, INTO OLD DUTCH ROAD, ALICE	MAMPOI STREET, INTO AND ALONG R57, INTO AND ALONG R712 TO HARRISMITH, INTO AND STREET, LEFT INTO ALBERT STREET, INTO CARTWRIGHT FLATS TAXI RANK.		
		Y: VIA PINETOWN ON RETURN TRIPS TO			
	M13, JOIN N3 AT CARTWRIGHT F		M13 TO PINETOWN INTO AND ALONG OLD MAIN ROAD RIGHT INTO CROMPTON STREET TO 3 TO DURBAN INTO OLD DUTCH ROAD, ALICE STREET LEFT INTO ALBERT STREET TO		
12.25	2206LS2206YW1	10049731 - DURBAN TO MAHLABATHINI			
	PROCEED TO N	2 AT BALLITO, INTO AND ALONG N2 TO F	REET, INTO FIRST AVENUE / STAMFORDHILL ROAD INTO ARGYLE ROAD AND JOIN M4 866, INTO AND ALONG R66 BY PASSING ESHOWE, INTO AND ALONG R34, RIGHT INTO AND EET TO ULUNDI TAXI RANK AND RETURN.		
	ESHOWE, INTO INTO LEOPOLD STREET TAXI R	AND ALONG N2, JOIN M4 AT BALLITO, PF STREET, RIGHT INTO WARWICK AVENUE ANK.	EET, INTO AND ALONG R66, INTO AND ALONG R34, INTO AND ALONG R66 BY PASSING ROCEED ALONG M4 TO DURBAN, RIGHT INTO ARGYLE ROAD, LEFT INTO UMGENI ROAD, RIGH E, RIGHT INTO ALICE STREET, LEFT INTO ALBERT STREET, INTO UMGENI ROAD TO CRABBE		
12.26		0053699 - DURBAN TO GINGINDLOVU			
	PROCEED TO N		RNE STREET, INTO FIRST AVENUE/STAMFORDHILL ROAD INTO ARGYLE ROAD JOIN M4 2 TO R258, INTO AND ALONG R258, INTO AND ALONG ROAD R102 TO MAIN STREET, IGINDLOVU TAXI RANK AND RETURN.		
	RETURN TRIP.				
	DURBAN, RIGHT		REET, INTO AND ALONG R258, INTO N2, JOIN M4 AT BALLITO; PROCEED ALONG M4 TO NI ROAD, RIGHT INTO LEOPOLD STREET, RIGHT INTO WARWICK AVENUE, RIGHT INTO ALICE AD TO CRABBE STREET TAXI RANK.		

		transport		GAZETTE
22		Department:		LGKZNG10-2023-JUN
		Transport		
	And	Province of KwaZulu-Nata	I	REGION: ALL
12.27		0049748 - DURBAN TO ESHOWE ED TAXI RANK IN DURBAN TO APPROV	ED TAXI RANK IN ESHOWE DIRECT AND RETUR	N.
	PROCEED TO N		RNE STREET INTO FIRST AVENUE / STAMFORDH O R66, INTO AND ALONG R66, TO ESHOWE, INT( N.	
	RETURN			
	BALLITO, PROCI	EED ALONG M4 TO DURBAN, RIGHT IN	TO AND ALONG JOHN ROSS HIGHWAY, INTO AN TO ARGYLE ROAD, LEFT INTO UMGENI ROAD, F INTO ALBERT STREET, UMGENI ROAD TO CRAB	
12.28	KZPRERC27280	38 - DURBAN TO STANDERTON.		
	STREET), INTO I INTO LYELL STR MBEKI DRIVE, IN	N3, PASS MOOI RIVER OFF RAMP AND REET, LYELL STREET BECOMES N11, P		
	RETURN ROUTE	<u>.</u>		
	TAMBO STREET MENTIONED BE	, LEFT TO N11 OFF RAMP AND TURN L	INTO MONANI MASIYELA STREET, LEFT TO VRY LEFT TO R103, PASS ROOSBOM AND COLENSO IAD, INTO JOHANNES NKOSI (ALICE STREET), LE K.	OFF RAMP AND LEFT TO N3, PASS ALL PLACES
12.29	KZPRERC27282	83 - DURBAN TO WITBANK.		
	STREET), INTO I INTO LYELL STR	N3, PASS MOOI RIVER OFF RAMP AND REET, LYELL STREET BECOMING N11, I		
	RETURN ROUTE			
	AND LEFT TO R	103, PASS ROOSBOM AND COLENSO C	TY STREET, LEFT TO R544, RIGHT TO M35, LEFT DFF RAMP AND LEFT TO N3, LEFT TO OLD DUTC UMNGENI ROAD, LEFT TO CRABBE STREET TAX	H ROAD, INTO JOHANNES NKOSI (ALICE
12.30	KZPRERC27285	77 - DURBAN TO VEREENIGING		
	STREET), INTO I	N3, PASS PIETERMARITZBURG, PASS I	/ENUE, BECOMES EPSOM ROAD, WHICH BECOM MOOI RIVER, PASS HARRISMITH, PASS WARDEN T, TO VEREENIGING TAXI RANK (RS022) AND RE	
	RETURN ROUTE	1		
		EFT TO OLD DUTCH ROAD, INTO JOHA		L ABOVE MENTIONED PLACES THAT ARE ON THE (ALBERT STREET), INTO UMGENI ROAD, LEFT TO

		transport		GAZETTE	
2		Department: Transport		LGKZNG10-2023-JUN	
	AND AND A DATE	Province of KwaZulu-Natal		REGION: ALL	
1)	Application Nur	nber: APP0156881	2)	Gazette Number: LGKZNG10-2023-JUN	
3)	Applicant: TJ SI ID NO. 69012854 Association: DU		4)	Applicant Address: SUITE 32 UMNGENI CEMNTRE 172 UMNGENIN ROAD 4001	
5)	Existing Licenc ID NO. NOT APP	e Holder: NOT APPLICABLE PLICABLE	6)	Existing Licence Holder Address: NOT APPLICABLE	
7)	Type of application	tion: NEW OPERATING LICENCE	8)	Operating Licence Number: NOTAVAILABLE	
9)	Vehicle Type: N		10)	1 X 13 (SEATED) + 0 (STANDING)	
11) 12.1	Region: DURBA	N CENTRAL 0049758 - DURBAN TO JOHANNESBURG			
12.1			HANNESBUF	G TO PARK CITY TAXI RANK NO. 2 DIRECT AND RETURN.	
	ROUTE: FROM CRABBE STREET / OSBORNE STREET TAXI RANK INTO FIRST AVENUE, EPSOME ROAD, UMGENI ROAD, LEOPOLD STREET, INTO AND ALONG N3 BY PASSING PIETERMARTIZBURG, HARRISMITH TO M2 WEST JOHANNESBURG, INTO AND ALONG HARROW ROAD, ANDERSON STREET, TROY STREET, PLAIN STREET, WANDERERS STREET, TO WANDERERS STREET TAXI RANK JOHANNESBURG AND RETURN.				
	RETURN TRIP.				
	AND ALONG M2 LEFT INTO ALBE	EAST, INTO AND ALONG N3 PASSING HARRISMITH, ANI RT STREET, UMGENI ROAD INTO CRABBE STREET / OS	D PIETERMA	T, ANDERSON STREET, INTO AND ALONG HARROW ROAD, INTO RITZBURG TO DURBAN, INTO OLD DUTCH ROAD, ALICE STREET, EET TAXI RANK.	
12.2	FROM CARTWR			OAD AND JOIN M4 PROCEED TO N2 AT BALLITO, PROCEED ALONG ROAD KRANSKOP TO KRANSKOP TAXI RANK AND RETURN.	
	ALONG M4 TO D		I ROAD, RIG	STANGER, INTO AND ALONG N2, JOIN M4 AT BALLITO, PROCEED HT INTO LEOPOLD STREET, RIGHT INTO WARWICK AVENUE, RIGHT K.	
12.3		0049746 - DURBAN TO MANGUZA ED TAXI RANKS IN DURBAN TO APPROVED TAXI RANKS	IN MANGUZ	A DIRECT AND RETURN.	
	N2, INTO AND A			AD AND JOIN M4 PROCEED TO N2 AT BALLITO, INTO AND ALONG NG R22 TO KWANGWANASE, INTO MAIN ROAD KWANGWANASE	
	RETURN				
	BALLITO, PROC WARWICK AVEN	EED ALONG M4 TO DURBAN, RIGHT INTO ARGYLE STRE NUE, RIGHT INTO ALICE STREET, LEFT INTO ALBERT ST	EET, LEFT IN	ND ALONG R38 PASSING JOZINI, INTO AND ALONG N2, JOIN M4 AT IO UMGENI ROAD, RIGHT INTO LEOPOLD STREET, RIGHT INTO RTWRIGHT FLATS TAXI RANK.	
12.4		0049751 - DURBAN TO PONGOLA (I RANKS IN DURBAN TO APPROVED TAXI RANKS IN POI	NGOLA DIRE	CT AND RETURN.	
		IGHT FLATS TAXI RANK, INTO UMGENI ROAD, INTO ARG NING INTO PONGOLA TAXI RANK AND RETURN.	SYLE ROAD J	DIN M4 PROCEED TO N2 AT BALLITO, INTO AND ALONG N2 TO	
	RETURN				
	UMGENI ROAD,			ALONG M4 TO DURBAN, RIGHT INTO ARGYLE ROAD, LEFT INTO HT INTO ALICE STREET LEFT INTO ALBERT STREET, INTO	
12.5		0049757 - DURBAN TO FICKSBURG ED TAXI RANK IN DURBAN TO APPROVED TAXI RANK IN '	FICKSBURG	DIRECT AND RETURN	
	HARRISMITH IN		RIESBERG, IN	GHT INTO AND ALONG LEOPOLD STREET INTO AND ALONG N3 TO TO AND ALONG R26 TO FICKSBURG, INTO MC CABE STREET, INTO	
	RETURN TRIP.				
	FICKSBURG, IN			CABE STREET INTO AND ALONG R26, INTO AND ALONG R711 VIA SAN, INTO OLD DUTCH ROAD, ALICE STREET, LEFT INTO ALBERT	
	FROM FICKSBU M13, JOIN N3 AT CARTWRIGHT F		OWN INTO A	RS ONLY): ND ALONG OLD MAIN ROAD RIGHT INTO CROMPTON STREET TO TCH ROAD, ALICE STREET LEFT INTO ALBERT STREET TO	
12.6		0049761 - CHARTER SERVICE: DINTS WITHIN THE PROVINCE OF KZN ONLY. NO PICKIN	G UP OR SET	TING DOWN OF PASSENGERS EN ROUTE.	
12.7	FROM CRABBE			NUE / STAMFORDHILL ROAD INTO ARGYLE ROAD JOIN M4 IND ALONG R618 TO TAXI RANK AT HLABISA AND RETURN.	
	ROAD, LEFT INT			T BALLITO, PROCEED ALONG M4 TO DURBAN, RIGHT INTO ARGYLE NICK AVENUE, RIGHT INTO ALICE STREET, LEFT INTO ALBERT	

		transport		GAZETTE
2		Department:		
		Transport		
	August Augus	Province of KwaZulu-Nata	al	REGION: ALL
12.8	21004R2100BF1	0049739 - DURBAN TO LADYSMITH/ EI	MNAMBITHI	
			STREET INTO FIRST AVENUE, JOIN EPSOME ROAD AT COLENSO JOIN N11 INTO LADYSMITH AND TURN	
	OLD DUTCH RO	AD, ALICE STREET, LEFT INTO ALBER	INTO N11, INTO AND ALONG R103, JOIN N3 AT COL RT STREET, UMGENI ROAD TO CRABBE STREET TAX	
12.9			VED TAXI RANK IN MANDINI DIRECT AND RETURN	
	ALONG N2 UNTI		UMGENI ROAD TURN INTO ARGYLE ROAD AND JOI ARNALL TO R102, INTO AND ALONG R102 TO R258 I TAXI RANK AND RETURN.	
	RETURN TRIP.			
	ALONG R245, IN	ITO N2, JOIN M4 AT BALLITO, PROCEE	3 MAIN ROAD FROM AMATIKULU, INTO R258, INTO A ED ALONG M4 TO DURBAN, RIGHT INTO ARGYLE RC RIGHT INTO ALICE STREET, LEFT INTO ALBERT STR	DAD, LEFT INTO UMGENI ROAD, RIGHT INTO
12.10	21004R2100F51	0049737 - DURBAN TO NEWCASTLE		
	ALONG N3 AND		STREET, INTO FIRST AVENUE INTO EPSOME ROAD O AND ALONG R103, INTO AND ALONG N11 TO NEW VCASTLE TAXI RANK AND RETURN.	
			STREET, INTO KIRKLAND STREET, INTO ALLEN ST DURBAN, INTO OLD DUTCH ROAD, ALICE STREET	REET, INTO AND ALONG N11, INTO AND ALONG
12.11			VED TAXI RANK IN STANGER DIRECT AND RE TURN	ı
			UMGENI ROAD TURN INTO ARGYLE ROAD AND JOI CHIEF ALBERT LUTHULI STREET INTO BALCOMBE R	
	RETURN TRIP.			
	INTO R214 VIA U	JMHLALI , INTO AND ALONG M4 TO DU	NTO BALCOMBE ROAD, INTO CHIEF ALBERT LUTHU JRBAN, INTO ARGYLE ROAD, LEFT INTO UMGENI RO LEFT INTO ALBERT STREET, INTO CARTWRIGHT F	DAD, RIGHT INTO LEOPOLD STREET, RIGHT
12.12		0049749 - DURBAN TO MKUZE ED TAXI RANK IN DURBAN TO APPRO	VED TAXI RANK IN MKUZE DIRECT AND RETURN.	
			I ROAD TURN INTO ARGYLE ROAD AND JOIN M4 PR ENUE TO MKUZE TAXI RANK AND RETURN.	COCEED TO N2 AT BALLITO, INTO AND ALONG
	RETURN			
	RIGHT INTO AR		) MAIN ROAD, INTO AND ALONG N2, JOIN M4 AT BAL ID, RIGHT INTO LEOPOLD STREET, RIGHT INTO WAF TAXI RANK.	
12.13		0049743 - DURBAN TO MELMOTH ED TAXI RANKS IN DURBAN TO APPRO	OVED TAXI RANK IN MELMOTH DIRECT AND RETUR	IN.
			ORNE, INTO FIRST AVENUE / STAMFORDHILL ROAD ALONG R66 TO MELMOTH, INTO AND VICTORIA STF	
	RETURN			
	DURBAN, RIGHT	INTO ARGYLE ROAD, LEFT INTO UM	, INTO AND ALONG R66, INTO AND ALONG N2, JOIN GENI ROAD, RIGHT INTO LEOPOLD STREET, RIGHT ROAD TO CRABBE STREET TAXI RANK.	
12.14	21004R22071P1	0049740 - DURBAN TO GINGINDLOVU		
	FROM APPROVE	ED TAXI RANK IN DURBAN TO APPRO	VED TAXI RANK IN GINGINDLOVU DIRECT AND RET	URN
	ROAD JOIN M4 I	PROCEED TO N2 AT BALLITO, PROCE	(I RANK, INTO OSBORNE STREET, INTO FIRST AVEN ED ALONG THE N2 TO R258, INTO AND ALONG R25 REET TO GINGINDLOVU TAXI RANK AND RETURN.	
	BALLITO, PROC	EED ALONG M4 TO DURBAN, RIGHT II	NK INTO MAIN STREET, INTO AND ALONG R102, INT NTO ARGYLE ROAD, LEFT INTO UMGENI ROAD, RIG T INTO ALBERT STREET, INTO UMGENI ROAD TO CF	HT INTO LEOPOLD STREET, RIGHT INTO

		transport		GAZETTE	
235		Department:			
1		Transport		LGKZNG10-2023-JUN	
	And	Province of KwaZulu-Natal		REGION: ALL	
12.15		0049747 - DURBAN TO MTUBATUBA ED TAXI RANK IN DURBAN TO APPROVED TAXI RA '.	NK IN MTUBATUBA DIRECT AND RETU	RN	
	ROUTE: FROM CRABBE STREET TAXI RANK, LEFT INTO OSBORNE STREET INTO FIRST AVENUE / STAMFORDHILL ROAD INTO ARGYLE ROAD JOIN M4 PROCEED TO N2 AT BALLITO, INTO AND ALONG N2 TO BHOBOZA ROAD (MTUBATUBA) INTO AND ALONG BHOBOZA ROAD, INTO AND ALONG RIVERVIEW ROAD, INTO AND ALONG JOHN ROSS ROAD, INTO AND ALONG NYATHI ROAD TO MTUBATUBA TAXI RANK AND RETURN.				
	RETURN TRIP.				
	INTO AND ALON	NTUBATUBA TAXI RANK, INTO AND ALONG NYATH IG BHOBOZA ROAD, INTO AND ALONG N2, JOIN M OAD, RIGHT INTO LEOPOLD STREET, RIGHT INTO TO CRABBE STREET TAXI RANK	AT BALLITO, PROCEED ALONG M4 TO	DURBAN, RIGHT INTO ARGYLE ROAD, LEFT	
12.16		1049752 - DURBAN TO NONGOMA ED TAXI RANK IN DURBAN TO APPROVED TAXI RA	NK IN NONGOMA .		
	FORWARD TRIP				
	M4 PROCEED TO	CRABBE STREET TAXI RANK LEFT INTO OSBORNE O N2 AT BALLITO, INTO AND ALONG N2 TO R66, IN PASSING ULUNDI TO NONGOMA TAXI RANK AND R	TO AND ALONG R66 BY PASSING ESH		
	RETURN TRIP.				
	AND ALONG N2,	NONGOMA TAXI RANK, TURN INTO R66 BY PASSIN , JOIN M4 AT BALLITO, PROCEED ALONG M4 TO DI INTO WARWICK AVENUE, RIGHT INTO ALICE STR	JRBAN, RIGHT INTO ARGYLE ROAD, LE	EFT INTO UMGENI ROAD, RIGHT INTO LEOPOLD	
12.17	21004R2207BP10	0049733 - DURBAN TO DUNDEE			
	N3 AND PROCEE	STREET TAXI RANK, INTO OSBORNE STREET, INT ED ALONG N3 TO R103 AT COLENSO, ALONG R103 /ICTORIA STREET TAXI RANK IN DUNDEE AND RET	3, JOIN N11 PROCEED TO R692 TO DU		
		A STREET TAXI RANK INTO AND ALONG R68, INTO ) AND ALONG N3 TO DURBAN, OLD DUTCH ROAD,			
12.18		0049745 - DURBAN TO BABANANGO ED TAXI RANK IN DURBAN TO APPROVED TAXI RA	NK IN BABANANGO DIRECT AND RETU	JRN.	
		IGHT FLATS TAXI RANK INTO UMGENI ROAD TURI INTO AND ALONG R66, LEFT INTO AND ALONG R6			
	RETURN TRIP				
	INTO ARGYLE R	NGO TAXI RANK INTO AND ALONG R68, INTO AND 20AD, LEFT INTO UMGENI ROAD, RIGHT INTO LEO TREET, TO CARTWRIGHT FLATS TAXI RANK.			
12.19		0049756 - DURBAN TO VRYHEID ED TAXI RANK IN DURBAN TO APPROVED TAXI RA 9.	NK IN VRYHEID DIRECT AND RETURN		
	BALLITO INTO A	CRABBE STREET TAXI RANK LEFT INTO OSBORNE IND ALONG N2, TO R66 VIA GINGINDLOVU INTO AN ET AND TURN AT BOCRET STREET TO VRYHEID T	ID ALONG R34 VIA MELMOTH AND COI		
	RETURN TRIP.				
	ALONG R66 VIA UMGENI ROAD,	/RYHEID TAXI RANK INTO BOCRET STREET, INTO GINGINDLOVU, INTO AND ALONG N2, JOIN M4 AT RIGHT INTO LEOPOLD STREET, RIGHT INTO WAR BE STREET TAXI RANK.	BALLITO, PROCEED ALONG M4 TO DU	RBAN, RIGHT INTO ARGYLE ROAD, LEFT INTO	
		IURNEY RIP IS THE FORWARD TRIP IN REVERSE SAVE ANI HE ROUTE SHALL BE AS CLOSE AS POSSIBLE TO			
12.20	21004R2207TM1	0049736 - DURBAN TO HLUHLUWE			
	N2 AT BALLITO,	STREET TAXI RANK, INTO OSBORNE STREET, INT INTO AND ALONG N2 TO R22 AT HLUHLUWE INTO			
	RIGHT INTO ARC	E TAXI RANK, INTO MAIN ROAD, INTO AND ALONG GYLE ROAD, LEFT INTO UMGENI ROAD, RIGHT INT ERT STREET, INTO UMGENI ROAD TO CRABBE STI	O LEOPOLD STREET, RIGHT INTO WA		
12.21	21004R2207W31	10049734 - DURBAN TO RICHARDS BAY			
	N2 AT BALLITO,	STREET TAXI RANK, INTO OSBORNE STREET, INT INTO AND ALONG N2 TO R34, INTO AND ALONG R ARDSBAY TAXI RANK AND RETURN.			
	ALONG N2, JOIN	OSBAY TAXI RANK, INTO KRUGER RAND ROAD, INI N M4 AT BALLITO, PROCEED ALONG M4 TO DURBA INTO WARWICK AVENUE, RIGHT INTO ALICE STR	N, RIGHT INTO ARGYLE ROAD, LEFT II	NTO UMGENI ROAD, RIGHT INTO LEOPOLD	

		transport	GAZETTE
2		Department:	
		Transport	REGION: ALL
	SUM .	Province of KwaZulu-Natal	
12.22		0049741 - DURBAN TO EMPANGENI ED TAXI RANK IN DURBAN TO APPROVED T/	AXI RANKS IN EMPANGENI DIRECT AND RETURN.
	N2 AT BALLITO,	STREET TAXI RANK, INTO OSBORNE STREE INTO AND ALONG N2 TO R66, INTO AND ALO OSS HIGHWAY TO EMPANGENI "A" TAXI RAN	T, INTO FIRST AVENUE / STAMFORDHILL ROAD INTO ARGYLE ROAD JOIN M4 PROCEED TO DNG R66 BY PASSING GINGINDLOVU, INTO ALONG R102 TO EMPANGENI, LEFT INTO AND IK AND RETURN.
	RETURN		
	AND ALONG N2	JOIN M4 AT BALLITO, PROCEED ALONG M4	ROSS HIGHWAY, RIGHT INTO R102, INTO AND ALONG R66 BY PASSING GINGINDLOVU, INTO TO DURBAN, RIGHT INTO ARGYLE ROAD, LEFT INTO UMGENI ROAD, RIGHT INTO LEOPOLD E STREET, LEFT INTO ALBERT STREET, INTO UMGENI ROAD TO CRABBE STREET TAXI
	N2 AT BALLITO,		T, INTO FIRST AVENUE / STAMFORDHILL ROAD INTO ARGYLE ROAD JOIN M4 PROCEED TO DNG R66 BY PASSING GINGINDLOVU INTO AND ALONG R102, INTO AND ALONG TANNER ND RETURN.
	RETURN		
	N2, JOIN M4 AT INTO WARWICK	BALLITO, PROCEED ALONG M4 TO DURBAN AVENUE, RIGHT INTO ALICE STREET, LEFT	R ROAD, INTO AND ALONG R102, INTO AND ALONG R66 BY PASSING GINGINDLOVU, INTO , RIGHT INTO ARGYLE ROAD, INTO UMGENI ROAD, RIGHT INTO LEOPOLD STREET, RIGHT INTO ALBERT STREET, INTO UMGENI ROAD TO CRABBE STREET TAXI RANK.
12.23		0049760 - DURBAN TO WELKOM.	
	HARRISMITH, IN	ITO AND ALONG N5 VIA BETHLEHEM, SENER	LONG UMGENI ROAD, RIGHT INTO AND ALONG LEOPOLD STREET INTO AND ALONG N3 TO (AL, INTO AND ALONG R70 VIA VENTERSBERG, INTO AND ALONG R73 VIA VIRGINIA INTO AD TO TAXI RANK IN WELKOM AND RETURN.
	RETURN TRIP.		
	AND ALONG R7	VIA VENTERSBERG, INTO AND ALONG N5	)THUSI ROAD, INTO AND ALONG POWER ROAD, INTO AND ALONG R73 VIA VIRGINIA, INTO VIA SENEKAL AND BETHLEHEM, INTO HARRISMITH, INTO AND ALONG N3 TO DURBAN, INTO EET, INTO CARTWRIGHT FLATS TAXI RANK.
	ALTERNATIVEL	Y: VIA PINETOWN ON RETURN TRIPS TO DU	RBAN (DROP PASSENGERS ONLY).
			VN INTO AND ALONG OLD MAIN ROAD RIGHT INTO CROMPTON STREET TO M13, JOIN N3 AT DLD DUTCH ROAD, ALICE STREET TO CARTWRIGHT FLATS TAXI RANK.
	NB: RETURN JO THE RETURN TH	RIP IS THE FORWARD TRIP IN REVERSE SAV	/E AND EXCEPT WHERE ONE WAY STREETS IN CITY AREAS DO NOT ALLOW THIS WHER THAT OF THE FORWARD TRIP AND AS PRESCRIBED BY THE RELEVANT LOCAL AUTHORITY.
12.24			XI RANK IN QWAQWA DIRECT AND RETURN
			LONG UMGENI ROAD, INTO AND ALONG LEOPOLD STREET, INTO AND ALONG N3 TO LONG R57 TO PHUTHADITJABA INTO AND ALONG MAMPOI STREET TO QWAQWA TAXI RANK
	ALTERNATIVEL' MAMPOI STREE	YINTO AND ALONG N3 TO R74, INTO AND T TO QWAQWA TAXI RANK AND RETURN.	ALONG R74, TO R712, INTO AND ALONG R712, INTO AND ALONG R57 TO PHUTHADITJABA,
	RETURN TRIP.		
			IPOI STREET, INTO AND ALONG R57, INTO AND ALONG R712 TO HARRISMITH, INTO AND REET, LEFT INTO ALBERT STREET, INTO CARTWRIGHT FLATS TAXI RANK.
	ALTERNATIVEL	Y: VIA PINETOWN ON RETURN TRIPS TO DU	RBAN (DROP PASSENGERS ONLY).
	M13, JOIN N3 AT CARTWRIGHT F		TO PINETOWN INTO AND ALONG OLD MAIN ROAD RIGHT INTO CROMPTON STREET TO D DURBAN INTO OLD DUTCH ROAD, ALICE STREET LEFT INTO ALBERT STREET TO
12.25	FROM CRABBE PROCEED TO N		T, INTO FIRST AVENUE / STAMFORDHILL ROAD INTO ARGYLE ROAD AND JOIN M4 INTO AND ALONG R66 BY PASSING ESHOWE, INTO AND ALONG R34, RIGHT INTO AND TO ULUNDI TAXI RANK AND RETURN.
	ESHOWE, INTO	AND ALONG N2, JOIN M4 AT BALLITO, PROC STREET, RIGHT INTO WARWICK AVENUE, R	, INTO AND ALONG R66, INTO AND ALONG R34, INTO AND ALONG R66 BY PASSING EED ALONG M4 TO DURBAN, RIGHT INTO ARGYLE ROAD, LEFT INTO UMGENI ROAD, RIGHT IGHT INTO ALICE STREET, LEFT INTO ALBERT STREET, INTO UMGENI ROAD TO CRABBE
12.26	2206LS22071P1	0053699 - DURBAN TO GINGINDLOVU	
	FROM APPROVI	ED TAXI RANK IN DURBAN TO APPROVED T	AXI RANK IN GINGINDLOVU DIRECT AND RETURN.
	PROCEED TO N		E STREET, INTO FIRST AVENUE/STAMFORDHILL ROAD INTO ARGYLE ROAD JOIN M4 R258, INTO AND ALONG R258, INTO AND ALONG ROAD R102 TO MAIN STREET, IDLOVU TAXI RANK AND RETURN.
	RETURN TRIP.		
	DURBAN, RIGHT		T, INTO AND ALONG R258, INTO N2, JOIN M4 AT BALLITO; PROCEED ALONG M4 TO COAD, RIGHT INTO LEOPOLD STREET, RIGHT INTO WARWICK AVENUE, RIGHT INTO ALICE TO CRABBE STREET TAXI RANK.

		transport		GAZETTE LGKZNG10-2023-JUN
K		Transport Province of KwaZulu-Nata	I	REGION: ALL
12.27		)049748 - DURBAN TO ESHOWE ED TAXI RANK IN DURBAN TO APPROV	ED TAXI RANK IN ESHOWE DIRECT AND RETU	JRN.
	PROCEED TO N			DHILL ROAD INTO ARGYLE ROAD JOIN M4 NTO AND ALONG JOHN ROSS HIGHWAY, INTO
	RETURN			
	BALLITO, PROCI	EED ALONG M4 TO DURBAN, RIGHT IN		AND ALONG R66, INTO AND ALONG N2, JOIN M4 AT , RIGHT INTO LEOPOLD STREET, RIGHT INTO ABBE STREET TAXI RANK.
12.28	KZPRERC272803	38 - DURBAN TO STANDERTON.		
	STREET), INTO N INTO LYELL STR MBEKI DRIVE, IN	N3, PASS MOOI RIVER OFF RAMP AND REET, LYELL STREET BECOMES N11, P	TURN RIGHT TO R103, PASS COLENSO, PASS ASS NEWCASTLE, LEFT TO ADELADE TAMBO	OMES INGUCE, RIGHT DAVID WEBSTER (LEOPOLD S ROOSBOM OFF RAMP AND TURN RIGHT TO N11, ) STREET, PASS VOLKSRUST, RIGHT TO GOVAN BURGER STREET INTO BURGER STREET INTO
	RETURN ROUTE			
	TAMBO STREET MENTIONED BEI	LEFT TO N11 OFF RAMP AND TURN L	EFT TO R103, PASS ROOSBOM AND COLENS AD, INTO JOHANNES NKOSI (ALICE STREET),	RY STREET, LEFT TO R23, RIGHT TO ADELADE O OFF RAMP AND LEFT TO N3, PASS ALL PLACES LEFT TO INGCUCE (ALBERT STREET), INTO
12.29	KZPRERC272828	83 - DURBAN TO WITBANK.		
	STREET), INTO N INTO LYELL STR	N3, PASS MOOI RIVER OFF RAMP AND REET, LYELL STREET BECOMING N11, I	TURN RIGHT TO R103, PASS COLENSO, PASS PASS LADYSMITH, PASS NEWCASTLE, PASS	OMES INGUCE, RIGHT DAVID WEBSTER (LEOPOLD S ROOSBOM OFF RAMP AND TURN RIGHT TO N11, CHARLESTOWN, PASS VOLKSRUST, PASS HT TO BEAUTY AVENUE, TO DUVAN TAXI RANK IN
	RETURN ROUTE			
	AND LEFT TO R1	103, PASS ROOSBOM AND COLENSO C	TY STREET, LEFT TO R544, RIGHT TO M35, LE DFF RAMP AND LEFT TO N3, LEFT TO OLD DU' UMNGENI ROAD, LEFT TO CRABBE STREET T	
12.30	KZPRERC272857	77 - DURBAN TO VEREENIGING		
	STREET), INTO N	N3, PASS PIETERMARITZBURG, PASS I	'ENUE, BECOMES EPSOM ROAD, WHICH BEC MOOI RIVER, PASS HARRISMITH, PASS WARD F, TO VEREENIGING TAXI RANK (RS022) AND I	
	RETURN ROUTE	<u>:</u>		
		EFT TO OLD DUTCH ROAD, INTO JOHA		ALL ABOVE MENTIONED PLACES THAT ARE ON THE CE (ALBERT STREET), INTO UMGENI ROAD, LEFT TO

1)         Application Number APP0158886         2)         Gazetis Number: LGKZN010-2023-UUN           3)         Application Number HS SHABLALA         4)         Application Address:         BS FANNIN EXTENTION           4)         Application Mumber HS SHABLALA         4)         Application Address:         BS FANNIN EXTENTION           5)         Existing Lisence Holder: ME SHABLALA         6)         Existing Lisence Holder: ME SHABLALA         6)         CHARNEN CONTRACT           6)         Divide States         CHARNEN CONTRACT         CHARNEN CONTRACT         CHARNEN CONTRACT           7)         Type of application: RENEWAL AND DECEASED TRANSFER         8)         Operating Lisence Number: UCHCZ00115341           9)         Vehicle Type: MINIBUS         10)         1 X 14 (SEATED) + 0 (STANDING)           121         200400000015T-RENT, LINK REST TRUE CONTROL RENT TO NORTH ROAD, TURN LEFT INTO ARD AVENUE, JOINNO DIVISUELEMAN ROAD, JURN REST TURN LEFT INTO ARD AVENUE, JOINNO DIVISUELEMAN ROAD, JURN REST TURN LEFT INTO ARD AVENUE, JOINNO DIVISUELEMAN ROAD, JURN REST TURN LEFT INTO ARD AVENUE, JOINNO DIVISUELEMAN ROAD, JURN REST TURN LEFT INTO ARD AVENUE, JOINNO DIVISUELEMAN ROAD, JURN REST TURN LEFT INTO ARD AVENUE, JOINNO DIVISUELEMAN ROAD, JURN REST TURN LEFT INTO ARD AVENUE, JOINNO DIVISUELEMAN ROAD, JURN REST TURN LEFT INTO ARD AVENUE, JOINNO DIVISUELEMAN ROAD, JURN REST TURN LEFT INTO ARD AVENUE, JOINNO DIVISUELEMAN ROAD, JURN REST TURN LEFT INTO ARD AVENUE, JOINNO DIVISUELEMAN ROAD, JURN REST TURN LEFT INTO ARD AVENUE, JOINNO DIVISUELEMAN ROAD, JURN REST T		De Tra	ransport partment: ansport ovince of KwaZulu-Natal		GAZETTE LGKZNG10-2023-JUN REGION: ALL
ID NO. 8202270428033         B26 FANININ EXTENTION           Association: CLERNOUT AND KWADABEKA TAXI OWNERS ASS.         B26 FANININ EXTENTION           91         Existing Licence Holder: ME SHABALALA         91           91         Existing Licence Holder: ME SHABALALA         91           91         Existing Licence Holder: ME SHABALALA         91           91         Venice Type of application: RENEWAL AND DECEASED TRANSFER         91         Operating Licence Number: LKWKZN0115341           91         Venice Type of application: RENEWAL AND DECEASED TRANSFER         91         1 1 X 14 (SEATED) + 0 (STANDING)           111         Region: DURBAN WEST         10         1 X 14 (SEATED) + 0 (STANDING)           112         2000F02200FR0000107 - KWADABEKA TOW ROTH TWO OKOMPTON STREET: TURN ROTH TWO OLIVON LAWE. TURN ROTH TWO OLI	1)	Application Number	APP0156886	2)	Gazette Number: LGKZNG10-2023-JUN
ID NO. 5408045876087         NO 2 KINNEGS STREET           GERMISTON HIGH TO STATUS AND	3)	ID NO. 820227042808	33	4)	B26 FANNIN EXTENTION CLERAVILLE PINETOWN
<ul> <li>Type of application: RENEWAL AND DECEASED TRANSFER</li> <li>Operating Licence Number: LXNK220115341</li> <li>Wohick Type: MINIBUS</li> <li>Type of application: RENEWAL AND DECEASED TRANSFER</li> <li>Operating Licence Number: LXNK220115341</li> <li>Region: DURBAN VEST</li> <li>T201</li> <li>T200FC2208RK0008107 - KWADABEKA TO PINETOWN</li> <li>PEDDEMAN VEST</li> <li>T200FC2100RK0008107 - KWADABEKA TO PINETOWN INTO LAUTH STREET, TURN RIGHT INTO UNOL NAE, TURN ETFI INTO NUM EFTI INTO NORTH ROAD, TURN LEFT INTO COMPTON STREET, TURN LEFT INTO COMPTON STREET, TURN LEFT INTO SREPSTON ROAD, JONN MIS, JONN ST, JON</li></ul>	5)			6)	NO 2 KĪNROSS STREET GERMISTON GERMISTON GAUTENG
<ul> <li>9 Vehicle Type: MINIBUS</li> <li>10) 1 X 14 (SEATED) + 0 (STANDING)</li> <li>11. Region: DURBAN WEST</li> <li>12.1 22067C206R0004810 - RWADABEKA TO PINETOWN</li> <li>12.1 22067C206R0004810 - RWADABEKA TO PINETOWN</li> <li>13.1 FROM RWADABEKA TAX RAME, PASSING KK HOSTEL TURN LEFT INTO NORTH ROAD TURN LEFT INTO OBL AVENUE, JONING DINKELMAN ROAD, JUNN ROAD TURN RIGHT INTO GENERATION TO STREET TURN LEFT INTO ALEXAGE ROAD JUNN ROAD TURN RIGHT INTO SCHOPPON STREET. TURN LEFT INTO ALEXAGE ROAD JUNN ROAD TURN RIGHT INTO CONFIRM ROAD, AND PROCEED TO KWADABEKA TAX RAME. NOAD TURN RIGHT INTO SCHOPPON STREET, TURN LEFT INTO ALEXAGE ROAD JUNN ROAD TURN RIGHT INTO SCHOPPON STREET. TURN LEFT INTO ALEXAGE ROAD JUNN ROAD TURN RIGHT INTO SCHOPPON STREET, TURN LEFT INTO ALEXAGE ROAD JUNN ROAD TURN RIGHT INTO SCHOPPON STREET, TURN LEFT INTO ALEXAGE ROAD JUNN ROAD TURN RIGHT INTO SCHOPPON STREET, TURN LEFT INTO ALEXAGE ROAD JUNN ROAD TURN RIGHT INTO SCHOPPON STREET, TURN LEFT INTO ALEXAGE ROAD JUNN ROAD TURN RIGHT INTO SCHOPPON REST STREET, TURN RIGHT INTO SCHOPPON REST STREET, TURN RIGHT INTO SCHOPPON REST STREET, TURN RIGHT INTO RUSSEL STREET, TURN RIGHT RUSSEL STREET</li></ul>	7)	Type of application:	RENEWAL AND DECEASED TRANSFER	8)	-
<ul> <li>11. Region: DURBAN WEST</li> <li>12.1. 2206FC206RR0004107 - KWADABEKA TO PINETOWN</li> <li>13.2. PROVIDENT ADDRESSA TAY RANK, PASSING KK HOSTEL TURIN LEFT INTO NORTH ROAD TURN LEFT INTO SRD AVENUE, JONING DINKELMAN ROAD, JONING NODE STREET, TURIN LEFT INTO LURIN STREET, TURN RIGHT INTO CROMPTON STREET, TURN RIGHT INTO SRD AVENUE, JONING DINKELMAN ROAD, JONING NODE STREET, TURN LEFT INTO RUB STREET, MURLI STREET, TURN RIGHT INTO CROMPTON STREET, TURN RIGHT INTO SRD AVENUE, JONIN LEFT INTO RUB LEFT INTO NORTH ROAD, ADDRESSA YA TAXI RANK.</li> <li>13.2. 2206FC2100RR0004108 - KWADABEKA TO DURBAN</li> <li>14.2. 2206FC2100RR0004108 - KWADABEKA TO DURBAN</li> <li>15.4. 200FC2100RR0004108 - KWADABEKA TO DURBAN</li> <li>15.4. 200FC2100RR0004108 - KWADABEKA TO DURBAN</li> <li>16.4. 200FC2100RR0004108 - KWADABEKA TO DURBAN</li> <li>17.5. 200FC2100RR0004108 - KWADABEKA TO DURBAN</li> <li>17.6. 200FC2100RR0004108 - KWADABEKA TO DURBAN</li> <li>17.6. 200FC2100RR0004108 - KWADABEKA TO DURBAN</li> <li>17.6. 200FC2100RR0004108 - KWADABEKA TO PINETON ROAD, JONIN SJ, JONIN SJ, JONIN SJ, JONIN SJ, UNIN STURN RIGHT INTO SIRD AVENUE JOIN DINKELMAN ROAD, JOIN STAPLETON ROAD, JONIN SJ, ONIN SJ, JONIN SJ, UNIN STURN RIGHT INTO SIRD AVENUE JOIN DINKELMAN ROAD, JONIN SJ, ONIN SJ, JONIN SJ, ONIN SJ, JONIN SJ, JONI</li></ul>				,	
<ul> <li>2206FC2206FR00049107 - KWADABEKA TO PINETOWN</li> <li>2206FC2206FR00049107 - KWADABEKA TO PINETOWN</li> <li>2117 2206FC2206FR00049107 - KWADABEKA TO PINETOWN</li> <li>2118 TO SHEET TURN LEFT INTO NICHT INTO CARDYN STREET TURN RIGHT INTO UNION LAME, TURN LEFT INTO IOLENUE RAAD JOINNS MOODE STREET, TURN LEFT INTO INCITI INTO CARDYN STREET, TURN LEFT INTO ADALAND RETURN WITH HILL STREET, TURN LEFT INTO ADALAND RETURN WITH HILL STREET, TURN LEFT INTO ADALAND RECEDEN TO KWA-DABEKA YE VIA RANK.</li> <li>2206FC21004R00046108 - KWADABEKA TO DURBAN</li> <li>PEON KWADABEKA TAXU RANK, PASSING KK HOSTEL TURN LEFT INTO NORTH ROAD, TURN RIGHT INTO SRD AVENUE JOIN DINKELMAN ROAD, DURN KILL STREET, TURN LEFT INTO ADALAND PROCEED TO KWA-DABEKA YE VIA RANK.</li> <li>2206FC21004R00046108 - KWADABEKA TO DURBAN</li> <li>2206FC21004R00046108 - KWADABEKA TO DURBAN</li> <li>200100 TO YOLES KOAD, DUNN STAEL TURN LEFT INTO NORTH ROAD, TURN RIGHT INTO SRD AVENUE JOIN DINKELMAN ROAD, DUNN KELMAN ROAD, DUNN KELMA ROAD, CON KANDAGEKA AT XUK RANK.</li> <li>2206FC21004R00046108 - KWADABEKA TO DURBAN</li> <li>2206FC21004R00046108 - KWADABEKA TO DURBAN, MARKET UNIVERSITY AVENUE TURN RIGHT INTO RANK NO. 231 VARWICKA KUNE AND RETURN WITH WARWOCKA VENUE VIEN RIGHT INTO RANK AND ROAD AND ROAD AND RUNCE WAR AD USING THE SAME ROUTE IN THE OPORED DIRECIMAN DIRACGUM ROAD AND RUNCE WAR AD USING THE SAME ROUTE IN THE OPORED DIRECIMA DIRACGUM ROAD AND RUNCE WITH WARWOCKA WEND ROAD AND RUNCE WAR AD USING THE ROAD TURN RIGHT INTO SEP AVENUE JOIN DINKELMAN ROAD TURN RIGHT INTO RUNCE MARKET WARWOCKA WEND ROAD TURN RIGHT INTO SEP AVENUE JOIN DINKELMAN ROAD TURN RIGHT INTO RUNCE R</li></ul>		••		,	
<ul> <li>FROM KWADABEKA A TAXI RANK, PASSING KK HOSTEL TURN LEFT INTO NORTH ROAD, TURN LEFT INTO SID AVENUE. JOINING DINKELMAN ROAD, TURN INGET INTO COMPTON STREET, TURN KONTINTO DINKULME, TURN LEFT INTO GENUIGE ROAD OF STREET, JOIN ST</li></ul>	· ·	2206PC2206RK00048			
<ul> <li>FROM KWADABEKA A TAXI RANK, PASSING KK HOSTEL TURN LEFT INTO NORTH ROAD, TURN RIGHT INTO 3RD AVENUE JOIN DINKELMAN ROAD, JOIN KG OTTO VOLEK ROAD, JOIN STAPLETON ROAD, JOIN KG TURN RIGHT INTO SRD AVENUE JOIN DINKELMAN ROAD, JOIN KG OTTO VOLEK ROAD, JOIN STAPLETON ROAD, JOIN KG TURN RIGHT INTO SRD AVENUE JOIN DINKELMAN ROAD, AVENUE TURN RIGHT INTO CREY STREET INTO LOCIDID STREET. TO CITY MARKET INVERSITU A VENUE TURN RIGHT INTO ROM KO. 231 WARWICK AVENUE AND RETURN WITH WARWICK AVENUE AND RETURN WITH WARWICK AVENUE AND RETURN RAMK.</li> <li>2200PC2200RK00049110 - KWADABEKA TO PINETOWN</li> <li>FROM KWA-DABEKA TAXI RAMK, PASSING KWA-DABEKA CLINIC TURN RIGHT INTO NORTH ROAD, TURN RIGHT INTO SRD AVENUE JOIN DINKELMAN ROAD, JOIN SRD AVENUE JOIN DINKELMAN ROAD TURN RIGHT INTO GRAVE KRAE SRD ETTING SRD AVENUE JOIN DINKELMAN ROAD TURN RIGHT INTO GRAVE ROAD JOIN DINKELMAN ROAD TURN RIGHT INTO GRAVE ROAD JOIN SRD ATTO YALE KRAE SRD ETTING SRD AVENUE JURING HE SRD ETTING SRD AVENUE JURING SRD SRD AVENUE JURING SRD AVENUE JURING SRD AVENUE JUR</li></ul>		FROM KWADABEKA A TURN RIGHT INTO SH JOINING MOODIE STI STREET JOIN STREE ROAD TURN RIGHT IN	A TAXI RANK, PASSING KK HOSTEL TURN LEFT INTO IEPSTONE ROAD, TURN RIGHT INTO CROMPTON STI REET, TURN LEFT INTO HILL STREET, INTO HILL STRI I JOIN GLENUGIE ROAD TURN RIGHT INTO LAUTH S' NTO DINKELMAN ROAD TURN LEFT INTO NORTH ROA	REET, TUF EET TAXI I IREET, TU	IN RIGHT INTO UNION LANE, TURN LEFT INTO GLENUGIE ROAD RANK AND RETURN WITH HILL STREET, TURN LEFT INTO MOODIE IRN LEFT INTO CROMPTON STREET, TURN LEFT INTO SHEPSTONE
<ul> <li>FROM KWA-DABEKA D TAXI RANK. PASSING KWA-DABEKA CLINIC TURN RIGHT INTO NORTH ROAD, TURN RIGHT INTO 3RD AVENUE JOIN DINKELMA ROAD. TURN RIGHT INTO SIRDERST, TURN RIGHT INTO ALMONE, TURN LEFT INTO OLE NUCE ROAD JOIN MOODIE STREET. TURN RIGHT INTO ALMONDIE STREET. TURN RIGHT INTO ALMONDIE STREET. TURN RIGHT INTO SIRDER ROAD. TURN RIGHT INTO HILL STREET, TURN RIGHT INTO CROMPTON STREET, TURN LEFT INTO SOULE ROAD. TURN RIGHT INTO HILL STREET, TURN RIGHT INTO SIRDERST, STREET TURN RIGHT INTO RISCEL STREET TURN RIGHT INTO SIRDERST, STREET TU</li></ul>	12.2	FROM KWADABEKA A JOINING OTTO VOLEI TURN LEFT INTO WES INTO LEOPOLD STRE AVENUE TURN LEFT	A TAXI RANK, PASSING KK HOSTEL TURN LEFT INTO K ROAD, JOIN STAPLETON ROAD, JOIN M13, JOIN N3 ST STREET, TURN LEFT INTO ALIWAL STREET, TURN ET, TO CITY MARKET, UNIVERSITY AVENUE TURN RI INTO CANNONGATE ROAD ALONG N3 OFF RAMP ANI	TURN RIG	HT INTO WESTERN FREEWAY, TURN RIGHT INTO GREY STREET O PINE STREET, TURN RIGHT INTO RUSSEL STREET, TURN LEFT RANK NO. 231 WARWICK AVENUE AND RETURN WITH WARWICK
<ul> <li>ROAD, TURN RIGHT INTO SHEPSTONE ROAD, TURN RIGHT CROMPTON STREET, TURN RIGHT INTO UNION LANE, TURN LEFT INTO OLDENUSTEET, JOIN OLDEN STREET, TURN RIGHT INTO ALL VALUET INTO HILL STREET, TURN LEFT INTO ON DETURS WITH HILL STREET, TURN LEFT INTO ONDE STREET INTO STAPLETON ROAD, TURN RIGHT INTO RUSSEL STREET TURN LEFT INTO STAPLETON ROAD, TURN RIGHT INTO RUSSEL STREET TURN LEFT INTO STAPLETON ROAD, TURN RIGHT INTO RUSSEL STREET TURN LEFT INTO CALIMAL STREET, TURN RIGHT RIGHT ROAD TURN RIGHT INTO RUSSEL STREET TURN LEFT INTO LEPPOD.</li> <li>STREET TURN RIGHT INTO CITM MARKET UNIVERSITY AVENUE TURN RIGHT RITO RAINK NO.231 VARMICK AVENUE AND RETURN NITH WARWICK AVENUE AND RETURN RIGHT RITO RUSSEL STREET TURN LEFT INTO LEPPOD.</li> <li>STREET TURN RIGHT INTO CITM AMRKET UNIVERSITY AVENUE TURN RIGHT RITO RAINK NO.231 VARMICK AVENUE AND RETURN RIGHT RITO RUSSEL STREET TURN LEFT INTO CALIMAL STREET AURN. RIGHT RITO RUSSEL STREET TURN LEFT INTO ALIWAL STREET TURN RIGHT RITO RUSSEL STREET TURN RIGHT RUNC AVENUE AND RECTON AND PROCEED T WARDER RUSSEL STREET TURN RIGHT RUTO RUSSEL STREET TURN RIGHT RUNC AVENUE AND RECTON RUNC AVENUE AND RECTON RUNC AVENUE AND RECTON RUNC AVENUE AND RECTON RUSSEL STREET TURN LEFT INTO RUSSEL STREET TURN RIGHT RUTO RUSSEL STREET TURN LEFT RUTO RUSSEL STREET TURN RIGHT RUTO RUSSEL STREE</li></ul>	12.3	2206PC2206RK00048	110 - KWADABEKA TO PINETOWN		
<ul> <li>FROM KWA-DABEKA D TAXI RANK, PASSING KWA-DABEKA CLINIC TURN RIGHT INTO NORTH ROAD TURN RIGHT INTO 3RD AVENUE JOIN DINKELMAR ROAD, JOIN OTTO VOLEK ROAD JOIN STAPLETON ROAD, TURN LEFT ITO TO MIS JOIN VESTERN FREE WAY, TURN RIGHT INTO GREY STREET TURN LEFT INTO LEVOL DEOPOL STREET TURN RIGHT INTO CITY MARKET UNIVERSITY AVENUE TURN RIGHT INTO RSTREET, TURN RIGHT INTO CRAMD RETURN LETT INTO LEOPOL STREET TURN RIGHT INTO CITY MARKET UNIVERSITY AVENUE TURN RIGHT INTO RANK NO.231 WARWICK AVENUE AND RETURN LETT INTO LEOPOL STREET TURN RIGHT INTO CARAM TO 'TAXI RANK.</li> <li>2206PC22004R00048112 - KWADABEKA KK HOSTEL TO DURBAN</li> <li>FROM KK TAXI RANK, TURN LEFT INTO NORTH ROAD TURN RIGHT INTO 12TH STREET JOIN DINKELMAN ROAD OTTO VOLEK ROAD JOIN STAPLETON ROAD TURN RIGHT INTO RANK TAXI RANK TURN LEFT INTO LITYN DRYNT RIGHT INTO WESTERN FREEWAY, TURN RIGHT INTO GREY STREET TURN LEFT INTO WESTER TURN LEFT INTO LEFT INTO LEFT INTO LEFT INTO STREET TURN LEFT INTO STREET TURN LEFT INTO CANNONGATE ROAD AUGN ROAD STREET TURN LEFT INTO CONDUCT STREET TURN LEFT INTO CANNONGATE ROAD AUGN ROAD STREET TURN LEFT INTO CANNONGATE ROAD AUGN ROAD STREET TURN LEFT INTO CANNONGATE ROAD AUGN ROAD STREET TURN LEFT INTO STREET TURN LEFT INTO CHANNESS STREET TURN LEFT INTO CANNONGATE ROAD AUGN ROAD STREET TURN LEFT INTO CANNONGATE ROAD AUGN ROAD TURN RIGHT INTO RANK NO 231/ WARWICK AVENUE AND RETURN WITH WARWICK AVENUE TURNING LEFT INTO AUGN ROAD TURN RIGHT INTO AUGN LANG ROAD TURN RIGHT INTO SHEPSTONE ROAD TURN RIGHT INTO SHEPSTONE ROAD TURN RIGHT INTO CANNONGATE ROAD AUGN ROAD TURN RIGHT INTO AUGN LANE TURN LEFT INTO AUGN ROAD TURN RIGHT INTO SHEPSTONE ROAD TURN RIGHT INTO AUGN RIGHT INTO SHEPSTONE ROAD TURN RIGHT INTO SHEPSTONE ROAD TURN RIGHT INTO AUGN RIGHT INTO SHEPSTONE ROAD TURN RIGHT INTO SHEPSTONE</li></ul>		ROAD, TURN RIGHT I JOIN MOODIE STREE JOIN GLENUGIE ROA	NTO SHEPSTONE ROAD, TURN RIGHT CROMPTON S T, TURN RIGHT INTO HILL STREET, INTO HILL TAXI R. D, TURN RIGHT INTO LAUTH STREET, TURN LEFT INT	TREET, TU ANK AND TO CROMF	IRN RIGHT INTO UNION LANE, TURN LEFT INTO GLENUGIE ROAD RETURN WITH HILL STREET, TURN LEFT INTO MOODIE STREET TON STREET, TURN LEFT INTO SHEPTONE ROAD, TURN RIGHT
<ul> <li>ROAD, JOIN OTTO VOLEK ROAD JOIN STAPLETON ROAD, TURN LEFT ITO M13 JOIN WESTERN FREE WAY, TURN RIGHT INTO GREY STREET TURN LE INTO WEST STREET TURN RIGHT INTO CITY MARKET UNIVERSITY AVENUE FURN RIGHT INTO STREET, TURN RIGHT INTO USSLE STREET TURN WITH WARWICK AVENUE TURN LEFT INTO CANNONGATE ROAD ALONG N3 OFF RAMP AND USING THE SAME ROUTE IN THE OPPOSITE DIRECTION AND PROCEED T KWA-DABEKA 'D' TAXI RANK.</li> <li>2206PC21004R00048112 - KWADABEKA KK HOSTEL TO DURBAN</li> <li>FROM KK TAXI RANK TURN LEFT INTO NORTH ROAD TURN RIGHT INTO 12TH STREET JOIN DINKELMAN ROAD OTTO VOLEK ROAD JOIN STAPLETON ROAD TURN RIGHT INTO MI3 JOIN N3 TURN RIGHT INTO WESTERN FREEWAY, TURN RIGHT INTO GREY STREET TURN LEFT INTO LOPOLD STREET. TO ROAD TURN RIGHT INTO NORTH ROAD TURN RIGHT INTO WESTERN FREEWAY, TURN RIGHT INTO GREY STREET TURN LEFT INTO LOPOLD STREET. TO ROAD TURN RIGHT INTO NORTH ROAD TURN RIGHT INTO WESTERN FREEWAY, TURN RIGHT INTO ESTREET. TURN LEFT INTO MEST STREET. TURN LEFT INTO CANNONGATE ROAD ALONG NS OFF RAMP AND USING THE SAME ROUTE PROCEEDING TO KK HOSTEL TAXI RANK.</li> <li>2206PC2206RK00048113 - KWADABEKA KK HOSTEL TO PINETOWN</li> <li>FROM KK RANK TURN LEFT INTO NORTH ROAD TURN RIGHT INTO 12TH STREET JOIN DINKELMAN ROAD TURN RIGHT INTO SHEPSTONE ROAD TURN RIGHT INTO CROMPTON STREET TURN LEFT INTO MORTH ROAD TURN RIGHT INTO SHEPSTONE ROAD TURN RIGHT INTO CROMPTON STREET TURN RIGHT INTO LEFT INTO MODIE STREET TURN LEFT INTO MILL STREET TURN LEFT INTO NORTH ROAD TURN RIGHT INTO LEFT INTO MODIE STREET JOIN SLEWAD TURN RIGHT INTO LAVENUE TURN LEFT INTO NORTH ROAD TURN RIGHT INTO AND INTO K TAXI RANK.</li> <li>2206PC2206R400048113 - KWADABEKA KK TO WESTMEAD</li> <li>FROM KK TAXI RANK TURN LEFT INTO NORTH ROAD. TURN RIGHT INTO ADD INTO K TAXI RANK.</li> <li>2206PC2206R400048114 - KWADABEKA KK TO WESTMEAD</li> <li>FROM KK TAXI RANK TURN LEFT INTO NORTH ROAD. TURN RIGHT INTO ADD TURN RIGHT INTO ADD TURN RIGHT INTO ADD TURN RIGHT INTO LAVENT RIGHT INTO TURN RIGHT INTO NORTH RO</li></ul>	12.4	2206PC21004R000481	11 - KWADABEKA D TO DURBAN		
<ul> <li>FROM KK TAXI RANK TURN LEFT INTO NORTH ROAD TURN RIGHT INTO 12TH STREET JOIN DINKELMAN ROAD OTTO VOLEK ROAD JOIN STAPLETON ROAD TURN RIGHT INTO M13 JOIN N3 TURN RIGHT INTO RIGHT INTO RESTREET TURN LEFT INTO ALWAY STREET TURN LEFT INTO PINE STREET, TURN RIGHT INTO GREY STREET TURN LEFT INTO LODE DISTREET, TO CITY MARKT, UNIVERSITY AVENUE TURN RIGHT INTO RISK STREET, TURN RIGHT INTO CANNONGATE ROAD ALONG N3 OFF RAMP AND USING THE SAME ROUTE PROCEEDING TO KK HOSTEL TAXI RANK.</li> <li>12.6 2206PC2206RK00048113 - KWADABEKA KK HOSTEL TO PINETOWN</li> <li>FROM KK RANK TURN LEFT INTO NORTH ROAD TURN RIGHT INTO 12TH STREET JOIN DINKELMAN ROAD TURN RIGHT INTO SHEPSTONE ROAD TURN RIGHT INTO SHEPSTONE ROAD TURN RIGHT INTO STREET TURN RIGHT INTO UNION LANE TURN LEFT INTO GLENUGIE ROAD JOIN MODDIE STREET TURN LEFT INTO HILL STREET TURN RIGHT INTO COMPTON STREET TURN RIGHT INTO SHEPSTONE ROAD TURN RIGHT INTO LATH STREET TURN LEFT INTO MOODIE STREET JOIN DINKELMAN ROAD TURN RIGHT INTO SHEPSTONE ROAD TURN RIGHT INTO CANDPTON STREET TURN LEFT INTO SHEPSTONE ROAD TURN RIGHT INTO STREET TURN LEFT INTO NOODIE STREET JOIN DINKELMAN ROAD TURN RIGHT INTO SHEPSTONE ROAD TURN RIGHT INTO CANDPTON STREET TURN LEFT INTO SHEPSTONE ROAD TURN RIGHT INTO SHEPSTONE ROAD TURN RIGHT INTO COMPTON STREET TURN LEFT INTO SHEPSTONE ROAD TURN RIGHT INTO COMPTON STREET TURN LEFT INTO SHEPSTONE ROAD TURN RIGHT INTO CROMPTON STREET TURN LEFT INTO SHEPSTONE ROAD TURN RIGHT INTO CROMPTON STREET TURN RIGHT INTO SHEPSTONE ROAD TURN RIGHT INTO CROMPTON STREET TURN RIGHT INTO SHEPSTONE ROAD TURN RIGHT INTO OLD MAIN ROAD. TURN RIGHT INTO SHEPSTONE ROAD TURN RIGHT INTO CROMPTON STREET TURN RIGHT INTO SHEPSTONE ROAD TURN RIGHT INTO CROMPTON STREET TURN RIGHT INTO SHEPSTONE ROAD TURN RIGHT INTO CROMPTON STREET TURN RIGHT INTO SHEPSTONE ROAD TURN RIGHT INTO CROMPTON STREET TURN RIGHT INTO SHEPSTONE ROAD TURN RIGHT INTO CROMPTON STREET TURN RIGHT INTO SHEPSTONE ROAD TURN RIGHT INTO CROMPTON STREET TURN RIGHT INTO SHEPSTONE ROAD TURN RIGHT INTO C</li></ul>		ROAD, JOIN OTTO VO INTO WEST STREET STREET TURN RIGHT AVENUE TURN LEFT	DLEK ROAD JOIN STAPLETON ROAD, TURN LEFT TO I TURN LEFT INTO ALIWAL STREET TURN LEFT INTO P 'INTO CITY MARKET UNIVERSITY AVENUE TURN RIG INTO CANNONGATE ROAD ALONG N3 OFF RAMP ANI	M13 JOIN V INE STRE	WESTERN FREE WAY, TURN RIGHT INTO GREY STREET TURN LEFT ET, TURN RIGHT INTO RUSSEL STREET TURN LEFT INTO LEOPOLD VANK NO.231 WARWICK AVENUE AND RETURN WITH WARWICK
<ul> <li>ROAD TURN RIGHT INTO M13 JOIN N3 TURN RIGHT INTO WESTERN FREEWAY, TURN RIGHT INTO GREY STREET TURN LEFT INTO DUST STREET. TURN RIGHT INTO RUSSEL STREET, TURN LEFT INTO DUST REET, TO CITY MARKET, UNIVERSITY AVENUE TURN RIGHT INTO RANK NO. 231/ WARWICK AVENUE AND RETURN AND RETURN WITH WARWICK AVENUE TURNING LEFT INTO CANNONGATE ROAD ALONG N3 OFF RAMP AND USING THE SAME ROUTE PROCEEDING TO KK HOSTEL TAXI RANK.</li> <li>12.6 2206PC2206RK00048113 - KWADABEKA KK HOSTEL TO PINETOWN</li> <li>FROM KK RANK TURN LEFT INTO NORTH ROAD TURN RIGHT INTO 12TH STREET JOIN DINKELMAN ROAD TURN RIGHT INTO SHEPSTONE ROAD TURN RIGHT INTO OCOMPTON STREET TURN LEFT INTO NORTH ROAD TURN RIGHT INTO 12TH STREET JOIN DINKELMAN ROAD TURN RIGHT INTO HILL STREET TURN LEFT INTO NORTH ROAD TURN RIGHT INTO SHEPSTONE ROAD TURN RIGHT INTO CAMPTON STREET TURN LEFT INTO SHEPSTONE ROAD TURN RIGHT INTO CILL AUTH STREET TURN LEFT INTO NORTH ROAD TURN RIGHT INTO SHEPSTONE ROAD TURN RIGHT INTO SHEPSTONE ROAD TURN RIGHT INTO AND INTO KK TAXI RANK.</li> <li>12.7 2206PC2206R400048114 - KWADABEKA KK TO WESTMEAD</li> <li>FROM KK TAXI RANK TURN LEFT INTO NORTH ROAD, TURN RIGHT INTO AND INTO KK TAXI RANK.</li> <li>12.7 2206PC2206R400048114 - KWADABEKA KK TO WESTMEAD</li> <li>FROM KK TAXI RANK TURN LEFT INTO NORTH ROAD, TURN RIGHT INTO AND INTO KK TAXI RANK.</li> <li>12.7 2206PC2206R400048114 - KWADABEKA KK TO WESTMEAD</li> <li>FROM KK TAXI RANK TURN LEFT INTO NORTH ROAD, TURN RIGHT INTO AND INTO KK TAXI RANK.</li> <li>12.7 2206PC2206R400048114 - KWADABEKA KK TO WESTMEAD ////////////////////////////////////</li></ul>	12.5	2206PC21004R000481	12 - KWADABEKA KK HOSTEL TO DURBAN		
<ul> <li>FROM KK RANK TURN LEFT INTO NORTH ROAD TURN RIGHT INTO 12TH STREET JOIN DINKELMAN ROAD TURN RIGHT INTO SHEPSTONE ROAD TURI RIGHT INTO CROMPTON STREET TURN RIGHT INTO UNION LANE TURN LEFT INTO GLENUGIE ROAD JOIN MOODIE STREET TURN LEFT INTO HILL STREET TURN LEFT INTO HILL STREET TURN LEFT INTO MODIE STREET TURN LEFT INTO ADD TURN RIGHT INTO LAUH STREET TURN LEFT INTO SHEPSTONE ROAD TURN RIGHT INTO LAUH STREET TURN LEFT INTO NORTH ROAD TURN RIGHT INTO ADD TURN RIGHT INTO LAUH STREET TURN LEFT INTO NORTH ROAD TURN RIGHT INTO ADD TURN RIGHT INTO ADD TURN RIGHT INTO NORTH ROAD TURN RIGHT INTO ADD INTO KK TAXI RANK.</li> <li><b>12.7</b> 2206PC2206R400048114 - KWADABEKA KK TO WESTMEAD</li> <li>FROM KK TAXI RANK TURN LEFT INTO NORTH ROAD, TURN RIGHT INTO 12TH STREET, JOIN DINKELMAN ROAD TURN RIGHT INTO SHEPSTONE ROAD TURN RIGHT INTO CROMPTON STREET TURN RIGHT INTO LAUTH STREET TURN LEFT INTO GLENUGIE ROAD TURN RIGHT INTO OLD MAIN ROAD, RICHMOND ROAD TURN RIGHT INTO TRAFFORD STREET JOIN GOODWOOD ROAD TURN LEFT INTO MANGANY ROAD TO A DESIGNATED TAXI STOI AND RETURN ALONG THE SAME ROUTE TO KK TAXI RANK. (11) KK TO WESTMEAD / METROFILE FROM KK TAXI RANK TURN LEFT INTO NORTH ROAD TURN RIGHT INTO CROMPTON STREET TURN RIGHT INTO SHEPSTONE ROAD TURN RIGHT INTO COMPTON STREET TURN RIGHT INTO SHEPSTONE ROAD TURN RIGHT INTO OND NOT A DESIGNATED TAXI STOI AND RETURN ALONG THE SAME ROUTE TO KK TAXI RANK. (11) KK TO WESTMEAD / METROFILE FROM KK TAXI RANK TURN LEFT INTO NORTH ROAD TURN RIGHT INTO SHEPSTONE ROAD TURN RIGHT INTO CROMPTON STREET TURN RIGHT INTO ONDAD TURN RIGHT INTO CROMPTON STREET TURN RIGHT INTO SHEPSTONE ROAD TURN RIGHT INTO CROMPTON STREET TURN RIGHT INTO ONDAD TURN RIGHT INTO CROMPTON STREET TURN RIGHT INTO SHEPSTONE ROAD TURN RIGHT INTO COMPTON STREET TURN RIGHT INTO SHEPSTONE ROAD TURN RIGHT INTO CROMPTON STREET TURN RIGHT INTO SHEPSTONE ROAD TURN RIGHT INTO CROMPTON STREET TURN RIGHT INTO SHEPSTONE ROAD TURN RIGHT INTO CROMPTON STREET TURN RIGHT INTO OND ROAD TURN RIGHT INTO CROMPTON STREET TURN</li></ul>		ROAD TURN RIGHT IN TURN LEFT INTO ALIN MARKET, UNIVERSIT	NTO M13 JOIN N3 TURN RIGHT INTO WESTERN FREE NAY STREET TURN LEFT INTO PINE STREET, TURN F Y AVENUE TURN RIGHT INTO RANK NO.231/ WARWIC	WAY, TUR RIGHT INT K AVENUE	N RIGHT INTO GREY STREET TURN LEFT INTO WEST STREET O RUSSEL STREET, TURN LEFT INTO LEOPOLD STREET, TO CITY E AND RETURN AND RETURN WITH WARWICK AVENUE TURNING
<ul> <li>RIGHT INTO CROMPTON STREET TURN RIGHT INTO UNION LANE TURN LEFT INTO GLENUGIE ROAD JOIN MOODIE STREET TURN LEFT INTO HILL STREET INTO HILL STREET TURN LEFT INTO STREET TURN LEFT INTO SHEPSTONE ROAD TURN RIGHT INTO LAUTH STREET TURN LEFT INTO SHEPSTONE ROAD TURN RIGHT INTO DUNKELMAN ROAD TURN RIGHT INTO LAUTH STREET TURN LEFT INTO NORTH ROAD TURN RIGHT INTO AND INTO KK TAXI RANK.</li> <li>12.7 2206PC2206R400048114 - KWADABEKA KK TO WESTMEAD</li> <li>FROM KK TAXI RANK TURN LEFT INTO NORTH ROAD, TURN RIGHT INTO 12TH STREET, JOIN DINKELMAN ROAD TURN RIGHT INTO SHEPSTONE ROAD TURN LEFT INTO CROMPTON STREET TURN RIGHT INTO LAUTH STREET TURN LEFT INTO GLENUGIE ROAD TURN RIGHT INTO SHEPSTONE ROAD TURN LEFT INTO CROMPTON STREET TURN RIGHT INTO LAUTH STREET TURN LEFT INTO GLENUGIE ROAD TURN RIGHT INTO OLD MAIN ROAD, RICHMOND ROAD TURN RIGHT INTO TRAFFORD STREET JOIN GOODWOOD ROAD TURN LEFT INTO MANGANY ROAD TO A DESIGNATED TAXI STOI AND RETURN ALONG THE SAME ROUTE TO KK TAXI RANK. (11) KK TO WESTMEAD / METROFILE FROM KK TAXI RANK TURN LEFT INTO ORTH ROAD TURN RIGHT INTO 12TH STREET JOIN DINKELMAN ROAD TURN RIGHT INTO OLD MAIN ROAD RICHMOND ROAD TURN RIGHT INTO TRAFFORD STREET JOIN HILLCLIMB ROAD TO MONZA ROAD TO A DESIGNATED TAXI STOP AND RETURN ALONG THE SAME ROUTE TO KK TAXI RANK. (111) KK TO WESTMEAD / BAKERYFROM KK TAXI RANK TURN LEFT INTO NORTH ROAD, TURN RIGHT INTO SHEPSTONE ROAD TURN RIGHT INTO CROMPTON STREET TURN RIGHT INTO OLD MAIN ROAD RICHMOND ROAD TURN RIGHT INTO CROMPTON STREET TURN RIGHT INTO LAUGHT ROAD, TURN RIGHT INTO CIRCUIT ROAD TURN RIGHT INTO CLARK ROAD TO MONZA ROAD TO A DESIGNATED TAXI STOP AND RETURN ALONG THE SAME ROUTE TO KK TAXI RANK. (111) KK TO WESTMEAD / BAKERYFROM KK TAXI RANK TURN LEFT INTO NORTH ROAD, TURN RIGHT INTO GLENUGIE ROAD, TURN RIGHT INTO OLD MAIN ROAD RICHMOND ROAD TURN RIGHT INTO ALEXANDE ROAD TURN RIGHT INTO SHEPSTONE ROAD TURN RIGHT INTO CROMPTON STREET TURN RIGHT INTO MALCOM ROAD TURN RIGHT INTO CIRCUIT ROAD TURN RIGHT INTO CLARK ROAD TURN RIGHT INTO CL</li></ul>	12.6	2206PC2206RK00048	113 - KWADABEKA KK HOSTEL TO PINETOWN		
<ul> <li>FROM KK TAXI RANK TURN LEFT INTO NORTH ROAD, TURN RIGHT INTO 12TH STREET, JOIN DINKELMAN ROAD TURN RIGHT INTO SHEPSTONE ROAD TURN LEFT INTO CROMPTON STREET TURN RIGHT INTO LAUTH STREET TURN LEFT INTO GLENUGIE ROAD TURN RIGHT INTO OLD MAIN ROAD, RICHMOND ROAD TURN RIGHT INTO TRAFFORD STREET JOIN GOODWODD ROAD TURN LEFT INTO MAHOGANY ROAD TO A DESIGNATED TAXI STOI AND RETURN ALONG THE SAME ROUTE TO KK TAXI RANK (11) KK TO WESTMEAD / METROFILE FROM KK TAXI RANK TURN LEFT INTO NOTH ROAD TURN RIGHT INTO SHEPSTONE ROAD TURN RIGHT INTO STREET JURN RIGHT INTO SHEPSTONE ROAD TURN RIGHT INTO CROMPTON STREET TURN RIGHT INTO LAUGHT STREET TURN LEFT INTO MOND ROAD TURN RIGHT INTO SHEPSTONE ROAD TURN RIGHT INTO CROMPTON STREET TURN RIGHT INTO LAUGHT STREET TURN LEFT INTO GLENUGIE ROAD TURN RIGHT INTO OLD MAIN ROAD TURN RIGHT INTO TASFFORD STREE JOIN HILLCLIMB ROAD TO MONZA ROAD TO A DESIGNATED TAXI STOP AND RETURN ALONG THE SAME ROUTE TO KK TAXI RANK (111) KK TO WESTMEAD / MESTMEAD / BAKEYFROM KK TAXI RANK TURN LEFT INTO NORTH ROAD, TURN RIGHT INTO SD AVENUE JOIN DINKELMAN ROAD TURN RIGHT INTO STREET TURN RIGHT INTO STREET TURN RIGHT INTO CLEMING ROAD TURN RIGHT INTO CLEMING ROAD TURN RIGHT INTO SD AVENUE JOIN DINKELMAN ROAD TURN RIGHT INTO SHEPSTONE ROAD TURN RIGHT INTO CROMPTON STREET TURN RIGHT INTO LAUGHT ROAD, TURN RIGHT ROAD, TURN RIGHT ROAD, TURN RIGHT INTO CIRCUIT ROAD TURN RIGHT INTO CLEMING ROAD TURN RIGHT INTO ALEXANDE ROAD TURN RIGHT INTO CLEMING ROAD TURN RIGHT INTO ALEXANDE ROAD TURN RIGHT INTO CLERMONT ROAD TURN RIGHT INTO ALEXANDER ROAD TURN RIGHT INTO CLERMONT ROAD TURN RIGHT INTO ALEXANDE ROAD TURN LEFT INTO MALCOM ROAD TURN RIGHT INTO CIRCUIT ROAD TURN RIGHT INTO ALEXANDER ROAD TURN RIGHT INTO CLERMONT ROAD TURN RIGHT INTO CLERMONT ROAD, TURN RIGHT INTO CLERMONT ROAD TURN RIGHT INTO RICUT TO KK TAXI RANK.</li> <li>12.8</li> <li>2206PB21004R0048115 - CLERMONT TO DURBAN</li></ul>		RIGHT INTO CROMPT STREET INTO HILL ST LAUTH STREET TURN	ON STREET TURN RIGHT INTO UNION LANE TURN LE FREET TAXI RANK AND RETURN WITH HILL STREET T I LEFT INTO CROMPTON STREET TURN LEFT INTO SI	EFT INTO ( URN LEFT HEPSTON	GLENUGIE ROAD JOIN MOODIE STREET TURN LEFT INTO HILL FINTO MOODIE STREET JOIN GLENUGIE ROAD TURN RIGHT INTO E ROAD TURN RIGHT INTO DUNKELMAN ROAD TURN RIGHT INTO
<ul> <li>TURN LEFT INTO CROMPTON STREET TURN RIGHT INTO LAUTH STREET TURN LEFT INTO GLENUGIE ROAD TURN RIGHT INTO OLD MAIN ROAD, RICHMOND ROAD TURN RIGHT INTO TRAFFORD STREET JOIN GOODWOOD ROAD TURN LEFT INTO MAHOGANY ROAD TO A DESIGNATED TAXI STOI AND RETURN ALONG THE SAME ROUTE TO KK TAXI RANK. (11) KK TO WESTMEAD / METROFILE FROM KK TAXI RANK TURN LEFT INTO NORTH ROAD TURN RIGHT INTO 12TH STREET JOIN DINKELMAN ROAD TURN RIGHT INTO SHEPSTONE ROAD TURN RIGHT INTO CROMPTON STREET TURN RIGHT INTO LAUGHT STREET TURN LEFT INTO GLENUGIE ROAD TURN RIGHT INTO SHEPSTONE ROAD TURN RIGHT INTO CROMPTON STREET TURN RIGHT INTO LAUGHT STREET TURN LEFT INTO GLENUGIE ROAD TURN RIGHT INTO OLD MAIN ROAD RICHMOND ROAD TURN RIGHT INTO TRAFFORD STREE JOIN HILLCLIMB ROAD TO MONZA ROAD TO A DESIGNATED TAXI STOP AND RETURN ALONG THE SAME ROUTE TO KK TAXI RANK. (111) KK TO WESTMEAD / BAKERYFROM KK TAXI RANK TURN LEFT INTO NORTH ROAD, TURN RIGHT INTO 3D AVENUE JOIN DINKELMAN ROAD TURN RIGHT INTO OLD MAIN ROAD RICHMOND ROAD TURN RIGHT INTO CROMPTON STREET TURN RIGHT INTO LAUGHT ROAD, TURN LEFT INTO GLENUGIE ROAD, TURN RIGHT INTO OLD MAIN ROAD RICHMOND ROAD TURN RIGHT INTO ALEXANDE ROAD, TURN LEFT INTO MALCOM ROAD TURN RIGHT INTO CIRCUIT ROAD TURN RIGHT INTO CLARK ROAD TURN LEFT INTO ALEXANDER ROAD TO A DESIGNATED TAXI STOP AND RETURN ALONG THE SAME ROUTE TO KK TAXI RANK.</li> <li>2206PB21004R00048115 - CLERMONT TO DURBAN</li> <li>FROM CLERMONT TAXI RANK TURN RIGHT INTO CLERMONT ROAD TURN LEFT INTO OTTO VOLEK ROAD JOIN STAPLETON ROAD, TURN RIGHT INTO M13 JOIN N3, WESTERN FREE WAY TURN RIGHT INTO CLERMONT ROAD TURN LEFT INTO WEST STREET TURN LEFT INTO ALWAL STREET TURN LEFT INTO PINE STREET, TURN LEGHT INTO RUSSEL STREET, TURN LEFT INTO WEST STREET TURN LEFT INTO ALWAL STREET TURN LEFT INTO PINE STREET, TURN RIGHT INTO RUSSEL STREET, TURN LEFT INTO WEST STREET TURN LEFT INTO ALWAL STREET TURN LEFT INTO PINE STREET, TURN RIGHT INTO RUSSEL STREET, TURN LEFT INTO MERT STREET TURN LEFT INTO ALWAL STREET TURN LEFT INTO PINE STREET,</li></ul>	12.7	2206PC2206R4000481	14 - KWADABEKA KK TO WESTMEAD		
FROM CLERMONT TAXI RANK TURN RIGHT INTO CLERMONT ROAD TURN LEFT INTO OTTO VOLEK ROAD JOIN STAPLETON ROAD, TURN RIGHT INTO M13 JOIN N3, WESTERN FREE WAY TURN RIGHT INTO GREY STREET TURN LEFT INTO WEST STREET TURN LEFT INTO ALIWAL STREET TURN LEFT INTO PINE STREET, TURN RIGHT INTO RUSSEL STREET, TURN LEFT INTO LEOPOLD, JOIN MARKET STREET, UNIVERSITY AVENUE TURN RIGHT INTO RANK NO. 231 WARWICK AVENUE AND RETURN WITH WARWICK AVENUE TURN LEFT INTO CANNONGATE ROAD INTO N3 OFF RAMP AND USE SAME		TURN LEFT INTO CRC RICHMOND ROAD TU AND RETURN ALONG TURN RIGHT INTO 12 INTO LAUGHT STREE JOIN HILLCLIMB ROA WESTMEAD / BAKER SHEPSTONE ROAD T OLD MAIN ROAD RICI RIGHT INTO CLARK F	DMPTON STREET TURN RIGHT INTO LAUTH STREET IRN RIGHT INTO TRAFFORD STREET JOIN GOODWOC THE SAME ROUTE TO KK TAXI RANK. (11) KK TO WE TH STREET JOIN DINKELMAN ROAD TURN RIGHT INT IT TURN LEFT INTO GLENUGIE ROAD TURN RIGHT IN D TO MONZA ROAD TO A DESIGNATED TAXI STOP AN YFROM KK TAXI RANK TURN LEFT INTO NORTH ROAD URN RIGHT INTO CROMPTON STREET TURN RIGHT I MOND ROAD TURN RIGHT INTO ALEXANDE ROAD, T	TURN LEF DD ROAD STMEAD / O SHEPS TO OLD M ND RETUR D, TURN R NTO LAUC FURN LEF	T INTO GLENUGIE ROAD TURN RIGHT INTO OLD MAIN ROAD, TURN LEFT INTO MAHOGANY ROAD TO A DESIGNATED TAXI STOP METROFILE FROM KK TAXI RANK TURN LEFT INTO NORTH ROAD TONE ROAD TURN RIGHT INTO CROMPTON STREET TURN RIGHT AIN ROAD RICHMOND ROAD TURN RIGHT INTO TRAFFORD STREET IN ALONG THE SAME ROUTE TO KK TAXI RANK. (111) KK TO IGHT INTO 3RD AVENUE JOIN DINKELMAN ROAD TURN RIGHT INTO SHT ROAD, TURN LEFT INTO GLENUGIE ROAD, TURN RIGHT INTO FINTO MALCOM ROAD TURN RIGHT INTO CIRCUIT ROAD TURN
M13 JOIN N3, WESTERN FREE WAY TURN RIGHT INTO GREY STREET TURN LEFT INTO WEST STREET TURN LEFT INTO ALIWAL STREET TURN LEFT INTO PINE STREET, TURN RIGHT INTO RUSSEL STREET, TURN LEFT INTO LEOPOLD, JOIN MARKET STREET, UNIVERSITY AVENUE TURN RIGHT INTO RANK NO. 231 WARWICK AVENUE AND RETURN WITH WARWICK AVENUE TURN LEFT INTO CANNONGATE ROAD INTO N3 OFF RAMP AND USE SAME	12.8	2206PB21004R000481	15 - CLERMONT TO DURBAN		
ROUTE TO CLERMONT TAXI RANK.		M13 JOIN N3, WESTE INTO PINE STREET, T RANK NO. 231 WARW	RN FREE WAY TURN RIGHT INTO GREY STREET TUR TURN RIGHT INTO RUSSEL STREET, TURN LEFT INTO TICK AVENUE AND RETURN WITH WARWICK AVENUE	N LEFT IN	TO WEST STREET TURN LEFT INTO ALIWAL STREET TURN LEFT D, JOIN MARKET STREET, UNIVERSITY AVENUE TURN RIGHT INTO

		<b>transport</b> Department: Transport Province of KwaZulu-Nata	1	GAZETTE LGKZNG10-2023-JUN REGION: ALL
12.9	FROM CLERMON STREET, TURN I RANK AND RETU INTO CROMPTO	RIGHT INTO UNION LANE, TURN LEFT JRN WITH HILL STREET TURN LEFT IN	RMONT ROAD JOIN POSSELT ROAD JOIN SHEPST INTO GLENUGIE ROAD JOIN MOODIE, TURN RIGH TO MOODIE STREET JOIN GLENUGIE ROAD TURI DNE ROAD JOIN POLSSELT ROAD CLERMONT RC	IT INTO HILL STREET INTO HILL STREET TAXI N RIGHT INTO LAUGHT STREET, TURN LEFT
12.10	FROM CLERMON TURN RIGHT INT TRAFFORD ROA ROUTE TO CLEF CLERMONT ROA LEFT INTO GLEN MONZA ROAD T WESTMEAD/BAH TURN RIGHT INT JOIN RICHMONE	TO LAUGHT STREET TURN LEFT INTO D JOIN GOODWOOD ROAD, TURN LEI WONT TAXI RANK. (II)CLERMONT TO D JOIN POSSELT ROAD JOIN SHEPS' IUGIE ROAD TURN RIGHT INTO OLD M O A DESIGNATED TAXI STOP AND RE' CERY AND RETURN FROM CLERMONT TO CROMPTON STREET TURN RIGHT ROAD TURN RIGHT INTO ALEXANDE	RMONT ROAD JOIN POSSELT ROAD SHEPSTONE GLENUGIE ROAD, TURN LEFT INTO OLD MAIN RC TT INTO MAHOGANY ROAD A TO A DESIGNATED T WESTMEAD/ METROFILE AND RETURN FROM CL 'ONE ROAD TURN RIGHT INTO CROMPTON STRE JAIN ROAD JOIN RICHMOND ROAD TURN RIGHT II TURN TO CLERMONT TAXI RANK ALONG THE SAN TAXI RANK TURN RIGHT INTO CLERMONT ROAD INTO LAUGHT STREET TURN LEFT INTO GLENUG R ROAD TURN LEFT TO MALCOLM ROAD TURN R A DESIGNATED TAXI STOP AND RETURN ALONG	AD, JOIN RICHMOND ROAD, TURN RIGHT INTO TAXI STOP AND RETURN ALONG THE SAME ERMONT TAXI RANK TURN RIGHT INTO ET TURN RIGHT INTO LAUGHT STREET TURN NTO TRAFFORD ROAD JOIN HILLCLIMB ROAD TO AE ROUTE. (III) CLERMONT TO JOIN POSSELT ROAD JOIN SHEPSTONE ROAD IE ROAD TURN RIGHT INTO OLD MAIN ROAD IGHT INTO CIRCUIT ROAD TURN RIGHT INTO
12.11	GENERAL CONC 1).PASSENGERS 2) ON THE INBO AVENUE TAXI R, 3) ON THE TRIP 4) ENTRY OR RA MUST BE SUPPL 5) WITHOUT HAN ACT 2000, THE F 6) AT RANKS, W. RANK, EXCESS 7)RANK PERMIT TOWNS AND CRESS 8) THE ALLOCAT GOOD FAITH AN CONFLICT DUE ERROR.IN SUCH	UND TRIP TO DURBAN, NO PASSENGI ANK NO.231 TO MOLWENI WYEBANK, NO PASSEN INKING ON PRIVATE PROPERTY IS NO IED TO THE BOARD. ING ENTERED INTO AN AGREEMENT IOKING UP OR SETTING OF PASSENG HETHER ON-STREET OR OFF-STREET VEHICLES MUST HOLD ELSEWHERE. S OR LETTERS OF AUTHORITY MUST IES AND IN PARTICULAR INTER-PRO ION OF ANY ROUTE OR PORTION OF D THAT SUCH ROUTE WILL BE INVALI O IT HAVING BEEN APPROVED BASE I INSTANCE THE OPERATING LICENCI	WN ONLY AT DESIGNATED TAXI RANKS OR TAXI ERS MAY BE PICKED UPEN ROUTE FROM ENTERI GERS MAY BE SET DOWN UNTIL REACHING M13. IT PERMITTED WITHOUT THE WRITTEN PERMISS WITH OTHER OPERATORS ON A COMMON ROUT SERS ON SUCH AGREEMENT MUST BE SUPPLIED C, ONLY THE TAXIS THAT CAN BE ACCOMADATED BE PRODUCED IN RESPECT OF ALL RANKS IN MI	ING THE N3, UNTIL REACHING UNIVERSITY ION OF THE LANDLORD, A COPY OF WHICH TE, AS CONTEMPLATED BY SECTION 88(2) OF TO THE BOARD. IN THE DEMARCATED AREA MAY OCCUPY THE JNICIPAL AREAS, IN PARTICULAR MAJOR HAS BEEN APPROVED AND ALLOCATED IN "ORTION THERE OF WILL, OR HAS CAUSED PLIED TO THE BOARD OR AS RESULT OF AN RECTION.
12.12		0050231 - CHARTER SERVICE NT TAXI RANK WITHIN THE PROVINCE	OF KZN ONLY.NO PICKING OR SETTING DOWN C	OF PASSENGERS EN ROUTE.

		<b>transport</b> Department: Transport Province of KwaZulu-Natal		GAZETTE LGKZNG10-2023-JUN REGION: ALL
1)	Application Nur	nber: APP0156889	2)	Gazette Number: LGKZNG10-2023-JUN
3)	Applicant: TJ SI ID NO. 69012854	HEZI	4)	Applicant Address: SUITE 32 UMNGENI CENTRE 172 UMNGENI ROAD 4001
5)	Existing Licence ID NO. NOT APP	e Holder: NOT APPLICABLE PLICABLE	6)	Existing Licence Holder Address: NOT APPLICABLE
7)	Type of applicat	ion: NEW OPERATING LICENCE	8)	Operating Licence Number: NOTAVAILABLE
9)	Vehicle Type: M		10)	1 X 14 (SEATED) + 0 (STANDING)
11)	Region: DURBA			
12.1		)049758 - DURBAN TO JOHANNESBURG ED TAXI RANK IN DURBAN TO WANDERERS STREET, J(	OHANNESBUF	RG TO PARK CITY TAXI RANK NO. 2 DIRECT AND RETURN.
	ALONG N3 BY P		ST JOHANNES	IE, EPSOME ROAD, UMGENI ROAD, LEOPOLD STREET, INTO AND SBURG, INTO AND ALONG HARROW ROAD, ANDERSON STREET, XI RANK JOHANNESBURG AND RETURN.
	RETURN TRIP.			
	AND ALONG M2 LEFT INTO ALBE	EAST, INTO AND ALONG N3 PASSING HARRISMITH, AN RT STREET, UMGENI ROAD INTO CRABBE STREET / O	ID PIETERMAI	T, ANDERSON STREET, INTO AND ALONG HARROW ROAD, INTO RITZBURG TO DURBAN, INTO OLD DUTCH ROAD, ALICE STREET, EET TAXI RANK.
12.2	FROM CARTWR			OAD AND JOIN M4 PROCEED TO N2 AT BALLITO, PROCEED ALONG ROAD KRANSKOP TO KRANSKOP TAXI RANK AND RETURN.
	ALONG M4 TO D		NI ROAD, RIG	I STANGER, INTO AND ALONG N2, JOIN M4 AT BALLITO, PROCEED HT INTO LEOPOLD STREET, RIGHT INTO WARWICK AVENUE, RIGHT IK.
12.3		0049746 - DURBAN TO MANGUZA ED TAXI RANKS IN DURBAN TO APPROVED TAXI RANKS	S IN MANGUZ	A DIRECT AND RETURN.
	N2, INTO AND A			AD AND JOIN M4 PROCEED TO N2 AT BALLITO, INTO AND ALONG NG R22 TO KWANGWANASE, INTO MAIN ROAD KWANGWANASE
	RETURN			
	BALLITO, PROC WARWICK AVEN	EED ALONG M4 TO DURBAN, RIGHT INTO ARGYLE STR IUE, RIGHT INTO ALICE STREET, LEFT INTO ALBERT S	EET, LEFT IN	ND ALONG R38 PASSING JOZINI, INTO AND ALONG N2, JOIN M4 AT TO UMGENI ROAD, RIGHT INTO LEOPOLD STREET, RIGHT INTO RTWRIGHT FLATS TAXI RANK.
12.4	21004R21004R0 APPROVED TAX	0049751 - DURBAN TO PONGOLA I RANKS IN DURBAN TO APPROVED TAXI RANKS IN PC	NGOLA DIRE	CT AND RETURN.
		IGHT FLATS TAXI RANK, INTO UMGENI ROAD, INTO AR NING INTO PONGOLA TAXI RANK AND RETURN.	GYLE ROAD J	OIN M4 PROCEED TO N2 AT BALLITO, INTO AND ALONG N2 TO
	RETURN			
	UMGENI ROAD,			ALONG M4 TO DURBAN, RIGHT INTO ARGYLE ROAD, LEFT INTO SHT INTO ALICE STREET LEFT INTO ALBERT STREET, INTO
12.5		0049757 - DURBAN TO FICKSBURG ED TAXI RANK IN DURBAN TO APPROVED TAXI RANK IN	N FICKSBURG	DIRECT AND RETURN
	HARRISMITH IN		RIESBERG, IN	GHT INTO AND ALONG LEOPOLD STREET INTO AND ALONG N3 TO TO AND ALONG R26 TO FICKSBURG, INTO MC CABE STREET, INTO
	RETURN TRIP.			
	FICKSBURG, INT			CABE STREET INTO AND ALONG R26, INTO AND ALONG R711 VIA 3AN, INTO OLD DUTCH ROAD, ALICE STREET, LEFT INTO ALBERT
	FROM FICKSBU M13, JOIN N3 AT CARTWRIGHT F		TOWN INTO A	RS ONLY): ND ALONG OLD MAIN ROAD RIGHT INTO CROMPTON STREET TO ITCH ROAD, ALICE STREET LEFT INTO ALBERT STREET TO
12.6		0049761 - CHARTER SERVICE: INTS WITHIN THE PROVINCE OF KZN ONLY. NO PICKIN	IG UP OR SET	TING DOWN OF PASSENGERS EN ROUTE.
12.7	FROM CRABBE			NUE / STAMFORDHILL ROAD INTO ARGYLE ROAD JOIN M4 NND ALONG R618 TO TAXI RANK AT HLABISA AND RETURN.
	ROAD, LEFT INT			T BALLITO, PROCEED ALONG M4 TO DURBAN, RIGHT INTO ARGYLE WICK AVENUE, RIGHT INTO ALICE STREET, LEFT INTO ALBERT

		transport		GAZETTE
		Department:		LGKZNG10-2023-JUN
		Transport		REGION: ALL
	AND AND	Province of KwaZulu-Nata	11	
12.8		0049739 - DURBAN TO LADYSMITH/ EN		
			STREET INTO FIRST AVENUE, JOIN EPSOME ROAD, AT COLENSO JOIN N11 INTO LADYSMITH AND TURN .	
			INTO N11, INTO AND ALONG R103, JOIN N3 AT COLE IT STREET, UMGENI ROAD TO CRABBE STREET TAX	
12.9			VED TAXI RANK IN MANDINI DIRECT AND RETURN	
	ALONG N2 UNTI		UMGENI ROAD TURN INTO ARGYLE ROAD AND JOIN ARNALL TO R102, INTO AND ALONG R102 TO R258 IN AXI RANK AND RETURN.	
	RETURN TRIP.			
	ALONG R245, IN	ITO N2, JOIN M4 AT BALLITO, PROCEE	: MAIN ROAD FROM AMATIKULU, INTO R258, INTO AN D ALONG M4 TO DURBAN, RIGHT INTO ARGYLE ROA RIGHT INTO ALICE STREET, LEFT INTO ALBERT STR	AD, LEFT INTO UMGENI ROAD, RIGHT INTO
12.10	21004R2100F51	0049737 - DURBAN TO NEWCASTLE		
	ALONG N3 AND		STREET, INTO FIRST AVENUE INTO EPSOME ROAD / O AND ALONG R103, INTO AND ALONG N11 TO NEW( /CASTLE TAXI RANK AND RETURN.	
			STREET, INTO KIRKLAND STREET, INTO ALLEN STR DURBAN, INTO OLD DUTCH ROAD, ALICE STREET	EET, INTO AND ALONG N11, INTO AND ALONG
12.11			VED TAXI RANK IN STANGER DIRECT AND RE TURN	
			UMGENI ROAD TURN INTO ARGYLE ROAD AND JOIN CHIEF ALBERT LUTHULI STREET INTO BALCOMBE RO	
	RETURN TRIP.			
	INTO R214 VIA U	JMHLALI , INTO AND ALONG M4 TO DU	NTO BALCOMBE ROAD, INTO CHIEF ALBERT LUTHUL IRBAN, INTO ARGYLE ROAD, LEFT INTO UMGENI RO LEFT INTO ALBERT STREET, INTO CARTWRIGHT FL	AD, RIGHT INTO LEOPOLD STREET, RIGHT
12.12		0049749 - DURBAN TO MKUZE ED TAXI RANK IN DURBAN TO APPRO\	VED TAXI RANK IN MKUZE DIRECT AND RETURN.	
			I ROAD TURN INTO ARGYLE ROAD AND JOIN M4 PRO NUE TO MKUZE TAXI RANK AND RETURN.	DCEED TO N2 AT BALLITO, INTO AND ALONG
	RETURN			
	RIGHT INTO AR		) MAIN ROAD, INTO AND ALONG N2, JOIN M4 AT BALI D, RIGHT INTO LEOPOLD STREET, RIGHT INTO WAR TAXI RANK.	
12.13		0049743 - DURBAN TO MELMOTH ED TAXI RANKS IN DURBAN TO APPRO	OVED TAXI RANK IN MELMOTH DIRECT AND RETURN	۷.
			DRNE, INTO FIRST AVENUE / STAMFORDHILL ROAD II ALONG R66 TO MELMOTH, INTO AND VICTORIA STR	
	RETURN			
	DURBAN, RIGHT	FINTO ARGYLE ROAD, LEFT INTO UMO	, INTO AND ALONG R66, INTO AND ALONG N2, JOIN I GENI ROAD, RIGHT INTO LEOPOLD STREET, RIGHT I ROAD TO CRABBE STREET TAXI RANK.	
12.14	21004R22071P1	0049740 - DURBAN TO GINGINDLOVU		
			VED TAXI RANK IN GINGINDLOVU DIRECT AND RETU	
	ROAD JOIN M4 I	PROCEED TO N2 AT BALLITO, PROCEE	I RANK, INTO OSBORNE STREET, INTO FIRST AVENU ED ALONG THE N2 TO R258, INTO AND ALONG R258 REET TO GINGINDLOVU TAXI RANK AND RETURN.	
	BALLITO, PROC	EED ALONG M4 TO DURBAN, RIGHT IN	NK INTO MAIN STREET, INTO AND ALONG R102, INTO NTO ARGYLE ROAD, LEFT INTO UMGENI ROAD, RIGH I INTO ALBERT STREET, INTO UMGENI ROAD TO CR	HT INTO LEOPOLD STREET, RIGHT INTO

12.16       CARABBE STREET TAXI RANK, INTO AND ALONG NYATHI ROAD, INTO AND ALONG GROMA TAXI RANK IN DURBAN TO APPROVED TAXI RANK IN NONGOMA.         12.17       ROUTE: FROM MTUBATUBA TAXI RANK, LEFT INTO OSBORNE STREET, INTO AND ALONG JOHN ROSS ROAD, INTO AND ALONG RETTAXI RANK IN TUBATUBA, INTO AND ALONG BHOBOZA ROAD, INTO AND ALONG NYATHI ROAD TO MTUBATUBA, REFURN TRIP.         ROUTE: FROM MTUBATUBA TAXI RANK, INTO AND ALONG NYATHI ROAD, INTO AND ALONG BHOBOZA ROAD, INTO AND ALONG RETTRET RIGHT INTO AND ALONG NYATHI ROAD TO MTUBATUBA, INTO AND ALONG ROAD, INTO AND ALONG RETRET, RIGHT INTO AND ALONG MAY TO DURBAN, RIGHT INTO AND ALONG RETRET, RIGHT INTO AND ALONG MAY TO DURBAN, RIGHT INTO AND ALONG RETRET, RIGHT INTO AND ALONG MAY TO DURBAN, RIGHT INTO AND ALONG RETRET, RIGHT RINTO AND ALONG RETRET, RIGHT INTO AND ALONG RETRET, RI				
Transport         REGION: ALL           12.15         21004R22074410049747 - DURBAN TO MTUBATUBA FROM APPROVED TAXI RANK IN DURBAN TO APPROVED TAXI RANK IN MTUBATUBA DIRECT AND RETURN FORWARD TRIP.         ROUTE: FROM CRABBE STREET TAXI RANK, LEFT INTO OSBORNE STREET INTO FIRST AVENUE / STAMFORDHILL ROAD INTO ARG'S PROCEED TO N2 AT BALLITO, INTO AND ALONG N2 TO BHOBOZA ROAD (MTUBATUBA) INTO AND ALONG BHOBOZA ROAD, INTO AND RIVERVIEW ROAD, INTO AND ALONG JOHN ROSS ROAD, INTO AND ALONG NYATHI ROAD TO MTUBATUBA TAXI RANK AND RETURN RETURN TRIP.           ROUTE: FROM MTUBATUBA TAXI RANK, INTO AND ALONG N2 TO BHOBOZA ROAD (MTUBATUBA TO DURBAN, RIGHT INTO AND ALONG ADA, INTO AND ALONG N2, JOIN M4 AT BALLITO, PROCEED ALONG M4 TO DURBAN, RIGHT INTO AND ALONG BHOBOZA ROAD, INTO AND ALONG N2, JOIN M4 AT BALLITO, PROCEED ALONG M4 TO DURBAN, RIGHT INTO AND ALONG BHOBOZA ROAD, INTO AND ALONG N2, JOIN M4 AT BALLITO, PROCEED ALONG M4 TO DURBAN, RIGHT INTO AND ALONG BHOBOZA ROAD, INTO AND ALONG N2, JOIN M4 AT BALLITO, PROCEED ALONG M4 TO DURBAN, RIGHT INTO AND ALONG BHOBOZA ROAD, INTO AND ALONG N2, JOIN M4 AT BALLITO, PROCEED ALONG M4 TO DURBAN, RIGHT INTO ALDE UNGENI ROAD TO CRABBE STREET TAXI RANK           12.16         21004R22076i10049752 - DURBAN TO NONGOMA FROM APPROVED TAXI RANK IN DURBAN TO APPROVED TAXI RANK IN NONGOMA .           FORWARD TRIP.         ROUTE: FROM CRABBE STREET TAXI RANK LEFT INTO OSBORNE STREET, INTO FIRST AVENUE / STAMFORDHILL ROAD INTO AND ALONG R34 NONGOMA BY PASSING ULUNDI TO NONGOMA TAXI RANK AND RETURN.           RETURN TRIP.         ROUTE: FROM NONGOMA TAXI RANK, TURN INTO R66 BY PASSING ULUNDI, INTO AND ALONG R66 BY PASS NONGOMA BY PASSING ULUNDI TO NONGOMA TAXI RANK AND RETURN.           RETURN TRIP.         ROUTE: FROM NONGOMA TAXI RANK, TURN INTO R66				
12.15       21004R22074410049747 - DURBAN TO MTUBATUBA FROM APPROVED TAXI RANK IN DURBAN TO APPROVED TAXI RANK IN MTUBATUBA DIRECT AND RETURN FORWARD TRIP.         ROUTE: FROM CRABBE STREET TAXI RANK, LEFT INTO OSBORNE STREET INTO FIRST AVENUE / STAMFORDHILL ROAD INTO ANG PROCEED TO N2 AT BALLITO, INTO AND ALONG N2 TO BHOBOZA ROAD (MTUBATUBA) INTO AND ALONG BHOBOZA ROAD, INTO AN RIVERVIEW ROAD, INTO AND ALONG JOHN ROSS ROAD, INTO AND ALONG NYATHI ROAD TO MTUBATUBA TAXI RANK AND RETURN RETURN TRIP.         ROUTE: FROM MTUBATUBA TAXI RANK, INTO AND ALONG NYATHI ROAD, INTO AND ALONG JOHN ROSS ROAD, INTO AND ALONG RAD, INTO AND ALONG NYATHI ROAD, INTO AND ALONG MA TO DURBAN, RIGHT INTO AND INTO AND ALONG BHOBOZA ROAD, INTO AND ALONG N2, JOIN M4 AT BALLITO, PROCEED ALONG M4 TO DURBAN, RIGHT INTO ARD INTO AND ALONG BHOBOZA ROAD, INTO AND ALONG N2, JOIN M4 AT BALLITO, PROCEED ALONG M4 TO DURBAN, RIGHT INTO ARD INTO AND ALONG BHOBOZA ROAD, INTO AND ALONG N2, JOIN M4 AT BALLITO, PROCEED ALONG M4 TO DURBAN, RIGHT INTO ARD INTO AND ALONG BHOBOZA ROAD, INTO AND ALONG N2, JOIN M4 AT BALLITO, PROCEED ALONG M4 TO DURBAN, RIGHT INTO ARD INTO AND ALONG BHOBOZA ROAD, INTO AND ALONG N2, JOIN M4 AT BALLITO, PROCEED ALONG M4 TO DURBAN, RIGHT INTO ALICE STREET, LEFT INTO ALBE UMGENI ROAD, RICHT INTO UNGENA TO APPROVED TAXI RANK IN NONGOMA .         12.16       21004R22076110049752 - DURBAN TO NONGOMA FROM APPROVED TAXI RANK IN DURBAN TO APPROVED TAXI RANK IN NONGOMA .         FORWARD TRIP.       ROUTE: FROM CRABBE STREET TAXI RANK LEFT INTO OSBORNE STREET, INTO FIRST AVENUE / STAMFORDHILL ROAD INTO ARG' M4 PROCEED TO N2 AT BALLITO, INTO AND ALONG N2 TO R66, INTO AND ALONG R66 BY PASSING ESHOWE, INTO AND ALONG R34 NONGOMA BY PASSING ULUNDI TO NONGOMA TAXI RANK AND RETURN.         RETURN TRIP.       ROUTE: FROM NONGOMA TAXI RANK, TURN INTO R				
<ul> <li>FROM APPROVED TAXI RANK IN DURBAN TO APPROVED TAXI RANK IN MTUBATUBA DIRECT AND RETURN FORWARD TRIP.</li> <li>ROUTE: FROM CRABBE STREET TAXI RANK, LEFT INTO OSBORNE STREET INTO FIRST AVENUE / STAMFORDHILL ROAD INTO ARG PROCEED TO R2 AT BALLITO, INTO AND ALONG N2 TO BHOBOZA ROAD (MTUBATUBA) INTO AND ALONG BHOBOZA ROAD, INTO AN RIVERVIEW ROAD, INTO AND ALONG JOHN ROSS ROAD, INTO AND ALONG NYATHI ROAD TO MTUBATUBA TAXI RANK AND RETURN RETURN TRIP.</li> <li>ROUTE: FROM MTUBATUBA TAXI RANK, INTO AND ALONG NYATHI ROAD, INTO AND ALONG GHOBOZA ROAD, INTO AND ALONG ROAD, INTO AND ALONG BHOBOZA ROAD, INTO AND ALONG NYATHI ROAD, INTO AND ALONG MTO AND ALONG BHOBOZA ROAD, INTO AND ALONG RYATHI ROAD, INTO AND ALONG BHOBOZA ROAD, INTO AND ALONG NYATHI ROAD, INTO AND ALONG MTO AND ALONG RINTO AND ALONG BHOBOZA ROAD, INTO AND ALONG NYATHI ROAD, INTO AND ALONG MA TO DURBAN, RIGHT INTO AND ALONG RYATHI ROAD TO CRABBE STREET TAXI RANK</li> <li>12.16 21004R22076110049752 - DURBAN TO NONGOMA FROM APPROVED TAXI RANK IN DURBAN TO APPROVED TAXI RANK IN NONGOMA .</li> <li>FORWARD TRIP.</li> <li>ROUTE: FROM CRABBE STREET TAXI RANK LEFT INTO OSBORNE STREET, INTO FIRST AVENUE / STAMFORDHILL ROAD INTO AND ALONG PASSING ULUNDI TO NONGOMA TAXI RANK AND RETURN.</li> <li>RETURN TRIP.</li> <li>ROUTE: FROM CRABBE STREET TAXI RANK LEFT INTO OSBORNE STREET, INTO FIRST AVENUE / STAMFORDHILL ROAD INTO ARG M4 PROCEED TO N2 AT BALLITO, INTO AND ALONG N2 TO R66, INTO AND ALONG R66 BY PASSING ESHOWE, INTO AND ALONG R34 NONGOMA BY PASSING ULUNDI TO NONGOMA TAXI RANK AND RETURN.</li> <li>RETURN TRIP.</li> <li>ROUTE: FROM NONGOMA TAXI RANK, TURN INTO R66 BY PASSING ULUNDI, INTO AND ALONG R34, INTO AND ALONG R66 BY PASS AND ALONG N2, JOIN M4 AT BALLITO, PROCEED ALONG M4 TO DURBAN, RIGHT INTO AND ALONG R34, INTO AND ALONG R66 BY PASS AND ALONG N2, JOIN M4 AT BALLITO, PROCEED ALONG M4 TO DURBAN, RIGHT INTO ALORG R34, INTO AND ALONG R66 BY PASS AND ALONG N2, JOIN M4 AT BALLITO, PROCEED ALONG M4 TO DURBAN, RIGHT</li></ul>				
PROCEED TO N2 AT BALLITO, INTO AND ALONG N2 TO BHOBOZA ROAD (MTUBATUBA) INTO AND ALONG BHOBOZA ROAD, INTO AN RIVERVIEW ROAD, INTO AND ALONG JOHN ROSS ROAD, INTO AND ALONG NYATHI ROAD TO MTUBATUBA TAXI RANK AND RETURN RETURN TRIP. ROUTE: FROM MTUBATUBA TAXI RANK, INTO AND ALONG NYATHI ROAD, INTO AND ALONG JOHN ROSS ROAD, INTO AND ALONG RAD, INTO AND ALONG NYATHI ROAD, INTO AND ALONG SROAD, INTO AND ALONG ROAD, INTO AND ALONG NYATHI ROAD, INTO AND ALONG M4 TO DURBAN, RIGHT INTO AND INTO AND ALONG BHOBOZA ROAD, INTO AND ALONG NYATHI ROAD, INTO AND ALONG M4 TO DURBAN, RIGHT INTO AND INTO AND ALONG BHOBOZA ROAD, INTO AND ALONG NYATHI ROAD, INTO AND ALONG M4 TO DURBAN, RIGHT INTO AND INTO AND ALONG ALONG BHOBOZA ROAD, INTO AND ALONG NYATHI ROAD, INTO AND ALONG M4 TO DURBAN, RIGHT INTO AND UMGENI ROAD, RIGHT INTO LEOPOLD STREET, RIGHT INTO WARWICK AVENUE, RIGHT INTO ALICE STREET, LEFT INTO ALBE UMGENI ROAD TO CRABBE STREET TAXI RANK 12.16 21004R22076110049752 - DURBAN TO NONGOMA FROM APPROVED TAXI RANK IN DURBAN TO APPROVED TAXI RANK IN NONGOMA . FORWARD TRIP. ROUTE: FROM CRABBE STREET TAXI RANK LEFT INTO OSBORNE STREET, INTO FIRST AVENUE / STAMFORDHILL ROAD INTO ARG' M4 PROCEED TO N2 AT BALLITO, INTO AND ALONG N2 TO R66, INTO AND ALONG R66 BY PASSING ESHOWE, INTO AND ALONG R34 NONGOMA BY PASSING ULUNDI TO NONGOMA TAXI RANK AND RETURN. RETURN TRIP. ROUTE: FROM NONGOMA TAXI RANK, TURN INTO R66 BY PASSING ULUNDI, INTO AND ALONG R34, INTO AND ALONG R66 BY PASS AND ALONG N2, JOIN M4 AT BALLITO, PROCEED ALONG M4 TO DURBAN, RIGHT INTO ARGYLE ROAD, LEFT INTO UMGENI ROAD, ROAD, ROAD, ROAD, STREET, RIGHT INTO WARWICK AVENUE, RIGHT INTO ALDERT STREET, UMGENI ROAD, TO CRABBE STREET, RIGHT INTO WARWICK AVENUE, RIGHT INTO ALICE STREET, LEFT INTO ALBERT STREET, UMGENI ROAD, TO CRABBE ST				
ROUTE: FROM MTUBATUBA TAXI RANK, INTO AND ALONG NYATHI ROAD, INTO AND ALONG JOHN ROSS ROAD, INTO AND ALONG R INTO AND ALONG BHOBOZA ROAD, INTO AND ALONG N2, JOIN M4 AT BALLITO, PROCEED ALONG M4 TO DURBAN, RIGHT INTO ARG INTO UMGENI ROAD, RIGHT INTO LEOPOLD STREET, RIGHT INTO WARWICK AVENUE, RIGHT INTO ALICE STREET, LEFT INTO ALBE UMGENI ROAD TO CRABBE STREET TAXI RANK 21004R22076110049752 - DURBAN TO NONGOMA FROM APPROVED TAXI RANK IN DURBAN TO APPROVED TAXI RANK IN NONGOMA . FORWARD TRIP. ROUTE: FROM CRABBE STREET TAXI RANK LEFT INTO OSBORNE STREET, INTO FIRST AVENUE / STAMFORDHILL ROAD INTO ARG' M4 PROCEED TO N2 AT BALLITO, INTO AND ALONG N2 TO R66, INTO AND ALONG R66 BY PASSING ESHOWE, INTO AND ALONG R34 NONGOMA BY PASSING ULUNDI TO NONGOMA TAXI RANK AND RETURN. RETURN TRIP. ROUTE: FROM NONGOMA TAXI RANK, TURN INTO R66 BY PASSING ULUNDI, INTO AND ALONG R34, INTO AND ALONG R66 BY PASS AND ALONG N2, JOIN M4 AT BALLITO, PROCEED ALONG M4 TO DURBAN, RIGHT INTO ARGYLE ROAD, LEFT INTO UMGENI ROAD, RI STREET, RIGHT INTO WARWICK AVENUE, RIGHT INTO ALICE STREET, LEFT INTO ALBERT STREET, UMGENI ROAD, TO CRABBE STR	ID ALONG			
INTO AND ALONG BHOBOZA ROAD, INTO AND ALONG N2, JOIN M4 AT BALLITO, PROCEED ALONG M4 TO DURBAN, RIGHT INTO ARG INTO UMGENI ROAD, RIGHT INTO LEOPOLD STREET, RIGHT INTO WARWICK AVENUE, RIGHT INTO ALICE STREET, LEFT INTO ALBE UMGENI ROAD TO CRABBE STREET TAXI RANK 12.16 21004R22076110049752 - DURBAN TO NONGOMA FROM APPROVED TAXI RANK IN DURBAN TO APPROVED TAXI RANK IN NONGOMA . FORWARD TRIP. ROUTE: FROM CRABBE STREET TAXI RANK LEFT INTO OSBORNE STREET, INTO FIRST AVENUE / STAMFORDHILL ROAD INTO ARG' M4 PROCEED TO N2 AT BALLITO, INTO AND ALONG N2 TO R66, INTO AND ALONG R66 BY PASSING ESHOWE, INTO AND ALONG R34 NONGOMA BY PASSING ULUNDI TO NONGOMA TAXI RANK, AND RETURN. RETURN TRIP. ROUTE: FROM NONGOMA TAXI RANK, TURN INTO R66 BY PASSING ULUNDI, INTO AND ALONG R34, INTO AND ALONG R66 BY PASS AND ALONG N2, JOIN M4 AT BALLITO, PROCEED ALONG M4 TO DURBAN, RIGHT INTO ARGYLE ROAD, LEFT INTO UMGENI ROAD, RN STREET, RIGHT INTO WARWICK AVENUE, RIGHT INTO ALICE STREET, LEFT INTO ALBERT STREET, UMGENI ROAD, TO CRABBE ST				
FROM APPROVED TAXI RANK IN DURBAN TO APPROVED TAXI RANK IN NONGOMA . FORWARD TRIP. ROUTE: FROM CRABBE STREET TAXI RANK LEFT INTO OSBORNE STREET, INTO FIRST AVENUE / STAMFORDHILL ROAD INTO ARG' M4 PROCEED TO N2 AT BALLITO, INTO AND ALONG N2 TO R66, INTO AND ALONG R66 BY PASSING ESHOWE, INTO AND ALONG R34 NONGOMA BY PASSING ULUNDI TO NONGOMA TAXI RANK AND RETURN. RETURN TRIP. ROUTE: FROM NONGOMA TAXI RANK, TURN INTO R66 BY PASSING ULUNDI, INTO AND ALONG R34, INTO AND ALONG R66 BY PASS AND ALONG N2, JOIN M4 AT BALLITO, PROCEED ALONG M4 TO DURBAN, RIGHT INTO ARGYLE ROAD, LEFT INTO UMGENI ROAD, RI STREET, RIGHT INTO WARWICK AVENUE, RIGHT INTO ALICE STREET, LEFT INTO ALBERT STREET, UMGENI ROAD, TO CRABBE STF	GYLE ROAD, LEFT			
ROUTE: FROM CRABBE STREET TAXI RANK LEFT INTO OSBORNE STREET, INTO FIRST AVENUE / STAMFORDHILL ROAD INTO ARG' M4 PROCEED TO N2 AT BALLITO, INTO AND ALONG N2 TO R66, INTO AND ALONG R66 BY PASSING ESHOWE, INTO AND ALONG R34 NONGOMA BY PASSING ULUNDI TO NONGOMA TAXI RANK AND RETURN. RETURN TRIP. ROUTE: FROM NONGOMA TAXI RANK, TURN INTO R66 BY PASSING ULUNDI, INTO AND ALONG R34, INTO AND ALONG R66 BY PASS AND ALONG N2, JOIN M4 AT BALLITO, PROCEED ALONG M4 TO DURBAN, RIGHT INTO ARGYLE ROAD, LEFT INTO UMGENI ROAD, RI STREET, RIGHT INTO WARWICK AVENUE, RIGHT INTO ALICE STREET, LEFT INTO ALBERT STREET, UMGENI ROAD, TO CRABBE STF				
M4 PROCEED TO N2 AT BALLITO, INTO AND ALONG N2 TO R66, INTO AND ALONG R66 BY PASSING ESHOWE, INTO AND ALONG R34 NONGOMA BY PASSING ULUNDI TO NONGOMA TAXI RANK AND RETURN. RETURN TRIP. ROUTE: FROM NONGOMA TAXI RANK, TURN INTO R66 BY PASSING ULUNDI, INTO AND ALONG R34, INTO AND ALONG R66 BY PASS AND ALONG N2, JOIN M4 AT BALLITO, PROCEED ALONG M4 TO DURBAN, RIGHT INTO ARGYLE ROAD, LEFT INTO UMGENI ROAD, RI STREET, RIGHT INTO WARWICK AVENUE, RIGHT INTO ALICE STREET, LEFT INTO ALBERT STREET, UMGENI ROAD, TO CRABBE STF				
ROUTE: FROM NONGOMA TAXI RANK, TURN INTO R66 BY PASSING ULUNDI, INTO AND ALONG R34, INTO AND ALONG R66 BY PASS AND ALONG N2, JOIN M4 AT BALLITO, PROCEED ALONG M4 TO DURBAN, RIGHT INTO ARGYLE ROAD, LEFT INTO UMGENI ROAD, RI STREET, RIGHT INTO WARWICK AVENUE, RIGHT INTO ALICE STREET, LEFT INTO ALBERT STREET, UMGENI ROAD, TO CRABBE STF				
AND ALONG N2, JOIN M4 AT BALLITO, PROCEED ALONG M4 TO DURBAN, RIGHT INTO ARGYLE ROAD, LEFT INTO UMGENI ROAD, RI STREET, RIGHT INTO WARWICK AVENUE, RIGHT INTO ALICE STREET, LEFT INTO ALBERT STREET, UMGENI ROAD, TO CRABBE STR				
12 17 21004R2207BP10049733 - DURBAN TO DUNDEE	GHT INTO LEOPOLD			
FROM CRABBE STREET TAXI RANK, INTO OSBORNE STREET, INTO FIRST AVENUE JOIN EPSOME ROAD, UMGENI ROAD INTO LEOP N3 AND PROCEED ALONG N3 TO R103 AT COLENSO, ALONG R103, JOIN N11 PROCEED TO R692 TO DUNDEE INTO AND ALONG R68 AND TURN TO VICTORIA STREET TAXI RANK IN DUNDEE AND RETURN.				
FROM VICTORIA STREET TAXI RANK INTO AND ALONG R68, INTO AND ALONG R692, INTO AND ALONG N11, INTO AND ALONG R103, COLENSO, INTO AND ALONG N3 TO DURBAN, OLD DUTCH ROAD, ALICE STREET, LEFT INTO ALBERT STREET, UMGENI ROAD TO CI TAXI RANK.				
12.18 21004R2207FP10049745 - DURBAN TO BABANANGO FROM APPROVED TAXI RANK IN DURBAN TO APPROVED TAXI RANK IN BABANANGO DIRECT AND RETURN.				
FROM CARTWRIGHT FLATS TAXI RANK INTO UMGENI ROAD TURN INTO ARGYLE ROAD AND JOIN M4 PROCEED TO N2 AT BALLITO, THE N2 TO R66, INTO AND ALONG R66, LEFT INTO AND ALONG R68 TO TAXI RANK AT BABANANGO AND RETURN.	INTO AND ALONG			
RETURN TRIP				
FROM BABANANGO TAXI RANK INTO AND ALONG R68, INTO AND ALONG R66, INTO N2, JOIN M4 AT BALLITO; PROCEED ALONG M4 INTO ARGYLE ROAD, LEFT INTO UMGENI ROAD, RIGHT INTO LEOPOLD STREET, RIGHT INTO WARWICK AVENUE, RIGHT INTO ALICE INTO ALBERT STREET, TO CARTWRIGHT FLATS TAXI RANK.				
12.19 21004R2207J510049756 - DURBAN TO VRYHEID FROM APPROVED TAXI RANK IN DURBAN TO APPROVED TAXI RANK IN VRYHEID DIRECT AND RETURN FORWARD TRIP.				
ROUTE: FROM CRABBE STREET TAXI RANK LEFT INTO OSBORNE STREET, INTO FIRST AVENUE, STAMFORDHILL ROAD JOIN M4 PF BALLITO INTO AND ALONG N2, TO R66 VIA GINGINDLOVU INTO AND ALONG R34 VIA MELMOTH AND CONTINUE TO VRYHEID EAST O STRETCH STREET AND TURN AT BOCRET STREET TO VRYHEID TAXI RANK AND RETURN.				
RETURN TRIP.				
ROUTE: FROM VRYHEID TAXI RANK INTO BOCRET STREET, INTO STRETCH STREET, INTO R34 WEST, INTO AND ALONG R34 VIA ME ALONG R66 VIA GINGINDLOVU, INTO AND ALONG N2, JOIN M4 AT BALLITO, PROCEED ALONG M4 TO DURBAN, RIGHT INTO ARGYLE UMGENI ROAD, RIGHT INTO LEOPOLD STREET, RIGHT INTO WARWICK AVENUE, RIGHT INTO ALICE STREET, LEFT INTO ALBERT ST ROAD TO CRABBE STREET TAXI RANK.	ROAD, LEFT INTO			
NB: RETURN JOURNEY THE RETURN TRIP IS THE FORWARD TRIP IN REVERSE SAVE AND EXCEPT WHERE ONE WAY STREETS IN CITY AREAS DO NOT ALL WHEREUPON THE ROUTE SHALL BE AS CLOSE AS POSSIBLE TO THAT OF THE FORWARD TRIP AND AS PRESCRIBED BY THE RELE AUTHORITY.				
12.20 21004R2207TM10049736 - DURBAN TO HLUHLUWE				
FROM CRABBE STREET TAXI RANK, INTO OSBORNE STREET, INTO FIRST AVENUE / STAMFORDHILL ROAD INTO ARGYLE ROAD JO N2 AT BALLITO, INTO AND ALONG N2 TO R22 AT HLUHLUWE INTO MAIN ROAD HLULUWE, INTO HLULUWE TAXI RANK AND RETURN.				
RETURN FROM HLULUWE TAXI RANK, INTO MAIN ROAD, INTO AND ALONG R22, INTO AND ALONG N2, JOIN M4 AT BALLITO; PROCEED ALONG RIGHT INTO ARGYLE ROAD, LEFT INTO UMGENI ROAD, RIGHT INTO LEOPOLD STREET, RIGHT INTO WARWICK AVENUE, RIGHT INTO LEFT INTO ALBERT STREET, INTO UMGENI ROAD TO CRABBE STREET TAXI RANK				
12.21 21004R2207W310049734 - DURBAN TO RICHARDS BAY				
FROM CRABBE STREET TAXI RANK, INTO OSBORNE STREET, INTO FIRST AVENUE / STAMFORDHILL ROAD INTO ARGYLE ROAD JO N2 AT BALLITO, INTO AND ALONG N2 TO R34, INTO AND ALONG R34 (JOHN ROSS HIGHWAY), INTO AND ALONG BULLION ROAD, INT ROAD TO RICHARDSBAY TAXI RANK AND RETURN.				
FROM RICHARDSBAY TAXI RANK, INTO KRUGER RAND ROAD, INTO AND ALONG BULLION ROAD, ALONG R34 (JOHN ROSS HIGHWA ALONG N2, JOIN M4 AT BALLITO, PROCEED ALONG M4 TO DURBAN, RIGHT INTO ARGYLE ROAD, LEFT INTO UMGENI ROAD, RIGHT STREET, RIGHT INTO WARWICK AVENUE, RIGHT INTO ALICE STREET, LEFT INTO ALBERT STREET, INTO UMGENI ROAD INTO CRAB RANK.				

		transport Department: Transport Province of KwaZulu-Nata	al	GAZETTE LGKZNG10-2023-JUN REGION: ALL
12.22	21004R2207XJ10	0049741 - DURBAN TO EMPANGENI	ai	
	FROM APPROVE	ED TAXI RANK IN DURBAN TO APPRO STREET TAXI RANK, INTO OSBORNE	VED TAXI RANKS IN EMPANGENI DIRECT AND RET STREET, INTO FIRST AVENUE / STAMFORDHILL RC ND ALONG R66 BY PASSING GINGINDLOVU, INTO / XXI RANK AND RETURN.	DAD INTO ARGYLE ROAD JOIN M4 PROCEED TO
	RETURN			
	AND ALONG N2,	JOIN M4 AT BALLITO, PROCEED ALC	JOHN ROSS HIGHWAY, RIGHT INTO R102, INTO AN NG M4 TO DURBAN, RIGHT INTO ARGYLE ROAD, L O ALICE STREET, LEFT INTO ALBERT STREET, INT	EFT INTO UMGENI ROAD, RIGHT INTO LEOPOLD
	N2 AT BALLITO,		STREET, INTO FIRST AVENUE / STAMFORDHILL R ND ALONG R66 BY PASSING GINGINDLOVU INTO A RAIL AND RETURN.	
	RETURN			
10.00	N2, JOIN M4 AT INTO WARWICK	BALLITO, PROCEED ALONG M4 TO DI AVENUE, RIGHT INTO ALICE STREET	TANNER ROAD, INTO AND ALONG R102, INTO AND URBAN, RIGHT INTO ARGYLE ROAD, INTO UMGENI 7, LEFT INTO ALBERT STREET, INTO UMGENI ROAE	ROAD, RIGHT INTO LEOPOLD STREET, RIGHT
12.23		0049760 - DURBAN TO WELKOM. CARTWRIGHT FLATS TAXI RANK INTO	) AND ALONG UMGENI ROAD, RIGHT INTO AND ALC	ONG LEOPOLD STREET INTO AND ALONG N3 TO
	HARRISMITH, IN	ITO AND ALONG N5 VIA BETHLEHEM,	SENEKAL, INTO AND ALONG R70 VIA VENTERSBEI USI ROAD TO TAXI RANK IN WELKOM AND RETURN	RG, INTO AND ALONG R73 VIA VIRGINIA INTO
	RETURN TRIP.			
	AND ALONG R70	0 VIA VENTERSBERG, INTO AND ALOI	TIA / MOTHUSI ROAD, INTO AND ALONG POWER RC NG N5 VIA SENEKAL AND BETHLEHEM, INTO HARR RT STREET, INTO CARTWRIGHT FLATS TAXI RANK.	RISMITH, INTO AND ALONG N3 TO DURBAN, INTO
	ALTERNATIVEL	Y: VIA PINETOWN ON RETURN TRIPS	TO DURBAN (DROP PASSENGERS ONLY).	
			NETOWN INTO AND ALONG OLD MAIN ROAD RIGH I INTO OLD DUTCH ROAD, ALICE STREET TO CART	
	NB: RETURN JO THE RETURN TR	RIP IS THE FORWARD TRIP IN REVER	SE SAVE AND EXCEPT WHERE ONE WAY STREET: LE TO THAT OF THE FORWARD TRIP AND AS PRES	
12.24			VED TAXI RANK IN QWAQWA DIRECT AND RETURN	N
			AND ALONG UMGENI ROAD, INTO AND ALONG LE AND ALONG R57 TO PHUTHADITJABA INTO AND A	
	ALTERNATIVELY	YINTO AND ALONG N3 TO R74, INT T TO QWAQWA TAXI RANK AND RETU	O AND ALONG R74, TO R712, INTO AND ALONG R7 <sup>.</sup> JRN.	12, INTO AND ALONG R57 TO PHUTHADITJABA,
	RETURN TRIP.			
			IG MAMPOI STREET, INTO AND ALONG R57, INTO A CE STREET, LEFT INTO ALBERT STREET, INTO CA	
			TO DURBAN (DROP PASSENGERS ONLY).	
	M13, JOIN N3 AT CARTWRIGHT F		NG M13 TO PINETOWN INTO AND ALONG OLD MAIN G N3 TO DURBAN INTO OLD DUTCH ROAD, ALICE S	
12.25	FROM CRABBE	2 AT BALLITO, INTO AND ALONG N2 T	NI STREET, INTO FIRST AVENUE / STAMFORDHILL R( O R66, INTO AND ALONG R66 BY PASSING ESHOW TREET TO ULUNDI TAXI RANK AND RETURN.	
	ESHOWE, INTO	AND ALONG N2, JOIN M4 AT BALLITO STREET, RIGHT INTO WARWICK AVE	STREET, INTO AND ALONG R66, INTO AND ALONG F , PROCEED ALONG M4 TO DURBAN, RIGHT INTO A NUE, RIGHT INTO ALICE STREET, LEFT INTO ALBEI	RGYLE ROAD, LEFT INTO UMGENI ROAD, RIGHT
12.26		0053699 - DURBAN TO GINGINDLOVU		
	ROUTE: FROM C	CRABBE STREET TAXI RANK, INTO OS 2 AT BALLITO, PROCEED ALONG THE	VED TAXI RANK IN GINGINDLOVU DIRECT AND RE SBORNE STREET, INTO FIRST AVENUE/STAMFORD E N2 TO R258, INTO AND ALONG R258, INTO AND AL	HILL ROAD INTO ARGYLE ROAD JOIN M4
	GINGINDLOVU,	CONTINUE ALONG MAIN STREET TO	GINGINDLOVU TAXI RANK AND RETURN.	
	ROUTE: FROM O DURBAN, RIGHT	INTO ARGYLE ROAD, LEFT INTO UM	STREET, INTO AND ALONG R258, INTO N2, JOIN M GENI ROAD, RIGHT INTO LEOPOLD STREET, RIGH ROAD TO CRABBE STREET TAXI RANK.	

		transport	GAZETTE
02		Department:	LGKZNG10-2023-JUN
		Transport	
	ADDREADE SAUTE	Province of KwaZulu-Natal	REGION: ALL
12.27		0049748 - DURBAN TO ESHOWE ED TAXI RANK IN DURBAN TO APPROVED TAXI R	ANK IN ESHOWE DIRECT AND RETURN.
	PROCEED TO N		ET INTO FIRST AVENUE / STAMFORDHILL ROAD INTO ARGYLE ROAD JOIN M4 O AND ALONG R66, TO ESHOWE, INTO AND ALONG JOHN ROSS HIGHWAY, INTO
	RETURN		
	BALLITO, PROC	EED ALONG M4 TO DURBAN, RIGHT INTO ARGYL	ONG JOHN ROSS HIGHWAY, INTO AND ALONG R66, INTO AND ALONG N2, JOIN M4 AT E ROAD, LEFT INTO UMGENI ROAD, RIGHT INTO LEOPOLD STREET, RIGHT INTO ERT STREET, UMGENI ROAD TO CRABBE STREET TAXI RANK.
12.28	KZPRERC27280	38 - DURBAN TO STANDERTON.	
	STREET), INTO I INTO LYELL STR MBEKI DRIVE, IN	N3, PASS MOOI RIVER OFF RAMP AND TURN RIG REET, LYELL STREET BECOMES N11, PASS NEW	COMES EPSOM ROAD, WHICH BECOMES INGUCE, RIGHT DAVID WEBSTER (LEOPOLD HT TO R103, PASS COLENSO, PASS ROOSBOM OFF RAMP AND TURN RIGHT TO N11, CASTLE, LEFT TO ADELADE TAMBO STREET, PASS VOLKSRUST, RIGHT TO GOVAN RIGHT TO VRY STREET, RIGHT TO BURGER STREET INTO BURGER STREET INTO
	RETURN ROUTE	£.	
	TAMBO STREET MENTIONED BE	, LEFT TO N11 OFF RAMP AND TURN LEFT TO R	ANI MASIYELA STREET, LEFT TO VRY STREET, LEFT TO R23, RIGHT TO ADELADE 03, PASS ROOSBOM AND COLENSO OFF RAMP AND LEFT TO N3, PASS ALL PLACES IOHANNES NKOSI (ALICE STREET), LEFT TO INGCUCE (ALBERT STREET), INTO
12.29	KZPRERC27282	83 - DURBAN TO WITBANK.	
	STREET), INTO I INTO LYELL STR	N3, PASS MOOI RIVER OFF RAMP AND TURN RIG REET, LYELL STREET BECOMING N11, PASS LAD	COMES EPSOM ROAD, WHICH BECOMES INGUCE, RIGHT DAVID WEBSTER (LEOPOLD HT TO R103, PASS COLENSO, PASS ROOSBOM OFF RAMP AND TURN RIGHT TO N11, /SMITH, PASS NEWCASTLE, PASS CHARLESTOWN, PASS VOLKSRUST, PASS GHT TO R542, RIGHT TO R544, RIGHT TO BEAUTY AVENUE, TO DUVAN TAXI RANK IN
	RETURN ROUTE	£.	
	AND LEFT TO R		T, LEFT TO R544, RIGHT TO M35, LEFT TO N17, RIGHT TO M35, INTO N11 OFF RAMP AND LEFT TO N3, LEFT TO OLD DUTCH ROAD, INTO JOHANNES NKOSI (ALICE ROAD, LEFT TO CRABBE STREET TAXI RANK.
12.30	KZPRERC27285	77 - DURBAN TO VEREENIGING	
	STREET), INTO I	N3, PASS PIETERMARITZBURG, PASS MOOI RIVE	COMES EPSOM ROAD, WHICH BECOMES INGUCE, RIGHT DAVID WEBSTER (LEOPOLD R, PASS HARRISMITH, PASS WARDEN, LEFT TO R54, LEFT TO R42, RIGHT TO ENIGING TAXI RANK (RS022) AND RETURN ON THE SAME ROUTE.
	RETURN ROUTE	<u>:</u>	
		EFT TO OLD DUTCH ROAD, INTO JOHANNES NKC	ERTZOG, RIGHT R54, TO N3, PASS ALL ABOVE MENTIONED PLACES THAT ARE ON THE SI (ALICE STREET), LEFT TO INGUCE (ALBERT STREET), INTO UMGENI ROAD, LEFT TO

		transport Department: Transport Province of KwaZulu-Natal		GAZETTE LGKZNG10-2023-JUN REGION: ALL				
1)	Application Nun	nber: APP0156898	2)	Gazette Number: LGKZNG10-2023-JUN				
3)	Applicant: FA D ID NO. 53061254 Association: DU		4)	Applicant Address: 273 UMNGENI ROAD 32 UMNGENI CENTRE KWAZULU-NATAL 4001				
5)	Existing Licence ID NO. NOT APP	Holder: NOT APPLICABLE	6)	Existing Licence Holder Address: NOT APPLICABLE				
7) 9)	Vehicle Type: M		8) 10)	<b>Operating Licence Number:</b> NOTAVAILABLE 1 X 15 (SEATED) + 0 (STANDING)				
11) 12.1	Region: DURBA	N CENTRAL 049758 - DURBAN TO JOHANNESBURG						
12.1			ET, JOHANNESBUR	G TO PARK CITY TAXI RANK NO. 2 DIRECT AND RETURN.				
	ALONG N3 BY P		2 WEST JOHANNES	IE, EPSOME ROAD, UMGENI ROAD, LEOPOLD STREET, INTO AND SBURG, INTO AND ALONG HARROW ROAD, ANDERSON STREET, KI RANK JOHANNESBURG AND RETURN.				
	RETURN TRIP.							
	AND ALONG M2 LEFT INTO ALBE	EAST, INTO AND ALONG N3 PASSING HARRISMIT RT STREET, UMGENI ROAD INTO CRABBE STREE	H, AND PIETERMA	T, ANDERSON STREET, INTO AND ALONG HARROW ROAD, INTO RITZBURG TO DURBAN, INTO OLD DUTCH ROAD, ALICE STREET, EET TAXI RANK.				
12.2	FROM CARTWR			OAD AND JOIN M4 PROCEED TO N2 AT BALLITO, PROCEED ALONG ROAD KRANSKOP TO KRANSKOP TAXI RANK AND RETURN.				
	ALONG M4 TO D		MGENI ROAD, RIG	I STANGER, INTO AND ALONG N2, JOIN M4 AT BALLITO, PROCEED HT INTO LEOPOLD STREET, RIGHT INTO WARWICK AVENUE, RIGHT IK.				
2.3	21004R21004R00 FROM APPROVE	21004R21004R00049746 - DURBAN TO MANGUZA FROM APPROVED TAXI RANKS IN DURBAN TO APPROVED TAXI RANKS IN MANGUZA DIRECT AND RETURN.						
	N2, INTO AND AI	FROM CARTWRIGHT FLATS TAXI RANK INTO UMGENI ROAD TURN INTO ARGYLE ROAD AND JOIN M4 PROCEED TO N2 AT BALLITO, INTO AND ALONG N2, INTO AND ALONG R38, INTO AND ALONG R38, INTO AND ALONG R38, INTO AND ALONG R38 BY PASSING JOZINI INTO AND ALONG R22 TO KWANGWANASE, INTO MAIN ROAD KWANGWANASE TO KWANGWANSE TAXI RANK AND RETURN.						
	RETURN							
	BALLITO, PROCE WARWICK AVEN	EED ALONG M4 TO DURBAN, RIGHT INTO ARGYLE UE, RIGHT INTO ALICE STREET, LEFT INTO ALBEI	STREET, LEFT IN	ND ALONG R38 PASSING JOZINI, INTO AND ALONG N2, JOIN M4 AT TO UMGENI ROAD, RIGHT INTO LEOPOLD STREET, RIGHT INTO RTWRIGHT FLATS TAXI RANK.				
12.4		21004R21004R00049751 - DURBAN TO PONGOLA APPROVED TAXI RANKS IN DURBAN TO APPROVED TAXI RANKS IN PONGOLA DIRECT AND RETURN.						
		GHT FLATS TAXI RANK, INTO UMGENI ROAD, INT NING INTO PONGOLA TAXI RANK AND RETURN.	O ARGYLE ROAD J	OIN M4 PROCEED TO N2 AT BALLITO, INTO AND ALONG N2 TO				
	RETURN							
	UMGENI ROAD,			ALONG M4 TO DURBAN, RIGHT INTO ARGYLE ROAD, LEFT INTO 3HT INTO ALICE STREET LEFT INTO ALBERT STREET, INTO				
12.5		1049757 - DURBAN TO FICKSBURG D TAXI RANK IN DURBAN TO APPROVED TAXI RA	NK IN FICKSBURG	DIRECT AND RETURN				
	HARRISMITH INT		FOURIESBERG, IN	GHT INTO AND ALONG LEOPOLD STREET INTO AND ALONG N3 TO ITO AND ALONG R26 TO FICKSBURG, INTO MC CABE STREET, INTO				
	RETURN TRIP.							
	FICKSBURG, INT			CABE STREET INTO AND ALONG R26, INTO AND ALONG R711 VIA BAN, INTO OLD DUTCH ROAD, ALICE STREET, LEFT INTO ALBERT				
	FROM FICKSBUI M13, JOIN N3 AT CARTWRIGHT FI		PINETOWN INTO A	RS ONLY): ND ALONG OLD MAIN ROAD RIGHT INTO CROMPTON STREET TO ITCH ROAD, ALICE STREET LEFT INTO ALBERT STREET TO				
12.6		)049761 - CHARTER SERVICE: INTS WITHIN THE PROVINCE OF KZN ONLY. NO P	ICKING UP OR SET	TING DOWN OF PASSENGERS EN ROUTE.				
12.7	21004R21007X10 FROM CRABBE	049753 - DURBAN TO HLABISA STREET TAXI RANK LEFT INTO OSBORNE STREET	, INTO FIRST AVE	NUE / STAMFORDHILL ROAD INTO ARGYLE ROAD JOIN M4 ND ALONG R618 TO TAXI RANK AT HLABISA AND RETURN.				
	FROM HLABISA							

		transport	GAZETTE
22		Department:	
		Transport	
10	ANNIE ANNIE	Province of KwaZulu-Nata	al REGION: ALL
12.8	21004R2100BF1	0049739 - DURBAN TO LADYSMITH/ EI	MNAMBITHI
			STREET INTO FIRST AVENUE, JOIN EPSOME ROAD, UMGENI ROAD INTO LEOPOLD STREET, JOIN AT COLENSO JOIN N11 INTO LADYSMITH AND TURN AT QUEEN STREET TO LADYSMITH TAXI RANK
	OLD DUTCH RO	AD, ALICE STREET, LEFT INTO ALBEP	INTO N11, INTO AND ALONG R103, JOIN N3 AT COLENSO, INTO AND ALONG N3 TO DURBAN, INTO XT STREET, UMGENI ROAD TO CRABBE STREET TAXI RANK.
12.9			VED TAXI RANK IN MANDINI DIRECT AND RETURN
	ALONG N2 UNT		UMGENI ROAD TURN INTO ARGYLE ROAD AND JOIN M4 PROCEED TO N2 AT BALLITO, INTO AND ARNALL TO R102, INTO AND ALONG R102 TO R258 INTO MANDINI, INTO AND ALONG MAIN ROAD FAXI RANK AND RETURN.
	RETURN TRIP.		
	ALONG R245, IN	ITO N2, JOIN M4 AT BALLITO, PROCEE	3 MAIN ROAD FROM AMATIKULU, INTO R258, INTO AND ALONG R102 VIA DARNALL INTO AND 2D ALONG M4 TO DURBAN, RIGHT INTO ARGYLE ROAD, LEFT INTO UMGENI ROAD, RIGHT INTO RIGHT INTO ALICE STREET, LEFT INTO ALBERT STREET TO CARTWRIGHT FLATS TAXI RANK.
12.10	21004R2100F51	0049737 - DURBAN TO NEWCASTLE	
	ALONG N3 AND		STREET, INTO FIRST AVENUE INTO EPSOME ROAD AND TURN INTO LEOPOLD STREET, INTO AND O AND ALONG R103, INTO AND ALONG N11 TO NEWCASTLE, TURN INTO ALLEN STREET, INTO /CASTLE TAXI RANK AND RETURN.
			STREET, INTO KIRKLAND STREET, INTO ALLEN STREET, INTO AND ALONG N11, INTO AND ALONG DURBAN, INTO OLD DUTCH ROAD, ALICE STREET
12.11			VED TAXI RANK IN STANGER DIRECT AND RE TURN
			UMGENI ROAD TURN INTO ARGYLE ROAD AND JOIN M4, INTO AND ALONG M4, INTO R214 VIA CHIEF ALBERT LUTHULI STREET INTO BALCOMBE ROAD TO KWA DUKUZA/STANGER TAXI RANK
	RETURN TRIP.		
	INTO R214 VIA U	JMHLALI , INTO AND ALONG M4 TO DU	NTO BALCOMBE ROAD, INTO CHIEF ALBERT LUTHULI STREET, JOIN THE R102 VIA SHAKASKRAAL, JRBAN, INTO ARGYLE ROAD, LEFT INTO UMGENI ROAD, RIGHT INTO LEOPOLD STREET, RIGHT LEFT INTO ALBERT STREET, INTO CARTWRIGHT FLATS TAXI RANK.
12.12		0049749 - DURBAN TO MKUZE ED TAXI RANK IN DURBAN TO APPRO	VED TAXI RANK IN MKUZE DIRECT AND RETURN.
			I ROAD TURN INTO ARGYLE ROAD AND JOIN M4 PROCEED TO N2 AT BALLITO, INTO AND ALONG NUE TO MKUZE TAXI RANK AND RETURN.
	RETURN		
	RIGHT INTO AR		) MAIN ROAD, INTO AND ALONG N2, JOIN M4 AT BALLITO, PROCEED ALONG M4 TO DURBAN, D, RIGHT INTO LEOPOLD STREET, RIGHT INTO WARWICK AVENUE, RIGHT INTO ALICE STREET, TAXI RANK.
12.13		0049743 - DURBAN TO MELMOTH ED TAXI RANKS IN DURBAN TO APPR	OVED TAXI RANK IN MELMOTH DIRECT AND RETURN.
			DRNE, INTO FIRST AVENUE / STAMFORDHILL ROAD INTO ARGYLE ROAD JOIN M4 PROCEED TO N2 ALONG R66 TO MELMOTH, INTO AND VICTORIA STREET TO MELMOTH TAXI RANK AND RETURN.
	RETURN		
	DURBAN, RIGH	INTO ARGYLE ROAD, LEFT INTO UM	, INTO AND ALONG R66, INTO AND ALONG N2, JOIN M4 AT BALLITO; PROCEED ALONG M4 TO GENI ROAD, RIGHT INTO LEOPOLD STREET, RIGHT IN TO WARWICK AVENUE, RIGHT INTO ALICE ROAD TO CRABBE STREET TAXI RANK.
12.14	21004R22071P1	0049740 - DURBAN TO GINGINDLOVU	
	FROM APPROV	ED TAXI RANK IN DURBAN TO APPRO	VED TAXI RANK IN GINGINDLOVU DIRECT AND RETURN
	ROAD JOIN M4	PROCEED TO N2 AT BALLITO, PROCE	(I RANK, INTO OSBORNE STREET, INTO FIRST AVENUE / STAMFORDHILL ROAD INTO ARGYLE ED ALONG THE N2 TO R258, INTO AND ALONG R258, INTO AND ALONG ROAD R102 TO MAIN REET TO GINGINDLOVU TAXI RANK AND RETURN.
	BALLITO, PROC	EED ALONG M4 TO DURBAN, RIGHT II	NK INTO MAIN STREET, INTO AND ALONG R102, INTO AND ALONG R258, INTO N2, JOIN M4 AT NTO ARGYLE ROAD, LEFT INTO UMGENI ROAD, RIGHT INTO LEOPOLD STREET, RIGHT INTO I INTO ALBERT STREET, INTO UMGENI ROAD TO CRABBE STREET TAXI RANK.

		transport		GAZETTE	
235		Department:			
R		Transport		LGKZNG10-2023-JUN	
	STATUTE SUIT	Province of KwaZulu-Natal		REGION: ALL	
12.15		)049747 - DURBAN TO MTUBATUBA ED TAXI RANK IN DURBAN TO APPROVED TAXI RAI	NK IN MTUBATUBA DIRECT AND RETU	RN	
	PROCEED TO N2	CRABBE STREET TAXI RANK, LEFT INTO OSBORNE 2 AT BALLITO, INTO AND ALONG N2 TO BHOBOZA AD, INTO AND ALONG JOHN ROSS ROAD, INTO ANI	ROAD (MTUBATUBA) INTO AND ALONG	G BHOBOZA ROAD, INTO AND ALONG	
	RETURN TRIP.				
	INTO AND ALON INTO UMGENI R	ITUBATUBA TAXI RANK, INTO AND ALONG NYATHI G BHOBOZA ROAD, INTO AND ALONG N2, JOIN M4 OAD, RIGHT INTO LEOPOLD STREET, RIGHT INTO TO CRABBE STREET TAXI RANK	AT BALLITO, PROCEED ALONG M4 TO	DURBAN, RIGHT INTO ARGYLE ROAD, LEFT	
12.16		049752 - DURBAN TO NONGOMA ED TAXI RANK IN DURBAN TO APPROVED TAXI RAI	NK IN NONGOMA .		
	FORWARD TRIP				
	M4 PROCEED TO	CRABBE STREET TAXI RANK LEFT INTO OSBORNE O N2 AT BALLITO, INTO AND ALONG N2 TO R66, IN VASSING ULUNDI TO NONGOMA TAXI RANK AND RI	TO AND ALONG R66 BY PASSING ESH		
	RETURN TRIP.				
	AND ALONG N2,	NONGOMA TAXI RANK, TURN INTO R66 BY PASSIN JOIN M4 AT BALLITO, PROCEED ALONG M4 TO DU INTO WARWICK AVENUE, RIGHT INTO ALICE STRE	IRBAN, RIGHT INTO ARGYLE ROAD, LE	EFT INTO UMGENI ROAD, RIGHT INTO LEOPOLD	
12.17	21004R2207BP10	0049733 - DURBAN TO DUNDEE			
	N3 AND PROCEE	STREET TAXI RANK, INTO OSBORNE STREET, INTO ED ALONG N3 TO R103 AT COLENSO, ALONG R103 ICTORIA STREET TAXI RANK IN DUNDEE AND RET	, JOIN N11 PROCEED TO R692 TO DU		
		N STREET TAXI RANK INTO AND ALONG R68, INTO . AND ALONG N3 TO DURBAN, OLD DUTCH ROAD, .			
12.18		0049745 - DURBAN TO BABANANGO ED TAXI RANK IN DURBAN TO APPROVED TAXI RAI	NK IN BABANANGO DIRECT AND RETU	JRN.	
		IGHT FLATS TAXI RANK INTO UMGENI ROAD TURN INTO AND ALONG R66, LEFT INTO AND ALONG R6			
	RETURN TRIP				
	INTO ARGYLE R	IGO TAXI RANK INTO AND ALONG R68, INTO AND A OAD, LEFT INTO UMGENI ROAD, RIGHT INTO LEOF TREET, TO CARTWRIGHT FLATS TAXI RANK.			
12.19		)049756 - DURBAN TO VRYHEID ED TAXI RANK IN DURBAN TO APPROVED TAXI RAI	NK IN VRYHEID DIRECT AND RETURN		
	BALLITO INTO A	CRABBE STREET TAXI RANK LEFT INTO OSBORNE ND ALONG N2, TO R66 VIA GINGINDLOVU INTO AN ET AND TURN AT BOCRET STREET TO VRYHEID T.	D ALONG R34 VIA MELMOTH AND COI		
	RETURN TRIP.				
	ALONG R66 VIA UMGENI ROAD,	/RYHEID TAXI RANK INTO BOCRET STREET, INTO : GINGINDLOVU, INTO AND ALONG N2, JOIN M4 AT I RIGHT INTO LEOPOLD STREET, RIGHT INTO WARV BE STREET TAXI RANK.	BALLITO, PROCEED ALONG M4 TO DU	RBAN, RIGHT INTO ARGYLE ROAD, LEFT INTO	
		URNEY RIP IS THE FORWARD TRIP IN REVERSE SAVE AND HE ROUTE SHALL BE AS CLOSE AS POSSIBLE TO "			
12.20	21004R2207TM1	0049736 - DURBAN TO HLUHLUWE			
	N2 AT BALLITO,	STREET TAXI RANK, INTO OSBORNE STREET, INTO INTO AND ALONG N2 TO R22 AT HLUHLUWE INTO			
	RIGHT INTO ARC	E TAXI RANK, INTO MAIN ROAD, INTO AND ALONG GYLE ROAD, LEFT INTO UMGENI ROAD, RIGHT INT ERT STREET, INTO UMGENI ROAD TO CRABBE STF	O LEOPOLD STREET, RIGHT INTO WA		
12.21	21004R2207W31	0049734 - DURBAN TO RICHARDS BAY			
	N2 AT BALLITO,	STREET TAXI RANK, INTO OSBORNE STREET, INT( INTO AND ALONG N2 TO R34, INTO AND ALONG R3 RDSBAY TAXI RANK AND RETURN.			
	ALONG N2, JOIN	SBAY TAXI RANK, INTO KRUGER RAND ROAD, INT I M4 AT BALLITO, PROCEED ALONG M4 TO DURBA INTO WARWICK AVENUE, RIGHT INTO ALICE STRE	N, RIGHT INTO ARGYLE ROAD, LEFT II	NTO UMGENI ROAD, RIGHT INTO LEOPOLD	

		transport	GAZETTE
2		Department:	
		Transport Province of KwaZulu-Natal	REGION: ALL
	SURF.		REGION ALL
12.22		0049741 - DURBAN TO EMPANGENI ED TAXI RANK IN DURBAN TO APPROVED TA	XI RANKS IN EMPANGENI DIRECT AND RETURN.
	N2 AT BALLITO,	STREET TAXI RANK, INTO OSBORNE STREET INTO AND ALONG N2 TO R66, INTO AND ALO OSS HIGHWAY TO EMPANGENI "A" TAXI RAN	, INTO FIRST AVENUE / STAMFORDHILL ROAD INTO ARGYLE ROAD JOIN M4 PROCEED TO NG R66 BY PASSING GINGINDLOVU, INTO ALONG R102 TO EMPANGENI, LEFT INTO AND { AND RETURN.
	RETURN		
	AND ALONG N2	, JOIN M4 AT BALLITO, PROCEED ALONG M4 1	OSS HIGHWAY, RIGHT INTO R102, INTO AND ALONG R66 BY PASSING GINGINDLOVU, INTO TO DURBAN, RIGHT INTO ARGYLE ROAD, LEFT INTO UMGENI ROAD, RIGHT INTO LEOPOLD STREET, LEFT INTO ALBERT STREET, INTO UMGENI ROAD TO CRABBE STREET TAXI
	N2 AT BALLITO,		, INTO FIRST AVENUE / STAMFORDHILL ROAD INTO ARGYLE ROAD JOIN M4 PROCEED TO NG R66 BY PASSING GINGINDLOVU INTO AND ALONG R102, INTO AND ALONG TANNER D RETURN.
	RETURN		
	N2, JOIN M4 AT INTO WARWICK	BALLITO, PROCEED ALONG M4 TO DURBAN, AVENUE, RIGHT INTO ALICE STREET, LEFT I	ROAD, INTO AND ALONG R102, INTO AND ALONG R66 BY PASSING GINGINDLOVU, INTO RIGHT INTO ARGYLE ROAD, INTO UMGENI ROAD, RIGHT INTO LEOPOLD STREET, RIGHT NTO ALBERT STREET, INTO UMGENI ROAD TO CRABBE STREET TAXI RANK.
12.23		0049760 - DURBAN TO WELKOM.	
	HARRISMITH, IN		.ONG UMGENI ROAD, RIGHT INTO AND ALONG LEOPOLD STREET INTO AND ALONG N3 TO AL, INTO AND ALONG R70 VIA VENTERSBERG, INTO AND ALONG R73 VIA VIRGINIA INTO D TO TAXI RANK IN WELKOM AND RETURN.
	RETURN TRIP.		
	AND ALONG R7		IHUSI ROAD, INTO AND ALONG POWER ROAD, INTO AND ALONG R73 VIA VIRGINIA, INTO IA SENEKAL AND BETHLEHEM, INTO HARRISMITH, INTO AND ALONG N3 TO DURBAN, INTO ET, INTO CARTWRIGHT FLATS TAXI RANK.
	ALTERNATIVEL	Y: VIA PINETOWN ON RETURN TRIPS TO DUR	BAN (DROP PASSENGERS ONLY).
			N INTO AND ALONG OLD MAIN ROAD RIGHT INTO CROMPTON STREET TO M13, JOIN N3 AT LD DUTCH ROAD, ALICE STREET TO CARTWRIGHT FLATS TAXI RANK.
	NB: RETURN JO THE RETURN TH	RIP IS THE FORWARD TRIP IN REVERSE SAVE	E AND EXCEPT WHERE ONE WAY STREETS IN CITY AREAS DO NOT ALLOW THIS WHER HAT OF THE FORWARD TRIP AND AS PRESCRIBED BY THE RELEVANT LOCAL AUTHORITY.
12.24		0049759 - DURBAN TO QWA QWA ED TAXI RANK IN DURBAN TO APPROVED TAX	XI RANK IN QWAQWA DIRECT AND RETURN
	HARRISMITH FF AND RETURN.	ROM HARRISMITH ALONG R712, INTO AND AL	ONG UMGENI ROAD, INTO AND ALONG LEOPOLD STREET, INTO AND ALONG N3 TO DNG R57 TO PHUTHADITJABA INTO AND ALONG MAMPOI STREET TO QWAQWA TAXI RANK
		YINTO AND ALONG N3 TO R74, INTO AND A T TO QWAQWA TAXI RANK AND RETURN.	LONG R74, TO R712, INTO AND ALONG R712, INTO AND ALONG R57 TO PHUTHADITJABA,
	RETURN TRIP.		
			20I STREET, INTO AND ALONG R57, INTO AND ALONG R712 TO HARRISMITH, INTO AND EET, LEFT INTO ALBERT STREET, INTO CARTWRIGHT FLATS TAXI RANK.
	ALTERNATIVEL	Y: VIA PINETOWN ON RETURN TRIPS TO DUR	BAN (DROP PASSENGERS ONLY).
	M13, JOIN N3 AT CARTWRIGHT F		TO PINETOWN INTO AND ALONG OLD MAIN ROAD RIGHT INTO CROMPTON STREET TO DURBAN INTO OLD DUTCH ROAD, ALICE STREET LEFT INTO ALBERT STREET TO
12.25	FROM CRABBE PROCEED TO N		, INTO FIRST AVENUE / STAMFORDHILL ROAD INTO ARGYLE ROAD AND JOIN M4 NTO AND ALONG R66 BY PASSING ESHOWE, INTO AND ALONG R34, RIGHT INTO AND O ULUNDI TAXI RANK AND RETURN.
	ESHOWE, INTO	AND ALONG N2, JOIN M4 AT BALLITO, PROCE STREET, RIGHT INTO WARWICK AVENUE, RIG	INTO AND ALONG R66, INTO AND ALONG R34, INTO AND ALONG R66 BY PASSING EED ALONG M4 TO DURBAN, RIGHT INTO ARGYLE ROAD, LEFT INTO UMGENI ROAD, RIGHT GHT INTO ALICE STREET, LEFT INTO ALBERT STREET, INTO UMGENI ROAD TO CRABBE
12.26	2206LS22071P1	0053699 - DURBAN TO GINGINDLOVU	
			XI RANK IN GINGINDLOVU DIRECT AND RETURN.
	PROCEED TO N		STREET, INTO FIRST AVENUE/STAMFORDHILL ROAD INTO ARGYLE ROAD JOIN M4 R258, INTO AND ALONG R258, INTO AND ALONG ROAD R102 TO MAIN STREET, JLOVU TAXI RANK AND RETURN.
	RETURN TRIP.		
	DURBAN, RIGHT		, INTO AND ALONG R258, INTO N2, JOIN M4 AT BALLITO; PROCEED ALONG M4 TO DAD, RIGHT INTO LEOPOLD STREET, RIGHT INTO WARWICK AVENUE, RIGHT INTO ALICE O CRABBE STREET TAXI RANK.

		transport Department:	GAZETTE LGKZNG10-2023-JUN
Q	Subsection of the second secon	Transport Province of KwaZulu-Natal	REGION: ALL
12.27		0049748 - DURBAN TO ESHOWE ED TAXI RANK IN DURBAN TO APPROVED TAXI RANK IN ESHOWE DIRECT AND RETI	URN.
	PROCEED TO N	STREET TAXI RANK, LEFT INTO OSBORNE STREET INTO FIRST AVENUE / STAMFOF 2 AT BALLITO, CONTINUE ALONG N2 TO R66, INTO AND ALONG R66, TO ESHOWE, II D TO ESHOWE TAXI RANK AND RETURN.	
	RETURN		
	BALLITO, PROCE	TAXI RANK INTO OSBORNE ROAD, INTO AND ALONG JOHN ROSS HIGHWAY, INTO. EED ALONG M4 TO DURBAN, RIGHT INTO ARGYLE ROAD, LEFT INTO UMGENI ROAD NUE, RIGHT INTO ALICE STREET, LEFT INTO ALBERT STREET, UMGENI ROAD TO CF	), RIGHT INTO LEOPOLD STREET, RIGHT INTO
12.28	KZPRERC272803	38 - DURBAN TO STANDERTON.	
	STREET), INTO N INTO LYELL STR MBEKI DRIVE, IN	E ROAD TAXI RANK, LEFT TO FIRST AVENUE, BECOMES EPSOM ROAD, WHICH BEC N3, PASS MOOI RIVER OFF RAMP AND TURN RIGHT TO R103, PASS COLENSO, PAS: REET, LYELL STREET BECOMES N11, PASS NEWCASTLE, LEFT TO ADELADE TAMBO VTO R23 PASS PERDEKOP, R23 BECOMES R546, RIGHT TO VRY STREET, RIGHT TO ET INTO BURGER STREET TAXI RANK.	S ROOSBOM OFF RAMP AND TURN RIGHT TO N11, STREET, PASS VOLKSRUST, RIGHT TO GOVAN
	RETURN ROUTE	Ε.	
	TAMBO STREET MENTIONED BEI	RTON TAXI RANK IN BURGER STREET, INTO MONANI MASIYELA STREET, LEFT TO V , LEFT TO N11 OFF RAMP AND TURN LEFT TO R103, PASS ROOSBOM AND COLENS FORE ON N3, LEFT TO OLD DUTCH ROAD, INTO JOHANNES NKOSI (ALICE STREET), , LEFT TO CRABBE STREET TAXI RANK.	O OFF RAMP AND LEFT TO N3, PASS ALL PLACES
12.29	KZPRERC272828	83 - DURBAN TO WITBANK.	
	STREET), INTO N INTO LYELL STR	E ROAD TAXI RANK, LEFT TO FIRST AVENUE, BECOMES EPSOM ROAD, WHICH BEC N3, PASS MOOI RIVER OFF RAMP AND TURN RIGHT TO R103, PASS COLENSO, PAS REET, LYELL STREET BECOMING N11, PASS LADYSMITH, PASS NEWCASTLE, PASS ASS ERMELO, PASS HENDRINA, LEFT TO R38, RIGHT TO R542, RIGHT TO R544, RIGI	S ROOSBOM OFF RAMP AND TURN RIGHT TO N11, CHARLESTOWN, PASS VOLKSRUST, PASS
	RETURN ROUTE	Ε.	
	AND LEFT TO R1	AXI RANK IN WITBANK, LEFT TO BEAUTY STREET, LEFT TO R544, RIGHT TO M35, LE 103, PASS ROOSBOM AND COLENSO OFF RAMP AND LEFT TO N3, LEFT TO OLD DU TO INGCUCE (ALBERT STREET), INTO UMNGENI ROAD, LEFT TO CRABBE STREET T	TCH ROAD, INTO JOHANNES NKOSI (ALICE
12.30	KZPRERC272857	77 - DURBAN TO VEREENIGING	
	STREET), INTO N	E ROAD TAXI RANK, LEFT TO FIRST AVENUE, BECOMES EPSOM ROAD, WHICH BEC N3, PASS PIETERMARITZBURG, PASS MOOI RIVER, PASS HARRISMITH, PASS WARD ZOG STREET, LEFT TO UNION STREET, TO VEREENIGING TAXI RANK (RS022) AND	DEN, LEFT TO R54, LEFT TO R42, RIGHT TO
	RETURN ROUTE	1	
		GING TAXI RANK (RS022), RIGHT TO GENERAL HERTZOG, RIGHT R54, TO N3, PASS EFT TO OLD DUTCH ROAD, INTO JOHANNES NKOSI (ALICE STREET), LEFT TO INGU IT TAXI RANK.	

	transport Department:		GAZETTE LGKZNG10-2023-JUN			
4	Transport Province of KwaZulu-Natal		REGION: ALL			
)	Application Number: APP0156902	2)	Gazette Number: LGKZNG10-2023-JUN			
3)	Applicant: FA DUBE ID NO. 5306125440087 Association: DURBAN LONG DISTANCE TAXI ASSOCIATION	4)	Applicant Address: 273 UMNGENI ROAD 32 UMNGENI CENTRE DURBAN 4001			
5)	Existing Licence Holder: NOT APPLICABLE ID NO. NOT APPLICABLE	6)	Existing Licence Holder Address: NOT APPLICABLE			
7)	Type of application: NEW OPERATING LICENCE	8)	Operating Licence Number: NOTAVAILABLE			
9) 14)	Vehicle Type: MINIBUS Region: DURBAN CENTRAL	10)	1 X 15 (SEATED) + 0 (STANDING)			
11) 12.1	21004R11008Z10049758 - DURBAN TO JOHANNESBURG					
	FROM APPROVED TAXI RANK IN DURBAN TO WANDERERS STREET, JO					
	ROUTE: FROM CRABBE STREET / OSBORNE STREET TAXI RANK INTO F ALONG N3 BY PASSING PIETERMARTIZBURG, HARRISMITH TO M2 WES' TROY STREET, PLAIN STREET, WANDERERS STREET, TO WANDERERS	T JOHANNES	SBURG, INTO AND ALONG HARROW ROAD, ANDERSON STREET,			
	RETURN TRIP.					
	ROUTE: FROM WANDERERS STREET TAXI RANK INTO PLAIN STREET, T AND ALONG M2 EAST, INTO AND ALONG N3 PASSING HARRISMITH, AND LEFT INTO ALBERT STREET, UMGENI ROAD INTO CRABBE STREET / OS	) PIETERMA	RITZBURG TO DURBAN, INTO OLD DUTCH ROAD, ALICE STREET,			
12.2	21004R21004R00049732 - DURBAN TO KRANSKOP FROM CARTWRIGHT FLATS TAXI RANK, INTO UMGENI ROAD TURN INTI N2 INTO AND ALONG R74 BY PASSING STANGER TO KRANSKOP, RIGHT	O ARGYLE R INTO MAIN	ROAD AND JOIN M4 PROCEED TO N2 AT BALLITO, PROCEED ALONG ROAD KRANSKOP TO KRANSKOP TAXI RANK AND RETURN.			
	FROM KRANSKOP TAXI RANK, INTO MAIN ROAD, INTO AND ALONG R74 ALONG M4 TO DURBAN, RIGHT INTO ARGYLE ROAD, LEFT INTO UMGEN INTO ALICE STREET, LEFT INTO ALBERT STREET TO CARTWRIGHT FLA	I ROAD, RIG	HT INTO LEOPOLD STREET, RIGHT INTO WARWICK AVENUE, RIGHT			
2.3	21004R21004R00049746 - DURBAN TO MANGUZA FROM APPROVED TAXI RANKS IN DURBAN TO APPROVED TAXI RANKS IN MANGUZA DIRECT AND RETURN.					
	FROM CARTWRIGHT FLATS TAXI RANK INTO UMGENI ROAD TURN INTO ARGYLE ROAD AND JOIN M4 PROCEED TO N2 AT BALLITO, INTO AND ALONG N2, INTO AND ALONG R38, INTO AND ALONG R38, INTO AND ALONG R38, INTO AND ALONG R38 BY PASSING JOZINI INTO AND ALONG R22 TO KWANGWANASE, INTO MAIN ROAD KWANGWANASE TO KWANGWANASE TAXI RANK AND RETURN.					
	RETURN					
	FROM KWANGWANASE TAXI RANK INTO MAIN ROAD, INTO AND ALONG BALLITO, PROCEED ALONG M4 TO DURBAN, RIGHT INTO ARGYLE STRE WARWICK AVENUE, RIGHT INTO ALICE STREET, LEFT INTO ALBERT STR	ET, LEFT IN	TO UMGENI ROAD, RIGHT INTO LEOPOLD STREET, RIGHT INTO			
	21004R21004R00049751 - DURBAN TO PONGOLA APPROVED TAXI RANKS IN DURBAN TO APPROVED TAXI RANKS IN PONGOLA DIRECT AND RETURN.					
12.4	APPROVED TAXI RANKS IN DURBAN TO APPROVED TAXI RANKS IN PON	IGOLA DIRE	CT AND RETURN.			
12.4	APPROVED TAXI RANKS IN DURBAN TO APPROVED TAXI RANKS IN PON FROM CARTWRIGHT FLATS TAXI RANK, INTO UMGENI ROAD, INTO ARG PONGOLA, TURNING INTO PONGOLA TAXI RANK AND RETURN.					
12.4	FROM CARTWRIGHT FLATS TAXI RANK, INTO UMGENI ROAD, INTO ARG					
	FROM CARTWRIGHT FLATS TAXI RANK, INTO UMGENI ROAD, INTO ARG PONGOLA, TURNING INTO PONGOLA TAXI RANK AND RETURN. RETURN FROM PONGOLA TAXI RANK, INTO AND ALONG N2, JOIN M4 AT BALLITO UMGENI ROAD, RIGHT INTO LEOPOLD STREET, RIGHT INTO WARWICK / CARTWRIGHT FLATS TAXI RANK.	YLE ROAD J	OIN M4 PROCEED TO N2 AT BALLITO, INTO AND ALONG N2 TO ALONG M4 TO DURBAN, RIGHT INTO ARGYLE ROAD, LEFT INTO			
	FROM CARTWRIGHT FLATS TAXI RANK, INTO UMGENI ROAD, INTO ARG PONGOLA, TURNING INTO PONGOLA TAXI RANK AND RETURN. RETURN FROM PONGOLA TAXI RANK, INTO AND ALONG N2, JOIN M4 AT BALLITO UMGENI ROAD, RIGHT INTO LEOPOLD STREET, RIGHT INTO WARWICK /	YLE ROAD J , PROCEED AVENUE, RIG	OIN M4 PROCEED TO N2 AT BALLITO, INTO AND ALONG N2 TO ALONG M4 TO DURBAN, RIGHT INTO ARGYLE ROAD, LEFT INTO GHT INTO ALICE STREET LEFT INTO ALBERT STREET, INTO			
	FROM CARTWRIGHT FLATS TAXI RANK, INTO UMGENI ROAD, INTO ARG PONGOLA, TURNING INTO PONGOLA TAXI RANK AND RETURN. RETURN FROM PONGOLA TAXI RANK, INTO AND ALONG N2, JOIN M4 AT BALLITO UMGENI ROAD, RIGHT INTO LEOPOLD STREET, RIGHT INTO WARWICK / CARTWRIGHT FLATS TAXI RANK. 21004R21004R00049757 - DURBAN TO FICKSBURG FROM APPROVED TAXI RANK IN DURBAN TO APPROVED TAXI RANK IN	YLE ROAD J , PROCEED AVENUE, RIG FICKSBURG ENI ROAD RI IESBERG, IN	OIN M4 PROCEED TO N2 AT BALLITO, INTO AND ALONG N2 TO ALONG M4 TO DURBAN, RIGHT INTO ARGYLE ROAD, LEFT INTO 3HT INTO ALICE STREET LEFT INTO ALBERT STREET, INTO 3DIRECT AND RETURN IGHT INTO AND ALONG LEOPOLD STREET INTO AND ALONG N3 TO			
	FROM CARTWRIGHT FLATS TAXI RANK, INTO UMGENI ROAD, INTO ARG PONGOLA, TURNING INTO PONGOLA TAXI RANK AND RETURN. RETURN FROM PONGOLA TAXI RANK, INTO AND ALONG N2, JOIN M4 AT BALLITO UMGENI ROAD, RIGHT INTO LEOPOLD STREET, RIGHT INTO WARWICK / CARTWRIGHT FLATS TAXI RANK. 21004R21004R00049757 - DURBAN TO FICKSBURG FROM APPROVED TAXI RANK IN DURBAN TO APPROVED TAXI RANK IN FORWARD TRIP ROUTE: FROM CARTWRIGHT FLATS TAXI RANK INTO AND ALONG R711 VIA FOUR HARRISMITH INTO AND ALONG R712, INTO AND ALONG R711 VIA FOUR	YLE ROAD J , PROCEED AVENUE, RIG FICKSBURG ENI ROAD RI IESBERG, IN	OIN M4 PROCEED TO N2 AT BALLITO, INTO AND ALONG N2 TO ALONG M4 TO DURBAN, RIGHT INTO ARGYLE ROAD, LEFT INTO 3HT INTO ALICE STREET LEFT INTO ALBERT STREET, INTO 3DIRECT AND RETURN IGHT INTO AND ALONG LEOPOLD STREET INTO AND ALONG N3 TO			
	FROM CARTWRIGHT FLATS TAXI RANK, INTO UMGENI ROAD, INTO ARG PONGOLA, TURNING INTO PONGOLA TAXI RANK AND RETURN. RETURN FROM PONGOLA TAXI RANK, INTO AND ALONG N2, JOIN M4 AT BALLITO UMGENI ROAD, RIGHT INTO LEOPOLD STREET, RIGHT INTO WARWICK / CARTWRIGHT FLATS TAXI RANK. 21004R21004R00049757 - DURBAN TO FICKSBURG FROM APPROVED TAXI RANK IN DURBAN TO APPROVED TAXI RANK IN FORWARD TRIP ROUTE: FROM CARTWRIGHT FLATS TAXI RANK INTO AND ALONG UMGE HARRISMITH INTO AND ALONG R712, INTO AND ALONG R711 VIA FOUR AND ALONG TOORN STREET TO TAXI RANK IN FICKSBURG AND RETUR	YLE ROAD J , PROCEED AVENUE, RIG FICKSBURG ENI ROAD RI IESBERG, IN N.	OIN M4 PROCEED TO N2 AT BALLITO, INTO AND ALONG N2 TO ALONG M4 TO DURBAN, RIGHT INTO ARGYLE ROAD, LEFT INTO GHT INTO ALICE STREET LEFT INTO ALBERT STREET, INTO DIRECT AND RETURN GHT INTO AND ALONG LEOPOLD STREET INTO AND ALONG N3 TO NTO AND ALONG R26 TO FICKSBURG, INTO MC CABE STREET, INTO CABE STREET INTO AND ALONG R26, INTO AND ALONG R711 VIA			
	FROM CARTWRIGHT FLATS TAXI RANK, INTO UMGENI ROAD, INTO ARG PONGOLA, TURNING INTO PONGOLA TAXI RANK AND RETURN. RETURN FROM PONGOLA TAXI RANK, INTO AND ALONG N2, JOIN M4 AT BALLITO UMGENI ROAD, RIGHT INTO LEOPOLD STREET, RIGHT INTO WARWICK / CARTWRIGHT FLATS TAXI RANK. 21004R21004R00049757 - DURBAN TO FICKSBURG FROM APPROVED TAXI RANK IN DURBAN TO APPROVED TAXI RANK IN FORWARD TRIP ROUTE: FROM CARTWRIGHT FLATS TAXI RANK INTO AND ALONG R711 VIA FOUR AND ALONG TOORN STREET TO TAXI RANK IN FICKSBURG AND RETUR RETURN TRIP. ROUTE: FROM FICKSBURG TAXI RANK INTO AND ALONG TOORN STREE FICKSBURG, INTO AND ALONG R712 TO HARRISMITH INTO AND ALONG	YLE ROAD J , PROCEED AVENUE, RIG FICKSBURG ENI ROAD RI IESBERG, IN N. ET, INTO MC N3 TO DURI PASSENGE DWN INTO A	OIN M4 PROCEED TO N2 AT BALLITO, INTO AND ALONG N2 TO ALONG M4 TO DURBAN, RIGHT INTO ARGYLE ROAD, LEFT INTO GHT INTO ALICE STREET LEFT INTO ALBERT STREET, INTO DIRECT AND RETURN GHT INTO AND ALONG LEOPOLD STREET INTO AND ALONG N3 TO ITO AND ALONG R26 TO FICKSBURG, INTO MC CABE STREET, INTO CABE STREET INTO AND ALONG R26, INTO AND ALONG R711 VIA BAN, INTO OLD DUTCH ROAD, ALICE STREET, LEFT INTO ALBERT ERS ONLY): ND ALONG OLD MAIN ROAD RIGHT INTO CROMPTON STREET TO			
12.5	FROM CARTWRIGHT FLATS TAXI RANK, INTO UMGENI ROAD, INTO ARG PONGOLA, TURNING INTO PONGOLA TAXI RANK AND RETURN. RETURN FROM PONGOLA TAXI RANK, INTO AND ALONG N2, JOIN M4 AT BALLITO UMGENI ROAD, RIGHT INTO LEOPOLD STREET, RIGHT INTO WARWICK / CARTWRIGHT FLATS TAXI RANK. 21004R21004R00049757 - DURBAN TO FICKSBURG FROM APPROVED TAXI RANK IN DURBAN TO APPROVED TAXI RANK IN FORWARD TRIP ROUTE: FROM CARTWRIGHT FLATS TAXI RANK INTO AND ALONG R711 VIA FOUR AND ALONG TOORN STREET TO TAXI RANK INTO AND ALONG R711 VIA FOUR AND ALONG FICKSBURG TAXI RANK INTO AND ALONG TOORN STREET FICKSBURG, INTO AND ALONG R712 TO HARRISMITH INTO AND ALONG STREET, INTO CARTWRIGHT FLATS TAXI RANK. ALTERNATIVELY: VIA PINETOWN ON RETURN TRIPS TO DURBAN (DROF FROM FICKSBURG TAXI RANKTO N3 INTO AND ALONG M13 TO PINETO M13, JOIN N3 AT PARADISE VALLEY INTO AND ALONG N3 TO DURBAN, I CARTWRIGHT FLATS TAXI RANK.	YLE ROAD J AVENUE, RIG FICKSBURG ENI ROAD RI IESBERG, IN N. ET, INTO MC N3 TO DURI PASSENGE DWN INTO A NTO OLD DL	OIN M4 PROCEED TO N2 AT BALLITO, INTO AND ALONG N2 TO ALONG M4 TO DURBAN, RIGHT INTO ARGYLE ROAD, LEFT INTO GHT INTO ALICE STREET LEFT INTO ALBERT STREET, INTO DIRECT AND RETURN GHT INTO AND ALONG LEOPOLD STREET INTO AND ALONG N3 TO NTO AND ALONG R26 TO FICKSBURG, INTO MC CABE STREET, INTO CABE STREET INTO AND ALONG R26, INTO AND ALONG R711 VIA BAN, INTO OLD DUTCH ROAD, ALICE STREET, LEFT INTO ALBERT ERS ONLY): IND ALONG OLD MAIN ROAD RIGHT INTO CROMPTON STREET TO JTCH ROAD, ALICE STREET LEFT INTO ALBERT STREET TO			
12.4 12.5 12.6	FROM CARTWRIGHT FLATS TAXI RANK, INTO UMGENI ROAD, INTO ARG PONGOLA, TURNING INTO PONGOLA TAXI RANK AND RETURN RETURN FROM PONGOLA TAXI RANK, INTO AND ALONG N2, JOIN M4 AT BALLITO UMGENI ROAD, RIGHT INTO LEOPOLD STREET, RIGHT INTO WARWICK, CARTWRIGHT FLATS TAXI RANK. 21004R21004R00049757 - DURBAN TO FICKSBURG FROM APPROVED TAXI RANK IN DURBAN TO APPROVED TAXI RANK IN FORWARD TRIP ROUTE: FROM CARTWRIGHT FLATS TAXI RANK INTO AND ALONG UMGE HARRISMITH INTO AND ALONG R712, INTO AND ALONG R711 VIA FOUR AND ALONG TOORN STREET TO TAXI RANK IN FICKSBURG AND RETUR RETURN TRIP. ROUTE: FROM FICKSBURG TAXI RANK INTO AND ALONG TOORN STREET FICKSBURG, INTO AND ALONG R712 TO HARRISMITH INTO AND ALONG STREET, INTO CARTWRIGHT FLATS TAXI RANK. ALTERNATIVELY: VIA PINETOWN ON RETURN TRIPS TO DURBAN (DROF FROM FICKSBURG TAXI RANKTO N3 INTO AND ALONG M3 TO PINETI M3, JOIN N3 AT PARADISE VALLEY INTO AND ALONG N3 TO DURBAN, I CARTWRIGHT FLATS TAXI RANK. 21004R21004R00049761 - CHARTER SERVICE:	YLE ROAD J , PROCEED AVENUE, RIG FICKSBURG ENI ROAD RI IESBERG, IN N. ET, INTO MC N3 TO DURI PASSENGE DWN INTO A NTO OLD DU G UP OR SET D FIRST AVE	OIN M4 PROCEED TO N2 AT BALLITO, INTO AND ALONG N2 TO ALONG M4 TO DURBAN, RIGHT INTO ARGYLE ROAD, LEFT INTO GHT INTO ALICE STREET LEFT INTO ALBERT STREET, INTO DIRECT AND RETURN GHT INTO AND ALONG LEOPOLD STREET INTO AND ALONG N3 TO ITO AND ALONG R26 TO FICKSBURG, INTO MC CABE STREET, INTO CABE STREET INTO AND ALONG R26, INTO AND ALONG R711 VIA BAN, INTO OLD DUTCH ROAD, ALICE STREET, LEFT INTO ALBERT ERS ONLY): ND ALONG OLD MAIN ROAD RIGHT INTO CROMPTON STREET TO JTCH ROAD, ALICE STREET LEFT INTO ALBERT STREET TO ITING DOWN OF PASSENGERS EN ROUTE. NUE / STAMFORDHILL ROAD INTO ARGYLE ROAD JOIN M4			

		transport	GAZE	TTF
22		Department:	LGKZNG10-	
		Transport		
	AUR AUR	Province of KwaZulu-Nata		-
12.8		0049739 - DURBAN TO LADYSMITH/ EN		
			STREET INTO FIRST AVENUE, JOIN EPSOME ROAD, UMGENI ROAD IN AT COLENSO JOIN N11 INTO LADYSMITH AND TURN AT QUEEN STREE	
			INTO N11, INTO AND ALONG R103, JOIN N3 AT COLENSO, INTO AND A RT STREET, UMGENI ROAD TO CRABBE STREET TAXI RANK.	ALONG N3 TO DURBAN, INTO
12.9			VED TAXI RANK IN MANDINI DIRECT AND RETURN	
	ALONG N2 UNTI		UMGENI ROAD TURN INTO ARGYLE ROAD AND JOIN M4 PROCEED TO ARNALL TO R102, INTO AND ALONG R102 TO R258 INTO MANDINI, INT FAXI RANK AND RETURN.	
	RETURN TRIP.			
	ALONG R245, IN	ITO N2, JOIN M4 AT BALLITO, PROCEE	S MAIN ROAD FROM AMATIKULU, INTO R258, INTO AND ALONG R102 V ED ALONG M4 TO DURBAN, RIGHT INTO ARGYLE ROAD, LEFT INTO UM RIGHT INTO ALICE STREET, LEFT INTO ALBERT STREET TO CARTWRI	IGENI ROAD, RIGHT INTO
12.10	21004R2100F51	0049737 - DURBAN TO NEWCASTLE		
	ALONG N3 AND		STREET, INTO FIRST AVENUE INTO EPSOME ROAD AND TURN INTO L O AND ALONG R103, INTO AND ALONG N11 TO NEWCASTLE, TURN IN /CASTLE TAXI RANK AND RETURN.	
			STREET, INTO KIRKLAND STREET, INTO ALLEN STREET, INTO AND A DURBAN, INTO OLD DUTCH ROAD, ALICE STREET	LONG N11, INTO AND ALONG
12.11			VED TAXI RANK IN STANGER DIRECT AND RE TURN	
			UMGENI ROAD TURN INTO ARGYLE ROAD AND JOIN M4, INTO AND A CHIEF ALBERT LUTHULI STREET INTO BALCOMBE ROAD TO KWA DUK	
	RETURN TRIP.			
	INTO R214 VIA U	JMHLALI , INTO AND ALONG M4 TO DU	NTO BALCOMBE ROAD, INTO CHIEF ALBERT LUTHULI STREET, JOIN T JRBAN, INTO ARGYLE ROAD, LEFT INTO UMGENI ROAD, RIGHT INTO L LEFT INTO ALBERT STREET, INTO CARTWRIGHT FLATS TAXI RANK.	
12.12		0049749 - DURBAN TO MKUZE ED TAXI RANK IN DURBAN TO APPRO'	VED TAXI RANK IN MKUZE DIRECT AND RETURN.	
			I ROAD TURN INTO ARGYLE ROAD AND JOIN M4 PROCEED TO N2 AT I ENUE TO MKUZE TAXI RANK AND RETURN.	BALLITO, INTO AND ALONG
	RETURN			
	RIGHT INTO AR		) MAIN ROAD, INTO AND ALONG N2, JOIN M4 AT BALLITO, PROCEED A D, RIGHT INTO LEOPOLD STREET, RIGHT INTO WARWICK AVENUE, R TAXI RANK.	
12.13		0049743 - DURBAN TO MELMOTH ED TAXI RANKS IN DURBAN TO APPRO	OVED TAXI RANK IN MELMOTH DIRECT AND RETURN.	
			DRNE, INTO FIRST AVENUE / STAMFORDHILL ROAD INTO ARGYLE ROA ALONG R66 TO MELMOTH, INTO AND VICTORIA STREET TO MELMOTI	
	RETURN			
	DURBAN, RIGHT	FINTO ARGYLE ROAD, LEFT INTO UM	, INTO AND ALONG R66, INTO AND ALONG N2, JOIN M4 AT BALLITO; P GENI ROAD, RIGHT INTO LEOPOLD STREET, RIGHT IN TO WARWICK A ROAD TO CRABBE STREET TAXI RANK.	
12.14	21004R22071P1	0049740 - DURBAN TO GINGINDLOVU		
	FROM APPROVI	ED TAXI RANK IN DURBAN TO APPRO	VED TAXI RANK IN GINGINDLOVU DIRECT AND RETURN	
	ROAD JOIN M4 I	PROCEED TO N2 AT BALLITO, PROCEI	(I RANK, INTO OSBORNE STREET, INTO FIRST AVENUE / STAMFORDH ED ALONG THE N2 TO R258, INTO AND ALONG R258, INTO AND ALON REET TO GINGINDLOVU TAXI RANK AND RETURN.	
	BALLITO, PROC	EED ALONG M4 TO DURBAN, RIGHT IN	NK INTO MAIN STREET, INTO AND ALONG R102, INTO AND ALONG R25 NTO ARGYLE ROAD, LEFT INTO UMGENI ROAD, RIGHT INTO LEOPOLE T INTO ALBERT STREET, INTO UMGENI ROAD TO CRABBE STREET TA	D STREET, RIGHT INTO

## CONTINUES ON PAGE 386 OF BOOK 4

Printed by and obtainable from the Government Printer, Bosman Street, Private Bag X85, Pretoria, 0001. Contact Centre Tel: 012-748 6200. eMail: info.egazette@gpw.gov.za Publications: Tel: (012) 748 6053, 748 6061, 748 6065

This gazette is also available free online at www.gpwonline.co.za



KwaZulu-Natal Province KwaZulu-Natal Provinsie

Isifundazwe saKwaZulu-Natali

## Provincial Gazette • Provinsiale Koerant • Igazethi Yesifundazwe

(Registered at the post office as a newspaper) • (As 'n nuusblad by die poskantoor geregistreer) (Irejistiwee njengephephandaba eposihhovisi)

Vol: 17

PIETERMARITZBURG 6 JULY 2023 6 JULIE 2023

No: 2569

struggle

Prevention is the cure

N.B. The Government Printing Works will not be held responsible for the quality of "Hard Copies" or "Electronic Files" submitted for publication purposes



DEPARTMENT OF HEALTH

		<b>transport</b> Department: Transport <b>Province of KwaZulu-Nata</b>		GAZETTE LGKZNG10-2023-JUN REGION: ALL
12.15			TAXI RANK IN MTUBATUBA DIRECT AND RET	URN
	PROCEED TO N	2 AT BALLITO, INTO AND ALONG N2 TO BE	SBORNE STREET INTO FIRST AVENUE / STAM HOBOZA ROAD (MTUBATUBA) INTO AND ALON INTO AND ALONG NYATHI ROAD TO MTUBATU	
	RETURN TRIP.			
	INTO AND ALON INTO UMGENI R	G BHOBOZA ROAD, INTO AND ALONG N2.		SS ROAD, INTO AND ALONG RIVERVIEW ROAD, O DURBAN, RIGHT INTO ARGYLE ROAD, LEFT CE STREET, LEFT INTO ALBERT STREET,
12.16		049752 - DURBAN TO NONGOMA ED TAXI RANK IN DURBAN TO APPROVED	TAXI RANK IN NONGOMA .	
	FORWARD TRIP			
	M4 PROCEED TO		R66, INTO AND ALONG R66 BY PASSING ESH	WFORDHILL ROAD INTO ARGYLE ROAD AND JOIN HOWE, INTO AND ALONG R34, TURN TO R66 TO
	RETURN TRIP.			
	AND ALONG N2,	JOIN M4 AT BALLITO, PROCEED ALONG	14 TO DURBAN, RIGHT INTO ARGYLE ROAD, L	TO AND ALONG R66 BY PASSING ESHOWE, INTO LEFT INTO UMGENI ROAD, RIGHT INTO LEOPOLD IGENI ROAD, TO CRABBE STREET TAXI RANK.
12.17		0049733 - DURBAN TO DUNDEE		
	N3 AND PROCEE		NG R103, JOIN N11 PROCEED TO R692 TO DU	D, UMGENI ROAD INTO LEOPOLD STREET JOIN UNDEE INTO AND ALONG R68, INTO DUNDEE
			58, INTO AND ALONG R692, INTO AND ALONG H ROAD, ALICE STREET, LEFT INTO ALBERT S	
12.18		0049745 - DURBAN TO BABANANGO ED TAXI RANK IN DURBAN TO APPROVED	TAXI RANK IN BABANANGO DIRECT AND RET	URN.
			AD TURN INTO ARGYLE ROAD AND JOIN M4 P LONG R68 TO TAXI RANK AT BABANANGO ANI	PROCEED TO N2 AT BALLITO, INTO AND ALONG D RETURN.
	RETURN TRIP			
	INTO ARGYLE R INTO ALBERT ST	OAD, LEFT INTO UMGENI ROAD, RIGHT IN TREET, TO CARTWRIGHT FLATS TAXI RAM	ITO LEOPOLD STREET, RIGHT INTO WARWICH	LLITO; PROCEED ALONG M4 TO DURBAN, RIGHT K AVENUE, RIGHT INTO ALICE STREET, LEFT
12.19			TAXI RANK IN VRYHEID DIRECT AND RETURN	N
	BALLITO INTO A		INTO AND ALONG R34 VIA MELMOTH AND CO	IFORDHILL ROAD JOIN M4 PROCEED TO N2 AT DNTINUE TO VRYHEID EAST ON R34 JOIN
	RETURN TRIP.			
	ALONG R66 VIA UMGENI ROAD,	GINGINDLOVU, INTO AND ALONG N2, JOI		INTO AND ALONG R34 VIA MELMOTH, INTO AND URBAN, RIGHT INTO ARGYLE ROAD, LEFT INTO REET, LEFT INTO ALBERT STREET, UMGENI
		RIP IS THE FORWARD TRIP IN REVERSE S	AVE AND EXCEPT WHERE ONE WAY STREET IBLE TO THAT OF THE FORWARD TRIP AND A	
12.20	21004R2207TM1	0049736 - DURBAN TO HLUHLUWE		
	N2 AT BALLITO,		EET, INTO FIRST AVENUE / STAMFORDHILL R WE INTO MAIN ROAD HLULUWE, INTO HLULUV	OAD INTO ARGYLE ROAD JOIN M4 PROCEED TO WE TAXI RANK AND RETURN.
	RIGHT INTO ARC		IGHT INTO LEOPOLD STREET, RIGHT INTO WA	AT BALLITO; PROCEED ALONG M4 TO DURBAN, ARWICK AVENUE, RIGHT INTO ALICE STREET,
12.21	21004R2207W31	0049734 - DURBAN TO RICHARDS BAY		
	N2 AT BALLITO,			OAD INTO ARGYLE ROAD JOIN M4 PROCEED TO D ALONG BULLION ROAD, INTO KRUGER RAND
	ALONG N2, JOIN	I M4 AT BALLITO, PROCEED ALONG M4 TO	OAD, INTO AND ALONG BULLION ROAD, ALON D DURBAN, RIGHT INTO ARGYLE ROAD, LEFT ICE STREET, LEFT INTO ALBERT STREET, INT	

		transport	GAZETTE	
2		Department:		
		Transport	REGION: ALL	
	AND AND	Province of KwaZulu-Natal	REGION. ALL	
12.22		0049741 - DURBAN TO EMPANGENI ED TAXI RANK IN DURBAN TO APPROVEI	D TAXI RANKS IN EMPANGENI DIRECT AND RETURN.	
	N2 AT BALLITO,		REET, INTO FIRST AVENUE / STAMFORDHILL ROAD INTO ARGYLE ROAD JOIN M4 PROCEED TO ALONG R66 BY PASSING GINGINDLOVU, INTO ALONG R102 TO EMPANGENI, LEFT INTO AND RANK AND RETURN.	
	RETURN			
	AND ALONG N2	, JOIN M4 AT BALLITO, PROCEED ALONG	HN ROSS HIGHWAY, RIGHT INTO R102, INTO AND ALONG R66 BY PASSING GINGINDLOVU, INTO M4 TO DURBAN, RIGHT INTO ARGYLE ROAD, LEFT INTO UMGENI ROAD, RIGHT INTO LEOPOLI LICE STREET, LEFT INTO ALBERT STREET, INTO UMGENI ROAD TO CRABBE STREET TAXI	
	N2 AT BALLITO,		REET, INTO FIRST AVENUE / STAMFORDHILL ROAD INTO ARGYLE ROAD JOIN M4 PROCEED T( ALONG R66 BY PASSING GINGINDLOVU INTO AND ALONG R102, INTO AND ALONG TANNER IL AND RETURN.	
	RETURN			
	N2, JOIN M4 AT INTO WARWICK	BALLITO, PROCEED ALONG M4 TO DURE AVENUE, RIGHT INTO ALICE STREET, LE	NNER ROAD, INTO AND ALONG R102, INTO AND ALONG R66 BY PASSING GINGINDLOVU, INTO 3AN, RIGHT INTO ARGYLE ROAD, INTO UMGENI ROAD, RIGHT INTO LEOPOLD STREET, RIGHT EFT INTO ALBERT STREET, INTO UMGENI ROAD TO CRABBE STREET TAXI RANK.	
12.23		10049760 - DURBAN TO WELKOM.		
	HARRISMITH, IN	TO AND ALONG N5 VIA BETHLEHEM, SE	ID ALONG UMGENI ROAD, RIGHT INTO AND ALONG LEOPOLD STREET INTO AND ALONG N3 TO NEKAL, INTO AND ALONG R70 VIA VENTERSBERG, INTO AND ALONG R73 VIA VIRGINIA INTO ROAD TO TAXI RANK IN WELKOM AND RETURN.	
	RETURN TRIP.			
	AND ALONG R7	0 VIA VENTERSBERG, INTO AND ALONG	/ MOTHUSI ROAD, INTO AND ALONG POWER ROAD, INTO AND ALONG R73 VIA VIRGINIA, INTO N5 VIA SENEKAL AND BETHLEHEM, INTO HARRISMITH, INTO AND ALONG N3 TO DURBAN, INT( STREET, INTO CARTWRIGHT FLATS TAXI RANK.	
	ALTERNATIVEL	Y: VIA PINETOWN ON RETURN TRIPS TO	DURBAN (DROP PASSENGERS ONLY).	
	FROM WELKOMTO N3 INTO AND ALONG M13 TO PINETOWN INTO AND ALONG OLD MAIN ROAD RIGHT INTO CROMPTON STREET TO M13, JO PARADISE VALLEY INTO AND ALONG N3 TO DURBAN INTO OLD DUTCH ROAD, ALICE STREET TO CARTWRIGHT FLATS TAXI RANK.			
	NO PASSENGERS TO BE PICKED UP IN PINETOWN. NB: RETURN JOURNEY			
	THE RETURN TH	RIP IS THE FORWARD TRIP IN REVERSE	SAVE AND EXCEPT WHERE ONE WAY STREETS IN CITY AREAS DO NOT ALLOW THIS WHER TO THAT OF THE FORWARD TRIP AND AS PRESCRIBED BY THE RELEVANT LOCAL AUTHORIT'	
12.24			D TAXI RANK IN QWAQWA DIRECT AND RETURN	
			ID ALONG UMGENI ROAD, INTO AND ALONG LEOPOLD STREET, INTO AND ALONG N3 TO D ALONG R57 TO PHUTHADITJABA INTO AND ALONG MAMPOI STREET TO QWAQWA TAXI RAN	
		YINTO AND ALONG N3 TO R74, INTO A T TO QWAQWA TAXI RANK AND RETURN	ND ALONG R74, TO R712, INTO AND ALONG R712, INTO AND ALONG R57 TO PHUTHADITJABA, N.	
	RETURN TRIP.			
	ALONG N3 TO D	OURBAN, INTO OLD DUTCH ROAD, ALICE	MAMPOI STREET, INTO AND ALONG R57, INTO AND ALONG R712 TO HARRISMITH, INTO AND STREET, LEFT INTO ALBERT STREET, INTO CARTWRIGHT FLATS TAXI RANK.	
		Y: VIA PINETOWN ON RETURN TRIPS TO		
	M13, JOIN N3 AT CARTWRIGHT F		M13 TO PINETOWN INTO AND ALONG OLD MAIN ROAD RIGHT INTO CROMPTON STREET TO 3 TO DURBAN INTO OLD DUTCH ROAD, ALICE STREET LEFT INTO ALBERT STREET TO	
12.25	2206LS2206YW1	10049731 - DURBAN TO MAHLABATHINI		
	PROCEED TO N	2 AT BALLITO, INTO AND ALONG N2 TO F	REET, INTO FIRST AVENUE / STAMFORDHILL ROAD INTO ARGYLE ROAD AND JOIN M4 866, INTO AND ALONG R66 BY PASSING ESHOWE, INTO AND ALONG R34, RIGHT INTO AND EET TO ULUNDI TAXI RANK AND RETURN.	
	ESHOWE, INTO INTO LEOPOLD STREET TAXI R	AND ALONG N2, JOIN M4 AT BALLITO, PF STREET, RIGHT INTO WARWICK AVENUE ANK.	EET, INTO AND ALONG R66, INTO AND ALONG R34, INTO AND ALONG R66 BY PASSING ROCEED ALONG M4 TO DURBAN, RIGHT INTO ARGYLE ROAD, LEFT INTO UMGENI ROAD, RIGH E, RIGHT INTO ALICE STREET, LEFT INTO ALBERT STREET, INTO UMGENI ROAD TO CRABBE	
12.26		0053699 - DURBAN TO GINGINDLOVU		
	PROCEED TO N		)RNE STREET, INTO FIRST AVENUE/STAMFORDHILL ROAD INTO ARGYLE ROAD JOIN M4 2 TO R258, INTO AND ALONG R258, INTO AND ALONG ROAD R102 TO MAIN STREET, IGINDLOVU TAXI RANK AND RETURN.	
	RETURN TRIP.			
	DURBAN, RIGHT		REET, INTO AND ALONG R258, INTO N2, JOIN M4 AT BALLITO; PROCEED ALONG M4 TO NI ROAD, RIGHT INTO LEOPOLD STREET, RIGHT INTO WARWICK AVENUE, RIGHT INTO ALICE AD TO CRABBE STREET TAXI RANK.	

		transport		GAZETTE	
22		Department:		LGKZNG10-2023-JUN	
		Transport			
	And	Province of KwaZulu-Nata	l	REGION: ALL	
12.27		)049748 - DURBAN TO ESHOWE ED TAXI RANK IN DURBAN TO APPROV	ED TAXI RANK IN ESHOWE DIRECT AND RETUR	:N.	
	FROM CRABBE STREET TAXI RANK, LEFT INTO OSBORNE STREET INTO FIRST AVENUE / STAMFORDHILL ROAD INTO ARGYLE ROAD JOIN M4 PROCEED TO N2 AT BALLITO, CONTINUE ALONG N2 TO R66, INTO AND ALONG R66, TO ESHOWE, INTO AND ALONG JOHN ROSS HIGHWAY, INTO OSBORNE ROAD TO ESHOWE TAXI RANK AND RETURN.				
	RETURN				
	BALLITO, PROCI	EED ALONG M4 TO DURBAN, RIGHT IN	O AND ALONG JOHN ROSS HIGHWAY, INTO AN TO ARGYLE ROAD, LEFT INTO UMGENI ROAD, F INTO ALBERT STREET, UMGENI ROAD TO CRAE		
12.28	KZPRERC27280	38 - DURBAN TO STANDERTON.			
	FROM OSBORNE ROAD TAXI RANK, LEFT TO FIRST AVENUE, BECOMES EPSOM ROAD, WHICH BECOMES INGUCE, RIGHT DAVID WEBSTER (LEOPOLD STREET), INTO N3, PASS MOOI RIVER OFF RAMP AND TURN RIGHT TO R103, PASS COLENSO, PASS ROOSBOM OFF RAMP AND TURN RIGHT TO N11, INTO LYELL STREET, LYELL STREET BECOMES N11, PASS NEWCASTLE, LEFT TO ADELADE TAMBO STREET, PASS VOLKSRUST, RIGHT TO GOVAN MBEKI DRIVE, INTO R23 PASS PERDEKOP, R23 BECOMES R546, RIGHT TO VRY STREET, RIGHT TO BURGER STREET INTO BURGER STREET INTO BURGER STREET INTO BURGER STREET TAXI RANK.				
	RETURN ROUTE.				
	FROM STANDERTON TAXI RANK IN BURGER STREET, INTO MONANI MASIYELA STREET, LEFT TO VRY STREET, LEFT TO R23, RIGHT TO ADELADE TAMBO STREET, LEFT TO N11 OFF RAMP AND TURN LEFT TO R103, PASS ROOSBOM AND COLENSO OFF RAMP AND LEFT TO N3, PASS ALL PLACES MENTIONED BEFORE ON N3, LEFT TO OLD DUTCH ROAD, INTO JOHANNES NKOSI (ALICE STREET), LEFT TO INGCUCE (ALBERT STREET), INTO UMNGENI ROAD, LEFT TO CRABBE STREET TAXI RANK.				
12.29	KZPRERC27282	83 - DURBAN TO WITBANK.			
	FROM OSBORNE ROAD TAXI RANK, LEFT TO FIRST AVENUE, BECOMES EPSOM ROAD, WHICH BECOMES INGUCE, RIGHT DAVID WEBSTER (LEOPOLD STREET), INTO N3, PASS MOOI RIVER OFF RAMP AND TURN RIGHT TO R103, PASS COLENSO, PASS ROOSBOM OFF RAMP AND TURN RIGHT TO N11, INTO LYELL STREET, LYELL STREET BECOMING N11, PASS LADYSMITH, PASS NEWCASTLE, PASS CHARLESTOWN, PASS VOLKSRUST, PASS AMERSFORT, PASS ERMELO, PASS HENDRINA, LEFT TO R38, RIGHT TO R542, RIGHT TO R544, RIGHT TO BEAUTY AVENUE, TO DUVAN TAXI RANK IN WITBANK.				
	RETURN ROUTE				
	AND LEFT TO R	103, PASS ROOSBOM AND COLENSO C	TY STREET, LEFT TO R544, RIGHT TO M35, LEFT DFF RAMP AND LEFT TO N3, LEFT TO OLD DUTC UMNGENI ROAD, LEFT TO CRABBE STREET TAX	H ROAD, INTO JOHANNES NKOSI (ALICE	
12.30	KZPRERC27285	77 - DURBAN TO VEREENIGING			
	STREET), INTO I	N3, PASS PIETERMARITZBURG, PASS N	'ENUE, BECOMES EPSOM ROAD, WHICH BECOM MOOI RIVER, PASS HARRISMITH, PASS WARDEN F, TO VEREENIGING TAXI RANK (RS022) AND RE		
	RETURN ROUTE	1			
		EFT TO OLD DUTCH ROAD, INTO JOHA		L ABOVE MENTIONED PLACES THAT ARE ON THE (ALBERT STREET), INTO UMGENI ROAD, LEFT TO	

		transport Department: Transport Province of KwaZulu-Natal		GAZETTE LGKZNG10-2023-JUN REGION: ALL		
1)	Application Nun	nber: APP0156918	2)	Gazette Number: LGKZNG10-2023-JUN		
3)	Applicant: VW Z ID NO. 78042454 Association: DU		4)	Applicant Address: 32 UMNGENI ROAD 273 UMNGENI CENTRE DURBAN 4001		
5)	Existing Licence ID NO. NOT APF	e Holder: NOT APPLICABLE PLICABLE	6)	Existing Licence Holder Address: NOT APPLICABLE		
7) 9) 11)	Type of applicat Vehicle Type: M Region: DURBA		8) 10)	<b>Operating Licence Number:</b> NOTAVAILABLE 1 X 15 (SEATED) + 0 (STANDING)		
12.1	21004R11008Z10	0049758 - DURBAN TO JOHANNESBURG		RG TO PARK CITY TAXI RANK NO. 2 DIRECT AND RETURN.		
	ROUTE: FROM C ALONG N3 BY P TROY STREET, I RETURN TRIP.	RABBE STREET / OSBORNE STREET TAXI RANK INT ASSING PIETERMARTIZBURG, HARRISMITH TO M2 W PLAIN STREET, WANDERERS STREET, TO WANDERE	O FIRST AVENU IEST JOHANNES ERS STREET TA	JE, EPSOME ROAD, UMGENI ROAD, LEOPOLD STREET, INTO AND SBURG, INTO AND ALONG HARROW ROAD, ANDERSON STREET, XI RANK JOHANNESBURG AND RETURN.		
	AND ALONG M2 LEFT INTO ALBE	EAST, INTO AND ALONG N3 PASSING HARRISMITH, / RT STREET, UMGENI ROAD INTO CRABBE STREET /	AND PIETERMA	T, ANDERSON STREET, INTO AND ALONG HARROW ROAD, INTO RITZBURG TO DURBAN, INTO OLD DUTCH ROAD, ALICE STREET, EET TAXI RANK.		
12.2	FROM CARTWR			OAD AND JOIN M4 PROCEED TO N2 AT BALLITO, PROCEED ALONG ROAD KRANSKOP TO KRANSKOP TAXI RANK AND RETURN.		
	ALONG M4 TO D		GENI ROAD, RIG	S STANGER, INTO AND ALONG N2, JOIN M4 AT BALLITO, PROCEED HT INTO LEOPOLD STREET, RIGHT INTO WARWICK AVENUE, RIGH IK.		
12.3	FROM APPROVE	1004R21004R00049746 - DURBAN TO MANGUZA ROM APPROVED TAXI RANKS IN DURBAN TO APPROVED TAXI RANKS IN MANGUZA DIRECT AND RETURN.				
	FROM CARTWRIGHT FLATS TAXI RANK INTO UMGENI ROAD TURN INTO ARGYLE ROAD AND JOIN M4 PROCEED TO N2 AT BALLITO, INTO AND ALONG N2, INTO AND ALONG R38, INTO AND ALONG R38 BY PASSING JOZINI INTO AND ALONG R22 TO KWANGWANASE, INTO MAIN ROAD KWANGWANASE TO KWANGWANASE TAXI RANK AND RETURN.					
	RETURN					
	BALLITO, PROCI	/ANASE TAXI RANK INTO MAIN ROAD, INTO AND ALO EED ALONG M4 TO DURBAN, RIGHT INTO ARGYLE S IUE, RIGHT INTO ALICE STREET, LEFT INTO ALBERT	TREET, LEFT IN	ND ALONG R38 PASSING JOZINI, INTO AND ALONG N2, JOIN M4 AT TO UMGENI ROAD, RIGHT INTO LEOPOLD STREET, RIGHT INTO RTWRIGHT FLATS TAXI RANK.		
12.4	21004R21004R00 APPROVED TAX	)049751 - DURBAN TO PONGOLA I RANKS IN DURBAN TO APPROVED TAXI RANKS IN I	PONGOLA DIRE	CT AND RETURN.		
		IGHT FLATS TAXI RANK, INTO UMGENI ROAD, INTO A NING INTO PONGOLA TAXI RANK AND RETURN.	RGYLE ROAD J	OIN M4 PROCEED TO N2 AT BALLITO, INTO AND ALONG N2 TO		
	RETURN					
	UMGENI ROAD,			ALONG M4 TO DURBAN, RIGHT INTO ARGYLE ROAD, LEFT INTO GHT INTO ALICE STREET LEFT INTO ALBERT STREET, INTO		
12.5		0049757 - DURBAN TO FICKSBURG ED TAXI RANK IN DURBAN TO APPROVED TAXI RANK	IN FICKSBURG	DIRECT AND RETURN		
	HARRISMITH IN		OURIESBERG, IN	GHT INTO AND ALONG LEOPOLD STREET INTO AND ALONG N3 TO ITO AND ALONG R26 TO FICKSBURG, INTO MC CABE STREET, INTO		
	RETURN TRIP.					
	FICKSBURG, INT			CABE STREET INTO AND ALONG R26, INTO AND ALONG R711 VIA 3AN, INTO OLD DUTCH ROAD, ALICE STREET, LEFT INTO ALBERT		
	FROM FICKSBUI M13, JOIN N3 AT CARTWRIGHT F		ETOWN INTO A	ERS ONLY): ND ALONG OLD MAIN ROAD RIGHT INTO CROMPTON STREET TO JTCH ROAD, ALICE STREET LEFT INTO ALBERT STREET TO		
12.6		0049761 - CHARTER SERVICE: NNTS WITHIN THE PROVINCE OF KZN ONLY. NO PICH	KING UP OR SET	ITING DOWN OF PASSENGERS EN ROUTE.		
2.7	21004R21007X10 FROM CRABBE	)049753 - DURBAN TO HLABISA STREET TAXI RANK LEFT INTO OSBORNE STREET, II	NTO FIRST AVE	NUE / STAMFORDHILL ROAD INTO ARGYLE ROAD JOIN M4 AND ALONG R618 TO TAXI RANK AT HLABISA AND RETURN.		
	ROAD, LEFT INT	TAXI RANK INTO AND ALONG R618, INTO AND ALONI O UMGENI ROAD, RIGHT INTO LEOPOLD STREET, RI VI ROAD TO CRABBE STREET TAXI RANK.	G N2, JOIN M4 A IGHT INTO WAR	T BALLITO, PROCEED ALONG M4 TO DURBAN, RIGHT INTO ARGYLE WICK AVENUE, RIGHT INTO ALICE STREET, LEFT INTO ALBERT		

		transport		GAZETTE	
2		Department:	_		
		Transport			
	Staticure Static	Province of KwaZulu-Na	atal	REGION: ALL	
12.8	21004R2100BF1	0049739 - DURBAN TO LADYSMITH	( EMNAMBITHI		
			IE STREET INTO FIRST AVENUE, JOIN EPSOME ROA 13 AT COLENSO JOIN N11 INTO LADYSMITH AND TUI		
	OLD DUTCH RO	AD, ALICE STREET, LEFT INTO ALB	ET, INTO N11, INTO AND ALONG R103, JOIN N3 AT CO ERT STREET, UMGENI ROAD TO CRABBE STREET T		
12.9			ROVED TAXI RANK IN MANDINI DIRECT AND RETURN	N	
	ALONG N2 UNTI		TO UMGENI ROAD TURN INTO ARGYLE ROAD AND J DARNALL TO R102, INTO AND ALONG R102 TO R25 NI TAXI RANK AND RETURN.		
	RETURN TRIP.				
	ALONG R245, IN	TO N2, JOIN M4 AT BALLITO, PROC	NG MAIN ROAD FROM AMATIKULU, INTO R258, INTC EED ALONG M4 TO DURBAN, RIGHT INTO ARGYLE I E, RIGHT INTO ALICE STREET, LEFT INTO ALBERT S	ROAD, LEFT INTO UMGENI ROAD, RIGHT INTO	
12.10	21004R2100F51	0049737 - DURBAN TO NEWCASTLE			
	ALONG N3 AND	PROCEED TO R103 AT COLENSO I	IE STREET, INTO FIRST AVENUE INTO EPSOME ROA NTO AND ALONG R103, INTO AND ALONG N11 TO NE EWCASTLE TAXI RANK AND RETURN.		
			ER STREET, INTO KIRKLAND STREET, INTO ALLEN S TO DURBAN, INTO OLD DUTCH ROAD, ALICE STREE		
12.11	21004R22027Q10049750 - DURBAN TO STANGER FROM APPROVED TAXI RANK IN DURBAN TO APPROVED TAXI RANK IN STANGER DIRECT AND RE TURN FORWARD TRIP.				
	ROUTE: FROM CARTWRIGHT FLATS TAXI RANK INTO UMGENI ROAD TURN INTO ARGYLE ROAD AND JOIN M4, INTO AND ALONG M4, INTO R214 VIA UMHLALI, JOIN R102 VIA SHAKASKRAAL TURN INTO CHIEF ALBERT LUTHULI STREET INTO BALCOMBE ROAD TO KWA DUKUZA/STANGER TAXI RANK AND RETURN.				
	RETURN TRIP.				
	INTO R214 VIA U	JMHLALI, INTO AND ALONG M4 TO	K INTO BALCOMBE ROAD, INTO CHIEF ALBERT LUTH DURBAN, INTO ARGYLE ROAD, LEFT INTO UMGENI ET LEFT INTO ALBERT STREET, INTO CARTWRIGHT	ROAD, RIGHT INTO LEOPOLD STREET, RIGHT	
12.12		0049749 - DURBAN TO MKUZE ED TAXI RANK IN DURBAN TO APPF	ROVED TAXI RANK IN MKUZE DIRECT AND RETURN.		
			ENI ROAD TURN INTO ARGYLE ROAD AND JOIN M4 I VENUE TO MKUZE TAXI RANK AND RETURN.	PROCEED TO N2 AT BALLITO, INTO AND ALONG	
	RETURN				
	RIGHT INTO AR	AXI RANK INTO EAGLE AVENUE, IN GYLE ROAD, LEFT INTO UMGENI R ERT STREET TO CARTWRIGHT FLA	ITO MAIN ROAD, INTO AND ALONG N2, JOIN M4 AT B DAD, RIGHT INTO LEOPOLD STREET, RIGHT INTO W TS TAXI RANK.	BALLITO, PROCEED ALONG M4 TO DURBAN, /ARWICK AVENUE, RIGHT INTO ALICE STREET,	
12.13		0049743 - DURBAN TO MELMOTH ED TAXI RANKS IN DURBAN TO APF	PROVED TAXI RANK IN MELMOTH DIRECT AND RETU	JRN.	
			BORNE, INTO FIRST AVENUE / STAMFORDHILL ROA ID ALONG R66 TO MELMOTH, INTO AND VICTORIA S		
	RETURN				
	DURBAN, RIGHT	INTO ARGYLE ROAD, LEFT INTO U	ET, INTO AND ALONG R66, INTO AND ALONG N2, JO JMGENI ROAD, RIGHT INTO LEOPOLD STREET, RIGH NI ROAD TO CRABBE STREET TAXI RANK.		
12.14	21004R22071P1	0049740 - DURBAN TO GINGINDLO	/U		
			ROVED TAXI RANK IN GINGINDLOVU DIRECT AND RE		
	ROAD JOIN M4 I	PROCEED TO N2 AT BALLITO, PRO	AXI RANK, INTO OSBORNE STREET, INTO FIRST AV CEED ALONG THE N2 TO R258, INTO AND ALONG R STREET TO GINGINDLOVU TAXI RANK AND RETURN	258, INTO AND ALONG ROAD R102 TO MAIN	
	BALLITO, PROC	EED ALONG M4 TO DURBAN, RIGH	RANK INTO MAIN STREET, INTO AND ALONG R102, II T INTO ARGYLE ROAD, LEFT INTO UMGENI ROAD, R EFT INTO ALBERT STREET, INTO UMGENI ROAD TO	RIGHT INTO LEOPOLD STREET, RIGHT INTO	

		transport		GAZETTE	
2		Department:		•••	
		Transport		LGKZNG10-2023-JUN	
100	ANNUAL CALLS	Province of KwaZulu-Natal		REGION: ALL	
12.15		0049747 - DURBAN TO MTUBATUBA ED TAXI RANK IN DURBAN TO APPROVED TAXI RAN	K IN MTUBATUBA DIRECT AND RETUR	RN	
	PROCEED TO N2	RABBE STREET TAXI RANK, LEFT INTO OSBORNE 2 AT BALLITO, INTO AND ALONG N2 TO BHOBOZA F AD, INTO AND ALONG JOHN ROSS ROAD, INTO AND	OAD (MTUBATUBA) INTO AND ALONG	BHOBOZA ROAD, INTO AND ALONG	
	RETURN TRIP.				
	INTO AND ALON INTO UMGENI R	ITUBATUBA TAXI RANK, INTO AND ALONG NYATHI G BHOBOZA ROAD, INTO AND ALONG N2, JOIN M4 OAD, RIGHT INTO LEOPOLD STREET, RIGHT INTO V TO CRABBE STREET TAXI RANK	AT BALLITO, PROCEED ALONG M4 TO	DURBAN, RIGHT INTO ARGYLE ROAD, LEFT	
12.16		049752 - DURBAN TO NONGOMA ED TAXI RANK IN DURBAN TO APPROVED TAXI RAN	K IN NONGOMA .		
	FORWARD TRIP				
	M4 PROCEED TO	CRABBE STREET TAXI RANK LEFT INTO OSBORNE 5 O N2 AT BALLITO, INTO AND ALONG N2 TO R66, INT VASSING ULUNDI TO NONGOMA TAXI RANK AND RE	O AND ALONG R66 BY PASSING ESHO		
	RETURN TRIP.				
	AND ALONG N2, STREET, RIGHT	IONGOMA TAXI RANK, TURN INTO R66 BY PASSING JOIN M4 AT BALLITO, PROCEED ALONG M4 TO DUI INTO WARWICK AVENUE, RIGHT INTO ALICE STRE	RBAN, RIGHT INTO ARGYLE ROAD, LE	FT INTO UMGENI ROAD, RIGHT INTO LEOPOLD	
12.17		0049733 - DURBAN TO DUNDEE			
	N3 AND PROCEE	STREET TAXI RANK, INTO OSBORNE STREET, INTO ED ALONG N3 TO R103 AT COLENSO, ALONG R103, ICTORIA STREET TAXI RANK IN DUNDEE AND RETI	JOIN N11 PROCEED TO R692 TO DUN	, UMGENI ROAD INTO LEOPOLD STREET JOIN NDEE INTO AND ALONG R68, INTO DUNDEE	
		A STREET TAXI RANK INTO AND ALONG R68, INTO A AND ALONG N3 TO DURBAN, OLD DUTCH ROAD, A			
12.18	21004R2207FP10049745 - DURBAN TO BABANANGO FROM APPROVED TAXI RANK IN DURBAN TO APPROVED TAXI RANK IN BABANANGO DIRECT AND RETURN.				
	FROM CARTWRIGHT FLATS TAXI RANK INTO UMGENI ROAD TURN INTO ARGYLE ROAD AND JOIN M4 PROCEED TO N2 AT BALLITO, INTO AND ALONG THE N2 TO R66, INTO AND ALONG R66, LEFT INTO AND ALONG R68 TO TAXI RANK AT BABANANGO AND RETURN.				
	RETURN TRIP				
	INTO ARGYLE R	IGO TAXI RANK INTO AND ALONG R68, INTO AND A OAD, LEFT INTO UMGENI ROAD, RIGHT INTO LEOP TREET, TO CARTWRIGHT FLATS TAXI RANK.			
12.19		0049756 - DURBAN TO VRYHEID ED TAXI RANK IN DURBAN TO APPROVED TAXI RAN	K IN VRYHEID DIRECT AND RETURN		
	BALLITO INTO A	RABBE STREET TAXI RANK LEFT INTO OSBORNE S ND ALONG N2, TO R66 VIA GINGINDLOVU INTO AND ET AND TURN AT BOCRET STREET TO VRYHEID TA	ALONG R34 VIA MELMOTH AND CON		
	RETURN TRIP.				
	ALONG R66 VIA UMGENI ROAD,	RYHEID TAXI RANK INTO BOCRET STREET, INTO S GINGINDLOVU, INTO AND ALONG N2, JOIN M4 AT B RIGHT INTO LEOPOLD STREET, RIGHT INTO WARW BE STREET TAXI RANK.	ALLITO, PROCEED ALONG M4 TO DUP	RBAN, RIGHT INTO ARGYLE ROAD, LEFT INTO	
	NB: RETURN JOI THE RETURN TH WHEREUPON TH AUTHORITY.	URNEY RIP IS THE FORWARD TRIP IN REVERSE SAVE AND HE ROUTE SHALL BE AS CLOSE AS POSSIBLE TO T	EXCEPT WHERE ONE WAY STREETS HAT OF THE FORWARD TRIP AND AS	IN CITY AREAS DO NOT ALLOW THIS PRESCRIBED BY THE RELEVANT LOCAL	
12.20	21004R2207TM1	0049736 - DURBAN TO HLUHLUWE			
	N2 AT BALLITO,	STREET TAXI RANK, INTO OSBORNE STREET, INTO INTO AND ALONG N2 TO R22 AT HLUHLUWE INTO N			
	RIGHT INTO ARC	E TAXI RANK, INTO MAIN ROAD, INTO AND ALONG F GYLE ROAD, LEFT INTO UMGENI ROAD, RIGHT INTO ERT STREET, INTO UMGENI ROAD TO CRABBE STRI	LEOPOLD STREET, RIGHT INTO WAR	BALLITO; PROCEED ALONG M4 TO DURBAN, RWICK AVENUE, RIGHT INTO ALICE STREET,	
12.21	21004R2207W31	0049734 - DURBAN TO RICHARDS BAY			
	N2 AT BALLITO,	STREET TAXI RANK, INTO OSBORNE STREET, INTO INTO AND ALONG N2 TO R34, INTO AND ALONG R3 RDSBAY TAXI RANK AND RETURN.			
	ALONG N2, JOIN	SBAY TAXI RANK, INTO KRUGER RAND ROAD, INTO I M4 AT BALLITO, PROCEED ALONG M4 TO DURBAN INTO WARWICK AVENUE, RIGHT INTO ALICE STRE	, RIGHT INTO ARGYLE ROAD, LEFT IN	ITO UMGENI ROAD, RIGHT INTO LEOPOLD	

		transport		GAZETTE			
2		Department:		LGKZNG10-2023-JUN			
		Transport		REGION: ALL			
	SUM .	Province of KwaZulu-Natal					
12.22		0049741 - DURBAN TO EMPANGENI ED TAXI RANK IN DURBAN TO APPROVED T	AXI RANKS IN EMPANGENI DIRECT AND RETU	JRN.			
	N2 AT BALLITO,	STREET TAXI RANK, INTO OSBORNE STRE INTO AND ALONG N2 TO R66, INTO AND AL OSS HIGHWAY TO EMPANGENI "A" TAXI RA	ONG R66 BY PASSING GINGINDLOVU, INTO AI	AD INTO ARGYLE ROAD JOIN M4 PROCEED TO LONG R102 TO EMPANGENI, LEFT INTO AND			
	RETURN						
	AND ALONG N2	FROM EMPANGENI "A" TAXI RANK INTO AND ALONG JOHN ROSS HIGHWAY, RIGHT INTO R102, INTO AND ALONG R66 BY PASSING GINGINDLOVU, INTO AND ALONG N2, JOIN M4 AT BALLITO, PROCEED ALONG M4 TO DURBAN, RIGHT INTO ARGYLE ROAD, LEFT INTO UMGENI ROAD, RIGHT INTO LEOPOLD STREET, RIGHT INTO WARWICK AVENUE, RIGHT INTO ALICE STREET, LEFT INTO ALBERT STREET, INTO UMGENI ROAD TO CRABBE STREET TAXI RANK.					
	N2 AT BALLITO,		ONG R66 BY PASSING GINGINDLOVU INTO AN	AD INTO ARGYLE ROAD JOIN M4 PROCEED TO ND ALONG R102, INTO AND ALONG TANNER			
	RETURN						
	N2, JOIN M4 AT INTO WARWICK	BALLITO, PROCEED ALONG M4 TO DURBAN AVENUE, RIGHT INTO ALICE STREET, LEFT	ER ROAD, INTO AND ALONG R102, INTO AND A N, RIGHT INTO ARGYLE ROAD, INTO UMGENI F INTO ALBERT STREET, INTO UMGENI ROAD	ROAD, RIGHT INTO LEOPOLD STREET, RIGHT			
12.23		0049760 - DURBAN TO WELKOM.					
	HARRISMITH, IN	ITO AND ALONG N5 VIA BETHLEHEM, SENE	ALONG UMGENI ROAD, RIGHT INTO AND ALON KAL, INTO AND ALONG R70 VIA VENTERSBER JAD TO TAXI RANK IN WELKOM AND RETURN.				
	RETURN TRIP.						
	AND ALONG R7	ROUTE: FROM WELKOM TAXI RANK INTO CONSTANTIA / MOTHUSI ROAD, INTO AND ALONG POWER ROAD, INTO AND ALONG R73 VIA VIRGINIA, INTO AND ALONG R70 VIA VENTERSBERG, INTO AND ALONG N5 VIA SENEKAL AND BETHLEHEM, INTO HARRISMITH, INTO AND ALONG N3 TO DURBAN, INTO OLD DUTCH ROAD, ALICE STREET, LEFT INTO ALBERT STREET, INTO CARTWRIGHT FLATS TAXI RANK.					
	ALTERNATIVEL	Y: VIA PINETOWN ON RETURN TRIPS TO DU	IRBAN (DROP PASSENGERS ONLY).				
			WN INTO AND ALONG OLD MAIN ROAD RIGHT OLD DUTCH ROAD, ALICE STREET TO CARTW	INTO CROMPTON STREET TO M13, JOIN N3 AT VRIGHT FLATS TAXI RANK.			
	NB: RETURN JO						
			VE AND EXCEPT WHERE ONE WAY STREETS THAT OF THE FORWARD TRIP AND AS PRESO	IN CITY AREAS DO NOT ALLOW THIS WHER CRIBED BY THE RELEVANT LOCAL AUTHORITY.			
12.24			AXI RANK IN QWAQWA DIRECT AND RETURN				
			ALONG UMGENI ROAD, INTO AND ALONG LEO LONG R57 TO PHUTHADITJABA INTO AND ALO	PPOLD STREET, INTO AND ALONG N3 TO ONG MAMPOI STREET TO QWAQWA TAXI RANK			
	<b>ALTERNATIVEL</b>	YINTO AND ALONG N3 TO R74, INTO AND T TO QWAQWA TAXI RANK AND RETURN.	ALONG R74, TO R712, INTO AND ALONG R712	2, INTO AND ALONG R57 TO PHUTHADITJABA,			
	RETURN TRIP.						
			MPOI STREET, INTO AND ALONG R57, INTO AN REET, LEFT INTO ALBERT STREET, INTO CAR				
	ALTERNATIVEL	Y: VIA PINETOWN ON RETURN TRIPS TO DU	IRBAN (DROP PASSENGERS ONLY).				
	M13, JOIN N3 AT CARTWRIGHT F		3 TO PINETOWN INTO AND ALONG OLD MAIN I O DURBAN INTO OLD DUTCH ROAD, ALICE ST				
12.25	FROM CRABBE PROCEED TO N		ET, INTO FIRST AVENUE / STAMFORDHILL RO I, INTO AND ALONG R66 BY PASSING ESHOWE TO ULUNDI TAXI RANK AND RETURN.				
	ESHOWE, INTO	AND ALONG N2, JOIN M4 AT BALLITO, PRO STREET, RIGHT INTO WARWICK AVENUE, F	T, INTO AND ALONG R66, INTO AND ALONG R: CEED ALONG M4 TO DURBAN, RIGHT INTO AR RIGHT INTO ALICE STREET, LEFT INTO ALBER	RGYLE ROAD, LEFT INTO UMGENI ROAD, RIGHT			
12.26	2206LS22071P1	0053699 - DURBAN TO GINGINDLOVU					
	FROM APPROVE	ED TAXI RANK IN DURBAN TO APPROVED T	AXI RANK IN GINGINDLOVU DIRECT AND RET	URN.			
	PROCEED TO N		IE STREET, INTO FIRST AVENUE/STAMFORDH ) R258, INTO AND ALONG R258, INTO AND ALC NDLOVU TAXI RANK AND RETURN.				
	RETURN TRIP.						
	DURBAN, RIGHT		ET, INTO AND ALONG R258, INTO N2, JOIN M4 ROAD, RIGHT INTO LEOPOLD STREET, RIGHT TO CRABBE STREET TAXI RANK.				

		<b>transport</b> Department: Transport Province of KwaZulu-Nata	al	GAZETTE LGKZNG10-2023-JUN REGION: ALL	
12.27	FROM APPROVE	STREET TAXI RANK, LEFT INTO OSBC			
	BALLITO, PROCE	EED ALONG M4 TO DURBAN, RIGHT IN		) AND ALONG R66, INTO AND ALONG N2, JOIN M4 AT D. RIGHT INTO LEOPOLD STREET, RIGHT INTO RABBE STREET TAXI RANK.	
12.28	KZPRERC2728038 - DURBAN TO STANDERTON. FROM OSBORNE ROAD TAXI RANK, LEFT TO FIRST AVENUE, BECOMES EPSOM ROAD, WHICH BECOMES INGUCE, RIGHT DAVID WEBSTER (LEOPOLD STREET), INTO N3, PASS MOOI RIVER OFF RAMP AND TURN RIGHT TO R103, PASS COLENSO, PASS ROOSBOM OFF RAMP AND TURN RIGHT TO N11, INTO LYELL STREET, LYELL STREET BECOMES N11, PASS NEWCASTLE, LEFT TO ADELADE TAMBO STREET, PASS VOLKSRUST, RIGHT TO GOVAN MBEKI DRIVE, INTO R23 PASS PERDEKOP, R23 BECOMES R546, RIGHT TO VRY STREET, RIGHT TO BURGER STREET INTO BUR				
	TAMBO STREET MENTIONED BEI	RTON TAXI RANK IN BURGER STREET , LEFT TO N11 OFF RAMP AND TURN	LEFT TO R103, PASS ROOSBOM AND COLEN DAD, INTO JOHANNES NKOSI (ALICE STREET	VRY STREET, LEFT TO R23, RIGHT TO ADELADE SO OFF RAMP AND LEFT TO N3, PASS ALL PLACES ), LEFT TO INGCUCE (ALBERT STREET), INTO	
12.29	KZPRERC2728283 - DURBAN TO WITBANK.				
	STREET), INTO N INTO LYELL STR	N3, PASS MOOI RIVER OFF RAMP AND EET, LYELL STREET BECOMING N11,	) TURN RIGHT TO R103, PASS COLENSO, PAS PASS LADYSMITH, PASS NEWCASTLE, PASS	COMES INGUCE, RIGHT DAVID WEBSTER (LEOPOLD SS ROOSBOM OFF RAMP AND TURN RIGHT TO N11, S CHARLESTOWN, PASS VOLKSRUST, PASS SHT TO BEAUTY AVENUE, TO DUVAN TAXI RANK IN	
	RETURN ROUTE				
	AND LEFT TO R1	103, PASS ROOSBOM AND COLENSO	JTY STREET, LEFT TO R544, RIGHT TO M35, L OFF RAMP AND LEFT TO N3, LEFT TO OLD DI UMNGENI ROAD, LEFT TO CRABBE STREET		
12.30	KZPRERC27285	77 - DURBAN TO VEREENIGING			
	STREET), INTO N	N3, PASS PIETERMARITZBURG, PASS	VENUE, BECOMES EPSOM ROAD, WHICH BE MOOI RIVER, PASS HARRISMITH, PASS WAR T, TO VEREENIGING TAXI RANK (RS022) AND		
	RETURN ROUTE				
		EFT TO OLD DUTCH ROAD, INTO JOH		S ALL ABOVE MENTIONED PLACES THAT ARE ON THE JCE (ALBERT STREET), INTO UMGENI ROAD, LEFT TO	

		<b>transport</b> Department: Transport Province of KwaZulu-Natal		GAZETTE LGKZNG10-2023-JUN REGION: ALL
1)	Application Nun	nber: APP0156838	2)	Gazette Number: LGKZNG10-2023-JUN
3)	Applicant: BM M ID NO. 76060604 Association: NC	59085	4)	Applicant Address: PO BOX 122 RICHARDSBAY 3900
5)	Existing Licence ID NO. NOT APP	B HOIder: NOT APPLICABLE LICABLE	6)	Existing Licence Holder Address: NOT APPLICABLE
7)	Type of applicat	ion: NEW OPERATING LICENCE	8)	Operating Licence Number: NOTAVAILABLE
9)	Vehicle Type: O	THER	10)	1 X 0 (SEATED)
11)	Region: UMKHA	NYAKUDE		
12.1	KZPRERC2917325 - SCHOLARS AND THEIR PERSONAL EFFECTS: LOT 1400 KWAMSANE AREA TO FIDEM EDUCARE THE VEHICLE START AT HOME HOUSE LOT 1400 KWAMSANE AREA AND TURN RIGHT PROCEED STRAIGHT AND TURN RIGHT TO UMBOMO STREET AND PICK UP 7 LEARNERS AND HOUSE NO.592 PROCEED STRAIGHT AND TURN LEFT TO UNNAMED ROAD THEN LEFT TO OPHONMEM STREET AND PICK UP 5 LEARNERS AT HOUSE NO.601 PROCEED AND THEN LEFT TO BENJANE STREET AND PICK UP 4 LEARNERS AT HOUSE NO.657 PROCEED AND PICK UP 6 LEARNERS AT HOUSE NO.722 PROCEED AND THEN LEFT TO BENJANE STREET AND PICK UP 4 LEARNERS AT HOUSE NO.657 PROCEED AND PICK UP 6 LEARNERS AT HOUSE NO.722 PROCEED AND TURN LEFT TO BENJANE STREET AND PICK UP 4 LEARNERS AT HOUSE NO.657 PROCEED AND PICK UP 6 LEARNERS AT HOUSE NO.722 PROCEED AND TURN LEFT TO UNNAMED ROAD PROCEED STRAIGHT AND TURN RIGHT TO R237 AND JOIN N2 PROCEED STRAIGHT AND TURN LEFT TO JOIN R237 PROCEED STRAIGHT AND TURN LEFT TO R18 PROCEED STRAIGHT AND TURN RIGHT TO EAGLE DRIVE THEN LEFT TO BLUE BELL AVENUE REACH MTUBATUBA HIGH SCHOOL AND DROP OFF 6 LEARNERS, U-TURN TO R237 AND TURN LEFT TO P386 PROCEED STRAIGHT AND JOIN MILL ROAD THE RIGHT TO OFF CHURCH AVENUE AND REACH FIDEM EDUCARE AND DROP OFF 16 LEARNERS. I THE PARK NEXT TO THE SCHOOL WAITING FOR SCHOOL DEPARTURE AND I USE THE SAME ROUTE TO DROP OFF ALL LEARNERS AT THEIR RESPECTIVE HOMES.			

		<b>transport</b> Department: Transport Province of KwaZulu-Natal		GAZETTE LGKZNG10-2023-JUN REGION: ALL		
1)	Application Num	nber: APP0156919	2)	Gazette Number: LGKZNG10-2023-JUN		
3)	Applicant: FA D ID NO. 53061254 Association: DL		4)	Applicant Address: 273 UMNGENI ROAD 32 UMNGENI CENTRE DURBAN 4001		
5)	Existing Licence ID NO. NOT APF	Holder: NOT APPLICABLE	6)	Existing Licence Holder Address: NOT APPLICABLE		
7)	•• ••	ion: NEW OPERATING LICENCE	8)	Operating Licence Number: NOTAVAILABLE		
9) 11)	Vehicle Type: M Region: DURBA		10)	1 X 15 (SEATED) + 0 (STANDING)		
11)		049758 - DURBAN TO JOHANNESBURG				
			, JOHANNESBUF	RG TO PARK CITY TAXI RANK NO. 2 DIRECT AND RETURN.		
	ALONG N3 BY P		VEST JOHANNES	IE, EPSOME ROAD, UMGENI ROAD, LEOPOLD STREET, INTO AND BBURG, INTO AND ALONG HARROW ROAD, ANDERSON STREET, XI RANK JOHANNESBURG AND RETURN.		
	RETURN TRIP.					
	AND ALONG M2		AND PIETERMAI	T, ANDERSON STREET, INTO AND ALONG HARROW ROAD, INTO RITZBURG TO DURBAN, INTO OLD DUTCH ROAD, ALICE STREET, EET TAXI RANK.		
12.2	FROM CARTWR			OAD AND JOIN M4 PROCEED TO N2 AT BALLITO, PROCEED ALONG ROAD KRANSKOP TO KRANSKOP TAXI RANK AND RETURN.		
	FROM KRANSKOP TAXI RANK, INTO MAIN ROAD, INTO AND ALONG R74 BY PASSING STANGER, INTO AND ALONG N2, JOIN M4 AT BALLITO, PROCE ALONG M4 TO DURBAN, RIGHT INTO ARGYLE ROAD, LEFT INTO UMGENI ROAD, RIGHT INTO LEOPOLD STREET, RIGHT INTO WARWICK AVENUE, R INTO ALICE STREET, LEFT INTO ALBERT STREET TO CARTWRIGHT FLATS TAXI RANK.					
12.3	21004R21004R00049746 - DURBAN TO MANGUZA FROM APPROVED TAXI RANKS IN DURBAN TO APPROVED TAXI RANKS IN MANGUZA DIRECT AND RETURN.					
	FROM CARTWRIGHT FLATS TAXI RANK INTO UMGENI ROAD TURN INTO ARGYLE ROAD AND JOIN M4 PROCEED TO N2 AT BALLITO, INTO AND ALONG N2, INTO AND ALONG R38, INTO AND ALONG R38 BY PASSING JOZINI INTO AND ALONG R22 TO KWANGWANASE, INTO MAIN ROAD KWANGWANASE TO KWANGWANASE TAXI RANK AND RETURN.					
	RETURN					
	BALLITO, PROCI		TREET, LEFT IN	ND ALONG R38 PASSING JOZINI, INTO AND ALONG N2, JOIN M4 AT TO UMGENI ROAD, RIGHT INTO LEOPOLD STREET, RIGHT INTO RTWRIGHT FLATS TAXI RANK.		
12.4	21004R21004R00 APPROVED TAX	)049751 - DURBAN TO PONGOLA I RANKS IN DURBAN TO APPROVED TAXI RANKS IN	PONGOLA DIRE	CT AND RETURN.		
		GHT FLATS TAXI RANK, INTO UMGENI ROAD, INTO / NING INTO PONGOLA TAXI RANK AND RETURN.	ARGYLE ROAD J	OIN M4 PROCEED TO N2 AT BALLITO, INTO AND ALONG N2 TO		
	RETURN					
	UMGENI ROAD,			ALONG M4 TO DURBAN, RIGHT INTO ARGYLE ROAD, LEFT INTO 3HT INTO ALICE STREET LEFT INTO ALBERT STREET, INTO		
12.5	21004R21004R00 FROM APPROVE FORWARD TRIP	0049757 - DURBAN TO FICKSBURG D TAXI RANK IN DURBAN TO APPROVED TAXI RANI	( IN FICKSBURG	DIRECT AND RETURN		
	HARRISMITH IN	ARTWRIGHT FLATS TAXI RANK INTO AND ALONG U TO AND ALONG R712, INTO AND ALONG R711 VIA FO DRN STREET TO TAXI RANK IN FICKSBURG AND RE	OURIESBERG, IN	GHT INTO AND ALONG LEOPOLD STREET INTO AND ALONG N3 TO ITO AND ALONG R26 TO FICKSBURG, INTO MC CABE STREET, INTO		
	RETURN TRIP.					
	FICKSBURG, INT			CABE STREET INTO AND ALONG R26, INTO AND ALONG R711 VIA BAN, INTO OLD DUTCH ROAD, ALICE STREET, LEFT INTO ALBERT		
	FROM FICKSBUI M13, JOIN N3 AT CARTWRIGHT F		NETOWN INTO A	ERS ONLY): ND ALONG OLD MAIN ROAD RIGHT INTO CROMPTON STREET TO JTCH ROAD, ALICE STREET LEFT INTO ALBERT STREET TO		
12.6		0049761 - CHARTER SERVICE: INTS WITHIN THE PROVINCE OF KZN ONLY. NO PIC	KING UP OR SET	TING DOWN OF PASSENGERS EN ROUTE.		
12.7	FROM CRABBE			NUE / STAMFORDHILL ROAD INTO ARGYLE ROAD JOIN M4 AND ALONG R618 TO TAXI RANK AT HLABISA AND RETURN.		
		TAXI RANK INTO AND ALONG R618, INTO AND ALON O UMGENI ROAD, RIGHT INTO LEOPOLD STREET, R		T BALLITO, PROCEED ALONG M4 TO DURBAN, RIGHT INTO ARGYLI		

		transport		GAZETTE	
		Transport			
	States - State	Province of KwaZulu-Nata	I	REGION: ALL	
12.8	21004R2100BF1	0049739 - DURBAN TO LADYSMITH/ EN	INAMBITHI		
				AD, UMGENI ROAD INTO LEOPOLD STREET, JOIN RN AT QUEEN STREET TO LADYSMITH TAXI RANK	
	OLD DUTCH RO	AD, ALICE STREET, LEFT INTO ALBER	NTO N11, INTO AND ALONG R103, JOIN N3 AT CO T STREET, UMGENI ROAD TO CRABBE STREET	OLENSO, INTO AND ALONG N3 TO DURBAN, INTO TAXI RANK.	
12.9			ED TAXI RANK IN MANDINI DIRECT AND RETURI	N	
	ALONG N2 UNTI		RNALL TO R102, INTO AND ALONG R102 TO R25	JOIN M4 PROCEED TO N2 AT BALLITO, INTO AND 18 INTO MANDINI, INTO AND ALONG MAIN ROAD	
	RETURN TRIP.				
	ALONG R245, IN	TO N2, JOIN M4 AT BALLITO, PROCEEI	MAIN ROAD FROM AMATIKULU, INTO R258, INTO D ALONG M4 TO DURBAN, RIGHT INTO ARGYLE I IGHT INTO ALICE STREET, LEFT INTO ALBERT S	ROAD, LEFT INTO UMGENI ROAD, RIGHT INTO	
12.10	21004R2100F510	0049737 - DURBAN TO NEWCASTLE			
	ALONG N3 AND		AND ALONG R103, INTO AND ALONG N11 TO N	AD AND TURN INTO LEOPOLD STREET, INTO AND EWCASTLE, TURN INTO ALLEN STREET, INTO	
			STREET, INTO KIRKLAND STREET, INTO ALLEN S DURBAN, INTO OLD DUTCH ROAD, ALICE STREE	STREET, INTO AND ALONG N11, INTO AND ALONG ET	
12.11	21004R22027Q10049750 - DURBAN TO STANGER FROM APPROVED TAXI RANK IN DURBAN TO APPROVED TAXI RANK IN STANGER DIRECT AND RE TURN FORWARD TRIP.				
	ROUTE: FROM CARTWRIGHT FLATS TAXI RANK INTO UMGENI ROAD TURN INTO ARGYLE ROAD AND JOIN M4, INTO AND ALONG M4, INTO R214 VIA UMHLALI, JOIN R102 VIA SHAKASKRAAL TURN INTO CHIEF ALBERT LUTHULI STREET INTO BALCOMBE ROAD TO KWA DUKUZA/STANGER TAXI RANK AND RETURN.				
	RETURN TRIP.				
	INTO R214 VIA L	JMHLALI , INTO AND ALONG M4 TO DU	ITO BALCOMBE ROAD, INTO CHIEF ALBERT LUTI RBAN, INTO ARGYLE ROAD, LEFT INTO UMGENI LEFT INTO ALBERT STREET, INTO CARTWRIGHT		
12.12		0049749 - DURBAN TO MKUZE ED TAXI RANK IN DURBAN TO APPROV	'ED TAXI RANK IN MKUZE DIRECT AND RETURN.		
			ROAD TURN INTO ARGYLE ROAD AND JOIN M4 I NUE TO MKUZE TAXI RANK AND RETURN.	PROCEED TO N2 AT BALLITO, INTO AND ALONG	
	RETURN				
	RIGHT INTO AR		MAIN ROAD, INTO AND ALONG N2, JOIN M4 AT E D, RIGHT INTO LEOPOLD STREET, RIGHT INTO W TAXI RANK.		
12.13		0049743 - DURBAN TO MELMOTH ED TAXI RANKS IN DURBAN TO APPRC	VED TAXI RANK IN MELMOTH DIRECT AND RETI	URN.	
				AD INTO ARGYLE ROAD JOIN M4 PROCEED TO N2 STREET TO MELMOTH TAXI RANK AND RETURN.	
	RETURN				
	DURBAN, RIGHT	INTO ARGYLE ROAD, LEFT INTO UMO	INTO AND ALONG R66, INTO AND ALONG N2, JO SENI ROAD, RIGHT INTO LEOPOLD STREET, RIG OAD TO CRABBE STREET TAXI RANK.	IN M4 AT BALLITO; PROCEED ALONG M4 TO HT IN TO WARWICK AVENUE, RIGHT INTO ALICE	
12.14		0049740 - DURBAN TO GINGINDLOVU			
			ED TAXI RANK IN GINGINDLOVU DIRECT AND RI		
	ROAD JOIN M4 I	PROCEED TO N2 AT BALLITO, PROCEE	RANK, INTO OSBORNE STREET, INTO FIRST AV D ALONG THE N2 TO R258, INTO AND ALONG R EET TO GINGINDLOVU TAXI RANK AND RETURN	258, INTO AND ALONG ROAD R102 TO MAIN	
	BALLITO, PROC	EED ALONG M4 TO DURBAN, RIGHT IN	K INTO MAIN STREET, INTO AND ALONG R102, II ITO ARGYLE ROAD, LEFT INTO UMGENI ROAD, R INTO ALBERT STREET, INTO UMGENI ROAD TO	RIGHT INTO LEOPOLD STREET, RIGHT INTO	

		transport		GAZETTE
235		Department:		
1		Transport		LGKZNG10-2023-JUN
	STATE SAUTE	Province of KwaZulu-Natal		REGION: ALL
12.15		)049747 - DURBAN TO MTUBATUBA ED TAXI RANK IN DURBAN TO APPROVED TAXI RAI	NK IN MTUBATUBA DIRECT AND RETU	RN
	ROUTE: FROM CRABBE STREET TAXI RANK, LEFT INTO OSBORNE STREET INTO FIRST AVENUE / STAMFORDHILL ROAD INTO ARGYLE ROAD JOIN M4 PROCEED TO N2 AT BALLITO, INTO AND ALONG N2 TO BHOBOZA ROAD (MTUBATUBA) INTO AND ALONG BHOBOZA ROAD, INTO AND ALONG RIVERVIEW ROAD, INTO AND ALONG JOHN ROSS ROAD, INTO AND ALONG NYATHI ROAD TO MTUBATUBA TAXI RANK AND RETURN.			
	RETURN TRIP.			
	INTO AND ALON INTO UMGENI R	ITUBATUBA TAXI RANK, INTO AND ALONG NYATHI G BHOBOZA ROAD, INTO AND ALONG N2, JOIN M4 OAD, RIGHT INTO LEOPOLD STREET, RIGHT INTO TO CRABBE STREET TAXI RANK	AT BALLITO, PROCEED ALONG M4 TO	DURBAN, RIGHT INTO ARGYLE ROAD, LEFT
12.16		049752 - DURBAN TO NONGOMA ED TAXI RANK IN DURBAN TO APPROVED TAXI RAI	NK IN NONGOMA .	
	FORWARD TRIP			
	M4 PROCEED TO	CRABBE STREET TAXI RANK LEFT INTO OSBORNE O N2 AT BALLITO, INTO AND ALONG N2 TO R66, IN VASSING ULUNDI TO NONGOMA TAXI RANK AND RI	TO AND ALONG R66 BY PASSING ESH	
	RETURN TRIP.			
	AND ALONG N2,	NONGOMA TAXI RANK, TURN INTO R66 BY PASSIN JOIN M4 AT BALLITO, PROCEED ALONG M4 TO DU INTO WARWICK AVENUE, RIGHT INTO ALICE STRE	IRBAN, RIGHT INTO ARGYLE ROAD, LE	EFT INTO UMGENI ROAD, RIGHT INTO LEOPOLD
12.17	21004R2207BP10	0049733 - DURBAN TO DUNDEE		
	N3 AND PROCEE	STREET TAXI RANK, INTO OSBORNE STREET, INTO ED ALONG N3 TO R103 AT COLENSO, ALONG R103 ICTORIA STREET TAXI RANK IN DUNDEE AND RET	, JOIN N11 PROCEED TO R692 TO DU	
		A STREET TAXI RANK INTO AND ALONG R68, INTO A AND ALONG N3 TO DURBAN, OLD DUTCH ROAD, A		
12.18		0049745 - DURBAN TO BABANANGO ED TAXI RANK IN DURBAN TO APPROVED TAXI RAI	NK IN BABANANGO DIRECT AND RETU	IRN.
		IGHT FLATS TAXI RANK INTO UMGENI ROAD TURN INTO AND ALONG R66, LEFT INTO AND ALONG R6		
	RETURN TRIP			
	INTO ARGYLE R	IGO TAXI RANK INTO AND ALONG R68, INTO AND A OAD, LEFT INTO UMGENI ROAD, RIGHT INTO LEOF TREET, TO CARTWRIGHT FLATS TAXI RANK.		
12.19		)049756 - DURBAN TO VRYHEID ED TAXI RANK IN DURBAN TO APPROVED TAXI RAI	NK IN VRYHEID DIRECT AND RETURN	
	BALLITO INTO A	CRABBE STREET TAXI RANK LEFT INTO OSBORNE ND ALONG N2, TO R66 VIA GINGINDLOVU INTO AN ET AND TURN AT BOCRET STREET TO VRYHEID T.	D ALONG R34 VIA MELMOTH AND COI	
	RETURN TRIP.			
	ALONG R66 VIA UMGENI ROAD,	/RYHEID TAXI RANK INTO BOCRET STREET, INTO : GINGINDLOVU, INTO AND ALONG N2, JOIN M4 AT I RIGHT INTO LEOPOLD STREET, RIGHT INTO WARV BE STREET TAXI RANK.	BALLITO, PROCEED ALONG M4 TO DU	RBAN, RIGHT INTO ARGYLE ROAD, LEFT INTO
		URNEY RIP IS THE FORWARD TRIP IN REVERSE SAVE AND HE ROUTE SHALL BE AS CLOSE AS POSSIBLE TO "		
12.20	21004R2207TM1	0049736 - DURBAN TO HLUHLUWE		
	N2 AT BALLITO,	STREET TAXI RANK, INTO OSBORNE STREET, INTO INTO AND ALONG N2 TO R22 AT HLUHLUWE INTO		
	RIGHT INTO ARC	E TAXI RANK, INTO MAIN ROAD, INTO AND ALONG GYLE ROAD, LEFT INTO UMGENI ROAD, RIGHT INT ERT STREET, INTO UMGENI ROAD TO CRABBE STF	O LEOPOLD STREET, RIGHT INTO WA	
12.21	21004R2207W31	0049734 - DURBAN TO RICHARDS BAY		
	N2 AT BALLITO,	STREET TAXI RANK, INTO OSBORNE STREET, INT( INTO AND ALONG N2 TO R34, INTO AND ALONG R3 RDSBAY TAXI RANK AND RETURN.		
	ALONG N2, JOIN	SBAY TAXI RANK, INTO KRUGER RAND ROAD, INT I M4 AT BALLITO, PROCEED ALONG M4 TO DURBA INTO WARWICK AVENUE, RIGHT INTO ALICE STRE	N, RIGHT INTO ARGYLE ROAD, LEFT II	NTO UMGENI ROAD, RIGHT INTO LEOPOLD

		transport	GAZETTE		
2		Department:			
		Transport Province of KwaZulu-Natal	REGION: ALL		
	SURF.		REGION ALL		
12.22		0049741 - DURBAN TO EMPANGENI ED TAXI RANK IN DURBAN TO APPROVED TA	XI RANKS IN EMPANGENI DIRECT AND RETURN.		
	N2 AT BALLITO,	STREET TAXI RANK, INTO OSBORNE STREET INTO AND ALONG N2 TO R66, INTO AND ALO OSS HIGHWAY TO EMPANGENI "A" TAXI RAN	, INTO FIRST AVENUE / STAMFORDHILL ROAD INTO ARGYLE ROAD JOIN M4 PROCEED TO NG R66 BY PASSING GINGINDLOVU, INTO ALONG R102 TO EMPANGENI, LEFT INTO AND { AND RETURN.		
	RETURN				
	AND ALONG N2	, JOIN M4 AT BALLITO, PROCEED ALONG M4 1	OSS HIGHWAY, RIGHT INTO R102, INTO AND ALONG R66 BY PASSING GINGINDLOVU, INTO TO DURBAN, RIGHT INTO ARGYLE ROAD, LEFT INTO UMGENI ROAD, RIGHT INTO LEOPOLD STREET, LEFT INTO ALBERT STREET, INTO UMGENI ROAD TO CRABBE STREET TAXI		
	N2 AT BALLITO,		, INTO FIRST AVENUE / STAMFORDHILL ROAD INTO ARGYLE ROAD JOIN M4 PROCEED TO NG R66 BY PASSING GINGINDLOVU INTO AND ALONG R102, INTO AND ALONG TANNER D RETURN.		
	RETURN				
	N2, JOIN M4 AT INTO WARWICK	BALLITO, PROCEED ALONG M4 TO DURBAN, AVENUE, RIGHT INTO ALICE STREET, LEFT I	ROAD, INTO AND ALONG R102, INTO AND ALONG R66 BY PASSING GINGINDLOVU, INTO RIGHT INTO ARGYLE ROAD, INTO UMGENI ROAD, RIGHT INTO LEOPOLD STREET, RIGHT NTO ALBERT STREET, INTO UMGENI ROAD TO CRABBE STREET TAXI RANK.		
12.23		0049760 - DURBAN TO WELKOM.			
	HARRISMITH, IN		.ONG UMGENI ROAD, RIGHT INTO AND ALONG LEOPOLD STREET INTO AND ALONG N3 TO AL, INTO AND ALONG R70 VIA VENTERSBERG, INTO AND ALONG R73 VIA VIRGINIA INTO D TO TAXI RANK IN WELKOM AND RETURN.		
	RETURN TRIP.				
	AND ALONG R7		IHUSI ROAD, INTO AND ALONG POWER ROAD, INTO AND ALONG R73 VIA VIRGINIA, INTO IA SENEKAL AND BETHLEHEM, INTO HARRISMITH, INTO AND ALONG N3 TO DURBAN, INTO ET, INTO CARTWRIGHT FLATS TAXI RANK.		
	ALTERNATIVELY: VIA PINETOWN ON RETURN TRIPS TO DURBAN (DROP PASSENGERS ONLY).				
			N INTO AND ALONG OLD MAIN ROAD RIGHT INTO CROMPTON STREET TO M13, JOIN N3 AT LD DUTCH ROAD, ALICE STREET TO CARTWRIGHT FLATS TAXI RANK.		
	NB: RETURN JO THE RETURN TH	RIP IS THE FORWARD TRIP IN REVERSE SAVE	E AND EXCEPT WHERE ONE WAY STREETS IN CITY AREAS DO NOT ALLOW THIS WHER HAT OF THE FORWARD TRIP AND AS PRESCRIBED BY THE RELEVANT LOCAL AUTHORITY.		
12.24		0049759 - DURBAN TO QWA QWA ED TAXI RANK IN DURBAN TO APPROVED TAX	XI RANK IN QWAQWA DIRECT AND RETURN		
	HARRISMITH FF AND RETURN.	ROM HARRISMITH ALONG R712, INTO AND AL	ONG UMGENI ROAD, INTO AND ALONG LEOPOLD STREET, INTO AND ALONG N3 TO ONG R57 TO PHUTHADITJABA INTO AND ALONG MAMPOI STREET TO QWAQWA TAXI RANK		
		YINTO AND ALONG N3 TO R74, INTO AND A T TO QWAQWA TAXI RANK AND RETURN.	LONG R74, TO R712, INTO AND ALONG R712, INTO AND ALONG R57 TO PHUTHADITJABA,		
	RETURN TRIP.				
			20I STREET, INTO AND ALONG R57, INTO AND ALONG R712 TO HARRISMITH, INTO AND EET, LEFT INTO ALBERT STREET, INTO CARTWRIGHT FLATS TAXI RANK.		
	ALTERNATIVEL	Y: VIA PINETOWN ON RETURN TRIPS TO DUR	BAN (DROP PASSENGERS ONLY).		
	M13, JOIN N3 AT CARTWRIGHT F		TO PINETOWN INTO AND ALONG OLD MAIN ROAD RIGHT INTO CROMPTON STREET TO DURBAN INTO OLD DUTCH ROAD, ALICE STREET LEFT INTO ALBERT STREET TO		
12.25	FROM CRABBE PROCEED TO N		, INTO FIRST AVENUE / STAMFORDHILL ROAD INTO ARGYLE ROAD AND JOIN M4 NTO AND ALONG R66 BY PASSING ESHOWE, INTO AND ALONG R34, RIGHT INTO AND O ULUNDI TAXI RANK AND RETURN.		
	ESHOWE, INTO	AND ALONG N2, JOIN M4 AT BALLITO, PROCE STREET, RIGHT INTO WARWICK AVENUE, RIG	INTO AND ALONG R66, INTO AND ALONG R34, INTO AND ALONG R66 BY PASSING EED ALONG M4 TO DURBAN, RIGHT INTO ARGYLE ROAD, LEFT INTO UMGENI ROAD, RIGHT GHT INTO ALICE STREET, LEFT INTO ALBERT STREET, INTO UMGENI ROAD TO CRABBE		
12.26	2206LS22071P1	0053699 - DURBAN TO GINGINDLOVU			
			XI RANK IN GINGINDLOVU DIRECT AND RETURN.		
	PROCEED TO N		STREET, INTO FIRST AVENUE/STAMFORDHILL ROAD INTO ARGYLE ROAD JOIN M4 R258, INTO AND ALONG R258, INTO AND ALONG ROAD R102 TO MAIN STREET, JLOVU TAXI RANK AND RETURN.		
	RETURN TRIP.				
	DURBAN, RIGHT		, INTO AND ALONG R258, INTO N2, JOIN M4 AT BALLITO; PROCEED ALONG M4 TO DAD, RIGHT INTO LEOPOLD STREET, RIGHT INTO WARWICK AVENUE, RIGHT INTO ALICE O CRABBE STREET TAXI RANK.		

		<b>transport</b> Department: Transport Province of KwaZulu-Natal		GAZETTE LGKZNG10-2023-JUN REGION: ALL
12.27		)049748 - DURBAN TO ESHOWE ED TAXI RANK IN DURBAN TO APPROVED	TAXI RANK IN ESHOWE DIRECT AND RETURN	I.
	PROCEED TO N		STREET INTO FIRST AVENUE / STAMFORDH 66, INTO AND ALONG R66, TO ESHOWE, INTO	
	RETURN			
	BALLITO, PROCI	EED ALONG M4 TO DURBAN, RIGHT INTO	ND ALONG JOHN ROSS HIGHWAY, INTO AND ARGYLE ROAD, LEFT INTO UMGENI ROAD, RI O ALBERT STREET, UMGENI ROAD TO CRABI	
12.28	KZPRERC27280	38 - DURBAN TO STANDERTON.		
	STREET), INTO I INTO LYELL STR MBEKI DRIVE, IN	N3, PASS MOOI RIVER OFF RAMP AND TU REET, LYELL STREET BECOMES N11, PAS		
	RETURN ROUTE			
	TAMBO STREET MENTIONED BE	, LEFT TO N11 OFF RAMP AND TURN LEFT	O MONANI MASIYELA STREET, LEFT TO VRY TO R103, PASS ROOSBOM AND COLENSO O INTO JOHANNES NKOSI (ALICE STREET), LEI	FF RAMP AND LEFT TO N3, PASS ALL PLACES
12.29	KZPRERC27282	83 - DURBAN TO WITBANK.		
	STREET), INTO I INTO LYELL STR	N3, PASS MOOI RIVER OFF RAMP AND TU REET, LYELL STREET BECOMING N11, PAS	RN RIGHT TO R103, PASS COLENSO, PASS ROSS LADYSMITH, PASS NEWCASTLE, PASS CHA	ES INGUCE, RIGHT DAVID WEBSTER (LEOPOLD DOSBOM OFF RAMP AND TURN RIGHT TO N11, ARLESTOWN, PASS VOLKSRUST, PASS TO BEAUTY AVENUE, TO DUVAN TAXI RANK IN
	RETURN ROUTE			
	AND LEFT TO R	103, PASS ROOSBOM AND COLENSO OFF	STREET, LEFT TO R544, RIGHT TO M35, LEFT RAMP AND LEFT TO N3, LEFT TO OLD DUTCH NGENI ROAD, LEFT TO CRABBE STREET TAXI	ROAD, INTO JOHANNES NKOSI (ALICE
12.30	KZPRERC27285	77 - DURBAN TO VEREENIGING		
	STREET), INTO I	N3, PASS PIETERMARITZBURG, PASS MO	UE, BECOMES EPSOM ROAD, WHICH BECOM DI RIVER, PASS HARRISMITH, PASS WARDEN D VEREENIGING TAXI RANK (RS022) AND RET	
	RETURN ROUTE	<u>:</u>		
		EFT TO OLD DUTCH ROAD, INTO JOHANNI		ABOVE MENTIONED PLACES THAT ARE ON THE (ALBERT STREET), INTO UMGENI ROAD, LEFT TO

G	transport Department:		GAZETTE LGKZNG10-2023-JUN			
4	Transport Province of KwaZulu-Natal		REGION: ALL			
)	Application Number: APP0156923	2)	Gazette Number: LGKZNG10-2023-JUN			
3)	Applicant: BQ NZUZA ID NO. 5311165751088 Association: DURBAN LONG DISTANCE TAXI ASSOCIATION	4)	Applicant Address: SUITE 32 UMNGENI CENTRE 273 UMNGENI ROAD DURBAN 4001			
5)	Existing Licence Holder: NOT APPLICABLE ID NO. NOT APPLICABLE	6)	Existing Licence Holder Address: NOT APPLICABLE			
7)	Type of application: NEW OPERATING LICENCE	8)	Operating Licence Number: NOTAVAILABLE			
9)  1)	Vehicle Type: MINIBUS Region: DURBAN CENTRAL	10)	1 X 15 (SEATED) + 0 (STANDING)			
2.1	21004R11008Z10049758 - DURBAN TO JOHANNESBURG FROM APPROVED TAXI RANK IN DURBAN TO WANDERERS STREET.					
	ROUTE: FROM CRABBE STREET / OSBORNE STREET TAXI RANK INT ALONG N3 BY PASSING PIETERMARTIZBURG, HARRISMITH TO M2 W TROY STREET, PLAIN STREET, WANDERERS STREET, TO WANDERE RETURN TRIP. ROUTE: FROM WANDERERS STREET TAXI RANK INTO PLAIN STREET AND ALONG M2 EAST, INTO AND ALONG N3 PASSING HARRISMITH, A LEFT INTO ALBERT STREET. UMGENI ROAD INTO CRABBE STREET /	EST JOHANNES RS STREET TA T, TROY STREE	SBURG, INTO AND ALONG HARROW ROAD, ANDERSON STREET, XI RANK JOHANNESBURG AND RETURN. T, ANDERSON STREET, INTO AND ALONG HARROW ROAD, INTO RITZBURG TO DURBAN, INTO OLD DUTCH ROAD, ALICE STREET,			
2.2	21004R21004R00049732 - DURBAN TO KRANSKOP FROM CARTWRIGHT FLATS TAXI RANK, INTO UMGENI ROAD TURN I N2 INTO AND ALONG R74 BY PASSING STANGER TO KRANSKOP, RIG	NTO ARGYLE R	ROAD AND JOIN M4 PROCEED TO N2 AT BALLITO, PROCEED ALONG			
	FROM KRANSKOP TAXI RANK, INTO MAIN ROAD, INTO AND ALONG R74 BY PASSING STANGER, INTO AND ALONG N2, JOIN M4 AT BALLITO, PROCEED ALONG M4 TO DURBAN, RIGHT INTO ARGYLE ROAD, LEFT INTO UMGENI ROAD, RIGHT INTO LEOPOLD STREET, RIGHT INTO WARWICK AVENUE, RIGHT INTO ALICE STREET, LEFT INTO ALBERT STREET TO CARTWRIGHT FLATS TAXI RANK.					
2.3	21004R21004R00049746 - DURBAN TO MANGUZA FROM APPROVED TAXI RANKS IN DURBAN TO APPROVED TAXI RANKS IN MANGUZA DIRECT AND RETURN.					
	FROM CARTWRIGHT FLATS TAXI RANK INTO UMGENI ROAD TURN INTO ARGYLE ROAD AND JOIN M4 PROCEED TO N2 AT BALLITO, INTO AND ALONG N2, INTO AND ALONG R38, INTO AND ALONG R38, INTO AND ALONG R38 BY PASSING JOZINI INTO AND ALONG R22 TO KWANGWANASE, INTO MAIN ROAD KWANGWANASE TO KWANGWANASE TAXI RANK AND RETURN.					
	RETURN					
	FROM KWANGWANASE TAXI RANK INTO MAIN ROAD, INTO AND ALO BALLITO, PROCEED ALONG M4 TO DURBAN, RIGHT INTO ARGYLE ST WARWICK AVENUE, RIGHT INTO ALICE STREET, LEFT INTO ALBERT	REET, LEFT IN	TO UMGENI ROAD, RIGHT INTO LEOPOLD STREET, RIGHT INTO			
2.4	21004R21004R00049751 - DURBAN TO PONGOLA APPROVED TAXI RANKS IN DURBAN TO APPROVED TAXI RANKS IN PONGOLA DIRECT AND RETURN.					
	FROM CARTWRIGHT FLATS TAXI RANK, INTO UMGENI ROAD, INTO ARGYLE ROAD JOIN M4 PROCEED TO N2 AT BALLITO, INTO AND ALONG N2 TO PONGOLA, TURNING INTO PONGOLA TAXI RANK AND RETURN.					
	RETURN					
	FROM PONGOLA TAXI RANK, INTO AND ALONG N2, JOIN M4 AT BALL UMGENI ROAD, RIGHT INTO LEOPOLD STREET, RIGHT INTO WARWIG CARTWRIGHT FLATS TAXI RANK.					
2.5	21004R21004R00049757 - DURBAN TO FICKSBURG FROM APPROVED TAXI RANK IN DURBAN TO APPROVED TAXI RANK FORWARD TRIP	IN FICKSBURG	DIRECT AND RETURN			
	ROUTE: FROM CARTWRIGHT FLATS TAXI RANK INTO AND ALONG UMGENI ROAD RIGHT INTO AND ALONG LEOPOLD STREET INTO AND ALONG N3 TO HARRISMITH INTO AND ALONG R712, INTO AND ALONG R711 VIA FOURIESBERG, INTO AND ALONG R26 TO FICKSBURG, INTO MC CABE STREET, INTO AND ALONG TOORN STREET TO TAXI RANK IN FICKSBURG AND RETURN.					
	RETURN TRIP.					
	ROUTE: FROM FICKSBURG TAXI RANK INTO AND ALONG TOORN STF FICKSBURG, INTO AND ALONG R712 TO HARRISMITH INTO AND ALON STREET, INTO CARTWRIGHT FLATS TAXI RANK.					
	ALTERNATIVELY: VIA PINETOWN ON RETURN TRIPS TO DURBAN (DF FROM FICKSBURG TAXI RANKTO N3 INTO AND ALONG M13 TO PIN M13, JOIN N3 AT PARADISE VALLEY INTO AND ALONG N3 TO DURBAI CARTWRIGHT FLATS TAXI RANK. NO PASSENGERS TO BE PICKED UP IN PINETOWN.	ETOWN INTO A	ND ALONG OLD MAIN ROAD RIGHT INTO CROMPTON STREET TO			
	21004R21004R00049761 - CHARTER SERVICE: DURBAN TO POINTS WITHIN THE PROVINCE OF KZN ONLY. NO PICK	ING UP OR SET	TTING DOWN OF PASSENGERS EN ROUTE.			
2.6	21004R21004R00049761 - CHARTER SERVICE: DURBAN TO POINTS WITHIN THE PROVINCE OF KZN ONLY. NO PICKING UP OR SETTING DOWN OF PASSENGERS EN ROUTE. 21004R21007X10049753 - DURBAN TO HLABISA FROM CRABBE STREET TAXI RANK LEFT INTO OSBORNE STREET, INTO FIRST AVENUE / STAMFORDHILL ROAD INTO ARGYLE ROAD JOIN M4					
2.6						

		transport		GAZETTE
- Gr		Department:		LGKZNG10-2023-JUN
4	ANTIAL REAL PROPERTY AND	Transport Province of KwaZulu-Nata	al	REGION: ALL
12.8	21004P2100PE1	0049739 - DURBAN TO LADYSMITH/ EI		
12.0			STREET INTO FIRST AVENUE, JOIN EPSOME ROAI	LIMGENI ROAD INTO LEOPOLD STREET JOIN
			AT COLENSO JOIN N11 INTO LADYSMITH AND TUR	
			INTO N11, INTO AND ALONG R103, JOIN N3 AT CO RT STREET, UMGENI ROAD TO CRABBE STREET T/	
12.9			VED TAXI RANK IN MANDINI DIRECT AND RETURN	
	ALONG N2 UNT		UMGENI ROAD TURN INTO ARGYLE ROAD AND JO ARNALL TO R102, INTO AND ALONG R102 TO R258 FAXI RANK AND RETURN.	
	RETURN TRIP.			
	ALONG R245, IN	NTO N2, JOIN M4 AT BALLITO, PROCEE	S MAIN ROAD FROM AMATIKULU, INTO R258, INTO ED ALONG M4 TO DURBAN, RIGHT INTO ARGYLE R RIGHT INTO ALICE STREET, LEFT INTO ALBERT ST	OAD, LEFT INTO UMGENI ROAD, RIGHT INTO
12.10	21004R2100F51	0049737 - DURBAN TO NEWCASTLE		
	ALONG N3 AND		STREET, INTO FIRST AVENUE INTO EPSOME ROA O AND ALONG R103, INTO AND ALONG N11 TO NE /CASTLE TAXI RANK AND RETURN.	
			STREET, INTO KIRKLAND STREET, INTO ALLEN S DURBAN, INTO OLD DUTCH ROAD, ALICE STREE	
12.11			VED TAXI RANK IN STANGER DIRECT AND RE TUR	N
			UMGENI ROAD TURN INTO ARGYLE ROAD AND JC CHIEF ALBERT LUTHULI STREET INTO BALCOMBE	
	RETURN TRIP.			
	INTO R214 VIA	UMHLALI, INTO AND ALONG M4 TO DU	NTO BALCOMBE ROAD, INTO CHIEF ALBERT LUTH JRBAN, INTO ARGYLE ROAD, LEFT INTO UMGENI F LEFT INTO ALBERT STREET, INTO CARTWRIGHT	ROAD, RIGHT INTO LEOPOLD STREET, RIGHT
12.12		0049749 - DURBAN TO MKUZE ED TAXI RANK IN DURBAN TO APPRO	VED TAXI RANK IN MKUZE DIRECT AND RETURN.	
			I ROAD TURN INTO ARGYLE ROAD AND JOIN M4 P ENUE TO MKUZE TAXI RANK AND RETURN.	ROCEED TO N2 AT BALLITO, INTO AND ALONG
	RETURN			
	RIGHT INTO AR		) MAIN ROAD, INTO AND ALONG N2, JOIN M4 AT BA D, RIGHT INTO LEOPOLD STREET, RIGHT INTO WA TAXI RANK.	
12.13		0049743 - DURBAN TO MELMOTH ED TAXI RANKS IN DURBAN TO APPRO	OVED TAXI RANK IN MELMOTH DIRECT AND RETU	RN.
			ORNE, INTO FIRST AVENUE / STAMFORDHILL ROAD ALONG R66 TO MELMOTH, INTO AND VICTORIA ST	
	RETURN			
	DURBAN, RIGH	T INTO ARGYLE ROAD, LEFT INTO UM	, INTO AND ALONG R66, INTO AND ALONG N2, JOII GENI ROAD, RIGHT INTO LEOPOLD STREET, RIGH ROAD TO CRABBE STREET TAXI RANK.	
12.14	21004R22071P1	0049740 - DURBAN TO GINGINDLOVU		
			VED TAXI RANK IN GINGINDLOVU DIRECT AND RE	
	ROAD JOIN M4	PROCEED TO N2 AT BALLITO, PROCE	KI RANK, INTO OSBORNE STREET, INTO FIRST AVE ED ALONG THE N2 TO R258, INTO AND ALONG R2 REET TO GINGINDLOVU TAXI RANK AND RETURN.	NUE / STAMFORDHILL ROAD INTO ARGYLE 58, INTO AND ALONG ROAD R102 TO MAIN
	BALLITO, PROC	EED ALONG M4 TO DURBAN, RIGHT II	NK INTO MAIN STREET, INTO AND ALONG R102, IN NTO ARGYLE ROAD, LEFT INTO UMGENI ROAD, RI T INTO ALBERT STREET, INTO UMGENI ROAD TO C	GHT INTO LEOPOLD STREET, RIGHT INTO

		transport	GAZETTE
2		Department:	
		Transport	REGION: ALL
	AND	Province of KwaZulu-Natal	REGION: ALL
12.15			XI RANK IN MTUBATUBA DIRECT AND RETURN
	PROCEED TO N	2 AT BALLITO, INTO AND ALONG N2 TO BHOB	ORNE STREET INTO FIRST AVENUE / STAMFORDHILL ROAD INTO ARGYLE ROAD JOIN M4 IOZA ROAD (MTUBATUBA) INTO AND ALONG BHOBOZA ROAD, INTO AND ALONG O AND ALONG NYATHI ROAD TO MTUBATUBA TAXI RANK AND RETURN.
	RETURN TRIP.		
	INTO AND ALON INTO UMGENI R	IG BHOBOZA ROAD, INTO AND ALONG N2, JOI	YATHI ROAD, INTO AND ALONG JOHN ROSS ROAD, INTO AND ALONG RIVERVIEW ROAD, IN M4 AT BALLITO, PROCEED ALONG M4 TO DURBAN, RIGHT INTO ARGYLE ROAD, LEFT INTO WARWICK AVENUE, RIGHT INTO ALICE STREET, LEFT INTO ALBERT STREET,
12.16		1049752 - DURBAN TO NONGOMA ED TAXI RANK IN DURBAN TO APPROVED TAX	KI RANK IN NONGOMA .
	FORWARD TRIP	<u>.</u>	
	M4 PROCEED TO		DRNE STREET, INTO FIRST AVENUE / STAMFORDHILL ROAD INTO ARGYLE ROAD AND JOIN 36, INTO AND ALONG R66 BY PASSING ESHOWE, INTO AND ALONG R34, TURN TO R66 TO ND RETURN.
	RETURN TRIP.		
	AND ALONG N2, STREET, RIGHT	, JOIN M4 AT BALLITO, PROCEED ALONG M4 T INTO WARWICK AVENUE, RIGHT INTO ALICE	SSING ULUNDI, INTO AND ALONG R34, INTO AND ALONG R66 BY PASSING ESHOWE, INTO TO DURBAN, RIGHT INTO ARGYLE ROAD, LEFT INTO UMGENI ROAD, RIGHT INTO LEOPOLD STREET, LEFT INTO ALBERT STREET, UMGENI ROAD, TO CRABBE STREET TAXI RANK.
12.17		0049733 - DURBAN TO DUNDEE	
	N3 AND PROCE		, INTO FIRST AVENUE JOIN EPSOME ROAD, UMGENI ROAD INTO LEOPOLD STREET JOIN R103, JOIN N11 PROCEED TO R692 TO DUNDEE INTO AND ALONG R68, INTO DUNDEE ) RETURN.
			NTO AND ALONG R692, INTO AND ALONG N11, INTO AND ALONG R103, JOIN N3 AT DAD, ALICE STREET, LEFT INTO ALBERT STREET, UMGENI ROAD TO CRABBE STREET
12.18		0049745 - DURBAN TO BABANANGO ED TAXI RANK IN DURBAN TO APPROVED ΤΑλ	XI RANK IN BABANANGO DIRECT AND RETURN.
			TURN INTO ARGYLE ROAD AND JOIN M4 PROCEED TO N2 AT BALLITO, INTO AND ALONG IG R68 TO TAXI RANK AT BABANANGO AND RETURN.
	RETURN TRIP		
	INTO ARGYLE R		AND ALONG R66, INTO N2, JOIN M4 AT BALLITO; PROCEED ALONG M4 TO DURBAN, RIGHT LEOPOLD STREET, RIGHT INTO WARWICK AVENUE, RIGHT INTO ALICE STREET, LEFT
12.19		0049756 - DURBAN TO VRYHEID ED TAXI RANK IN DURBAN TO APPROVED TAX	XI RANK IN VRYHEID DIRECT AND RETURN
	BALLITO INTO A		ORNE STREET, INTO FIRST AVENUE, STAMFORDHILL ROAD JOIN M4 PROCEED TO N2 AT O AND ALONG R34 VIA MELMOTH AND CONTINUE TO VRYHEID EAST ON R34 JOIN EID TAXI RANK AND RETURN.
	RETURN TRIP.		
	ALONG R66 VIA UMGENI ROAD,	GINGINDLOVU, INTO AND ALONG N2, JOIN M4	NTO STRETCH STREET, INTO R34 WEST, INTO AND ALONG R34 VIA MELMOTH, INTO AND 4 AT BALLITO, PROCEED ALONG M4 TO DURBAN, RIGHT INTO ARGYLE ROAD, LEFT INTO WARWICK AVENUE, RIGHT INTO ALICE STREET, LEFT INTO ALBERT STREET, UMGENI
		RIP IS THE FORWARD TRIP IN REVERSE SAVE	E AND EXCEPT WHERE ONE WAY STREETS IN CITY AREAS DO NOT ALLOW THIS E TO THAT OF THE FORWARD TRIP AND AS PRESCRIBED BY THE RELEVANT LOCAL
12.20	21004R2207TM1	0049736 - DURBAN TO HLUHLUWE	
	N2 AT BALLITO,		, INTO FIRST AVENUE / STAMFORDHILL ROAD INTO ARGYLE ROAD JOIN M4 PROCEED TO INTO MAIN ROAD HLULUWE, INTO HLULUWE TAXI RANK AND RETURN.
	RIGHT INTO ARC		ONG R22, INTO AND ALONG N2, JOIN M4 AT BALLITO; PROCEED ALONG M4 TO DURBAN, T INTO LEOPOLD STREET, RIGHT INTO WARWICK AVENUE, RIGHT INTO ALICE STREET, E STREET TAXI RANK
12.21	21004R2207W31	10049734 - DURBAN TO RICHARDS BAY	
	N2 AT BALLITO,		, INTO FIRST AVENUE / STAMFORDHILL ROAD INTO ARGYLE ROAD JOIN M4 PROCEED TO NG R34 (JOHN ROSS HIGHWAY), INTO AND ALONG BULLION ROAD, INTO KRUGER RAND
	ALONG N2, JOIN	M4 AT BALLITO, PROCEED ALONG M4 TO DU	), INTO AND ALONG BULLION ROAD, ALONG R34 (JOHN ROSS HIGHWAY), INTO AND JRBAN, RIGHT INTO ARGYLE ROAD, LEFT INTO UMGENI ROAD, RIGHT INTO LEOPOLD STREET, LEFT INTO ALBERT STREET, INTO UMGENI ROAD INTO CRABBE STREET TAXI

		transport		GAZETTE
2		Department:		
		Transport		REGION: ALL
	Signature Shall	Province of KwaZulu-Natal		REGION. ALL
12.22	21004R2207XJ10 FROM APPROVE	0049741 - DURBAN TO EMPANGENI ED TAXI RANK IN DURBAN TO APPROVED TAX	I RANKS IN EMPANGENI DIRECT AND RET	URN.
	N2 AT BALLITO,	STREET TAXI RANK, INTO OSBORNE STREET, INTO AND ALONG N2 TO R66, INTO AND ALON OSS HIGHWAY TO EMPANGENI "A" TAXI RANK	IG R66 BY PASSING GINGINDLOVU, INTO A	AD INTO ARGYLE ROAD JOIN M4 PROCEED TO LONG R102 TO EMPANGENI, LEFT INTO AND
	RETURN			
	AND ALONG N2,		O DURBAN, RIGHT INTO ARGYLE ROAD, LE	D ALONG R66 BY PASSING GINGINDLOVU, INTO EFT INTO UMGENI ROAD, RIGHT INTO LEOPOLD D UMGENI ROAD TO CRABBE STREET TAXI
	N2 AT BALLITO,	STREET TAXI RANK, INTO OSBORNE STREET, INTO AND ALONG N2 TO R66, INTO AND ALON SENI RAIL), TO "B" RANK EMPANGENI RAIL AND	IG R66 BY PASSING GINGINDLOVU INTO A	DAD INTO ARGYLE ROAD JOIN M4 PROCEED TO ND ALONG R102, INTO AND ALONG TANNER
	RETURN			
	N2, JOIN M4 AT INTO WARWICK	EMPANGENI RAIL INTO AND ALONG TANNER BALLITO, PROCEED ALONG M4 TO DURBAN, F AVENUE, RIGHT INTO ALICE STREET, LEFT IN	RIGHT INTO ARGYLE ROAD, INTO UMGENI	ROAD, RIGHT INTO LEOPOLD STREET, RIGHT
12.23		0049760 - DURBAN TO WELKOM.		
	HARRISMITH, IN	CARTWRIGHT FLATS TAXI RANK INTO AND AL( ITO AND ALONG N5 VIA BETHLEHEM, SENEKA WER ROAD TO CONSTANTIA / MOTHUSI ROAI	L, INTO AND ALONG R70 VIA VENTERSBEF	
	RETURN TRIP.			
	AND ALONG R70	NELKOM TAXI RANK INTO CONSTANTIA / MOT 0 VIA VENTERSBERG, INTO AND ALONG N5 VI. AD, ALICE STREET, LEFT INTO ALBERT STREE	A SENEKAL AND BETHLEHEM, INTO HARRI	AD, INTO AND ALONG R73 VIA VIRGINIA, INTO ISMITH, INTO AND ALONG N3 TO DURBAN, INTO
	ALTERNATIVEL	Y: VIA PINETOWN ON RETURN TRIPS TO DURE	BAN (DROP PASSENGERS ONLY).	
		TO N3 INTO AND ALONG M13 TO PINETOWN EY INTO AND ALONG N3 TO DURBAN INTO OL		TINTO CROMPTON STREET TO M13, JOIN N3 AT WRIGHT FLATS TAXI RANK.
	NB: RETURN JO			
		RIP IS THE FORWARD TRIP IN REVERSE SAVE UTE SHALL BE AS CLOSE AS POSSIBLE TO TH		IN CITY AREAS DO NOT ALLOW THIS WHER CRIBED BY THE RELEVANT LOCAL AUTHORITY.
12.24		0049759 - DURBAN TO QWA QWA ED TAXI RANK IN DURBAN TO APPROVED TAX 9.	I RANK IN QWAQWA DIRECT AND RETURN	I
		CARTWRIGHT FLATS TAXI RANK INTO AND ALI ROM HARRISMITH ALONG R712, INTO AND ALC		DPOLD STREET, INTO AND ALONG N3 TO ONG MAMPOI STREET TO QWAQWA TAXI RANK
		YINTO AND ALONG N3 TO R74, INTO AND AI T TO QWAQWA TAXI RANK AND RETURN.	ONG R74, TO R712, INTO AND ALONG R71	2, INTO AND ALONG R57 TO PHUTHADITJABA,
	RETURN TRIP.			
	ALONG N3 TO D	QWAQWA TAXI RANK INTO AND ALONG MAMP DURBAN, INTO OLD DUTCH ROAD, ALICE STRE	ET, LEFT INTO ALBERT STREET, INTO CAP	
		Y: VIA PINETOWN ON RETURN TRIPS TO DURE		
	M13, JOIN N3 AT CARTWRIGHT F	A TAXI RANKTO N3 INTO AND ALONG M13 T F PARADISE VALLEY INTO AND ALONG N3 TO I LATS TAXI RANK. RS TO BE PICKED UP IN PINETOWN.		
12.25	FROM CRABBE PROCEED TO N	10049731 - DURBAN TO MAHLABATHINI STREET TAXI RANK, INTO OSBORNE STREET, 2 AT BALLITO, INTO AND ALONG N2 TO R66, IP ULUNDI, INTO PRINCESS MAGOGO STREET T	TO AND ALONG R66 BY PASSING ESHOW	
	ESHOWE, INTO	STREET, RIGHT INTO WARWICK AVENUE, RIG	ED ALONG M4 TO DURBAN, RIGHT INTO AF	RGYLE ROAD, LEFT INTO UMGENI ROAD, RIGHT
12.26		0053699 - DURBAN TO GINGINDLOVU		
		ED TAXI RANK IN DURBAN TO APPROVED TAX		
	PROCEED TO N	CRABBE STREET TAXI RANK, INTO OSBORNE 2 AT BALLITO, PROCEED ALONG THE N2 TO R CONTINUE ALONG MAIN STREET TO GINGIND	258, INTO AND ALONG R258, INTO AND AL	
	RETURN TRIP.			
	DURBAN, RIGHT	GINGINDLOVU TAXI RANK INTO MAIN STREET, I INTO ARGYLE ROAD, LEFT INTO UMGENI RO NTO ALBERT STREET, INTO UMGENI ROAD TO	AD, RIGHT INTO LEOPOLD STREET, RIGHT	

		transport		GAZETTE
		Department:		LGKZNG10-2023-JUN
		Transport		
	ADDIALON SALIS	Province of KwaZulu-Natal		REGION: ALL
12.27		0049748 - DURBAN TO ESHOWE ED TAXI RANK IN DURBAN TO APPROVEI	) TAXI RANK IN ESHOWE DIRECT AND RETURI	ν.
	PROCEED TO N		IE STREET INTO FIRST AVENUE / STAMFORDH R66, INTO AND ALONG R66, TO ESHOWE, INTO	
	RETURN			
	BALLITO, PROCI	EED ALONG M4 TO DURBAN, RIGHT INTO	AND ALONG JOHN ROSS HIGHWAY, INTO ANI DARGYLE ROAD, LEFT INTO UMGENI ROAD, R ITO ALBERT STREET, UMGENI ROAD TO CRAB	
12.28	KZPRERC27280	38 - DURBAN TO STANDERTON.		
	STREET), INTO I INTO LYELL STR MBEKI DRIVE, IN	N3, PASS MOOI RIVER OFF RAMP AND T REET, LYELL STREET BECOMES N11, PA		
	RETURN ROUTE	-		
	TAMBO STREET MENTIONED BE	, LEFT TO N11 OFF RAMP AND TURN LEI	TO MONANI MASIYELA STREET, LEFT TO VRY FT TO R103, PASS ROOSBOM AND COLENSO O D, INTO JOHANNES NKOSI (ALICE STREET), LE	OFF RAMP AND LEFT TO N3, PASS ALL PLACES
12.29	KZPRERC27282	83 - DURBAN TO WITBANK.		
	STREET), INTO I INTO LYELL STR	N3, PASS MOOI RIVER OFF RAMP AND T REET, LYELL STREET BECOMING N11, PA	JRN RIGHT TO R103, PASS COLENSO, PASS R SS LADYSMITH, PASS NEWCASTLE, PASS CH	IES INGUCE, RIGHT DAVID WEBSTER (LEOPOLD OOSBOM OFF RAMP AND TURN RIGHT TO N11, ARLESTOWN, PASS VOLKSRUST, PASS TO BEAUTY AVENUE, TO DUVAN TAXI RANK IN
	RETURN ROUTE	Ξ.		
	AND LEFT TO R	103, PASS ROOSBOM AND COLENSO OF	ŚTREET, LEFT TO R544, RIGHT TO M35, LEFT F RAMP AND LEFT TO N3, LEFT TO OLD DUTCI MNGENI ROAD, LEFT TO CRABBE STREET TAX	H ROAD, INTO JOHANNES NKOSI (ALICE
12.30	KZPRERC27285	77 - DURBAN TO VEREENIGING		
	STREET), INTO I	N3, PASS PIETERMARITZBURG, PASS MO	NUE, BECOMES EPSOM ROAD, WHICH BECOM DOI RIVER, PASS HARRISMITH, PASS WARDEN TO VEREENIGING TAXI RANK (RS022) AND RE	
	RETURN ROUTE			
		EFT TO OLD DUTCH ROAD, INTO JOHANI		ABOVE MENTIONED PLACES THAT ARE ON THE (ALBERT STREET), INTO UMGENI ROAD, LEFT TO

		<b>transport</b> Department: Transport Province of KwaZulu-Natal		GAZETTE LGKZNG10-2023-JUN REGION: ALL		
1)	Application Nur	nber: APP0156926	2)	Gazette Number: LGKZNG10-2023-JUN		
3)	Applicant: BQ N ID NO. 5311165	IZUZA	4)	Applicant Address: SUITE 32 UMNGENI CENTRE 273 UMNGENI ROAD DURBAN 4001		
5)	Existing Licence ID NO. NOT APP	e Holder: NOT APPLICABLE <sup>2</sup> LICABLE	6)	Existing Licence Holder Address: NOT APPLICABLE		
7) 9) 11)	Type of applicat Vehicle Type: M Region: DURBA		8) 10)	<b>Operating Licence Number:</b> NOTAVAILABLE 1 X 15 (SEATED) + 0 (STANDING)		
, 12.1		0049758 - DURBAN TO JOHANNESBURG		RG TO PARK CITY TAXI RANK NO. 2 DIRECT AND RETURN.		
	ALONG N3 BY P. TROY STREET, RETURN TRIP. ROUTE: FROM V AND ALONG M2	ASSING PIETERMARTIZBURG, HARRISMITH TO M2 WE PLAIN STREET, WANDERERS STREET, TO WANDERER VANDERERS STREET TAXI RANK INTO PLAIN STREET, EAST, INTO AND ALONG N3 PASSING HARRISMITH, AN	ST JOHANNES S STREET TA TROY STREE	T, ANDERSON STREET, INTO AND ALONG HARROW ROAD, INTO RITZBURG TO DURBAN, INTO OLD DUTCH ROAD, ALICE STREET,		
12.2	FROM CARTWRIGHT FLATS TAXI RANK, INTO UMGENI ROAD TURN INTO ARGYLE ROAD AND JOIN M4 PROCEED TO N2 AT BALLITO, PROCEED					
	N2 INTO AND ALONG R74 BY PASSING STANGER TO KRANSKOP, RIGHT INTO MAIN ROAD KRANSKOP TO KRANSKOP TAXI RANK AND RETURN. FROM KRANSKOP TAXI RANK, INTO MAIN ROAD, INTO AND ALONG R74 BY PASSING STANGER, INTO AND ALONG N2, JOIN M4 AT BALLITO, PROCEE ALONG M4 TO DURBAN, RIGHT INTO ARGYLE ROAD, LEFT INTO UMGENI ROAD, RIGHT INTO LEOPOLD STREET, RIGHT INTO MARWICK AVENUE, RI INTO ALICE STREET, LEFT INTO ALBERT STREET TO CARTWRIGHT FLATS TAXI RANK.					
12.3	INTO ALICE STREET, LEFT INTO ALBERT STREET TO CARTWRIGHT FLATS TAXLRANK. 21004R21004R20049746 - DURBAN TO MANGUZA FROM APPROVED TAXLRANKS IN DURBAN TO APPROVED TAXLRANKS IN MANGUZA DIRECT AND RETURN.					
	FROM CARTWRIGHT FLATS TAXI RANK INTO UMGENI ROAD TURN INTO ARGYLE ROAD AND JOIN M4 PROCEED TO N2 AT BALLITO, INTO AND ALONG N2, INTO AND ALONG R38, INTO AND ALONG R38 BY PASSING JOZINI INTO AND ALONG R22 TO KWANGWANASE, INTO MAIN ROAD KWANGWANASE TO KWANGWANASE TAXI RANK AND RETURN.					
	RETURN					
	BALLITO, PROC		REET, LEFT IN	ND ALONG R38 PASSING JOZINI, INTO AND ALONG N2, JOIN M4 AT TO UMGENI ROAD, RIGHT INTO LEOPOLD STREET, RIGHT INTO ARTWRIGHT FLATS TAXI RANK.		
12.4		21004R21004R00049751 - DURBAN TO PONGOLA APPROVED TAXI RANKS IN DURBAN TO APPROVED TAXI RANKS IN PONGOLA DIRECT AND RETURN.				
	FROM CARTWR PONGOLA, TUR	IGHT FLATS TAXI RANK, INTO UMGENI ROAD, INTO AR NING INTO PONGOLA TAXI RANK AND RETURN.	GYLE ROAD J	IOIN M4 PROCEED TO N2 AT BALLITO, INTO AND ALONG N2 TO		
	RETURN					
	UMGENI ROAD,			ALONG M4 TO DURBAN, RIGHT INTO ARGYLE ROAD, LEFT INTO GHT INTO ALICE STREET LEFT INTO ALBERT STREET, INTO		
12.5	21004R21004R0	0049757 - DURBAN TO FICKSBURG ED TAXI RANK IN DURBAN TO APPROVED TAXI RANK II	N FICKSBURG	DIRECT AND RETURN		
	HARRISMITH IN		RIESBERG, IN	IGHT INTO AND ALONG LEOPOLD STREET INTO AND ALONG N3 TC NTO AND ALONG R26 TO FICKSBURG, INTO MC CABE STREET, INTO		
	RETURN TRIP.					
	FICKSBURG, INT	FICKSBURG TAXI RANK INTO AND ALONG TOORN STRE TO AND ALONG R712 TO HARRISMITH INTO AND ALONG CARTWRIGHT FLATS TAXI RANK.	EET, INTO MC G N3 TO DURI	CABE STREET INTO AND ALONG R26, INTO AND ALONG R711 VIA BAN, INTO OLD DUTCH ROAD, ALICE STREET, LEFT INTO ALBERT		
	FROM FICKSBU M13, JOIN N3 AT CARTWRIGHT F		TOWN INTO A	ERS ONLY): IND ALONG OLD MAIN ROAD RIGHT INTO CROMPTON STREET TO JTCH ROAD, ALICE STREET LEFT INTO ALBERT STREET TO		
12.6		0049761 - CHARTER SERVICE: DINTS WITHIN THE PROVINCE OF KZN ONLY. NO PICKIN	NG UP OR SE	TTING DOWN OF PASSENGERS EN ROUTE.		
12.7	FROM CRABBE			NUE / STAMFORDHILL ROAD INTO ARGYLE ROAD JOIN M4 AND ALONG R618 TO TAXI RANK AT HLABISA AND RETURN.		
	ROAD, LEFT INT	TAXI RANK INTO AND ALONG R618, INTO AND ALONG I O UMGENI ROAD, RIGHT INTO LEOPOLD STREET, RIGI NI ROAD TO CRABBE STREET TAXI RANK.	N2, JOIN M4 A HT INTO WAR	IT BALLITO, PROCEED ALONG M4 TO DURBAN, RIGHT INTO ARGYL WICK AVENUE, RIGHT INTO ALICE STREET, LEFT INTO ALBERT		

		transport		
		Transport		
	Autor Autor	Province of KwaZulu-Nata	I	REGION: ALL
12.8	21004R2100BF1	0049739 - DURBAN TO LADYSMITH/ EM	NAMBITHI	
				DAD, UMGENI ROAD INTO LEOPOLD STREET, JOIN JRN AT QUEEN STREET TO LADYSMITH TAXI RANK
	OLD DUTCH RO	AD, ALICE STREET, LEFT INTO ALBERT	NTO N11, INTO AND ALONG R103, JOIN N3 AT C I STREET, UMGENI ROAD TO CRABBE STREET	COLENSO, INTO AND ALONG N3 TO DURBAN, INTO TAXI RANK.
12.9			ED TAXI RANK IN MANDINI DIRECT AND RETUR	N
	ALONG N2 UNTI		RNALL TO R102, INTO AND ALONG R102 TO R2	JOIN M4 PROCEED TO N2 AT BALLITO, INTO AND 58 INTO MANDINI, INTO AND ALONG MAIN ROAD
	RETURN TRIP.			
	ALONG R245, IN	ITO N2, JOIN M4 AT BALLITO, PROCEED	MAIN ROAD FROM AMATIKULU, INTO R258, INT D ALONG M4 TO DURBAN, RIGHT INTO ARGYLE IGHT INTO ALICE STREET, LEFT INTO ALBERT :	ROAD, LEFT INTO UMGENI ROAD, RIGHT INTO
12.10	21004R2100F510	0049737 - DURBAN TO NEWCASTLE		
	ALONG N3 AND		AND ALONG R103, INTO AND ALONG N11 TO N	DAD AND TURN INTO LEOPOLD STREET, INTO AND NEWCASTLE, TURN INTO ALLEN STREET, INTO
			STREET, INTO KIRKLAND STREET, INTO ALLEN DURBAN, INTO OLD DUTCH ROAD, ALICE STRE	STREET, INTO AND ALONG N11, INTO AND ALONG ET
12.11			ED TAXI RANK IN STANGER DIRECT AND RE TU	URN
	ROUTE: FROM ( UMHLALI, JOIN I AND RETURN.	CARTWRIGHT FLATS TAXI RANK INTO U R102 VIA SHAKASKRAAL TURN INTO CI	JMGENI ROAD TURN INTO ARGYLE ROAD AND HIEF ALBERT LUTHULI STREET INTO BALCOME	JOIN M4, INTO AND ALONG M4, INTO R214 VIA 3E ROAD TO KWA DUKUZA/STANGER TAXI RANK
	RETURN TRIP.			
	INTO R214 VIA U	JMHLALI , INTO AND ALONG M4 TO DUF		THULI STREET, JOIN THE R102 VIA SHAKASKRAAL, II ROAD, RIGHT INTO LEOPOLD STREET, RIGHT IT FLATS TAXI RANK.
12.12		0049749 - DURBAN TO MKUZE ED TAXI RANK IN DURBAN TO APPROV	ED TAXI RANK IN MKUZE DIRECT AND RETURN	۹.
			ROAD TURN INTO ARGYLE ROAD AND JOIN M4 NUE TO MKUZE TAXI RANK AND RETURN.	PROCEED TO N2 AT BALLITO, INTO AND ALONG
	RETURN			
	RIGHT INTO AR			BALLITO, PROCEED ALONG M4 TO DURBAN, WARWICK AVENUE, RIGHT INTO ALICE STREET,
12.13		0049743 - DURBAN TO MELMOTH ED TAXI RANKS IN DURBAN TO APPRO	VED TAXI RANK IN MELMOTH DIRECT AND RET	TURN.
				DAD INTO ARGYLE ROAD JOIN M4 PROCEED TO N2 STREET TO MELMOTH TAXI RANK AND RETURN.
	RETURN			
	DURBAN, RIGHT			OIN M4 AT BALLITO; PROCEED ALONG M4 TO GHT IN TO WARWICK AVENUE, RIGHT INTO ALICE
12.14		0049740 - DURBAN TO GINGINDLOVU		
			ED TAXI RANK IN GINGINDLOVU DIRECT AND F	
	ROAD JOIN M4 I	PROCEED TO N2 AT BALLITO, PROCEE	RANK, INTO OSBORNE STREET, INTO FIRST A' D ALONG THE N2 TO R258, INTO AND ALONG F EET TO GINGINDLOVU TAXI RANK AND RETURI	R258, INTO AND ALONG ROAD R102 TO MAIN
	BALLITO, PROC	EED ALONG M4 TO DURBAN, RIGHT IN	K INTO MAIN STREET, INTO AND ALONG R102, TO ARGYLE ROAD, LEFT INTO UMGENI ROAD, INTO ALBERT STREET, INTO UMGENI ROAD TO	RIGHT INTO LEOPOLD STREET, RIGHT INTO

		transport		GAZETTE
275		Department:		
1		Transport		LGKZNG10-2023-JUN
	ALTER ALTER	Province of KwaZulu-Natal		REGION: ALL
12.15			TAXI RANK IN MTUBATUBA DIRECT AND RETU	JRN
	PROCEED TO N	2 AT BALLITO, INTO AND ALONG N2 TO BH	SBORNE STREET INTO FIRST AVENUE / STAM IOBOZA ROAD (MTUBATUBA) INTO AND ALON NTO AND ALONG NYATHI ROAD TO MTUBATU	
	RETURN TRIP.			
	INTO AND ALON	IG BHOBOZA ROAD, INTO AND ALONG N2,		S ROAD, INTO AND ALONG RIVERVIEW ROAD, O DURBAN, RIGHT INTO ARGYLE ROAD, LEFT E STREET, LEFT INTO ALBERT STREET,
12.16	FROM APPROVE	049752 - DURBAN TO NONGOMA ED TAXI RANK IN DURBAN TO APPROVED 1	TAXI RANK IN NONGOMA .	
	FORWARD TRIP			
	M4 PROCEED TO		R66, INTO AND ALONG R66 BY PASSING ESH	IFORDHILL ROAD INTO ARGYLE ROAD AND JOIN IOWE, INTO AND ALONG R34, TURN TO R66 TO
	RETURN TRIP.			
	AND ALONG N2,	JOIN M4 AT BALLITO, PROCEED ALONG M		O AND ALONG R66 BY PASSING ESHOWE, INTO EFT INTO UMGENI ROAD, RIGHT INTO LEOPOLD GENI ROAD, TO CRABBE STREET TAXI RANK.
12.17	21004R2207BP10	0049733 - DURBAN TO DUNDEE		
	N3 AND PROCEE		NG R103, JOIN N11 PROCEED TO R692 TO DU	D, UMGENI ROAD INTO LEOPOLD STREET JOIN INDEE INTO AND ALONG R68, INTO DUNDEE
			8, INTO AND ALONG R692, INTO AND ALONG I ROAD, ALICE STREET, LEFT INTO ALBERT ST	
12.18		0049745 - DURBAN TO BABANANGO ED TAXI RANK IN DURBAN TO APPROVED 1	TAXI RANK IN BABANANGO DIRECT AND RETU	JRN.
			AD TURN INTO ARGYLE ROAD AND JOIN M4 P ONG R68 TO TAXI RANK AT BABANANGO ANE	ROCEED TO N2 AT BALLITO, INTO AND ALONG ) RETURN.
	RETURN TRIP			
	INTO ARGYLE R		TO LEOPOLD STREET, RIGHT INTO WARWICK	LITO; PROCEED ALONG M4 TO DURBAN, RIGHT AVENUE, RIGHT INTO ALICE STREET, LEFT
12.19			TAXI RANK IN VRYHEID DIRECT AND RETURN	
	BALLITO INTO A		INTO AND ALONG R34 VIA MELMOTH AND CO	FORDHILL ROAD JOIN M4 PROCEED TO N2 AT NTINUE TO VRYHEID EAST ON R34 JOIN
	RETURN TRIP.			
	ALONG R66 VIA UMGENI ROAD,	GINGINDLOVU, INTO AND ALONG N2, JOIN		NTO AND ALONG R34 VIA MELMOTH, INTO AND IRBAN, RIGHT INTO ARGYLE ROAD, LEFT INTO REET, LEFT INTO ALBERT STREET, UMGENI
		RIP IS THE FORWARD TRIP IN REVERSE SA	AVE AND EXCEPT WHERE ONE WAY STREETS BLE TO THAT OF THE FORWARD TRIP AND AS	
12.20	21004R2207TM1	0049736 - DURBAN TO HLUHLUWE		
	N2 AT BALLITO,		EET, INTO FIRST AVENUE / STAMFORDHILL RO VE INTO MAIN ROAD HLULUWE, INTO HLULUW	DAD INTO ARGYLE ROAD JOIN M4 PROCEED TO /E TAXI RANK AND RETURN.
	RIGHT INTO ARC		GHT INTO LEOPOLD STREET, RIGHT INTO WA	T BALLITO; PROCEED ALONG M4 TO DURBAN, RWICK AVENUE, RIGHT INTO ALICE STREET,
12.21	21004R2207W31	0049734 - DURBAN TO RICHARDS BAY		
	N2 AT BALLITO,			DAD INTO ARGYLE ROAD JOIN M4 PROCEED TO ALONG BULLION ROAD, INTO KRUGER RAND
	ALONG N2, JOIN	M4 AT BALLITO, PROCEED ALONG M4 TO	DAD, INTO AND ALONG BULLION ROAD, ALON DURBAN, RIGHT INTO ARGYLE ROAD, LEFT I CE STREET, LEFT INTO ALBERT STREET, INTO	NTO UMGENI ROAD, RIGHT INTO LEOPOLD

		transport	GAZETTE		
4		Department:	LGKZNG10-2023-JUN		
4	Romanie Roma	Transport <b>Province of KwaZulu-Natal</b>	REGION: ALL		
12.22		0049741 - DURBAN TO EMPANGENI ED TAXI RANK IN DURBAN TO APPROVED TAX	XI RANKS IN EMPANGENI DIRECT AND RETURN.		
	N2 AT BALLITO,	STREET TAXI RANK, INTO OSBORNE STREET INTO AND ALONG N2 TO R66, INTO AND ALO OSS HIGHWAY TO EMPANGENI "A" TAXI RANI	, INTO FIRST AVENUE / STAMFORDHILL ROAD INTO ARGYLE ROAD JOIN M4 PROCEED TO NG R66 BY PASSING GINGINDLOVU, INTO ALONG R102 TO EMPANGENI, LEFT INTO AND < AND RETURN.		
	RETURN				
	AND ALONG N2	, JOIN M4 AT BALLITO, PROCEED ALONG M4 1	OSS HIGHWAY, RIGHT INTO R102, INTO AND ALONG R66 BY PASSING GINGINDLOVU, INTO TO DURBAN, RIGHT INTO ARGYLE ROAD, LEFT INTO UMGENI ROAD, RIGHT INTO LEOPOLD STREET, LEFT INTO ALBERT STREET, INTO UMGENI ROAD TO CRABBE STREET TAXI		
	N2 AT BALLITO,		, INTO FIRST AVENUE / STAMFORDHILL ROAD INTO ARGYLE ROAD JOIN M4 PROCEED TO NG R66 BY PASSING GINGINDLOVU INTO AND ALONG R102, INTO AND ALONG TANNER D RETURN.		
	RETURN				
	N2, JOIN M4 AT INTO WARWICK	BALLITO, PROCEED ALONG M4 TO DURBAN, AVENUE, RIGHT INTO ALICE STREET, LEFT I	R ROAD, INTO AND ALONG R102, INTO AND ALONG R66 BY PASSING GINGINDLOVU, INTO RIGHT INTO ARGYLE ROAD, INTO UMGENI ROAD, RIGHT INTO LEOPOLD STREET, RIGHT NTO ALBERT STREET, INTO UMGENI ROAD TO CRABBE STREET TAXI RANK.		
12.23	21004R7100MF1	0049760 - DURBAN TO WELKOM.			
	HARRISMITH, IN		ONG UMGENI ROAD, RIGHT INTO AND ALONG LEOPOLD STREET INTO AND ALONG N3 TO AL, INTO AND ALONG R70 VIA VENTERSBERG, INTO AND ALONG R73 VIA VIRGINIA INTO D TO TAXI RANK IN WELKOM AND RETURN.		
	RETURN TRIP.				
	AND ALONG R7		THUSI ROAD, INTO AND ALONG POWER ROAD, INTO AND ALONG R73 VIA VIRGINIA, INTO IA SENEKAL AND BETHLEHEM, INTO HARRISMITH, INTO AND ALONG N3 TO DURBAN, INTO ET, INTO CARTWRIGHT FLATS TAXI RANK.		
	ALTERNATIVELY: VIA PINETOWN ON RETURN TRIPS TO DURBAN (DROP PASSENGERS ONLY).				
			N INTO AND ALONG OLD MAIN ROAD RIGHT INTO CROMPTON STREET TO M13, JOIN N3 AT LD DUTCH ROAD, ALICE STREET TO CARTWRIGHT FLATS TAXI RANK.		
	NB: RETURN JO THE RETURN TH	RIP IS THE FORWARD TRIP IN REVERSE SAVE	E AND EXCEPT WHERE ONE WAY STREETS IN CITY AREAS DO NOT ALLOW THIS WHER HAT OF THE FORWARD TRIP AND AS PRESCRIBED BY THE RELEVANT LOCAL AUTHORITY.		
12.24		0049759 - DURBAN TO QWA QWA ED TAXI RANK IN DURBAN TO APPROVED TAX	XI RANK IN QWAQWA DIRECT AND RETURN		
			ONG UMGENI ROAD, INTO AND ALONG LEOPOLD STREET, INTO AND ALONG N3 TO ONG R57 TO PHUTHADITJABA INTO AND ALONG MAMPOI STREET TO QWAQWA TAXI RANK		
	MAMPOI STREE	YINTO AND ALONG N3 TO R74, INTO AND A T TO QWAQWA TAXI RANK AND RETURN.	LONG R74, TO R712, INTO AND ALONG R712, INTO AND ALONG R57 TO PHUTHADITJABA,		
	RETURN TRIP.				
	ALONG N3 TO D	DURBAN, INTO OLD DUTCH ROAD, ALICE STRI	20I STREET, INTO AND ALONG R57, INTO AND ALONG R712 TO HARRISMITH, INTO AND EET, LEFT INTO ALBERT STREET, INTO CARTWRIGHT FLATS TAXI RANK.		
	ALTERNATIVEL	Y: VIA PINETOWN ON RETURN TRIPS TO DUR	BAN (DROP PASSENGERS ONLY).		
	M13, JOIN N3 AT CARTWRIGHT F		TO PINETOWN INTO AND ALONG OLD MAIN ROAD RIGHT INTO CROMPTON STREET TO DURBAN INTO OLD DUTCH ROAD, ALICE STREET LEFT INTO ALBERT STREET TO		
12.25	FROM CRABBE PROCEED TO N		, INTO FIRST AVENUE / STAMFORDHILL ROAD INTO ARGYLE ROAD AND JOIN M4 NTO AND ALONG R66 BY PASSING ESHOWE, INTO AND ALONG R34, RIGHT INTO AND O ULUNDI TAXI RANK AND RETURN.		
	ESHOWE, INTO	AND ALONG N2, JOIN M4 AT BALLITO, PROCE STREET, RIGHT INTO WARWICK AVENUE, RIG	INTO AND ALONG R66, INTO AND ALONG R34, INTO AND ALONG R66 BY PASSING EED ALONG M4 TO DURBAN, RIGHT INTO ARGYLE ROAD, LEFT INTO UMGENI ROAD, RIGHT GHT INTO ALICE STREET, LEFT INTO ALBERT STREET, INTO UMGENI ROAD TO CRABBE		
12.26	2206LS22071P1	0053699 - DURBAN TO GINGINDLOVU			
	FROM APPROVE	ED TAXI RANK IN DURBAN TO APPROVED TA	KI RANK IN GINGINDLOVU DIRECT AND RETURN.		
	PROCEED TO N		STREET, INTO FIRST AVENUE/STAMFORDHILL ROAD INTO ARGYLE ROAD JOIN M4 R258, INTO AND ALONG R258, INTO AND ALONG ROAD R102 TO MAIN STREET, DLOVU TAXI RANK AND RETURN.		
	RETURN TRIP.				
	DURBAN, RIGHT		, INTO AND ALONG R258, INTO N2, JOIN M4 AT BALLITO; PROCEED ALONG M4 TO )AD, RIGHT INTO LEOPOLD STREET, RIGHT INTO WARWICK AVENUE, RIGHT INTO ALICE O CRABBE STREET TAXI RANK.		

		transport Department: Transport		GAZETTE LGKZNG10-2023-JUN REGION: ALL
	ANNUAR SANK	Province of KwaZulu-Natal		REGION. ALL
12.27		0049748 - DURBAN TO ESHOWE ED TAXI RANK IN DURBAN TO APPROVED TAX	I RANK IN ESHOWE DIRECT AND RETURN.	
	PROCEED TO N	STREET TAXI RANK, LEFT INTO OSBORNE ST 2 AT BALLITO, CONTINUE ALONG N2 TO R66, D TO ESHOWE TAXI RANK AND RETURN.		
	RETURN			
	BALLITO, PROCI	TAXI RANK INTO OSBORNE ROAD, INTO AND EED ALONG M4 TO DURBAN, RIGHT INTO ARC IUE, RIGHT INTO ALICE STREET, LEFT INTO A	YLE ROAD, LEFT INTO UMGENI ROAD, RIG	
12.28	KZPRERC27280	38 - DURBAN TO STANDERTON.		
	STREET), INTO I INTO LYELL STR MBEKI DRIVE, IN		RIGHT TO R103, PASS COLENSO, PASS RO WCASTLE, LEFT TO ADELADE TAMBO STR	
	RETURN ROUTE	i.		
	TAMBO STREET MENTIONED BE	RTON TAXI RANK IN BURGER STREET, INTO M , LEFT TO N11 OFF RAMP AND TURN LEFT TO FORE ON N3, LEFT TO OLD DUTCH ROAD, INT , LEFT TO CRABBE STREET TAXI RANK.	R103, PASS ROOSBOM AND COLENSO OF	F RAMP AND LEFT TO N3, PASS ALL PLACES
12.29	KZPRERC27282	83 - DURBAN TO WITBANK.		
	STREET), INTO I INTO LYELL STR		RIGHT TO R103, PASS COLENSO, PASS RO ADYSMITH, PASS NEWCASTLE, PASS CHAP	
	RETURN ROUTE	E.		
	AND LEFT TO R	AXI RANK IN WITBANK, LEFT TO BEAUTY STR 103, PASS ROOSBOM AND COLENSO OFF RAI TO INGCUCE (ALBERT STREET), INTO UMNGE	IP AND LEFT TO N3, LEFT TO OLD DUTCH I	ROAD, INTO JOHANNES NKOSI (ALICE
12.30	KZPRERC27285	77 - DURBAN TO VEREENIGING		
	STREET), INTO I	E ROAD TAXI RANK, LEFT TO FIRST AVENUE, N3, PASS PIETERMARITZBURG, PASS MOOI R ZOG STREET, LEFT TO UNION STREET, TO VI	VER, PASS HARRISMITH, PASS WARDEN, I	
	RETURN ROUTE	1		
		EFT TO OLD DUTCH ROAD, INTO JOHANNES N		ABOVE MENTIONED PLACES THAT ARE ON THE LBERT STREET), INTO UMGENI ROAD, LEFT TO

		<b>transport</b> Department: Transport Province of KwaZulu-Natal		GAZETTE LGKZNG10-2023-JUN REGION: ALL
	and and			
1) 3)	Applicant: M KH ID NO. 59011057		2) 4)	Gazette Number: LGKZNG10-2023-JUN Applicant Address: SUITE32 UMNGENI CENTRE 273 UMNGENI ROAD DURBAN
5)	Existing Licence ID NO. NOT APF	B Holder: NOT APPLICABLE PLICABLE	6)	4001 Existing Licence Holder Address: NOT APPLICABLE
7) 9) 11)	Type of applicat Vehicle Type: M Region: DURBA		8) 10)	<b>Operating Licence Number:</b> NOTAVAILABLE 1 X 15 (SEATED) + 0 (STANDING)
12.1		)049758 - DURBAN TO JOHANNESBURG ED TAXI RANK IN DURBAN TO WANDERERS STREET, JC	HANNESBUF	RG TO PARK CITY TAXI RANK NO. 2 DIRECT AND RETURN.
	ALONG N3 BY P	RABBE STREET / OSBORNE STREET TAXI RANK INTO F ASSING PIETERMARTIZBURG, HARRISMITH TO M2 WES PLAIN STREET, WANDERERS STREET, TO WANDERERS	ST JOHANNES	IE, EPSOME ROAD, UMGENI ROAD, LEOPOLD STREET, INTO AND BBURG, INTO AND ALONG HARROW ROAD, ANDERSON STREET, XI RANK JOHANNESBURG AND RETURN.
	AND ALONG M2		D PIETERMAR	T, ANDERSON STREET, INTO AND ALONG HARROW ROAD, INTO RITZBURG TO DURBAN, INTO OLD DUTCH ROAD, ALICE STREET, FET TAXI RANK.
12.2	21004R21004R00 FROM CARTWR	0049732 - DURBAN TO KRANSKOP IGHT FLATS TAXI RANK, INTO UMGENI ROAD TURN INT	O ARGYLE R	OAD AND JOIN M4 PROCEED TO N2 AT BALLITO, PROCEED ALONG ROAD KRANSKOP TO KRANSKOP TAXI RANK AND RETURN.
	ALONG M4 TO D	OP TAXI RANK, INTO MAIN ROAD, INTO AND ALONG R74 URBAN, RIGHT INTO ARGYLE ROAD, LEFT INTO UMGEN EET, LEFT INTO ALBERT STREET TO CARTWRIGHT FLA	VI ROAD, RIG	S STANGER, INTO AND ALONG N2, JOIN M4 AT BALLITO, PROCEED HT INTO LEOPOLD STREET, RIGHT INTO WARWICK AVENUE, RIGHT IK.
12.3		)049746 - DURBAN TO MANGUZA ED TAXI RANKS IN DURBAN TO APPROVED TAXI RANKS	IN MANGUZ	A DIRECT AND RETURN.
	N2, INTO AND A			AAD AND JOIN M4 PROCEED TO N2 AT BALLITO, INTO AND ALONG ING R22 TO KWANGWANASE, INTO MAIN ROAD KWANGWANASE
	RETURN			
	BALLITO, PROCI		EET, LEFT IN	ND ALONG R38 PASSING JOZINI, INTO AND ALONG N2, JOIN M4 AT TO UMGENI ROAD, RIGHT INTO LEOPOLD STREET, RIGHT INTO RTWRIGHT FLATS TAXI RANK.
12.4		0049751 - DURBAN TO PONGOLA I RANKS IN DURBAN TO APPROVED TAXI RANKS IN POI	NGOLA DIRE	CT AND RETURN.
	PONGOLA, TURI	IGHT FLATS TAXI RANK, INTO UMGENI ROAD, INTO ARG NING INTO PONGOLA TAXI RANK AND RETURN.	GYLE ROAD J	OIN M4 PROCEED TO N2 AT BALLITO, INTO AND ALONG N2 TO
	RETURN			
	UMGENI ROAD, CARTWRIGHT F	RIGHT INTO LEOPOLD STREET, RIGHT INTO WARWICK LATS TAXI RANK.		ALONG M4 TO DURBAN, RIGHT INTO ARGYLE ROAD, LEFT INTO 3HT INTO ALICE STREET LEFT INTO ALBERT STREET, INTO
12.5		0049757 - DURBAN TO FICKSBURG ED TAXI RANK IN DURBAN TO APPROVED TAXI RANK IN	FICKSBURG	DIRECT AND RETURN
	HARRISMITH IN		RIESBERG, IN	GHT INTO AND ALONG LEOPOLD STREET INTO AND ALONG N3 TO ITO AND ALONG R26 TO FICKSBURG, INTO MC CABE STREET, INTO
	RETURN TRIP.			
	FICKSBURG, INT			CABE STREET INTO AND ALONG R26, INTO AND ALONG R711 VIA 3AN, INTO OLD DUTCH ROAD, ALICE STREET, LEFT INTO ALBERT
	FROM FICKSBUI M13, JOIN N3 AT CARTWRIGHT F		OWN INTO A	RS ONLY): ND ALONG OLD MAIN ROAD RIGHT INTO CROMPTON STREET TO JTCH ROAD, ALICE STREET LEFT INTO ALBERT STREET TO
12.6		0049761 - CHARTER SERVICE: INTS WITHIN THE PROVINCE OF KZN ONLY. NO PICKIN	G UP OR SET	TING DOWN OF PASSENGERS EN ROUTE.

		transport	GAZETTE LGKZNG10-2023-JUN
Ę		Transport <b>Province of KwaZulu-Natal</b>	REGION: ALL
12.7	FROM CRABBE	0049753 - DURBAN TO HLABISA STREET TAXI RANK LEFT INTO OSBORNE ST 2 AT BALLITO, INTO AND ALONG N2 TO R618	REET, INTO FIRST AVENUE / STAMFORDHILL ROAD INTO ARGYLE ROAD JOIN M4 AT MTUBATUBA, INTO AND ALONG R618 TO TAXI RANK AT HLABISA AND RETURN.
	ROAD, LEFT INT		D ALONG N2, JOIN M4 AT BALLITO, PROCEED ALONG M4 TO DURBAN, RIGHT INTO ARGYLE REET, RIGHT INTO WARWICK AVENUE, RIGHT INTO ALICE STREET, LEFT INTO ALBERT
12.8	21004R2100BF1	0049739 - DURBAN TO LADYSMITH/ EMNAMB	ITHI
	N3 AND PROCE AND RETURN.		T INTO FIRST AVENUE, JOIN EPSOME ROAD, UMGENI ROAD INTO LEOPOLD STREET, JOIN ENSO JOIN N11 INTO LADYSMITH AND TURN AT QUEEN STREET TO LADYSMITH TAXI RANK
	OLD DUTCH RO	AD, ALICE STREET, LEFT INTO ALBERT STRE	11, INTO AND ALONG R103, JOIN N3 AT COLENSO, INTO AND ALONG N3 TO DURBAN, INTO EET, UMGENI ROAD TO CRABBE STREET TAXI RANK.
12.9		10049742 - DURBAN TO MANDENI ED TAXI RANK IN DURBAN TO APPROVED TA 9.	XI RANK IN MANDINI DIRECT AND RETURN
	ALONG N2 UNTI		NI ROAD TURN INTO ARGYLE ROAD AND JOIN M4 PROCEED TO N2 AT BALLITO, INTO AND . TO R102, INTO AND ALONG R102 TO R258 INTO MANDINI, INTO AND ALONG MAIN ROAD NK AND RETURN.
	RETURN TRIP.		
	ALONG R245, IN	ITO N2, JOIN M4 AT BALLITO, PROCEED ALO	ROAD FROM AMATIKULU, INTO R258, INTO AND ALONG R102 VIA DARNALL INTO AND NG M4 TO DURBAN, RIGHT INTO ARGYLE ROAD, LEFT INTO UMGENI ROAD, RIGHT INTO NTO ALICE STREET, LEFT INTO ALBERT STREET TO CARTWRIGHT FLATS TAXI RANK.
12.10		0049737 - DURBAN TO NEWCASTLE	
	ALONG N3 AND		T, INTO FIRST AVENUE INTO EPSOME ROAD AND TURN INTO LEOPOLD STREET, INTO AND ALONG R103, INTO AND ALONG N11 TO NEWCASTLE, TURN INTO ALLEN STREET, INTO E TAXI RANK AND RETURN.
	R103, JOIN N3 A	T COLENSO, INTO AND ALONG N3 TO DURB	T, INTO KIRKLAND STREET, INTO ALLEN STREET, INTO AND ALONG N11, INTO AND ALONG NN, INTO OLD DUTCH ROAD, ALICE STREET
12.11			XI RANK IN STANGER DIRECT AND RE TURN
			NI ROAD TURN INTO ARGYLE ROAD AND JOIN M4, INTO AND ALONG M4, INTO R214 VIA LBERT LUTHULI STREET INTO BALCOMBE ROAD TO KWA DUKUZA/STANGER TAXI RANK
	RETURN TRIP.		
	INTO R214 VIA L INTO WARWICK	JMHLALI , INTO AND ALONG M4 TO DURBAN, AVENUE, RIGHT INTO ALICE STREET LEFT I	LCOMBE ROAD, INTO CHIEF ALBERT LUTHULI STREET, JOIN THE R102 VIA SHAKASKRAAL, INTO ARGYLE ROAD, LEFT INTO UMGENI ROAD, RIGHT INTO LEOPOLD STREET, RIGHT NTO ALBERT STREET, INTO CARTWRIGHT FLATS TAXI RANK.
12.12		0049749 - DURBAN TO MKUZE ED TAXI RANK IN DURBAN TO APPROVED TA	XI RANK IN MKUZE DIRECT AND RETURN.
		IGHT FLATS TAXI RANK INTO UMGENI ROAD MKUZE MAIN ROAD, INTO EAGLE AVENUE T	TURN INTO ARGYLE ROAD AND JOIN M4 PROCEED TO N2 AT BALLITO, INTO AND ALONG D MKUZE TAXI RANK AND RETURN.
	RETURN		
	RIGHT INTO ARC		ROAD, INTO AND ALONG N2, JOIN M4 AT BALLITO, PROCEED ALONG M4 TO DURBAN, IT INTO LEOPOLD STREET, RIGHT INTO WARWICK AVENUE, RIGHT INTO ALICE STREET, ANK.
12.13		0049743 - DURBAN TO MELMOTH ED TAXI RANKS IN DURBAN TO APPROVED T	AXI RANK IN MELMOTH DIRECT AND RETURN.
			NTO FIRST AVENUE / STAMFORDHILL ROAD INTO ARGYLE ROAD JOIN M4 PROCEED TO N2 R66 TO MELMOTH, INTO AND VICTORIA STREET TO MELMOTH TAXI RANK AND RETURN.
	RETURN		
	DURBAN, RIGHT STREET, LEFT I	T INTO ARGYLE ROAD, LEFT INTO UMGENI R NTO ALBERT STREET, INTO UMGENI ROAD 1	AND ALONG R66, INTO AND ALONG N2, JOIN M4 AT BALLITO; PROCEED ALONG M4 TO DAD, RIGHT INTO LEOPOLD STREET, RIGHT IN TO WARWICK AVENUE, RIGHT INTO ALICE O CRABBE STREET TAXI RANK.
12.14		0049740 - DURBAN TO GINGINDLOVU	
	ROAD JOIN M4 F		, INTO OSBORNE STREET, INTO FIRST AVENUE / STAMFORDHILL ROAD INTO ARGYLE NG THE N2 TO R258, INTO AND ALONG R258, INTO AND ALONG ROAD R102 TO MAIN D GINGINDLOVU TAXI RANK AND RETURN.
	BALLITO, PROC	EED ALONG M4 TO DURBAN, RIGHT INTO AR	D MAIN STREET, INTO AND ALONG R102, INTO AND ALONG R258, INTO N2, JOIN M4 AT GYLE ROAD, LEFT INTO UMGENI ROAD, RIGHT INTO LEOPOLD STREET, RIGHT INTO ALBERT STREET, INTO UMGENI ROAD TO CRABBE STREET TAXI RANK.

		transport		GAZETTE
2		Department:		
		Transport		
A.	Sance State	Province of KwaZulu-Natal		REGION: ALL
12.15		0049747 - DURBAN TO MTUBATUBA ED TAXI RANK IN DURBAN TO APPROVED TAXI RAI 2.	NK IN MTUBATUBA DIRECT AND RETU	RN
	PROCEED TO N	CRABBE STREET TAXI RANK, LEFT INTO OSBORNE 12 AT BALLITO, INTO AND ALONG N2 TO BHOBOZA AD, INTO AND ALONG JOHN ROSS ROAD, INTO ANI	ROAD (MTUBATUBA) INTO AND ALONG	G BHOBOZA ROAD, INTO AND ALONG
	RETURN TRIP.			
	INTO AND ALON INTO UMGENI R	MTUBATUBA TAXI RANK, INTO AND ALONG NYATHI IG BHOBOZA ROAD, INTO AND ALONG N2, JOIN M4 (OAD, RIGHT INTO LEOPOLD STREET, RIGHT INTO TO CRABBE STREET TAXI RANK	AT BALLITO, PROCEED ALONG M4 TO	D DURBAN, RIGHT INTO ARGYLE ROAD, LEFT
12.16		)049752 - DURBAN TO NONGOMA ED TAXI RANK IN DURBAN TO APPROVED TAXI RAI	NK IN NONGOMA .	
	FORWARD TRIP	».		
	M4 PROCEED TO	CRABBE STREET TAXI RANK LEFT INTO OSBORNE O N2 AT BALLITO, INTO AND ALONG N2 TO R66, IN PASSING ULUNDI TO NONGOMA TAXI RANK AND R	TO AND ALONG R66 BY PASSING ESH	
	RETURN TRIP.			
	AND ALONG N2, STREET, RIGHT	NONGOMA TAXI RANK, TURN INTO R66 BY PASSIN , JOIN M4 AT BALLITO, PROCEED ALONG M4 TO DU INTO WARWICK AVENUE, RIGHT INTO ALICE STR	IRBAN, RIGHT INTO ARGYLE ROAD, LE	EFT INTO UMGENI ROAD, RIGHT INTO LEOPOLD
12.17	21004R2207BP1	0049733 - DURBAN TO DUNDEE		
	N3 AND PROCE	STREET TAXI RANK, INTO OSBORNE STREET, INTO ED ALONG N3 TO R103 AT COLENSO, ALONG R103 /ICTORIA STREET TAXI RANK IN DUNDEE AND RET	, JOIN N11 PROCEED TO R692 TO DU	
		A STREET TAXI RANK INTO AND ALONG R68, INTO ) AND ALONG N3 TO DURBAN, OLD DUTCH ROAD, .		
12.18		0049745 - DURBAN TO BABANANGO ED TAXI RANK IN DURBAN TO APPROVED TAXI RAI	NK IN BABANANGO DIRECT AND RETU	JRN.
		IGHT FLATS TAXI RANK INTO UMGENI ROAD TURN , INTO AND ALONG R66, LEFT INTO AND ALONG R6		
	RETURN TRIP			
	INTO ARGYLE R	NGO TAXI RANK INTO AND ALONG R68, INTO AND / ROAD, LEFT INTO UMGENI ROAD, RIGHT INTO LEOF TREET, TO CARTWRIGHT FLATS TAXI RANK.		
12.19		0049756 - DURBAN TO VRYHEID ED TAXI RANK IN DURBAN TO APPROVED TAXI RAI 2.	NK IN VRYHEID DIRECT AND RETURN	
	BALLITO INTO A	CRABBE STREET TAXI RANK LEFT INTO OSBORNE ND ALONG N2, TO R66 VIA GINGINDLOVU INTO AN ET AND TURN AT BOCRET STREET TO VRYHEID T	D ALONG R34 VIA MELMOTH AND COI	
	RETURN TRIP.			
	ALONG R66 VIA UMGENI ROAD,	VRYHEID TAXI RANK INTO BOCRET STREET, INTO GINGINDLOVU, INTO AND ALONG N2, JOIN M4 AT I RIGHT INTO LEOPOLD STREET, RIGHT INTO WARV BE STREET TAXI RANK.	BALLITO, PROCEED ALONG M4 TO DU	RBAN, RIGHT INTO ARGYLE ROAD, LEFT INTO
		DURNEY RIP IS THE FORWARD TRIP IN REVERSE SAVE AND HE ROUTE SHALL BE AS CLOSE AS POSSIBLE TO		
12.20	21004R2207TM1	10049736 - DURBAN TO HLUHLUWE		
	N2 AT BALLITO,	STREET TAXI RANK, INTO OSBORNE STREET, INTO INTO AND ALONG N2 TO R22 AT HLUHLUWE INTO		
	RIGHT INTO ARC	E TAXI RANK, INTO MAIN ROAD, INTO AND ALONG GYLE ROAD, LEFT INTO UMGENI ROAD, RIGHT INT ERT STREET, INTO UMGENI ROAD TO CRABBE STF	O LEOPOLD STREET, RIGHT INTO WA	
12.21	21004R2207W31	10049734 - DURBAN TO RICHARDS BAY		
	N2 AT BALLITO,	STREET TAXI RANK, INTO OSBORNE STREET, INT INTO AND ALONG N2 TO R34, INTO AND ALONG R ARDSBAY TAXI RANK AND RETURN.		
	ALONG N2, JOIN	DSBAY TAXI RANK, INTO KRUGER RAND ROAD, INT N M4 AT BALLITO, PROCEED ALONG M4 TO DURBA I INTO WARWICK AVENUE, RIGHT INTO ALICE STR	N, RIGHT INTO ARGYLE ROAD, LEFT II	NTO UMGENI ROAD, RIGHT INTO LEOPOLD

		transport		GAZETTE
2		Department:		
		Transport		REGION: ALL
	SUSTRIAL SUST	Province of KwaZulu-Natal		REGION. ALL
12.22	21004R2207XJ10 FROM APPROVI	0049741 - DURBAN TO EMPANGENI ED TAXI RANK IN DURBAN TO APPROVED TAX	I RANKS IN EMPANGENI DIRECT AND RET	URN.
	N2 AT BALLITO,	STREET TAXI RANK, INTO OSBORNE STREET, INTO AND ALONG N2 TO R66, INTO AND ALON OSS HIGHWAY TO EMPANGENI "A" TAXI RANK	IG R66 BY PASSING GINGINDLOVU, INTO A	)AD INTO ARGYLE ROAD JOIN M4 PROCEED TO ALONG R102 TO EMPANGENI, LEFT INTO AND
	RETURN			
	AND ALONG N2		O DURBAN, RIGHT INTO ARGYLE ROAD, LI	D ALONG R66 BY PASSING GINGINDLOVU, INTO EFT INTO UMGENI ROAD, RIGHT INTO LEOPOLD D UMGENI ROAD TO CRABBE STREET TAXI
	N2 AT BALLITO,	STREET TAXI RANK, INTO OSBORNE STREET, INTO AND ALONG N2 TO R66, INTO AND ALON SENI RAIL), TO "B" RANK EMPANGENI RAIL AND	IG R66 BY PASSING GINGINDLOVU INTO A	DAD INTO ARGYLE ROAD JOIN M4 PROCEED TO ND ALONG R102, INTO AND ALONG TANNER
	RETURN			
	N2, JOIN M4 AT INTO WARWICK	EMPANGENI RAIL INTO AND ALONG TANNER BALLITO, PROCEED ALONG M4 TO DURBAN, F AVENUE, RIGHT INTO ALICE STREET, LEFT IN	RIGHT INTO ARGYLE ROAD, INTO UMGENI	ROAD, RIGHT INTO LEOPOLD STREET, RIGHT
12.23		10049760 - DURBAN TO WELKOM.		
	HARRISMITH, IN	CARTWRIGHT FLATS TAXI RANK INTO AND ALC ITO AND ALONG N5 VIA BETHLEHEM, SENEKA WER ROAD TO CONSTANTIA / MOTHUSI ROAD	L, INTO AND ALONG R70 VIA VENTERSBEF	
	RETURN TRIP.			
	AND ALONG R7	WELKOM TAXI RANK INTO CONSTANTIA / MOT 0 VIA VENTERSBERG, INTO AND ALONG N5 VI/ AD, ALICE STREET, LEFT INTO ALBERT STREE	A SENEKAL AND BETHLEHEM, INTO HARRI	AD, INTO AND ALONG R73 VIA VIRGINIA, INTO ISMITH, INTO AND ALONG N3 TO DURBAN, INTO
	ALTERNATIVEL	Y: VIA PINETOWN ON RETURN TRIPS TO DURE	BAN (DROP PASSENGERS ONLY).	
		ITO N3 INTO AND ALONG M13 TO PINETOWN LEY INTO AND ALONG N3 TO DURBAN INTO OL		T INTO CROMPTON STREET TO M13, JOIN N3 AT WRIGHT FLATS TAXI RANK.
	NB: RETURN JO			
		RIP IS THE FORWARD TRIP IN REVERSE SAVE DUTE SHALL BE AS CLOSE AS POSSIBLE TO TH		S IN CITY AREAS DO NOT ALLOW THIS WHER CRIBED BY THE RELEVANT LOCAL AUTHORITY.
12.24		0049759 - DURBAN TO QWA QWA ED TAXI RANK IN DURBAN TO APPROVED TAX 2.	I RANK IN QWAQWA DIRECT AND RETURN	I
		CARTWRIGHT FLATS TAXI RANK INTO AND ALC ROM HARRISMITH ALONG R712, INTO AND ALC		DPOLD STREET, INTO AND ALONG N3 TO ONG MAMPOI STREET TO QWAQWA TAXI RANK
		YINTO AND ALONG N3 TO R74, INTO AND AL T TO QWAQWA TAXI RANK AND RETURN.	ONG R74, TO R712, INTO AND ALONG R71.	2, INTO AND ALONG R57 TO PHUTHADITJABA,
	RETURN TRIP.			
	ALONG N3 TO D	QWAQWA TAXI RANK INTO AND ALONG MAMP DURBAN, INTO OLD DUTCH ROAD, ALICE STRE	ET, LEFT INTO ALBERT STREET, INTO CAP	
		Y: VIA PINETOWN ON RETURN TRIPS TO DURE		
	M13, JOIN N3 AT CARTWRIGHT F	(A TAXI RANKTO N3 INTO AND ALONG M13 T I PARADISE VALLEY INTO AND ALONG N3 TO I LATS TAXI RANK. RS TO BE PICKED UP IN PINETOWN.		
12.25	FROM CRABBE PROCEED TO N	10049731 - DURBAN TO MAHLABATHINI STREET TAXI RANK, INTO OSBORNE STREET, 2 AT BALLITO, INTO AND ALONG N2 TO R66, IN ULUNDI, INTO PRINCESS MAGOGO STREET TO	ITO AND ALONG R66 BY PASSING ESHOW	
	ESHOWE, INTO	STREET, RIGHT INTO WARWICK AVENUE, RIG	ED ALONG M4 TO DURBAN, RIGHT INTO A	RGYLE ROAD, LEFT INTO UMGENI ROAD, RIGHT
12.26	2206LS22071P1	0053699 - DURBAN TO GINGINDLOVU		
	FROM APPROVI	ED TAXI RANK IN DURBAN TO APPROVED TAX	I RANK IN GINGINDLOVU DIRECT AND RET	ſURN.
	PROCEED TO N	CRABBE STREET TAXI RANK, INTO OSBORNE 5 12 AT BALLITO, PROCEED ALONG THE N2 TO R CONTINUE ALONG MAIN STREET TO GINGIND	258, INTO AND ALONG R258, INTO AND AL	
	RETURN TRIP.			
	DURBAN, RIGHT	GINGINDLOVU TAXI RANK INTO MAIN STREET, T INTO ARGYLE ROAD, LEFT INTO UMGENI RO. NTO ALBERT STREET, INTO UMGENI ROAD TO	AD, RIGHT INTO LEOPOLD STREET, RIGHT	

		transport	GAZETTE
Q		Department:	LGKZNG10-2023-JUN
		Transport	
10	ADDREAD AND	Province of KwaZulu-Natal	REGION: ALL
12.27		0049748 - DURBAN TO ESHOWE ED TAXI RANK IN DURBAN TO APPROVED TAXI RA	ANK IN ESHOWE DIRECT AND RETURN.
	PROCEED TO N		ET INTO FIRST AVENUE / STAMFORDHILL ROAD INTO ARGYLE ROAD JOIN M4 D AND ALONG R66, TO ESHOWE, INTO AND ALONG JOHN ROSS HIGHWAY, INTO
	RETURN		
	BALLITO, PROC	EED ALONG M4 TO DURBAN, RIGHT INTO ARGYLE	ONG JOHN ROSS HIGHWAY, INTO AND ALONG R66, INTO AND ALONG N2, JOIN M4 AT E ROAD, LEFT INTO UMGENI ROAD, RIGHT INTO LEOPOLD STREET, RIGHT INTO RT STREET, UMGENI ROAD TO CRABBE STREET TAXI RANK.
12.28	KZPRERC27280	38 - DURBAN TO STANDERTON.	
	STREET), INTO I INTO LYELL STR MBEKI DRIVE, IN	N3, PASS MOOI RIVER OFF RAMP AND TURN RIGH REET, LYELL STREET BECOMES N11, PASS NEWC	COMES EPSOM ROAD, WHICH BECOMES INGUCE, RIGHT DAVID WEBSTER (LEOPOLD HT TO R103, PASS COLENSO, PASS ROOSBOM OFF RAMP AND TURN RIGHT TO N11, CASTLE, LEFT TO ADELADE TAMBO STREET, PASS VOLKSRUST, RIGHT TO GOVAN RIGHT TO VRY STREET, RIGHT TO BURGER STREET INTO BURGER STREET INTO
	RETURN ROUTE	£.	
	TAMBO STREET MENTIONED BE	, LEFT TO N11 OFF RAMP AND TURN LEFT TO R1	ANI MASIYELA STREET, LEFT TO VRY STREET, LEFT TO R23, RIGHT TO ADELADE 03, PASS ROOSBOM AND COLENSO OFF RAMP AND LEFT TO N3, PASS ALL PLACES OHANNES NKOSI (ALICE STREET), LEFT TO INGCUCE (ALBERT STREET), INTO
12.29	KZPRERC27282	83 - DURBAN TO WITBANK.	
	STREET), INTO I INTO LYELL STR	N3, PASS MOOI RIVER OFF RAMP AND TURN RIGH REET, LYELL STREET BECOMING N11, PASS LADY	COMES EPSOM ROAD, WHICH BECOMES INGUCE, RIGHT DAVID WEBSTER (LEOPOLD HT TO R103, PASS COLENSO, PASS ROOSBOM OFF RAMP AND TURN RIGHT TO N11, 'SMITH, PASS NEWCASTLE, PASS CHARLESTOWN, PASS VOLKSRUST, PASS GHT TO R542, RIGHT TO R544, RIGHT TO BEAUTY AVENUE, TO DUVAN TAXI RANK IN
	RETURN ROUTE	<u>.</u>	
	AND LEFT TO R		, LEFT TO R544, RIGHT TO M35, LEFT TO N17, RIGHT TO M35, INTO N11 OFF RAMP AND LEFT TO N3, LEFT TO OLD DUTCH ROAD, INTO JOHANNES NKOSI (ALICE ROAD, LEFT TO CRABBE STREET TAXI RANK.
12.30	KZPRERC27285	77 - DURBAN TO VEREENIGING	
	STREET), INTO I	N3, PASS PIETERMARITZBURG, PASS MOOI RIVE	COMES EPSOM ROAD, WHICH BECOMES INGUCE, RIGHT DAVID WEBSTER (LEOPOLD R, PASS HARRISMITH, PASS WARDEN, LEFT TO R54, LEFT TO R42, RIGHT TO ENIGING TAXI RANK (RS022) AND RETURN ON THE SAME ROUTE.
	RETURN ROUTE	<u>:</u>	
	FROM VEREENI N3 AND THEN LI CRABBE STREE	EFT TO OLD DUTCH ROAD, INTO JOHANNES NKO	ERTZOG, RIGHT R54, TO N3, PASS ALL ABOVE MENTIONED PLACES THAT ARE ON THE SI (ALICE STREET), LEFT TO INGUCE (ALBERT STREET), INTO UMGENI ROAD, LEFT TO

	Image: style="text-align: center;">transport         Department:         Transport         Province of KwaZulu-Natal		GAZETTE LGKZNG10-2023-JUN REGION: ALL			
1)	Application Number: APP0156928	2)	Gazette Number: LGKZNG10-2023-JUN			
3)	Applicant: M KHOZA ID NO. 5901105720084 Association: DURBAN LONG DISTANCE TAXI ASSOCIATION	4)	Applicant Address: SUIT 32 UMNGENI CENTRE 273 UMNGENI ROAD DURBAN 4001			
5)	Existing Licence Holder: NOT APPLICABLE ID NO. NOT APPLICABLE	6)	Existing Licence Holder Address: NOT APPLICABLE			
7)	Type of application: NEW OPERATING LICENCE	8)	Operating Licence Number: NOTAVAILABLE			
9)	Vehicle Type: MIDIBUS	10)	1 X 22 (SEATED) + 0 (STANDING)			
11)	Region: DURBAN CENTRAL					
12.1	21004R11008Z10049758 - DURBAN TO JOHANNESBURG FROM APPROVED TAXI RANK IN DURBAN TO WANDERERS STREET, J	IOHANNESBUI	RG TO PARK CITY TAXI RANK NO. 2 DIRECT AND RETURN.			
	ROUTE: FROM CRABBE STREET / OSBORNE STREET TAXI RANK INTO ALONG N3 BY PASSING PIETERMARTIZBURG, HARRISMITH TO M2 WE TROY STREET, PLAIN STREET, WANDERERS STREET, TO WANDERER	ST JOHANNE	SBURG, INTO AND ALONG HARROW ROAD, ANDERSON STREET,			
	RETURN TRIP.					
	ROUTE: FROM WANDERERS STREET TAXI RANK INTO PLAIN STREET AND ALONG M2 EAST, INTO AND ALONG N3 PASSING HARRISMITH, AU LEFT INTO ALBERT STREET, UMGENI ROAD INTO CRABBE STREET / C	ND PIETERMA	RITZBURG TO DURBAN, INTO OLD DUTCH ROAD, ALICE STREET,			
12.2	21004R21004R00049732 - DURBAN TO KRANSKOP FROM CARTWRIGHT FLATS TAXI RANK, INTO UMGENI ROAD TURN IN N2 INTO AND ALONG R74 BY PASSING STANGER TO KRANSKOP, RIGI					
	FROM KRANSKOP TAXI RANK, INTO MAIN ROAD, INTO AND ALONG R7 ALONG M4 TO DURBAN, RIGHT INTO ARGYLE ROAD, LEFT INTO UMGE INTO ALICE STREET, LEFT INTO ALBERT STREET TO CARTWRIGHT FL	ENI ROAD, RIG	SHT INTO LEOPOLD STREET, RIGHT INTO WARWICK AVENUE, RIGHT			
12.3	21004R21004R00049746 - DURBAN TO MANGUZA FROM APPROVED TAXI RANKS IN DURBAN TO APPROVED TAXI RANKS IN MANGUZA DIRECT AND RETURN.					
	FROM CARTWRIGHT FLATS TAXI RANK INTO UMGENI ROAD TURN INTO ARGYLE ROAD AND JOIN M4 PROCEED TO N2 AT BALLITO, INTO AND ALONG N2, INTO AND ALONG R38, INTO AND ALONG R38, INTO AND ALONG R38, INTO AND ALONG R38 BY PASSING JOZINI INTO AND ALONG R22 TO KWANGWANASE, INTO MAIN ROAD KWANGWANASE TO KWANGWANSE TAXI RANK AND RETURN.					
	RETURN					
	FROM KWANGWANASE TAXI RANK INTO MAIN ROAD, INTO AND ALON BALLITO, PROCEED ALONG M4 TO DURBAN, RIGHT INTO ARGYLE STF WARWICK AVENUE, RIGHT INTO ALICE STREET, LEFT INTO ALBERT S	REET, LEFT IN	TO UMGENI ROAD, RIGHT INTO LEOPOLD STREET, RIGHT INTO			
12.4	21004R21004R00049751 - DURBAN TO PONGOLA APPROVED TAXI RANKS IN DURBAN TO APPROVED TAXI RANKS IN PO	ONGOLA DIRE	CT AND RETURN.			
	FROM CARTWRIGHT FLATS TAXI RANK, INTO UMGENI ROAD, INTO AF PONGOLA, TURNING INTO PONGOLA TAXI RANK AND RETURN.	RGYLE ROAD J	IOIN M4 PROCEED TO N2 AT BALLITO, INTO AND ALONG N2 TO			
	RETURN					
	FROM PONGOLA TAXI RANK, INTO AND ALONG N2, JOIN M4 AT BALLIT UMGENI ROAD, RIGHT INTO LEOPOLD STREET, RIGHT INTO WARWIC CARTWRIGHT FLATS TAXI RANK.	TO, PROCEED K AVENUE, RI	ALONG M4 TO DURBAN, RIGHT INTO ARGYLE ROAD, LEFT INTO GHT INTO ALICE STREET LEFT INTO ALBERT STREET, INTO			
12.5	21004R21004R00049757 - DURBAN TO FICKSBURG FROM APPROVED TAXI RANK IN DURBAN TO APPROVED TAXI RANK I FORWARD TRIP	N FICKSBURG	DIRECT AND RETURN			
	ROUTE: FROM CARTWRIGHT FLATS TAXI RANK INTO AND ALONG UMGENI ROAD RIGHT INTO AND ALONG LEOPOLD STREET INTO AND ALONG N3 TO HARRISMITH INTO AND ALONG R712, INTO AND ALONG R711 VIA FOURIESBERG, INTO AND ALONG R26 TO FICKSBURG, INTO MC CABE STREET, INTO AND ALONG TOORN STREET TO TAXI RANK IN FICKSBURG AND RETURN.					
	RETURN TRIP.					
	ROUTE: FROM FICKSBURG TAXI RANK INTO AND ALONG TOORN STR FICKSBURG, INTO AND ALONG R712 TO HARRISMITH INTO AND ALON STREET, INTO CARTWRIGHT FLATS TAXI RANK.					
	ALTERNATIVELY: VIA PINETOWN ON RETURN TRIPS TO DURBAN (DR: FROM FICKSBURG TAXI RANKTO N3 INTO AND ALONG M13 TO PINE M13, JOIN N3 AT PARADISE VALLEY INTO AND ALONG N3 TO DURBAN CARTWRIGHT FLATS TAXI RANK. NO PASSENGERS TO BE PICKED UP IN PINETOWN.	TOWN INTO A	ND ALONG OLD MAIN ROAD RIGHT INTO CROMPTON STREET TO			
12.6	21004R21004R00049761 - CHARTER SERVICE: DURBAN TO POINTS WITHIN THE PROVINCE OF KZN ONLY. NO PICKI	NG UP OR SE	TTING DOWN OF PASSENGERS EN ROUTE.			
12.7	21004R21007X10049753 - DURBAN TO HLABISA FROM CRABBE STREET TAXI RANK LEFT INTO OSBORNE STREET, IN PROCEED TO N2 AT BALLITO, INTO AND ALONG N2 TO R618 AT MTUB	TO FIRST AVE	NUE / STAMFORDHILL ROAD INTO ARGYLE ROAD JOIN M4			
	FROM HLABISA TAXI RANK INTO AND ALONG R618, INTO AND ALONG ROAD, LEFT INTO UMGENI ROAD, RIGHT INTO LEOPOLD STREET, RIG					

		transport	GAZETTE	
22		Department:	LGKZNG10-2023-JUN	
		Transport		
	Staticure Static	Province of KwaZulu-Nata	al REGION: ALL	
12.8	21004R2100BF1	0049739 - DURBAN TO LADYSMITH/ EI	MNAMBITHI	
			STREET INTO FIRST AVENUE, JOIN EPSOME ROAD, UMGENI ROAD INTO LEOPOLD S AT COLENSO JOIN N11 INTO LADYSMITH AND TURN AT QUEEN STREET TO LADYSMIT	
	OLD DUTCH RO	AD, ALICE STREET, LEFT INTO ALBEP	INTO N11, INTO AND ALONG R103, JOIN N3 AT COLENSO, INTO AND ALONG N3 TO DU RT STREET, UMGENI ROAD TO CRABBE STREET TAXI RANK.	URBAN, INTO
12.9			VED TAXI RANK IN MANDINI DIRECT AND RETURN	
	ALONG N2 UNT		) UMGENI ROAD TURN INTO ARGYLE ROAD AND JOIN M4 PROCEED TO N2 AT BALLIT( ARNALL TO R102, INTO AND ALONG R102 TO R258 INTO MANDINI, INTO AND ALONG N TAXI RANK AND RETURN.	
	RETURN TRIP.			
	ALONG R245, IN	ITO N2, JOIN M4 AT BALLITO, PROCEE	S MAIN ROAD FROM AMATIKULU, INTO R258, INTO AND ALONG R102 VIA DARNALL INT ED ALONG M4 TO DURBAN, RIGHT INTO ARGYLE ROAD, LEFT INTO UMGENI ROAD, RI RIGHT INTO ALICE STREET, LEFT INTO ALBERT STREET TO CARTWRIGHT FLATS TAX	GHT INTO
12.10	21004R2100F51	0049737 - DURBAN TO NEWCASTLE		
	ALONG N3 AND		STREET, INTO FIRST AVENUE INTO EPSOME ROAD AND TURN INTO LEOPOLD STREE O AND ALONG R103, INTO AND ALONG N11 TO NEWCASTLE, TURN INTO ALLEN STRE VCASTLE TAXI RANK AND RETURN.	
			STREET, INTO KIRKLAND STREET, INTO ALLEN STREET, INTO AND ALONG N11, INTO DURBAN, INTO OLD DUTCH ROAD, ALICE STREET	AND ALONG
12.11			VED TAXI RANK IN STANGER DIRECT AND RE TURN	
			UMGENI ROAD TURN INTO ARGYLE ROAD AND JOIN M4, INTO AND ALONG M4, INTO CHIEF ALBERT LUTHULI STREET INTO BALCOMBE ROAD TO KWA DUKUZA/STANGER	
	RETURN TRIP.			
	INTO R214 VIA U	JMHLALI , INTO AND ALONG M4 TO DU	NTO BALCOMBE ROAD, INTO CHIEF ALBERT LUTHULI STREET, JOIN THE R102 VIA SH JRBAN, INTO ARGYLE ROAD, LEFT INTO UMGENI ROAD, RIGHT INTO LEOPOLD STREI ' LEFT INTO ALBERT STREET, INTO CARTWRIGHT FLATS TAXI RANK.	IAKASKRAAL, ET, RIGHT
12.12		0049749 - DURBAN TO MKUZE ED TAXI RANK IN DURBAN TO APPRO	VED TAXI RANK IN MKUZE DIRECT AND RETURN.	
			I ROAD TURN INTO ARGYLE ROAD AND JOIN M4 PROCEED TO N2 AT BALLITO, INTO A ENUE TO MKUZE TAXI RANK AND RETURN.	AND ALONG
	RETURN			
	RIGHT INTO AR		) MAIN ROAD, INTO AND ALONG N2, JOIN M4 AT BALLITO, PROCEED ALONG M4 TO DI ID, RIGHT INTO LEOPOLD STREET, RIGHT INTO WARWICK AVENUE, RIGHT INTO ALIC TAXI RANK.	
12.13		0049743 - DURBAN TO MELMOTH ED TAXI RANKS IN DURBAN TO APPRI	OVED TAXI RANK IN MELMOTH DIRECT AND RETURN.	
			DRNE, INTO FIRST AVENUE / STAMFORDHILL ROAD INTO ARGYLE ROAD JOIN M4 PRO ALONG R66 TO MELMOTH, INTO AND VICTORIA STREET TO MELMOTH TAXI RANK AN	
	RETURN			
	DURBAN, RIGH	T INTO ARGYLE ROAD, LEFT INTO UM	', INTO AND ALONG R66, INTO AND ALONG N2, JOIN M4 AT BALLITO; PROCEED ALONG GENI ROAD, RIGHT INTO LEOPOLD STREET, RIGHT IN TO WARWICK AVENUE, RIGHT ROAD TO CRABBE STREET TAXI RANK.	
12.14		0049740 - DURBAN TO GINGINDLOVU		
			VED TAXI RANK IN GINGINDLOVU DIRECT AND RETURN	
	ROAD JOIN M4	PROCEED TO N2 AT BALLITO, PROCE	KI RANK, INTO OSBORNE STREET, INTO FIRST AVENUE / STAMFORDHILL ROAD INTO . ED ALONG THE N2 TO R258, INTO AND ALONG R258, INTO AND ALONG ROAD R102 T REET TO GINGINDLOVU TAXI RANK AND RETURN.	
	BALLITO, PROC	EED ALONG M4 TO DURBAN, RIGHT I	NK INTO MAIN STREET, INTO AND ALONG R102, INTO AND ALONG R258, INTO N2, JOI NTO ARGYLE ROAD, LEFT INTO UMGENI ROAD, RIGHT INTO LEOPOLD STREET, RIGH T INTO ALBERT STREET, INTO UMGENI ROAD TO CRABBE STREET TAXI RANK.	

		<b>transport</b> Department: Transport		GAZETTE LGKZNG10-2023-JUN
	And a state	Province of KwaZulu-Natal		REGION: ALL
12.15			ED TAXI RANK IN MTUBATUBA DIRECT AND R	RETURN
	PROCEED TO N	2 AT BALLITO, INTO AND ALONG N2 TO	D OSBORNE STREET INTO FIRST AVENUE / S' BHOBOZA ROAD (MTUBATUBA) INTO AND AL JD, INTO AND ALONG NYATHI ROAD TO MTUB	
	RETURN TRIP.			
	INTO AND ALON INTO UMGENI R	NG BHOBOZA ROAD, INTO AND ALONG I		XOSS ROAD, INTO AND ALONG RIVERVIEW ROAD, 14 TO DURBAN, RIGHT INTO ARGYLE ROAD, LEFT ALICE STREET, LEFT INTO ALBERT STREET,
12.16		0049752 - DURBAN TO NONGOMA ED TAXI RANK IN DURBAN TO APPROVI	ED TAXI RANK IN NONGOMA .	
	FORWARD TRIF	۶ <u>.</u>		
	M4 PROCEED T		TO R66, INTO AND ALONG R66 BY PASSING I	TAMFORDHILL ROAD INTO ARGYLE ROAD AND JOIN ESHOWE, INTO AND ALONG R34, TURN TO R66 TO
	RETURN TRIP.			
	AND ALONG N2	, JOIN M4 AT BALLITO, PROCEED ALON	G M4 TO DURBAN, RIGHT INTO ARGYLE ROAI	INTO AND ALONG R66 BY PASSING ESHOWE, INTO D, LEFT INTO UMGENI ROAD, RIGHT INTO LEOPOLD UMGENI ROAD, TO CRABBE STREET TAXI RANK.
12.17		0049733 - DURBAN TO DUNDEE		
	N3 AND PROCE	STREET TAXI RANK, INTO OSBORNE S' ED ALONG N3 TO R103 AT COLENSO, A /ICTORIA STREET TAXI RANK IN DUNDE	LONG R103, JOIN N11 PROCEED TO R692 TO	OAD, UMGENI ROAD INTO LEOPOLD STREET JOIN ) DUNDEE INTO AND ALONG R68, INTO DUNDEE
			6 R68, INTO AND ALONG R692, INTO AND ALOI ICH ROAD, ALICE STREET, LEFT INTO ALBER	NG N11, INTO AND ALONG R103, JOIN N3 AT RT STREET, UMGENI ROAD TO CRABBE STREET
12.18		0049745 - DURBAN TO BABANANGO ED TAXI RANK IN DURBAN TO APPROVI	ED TAXI RANK IN BABANANGO DIRECT AND F	RETURN.
			ROAD TURN INTO ARGYLE ROAD AND JOIN M ) ALONG R68 TO TAXI RANK AT BABANANGO .	14 PROCEED TO N2 AT BALLITO, INTO AND ALONG AND RETURN.
	RETURN TRIP			
	INTO ARGYLE F	ROAD, LEFT INTO UMGENI ROAD, RIGHT TREET, TO CARTWRIGHT FLATS TAXI F	FINTO LEOPOLD STREET, RIGHT INTO WARW	BALLITO; PROCEED ALONG M4 TO DURBAN, RIGHT VICK AVENUE, RIGHT INTO ALICE STREET, LEFT
12.19			ED TAXI RANK IN VRYHEID DIRECT AND RETU	URN
	BALLITO INTO A		VU INTO AND ALONG R34 VIA MELMOTH AND	TAMFORDHILL ROAD JOIN M4 PROCEED TO N2 AT O CONTINUE TO VRYHEID EAST ON R34 JOIN
	RETURN TRIP.			
	ALONG R66 VIA UMGENI ROAD,	GINGINDLOVU, INTO AND ALONG N2, J	IOIN M4 AT BALLITO, PROCEED ALONG M4 TO	ST, INTO AND ALONG R34 VIA MELMOTH, INTO AND D DURBAN, RIGHT INTO ARGYLE ROAD, LEFT INTO STREET, LEFT INTO ALBERT STREET, UMGENI
		RIP IS THE FORWARD TRIP IN REVERSE	E SAVE AND EXCEPT WHERE ONE WAY STRE SSIBLE TO THAT OF THE FORWARD TRIP ANI	EETS IN CITY AREAS DO NOT ALLOW THIS D AS PRESCRIBED BY THE RELEVANT LOCAL
12.20	21004R2207TM1	10049736 - DURBAN TO HLUHLUWE		
	N2 AT BALLITO,		TREET, INTO FIRST AVENUE / STAMFORDHILI LUWE INTO MAIN ROAD HLULUWE, INTO HLUI	L ROAD INTO ARGYLE ROAD JOIN M4 PROCEED TO ILUWE TAXI RANK AND RETURN.
	<b>RIGHT INTO AR</b>		, RIGHT INTO LEOPOLD STREET, RIGHT INTO	14 AT BALLITO; PROCEED ALONG M4 TO DURBAN, WARWICK AVENUE, RIGHT INTO ALICE STREET,
12.21		10049734 - DURBAN TO RICHARDS BAY		
	N2 AT BALLITO,			L ROAD INTO ARGYLE ROAD JOIN M4 PROCEED TO AND ALONG BULLION ROAD, INTO KRUGER RAND
	ALONG N2, JOIN	N M4 AT BALLITO, PROCEED ALONG M4	TO DURBAN, RIGHT INTO ARGYLE ROAD, LE	LONG R34 (JOHN ROSS HIGHWAY), INTO AND EFT INTO UMGENI ROAD, RIGHT INTO LEOPOLD INTO UMGENI ROAD INTO CRABBE STREET TAXI

		transport	GAZETTE
2		Department:	
4		Transport <b>Province of KwaZulu-Natal</b>	REGION: ALL
1	Article System		
12.22		0049741 - DURBAN TO EMPANGENI ED TAXI RANK IN DURBAN TO APPROVED TA	XI RANKS IN EMPANGENI DIRECT AND RETURN.
	N2 AT BALLITO,	STREET TAXI RANK, INTO OSBORNE STREET INTO AND ALONG N2 TO R66, INTO AND ALO OSS HIGHWAY TO EMPANGENI "A" TAXI RAN	, INTO FIRST AVENUE / STAMFORDHILL ROAD INTO ARGYLE ROAD JOIN M4 PROCEED TO NG R66 BY PASSING GINGINDLOVU, INTO ALONG R102 TO EMPANGENI, LEFT INTO AND { AND RETURN.
	RETURN		
	AND ALONG N2,	JOIN M4 AT BALLITO, PROCEED ALONG M4 1	OSS HIGHWAY, RIGHT INTO R102, INTO AND ALONG R66 BY PASSING GINGINDLOVU, INTO TO DURBAN, RIGHT INTO ARGYLE ROAD, LEFT INTO UMGENI ROAD, RIGHT INTO LEOPOLD STREET, LEFT INTO ALBERT STREET, INTO UMGENI ROAD TO CRABBE STREET TAXI
	N2 AT BALLITO,		, INTO FIRST AVENUE / STAMFORDHILL ROAD INTO ARGYLE ROAD JOIN M4 PROCEED TO NG R66 BY PASSING GINGINDLOVU INTO AND ALONG R102, INTO AND ALONG TANNER D RETURN.
	RETURN		
	N2, JOIN M4 AT INTO WARWICK	BALLITO, PROCEED ALONG M4 TO DURBAN, AVENUE, RIGHT INTO ALICE STREET, LEFT I	ROAD, INTO AND ALONG R102, INTO AND ALONG R66 BY PASSING GINGINDLOVU, INTO RIGHT INTO ARGYLE ROAD, INTO UMGENI ROAD, RIGHT INTO LEOPOLD STREET, RIGHT NTO ALBERT STREET, INTO UMGENI ROAD TO CRABBE STREET TAXI RANK.
12.23		0049760 - DURBAN TO WELKOM.	
	HARRISMITH, IN		.ONG UMGENI ROAD, RIGHT INTO AND ALONG LEOPOLD STREET INTO AND ALONG N3 TO AL, INTO AND ALONG R70 VIA VENTERSBERG, INTO AND ALONG R73 VIA VIRGINIA INTO D TO TAXI RANK IN WELKOM AND RETURN.
	RETURN TRIP.		
	AND ALONG R70		IHUSI ROAD, INTO AND ALONG POWER ROAD, INTO AND ALONG R73 VIA VIRGINIA, INTO IA SENEKAL AND BETHLEHEM, INTO HARRISMITH, INTO AND ALONG N3 TO DURBAN, INTO ET, INTO CARTWRIGHT FLATS TAXI RANK.
	ALTERNATIVEL	Y: VIA PINETOWN ON RETURN TRIPS TO DUR	BAN (DROP PASSENGERS ONLY).
			N INTO AND ALONG OLD MAIN ROAD RIGHT INTO CROMPTON STREET TO M13, JOIN N3 AT LD DUTCH ROAD, ALICE STREET TO CARTWRIGHT FLATS TAXI RANK.
	NB: RETURN JO THE RETURN TH	RIP IS THE FORWARD TRIP IN REVERSE SAVE	E AND EXCEPT WHERE ONE WAY STREETS IN CITY AREAS DO NOT ALLOW THIS WHER HAT OF THE FORWARD TRIP AND AS PRESCRIBED BY THE RELEVANT LOCAL AUTHORITY.
12.24	21004R7203CE1	0049759 - DURBAN TO QWA QWA ED TAXI RANK IN DURBAN TO APPROVED TAX	
			ONG UMGENI ROAD, INTO AND ALONG LEOPOLD STREET, INTO AND ALONG N3 TO ONG R57 TO PHUTHADITJABA INTO AND ALONG MAMPOI STREET TO QWAQWA TAXI RANK
	ALTERNATIVEL	YINTO AND ALONG N3 TO R74, INTO AND A T TO QWAQWA TAXI RANK AND RETURN.	LONG R74, TO R712, INTO AND ALONG R712, INTO AND ALONG R57 TO PHUTHADITJABA,
	RETURN TRIP.		
			20I STREET, INTO AND ALONG R57, INTO AND ALONG R712 TO HARRISMITH, INTO AND EET, LEFT INTO ALBERT STREET, INTO CARTWRIGHT FLATS TAXI RANK.
	ALTERNATIVEL	Y: VIA PINETOWN ON RETURN TRIPS TO DUR	BAN (DROP PASSENGERS ONLY).
	M13, JOIN N3 AT CARTWRIGHT F		TO PINETOWN INTO AND ALONG OLD MAIN ROAD RIGHT INTO CROMPTON STREET TO DURBAN INTO OLD DUTCH ROAD, ALICE STREET LEFT INTO ALBERT STREET TO
12.25	FROM CRABBE PROCEED TO N		, INTO FIRST AVENUE / STAMFORDHILL ROAD INTO ARGYLE ROAD AND JOIN M4 NTO AND ALONG R66 BY PASSING ESHOWE, INTO AND ALONG R34, RIGHT INTO AND O ULUNDI TAXI RANK AND RETURN.
	ESHOWE, INTO	AND ALONG N2, JOIN M4 AT BALLITO, PROCE STREET, RIGHT INTO WARWICK AVENUE, RIG	INTO AND ALONG R66, INTO AND ALONG R34, INTO AND ALONG R66 BY PASSING EED ALONG M4 TO DURBAN, RIGHT INTO ARGYLE ROAD, LEFT INTO UMGENI ROAD, RIGHT GHT INTO ALICE STREET, LEFT INTO ALBERT STREET, INTO UMGENI ROAD TO CRABBE
12.26	2206LS22071P10	0053699 - DURBAN TO GINGINDLOVU	
	FROM APPROVE	ED TAXI RANK IN DURBAN TO APPROVED TA	XI RANK IN GINGINDLOVU DIRECT AND RETURN.
	PROCEED TO N		STREET, INTO FIRST AVENUE/STAMFORDHILL ROAD INTO ARGYLE ROAD JOIN M4 R258, INTO AND ALONG R258, INTO AND ALONG ROAD R102 TO MAIN STREET, DLOVU TAXI RANK AND RETURN.
	RETURN TRIP.		
	DURBAN, RIGHT		, INTO AND ALONG R258, INTO N2, JOIN M4 AT BALLITO; PROCEED ALONG M4 TO DAD, RIGHT INTO LEOPOLD STREET, RIGHT INTO WARWICK AVENUE, RIGHT INTO ALICE O CRABBE STREET TAXI RANK.

		transport		GAZETTE
235		Department:		
R		Transport		LGKZNG10-2023-JUN
	Subsection and a subsection of the subsection of	Province of KwaZulu-Natal		REGION: ALL
1				
12.27		049748 - DURBAN TO ESHOWE D TAXI RANK IN DURBAN TO APPROVED TAXI RANK	N ESHOWE DIRECT AND RETURN.	
	PROCEED TO N	STREET TAXI RANK, LEFT INTO OSBORNE STREET IN 2 AT BALLITO, CONTINUE ALONG N2 TO R66, INTO AN 9 TO ESHOWE TAXI RANK AND RETURN.		
	RETURN			
	BALLITO, PROCE	TAXI RANK INTO OSBORNE ROAD, INTO AND ALONG EED ALONG M4 TO DURBAN, RIGHT INTO ARGYLE RO UE, RIGHT INTO ALICE STREET, LEFT INTO ALBERT S	AD, LEFT INTO UMGENI ROAD, RIG	HT INTO LEOPOLD STREET, RIGHT INTO
12.28	KZPRERC272803	88 - DURBAN TO STANDERTON.		
	STREET), INTO N INTO LYELL STR MBEKI DRIVE, IN	EROAD TAXI RANK, LEFT TO FIRST AVENUE, BECOMI 13, PASS MOOI RIVER OFF RAMP AND TURN RIGHT T EET, LYELL STREET BECOMES N11, PASS NEWCAST TO R23 PASS PERDEKOP, R23 BECOMES R546, RIGH T INTO BURGER STREET TAXI RANK.	D R103, PASS COLENSO, PASS ROO LE, LEFT TO ADELADE TAMBO STR	DSBOM OFF RAMP AND TURN RIGHT TO N11, EET, PASS VOLKSRUST, RIGHT TO GOVAN
	RETURN ROUTE			
	TAMBO STREET MENTIONED BEI	TON TAXI RANK IN BURGER STREET, INTO MONANI I LEFT TO N11 OFF RAMP AND TURN LEFT TO R103, F "ORE ON N3, LEFT TO OLD DUTCH ROAD, INTO JOHA LEFT TO CRABBE STREET TAXI RANK.	ASS ROOSBOM AND COLENSO OF	F RAMP AND LEFT TO N3, PASS ALL PLACES
12.29	KZPRERC272828	3 - DURBAN TO WITBANK.		
	STREET), INTO N INTO LYELL STR	EROAD TAXI RANK, LEFT TO FIRST AVENUE, BECOMI 13, PASS MOOI RIVER OFF RAMP AND TURN RIGHT T EET, LYELL STREET BECOMING N11, PASS LADYSMI SS ERMELO, PASS HENDRINA, LEFT TO R38, RIGHT	D R103, PASS COLENSO, PASS ROO TH, PASS NEWCASTLE, PASS CHAR	DSBOM OFF RAMP AND TURN RIGHT TO N11, LESTOWN, PASS VOLKSRUST, PASS
	RETURN ROUTE			
	AND LEFT TO R1	XI RANK IN WITBANK, LEFT TO BEAUTY STREET, LEF 03, PASS ROOSBOM AND COLENSO OFF RAMP AND 'O INGCUCE (ALBERT STREET), INTO UMNGENI ROAI	LEFT TO N3, LEFT TO OLD DUTCH F	ROAD, INTO JOHANNES NKOSI (ALICE
12.30	KZPRERC27285	7 - DURBAN TO VEREENIGING		
	STREET), INTO N	EROAD TAXI RANK, LEFT TO FIRST AVENUE, BECOMI 13, PASS PIETERMARITZBURG, PASS MOOI RIVER, PA 20G STREET, LEFT TO UNION STREET, TO VEREENIO	SS HARRISMITH, PASS WARDEN, L	EFT TO R54, LEFT TO R42, RIGHT TO
	RETURN ROUTE			
		SING TAXI RANK (RS022), RIGHT TO GENERAL HERTZ EFT TO OLD DUTCH ROAD, INTO JOHANNES NKOSI (A T TAXI RANK.		

Ŷ		ransport epartment: ransport		GAZETTE LGKZNG10-2023-JUN			
~		rovince of KwaZulu-Natal		REGION: ALL			
1)	Application Number	r: APP0156929	2)	Gazette Number: LGKZNG10-2023-JUN			
3)	Applicant: M KHOZ ID NO. 5901105720 Association: DURE		4) TION	Applicant Address: 273 UMNGENI ROAD SUITE 32 UMNGENI CENTRE DURBAN 4001			
5)	Existing Licence H ID NO. NOT APPLIC	older: NOT APPLICABLE CABLE	6)	Existing Licence Holder Address: NOT APPLICABLE			
7)	Type of application	: NEW OPERATING LICENCE	8)	Operating Licence Number: NOTAVAILABLE			
9)	Vehicle Type: MINI		10)	1 X 15 (SEATED) + 0 (STANDING)			
11) 12.1	Region: DURBAN (	JEN I RAL					
12.1			STREET, JOHANNESBUR	G TO PARK CITY TAXI RANK NO. 2 DIRECT AND RETU	RN.		
	ALONG N3 BY PASS	BBE STREET / OSBORNE STREET TAXI RA NG PIETERMARTIZBURG, HARRISMITH T IN STREET, WANDERERS STREET, TO WA	TO M2 WEST JOHANNES	E, EPSOME ROAD, UMGENI ROAD, LEOPOLD STREET BURG, INTO AND ALONG HARROW ROAD, ANDERSON KI RANK JOHANNESBURG AND RETURN.	, INTO AND N STREET,		
	RETURN TRIP.	RETURN TRIP. ROUTE: FROM WANDERERS STREET TAXI RANK INTO PLAIN STREET, TROY STREET, ANDERSON STREET, INTO AND ALONG HARROW ROAD, INTO					
	AND ALONG M2 EAS LEFT INTO ALBERT	ST, INTO AND ALONG N3 PASSING HARRIS STREET, UMGENI ROAD INTO CRABBE S	SMITH, AND PIETERMA	RITZBURG TO DURBAN, INTO OLD DUTCH ROAD, ALIC	DAD, INTO E STREET,		
12.2	FROM CARTWRIGH	9732 - DURBAN TO KRANSKOP T FLATS TAXI RANK, INTO UMGENI ROAD G R74 BY PASSING STANGER TO KRANSK	O TURN INTO ARGYLE R KOP, RIGHT INTO MAIN	OAD AND JOIN M4 PROCEED TO N2 AT BALLITO, PRO ROAD KRANSKOP TO KRANSKOP TAXI RANK AND RET	CEED ALONG IURN.		
	ALONG M4 TO DUR		ITO UMGENI ROAD, RIG	STANGER, INTO AND ALONG N2, JOIN M4 AT BALLITC HT INTO LEOPOLD STREET, RIGHT INTO WARWICK AV K.			
12.3	21004R21004R00049746 - DURBAN TO MANGUZA FROM APPROVED TAXI RANKS IN DURBAN TO APPROVED TAXI RANKS IN MANGUZA DIRECT AND RETURN.						
	N2, INTO AND ALON	FROM CARTWRIGHT FLATS TAXI RANK INTO UMGENI ROAD TURN INTO ARGYLE ROAD AND JOIN M4 PROCEED TO N2 AT BALLITO, INTO AND ALONG N2, INTO AND ALONG R38, INTO AND ALONG R38, INTO AND ALONG R38 BY PASSING JOZINI INTO AND ALONG R22 TO KWANGWANASE, INTO MAIN ROAD KWANGWANASE TO KWANGWANASE TAXI RANK AND RETURN.					
	RETURN	RETURN					
	BALLITO, PROCEED		GYLE STREET, LEFT IN	ND ALONG R38 PASSING JOZINI, INTO AND ALONG N2 TO UMGENI ROAD, RIGHT INTO LEOPOLD STREET, RIC RTWRIGHT FLATS TAXI RANK.			
12.4		9751 - DURBAN TO PONGOLA ANKS IN DURBAN TO APPROVED TAXI RAI	NKS IN PONGOLA DIRE	CT AND RETURN.			
		FROM CARTWRIGHT FLATS TAXI RANK, INTO UMGENI ROAD, INTO ARGYLE ROAD JOIN M4 PROCEED TO N2 AT BALLITO, INTO AND ALONG N2 TO PONGOLA, TURNING INTO PONGOLA TAXI RANK AND RETURN.					
	RETURN						
		HT INTO LEOPOLD STREET, RIGHT INTO		ALONG M4 TO DURBAN, RIGHT INTO ARGYLE ROAD, L BHT INTO ALICE STREET LEFT INTO ALBERT STREET,			
12.5		9757 - DURBAN TO FICKSBURG AXI RANK IN DURBAN TO APPROVED TA)	XI RANK IN FICKSBURG	DIRECT AND RETURN			
	ROUTE: FROM CARTWRIGHT FLATS TAXI RANK INTO AND ALONG UMGENI ROAD RIGHT INTO AND ALONG LEOPOLD STREET INTO AND ALONG N3 TO HARRISMITH INTO AND ALONG R712, INTO AND ALONG R711 VIA FOURIESBERG, INTO AND ALONG R26 TO FICKSBURG, INTO MC CABE STREET, INTO AND ALONG TOORN STREET TO TAXI RANK IN FICKSBURG AND RETURN.						
	RETURN TRIP.						
	FICKSBURG, INTO A			CABE STREET INTO AND ALONG R26, INTO AND ALONG BAN, INTO OLD DUTCH ROAD, ALICE STREET, LEFT INT			
	FROM FICKSBURG M13, JOIN N3 AT PA CARTWRIGHT FLAT	RADISE VALLEY INTO AND ALONG N3 TO	3 TO PINETOWN INTO A	RS ONLY): ND ALONG OLD MAIN ROAD RIGHT INTO CROMPTON S ITCH ROAD, ALICE STREET LEFT INTO ALBERT STREE			
2.6		9761 - CHARTER SERVICE: S WITHIN THE PROVINCE OF KZN ONLY. I	NO PICKING UP OR SET	TING DOWN OF PASSENGERS EN ROUTE.			
12.7	21004R21007X1004 FROM CRABBE STR	9753 - DURBAN TO HLABISA REET TAXI RANK LEFT INTO OSBORNE STI	REET, INTO FIRST AVE	NUE / STAMFORDHILL ROAD INTO ARGYLE ROAD JOIN IND ALONG R618 TO TAXI RANK AT HLABISA AND RET			
	1						

		transport		GAZETTE
Q2		Department:		LGKZNG10-2023-JUN
		Transport Province of KwaZulu-Nata	al	REGION: ALL
40.0				
12.8		0049739 - DURBAN TO LADYSMITH/ EI		AD, UMGENI ROAD INTO LEOPOLD STREET, JOIN
				IRN AT QUEEN STREET TO LADYSMITH TAXI RANK
			INTO N11, INTO AND ALONG R103, JOIN N3 AT C RT STREET, UMGENI ROAD TO CRABBE STREET	OLENSO, INTO AND ALONG N3 TO DURBAN, INTO TAXI RANK.
12.9			VED TAXI RANK IN MANDINI DIRECT AND RETUR	2N
	ALONG N2 UNTI		ARNALL TO R102, INTO AND ALONG R102 TO R2	JOIN M4 PROCEED TO N2 AT BALLITO, INTO AND 58 INTO MANDINI, INTO AND ALONG MAIN ROAD
	RETURN TRIP.			
	ALONG R245, IN	ITO N2, JOIN M4 AT BALLITO, PROCEE	S MAIN ROAD FROM AMATIKULU, INTO R258, INT ED ALONG M4 TO DURBAN, RIGHT INTO ARGYLE RIGHT INTO ALICE STREET, LEFT INTO ALBERT \$	ROAD, LEFT INTO UMGENI ROAD, RIGHT INTO
12.10	21004R2100F51	0049737 - DURBAN TO NEWCASTLE		
	ALONG N3 AND		O AND ALONG R103, INTO AND ALONG N11 TO N	AD AND TURN INTO LEOPOLD STREET, INTO AND IEWCASTLE, TURN INTO ALLEN STREET, INTO
			STREET, INTO KIRKLAND STREET, INTO ALLEN DURBAN, INTO OLD DUTCH ROAD, ALICE STRE	STREET, INTO AND ALONG N11, INTO AND ALONG ET
12.11			VED TAXI RANK IN STANGER DIRECT AND RE TU	JRN
	ROUTE: FROM ( UMHLALI, JOIN I AND RETURN.	CARTWRIGHT FLATS TAXI RANK INTO R102 VIA SHAKASKRAAL TURN INTO C	UMGENI ROAD TURN INTO ARGYLE ROAD AND CHIEF ALBERT LUTHULI STREET INTO BALCOMB	JOIN M4, INTO AND ALONG M4, INTO R214 VIA E ROAD TO KWA DUKUZA/STANGER TAXI RANK
	RETURN TRIP.			
	INTO R214 VIA L	JMHLALI , INTO AND ALONG M4 TO DU	NTO BALCOMBE ROAD, INTO CHIEF ALBERT LUT JRBAN, INTO ARGYLE ROAD, LEFT INTO UMGEN LEFT INTO ALBERT STREET, INTO CARTWRIGH	
12.12		0049749 - DURBAN TO MKUZE ED TAXI RANK IN DURBAN TO APPRO'	VED TAXI RANK IN MKUZE DIRECT AND RETURN	I.
			I ROAD TURN INTO ARGYLE ROAD AND JOIN M4 ENUE TO MKUZE TAXI RANK AND RETURN.	PROCEED TO N2 AT BALLITO, INTO AND ALONG
	RETURN			
	RIGHT INTO AR		) MAIN ROAD, INTO AND ALONG N2, JOIN M4 AT I D, RIGHT INTO LEOPOLD STREET, RIGHT INTO V TAXI RANK.	
12.13		0049743 - DURBAN TO MELMOTH ED TAXI RANKS IN DURBAN TO APPRO	OVED TAXI RANK IN MELMOTH DIRECT AND RET	URN.
				AD INTO ARGYLE ROAD JOIN M4 PROCEED TO N2 STREET TO MELMOTH TAXI RANK AND RETURN.
	RETURN			
	DURBAN, RIGHT	FINTO ARGYLE ROAD, LEFT INTO UM	, INTO AND ALONG R66, INTO AND ALONG N2, JC GENI ROAD, RIGHT INTO LEOPOLD STREET, RIG ROAD TO CRABBE STREET TAXI RANK.	DIN M4 AT BALLITO; PROCEED ALONG M4 TO SHT IN TO WARWICK AVENUE, RIGHT INTO ALICE
12.14	21004R22071P1	0049740 - DURBAN TO GINGINDLOVU		
			VED TAXI RANK IN GINGINDLOVU DIRECT AND R	
	ROAD JOIN M4 I	PROCEED TO N2 AT BALLITO, PROCE	KI RANK, INTO OSBORNE STREET, INTO FIRST AV ED ALONG THE N2 TO R258, INTO AND ALONG F REET TO GINGINDLOVU TAXI RANK AND RETURN	R258, INTO AND ALONG ROAD R102 TO MAIN
	BALLITO, PROC	EED ALONG M4 TO DURBAN, RIGHT IN	NK INTO MAIN STREET, INTO AND ALONG R102, NTO ARGYLE ROAD, LEFT INTO UMGENI ROAD, F T INTO ALBERT STREET, INTO UMGENI ROAD TC	RIGHT INTO LEOPOLD STREET, RIGHT INTO

		transport	GAZETTE
2		Department:	
		Transport	REGION: ALL
	AND	Province of KwaZulu-Natal	REGION: ALL
12.15		0049747 - DURBAN TO MTUBATUBA ED TAXI RANK IN DURBAN TO APPROVED TAX 9.	I RANK IN MTUBATUBA DIRECT AND RETURN
	PROCEED TO N	2 AT BALLITO, INTO AND ALONG N2 TO BHOB	ORNE STREET INTO FIRST AVENUE / STAMFORDHILL ROAD INTO ARGYLE ROAD JOIN M4 OZA ROAD (MTUBATUBA) INTO AND ALONG BHOBOZA ROAD, INTO AND ALONG ) AND ALONG NYATHI ROAD TO MTUBATUBA TAXI RANK AND RETURN.
	RETURN TRIP.		
	INTO AND ALON INTO UMGENI R	IG BHOBOZA ROAD, INTO AND ALONG N2, JOI	ATHI ROAD, INTO AND ALONG JOHN ROSS ROAD, INTO AND ALONG RIVERVIEW ROAD, N M4 AT BALLITO, PROCEED ALONG M4 TO DURBAN, RIGHT INTO ARGYLE ROAD, LEFT NTO WARWICK AVENUE, RIGHT INTO ALICE STREET, LEFT INTO ALBERT STREET,
12.16		049752 - DURBAN TO NONGOMA ED TAXI RANK IN DURBAN TO APPROVED TAX	I RANK IN NONGOMA .
	FORWARD TRIP	<u>.</u>	
	M4 PROCEED TO		RNE STREET, INTO FIRST AVENUE / STAMFORDHILL ROAD INTO ARGYLE ROAD AND JOIN 6, INTO AND ALONG R66 BY PASSING ESHOWE, INTO AND ALONG R34, TURN TO R66 TO ND RETURN.
	RETURN TRIP.		
	AND ALONG N2, STREET, RIGHT	, JOIN M4 AT BALLITO, PROCEED ALONG M4 T INTO WARWICK AVENUE, RIGHT INTO ALICE	SSING ULUNDI, INTO AND ALONG R34, INTO AND ALONG R66 BY PASSING ESHOWE, INTO O DURBAN, RIGHT INTO ARGYLE ROAD, LEFT INTO UMGENI ROAD, RIGHT INTO LEOPOLD STREET, LEFT INTO ALBERT STREET, UMGENI ROAD, TO CRABBE STREET TAXI RANK.
12.17		0049733 - DURBAN TO DUNDEE	
	N3 AND PROCE		, INTO FIRST AVENUE JOIN EPSOME ROAD, UMGENI ROAD INTO LEOPOLD STREET JOIN R103, JOIN N11 PROCEED TO R692 TO DUNDEE INTO AND ALONG R68, INTO DUNDEE RETURN.
			NTO AND ALONG R692, INTO AND ALONG N11, INTO AND ALONG R103, JOIN N3 AT DAD, ALICE STREET, LEFT INTO ALBERT STREET, UMGENI ROAD TO CRABBE STREET
12.18		0049745 - DURBAN TO BABANANGO ED TAXI RANK IN DURBAN TO APPROVED TAX	I RANK IN BABANANGO DIRECT AND RETURN.
			TURN INTO ARGYLE ROAD AND JOIN M4 PROCEED TO N2 AT BALLITO, INTO AND ALONG G R68 TO TAXI RANK AT BABANANGO AND RETURN.
	RETURN TRIP		
	INTO ARGYLE R		AND ALONG R66, INTO N2, JOIN M4 AT BALLITO; PROCEED ALONG M4 TO DURBAN, RIGHT LEOPOLD STREET, RIGHT INTO WARWICK AVENUE, RIGHT INTO ALICE STREET, LEFT
12.19		0049756 - DURBAN TO VRYHEID ED TAXI RANK IN DURBAN TO APPROVED TAX 9.	I RANK IN VRYHEID DIRECT AND RETURN
	BALLITO INTO A		RNE STREET, INTO FIRST AVENUE, STAMFORDHILL ROAD JOIN M4 PROCEED TO N2 AT O AND ALONG R34 VIA MELMOTH AND CONTINUE TO VRYHEID EAST ON R34 JOIN EID TAXI RANK AND RETURN.
	RETURN TRIP.		
	ALONG R66 VIA UMGENI ROAD,	GINGINDLOVU, INTO AND ALONG N2, JOIN M4	NTO STRETCH STREET, INTO R34 WEST, INTO AND ALONG R34 VIA MELMOTH, INTO AND 4 AT BALLITO, PROCEED ALONG M4 TO DURBAN, RIGHT INTO ARGYLE ROAD, LEFT INTO VARWICK AVENUE, RIGHT INTO ALICE STREET, LEFT INTO ALBERT STREET, UMGENI
		RIP IS THE FORWARD TRIP IN REVERSE SAVE	AND EXCEPT WHERE ONE WAY STREETS IN CITY AREAS DO NOT ALLOW THIS TO THAT OF THE FORWARD TRIP AND AS PRESCRIBED BY THE RELEVANT LOCAL
12.20	21004R2207TM1	0049736 - DURBAN TO HLUHLUWE	
	N2 AT BALLITO,		, INTO FIRST AVENUE / STAMFORDHILL ROAD INTO ARGYLE ROAD JOIN M4 PROCEED TO NTO MAIN ROAD HLULUWE, INTO HLULUWE TAXI RANK AND RETURN.
	RIGHT INTO ARC		DNG R22, INTO AND ALONG N2, JOIN M4 AT BALLITO; PROCEED ALONG M4 TO DURBAN, T INTO LEOPOLD STREET, RIGHT INTO WARWICK AVENUE, RIGHT INTO ALICE STREET, E STREET TAXI RANK
12.21	21004R2207W31	10049734 - DURBAN TO RICHARDS BAY	
	N2 AT BALLITO,		, INTO FIRST AVENUE / STAMFORDHILL ROAD INTO ARGYLE ROAD JOIN M4 PROCEED TO IG R34 (JOHN ROSS HIGHWAY), INTO AND ALONG BULLION ROAD, INTO KRUGER RAND
	ALONG N2, JOIN	M4 AT BALLITO, PROCEED ALONG M4 TO DU	I, INTO AND ALONG BULLION ROAD, ALONG R34 (JOHN ROSS HIGHWAY), INTO AND IRBAN, RIGHT INTO ARGYLE ROAD, LEFT INTO UMGENI ROAD, RIGHT INTO LEOPOLD STREET, LEFT INTO ALBERT STREET, INTO UMGENI ROAD INTO CRABBE STREET TAXI

		transport		GAZETTE
22		Department:		
		Transport		REGION: ALL
	STURING SUCK	Province of KwaZulu-Natal		REGION. ALL
12.22	21004R2207XJ10 FROM APPROVE	0049741 - DURBAN TO EMPANGENI ED TAXI RANK IN DURBAN TO APPROVED TAX	RANKS IN EMPANGENI DIRECT AND RET	URN.
	N2 AT BALLITO,	STREET TAXI RANK, INTO OSBORNE STREET, INTO AND ALONG N2 TO R66, INTO AND ALON OSS HIGHWAY TO EMPANGENI "A" TAXI RANK	G R66 BY PASSING GINGINDLOVU, INTO A	OAD INTO ARGYLE ROAD JOIN M4 PROCEED TO ALONG R102 TO EMPANGENI, LEFT INTO AND
	RETURN			
	AND ALONG N2,	ENI "A" TAXI RANK INTO AND ALONG JOHN RO JOIN M4 AT BALLITO, PROCEED ALONG M4 TI INTO WARWICK AVENUE, RIGHT INTO ALICE S	D DURBAN, RIGHT INTO ARGYLE ROAD, LI	D ALONG R66 BY PASSING GINGINDLOVU, INTO EFT INTO UMGENI ROAD, RIGHT INTO LEOPOLD D UMGENI ROAD TO CRABBE STREET TAXI
	N2 AT BALLITO,	STREET TAXI RANK, INTO OSBORNE STREET, INTO AND ALONG N2 TO R66, INTO AND ALON SENI RAIL), TO "B" RANK EMPANGENI RAIL AND	G R66 BY PASSING GINGINDLOVU INTO A	DAD INTO ARGYLE ROAD JOIN M4 PROCEED TO ND ALONG R102, INTO AND ALONG TANNER
	RETURN			
	N2, JOIN M4 AT INTO WARWICK	BALLITO, PROCEED ALONG M4 TO DURBAN, R AVENUE, RIGHT INTO ALICE STREET, LEFT IN	IGHT INTO ARGYLE ROAD, INTO UMGENI	
12.23		0049760 - DURBAN TO WELKOM.		
	HARRISMITH, IN	CARTWRIGHT FLATS TAXI RANK INTO AND ALC ITO AND ALONG N5 VIA BETHLEHEM, SENEKAI WER ROAD TO CONSTANTIA / MOTHUSI ROAD	, INTO AND ALONG R70 VIA VENTERSBER	
	RETURN TRIP.			
	AND ALONG R70		SENEKAL AND BETHLEHEM, INTO HARR	NAD, INTO AND ALONG R73 VIA VIRGINIA, INTO ISMITH, INTO AND ALONG N3 TO DURBAN, INTO
	ALTERNATIVEL	Y: VIA PINETOWN ON RETURN TRIPS TO DURE	AN (DROP PASSENGERS ONLY).	
		ITO N3 INTO AND ALONG M13 TO PINETOWN EY INTO AND ALONG N3 TO DURBAN INTO OL		T INTO CROMPTON STREET TO M13, JOIN N3 AT WRIGHT FLATS TAXI RANK.
	NO PASSENGER NB: RETURN JO	RS TO BE PICKED UP IN PINETOWN. SURNEY		
		RIP IS THE FORWARD TRIP IN REVERSE SAVE UTE SHALL BE AS CLOSE AS POSSIBLE TO TH		S IN CITY AREAS DO NOT ALLOW THIS WHER SCRIBED BY THE RELEVANT LOCAL AUTHORITY.
12.24		0049759 - DURBAN TO QWA QWA ED TAXI RANK IN DURBAN TO APPROVED TAX 2.	RANK IN QWAQWA DIRECT AND RETURN	ı
		CARTWRIGHT FLATS TAXI RANK INTO AND ALC ROM HARRISMITH ALONG R712, INTO AND ALO		OPOLD STREET, INTO AND ALONG N3 TO LONG MAMPOI STREET TO QWAQWA TAXI RANK
	ALTERNATIVEL	YINTO AND ALONG N3 TO R74, INTO AND AL T TO QWAQWA TAXI RANK AND RETURN.	ONG R74, TO R712, INTO AND ALONG R71	2, INTO AND ALONG R57 TO PHUTHADITJABA,
	RETURN TRIP.			
	ALONG N3 TO D	QWAQWA TAXI RANK INTO AND ALONG MAMP OURBAN, INTO OLD DUTCH ROAD, ALICE STRE	ET, LEFT INTO ALBERT STREET, INTO CAP	
		Y: VIA PINETOWN ON RETURN TRIPS TO DURE		
	M13, JOIN N3 AT CARTWRIGHT F	A TAXI RANKTO N3 INTO AND ALONG M13 T( F PARADISE VALLEY INTO AND ALONG N3 TO I (LATS TAXI RANK. RS TO BE PICKED UP IN PINETOWN.	DURBAN INTO OLD DUTCH ROAD, ALICE S	TREET LEFT INTO ALBERT STREET TO
12.25	FROM CRABBE PROCEED TO N	10049731 - DURBAN TO MAHLABATHINI STREET TAXI RANK, INTO OSBORNE STREET, 2 AT BALLITO, INTO AND ALONG N2 TO R66, IN ULUNDI, INTO PRINCESS MAGOGO STREET TO	TO AND ALONG R66 BY PASSING ESHOW	
	ESHOWE, INTO	STREET, RIGHT INTO WARWICK AVENUE, RIG	ED ALONG M4 TO DURBAN, RIGHT INTO A	RGYLE ROAD, LEFT INTO UMGENI ROAD, RIGHT
12.26	2206LS22071P10	0053699 - DURBAN TO GINGINDLOVU		
	FROM APPROVE	ED TAXI RANK IN DURBAN TO APPROVED TAX	RANK IN GINGINDLOVU DIRECT AND RET	FURN.
	PROCEED TO N	CRABBE STREET TAXI RANK, INTO OSBORNE 5 2 AT BALLITO, PROCEED ALONG THE N2 TO R CONTINUE ALONG MAIN STREET TO GINGIND	258, INTO AND ALONG R258, INTO AND AL	
	RETURN TRIP.			
	DURBAN, RIGHT	GINGINDLOVU TAXI RANK INTO MAIN STREET, I INTO ARGYLE ROAD, LEFT INTO UMGENI ROA NTO ALBERT STREET, INTO UMGENI ROAD TO	AD, RIGHT INTO LEOPOLD STREET, RIGHT	

		transport	GAZETTE	
235		Department:		
1		Transport	LGKZNG10-2023-JUN	
	Survey and the survey of the s	Province of KwaZulu-Natal	REGION: ALL	
12.27		)049748 - DURBAN TO ESHOWE ED TAXI RANK IN DURBAN TO APPROVED TAXI RANK IN ESHOWE DIR	ECT AND RETURN.	
	PROCEED TO N	STREET TAXI RANK, LEFT INTO OSBORNE STREET INTO FIRST AVEN 2 AT BALLITO, CONTINUE ALONG N2 TO R66, INTO AND ALONG R66, 1 D TO ESHOWE TAXI RANK AND RETURN.		
	RETURN			
	BALLITO, PROCI	TAXI RANK INTO OSBORNE ROAD, INTO AND ALONG JOHN ROSS HIG EED ALONG M4 TO DURBAN, RIGHT INTO ARGYLE ROAD, LEFT INTO IUE, RIGHT INTO ALICE STREET, LEFT INTO ALBERT STREET, UMGEN	UMGENI ROAD, RIGHT INTO LEOPOLD STREET, RIGHT INTO	
12.28	KZPRERC27280	38 - DURBAN TO STANDERTON.		
	STREET), INTO I INTO LYELL STR MBEKI DRIVE, IN	E ROAD TAXI RANK, LEFT TO FIRST AVENUE, BECOMES EPSOM ROA N3, PASS MOOI RIVER OFF RAMP AND TURN RIGHT TO R103, PASS C REET, LYELL STREET BECOMES N11, PASS NEWCASTLE, LEFT TO AD ITO R23 PASS PERDEKOP, R23 BECOMES R546, RIGHT TO VRY STRE IT INTO BURGER STREET TAXI RANK.	OLENSO, PASS ROOSBOM OFF RAMP AND TURN RIGHT TO N11, ELADE TAMBO STREET, PASS VOLKSRUST, RIGHT TO GOVAN	
	RETURN ROUTE.			
	FROM STANDERTON TAXI RANK IN BURGER STREET, INTO MONANI MASIYELA STREET, LEFT TO VRY STREET, LEFT TO R23, RIGHT TO ADELADE TAMBO STREET, LEFT TO N11 OFF RAMP AND TURN LEFT TO R103, PASS ROOSBOM AND COLENSO OFF RAMP AND LEFT TO N3, PASS ALL PLACES MENTIONED BEFORE ON N3, LEFT TO OLD DUTCH ROAD, INTO JOHANNES NKOSI (ALICE STREET), LEFT TO INGCUCE (ALBERT STREET), INTO UMNGEN ROAD. LEFT TO CRABBE STREET TAXI RANK.			
12.29	KZPRERC27282	83 - DURBAN TO WITBANK.		
	STREET), INTO I INTO LYELL STR	E ROAD TAXI RANK, LEFT TO FIRST AVENUE, BECOMES EPSOM ROA N3, PASS MOOI RIVER OFF RAMP AND TURN RIGHT TO R103, PASS C REET, LYELL STREET BECOMING N11, PASS LADYSMITH, PASS NEWC ASS ERMELO, PASS HENDRINA, LEFT TO R38, RIGHT TO R542, RIGHT	OLENSO, PASS ROOSBOM OFF RAMP AND TURN RIGHT TO N11, ASTLE, PASS CHARLESTOWN, PASS VOLKSRUST, PASS	
	RETURN ROUTE	<u>.</u>		
	AND LEFT TO R	AXI RANK IN WITBANK, LEFT TO BEAUTY STREET, LEFT TO R544, RIG 103, PASS ROOSBOM AND COLENSO OFF RAMP AND LEFT TO N3, LE TO INGCUCE (ALBERT STREET), INTO UMNGENI ROAD, LEFT TO CRA	FT TO OLD DUTCH ROAD, INTO JOHANNES NKOSI (ALICE	
12.30	KZPRERC27285	77 - DURBAN TO VEREENIGING		
	STREET), INTO I	E ROAD TAXI RANK, LEFT TO FIRST AVENUE, BECOMES EPSOM ROA N3, PASS PIETERMARITZBURG, PASS MOOI RIVER, PASS HARRISMITI ZOG STREET, LEFT TO UNION STREET, TO VEREENIGING TAXI RANK	H, PASS WARDEN, LEFT TO R54, LEFT TO R42, RIGHT TO	
	RETURN ROUTE	:		
		GING TAXI RANK (RS022), RIGHT TO GENERAL HERTZOG, RIGHT R54 EFT TO OLD DUTCH ROAD, INTO JOHANNES NKOSI (ALICE STREET), I T TAXI RANK.		

		<b>transport</b> Department: Transport Province of KwaZulu-Natal		GAZETTE LGKZNG10-2023-JUN REGION: ALL
1)	Application Nun	nber: APP0156930	2)	Gazette Number: LGKZNG10-2023-JUN
3)	Applicant: BA G ID NO. 66070854 Association: UN ASSOCIATION		4)	Applicant Address: 35 STEVEN PARK 39 SOUTH BEACH ROAD DURBAN NORTH DURBAN
				4001
5)	Existing Licence ID NO. NOT APP	e Holder: NOT APPLICABLE PLICABLE	6)	Existing Licence Holder Address: NOT APPLICABLE
7)	Type of applicat	tion: NEW OPERATING LICENCE	8)	Operating Licence Number: LKNKZN0149087
9)	Vehicle Type: M	INIBUS TAXI	10)	1 X 9-16 (SEATED) + 0 (STANDING)
11)	Region: GREAT	ERNORTH		
12.1	FROM TAXI RAN M4, INTO NORTH ADDISON DRIVE RETURN ALONG		IVE, INT	
12.2	FROM AN APPR KENSINGTON DI ARMSTRONG AV IN WILLIAM CAM	RIVE, INTO NEWPORT AVENUE, RIGHT INTO AUBREY DRIVE VENUE, AND PROCEED TO LA-LUCIA RANK, OPPOSITE LA-LU IPBELL DRIVE. LEFT INTO ADDISON DRIVE LEFT INTO UMHL/	, LEFT I ICIA MA ANGA R	SURN ROAD, INTO NORTHWAY, LEFT INTO BEACHWAY, LEFT INTO NTO DAVID AVENUE, LEFT INTO BREAMER AVENUE, RIGHT INTO LL FROM LA-LUCIA TAXI RANK INTO ARMSTRONG AVENUE RIGHT OCKS DRIVE, LEFT INTO NORTHWAY, INTO N.M.R AVENUE, INTO ROCEED TO RANK ON MARKET ROAD, RETURN ROUTE SAME AS 1.
12.3	2206LS2206LS00	0054243 - 3. UMHLANGA ROCKS TO DURBAN CBD.		
	PROCEED TO LA AVENUE, INTO ORDINANCE RO ROAD AND RET	A-LUCIA TAXI RANK, FROM LÅ LUCIA TAXI RANK INTO ARMST KENSINGTON DRIVE , RIGHT INTO BEACH WAY , LEFT INTO 1 AD, INTO LEOPOLD STREET, RIGHT INTO WARWICK AVENUE URN ALONG THE SAME ROUTE.	RONG	T INTO UMHLANGA ROCKS DRIVE, LEFT INTO ADDISON DRIVE, AVENUE, LEFT INTO WILLIAM CAMPBELL DRIVE, INTO NEWPORT WAY, INTO N.M.R AVENUE, INTO WALNUT ROAD, RIGHT INTO MARKET ROAD AND PROCEED TO THE RANK ON CENTENARY
12.4	2206LS2206LS00	0054244 - 4. UMHLANGA VIA LA LUCIA TO DURBAN CBD.		
	INTO TANAGER WAY, RIGHT INTO LAGOON DRIVE, RIGHT INTO LIGHTHOUSE ROAD, RIGHT INTO UMHLANGA ROCKS DRIVE, LEFT INTO ADDISON DRIVE, LEFT INTO WILLIAM CAMPBELL DRIVE, RIGHT INTO ARMSTRONG AVENUE AND PROCEED TO LA LUCIA TAXI RANK, BACK INTO ARMSTRONG AVENUE AND PROCEED TO LA LUCIA TAXI RANK, BACK INTO ARMSTRONG AVENUE, LIET INTO BRAMAR AVENUE, RIGHT INTO DAVENUE, RIGHT INTO AUBREY DRIVE, LEFT INTO NEWPORT AVENUE, INTO KENSINGTON DRIVE, RIGHT INTO BEACHWAY, RIGHT INTO NORTHWAY, INTO BLACKBURN ROAD, AND LEFT INTO NORTHCOAST ROAD INTO UMGENI ROAD, RIGHT INTO LEOPOLD STREET, RIGHT INTO WARWICK AVENUE AND PROCEED TO THE RANK IN CENTENARY ROAD.			
12.5	2206LS2206LS00	0054245 - 5. UMHLANGA VIA REDHILL TO DURBAN CBD.		
	NEWLANDS DRI DRIVE , INTO UN RIGHT INTO LEC CENTENARY RC	/IHLANGA ROCKS DRIVE , RIGHT INTO NORTHWAY , INTO BL )POLD STREET , RIGHT INTO WARWICK AVENUE, INTO CENT )AD.	, INTO H ACK BU TENARY	IERALD, LEFT INTO CAMPBELL DRIVE, RIGHT INTO HERRWOOD RN ROAD, LEFT INTO NORTH COAST ROAD, INTO UMGENI ROAD,
12.6	2206LS2206LS00	0054247 - 6. UMHLANGA VIA SOLDIERS WAY TO CENTENARY	ROAD	
	LEFT INTO THE		ORDAN	AY, RIGHT INTO LAGOON DRIVE, RIGHT INTO LIGHTHOUSE ROADS, ANCE ROAD , INTO LEOPOLD STEET, RIGHT INTO WARWICK CENTENARY ROAD.

2	transport Department: Transport		GAZETTE LGKZNG10-2023-JUN	
~	Province of KwaZulu-Natal		REGION: ALL	
1)	Application Number: APP0156931	2)	Gazette Number: LGKZNG10-2023-JUN	
3)	Applicant: BA GASELA ID NO. 6607085415087 Association: UMHLANGA ROCKS DURBAN NORTH TAXI ASSOCIATION	4)	Applicant Address: 35 STEVEN PARK 39 SOUTH BEACH ROAD DURBAN NORTH DURBAN	
5)	Existing Licence Holder: NOT APPLICABLE ID NO. NOT APPLICABLE	6)	4001 Existing Licence Holder Address: NOT APPLICABLE	
7)	Type of application: NEW OPERATING LICENCE	8)	Operating Licence Number: LGKZN1403001114	
9)	Vehicle Type: MINIBUS TAXI	10)	1 X 9-16 (SEATED) + 0 (STANDING)	
11)	1) Region: GREATER NORTH			
12.2	<ul> <li>FROM TAXI RANK ON MARKET ROAD, LEFT INTO ALICE STREET, INTO OLD FORT ROAD, LEFT INTO NMR AVENUE, LEFT INTO STANGER STREET INTO M4, INTO NORTHWAY, RIGHT INTO BEACHWAY, LEFT INTO KENSINGTON DRIVE, INTO NEWPORT AVENUE, INTO WILLIAM CAMPBELL DRIVE, LEFT INTO ADDISON DRIVE, AND CONTINUE TO UMHLANGA ROCKS DRIVE.</li> <li>RETURN ALONG ADDISON DRIVE, RIGHT INTO WILLIAM CAMPBELL DRIVE, INTO NEWPORT AVENUE, INTO KENSINGTON DRIVE, RIGHT INTO MARGARET MAYTOM AVENUE AND PROCED TO UMHLANGA ROCKS DRIVE.</li> <li>2206LS2206LS00054240 - REDHILL TO LA LUCIA</li> <li>FROM AN APPROVED TAXI RANK ON BLACKBURN ROAD (RED HILL) ALONG BLACKBURN ROAD, INTO NORTHWAY, LEFT INTO BEACHWAY, LEFT INTO AWBREY DRIVE, LEFT INTO DAVID AVENUE, AND PROCEED TO UMHLANGA ROCKS DRIVE AND RELURN TO APVROVED LEFT INTO BEACHWAY, LEFT INTO AMBREY DRIVE, LEFT INTO DAVID AVENUE, LEFT INTO BREAMER AVENUE, RIGHT INTO AUBREY DRIVE, LEFT INTO DAVID AVENUE, LEFT INTO BREAMER AVENUE, RIGHT INTO AVBRAY, DPOSITE LA-LUCIA MALL FROM LA-LUCIA TAXI RANK INTO ARMSTRONG AVENUE, RIGHT INTO ADDISON DRIVE, LEFT INTO AMBREAMER AVENUE, RIGHT INTO ADDISON DRIVE, LEFT INTO ARMSTRONG AVENUE, RIGHT INTO ADDISON DRIVE, LEFT INTO ARMSTRONG AVENUE, RIGHT INTO ANDREY DRIVE LEFT INTO DAVID AVENUE, LEFT INTO ARMSTRONG AVENUE RIGHT INTO ANDREY DRIVE LEFT INTO AMBREAMER AVENUE, RIGHT INTO INTO ARMSTRONG AVENUE RIGHT INTO ADDISON DRIVE LEFT INTO AMBREAMER AVENUE, NTO NORTHWAY, INTO N.M.R AVENUE.</li> </ul>			
12.3	INTO TANAGER RIGHT INTO LAGOON DRIVE, RIGHT INTO LIGHTHOUSE ROAD RIGHT INTO UMHLANGA ROCKS DRIVE, LEFT INTO ADDISON DRIVE, PROCEED TO LA-LUCIA TAXI RANK, FROM LA LUCIA TAXI RANK INTO ARMSTRONG AVENUE, LEFT INTO WILLIAM CAMPBELL DRIVE, INTO NEWPORT AVENUE, INTO KENSINGTON DRIVE, RIGHT INTO BEACH WAY, LEFT INTO NORTHWAY, INTO N.M.R AVENUE, INTO WALNUT ROAD, RIGHT INTO ORDINANCE ROAD, INTO LEOPOLD STREET, RIGHT INTO WARWICK AVENUE, INTO MARKET ROAD AND PROCEED TO THE RANK ON CENTENARY			
12.4	ROAD AND RETURN ALONG THE SAME ROUTE. 2206LS2206LS20054244 - 4. UMHLANGA VIA LA LUCIA TO DURBAN CBD. INTO TANAGER WAY, RIGHT INTO LAGOON DRIVE, RIGHT INTO LIGHTHOUSE ROAD, RIGHT INTO UMHLANGA ROCKS DRIVE, LEFT INTO ADDISON DRIVE, LEFT INTO WILLIAM CAMPBELL DRIVE, RIGHT INTO ARMSTRONG AVENUE AND PROCEED TO LA LUCIA TAXI RANK, BACK INTO ARMSTRONG AVENUE AND PROCEED TO LA LUCIA TAXI RANK, BACK INTO ARMSTRONG AVENUE AND PROCEED TO LA LUCIA TAXI RANK ACK INTO ARMSTRONG RIGHT INTO AUBREY DRIVE, LEFT INTO NEWPORT AVENUE, INTO KENSINGTON DRIVE, RIGHT INTO BEACHWAY, RIGHT INTO NORTHWAY, INTO BLACKBURN ROAD, AND LEFT INTO NORTHCOAST ROAD INTO UMGENI ROAD, RIGHT INTO LEOPOLD STREET, RIGHT INTO WARWICK AVENUE AND PROCEED TO THE RANK IN CENTENARY ROAD.			
12.5	2206LS2206LS00054245 - 5. UMHLANGA VIA REDHILL TO DURBAN ( FROM: TANAGER WAY TO AN APPROVED TAXI RANK IN DURBAN I NEWLANDS DRIVE, RIGHT INTO PARK DRIVE, LEFT INTO PROTLAI DRIVE, INTO UMHLANGA ROCKS DRIVE, RIGHT INTO NARWICK AVENUE, I	NTO DURBAN, IN ND DRIVE , INTO I ( , INTO BLACK BU	HERALD, LEFT INTO CAMPBELL DRIVE, RIGHT INTO HERRWOOD JRN ROAD, LEFT INTO NORTH COAST ROAD, INTO UMGENI ROAD,	
	CENTENARY ROAD.		I NOAD, TUNN NUMT AND PROCEED TO THE RAINCON	
12.6	2206LS2206LS00054247 - 6. UMHLANGA VIA SOLDIERS WAY TO CE			
	FROM TANAGER WAY TO AN APPROVED TAXI RANK IN DURBAN, I LEFT INTO THE M4, ALONG THE M4, INTO STANGER STREET, RIC AVENUE, INTO CENTENARY ROAD. TURN RIGHT AND PROCEED T	GHT INTO ORDAN		

2	trans	-		GAZETTE	
4	Transpor Province	of KwaZulu-Natal		REGION: ALL	
1)	Application Number: APP018	56933	2)	Gazette Number: LGKZNG10-2023-JUN	
3)	Applicant: BA GASELA ID NO. 6607085415087 Association: UMHLANGA RC ASSOCIATION	OCKS DURBAN NORTH TAXI	4)	Applicant Address: 35 STEVEN PARK 39 SOUTH BEACH ROAD DURBAN NORTH DURBAN	
5)	Existing Licence Holder: NO ID NO. NOT APPLICABLE	TAPPLICABLE	6)	4001 Existing Licence Holder Address: NOT APPLICABLE	
7)	Type of application: NEW OF	PERATING LICENCE	8)	Operating Licence Number: LGKZN1403001389	
9)	Vehicle Type: MINIBUS TAXI		10)	1 X 9-16 (SEATED) + 0 (STANDING)	
11)	Region: GREATER NORTH				
12.1	FROM TAXI RANK ON MARKET M4, INTO NORTHWAY, RIGHT ADDISON DRIVE, AND CONTIN RETURN ALONG ADDISON DR	NTO BEACHWAY, LEFT INTO KENSINGTO UE TO UMHLANGA ROCKS DRIVE.	N DRIVE, IN	DAD, LEFT INTO NMR AVENUE, LEFT INTO STANGER STREET INTO TO NEWPORT AVENUE, INTO WILLIAM CAMPBELL DRIVE, LEFT INTO EWPORT AVENUE , INTO KENSINGTON DRIVE , RIGHT INTO ETURN TO APPROVED RANK.	
12.2	KENSINGTON DRIVE, INTO NE ARMSTRONG AVENUE, AND P IN WILLIAM CAMPBELL DRIVE,	NK ON BLACKBURN ROAD (RED HILL) ALC WPORT AVENUE, RIGHT INTO AUBREY D ROCEED TO LA-LUCIA RANK, OPPOSITE I LEFT INTO ADDISON DRIVE LEFT INTO U	RIVE , LEFT I LA-LUCIA MA IMHLANGA R	BURN ROAD, INTO NORTHWAY, LEFT INTO BEACHWAY, LEFT INTO NTO DAVID AVENUE, LEFT INTO BREAMER AVENUE, RIGHT INTO LL FROM LA-LUCIA TAXI RANK INTO ARMSTRONG AVENUE RIGHT OCKS DRIVE, LEFT INTO NORTHWAY, INTO N.M.R AVENUE, INTO ROCEED TO RANK ON MARKET ROAD, RETURN ROUTE SAME AS 1.	
12.3	2206LS2206LS00054243 - 3. UN	IHLANGA ROCKS TO DURBAN CBD.			
	PROCEED TO LA-LUCIA TAXI F AVENUE, INTO KENSINGTON	XANK, FROM LA LUCIA TAXI RANK INTO A DRIVE , RIGHT INTO BEACH WAY , LEFT II POLD STREET, RIGHT INTO WARWICK AV	RMSTRONG	T INTO UMHLANGA ROCKS DRIVE, LEFT INTO ADDISON DRIVE , AVENUE , LEFT INTO WILLIAM CAMPBELL DRIVE , INTO NEWPORT NAY , INTO N.M.R AVENUE , INTO WALNUT ROAD , RIGHT INTO MARKET ROAD AND PROCEED TO THE RANK ON CENTENARY	
12.4	2206LS2206LS00054244 - 4. UN	IHLANGA VIA LA LUCIA TO DURBAN CBD.			
	INTO TANAGER WAY, RIGHT INTO LAGOON DRIVE, RIGHT INTO LIGHTHOUSE ROAD, RIGHT INTO UMHLANGA ROCKS DRIVE, LEFT INTO ADDISON DRIVE, LEFT INTO WILLIAM CAMPBELL DRIVE, RIGHT INTO ARMSTRONG AVENUE AND PROCEED TO LA LUCIA TAXI RANK, BACK INTO ARMSTRONG AVENUE AND PROCEED TO LA LUCIA TAXI RANK, BACK INTO ARMSTRONG AVENUE, LEFT INTO BREAMAR AVENUE, RIGHT INTO DAVID AVENUE, RIGHT INTO AUBREY DRIVE, LEFT INTO NEWPORT AVENUE, INTO KENSINGTON DRIVE, RIGHT INTO BEACHWAY, RIGHT INTO NORTHWAY, INTO BLACKBURN ROAD, AND LEFT INTO NORTHCOAST ROAD INTO UMGENI ROAD, RIGHT INTO LEOPOLD STREET, RIGHT INTO WARWICK AVENUE AND PROCEED TO THE RANK IN CENTENARY ROAD.				
12.5	2206LS2206LS00054245 - 5. UN	IHLANGA VIA REDHILL TO DURBAN CBD.			
	FROM: TANAGER WAY TO AN APPROVED TAXI RANK IN DURBAN INTO DURBAN, INTO TANAGER WAY, LEFT INTO LAGOON DRIVE4, LEFT INTO NEWLANDS DRIVE, RIGHT INTO PARK DRIVE, LEFT INTO PROTLAND DRIVE, INTO HERALD, LEFT INTO CAMPBELL DRIVE, RIGHT INTO HERRWOOD DRIVE, INTO UMHLANGA ROCKS DRIVE, RIGHT INTO NORTHWAY, INTO BLACK BURN ROAD, LEFT INTO NORTH COAST ROAD, INTO UMGENI ROAD, RIGHT INTO LEOPOLD STREET, RIGHT INTO WARWICK AVENUE, INTO CENTENARY ROAD, TURN RIGHT AND PROCEED TO THE RANK ON CENTENARY ROAD.				
12.6	2206LS2206LS00054247 - 6. UN	IHLANGA VIA SOLDIERS WAY TO CENTER	NARY ROAD		
	LEFT INTO THE M4 , ALONG TH		NTO ORDAN	AY, RIGHT INTO LAGOON DRIVE, RIGHT INTO LIGHTHOUSE ROADS, ANCE ROAD , INTO LEOPOLD STEET, RIGHT INTO WARWICK CENTENARY ROAD.	

		transport		GAZETTE	
3		Department: Transport		LGKZNG10-2023-JUN	
-	And a state of the	Province of KwaZulu-Natal		REGION: ALL	
1)	Application Nu	mber: APP0156934	2)	Gazette Number: LGKZNG10-2023-JUN	
3)	Applicant: BA C ID NO. 6607085 Association: UI ASSOCIATION		4)	Applicant Address: 35 STEVEN PARK 39 SOUTH BEACH ROAD DURBAN NORTH DURBAN	
				4001	
5)	Existing Licence ID NO. NOT API	e Holder: NOT APPLICABLE PLICABLE	6)	Existing Licence Holder Address: NOT APPLICABLE	
7)	Type of applica	tion: NEW OPERATING LICENCE	8)	Operating Licence Number: LGKZN1403001115	
9)	Vehicle Type: N	/INIBUS TAXI	10)	1 X 9-16 (SEATED) + 0 (STANDING)	
11)	Region: GREAT	ER NORTH			
12.1	2.1 2206U82206LS0054238 - CENTENARY ROAD TO UMHLANGA ROCKS FROM TAXI RANK ON MARKET ROAD, LEFT INTO ALICE STREET, INTO OLD FORT ROAD, LEFT INTO NMR AVENUE, LEFT INTO STANGER STREET INTO M4, INTO NORTHWAY, RIGHT INTO BEACHWAY, LEFT INTO KENSINGTON DRIVE, INTO NEWPORT AVENUE, INTO WILLIAM CAMPBELL DRIVE, LEFT INTO ADDISON DRIVE, AND CONTINUE TO UMHLANGA ROCKS DRIVE. RETURN ALONG ADDISON DRIVE, RIGHT INTO WILLIAM CAMPBELL DRIVE, INTO NEWPORT AVENUE, INTO KENSINGTON DRIVE, RIGHT INTO MARGARET MAYTOM AVENUE AND PROCEED TO UMHLANGA ROCKS DRIVE AND RETURN TO APPROVED RANK.				
12.2	FROM AN APPE KENSINGTON D ARMSTRONG A IN WILLIAM CAN	NRIVE, INTO NEWPORT AVENUE, RIGHT INTO AUBREY VENUE, AND PROCEED TO LA-LUCIA RANK, OPPOSIT MPBELL DRIVE, LEFT INTO ADDISON DRIVE LEFT INTO	DRIVE , LEFT II E LA-LUCIA MAI UMHLANGA RO	URN ROAD, INTO NORTHWAY, LEFT INTO BEACHWAY, LEFT INTO NTO DAVID AVENUE, LEFT INTO BREAMER AVENUE, RIGHT INTO LL FROM LA-LUCIA TAXI RANK INTO ARMSTRONG AVENUE RIGHT JOCKS DRIVE, LEFT INTO NORTHWAY, INTO N.M.R AVENUE, INTO IOCEED TO RANK ON MARKET ROAD, RETURN ROUTE SAME AS 1.	
12.3	2206LS2206LS0	0054243 - 3. UMHLANGA ROCKS TO DURBAN CBD.			
	PROCEED TO L AVENUE, INTO ORDINANCE RO	A-LUCIA TAXI RANK, FROM LA LUCIA TAXI RANK INTO KENSINGTON DRIVE , RIGHT INTO BEACH WAY , LEF	ARMSTRONG	T INTO UMHLANGA ROCKS DRIVE, LEFT INTO ADDISON DRIVE, AVENUE, LEFT INTO WILLIAM CAMPBELL DRIVE, INTO NEWPORT VAY, INTO N.M.R AVENUE, INTO WALNUT ROAD, RIGHT INTO WARKET ROAD AND PROCEED TO THE RANK ON CENTENARY	
12.4	2206LS2206LS0	0054244 - 4. UMHLANGA VIA LA LUCIA TO DURBAN CB	D.		
	INTO TANAGER WAY, RIGHT INTO LAGOON DRIVE, RIGHT INTO LIGHTHOUSE ROAD, RIGHT INTO UMHLANGA ROCKS DRIVE, LEFT INTO ADDISON DRIVE, LEFT INTO WILLIAM CAMPBELL DRIVE, RIGHT INTO ARMSTRONG AVENUE AND PROCEED TO LA LUCIA TAXI RANK, BACK INTO ARMSTRONG AVENUE AND PROCEED TO LA LUCIA TAXI RANK, BACK INTO ARMSTONG AVENUE, LEFT INTO BREAMAR AVENUE, RIGHT INTO DAVID AVENUE, RIGHT INTO AUBREY DRIVE, LEFT INTO NEWPORT AVENUE , INTO KENSINGTON DRIVE, RIGHT INTO BEACHWAY , RIGHT INTO NORTHWAY , INTO BLACKBURN ROAD, AND LEFT INTO NORTHCOAST ROAD INTO UMGENI ROAD, RIGHT INTO LEOPOLD STREET , RIGHT INTO WARWICK AVENUE AND PROCEED TO THE RANK IN CENTENARY ROAD.				
12.5	2206LS2206LS0	0054245 - 5. UMHLANGA VIA REDHILL TO DURBAN CB	D.		
	FROM: TANAGER WAY TO AN APPROVED TAXI RANK IN DURBAN INTO DURBAN, INTO TANAGER WAY, LEFT INTO LAGOON DRIVE4, LEFT INTO NEWLANDS DRIVE, RIGHT INTO PARK DRIVE, LEFT INTO PROTLAND DRIVE, INTO HERALD, LEFT INTO CAMPBELL DRIVE, RIGHT INTO HERRWOOD DRIVE, INTO UMHLANGA ROCKS DRIVE, RIGHT INTO NORTHWAY, INTO BLACK BURN ROAD, LEFT INTO NORTH COAST ROAD, INTO UMGENI ROAD, RIGHT INTO LEOPOLD STREET, RIGHT INTO WARWICK AVENUE, INTO CENTENARY ROAD, TURN RIGHT AND PROCEED TO THE RANK ON CENTENARY ROAD.				
12.6	2206LS2206LS0	0054247 - 6. UMHLANGA VIA SOLDIERS WAY TO CENT	ENARY ROAD		
	2206L52206L500054247 - 0. UMHLANGA VIA SOLDIERS WAY TO CENTENARY ROAD FROM TANAGER WAY TO AN APPROVED TAXI RANK IN DURBAN, INTO TANAGER WAY, RIGHT INTO LAGOON DRIVE, RIGHT INTO LIGHTHOUSE ROADS, LEFT INTO THE M4 , ALONG THE M4 , INTO STANGER STREET, RIGHT INTO ORDANANCE ROAD , INTO LEOPOLD STEET, RIGHT INTO WARWICK AVENUE , INTO CENTENARY ROAD, TURN RIGHT AND PROCEED TO THE RANK ON CENTENARY ROAD.				

		<b>transport</b> Department: Transport Province of KwaZulu-Natal		GAZETTE LGKZNG10-2023-JUN REGION: ALL	
1)	Application Nur	nber: APP0156936	2)	Gazette Number: LGKZNG10-2023-JUN	
3)	Applicant: BA G ID NO. 6607085 Association: UN ASSOCIATION		4)	Applicant Address: 35 STEVEN PARK 39 SOUTH BEACH ROAD DURBAN NORTH DURBAN	
5)	Existing Licenc ID NO. NOT API	e Holder: NOT APPLICABLE PLICABLE	6)	4001 Existing Licence Holder Address: NOT APPLICABLE	
7)	Type of applica	tion: NEW OPERATING LICENCE	8)	Operating Licence Number: LGKZN1403001284	
9)	Vehicle Type: N	IINIBUS TAXI	10)	1 X 9-16 (SEATED) + 0 (STANDING)	
11)	Region: GREAT	ERNORTH			
12.1	2.1 2206U82206LS00054238 - CENTENARY ROAD TO UMHLANGA ROCKS FROM TAXI RANK ON MARKET ROAD, LEFT INTO ALICE STREET, INTO OLD FORT ROAD, LEFT INTO NMR AVENUE, LEFT INTO STANGER STREET INTO M4, INTO NORTHWAY, RIGHT INTO BEACHWAY, LEFT INTO KENSINGTON DRIVE, INTO NEWPORT AVENUE, INTO WILLIAM CAMPBELL DRIVE, LEFT INTO ADDISON DRIVE, AND CONTINUE TO UMHLANGA ROCKS DRIVE. RETURN ALONG ADDISON DRIVE, RIGHT INTO WILLIAM CAMPBELL DRIVE, INTO NEWPORT AVENUE, INTO KENSINGTON DRIVE, RIGHT INTO MARGARET MAYTOM AVENUE AND PROCEED TO UMHLANGA ROCKS DRIVE AND RETURN TO APPROVED RANK.				
12.2	FROM AN APPR KENSINGTON D ARMSTRONG A IN WILLIAM CAN	RIVE, INTO NEWPORT AVENUE, RIGHT INTO AUBRÉY DRI VENUE, AND PROCEED TO LA-LUCIA RANK, OPPOSITE LA IPBELL DRIVE, LEFT INTO ADDISON DRIVE LEFT INTO UM	VE , LEFT -LUCIA MA HLANGA R	BURN ROAD, INTO NORTHWAY, LEFT INTO BEACHWAY, LEFT INTO INTO DAVID AVENUE, LEFT INTO BREAMER AVENUE, RIGHT INTO LL FROM LA-LUCIA TAXI RANK INTO ARMSTRONG AVENUE RIGHT ROCKS DRIVE, LEFT INTO NORTHWAY, INTO N.M. RAVENUE, INTO ROCEED TO RANK ON MARKET ROAD, RETURN ROUTE SAME AS 1.	
12.3	INTO TANAGER PROCEED TO L AVENUE , INTO ORDINANCE RO	A-LUCIA TAXI RANK, FROM LA LUCIA TAXI RANK INTO ARM KENSINGTON DRIVE , RIGHT INTO BEACH WAY , LEFT INT	ISTRONG	IT INTO UMHLANGA ROCKS DRIVE, LEFT INTO ADDISON DRIVE , AVENUE , LEFT INTO WILLIAM CAMPBELL DRIVE , INTO NEWPORT WAY , INTO N.M.R AVENUE , INTO WALNUT ROAD , RIGHT INTO MARKET ROAD AND PROCEED TO THE RANK ON CENTENARY	
12.4	2206LS2206LS0	0054244 - 4. UMHLANGA VIA LA LUCIA TO DURBAN CBD.			
	INTO TANAGER WAY, RIGHT INTO LAGOON DRIVE, RIGHT INTO LIGHTHOUSE ROAD, RIGHT INTO UMHLANGA ROCKS DRIVE, LEFT INTO ADDISON DRIVE, LEFT INTO WILLIAM CAMPBELL DRIVE, RIGHT INTO ARMSTRONG AVENUE AND PROCEED TO LA LUCIA TAXI RANK, BACK INTO ARMSTRONG AVENUE AND PROCEED TO LA LUCIA TAXI RANK, BACK INTO ARMSTONG AVENUE, LEFT INTO BREAMAR AVENUE, RIGHT INTO DAVID AVENUE, RIGHT INTO AUBREY DRIVE, LEFT INTO NEWPORT AVENUE, INTO KENSINGTON DRIVE, RIGHT INTO BEACHWAY, RIGHT INTO NORTHWAY, INTO BLACKBURN ROAD, AND LEFT INTO NORTHCOAST ROAD INTO UMGENI ROAD, RIGHT INTO LEOPOLD STREET, RIGHT INTO WARWICK AVENUE AND PROCEED TO THE RANK IN CENTENARY ROAD.				
12.5	2206LS2206LS00054245 - 5. UMHLANGA VIA REDHILL TO DURBAN CBD.				
	FROM: TANAGER WAY TO AN APPROVED TAXI RANK IN DURBAN INTO DURBAN, INTO TANAGER WAY, LEFT INTO LAGOON DRIVE4, LEFT INTO NEWLANDS DRIVE, RIGHT INTO PARK DRIVE, LEFT INTO PROTLAND DRIVE, INTO HERALD, LEFT INTO CAMPBELL DRIVE, RIGHT INTO HERRWOOD DRIVE, INTO UMHLANGA ROCKS DRIVE, RIGHT INTO NORTHWAY, INTO BLACK BURN ROAD, LEFT INTO NORTH COAST ROAD, INTO UMGENI ROAD, RIGHT INTO LEOPOLD STREET, RIGHT INTO WARWICK AVENUE, INTO CENTENARY ROAD, TURN RIGHT AND PROCEED TO THE RANK ON CENTENARY ROAD.				
12.6	2206LS2206LS0	0054247 - 6. UMHLANGA VIA SOLDIERS WAY TO CENTENA	RY ROAD		
	FROM TANAGER WAY TO AN APPROVED TAXI RANK IN DURBAN, INTO TANAGER WAY, RIGHT INTO LAGOON DRIVE, RIGHT INTO LIGHTHOUSE ROADS, LEFT INTO THE M4 , ALONG THE M4 , INTO STANGER STREET, RIGHT INTO ORDANANCE ROAD , INTO LEOPOLD STEET, RIGHT INTO WARWICK AVENUE , INTO CENTENARY ROAD, TURN RIGHT AND PROCEED TO THE RANK ON CENTENARY ROAD.				

		<b>transport</b> Department: Transport Province of KwaZulu-Natal		GAZETTE LGKZNG10-2023-JUN REGION: ALL
1)	Application Nun	nber: APP0156937	2)	Gazette Number: LGKZNG10-2023-JUN
3)	Applicant: BA G ID NO. 66070854 Association: UN ASSOCIATION		4)	Applicant Address: 35 STEVEN PARK 39 SOUTH BEACH ROAD DURBAN NORTH DURBAN
5)	Existing Licence ID NO. NOT APF	e Holder: NOT APPLICABLE PLICABLE	6)	4001 Existing Licence Holder Address: NOT APPLICABLE
7)	Type of applicat	tion: NEW OPERATING LICENCE	8)	Operating Licence Number: LGKZN1403001027
) 3)	Vehicle Type: M		10)	1 X 9-16 (SEATED) + 0 (STANDING)
») 11)	Region: GREAT		10)	
12.2	ADDISON DRIVE, AND CONTINUE TO UMHLANGA ROCKS DRIVE. RETURN ALONG ADDISON DRIVE, RIGHT INTO WILLIAM CAMPBELL DRIVE, INTO NEWPORT AVENUE, INTO KENSINGTON DRIVE, RIGHT INTO MARGARET MAYTOM AVENUE AND PROCEED TO UMHLANGA ROCKS DRIVE AND RETURN TO APPROVED RANK. 2206LS2206LS00054240 - REDHILL TO LA LUCIA FROM AN APPROVED TAXI RANK ON BLACKBURN ROAD (RED HILL) ALONG BLACKBURN ROAD, INTO NORTHWAY, LEFT INTO BEACHWAY, LEFT INTO KENSINGTON DRIVE, INTO NEWPORT AVENUE, RIGHT INTO AUBREY DRIVE, LEFT INTO DAVID AVENUE, LEFT INTO BREAMER AVENUE, RIGHT INTO ARMSTRONG AVENUE, AND PROCEED TO LA-LUCIA RANK, OPPOSITE LA-LUCIA MALL FROM LA-LUCIA TAXI RANK INTO ARMSTRONG AVENUE RIGHT IN WILLIAM CAMPBELL DRIVE, LEFT INTO ADDISON DRIVE LEFT INTO UMHLANGA ROCKS DRIVE, LEFT INTO NORTHWAY, INTO N.M. AVENUE, RIGHT INTO WALNUT ROAD, RIGHT INTO AMDSFIELD ROAD, RIGHT INTO AWEKET ROAD AND PROCEED TO RANK ON MARKET ROAD, RETURN ROAD, SA 1.			
12.3	INTO TANAGER PROCEED TO LA AVENUE , INTO I ORDINANCE RO	A-LUCIA TAXI RANK, FROM LA LUCIA TAXI RANK INTO A KENSINGTON DRIVE , RIGHT INTO BEACH WAY , LEFT	RMSTRONG	T INTO UMHLANGA ROCKS DRIVE, LEFT INTO ADDISON DRIVE , AVENUE , LEFT INTO WILLIAM CAMPBELL DRIVE , INTO NEWPORT VAY , INTO N.M.R AVENUE , INTO WALNUT ROAD , RIGHT INTO WARKET ROAD AND PROCEED TO THE RANK ON CENTENARY
12.4	2206LS2206LS206LS00054244 - 4. UMHLANG VIA LA LUCIA TO DURBAN CBD. INTO TANAGER WAY, RIGHT INTO LAGOON DRIVE, RIGHT INTO LIGHTHOUSE ROAD, RIGHT INTO UMHLANGA ROCKS DRIVE, LEFT INTO ADDISON DRIVE, LEFT INTO WILLIAM CAMPBELL DRIVE, RIGHT INTO ARMSTRONG AVENUE AND PROCEED TO LA LUCIA TAXI RANK, BACK INTO ARMSTRONG AVENUE AND PROCEED TO LA LUCIA TAXI RANK, BACK INTO ARMSTONG AVENUE , LEFT INTO BREAMAR AVENUE , RIGHT INTO DAVID AVENUE, RIGHT INTO AUBREY DRIVE, LEFT INTO NEWPORT AVENUE , INTO KENSINGTON DRIVE, RIGHT INTO BEACHWAY , RIGHT INTO NORTHWAY , INTO BLACKBURN ROAD, AND LEFT INTO NORTHCOAST ROAD INTO UMGENI ROAD, RIGHT INTO LEOPOLD STREET , RIGHT INTO WARWICK AVENUE AND PROCEED TO THE RANK IN CENTENARY ROAD.			
12.5	FROM: TANAGEI NEWLANDS DRI DRIVE , INTO UN	VE , RIGHT INTO PARK DRIVE, LEFT INTO PROTLAND E /IHLANGA ROCKS DRIVE , RIGHT INTO NORTHWAY , IN DPOLD STREET , RIGHT INTO WARWICK AVENUE, INTO	DURBAN, INT DRIVE , INTO H TO BLACK BU	O TANAGER WAY , LEFT INTO LAGOON DRIVE4, LEFT INTO IERALD, LEFT INTO CAMPBELL DRIVE, RIGHT INTO HERRWOOD RN ROAD, LEFT INTO NORTH COAST ROAD, INTO UMGENI ROAD, ROAD , TURN RIGHT AND PROCEED TO THE RANK ON
12.6	FROM TANAGER		TANAGER W	AY, RIGHT INTO LAGOON DRIVE, RIGHT INTO LIGHTHOUSE ROADS, ANCE ROAD , INTO LEOPOLD STEET, RIGHT INTO WARWICK SENTENARY ROAD.

		<b>transport</b> Department: Transport Province of KwaZulu-Natal		GAZETTE LGKZNG10-2023-JUN REGION: ALL
1) 3)	Applicant: M KH		2) 4)	Gazette Number: LGKZNG10-2023-JUN Applicant Address: 32 UMNGENI ROAD UMNGENI CENTRE
5)	Existing Licenc ID NO. NOT APP	e Holder: NOT APPLICABLE PLICABLE	6)	KWA-ZULU NATAL 4001 Existing Licence Holder Address: NOT APPLICABLE
7) 9)	Type of applica Vehicle Type: №	tion: NEW OPERATING LICENCE INIBUS	8) 10)	<b>Operating Licence Number:</b> NOTAVAILABLE 1 X 15 (SEATED) + 0 (STANDING)
11)	Region: DURBA	N CENTRAL		
12.1	1       21004R11008Z10049758 - DURBAN TO JOHANNESBURG         FROM APPROVED TAXI RANK IN DURBAN TO WANDERERS STREET, JOHANNESBURG TO PARK CITY TAXI RANK NO. 2 DIRECT AND RETURN.         ROUTE: FROM CRABBE STREET / OSBORNE STREET TAXI RANK INTO FIRST AVENUE, EPSOME ROAD, UMGENI ROAD, LEOPOLD STREET, INTO ANL ALONG N3 BY PASSING PIETERMARTIZBURG, HARRISMITH TO M2 WEST JOHANNESBURG, INTO AND ALONG HARROW ROAD, ANDERSON STREET, TROY STREET, PLAIN STREET, WANDERERS STREET, TO WANDERERS STREET TAXI RANK JOHANNESBURG AND RETURN.         RETURN TRIP.       ROUTE: FROM WANDERERS STREET TAXI RANK INTO PLAIN STREET, TROY STREET, ANDERSON STREET, INTO AND ALONG HARROW ROAD, INTO AND ALONG MARROW ROAD, ALONG M2 RASSING HARRISMITH. AND PIETERMARITZBURG TO DURBAN. INTO AND ALONG MARROW ROAD, ALICE STREET			
12.2	FROM CARTWRIGHT FLATS TAXI RANK, INTO UMGENI ROAD TURN INTO ARGYLE ROAD AND JOIN M4 PROCEED TO N2 AT BALLITO, PROCEED ALO N2 INTO AND ALONG R74 BY PASSING STANGER TO KRANSKOP, RIGHT INTO MAIN ROAD KRANSKOP TO KRANSKOP TAXI RANK AND RETURN.			
	FROM KRANSKOP TAXI RANK, INTO MAIN ROAD, INTO AND ALONG R74 BY PASSING STANGER, INTO AND ALONG N2, JOIN M4 AT BALLITO, PROCEED ALONG M4 TO DURBAN, RIGHT INTO ARGYLE ROAD, LEFT INTO UMGENI ROAD, RIGHT INTO LEOPOLD STREET, RIGHT INTO WARWICK AVENUE, RIGH INTO ALICE STREET, LEFT INTO ALBERT STREET TO CARTWRIGHT FLATS TAXI RANK.			
12.3	.3 21004R21004R00049746 - DURBAN TO MANGUZA FROM APPROVED TAXI RANKS IN DURBAN TO APPROVED TAXI RANKS IN MANGUZA DIRECT AND RETURN.			
	FROM CARTWRIGHT FLATS TAXI RANK INTO UMGENI ROAD TURN INTO ARGYLE ROAD AND JOIN M4 PROCEED TO N2 AT BALLITO, INTO AND ALONG N2, INTO AND ALONG R38, INTO AND ALONG R38 BY PASSING JOZINI INTO AND ALONG R22 TO KWANGWANASE, INTO MAIN ROAD KWANGWANASE TO KWANGWANSE TAXI RANK AND RETURN. RETURN			
	BALLITO, PROC WARWICK AVEN	EED ALONG M4 TO DURBAN, RIGHT INTO ARGYLE STREI JUE, RIGHT INTO ALICE STREET, LEFT INTO ALBERT STR	ET, LEFT IN	ND ALONG R38 PASSING JOZINI, INTO AND ALONG N2, JOIN M4 AT TO UMGENI ROAD, RIGHT INTO LEOPOLD STREET, RIGHT INTO RTWRIGHT FLATS TAXI RANK.
12.4		0049751 - DURBAN TO PONGOLA I RANKS IN DURBAN TO APPROVED TAXI RANKS IN PON	IGOLA DIRE	CT AND RETURN.
		IGHT FLATS TAXI RANK, INTO UMGENI ROAD, INTO ARG` NING INTO PONGOLA TAXI RANK AND RETURN.	YLE ROAD J	OIN M4 PROCEED TO N2 AT BALLITO, INTO AND ALONG N2 TO
	RETURN			
	UMGENI ROAD,			ALONG M4 TO DURBAN, RIGHT INTO ARGYLE ROAD, LEFT INTO 3HT INTO ALICE STREET LEFT INTO ALBERT STREET, INTO
12.5		0049757 - DURBAN TO FICKSBURG ED TAXI RANK IN DURBAN TO APPROVED TAXI RANK IN F	FICKSBURG	DIRECT AND RETURN
	HARRISMITH IN		IESBERG, IN	GHT INTO AND ALONG LEOPOLD STREET INTO AND ALONG N3 TO ITO AND ALONG R26 TO FICKSBURG, INTO MC CABE STREET, INTO
	RETURN TRIP.			
	FICKSBURG, IN			CABE STREET INTO AND ALONG R26, INTO AND ALONG R711 VIA BAN, INTO OLD DUTCH ROAD, ALICE STREET, LEFT INTO ALBERT
	FROM FICKSBU M13, JOIN N3 AT CARTWRIGHT F		OWN INTO A	ERS ONLY): ND ALONG OLD MAIN ROAD RIGHT INTO CROMPTON STREET TO JTCH ROAD, ALICE STREET LEFT INTO ALBERT STREET TO
12.6		0049761 - CHARTER SERVICE: DINTS WITHIN THE PROVINCE OF KZN ONLY. NO PICKING	UP OR SE	TTING DOWN OF PASSENGERS EN ROUTE.
12.7	FROM CRABBE			NUE / STAMFORDHILL ROAD INTO ARGYLE ROAD JOIN M4 AND ALONG R618 TO TAXI RANK AT HLABISA AND RETURN.
	ROAD, LEFT INT			T BALLITO, PROCEED ALONG M4 TO DURBAN, RIGHT INTO ARGYLE WICK AVENUE, RIGHT INTO ALICE STREET, LEFT INTO ALBERT

		transport		GAZETTE
2		Department:		
		Transport		
	Staticure Static	Province of KwaZulu-N	latal	REGION: ALL
12.8	21004R2100BF1	0049739 - DURBAN TO LADYSMITH	H/ EMNAMBITHI	
	FROM CRABBE N3 AND PROCE AND RETURN.	STREET TAXI RANK, INTO OSBOR ED ALONG N3, FROM N3 ONTO R1	RNE STREET INTO FIRST AVENUE, JOIN EPSOME RO 103 AT COLENSO JOIN N11 INTO LADYSMITH AND TU	AD, UMGENI ROAD INTO LEOPOLD STREET, JOIN JRN AT QUEEN STREET TO LADYSMITH TAXI RANK
	OLD DUTCH RO	AD, ALICE STREET, LEFT INTO AL	ET, INTO N11, INTO AND ALONG R103, JOIN N3 AT C BERT STREET, UMGENI ROAD TO CRABBE STREET	
12.9			PROVED TAXI RANK IN MANDINI DIRECT AND RETUR	RN
	ALONG N2 UNTI		NTO UMGENI ROAD TURN INTO ARGYLE ROAD AND IA DARNALL TO R102, INTO AND ALONG R102 TO R23 INI TAXI RANK AND RETURN.	
	RETURN TRIP.			
	ALONG R245, IN	ITO N2, JOIN M4 AT BALLITO, PRO	ONG MAIN ROAD FROM AMATIKULU, INTO R258, INT CEED ALONG M4 TO DURBAN, RIGHT INTO ARGYLE JE, RIGHT INTO ALICE STREET, LEFT INTO ALBERT \$	ROAD, LEFT INTO UMGENI ROAD, RIGHT INTO
12.10	21004R2100F51	0049737 - DURBAN TO NEWCASTL	E	
	ALONG N3 AND	PROCEED TO R103 AT COLENSO	RNE STREET, INTO FIRST AVENUE INTO EPSOME RO INTO AND ALONG R103, INTO AND ALONG N11 TO N NEWCASTLE TAXI RANK AND RETURN.	
			KER STREET, INTO KIRKLAND STREET, INTO ALLEN 3 TO DURBAN, INTO OLD DUTCH ROAD, ALICE STRE	
12.11			PROVED TAXI RANK IN STANGER DIRECT AND RE TU	JRN
			NTO UMGENI ROAD TURN INTO ARGYLE ROAD AND TO CHIEF ALBERT LUTHULI STREET INTO BALCOMB	
	RETURN TRIP.			
	INTO R214 VIA L	JMHLALI , INTO AND ALONG M4 TO	NK INTO BALCOMBE ROAD, INTO CHIEF ALBERT LUT D DURBAN, INTO ARGYLE ROAD, LEFT INTO UMGEN EET LEFT INTO ALBERT STREET, INTO CARTWRIGH	I ROAD, RIGHT INTO LEOPOLD STREET, RIGHT
12.12		0049749 - DURBAN TO MKUZE ED TAXI RANK IN DURBAN TO APP	PROVED TAXI RANK IN MKUZE DIRECT AND RETURN	ι.
			GENI ROAD TURN INTO ARGYLE ROAD AND JOIN M4 AVENUE TO MKUZE TAXI RANK AND RETURN.	PROCEED TO N2 AT BALLITO, INTO AND ALONG
	RETURN			
	RIGHT INTO AR		NTO MAIN ROAD, INTO AND ALONG N2, JOIN M4 AT I ROAD, RIGHT INTO LEOPOLD STREET, RIGHT INTO V ATS TAXI RANK.	
12.13		0049743 - DURBAN TO MELMOTH ED TAXI RANKS IN DURBAN TO AP	PPROVED TAXI RANK IN MELMOTH DIRECT AND RET	TURN.
			SBORNE, INTO FIRST AVENUE / STAMFORDHILL RO ND ALONG R66 TO MELMOTH, INTO AND VICTORIA	
	RETURN			
	DURBAN, RIGHT	FINTO ARGYLE ROAD, LEFT INTO	EET, INTO AND ALONG R66, INTO AND ALONG N2, JO UMGENI ROAD, RIGHT INTO LEOPOLD STREET, RIG ENI ROAD TO CRABBE STREET TAXI RANK.	
12.14	21004R22071P1	0049740 - DURBAN TO GINGINDLO		
			PROVED TAXI RANK IN GINGINDLOVU DIRECT AND R	
	ROAD JOIN M4 I	PROCEED TO N2 AT BALLITO, PRO	TAXI RANK, INTO OSBORNE STREET, INTO FIRST AV DCEED ALONG THE N2 TO R258, INTO AND ALONG F STREET TO GINGINDLOVU TAXI RANK AND RETUR!	R258, INTO AND ALONG ROAD R102 TO MAIN
	BALLITO, PROC	EED ALONG M4 TO DURBAN, RIGH	RANK INTO MAIN STREET, INTO AND ALONG R102, HT INTO ARGYLE ROAD, LEFT INTO UMGENI ROAD, F LEFT INTO ALBERT STREET, INTO UMGENI ROAD TO	RIGHT INTO LEOPOLD STREET, RIGHT INTO

		transport		GAZETTE	
22		Department:		LGKZNG10-2023-JUN	
		Transport			
100	AND	Province of KwaZulu-Natal		REGION: ALL	
12.15		0049747 - DURBAN TO MTUBATUBA ED TAXI RANK IN DURBAN TO APPROVED TAXI P.	RANK IN MTUBATUBA DIRECT AND RETU	RN	
	ROUTE: FROM CRABBE STREET TAXI RANK, LEFT INTO OSBORNE STREET INTO FIRST AVENUE / STAMFORDHILL ROAD INTO ARGYLE ROAD JOIN M4 PROCEED TO N2 AT BALLITO, INTO AND ALONG N2 TO BHOBOZA ROAD (MTUBATUBA) INTO AND ALONG BHOBOZA ROAD, INTO AND ALONG RIVERVIEW ROAD, INTO AND ALONG JOHN ROSS ROAD, INTO AND ALONG NYATHI ROAD TO MTUBATUBA TAXI RANK AND RETURN.				
	RETURN TRIP.				
	ROUTE: FROM MTUBATUBA TAXI RANK, INTO AND ALONG NYATHI ROAD, INTO AND ALONG JOHN ROSS ROAD, INTO AND ALONG RIVERVIEW ROAD, INTO AND ALONG BHOBOZA ROAD, INTO AND ALONG N2, JOIN M4 AT BALLITO, PROCEED ALONG M4 TO DURBAN, RIGHT INTO ARGYLE ROAD, LEFT INTO UMGENI ROAD, RIGHT INTO LEOPOLD STREET, RIGHT INTO WARWICK AVENUE, RIGHT INTO ALICE STREET, LEFT INTO ALBERT STREET, UMGENI ROAD TO CRABBE STREET TAXI RANK				
12.16		0049752 - DURBAN TO NONGOMA ED TAXI RANK IN DURBAN TO APPROVED TAXI	RANK IN NONGOMA		
	FORWARD TRIP				
				FORDHILL ROAD INTO ARGYLE ROAD AND JOIN	
	M4 PROCEED TO NONGOMA BY F	O N2 AT BALLITO, INTO AND ALONG N2 TO R66 PASSING ULUNDI TO NONGOMA TAXI RANK AN	, INTO AND ALONG R66 BY PASSING ESH		
	RETURN TRIP.				
	AND ALONG N2, STREET, RIGHT	2, JOIN M4 AT BALLITO, PROCEED ALONG M4 TO I INTO WARWICK AVENUE, RIGHT INTO ALICE S	DURBAN, RIGHT INTO ARGYLE ROAD, LE	O AND ALONG R66 BY PASSING ESHOWE, INTO EFT INTO UMGENI ROAD, RIGHT INTO LEOPOLD GENI ROAD, TO CRABBE STREET TAXI RANK.	
12.17	21004R2207BP1	10049733 - DURBAN TO DUNDEE			
	N3 AND PROCE	STREET TAXI RANK, INTO OSBORNE STREET, ED ALONG N3 TO R103 AT COLENSO, ALONG R VICTORIA STREET TAXI RANK IN DUNDEE AND	103, JOIN N11 PROCEED TO R692 TO DU	0, UMGENI ROAD INTO LEOPOLD STREET JOIN NDEE INTO AND ALONG R68, INTO DUNDEE	
		A STREET TAXI RANK INTO AND ALONG R68, IN D AND ALONG N3 TO DURBAN, OLD DUTCH RO/			
12.18		0049745 - DURBAN TO BABANANGO ED TAXI RANK IN DURBAN TO APPROVED TAXI	RANK IN BABANANGO DIRECT AND RETU	JRN.	
		RIGHT FLATS TAXI RANK INTO UMGENI ROAD TI , INTO AND ALONG R66, LEFT INTO AND ALONG			
	RETURN TRIP				
	INTO ARGYLE R	NGO TAXI RANK INTO AND ALONG R68, INTO AI ROAD, LEFT INTO UMGENI ROAD, RIGHT INTO L STREET, TO CARTWRIGHT FLATS TAXI RANK.		LITO; PROCEED ALONG M4 TO DURBAN, RIGHT AVENUE, RIGHT INTO ALICE STREET, LEFT	
12.19		0049756 - DURBAN TO VRYHEID ED TAXI RANK IN DURBAN TO APPROVED TAXI P.	RANK IN VRYHEID DIRECT AND RETURN		
	BALLITO INTO A	CRABBE STREET TAXI RANK LEFT INTO OSBOR AND ALONG N2, TO R66 VIA GINGINDLOVU INTO EET AND TURN AT BOCRET STREET TO VRYHEI	AND ALONG R34 VIA MELMOTH AND COI		
	RETURN TRIP.				
	ALONG R66 VIA UMGENI ROAD,	VRYHEID TAXI RANK INTO BOCRET STREET, IN I GINGINDLOVU, INTO AND ALONG N2, JOIN M4 RIGHT INTO LEOPOLD STREET, RIGHT INTO W IBE STREET TAXI RANK.	AT BALLITO, PROCEED ALONG M4 TO DU	RBAN, RIGHT INTO ARGYLE ROAD, LEFT INTO	
	NB: RETURN JO THE RETURN TH WHEREUPON TH AUTHORITY.	DURNEY RIP IS THE FORWARD TRIP IN REVERSE SAVE . 'HE ROUTE SHALL BE AS CLOSE AS POSSIBLE	AND EXCEPT WHERE ONE WAY STREETS TO THAT OF THE FORWARD TRIP AND AS	S IN CITY AREAS DO NOT ALLOW THIS PRESCRIBED BY THE RELEVANT LOCAL	
12.20	21004R2207TM1	10049736 - DURBAN TO HLUHLUWE			
	N2 AT BALLITO,	STREET TAXI RANK, INTO OSBORNE STREET, INTO AND ALONG N2 TO R22 AT HLUHLUWE IN		DAD INTO ARGYLE ROAD JOIN M4 PROCEED TO /E TAXI RANK AND RETURN.	
	RIGHT INTO ARC	E TAXI RANK, INTO MAIN ROAD, INTO AND ALO GYLE ROAD, LEFT INTO UMGENI ROAD, RIGHT ERT STREET, INTO UMGENI ROAD TO CRABBE	INTO LEOPOLD STREET, RIGHT INTO WA		
12.21	21004R2207W31	10049734 - DURBAN TO RICHARDS BAY			
	N2 AT BALLITO,	STREET TAXI RANK, INTO OSBORNE STREET, , INTO AND ALONG N2 TO R34, INTO AND ALONG ARDSBAY TAXI RANK AND RETURN.		DAD INTO ARGYLE ROAD JOIN M4 PROCEED TO ALONG BULLION ROAD, INTO KRUGER RAND	
	ALONG N2, JOIN	DSBAY TAXI RANK, INTO KRUGER RAND ROAD, N M4 AT BALLITO, PROCEED ALONG M4 TO DUF I INTO WARWICK AVENUE, RIGHT INTO ALICE S	RBAN, RIGHT INTO ARGYLE ROAD, LEFT II	NTO UMGENI ROAD, RIGHT INTO LEOPOLD	

		transport		GAZETTE
2		Department:		
		Transport		REGION: ALL
	SUR.	Province of KwaZulu-Natal		
12.22		0049741 - DURBAN TO EMPANGENI ED TAXI RANK IN DURBAN TO APPROVED T	AXI RANKS IN EMPANGENI DIRECT AND RE	TURN.
	N2 AT BALLITO,	STREET TAXI RANK, INTO OSBORNE STREI INTO AND ALONG N2 TO R66, INTO AND AL OSS HIGHWAY TO EMPANGENI "A" TAXI RAI	ONG R66 BY PASSING GINGINDLOVU, INTO	ROAD INTO ARGYLE ROAD JOIN M4 PROCEED TO ALONG R102 TO EMPANGENI, LEFT INTO AND
	RETURN			
	AND ALONG N2	, JOIN M4 AT BALLITO, PROCEED ALONG M4	TO DURBAN, RIGHT INTO ARGYLE ROAD,	ND ALONG R66 BY PASSING GINGINDLOVU, INTO LEFT INTO UMGENI ROAD, RIGHT INTO LEOPOLD TO UMGENI ROAD TO CRABBE STREET TAXI
	FROM CRABBE STREET TAXI RANK, INTO OSBORNE STREET, INTO FIRST AVENUE / STAMFORDHILL ROAD INTO ARGYLE ROAD JOIN M4 PROCEI N2 AT BALLITO, INTO AND ALONG N2 TO R66, INTO AND ALONG R66 BY PASSING GINGINDLOVU INTO AND ALONG R102, INTO AND ALONG TANN ROAD (EMPANGENI RAIL), TO "B" RANK EMPANGENI RAIL AND RETURN.			
	RETURN			
	N2, JOIN M4 AT INTO WARWICK	BALLITO, PROCEED ALONG M4 TO DURBAN AVENUE, RIGHT INTO ALICE STREET, LEFT	I, RIGHT INTO ARGYLE ROAD, INTO UMGEN	D ALONG R66 BY PASSING GINGINDLOVU, INTO II ROAD, RIGHT INTO LEOPOLD STREET, RIGHT D TO CRABBE STREET TAXI RANK.
12.23		0049760 - DURBAN TO WELKOM.		
	HARRISMITH, IN		KAL, INTO AND ALONG R70 VIA VENTERSBE	ONG LEOPOLD STREET INTO AND ALONG N3 TO ERG, INTO AND ALONG R73 VIA VIRGINIA INTO N.
	RETURN TRIP.			
	AND ALONG R7		VIA SENEKAL AND BETHLEHEM, INTO HARI	OAD, INTO AND ALONG R73 VIA VIRGINIA, INTO RISMITH, INTO AND ALONG N3 TO DURBAN, INTO (.
ALTERNATIVELY: VIA PINETOWN ON RETURN TRIPS TO DURBAN (DROP PASSENG		RBAN (DROP PASSENGERS ONLY).		
		ITO N3 INTO AND ALONG M13 TO PINETO EY INTO AND ALONG N3 TO DURBAN INTO		HT INTO CROMPTON STREET TO M13, JOIN N3 AT TWRIGHT FLATS TAXI RANK.
	NB: RETURN JO THE RETURN TH	RIP IS THE FORWARD TRIP IN REVERSE SA		IS IN CITY AREAS DO NOT ALLOW THIS WHER
12.24	21004R7203CE1	0049759 - DURBAN TO QWA QWA ED TAXI RANK IN DURBAN TO APPROVED T		ESCRIBED BY THE RELEVANT LOCAL AUTHORITY.
	ROUTE: FROM (	CARTWRIGHT FLATS TAXI RANK INTO AND		EOPOLD STREET, INTO AND ALONG N3 TO ALONG MAMPOI STREET TO QWAQWA TAXI RANK
	<b>ALTERNATIVEL</b>	YINTO AND ALONG N3 TO R74, INTO AND T TO QWAQWA TAXI RANK AND RETURN.	ALONG R74, TO R712, INTO AND ALONG R7	712, INTO AND ALONG R57 TO PHUTHADITJABA,
	RETURN TRIP.			
		QWAQWA TAXI RANK INTO AND ALONG MAI DURBAN, INTO OLD DUTCH ROAD, ALICE ST		AND ALONG R712 TO HARRISMITH, INTO AND ARTWRIGHT FLATS TAXI RANK.
	ALTERNATIVEL	Y: VIA PINETOWN ON RETURN TRIPS TO DU	RBAN (DROP PASSENGERS ONLY).	
	M13, JOIN N3 AT CARTWRIGHT F	A TAXI RANKTO N3 INTO AND ALONG M13 F PARADISE VALLEY INTO AND ALONG N3 T LATS TAXI RANK. RS TO BE PICKED UP IN PINETOWN.		N ROAD RIGHT INTO CROMPTON STREET TO STREET LEFT INTO ALBERT STREET TO
12.25	FROM CRABBE PROCEED TO N	10049731 - DURBAN TO MAHLABATHINI STREET TAXI RANK, INTO OSBORNE STREI 2 AT BALLITO, INTO AND ALONG N2 TO R66 ULUNDI, INTO PRINCESS MAGOGO STREET	, INTO AND ALONG R66 BY PASSING ESHON	ROAD INTO ARGYLE ROAD AND JOIN M4 WE, INTO AND ALONG R34, RIGHT INTO AND
	ESHOWE, INTO	STREET, RIGHT INTO WARWICK AVENUE, F	CEED ALONG M4 TO DURBAN, RIGHT INTO A	R34, INTO AND ALONG R66 BY PASSING ARGYLE ROAD, LEFT INTO UMGENI ROAD, RIGHT ERT STREET, INTO UMGENI ROAD TO CRABBE
12.26	2206LS22071P1	0053699 - DURBAN TO GINGINDLOVU		
	FROM APPROV	ED TAXI RANK IN DURBAN TO APPROVED T	AXI RANK IN GINGINDLOVU DIRECT AND RE	ETURN.
	PROCEED TO N	CRABBE STREET TAXI RANK, INTO OSBORN 2 AT BALLITO, PROCEED ALONG THE N2 TO CONTINUE ALONG MAIN STREET TO GINGII	R258, INTO AND ALONG R258, INTO AND A	
	RETURN TRIP.			
	DURBAN, RIGHT	GINGINDLOVU TAXI RANK INTO MAIN STREE FINTO ARGYLE ROAD, LEFT INTO UMGENI I NTO ALBERT STREET, INTO UMGENI ROAD	ROAD, RIGHT INTO LEOPOLD STREET, RIGH	14 AT BALLITO; PROCEED ALONG M4 TO IT INTO WARWICK AVENUE, RIGHT INTO ALICE

		transport Department:		
4		Transport <b>Province of KwaZulu-Natal</b>		REGION: ALL
12.27	FROM APPROVE	0049748 - DURBAN TO ESHOWE ED TAXI RANK IN DURBAN TO APPROVED TAXI STREET TAXI RANK, LEFT INTO OSBORNE STR		
	PROCEED TO N	2 AT BALLITO, CONTINUE ALONG N2 TO R66, IN D TO ESHOWE TAXI RANK AND RETURN.		
	RETURN			
	BALLITO, PROCI	TAXI RANK INTO OSBORNE ROAD, INTO AND A EED ALONG M4 TO DURBAN, RIGHT INTO ARG IUE, RIGHT INTO ALICE STREET, LEFT INTO AL	LE ROAD, LEFT INTO UMGENI ROAD, RIGH	IT INTO LEOPOLD STREET, RIGHT INTO
12.28	KZPRERC27280	38 - DURBAN TO STANDERTON.		
	STREET), INTO I INTO LYELL STR MBEKI DRIVE, IN	E ROAD TAXI RANK, LEFT TO FIRST AVENUE, B V3, PASS MOOI RIVER OFF RAMP AND TURN RI EET, LYELL STREET BECOMES N11, PASS NEV, ITO R23 PASS PERDEKOP, R23 BECOMES R54( TINTO BURGER STREET TAXI RANK.	GHT TO R103, PASS COLENSO, PASS ROO /CASTLE, LEFT TO ADELADE TAMBO STRE	SBOM OFF RAMP AND TURN RIGHT TO N11, ET, PASS VOLKSRUST, RIGHT TO GOVAN
	RETURN ROUTE	E.		
	TAMBO STREET MENTIONED BE	RTON TAXI RANK IN BURGER STREET, INTO MC , LEFT TO N11 OFF RAMP AND TURN LEFT TO I FORE ON N3, LEFT TO OLD DUTCH ROAD, INTO , LEFT TO CRABBE STREET TAXI RANK.	103, PASS ROOSBOM AND COLENSO OFF	RAMP AND LEFT TO N3, PASS ALL PLACES
12.29	KZPRERC27282	83 - DURBAN TO WITBANK.		
	STREET), INTO I	E ROAD TAXI RANK, LEFT TO FIRST AVENUE, B V3, PASS MOOI RIVER OFF RAMP AND TURN R REET, LYELL STREET BECOMING N11, PASS LA ASS ERMELO, PASS HENDRINA, LEFT TO R38, F	GHT TO R103, PASS COLENSO, PASS ROO DYSMITH, PASS NEWCASTLE, PASS CHARL	SBOM OFF RAMP AND TURN RIGHT TO N11, ESTOWN, PASS VOLKSRUST, PASS
	RETURN ROUTE	i.		
	AND LEFT TO R	AXI RANK IN WITBANK, LEFT TO BEAUTY STRE 103, PASS ROOSBOM AND COLENSO OFF RAM TO INGCUCE (ALBERT STREET), INTO UMNGEN	AND LEFT TO N3, LEFT TO OLD DUTCH R	OAD, INTO JOHANNES NKOSI (ALICE
12.30	KZPRERC27285	77 - DURBAN TO VEREENIGING		
	STREET), INTO I	E ROAD TAXI RANK, LEFT TO FIRST AVENUE, B V3, PASS PIETERMARITZBURG, PASS MOOI RIV ZOG STREET, LEFT TO UNION STREET, TO VEI	ER, PASS HARRISMITH, PASS WARDEN, LE	EFT TO R54, LEFT TO R42, RIGHT TO
	RETURN ROUTE			
		GING TAXI RANK (RS022), RIGHT TO GENERAL EFT TO OLD DUTCH ROAD, INTO JOHANNES NH T TAXI RANK.		

<ul> <li>NEI INTO AND ALONG R74 BY PASSING STANGER TO KRANSKOP, RIGHT INTO MAIN ROAD KRANSKOP TO KRANSKOP TAXI RANK. AND RADAL INTO AND ALONG R74. BY PASSING STANGER, INTO AND ALONG R2, JOIN M4 AT BALLT ALONG M4 TO DURGAN, RIGHT INTO ALGER TO CARTWRIGHT FLATS TAXI RANK.</li> <li>21004R21004R0004974 DURGAN, TO ALGER STREET TO CARTWRIGHT FLATS TAXI RANK.</li> <li>2123 ZIOURR21004R0004974 DURGAN, TO ALGER STREET TO CARTWRIGHT FLATS TAXI RANK.</li> <li>2124 STREET, LEFT INTO ALGER STREET TO CARTWRIGHT FLATS TAXI RANK.</li> <li>2125 RECARTWRIGHT FLATS TAXI RANK INTO UNGEN ROAD TURN INTO ARGYLE ROAD AND ALONG R22 TO KWANGWANASE, INTO MAN ROAD KWA TO KWANGWANASE TAXI RANK AND RETURN.</li> <li>2126 RECARTWRIGHT FLATS TAXI RANK INTO UNGEN ROAD TURN INTO AND ALONG R22 TO KWANGWANASE, INTO MAIN ROAD KWA TO KWANGWANASE TAXI RANK AND RETURN.</li> <li>2120 RETURN</li> <li>21004R21004R0049751 DURBAN, TO AND ALONG R38 BY PASSING JOZINI INTO AND ALONG R38 PASSING JOZINI, INTO AND ALONG TAXI RANK AND RETURN.</li> <li>21004R21004R00049751 DURBAN, RIGHT INTO ARDAL INTO AND ALONG R38 PASSING JOZINI, INTO AND ALONG PASS PA</li></ul>	2	transport Department:		GAZETTE LGKZNG10-2023-JUN			
Applicant MetroZA     Applicant Address:	4		al	REGION: ALL			
ID         No. 5901105720084         32 UMNCEN ROAD           Association: DURAN LONG DISTANCE TAXI ASSOCIATION         UMXCENT CAN AND AND AND AND AND AND AND AND AND A	)	Application Number: APP0156961	2)	Gazette Number: LGKZNG10-2023-JUN			
Association: DURBAN LONG DISTANCE TAXI ASSOCIATION     UMINGENI CENTRE     KWAZULU NATAL     4001     Existing Licence Holder: NOT APPLICABLE     DRON, NOT APPLICABLE     DRON, NOT APPLICABLE     DRON, NOT APPLICABLE     DRON, NOT APPLICABLE     DOPORTING LICENCE     DOPORTING     DURBAN CONTRAL      ZIODORTIONOR LICENCE     DOPORTING     DURBAN TO JOHANNESBURG     TAXI SAKE CITY TAXI RANK NO DURBAN TO WANGERERS STREET TAXI RANK NO DARGON RADO, MARGON R	3)		4)				
<ul> <li>KWA-ZULU NATAL 4001</li> <li>Existing Lieance Holder: NOT APPLICABLE ID NO. NOT APPLICABLE</li> <li>Type of application: NEW OPERATING LICENCE</li> <li>Whice Type: MINEUS</li> <li>Type of application: NEW OPERATING LICENCE</li> <li>Operating Licence Notifer NOT AVAILABLE</li> <li>Zionatrioux Constraints: Not Not Not Not Not Not Not Not Not Not</li></ul>			SOCIATION				
<ul> <li>b) Existing Licence Holder: NOT APPLICABLE</li> <li>b) Not APPLICABLE</li> <li>c) Type of application: NEW OPERATING LICENCE</li> <li>a) Operating Licence Number: NOTAVAILABLE</li> <li>b) Vehice Type: MINBUS</li> <li>b) 11 Neglon: DURBAN CENTRAL</li> <li>c) Type of application: NEW OPERATING LICENCE</li> <li>a) Diversity SIMPROVED TAXI RANK IN OVERANT DI XOMANESBURG</li> <li>c) Tope: MINBUS</li> <li>c) Type of application: NEW OPERATING SIZE STREET, JOHANNESBURG TO PARK CITY TAXI RANK NO. 2 DIRECT AND RET</li> <li>ROUTE: FROM CRABES STREET COBORNE STREET TAXI RANK NTO PRESTAVENUE, EPSOME FOAD, UMCEN ROAD, LEOPOLD STREET</li> <li>ROUTE: FROM CRABES STREET TAXI RANK IND PLANS STREET. TAVI RANK NJOHANNESBURG TO PARK CITY TAXI RANK ND. 2 DIRECT AND RET</li> <li>ROUTE: FROM CRABES STREET TAXI RANK IND PLANS STREET. TAVI SANK, JOHANNESBURG AND RETURN.</li> <li>RETURN TRP.</li> <li>ROUTE: FROM WANDERERS STREET TAXI RANK IND PLANS STREET. TAVI SANK, JOHANNESBURG AND RETURN.</li> <li>RETURN TRP.</li> <li>ROUTE: FROM WANDERERS STREET TAXI RANK IND PLANS STREET. TAVI SANK, JOHANNESBURG AND RETURN.</li> <li>RETURN TRP.</li> <li>ROUTE: FROM WANDERERS STREET TAXI RANK IND PLANS STREET. TAVI SANK.</li> <li>ZIONGRY ROUTE AND ALONG IN PASSING BARESING TO STREET. TAVI SANK.</li> <li>ZIONGRY ROUTE AND ALONG IN PASSING STREET TO CARAWSKING TO KARASKOP TO KRASKOP TO ALIGNAR STANGER TO KARASKOP TO KRASKOP TO KRAS</li></ul>				KWA-ZULU NATAL			
ID NO. NOT APPLICABLE         NOT APPLICABLE           7         Type of application: NEW OPERATING LICENCE         a)         Operating Licence Number: NOTAVAILABLE           10         Nohiele Type: MINIBUS         10)         1 X 15 (SEATED) + 0 (STANDING)           11         Region: DURBAN CENTRAL         11         15 (SEATED) + 0 (STANDING)           21         TROM APPROVED TAXI RANK IN DURBAN TO WANDERBURG         TROM APPROVED TAXI RANK IN DURBAN TO WANDERERS STREET, JOHANNESBURG TO PARK CITY TAXI RANK NO. 2 DIRECT AND RET           21         TROM APPROVED TAXI RANK IN DURBAN TO WANDERERS STREET, TAXI RANK INTO FIRST AVENUE EPSOME ROAD, LIMOPAL, ECOPULD STREET, MOY STREET, REAM STREET, MON ADA ALAWAR NO. 2 DIRECT MAD RANK WANDERERS STREET, TAXI RANK INTO PLAN STREET, ROY STREET, ANDERSON STREET, INTO AND ALONG HARROW           ROUTE: FROM CRABES STREET TAXI RANK INTO PLAN STREET, TROY STREET, ANDERSON STREET, INTO AND ALONG HARROW         AND ALONG WE AST, INTO AND ALONG NP ASSING HARROWINH, AND PHETEMANRIZEURG TO DURBAN. INTO AD ALONG HARROW           ROUTE REFORM WANDERERS STREET TAXI RANK INTO PLAN STREET. TROY STREET, ANDERSON STREET, INTO AND ALONG RAS DI ASSING HARROWING.         RUTH RANK AND ALONG ME AST AND ALONG NP ASSING HARROWING TAXI TAXI RANK AND ALONG RAS DI ASSING HARROWING.           22         TOORRECONFERDING TAXI RANK RAND RETURN INTO ANDALONG RAS DI ASSING HARROWING.         RUTH AND ALONG RAS DI ASSING HARROWING TAXI TAXI RANK.           22         TOORRECONFERDING TAXI RANK RAND RETURN INTO ANDALONG RAS DI ASSING HARROWING TAXI TAXI RANK.         TRANK AND R	5)	Existing Licence Holder: NOT APPLICABLE	6)				
<ul> <li>Yenkele Type: MINIBUS</li> <li>Yen</li></ul>	,		-,				
<ul> <li>Region: DURBAN CENTRAL</li> <li>21004R1100821004756 - DURBAN TO JOHANNESBURG</li> <li>21004R1100821004756 - DURBAN TO JOHANNESBURG</li> <li>21004R1100821004756 - DURBAN TO JOHANNESBURG</li> <li>21004R1100821004756 - DURBAN TO WANDERERS STREET, JOHANNESBURG TO PARK CITY TAXI RANK NO. 2 DIRECT AND REI</li> <li>ROUTE - FROM CRABBE STREET 7 ASI RONNE STREET TAXI RANK INTO FIRST AVENUE, EPSOME ROAD, LIAGON LARGON ROAD, LEOPOLD STREET</li> <li>ALONG NE PASSING PTERMARTIZEURG A MARISIMIT TO VIA WEST JOHANNESBURG IN DA LONG HARROW ROAD, LEOPOLD STREET</li> <li>ALONG NE PASSING PTERMARTIZEURG A WANDERERS STREET TAXI RANK. INTO FIRST AVENUE, EPSOME ROAD, LIAGON LAND READ</li> <li>RETURN TRIP.</li> <li>ROUTE - FROM WANDERERS STREET TAXI RANK INTO PLAIN STREET, TROY STREET, ANDERSON STREET, INTO AND ALONG HARROW ROAD, AND RES</li> <li>ZIGNE CATURY RIFT</li> <li>ZIGNE AND ALONG NE PASSING STRUEGT TAXI RANK. INTO UNDER INTO AND ALONG RAY PASSING STANGER TAXI RANK.</li> <li>ZIGNE CATURY RIFT FLATS TAXI RANK. INTO UNDER TO KRANKOFT RANG PTERT TAXI RANK.</li> <li>ZIGNE CATURY RIFT, FLATS TAXI RANK. INTO UNDER TO KRANKOFT CONGENE STRUEGT TAXI RANK.</li> <li>ZIGNE CATURY RIFT FLATS TAXI RANK. INTO UNDER TO KRANKOFT RANG RAY PASSING STANGER. INTO AND ALONG RAY PASSING STANGER TO KRANKOFT DI RANG AND LANGK RAY PASSING STANGER. INTO AND ALONG NA, JOIN MA TBALLTI, INTO ALUEGONDER TAXI RANK.</li> <li>ZIGNE CATURY RIFT HATS TAXI RANK. INTO UNDERNI TO ARTICLE CONDUCT STRUEGT. AND ALONG RAY PASSING STANGER. TAXI RANK.</li> <li>ZIGNE CATURY RIFT HATS TAXI RANK. INTO UNDERNI TO AND ALONG RAY PASSING STANGER. INTO AND ALONG NA AND RES</li> <li>ZIGNE CATURY RIFT TAXI RANK. INTO UNDERNI TO AND ALONG RAY PASSING STANGER. TAXI RANK.</li> <li>ZIGNE CATURY RIFT TAXI RANK. INTO UNDERNI TO ARGUL RANG RAY PASSING STANGER. TAXI RANK.</li> <li>ZIGNE CATURY RIFT TAXI RANK. INTO MURBAN TO APPROVED TAXI RANKS IN MANGUZA DIRECT AND RETURN.</li> <li>FROM APPROVED T</li></ul>	')	Type of application: NEW OPERATING LICENCE	8)	Operating Licence Number: NOTAVAILABLE			
<ul> <li>2.1 2104R1100821094978 - DURBAN TO JOHANNESBURG</li> <li>2.1 2100AR1100821094978 - DURBAN TO JOHANNESBURG</li> <li>2.1 2100AR21004978 - DURBAN TO JOHANNESBURG</li> <li>2.2 2100AR21004978 - DURBAN TO JOHANNESBURG TO PARK CITY TAXI RANK NO. 2 DIRECT AND REI</li> <li>2.2 2100AR21004978 - DURBAN TO JOHANNESBURG TO PARK CITY TAXI RANK NO. 2 DIRECT AND REIS</li> <li>2.2 2100AR21004978 - DURBAN TO JOHANDERERS STREET TAXI RANK INTO PLAN RESSURG, INTO AND ALONG HARROW ROAD, ANDERS</li> <li>2.2 2100AR21004780 - DURBAN TO AND ALONG HARRISMITH TO MAR USE TO JOHANNESBURG, INTO AND ALONG HARROW ROAD, ANDERS</li> <li>2.2 2100AR21004780 - DURBAN TO AND ALONG HARRISMITH AND PIETEMARTIZBURG TO DURBAN, INTO ALON ALONG HARROW</li> <li>2.2 2100AR21004780 - DURBAN TO AND ALONG HARRISMITH AND PIETEMARTIZBURG TO DURBAN, INTO AND ALONG HARROW</li> <li>2.2 21004721004780 - DURBAN TO KRANSKOP</li> <li>2.2 21004721004780 - DURBAN TO KRANSKOP</li> <li>2.2 21004721004780 - DURBAN TO KANSKOP</li> <li>2.2 21004721004780 - DURBAN TO KRANSKOP</li> <li>2.2 21004721004780 - DURBAN TO KANSKOP</li> <li>2.3 21004721004780 - DURBAN TO KANSKOP</li> <li>2.3 21004721004780 - DURBAN TO KANSKOP</li> <li>2.3 21004721004780 - DURBAN TO MANGUZA</li> <li>2.3 21004721004780 - DURBAN TO MANGUZA</li> <li>2.4 21004721004780 - DURBAN TO MANGUZA</li> <li>2.5 2100472</li></ul>	))	Vehicle Type: MINIBUS	10)	1 X 15 (SEATED) + 0 (STANDING)			
<ul> <li>FROM APPROVED TAXI RANK IN DURBAN TO WANDERERS STREET. JOHANNESBURG TO PARK CITY TAXI RANK NO. 2 DIRECT AND RET</li> <li>ROUTE: FROM ORADBE STREET TAXI RANK INTO TO REY MEST. JOHANNESBURG INTO AND ALGONG HARROW ROAD, ANDERS</li> <li>ROUTE: FROM ORADBE STREET TAXI RANK INTO TO NO AND ALGONG HARROW ROAD, ANDERS</li> <li>RETURN TRP.</li> <li>ROUTE: FROM WANDERERS STREET TAXI RANK INTO PLAIN STREET. TAXI RANK JOHANNESBURG AND RETURN.</li> <li>RETURN TRP.</li> <li>ROUTE: FROM WANDERERS STREET TAXI RANK INTO PLAIN STREET. TROY STREET, ANDERSON STREET. INTO AND ALONG HARROW</li> <li>AND ALONG RASS AND ALONG NS PASSING HARROW ROAD, ANDERSON STREET I ANI RANK.</li> <li>ZIONATO ALBERT STREET. UNCENN ROAD INTO CRABBE STREET / OSBORNE STREET TAXI RANK.</li> <li>ZIONATONG AND ALONG RASSING HARROW ROAD, AND ALONG APASING HARROW RANG. AND ALONG ANA AND ALONG ANA AND ALONG ANA AND ALONG ANA ANA AND ALONG ANA ANA AND ALONG ANA ANA ANA ANA ANA ANA ANA ANA ANA A</li></ul>	1)	Region: DURBAN CENTRAL					
<ul> <li>ALONG ND BY PASSING PIETERMARTIZBURG, HARRISMITH TO M2 WEST JOHANNESBURG, INTO AND ALONG HARROW ROAD, ANDERSP TROY STREET, PLAIN STREET, WANDERERS STREET TAXI RANK INTO PLAIN STREET, TAXI RANK JOHANNESBURG AND RETURN.</li> <li>RETURN TRIP.</li> <li>ROUTE: FROM WANDERERS STREET TAXI RANK INTO PLAIN STREET, TROY STREET, ANDERSON STREET, INTO AND ALONG HARROW AND ALONG M2 EAST, INTO AND ALONG BY APSSING HARRISMITH, AND PIETERMARITZBURG TO DURBAN, INTO ALD ALONG HARROW AND ALONG M2 EAST, INTO AND ALONG RYA PASSING HARRISMITH, AND PIETERMARITZBURG TO DURBAN, INTO ALD ALONG AND ALONG</li></ul>	2.1			RG TO PARK CITY TAXI RANK NO. 2 DIRECT AND RETURN.			
<ul> <li>ROUTE: FROM WANDERERS STREET TAXI RANK INTO PLAIN STREET. TROY STREET, ANDERSON STREET, INTO AND ALONG HARROW AND ALONG ME 24ST, INTO AND ALONG ME PASSING HARRISMITH, AND PIETERMARTZEURG TO DURBAN, INTO OLD DUTCH ROAD, AL LEFT INTO ALDERST STREET. JOINT OR STREET TAXI RANK.</li> <li>ZIODREZIOURROUG/9722: DURBAN TO KRANSKOP</li> <li>FROM CKATWRICHT FLATS TAXI RANK. INTO MAND ROAD, INTO CARBO STREET / SOROMES STREET / SOROMESTREET /</li></ul>		ALONG N3 BY PASSING PIETERMARTIZBURG, HARRIS	SMITH TO M2 WEST JOHANNES	SBURG, INTO AND ALONG HARROW ROAD, ANDERSON STREET,			
<ul> <li>AND ALONG MZ EAST, INTO AND ALONG NS PASSING HARRISMITH, AND PIETERMARITZBURG TO DURBAN, INTO CILD DUTCH ROAD, ALLEFT INTO ALBERT STREET. JOSING STREET LINGUNG ROAD INTO CRABES TEREET / OSINGNE STREET LAS INT RANK.</li> <li>21004R21004R0049732 - DURBAN TO KRANSKOP</li> <li>PROM CARTWRICHF FLATS TAXI RANK, INTO MIN TO KRANSKOP INGHT INTO ARGYLE ROAD AND JOIN M4 PROCEED TO N2 AT BALLITO, PR</li> <li>NE INTO AND ALONG R74 BY PASSING STANGER TO KRANSKOP. AGIGHT INTO ARGYLE ROAD AND JOIN M4 PROCEED TO N2 AT BALLITO, PR</li> <li>NE NOM AT TO DURBAN, RIGHT INTO ARGYLE ROAD, LEFT INTO UNGEN ROAD, RIGHT INTO LEOPOLD STREET, RIGHT INTO ARGYLE ROAD, LEFT INTO UNGEN ROAD, RIGHT INTO LEOPOLD STREET, RIGHT INTO ARGYLE ROAD, LEFT INTO UNGEN ROAD, RIGHT INTO LEOPOLD STREET, RIGHT INTO ARGYLE ROAD, LEFT INTO ALBERT STREET TO CARTWRICHT FLATS TAXI RANK.</li> <li>21004R21004R0049745 - DURBAN, RIGHT INTO ARGYLE ROAD LEPT INTO UNGEN ROAD, RIGHT INTO LEOPOLD STREET, RIGHT INTO ARGYLE ROAD AND JOIN M4 PROCEED TO N2 AT BALLITO, INTO AND ALONG RASI, INTO AND ALONG RASI, INTO AND ALONG RASI PASSING JOZINI. INTO AND ALONG RASI, INTO AND ALONG RASI PASSING JOZINI. INTO AND ALONG RASI PASSING JOZINI, INTO AND ALONG JIREET, INTO UNGEN ROAD, RIGHT INTO LEOPOLD STREET, LEFT INTO UNGEN ROAD, RIGHT INTO ADALONG JIREET, RIGHT INTO ALBERT STREET ALCHARMS IN PONGOLA TAXI RANK.</li> <li>21004R21004R004WASE TAXI RANK AND RETURN.</li> <li>PROM KANG YANG YANG YANG YANG YANG YANG YANG Y</li></ul>							
<ul> <li>FROM CARTWRIGHT FLATS TAXI RANK, INTO UMGENI ROAD TURN INTO ARCYLE ROAD AND JOIN RAMSKOP TOX RANKA KAN R</li> <li>PROM KRANSKOP TAXI RANK, INTO MANI ROAD, INTO AND ALONG R74 BY PASSING STANGER, INTO AND ALONG N2, JOIN M4 AT BALLT</li> <li>PROM KRANSKOP TAXI RANK, INTO MAIN ROAD, INTO AND ALONG R74 BY PASSING STANGER, INTO AND ALONG N2, JOIN M4 AT BALLT</li> <li>ALONG M4 TO DURBAN, RIGHT INTO ARGYLE ROAD, LEFT INTO UMICENI ROAD, RIGHT INTO LEOPOLD STREET, RIGHT INTO MARWICK, NITO ALOCG STREET, LEFT INTO ADBRANK</li> <li>ALONG M4 TO DURBAN, RIGHT INTO ARGYLE ROAD, LEFT INTO UMICENI ROAD, RIGHT INTO LEOPOLD STREET, RIGHT INTO MARWICK, NITO AND ALONG GARD TURNISHI TALARIKK.</li> <li>ATOMAZIOQARDO49746 - DURBAN TO MANGUZA</li> <li>FROM CARTWRIGHT FLATS TAXI RANK</li> <li>RANKS IN DURBAN, RINCS IND UMBAN TO APPROVED TAXI RANKS IN MANGUZA DIRECT AND RETURN.</li> <li>RECOM CARTWRIGHT FLATS TAXI RANK INTO MIGGENI ROAD TURNI INTO ARGYLE ROAD AND JOIN M4 PROCEED TO N2 AT BALLITO, INTO AND ALONG AND ALONG R38 BY PASSING JOZINI INTO AND ALONG R22 TO KWANGWANASE, INTO MAD AND RETURN.</li> <li>RETURN</li> <li>RETURN RIGHT TAXI RAN</li></ul>		AND ALONG M2 EAST, INTO AND ALONG N3 PASSING LEFT INTO ALBERT STREET, UMGENI ROAD INTO CR	HARRISMITH, AND PIETERMA	ARITZBURG TO DURBAN, INTO OLD DUTCH ROAD, ALICE STREET,			
<ul> <li>ALONG M4 TO DURBAN, RIGHT INTO ARQYLE ROAD, LEFT INTO UMGEN ROAD, RIGHT INTO LEOPOLD STREET, RIGHT INTO WARWICK. INTO ALICE STREET, LEFT INTO ALBERT STREET TO CARTWRIGHT FLATS TAXI RANK.</li> <li>2.3 21004R21004R0049746 - DURBAN TO MANGUZA FROM APPROVED TAXI RANKS IN DURBAN TO APPROVED TAXI RANKS IN MANGUZA DIRECT AND RETURN.</li> <li>FROM CARTWRIGHT FLATS TAXI RANK INTO UMGENI ROAD TURN INTO ARQYLE ROAD AND JOIN M4 PROCEED TO N2 AT BALLITO, INTO N2. INTO AND ALONG R38, INTO AND ALONG R38 BY PASSING JOZINI INTO AND ALONG R22 TO KWANGWANASE, INTO MAIN ROAD KWA TO KWANGWANASE TAXI RANK INTO MAIN ROAD, INTO ARQYLE STREET, LEFT ROAD AND JOIN M4 PROCEED TO N2 AT BALLITO, INTO N2. INTO AND ALONG R38, INTO AND ALONG R38 BY PASSING JOZINI INTO AND ALONG R38 PASSING JOZINI, INTO AND ALONG R BALLTO, PROCEED ALONG M4 TO DURBAN, RIGHT INTO ARQYLE STREET, LEFT NOT OLMGEN ROAD, RIGHT INTO ALOE OT STREET, F WARWICK AVENUE, RIGHT INTO ALICE STREET, LEFT INTO ALBERT STREET, LOT OLMGEN ROAD, RIGHT INTO ALEOPOLD STREET, F WARWICK AVENUE, RIGHT INTO ALICE STREET, LEFT INTO ALBERT STREET, LOT CARTWRIGHT FLATS TAXI RANK.</li> <li>21004R21004R0049751 - DURBAN TO PONCOLA APPROVED TAXI RANKS IN DURBAN TO APPROVED TAXI RANKS IN PONGOLA DIRECT AND RETURN.</li> <li>FROM CARTWRIGHT FLATS TAXI RANK, INTO AND ALONG N2. JOIN M4 AT BALLITO, PROCEED ALONG M4 TO DURBAN, RIGHT INTO ARDALC PONGOLA, TURNING INTO PONGOLA TAXI RANK AND RETURN.</li> <li>RETURN</li> <li>FROM PONGOLA TAXI RANK, INTO AND ALONG N2. JOIN M4 AT BALLITO, PROCEED ALONG M4 TO DURBAN, RIGHT INTO ALBERT STREET CARTWRIGHT FLATS TAXI RANK.</li> <li>ROUTE: FROM FORSBURG TAXI RANK INTO AND ALONG R71 VIA PORVED TAXI RANK IN FICKSBURG DIRECT AND RETURN FORM PROVED TAXI RANK.</li> <li>ROUTE: FROM FORSBURG TAXI RANK INTO AND ALONG R71 VIA POURIESBERG, INTO AND ALONG LEOPOLD STREET INTO AND ALONG R26 INTO AND ALONG R712 TO HARRISMITH INTO AND ALONG R26 TO FICKSBURG, INTO AND ALONG R26 TO FICKSBURG, INTO AND ALONG PROVED TAXI RANK.</li> <li< td=""><td>2.2</td><td colspan="4">2 21004R21004R00049732 - DURBAN TO KRANSKOP FROM CARTWRIGHT FLATS TAXI RANK, INTO UMGENI ROAD TURN INTO ARGYLE ROAD AND JOIN M4 PROCEED TO N2 AT BALLITO, PROCEED ALON N2 INTO AND ALONG R74 BY PASSING STANGER TO KRANSKOP, RIGHT INTO MAIN ROAD KRANSKOP TO KRANSKOP TAXI RANK AND RETURN.</td></li<></ul>	2.2	2 21004R21004R00049732 - DURBAN TO KRANSKOP FROM CARTWRIGHT FLATS TAXI RANK, INTO UMGENI ROAD TURN INTO ARGYLE ROAD AND JOIN M4 PROCEED TO N2 AT BALLITO, PROCEED ALON N2 INTO AND ALONG R74 BY PASSING STANGER TO KRANSKOP, RIGHT INTO MAIN ROAD KRANSKOP TO KRANSKOP TAXI RANK AND RETURN.					
<ul> <li>FROM APPROVED TAXI RANKS IN DURBAN TO APPROVED TAXI RANKS IN MANGUZA DIRECT AND RETURN.</li> <li>FROM CARTWRIGHT FLATS TAXI RANK INTO UMGENI ROAD TURN INTO ARCYLE ROAD AND JOIN M4 PROCEED TO N2 AT BALLITO. INTO N2, INTO AND ALONG R38 PASSING JOINI INTO AND ALONG R32 TO KWANGWANASE, INTO MAIN ROAD KWANGWANASE TAXI RANK AND RETURN.</li> <li>RETURN</li> <li>FROM KWANGWANASE TAXI RANK INTO MAIN ROAD, INTO AND ALONG R32, INTO AND ALONG R38 PASSING JOZINI, INTO AND ALONG R38 PASSING JOZINI, INTO AND ALONG PASSENGET DURBAN, RIGHT INTO LEOPOLD STREET, LET INTO UMGENI ROAD, RIGHT INTO LEOPOLD STREET, WARWICK AVENUE, RIGHT INTO ALDES TREET, LET INTO ALBERT STREET, TO CARTWRIGHT FLATS TAXI RANK.</li> <li>2.4 2100472100470004791-1 DURBAN TO APPROVED TAXI RANKS IN PONGOLA DIRECT AND RETURN.</li> <li>FROM CARTWRIGHT FLATS TAXI RANK, INTO MOL MAR RETURN.</li> <li>RETURN</li> <li>RETURN<!--</td--><td></td><td colspan="4"></td></li></ul>							
<ul> <li>N2, INTO AND ALONG R38, INTO AND ALONG R38 BY PASSING JOZINI INTO AND ALONG R22 TO KWANGWANASE, INTO MAIN ROAD KWA TO KWANGWANG TAXI RANK AND RETURN.</li> <li>RETURN</li> <li>FROM KWANGWANASE TAXI RANK INTO MAIN ROAD, INTO AND ALONG R22, INTO AND ALONG R38 PASSING JOZINI, INTO AND ALONG A BALLITO, PROCEED ALONG MA TO DURBAN, RIGHT INTO ARRYLE STREET, LEFT INTO UMGENI ROAD, RIGHT INTO LEOPOLD STREET, F. WARWICK AVENUE, RIGHT INTO LICE STREET, LEFT INTO UMGENI ROAD, RIGHT INTO LEOPOLD STREET, F. WARWICK AVENUE, RIGHT INTO LUDBAN TO PONGOLA</li> <li>21004R21004R00049751 - DURBAN TO PONGOLA</li> <li>APPROVED TAXI RANK IN DURBAN TO PONGOLA TAXI RANKS IN PONGOLA DIRECT AND RETURN.</li> <li>FROM CARTWRIGHT FLATS TAXI RANK, INTO UMGENI ROAD, INTO ARGYLE ROAD JOIN M4 PROCEED TO N2 AT BALLITO, INTO AND ALOR PONGOLA, TURNING INTO PONGOLA TAXI RANK AND RETURN.</li> <li>RETURN</li> <li>FROM PONGOLA TAXI RANK, INTO AND ALONG N2, JOIN MA T BALLITO, PROCEED ALONG M4 TO DURBAN, RIGHT INTO ARGYLE ROAD UMGENI ROAD, RIGHT INTO LEOPOLD STREET, RIGHT INTO WARWICK AVENUE, RIGHT INTO ALICE STREET LEFT INTO ALBERT STREET CARTWRIGHT FLATS TAXI RANK.</li> <li>210104210049757 - DURBAN TO FICKSBURG</li> <li>FROM APPROVED TAXI RANK IN DURBAN TO APPROVED TAXI RANK IN FICKSBURG DIRECT AND RETURN FORWAPPROVED TAXI RANK.</li> <li>210104210049757 - DURBAN TO FICKSBURG</li> <li>ROUTE: FROM CARTWRIGHT FLATS TAXI RANK INTO AND ALONG R711 VIA FOURIESBERG, INTO AND ALONG R26 TO FICKSBURG, INTO CABE AND ALONG R712, INTO AND ALONG R711 VIA FOURIESBERG, INTO AND ALONG R26 TO FICKSBURG, INTO CABE AND ALONG R712 TO TAXI RANK IN FICKSBURG AND RETURN.</li> <li>RETURN TRIP.</li> <li>ROUTE: FROM FICKSBURG TAXI RANK IN FICKSBURG AND RETURN.</li> <li>RETURN TRIP.</li> <li>ROUTE: FROM FICKSBURG TAXI RANK INTO AND ALONG TOORN STREET, INTO MCCABE STREET INTO AND ALONG R26, INTO AND ALONG R26, INTO AND ALONG R26 TO FICKSBURG, INTO AND ALONG R712 TO HARRISMITH INTO AND ALONG R713 TO DURBAN, INT</li></ul>	2.3						
<ul> <li>FROM KWANGWANASE TAXI RANK INTO MAIN ROAD, INTO AND ALONG R22, INTO AND ALONG R38 PASSING JOZINI, INTO AND ALONG 1 BALLITO, PROCEED ALONG M4 TO DURBAN, RIGHT INTO ARGYLE STREET, LEFT INTO MIGENI ROAD, RIGHT INTO LEOPOLD STREET, F WARR/UCK AVENUE, RIGHT INTO ALICE STREET, LEFT INTO ALBERT STREET, TO CARTWRIGHT FLATS TAXI RANK.</li> <li>2104R21004R00049751 - DURBAN TO PONGOLA APPROVED TAXI RANKS IN DURBAN TO APPROVED TAXI RANKS IN PONGOLA DIRECT AND RETURN.</li> <li>FROM CARTWRIGHT FLATS TAXI RANK, INTO UMGENI ROAD, INTO ARGYLE ROAD JOIN M4 PROCEED TO N2 AT BALLITO, INTO AND ALC PONGOLA, TURNING INTO PONGOLA TAXI RANK AND RETURN.</li> <li>RETURN</li> <li>FROM PONGOLA TAXI RANK, INTO AND ALONG N2, JOIN M4 AT BALLITO, PROCEED ALONG M4 TO DURBAN, RIGHT INTO ARGYLE ROAD UMGENI ROAD, RIGHT INTO LEOPOLD STREET, RIGHT INTO WARWICK AVENUE, RIGHT INTO ALICE STREET LEFT INTO ALBERT STREET CARTWRIGHT FLATS TAXI RANK.</li> <li>21004R21004R00049757 - DURBAN TO APPROVED TAXI RANK IN FICKSBURG DIRECT AND RETURN FROM APPROVED TAXI RANK IN DURBAN TO APPROVED TAXI RANK IN FICKSBURG DIRECT AND RETURN FORWARD TRIP</li> <li>ROUTE: FROM CARTWRIGHT FLATS TAXI RANK INTO AND ALONG UMGENI ROAD RIGHT INTO AND ALONG R26 TO FICKSBURG, INTO AND ALONG R2712 (INTO AND ALONG 711 VIA FOURBEBEG, INTO AND ALONG R26 TO FICKSBURG, INTO MC CABE AND ALONG TOORN STREET TO TAXI RANK INTO AND ALONG GT11 VIA FOURBEBEG, INTO AND ALONG R26 TO FICKSBURG, INTO AND ALONG R712, INTO AND ALONG R711 VIA FOURBEBEG, INTO AND ALONG R26 TO FICKSBURG, INTO AND ALONG R26 TO ATI RANK INTO AND ALONG GT11 VIA FOURBEBEG, INTO AND ALONG R26 TO FICKSBURG, INTO AND ALONG R712, INTO AND ALONG R711 VIA FOURBEBEG, INTO AND ALONG R26 TO FICKSBURG, INTO AND ALONG R712, INTO AND ALONG TOORN STREET.</li> <li>ROUTE: FROM FICKSBURG TAXI RANK INTO AND ALONG TOORN STREET, INTO MCCABE STREET INTO AND ALONG R712, INTO AND ALONG TO AND ALONG OLD MAIN ROAD RIGHT FINTO CARDWRISH HARRISSHIGH FLATS TAXI, RANK.</li> <li>ALTERNATIVELY: VIA PINETOWN ON</li></ul>		FROM CARTWRIGHT FLATS TAXI RANK INTO UMGENI ROAD TURN INTO ARGYLE ROAD AND JOIN M4 PROCEED TO N2 AT BALLITO, INTO AND ALONG N2, INTO AND ALONG R38, INTO AND ALONG R38, INTO AND ALONG R38 BY PASSING JOZINI INTO AND ALONG R22 TO KWANGWANASE, INTO MAIN ROAD KWANGWANASE TO KWANGWANASE TAXI RANK AND RETURN.					
<ul> <li>BALLITO, PROCEED ALONG M4 TO DURBAN, RIGHT INTO ARGYLE STREET, LEFT INTO UMGENI ROAD, RIGHT INTO LEOPOLD STREET, F. WARWICK AVENUE, RIGHT INTO ALICE STREET, LEFT INTO ALBERT STREET, TO CARTWRIGHT FLATS TAXI RANK.</li> <li>12.4 21004R21004R0049751 - DURBAN TO PONGOLA APPROVED TAXI RANKS IN PONGOLA DIRECT AND RETURN.</li> <li>FROM CARTWRIGHT FLATS TAXI RANK, INTO UMGENI ROAD, INTO ARGYLE ROAD JOIN M4 PROCEED TO N2 AT BALLITO, INTO AND ALC PONGOLA, TURNING INTO PONGOLA TAXI RANK AND RETURN.</li> <li>RETURN</li> <li>FROM PONGOLA TAXI RANK, INTO AND ALONG N2, JOIN M4 AT BALLITO, PROCEED ALONG M4 TO DURBAN, RIGHT INTO ARGYLE ROAD UMGENI ROAD, RIGHT INTO LEOPOLD STREET, RIGHT INTO WARWICK AVENUE, RIGHT INTO ALICE STREET LEFT INTO ALBERT STREE CARTWRIGHT FLATS TAXI RANK.</li> <li>12.5 21004R21004R0049757 - DURBAN TO FICKSBURG FROM APPROVED TAXI RANK IN FICKSBURG DIRECT AND RETURN FORWARD TRIP</li> <li>ROUTE: FROM CARTWRIGHT FLATS TAXI RANK.</li> <li>12.5 21004R21004R0049757 - DURBAN TO FICKSBURG FICKSBURG AND RETURN</li> <li>FROM APPROVED TAXI RANK IN DURBAN TO APPROVED TAXI RANK IN FICKSBURG DIRECT AND RETURN FORWARD TRIP</li> <li>ROUTE: FROM CARTWRIGHT FLATS TAXI RANK INTO AND ALONG UMGENI ROAD RIGHT INTO AND ALONG R26 TO FICKSBURG, INTO AND ALONG R2711 VIA FOURIESBERG, INTO AND ALONG R26 TO FICKSBURG, INTO CABE AND ALONG TREET TO TAXI RANK IN FICKSBURG AND RETURN.</li> <li>RETURN TRIP.</li> <li>ROUTE: FROM FICKSBURG TAXI RANK INTO AND ALONG TOORN STREET, INTO MCCABE STREET INTO AND ALONG R26, INTO AND ALONG R</li></ul>		RETURN	RETURN				
<ul> <li>APPROVED TAXI RANKS IN DURBAN TO APPROVED TAXI RANKS IN PONGOLA DIRECT AND RETURN.</li> <li>FROM CARTWRIGHT FLATS TAXI RANK, INTO UMGENI ROAD, INTO ARGYLE ROAD JOIN M4 PROCEED TO N2 AT BALLITO, INTO AND ALCO PONGOLA, TURNING INTO PONGOLA TAXI RANK AND RETURN.</li> <li>RETURN</li> <li>FROM PONGOLA TAXI RANK, INTO AND ALONG N2, JOIN M4 AT BALLITO, PROCEED ALONG M4 TO DURBAN, RIGHT INTO ARGYLE ROAD UMGENI ROAD, RIGHT INTO LEOPOLD STREET, RIGHT INTO WARWICK AVENUE, RIGHT INTO ALDERS STREET LEFT INTO ALBERT STREET CARTWRIGHT FLATS TAXI RANK.</li> <li>21004R21004R0049757 - DURBAN TO FICKSBURG</li> <li>FROM APPROVED TAXI RANK IN DURBAN TO APPROVED TAXI RANK IN FICKSBURG DIRECT AND RETURN</li> <li>FROM APPROVED TAXI RANK IN DURBAN TO APPROVED TAXI RANK IN FICKSBURG DIRECT AND RETURN</li> <li>FROM CARTWRIGHT FLATS TAXI RANK INTO AND ALONG R711 VIA FOURIESBERG, INTO AND ALONG LEOPOLD STREET INTO AND ALONG R712. INTO AND ALONG R711 VIA FOURIESBERG, INTO AND ALONG R26 TO FICKSBURG, INTO AND ALONG R711 VIA FOURIESBERG, INTO AND ALONG R26 TO FICKSBURG, INTO AND ALONG R712. INTO AND ALONG R710 NTO RETURN.</li> <li>RETURN TRIP.</li> <li>ROUTE: FROM FICKSBURG TAXI RANK INTO AND ALONG TOORN STREET, INTO MCCABE STREET INTO AND ALONG R712. INTO AND ALONG R710 NTO AND ALONG N3 TO DURBAN, INTO OLD DUTCH ROAD, ALICE STREET, LEFT I STREET, INTO CARD ALONG R712. INTO AND ALONG R710 NTO AND ALONG N3 TO DURBAN, INTO OLD DUTCH ROAD, ALICE STREET, LEFT I STREET, INTO CARD ALONG R712. INTO AND ALONG R3 TO DURBAN, INTO OLD DUTCH ROAD, ALICE STREET, LEFT I STREET, INTO CARD ALONG R711 NTO AND ALONG N3 TO DURBAN, INTO OLD DUTCH ROAD, ALICE STREET, LEFT I STREET, INTO CARD ALONG R711 TO AND ALONG N3 TO DURBAN, INTO OLD DUTCH ROAD, ALICE STREET, LEFT INTO AND ALONG N3 TO DURBAN, INTO OLD DUTCH ROAD, ALICE STREET LEFT INTO ALBERT STREET, INTO CARD TAXI RANK.</li> <li>ALTERNATIVELY: VIA PINETOWN ON RETURN TRIPS TO DURBAN (DROP PASSENGERS ONLY):</li> <li>FROM FICKSBURG TAXI RANKTO N3 INTO</li></ul>		BALLITO, PROCEED ALONG M4 TO DURBAN, RIGHT IN	NTO ARGYLE STREET, LEFT IN	TO UMGENI ROAD, RIGHT INTO LEOPOLD STREET, RIGHT INTO			
<ul> <li>PONGOLA, TURNING INTO PONGOLA TAXI RANK AND RETURN.</li> <li>RETURN</li> <li>FROM PONGOLA TAXI RANK, INTO AND ALONG N2, JOIN M4 AT BALLITO, PROCEED ALONG M4 TO DURBAN, RIGHT INTO ARGYLE ROAD UMGENI ROAD, RIGHT INTO ADD STREET, RIGHT INTO WARWICK AVENUE, RIGHT INTO ALICE STREET LEFT INTO ALBERT STREE' CARTWRIGHT FLATS TAXI RANK.</li> <li>21004R21004R00049757 - DURBAN TO FICKSBURG</li> <li>FROM APPROVED TAXI RANK IN DURBAN TO APPROVED TAXI RANK IN FICKSBURG DIRECT AND RETURN FORWARD TRIP</li> <li>ROUTE: FROM CARTWRIGHT FLATS TAXI RANK INTO AND ALONG UMGENI ROAD RIGHT INTO AND ALONG LEOPOLD STREET INTO AND HARRISMITH INTO AND ALONG R712. INTO AND ALONG R711 VIA FOURIESBERG, INTO AND ALONG R26 TO FICKSBURG, INTO MC CABE AND ALONG TOORN STREET TO TAXI RANK IN FICKSBURG AND RETURN.</li> <li>RETURN TRIP.</li> <li>ROUTE: FROM FICKSBURG TAXI RANK INTO AND ALONG TOORN STREET, INTO MCCABE STREET INTO AND ALONG R26, INTO AND ALONG R712 TO HARRISMITH INTO AND ALONG R712 TO HARRISMITH INTO AND ALONG TOORN STREET, INTO MCCABE STREET INTO AND ALONG R26, INTO AND ALO</li> <li>FROM FICKSBURG, INTO AND ALONG R712 TO HARRISMITH INTO AND ALONG N3 TO DURBAN, INTO OLD DUTCH ROAD, ALICE STREET, LEFT I STREET, INTO CARTWRIGHT FLATS TAXI RANK.</li> <li>ALTERNATIVELY: VIA PINETOWN ON RETURN TRIPS TO DURBAN (DROP PASSENGERS ONLY):</li> <li>FROM FICKSBURG TAXI RANKTO N3 INTO AND ALONG M13 TO PINETOWN INTO AND ALONG OLD MAIN ROAD RIGHT INTO CROMPTOI M13, JOIN N3 AT PARADISE VALLEY INTO AND ALONG M3 TO DURBAN, INTO OLD DUTCH ROAD, ALICE STREET LEFT INTO ALBERT STRIC CARTWRIGHT FLATS TAXI RANK.</li> <li>NO PASSENGERS TO BE PICKED UP IN PINETOWN.</li> <li>21004R21007400049761 - CHARTER SERVICE:</li> <li>DURBAN TO POINTS WITHIN THE PROVINCE OF KZN ONLY. NO PICKING UP OR SETTING DOWN OF PASSENGERS EN ROUTE.</li> <li>21004R21007400049761 - CHARTER SERVICE:</li> <li>DURBAN TO POINTS WITHIN THE PROVINCE OF RETO NOR BETTET TAXI RANK AT HLABISA AND RI FROM HLABISA TAXI RANK K</li></ul>	12.4		TAXI RANKS IN PONGOLA DIRE	ECT AND RETURN.			
<ul> <li>FROM PONGOLA TAXI RANK, INTO AND ALONG N2, JOIN M4 AT BALLITO, PROCEED ALONG M4 TO DURBAN, RIGHT INTO ARGYLE ROAD UMGENI ROAD, RIGHT INTO LEOPOLD STREET, RIGHT INTO WARWICK AVENUE, RIGHT INTO ALICE STREET LEFT INTO ALBERT STREET CARTWRIGHT FLATS TAXI RANK.</li> <li>21004R21004R0049757 - DURBAN TO FICKSBURG</li> <li>FROM APPROVED TAXI RANK IN DURBAN TO APPROVED TAXI RANK IN FICKSBURG DIRECT AND RETURN FORWARD TRIP</li> <li>ROUTE: FROM CARTWRIGHT FLATS TAXI RANK INTO AND ALONG UMGENI ROAD RIGHT INTO AND ALONG LEOPOLD STREET INTO AND HARMSIMITH INTO AND ALONG R711, VIA FOURIESBERG, INTO AND ALONG R26 TO FICKSBURG, INTO AND ALONG R711 VIA FOURIESBERG, INTO AND ALONG R26 TO FICKSBURG, INTO AND ALONG R712 TO HARRISMITH INTO AND ALONG R31 TO DURBAN, INTO OLD DUTCH ROAD, ALICE STREET, LEFT INTO AND ALONG R712 TO HARRISMITH INTO AND ALONG N3 TO DURBAN, INTO OLD DUTCH ROAD, ALICE STREET, LEFT INTO AND ALONG R712 TO HARRISMITH INTO AND ALONG N3 TO DURBAN, INTO OLD DUTCH ROAD, ALICE STREET, LEFT I STREET, INTO CARTWRIGHT FLATS TAXI RANK.</li> <li>ALTERNATIVELY: VIA PINETOWN ON RETURN TRIPS TO DURBAN (DROP PASSENGERS ONLY):</li> <li>FROM FICKSBURG TAXI RANKTO N3 INTO AND ALONG M13 TO PINETOWN INTO AND ALONG OLD MAIN ROAD RIGHT INTO CROMPTOI M13, JOIN N3 AT PARADISE VALLEY INTO AND ALONG N3 TO DURBAN, INTO OLD DUTCH ROAD, ALICE STREET LEFT INTO ALBERT STRIC CARTWRIGHT FLATS TAXI RANK.</li> <li>ALTERNATIVELY: VIA PINETOWN ON RETURN TRIPS TO DURBAN (DROP PASSENGERS ONLY):</li> <li>FROM FICKSBURG TAXI RANKTO N3 INTO AND ALONG M13 TO PINETOWN INTO AND ALONG OLD MAIN ROAD RIGHT INTO CROMPTOI M13, JOIN N3 AT PARADISE VALLEY INTO AND ALONG M3 TO DURBAN, INTO OLD DUTCH ROAD, ALICE STREET LEFT INTO ALBERT STRIC CARTWRIGHT FLATS TAXI RANK.</li> <li>21004R210049049761 - CHARTER SERVICE:</li> <li>DURBAN TO POINTS WITHIN THE PROVINCE OF KZN ONLY. NO PICKING UP OR SETTING DOWN OF PASSENGERS EN ROUTE.</li> <li>21004R21007X10049753 - DURBAN TO HLABISA</li> <li>FROM CRABBE STREET</li></ul>			FROM CARTWRIGHT FLATS TAXI RANK, INTO UMGENI ROAD, INTO ARGYLE ROAD JOIN M4 PROCEED TO N2 AT BALLITO, INTO AND ALONG N2 TO				
<ul> <li>UMGENI ROAD, RIGHT INTO LEOPOLD STREET, RIGHT INTO WARWICK AVENUE, RIGHT INTO ALICE STREET LEFT INTO ALBERT STREET CARTWRIGHT FLATS TAXI RANK.</li> <li>2.5 21004R21004R00049757 - DURBAN TO FICKSBURG FROM APPROVED TAXI RANK IN DURBAN TO APPROVED TAXI RANK IN FICKSBURG DIRECT AND RETURN FORWARD TRIP</li> <li>ROUTE: FROM CARTWRIGHT FLATS TAXI RANK INTO AND ALONG UMGENI ROAD RIGHT INTO AND ALONG LEOPOLD STREET INTO AND HARRISMITH INTO AND ALONG R712, INTO AND ALONG R711 VIA FOURIESBERG, INTO AND ALONG R26 TO FICKSBURG, INTO AND ALONG TOORN STREET TO TAXI RANK IN FICKSBURG AND RETURN.</li> <li>RETURN TRIP.</li> <li>ROUTE: FROM FICKSBURG TAXI RANK INTO AND ALONG TOORN STREET, INTO MCCABE STREET INTO AND ALONG R26, INTO AND ALO FICKSBURG, INTO AND ALONG R712 TO HARRISMITH INTO AND ALONG N3 TO DURBAN, INTO OLD DUTCH ROAD, ALICE STREET, LEFT I STREET, INTO CARTWRIGHT FLATS TAXI RANK.</li> <li>ALTERNATIVELY: VIA PINETOWN ON RETURN TRIPS TO DURBAN (DROP PASSENGERS ONLY): FROM FICKSBURG TAXI RANK</li> <li>ALTERNATIVELY: VIA PINETOWN ON RETURN TRIPS TO DURBAN (DROP PASSENGERS ONLY): FROM FICKSBURG TAXI RANK</li> <li>ALTERNATIVELY: VIA PINETOWN ON RETURN TRIPS TO DURBAN (DROP PASSENGERS ONLY): FROM FICKSBURG TAXI RANK</li> <li>ALTERNATIVELY: VIA PINETOWN ON RETURN TRIPS TO DURBAN (DROP PASSENGERS ONLY): FROM FICKSBURG TAXI RANK</li> <li>ALTERNATIVELY: VIA PINETOWN ON RETURN TRIPS TO DURBAN, INTO OLD DUTCH ROAD, ALICE STREET LEFT INTO ALBERT STRI CARTWRIGHT FLATS TAXI RANK</li> <li>NO PASSENGERS TO BE PICKED UP IN PINETOWN.</li> <li>21004R21004R00049761 - CHARTER SERVICE: DURBAN TO POINTS WITHIN THE PROVINCE OF KZN ONLY. NO PICKING UP OR SETTING DOWN OF PASSENGERS EN ROUTE.</li> <li>21004R21007X10049753 - DURBAN TO HLABISA FROM CRABE STREET TAXI RANK LEFT INTO OSBORNE STREET, INTO FIRST AVENUE / STAMFORDHILL ROAD INTO ARGYLE ROAD JC PROCEED TO N2 AT BALLITO, INTO AND ALONG N2 TO R618 AT MTUBATUBA, INTO AND ALONG R618 TO TAXI RANK AT HLABISA AND RI PRO</li></ul>		RETURN	RETURN				
<ul> <li>FROM APPROVED TAXI RANK IN DURBAN TO APPROVED TAXI RANK IN FICKSBURG DIRECT AND RETURN FORWARD TRIP</li> <li>ROUTE: FROM CARTWRIGHT FLATS TAXI RANK INTO AND ALONG UMGENI ROAD RIGHT INTO AND ALONG LEOPOLD STREET INTO AND HARRISMITH INTO AND ALONG R712, INTO AND ALONG R711 VIA FOURIESBERG, INTO AND ALONG R26 TO FICKSBURG, INTO MC CABE AND ALONG TOORN STREET TO TAXI RANK IN FICKSBURG AND RETURN.</li> <li>RETURN TRIP.</li> <li>ROUTE: FROM FICKSBURG TAXI RANK INTO AND ALONG TOORN STREET, INTO MCCABE STREET INTO AND ALONG R26, INTO AND ALONG R26, INTO AND ALONG FICKSBURG, INTO AND ALONG R712 TO HARRISMITH INTO AND ALONG N3 TO DURBAN, INTO OLD DUTCH ROAD, ALICE STREET, LEFT I STREET, INTO CARTWRIGHT FLATS TAXI RANK.</li> <li>ALTERNATIVELY: VIA PINETOWN ON RETURN TRIPS TO DURBAN (DROP PASSENGERS ONLY): FROM FICKSBURG TAXI RANKTO N3 INTO AND ALONG M13 TO PINETOWN INTO AND ALONG OLD MAIN ROAD RIGHT INTO CROMPTOI M13, JOIN N3 AT PARADISE VALLEY INTO AND ALONG M3 TO DURBAN, INTO OLD DUTCH ROAD, ALICE STREET LEFT INTO ALBERT STRI CARTWRIGHT FLATS TAXI RANK NO PASSENGERS TO BE PICKED UP IN PINETOWN.</li> <li>21004R21004R0049761 - CHARTER SERVICE: DURBAN TO POINTS WITHIN THE PROVINCE OF KZN ONLY. NO PICKING UP OR SETTING DOWN OF PASSENGERS EN ROUTE.</li> <li>21004R21007X10049753 - DURBAN TO HLABISA FROM CRABBE STREET TAXI RANK LEFT INTO OSBORNE STREET, INTO FIRST AVENUE / STAMFORDHILL ROAD INTO ARGYLE ROAD JC PROCEED TO N2 AT BALLITO, INTO AND ALONG R618, INTO AND ALONG N2, JOIN M4 AT BALLITO, PROCEED ALONG M4 TO DURBAN, RIGH ROAD, LEFT INTO UMGENI ROAD, AND ALONG R618, INTO AND ALONG R618 TO TAXI RANK AT HLABISA AND RI FROM HLABISA TAXI RANK INTO AND ALONG R618, INTO AND ALONG N2, JOIN M4 AT BALLITO, PROCEED ALONG M4 TO DURBAN, RIGH ROAD, LEFT INTO UMGENI ROAD, RIGHT INTO LEOPOLD STREET, RIGHT INTO WARWICK AVENUE, RIGHT INTO AND ALONG R618 TO TAXI RANK AT HLABISA AND RI FROM HLABISA TAXI RANK INTO AND ALONG R618, INTO AND ALONG N2, JOIN M4 AT BALLITO, PROCEED ALONG M4 TO DURBAN, RIG</li></ul>		UMGENI ROAD, RIGHT INTO LEOPOLD STREET, RIGH					
<ul> <li>HARRISMITH INTO AND ALONG R712, INTO AND ALONG R711 VIA FOURIESBERG, INTO AND ALONG R26 TO FICKSBURG, INTO MC CABE AND ALONG TOORN STREET TO TAXI RANK IN FICKSBURG AND RETURN.</li> <li>RETURN TRIP.</li> <li>ROUTE: FROM FICKSBURG TAXI RANK INTO AND ALONG TOORN STREET, INTO MCCABE STREET INTO AND ALONG R26, INTO AND ALO FICKSBURG, INTO AND ALONG R712 TO HARRISMITH INTO AND ALONG N3 TO DURBAN, INTO OLD DUTCH ROAD, ALICE STREET, LEFT I STREET, INTO CARTWRIGHT FLATS TAXI RANK.</li> <li>ALTERNATIVELY: VIA PINETOWN ON RETURN TRIPS TO DURBAN (DROP PASSENGERS ONLY): FROM FICKSBURG TAXI RANKTO N3 INTO AND ALONG M3 TO PINETOWN INTO AND ALONG OLD MAIN ROAD RIGHT INTO CROMPTOI M13, JOIN N3 AT PARADISE VALLEY INTO AND ALONG M3 TO DURBAN, INTO OLD DUTCH ROAD, ALICE STREET LEFT INTO ALBERT STRI CARTWRIGHT FLATS TAXI RANK.</li> <li>12.6 21004R21004R0049761 - CHARTER SERVICE: DURBAN TO POINTS WITHIN THE PROVINCE OF KZN ONLY. NO PICKING UP OR SETTING DOWN OF PASSENGERS EN ROUTE.</li> <li>12.7 21004R21007X10049753 - DURBAN TO HLABISA FROM CRABBE STREET TAXI RANK LEFT INTO OSBORNE STREET, INTO FIRST AVENUE / STAMFORDHILL ROAD INTO ARGYLE ROAD JC PROCEED TO N2 AT BALLITO, INTO AND ALONG N2 TO R618 AT MTUBATUBA, INTO AND ALONG R618 TO TAXI RANK AT HLABISA AND RI FROM HLABISA TAXI RANK INTO AND ALONG R618, INTO AND ALONG N2, JOIN M4 AT BALLITO, PROCEED ALONG M4 TO DURBAN, RIGHT INTO AND ALONG R618 AT MTUBATUBA, INTO AND ALONG R618 TO TAXI RANK AT HLABISA AND RI PROCEED TO N2 AT BALLITO, INTO AND ALONG R618, INTO AND ALONG N2, JOIN M4 AT BALLITO, PROCEED ALONG M4 TO DURBAN, RIGHT INTO AND ALONG R618 AT MTUBATUBA, INTO AND ALONG R618 TO TAXI RANK AT HLABISA AND RI PROM HLABISA TAXI RANK INTO AND ALONG R618, INTO AND ALONG N2, JOIN M4 AT BALLITO, PROCEED ALONG M4 TO DURBAN, RIGHT INTO LEOPOLD STREET, RIGHT INTO WARWICK AVENUE, RIGHT INTO AND ALONG R618 TO TAXI RANK AT HLABISA AND RI PROMED TO N2 AT BALLITO, INTO AND ALONG R618 TO TAXI RANK AT HLABISA AND RI PROMED TO N2 AT BALLITO, INTO AND ALONG R618</li></ul>	12.5	FROM APPROVED TAXI RANK IN DURBAN TO APPROV	21004R21004R00049757 - DURBAN TO FICKSBURG FROM APPROVED TAXI RANK IN DURBAN TO APPROVED TAXI RANK IN FICKSBURG DIRECT AND RETURN				
<ul> <li>ROUTE: FROM FICKSBURG TAXI RANK INTO AND ALONG TOORN STREET, INTO MCCABE STREET INTO AND ALONG R26, INTO AND ALONG R712 TO HARRISMITH INTO AND ALONG N3 TO DURBAN, INTO OLD DUTCH ROAD, ALICE STREET, LEFT I STREET, INTO CARTWRIGHT FLATS TAXI RANK.</li> <li>ALTERNATIVELY: VIA PINETOWN ON RETURN TRIPS TO DURBAN (DROP PASSENGERS ONLY): FROM FICKSBURG TAXI RANKTO N3 INTO AND ALONG M13 TO PINETOWN INTO AND ALONG OLD MAIN ROAD RIGHT INTO CROMPTOI M13, JOIN N3 AT PARADISE VALLEY INTO AND ALONG M3 TO DURBAN, INTO OND ALONG OLD MAIN ROAD RIGHT INTO CROMPTOI M13, JOIN N3 AT PARADISE VALLEY INTO AND ALONG M3 TO DURBAN, INTO OLD DUTCH ROAD, ALICE STREET LEFT INTO ALBERT STRI CARTWRIGHT FLATS TAXI RANK NO PASSENGERS TO BE PICKED UP IN PINETOWN.</li> <li>12.6 21004R21004R0049761 - CHARTER SERVICE: DURBAN TO POINTS WITHIN THE PROVINCE OF KZN ONLY. NO PICKING UP OR SETTING DOWN OF PASSENGERS EN ROUTE.</li> <li>12.7 21004R21007X10049753 - DURBAN TO HLABISA FROM CRABBE STREET TAXI RANK LEFT INTO OSBORNE STREET, INTO FIRST AVENUE / STAMFORDHILL ROAD INTO ARGYLE ROAD JC PROCEED TO N2 AT BALLITO, INTO AND ALONG R618, INTO AND ALONG N2, JOIN M4 AT BALLITO, PROCEED ALONG M4 TO DURBAN, RIGH ROAD, LEFT INTO UMGENI ROAD, RIGHT INTO LOPOLD STREET, RIGHT INTO WARWICK AVENUE, RIGHT INTO ALICE STREET, LEFT INTO AND ALONG R618, TO DURBAN TO DURBAN, RIGHT ROAD, ALONG R618, INTO AND ALONG R618, INTO AND ALONG R618, INTO AND ALONG R618, TO TAXI RANK AT HLABISA AND RI FROM HLABISA TAXI RANK INTO AND ALONG R618, INTO AND ALONG N2, JOIN M4 AT BALLITO, PROCEED ALONG M4 TO DURBAN, RIGHT ROAD, LEFT INTO UMGENI ROAD, RIGHT INTO LEOPOLD STREET, RIGHT INTO WARWICK AVENUE, RIGHT INTO ALICE STREET, LEFT INTO ALONG R618, TO TAXI RANK INTO AND ALONG R618, INTO AND ALONG N2, JOIN M4 AT BALLITO, PROCEED ALONG M4 TO DURBAN, RIGHT ROAD, LEFT INTO MADAN AND ALONG R618, INTO AND ALONG N2, JOIN M4 AT BALLITO, PROCEED ALONG M4 TO DURBAN, RIGHT ROAD, LEFT INTO MARKINCH ROAD, RIGHT INTO LEOPOLD STREET, RIGHT INTO WARWICK AVENUE, RIGHT INT</li></ul>		ROUTE: FROM CARTWRIGHT FLATS TAXI RANK INTO AND ALONG UMGENI ROAD RIGHT INTO AND ALONG LEOPOLD STREET INTO AND ALONG N3 TO HARRISMITH INTO AND ALONG R712, INTO AND ALONG R711 VIA FOURIESBERG, INTO AND ALONG R26 TO FICKSBURG, INTO MC CABE STREET, INTO AND ALONG TOORN STREET TO TAXI RANK IN FICKSBURG AND RETURN.					
<ul> <li>FICKSBURG, INTO AND ALONG R712 TO HARRISMITH INTO AND ALONG N3 TO DURBAN, INTO OLD DUTCH ROAD, ALICE STREET, LEFT I STREET, INTO CARTWRIGHT FLATS TAXI RANK.</li> <li>ALTERNATIVELY: VIA PINETOWN ON RETURN TRIPS TO DURBAN (DROP PASSENGERS ONLY): FROM FICKSBURG TAXI RANKTO N3 INTO AND ALONG M13 TO PINETOWN INTO AND ALONG OLD MAIN ROAD RIGHT INTO CROMPTOI M13, JOIN N3 AT PARADISE VALLEY INTO AND ALONG M13 TO PINETOWN INTO AND ALONG OLD MAIN ROAD RIGHT INTO ALBERT STRI CARTWRIGHT FLATS TAXI RANK.</li> <li>NO PASSENGERS TO BE PICKED UP IN PINETOWN.</li> <li>12.6 21004R21004R0049761 - CHARTER SERVICE: DURBAN TO POINTS WITHIN THE PROVINCE OF KZN ONLY. NO PICKING UP OR SETTING DOWN OF PASSENGERS EN ROUTE.</li> <li>12.7 21004R21007X10049753 - DURBAN TO HLABISA FROM CRABBE STREET TAXI RANK LEFT INTO OSBORNE STREET, INTO FIRST AVENUE / STAMFORDHILL ROAD INTO ARGYLE ROAD JC PROCEED TO N2 AT BALLITO, INTO AND ALONG N2 TO R618 AT MTUBATUBA, INTO AND ALONG R618 TO TAXI RANK AT HLABISA AND RI FROM HLABISA TAXI RANK INTO AND ALONG R618, INTO AND ALONG N2, JOIN M4 AT BALLITO, PROCEED ALONG M4 TO DURBAN, RIGHT ROAD, LEFT INTO UMGENI ROAD, RIGHT INTO LEOPOLD STREET, RIGHT INTO WARWICK AVENUE, RIGHT INTO ALICE STREET, LEFT INTO</li> </ul>							
FROM FICKSBURG TAXI RANKTO N3 INTO AND ALONG M13 TO PINETOWN INTO AND ALONG OLD MAIN ROAD RIGHT INTO CROMPTOI M13, JOIN N3 AT PARADISE VALLEY INTO AND ALONG N3 TO DURBAN, INTO OLD DUTCH ROAD, ALICE STREET LEFT INTO ALBERT STRI CARTWRIGHT FLATS TAXI RANK.         NO PASSENGERS TO BE PICKED UP IN PINETOWN.         12.6       21004R21004R00049761 - CHARTER SERVICE: DURBAN TO POINTS WITHIN THE PROVINCE OF KZN ONLY. NO PICKING UP OR SETTING DOWN OF PASSENGERS EN ROUTE.         12.7       21004R21007X10049753 - DURBAN TO HLABISA FROM CRABBE STREET TAXI RANK LEFT INTO OSBORNE STREET, INTO FIRST AVENUE / STAMFORDHILL ROAD INTO ARGYLE ROAD JC PROCED TO N2 AT BALLITO, INTO AND ALONG R018 AT MTUBATUBA, INTO AND ALONG R618 TO TAXI RANK AT HLABISA AND RI FROM HLABISA TAXI RANK INTO AND ALONG R618, INTO AND ALONG N2, JOIN M4 AT BALLITO, PROCEED ALONG M4 TO DURBAN, RIGH ROAD, LEFT INTO UMGENI ROAD, RIGHT INTO LEOPOLD STREET, RIGHT INTO WARWICK AVENUE, RIGHT INTO ALICE STREET, LEFT INTO		ROUTE: FROM FICKSBURG TAXI RANK INTO AND ALONG TOORN STREET, INTO MCCABE STREET INTO AND ALONG R26, INTO AND ALONG R711 VIA FICKSBURG, INTO AND ALONG R712 TO HARRISMITH INTO AND ALONG N3 TO DURBAN, INTO OLD DUTCH ROAD, ALICE STREET, LEFT INTO ALBERT STREET, INTO CARTWRIGHT FLATS TAXI RANK.					
DURBAN         TO POINTS WITHIN THE PROVINCE OF KZN ONLY. NO PICKING UP OR SETTING DOWN OF PASSENGERS EN ROUTE.           2.7         21004R21007X10049753 - DURBAN TO HLABISA FROM CRABBE STREET TAXI RANK LEFT INTO OSBORNE STREET, INTO FIRST AVENUE / STAMFORDHILL ROAD INTO ARGYLE ROAD JC PROCEED TO N2 AT BALLITO, INTO AND ALONG N2 TO R618 AT MTUBATUBA, INTO AND ALONG R618 TO TAXI RANK AT HLABISA AND RI FROM HLABISA TAXI RANK INTO AND ALONG R618, INTO AND ALONG N2, JOIN M4 AT BALLITO, PROCEED ALONG M4 TO DURBAN, RIGH ROAD, LEFT INTO UMGENI ROAD, RIGHT INTO LEOPOLD STREET, RIGHT INTO WARWICK AVENUE, RIGHT INTO ALICE STREET, LEFT INTO		FROM FICKSBURG TAXI RANKTO N3 INTO AND ALO M13, JOIN N3 AT PARADISE VALLEY INTO AND ALONG CARTWRIGHT FLATS TAXI RANK.	NG M13 TO PINETOWN INTO A	AND ALONG OLD MAIN ROAD RIGHT INTO CROMPTON STREET TO			
FROM CRABBE STREET TAXI RANK LEFT INTO OSBORNE STREET, INTO FIRST AVENUE / STAMFORDHILL ROAD INTO ARGYLE ROAD JC PROCEED TO N2 AT BALLITO, INTO AND ALONG N2 TO R618 AT MTUBATUBA, INTO AND ALONG R618 TO TAXI RANK AT HLABISA AND RI FROM HLABISA TAXI RANK INTO AND ALONG R618, INTO AND ALONG N2, JOIN M4 AT BALLITO, PROCEED ALONG M4 TO DURBAN, RIGH ROAD, LEFT INTO UMGENI ROAD, RIGHT INTO LEOPOLD STREET, RIGHT INTO WARWICK AVENUE, RIGHT INTO ALICE STREET, LEFT INT	2.6		ONLY. NO PICKING UP OR SE	TTING DOWN OF PASSENGERS EN ROUTE.			
ROAD, LEFT INTO UMGENI ROAD, RIGHT INTO LEOPOLD STREET, RIGHT INTO WARWICK AVENUE, RIGHT INTO ALICE STREET, LEFT INT	2.7	FROM CRABBE STREET TAXI RANK LEFT INTO OSBO					
		FROM HLABISA TAXI RANK INTO AND ALONG R618, IN ROAD, LEFT INTO UMGENI ROAD, RIGHT INTO LEOPO STREET, UMGENI ROAD TO CRABBE STREET TAXI RA	OLD STREET, RIGHT INTO WAR	AT BALLITO, PROCEED ALONG M4 TO DURBAN, RIGHT INTO ARG RWICK AVENUE, RIGHT INTO ALICE STREET, LEFT INTO ALBERT			

		transport	GAZETTE	
22		Department:	LGKZNG10-2023-JUN	
		Transport		
	AUR AUR	Province of KwaZulu-Nata		
12.8		0049739 - DURBAN TO LADYSMITH/ EN		
			STREET INTO FIRST AVENUE, JOIN EPSOME ROAD, UMGENI ROAD INTO LEOPOLD AT COLENSO JOIN N11 INTO LADYSMITH AND TURN AT QUEEN STREET TO LADYSM	
			INTO N11, INTO AND ALONG R103, JOIN N3 AT COLENSO, INTO AND ALONG N3 TO I RT STREET, UMGENI ROAD TO CRABBE STREET TAXI RANK.	DURBAN, INTO
12.9			VED TAXI RANK IN MANDINI DIRECT AND RETURN	
	ALONG N2 UNTI		UMGENI ROAD TURN INTO ARGYLE ROAD AND JOIN M4 PROCEED TO N2 AT BALLI ARNALL TO R102, INTO AND ALONG R102 TO R258 INTO MANDINI, INTO AND ALONG FAXI RANK AND RETURN.	
	RETURN TRIP.			
	ALONG R245, IN	ITO N2, JOIN M4 AT BALLITO, PROCEE	S MAIN ROAD FROM AMATIKULU, INTO R258, INTO AND ALONG R102 VIA DARNALL II ED ALONG M4 TO DURBAN, RIGHT INTO ARGYLE ROAD, LEFT INTO UMGENI ROAD, F RIGHT INTO ALICE STREET, LEFT INTO ALBERT STREET TO CARTWRIGHT FLATS TA	RIGHT INTO
12.10	21004R2100F51	0049737 - DURBAN TO NEWCASTLE		
	ALONG N3 AND		STREET, INTO FIRST AVENUE INTO EPSOME ROAD AND TURN INTO LEOPOLD STRI O AND ALONG R103, INTO AND ALONG N11 TO NEWCASTLE, TURN INTO ALLEN STF /CASTLE TAXI RANK AND RETURN.	
			STREET, INTO KIRKLAND STREET, INTO ALLEN STREET, INTO AND ALONG N11, INI ) DURBAN, INTO OLD DUTCH ROAD, ALICE STREET	TO AND ALONG
12.11			VED TAXI RANK IN STANGER DIRECT AND RE TURN	
			UMGENI ROAD TURN INTO ARGYLE ROAD AND JOIN M4, INTO AND ALONG M4, INT CHIEF ALBERT LUTHULI STREET INTO BALCOMBE ROAD TO KWA DUKUZA/STANGEI	
	RETURN TRIP.			
	INTO R214 VIA U	JMHLALI , INTO AND ALONG M4 TO DU	NTO BALCOMBE ROAD, INTO CHIEF ALBERT LUTHULI STREET, JOIN THE R102 VIA S JRBAN, INTO ARGYLE ROAD, LEFT INTO UMGENI ROAD, RIGHT INTO LEOPOLD STR LEFT INTO ALBERT STREET, INTO CARTWRIGHT FLATS TAXI RANK.	3HAKASKRAAL, EET, RIGHT
12.12		0049749 - DURBAN TO MKUZE ED TAXI RANK IN DURBAN TO APPRO\	VED TAXI RANK IN MKUZE DIRECT AND RETURN.	
			I ROAD TURN INTO ARGYLE ROAD AND JOIN M4 PROCEED TO N2 AT BALLITO, INTO ENUE TO MKUZE TAXI RANK AND RETURN.	) and along
	RETURN			
	RIGHT INTO AR		) MAIN ROAD, INTO AND ALONG N2, JOIN M4 AT BALLITO, PROCEED ALONG M4 TO I D, RIGHT INTO LEOPOLD STREET, RIGHT INTO WARWICK AVENUE, RIGHT INTO ALI TAXI RANK.	
12.13		0049743 - DURBAN TO MELMOTH ED TAXI RANKS IN DURBAN TO APPRO	OVED TAXI RANK IN MELMOTH DIRECT AND RETURN.	
			ORNE, INTO FIRST AVENUE / STAMFORDHILL ROAD INTO ARGYLE ROAD JOIN M4 PF ALONG R66 TO MELMOTH, INTO AND VICTORIA STREET TO MELMOTH TAXI RANK A	
	RETURN			
	DURBAN, RIGHT	INTO ARGYLE ROAD, LEFT INTO UMO	; INTO AND ALONG R66, INTO AND ALONG N2, JOIN M4 AT BALLITO; PROCEED ALOI GENI ROAD, RIGHT INTO LEOPOLD STREET, RIGHT IN TO WARWICK AVENUE, RIGH ROAD TO CRABBE STREET TAXI RANK.	NG M4 TO IT INTO ALICE
12.14	21004R22071P1	0049740 - DURBAN TO GINGINDLOVU		
	FROM APPROVI	ED TAXI RANK IN DURBAN TO APPROV	VED TAXI RANK IN GINGINDLOVU DIRECT AND RETURN	
	ROAD JOIN M4 I	PROCEED TO N2 AT BALLITO, PROCE	(I RANK, INTO OSBORNE STREET, INTO FIRST AVENUE / STAMFORDHILL ROAD INT( ED ALONG THE N2 TO R258, INTO AND ALONG R258, INTO AND ALONG ROAD R102 REET TO GINGINDLOVU TAXI RANK AND RETURN.	
	BALLITO, PROC	EED ALONG M4 TO DURBAN, RIGHT IN	NK INTO MAIN STREET, INTO AND ALONG R102, INTO AND ALONG R258, INTO N2, JC NTO ARGYLE ROAD, LEFT INTO UMGENI ROAD, RIGHT INTO LEOPOLD STREET, RIG T INTO ALBERT STREET, INTO UMGENI ROAD TO CRABBE STREET TAXI RANK.	DIN M4 AT HT INTO

		transport	GAZETTE
22		Department:	
		Transport	REGION: ALL
	AND	Province of KwaZulu-Natal	REGION: ALL
12.15			KI RANK IN MTUBATUBA DIRECT AND RETURN
	PROCEED TO N	2 AT BALLITO, INTO AND ALONG N2 TO BHOB	DRNE STREET INTO FIRST AVENUE / STAMFORDHILL ROAD INTO ARGYLE ROAD JOIN M4 OZA ROAD (MTUBATUBA) INTO AND ALONG BHOBOZA ROAD, INTO AND ALONG D AND ALONG NYATHI ROAD TO MTUBATUBA TAXI RANK AND RETURN.
	RETURN TRIP.		
	INTO AND ALON INTO UMGENI R	IG BHOBOZA ROAD, INTO AND ALONG N2, JO	ATHI ROAD, INTO AND ALONG JOHN ROSS ROAD, INTO AND ALONG RIVERVIEW ROAD, N M4 AT BALLITO, PROCEED ALONG M4 TO DURBAN, RIGHT INTO ARGYLE ROAD, LEFT NTO WARWICK AVENUE, RIGHT INTO ALICE STREET, LEFT INTO ALBERT STREET,
12.16		049752 - DURBAN TO NONGOMA ED TAXI RANK IN DURBAN TO APPROVED TAX	KI RANK IN NONGOMA .
	FORWARD TRIP	<u>'</u>	
	M4 PROCEED TO		IRNE STREET, INTO FIRST AVENUE / STAMFORDHILL ROAD INTO ARGYLE ROAD AND JOIN 6, INTO AND ALONG R66 BY PASSING ESHOWE, INTO AND ALONG R34, TURN TO R66 TO ND RETURN.
	RETURN TRIP.		
	AND ALONG N2, STREET, RIGHT	JOIN M4 AT BALLITO, PROCEED ALONG M4 1 INTO WARWICK AVENUE, RIGHT INTO ALICE	SSING ULUNDI, INTO AND ALONG R34, INTO AND ALONG R66 BY PASSING ESHOWE, INTO O DURBAN, RIGHT INTO ARGYLE ROAD, LEFT INTO UMGENI ROAD, RIGHT INTO LEOPOLD STREET, LEFT INTO ALBERT STREET, UMGENI ROAD, TO CRABBE STREET TAXI RANK.
12.17		0049733 - DURBAN TO DUNDEE	
	N3 AND PROCE		, INTO FIRST AVENUE JOIN EPSOME ROAD, UMGENI ROAD INTO LEOPOLD STREET JOIN R103, JOIN N11 PROCEED TO R692 TO DUNDEE INTO AND ALONG R68, INTO DUNDEE RETURN.
			NTO AND ALONG R692, INTO AND ALONG N11, INTO AND ALONG R103, JOIN N3 AT DAD, ALICE STREET, LEFT INTO ALBERT STREET, UMGENI ROAD TO CRABBE STREET
12.18		0049745 - DURBAN TO BABANANGO ED TAXI RANK IN DURBAN TO APPROVED TAX	KI RANK IN BABANANGO DIRECT AND RETURN.
			FURN INTO ARGYLE ROAD AND JOIN M4 PROCEED TO N2 AT BALLITO, INTO AND ALONG G R68 TO TAXI RANK AT BABANANGO AND RETURN.
	RETURN TRIP		
	INTO ARGYLE R		AND ALONG R66, INTO N2, JOIN M4 AT BALLITO; PROCEED ALONG M4 TO DURBAN, RIGHT LEOPOLD STREET, RIGHT INTO WARWICK AVENUE, RIGHT INTO ALICE STREET, LEFT
12.19		0049756 - DURBAN TO VRYHEID ED TAXI RANK IN DURBAN TO APPROVED TA)	(I RANK IN VRYHEID DIRECT AND RETURN
	BALLITO INTO A		RNE STREET, INTO FIRST AVENUE, STAMFORDHILL ROAD JOIN M4 PROCEED TO N2 AT O AND ALONG R34 VIA MELMOTH AND CONTINUE TO VRYHEID EAST ON R34 JOIN EID TAXI RANK AND RETURN.
	RETURN TRIP.		
	ALONG R66 VIA UMGENI ROAD,	GINGINDLOVU, INTO AND ALONG N2, JOIN M	NTO STRETCH STREET, INTO R34 WEST, INTO AND ALONG R34 VIA MELMOTH, INTO AND 4 AT BALLITO, PROCEED ALONG M4 TO DURBAN, RIGHT INTO ARGYLE ROAD, LEFT INTO NARWICK AVENUE, RIGHT INTO ALICE STREET, LEFT INTO ALBERT STREET, UMGENI
		RIP IS THE FORWARD TRIP IN REVERSE SAVE	AND EXCEPT WHERE ONE WAY STREETS IN CITY AREAS DO NOT ALLOW THIS TO THAT OF THE FORWARD TRIP AND AS PRESCRIBED BY THE RELEVANT LOCAL
12.20	21004R2207TM1	0049736 - DURBAN TO HLUHLUWE	
	N2 AT BALLITO,		, INTO FIRST AVENUE / STAMFORDHILL ROAD INTO ARGYLE ROAD JOIN M4 PROCEED TO NTO MAIN ROAD HLULUWE, INTO HLULUWE TAXI RANK AND RETURN.
	RIGHT INTO ARC		ONG R22, INTO AND ALONG N2, JOIN M4 AT BALLITO; PROCEED ALONG M4 TO DURBAN, T INTO LEOPOLD STREET, RIGHT INTO WARWICK AVENUE, RIGHT INTO ALICE STREET, E STREET TAXI RANK
12.21	21004R2207W31	0049734 - DURBAN TO RICHARDS BAY	
	N2 AT BALLITO,		, INTO FIRST AVENUE / STAMFORDHILL ROAD INTO ARGYLE ROAD JOIN M4 PROCEED TO NG R34 (JOHN ROSS HIGHWAY), INTO AND ALONG BULLION ROAD, INTO KRUGER RAND
	ALONG N2, JOIN	M4 AT BALLITO, PROCEED ALONG M4 TO DU	), INTO AND ALONG BULLION ROAD, ALONG R34 (JOHN ROSS HIGHWAY), INTO AND JRBAN, RIGHT INTO ARGYLE ROAD, LEFT INTO UMGENI ROAD, RIGHT INTO LEOPOLD STREET, LEFT INTO ALBERT STREET, INTO UMGENI ROAD INTO CRABBE STREET TAXI

		transport	GAZET	rc
2		Department:		
		Transport		3-JUN
	And And And	Province of KwaZulu-Nata	REGION: ALL	
12.22		0049741 - DURBAN TO EMPANGENI ED TAXI RANK IN DURBAN TO APPROV	ED TAXI RANKS IN EMPANGENI DIRECT AND RETURN.	
	N2 AT BALLITO,		TREET, INTO FIRST AVENUE / STAMFORDHILL ROAD INTO ARGYLE ROA D ALONG R66 BY PASSING GINGINDLOVU, INTO ALONG R102 TO EMPAN (I RANK AND RETURN.	
	RETURN			
	AND ALONG N2	, JOIN M4 AT BALLITO, PROCEED ALON	DHN ROSS HIGHWAY, RIGHT INTO R102, INTO AND ALONG R66 BY PASSI IG M4 TO DURBAN, RIGHT INTO ARGYLE ROAD, LEFT INTO UMGENI ROAI ALICE STREET, LEFT INTO ALBERT STREET, INTO UMGENI ROAD TO CR	D, RIGHT INTO LEOPOLD
	N2 AT BALLITO,		TREET, INTO FIRST AVENUE / STAMFORDHILL ROAD INTO ARGYLE ROA D ALONG R66 BY PASSING GINGINDLOVU INTO AND ALONG R102, INTO / AIL AND RETURN.	
	RETURN			
	N2, JOIN M4 AT INTO WARWICK	BALLITO, PROCEED ALONG M4 TO DUI AVENUE, RIGHT INTO ALICE STREET,	ANNER ROAD, INTO AND ALONG R102, INTO AND ALONG R66 BY PASSIN RBAN, RIGHT INTO ARGYLE ROAD, INTO UMGENI ROAD, RIGHT INTO LEC LEFT INTO ALBERT STREET, INTO UMGENI ROAD TO CRABBE STREET T	POLD STREET, RIGHT
12.23		10049760 - DURBAN TO WELKOM.		
	HARRISMITH, IN	TO AND ALONG N5 VIA BETHLEHEM, S	AND ALONG UMGENI ROAD, RIGHT INTO AND ALONG LEOPOLD STREET SENEKAL, INTO AND ALONG R70 VIA VENTERSBERG, INTO AND ALONG R SI ROAD TO TAXI RANK IN WELKOM AND RETURN.	
	RETURN TRIP.			
	AND ALONG R7	0 VIA VENTERSBERG, INTO AND ALON	A / MOTHUSI ROAD, INTO AND ALONG POWER ROAD, INTO AND ALONG F G N5 VIA SENEKAL AND BETHLEHEM, INTO HARRISMITH, INTO AND ALON I STREET, INTO CARTWRIGHT FLATS TAXI RANK.	
	ALTERNATIVEL	Y: VIA PINETOWN ON RETURN TRIPS T	O DURBAN (DROP PASSENGERS ONLY).	
			ETOWN INTO AND ALONG OLD MAIN ROAD RIGHT INTO CROMPTON STR NTO OLD DUTCH ROAD, ALICE STREET TO CARTWRIGHT FLATS TAXI RA	
	NO PASSENGER NB: RETURN JO	RS TO BE PICKED UP IN PINETOWN. DURNEY		
			E SAVE AND EXCEPT WHERE ONE WAY STREETS IN CITY AREAS DO NO E TO THAT OF THE FORWARD TRIP AND AS PRESCRIBED BY THE RELEV	
12.24			ED TAXI RANK IN QWAQWA DIRECT AND RETURN	
			AND ALONG UMGENI ROAD, INTO AND ALONG LEOPOLD STREET, INTO A ND ALONG R57 TO PHUTHADITJABA INTO AND ALONG MAMPOI STREET	
		YINTO AND ALONG N3 TO R74, INTO T TO QWAQWA TAXI RANK AND RETUR	AND ALONG R74, TO R712, INTO AND ALONG R712, INTO AND ALONG R5 RN.	7 TO PHUTHADITJABA,
	RETURN TRIP.			
	ALONG N3 TO D	OURBAN, INTO OLD DUTCH ROAD, ALIC	S MAMPOI STREET, INTO AND ALONG R57, INTO AND ALONG R712 TO HA E STREET, LEFT INTO ALBERT STREET, INTO CARTWRIGHT FLATS TAXI	
			O DURBAN (DROP PASSENGERS ONLY).	
	M13, JOIN N3 AT CARTWRIGHT F		3 M13 TO PINETOWN INTO AND ALONG OLD MAIN ROAD RIGHT INTO CR( N3 TO DURBAN INTO OLD DUTCH ROAD, ALICE STREET LEFT INTO ALBE	
12.25	2206LS2206YW1	10049731 - DURBAN TO MAHLABATHINI	TREET, INTO FIRST AVENUE / STAMFORDHILL ROAD INTO ARGYLE ROA	
	PROCEED TO N	2 AT BALLITO, INTO AND ALONG N2 TO	PREET, INTO FIRST AVENUE / STAMFORDHILL ROAD INTO ARGYLE ROAD 9 R66, INTO AND ALONG R66 BY PASSING ESHOWE, INTO AND ALONG R3 REET TO ULUNDI TAXI RANK AND RETURN.	
	ESHOWE, INTO INTO LEOPOLD STREET TAXI R	AND ALONG N2, JOIN M4 AT BALLITO, I STREET, RIGHT INTO WARWICK AVEN ANK.	REET, INTO AND ALONG R66, INTO AND ALONG R34, INTO AND ALONG F PROCED ALONG M4 TO DURBAN, RIGHT INTO ARGYLE ROAD, LEFT INT UE, RIGHT INTO ALICE STREET, LEFT INTO ALBERT STREET, INTO UMGE	O UMGENI ROAD, RIGHT
12.26		0053699 - DURBAN TO GINGINDLOVU		
			ED TAXI RANK IN GINGINDLOVU DIRECT AND RETURN.	
	PROCEED TO N	2 AT BALLITO, PROCEED ALONG THE N	30RNE STREET, INTO FIRST AVENUE/STAMFORDHILL ROAD INTO ARGYL 12 TO R258, INTO AND ALONG R258, INTO AND ALONG ROAD R102 TO MA INGINDLOVU TAXI RANK AND RETURN.	
	RETURN TRIP.			
	DURBAN, RIGHT		TREET, INTO AND ALONG R258, INTO N2, JOIN M4 AT BALLITO; PROCEED ENI ROAD, RIGHT INTO LEOPOLD STREET, RIGHT INTO WARWICK AVEN OAD TO CRABBE STREET TAXI RANK.	

		transport		GAZETTE
		Department:		LGKZNG10-2023-JUN
		Transport		
	ADDIALON SALIS	Province of KwaZulu-Natal		REGION: ALL
12.27		0049748 - DURBAN TO ESHOWE ED TAXI RANK IN DURBAN TO APPROVEI	) TAXI RANK IN ESHOWE DIRECT AND RETURI	ν.
	PROCEED TO N		IE STREET INTO FIRST AVENUE / STAMFORDH R66, INTO AND ALONG R66, TO ESHOWE, INTO	
	RETURN			
	BALLITO, PROCI	EED ALONG M4 TO DURBAN, RIGHT INTO	AND ALONG JOHN ROSS HIGHWAY, INTO ANI DARGYLE ROAD, LEFT INTO UMGENI ROAD, R ITO ALBERT STREET, UMGENI ROAD TO CRAB	
12.28	KZPRERC27280	38 - DURBAN TO STANDERTON.		
	STREET), INTO I INTO LYELL STR MBEKI DRIVE, IN	N3, PASS MOOI RIVER OFF RAMP AND T REET, LYELL STREET BECOMES N11, PA		
	RETURN ROUTE	-		
	TAMBO STREET MENTIONED BE	, LEFT TO N11 OFF RAMP AND TURN LEI	TO MONANI MASIYELA STREET, LEFT TO VRY FT TO R103, PASS ROOSBOM AND COLENSO O D, INTO JOHANNES NKOSI (ALICE STREET), LE	OFF RAMP AND LEFT TO N3, PASS ALL PLACES
12.29	KZPRERC27282	83 - DURBAN TO WITBANK.		
	STREET), INTO I INTO LYELL STR	N3, PASS MOOI RIVER OFF RAMP AND T REET, LYELL STREET BECOMING N11, PA	JRN RIGHT TO R103, PASS COLENSO, PASS R SS LADYSMITH, PASS NEWCASTLE, PASS CH	IES INGUCE, RIGHT DAVID WEBSTER (LEOPOLD OOSBOM OFF RAMP AND TURN RIGHT TO N11, ARLESTOWN, PASS VOLKSRUST, PASS TO BEAUTY AVENUE, TO DUVAN TAXI RANK IN
	RETURN ROUTE	Ξ.		
	AND LEFT TO R	103, PASS ROOSBOM AND COLENSO OF	ŚTREET, LEFT TO R544, RIGHT TO M35, LEFT F RAMP AND LEFT TO N3, LEFT TO OLD DUTCI MNGENI ROAD, LEFT TO CRABBE STREET TAX	H ROAD, INTO JOHANNES NKOSI (ALICE
12.30	KZPRERC27285	77 - DURBAN TO VEREENIGING		
	STREET), INTO I	N3, PASS PIETERMARITZBURG, PASS MO	NUE, BECOMES EPSOM ROAD, WHICH BECOM DOI RIVER, PASS HARRISMITH, PASS WARDEN TO VEREENIGING TAXI RANK (RS022) AND RE	
	RETURN ROUTE			
		EFT TO OLD DUTCH ROAD, INTO JOHANI		ABOVE MENTIONED PLACES THAT ARE ON THE (ALBERT STREET), INTO UMGENI ROAD, LEFT TO

		transport Department: Transport Province of KwaZulu-Natal		GAZETTE LGKZNG10-2023-JUN REGION: ALL	
1)	Application Nun	nber: APP0156966	2)	Gazette Number: LGKZNG10-2023-JUN	
3)	Applicant: M KH ID NO. 59011057 Association: DU		4)	Applicant Address: 32 UMNGENI ROAD UMNGENI CENTRE KWA-ZULU NATAL 4001	
5)	Existing Licence ID NO. NOT APF	Beneficial Holder: NOT APPLICABLE	6)	Existing Licence Holder Address: NOT APPLICABLE	
7) 9) 11)	Type of applicat Vehicle Type: M Region: DURBA		8) 10)	<b>Operating Licence Number:</b> NOTAVAILABLE 1 X 15 (SEATED) + 0 (STANDING)	
12.1	21004R11008Z10	049758 - DURBAN TO JOHANNESBURG			
	FROM APPROVED TAXI RANK IN DURBAN TO WANDERERS STREET, JOHANNESBURG TO PARK CITY TAXI RANK NO. 2 DIRECT AND RETURN. ROUTE: FROM CRABBE STREET / OSBORNE STREET TAXI RANK INTO FIRST AVENUE, EPSOME ROAD, UMGENI ROAD, LEOPOLD STREET, INTO AND ALONG N3 BY PASSING PIETERMARTIZBURG, HARRISMITH TO M2 WEST JOHANNESBURG, INTO AND ALONG HARROW ROAD, ANDERSON STREET, TROY STREET, PLAIN STREET, WANDERERS STREET, TO WANDERERS STREET TAXI RANK JOHANNESBURG AND RETURN. RETURN TRIP. ROUTE: FROM WANDERERS STREET TAXI RANK INTO PLAIN STREET. TROY STREET, ANDERSON STREET, INTO AND ALONG HARROW ROAD, INTO				
	ROUTE: FROM WANDERERS STREET TAXI RANK INTO PLAIN STREET, TROY STREET, ANDERSON STREET, INTO AND ALONG HARROW ROAD, INTO AND ALONG M2 EAST, INTO AND ALONG N3 PASSING HARRISMITH, AND PIETERMARITZBURG TO DURBAN, INTO OLD DUTCH ROAD, ALICE STREET LEFT INTO ALBERT STREET, UMGENI ROAD INTO CRABBE STREET / OSBORNE STREET TAXI RANK.				
12.2	21004R21004R00049732 - DURBAN TO KRANSKOP FROM CARTWRIGHT FLATS TAXI RANK, INTO UMGENI ROAD TURN INTO ARGYLE ROAD AND JOIN M4 PROCEED TO N2 AT BALLITO, PROCEED ALONG N2 INTO AND ALONG R74 BY PASSING STANGER TO KRANSKOP, RIGHT INTO MAIN ROAD KRANSKOP TO KRANSKOP TAXI RANK AND RETURN.				
	FROM KRANSKOP TAXI RANK, INTO MAIN ROAD, INTO AND ALONG R74 BY PASSING STANGER, INTO AND ALONG N2, JOIN M4 AT BALLITO, PROCEED ALONG M4 TO DURBAN, RIGHT INTO ARGYLE ROAD, LEFT INTO UMGENI ROAD, RIGHT INTO LEOPOLD STREET, RIGHT INTO WARWICK AVENUE, RIGHT INTO ALICE STREET, LEFT INTO ALBERT STREET TO CARTWRIGHT FLATS TAXI RANK.				
12.3	FROM APPROVE	1004R21004R00049746 - DURBAN TO MANGUZA ROM APPROVED TAXI RANKS IN DURBAN TO APPROVED TAXI RANKS IN MANGUZA DIRECT AND RETURN. ROM CARTWRIGHT FLATS TAXI RANK INTO UMGENI ROAD TURN INTO ARGYLE ROAD AND JOIN M4 PROCEED TO N2 AT BALLITO, INTO AND ALONG			
	N2, INTO AND A			JAD AND JOIN M4 PROCEED TO N2 AT BALLITO, INTO AND ALONG DNG R22 TO KWANGWANASE, INTO MAIN ROAD KWANGWANASE	
	BALLITO, PROCI	EED ALONG M4 TO DURBAN, RIGHT INTO ARGYLE ST	REET, LEFT IN	ND ALONG R38 PASSING JOZINI, INTO AND ALONG N2, JOIN M4 AT TO UMGENI ROAD, RIGHT INTO LEOPOLD STREET, RIGHT INTO	
12.4	21004R21004R0	IUE, RIGHT INTO ALICE STREET, LEFT INTO ALBERT S 2049751 - DURBAN TO PONGOLA I RANKS IN DURBAN TO APPROVED TAXI RANKS IN P			
	FROM CARTWR			OIN M4 PROCEED TO N2 AT BALLITO, INTO AND ALONG N2 TO	
	RETURN				
	UMGENI ROAD,			ALONG M4 TO DURBAN, RIGHT INTO ARGYLE ROAD, LEFT INTO 3HT INTO ALICE STREET LEFT INTO ALBERT STREET, INTO	
12.5		0049757 - DURBAN TO FICKSBURG ED TAXI RANK IN DURBAN TO APPROVED TAXI RANK	IN FICKSBURG	DIRECT AND RETURN	
	HARRISMITH IN		URIESBERG, IN	GHT INTO AND ALONG LEOPOLD STREET INTO AND ALONG N3 TO ITO AND ALONG R26 TO FICKSBURG, INTO MC CABE STREET, INTO	
	RETURN TRIP.				
	FICKSBURG, INT			CABE STREET INTO AND ALONG R26, INTO AND ALONG R711 VIA 3AN, INTO OLD DUTCH ROAD, ALICE STREET, LEFT INTO ALBERT	
	FROM FICKSBUI M13, JOIN N3 AT CARTWRIGHT F		ETOWN INTO A	ERS ONLY): ND ALONG OLD MAIN ROAD RIGHT INTO CROMPTON STREET TO JTCH ROAD, ALICE STREET LEFT INTO ALBERT STREET TO	
12.6		0049761 - CHARTER SERVICE: INTS WITHIN THE PROVINCE OF KZN ONLY. NO PICK	ING UP OR SET	ITING DOWN OF PASSENGERS EN ROUTE.	
12.7	21004R21007X10 FROM CRABBE	)049753 - DURBAN TO HLABISA STREET TAXI RANK LEFT INTO OSBORNE STREET, IN	ITO FIRST AVE	NUE / STAMFORDHILL ROAD INTO ARGYLE ROAD JOIN M4 AND ALONG R618 TO TAXI RANK AT HLABISA AND RETURN.	
	ROAD, LEFT INT	TAXI RANK INTO AND ALONG R618, INTO AND ALONG O UMGENI ROAD, RIGHT INTO LEOPOLD STREET, RIC VI ROAD TO CRABBE STREET TAXI RANK.	g N2, Join M4 A Ght into war	T BALLITO, PROCEED ALONG M4 TO DURBAN, RIGHT INTO ARGYLE WICK AVENUE, RIGHT INTO ALICE STREET, LEFT INTO ALBERT	

		transport		
		Transport		
	And And	Province of KwaZulu-Nata	I	REGION: ALL
12.8	21004R2100BF1	0049739 - DURBAN TO LADYSMITH/ EM	NAMBITHI	
				DAD, UMGENI ROAD INTO LEOPOLD STREET, JOIN JRN AT QUEEN STREET TO LADYSMITH TAXI RANK
	OLD DUTCH RO	AD, ALICE STREET, LEFT INTO ALBERT	NTO N11, INTO AND ALONG R103, JOIN N3 AT C I STREET, UMGENI ROAD TO CRABBE STREET	COLENSO, INTO AND ALONG N3 TO DURBAN, INTO TAXI RANK.
12.9			ED TAXI RANK IN MANDINI DIRECT AND RETUR	N
	ALONG N2 UNTI		RNALL TO R102, INTO AND ALONG R102 TO R2	JOIN M4 PROCEED TO N2 AT BALLITO, INTO AND 58 INTO MANDINI, INTO AND ALONG MAIN ROAD
	RETURN TRIP.			
	ALONG R245, IN	ITO N2, JOIN M4 AT BALLITO, PROCEED	MAIN ROAD FROM AMATIKULU, INTO R258, INT D ALONG M4 TO DURBAN, RIGHT INTO ARGYLE IGHT INTO ALICE STREET, LEFT INTO ALBERT :	ROAD, LEFT INTO UMGENI ROAD, RIGHT INTO
12.10	21004R2100F51	0049737 - DURBAN TO NEWCASTLE		
	ALONG N3 AND		AND ALONG R103, INTO AND ALONG N11 TO N	DAD AND TURN INTO LEOPOLD STREET, INTO AND NEWCASTLE, TURN INTO ALLEN STREET, INTO
			STREET, INTO KIRKLAND STREET, INTO ALLEN DURBAN, INTO OLD DUTCH ROAD, ALICE STRE	STREET, INTO AND ALONG N11, INTO AND ALONG ET
12.11			ED TAXI RANK IN STANGER DIRECT AND RE TU	URN
	ROUTE: FROM ( UMHLALI, JOIN I AND RETURN.	CARTWRIGHT FLATS TAXI RANK INTO U R102 VIA SHAKASKRAAL TURN INTO CI	JMGENI ROAD TURN INTO ARGYLE ROAD AND HIEF ALBERT LUTHULI STREET INTO BALCOME	JOIN M4, INTO AND ALONG M4, INTO R214 VIA 3E ROAD TO KWA DUKUZA/STANGER TAXI RANK
	RETURN TRIP.			
	INTO R214 VIA U	JMHLALI , INTO AND ALONG M4 TO DUF		THULI STREET, JOIN THE R102 VIA SHAKASKRAAL, II ROAD, RIGHT INTO LEOPOLD STREET, RIGHT IT FLATS TAXI RANK.
12.12		0049749 - DURBAN TO MKUZE ED TAXI RANK IN DURBAN TO APPROV	ED TAXI RANK IN MKUZE DIRECT AND RETURN	۹.
			ROAD TURN INTO ARGYLE ROAD AND JOIN M4 NUE TO MKUZE TAXI RANK AND RETURN.	PROCEED TO N2 AT BALLITO, INTO AND ALONG
	RETURN			
	RIGHT INTO AR			BALLITO, PROCEED ALONG M4 TO DURBAN, WARWICK AVENUE, RIGHT INTO ALICE STREET,
12.13		0049743 - DURBAN TO MELMOTH ED TAXI RANKS IN DURBAN TO APPRO	VED TAXI RANK IN MELMOTH DIRECT AND RET	TURN.
				DAD INTO ARGYLE ROAD JOIN M4 PROCEED TO N2 STREET TO MELMOTH TAXI RANK AND RETURN.
	RETURN			
	DURBAN, RIGHT			OIN M4 AT BALLITO; PROCEED ALONG M4 TO GHT IN TO WARWICK AVENUE, RIGHT INTO ALICE
12.14		0049740 - DURBAN TO GINGINDLOVU		
			ED TAXI RANK IN GINGINDLOVU DIRECT AND F	
	ROAD JOIN M4 I	PROCEED TO N2 AT BALLITO, PROCEE	RANK, INTO OSBORNE STREET, INTO FIRST A' D ALONG THE N2 TO R258, INTO AND ALONG F EET TO GINGINDLOVU TAXI RANK AND RETURI	R258, INTO AND ALONG ROAD R102 TO MAIN
	BALLITO, PROC	EED ALONG M4 TO DURBAN, RIGHT IN	K INTO MAIN STREET, INTO AND ALONG R102, TO ARGYLE ROAD, LEFT INTO UMGENI ROAD, INTO ALBERT STREET, INTO UMGENI ROAD TO	RIGHT INTO LEOPOLD STREET, RIGHT INTO

		transport		GAZETTE	
22		Department:		LGKZNG10-2023-JUN	
		Transport			
10	And and a super-	Province of KwaZulu-Natal		REGION: ALL	
12.15		0049747 - DURBAN TO MTUBATUBA ED TAXI RANK IN DURBAN TO APPROVED TAX P.	I RANK IN MTUBATUBA DIRECT AND RETU	JRN	
	ROUTE: FROM CRABBE STREET TAXI RANK, LEFT INTO OSBORNE STREET INTO FIRST AVENUE / STAMFORDHILL ROAD INTO ARGYLE ROAD JOIN M4 PROCEED TO N2 AT BALLITO, INTO AND ALONG N2 TO BHOBOZA ROAD (MTUBATUBA) INTO AND ALONG BHOBOZA ROAD, INTO AND ALONG RIVERVIEW ROAD, INTO AND ALONG JOHN ROSS ROAD, INTO AND ALONG NYATHI ROAD TO MTUBATUBA TAXI RANK AND RETURN.				
	RETURN TRIP.				
	ROUTE: FROM MTUBATUBA TAXI RANK, INTO AND ALONG NYATHI ROAD, INTO AND ALONG JOHN ROSS ROAD, INTO AND ALONG RIVERVIEW ROAD, INTO AND ALONG BHOBOZA ROAD, INTO AND ALONG N2, JOIN M4 AT BALLITO, PROCEED ALONG M4 TO DURBAN, RIGHT INTO ARGYLE ROAD, LEFT INTO UMGENI ROAD, RIGHT INTO LEOPOLD STREET, RIGHT INTO WARWICK AVENUE, RIGHT INTO ALICE STREET, LEFT INTO ALBERT STREET, UMGENI ROAD TO CRABBE STREET TAXI RANK				
12.16		0049752 - DURBAN TO NONGOMA ED TAXI RANK IN DURBAN TO APPROVED TAX	I RANK IN NONGOMA		
	FORWARD TRIP				
				FORDHILL ROAD INTO ARGYLE ROAD AND JOIN	
	M4 PROCEED TO NONGOMA BY F		6, INTO AND ALONG R66 BY PASSING ESH	OWE, INTO AND ALONG R34, TURN TO R66 TO	
	RETURN TRIP.				
	AND ALONG N2, STREET, RIGHT	2, JOIN M4 AT BALLITO, PROCEED ALONG M4 TO TINTO WARWICK AVENUE, RIGHT INTO ALICE S	O DURBAN, RIGHT INTO ARGYLE ROAD, LI	O AND ALONG R66 BY PASSING ESHOWE, INTO EFT INTO UMGENI ROAD, RIGHT INTO LEOPOLD GENI ROAD, TO CRABBE STREET TAXI RANK.	
12.17	21004R2207BP1	10049733 - DURBAN TO DUNDEE			
	N3 AND PROCE	STREET TAXI RANK, INTO OSBORNE STREET, ED ALONG N3 TO R103 AT COLENSO, ALONG F VICTORIA STREET TAXI RANK IN DUNDEE AND	R103, JOIN N11 PROCEED TO R692 TO DU	), UMGENI ROAD INTO LEOPOLD STREET JOIN INDEE INTO AND ALONG R68, INTO DUNDEE	
		A STREET TAXI RANK INTO AND ALONG R68, IN D AND ALONG N3 TO DURBAN, OLD DUTCH RO			
12.18		0049745 - DURBAN TO BABANANGO ED TAXI RANK IN DURBAN TO APPROVED TAX	I RANK IN BABANANGO DIRECT AND RETU	JRN.	
		RIGHT FLATS TAXI RANK INTO UMGENI ROAD T , INTO AND ALONG R66, LEFT INTO AND ALONG			
	RETURN TRIP				
	INTO ARGYLE R	NGO TAXI RANK INTO AND ALONG R68, INTO A ROAD, LEFT INTO UMGENI ROAD, RIGHT INTO I STREET, TO CARTWRIGHT FLATS TAXI RANK.		LITO; PROCEED ALONG M4 TO DURBAN, RIGHT AVENUE, RIGHT INTO ALICE STREET, LEFT	
12.19		0049756 - DURBAN TO VRYHEID ED TAXI RANK IN DURBAN TO APPROVED TAX 9.	I RANK IN VRYHEID DIRECT AND RETURN		
	BALLITO INTO A	CRABBE STREET TAXI RANK LEFT INTO OSBO AND ALONG N2, TO R66 VIA GINGINDLOVU INT( EET AND TURN AT BOCRET STREET TO VRYHE	O AND ALONG R34 VIA MELMOTH AND CO		
	RETURN TRIP.				
	ALONG R66 VIA UMGENI ROAD,		AT BALLITO, PROCEED ALONG M4 TO DU	NTO AND ALONG R34 VIA MELMOTH, INTO AND IRBAN, RIGHT INTO ARGYLE ROAD, LEFT INTO REET, LEFT INTO ALBERT STREET, UMGENI	
	NB: RETURN JO THE RETURN TH WHEREUPON TH AUTHORITY.	DURNEY RIP IS THE FORWARD TRIP IN REVERSE SAVE 'HE ROUTE SHALL BE AS CLOSE AS POSSIBLE	AND EXCEPT WHERE ONE WAY STREETS TO THAT OF THE FORWARD TRIP AND AS	S IN CITY AREAS DO NOT ALLOW THIS S PRESCRIBED BY THE RELEVANT LOCAL	
12.20	21004R2207TM1	10049736 - DURBAN TO HLUHLUWE			
	N2 AT BALLITO,	STREET TAXI RANK, INTO OSBORNE STREET, INTO AND ALONG N2 TO R22 AT HLUHLUWE II		OAD INTO ARGYLE ROAD JOIN M4 PROCEED TO /E TAXI RANK AND RETURN.	
	RIGHT INTO ARC	E TAXI RANK, INTO MAIN ROAD, INTO AND ALC GYLE ROAD, LEFT INTO UMGENI ROAD, RIGHT ERT STREET, INTO UMGENI ROAD TO CRABBE	INTO LEOPOLD STREET, RIGHT INTO WA		
12.21	21004R2207W31	10049734 - DURBAN TO RICHARDS BAY			
	N2 AT BALLITO,	STREET TAXI RANK, INTO OSBORNE STREET, , INTO AND ALONG N2 TO R34, INTO AND ALON ARDSBAY TAXI RANK AND RETURN.		DAD INTO ARGYLE ROAD JOIN M4 PROCEED TO ALONG BULLION ROAD, INTO KRUGER RAND	
	ALONG N2, JOIN	DSBAY TAXI RANK, INTO KRUGER RAND ROAD, N M4 AT BALLITO, PROCEED ALONG M4 TO DU I INTO WARWICK AVENUE, RIGHT INTO ALICE S	RBAN, RIGHT INTO ARGYLE ROAD, LEFT I	NTO UMGENI ROAD, RIGHT INTO LEOPOLD	

		transport	GAZETTE
4		Department:	LGKZNG10-2023-JUN
4	Romanie Roma	Transport <b>Province of KwaZulu-Natal</b>	REGION: ALL
12.22		0049741 - DURBAN TO EMPANGENI ED TAXI RANK IN DURBAN TO APPROVED TAX	XI RANKS IN EMPANGENI DIRECT AND RETURN.
	N2 AT BALLITO,	STREET TAXI RANK, INTO OSBORNE STREET INTO AND ALONG N2 TO R66, INTO AND ALO OSS HIGHWAY TO EMPANGENI "A" TAXI RANI	, INTO FIRST AVENUE / STAMFORDHILL ROAD INTO ARGYLE ROAD JOIN M4 PROCEED TO NG R66 BY PASSING GINGINDLOVU, INTO ALONG R102 TO EMPANGENI, LEFT INTO AND < AND RETURN.
	RETURN		
	FROM EMPANGENI "A" TAXI RANK INTO AND ALONG JOHN ROSS HIGHWAY, RIGHT INTO R102, INTO AND ALONG R66 BY PASSING GINGINDL AND ALONG N2, JOIN M4 AT BALLITO, PROCEED ALONG M4 TO DURBAN, RIGHT INTO ARGYLE ROAD, LEFT INTO UMGENI ROAD, RIGHT INTO STREET, RIGHT INTO WARWICK AVENUE, RIGHT INTO ALICE STREET, LEFT INTO ALBERT STREET, INTO UMGENI ROAD TO CRABBE STREET RANK.		TO DURBAN, RIGHT INTO ARGYLE ROAD, LEFT INTO UMGENI ROAD, RIGHT INTO LEOPOLD
	N2 AT BALLITO,		, INTO FIRST AVENUE / STAMFORDHILL ROAD INTO ARGYLE ROAD JOIN M4 PROCEED TO NG R66 BY PASSING GINGINDLOVU INTO AND ALONG R102, INTO AND ALONG TANNER D RETURN.
	RETURN		
	N2, JOIN M4 AT INTO WARWICK	BALLITO, PROCEED ALONG M4 TO DURBAN, AVENUE, RIGHT INTO ALICE STREET, LEFT I	R ROAD, INTO AND ALONG R102, INTO AND ALONG R66 BY PASSING GINGINDLOVU, INTO RIGHT INTO ARGYLE ROAD, INTO UMGENI ROAD, RIGHT INTO LEOPOLD STREET, RIGHT NTO ALBERT STREET, INTO UMGENI ROAD TO CRABBE STREET TAXI RANK.
12.23	21004R7100MF1	0049760 - DURBAN TO WELKOM.	
	HARRISMITH, IN		ONG UMGENI ROAD, RIGHT INTO AND ALONG LEOPOLD STREET INTO AND ALONG N3 TO AL, INTO AND ALONG R70 VIA VENTERSBERG, INTO AND ALONG R73 VIA VIRGINIA INTO D TO TAXI RANK IN WELKOM AND RETURN.
	RETURN TRIP.		
	AND ALONG R7		THUSI ROAD, INTO AND ALONG POWER ROAD, INTO AND ALONG R73 VIA VIRGINIA, INTO IA SENEKAL AND BETHLEHEM, INTO HARRISMITH, INTO AND ALONG N3 TO DURBAN, INTO ET, INTO CARTWRIGHT FLATS TAXI RANK.
ALTERNATIVELY: VIA PINETOWN ON RETURN TRIPS TO DURBAN (DROP PASSENGERS ONLY).		Y: VIA PINETOWN ON RETURN TRIPS TO DUR	BAN (DROP PASSENGERS ONLY).
			N INTO AND ALONG OLD MAIN ROAD RIGHT INTO CROMPTON STREET TO M13, JOIN N3 AT LD DUTCH ROAD, ALICE STREET TO CARTWRIGHT FLATS TAXI RANK.
	NB: RETURN JO THE RETURN TH	RIP IS THE FORWARD TRIP IN REVERSE SAVE	E AND EXCEPT WHERE ONE WAY STREETS IN CITY AREAS DO NOT ALLOW THIS WHER HAT OF THE FORWARD TRIP AND AS PRESCRIBED BY THE RELEVANT LOCAL AUTHORITY.
12.24		0049759 - DURBAN TO QWA QWA ED TAXI RANK IN DURBAN TO APPROVED TAX	XI RANK IN QWAQWA DIRECT AND RETURN
			ONG UMGENI ROAD, INTO AND ALONG LEOPOLD STREET, INTO AND ALONG N3 TO ONG R57 TO PHUTHADITJABA INTO AND ALONG MAMPOI STREET TO QWAQWA TAXI RANK
	MAMPOI STREE	YINTO AND ALONG N3 TO R74, INTO AND A T TO QWAQWA TAXI RANK AND RETURN.	LONG R74, TO R712, INTO AND ALONG R712, INTO AND ALONG R57 TO PHUTHADITJABA,
	RETURN TRIP.		
	ALONG N3 TO D	DURBAN, INTO OLD DUTCH ROAD, ALICE STRI	20I STREET, INTO AND ALONG R57, INTO AND ALONG R712 TO HARRISMITH, INTO AND EET, LEFT INTO ALBERT STREET, INTO CARTWRIGHT FLATS TAXI RANK.
	ALTERNATIVEL	Y: VIA PINETOWN ON RETURN TRIPS TO DUR	BAN (DROP PASSENGERS ONLY).
	M13, JOIN N3 AT CARTWRIGHT F		TO PINETOWN INTO AND ALONG OLD MAIN ROAD RIGHT INTO CROMPTON STREET TO DURBAN INTO OLD DUTCH ROAD, ALICE STREET LEFT INTO ALBERT STREET TO
12.25	FROM CRABBE PROCEED TO N		, INTO FIRST AVENUE / STAMFORDHILL ROAD INTO ARGYLE ROAD AND JOIN M4 NTO AND ALONG R66 BY PASSING ESHOWE, INTO AND ALONG R34, RIGHT INTO AND O ULUNDI TAXI RANK AND RETURN.
	ESHOWE, INTO	AND ALONG N2, JOIN M4 AT BALLITO, PROCE STREET, RIGHT INTO WARWICK AVENUE, RIG	INTO AND ALONG R66, INTO AND ALONG R34, INTO AND ALONG R66 BY PASSING EED ALONG M4 TO DURBAN, RIGHT INTO ARGYLE ROAD, LEFT INTO UMGENI ROAD, RIGHT GHT INTO ALICE STREET, LEFT INTO ALBERT STREET, INTO UMGENI ROAD TO CRABBE
12.26	2206LS22071P1	0053699 - DURBAN TO GINGINDLOVU	
	FROM APPROVE	ED TAXI RANK IN DURBAN TO APPROVED TA	KI RANK IN GINGINDLOVU DIRECT AND RETURN.
	PROCEED TO N		STREET, INTO FIRST AVENUE/STAMFORDHILL ROAD INTO ARGYLE ROAD JOIN M4 R258, INTO AND ALONG R258, INTO AND ALONG ROAD R102 TO MAIN STREET, DLOVU TAXI RANK AND RETURN.
	RETURN TRIP.		
	DURBAN, RIGHT		, INTO AND ALONG R258, INTO N2, JOIN M4 AT BALLITO; PROCEED ALONG M4 TO )AD, RIGHT INTO LEOPOLD STREET, RIGHT INTO WARWICK AVENUE, RIGHT INTO ALICE O CRABBE STREET TAXI RANK.

		<b>transport</b> Department: Transport Province of KwaZulu-Nata	ıl	GAZETTE LGKZNG10-2023-JUN REGION: ALL
12.27	FROM APPROVE	STREET TAXI RANK, LEFT INTO OSBO	O R66, INTO AND ALONG R66, TO ESHOW	RETURN. IFORDHILL ROAD INTO ARGYLE ROAD JOIN M4 /E, INTO AND ALONG JOHN ROSS HIGHWAY, INTO
	BALLITO, PROCE	EED ALONG M4 TO DURBAN, RIGHT IN		ITO AND ALONG R66, INTO AND ALONG N2, JOIN M4 AT OAD, RIGHT INTO LEOPOLD STREET, RIGHT INTO D CRABBE STREET TAXI RANK.
12.28	FROM OSBORNI STREET), INTO I INTO LYELL STR MBEKI DRIVE, IN	N3, PASS MOOI RIVER OFF RAMP AND REET, LYELL STREET BECOMES N11, F ITO R23 PASS PERDEKOP, R23 BECOI IT INTO BURGER STREET TAXI RANK.	) TURN RIGHT TO R103, PASS COLENSO, I PASS NEWCASTLE, LEFT TO ADELADE TA MES R546, RIGHT TO VRY STREET, RIGHT	BECOMES INGUCE, RIGHT DAVID WEBSTER (LEOPOLD PASS ROOSBOM OFF RAMP AND TURN RIGHT TO N11, MBO STREET, PASS VOLKSRUST, RIGHT TO GOVAN TO BURGER STREET INTO BURGER STREET INTO
	FROM STANDER TAMBO STREET MENTIONED BEI	RTON TAXI RANK IN BURGER STREET, , LEFT TO N11 OFF RAMP AND TURN L	LEFT TO R103, PASS ROOSBOM AND COL DAD, INTO JOHANNES NKOSI (ALICE STRE	TO VRY STREET, LEFT TO R23, RIGHT TO ADELADE ENSO OFF RAMP AND LEFT TO N3, PASS ALL PLACES EET), LEFT TO INGCUCE (ALBERT STREET), INTO
12.29	KZPRERC272828	83 - DURBAN TO WITBANK.		
	STREET), INTO N INTO LYELL STR	N3, PASS MOOI RIVER OFF RAMP AND REET, LYELL STREET BECOMING N11,	TURN RIGHT TO R103, PASS COLENSO, PASS LADYSMITH, PASS NEWCASTLE, PA	BECOMES INGUCE, RIGHT DAVID WEBSTER (LEOPOLD PASS ROOSBOM OFF RAMP AND TURN RIGHT TO N11, ASS CHARLESTOWN, PASS VOLKSRUST, PASS RIGHT TO BEAUTY AVENUE, TO DUVAN TAXI RANK IN
	RETURN ROUTE	E		
	AND LEFT TO R1	103, PASS ROOSBOM AND COLENSO (		5, LEFT TO N17, RIGHT TO M35, INTO N11 OFF RAMP ) DUTCH ROAD, INTO JOHANNES NKOSI (ALICE ) ET TAXI RANK.
12.30	KZPRERC27285	77 - DURBAN TO VEREENIGING		
	STREET), INTO N	N3, PASS PIETERMARITZBURG, PASS		BECOMES INGUCE, RIGHT DAVID WEBSTER (LEOPOLD /ARDEN, LEFT TO R54, LEFT TO R42, RIGHT TO IND RETURN ON THE SAME ROUTE.
	RETURN ROUTE	1		
		EFT TO OLD DUTCH ROAD, INTO JOHA		ASS ALL ABOVE MENTIONED PLACES THAT ARE ON THE NGUCE (ALBERT STREET), INTO UMGENI ROAD, LEFT TO

2	<b>transport</b> Department:         Transport         Province of KwaZulu-Natal		GAZETTE LGKZNG10-2023-JUN REGION: ALL
		-	
1) 3)	Application Number: APP0156968 Applicant: D DUBE ID NO. 8303026245084 Association: DURBAN LONG DISTANCE TAXI ASSOCIATION	2) 4)	Gazette Number: LGKZNG10-2023-JUN Applicant Address: 32 UMNGENI RD 273 UMNGENI CENTRE DURBAN 4001
5)	Existing Licence Holder: NOT APPLICABLE ID NO. NOT APPLICABLE	6)	Existing Licence Holder Address: NOT APPLICABLE
7) 9) 11)	Type of application: NEW OPERATING LICENCE Vehicle Type: MINIBUS Region: DURBAN CENTRAL	8) 10)	<b>Operating Licence Number:</b> NOTAVAILABLE 1 X 15 (SEATED) + 0 (STANDING)
12.1	21004R11008Z10049758 - DURBAN TO JOHANNESBURG FROM APPROVED TAXI RANK IN DURBAN TO WANDERERS STREET, JOH		
	ROUTE: FROM CRABBE STREET / OSBORNE STREET TAXI RANK INTO FI ALONG N3 BY PASSING PIETERMARTIZBURG, HARRISMITH TO M2 WEST TROY STREET, PLAIN STREET, WANDERERS STREET, TO WANDERERS S RETURN TRIP. ROUTE: FROM WANDERERS STREET TAXI RANK INTO PLAIN STREET, TF AND ALONG M2 EAST, INTO AND ALONG N3 PASSING HARRISMITH, AND	IRST AVENU JOHANNES STREET TA ROY STREE	JE, EPSOME ROAD, UMGENI ROAD, LEOPOLD STREET, INTO AND SBURG, INTO AND ALONG HARROW ROAD, ANDERSON STREET, XI RANK JOHANNESBURG AND RETURN. ET, ANDERSON STREET, INTO AND ALONG HARROW ROAD, INTO RITZBURG TO DURBAN, INTO OLD DUTCH ROAD, ALICE STREET,
12.2	LEFT INTO ALBERT STREET, UMGENI ROAD INTO CRABBE STREET / OSE 21004R21004R00049732 - DURBAN TO KRANSKOP FROM CARTWRIGHT FLATS TAXI RANK, INTO UMGENI ROAD TURN INTC N2 INTO AND ALONG R74 BY PASSING STANGER TO KRANSKOP, RIGHT	) ARGYLE R	ROAD AND JOIN M4 PROCEED TO N2 AT BALLITO, PROCEED ALONG
	FROM KRANSKOP TAXI RANK, INTO MAIN ROAD, INTO AND ALONG R74 E ALONG M4 TO DURBAN, RIGHT INTO ARGYLE ROAD, LEFT INTO UMGENI INTO ALICE STREET, LEFT INTO ALBERT STREET TO CARTWRIGHT FLAT	BY PASSING I ROAD, RIG	3 STANGER, INTO AND ALONG N2, JOIN M4 AT BALLITO, PROCEED HT INTO LEOPOLD STREET, RIGHT INTO WARWICK AVENUE, RIGHT
12.3	21004R21004R00049746 - DURBAN TO MANGUZA FROM APPROVED TAXI RANKS IN DURBAN TO APPROVED TAXI RANKS I	IN MANGUZ	A DIRECT AND RETURN.
	FROM CARTWRIGHT FLATS TAXI RANK INTO UMGENI ROAD TURN INTO N2, INTO AND ALONG R38, INTO AND ALONG R38 BY PASSING JOZINI INT TO KWANGWANSE TAXI RANK AND RETURN.		
	RETURN		
	FROM KWANGWANASE TAXI RANK INTO MAIN ROAD, INTO AND ALONG I BALLITO, PROCEED ALONG M4 TO DURBAN, RIGHT INTO ARGYLE STREE WARWICK AVENUE, RIGHT INTO ALICE STREET, LEFT INTO ALBERT STR	ET, LEFT IN	TO UMGENI ROAD, RIGHT INTO LEOPOLD STREET, RIGHT INTO
12.4	21004R21004R00049751 - DURBAN TO PONGOLA APPROVED TAXI RANKS IN DURBAN TO APPROVED TAXI RANKS IN PON	GOLA DIRE	CT AND RETURN.
	FROM CARTWRIGHT FLATS TAXI RANK, INTO UMGENI ROAD, INTO ARGY PONGOLA, TURNING INTO PONGOLA TAXI RANK AND RETURN.	YLE ROAD J	IOIN M4 PROCEED TO N2 AT BALLITO, INTO AND ALONG N2 TO
	RETURN		
	FROM PONGOLA TAXI RANK, INTO AND ALONG N2, JOIN MA AT BALLITO, UMGENI ROAD, RIGHT INTO LEOPOLD STREET, RIGHT INTO WARWICK A CARTWRIGHT FLATS TAXI RANK.		
12.5	21004R21004R00049757 - DURBAN TO FICKSBURG FROM APPROVED TAXI RANK IN DURBAN TO APPROVED TAXI RANK IN F FORWARD TRIP	FICKSBURG	DIRECT AND RETURN
	ROUTE: FROM CARTWRIGHT FLATS TAXI RANK INTO AND ALONG UMGE HARRISMITH INTO AND ALONG R712, INTO AND ALONG R711 VIA FOURI AND ALONG TOORN STREET TO TAXI RANK IN FICKSBURG AND RETURM	ESBERG, IN	
	RETURN TRIP.		
	ROUTE: FROM FICKSBURG TAXI RANK INTO AND ALONG TOORN STREE FICKSBURG, INTO AND ALONG R712 TO HARRISMITH INTO AND ALONG I STREET, INTO CARTWRIGHT FLATS TAXI RANK.		
	ALTERNATIVELY: VIA PINETOWN ON RETURN TRIPS TO DURBAN (DROP FROM FICKSBURG TAXI RANKTO N3 INTO AND ALONG M13 TO PINETC M13, JOIN N3 AT PARADISE VALLEY INTO AND ALONG N3 TO DURBAN, IN CARTWRIGHT FLATS TAXI RANK. NO PASSENGERS TO BE PICKED UP IN PINETOWN.	OWN INTO A	ND ALONG OLD MAIN ROAD RIGHT INTO CROMPTON STREET TO
12.6	21004R21004R00049761 - CHARTER SERVICE: DURBAN TO POINTS WITHIN THE PROVINCE OF KZN ONLY. NO PICKING	UP OR SET	TTING DOWN OF PASSENGERS EN ROUTE.
2.7	21004R21007X10049753 - DURBAN TO HLABISA FROM CRABBE STREET TAXI RANK LEFT INTO OSBORNE STREET, INTO		
	PROCEED TO N2 AT BALLITO, INTO AND ALONG N2 TO R618 AT MTUBAT	UBA, INTO /	AND ALONG R618 TO TAXI RANK AT HLABISA AND RETURN.

		transport		GAZETTE
Q2		Department:		LGKZNG10-2023-JUN
		Transport Province of KwaZulu-Nata	al	REGION: ALL
40.0				
12.8		0049739 - DURBAN TO LADYSMITH/ EI		AD, UMGENI ROAD INTO LEOPOLD STREET, JOIN
				IRN AT QUEEN STREET TO LADYSMITH TAXI RANK
			INTO N11, INTO AND ALONG R103, JOIN N3 AT C RT STREET, UMGENI ROAD TO CRABBE STREET	OLENSO, INTO AND ALONG N3 TO DURBAN, INTO TAXI RANK.
12.9			VED TAXI RANK IN MANDINI DIRECT AND RETUR	2N
	ALONG N2 UNTI		ARNALL TO R102, INTO AND ALONG R102 TO R2	JOIN M4 PROCEED TO N2 AT BALLITO, INTO AND 58 INTO MANDINI, INTO AND ALONG MAIN ROAD
	RETURN TRIP.			
	ALONG R245, IN	ITO N2, JOIN M4 AT BALLITO, PROCEE	S MAIN ROAD FROM AMATIKULU, INTO R258, INT ED ALONG M4 TO DURBAN, RIGHT INTO ARGYLE RIGHT INTO ALICE STREET, LEFT INTO ALBERT \$	ROAD, LEFT INTO UMGENI ROAD, RIGHT INTO
12.10	21004R2100F51	0049737 - DURBAN TO NEWCASTLE		
	ALONG N3 AND		O AND ALONG R103, INTO AND ALONG N11 TO N	AD AND TURN INTO LEOPOLD STREET, INTO AND IEWCASTLE, TURN INTO ALLEN STREET, INTO
			STREET, INTO KIRKLAND STREET, INTO ALLEN DURBAN, INTO OLD DUTCH ROAD, ALICE STRE	STREET, INTO AND ALONG N11, INTO AND ALONG ET
12.11			VED TAXI RANK IN STANGER DIRECT AND RE TU	JRN
	ROUTE: FROM ( UMHLALI, JOIN I AND RETURN.	CARTWRIGHT FLATS TAXI RANK INTO R102 VIA SHAKASKRAAL TURN INTO C	UMGENI ROAD TURN INTO ARGYLE ROAD AND CHIEF ALBERT LUTHULI STREET INTO BALCOMB	JOIN M4, INTO AND ALONG M4, INTO R214 VIA E ROAD TO KWA DUKUZA/STANGER TAXI RANK
	RETURN TRIP.			
	INTO R214 VIA L	JMHLALI , INTO AND ALONG M4 TO DU	NTO BALCOMBE ROAD, INTO CHIEF ALBERT LUT JRBAN, INTO ARGYLE ROAD, LEFT INTO UMGEN LEFT INTO ALBERT STREET, INTO CARTWRIGH	
12.12		0049749 - DURBAN TO MKUZE ED TAXI RANK IN DURBAN TO APPRO'	VED TAXI RANK IN MKUZE DIRECT AND RETURN	I.
			I ROAD TURN INTO ARGYLE ROAD AND JOIN M4 ENUE TO MKUZE TAXI RANK AND RETURN.	PROCEED TO N2 AT BALLITO, INTO AND ALONG
	RETURN			
	RIGHT INTO AR		) MAIN ROAD, INTO AND ALONG N2, JOIN M4 AT I D, RIGHT INTO LEOPOLD STREET, RIGHT INTO V TAXI RANK.	
12.13		0049743 - DURBAN TO MELMOTH ED TAXI RANKS IN DURBAN TO APPRO	OVED TAXI RANK IN MELMOTH DIRECT AND RET	URN.
				AD INTO ARGYLE ROAD JOIN M4 PROCEED TO N2 STREET TO MELMOTH TAXI RANK AND RETURN.
	RETURN			
	DURBAN, RIGHT	FINTO ARGYLE ROAD, LEFT INTO UM	, INTO AND ALONG R66, INTO AND ALONG N2, JC GENI ROAD, RIGHT INTO LEOPOLD STREET, RIG ROAD TO CRABBE STREET TAXI RANK.	DIN M4 AT BALLITO; PROCEED ALONG M4 TO SHT IN TO WARWICK AVENUE, RIGHT INTO ALICE
12.14	21004R22071P1	0049740 - DURBAN TO GINGINDLOVU		
			VED TAXI RANK IN GINGINDLOVU DIRECT AND R	
	ROAD JOIN M4 I	PROCEED TO N2 AT BALLITO, PROCE	KI RANK, INTO OSBORNE STREET, INTO FIRST AV ED ALONG THE N2 TO R258, INTO AND ALONG F REET TO GINGINDLOVU TAXI RANK AND RETURN	R258, INTO AND ALONG ROAD R102 TO MAIN
	BALLITO, PROC	EED ALONG M4 TO DURBAN, RIGHT IN	NK INTO MAIN STREET, INTO AND ALONG R102, NTO ARGYLE ROAD, LEFT INTO UMGENI ROAD, F T INTO ALBERT STREET, INTO UMGENI ROAD TC	RIGHT INTO LEOPOLD STREET, RIGHT INTO

		transport Department: Transport Province of KwaZulu-Natal		GAZETTE LGKZNG10-2023-JUN REGION: ALL
12.15			D TAXI RANK IN MTUBATUBA DIRECT AND RETU	JRN
	PROCEED TO N	2 AT BALLITO, INTO AND ALONG N2 TO I	OSBORNE STREET INTO FIRST AVENUE / STAM BHOBOZA ROAD (MTUBATUBA) INTO AND ALON ), INTO AND ALONG NYATHI ROAD TO MTUBATL	G BHOBOZA ROAD, INTO AND ALONG
	RETURN TRIP.			
	INTO AND ALON INTO UMGENI R	IG BHOBOZA ROAD, INTO AND ALONG N	NG NYATHI ROAD, INTO AND ALONG JOHN ROS 12, JOIN M4 AT BALLITO, PROCEED ALONG M4 TI GHT INTO WARWICK AVENUE, RIGHT INTO ALIC	O DURBAN, RIGHT INTO ARGYLE ROAD, LEFT
12.16		049752 - DURBAN TO NONGOMA ED TAXI RANK IN DURBAN TO APPROVE	D TAXI RANK IN NONGOMA .	
	FORWARD TRIP	<u>.</u>		
	M4 PROCEED TO		TO R66, INTO AND ALONG R66 BY PASSING ESH	IFORDHILL ROAD INTO ARGYLE ROAD AND JOIN HOWE, INTO AND ALONG R34, TURN TO R66 TO
	RETURN TRIP.			
	AND ALONG N2, STREET, RIGHT	JOIN M4 AT BALLITO, PROCEED ALONG INTO WARWICK AVENUE, RIGHT INTO A		O AND ALONG R66 BY PASSING ESHOWE, INTO EFT INTO UMGENI ROAD, RIGHT INTO LEOPOLD GENI ROAD, TO CRABBE STREET TAXI RANK.
12.17		0049733 - DURBAN TO DUNDEE		
	N3 AND PROCE		REET, INTO FIRST AVENUE JOIN EPSOME ROAD ONG R103, JOIN N11 PROCEED TO R692 TO DU E AND RETURN.	
			R68, INTO AND ALONG R692, INTO AND ALONG I CH ROAD, ALICE STREET, LEFT INTO ALBERT S	
12.18		0049745 - DURBAN TO BABANANGO ED TAXI RANK IN DURBAN TO APPROVE	D TAXI RANK IN BABANANGO DIRECT AND RET	URN.
			OAD TURN INTO ARGYLE ROAD AND JOIN M4 PI ALONG R68 TO TAXI RANK AT BABANANGO ANE	
	RETURN TRIP			
	INTO ARGYLE R INTO ALBERT S	OAD, LEFT INTO UMGENI ROAD, RIGHT TREET, TO CARTWRIGHT FLATS TAXI R/	INTO LEOPOLD STREET, RIGHT INTO WARWICK	LITO; PROCEED ALONG M4 TO DURBAN, RIGHT ( AVENUE, RIGHT INTO ALICE STREET, LEFT
12.19			D TAXI RANK IN VRYHEID DIRECT AND RETURN	
	BALLITO INTO A		OSBORNE STREET, INTO FIRST AVENUE, STAM 'U INTO AND ALONG R34 VIA MELMOTH AND CO /RYHEID TAXI RANK AND RETURN.	
	RETURN TRIP.			
	ALONG R66 VIA UMGENI ROAD,	GINGINDLOVU, INTO AND ALONG N2, JC	EET, INTO STRETCH STREET, INTO R34 WEST, II DIN M4 AT BALLITO, PROCEED ALONG M4 TO DL NTO WARWICK AVENUE, RIGHT INTO ALICE STI	JRBAN, RIGHT INTO ARGYLE ROAD, LEFT INTO
		RIP IS THE FORWARD TRIP IN REVERSE	SAVE AND EXCEPT WHERE ONE WAY STREETS SIBLE TO THAT OF THE FORWARD TRIP AND AS	
12.20	21004R2207TM1	0049736 - DURBAN TO HLUHLUWE		
	N2 AT BALLITO,		REET, INTO FIRST AVENUE / STAMFORDHILL RC UWE INTO MAIN ROAD HLULUWE, INTO HLULUV	DAD INTO ARGYLE ROAD JOIN M4 PROCEED TO VE TAXI RANK AND RETURN.
	RIGHT INTO ARC		ID ALONG R22, INTO AND ALONG N2, JOIN M4 A' RIGHT INTO LEOPOLD STREET, RIGHT INTO WA RABBE STREET TAXI RANK	
12.21	21004R2207W31	0049734 - DURBAN TO RICHARDS BAY		
	N2 AT BALLITO,		REET, INTO FIRST AVENUE / STAMFORDHILL R( ALONG R34 (JOHN ROSS HIGHWAY), INTO AND	DAD INTO ARGYLE ROAD JOIN M4 PROCEED TO ALONG BULLION ROAD, INTO KRUGER RAND
	ALONG N2, JOIN	M4 AT BALLITO, PROCEED ALONG M4	ROAD, INTO AND ALONG BULLION ROAD, ALON TO DURBAN, RIGHT INTO ARGYLE ROAD, LEFT I ALICE STREET, LEFT INTO ALBERT STREET, INT	INTO UMGENI ROAD, RIGHT INTO LEOPOLD

		transport		GAZETTE
2		Department:		
		Transport		REGION: ALL
	SUNCE SUNCE	Province of KwaZulu-Natal		REGION. ALL
12.22		0049741 - DURBAN TO EMPANGENI ED TAXI RANK IN DURBAN TO APPROVED TAX	XI RANKS IN EMPANGENI DIRECT AND RET	URN.
	N2 AT BALLITO,	STREET TAXI RANK, INTO OSBORNE STREET INTO AND ALONG N2 TO R66, INTO AND ALOI OSS HIGHWAY TO EMPANGENI "A" TAXI RANK	NG R66 BY PASSING GINGINDLOVU, INTO A	DAD INTO ARGYLE ROAD JOIN M4 PROCEED TO ALONG R102 TO EMPANGENI, LEFT INTO AND
	RETURN			
	AND ALONG N2	SENI "A" TAXI RANK INTO AND ALONG JOHN R , JOIN M4 AT BALLITO, PROCEED ALONG M4 T I INTO WARWICK AVENUE, RIGHT INTO ALICE	TO DURBAN, RIGHT INTO ARGYLE ROAD, L	D ALONG R66 BY PASSING GINGINDLOVU, INTO EFT INTO UMGENI ROAD, RIGHT INTO LEOPOLD D UMGENI ROAD TO CRABBE STREET TAXI
	N2 AT BALLITO,	STREET TAXI RANK, INTO OSBORNE STREET , INTO AND ALONG N2 TO R66, INTO AND ALOI 3ENI RAIL), TO "B" RANK EMPANGENI RAIL AN	NG R66 BY PASSING GINGINDLOVU INTO A	DAD INTO ARGYLE ROAD JOIN M4 PROCEED TO ND ALONG R102, INTO AND ALONG TANNER
	RETURN			
	N2, JOIN M4 AT		RIGHT INTO ARGYLE ROAD, INTO UMGENI	ALONG R66 BY PASSING GINGINDLOVU, INTO ROAD, RIGHT INTO LEOPOLD STREET, RIGHT TO CRABBE STREET TAXI RANK.
12.23		10049760 - DURBAN TO WELKOM.		
	HARRISMITH, IN	CARTWRIGHT FLATS TAXI RANK INTO AND AL NTO AND ALONG N5 VIA BETHLEHEM, SENEKA IWER ROAD TO CONSTANTIA / MOTHUSI ROA	AL, INTO AND ALONG R70 VIA VENTERSBE	
	RETURN TRIP.			
	AND ALONG R7		IA SENEKAL AND BETHLEHEM, INTO HARR	DAD, INTO AND ALONG R73 VIA VIRGINIA, INTO ISMITH, INTO AND ALONG N3 TO DURBAN, INTO
	ALTERNATIVEL	Y: VIA PINETOWN ON RETURN TRIPS TO DUR	BAN (DROP PASSENGERS ONLY).	
		1TO N3 INTO AND ALONG M13 TO PINETOWI LEY INTO AND ALONG N3 TO DURBAN INTO O		T INTO CROMPTON STREET TO M13, JOIN N3 AT WRIGHT FLATS TAXI RANK.
	NO PASSENGEI NB: RETURN JC	RS TO BE PICKED UP IN PINETOWN. DURNEY		
		RIP IS THE FORWARD TRIP IN REVERSE SAVE DUTE SHALL BE AS CLOSE AS POSSIBLE TO T		S IN CITY AREAS DO NOT ALLOW THIS WHER SCRIBED BY THE RELEVANT LOCAL AUTHORITY.
12.24	21004R7203CE1 FROM APPROV FORWARD TRIF	10049759 - DURBAN TO QWA QWA ED TAXI RANK IN DURBAN TO APPROVED TA) P.	XI RANK IN QWAQWA DIRECT AND RETURN	N
		CARTWRIGHT FLATS TAXI RANK INTO AND AL ROM HARRISMITH ALONG R712, INTO AND ALO		OPOLD STREET, INTO AND ALONG N3 TO LONG MAMPOI STREET TO QWAQWA TAXI RANK
	MAMPOI STREE	YINTO AND ALONG N3 TO R74, INTO AND A ET TO QWAQWA TAXI RANK AND RETURN.	LONG R74, TO R712, INTO AND ALONG R71	12, INTO AND ALONG R57 TO PHUTHADITJABA,
	RETURN TRIP.			
	ALONG N3 TO E	QWAQWA TAXI RANK INTO AND ALONG MAMF DURBAN, INTO OLD DUTCH ROAD, ALICE STRE	EET, LEFT INTO ALBERT STREET, INTO CAP	
		Y: VIA PINETOWN ON RETURN TRIPS TO DUR	· · · · ·	
	M13, JOIN N3 A CARTWRIGHT F	IA TAXI RANKTO N3 INTO AND ALONG M13 T T PARADISE VALLEY INTO AND ALONG N3 TO "LATS TAXI RANK. RS TO BE PICKED UP IN PINETOWN.	DURBAN INTO OLD DUTCH ROAD, ALICE S	TREET LEFT INTO ALBERT STREET TO
12.25	FROM CRABBE PROCEED TO N	10049731 - DURBAN TO MAHLABATHINI STREET TAXI RANK, INTO OSBORNE STREET IZ AT BALLITO, INTO AND ALONG N2 TO R66, I ULUNDI, INTO PRINCESS MAGOGO STREET T	NTO AND ALONG R66 BY PASSING ESHOW	
	ESHOWE, INTO	STREET, RIGHT INTO WARWICK AVENUE, RIG	EED ALONG M4 TO DURBAN, RIGHT INTO A	RGYLE ROAD, LEFT INTO UMGENI ROAD, RIGHT
12.26		0053699 - DURBAN TO GINGINDLOVU		
	FROM APPROV	ED TAXI RANK IN DURBAN TO APPROVED TAX	XI RANK IN GINGINDLOVU DIRECT AND RE	TURN.
	PROCEED TO N	CRABBE STREET TAXI RANK, INTO OSBORNE 12 AT BALLITO, PROCEED ALONG THE N2 TO F CONTINUE ALONG MAIN STREET TO GINGINE	R258, INTO AND ALONG R258, INTO AND AL	
	RETURN TRIP.			
	DURBAN, RIGH	GINGINDLOVU TAXI RANK INTO MAIN STREET T INTO ARGYLE ROAD, LEFT INTO UMGENI RO INTO ALBERT STREET, INTO UMGENI ROAD T	DAD, RIGHT INTO LEOPOLD STREET, RIGH	4 AT BALLITO; PROCEED ALONG M4 TO T INTO WARWICK AVENUE, RIGHT INTO ALICE

		transport		GAZETTE
		Department:		LGKZNG10-2023-JUN
		Transport		
	ADDIALON SALIS	Province of KwaZulu-Natal		REGION: ALL
12.27		0049748 - DURBAN TO ESHOWE ED TAXI RANK IN DURBAN TO APPROVEI	) TAXI RANK IN ESHOWE DIRECT AND RETURI	ν.
	PROCEED TO N		IE STREET INTO FIRST AVENUE / STAMFORDH R66, INTO AND ALONG R66, TO ESHOWE, INTO	
	RETURN			
	BALLITO, PROCI	EED ALONG M4 TO DURBAN, RIGHT INTO	AND ALONG JOHN ROSS HIGHWAY, INTO ANI DARGYLE ROAD, LEFT INTO UMGENI ROAD, R ITO ALBERT STREET, UMGENI ROAD TO CRAB	
12.28	KZPRERC27280	38 - DURBAN TO STANDERTON.		
	STREET), INTO I INTO LYELL STR MBEKI DRIVE, IN	N3, PASS MOOI RIVER OFF RAMP AND T REET, LYELL STREET BECOMES N11, PA		
	RETURN ROUTE	-		
	TAMBO STREET MENTIONED BE	, LEFT TO N11 OFF RAMP AND TURN LEI	TO MONANI MASIYELA STREET, LEFT TO VRY FT TO R103, PASS ROOSBOM AND COLENSO O D, INTO JOHANNES NKOSI (ALICE STREET), LE	OFF RAMP AND LEFT TO N3, PASS ALL PLACES
12.29	KZPRERC27282	83 - DURBAN TO WITBANK.		
	STREET), INTO I INTO LYELL STR	N3, PASS MOOI RIVER OFF RAMP AND T REET, LYELL STREET BECOMING N11, PA	JRN RIGHT TO R103, PASS COLENSO, PASS R SS LADYSMITH, PASS NEWCASTLE, PASS CH	IES INGUCE, RIGHT DAVID WEBSTER (LEOPOLD OOSBOM OFF RAMP AND TURN RIGHT TO N11, ARLESTOWN, PASS VOLKSRUST, PASS TO BEAUTY AVENUE, TO DUVAN TAXI RANK IN
	RETURN ROUTE	Ξ.		
	AND LEFT TO R	103, PASS ROOSBOM AND COLENSO OF	ŚTREET, LEFT TO R544, RIGHT TO M35, LEFT F RAMP AND LEFT TO N3, LEFT TO OLD DUTCI MNGENI ROAD, LEFT TO CRABBE STREET TAX	H ROAD, INTO JOHANNES NKOSI (ALICE
12.30	KZPRERC27285	77 - DURBAN TO VEREENIGING		
	STREET), INTO I	N3, PASS PIETERMARITZBURG, PASS MO	NUE, BECOMES EPSOM ROAD, WHICH BECOM DOI RIVER, PASS HARRISMITH, PASS WARDEN TO VEREENIGING TAXI RANK (RS022) AND RE	
	RETURN ROUTE			
		EFT TO OLD DUTCH ROAD, INTO JOHANI		ABOVE MENTIONED PLACES THAT ARE ON THE (ALBERT STREET), INTO UMGENI ROAD, LEFT TO

Ŷ		transport Department: Transport Province of KwaZulu-Natal		GAZETTE LGKZNG10-2023-JUN REGION: ALL
1)	Application Nun	<b>1ber:</b> APP0156970	2)	Gazette Number: LGKZNG10-2023-JUN
3)	Applicant: D DU ID NO. 83030262 Association: DU		4)	Applicant Address: 32 UMNGENI RD 273 UMNGENI CENTRE DURBAN 4001
5)	Existing Licence ID NO. NOT APP	B Holder: NOT APPLICABLE LICABLE	6)	Existing Licence Holder Address: NOT APPLICABLE
7) 9)	Type of applicat Vehicle Type: M	ION: NEW OPERATING LICENCE	8) 10)	Operating Licence Number: NOTAVAILABLE 1 X 15 (SEATED) + 0 (STANDING)
s, 11)	Region: DURBA		10)	
, 12.1		049758 - DURBAN TO JOHANNESBURG		RG TO PARK CITY TAXI RANK NO. 2 DIRECT AND RETURN.
	ALONG N3 BY PA TROY STREET, F RETURN TRIP. ROUTE: FROM V AND ALONG M2	ASSING PIETERMARTIZBURG, HARRISMITH TO M2 WE PLAIN STREET, WANDERERS STREET, TO WANDERER VANDERERS STREET TAXI RANK INTO PLAIN STREET, EAST, INTO AND ALONG N3 PASSING HARRISMITH, AI	ST JOHANNES S STREET TA , TROY STREE ND PIETERMA	T, ANDERSON STREET, INTO AND ALONG HARROW ROAD, INTO RITZBURG TO DURBAN, INTO OLD DUTCH ROAD, ALICE STREET,
12.2	21004R21004R00 FROM CARTWR		ITO ARGYLE R	EET TAXI RANK. OAD AND JOIN M4 PROCEED TO N2 AT BALLITO, PROCEED ALONG ROAD KRANSKOP TO KRANSKOP TAXI RANK AND RETURN.
	ALONG M4 TO D	)P TAXI RANK, INTO MAIN ROAD, INTO AND ALONG R7 URBAN, RIGHT INTO ARGYLE ROAD, LEFT INTO UMGE EET, LEFT INTO ALBERT STREET TO CARTWRIGHT FI	ENI ROAD, RIG	S STANGER, INTO AND ALONG N2, JOIN M4 AT BALLITO, PROCEED HT INTO LEOPOLD STREET, RIGHT INTO WARWICK AVENUE, RIGH IK.
12.3		049746 - DURBAN TO MANGUZA D TAXI RANKS IN DURBAN TO APPROVED TAXI RANK	S IN MANGUZ	A DIRECT AND RETURN.
	N2, INTO AND AI			DAD AND JOIN M4 PROCEED TO N2 AT BALLITO, INTO AND ALONG NG R22 TO KWANGWANASE, INTO MAIN ROAD KWANGWANASE
	BALLITO, PROCE		REET, LEFT IN	ND ALONG R38 PASSING JOZINI, INTO AND ALONG N2, JOIN M4 AT TO UMGENI ROAD, RIGHT INTO LEOPOLD STREET, RIGHT INTO RTWRIGHT FLATS TAXI RANK.
12.4		0049751 - DURBAN TO PONGOLA I RANKS IN DURBAN TO APPROVED TAXI RANKS IN PO	ONGOLA DIRE	CT AND RETURN.
		GHT FLATS TAXI RANK, INTO UMGENI ROAD, INTO AR NING INTO PONGOLA TAXI RANK AND RETURN.	RGYLE ROAD J	OIN M4 PROCEED TO N2 AT BALLITO, INTO AND ALONG N2 TO
	RETURN			
	UMGENI ROAD,	N TAXI RANK, INTO AND ALONG N2, JOIN M4 AT BALLI RIGHT INTO LEOPOLD STREET, RIGHT INTO WARWICI LATS TAXI RANK.	FO, PROCEED K AVENUE, RIG	ALONG M4 TO DURBAN, RIGHT INTO ARGYLE ROAD, LEFT INTO GHT INTO ALICE STREET LEFT INTO ALBERT STREET, INTO
12.5		0049757 - DURBAN TO FICKSBURG ED TAXI RANK IN DURBAN TO APPROVED TAXI RANK I	N FICKSBURG	DIRECT AND RETURN
	HARRISMITH INT		JRIESBERG, IN	GHT INTO AND ALONG LEOPOLD STREET INTO AND ALONG N3 TC ITO AND ALONG R26 TO FICKSBURG, INTO MC CABE STREET, INT
	RETURN TRIP.			
	FICKSBURG, INT			CABE STREET INTO AND ALONG R26, INTO AND ALONG R711 VIA BAN, INTO OLD DUTCH ROAD, ALICE STREET, LEFT INTO ALBERT
	FROM FICKSBUI M13, JOIN N3 AT CARTWRIGHT F		TOWN INTO A	ERS ONLY): ND ALONG OLD MAIN ROAD RIGHT INTO CROMPTON STREET TO JTCH ROAD, ALICE STREET LEFT INTO ALBERT STREET TO
12.6	DURBAN TO PO	0049761 - CHARTER SERVICE: INTS WITHIN THE PROVINCE OF KZN ONLY. NO PICKI	NG UP OR SET	TTING DOWN OF PASSENGERS EN ROUTE.
12.7	FROM CRABBE			NUE / STAMFORDHILL ROAD INTO ARGYLE ROAD JOIN M4 AND ALONG R618 TO TAXI RANK AT HLABISA AND RETURN.
				T BALLITO, PROCEED ALONG M4 TO DURBAN, RIGHT INTO ARGYL WICK AVENUE, RIGHT INTO ALICE STREET, LEFT INTO ALBERT

		transport		GAZETTE
2		Department:	_	
		Transport		
	August Augus	Province of KwaZulu-Na	atal	REGION: ALL
12.8	21004R2100BF1	0049739 - DURBAN TO LADYSMITH	/ EMNAMBITHI	
			IE STREET INTO FIRST AVENUE, JOIN EPSOME RO/ 13 AT COLENSO JOIN N11 INTO LADYSMITH AND TU	
	OLD DUTCH RO	AD, ALICE STREET, LEFT INTO ALB	ET, INTO N11, INTO AND ALONG R103, JOIN N3 AT C ERT STREET, UMGENI ROAD TO CRABBE STREET	
12.9			ROVED TAXI RANK IN MANDINI DIRECT AND RETURI	N
	ALONG N2 UNTI		TO UMGENI ROAD TURN INTO ARGYLE ROAD AND . DARNALL TO R102, INTO AND ALONG R102 TO R25 NI TAXI RANK AND RETURN.	
	RETURN TRIP.			
	ALONG R245, IN	TO N2, JOIN M4 AT BALLITO, PROC	NG MAIN ROAD FROM AMATIKULU, INTO R258, INTO EED ALONG M4 TO DURBAN, RIGHT INTO ARGYLE E, RIGHT INTO ALICE STREET, LEFT INTO ALBERT S	ROAD, LEFT INTO UMGENI ROAD, RIGHT INTO
12.10	21004R2100F51	0049737 - DURBAN TO NEWCASTLE		
	ALONG N3 AND	PROCEED TO R103 AT COLENSO I	IE STREET, INTO FIRST AVENUE INTO EPSOME RO/ NTO AND ALONG R103, INTO AND ALONG N11 TO NI EWCASTLE TAXI RANK AND RETURN.	
			ER STREET, INTO KIRKLAND STREET, INTO ALLEN S TO DURBAN, INTO OLD DUTCH ROAD, ALICE STREE	
12.11			ROVED TAXI RANK IN STANGER DIRECT AND RE TU	RN
			TO UMGENI ROAD TURN INTO ARGYLE ROAD AND . O CHIEF ALBERT LUTHULI STREET INTO BALCOMBI	
	RETURN TRIP.			
	INTO R214 VIA U	JMHLALI , INTO AND ALONG M4 TO	K INTO BALCOMBE ROAD, INTO CHIEF ALBERT LUT DURBAN, INTO ARGYLE ROAD, LEFT INTO UMGENI ET LEFT INTO ALBERT STREET, INTO CARTWRIGHT	ROAD, RIGHT INTO LEOPOLD STREET, RIGHT
12.12		0049749 - DURBAN TO MKUZE ED TAXI RANK IN DURBAN TO APPF	ROVED TAXI RANK IN MKUZE DIRECT AND RETURN.	
			ENI ROAD TURN INTO ARGYLE ROAD AND JOIN M4 VENUE TO MKUZE TAXI RANK AND RETURN.	PROCEED TO N2 AT BALLITO, INTO AND ALONG
	RETURN			
	RIGHT INTO AR	AXI RANK INTO EAGLE AVENUE, IN GYLE ROAD, LEFT INTO UMGENI R ERT STREET TO CARTWRIGHT FLA	ITO MAIN ROAD, INTO AND ALONG N2, JOIN M4 AT E DAD, RIGHT INTO LEOPOLD STREET, RIGHT INTO W TS TAXI RANK.	BALLITO, PROCEED ALONG M4 TO DURBAN, VARWICK AVENUE, RIGHT INTO ALICE STREET,
12.13		0049743 - DURBAN TO MELMOTH ED TAXI RANKS IN DURBAN TO APF	PROVED TAXI RANK IN MELMOTH DIRECT AND RET	URN.
			BORNE, INTO FIRST AVENUE / STAMFORDHILL ROA ID ALONG R66 TO MELMOTH, INTO AND VICTORIA S	
	RETURN			
	DURBAN, RIGHT	INTO ARGYLE ROAD, LEFT INTO U	ET, INTO AND ALONG R66, INTO AND ALONG N2, JC JMGENI ROAD, RIGHT INTO LEOPOLD STREET, RIGI NI ROAD TO CRABBE STREET TAXI RANK.	
12.14		0049740 - DURBAN TO GINGINDLO\		
			ROVED TAXI RANK IN GINGINDLOVU DIRECT AND R	
	ROAD JOIN M4 I	PROCEED TO N2 AT BALLITO, PRO	AXI RANK, INTO OSBORNE STREET, INTO FIRST AV CEED ALONG THE N2 TO R258, INTO AND ALONG R STREET TO GINGINDLOVU TAXI RANK AND RETURN	258, INTO AND ALONG ROAD R102 TO MAIN
	BALLITO, PROC	EED ALONG M4 TO DURBAN, RIGH	RANK INTO MAIN STREET, INTO AND ALONG R102, I T INTO ARGYLE ROAD, LEFT INTO UMGENI ROAD, F EFT INTO ALBERT STREET, INTO UMGENI ROAD TO	RIGHT INTO LEOPOLD STREET, RIGHT INTO

		transport		GAZETTE
Sh		Department:		LGKZNG10-2023-JUN
-		Transport <b>Province of KwaZulu-Natal</b>		REGION: ALL
	Store Store			
12.15		0049747 - DURBAN TO MTUBATUBA ED TAXI RANK IN DURBAN TO APPROVED TA	XI RANK IN MTUBATUBA DIRECT AND RET	URN
	PROCEED TO N	CRABBE STREET TAXI RANK, LEFT INTO OSE 2 AT BALLITO, INTO AND ALONG N2 TO BHO AD, INTO AND ALONG JOHN ROSS ROAD, IN	BOZA ROAD (MTUBATUBA) INTO AND ALO!	
	RETURN TRIP.			
	INTO AND ALON INTO UMGENI R		DIN M4 AT BALLITO, PROCEED ALONG M4 1	SS ROAD, INTO AND ALONG RIVERVIEW ROAD, TO DURBAN, RIGHT INTO ARGYLE ROAD, LEFT CE STREET, LEFT INTO ALBERT STREET,
12.16		049752 - DURBAN TO NONGOMA ED TAXI RANK IN DURBAN TO APPROVED TA	XI RANK IN NONGOMA .	
	FORWARD TRIP			
	M4 PROCEED TO		66, INTO AND ALONG R66 BY PASSING ES	MFORDHILL ROAD INTO ARGYLE ROAD AND JOIN HOWE, INTO AND ALONG R34, TURN TO R66 TO
	RETURN TRIP.			
	AND ALONG N2, STREET, RIGHT	JOIN M4 AT BALLITO, PROCEED ALONG M4 INTO WARWICK AVENUE, RIGHT INTO ALICE	TO DURBAN, RIGHT INTO ARGYLE ROAD,	TO AND ALONG R66 BY PASSING ESHOWE, INTO LEFT INTO UMGENI ROAD, RIGHT INTO LEOPOLD IGENI ROAD, TO CRABBE STREET TAXI RANK.
12.17	21004R2207BP10	0049733 - DURBAN TO DUNDEE		
	N3 AND PROCEE		R103, JOIN N11 PROCEED TO R692 TO D	.D, UMGENI ROAD INTO LEOPOLD STREET JOIN UNDEE INTO AND ALONG R68, INTO DUNDEE
		A STREET TAXI RANK INTO AND ALONG R68, ) AND ALONG N3 TO DURBAN, OLD DUTCH R		N11, INTO AND ALONG R103, JOIN N3 AT STREET, UMGENI ROAD TO CRABBE STREET
12.18		0049745 - DURBAN TO BABANANGO ED TAXI RANK IN DURBAN TO APPROVED TA	XI RANK IN BABANANGO DIRECT AND RET	rurn.
		IGHT FLATS TAXI RANK INTO UMGENI ROAD INTO AND ALONG R66, LEFT INTO AND ALO		PROCEED TO N2 AT BALLITO, INTO AND ALONG D RETURN.
	RETURN TRIP			
	INTO ARGYLE R		LEOPOLD STREET, RIGHT INTO WARWIC	LLITO; PROCEED ALONG M4 TO DURBAN, RIGHT K AVENUE, RIGHT INTO ALICE STREET, LEFT
12.19		)049756 - DURBAN TO VRYHEID ED TAXI RANK IN DURBAN TO APPROVED TA '.	XI RANK IN VRYHEID DIRECT AND RETURI	Ν
	BALLITO INTO A	CRABBE STREET TAXI RANK LEFT INTO OSB IND ALONG N2, TO R66 VIA GINGINDLOVU IN ET AND TURN AT BOCRET STREET TO VRYF	TO AND ALONG R34 VIA MELMOTH AND CO	/FORDHILL ROAD JOIN M4 PROCEED TO N2 AT DNTINUE TO VRYHEID EAST ON R34 JOIN
	RETURN TRIP.			
	ALONG R66 VIA UMGENI ROAD,	GINGINDLOVU, INTO AND ALONG N2, JOIN M	/4 AT BALLITO, PROCEED ALONG M4 TO D	INTO AND ALONG R34 VIA MELMOTH, INTO AND URBAN, RIGHT INTO ARGYLE ROAD, LEFT INTO REET, LEFT INTO ALBERT STREET, UMGENI
		URNEY RIP IS THE FORWARD TRIP IN REVERSE SAV HE ROUTE SHALL BE AS CLOSE AS POSSIBL		
12.20	21004R2207TM1	0049736 - DURBAN TO HLUHLUWE		
	N2 AT BALLITO,	STREET TAXI RANK, INTO OSBORNE STREE INTO AND ALONG N2 TO R22 AT HLUHLUWE		COAD INTO ARGYLE ROAD JOIN M4 PROCEED TO WE TAXI RANK AND RETURN.
	RIGHT INTO ARC	E TAXI RANK, INTO MAIN ROAD, INTO AND AI GYLE ROAD, LEFT INTO UMGENI ROAD, RIG ERT STREET, INTO UMGENI ROAD TO CRABE	HT INTO LEOPOLD STREET, RIGHT INTO W	AT BALLITO; PROCEED ALONG M4 TO DURBAN, ARWICK AVENUE, RIGHT INTO ALICE STREET,
12.21	21004R2207W31	0049734 - DURBAN TO RICHARDS BAY		
	N2 AT BALLITO,			OAD INTO ARGYLE ROAD JOIN M4 PROCEED TO D ALONG BULLION ROAD, INTO KRUGER RAND
	ALONG N2, JOIN		URBAN, RIGHT INTO ARGYLE ROAD, LEFT	NG R34 (JOHN ROSS HIGHWAY), INTO AND INTO UMGENI ROAD, RIGHT INTO LEOPOLD TO UMGENI ROAD INTO CRABBE STREET TAXI

		transport	GAZETTE
2		Department:	
		Transport Province of KwaZulu-Natal	REGION: ALL
	SURF.		REGION ALL
12.22		0049741 - DURBAN TO EMPANGENI ED TAXI RANK IN DURBAN TO APPROVED TA	XI RANKS IN EMPANGENI DIRECT AND RETURN.
	N2 AT BALLITO,	STREET TAXI RANK, INTO OSBORNE STREET INTO AND ALONG N2 TO R66, INTO AND ALO OSS HIGHWAY TO EMPANGENI "A" TAXI RAN	, INTO FIRST AVENUE / STAMFORDHILL ROAD INTO ARGYLE ROAD JOIN M4 PROCEED TO NG R66 BY PASSING GINGINDLOVU, INTO ALONG R102 TO EMPANGENI, LEFT INTO AND { AND RETURN.
	RETURN		
	AND ALONG N2	, JOIN M4 AT BALLITO, PROCEED ALONG M4 1	OSS HIGHWAY, RIGHT INTO R102, INTO AND ALONG R66 BY PASSING GINGINDLOVU, INTO TO DURBAN, RIGHT INTO ARGYLE ROAD, LEFT INTO UMGENI ROAD, RIGHT INTO LEOPOLD STREET, LEFT INTO ALBERT STREET, INTO UMGENI ROAD TO CRABBE STREET TAXI
	N2 AT BALLITO,		, INTO FIRST AVENUE / STAMFORDHILL ROAD INTO ARGYLE ROAD JOIN M4 PROCEED TO NG R66 BY PASSING GINGINDLOVU INTO AND ALONG R102, INTO AND ALONG TANNER D RETURN.
	RETURN		
	N2, JOIN M4 AT INTO WARWICK	BALLITO, PROCEED ALONG M4 TO DURBAN, AVENUE, RIGHT INTO ALICE STREET, LEFT I	ROAD, INTO AND ALONG R102, INTO AND ALONG R66 BY PASSING GINGINDLOVU, INTO RIGHT INTO ARGYLE ROAD, INTO UMGENI ROAD, RIGHT INTO LEOPOLD STREET, RIGHT NTO ALBERT STREET, INTO UMGENI ROAD TO CRABBE STREET TAXI RANK.
12.23		0049760 - DURBAN TO WELKOM.	
	HARRISMITH, IN		.ONG UMGENI ROAD, RIGHT INTO AND ALONG LEOPOLD STREET INTO AND ALONG N3 TO AL, INTO AND ALONG R70 VIA VENTERSBERG, INTO AND ALONG R73 VIA VIRGINIA INTO D TO TAXI RANK IN WELKOM AND RETURN.
	RETURN TRIP.		
	AND ALONG R7		IHUSI ROAD, INTO AND ALONG POWER ROAD, INTO AND ALONG R73 VIA VIRGINIA, INTO IA SENEKAL AND BETHLEHEM, INTO HARRISMITH, INTO AND ALONG N3 TO DURBAN, INTO ET, INTO CARTWRIGHT FLATS TAXI RANK.
	ALTERNATIVEL	Y: VIA PINETOWN ON RETURN TRIPS TO DUR	BAN (DROP PASSENGERS ONLY).
			N INTO AND ALONG OLD MAIN ROAD RIGHT INTO CROMPTON STREET TO M13, JOIN N3 AT LD DUTCH ROAD, ALICE STREET TO CARTWRIGHT FLATS TAXI RANK.
	NB: RETURN JO THE RETURN TH	RIP IS THE FORWARD TRIP IN REVERSE SAVE	E AND EXCEPT WHERE ONE WAY STREETS IN CITY AREAS DO NOT ALLOW THIS WHER HAT OF THE FORWARD TRIP AND AS PRESCRIBED BY THE RELEVANT LOCAL AUTHORITY.
12.24		0049759 - DURBAN TO QWA QWA ED TAXI RANK IN DURBAN TO APPROVED TAX	XI RANK IN QWAQWA DIRECT AND RETURN
	HARRISMITH FF AND RETURN.	ROM HARRISMITH ALONG R712, INTO AND AL	ONG UMGENI ROAD, INTO AND ALONG LEOPOLD STREET, INTO AND ALONG N3 TO DNG R57 TO PHUTHADITJABA INTO AND ALONG MAMPOI STREET TO QWAQWA TAXI RANK
		YINTO AND ALONG N3 TO R74, INTO AND A T TO QWAQWA TAXI RANK AND RETURN.	LONG R74, TO R712, INTO AND ALONG R712, INTO AND ALONG R57 TO PHUTHADITJABA,
	RETURN TRIP.		
			20I STREET, INTO AND ALONG R57, INTO AND ALONG R712 TO HARRISMITH, INTO AND EET, LEFT INTO ALBERT STREET, INTO CARTWRIGHT FLATS TAXI RANK.
	ALTERNATIVEL	Y: VIA PINETOWN ON RETURN TRIPS TO DUR	BAN (DROP PASSENGERS ONLY).
	M13, JOIN N3 AT CARTWRIGHT F		TO PINETOWN INTO AND ALONG OLD MAIN ROAD RIGHT INTO CROMPTON STREET TO DURBAN INTO OLD DUTCH ROAD, ALICE STREET LEFT INTO ALBERT STREET TO
12.25	FROM CRABBE PROCEED TO N		, INTO FIRST AVENUE / STAMFORDHILL ROAD INTO ARGYLE ROAD AND JOIN M4 NTO AND ALONG R66 BY PASSING ESHOWE, INTO AND ALONG R34, RIGHT INTO AND O ULUNDI TAXI RANK AND RETURN.
	ESHOWE, INTO	AND ALONG N2, JOIN M4 AT BALLITO, PROCE STREET, RIGHT INTO WARWICK AVENUE, RIG	INTO AND ALONG R66, INTO AND ALONG R34, INTO AND ALONG R66 BY PASSING EED ALONG M4 TO DURBAN, RIGHT INTO ARGYLE ROAD, LEFT INTO UMGENI ROAD, RIGHT GHT INTO ALICE STREET, LEFT INTO ALBERT STREET, INTO UMGENI ROAD TO CRABBE
12.26	2206LS22071P1	0053699 - DURBAN TO GINGINDLOVU	
			XI RANK IN GINGINDLOVU DIRECT AND RETURN.
	PROCEED TO N		STREET, INTO FIRST AVENUE/STAMFORDHILL ROAD INTO ARGYLE ROAD JOIN M4 R258, INTO AND ALONG R258, INTO AND ALONG ROAD R102 TO MAIN STREET, JLOVU TAXI RANK AND RETURN.
	RETURN TRIP.		
	DURBAN, RIGHT		, INTO AND ALONG R258, INTO N2, JOIN M4 AT BALLITO; PROCEED ALONG M4 TO DAD, RIGHT INTO LEOPOLD STREET, RIGHT INTO WARWICK AVENUE, RIGHT INTO ALICE O CRABBE STREET TAXI RANK.

		<b>transport</b> Department: Transport Province of KwaZulu-Nata	d	GAZETTE LGKZNG10-2023-JUN REGION: ALL
12.27	FROM APPROVE	STREET TAXI RANK, LEFT INTO OSBOI	O R66, INTO AND ALONG R66, TO ESHOWE,	ETURN. ORDHILL ROAD INTO ARGYLE ROAD JOIN M4 , INTO AND ALONG JOHN ROSS HIGHWAY, INTO
	BALLITO, PROCI	EED ALONG M4 TO DURBAN, RIGHT IN		O AND ALONG R66, INTO AND ALONG N2, JOIN M4 AT AD, RIGHT INTO LEOPOLD STREET, RIGHT INTO CRABBE STREET TAXI RANK.
12.28	FROM OSBORNI STREET), INTO I INTO LYELL STR MBEKI DRIVE, IN BURGER STREE	N3, PASS MOOI RIVER OFF RAMP AND REET, LYELL STREET BECOMES N11, F ITO R23 PASS PERDEKOP, R23 BECOM IT INTO BURGER STREET TAXI RANK.	) TURN RIGHT TO R103, PASS COLENSO, PA PASS NEWCASTLE, LEFT TO ADELADE TAMB MES R546, RIGHT TO VRY STREET, RIGHT T	ECOMES INGUCE, RIGHT DAVID WEBSTER (LEOPOLD SS ROOSBOM OFF RAMP AND TURN RIGHT TO N11, BO STREET, PASS VOLKSRUST, RIGHT TO GOVAN O BURGER STREET INTO BURGER STREET INTO
	TAMBO STREET MENTIONED BE	RTON TAXI RANK IN BURGER STREET, , LEFT TO N11 OFF RAMP AND TURN L	LEFT TO R103, PASS ROOSBOM AND COLEN DAD, INTO JOHANNES NKOSI (ALICE STREE	) VRY STREET, LEFT TO R23, RIGHT TO ADELADE NSO OFF RAMP AND LEFT TO N3, PASS ALL PLACES T), LEFT TO INGCUCE (ALBERT STREET), INTO
12.29	KZPRERC27282	83 - DURBAN TO WITBANK.		
	STREET), INTO I INTO LYELL STR	N3, PASS MOOI RIVER OFF RAMP AND REET, LYELL STREET BECOMING N11,	TURN RIGHT TO R103, PASS COLENSO, PA PASS LADYSMITH, PASS NEWCASTLE, PAS	ECOMES INGUCE, RIGHT DAVID WEBSTER (LEOPOLD SS ROOSBOM OFF RAMP AND TURN RIGHT TO N11, IS CHARLESTOWN, PASS VOLKSRUST, PASS IGHT TO BEAUTY AVENUE, TO DUVAN TAXI RANK IN
	RETURN ROUTE			
	AND LEFT TO R	103, PASS ROOSBOM AND COLENSO (		LEFT TO N17, RIGHT TO M35, INTO N11 OFF RAMP JUTCH ROAD, INTO JOHANNES NKOSI (ALICE T TAXI RANK.
12.30	KZPRERC27285	77 - DURBAN TO VEREENIGING		
	STREET), INTO I	N3, PASS PIETERMARITZBURG, PASS		ECOMES INGUCE, RIGHT DAVID WEBSTER (LEOPOLD RDEN, LEFT TO R54, LEFT TO R42, RIGHT TO D RETURN ON THE SAME ROUTE.
	RETURN ROUTE	<u> </u>		
		EFT TO OLD DUTCH ROAD, INTO JOHA		SS ALL ABOVE MENTIONED PLACES THAT ARE ON THE GUCE (ALBERT STREET), INTO UMGENI ROAD, LEFT TO

55	Department: Transport		GAZETTE LGKZNG10-2023-JUN
	Province of KwaZulu-Natal		REGION: ALL
1)	Application Number: APP0156973	2)	Gazette Number: LGKZNG10-2023-JUN
3)	Applicant: D DUBE ID NO. 8303026245084 Association: DURBAN LONG DISTANCE TAXI ASSOCIATION	4)	Applicant Address: 32 UMNGENI RD 273 UMNGENI CENTRE DURBAN 4001
5)	Existing Licence Holder: NOT APPLICABLE ID NO. NOT APPLICABLE	6)	Existing Licence Holder Address: NOT APPLICABLE
7)	Type of application: NEW OPERATING LICENCE	8)	Operating Licence Number: NOTAVAILABLE
9)	Vehicle Type: MINIBUS	10)	1 X 15 (SEATED) + 0 (STANDING)
11)	Region: DURBAN CENTRAL		
12.1	21004R11008Z10049758 - DURBAN TO JOHANNESBURG FROM APPROVED TAXI RANK IN DURBAN TO WANDERERS STREET, JOH	HANNESBUR	RG TO PARK CITY TAXI RANK NO. 2 DIRECT AND RETURN.
	ROUTE: FROM CRABBE STREET / OSBORNE STREET TAXI RANK INTO FI ALONG N3 BY PASSING PIETERMARTIZBURG, HARRISMITH TO M2 WEST TROY STREET, PLAIN STREET, WANDERERS STREET, TO WANDERERS	<b>JOHANNES</b>	SBURG, INTO AND ALONG HARROW ROAD, ANDERSON STREET,
	RETURN TRIP.		
	ROUTE: FROM WANDERERS STREET TAXI RANK INTO PLAIN STREET, TI AND ALONG M2 EAST, INTO AND ALONG N3 PASSING HARRISMITH, AND LEFT INTO ALBERT STREET, UMGENI ROAD INTO CRABBE STREET / OSI	PIETERMA	RITZBURG TO DURBAN, INTO OLD DUTCH ROAD, ALICE STREET,
12.2	21004R21004R00049732 - DURBAN TO KRANSKOP FROM CARTWRIGHT FLATS TAXI RANK, INTO UMGENI ROAD TURN INTO N2 INTO AND ALONG R74 BY PASSING STANGER TO KRANSKOP, RIGHT	D ARGYLE R INTO MAIN	ROAD AND JOIN M4 PROCEED TO N2 AT BALLITO, PROCEED ALONG ROAD KRANSKOP TO KRANSKOP TAXI RANK AND RETURN.
	FROM KRANSKOP TAXI RANK, INTO MAIN ROAD, INTO AND ALONG R74 I ALONG M4 TO DURBAN, RIGHT INTO ARGYLE ROAD, LEFT INTO UMGEN INTO ALICE STREET, LEFT INTO ALBERT STREET TO CARTWRIGHT FLA	I ROAD, RIG	HT INTO LEOPOLD STREET, RIGHT INTO WARWICK AVENUE, RIGHT
12.3	21004R21004R00049746 - DURBAN TO MANGUZA FROM APPROVED TAXI RANKS IN DURBAN TO APPROVED TAXI RANKS	IN MANGUZ	A DIRECT AND RETURN.
	FROM CARTWRIGHT FLATS TAXI RANK INTO UMGENI ROAD TURN INTO N2, INTO AND ALONG R38, INTO AND ALONG R38 BY PASSING JOZINI IN TO KWANGWANSE TAXI RANK AND RETURN.		
	RETURN		
	FROM KWANGWANASE TAXI RANK INTO MAIN ROAD, INTO AND ALONG BALLITO, PROCEED ALONG M4 TO DURBAN, RIGHT INTO ARGYLE STRE WARWICK AVENUE, RIGHT INTO ALICE STREET, LEFT INTO ALBERT STR	ET, LEFT IN	TO UMGENI ROAD, RIGHT INTO LEOPOLD STREET, RIGHT INTO
12.4	21004R21004R00049751 - DURBAN TO PONGOLA APPROVED TAXI RANKS IN DURBAN TO APPROVED TAXI RANKS IN PON	IGOLA DIRE	CT AND RETURN.
	FROM CARTWRIGHT FLATS TAXI RANK, INTO UMGENI ROAD, INTO ARG PONGOLA, TURNING INTO PONGOLA TAXI RANK AND RETURN.	YLE ROAD J	OIN M4 PROCEED TO N2 AT BALLITO, INTO AND ALONG N2 TO
	RETURN		
	FROM PONGOLA TAXI RANK, INTO AND ALONG N2, JOIN M4 AT BALLITO UMGENI ROAD, RIGHT INTO LEOPOLD STREET, RIGHT INTO WARWICK A CARTWRIGHT FLATS TAXI RANK.		
	21004R21004R00049757 - DURBAN TO FICKSBURG FROM APPROVED TAXI RANK IN DURBAN TO APPROVED TAXI RANK IN I		
12.5	FORWARD TRIP	FICKSBURG	
12.5	FORWARD TRIP ROUTE: FROM CARTWRIGHT FLATS TAXI RANK INTO AND ALONG UMGE HARRISMITH INTO AND ALONG R712, INTO AND ALONG R711 VIA FOURI AND ALONG TOORN STREET TO TAXI RANK IN FICKSBURG AND RETURI	ENI ROAD RI IESBERG, IN	GHT INTO AND ALONG LEOPOLD STREET INTO AND ALONG N3 TO
12.5	ROUTE: FROM CARTWRIGHT FLATS TAXI RANK INTO AND ALONG UMGE HARRISMITH INTO AND ALONG R712, INTO AND ALONG R711 VIA FOUR	ENI ROAD RI IESBERG, IN	IGHT INTO AND ALONG LEOPOLD STREET INTO AND ALONG N3 TO
12.5	ROUTE: FROM CARTWRIGHT FLATS TAXI RANK INTO AND ALONG UMGE HARRISMITH INTO AND ALONG R712, INTO AND ALONG R711 VIA FOUR AND ALONG TOORN STREET TO TAXI RANK IN FICKSBURG AND RETURI	ENI ROAD RI IESBERG, IN N. T, INTO MC	IGHT INTO AND ALONG LEOPOLD STREET INTO AND ALONG N3 TO ITO AND ALONG R26 TO FICKSBURG, INTO MC CABE STREET, INTO CABE STREET INTO AND ALONG R26, INTO AND ALONG R711 VIA
12.5	ROUTE: FROM CARTWRIGHT FLATS TAXI RANK INTO AND ALONG UMGE HARRISMITH INTO AND ALONG R712, INTO AND ALONG R711 VIA FOURI AND ALONG TOORN STREET TO TAXI RANK IN FICKSBURG AND RETURI RETURN TRIP. ROUTE: FROM FICKSBURG TAXI RANK INTO AND ALONG TOORN STREE FICKSBURG, INTO AND ALONG R712 TO HARRISMITH INTO AND ALONG	ENI ROAD RI IESBERG, IN N. ET, INTO MC N3 TO DURI P PASSENGE DWN INTO A	IGHT INTO AND ALONG LEOPOLD STREET INTO AND ALONG N3 TO ITO AND ALONG R26 TO FICKSBURG, INTO MC CABE STREET, INTO CABE STREET INTO AND ALONG R26, INTO AND ALONG R711 VIA BAN, INTO OLD DUTCH ROAD, ALICE STREET, LEFT INTO ALBERT ERS ONLY): ND ALONG OLD MAIN ROAD RIGHT INTO CROMPTON STREET TO
	ROUTE: FROM CARTWRIGHT FLATS TAXI RANK INTO AND ALONG UMGE HARRISMITH INTO AND ALONG R712, INTO AND ALONG R711 VIA FOURI AND ALONG TOORN STREET TO TAXI RANK IN FICKSBURG AND RETURI RETURN TRIP. ROUTE: FROM FICKSBURG TAXI RANK INTO AND ALONG TOORN STREE FICKSBURG, INTO AND ALONG R712 TO HARRISMITH INTO AND ALONG STREET, INTO CARTWRIGHT FLATS TAXI RANK. ALTERNATIVELY: VIA PINETOWN ON RETURN TRIPS TO DURBAN (DROP FROM FICKSBURG TAXI RANKTO N3 INTO AND ALONG M13 TO PINETC M13, JOIN N3 AT PARADISE VALLEY INTO AND ALONG N3 TO DURBAN, II CARTWRIGHT FLATS TAXI RANK.	ENI ROAD RI IESBERG, IN N. T, INTO MC N3 TO DURI P PASSENGE DWN INTO A NTO OLD DL	IGHT INTO AND ALONG LEOPOLD STREET INTO AND ALONG N3 TO ITO AND ALONG R26 TO FICKSBURG, INTO MC CABE STREET, INTO CABE STREET INTO AND ALONG R26, INTO AND ALONG R711 VIA BAN, INTO OLD DUTCH ROAD, ALICE STREET, LEFT INTO ALBERT ERS ONLY): IND ALONG OLD MAIN ROAD RIGHT INTO CROMPTON STREET TO JTCH ROAD, ALICE STREET LEFT INTO ALBERT STREET TO
12.5	ROUTE: FROM CARTWRIGHT FLATS TAXI RANK INTO AND ALONG UMGE HARRISMITH INTO AND ALONG R712, INTO AND ALONG R711 VIA FOUR AND ALONG TOORN STREET TO TAXI RANK IN FICKSBURG AND RETURI RETURN TRIP. ROUTE: FROM FICKSBURG TAXI RANK INTO AND ALONG TOORN STREE FICKSBURG, INTO AND ALONG R712 TO HARRISMITH INTO AND ALONG STREET, INTO CARTWRIGHT FLATS TAXI RANK. ALTERNATIVELY: VIA PINETOWN ON RETURN TRIPS TO DURBAN (DROP FROM FICKSBURG TAXI RANKTO N3 INTO AND ALONG M13 TO PINETO M13, JOIN N3 AT PARADISE VALLEY INTO AND ALONG N3 TO DURBAN, II CARTWRIGHT FLATS TAXI RANK. NO PASSENGERS TO BE PICKED UP IN PINETOWN. 21004R21004R00049761 - CHARTER SERVICE:	ENI ROAD RI IESBERG, IN N. T, INTO MC N3 TO DURI PASSENGE DWN INTO A NTO OLD DU G UP OR SET	IGHT INTO AND ALONG LEOPOLD STREET INTO AND ALONG N3 TO ITO AND ALONG R26 TO FICKSBURG, INTO MC CABE STREET, INTO CABE STREET INTO AND ALONG R26, INTO AND ALONG R711 VIA BAN, INTO OLD DUTCH ROAD, ALICE STREET, LEFT INTO ALBERT ERS ONLY): IND ALONG OLD MAIN ROAD RIGHT INTO CROMPTON STREET TO JTCH ROAD, ALICE STREET LEFT INTO ALBERT STREET TO ITING DOWN OF PASSENGERS EN ROUTE. NUE / STAMFORDHILL ROAD INTO ARGYLE ROAD JOIN M4

		transport	GAZE	TTE
9		Department:	LGKZNG10	-2023-JUN
		Transport Province of KwaZulu-Nata	REGION: A	LL
12.8	21004P2100PE1	0049739 - DURBAN TO LADYSMITH/ EN		
12.0	FROM CRABBE	STREET TAXI RANK, INTO OSBORNE	AINANIDI FTI STREET INTO FIRST AVENUE, JOIN EPSOME ROAD, UMGENI ROAD AT COLENSO JOIN N11 INTO LADYSMITH AND TURN AT QUEEN STRI	
	AND RETURN.	ED ALONG N3, FROM N3 ONTO R 103 F	T COLENSO JOIN NTT INTO LAD TSIVITH AND TORN AT QUEEN STR	EET TO LAD TOMITH TAXI RAINE
	OLD DUTCH RO	AD, ALICE STREET, LEFT INTO ALBER	INTO N11, INTO AND ALONG R103, JOIN N3 AT COLENSO, INTO AND IT STREET, UMGENI ROAD TO CRABBE STREET TAXI RANK.	ALONG N3 TO DURBAN, INTO
12.9			/ED TAXI RANK IN MANDINI DIRECT AND RETURN	
	ALONG N2 UNTI		UMGENI ROAD TURN INTO ARGYLE ROAD AND JOIN M4 PROCEED ARNALL TO R102, INTO AND ALONG R102 TO R258 INTO MANDINI, IN AXI RANK AND RETURN.	
	RETURN TRIP.			
	ALONG R245, IN	ITO N2, JOIN M4 AT BALLITO, PROCEE	MAIN ROAD FROM AMATIKULU, INTO R258, INTO AND ALONG R102 D ALONG M4 TO DURBAN, RIGHT INTO ARGYLE ROAD, LEFT INTO L RIGHT INTO ALICE STREET, LEFT INTO ALBERT STREET TO CARTWI	JMGENI ROAD, RIGHT INTO
12.10	21004R2100F51	0049737 - DURBAN TO NEWCASTLE		
	ALONG N3 AND		STREET, INTO FIRST AVENUE INTO EPSOME ROAD AND TURN INTO O AND ALONG R103, INTO AND ALONG N11 TO NEWCASTLE, TURN I 'CASTLE TAXI RANK AND RETURN.	
	R103, JOIN N3 A	T COLENSO, INTO AND ALONG N3 TO	STREET, INTO KIRKLAND STREET, INTO ALLEN STREET, INTO AND DURBAN, INTO OLD DUTCH ROAD, ALICE STREET	ALONG N11, INTO AND ALONG
12.11			/ED TAXI RANK IN STANGER DIRECT AND RE TURN	
	ROUTE: FROM ( UMHLALI, JOIN I AND RETURN.	CARTWRIGHT FLATS TAXI RANK INTO R102 VIA SHAKASKRAAL TURN INTO (	UMGENI ROAD TURN INTO ARGYLE ROAD AND JOIN M4, INTO AND CHIEF ALBERT LUTHULI STREET INTO BALCOMBE ROAD TO KWA DU	ALONG M4, INTO R214 VIA JKUZA/STANGER TAXI RANK
	RETURN TRIP.			
	INTO R214 VIA L	JMHLALI , INTO AND ALONG M4 TO DU	NTO BALCOMBE ROAD, INTO CHIEF ALBERT LUTHULI STREET, JOIN IRBAN, INTO ARGYLE ROAD, LEFT INTO UMGENI ROAD, RIGHT INTO LEFT INTO ALBERT STREET, INTO CARTWRIGHT FLATS TAXI RANK	LEOPOLD STREET, RIGHT
12.12		0049749 - DURBAN TO MKUZE ED TAXI RANK IN DURBAN TO APPRO <sup>\</sup>	VED TAXI RANK IN MKUZE DIRECT AND RETURN.	
			ROAD TURN INTO ARGYLE ROAD AND JOIN M4 PROCEED TO N2 A' NUE TO MKUZE TAXI RANK AND RETURN.	T BALLITO, INTO AND ALONG
	RETURN			
	RIGHT INTO AR		MAIN ROAD, INTO AND ALONG N2, JOIN M4 AT BALLITO, PROCEED D, RIGHT INTO LEOPOLD STREET, RIGHT INTO WARWICK AVENUE, TAXI RANK.	
12.13		0049743 - DURBAN TO MELMOTH ED TAXI RANKS IN DURBAN TO APPRO	OVED TAXI RANK IN MELMOTH DIRECT AND RETURN.	
			RNE, INTO FIRST AVENUE / STAMFORDHILL ROAD INTO ARGYLE R ALONG R66 TO MELMOTH, INTO AND VICTORIA STREET TO MELMO	
	RETURN			
	DURBAN, RIGHT	FINTO ARGYLE ROAD, LEFT INTO UM	, INTO AND ALONG R66, INTO AND ALONG N2, JOIN M4 AT BALLITO; SENI ROAD, RIGHT INTO LEOPOLD STREET, RIGHT IN TO WARWICK ROAD TO CRABBE STREET TAXI RANK.	
12.14	21004R22071P1	0049740 - DURBAN TO GINGINDLOVU		
	FROM APPROVE	ED TAXI RANK IN DURBAN TO APPRO'	/ED TAXI RANK IN GINGINDLOVU DIRECT AND RETURN	
	ROAD JOIN M4 I	PROCEED TO N2 AT BALLITO, PROCEI	I RANK, INTO OSBORNE STREET, INTO FIRST AVENUE / STAMFORD ED ALONG THE N2 TO R258, INTO AND ALONG R258, INTO AND ALC REET TO GINGINDLOVU TAXI RANK AND RETURN.	
	BALLITO, PROC	EED ALONG M4 TO DURBAN, RIGHT IN	IK INTO MAIN STREET, INTO AND ALONG R102, INTO AND ALONG R ITO ARGYLE ROAD, LEFT INTO UMGENI ROAD, RIGHT INTO LEOPOI I INTO ALBERT STREET, INTO UMGENI ROAD TO CRABBE STREET 1	LD STREET, RIGHT INTO

		transport	GAZETTE
2		Department:	
		Transport	REGION: ALL
	SAUK SAUK	Province of KwaZulu-Natal	REGION. ALL
12.15			KI RANK IN MTUBATUBA DIRECT AND RETURN
	PROCEED TO N	2 AT BALLITO, INTO AND ALONG N2 TO BHOB	ORNE STREET INTO FIRST AVENUE / STAMFORDHILL ROAD INTO ARGYLE ROAD JOIN M4 OZA ROAD (MTUBATUBA) INTO AND ALONG BHOBOZA ROAD, INTO AND ALONG O AND ALONG NYATHI ROAD TO MTUBATUBA TAXI RANK AND RETURN.
	RETURN TRIP.		
	INTO AND ALON INTO UMGENI R	IG BHOBOZA ROAD, INTO AND ALONG N2, JOI	ATHI ROAD, INTO AND ALONG JOHN ROSS ROAD, INTO AND ALONG RIVERVIEW ROAD, IN M4 AT BALLITO, PROCEED ALONG M4 TO DURBAN, RIGHT INTO ARGYLE ROAD, LEFT NTO WARWICK AVENUE, RIGHT INTO ALICE STREET, LEFT INTO ALBERT STREET,
12.16		049752 - DURBAN TO NONGOMA ED TAXI RANK IN DURBAN TO APPROVED TAX	KI RANK IN NONGOMA .
	FORWARD TRIP	<u>'</u>	
	M4 PROCEED TO		)RNE STREET, INTO FIRST AVENUE / STAMFORDHILL ROAD INTO ARGYLE ROAD AND JOIN :6, INTO AND ALONG R66 BY PASSING ESHOWE, INTO AND ALONG R34, TURN TO R66 TO ND RETURN.
	RETURN TRIP.		
	AND ALONG N2,	, JOIN M4 AT BALLITO, PROCEED ALONG M4 T	SSING ULUNDI, INTO AND ALONG R34, INTO AND ALONG R66 BY PASSING ESHOWE, INTO O DURBAN, RIGHT INTO ARGYLE ROAD, LEFT INTO UMGENI ROAD, RIGHT INTO LEOPOLD STREET, LEFT INTO ALBERT STREET, UMGENI ROAD, TO CRABBE STREET TAXI RANK.
12.17	21004R2207BP1	0049733 - DURBAN TO DUNDEE	
	N3 AND PROCE		, INTO FIRST AVENUE JOIN EPSOME ROAD, UMGENI ROAD INTO LEOPOLD STREET JOIN R103, JOIN N11 PROCEED TO R692 TO DUNDEE INTO AND ALONG R68, INTO DUNDEE ) RETURN.
			NTO AND ALONG R692, INTO AND ALONG N11, INTO AND ALONG R103, JOIN N3 AT DAD, ALICE STREET, LEFT INTO ALBERT STREET, UMGENI ROAD TO CRABBE STREET
12.18		0049745 - DURBAN TO BABANANGO ED TAXI RANK IN DURBAN TO APPROVED TAኦ	KI RANK IN BABANANGO DIRECT AND RETURN.
			TURN INTO ARGYLE ROAD AND JOIN M4 PROCEED TO N2 AT BALLITO, INTO AND ALONG G R68 TO TAXI RANK AT BABANANGO AND RETURN.
	RETURN TRIP		
	INTO ARGYLE R		AND ALONG R66, INTO N2, JOIN M4 AT BALLITO; PROCEED ALONG M4 TO DURBAN, RIGHT LEOPOLD STREET, RIGHT INTO WARWICK AVENUE, RIGHT INTO ALICE STREET, LEFT
12.19		0049756 - DURBAN TO VRYHEID ED TAXI RANK IN DURBAN TO APPROVED TA> 9.	KI RANK IN VRYHEID DIRECT AND RETURN
	BALLITO INTO A		ORNE STREET, INTO FIRST AVENUE, STAMFORDHILL ROAD JOIN M4 PROCEED TO N2 AT O AND ALONG R34 VIA MELMOTH AND CONTINUE TO VRYHEID EAST ON R34 JOIN EID TAXI RANK AND RETURN.
	RETURN TRIP.		
	ALONG R66 VIA UMGENI ROAD,	GINGINDLOVU, INTO AND ALONG N2, JOIN M	NTO STRETCH STREET, INTO R34 WEST, INTO AND ALONG R34 VIA MELMOTH, INTO AND 4 AT BALLITO, PROCEED ALONG M4 TO DURBAN, RIGHT INTO ARGYLE ROAD, LEFT INTO WARWICK AVENUE, RIGHT INTO ALICE STREET, LEFT INTO ALBERT STREET, UMGENI
		RIP IS THE FORWARD TRIP IN REVERSE SAVE	AND EXCEPT WHERE ONE WAY STREETS IN CITY AREAS DO NOT ALLOW THIS TO THAT OF THE FORWARD TRIP AND AS PRESCRIBED BY THE RELEVANT LOCAL
12.20	21004R2207TM1	0049736 - DURBAN TO HLUHLUWE	
	N2 AT BALLITO,		, INTO FIRST AVENUE / STAMFORDHILL ROAD INTO ARGYLE ROAD JOIN M4 PROCEED TO INTO MAIN ROAD HLULUWE, INTO HLULUWE TAXI RANK AND RETURN.
	RIGHT INTO ARC		ONG R22, INTO AND ALONG N2, JOIN M4 AT BALLITO; PROCEED ALONG M4 TO DURBAN, T INTO LEOPOLD STREET, RIGHT INTO WARWICK AVENUE, RIGHT INTO ALICE STREET, E STREET TAXI RANK
12.21	21004R2207W31	10049734 - DURBAN TO RICHARDS BAY	
	N2 AT BALLITO,		, INTO FIRST AVENUE / STAMFORDHILL ROAD INTO ARGYLE ROAD JOIN M4 PROCEED TO NG R34 (JOHN ROSS HIGHWAY), INTO AND ALONG BULLION ROAD, INTO KRUGER RAND
	ALONG N2, JOIN	M4 AT BALLITO, PROCEED ALONG M4 TO DU	), INTO AND ALONG BULLION ROAD, ALONG R34 (JOHN ROSS HIGHWAY), INTO AND JRBAN, RIGHT INTO ARGYLE ROAD, LEFT INTO UMGENI ROAD, RIGHT INTO LEOPOLD STREET, LEFT INTO ALBERT STREET, INTO UMGENI ROAD INTO CRABBE STREET TAXI

		transport	GAZETTE
2		Department:	
		Transport	REGION: ALL
	SAUGE SAUG	Province of KwaZulu-Natal	ALGION. ALL
12.22		0049741 - DURBAN TO EMPANGENI ED TAXI RANK IN DURBAN TO APPROVE	D TAXI RANKS IN EMPANGENI DIRECT AND RETURN.
	N2 AT BALLITO,		REET, INTO FIRST AVENUE / STAMFORDHILL ROAD INTO ARGYLE ROAD JOIN M4 PROCEED TO ) ALONG R66 BY PASSING GINGINDLOVU, INTO ALONG R102 TO EMPANGENI, LEFT INTO AND RANK AND RETURN.
	RETURN		
	AND ALONG N2	, JOIN M4 AT BALLITO, PROCEED ALONG	HN ROSS HIGHWAY, RIGHT INTO R102, INTO AND ALONG R66 BY PASSING GINGINDLOVU, INTO 3 MA TO DURBAN, RIGHT INTO ARGYLE ROAD, LEFT INTO UMGENI ROAD, RIGHT INTO LEOPOLD ALICE STREET, LEFT INTO ALBERT STREET, INTO UMGENI ROAD TO CRABBE STREET TAXI
	N2 AT BALLITO,		REET, INTO FIRST AVENUE / STAMFORDHILL ROAD INTO ARGYLE ROAD JOIN M4 PROCEED TO ) ALONG R66 BY PASSING GINGINDLOVU INTO AND ALONG R102, INTO AND ALONG TANNER IL AND RETURN.
	RETURN		
	N2, JOIN M4 AT INTO WARWICK	BALLITO, PROCEED ALONG M4 TO DUR AVENUE, RIGHT INTO ALICE STREET, L	NNER ROAD, INTO AND ALONG R102, INTO AND ALONG R66 BY PASSING GINGINDLOVU, INTO BAN, RIGHT INTO ARGYLE ROAD, INTO UMGENI ROAD, RIGHT INTO LEOPOLD STREET, RIGHT EFT INTO ALBERT STREET, INTO UMGENI ROAD TO CRABBE STREET TAXI RANK.
12.23		10049760 - DURBAN TO WELKOM.	
	HARRISMITH, IN	TO AND ALONG N5 VIA BETHLEHEM, SE	ND ALONG UMGENI ROAD, RIGHT INTO AND ALONG LEOPOLD STREET INTO AND ALONG N3 TO NEKAL, INTO AND ALONG R70 VIA VENTERSBERG, INTO AND ALONG R73 VIA VIRGINIA INTO I ROAD TO TAXI RANK IN WELKOM AND RETURN.
	RETURN TRIP.		
	AND ALONG R7	0 VIA VENTERSBERG, INTO AND ALONG	/ MOTHUSI ROAD, INTO AND ALONG POWER ROAD, INTO AND ALONG R73 VIA VIRGINIA, INTO N5 VIA SENEKAL AND BETHLEHEM, INTO HARRISMITH, INTO AND ALONG N3 TO DURBAN, INTO STREET, INTO CARTWRIGHT FLATS TAXI RANK.
	ALTERNATIVEL	Y: VIA PINETOWN ON RETURN TRIPS TO	DURBAN (DROP PASSENGERS ONLY).
			TOWN INTO AND ALONG OLD MAIN ROAD RIGHT INTO CROMPTON STREET TO M13, JOIN N3 AT ITO OLD DUTCH ROAD, ALICE STREET TO CARTWRIGHT FLATS TAXI RANK.
	NB: RETURN JO		SAVE AND EXCEPT WHERE ONE WAY STREETS IN CITY AREAS DO NOT ALLOW THIS WHER
12.24		UTE SHALL BE AS CLOSE AS POSSIBLE	TO THAT OF THE FORWARD TRIP AND AS PRESCRIBED BY THE RELEVANT LOCAL AUTHORITY
12.24		ED TAXI RANK IN DURBAN TO APPROVE	D TAXI RANK IN QWAQWA DIRECT AND RETURN
	HARRISMITH FF AND RETURN.	ROM HARRISMITH ALONG R712, INTO AN	ND ALONG UMGENI ROAD, INTO AND ALONG LEOPOLD STREET, INTO AND ALONG N3 TO ID ALONG R57 TO PHUTHADITJABA INTO AND ALONG MAMPOI STREET TO QWAQWA TAXI RANH
		YINTO AND ALONG N3 TO R74, INTO A T TO QWAQWA TAXI RANK AND RETUR	NND ALONG R74, TO R712, INTO AND ALONG R712, INTO AND ALONG R57 TO PHUTHADITJABA, N.
	RETURN TRIP.		
	ALONG N3 TO D	OURBAN, INTO OLD DUTCH ROAD, ALICE	MAMPOI STREET, INTO AND ALONG R57, INTO AND ALONG R712 TO HARRISMITH, INTO AND STREET, LEFT INTO ALBERT STREET, INTO CARTWRIGHT FLATS TAXI RANK.
		Y: VIA PINETOWN ON RETURN TRIPS TO	
	M13, JOIN N3 AT CARTWRIGHT F		M13 TO PINETOWN INTO AND ALONG OLD MAIN ROAD RIGHT INTO CROMPTON STREET TO 13 TO DURBAN INTO OLD DUTCH ROAD, ALICE STREET LEFT INTO ALBERT STREET TO
12.25		10049731 - DURBAN TO MAHLABATHINI	
	PROCEED TO N	2 AT BALLITO, INTO AND ALONG N2 TO	REET, INTO FIRST AVENUE / STAMFORDHILL ROAD INTO ARGYLE ROAD AND JOIN M4 R66, INTO AND ALONG R66 BY PASSING ESHOWE, INTO AND ALONG R34, RIGHT INTO AND EET TO ULUNDI TAXI RANK AND RETURN.
	ESHOWE, INTO INTO LEOPOLD STREET TAXI R	AND ALONG N2, JOIN M4 AT BALLITO, P STREET, RIGHT INTO WARWICK AVENU ANK.	REET, INTO AND ALONG R66, INTO AND ALONG R34, INTO AND ALONG R66 BY PASSING ROCEED ALONG M4 TO DURBAN, RIGHT INTO ARGYLE ROAD, LEFT INTO UMGENI ROAD, RIGHT IE, RIGHT INTO ALICE STREET, LEFT INTO ALBERT STREET, INTO UMGENI ROAD TO CRABBE
12.26		0053699 - DURBAN TO GINGINDLOVU	
			ED TAXI RANK IN GINGINDLOVU DIRECT AND RETURN.
	PROCEED TO N		DRNE STREET, INTO FIRST AVENUE/STAMFORDHILL ROAD INTO ARGYLE ROAD JOIN M4 2 TO R258, INTO AND ALONG R258, INTO AND ALONG ROAD R102 TO MAIN STREET, NGINDLOVU TAXI RANK AND RETURN.
	RETURN TRIP.		
	DURBAN, RIGHT		REET, INTO AND ALONG R258, INTO N2, JOIN M4 AT BALLITO; PROCEED ALONG M4 TO ENI ROAD, RIGHT INTO LEOPOLD STREET, RIGHT INTO WARWICK AVENUE, RIGHT INTO ALICE JAD TO CRABBE STREET TAXI RANK.

		transport		GAZETTE
Q		Department:		LGKZNG10-2023-JUN
		Transport		REGION: ALL
	AND AND SALE	Province of KwaZulu-Natal		REGION: ALL
12.27		0049748 - DURBAN TO ESHOWE ED TAXI RANK IN DURBAN TO APPROVE	D TAXI RANK IN ESHOWE DIRECT AND RETUR	RN.
	PROCEED TO N		NE STREET INTO FIRST AVENUE / STAMFORD R66, INTO AND ALONG R66, TO ESHOWE, INT	
	RETURN			
	BALLITO, PROC	EED ALONG M4 TO DURBAN, RIGHT INT	O AND ALONG JOHN ROSS HIGHWAY, INTO AN O ARGYLE ROAD, LEFT INTO UMGENI ROAD, F NTO ALBERT STREET, UMGENI ROAD TO CRAI	
12.28	KZPRERC27280	38 - DURBAN TO STANDERTON.		
	STREET), INTO I INTO LYELL STR MBEKI DRIVE, IN	N3, PASS MOOI RIVER OFF RAMP AND T REET, LYELL STREET BECOMES N11, PA	URN RIGHT TO R103, PASS COLENSO, PASS F	MES INGUCE, RIGHT DAVID WEBSTER (LEOPOLD ROOSBOM OFF RAMP AND TURN RIGHT TO N11, ITREET, PASS VOLKSRUST, RIGHT TO GOVAN JRGER STREET INTO BURGER STREET INTO
	RETURN ROUTE	Ε.		
	TAMBO STREET MENTIONED BE	, LEFT TO N11 OFF RAMP AND TURN LE	D, INTO JOHANNES NKOSI (ALICE STREET), LI	OFF RAMP AND LEFT TO N3, PASS ALL PLACES
12.29	KZPRERC27282	83 - DURBAN TO WITBANK.		
	STREET), INTO I INTO LYELL STR	N3, PASS MOOI RIVER OFF RAMP AND T REET, LYELL STREET BECOMING N11, PA	URN RIGHT TO R103, PASS COLENSO, PASS F ASS LADYSMITH, PASS NEWCASTLE, PASS CH	MES INGUCE, RIGHT DAVID WEBSTER (LEOPOLD ROOSBOM OFF RAMP AND TURN RIGHT TO N11, HARLESTOWN, PASS VOLKSRUST, PASS 'TO BEAUTY AVENUE, TO DUVAN TAXI RANK IN
	RETURN ROUTE	Ξ.		
	AND LEFT TO R	103, PASS ROOSBOM AND COLENSO OF	Y STREET, LEFT TO R544, RIGHT TO M35, LEFT F RAMP AND LEFT TO N3, LEFT TO OLD DUTC MNGENI ROAD, LEFT TO CRABBE STREET TA)	
12.30	KZPRERC27285	77 - DURBAN TO VEREENIGING		
	STREET), INTO I	N3, PASS PIETERMARITZBURG, PASS M	NUE, BECOMES EPSOM ROAD, WHICH BECOM OOI RIVER, PASS HARRISMITH, PASS WARDEL TO VEREENIGING TAXI RANK (RS022) AND RE	
	RETURN ROUTE			
		EFT TO OLD DUTCH ROAD, INTO JOHAN		L ABOVE MENTIONED PLACES THAT ARE ON THE (ALBERT STREET), INTO UMGENI ROAD, LEFT TO

	<b>transport</b> Department:         Transport         Province of KwaZulu-Natal		GAZETTE LGKZNG10-2023-JUN REGION: ALL
1)	Application Number: APP0156976	2)	Gazette Number: LGKZNG10-2023-JUN
3)	Applicant: M KHOZA ID NO. 5901105720084 Association: DURBAN LONG DISTANCE TAXI ASSOCIATION	4)	Applicant Address: 32 UMNGENI ROAD UMNGENI CENTRE KWA-ZULU NATAL 4001
5)	Existing Licence Holder: NOT APPLICABLE ID NO. NOT APPLICABLE	6)	Existing Licence Holder Address: NOT APPLICABLE
7)	Type of application: NEW OPERATING LICENCE	8)	Operating Licence Number: NOTAVAILABLE
))	Vehicle Type: MINIBUS	10)	1 X 15 (SEATED) + 0 (STANDING)
1)	Region: DURBAN CENTRAL		
12.1	ALONG N3 BY PASSING PIETERMARTIZBURG, HARRISMITH TO M TROY STREET, PLAIN STREET, WANDERERS STREET, TO WANDE RETURN TRIP. ROUTE: FROM WANDERERS STREET TAXI RANK INTO PLAIN STR	INTO FIRST AVEN 2 WEST JOHANNE ERERS STREET TA REET, TROY STREI	UE, EPSOME ROAD, UMGENI ROAD, LEOPOLD STREET, INTO AND SBURG, INTO AND ALONG HARROW ROAD, ANDERSON STREET, XI RANK JOHANNESBURG AND RETURN.
2.2	LEFT INTO ALBERT STREET, UMGENI ROAD INTO CRABBE STREE 21004R21004R00049732 - DURBAN TO KRANSKOP		
			ROAD AND JOIN M4 PROCEED TO N2 AT BALLITO, PROCEED ALONG I ROAD KRANSKOP TO KRANSKOP TAXI RANK AND RETURN.
	ALONG M4 TO DURBAN, RIGHT INTO ARGYLE ROAD, LEFT INTO U	G R74 BY PASSIN	G STANGER, INTO AND ALONG N2, JOIN M4 AT BALLITO, PROCEED
	INTO ALICE STREET, LEFT INTO ALBERT STREET TO CARTWRIGH		
12.3	INTO ALICE STREET, LEFT INTO ALBERT STREET TO CARTWRIGH 21004R21004R00049746 - DURBAN TO MANGUZA FROM APPROVED TAXI RANKS IN DURBAN TO APPROVED TAXI R	HT FLATS TAXI RA	NK.
12.3	21004R21004R00049746 - DURBAN TO MANGUZA FROM APPROVED TAXI RANKS IN DURBAN TO APPROVED TAXI R FROM CARTWRIGHT FLATS TAXI RANK INTO UMGENI ROAD TURI	HT FLATS TAXI RA RANKS IN MANGUZ N INTO ARGYLE R	NK.
12.3	21004R21004R00049746 - DURBAN TO MANGUZA FROM APPROVED TAXI RANKS IN DURBAN TO APPROVED TAXI R FROM CARTWRIGHT FLATS TAXI RANK INTO UMGENI ROAD TURI N2, INTO AND ALONG R38, INTO AND ALONG R38 BY PASSING JO TO KWANGWANSE TAXI RANK AND RETURN. RETURN	HT FLATS TAXI RA RANKS IN MANGUZ N INTO ARGYLE R ZINI INTO AND AL LONG R22, INTO / S STREET, LEFT IN	NK. ZA DIRECT AND RETURN. OAD AND JOIN M4 PROCEED TO N2 AT BALLITO, INTO AND ALONG ONG R22 TO KWANGWANASE, INTO MAIN ROAD KWANGWANASE AND ALONG R38 PASSING JOZINI, INTO AND ALONG N2, JOIN M4 AT ITO UMGENI ROAD, RIGHT INTO LEOPOLD STREET, RIGHT INTO
	21004R21004R00049746 - DURBAN TO MANGUZA FROM APPROVED TAXI RANKS IN DURBAN TO APPROVED TAXI R FROM CARTWRIGHT FLATS TAXI RANK INTO UMGENI ROAD TURI NZ, INTO AND ALONG R38, INTO AND ALONG R38 BY PASSING JO TO KWANGWANSE TAXI RANK AND RETURN. RETURN FROM KWANGWANASE TAXI RANK INTO MAIN ROAD, INTO AND A BALLITO, PROCEED ALONG M4 TO DURBAN, RIGHT INTO ARGYLE	HT FLATS TAXI RA RANKS IN MANGUZ N INTO ARGYLE R ZINI INTO AND AL ALONG R22, INTO / E STREET, LEFT IN RT STREET, TO C	NK. ZA DIRECT AND RETURN. OAD AND JOIN M4 PROCEED TO N2 AT BALLITO, INTO AND ALONG ONG R22 TO KWANGWANASE, INTO MAIN ROAD KWANGWANASE AND ALONG R38 PASSING JOZINI, INTO AND ALONG N2, JOIN M4 AT ITO UMGENI ROAD, RIGHT INTO LEOPOLD STREET, RIGHT INTO ARTWRIGHT FLATS TAXI RANK.
	21004R21004R00049746 - DURBAN TO MANGUZA FROM APPROVED TAXI RANKS IN DURBAN TO APPROVED TAXI R FROM CARTWRIGHT FLATS TAXI RANK INTO UMGENI ROAD TURI N2, INTO AND ALONG R38, INTO AND ALONG R38 BY PASSING JO TO KWANGWANSE TAXI RANK AND RETURN. RETURN FROM KWANGWANASE TAXI RANK INTO MAIN ROAD, INTO AND A BALLITO, PROCEED ALONG M4 TO DURBAN, RIGHT INTO AND A BALLITO, PROCEED ALONG M4 TO DURBAN, RIGHT INTO AND R WARWICK AVENUE, RIGHT INTO ALICE STREET, LEFT INTO ALBE 21004R21004R00049751 - DURBAN TO PONGOLA	HT FLATS TAXI RA RANKS IN MANGUZ N INTO ARGYLE R ZINI INTO AND AL LONG R22, INTO / E STREET, LEFT IN RT STREET, LEFT IN RT STREET, TO C	NK. ZA DIRECT AND RETURN. OAD AND JOIN M4 PROCEED TO N2 AT BALLITO, INTO AND ALONG ONG R22 TO KWANGWANASE, INTO MAIN ROAD KWANGWANASE AND ALONG R38 PASSING JOZINI, INTO AND ALONG N2, JOIN M4 AT ITO UMGENI ROAD, RIGHT INTO LEOPOLD STREET, RIGHT INTO ARTWRIGHT FLATS TAXI RANK.
_	21004R21004R00049746 - DURBAN TO MANGUZA FROM APPROVED TAXI RANKS IN DURBAN TO APPROVED TAXI R FROM CARTWRIGHT FLATS TAXI RANK INTO UMGENI ROAD TURI N2, INTO AND ALONG R38, INTO AND ALONG R38 BY PASSING JO TO KWANGWANSE TAXI RANK AND RETURN. RETURN FROM KWANGWANASE TAXI RANK INTO MAIN ROAD, INTO AND A BALLITO, PROCEED ALONG M4 TO DURBAN, RIGHT INTO AND A BALLITO, PROCEED ALONG M4 TO DURBAN, RIGHT INTO AND A BALLITO, PROCEED ALONG M4 TO DURBAN, RIGHT INTO AND A BALLITO, PROCEED ALONG M4 TO DURBAN, RIGHT INTO AND A BALLITO, PROCEED ALONG M4 TO DURBAN, RIGHT INTO ALBE 21004R21004R00049751 - DURBAN TO PONGOLA APPROVED TAXI RANKS IN DURBAN TO APPROVED TAXI RANKS FROM CARTWRIGHT FLATS TAXI RANK, INTO UMGENI ROAD, INT	HT FLATS TAXI RA RANKS IN MANGUZ N INTO ARGYLE R ZINI INTO AND AL LONG R22, INTO / E STREET, LEFT IN RT STREET, LEFT IN RT STREET, TO C	NK. ZA DIRECT AND RETURN. OAD AND JOIN M4 PROCEED TO N2 AT BALLITO, INTO AND ALONG ONG R22 TO KWANGWANASE, INTO MAIN ROAD KWANGWANASE AND ALONG R38 PASSING JOZINI, INTO AND ALONG N2, JOIN M4 AT ITO UMGENI ROAD, RIGHT INTO LEOPOLD STREET, RIGHT INTO ARTWRIGHT FLATS TAXI RANK.
	21004R21004R00049746 - DURBAN TO MANGUZA FROM APPROVED TAXI RANKS IN DURBAN TO APPROVED TAXI R FROM CARTWRIGHT FLATS TAXI RANK INTO UMGENI ROAD TURI N2, INTO AND ALONG R38, INTO AND ALONG R38 BY PASSING JO TO KWANGWANSE TAXI RANK AND RETURN. RETURN FROM KWANGWANASE TAXI RANK INTO MAIN ROAD, INTO AND A BALLITO, PROCEED ALONG M4 TO DURBAN, RIGHT INTO ARGYLE WARWICK AVENUE, RIGHT INTO ALICE STREET, LEFT INTO ALBE 21004R21004R00049751 - DURBAN TO PONGOLA APPROVED TAXI RANKS IN DURBAN TO APPROVED TAXI RANKS FROM CARTWRIGHT FLATS TAXI RANK, INTO UMGENI ROAD, INTO PONGOLA, TURNING INTO PONGOLA TAXI RANK AND RETURN.	HT FLATS TAXI RA RANKS IN MANGUZ N INTO ARGYLE R ZINI INTO ANG AL STREET, LEFT IN RT STREET, LEFT IN RT STREET, TO C IN PONGOLA DIRE O ARGYLE ROAD	NK. ZA DIRECT AND RETURN. OAD AND JOIN M4 PROCEED TO N2 AT BALLITO, INTO AND ALONG ONG R22 TO KWANGWANASE, INTO MAIN ROAD KWANGWANASE AND ALONG R38 PASSING JOZINI, INTO AND ALONG N2, JOIN M4 AT ITO UMGENI ROAD, RIGHT INTO LEOPOLD STREET, RIGHT INTO ARTWRIGHT FLATS TAXI RANK. ECT AND RETURN. JOIN M4 PROCEED TO N2 AT BALLITO, INTO AND ALONG N2 TO D ALONG M4 TO DURBAN, RIGHT INTO ARGYLE ROAD, LEFT INTO
12.4	21004R21004R00049746 - DURBAN TO MANGUZA FROM APPROVED TAXI RANKS IN DURBAN TO APPROVED TAXI R FROM CARTWRIGHT FLATS TAXI RANK INTO UMGENI ROAD TURI NZ, INTO AND ALONG R38, INTO AND ALONG R38 BY PASSING JO TO KWANGWANSE TAXI RANK AND RETURN. RETURN FROM KWANGWANASE TAXI RANK INTO MAIN ROAD, INTO AND A BALLITO, PROCEED ALONG M4 TO DURBAN, RIGHT INTO ARGYLE WARWICK AVENUE, RIGHT INTO ALICE STREET, LEFT INTO ALBE 21004R21004R00049751 - DURBAN TO PONGOLA APPROVED TAXI RANKS IN DURBAN TO APPROVED TAXI RANKS FROM CARTWRIGHT FLATS TAXI RANK, INTO UMGENI ROAD, INTO PONGOLA, TURNING INTO PONGOLA TAXI RANK AND RETURN. RETURN FROM PONGOLA TAXI RANK, INTO AND ALONG N2, JOIN M4 AT B/ UMGENI ROAD, RIGHT INTO LEOPOLD STREET, RIGHT INTO WAR	HT FLATS TAXI RA RANKS IN MANGUZ N INTO ARGYLE R ZINI INTO AND AL ALONG R22, INTO A STREET, LEFT IN RT STREET, LEFT IN RT STREET, TO C IN PONGOLA DIRE O ARGYLE ROAD ALLITO, PROCEEL WICK AVENUE, RI	NK. ZA DIRECT AND RETURN. OAD AND JOIN M4 PROCEED TO N2 AT BALLITO, INTO AND ALONG ONG R22 TO KWANGWANASE, INTO MAIN ROAD KWANGWANASE AND ALONG R38 PASSING JOZINI, INTO AND ALONG N2, JOIN M4 AT JTO UMGENI ROAD, RIGHT INTO LEOPOLD STREET, RIGHT INTO ARTWRIGHT FLATS TAXI RANK. ECT AND RETURN. JOIN M4 PROCEED TO N2 AT BALLITO, INTO AND ALONG N2 TO D ALONG M4 TO DURBAN, RIGHT INTO ARGYLE ROAD, LEFT INTO GHT INTO ALICE STREET LEFT INTO ALBERT STREET, INTO
12.4	21004R21004R00049746 - DURBAN TO MANGUZA FROM APPROVED TAXI RANKS IN DURBAN TO APPROVED TAXI R FROM CARTWRIGHT FLATS TAXI RANK INTO UMGENI ROAD TURI NZ, INTO AND ALONG R38, INTO AND ALONG R38 BY PASSING JO TO KWANGWANSE TAXI RANK AND RETURN. RETURN FROM KWANGWANASE TAXI RANK INTO MAIN ROAD, INTO AND A BALLITO, PROCEED ALONG M4 TO DURBAN, RIGHT INTO ARGYLE WARWICK AVENUE, RIGHT INTO ALICE STREET, LEFT INTO ALBE 21004R21004R00049751 - DURBAN TO PONGOLA APPROVED TAXI RANKS IN DURBAN TO APPROVED TAXI RANKS FROM CARTWRIGHT FLATS TAXI RANK, INTO UMGENI ROAD, INT PONGOLA, TURNING INTO PONGOLA TAXI RANK AND RETURN. RETURN FROM PONGOLA TAXI RANK, INTO AND ALONG N2, JOIN M4 AT B/ UMGENI ROAD, RIGHT INTO LEOPOLD STREET, RIGHT INTO WAR CARTWRIGHT FLATS TAXI RANK. 21004R21004R00049757 - DURBAN TO FICKSBURG FROM APPROVED TAXI RANK IN DURBAN TO APPROVED TAXI RA FROM PONGOLA TAXI RANK, INTO AND ALONG N2, JOIN M4 AT B/ UMGENI ROAD, RIGHT INTO LEOPOLD STREET, RIGHT INTO WAR CARTWRIGHT FLATS TAXI RANK.	HT FLATS TAXI RA RANKS IN MANGUZ N INTO ARGYLE R ZINI INTO AND AL STREET, LEFT IN RT STREET, LEFT IN RT STREET, LEFT IN RT STREET, TO C IN PONGOLA DIRE O ARGYLE ROAD ALLITO, PROCEEL WICK AVENUE, RI NK IN FICKSBURG S UMGENI ROAD F FOURIESBERG, I	NK. ZA DIRECT AND RETURN. OAD AND JOIN M4 PROCEED TO N2 AT BALLITO, INTO AND ALONG ONG R22 TO KWANGWANASE, INTO MAIN ROAD KWANGWANASE AND ALONG R38 PASSING JOZINI, INTO AND ALONG N2, JOIN M4 AT ITO UMGENI ROAD, RIGHT INTO LEOPOLD STREET, RIGHT INTO ARTWRIGHT FLATS TAXI RANK. ECT AND RETURN. JOIN M4 PROCEED TO N2 AT BALLITO, INTO AND ALONG N2 TO O ALONG M4 TO DURBAN, RIGHT INTO ARGYLE ROAD, LEFT INTO GHT INTO ALICE STREET LEFT INTO ALBERT STREET, INTO GHT CALLOR STREET LEFT INTO ALBERT STREET, INTO S DIRECT AND RETURN EIGHT INTO AND ALONG LEOPOLD STREET INTO AND ALONG N3 TO
2.4	21004R21004R00049746 - DURBAN TO MANGUZA FROM APPROVED TAXI RANKS IN DURBAN TO APPROVED TAXI R FROM CARTWRIGHT FLATS TAXI RANK INTO UMGENI ROAD TURI N2, INTO AND ALONG R38, INTO AND ALONG R38 BY PASSING JO TO KWANGWANSE TAXI RANK AND RETURN. RETURN FROM KWANGWANASE TAXI RANK INTO MAIN ROAD, INTO AND A BALLITO, PROCEED ALONG MA TO DURBAN, RIGHT INTO AND A BALLITO, PROCEED ALONG MA TO DURBAN, RIGHT INTO ARGYLE WARWICK AVENUE, RIGHT INTO ALICE STREET, LEFT INTO ALBE 21004R21004R00049751 - DURBAN TO PONGOLA APPROVED TAXI RANKS IN DURBAN TO APPROVED TAXI RANKS FROM CARTWRIGHT FLATS TAXI RANK, INTO UMGENI ROAD, INT PONGOLA, TURNING INTO PONGOLA TAXI RANK AND RETURN. RETURN FROM PONGOLA TAXI RANK, INTO AND ALONG N2, JOIN M4 AT EX UMGENI ROAD, RIGHT INTO LEOPOLD STREET, RIGHT INTO WAR CARTWRIGHT FLATS TAXI RANK.	HT FLATS TAXI RA RANKS IN MANGUZ N INTO ARGYLE R ZINI INTO AND AL STREET, LEFT IN RT STREET, LEFT IN RT STREET, LEFT IN RT STREET, TO C IN PONGOLA DIRE O ARGYLE ROAD ALLITO, PROCEEL WICK AVENUE, RI NK IN FICKSBURG S UMGENI ROAD F FOURIESBERG, I	NK. ZA DIRECT AND RETURN. OAD AND JOIN M4 PROCEED TO N2 AT BALLITO, INTO AND ALONG ONG R22 TO KWANGWANASE, INTO MAIN ROAD KWANGWANASE AND ALONG R38 PASSING JOZINI, INTO AND ALONG N2, JOIN M4 AT ITO UMGENI ROAD, RIGHT INTO LEOPOLD STREET, RIGHT INTO ARTWRIGHT FLATS TAXI RANK. ECT AND RETURN. JOIN M4 PROCEED TO N2 AT BALLITO, INTO AND ALONG N2 TO O ALONG M4 TO DURBAN, RIGHT INTO ARGYLE ROAD, LEFT INTO GHT INTO ALICE STREET LEFT INTO ALBERT STREET, INTO GHTECT AND RETURN S DIRECT AND RETURN
12.4	21004R21004R00049746 - DURBAN TO MANGUZA FROM APPROVED TAXI RANKS IN DURBAN TO APPROVED TAXI R FROM CARTWRIGHT FLATS TAXI RANK INTO UMGENI ROAD TURI N2, INTO AND ALONG R38, INTO AND ALONG R38 BY PASSING JO TO KWANGWANSE TAXI RANK AND RETURN. RETURN FROM KWANGWANASE TAXI RANK INTO MAIN ROAD, INTO AND A BALLITO, PROCEED ALONG MA TO DURBAN, RIGHT INTO AND A BALLITO, PROCEED ALONG MA TO DURBAN, RIGHT INTO ARDYLE WARWICK AVENUE, RIGHT INTO ALICE STREET, LEFT INTO ALBE 21004R21004R00049751 - DURBAN TO PONGOLA APPROVED TAXI RANKS IN DURBAN TO APPROVED TAXI RANKS FROM CARTWRIGHT FLATS TAXI RANK, INTO UMGENI ROAD, INT PONGOLA, TURNING INTO PONGOLA TAXI RANK AND RETURN. RETURN FROM PONGOLA TAXI RANK, INTO AND ALONG N2, JOIN M4 AT EX UMGENI ROAD, RIGHT INTO LEOPOLD STREET, RIGHT INTO WAR CARTWRIGHT FLATS TAXI RANK. 21004R21004R00049757 - DURBAN TO FICKSBURG FROM APPROVED TAXI RANK IN DURBAN TO APPROVED TAXI RA FORWARD TRIP ROUTE: FROM CARTWRIGHT FLATS TAXI RANK IN TO AND ALONG R711 VIA AND ALONG TOORN STREET TO TAXI RANK INF ICKSBURG AND FICKSBURG AND FICKSBURG AND FICKSBURG TAXI RANK INF INFO AND ALONG R711 VIA AND ALONG TOORN STREET TO TAXI RANK INF INFO SUCH TAXI RANG FOR RETURN TRIP. ROUTE: FROM FICKSBURG TAXI RANK INTO AND ALONG TOORN	HT FLATS TAXI RA RANKS IN MANGUZ N INTO ARGYLE R ZINI INTO ANGYLE R STREET, LEFT IN RT STREET, LEFT IN RT STREET, LEFT IN N PONGOLA DIRE O ARGYLE ROAD ALLITO, PROCEEL WICK AVENUE, RI NK IN FICKSBURG G UMGENI ROAD F FOURIESBERG, I RETURN.	NK. ZA DIRECT AND RETURN. OAD AND JOIN M4 PROCEED TO N2 AT BALLITO, INTO AND ALONG ONG R22 TO KWANGWANASE, INTO MAIN ROAD KWANGWANASE AND ALONG R38 PASSING JOZINI, INTO AND ALONG N2, JOIN M4 AT ITO UMGENI ROAD, RIGHT INTO LEOPOLD STREET, RIGHT INTO ARTWRIGHT FLATS TAXI RANK. ECT AND RETURN. JOIN M4 PROCEED TO N2 AT BALLITO, INTO AND ALONG N2 TO O ALONG M4 TO DURBAN, RIGHT INTO ARGYLE ROAD, LEFT INTO GHT INTO ALICE STREET LEFT INTO ALBERT STREET, INTO
12.4	21004R21004R00049746 - DURBAN TO MANGUZA FROM APPROVED TAXI RANKS IN DURBAN TO APPROVED TAXI R FROM CARTWRIGHT FLATS TAXI RANK INTO UMGENI ROAD TURI NZ, INTO AND ALONG R38, INTO AND ALONG R38 BY PASSING JO TO KWANGWANSE TAXI RANK AND RETURN. RETURN FROM KWANGWANASE TAXI RANK AND RETURN. RETURN FROM KWANGWANASE TAXI RANK INTO MAIN ROAD, INTO AND A BALLITO, PROCEED ALONG M4 TO DURBAN, RIGHT INTO ARGYLE WARWICK AVENUE, RIGHT INTO ALICE STREET, LEFT INTO ALBE 21004R21004R00049751 - DURBAN TO PONGOLA APPROVED TAXI RANKS IN DURBAN TO APPROVED TAXI RANKS FROM CARTWRIGHT FLATS TAXI RANK, INTO UMGENI ROAD, INT PONGOLA, TURNING INTO PONGOLA TAXI RANK AND RETURN. RETURN FROM PONGOLA TAXI RANK, INTO AND ALONG N2, JOIN M4 AT B/ UMGENI ROAD, RIGHT INTO LEOPOLD STREET, RIGHT INTO WAR CARTWRIGHT FLATS TAXI RANK. 21004R21004R00049757 - DURBAN TO FICKSBURG FROM APPROVED TAXI RANK IN DURBAN TO APPROVED TAXI RA FORWARD TRIP ROUTE: FROM CARTWRIGHT FLATS TAXI RANK INTO AND ALONG R711 VIA AND ALONG TAXI RANK IN DURBAN TO APPROVED TAXI RA FORWARD TRIP ROUTE: FROM CARTWRIGHT FLATS TAXI RANK INTO AND ALONG R711 VIA AND ALONG TOORN STREET TO TAXI RANK INTO AND ALONG TOORN FICKSBURG, INTO AND ALONG R712 TO HARRISMITH INTO AND A STREET, INTO CARTWRIGHT FLATS TAXI RANK INTO AND ALONG TOORN FICKSBURG, INTO AND ALONG R712 TO HARRISMITH INTO AND A STREET, INTO CARTWRIGHT FLATS TAXI RANK.	HT FLATS TAXI RA RANKS IN MANGUZ N INTO ARGYLE R ZINI INTO ANGYLE R STREET, LEFT IN RT STREET, LEFT IN RT STREET, LEFT IN N PONGOLA DIRE O ARGYLE ROAD ALLITO, PROCEEL WICK AVENUE, RI LING N FICKSBURG G UMGENI ROAD F FOURIESBERG, I RETURN. STREET, INTO MO ALONG N3 TO DUR (DROP PASSENG PINETOWN INTO /	NK. ZA DIRECT AND RETURN. OAD AND JOIN M4 PROCEED TO N2 AT BALLITO, INTO AND ALONG ONG R22 TO KWANGWANASE, INTO MAIN ROAD KWANGWANASE AND ALONG R38 PASSING JOZINI, INTO AND ALONG N2, JOIN M4 AT ITO UMGENI ROAD, RIGHT INTO LEOPOLD STREET, RIGHT INTO ARTWRIGHT FLATS TAXI RANK. ECT AND RETURN. JOIN M4 PROCEED TO N2 AT BALLITO, INTO AND ALONG N2 TO D ALONG M4 TO DURBAN, RIGHT INTO ARGYLE ROAD, LEFT INTO GHT INTO ALICE STREET LEFT INTO ALBERT STREET, INTO S DIRECT AND RETURN RIGHT INTO AND ALONG LEOPOLD STREET INTO AND ALONG N3 TO NTO AND ALONG R26 TO FICKSBURG, INTO AND ALONG R711 VIA BAD, INTO OLD DUTCH ROAD, ALICE STREET, LEFT INTO ALBERT ERS ONLY): ND ALONG OLD MAIN ROAD RIGHT INTO CROMPTON STREET TO
2.4	21004R21004R00049746 - DURBAN TO MANGUZA FROM APPROVED TAXI RANKS IN DURBAN TO APPROVED TAXI R FROM CARTWRIGHT FLATS TAXI RANK INTO UMGENI ROAD TURI N2, INTO AND ALONG R38, INTO AND ALONG R38 BY PASSING JO TO KWANGWANSE TAXI RANK AND RETURN. RETURN FROM KWANGWANASE TAXI RANK INTO MAIN ROAD, INTO AND A BALLITO, PROCEED ALONG MA TO DURBAN, RIGHT INTO ARGYLE WARWICK AVENUE, RIGHT INTO ALICE STREET, LEFT INTO ALBE 21004R21004R00049751 - DURBAN TO PONGOLA APPROVED TAXI RANKS IN DURBAN TO APPROVED TAXI RANKS FROM CARTWRIGHT FLATS TAXI RANK, INTO UMGENI ROAD, INT- PONGOLA, TURNING INTO PONGOLA TAXI RANK AND RETURN. RETURN FROM PONGOLA TAXI RANK, INTO AND ALONG N2, JOIN M4 AT B/ UMGENI ROAD, RIGHT INTO LEOPOLD STREET, RIGHT INTO WAR CARTWRIGHT FLATS TAXI RANK. 21004R21004R00049757 - DURBAN TO FICKSBURG FROM APPROVED TAXI RANK. IN DURBAN TO APPROVED TAXI RA FORM APPROVED TAXI RANK. 21004R21004R00049757 - DURBAN TO FICKSBURG FROM APPROVED TAXI RANK. 21004R21004R00049757 - DURBAN TO FICKSBURG FROM APPROVED TAXI RANK. IN DURBAN TO APPROVED TAXI RA FORWARD TRIP ROUTE: FROM CARTWRIGHT FLATS TAXI RANK INTO AND ALONG 711 VIA AND ALONG TOORN STREET TO TAXI RANK INTO AND ALONG TOORN FICKSBURG, NITO AND ALONG R712, INTO AND ALONG TOORN FICKSBURG, NITO AND ALONG R712 TO HARRISMITH INTO AND ALONG RETURN TRIP. ROUTE: FROM FICKSBURG TAXI RANK INTO AND ALONG TOORN FICKSBURG, INTO AND ALONG R712 TO HARRISMITH INTO AND ALONG ATTWRIGHT FLATS TAXI RANK. ALTERNATIVELY: VIA PINETOWN ON RETURN TRIPS TO DURBAN FROM FICKSBURG TAXI RANKTO N3 INTO AND ALONG N3 TO DUR CARTWRIGHT FLATS TAXI RANK ALTERNATIVELY: VIA PINETOWN ON RETURN TRIPS TO DURBAN FROM FICKSBURG TAXI RANK O PASSENGERS TO BE PICKED UP IN PINETOWN. 21004R210048700149761 - CHARTER SERVICE:	HT FLATS TAXI RA RANKS IN MANGUZ N INTO ARGYLE R ZINI INTO ANGYLE R ZINI INTO ANGYLE R STREET, LEFT IN RT STREET, LEFT IN RT STREET, LEFT IN N PONGOLA DIRE O ARGYLE ROAD ALLITO, PROCEED WICK AVENUE, RI UNK IN FICKSBURG S UMGENI ROAD F RETURN. STREET, INTO MC LONG N3 TO DUR (DROP PASSENG PINETOWN INTO / RBAN, INTO OLD D	NK. ZA DIRECT AND RETURN. OAD AND JOIN M4 PROCEED TO N2 AT BALLITO, INTO AND ALONG ONG R22 TO KWANGWANASE, INTO MAIN ROAD KWANGWANASE AND ALONG R38 PASSING JOZINI, INTO AND ALONG N2, JOIN M4 AT ITO UMGENI ROAD, RIGHT INTO LEOPOLD STREET, RIGHT INTO ARTWRIGHT FLATS TAXI RANK. ECT AND RETURN. JOIN M4 PROCEED TO N2 AT BALLITO, INTO AND ALONG N2 TO O ALONG M4 TO DURBAN, RIGHT INTO ARGYLE ROAD, LEFT INTO GHT INTO ALICE STREET LEFT INTO ALBERT STREET, INTO GIRECT AND RETURN RIGHT INTO AND ALONG LEOPOLD STREET INTO AND ALONG N3 TO NTO AND ALONG R26 TO FICKSBURG, INTO AND ALONG R711 VIA ECABE STREET INTO AND ALONG R26, INTO AND ALONG R711 VIA ERS ONLY): AND ALONG OLD MAIN ROAD RIGHT INTO CROMPTON STREET TO UTCH ROAD, ALICE STREET LEFT INTO ALBERT STREET TO UTCH ROAD, ALICE STREET LEFT INTO ALBERT STREET TO
12.3 12.4 12.5 12.6 12.7	21004R21004R00049746 - DURBAN TO MANGUZA FROM APPROVED TAXI RANKS IN DURBAN TO APPROVED TAXI R FROM CARTWRIGHT FLATS TAXI RANK INTO UMGENI ROAD TURI NZ, INTO AND ALONG R38, INTO AND ALONG R38 BY PASSING JO TO KWANGWANSE TAXI RANK AND RETURN. RETURN FROM KWANGWANASE TAXI RANK INTO MAIN ROAD, INTO AND A BALLTO, PROCEED ALONG MA TO DURBAN, RIGHT INTO ARDYLE WARWICK AVENUE, RIGHT INTO ALICE STREET, LEFT INTO ALBE 21004R21004R00049751 - DURBAN TO PONGOLA APPROVED TAXI RANKS IN DURBAN TO APPROVED TAXI RANKS FROM CARTWRIGHT FLATS TAXI RANK, INTO UMGENI ROAD, INT PONGOLA, TURNING INTO PONGOLA TAXI RANK AND RETURN. RETURN FROM PONGOLA TAXI RANK, INTO AND ALONG R2, JOIN M4 AT B/ UMGENI ROAD, RIGHT INTO LEOPOLD STREET, RIGHT INTO WAR CARTWRIGHT FLATS TAXI RANK. INTO JONGOLA TAXI RANK AND RETURN FROM PONGOLA TAXI RANK, INTO AND ALONG N2, JOIN M4 AT B/ UMGENI ROAD, RIGHT INTO LEOPOLD STREET, RIGHT INTO WAR CARTWRIGHT FLATS TAXI RANK. IN DURBAN TO APPROVED TAXI RA FORM APPROVED TAXI RANK IN DURBAN TO APPROVED TAXI RA FORWARD TRIP ROUTE: FROM CARTWRIGHT FLATS TAXI RANK INTO AND ALONG R711 VIA AND ALONG TOORN STREET TO TAXI RANK INTO AND ALONG TOORN FICKSBURG INTO AND ALONG R712 TO HARRISMITH INTO AND ALONG R711 VIA AND ALONG TOORN STREET TO TAXI RANK IN FICKSBURG AND F RETURN TRIP. ROUTE: FROM FICKSBURG TAXI RANK INTO AND ALONG TOORN FICKSBURG TAXI RANKTO N3 INTO AND ALONG TOORN FROM FICKSBURG TAXI RANKTO N3 INTO AND ALONG M13 TO M13, JOIN N3 AT PARADISE VALLEY INTO AND ALONG M13 TO M13, JOIN N3 AT PARADISE VALLEY INTO AND ALONG M13 TO M13, JOIN N3 AT PARADISE VALLEY INTO AND ALONG N3 TO DUR CARTWRIGHT FLATS TAXI RANK NO PASSENGERS TO BE PICKED UP IN PINETOWN.	HT FLATS TAXI RA RANKS IN MANGUZ N INTO ARGYLE R ZINI INTO ARGYLE R STREET, LEFT IN RT STREET, LEFT IN RT STREET, LEFT IN N PONGOLA DIRE O ARGYLE ROAD ALLITO, PROCEED WICK AVENUE, RI UNK IN FICKSBURG S UMGENI ROAD F RETURN. STREET, INTO MC LONG N3 TO DUR (DROP PASSENG INTO OLD D PICKING UP OR SE T, INTO FIRST AVE	NK. ZA DIRECT AND RETURN. OAD AND JOIN M4 PROCEED TO N2 AT BALLITO, INTO AND ALONG ONG R22 TO KWANGWANASE, INTO MAIN ROAD KWANGWANASE AND ALONG R38 PASSING JOZINI, INTO AND ALONG N2, JOIN M4 AT ITO UMGENI ROAD, RIGHT INTO LEOPOLD STREET, RIGHT INTO ARTWRIGHT FLATS TAXI RANK. ECT AND RETURN. JOIN M4 PROCEED TO N2 AT BALLITO, INTO AND ALONG N2 TO D ALONG M4 TO DURBAN, RIGHT INTO ARGYLE ROAD, LEFT INTO GHT INTO ALICE STREET LEFT INTO ALBERT STREET, INTO GIRECT AND RETURN RIGHT INTO AND ALONG LEOPOLD STREET INTO AND ALONG N3 TO NTO AND ALONG R26 TO FICKSBURG, INTO AND ALONG R711 VIA BAN, INTO OLD DUTCH ROAD, ALICE STREET, LEFT INTO ALBERT ERS ONLY): AND ALONG OLD MAIN ROAD RIGHT INTO CROMPTON STREET TO UTCH ROAD, ALICE STREET LEFT INTO ALBERT STREET TO TITING DOWN OF PASSENGERS EN ROUTE. ENUE / STAMFORDHILL ROAD INTO ARGYLE ROAD JOIN M4

		transport		GAZETTE
2		Department:	_	
		Transport		
	August Augus	Province of KwaZulu-Na	atal	REGION: ALL
12.8	21004R2100BF1	0049739 - DURBAN TO LADYSMITH	/ EMNAMBITHI	
			IE STREET INTO FIRST AVENUE, JOIN EPSOME RO/ 13 AT COLENSO JOIN N11 INTO LADYSMITH AND TU	
	OLD DUTCH RO	AD, ALICE STREET, LEFT INTO ALB	ET, INTO N11, INTO AND ALONG R103, JOIN N3 AT C ERT STREET, UMGENI ROAD TO CRABBE STREET	
12.9			ROVED TAXI RANK IN MANDINI DIRECT AND RETURI	N
	ALONG N2 UNTI		TO UMGENI ROAD TURN INTO ARGYLE ROAD AND . DARNALL TO R102, INTO AND ALONG R102 TO R25 NI TAXI RANK AND RETURN.	
	RETURN TRIP.			
	ALONG R245, IN	TO N2, JOIN M4 AT BALLITO, PROC	NG MAIN ROAD FROM AMATIKULU, INTO R258, INTO EED ALONG M4 TO DURBAN, RIGHT INTO ARGYLE E, RIGHT INTO ALICE STREET, LEFT INTO ALBERT S	ROAD, LEFT INTO UMGENI ROAD, RIGHT INTO
12.10	21004R2100F51	0049737 - DURBAN TO NEWCASTLE		
	ALONG N3 AND	PROCEED TO R103 AT COLENSO I	IE STREET, INTO FIRST AVENUE INTO EPSOME RO/ NTO AND ALONG R103, INTO AND ALONG N11 TO NI EWCASTLE TAXI RANK AND RETURN.	
			ER STREET, INTO KIRKLAND STREET, INTO ALLEN S TO DURBAN, INTO OLD DUTCH ROAD, ALICE STREE	
12.11			ROVED TAXI RANK IN STANGER DIRECT AND RE TU	RN
			TO UMGENI ROAD TURN INTO ARGYLE ROAD AND . O CHIEF ALBERT LUTHULI STREET INTO BALCOMBI	
	RETURN TRIP.			
	INTO R214 VIA U	JMHLALI , INTO AND ALONG M4 TO	K INTO BALCOMBE ROAD, INTO CHIEF ALBERT LUT DURBAN, INTO ARGYLE ROAD, LEFT INTO UMGENI ET LEFT INTO ALBERT STREET, INTO CARTWRIGHT	ROAD, RIGHT INTO LEOPOLD STREET, RIGHT
12.12		0049749 - DURBAN TO MKUZE ED TAXI RANK IN DURBAN TO APPF	ROVED TAXI RANK IN MKUZE DIRECT AND RETURN.	
			ENI ROAD TURN INTO ARGYLE ROAD AND JOIN M4 VENUE TO MKUZE TAXI RANK AND RETURN.	PROCEED TO N2 AT BALLITO, INTO AND ALONG
	RETURN			
	RIGHT INTO AR	AXI RANK INTO EAGLE AVENUE, IN GYLE ROAD, LEFT INTO UMGENI R ERT STREET TO CARTWRIGHT FLA	ITO MAIN ROAD, INTO AND ALONG N2, JOIN M4 AT E DAD, RIGHT INTO LEOPOLD STREET, RIGHT INTO W TS TAXI RANK.	BALLITO, PROCEED ALONG M4 TO DURBAN, VARWICK AVENUE, RIGHT INTO ALICE STREET,
12.13		0049743 - DURBAN TO MELMOTH ED TAXI RANKS IN DURBAN TO APF	PROVED TAXI RANK IN MELMOTH DIRECT AND RET	URN.
			BORNE, INTO FIRST AVENUE / STAMFORDHILL ROA ID ALONG R66 TO MELMOTH, INTO AND VICTORIA S	
	RETURN			
	DURBAN, RIGHT	INTO ARGYLE ROAD, LEFT INTO U	ET, INTO AND ALONG R66, INTO AND ALONG N2, JC JMGENI ROAD, RIGHT INTO LEOPOLD STREET, RIGI NI ROAD TO CRABBE STREET TAXI RANK.	
12.14		0049740 - DURBAN TO GINGINDLO\		
			ROVED TAXI RANK IN GINGINDLOVU DIRECT AND R	
	ROAD JOIN M4 I	PROCEED TO N2 AT BALLITO, PRO	AXI RANK, INTO OSBORNE STREET, INTO FIRST AV CEED ALONG THE N2 TO R258, INTO AND ALONG R STREET TO GINGINDLOVU TAXI RANK AND RETURN	258, INTO AND ALONG ROAD R102 TO MAIN
	BALLITO, PROC	EED ALONG M4 TO DURBAN, RIGH	RANK INTO MAIN STREET, INTO AND ALONG R102, I T INTO ARGYLE ROAD, LEFT INTO UMGENI ROAD, F EFT INTO ALBERT STREET, INTO UMGENI ROAD TO	RIGHT INTO LEOPOLD STREET, RIGHT INTO

		transport		GAZETTE
235		Department:		
R		Transport		LGKZNG10-2023-JUN
	STATUTE SUIT	Province of KwaZulu-Natal		REGION: ALL
12.15		0049747 - DURBAN TO MTUBATUBA ED TAXI RANK IN DURBAN TO APPROVED TAXI RAI	NK IN MTUBATUBA DIRECT AND RETU	RN
	PROCEED TO N2	CRABBE STREET TAXI RANK, LEFT INTO OSBORNE 2 AT BALLITO, INTO AND ALONG N2 TO BHOBOZA AD, INTO AND ALONG JOHN ROSS ROAD, INTO ANI	ROAD (MTUBATUBA) INTO AND ALONG	G BHOBOZA ROAD, INTO AND ALONG
	RETURN TRIP.			
	INTO AND ALON INTO UMGENI R	ITUBATUBA TAXI RANK, INTO AND ALONG NYATHI G BHOBOZA ROAD, INTO AND ALONG N2, JOIN M4 OAD, RIGHT INTO LEOPOLD STREET, RIGHT INTO TO CRABBE STREET TAXI RANK	AT BALLITO, PROCEED ALONG M4 TO	DURBAN, RIGHT INTO ARGYLE ROAD, LEFT
12.16		049752 - DURBAN TO NONGOMA ED TAXI RANK IN DURBAN TO APPROVED TAXI RAI	NK IN NONGOMA .	
	FORWARD TRIP			
	M4 PROCEED TO	CRABBE STREET TAXI RANK LEFT INTO OSBORNE O N2 AT BALLITO, INTO AND ALONG N2 TO R66, IN VASSING ULUNDI TO NONGOMA TAXI RANK AND RI	TO AND ALONG R66 BY PASSING ESH	
	RETURN TRIP.			
	AND ALONG N2,	NONGOMA TAXI RANK, TURN INTO R66 BY PASSIN JOIN M4 AT BALLITO, PROCEED ALONG M4 TO DU INTO WARWICK AVENUE, RIGHT INTO ALICE STRE	IRBAN, RIGHT INTO ARGYLE ROAD, LE	EFT INTO UMGENI ROAD, RIGHT INTO LEOPOLD
12.17	21004R2207BP10	0049733 - DURBAN TO DUNDEE		
	N3 AND PROCEE	STREET TAXI RANK, INTO OSBORNE STREET, INTO ED ALONG N3 TO R103 AT COLENSO, ALONG R103 ICTORIA STREET TAXI RANK IN DUNDEE AND RET	, JOIN N11 PROCEED TO R692 TO DU	
		A STREET TAXI RANK INTO AND ALONG R68, INTO A AND ALONG N3 TO DURBAN, OLD DUTCH ROAD, A		
12.18		0049745 - DURBAN TO BABANANGO ED TAXI RANK IN DURBAN TO APPROVED TAXI RAI	NK IN BABANANGO DIRECT AND RETU	JRN.
		IGHT FLATS TAXI RANK INTO UMGENI ROAD TURN INTO AND ALONG R66, LEFT INTO AND ALONG R6		
	RETURN TRIP			
	INTO ARGYLE R	IGO TAXI RANK INTO AND ALONG R68, INTO AND A OAD, LEFT INTO UMGENI ROAD, RIGHT INTO LEOF TREET, TO CARTWRIGHT FLATS TAXI RANK.		
12.19		0049756 - DURBAN TO VRYHEID ED TAXI RANK IN DURBAN TO APPROVED TAXI RAI	NK IN VRYHEID DIRECT AND RETURN	
	BALLITO INTO A	CRABBE STREET TAXI RANK LEFT INTO OSBORNE ND ALONG N2, TO R66 VIA GINGINDLOVU INTO AN ET AND TURN AT BOCRET STREET TO VRYHEID T.	D ALONG R34 VIA MELMOTH AND COI	
	RETURN TRIP.			
	ALONG R66 VIA UMGENI ROAD,	/RYHEID TAXI RANK INTO BOCRET STREET, INTO : GINGINDLOVU, INTO AND ALONG N2, JOIN M4 AT I RIGHT INTO LEOPOLD STREET, RIGHT INTO WARV BE STREET TAXI RANK.	BALLITO, PROCEED ALONG M4 TO DU	RBAN, RIGHT INTO ARGYLE ROAD, LEFT INTO
		URNEY RIP IS THE FORWARD TRIP IN REVERSE SAVE AND HE ROUTE SHALL BE AS CLOSE AS POSSIBLE TO "		
12.20	21004R2207TM1	0049736 - DURBAN TO HLUHLUWE		
	N2 AT BALLITO,	STREET TAXI RANK, INTO OSBORNE STREET, INTO INTO AND ALONG N2 TO R22 AT HLUHLUWE INTO		
	RIGHT INTO ARC	E TAXI RANK, INTO MAIN ROAD, INTO AND ALONG GYLE ROAD, LEFT INTO UMGENI ROAD, RIGHT INT ERT STREET, INTO UMGENI ROAD TO CRABBE STF	O LEOPOLD STREET, RIGHT INTO WA	
12.21	21004R2207W31	0049734 - DURBAN TO RICHARDS BAY		
	N2 AT BALLITO,	STREET TAXI RANK, INTO OSBORNE STREET, INT( INTO AND ALONG N2 TO R34, INTO AND ALONG R3 RDSBAY TAXI RANK AND RETURN.		
	ALONG N2, JOIN	SBAY TAXI RANK, INTO KRUGER RAND ROAD, INT I M4 AT BALLITO, PROCEED ALONG M4 TO DURBA INTO WARWICK AVENUE, RIGHT INTO ALICE STRE	N, RIGHT INTO ARGYLE ROAD, LEFT II	NTO UMGENI ROAD, RIGHT INTO LEOPOLD

		transport	GAZETTE
2		Department:	
		Transport Province of KwaZulu-Natal	REGION: ALL
1	State -		
12.22		0049741 - DURBAN TO EMPANGENI ED TAXI RANK IN DURBAN TO APPROVED TA	AXI RANKS IN EMPANGENI DIRECT AND RETURN.
	N2 AT BALLITO,	STREET TAXI RANK, INTO OSBORNE STREE INTO AND ALONG N2 TO R66, INTO AND ALO OSS HIGHWAY TO EMPANGENI "A" TAXI RAN	T, INTO FIRST AVENUE / STAMFORDHILL ROAD INTO ARGYLE ROAD JOIN M4 PROCEED TO DNG R66 BY PASSING GINGINDLOVU, INTO ALONG R102 TO EMPANGENI, LEFT INTO AND IK AND RETURN.
	RETURN		
	AND ALONG N2	, JOIN M4 AT BALLITO, PROCEED ALONG M4	ROSS HIGHWAY, RIGHT INTO R102, INTO AND ALONG R66 BY PASSING GINGINDLOVU, INTO TO DURBAN, RIGHT INTO ARGYLE ROAD, LEFT INTO UMGENI ROAD, RIGHT INTO LEOPOLD E STREET, LEFT INTO ALBERT STREET, INTO UMGENI ROAD TO CRABBE STREET TAXI
	N2 AT BALLITO,		T, INTO FIRST AVENUE / STAMFORDHILL ROAD INTO ARGYLE ROAD JOIN M4 PROCEED TO DNG R66 BY PASSING GINGINDLOVU INTO AND ALONG R102, INTO AND ALONG TANNER ND RETURN.
	RETURN		
	N2, JOIN M4 AT INTO WARWICK	BALLITO, PROCEED ALONG M4 TO DURBAN, AVENUE, RIGHT INTO ALICE STREET, LEFT	R ROAD, INTO AND ALONG R102, INTO AND ALONG R66 BY PASSING GINGINDLOVU, INTO , RIGHT INTO ARGYLE ROAD, INTO UMGENI ROAD, RIGHT INTO LEOPOLD STREET, RIGHT INTO ALBERT STREET, INTO UMGENI ROAD TO CRABBE STREET TAXI RANK.
12.23		0049760 - DURBAN TO WELKOM.	
	HARRISMITH, IN	ITO AND ALONG N5 VIA BETHLEHEM, SENEK	LONG UMGENI ROAD, RIGHT INTO AND ALONG LEOPOLD STREET INTO AND ALONG N3 TO (AL, INTO AND ALONG R70 VIA VENTERSBERG, INTO AND ALONG R73 VIA VIRGINIA INTO AD TO TAXI RANK IN WELKOM AND RETURN.
	RETURN TRIP.		
	AND ALONG R7		)THUSI ROAD, INTO AND ALONG POWER ROAD, INTO AND ALONG R73 VIA VIRGINIA, INTO VIA SENEKAL AND BETHLEHEM, INTO HARRISMITH, INTO AND ALONG N3 TO DURBAN, INTO EET, INTO CARTWRIGHT FLATS TAXI RANK.
	ALTERNATIVEL	Y: VIA PINETOWN ON RETURN TRIPS TO DU	RBAN (DROP PASSENGERS ONLY).
			VN INTO AND ALONG OLD MAIN ROAD RIGHT INTO CROMPTON STREET TO M13, JOIN N3 AT DLD DUTCH ROAD, ALICE STREET TO CARTWRIGHT FLATS TAXI RANK.
	NB: RETURN JO THE RETURN TH	RIP IS THE FORWARD TRIP IN REVERSE SAV	/E AND EXCEPT WHERE ONE WAY STREETS IN CITY AREAS DO NOT ALLOW THIS WHER THAT OF THE FORWARD TRIP AND AS PRESCRIBED BY THE RELEVANT LOCAL AUTHORITY.
12.24	21004R7203CE1	0049759 - DURBAN TO QWA QWA ED TAXI RANK IN DURBAN TO APPROVED TA	XXI RANK IN QWAQWA DIRECT AND RETURN
			LONG UMGENI ROAD, INTO AND ALONG LEOPOLD STREET, INTO AND ALONG N3 TO LONG R57 TO PHUTHADITJABA INTO AND ALONG MAMPOI STREET TO QWAQWA TAXI RANK
		YINTO AND ALONG N3 TO R74, INTO AND A T TO QWAQWA TAXI RANK AND RETURN.	ALONG R74, TO R712, INTO AND ALONG R712, INTO AND ALONG R57 TO PHUTHADITJABA,
	RETURN TRIP.		
			IPOI STREET, INTO AND ALONG R57, INTO AND ALONG R712 TO HARRISMITH, INTO AND REET, LEFT INTO ALBERT STREET, INTO CARTWRIGHT FLATS TAXI RANK.
	ALTERNATIVEL	Y: VIA PINETOWN ON RETURN TRIPS TO DUI	RBAN (DROP PASSENGERS ONLY).
	M13, JOIN N3 AT CARTWRIGHT F		TO PINETOWN INTO AND ALONG OLD MAIN ROAD RIGHT INTO CROMPTON STREET TO D DURBAN INTO OLD DUTCH ROAD, ALICE STREET LEFT INTO ALBERT STREET TO
12.25	FROM CRABBE PROCEED TO N		T, INTO FIRST AVENUE / STAMFORDHILL ROAD INTO ARGYLE ROAD AND JOIN M4 INTO AND ALONG R66 BY PASSING ESHOWE, INTO AND ALONG R34, RIGHT INTO AND TO ULUNDI TAXI RANK AND RETURN.
	ESHOWE, INTO	AND ALONG N2, JOIN M4 AT BALLITO, PROC STREET, RIGHT INTO WARWICK AVENUE, R	, INTO AND ALONG R66, INTO AND ALONG R34, INTO AND ALONG R66 BY PASSING EED ALONG M4 TO DURBAN, RIGHT INTO ARGYLE ROAD, LEFT INTO UMGENI ROAD, RIGHT IGHT INTO ALICE STREET, LEFT INTO ALBERT STREET, INTO UMGENI ROAD TO CRABBE
12.26	2206LS22071P1	0053699 - DURBAN TO GINGINDLOVU	
	FROM APPROVE	ED TAXI RANK IN DURBAN TO APPROVED TA	AXI RANK IN GINGINDLOVU DIRECT AND RETURN.
	PROCEED TO N		E STREET, INTO FIRST AVENUE/STAMFORDHILL ROAD INTO ARGYLE ROAD JOIN M4 R258, INTO AND ALONG R258, INTO AND ALONG ROAD R102 TO MAIN STREET, IDLOVU TAXI RANK AND RETURN.
	RETURN TRIP.		
	DURBAN, RIGHT		T, INTO AND ALONG R258, INTO N2, JOIN M4 AT BALLITO; PROCEED ALONG M4 TO COAD, RIGHT INTO LEOPOLD STREET, RIGHT INTO WARWICK AVENUE, RIGHT INTO ALICE TO CRABBE STREET TAXI RANK.

		<b>transport</b> Department: Transport Province of KwaZulu-Nata	d	GAZETTE LGKZNG10-2023-JUN REGION: ALL
12.27	FROM APPROVE	STREET TAXI RANK, LEFT INTO OSBOI	O R66, INTO AND ALONG R66, TO ESHOWE,	ETURN. ORDHILL ROAD INTO ARGYLE ROAD JOIN M4 , INTO AND ALONG JOHN ROSS HIGHWAY, INTO
	BALLITO, PROCI	EED ALONG M4 TO DURBAN, RIGHT IN		O AND ALONG R66, INTO AND ALONG N2, JOIN M4 AT AD, RIGHT INTO LEOPOLD STREET, RIGHT INTO CRABBE STREET TAXI RANK.
12.28	FROM OSBORNI STREET), INTO I INTO LYELL STR MBEKI DRIVE, IN BURGER STREE	N3, PASS MOOI RIVER OFF RAMP AND REET, LYELL STREET BECOMES N11, F ITO R23 PASS PERDEKOP, R23 BECOM IT INTO BURGER STREET TAXI RANK.	) TURN RIGHT TO R103, PASS COLENSO, PA PASS NEWCASTLE, LEFT TO ADELADE TAMB MES R546, RIGHT TO VRY STREET, RIGHT T	ECOMES INGUCE, RIGHT DAVID WEBSTER (LEOPOLD SS ROOSBOM OFF RAMP AND TURN RIGHT TO N11, BO STREET, PASS VOLKSRUST, RIGHT TO GOVAN O BURGER STREET INTO BURGER STREET INTO
	TAMBO STREET MENTIONED BE	RTON TAXI RANK IN BURGER STREET, , LEFT TO N11 OFF RAMP AND TURN L	LEFT TO R103, PASS ROOSBOM AND COLEN DAD, INTO JOHANNES NKOSI (ALICE STREE	) VRY STREET, LEFT TO R23, RIGHT TO ADELADE NSO OFF RAMP AND LEFT TO N3, PASS ALL PLACES T), LEFT TO INGCUCE (ALBERT STREET), INTO
12.29	KZPRERC27282	83 - DURBAN TO WITBANK.		
	STREET), INTO I INTO LYELL STR	N3, PASS MOOI RIVER OFF RAMP AND REET, LYELL STREET BECOMING N11,	TURN RIGHT TO R103, PASS COLENSO, PA PASS LADYSMITH, PASS NEWCASTLE, PAS	ECOMES INGUCE, RIGHT DAVID WEBSTER (LEOPOLD SS ROOSBOM OFF RAMP AND TURN RIGHT TO N11, IS CHARLESTOWN, PASS VOLKSRUST, PASS IGHT TO BEAUTY AVENUE, TO DUVAN TAXI RANK IN
	RETURN ROUTE			
	AND LEFT TO R	103, PASS ROOSBOM AND COLENSO (		LEFT TO N17, RIGHT TO M35, INTO N11 OFF RAMP JUTCH ROAD, INTO JOHANNES NKOSI (ALICE T TAXI RANK.
12.30	KZPRERC27285	77 - DURBAN TO VEREENIGING		
	STREET), INTO I	N3, PASS PIETERMARITZBURG, PASS		ECOMES INGUCE, RIGHT DAVID WEBSTER (LEOPOLD RDEN, LEFT TO R54, LEFT TO R42, RIGHT TO D RETURN ON THE SAME ROUTE.
	RETURN ROUTE	<u> </u>		
		EFT TO OLD DUTCH ROAD, INTO JOHA		SS ALL ABOVE MENTIONED PLACES THAT ARE ON THE GUCE (ALBERT STREET), INTO UMGENI ROAD, LEFT TO

	Department:		GAZETTE LGKZNG10-2023-JUN
5	Transport Province of KwaZulu-Natal		REGION: ALL
)	Application Number: APP0156979	2)	Gazette Number: LGKZNG10-2023-JUN
)	Applicant: M KHOZA ID NO. 5901105720084	4)	Applicant Address: 32 UMNGENI ROAD
	Association: DURBAN LONG DISTANCE TAXI ASSOCIATION		UMNGENI CENTRE KWA-ZULU NATAL 4001
)	Existing Licence Holder: NOT APPLICABLE ID NO. NOT APPLICABLE	6)	Existing Licence Holder Address: NOT APPLICABLE
)	Type of application: NEW OPERATING LICENCE	8)	Operating Licence Number: NOTAVAILABLE
)	Vehicle Type: MINIBUS Region: DURBAN CENTRAL	10)	1 X 15 (SEATED) + 0 (STANDING)
1) 2.1	21004R11008Z10049758 - DURBAN TO JOHANNESBURG		
	FROM APPROVED TAXI RANK IN DURBAN TO WANDERERS STREET, JOH		
	ROUTE: FROM CRABBE STREET / OSBORNE STREET TAXI RANK INTO FI ALONG N3 BY PASSING PIETERMARTIZBURG, HARRISMITH TO M2 WEST TROY STREET, PLAIN STREET, WANDERERS STREET, TO WANDERERS	<b>JOHANNES</b>	SBURG, INTO AND ALONG HARROW ROAD, ANDERSON STREET,
	RETURN TRIP.		
	ROUTE: FROM WANDERERS STREET TAXI RANK INTO PLAIN STREET, TH AND ALONG M2 EAST, INTO AND ALONG N3 PASSING HARRISMITH, AND LEFT INTO ALBERT STREET, UMGENI ROAD INTO CRABBE STREET / OSI	PIETERMA	RITZBURG TO DURBAN, INTO OLD DUTCH ROAD, ALICE STREET,
2.2	21004R21004R00049732 - DURBAN TO KRANSKOP FROM CARTWRIGHT FLATS TAXI RANK, INTO UMGENI ROAD TURN INTO N2 INTO AND ALONG R74 BY PASSING STANGER TO KRANSKOP, RIGHT	D ARGYLE R INTO MAIN	OAD AND JOIN M4 PROCEED TO N2 AT BALLITO, PROCEED ALONG ROAD KRANSKOP TO KRANSKOP TAXI RANK AND RETURN.
	FROM KRANSKOP TAXI RANK, INTO MAIN ROAD, INTO AND ALONG R74 E ALONG M4 TO DURBAN, RIGHT INTO ARGYLE ROAD, LEFT INTO UMGENI INTO ALICE STREET, LEFT INTO ALBERT STREET TO CARTWRIGHT FLAT	I ROAD, RIG	HT INTO LEOPOLD STREET, RIGHT INTO WARWICK AVENUE, RIGH
2.3	21004R21004R00049746 - DURBAN TO MANGUZA FROM APPROVED TAXI RANKS IN DURBAN TO APPROVED TAXI RANKS I	IN MANGUZ	A DIRECT AND RETURN.
	FROM CARTWRIGHT FLATS TAXI RANK INTO UMGENI ROAD TURN INTO N2, INTO AND ALONG R38, INTO AND ALONG R38 BY PASSING JOZINI INT TO KWANGWANSE TAXI RANK AND RETURN.		
	RETURN		
	FROM KWANGWANASE TAXI RANK INTO MAIN ROAD, INTO AND ALONG I BALLITO, PROCEED ALONG M4 TO DURBAN, RIGHT INTO ARGYLE STREI WARWICK AVENUE, RIGHT INTO ALICE STREET, LEFT INTO ALBERT STR	ET, LEFT IN	TO UMGENI ROAD, RIGHT INTO LEOPOLD STREET, RIGHT INTO
2.4	21004R21004R00049751 - DURBAN TO PONGOLA APPROVED TAXI RANKS IN DURBAN TO APPROVED TAXI RANKS IN PON	IGOLA DIRE	CT AND RETURN.
	FROM CARTWRIGHT FLATS TAXI RANK, INTO UMGENI ROAD, INTO ARGY PONGOLA, TURNING INTO PONGOLA TAXI RANK AND RETURN.	YLE ROAD J	OIN M4 PROCEED TO N2 AT BALLITO, INTO AND ALONG N2 TO
	RETURN		
	RETURN FROM PONGOLA TAXI RANK, INTO AND ALONG N2, JOIN M4 AT BALLITO, UMGENI ROAD, RIGHT INTO LEOPOLD STREET, RIGHT INTO WARWICK A CARTWRIGHT FLATS TAXI RANK.		
2.5	FROM PONGOLA TAXI RANK, INTO AND ALONG N2, JOIN M4 AT BALLITO, UMGENI ROAD, RIGHT INTO LEOPOLD STREET, RIGHT INTO WARWICK A	AVENUE, RIC	GHT INTO ALICE STREET LEFT INTO ALBERT STREET, INTO
2.5	FROM PONGOLA TAXI RANK, INTO AND ALONG N2, JOIN M4 AT BALLITO, UMGENI ROAD, RIGHT INTO LEOPOLD STREET, RIGHT INTO WARWICK A CARTWRIGHT FLATS TAXI RANK. 21004R21004R00049757 - DURBAN TO FICKSBURG FROM APPROVED TAXI RANK IN DURBAN TO APPROVED TAXI RANK IN F	AVENUE, RIG FICKSBURG ENI ROAD RI IESBERG, IN	GHT INTO ALICE STREET LEFT INTO ALBERT STREET, INTO DIRECT AND RETURN GHT INTO AND ALONG LEOPOLD STREET INTO AND ALONG N3 TO
2.5	FROM PONGOLA TAXI RANK, INTO AND ALONG N2, JOIN M4 AT BALLITO, UMGENI ROAD, RIGHT INTO LEOPOLD STREET, RIGHT INTO WARWICK A CARTWRIGHT FLATS TAXI RANK. 21004R21004R00049757 - DURBAN TO FICKSBURG FROM APPROVED TAXI RANK IN DURBAN TO APPROVED TAXI RANK IN F FORWARD TRIP ROUTE: FROM CARTWRIGHT FLATS TAXI RANK INTO AND ALONG UMGE HARRISMITH INTO AND ALONG R712, INTO AND ALONG R711 VIA FOURI	AVENUE, RIG FICKSBURG ENI ROAD RI IESBERG, IN	GHT INTO ALICE STREET LEFT INTO ALBERT STREET, INTO DIRECT AND RETURN GHT INTO AND ALONG LEOPOLD STREET INTO AND ALONG N3 TO
2.5	FROM PONGOLA TAXI RANK, INTO AND ALONG N2, JOIN M4 AT BALLITO, UMGENI ROAD, RIGHT INTO LEOPOLD STREET, RIGHT INTO WARWICK A CARTWRIGHT FLATS TAXI RANK. 21004R21004R00049757 - DURBAN TO FICKSBURG FROM APPROVED TAXI RANK IN DURBAN TO APPROVED TAXI RANK IN F FORWARD TRIP ROUTE: FROM CARTWRIGHT FLATS TAXI RANK INTO AND ALONG UMGE HARRISMITH INTO AND ALONG R712, INTO AND ALONG R711 VIA FOURI AND ALONG TOORN STREET TO TAXI RANK IN FICKSBURG AND RETURN	FICKSBURG FICKSBURG ENI ROAD RI IESBERG, IN N.	GHT INTO ALICE STREET LEFT INTO ALBERT STREET, INTO DIRECT AND RETURN GHT INTO AND ALONG LEOPOLD STREET INTO AND ALONG N3 TO ITO AND ALONG R26 TO FICKSBURG, INTO MC CABE STREET, INTO
2.5	FROM PONGOLA TAXI RANK, INTO AND ALONG N2, JOIN M4 AT BALLITO, UMGENI ROAD, RIGHT INTO LEOPOLD STREET, RIGHT INTO WARWICK A CARTWRIGHT FLATS TAXI RANK. 21004R21004R200049757 - DURBAN TO FICKSBURG FROM APPROVED TAXI RANK IN DURBAN TO APPROVED TAXI RANK IN F FORWARD TRIP ROUTE: FROM CARTWRIGHT FLATS TAXI RANK INTO AND ALONG UMGE HARRISMITH INTO AND ALONG R712, INTO AND ALONG R711 VIA FOURI AND ALONG TOORN STREET TO TAXI RANK IN FICKSBURG AND RETURN RETURN TRIP. ROUTE: FROM FICKSBURG TAXI RANK INTO AND ALONG TOORN STREE FICKSBURG, INTO AND ALONG R712 TO HARRISMITH INTO AND ALONG TOORN STREE	AVENUE, RIC FICKSBURG ENI ROAD RI IESBERG, IN N. T, INTO MC N3 TO DURI PASSENGE DWN INTO A	GHT INTO ALICE STREET LEFT INTO ALBERT STREET, INTO DIRECT AND RETURN GHT INTO AND ALONG LEOPOLD STREET INTO AND ALONG N3 TO ITO AND ALONG R26 TO FICKSBURG, INTO MC CABE STREET, INTO CABE STREET INTO AND ALONG R26, INTO AND ALONG R711 VIA SAN, INTO OLD DUTCH ROAD, ALICE STREET, LEFT INTO ALBERT ERS ONLY): ND ALONG OLD MAIN ROAD RIGHT INTO CROMPTON STREET TO
	FROM PONGOLA TAXI RANK, INTO AND ALONG N2, JOIN M4 AT BALLITO, UMGENI ROAD, RIGHT INTO LEOPOLD STREET, RIGHT INTO WARWICK A CARTWRIGHT FLATS TAXI RANK. 21004R21004R200049757 - DURBAN TO FICKSBURG FROM APPROVED TAXI RANK IN DURBAN TO APPROVED TAXI RANK IN F FORWARD TRIP ROUTE: FROM CARTWRIGHT FLATS TAXI RANK INTO AND ALONG UMGE HARRISMITH INTO AND ALONG R712, INTO AND ALONG R711 VIA FOURI AND ALONG TOORN STREET TO TAXI RANK IN FICKSBURG AND RETURN RETURN TRIP. ROUTE: FROM FICKSBURG TAXI RANK INTO AND ALONG TOORN STREE FICKSBURG, INTO AND ALONG R712 TO HARRISMITH INTO AND ALONG I STREET, INTO CARTWRIGHT FLATS TAXI RANK. ALTERNATIVELY: VIA PINETOWN ON RETURN TRIPS TO DURBAN (DROP FROM FICKSBURG TAXI RANKTO N3 INTO AND ALONG M13 TO PINETO M13, JOIN N3 AT PARADISE VALLEY INTO AND ALONG N3 TO DURBAN, IN CARTWRIGHT FLATS TAXI RANK.	AVENUE, RIG FICKSBURG ENI ROAD RI ESBERG, IN N. T, INTO MC N3 TO DURI PASSENGE DWN INTO A NTO OLD DU	GHT INTO ALICE STREET LEFT INTO ALBERT STREET, INTO DIRECT AND RETURN GHT INTO AND ALONG LEOPOLD STREET INTO AND ALONG N3 TO ITO AND ALONG R26 TO FICKSBURG, INTO AND ALONG R711 VIA CABE STREET INTO AND ALONG R26, INTO AND ALONG R711 VIA BAN, INTO OLD DUTCH ROAD, ALICE STREET, LEFT INTO ALBERT ERS ONLY): ND ALONG OLD MAIN ROAD RIGHT INTO CROMPTON STREET TO JTCH ROAD, ALICE STREET LEFT INTO ALBERT STREET TO
2.5 2.6 2.7	FROM PONGOLA TAXI RANK, INTO AND ALONG N2, JOIN M4 AT BALLITO, UMGENI ROAD, RIGHT INTO LEOPOLD STREET, RIGHT INTO WARWICK A CARTWRIGHT FLATS TAXI RANK. 21004R21004R00049757 - DURBAN TO FICKSBURG FROM APPROVED TAXI RANK IN DURBAN TO APPROVED TAXI RANK IN F FORWARD TRIP ROUTE: FROM CARTWRIGHT FLATS TAXI RANK INTO AND ALONG UMGE HARRISMITH INTO AND ALONG R712, INTO AND ALONG R711 VIA FOURI AND ALONG TOORN STREET TO TAXI RANK IN FICKSBURG AND RETURN RETURN TRIP. ROUTE: FROM FICKSBURG TAXI RANK INTO AND ALONG TOORN STREE FICKSBURG, INTO AND ALONG R712 TO HARRISMITH INTO AND ALONG I STREET, INTO CARTWRIGHT FLATS TAXI RANK INTO AND ALONG TOORN STREE FICKSBURG, INTO AND ALONG R712 TO HARRISMITH INTO AND ALONG I STREET, INTO CARTWRIGHT FLATS TAXI RANK. ALTERNATIVELY: VIA PINETOWN ON RETURN TRIPS TO DURBAN (DROP FROM FICKSBURG TAXI RANKTO N3 INTO AND ALONG M13 TO PINETO M13, JOIN N3 AT PARADISE VALLEY INTO AND ALONG N3 TO DURBAN, IN CARTWRIGHT FLATS TAXI RANK. D PASSENGERS TO BE PICKED UP IN PINETOWN. 21004R21004R00049761 - CHARTER SERVICE:	AVENUE, RIG FICKSBURG ENI ROAD RI ESBERG, IN N. T, INTO MC N3 TO DURI PASSENGE PASSENGE DWN INTO A NTO OLD DU G UP OR SET	GHT INTO ALICE STREET LEFT INTO ALBERT STREET, INTO DIRECT AND RETURN GHT INTO AND ALONG LEOPOLD STREET INTO AND ALONG N3 TO ITO AND ALONG R26 TO FICKSBURG, INTO AND ALONG R711 VIA CABE STREET INTO AND ALONG R26, INTO AND ALONG R711 VIA BAN, INTO OLD DUTCH ROAD, ALICE STREET, LEFT INTO ALBERT ERS ONLY): IND ALONG OLD MAIN ROAD RIGHT INTO CROMPTON STREET TO JTCH ROAD, ALICE STREET LEFT INTO ALBERT STREET TO ITING DOWN OF PASSENGERS EN ROUTE. NUE / STAMFORDHILL ROAD INTO ARGYLE ROAD JOIN M4

		transport		GAZETTE
Q2		Department:		LGKZNG10-2023-JUN
		Transport Province of KwaZulu-Nata	al	REGION: ALL
40.0				
12.8		0049739 - DURBAN TO LADYSMITH/ EI		AD, UMGENI ROAD INTO LEOPOLD STREET, JOIN
				IRN AT QUEEN STREET TO LADYSMITH TAXI RANK
			INTO N11, INTO AND ALONG R103, JOIN N3 AT C RT STREET, UMGENI ROAD TO CRABBE STREET	OLENSO, INTO AND ALONG N3 TO DURBAN, INTO TAXI RANK.
12.9			VED TAXI RANK IN MANDINI DIRECT AND RETUR	2N
	ALONG N2 UNTI		ARNALL TO R102, INTO AND ALONG R102 TO R2	JOIN M4 PROCEED TO N2 AT BALLITO, INTO AND 58 INTO MANDINI, INTO AND ALONG MAIN ROAD
	RETURN TRIP.			
	ALONG R245, IN	ITO N2, JOIN M4 AT BALLITO, PROCEE	S MAIN ROAD FROM AMATIKULU, INTO R258, INT ED ALONG M4 TO DURBAN, RIGHT INTO ARGYLE RIGHT INTO ALICE STREET, LEFT INTO ALBERT \$	ROAD, LEFT INTO UMGENI ROAD, RIGHT INTO
12.10	21004R2100F51	0049737 - DURBAN TO NEWCASTLE		
	ALONG N3 AND		O AND ALONG R103, INTO AND ALONG N11 TO N	AD AND TURN INTO LEOPOLD STREET, INTO AND IEWCASTLE, TURN INTO ALLEN STREET, INTO
			STREET, INTO KIRKLAND STREET, INTO ALLEN DURBAN, INTO OLD DUTCH ROAD, ALICE STRE	STREET, INTO AND ALONG N11, INTO AND ALONG ET
12.11			VED TAXI RANK IN STANGER DIRECT AND RE TU	JRN
	ROUTE: FROM ( UMHLALI, JOIN I AND RETURN.	CARTWRIGHT FLATS TAXI RANK INTO R102 VIA SHAKASKRAAL TURN INTO C	UMGENI ROAD TURN INTO ARGYLE ROAD AND CHIEF ALBERT LUTHULI STREET INTO BALCOMB	JOIN M4, INTO AND ALONG M4, INTO R214 VIA E ROAD TO KWA DUKUZA/STANGER TAXI RANK
	RETURN TRIP.			
	INTO R214 VIA L	JMHLALI , INTO AND ALONG M4 TO DU	NTO BALCOMBE ROAD, INTO CHIEF ALBERT LUT JRBAN, INTO ARGYLE ROAD, LEFT INTO UMGEN LEFT INTO ALBERT STREET, INTO CARTWRIGH	
12.12		0049749 - DURBAN TO MKUZE ED TAXI RANK IN DURBAN TO APPRO'	VED TAXI RANK IN MKUZE DIRECT AND RETURN	I.
			I ROAD TURN INTO ARGYLE ROAD AND JOIN M4 ENUE TO MKUZE TAXI RANK AND RETURN.	PROCEED TO N2 AT BALLITO, INTO AND ALONG
	RETURN			
	RIGHT INTO AR		) MAIN ROAD, INTO AND ALONG N2, JOIN M4 AT I D, RIGHT INTO LEOPOLD STREET, RIGHT INTO V TAXI RANK.	
12.13		0049743 - DURBAN TO MELMOTH ED TAXI RANKS IN DURBAN TO APPRO	OVED TAXI RANK IN MELMOTH DIRECT AND RET	URN.
				AD INTO ARGYLE ROAD JOIN M4 PROCEED TO N2 STREET TO MELMOTH TAXI RANK AND RETURN.
	RETURN			
	DURBAN, RIGHT	FINTO ARGYLE ROAD, LEFT INTO UM	, INTO AND ALONG R66, INTO AND ALONG N2, JC GENI ROAD, RIGHT INTO LEOPOLD STREET, RIG ROAD TO CRABBE STREET TAXI RANK.	DIN M4 AT BALLITO; PROCEED ALONG M4 TO SHT IN TO WARWICK AVENUE, RIGHT INTO ALICE
12.14	21004R22071P1	0049740 - DURBAN TO GINGINDLOVU		
			VED TAXI RANK IN GINGINDLOVU DIRECT AND R	
	ROAD JOIN M4 I	PROCEED TO N2 AT BALLITO, PROCE	KI RANK, INTO OSBORNE STREET, INTO FIRST AV ED ALONG THE N2 TO R258, INTO AND ALONG F REET TO GINGINDLOVU TAXI RANK AND RETURN	R258, INTO AND ALONG ROAD R102 TO MAIN
	BALLITO, PROC	EED ALONG M4 TO DURBAN, RIGHT IN	NK INTO MAIN STREET, INTO AND ALONG R102, NTO ARGYLE ROAD, LEFT INTO UMGENI ROAD, F T INTO ALBERT STREET, INTO UMGENI ROAD TC	RIGHT INTO LEOPOLD STREET, RIGHT INTO

		<b>transport</b> Department: Transport <b>Province of KwaZulu-Nata</b>		GAZETTE LGKZNG10-2023-JUN REGION: ALL
12.15			TAXI RANK IN MTUBATUBA DIRECT AND RET	URN
	PROCEED TO N	2 AT BALLITO, INTO AND ALONG N2 TO BE	SBORNE STREET INTO FIRST AVENUE / STAM HOBOZA ROAD (MTUBATUBA) INTO AND ALON INTO AND ALONG NYATHI ROAD TO MTUBATU	
	RETURN TRIP.			
	INTO AND ALON INTO UMGENI R	G BHOBOZA ROAD, INTO AND ALONG N2.		SS ROAD, INTO AND ALONG RIVERVIEW ROAD, O DURBAN, RIGHT INTO ARGYLE ROAD, LEFT CE STREET, LEFT INTO ALBERT STREET,
12.16		049752 - DURBAN TO NONGOMA ED TAXI RANK IN DURBAN TO APPROVED	TAXI RANK IN NONGOMA .	
	FORWARD TRIP			
	M4 PROCEED TO		R66, INTO AND ALONG R66 BY PASSING ESH	WFORDHILL ROAD INTO ARGYLE ROAD AND JOIN HOWE, INTO AND ALONG R34, TURN TO R66 TO
	RETURN TRIP.			
	AND ALONG N2,	JOIN M4 AT BALLITO, PROCEED ALONG	14 TO DURBAN, RIGHT INTO ARGYLE ROAD, L	TO AND ALONG R66 BY PASSING ESHOWE, INTO LEFT INTO UMGENI ROAD, RIGHT INTO LEOPOLD IGENI ROAD, TO CRABBE STREET TAXI RANK.
12.17		0049733 - DURBAN TO DUNDEE		
	N3 AND PROCEE		NG R103, JOIN N11 PROCEED TO R692 TO DU	D, UMGENI ROAD INTO LEOPOLD STREET JOIN UNDEE INTO AND ALONG R68, INTO DUNDEE
			58, INTO AND ALONG R692, INTO AND ALONG H ROAD, ALICE STREET, LEFT INTO ALBERT S	
12.18		0049745 - DURBAN TO BABANANGO ED TAXI RANK IN DURBAN TO APPROVED	TAXI RANK IN BABANANGO DIRECT AND RET	URN.
			AD TURN INTO ARGYLE ROAD AND JOIN M4 P LONG R68 TO TAXI RANK AT BABANANGO ANI	PROCEED TO N2 AT BALLITO, INTO AND ALONG D RETURN.
	RETURN TRIP			
	INTO ARGYLE R INTO ALBERT ST	OAD, LEFT INTO UMGENI ROAD, RIGHT IN TREET, TO CARTWRIGHT FLATS TAXI RAM	ITO LEOPOLD STREET, RIGHT INTO WARWICH	LLITO; PROCEED ALONG M4 TO DURBAN, RIGHT K AVENUE, RIGHT INTO ALICE STREET, LEFT
12.19			TAXI RANK IN VRYHEID DIRECT AND RETURN	N
	BALLITO INTO A		INTO AND ALONG R34 VIA MELMOTH AND CO	IFORDHILL ROAD JOIN M4 PROCEED TO N2 AT DNTINUE TO VRYHEID EAST ON R34 JOIN
	RETURN TRIP.			
	ALONG R66 VIA UMGENI ROAD,	GINGINDLOVU, INTO AND ALONG N2, JOI		INTO AND ALONG R34 VIA MELMOTH, INTO AND URBAN, RIGHT INTO ARGYLE ROAD, LEFT INTO REET, LEFT INTO ALBERT STREET, UMGENI
		RIP IS THE FORWARD TRIP IN REVERSE S	AVE AND EXCEPT WHERE ONE WAY STREET IBLE TO THAT OF THE FORWARD TRIP AND A	
12.20	21004R2207TM1	0049736 - DURBAN TO HLUHLUWE		
	N2 AT BALLITO,		EET, INTO FIRST AVENUE / STAMFORDHILL R WE INTO MAIN ROAD HLULUWE, INTO HLULUV	OAD INTO ARGYLE ROAD JOIN M4 PROCEED TO WE TAXI RANK AND RETURN.
	RIGHT INTO ARC		IGHT INTO LEOPOLD STREET, RIGHT INTO WA	AT BALLITO; PROCEED ALONG M4 TO DURBAN, ARWICK AVENUE, RIGHT INTO ALICE STREET,
12.21	21004R2207W31	0049734 - DURBAN TO RICHARDS BAY		
	N2 AT BALLITO,			OAD INTO ARGYLE ROAD JOIN M4 PROCEED TO D ALONG BULLION ROAD, INTO KRUGER RAND
	ALONG N2, JOIN	I M4 AT BALLITO, PROCEED ALONG M4 TO	OAD, INTO AND ALONG BULLION ROAD, ALON D DURBAN, RIGHT INTO ARGYLE ROAD, LEFT ICE STREET, LEFT INTO ALBERT STREET, INT	

		transport		GAZETTE
2		Department:		
		Transport		
	Source Source	Province of KwaZulu-Natal		REGION: ALL
12.22		0049741 - DURBAN TO EMPANGENI ED TAXI RANK IN DURBAN TO APPROVED TAX	KI RANKS IN EMPANGENI DIRECT AND RETU	JRN.
	N2 AT BALLITO,	STREET TAXI RANK, INTO OSBORNE STREET INTO AND ALONG N2 TO R66, INTO AND ALO OSS HIGHWAY TO EMPANGENI "A" TAXI RANK	NG R66 BY PASSING GINGINDLOVU, INTO A	AD INTO ARGYLE ROAD JOIN M4 PROCEED TO LONG R102 TO EMPANGENI, LEFT INTO AND
	RETURN			
	AND ALONG N2	ENI "A" TAXI RANK INTO AND ALONG JOHN R , JOIN MA AT BALLITO, PROCEED ALONG MA T INTO WARWICK AVENUE, RIGHT INTO ALICE	O DURBAN, RIGHT INTO ARGYLE ROAD, LE	D ALONG R66 BY PASSING GINGINDLOVU, INTO FT INTO UMGENI ROAD, RIGHT INTO LEOPOLD D UMGENI ROAD TO CRABBE STREET TAXI
	N2 AT BALLITO,	STREET TAXI RANK, INTO OSBORNE STREET INTO AND ALONG N2 TO R66, INTO AND ALO SENI RAIL), TO "B" RANK EMPANGENI RAIL AN	NG R66 BY PASSING GINGINDLOVU INTO AN	AD INTO ARGYLE ROAD JOIN M4 PROCEED TO ND ALONG R102, INTO AND ALONG TANNER
	RETURN			
	N2, JOIN M4 AT INTO WARWICK	BALLITO, PROCEED ALONG M4 TO DURBAN, AVENUE, RIGHT INTO ALICE STREET, LEFT I	RIGHT INTO ARGYLE ROAD, INTO UMGENI I	ALONG R66 BY PASSING GINGINDLOVU, INTO ROAD, RIGHT INTO LEOPOLD STREET, RIGHT TO CRABBE STREET TAXI RANK.
12.23		10049760 - DURBAN TO WELKOM.		
	HARRISMITH, IN	CARTWRIGHT FLATS TAXI RANK INTO AND AL ITO AND ALONG N5 VIA BETHLEHEM, SENEK/ WER ROAD TO CONSTANTIA / MOTHUSI ROA	AL, INTO AND ALONG R70 VIA VENTERSBER	
	RETURN TRIP.			
	AND ALONG R7		IA SENEKAL AND BETHLEHEM, INTO HARRI	AD, INTO AND ALONG R73 VIA VIRGINIA, INTO SMITH, INTO AND ALONG N3 TO DURBAN, INTO
	ALTERNATIVEL	Y: VIA PINETOWN ON RETURN TRIPS TO DUR	BAN (DROP PASSENGERS ONLY).	
		ITO N3 INTO AND ALONG M13 TO PINETOW LEY INTO AND ALONG N3 TO DURBAN INTO O		INTO CROMPTON STREET TO M13, JOIN N3 AT WRIGHT FLATS TAXI RANK.
	NO PASSENGER NB: RETURN JO	RS TO BE PICKED UP IN PINETOWN. DURNEY		
		RIP IS THE FORWARD TRIP IN REVERSE SAVE DUTE SHALL BE AS CLOSE AS POSSIBLE TO T		IN CITY AREAS DO NOT ALLOW THIS WHER CRIBED BY THE RELEVANT LOCAL AUTHORITY.
12.24	21004R7203CE1 FROM APPROVI FORWARD TRIP	0049759 - DURBAN TO QWA QWA ED TAXI RANK IN DURBAN TO APPROVED TAX 2.	KI RANK IN QWAQWA DIRECT AND RETURN	
		CARTWRIGHT FLATS TAXI RANK INTO AND AL ROM HARRISMITH ALONG R712, INTO AND ALI		DPOLD STREET, INTO AND ALONG N3 TO ONG MAMPOI STREET TO QWAQWA TAXI RANK
	<b>ALTERNATIVEL</b>	YINTO AND ALONG N3 TO R74, INTO AND A T TO QWAQWA TAXI RANK AND RETURN.	LONG R74, TO R712, INTO AND ALONG R71	2, INTO AND ALONG R57 TO PHUTHADITJABA,
	RETURN TRIP.			
	ALONG N3 TO D	QWAQWA TAXI RANK INTO AND ALONG MAMP DURBAN, INTO OLD DUTCH ROAD, ALICE STRI	EET, LEFT INTO ALBERT STREET, INTO CAR	
		Y: VIA PINETOWN ON RETURN TRIPS TO DUR		
	M13, JOIN N3 AT CARTWRIGHT F	(A TAXI RANKTO N3 INTO AND ALONG M13 T F PARADISE VALLEY INTO AND ALONG N3 TO LATS TAXI RANK. RS TO BE PICKED UP IN PINETOWN.	U PINETOWN INTO AND ALONG OLD MAIN DURBAN INTO OLD DUTCH ROAD, ALICE S	TREET LEFT INTO ALBERT STREET TO
12.25		10049731 - DURBAN TO MAHLABATHINI STREET TAXI RANK, INTO OSBORNE STREET	, INTO FIRST AVENUE / STAMFORDHILL RO	AD INTO ARGYLE ROAD AND JOIN M4
	ALONG R66 TO	I2 AT BALLITO, INTO AND ALONG N2 TO R66, I ULUNDI, INTO PRINCESS MAGOGO STREET 1	O ULUNDI TAXI RANK AND RETURN.	
	ESHOWE, INTO	STREET, RIGHT INTO WARWICK AVENUE, RIG	ED ALONG M4 TO DURBAN, RIGHT INTO AF	RGYLE ROAD, LEFT INTO UMGENI ROAD, RIGHT
12.26	2206LS22071P1	0053699 - DURBAN TO GINGINDLOVU		
		ED TAXI RANK IN DURBAN TO APPROVED TA		
	PROCEED TO N	CRABBE STREET TAXI RANK, INTO OSBORNE 12 AT BALLITO, PROCEED ALONG THE N2 TO I CONTINUE ALONG MAIN STREET TO GINGINE	R258, INTO AND ALONG R258, INTO AND ALO	
	RETURN TRIP.			
	DURBAN, RIGHT	GINGINDLOVU TAXI RANK INTO MAIN STREET T INTO ARGYLE ROAD, LEFT INTO UMGENI RO NTO ALBERT STREET, INTO UMGENI ROAD T	AD, RIGHT INTO LEOPOLD STREET, RIGHT	AT BALLITO; PROCEED ALONG M4 TO INTO WARWICK AVENUE, RIGHT INTO ALICE

		transport		GAZETTE
		Department:		LGKZNG10-2023-JUN
		Transport		
	ADDIALON SALIS	Province of KwaZulu-Natal		REGION: ALL
12.27		0049748 - DURBAN TO ESHOWE ED TAXI RANK IN DURBAN TO APPROVEI	) TAXI RANK IN ESHOWE DIRECT AND RETURI	ν.
	PROCEED TO N		IE STREET INTO FIRST AVENUE / STAMFORDH R66, INTO AND ALONG R66, TO ESHOWE, INTO	
	RETURN			
	BALLITO, PROCI	EED ALONG M4 TO DURBAN, RIGHT INTO	AND ALONG JOHN ROSS HIGHWAY, INTO ANI DARGYLE ROAD, LEFT INTO UMGENI ROAD, R ITO ALBERT STREET, UMGENI ROAD TO CRAB	
12.28	KZPRERC27280	38 - DURBAN TO STANDERTON.		
	STREET), INTO I INTO LYELL STR MBEKI DRIVE, IN	N3, PASS MOOI RIVER OFF RAMP AND T REET, LYELL STREET BECOMES N11, PA		
	RETURN ROUTE	-		
	TAMBO STREET MENTIONED BE	, LEFT TO N11 OFF RAMP AND TURN LEI	TO MONANI MASIYELA STREET, LEFT TO VRY FT TO R103, PASS ROOSBOM AND COLENSO O D, INTO JOHANNES NKOSI (ALICE STREET), LE	OFF RAMP AND LEFT TO N3, PASS ALL PLACES
12.29	KZPRERC27282	83 - DURBAN TO WITBANK.		
	STREET), INTO I INTO LYELL STR	N3, PASS MOOI RIVER OFF RAMP AND T REET, LYELL STREET BECOMING N11, PA	JRN RIGHT TO R103, PASS COLENSO, PASS R SS LADYSMITH, PASS NEWCASTLE, PASS CH	IES INGUCE, RIGHT DAVID WEBSTER (LEOPOLD OOSBOM OFF RAMP AND TURN RIGHT TO N11, ARLESTOWN, PASS VOLKSRUST, PASS TO BEAUTY AVENUE, TO DUVAN TAXI RANK IN
	RETURN ROUTE	Ξ.		
	AND LEFT TO R	103, PASS ROOSBOM AND COLENSO OF	ŚTREET, LEFT TO R544, RIGHT TO M35, LEFT F RAMP AND LEFT TO N3, LEFT TO OLD DUTCI MNGENI ROAD, LEFT TO CRABBE STREET TAX	H ROAD, INTO JOHANNES NKOSI (ALICE
12.30	KZPRERC27285	77 - DURBAN TO VEREENIGING		
	STREET), INTO I	N3, PASS PIETERMARITZBURG, PASS MO	NUE, BECOMES EPSOM ROAD, WHICH BECOM DOI RIVER, PASS HARRISMITH, PASS WARDEN TO VEREENIGING TAXI RANK (RS022) AND RE	
	RETURN ROUTE			
		EFT TO OLD DUTCH ROAD, INTO JOHANI		ABOVE MENTIONED PLACES THAT ARE ON THE (ALBERT STREET), INTO UMGENI ROAD, LEFT TO

		<b>transport</b> Department: Transport Province of KwaZulu-Natal		GAZETTE LGKZNG10-2023-JUN REGION: ALL
1)	Application Nun	nber: APP0156981	2)	Gazette Number: LGKZNG10-2023-JUN
3)	Applicant: TJ SH ID NO. 69012854 Association: DU		4)	Applicant Address: SUITE 32 UMNGENI CENTRE 27 UMNGENI ROAD DURBAN 4001
5)	Existing Licence ID NO. NOT APP	Holder: NOT APPLICABLE	6)	Existing Licence Holder Address: NOT APPLICABLE
7)		ion: NEW OPERATING LICENCE	8)	Operating Licence Number: NOTAVAILABLE
9)	Vehicle Type: M		10)	1 X 15 (SEATED) + 0 (STANDING)
11) 12.1	Region: DURBA	N CENTRAL 049758 - DURBAN TO JOHANNESBURG		
12.1			, JOHANNESBUF	RG TO PARK CITY TAXI RANK NO. 2 DIRECT AND RETURN.
	ALONG N3 BY PA TROY STREET, F		VEST JOHANNES	IE, EPSOME ROAD, UMGENI ROAD, LEOPOLD STREET, INTO AND SBURG, INTO AND ALONG HARROW ROAD, ANDERSON STREET, XI RANK JOHANNESBURG AND RETURN.
	RETURN TRIP.			
	AND ALONG M2		AND PIETERMAI	T, ANDERSON STREET, INTO AND ALONG HARROW ROAD, INTO RITZBURG TO DURBAN, INTO OLD DUTCH ROAD, ALICE STREET, EET TAXI RANK.
12.2	FROM CARTWR			OAD AND JOIN M4 PROCEED TO N2 AT BALLITO, PROCEED ALONG ROAD KRANSKOP TO KRANSKOP TAXI RANK AND RETURN.
	ALONG M4 TO D		GENI ROAD, RIG	STANGER, INTO AND ALONG N2, JOIN M4 AT BALLITO, PROCEED HT INTO LEOPOLD STREET, RIGHT INTO WARWICK AVENUE, RIGH IK.
12.3		0049746 - DURBAN TO MANGUZA ED TAXI RANKS IN DURBAN TO APPROVED TAXI RAI	NKS IN MANGUZ	A DIRECT AND RETURN.
	N2, INTO AND AI			)AD AND JOIN M4 PROCEED TO N2 AT BALLITO, INTO AND ALONG NG R22 TO KWANGWANASE, INTO MAIN ROAD KWANGWANASE
	RETURN			
	BALLITO, PROCE		STREET, LEFT IN	ND ALONG R38 PASSING JOZINI, INTO AND ALONG N2, JOIN M4 AT TO UMGENI ROAD, RIGHT INTO LEOPOLD STREET, RIGHT INTO RTWRIGHT FLATS TAXI RANK.
12.4	21004R21004R00 APPROVED TAX	)049751 - DURBAN TO PONGOLA I RANKS IN DURBAN TO APPROVED TAXI RANKS IN	PONGOLA DIRE	CT AND RETURN.
		GHT FLATS TAXI RANK, INTO UMGENI ROAD, INTO . NING INTO PONGOLA TAXI RANK AND RETURN.	ARGYLE ROAD J	OIN M4 PROCEED TO N2 AT BALLITO, INTO AND ALONG N2 TO
	RETURN			
	UMGENI ROAD,			ALONG M4 TO DURBAN, RIGHT INTO ARGYLE ROAD, LEFT INTO 3HT INTO ALICE STREET LEFT INTO ALBERT STREET, INTO
12.5	21004R21004R00 FROM APPROVE FORWARD TRIP	0049757 - DURBAN TO FICKSBURG ED TAXI RANK IN DURBAN TO APPROVED TAXI RANI	K IN FICKSBURG	DIRECT AND RETURN
	HARRISMITH INT		OURIESBERG, IN	GHT INTO AND ALONG LEOPOLD STREET INTO AND ALONG N3 TO ITO AND ALONG R26 TO FICKSBURG, INTO MC CABE STREET, INTO
	RETURN TRIP.			
	FICKSBURG, INT			CABE STREET INTO AND ALONG R26, INTO AND ALONG R711 VIA SAN, INTO OLD DUTCH ROAD, ALICE STREET, LEFT INTO ALBERT
	FROM FICKSBUI M13, JOIN N3 AT CARTWRIGHT F		NETOWN INTO A	RS ONLY): ND ALONG OLD MAIN ROAD RIGHT INTO CROMPTON STREET TO JTCH ROAD, ALICE STREET LEFT INTO ALBERT STREET TO
12.6		)049761 - CHARTER SERVICE: INTS WITHIN THE PROVINCE OF KZN ONLY. NO PIC	KING UP OR SET	TING DOWN OF PASSENGERS EN ROUTE.
12.7	21004R21007X10 FROM CRABBE	049753 - DURBAN TO HLABISA STREET TAXI RANK LEFT INTO OSBORNE STREET,	INTO FIRST AVE	NUE / STAMFORDHILL ROAD INTO ARGYLE ROAD JOIN M4 AND ALONG R618 TO TAXI RANK AT HLABISA AND RETURN.
	ROAD, LEFT INT			T BALLITO, PROCEED ALONG M4 TO DURBAN, RIGHT INTO ARGYLE WICK AVENUE, RIGHT INTO ALICE STREET, LEFT INTO ALBERT

		transport		GAZETTE
2		Department:	_	
		Transport		
	August Augus	Province of KwaZulu-Na	atal	REGION: ALL
12.8	21004R2100BF1	0049739 - DURBAN TO LADYSMITH	/ EMNAMBITHI	
			IE STREET INTO FIRST AVENUE, JOIN EPSOME RO/ 13 AT COLENSO JOIN N11 INTO LADYSMITH AND TU	
	OLD DUTCH RO	AD, ALICE STREET, LEFT INTO ALB	ET, INTO N11, INTO AND ALONG R103, JOIN N3 AT C ERT STREET, UMGENI ROAD TO CRABBE STREET	
12.9			ROVED TAXI RANK IN MANDINI DIRECT AND RETURI	N
	ALONG N2 UNTI		TO UMGENI ROAD TURN INTO ARGYLE ROAD AND . DARNALL TO R102, INTO AND ALONG R102 TO R25 NI TAXI RANK AND RETURN.	
	RETURN TRIP.			
	ALONG R245, IN	TO N2, JOIN M4 AT BALLITO, PROC	NG MAIN ROAD FROM AMATIKULU, INTO R258, INTO EED ALONG M4 TO DURBAN, RIGHT INTO ARGYLE E, RIGHT INTO ALICE STREET, LEFT INTO ALBERT S	ROAD, LEFT INTO UMGENI ROAD, RIGHT INTO
12.10	21004R2100F51	0049737 - DURBAN TO NEWCASTLE		
	ALONG N3 AND	PROCEED TO R103 AT COLENSO I	IE STREET, INTO FIRST AVENUE INTO EPSOME RO/ NTO AND ALONG R103, INTO AND ALONG N11 TO NI EWCASTLE TAXI RANK AND RETURN.	
			ER STREET, INTO KIRKLAND STREET, INTO ALLEN S TO DURBAN, INTO OLD DUTCH ROAD, ALICE STREE	
12.11			ROVED TAXI RANK IN STANGER DIRECT AND RE TU	RN
			TO UMGENI ROAD TURN INTO ARGYLE ROAD AND . O CHIEF ALBERT LUTHULI STREET INTO BALCOMBI	
	RETURN TRIP.			
	INTO R214 VIA U	JMHLALI , INTO AND ALONG M4 TO	K INTO BALCOMBE ROAD, INTO CHIEF ALBERT LUT DURBAN, INTO ARGYLE ROAD, LEFT INTO UMGENI ET LEFT INTO ALBERT STREET, INTO CARTWRIGHT	ROAD, RIGHT INTO LEOPOLD STREET, RIGHT
12.12		0049749 - DURBAN TO MKUZE ED TAXI RANK IN DURBAN TO APPF	ROVED TAXI RANK IN MKUZE DIRECT AND RETURN.	
			ENI ROAD TURN INTO ARGYLE ROAD AND JOIN M4 VENUE TO MKUZE TAXI RANK AND RETURN.	PROCEED TO N2 AT BALLITO, INTO AND ALONG
	RETURN			
	RIGHT INTO AR	AXI RANK INTO EAGLE AVENUE, IN GYLE ROAD, LEFT INTO UMGENI R ERT STREET TO CARTWRIGHT FLA	ITO MAIN ROAD, INTO AND ALONG N2, JOIN M4 AT E DAD, RIGHT INTO LEOPOLD STREET, RIGHT INTO W TS TAXI RANK.	BALLITO, PROCEED ALONG M4 TO DURBAN, VARWICK AVENUE, RIGHT INTO ALICE STREET,
12.13		0049743 - DURBAN TO MELMOTH ED TAXI RANKS IN DURBAN TO APF	PROVED TAXI RANK IN MELMOTH DIRECT AND RET	URN.
			BORNE, INTO FIRST AVENUE / STAMFORDHILL ROA ID ALONG R66 TO MELMOTH, INTO AND VICTORIA S	
	RETURN			
	DURBAN, RIGHT	INTO ARGYLE ROAD, LEFT INTO U	ET, INTO AND ALONG R66, INTO AND ALONG N2, JC JMGENI ROAD, RIGHT INTO LEOPOLD STREET, RIGI NI ROAD TO CRABBE STREET TAXI RANK.	
12.14		0049740 - DURBAN TO GINGINDLO\		
			ROVED TAXI RANK IN GINGINDLOVU DIRECT AND R	
	ROAD JOIN M4 I	PROCEED TO N2 AT BALLITO, PRO	AXI RANK, INTO OSBORNE STREET, INTO FIRST AV CEED ALONG THE N2 TO R258, INTO AND ALONG R STREET TO GINGINDLOVU TAXI RANK AND RETURN	258, INTO AND ALONG ROAD R102 TO MAIN
	BALLITO, PROC	EED ALONG M4 TO DURBAN, RIGH	RANK INTO MAIN STREET, INTO AND ALONG R102, I T INTO ARGYLE ROAD, LEFT INTO UMGENI ROAD, F EFT INTO ALBERT STREET, INTO UMGENI ROAD TO	RIGHT INTO LEOPOLD STREET, RIGHT INTO

		transport		GAZETTE
275		Department:		
1		Transport		LGKZNG10-2023-JUN
	ALTER ALTER	Province of KwaZulu-Natal		REGION: ALL
12.15			TAXI RANK IN MTUBATUBA DIRECT AND RETU	JRN
	PROCEED TO N	2 AT BALLITO, INTO AND ALONG N2 TO BH	SBORNE STREET INTO FIRST AVENUE / STAM IOBOZA ROAD (MTUBATUBA) INTO AND ALON NTO AND ALONG NYATHI ROAD TO MTUBATU	
	RETURN TRIP.			
	INTO AND ALON	IG BHOBOZA ROAD, INTO AND ALONG N2,		S ROAD, INTO AND ALONG RIVERVIEW ROAD, O DURBAN, RIGHT INTO ARGYLE ROAD, LEFT E STREET, LEFT INTO ALBERT STREET,
12.16	FROM APPROVE	049752 - DURBAN TO NONGOMA ED TAXI RANK IN DURBAN TO APPROVED 1	TAXI RANK IN NONGOMA .	
	FORWARD TRIP			
	M4 PROCEED TO		R66, INTO AND ALONG R66 BY PASSING ESH	IFORDHILL ROAD INTO ARGYLE ROAD AND JOIN IOWE, INTO AND ALONG R34, TURN TO R66 TO
	RETURN TRIP.			
	AND ALONG N2,	JOIN M4 AT BALLITO, PROCEED ALONG M		O AND ALONG R66 BY PASSING ESHOWE, INTO EFT INTO UMGENI ROAD, RIGHT INTO LEOPOLD GENI ROAD, TO CRABBE STREET TAXI RANK.
12.17	21004R2207BP10	0049733 - DURBAN TO DUNDEE		
	N3 AND PROCEE		NG R103, JOIN N11 PROCEED TO R692 TO DU	D, UMGENI ROAD INTO LEOPOLD STREET JOIN INDEE INTO AND ALONG R68, INTO DUNDEE
			8, INTO AND ALONG R692, INTO AND ALONG I ROAD, ALICE STREET, LEFT INTO ALBERT ST	
12.18		0049745 - DURBAN TO BABANANGO ED TAXI RANK IN DURBAN TO APPROVED 1	TAXI RANK IN BABANANGO DIRECT AND RETU	JRN.
			AD TURN INTO ARGYLE ROAD AND JOIN M4 P ONG R68 TO TAXI RANK AT BABANANGO ANE	ROCEED TO N2 AT BALLITO, INTO AND ALONG ) RETURN.
	RETURN TRIP			
	INTO ARGYLE R		TO LEOPOLD STREET, RIGHT INTO WARWICK	LITO; PROCEED ALONG M4 TO DURBAN, RIGHT AVENUE, RIGHT INTO ALICE STREET, LEFT
12.19			TAXI RANK IN VRYHEID DIRECT AND RETURN	
	BALLITO INTO A		INTO AND ALONG R34 VIA MELMOTH AND CO	FORDHILL ROAD JOIN M4 PROCEED TO N2 AT NTINUE TO VRYHEID EAST ON R34 JOIN
	RETURN TRIP.			
	ALONG R66 VIA UMGENI ROAD,	GINGINDLOVU, INTO AND ALONG N2, JOIN		NTO AND ALONG R34 VIA MELMOTH, INTO AND IRBAN, RIGHT INTO ARGYLE ROAD, LEFT INTO REET, LEFT INTO ALBERT STREET, UMGENI
		RIP IS THE FORWARD TRIP IN REVERSE SA	AVE AND EXCEPT WHERE ONE WAY STREETS BLE TO THAT OF THE FORWARD TRIP AND AS	
12.20	21004R2207TM1	0049736 - DURBAN TO HLUHLUWE		
	N2 AT BALLITO,		EET, INTO FIRST AVENUE / STAMFORDHILL RO VE INTO MAIN ROAD HLULUWE, INTO HLULUW	DAD INTO ARGYLE ROAD JOIN M4 PROCEED TO /E TAXI RANK AND RETURN.
	RIGHT INTO ARC		GHT INTO LEOPOLD STREET, RIGHT INTO WA	T BALLITO; PROCEED ALONG M4 TO DURBAN, RWICK AVENUE, RIGHT INTO ALICE STREET,
12.21	21004R2207W31	0049734 - DURBAN TO RICHARDS BAY		
	N2 AT BALLITO,			DAD INTO ARGYLE ROAD JOIN M4 PROCEED TO ALONG BULLION ROAD, INTO KRUGER RAND
	ALONG N2, JOIN	M4 AT BALLITO, PROCEED ALONG M4 TO	DAD, INTO AND ALONG BULLION ROAD, ALON DURBAN, RIGHT INTO ARGYLE ROAD, LEFT I CE STREET, LEFT INTO ALBERT STREET, INTO	NTO UMGENI ROAD, RIGHT INTO LEOPOLD

		transport	GAZETTE
2		Department:	
		Transport	REGION: ALL
	SUM .	Province of KwaZulu-Natal	
12.22		0049741 - DURBAN TO EMPANGENI ED TAXI RANK IN DURBAN TO APPROVED TA	AXI RANKS IN EMPANGENI DIRECT AND RETURN.
	N2 AT BALLITO,	STREET TAXI RANK, INTO OSBORNE STREE INTO AND ALONG N2 TO R66, INTO AND ALO SSS HIGHWAY TO EMPANGENI "A" TAXI RAN	T, INTO FIRST AVENUE / STAMFORDHILL ROAD INTO ARGYLE ROAD JOIN M4 PROCEED TO DNG R66 BY PASSING GINGINDLOVU, INTO ALONG R102 TO EMPANGENI, LEFT INTO AND IK AND RETURN.
	RETURN		
	AND ALONG N2	JOIN M4 AT BALLITO, PROCEED ALONG M4	ROSS HIGHWAY, RIGHT INTO R102, INTO AND ALONG R66 BY PASSING GINGINDLOVU, INTO TO DURBAN, RIGHT INTO ARGYLE ROAD, LEFT INTO UMGENI ROAD, RIGHT INTO LEOPOLD E STREET, LEFT INTO ALBERT STREET, INTO UMGENI ROAD TO CRABBE STREET TAXI
FROM CRABBE STREET TAXI RANK, INTO OSBORNE STREET, INTO FIRST AVENUE / STAMFORDHILL ROAD INTO ARGYLE ROAD N2 AT BALLITO, INTO AND ALONG N2 TO R66, INTO AND ALONG R66 BY PASSING GINGINDLOVU INTO AND ALONG R102, INTO AN ROAD (EMPANGENI RAIL), TO "B" RANK EMPANGENI RAIL AND RETURN.		ONG R66 BY PASSING GINGINDLOVU INTO AND ALONG R102, INTO AND ALONG TANNER	
	RETURN		
	N2, JOIN M4 AT INTO WARWICK	BALLITO, PROCEED ALONG M4 TO DURBAN AVENUE, RIGHT INTO ALICE STREET, LEFT	R ROAD, INTO AND ALONG R102, INTO AND ALONG R66 BY PASSING GINGINDLOVU, INTO , RIGHT INTO ARGYLE ROAD, INTO UMGENI ROAD, RIGHT INTO LEOPOLD STREET, RIGHT INTO ALBERT STREET, INTO UMGENI ROAD TO CRABBE STREET TAXI RANK.
12.23		0049760 - DURBAN TO WELKOM.	
	HARRISMITH, IN	TO AND ALONG N5 VIA BETHLEHEM, SENEK	LONG UMGENI ROAD, RIGHT INTO AND ALONG LEOPOLD STREET INTO AND ALONG N3 TO (AL, INTO AND ALONG R70 VIA VENTERSBERG, INTO AND ALONG R73 VIA VIRGINIA INTO AD TO TAXI RANK IN WELKOM AND RETURN.
	RETURN TRIP.		
	AND ALONG R7	VIA VENTERSBERG, INTO AND ALONG N5	)THUSI ROAD, INTO AND ALONG POWER ROAD, INTO AND ALONG R73 VIA VIRGINIA, INTO VIA SENEKAL AND BETHLEHEM, INTO HARRISMITH, INTO AND ALONG N3 TO DURBAN, INTO EET, INTO CARTWRIGHT FLATS TAXI RANK.
	ALTERNATIVEL	Y: VIA PINETOWN ON RETURN TRIPS TO DU	RBAN (DROP PASSENGERS ONLY).
			VN INTO AND ALONG OLD MAIN ROAD RIGHT INTO CROMPTON STREET TO M13, JOIN N3 AT DLD DUTCH ROAD, ALICE STREET TO CARTWRIGHT FLATS TAXI RANK.
	NB: RETURN JO THE RETURN TH	RIP IS THE FORWARD TRIP IN REVERSE SAV	/E AND EXCEPT WHERE ONE WAY STREETS IN CITY AREAS DO NOT ALLOW THIS WHER THAT OF THE FORWARD TRIP AND AS PRESCRIBED BY THE RELEVANT LOCAL AUTHORITY.
12.24			XI RANK IN QWAQWA DIRECT AND RETURN
			LONG UMGENI ROAD, INTO AND ALONG LEOPOLD STREET, INTO AND ALONG N3 TO LONG R57 TO PHUTHADITJABA INTO AND ALONG MAMPOI STREET TO QWAQWA TAXI RANK
	MAMPOI STREE	YINTO AND ALONG N3 TO R74, INTO AND T TO QWAQWA TAXI RANK AND RETURN.	ALONG R74, TO R712, INTO AND ALONG R712, INTO AND ALONG R57 TO PHUTHADITJABA,
	RETURN TRIP.		
			IPOI STREET, INTO AND ALONG R57, INTO AND ALONG R712 TO HARRISMITH, INTO AND REET, LEFT INTO ALBERT STREET, INTO CARTWRIGHT FLATS TAXI RANK.
		Y: VIA PINETOWN ON RETURN TRIPS TO DU	
	M13, JOIN N3 AT CARTWRIGHT F		TO PINETOWN INTO AND ALONG OLD MAIN ROAD RIGHT INTO CROMPTON STREET TO D DURBAN INTO OLD DUTCH ROAD, ALICE STREET LEFT INTO ALBERT STREET TO
12.25	FROM CRABBE PROCEED TO N		T, INTO FIRST AVENUE / STAMFORDHILL ROAD INTO ARGYLE ROAD AND JOIN M4 INTO AND ALONG R66 BY PASSING ESHOWE, INTO AND ALONG R34, RIGHT INTO AND TO ULUNDI TAXI RANK AND RETURN.
	ESHOWE, INTO	AND ALONG N2, JOIN M4 AT BALLITO, PROC STREET, RIGHT INTO WARWICK AVENUE, R	, INTO AND ALONG R66, INTO AND ALONG R34, INTO AND ALONG R66 BY PASSING EED ALONG M4 TO DURBAN, RIGHT INTO ARGYLE ROAD, LEFT INTO UMGENI ROAD, RIGHT IGHT INTO ALICE STREET, LEFT INTO ALBERT STREET, INTO UMGENI ROAD TO CRABBE
12.26	2206LS22071P1	0053699 - DURBAN TO GINGINDLOVU	
	FROM APPROVI	ED TAXI RANK IN DURBAN TO APPROVED TA	AXI RANK IN GINGINDLOVU DIRECT AND RETURN.
	PROCEED TO N		E STREET, INTO FIRST AVENUE/STAMFORDHILL ROAD INTO ARGYLE ROAD JOIN M4 R258, INTO AND ALONG R258, INTO AND ALONG ROAD R102 TO MAIN STREET, IDLOVU TAXI RANK AND RETURN.
	RETURN TRIP.		
	DURBAN, RIGHT		T, INTO AND ALONG R258, INTO N2, JOIN M4 AT BALLITO; PROCEED ALONG M4 TO COAD, RIGHT INTO LEOPOLD STREET, RIGHT INTO WARWICK AVENUE, RIGHT INTO ALICE TO CRABBE STREET TAXI RANK.

		<b>transport</b> Department: Transport Province of KwaZulu-Natal		GAZETTE LGKZNG10-2023-JUN REGION: ALL
12.27		)049748 - DURBAN TO ESHOWE ED TAXI RANK IN DURBAN TO APPROVED	TAXI RANK IN ESHOWE DIRECT AND RETURN	I.
	PROCEED TO N		STREET INTO FIRST AVENUE / STAMFORDH 66, INTO AND ALONG R66, TO ESHOWE, INTO	
	RETURN			
	BALLITO, PROCI	EED ALONG M4 TO DURBAN, RIGHT INTO	ND ALONG JOHN ROSS HIGHWAY, INTO AND ARGYLE ROAD, LEFT INTO UMGENI ROAD, RI O ALBERT STREET, UMGENI ROAD TO CRABI	
12.28	KZPRERC27280	38 - DURBAN TO STANDERTON.		
	STREET), INTO I INTO LYELL STR MBEKI DRIVE, IN	N3, PASS MOOI RIVER OFF RAMP AND TU REET, LYELL STREET BECOMES N11, PAS		
	RETURN ROUTE			
	TAMBO STREET MENTIONED BE	, LEFT TO N11 OFF RAMP AND TURN LEFT	O MONANI MASIYELA STREET, LEFT TO VRY TO R103, PASS ROOSBOM AND COLENSO O INTO JOHANNES NKOSI (ALICE STREET), LEI	FF RAMP AND LEFT TO N3, PASS ALL PLACES
12.29	KZPRERC27282	83 - DURBAN TO WITBANK.		
	STREET), INTO I INTO LYELL STR	N3, PASS MOOI RIVER OFF RAMP AND TU REET, LYELL STREET BECOMING N11, PAS	RN RIGHT TO R103, PASS COLENSO, PASS ROSS LADYSMITH, PASS NEWCASTLE, PASS CHA	ES INGUCE, RIGHT DAVID WEBSTER (LEOPOLD DOSBOM OFF RAMP AND TURN RIGHT TO N11, ARLESTOWN, PASS VOLKSRUST, PASS TO BEAUTY AVENUE, TO DUVAN TAXI RANK IN
	RETURN ROUTE			
	AND LEFT TO R	103, PASS ROOSBOM AND COLENSO OFF	STREET, LEFT TO R544, RIGHT TO M35, LEFT RAMP AND LEFT TO N3, LEFT TO OLD DUTCH NGENI ROAD, LEFT TO CRABBE STREET TAXI	ROAD, INTO JOHANNES NKOSI (ALICE
12.30	KZPRERC27285	77 - DURBAN TO VEREENIGING		
	STREET), INTO I	N3, PASS PIETERMARITZBURG, PASS MO	UE, BECOMES EPSOM ROAD, WHICH BECOM DI RIVER, PASS HARRISMITH, PASS WARDEN D VEREENIGING TAXI RANK (RS022) AND RET	
	RETURN ROUTE	<u>:</u>		
		EFT TO OLD DUTCH ROAD, INTO JOHANNI		ABOVE MENTIONED PLACES THAT ARE ON THE (ALBERT STREET), INTO UMGENI ROAD, LEFT TO

2	Department: Transport		GAZETTE LGKZNG10-2023-JUN			
~	Province of KwaZulu-Natal		REGION: ALL			
I)	Application Number: APP0157002	2)	Gazette Number: LGKZNG10-2023-JUN			
3)	Applicant: WL KOZA ID NO. 8612215364088 Association: DURBAN LONG DISTANCE TAXI ASSOCIATION	4)	Applicant Address: SUITE 32 UMNGENI CENTRE 273 UMNGENI ROAD DURBAN 4001			
5)	Existing Licence Holder: NOT APPLICABLE ID NO. NOT APPLICABLE	6)	Existing Licence Holder Address: NOT APPLICABLE			
7)	Type of application: NEW OPERATING LICENCE	8)	Operating Licence Number: NOTAVAILABLE			
9)	Vehicle Type: MINIBUS	10)	1 X 15 (SEATED) + 0 (STANDING)			
11) 12.1	Region: DURBAN CENTRAL 21004R11008Z10049758 - DURBAN TO JOHANNESBURG FROM APPROVED TAXI RANK IN DURBAN TO WANDERERS STREET.					
	ROUTE: FROM CRABBE STREET / OSBORNE STREET TAXI RANK INT ALONG N3 BY PASSING PIETERMARTIZBURG, HARRISMITH TO M2 W TROY STREET, PLAIN STREET, WANDERERS STREET, TO WANDERE RETURN TRIP. ROUTE: FROM WANDERERS STREET TAXI RANK INTO PLAIN STREE AND ALONG M2 EAST, INTO AND ALONG N3 PASSING HARRISMITH,	VEST JOHANNES ERS STREET TA T, TROY STREE	SBURG, INTO AND ALONG HARROW ROAD, ANDERSON STREET, XI RANK JOHANNESBURG AND RETURN.			
	LEFT INTO ALBERT STREET, UMGENI ROAD INTO CRABBE STREET /					
12.2	21004R21004R00049732 - DURBAN TO KRANSKOP FROM CARTWRIGHT FLATS TAXI RANK, INTO UMGENI ROAD TURN N2 INTO AND ALONG R74 BY PASSING STANGER TO KRANSKOP, RIG	INTO ARGYLE R GHT INTO MAIN	ROAD AND JOIN M4 PROCEED TO N2 AT BALLITO, PROCEED ALONG ROAD KRANSKOP TO KRANSKOP TAXI RANK AND RETURN.			
	FROM KRANSKOP TAXI RANK, INTO MAIN ROAD, INTO AND ALONG F ALONG M4 TO DURBAN, RIGHT INTO ARGYLE ROAD, LEFT INTO UM INTO ALICE STREET, LEFT INTO ALBERT STREET TO CARTWRIGHT	GENI ROAD, RIG	SHT INTO LEOPOLD STREET, RIGHT INTO WARWICK AVENUE, RIGHT			
12.3	21004R21004R00049746 - DURBAN TO MANGUZA FROM APPROVED TAXI RANKS IN DURBAN TO APPROVED TAXI RANKS IN MANGUZA DIRECT AND RETURN.					
	FROM CARTWRIGHT FLATS TAXI RANK INTO UMGENI ROAD TURN IN N2, INTO AND ALONG R38, INTO AND ALONG R38 BY PASSING JOZIN TO KWANGWANSE TAXI RANK AND RETURN.					
	RETURN					
	FROM KWANGWANASE TAXI RANK INTO MAIN ROAD, INTO AND ALC BALLITO, PROCEED ALONG M4 TO DURBAN, RIGHT INTO ARGYLE S WARWICK AVENUE, RIGHT INTO ALICE STREET, LEFT INTO ALBERT	TREET, LEFT IN	TO UMGENI ROAD, RIGHT INTO LEOPOLD STREET, RIGHT INTO			
12.4	21004R21004R00049751 - DURBAN TO PONGOLA APPROVED TAXI RANKS IN DURBAN TO APPROVED TAXI RANKS IN I					
	FROM CARTWRIGHT FLATS TAXI RANK, INTO UMGENI ROAD, INTO ARGYLE ROAD JOIN M4 PROCEED TO N2 AT BALLITO, INTO AND ALONG N2 TO PONGOLA, TURNING INTO PONGOLA TAXI RANK AND RETURN.					
	RETURN					
	FROM PONGOLA TAXI RANK, INTO AND ALONG N2, JOIN M4 AT BALL UMGENI ROAD, RIGHT INTO LEOPOLD STREET, RIGHT INTO WARWI CARTWRIGHT FLATS TAXI RANK.					
12.5	21004R21004R00049757 - DURBAN TO FICKSBURG FROM APPROVED TAXI RANK IN DURBAN TO APPROVED TAXI RANK FORWARD TRIP	( IN FICKSBURG	DIRECT AND RETURN			
	ROUTE: FROM CARTWRIGHT FLATS TAXI RANK INTO AND ALONG UI HARRISMITH INTO AND ALONG R712, INTO AND ALONG R711 VIA FC AND ALONG TOORN STREET TO TAXI RANK IN FICKSBURG AND RET	OURIESBERG, IN				
	RETURN TRIP.					
	ROUTE: FROM FICKSBURG TAXI RANK INTO AND ALONG TOORN ST FICKSBURG, INTO AND ALONG R712 TO HARRISMITH INTO AND ALC STREET, INTO CARTWRIGHT FLATS TAXI RANK.					
	ALTERNATIVELY: VIA PINETOWN ON RETURN TRIPS TO DURBAN (D FROM FICKSBURG TAXI RANKTO N3 INTO AND ALONG M13 TO PIN M13, JOIN N3 AT PARADISE VALLEY INTO AND ALONG N3 TO DURBA CARTWRIGHT FLATS TAXI RANK.	NETOWN INTO A	ND ALONG OLD MAIN ROAD RIGHT INTO CROMPTON STREET TO			
	NO PASSENGERS TO BE PICKED UP IN PINETOWN.					
2.6			TTING DOWN OF PASSENGERS EN ROUTE.			
12.6	NO PASSENGERS TO BE PICKED UP IN PINETOWN. 21004R21004R00049761 - CHARTER SERVICE:	NTO FIRST AVE	NUE / STAMFORDHILL ROAD INTO ARGYLE ROAD JOIN M4			

		transport		GAZETTE
Q2		Department:		LGKZNG10-2023-JUN
		Transport Province of KwaZulu-Nata	al	REGION: ALL
40.0				
12.8		0049739 - DURBAN TO LADYSMITH/ EI		AD, UMGENI ROAD INTO LEOPOLD STREET, JOIN
				IRN AT QUEEN STREET TO LADYSMITH TAXI RANK
			INTO N11, INTO AND ALONG R103, JOIN N3 AT C RT STREET, UMGENI ROAD TO CRABBE STREET	OLENSO, INTO AND ALONG N3 TO DURBAN, INTO TAXI RANK.
12.9			VED TAXI RANK IN MANDINI DIRECT AND RETUR	2N
	ALONG N2 UNTI		ARNALL TO R102, INTO AND ALONG R102 TO R2	JOIN M4 PROCEED TO N2 AT BALLITO, INTO AND 58 INTO MANDINI, INTO AND ALONG MAIN ROAD
	RETURN TRIP.			
	ALONG R245, IN	ITO N2, JOIN M4 AT BALLITO, PROCEE	S MAIN ROAD FROM AMATIKULU, INTO R258, INT ED ALONG M4 TO DURBAN, RIGHT INTO ARGYLE RIGHT INTO ALICE STREET, LEFT INTO ALBERT \$	ROAD, LEFT INTO UMGENI ROAD, RIGHT INTO
12.10	21004R2100F51	0049737 - DURBAN TO NEWCASTLE		
	ALONG N3 AND		O AND ALONG R103, INTO AND ALONG N11 TO N	AD AND TURN INTO LEOPOLD STREET, INTO AND IEWCASTLE, TURN INTO ALLEN STREET, INTO
			STREET, INTO KIRKLAND STREET, INTO ALLEN DURBAN, INTO OLD DUTCH ROAD, ALICE STRE	STREET, INTO AND ALONG N11, INTO AND ALONG ET
12.11			VED TAXI RANK IN STANGER DIRECT AND RE TU	JRN
	ROUTE: FROM ( UMHLALI, JOIN I AND RETURN.	CARTWRIGHT FLATS TAXI RANK INTO R102 VIA SHAKASKRAAL TURN INTO C	UMGENI ROAD TURN INTO ARGYLE ROAD AND CHIEF ALBERT LUTHULI STREET INTO BALCOMB	JOIN M4, INTO AND ALONG M4, INTO R214 VIA E ROAD TO KWA DUKUZA/STANGER TAXI RANK
	RETURN TRIP.			
	INTO R214 VIA L	JMHLALI , INTO AND ALONG M4 TO DU	NTO BALCOMBE ROAD, INTO CHIEF ALBERT LUT JRBAN, INTO ARGYLE ROAD, LEFT INTO UMGEN LEFT INTO ALBERT STREET, INTO CARTWRIGH	
12.12		0049749 - DURBAN TO MKUZE ED TAXI RANK IN DURBAN TO APPRO'	VED TAXI RANK IN MKUZE DIRECT AND RETURN	I.
			I ROAD TURN INTO ARGYLE ROAD AND JOIN M4 ENUE TO MKUZE TAXI RANK AND RETURN.	PROCEED TO N2 AT BALLITO, INTO AND ALONG
	RETURN			
	RIGHT INTO AR		) MAIN ROAD, INTO AND ALONG N2, JOIN M4 AT I D, RIGHT INTO LEOPOLD STREET, RIGHT INTO V TAXI RANK.	
12.13		0049743 - DURBAN TO MELMOTH ED TAXI RANKS IN DURBAN TO APPRO	OVED TAXI RANK IN MELMOTH DIRECT AND RET	URN.
				AD INTO ARGYLE ROAD JOIN M4 PROCEED TO N2 STREET TO MELMOTH TAXI RANK AND RETURN.
	RETURN			
	DURBAN, RIGHT	FINTO ARGYLE ROAD, LEFT INTO UM	, INTO AND ALONG R66, INTO AND ALONG N2, JC GENI ROAD, RIGHT INTO LEOPOLD STREET, RIG ROAD TO CRABBE STREET TAXI RANK.	DIN M4 AT BALLITO; PROCEED ALONG M4 TO SHT IN TO WARWICK AVENUE, RIGHT INTO ALICE
12.14	21004R22071P1	0049740 - DURBAN TO GINGINDLOVU		
			VED TAXI RANK IN GINGINDLOVU DIRECT AND R	
	ROAD JOIN M4 I	PROCEED TO N2 AT BALLITO, PROCE	KI RANK, INTO OSBORNE STREET, INTO FIRST AV ED ALONG THE N2 TO R258, INTO AND ALONG F REET TO GINGINDLOVU TAXI RANK AND RETURN	R258, INTO AND ALONG ROAD R102 TO MAIN
	BALLITO, PROC	EED ALONG M4 TO DURBAN, RIGHT IN	NK INTO MAIN STREET, INTO AND ALONG R102, NTO ARGYLE ROAD, LEFT INTO UMGENI ROAD, F T INTO ALBERT STREET, INTO UMGENI ROAD TC	RIGHT INTO LEOPOLD STREET, RIGHT INTO

		transport	GAZETTE
2		Department:	
		Transport	REGION: ALL
	SAUK SAUK	Province of KwaZulu-Natal	REGION. ALL
12.15			KI RANK IN MTUBATUBA DIRECT AND RETURN
	PROCEED TO N	2 AT BALLITO, INTO AND ALONG N2 TO BHOB	ORNE STREET INTO FIRST AVENUE / STAMFORDHILL ROAD INTO ARGYLE ROAD JOIN M4 OZA ROAD (MTUBATUBA) INTO AND ALONG BHOBOZA ROAD, INTO AND ALONG O AND ALONG NYATHI ROAD TO MTUBATUBA TAXI RANK AND RETURN.
	RETURN TRIP.		
	INTO AND ALON INTO UMGENI R	IG BHOBOZA ROAD, INTO AND ALONG N2, JOI	ATHI ROAD, INTO AND ALONG JOHN ROSS ROAD, INTO AND ALONG RIVERVIEW ROAD, IN M4 AT BALLITO, PROCEED ALONG M4 TO DURBAN, RIGHT INTO ARGYLE ROAD, LEFT NTO WARWICK AVENUE, RIGHT INTO ALICE STREET, LEFT INTO ALBERT STREET,
12.16		049752 - DURBAN TO NONGOMA ED TAXI RANK IN DURBAN TO APPROVED TAX	KI RANK IN NONGOMA .
	FORWARD TRIP	<u>'</u>	
	M4 PROCEED TO		)RNE STREET, INTO FIRST AVENUE / STAMFORDHILL ROAD INTO ARGYLE ROAD AND JOIN :6, INTO AND ALONG R66 BY PASSING ESHOWE, INTO AND ALONG R34, TURN TO R66 TO ND RETURN.
	RETURN TRIP.		
	AND ALONG N2,	, JOIN M4 AT BALLITO, PROCEED ALONG M4 T	SSING ULUNDI, INTO AND ALONG R34, INTO AND ALONG R66 BY PASSING ESHOWE, INTO O DURBAN, RIGHT INTO ARGYLE ROAD, LEFT INTO UMGENI ROAD, RIGHT INTO LEOPOLD STREET, LEFT INTO ALBERT STREET, UMGENI ROAD, TO CRABBE STREET TAXI RANK.
12.17	21004R2207BP1	0049733 - DURBAN TO DUNDEE	
	N3 AND PROCE		, INTO FIRST AVENUE JOIN EPSOME ROAD, UMGENI ROAD INTO LEOPOLD STREET JOIN R103, JOIN N11 PROCEED TO R692 TO DUNDEE INTO AND ALONG R68, INTO DUNDEE ) RETURN.
			NTO AND ALONG R692, INTO AND ALONG N11, INTO AND ALONG R103, JOIN N3 AT DAD, ALICE STREET, LEFT INTO ALBERT STREET, UMGENI ROAD TO CRABBE STREET
12.18		0049745 - DURBAN TO BABANANGO ED TAXI RANK IN DURBAN TO APPROVED TAኦ	KI RANK IN BABANANGO DIRECT AND RETURN.
			TURN INTO ARGYLE ROAD AND JOIN M4 PROCEED TO N2 AT BALLITO, INTO AND ALONG G R68 TO TAXI RANK AT BABANANGO AND RETURN.
	RETURN TRIP		
	INTO ARGYLE R		AND ALONG R66, INTO N2, JOIN M4 AT BALLITO; PROCEED ALONG M4 TO DURBAN, RIGHT LEOPOLD STREET, RIGHT INTO WARWICK AVENUE, RIGHT INTO ALICE STREET, LEFT
12.19		0049756 - DURBAN TO VRYHEID ED TAXI RANK IN DURBAN TO APPROVED TA> 9.	KI RANK IN VRYHEID DIRECT AND RETURN
	BALLITO INTO A		ORNE STREET, INTO FIRST AVENUE, STAMFORDHILL ROAD JOIN M4 PROCEED TO N2 AT O AND ALONG R34 VIA MELMOTH AND CONTINUE TO VRYHEID EAST ON R34 JOIN EID TAXI RANK AND RETURN.
	RETURN TRIP.		
	ALONG R66 VIA UMGENI ROAD,	GINGINDLOVU, INTO AND ALONG N2, JOIN M	NTO STRETCH STREET, INTO R34 WEST, INTO AND ALONG R34 VIA MELMOTH, INTO AND 4 AT BALLITO, PROCEED ALONG M4 TO DURBAN, RIGHT INTO ARGYLE ROAD, LEFT INTO WARWICK AVENUE, RIGHT INTO ALICE STREET, LEFT INTO ALBERT STREET, UMGENI
		RIP IS THE FORWARD TRIP IN REVERSE SAVE	AND EXCEPT WHERE ONE WAY STREETS IN CITY AREAS DO NOT ALLOW THIS TO THAT OF THE FORWARD TRIP AND AS PRESCRIBED BY THE RELEVANT LOCAL
12.20	21004R2207TM1	0049736 - DURBAN TO HLUHLUWE	
	N2 AT BALLITO,		, INTO FIRST AVENUE / STAMFORDHILL ROAD INTO ARGYLE ROAD JOIN M4 PROCEED TO INTO MAIN ROAD HLULUWE, INTO HLULUWE TAXI RANK AND RETURN.
	RIGHT INTO ARC		ONG R22, INTO AND ALONG N2, JOIN M4 AT BALLITO; PROCEED ALONG M4 TO DURBAN, T INTO LEOPOLD STREET, RIGHT INTO WARWICK AVENUE, RIGHT INTO ALICE STREET, E STREET TAXI RANK
12.21	21004R2207W31	10049734 - DURBAN TO RICHARDS BAY	
	N2 AT BALLITO,		, INTO FIRST AVENUE / STAMFORDHILL ROAD INTO ARGYLE ROAD JOIN M4 PROCEED TO NG R34 (JOHN ROSS HIGHWAY), INTO AND ALONG BULLION ROAD, INTO KRUGER RAND
	ALONG N2, JOIN	M4 AT BALLITO, PROCEED ALONG M4 TO DU	), INTO AND ALONG BULLION ROAD, ALONG R34 (JOHN ROSS HIGHWAY), INTO AND JRBAN, RIGHT INTO ARGYLE ROAD, LEFT INTO UMGENI ROAD, RIGHT INTO LEOPOLD STREET, LEFT INTO ALBERT STREET, INTO UMGENI ROAD INTO CRABBE STREET TAXI

		transport		GAZETTE
25		Department:		
		Transport		
1	AUTORIAL SALES	Province of KwaZulu-Natal		REGION: ALL
12.22		0049741 - DURBAN TO EMPANGENI ED TAXI RANK IN DURBAN TO APPROVED TA	AXI RANKS IN EMPANGENI DIRECT AND RET	URN.
	N2 AT BALLITO,		ONG R66 BY PASSING GINGINDLOVU, INTO A	DAD INTO ARGYLE ROAD JOIN M4 PROCEED TO ALONG R102 TO EMPANGENI, LEFT INTO AND
	RETURN			
	AND ALONG N2,		TO DURBAN, RIGHT INTO ARGYLE ROAD, L	D ALONG R66 BY PASSING GINGINDLOVU, INTO EFT INTO UMGENI ROAD, RIGHT INTO LEOPOLD O UMGENI ROAD TO CRABBE STREET TAXI
	N2 AT BALLITO,		ONG R66 BY PASSING GINGINDLOVU INTO A	DAD INTO ARGYLE ROAD JOIN M4 PROCEED TO IND ALONG R102, INTO AND ALONG TANNER
	RETURN			
	N2, JOIN M4 AT INTO WARWICK	BALLITO, PROCEED ALONG M4 TO DURBAN AVENUE, RIGHT INTO ALICE STREET, LEFT	, RIGHT INTO ARGYLE ROAD, INTO UMGENI	ALONG R66 BY PASSING GINGINDLOVU, INTO ROAD, RIGHT INTO LEOPOLD STREET, RIGHT ) TO CRABBE STREET TAXI RANK.
12.23		10049760 - DURBAN TO WELKOM.		
	HARRISMITH, IN		AL, INTO AND ALONG R70 VIA VENTERSBEI	DNG LEOPOLD STREET INTO AND ALONG N3 TO RG, INTO AND ALONG R73 VIA VIRGINIA INTO I.
	RETURN TRIP.			
	AND ALONG R70		VIA SENEKAL AND BETHLEHEM, INTO HARR	DAD, INTO AND ALONG R73 VIA VIRGINIA, INTO SISMITH, INTO AND ALONG N3 TO DURBAN, INTO
	ALTERNATIVEL	Y: VIA PINETOWN ON RETURN TRIPS TO DU	RBAN (DROP PASSENGERS ONLY).	
		ITO N3 INTO AND ALONG M13 TO PINETOV LEY INTO AND ALONG N3 TO DURBAN INTO (		T INTO CROMPTON STREET TO M13, JOIN N3 AT WRIGHT FLATS TAXI RANK.
	NO PASSENGER NB: RETURN JO	RS TO BE PICKED UP IN PINETOWN. DURNEY		
				S IN CITY AREAS DO NOT ALLOW THIS WHER SCRIBED BY THE RELEVANT LOCAL AUTHORITY.
12.24	21004R7203CE1 FROM APPROVE FORWARD TRIP	0049759 - DURBAN TO QWA QWA ED TAXI RANK IN DURBAN TO APPROVED TA ?.	AXI RANK IN QWAQWA DIRECT AND RETURN	N
		CARTWRIGHT FLATS TAXI RANK INTO AND A ROM HARRISMITH ALONG R712, INTO AND AI		OPOLD STREET, INTO AND ALONG N3 TO LONG MAMPOI STREET TO QWAQWA TAXI RANK
	ALTERNATIVEL	YINTO AND ALONG N3 TO R74, INTO AND T TO QWAQWA TAXI RANK AND RETURN.	ALONG R74, TO R712, INTO AND ALONG R7	12, INTO AND ALONG R57 TO PHUTHADITJABA,
	RETURN TRIP.			
	ALONG N3 TO D	OURBAN, INTO OLD DUTCH ROAD, ALICE STR	REET, LEFT INTO ALBERT STREET, INTO CAI	ND ALONG R712 TO HARRISMITH, INTO AND RTWRIGHT FLATS TAXI RANK.
		Y: VIA PINETOWN ON RETURN TRIPS TO DU	, , , , , , , , , , , , , , , , , , ,	
	M13, JOIN N3 AT CARTWRIGHT F	TA TAXI RANKTO N3 INTO AND ALONG M13 T PARADISE VALLEY INTO AND ALONG N3 TO 'LATS TAXI RANK. RS TO BE PICKED UP IN PINETOWN.		I ROAD RIGHT INTO CROMPTON STREET TO STREET LEFT INTO ALBERT STREET TO
12.25		10049731 - DURBAN TO MAHLABATHINI STREET TAXI RANK, INTO OSBORNE STREE		
	PROCEED TO N	2 AT BALLITO, INTO AND ALONG N2 TO R66, ULUNDI, INTO PRINCESS MAGOGO STREET	INTO AND ALONG R66 BY PASSING ESHOW	
	ESHOWE, INTO INTO LEOPOLD STREET TAXI R/	STREET, RIGHT INTO WARWICK AVENUE, R ANK.	EED ALONG M4 TO DURBAN, RIGHT INTO A	334, INTO AND ALONG R66 BY PASSING RGYLE ROAD, LEFT INTO UMGENI ROAD, RIGHT RT STREET, INTO UMGENI ROAD TO CRABBE
12.26		0053699 - DURBAN TO GINGINDLOVU		
		ED TAXI RANK IN DURBAN TO APPROVED TA		
	PROCEED TO N	CRABBE STREET TAXI RANK, INTO OSBORNI 12 AT BALLITO, PROCEED ALONG THE N2 TO CONTINUE ALONG MAIN STREET TO GINGIN	R258, INTO AND ALONG R258, INTO AND AL	
	RETURN TRIP.			
	DURBAN, RIGHT	GINGINDLOVU TAXI RANK INTO MAIN STREE T INTO ARGYLE ROAD, LEFT INTO UMGENI R NTO ALBERT STREET, INTO UMGENI ROAD	OAD, RIGHT INTO LEOPOLD STREET, RIGH	4 AT BALLITO; PROCEED ALONG M4 TO T INTO WARWICK AVENUE, RIGHT INTO ALICE

		transport		GAZETTE
		Department:		LGKZNG10-2023-JUN
		Transport		
	ADDIALON SALIS	Province of KwaZulu-Natal		REGION: ALL
12.27		0049748 - DURBAN TO ESHOWE ED TAXI RANK IN DURBAN TO APPROVEI	) TAXI RANK IN ESHOWE DIRECT AND RETURI	ν.
	PROCEED TO N		IE STREET INTO FIRST AVENUE / STAMFORDH R66, INTO AND ALONG R66, TO ESHOWE, INTO	
	RETURN			
	BALLITO, PROCI	EED ALONG M4 TO DURBAN, RIGHT INTO	AND ALONG JOHN ROSS HIGHWAY, INTO ANI DARGYLE ROAD, LEFT INTO UMGENI ROAD, R ITO ALBERT STREET, UMGENI ROAD TO CRAB	
12.28	KZPRERC27280	38 - DURBAN TO STANDERTON.		
	STREET), INTO I INTO LYELL STR MBEKI DRIVE, IN	N3, PASS MOOI RIVER OFF RAMP AND T REET, LYELL STREET BECOMES N11, PA		
	RETURN ROUTE	-		
	TAMBO STREET MENTIONED BE	, LEFT TO N11 OFF RAMP AND TURN LEI	TO MONANI MASIYELA STREET, LEFT TO VRY FT TO R103, PASS ROOSBOM AND COLENSO O D, INTO JOHANNES NKOSI (ALICE STREET), LE	OFF RAMP AND LEFT TO N3, PASS ALL PLACES
12.29	KZPRERC27282	83 - DURBAN TO WITBANK.		
	STREET), INTO I INTO LYELL STR	N3, PASS MOOI RIVER OFF RAMP AND T REET, LYELL STREET BECOMING N11, PA	JRN RIGHT TO R103, PASS COLENSO, PASS R SS LADYSMITH, PASS NEWCASTLE, PASS CH	IES INGUCE, RIGHT DAVID WEBSTER (LEOPOLD OOSBOM OFF RAMP AND TURN RIGHT TO N11, ARLESTOWN, PASS VOLKSRUST, PASS TO BEAUTY AVENUE, TO DUVAN TAXI RANK IN
	RETURN ROUTE	Ξ.		
	AND LEFT TO R	103, PASS ROOSBOM AND COLENSO OF	ŚTREET, LEFT TO R544, RIGHT TO M35, LEFT F RAMP AND LEFT TO N3, LEFT TO OLD DUTCI MNGENI ROAD, LEFT TO CRABBE STREET TAX	H ROAD, INTO JOHANNES NKOSI (ALICE
12.30	KZPRERC27285	77 - DURBAN TO VEREENIGING		
	STREET), INTO I	N3, PASS PIETERMARITZBURG, PASS MO	NUE, BECOMES EPSOM ROAD, WHICH BECOM DOI RIVER, PASS HARRISMITH, PASS WARDEN TO VEREENIGING TAXI RANK (RS022) AND RE	
	RETURN ROUTE			
		EFT TO OLD DUTCH ROAD, INTO JOHANI		ABOVE MENTIONED PLACES THAT ARE ON THE (ALBERT STREET), INTO UMGENI ROAD, LEFT TO

		<b>transport</b> Department: Transport Province of KwaZulu-Natal		GAZETTE LGKZNG10-2023-JUN REGION: ALL
1) 3)	Applicant: WL K ID NO. 86122153		2) 4)	Gazette Number: LGKZNG10-2023-JUN Applicant Address: SUITE 32 UMNGENI CENTRE 273 UMNGENI ROAD DURBAN 4001
5)	Existing Licence ID NO. NOT APP	e Holder: NOT APPLICABLE LICABLE	6)	Existing Licence Holder Address: NOT APPLICABLE
7) 9) 11)	Type of applicat Vehicle Type: M Region: DURBA		8) 10)	<b>Operating Licence Number:</b> NOTAVAILABLE 1 X 21 (SEATED) + 0 (STANDING)
, 12.1	21004R11008Z10	049758 - DURBAN TO JOHANNESBURG		
	FROM APPROVED TAXI RANK IN DURBAN TO WANDERERS STREET, JOHANNESBURG TO PARK CITY TAXI RANK NO. 2 DIRECT AND RETURN. ROUTE: FROM CRABBE STREET / OSBORNE STREET TAXI RANK INTO FIRST AVENUE, EPSOME ROAD, UMGENI ROAD, LEOPOLD STREET, INTO AND ALONG N3 BY PASSING PIETERMARTIZBURG, HARRISMITH TO M2 WEST JOHANNESBURG, INTO AND ALONG HARROW ROAD, ANDERSON STREET, TROY STREET, PLAIN STREET, WANDERERS STREET, TO WANDERERS STREET TAXI RANK JOHANNESBURG AND RETURN. RETURN TRIP. ROUTE: FROM WANDERERS STREET TAXI RANK INTO PLAIN STREET, TROY STREET, ANDERSON STREET, INTO AND ALONG HARROW ROAD, INTO AND ALONG WANDERERS STREET TAXI RANK INTO PLAIN STREET, TROY STREET, ANDERSON STREET, INTO AND ALONG HARROW ROAD, ALICE STREET,			
12.2	LEFT INTO ALBERT STREET, UMGENI ROAD INTO CRABBE STREET / OSBORNE STREET TAXI RANK.			
	ALONG M4 TO D		NI ROAD, RIG	STANGER, INTO AND ALONG N2, JOIN M4 AT BALLITO, PROCEED HT INTO LEOPOLD STREET, RIGHT INTO WARWICK AVENUE, RIGHT IK.
12.3 21004R21004R00049746 - DURBAN TO MANGUZA FROM APPROVED TAXI RANKS IN DURBAN TO APPROVED TAXI RANKS IN MANGUZA DIRECT AND RETURN.		A DIRECT AND RETURN.		
	N2, INTO AND A			DAD AND JOIN M4 PROCEED TO N2 AT BALLITO, INTO AND ALONG NG R22 TO KWANGWANASE, INTO MAIN ROAD KWANGWANASE
	BALLITO, PROCI		REET, LEFT IN	ND ALONG R38 PASSING JOZINI, INTO AND ALONG N2, JOIN M4 AT TO UMGENI ROAD, RIGHT INTO LEOPOLD STREET, RIGHT INTO RTWRIGHT FLATS TAXI RANK.
12.4		0049751 - DURBAN TO PONGOLA I RANKS IN DURBAN TO APPROVED TAXI RANKS IN PC	NGOLA DIRE	CT AND RETURN.
		GHT FLATS TAXI RANK, INTO UMGENI ROAD, INTO AR NING INTO PONGOLA TAXI RANK AND RETURN.	GYLE ROAD J	OIN M4 PROCEED TO N2 AT BALLITO, INTO AND ALONG N2 TO
	RETURN			
	UMGENI ROAD,			ALONG M4 TO DURBAN, RIGHT INTO ARGYLE ROAD, LEFT INTO SHT INTO ALICE STREET LEFT INTO ALBERT STREET, INTO
12.5		0049757 - DURBAN TO FICKSBURG ED TAXI RANK IN DURBAN TO APPROVED TAXI RANK IN	N FICKSBURG	DIRECT AND RETURN
	HARRISMITH IN		RIESBERG, IN	GHT INTO AND ALONG LEOPOLD STREET INTO AND ALONG N3 TO ITO AND ALONG R26 TO FICKSBURG, INTO MC CABE STREET, INTO
	RETURN TRIP.			
	FICKSBURG, INT			CABE STREET INTO AND ALONG R26, INTO AND ALONG R711 VIA 3AN, INTO OLD DUTCH ROAD, ALICE STREET, LEFT INTO ALBERT
	FROM FICKSBUI M13, JOIN N3 AT CARTWRIGHT F		TOWN INTO A	RS ONLY): ND ALONG OLD MAIN ROAD RIGHT INTO CROMPTON STREET TO ITCH ROAD, ALICE STREET LEFT INTO ALBERT STREET TO
12.6		0049761 - CHARTER SERVICE: INTS WITHIN THE PROVINCE OF KZN ONLY. NO PICKIN	NG UP OR SET	TING DOWN OF PASSENGERS EN ROUTE.
12.7	FROM CRABBE			NUE / STAMFORDHILL ROAD INTO ARGYLE ROAD JOIN M4 NND ALONG R618 TO TAXI RANK AT HLABISA AND RETURN.
	ROAD, LEFT INT			T BALLITO, PROCEED ALONG M4 TO DURBAN, RIGHT INTO ARGYLE WICK AVENUE, RIGHT INTO ALICE STREET, LEFT INTO ALBERT

		transport		GAZETTE
2		Department:	_	
		Transport		
	August Augus	Province of KwaZulu-Na	atal	REGION: ALL
12.8	21004R2100BF1	0049739 - DURBAN TO LADYSMITH	/ EMNAMBITHI	
			IE STREET INTO FIRST AVENUE, JOIN EPSOME RO/ 13 AT COLENSO JOIN N11 INTO LADYSMITH AND TU	
	OLD DUTCH RO	AD, ALICE STREET, LEFT INTO ALB	ET, INTO N11, INTO AND ALONG R103, JOIN N3 AT C ERT STREET, UMGENI ROAD TO CRABBE STREET	
12.9			ROVED TAXI RANK IN MANDINI DIRECT AND RETURI	N
	ALONG N2 UNTI		TO UMGENI ROAD TURN INTO ARGYLE ROAD AND . DARNALL TO R102, INTO AND ALONG R102 TO R25 NI TAXI RANK AND RETURN.	
	RETURN TRIP.			
	ALONG R245, IN	TO N2, JOIN M4 AT BALLITO, PROC	NG MAIN ROAD FROM AMATIKULU, INTO R258, INTO EED ALONG M4 TO DURBAN, RIGHT INTO ARGYLE E, RIGHT INTO ALICE STREET, LEFT INTO ALBERT S	ROAD, LEFT INTO UMGENI ROAD, RIGHT INTO
12.10	21004R2100F51	0049737 - DURBAN TO NEWCASTLE		
	ALONG N3 AND	PROCEED TO R103 AT COLENSO I	IE STREET, INTO FIRST AVENUE INTO EPSOME RO/ NTO AND ALONG R103, INTO AND ALONG N11 TO NI EWCASTLE TAXI RANK AND RETURN.	
			ER STREET, INTO KIRKLAND STREET, INTO ALLEN S TO DURBAN, INTO OLD DUTCH ROAD, ALICE STREE	
12.11			ROVED TAXI RANK IN STANGER DIRECT AND RE TU	RN
			TO UMGENI ROAD TURN INTO ARGYLE ROAD AND . O CHIEF ALBERT LUTHULI STREET INTO BALCOMBI	
	RETURN TRIP.			
	INTO R214 VIA U	JMHLALI , INTO AND ALONG M4 TO	K INTO BALCOMBE ROAD, INTO CHIEF ALBERT LUT DURBAN, INTO ARGYLE ROAD, LEFT INTO UMGENI ET LEFT INTO ALBERT STREET, INTO CARTWRIGHT	ROAD, RIGHT INTO LEOPOLD STREET, RIGHT
12.12		0049749 - DURBAN TO MKUZE ED TAXI RANK IN DURBAN TO APPF	ROVED TAXI RANK IN MKUZE DIRECT AND RETURN.	
			ENI ROAD TURN INTO ARGYLE ROAD AND JOIN M4 VENUE TO MKUZE TAXI RANK AND RETURN.	PROCEED TO N2 AT BALLITO, INTO AND ALONG
	RETURN			
	RIGHT INTO AR	AXI RANK INTO EAGLE AVENUE, IN GYLE ROAD, LEFT INTO UMGENI R ERT STREET TO CARTWRIGHT FLA	ITO MAIN ROAD, INTO AND ALONG N2, JOIN M4 AT E DAD, RIGHT INTO LEOPOLD STREET, RIGHT INTO W TS TAXI RANK.	BALLITO, PROCEED ALONG M4 TO DURBAN, VARWICK AVENUE, RIGHT INTO ALICE STREET,
12.13		0049743 - DURBAN TO MELMOTH ED TAXI RANKS IN DURBAN TO APF	PROVED TAXI RANK IN MELMOTH DIRECT AND RET	URN.
			BORNE, INTO FIRST AVENUE / STAMFORDHILL ROA ID ALONG R66 TO MELMOTH, INTO AND VICTORIA S	
	RETURN			
	DURBAN, RIGHT	INTO ARGYLE ROAD, LEFT INTO U	ET, INTO AND ALONG R66, INTO AND ALONG N2, JC JMGENI ROAD, RIGHT INTO LEOPOLD STREET, RIGI NI ROAD TO CRABBE STREET TAXI RANK.	
12.14		0049740 - DURBAN TO GINGINDLO\		
			ROVED TAXI RANK IN GINGINDLOVU DIRECT AND R	
	ROAD JOIN M4 I	PROCEED TO N2 AT BALLITO, PRO	AXI RANK, INTO OSBORNE STREET, INTO FIRST AV CEED ALONG THE N2 TO R258, INTO AND ALONG R STREET TO GINGINDLOVU TAXI RANK AND RETURN	258, INTO AND ALONG ROAD R102 TO MAIN
	BALLITO, PROC	EED ALONG M4 TO DURBAN, RIGH	RANK INTO MAIN STREET, INTO AND ALONG R102, I T INTO ARGYLE ROAD, LEFT INTO UMGENI ROAD, F EFT INTO ALBERT STREET, INTO UMGENI ROAD TO	RIGHT INTO LEOPOLD STREET, RIGHT INTO

		transport		GAZETTE
275		Department:		
1		Transport		LGKZNG10-2023-JUN
	ALTER ALTER	Province of KwaZulu-Natal		REGION: ALL
12.15			TAXI RANK IN MTUBATUBA DIRECT AND RETU	JRN
	PROCEED TO N	2 AT BALLITO, INTO AND ALONG N2 TO BH	SBORNE STREET INTO FIRST AVENUE / STAM IOBOZA ROAD (MTUBATUBA) INTO AND ALON NTO AND ALONG NYATHI ROAD TO MTUBATU	
	RETURN TRIP.			
	INTO AND ALON	IG BHOBOZA ROAD, INTO AND ALONG N2,		S ROAD, INTO AND ALONG RIVERVIEW ROAD, O DURBAN, RIGHT INTO ARGYLE ROAD, LEFT E STREET, LEFT INTO ALBERT STREET,
12.16	FROM APPROVE	049752 - DURBAN TO NONGOMA ED TAXI RANK IN DURBAN TO APPROVED 1	TAXI RANK IN NONGOMA .	
	FORWARD TRIP			
	M4 PROCEED TO		R66, INTO AND ALONG R66 BY PASSING ESH	IFORDHILL ROAD INTO ARGYLE ROAD AND JOIN IOWE, INTO AND ALONG R34, TURN TO R66 TO
	RETURN TRIP.			
	AND ALONG N2,	JOIN M4 AT BALLITO, PROCEED ALONG M		O AND ALONG R66 BY PASSING ESHOWE, INTO EFT INTO UMGENI ROAD, RIGHT INTO LEOPOLD GENI ROAD, TO CRABBE STREET TAXI RANK.
12.17	21004R2207BP10	0049733 - DURBAN TO DUNDEE		
	N3 AND PROCEE		NG R103, JOIN N11 PROCEED TO R692 TO DU	D, UMGENI ROAD INTO LEOPOLD STREET JOIN INDEE INTO AND ALONG R68, INTO DUNDEE
			8, INTO AND ALONG R692, INTO AND ALONG I ROAD, ALICE STREET, LEFT INTO ALBERT ST	
12.18		0049745 - DURBAN TO BABANANGO ED TAXI RANK IN DURBAN TO APPROVED 1	TAXI RANK IN BABANANGO DIRECT AND RETU	JRN.
			AD TURN INTO ARGYLE ROAD AND JOIN M4 P ONG R68 TO TAXI RANK AT BABANANGO ANE	ROCEED TO N2 AT BALLITO, INTO AND ALONG ) RETURN.
	RETURN TRIP			
	INTO ARGYLE R		TO LEOPOLD STREET, RIGHT INTO WARWICK	LITO; PROCEED ALONG M4 TO DURBAN, RIGHT AVENUE, RIGHT INTO ALICE STREET, LEFT
12.19			TAXI RANK IN VRYHEID DIRECT AND RETURN	
	BALLITO INTO A		INTO AND ALONG R34 VIA MELMOTH AND CO	FORDHILL ROAD JOIN M4 PROCEED TO N2 AT NTINUE TO VRYHEID EAST ON R34 JOIN
	RETURN TRIP.			
	ALONG R66 VIA UMGENI ROAD,	GINGINDLOVU, INTO AND ALONG N2, JOIN		NTO AND ALONG R34 VIA MELMOTH, INTO AND IRBAN, RIGHT INTO ARGYLE ROAD, LEFT INTO REET, LEFT INTO ALBERT STREET, UMGENI
		RIP IS THE FORWARD TRIP IN REVERSE SA	AVE AND EXCEPT WHERE ONE WAY STREETS BLE TO THAT OF THE FORWARD TRIP AND AS	
12.20	21004R2207TM1	0049736 - DURBAN TO HLUHLUWE		
	N2 AT BALLITO,		EET, INTO FIRST AVENUE / STAMFORDHILL RO VE INTO MAIN ROAD HLULUWE, INTO HLULUW	DAD INTO ARGYLE ROAD JOIN M4 PROCEED TO /E TAXI RANK AND RETURN.
	RIGHT INTO ARC		GHT INTO LEOPOLD STREET, RIGHT INTO WA	T BALLITO; PROCEED ALONG M4 TO DURBAN, RWICK AVENUE, RIGHT INTO ALICE STREET,
12.21	21004R2207W31	0049734 - DURBAN TO RICHARDS BAY		
	N2 AT BALLITO,			DAD INTO ARGYLE ROAD JOIN M4 PROCEED TO ALONG BULLION ROAD, INTO KRUGER RAND
	ALONG N2, JOIN	M4 AT BALLITO, PROCEED ALONG M4 TO	DAD, INTO AND ALONG BULLION ROAD, ALON DURBAN, RIGHT INTO ARGYLE ROAD, LEFT I CE STREET, LEFT INTO ALBERT STREET, INTO	NTO UMGENI ROAD, RIGHT INTO LEOPOLD

		transport	GAZETTE
2		Department:	
		Transport Province of KwaZulu-Natal	REGION: ALL
1	States		
12.22		0049741 - DURBAN TO EMPANGENI ED TAXI RANK IN DURBAN TO APPROVED TA	AXI RANKS IN EMPANGENI DIRECT AND RETURN.
	N2 AT BALLITO,	STREET TAXI RANK, INTO OSBORNE STREE INTO AND ALONG N2 TO R66, INTO AND ALO OSS HIGHWAY TO EMPANGENI "A" TAXI RAN	T, INTO FIRST AVENUE / STAMFORDHILL ROAD INTO ARGYLE ROAD JOIN M4 PROCEED TO DNG R66 BY PASSING GINGINDLOVU, INTO ALONG R102 TO EMPANGENI, LEFT INTO AND IK AND RETURN.
	RETURN		
	AND ALONG N2	, JOIN M4 AT BALLITO, PROCEED ALONG M4	ROSS HIGHWAY, RIGHT INTO R102, INTO AND ALONG R66 BY PASSING GINGINDLOVU, INTO TO DURBAN, RIGHT INTO ARGYLE ROAD, LEFT INTO UMGENI ROAD, RIGHT INTO LEOPOLD E STREET, LEFT INTO ALBERT STREET, INTO UMGENI ROAD TO CRABBE STREET TAXI
	N2 AT BALLITO,		T, INTO FIRST AVENUE / STAMFORDHILL ROAD INTO ARGYLE ROAD JOIN M4 PROCEED TO DNG R66 BY PASSING GINGINDLOVU INTO AND ALONG R102, INTO AND ALONG TANNER ND RETURN.
	RETURN		
	N2, JOIN M4 AT INTO WARWICK	BALLITO, PROCEED ALONG M4 TO DURBAN, AVENUE, RIGHT INTO ALICE STREET, LEFT	R ROAD, INTO AND ALONG R102, INTO AND ALONG R66 BY PASSING GINGINDLOVU, INTO , RIGHT INTO ARGYLE ROAD, INTO UMGENI ROAD, RIGHT INTO LEOPOLD STREET, RIGHT INTO ALBERT STREET, INTO UMGENI ROAD TO CRABBE STREET TAXI RANK.
12.23		0049760 - DURBAN TO WELKOM.	
	HARRISMITH, IN	ITO AND ALONG N5 VIA BETHLEHEM, SENEK	LONG UMGENI ROAD, RIGHT INTO AND ALONG LEOPOLD STREET INTO AND ALONG N3 TO (AL, INTO AND ALONG R70 VIA VENTERSBERG, INTO AND ALONG R73 VIA VIRGINIA INTO AD TO TAXI RANK IN WELKOM AND RETURN.
	RETURN TRIP.		
	AND ALONG R7		)THUSI ROAD, INTO AND ALONG POWER ROAD, INTO AND ALONG R73 VIA VIRGINIA, INTO VIA SENEKAL AND BETHLEHEM, INTO HARRISMITH, INTO AND ALONG N3 TO DURBAN, INTO EET, INTO CARTWRIGHT FLATS TAXI RANK.
ALTERNATIVELY: VIA PINETOWN ON RETURN TRIPS TO DURBAN (DROP PASSENGERS ONLY).		RBAN (DROP PASSENGERS ONLY).	
			VN INTO AND ALONG OLD MAIN ROAD RIGHT INTO CROMPTON STREET TO M13, JOIN N3 AT DLD DUTCH ROAD, ALICE STREET TO CARTWRIGHT FLATS TAXI RANK.
	NB: RETURN JO THE RETURN TH	RIP IS THE FORWARD TRIP IN REVERSE SAV	/E AND EXCEPT WHERE ONE WAY STREETS IN CITY AREAS DO NOT ALLOW THIS WHER THAT OF THE FORWARD TRIP AND AS PRESCRIBED BY THE RELEVANT LOCAL AUTHORITY.
12.24	21004R7203CE1	0049759 - DURBAN TO QWA QWA ED TAXI RANK IN DURBAN TO APPROVED TA	XXI RANK IN QWAQWA DIRECT AND RETURN
			LONG UMGENI ROAD, INTO AND ALONG LEOPOLD STREET, INTO AND ALONG N3 TO LONG R57 TO PHUTHADITJABA INTO AND ALONG MAMPOI STREET TO QWAQWA TAXI RANK
		YINTO AND ALONG N3 TO R74, INTO AND A T TO QWAQWA TAXI RANK AND RETURN.	ALONG R74, TO R712, INTO AND ALONG R712, INTO AND ALONG R57 TO PHUTHADITJABA,
	RETURN TRIP.		
			IPOI STREET, INTO AND ALONG R57, INTO AND ALONG R712 TO HARRISMITH, INTO AND REET, LEFT INTO ALBERT STREET, INTO CARTWRIGHT FLATS TAXI RANK.
	ALTERNATIVEL	Y: VIA PINETOWN ON RETURN TRIPS TO DUI	RBAN (DROP PASSENGERS ONLY).
	M13, JOIN N3 AT CARTWRIGHT F		TO PINETOWN INTO AND ALONG OLD MAIN ROAD RIGHT INTO CROMPTON STREET TO D DURBAN INTO OLD DUTCH ROAD, ALICE STREET LEFT INTO ALBERT STREET TO
12.25	FROM CRABBE PROCEED TO N		T, INTO FIRST AVENUE / STAMFORDHILL ROAD INTO ARGYLE ROAD AND JOIN M4 INTO AND ALONG R66 BY PASSING ESHOWE, INTO AND ALONG R34, RIGHT INTO AND TO ULUNDI TAXI RANK AND RETURN.
	ESHOWE, INTO	AND ALONG N2, JOIN M4 AT BALLITO, PROC STREET, RIGHT INTO WARWICK AVENUE, R	, INTO AND ALONG R66, INTO AND ALONG R34, INTO AND ALONG R66 BY PASSING EED ALONG M4 TO DURBAN, RIGHT INTO ARGYLE ROAD, LEFT INTO UMGENI ROAD, RIGHT IGHT INTO ALICE STREET, LEFT INTO ALBERT STREET, INTO UMGENI ROAD TO CRABBE
12.26	2206LS22071P1	0053699 - DURBAN TO GINGINDLOVU	
	FROM APPROVE	ED TAXI RANK IN DURBAN TO APPROVED TA	AXI RANK IN GINGINDLOVU DIRECT AND RETURN.
	PROCEED TO N		E STREET, INTO FIRST AVENUE/STAMFORDHILL ROAD INTO ARGYLE ROAD JOIN M4 R258, INTO AND ALONG R258, INTO AND ALONG ROAD R102 TO MAIN STREET, IDLOVU TAXI RANK AND RETURN.
	RETURN TRIP.		
	DURBAN, RIGHT		T, INTO AND ALONG R258, INTO N2, JOIN M4 AT BALLITO; PROCEED ALONG M4 TO COAD, RIGHT INTO LEOPOLD STREET, RIGHT INTO WARWICK AVENUE, RIGHT INTO ALICE TO CRABBE STREET TAXI RANK.

		transport		GAZETTE
Q.		Department:		LGKZNG10-2023-JUN
		Transport		REGION: ALL
	Sum Sum	Province of KwaZulu-Natal		REGION: ALL
12.27		0049748 - DURBAN TO ESHOWE ED TAXI RANK IN DURBAN TO APPROVE	ED TAXI RANK IN ESHOWE DIRECT AND	RETURN.
	PROCEED TO N		R66, INTO AND ALONG R66, TO ESHOW	IFORDHILL ROAD INTO ARGYLE ROAD JOIN M4 /E, INTO AND ALONG JOHN ROSS HIGHWAY, INTO
	RETURN			
	BALLITO, PROCI	EED ALONG M4 TO DURBAN, RIGHT INT		ITO AND ALONG R66, INTO AND ALONG N2, JOIN M4 AT OAD, RIGHT INTO LEOPOLD STREET, RIGHT INTO O CRABBE STREET TAXI RANK.
12.28	KZPRERC27280	38 - DURBAN TO STANDERTON.		
	STREET), INTO I INTO LYELL STR MBEKI DRIVE, IN	N3, PASS MOOI RIVER OFF RAMP AND REET, LYELL STREET BECOMES N11, P/	TURN RIGHT TO R103, PASS COLENSO, ASS NEWCASTLE, LEFT TO ADELADE TA	BECOMES INGUCE, RIGHT DAVID WEBSTER (LEOPOLD PASS ROOSBOM OFF RAMP AND TURN RIGHT TO N11, MBO STREET, PASS VOLKSRUST, RIGHT TO GOVAN TO BURGER STREET INTO BURGER STREET INTO
	RETURN ROUTE			
	TAMBO STREET MENTIONED BE	LEFT TO N11 OFF RAMP AND TURN L	EFT TO R103, PASS ROOSBOM AND COL AD, INTO JOHANNES NKOSI (ALICE STRI	TO VRY STREET, LEFT TO R23, RIGHT TO ADELADE ENSO OFF RAMP AND LEFT TO N3, PASS ALL PLACES SET), LEFT TO INGCUCE (ALBERT STREET), INTO
12.29	KZPRERC27282	83 - DURBAN TO WITBANK.		
	STREET), INTO I INTO LYELL STR	N3, PASS MOOI RIVER OFF RAMP AND REET, LYELL STREET BECOMING N11, F	TURN RIGHT TO R103, PASS COLENSO, PASS LADYSMITH, PASS NEWCASTLE, P	BECOMES INGUCE, RIGHT DAVID WEBSTER (LEOPOLD PASS ROOSBOM OFF RAMP AND TURN RIGHT TO N11, ASS CHARLESTOWN, PASS VOLKSRUST, PASS RIGHT TO BEAUTY AVENUE, TO DUVAN TAXI RANK IN
	RETURN ROUTE	I.		
	AND LEFT TO R	103, PASS ROOSBOM AND COLENSO O		5, LEFT TO N17, RIGHT TO M35, INTO N11 OFF RAMP ) DUTCH ROAD, INTO JOHANNES NKOSI (ALICE ET TAXI RANK.
12.30	KZPRERC27285	77 - DURBAN TO VEREENIGING		
	STREET), INTO I	N3, PASS PIETERMARITZBURG, PASS M		BECOMES INGUCE, RIGHT DAVID WEBSTER (LEOPOLD /ARDEN, LEFT TO R54, LEFT TO R42, RIGHT TO IND RETURN ON THE SAME ROUTE.
	RETURN ROUTE	<u> </u>		
		EFT TO OLD DUTCH ROAD, INTO JOHAN		ASS ALL ABOVE MENTIONED PLACES THAT ARE ON THE NGUCE (ALBERT STREET), INTO UMGENI ROAD, LEFT TO

	Department:		GAZETTE LGKZNG10-2023-JUN			
4	Transport Province of KwaZulu-Natal		REGION: ALL			
)	Application Number: APP0157005	2)	Gazette Number: LGKZNG10-2023-JUN			
3)	Applicant: WL KOZA ID NO. 8612215364088 Association: DURBAN LONG DISTANCE TAXI ASSOCIATION	4)	Applicant Address: SUITE 32 UMNGENI CENTRE 273 UMNGENI ROAD DURBAN 4001			
5)	Existing Licence Holder: NOT APPLICABLE ID NO. NOT APPLICABLE	6)	Existing Licence Holder Address: NOT APPLICABLE			
7)	Type of application: NEW OPERATING LICENCE	8)	Operating Licence Number: NOTAVAILABLE			
9)	Vehicle Type: MINIBUS	10)	1 X 15 (SEATED) + 0 (STANDING)			
11) 12.1	Region: DURBAN CENTRAL 21004R11008Z10049758 - DURBAN TO JOHANNESBURG					
	FROM APPROVED TAXI RANK IN DURBAN TO WANDERERS STREET, JOH	ANNESBUR	RG TO PARK CITY TAXI RANK NO. 2 DIRECT AND RETURN.			
	ROUTE: FROM CRABBE STREET / OSBORNE STREET TAXI RANK INTO FI ALONG N3 BY PASSING PIETERMARTIZBURG, HARRISMITH TO M2 WEST TROY STREET, PLAIN STREET, WANDERERS STREET, TO WANDERERS	JOHANNES	SBURG, INTO AND ALONG HARROW ROAD, ANDERSON STREET,			
	RETURN TRIP.					
	ROUTE: FROM WANDERERS STREET TAXI RANK INTO PLAIN STREET, TF AND ALONG M2 EAST, INTO AND ALONG N3 PASSING HARRISMITH, AND LEFT INTO ALBERT STREET, UMGENI ROAD INTO CRABBE STREET / OSE	PIETERMA	RITZBURG TO DURBAN, INTO OLD DUTCH ROAD, ALICE STREET,			
12.2	21004R21004R00049732 - DURBAN TO KRANSKOP FROM CARTWRIGHT FLATS TAXI RANK, INTO UMGENI ROAD TURN INTO N2 INTO AND ALONG R74 BY PASSING STANGER TO KRANSKOP, RIGHT	) ARGYLE R INTO MAIN	OAD AND JOIN M4 PROCEED TO N2 AT BALLITO, PROCEED ALONG ROAD KRANSKOP TO KRANSKOP TAXI RANK AND RETURN.			
	FROM KRANSKOP TAXI RANK, INTO MAIN ROAD, INTO AND ALONG R74 BY PASSING STANGER, INTO AND ALONG N2, JOIN M4 AT BALLITO, PROCEED ALONG M4 TO DURBAN, RIGHT INTO ARGYLE ROAD, LEFT INTO UMGENI ROAD, RIGHT INTO LEOPOLD STREET, RIGHT INTO WARWICK AVENUE, RIGH INTO ALICE STREET, LEFT INTO ALBERT STREET TO CARTWRIGHT FLATS TAXI RANK.					
12.3	21004R21004R00049746 - DURBAN TO MANGUZA FROM APPROVED TAXI RANKS IN DURBAN TO APPROVED TAXI RANKS IN MANGUZA DIRECT AND RETURN.					
	FROM CARTWRIGHT FLATS TAXI RANK INTO UMGENI ROAD TURN INTO N2, INTO AND ALONG R38, INTO AND ALONG R38 BY PASSING JOZINI INT TO KWANGWANSE TAXI RANK AND RETURN.					
	RETURN					
	FROM KWANGWANASE TAXI RANK INTO MAIN ROAD, INTO AND ALONG I BALLITO, PROCEED ALONG M4 TO DURBAN, RIGHT INTO ARGYLE STREE WARWICK AVENUE, RIGHT INTO ALICE STREET, LEFT INTO ALBERT STR	ET, LEFT IN	TO UMGENI ROAD, RIGHT INTO LEOPOLD STREET, RIGHT INTO			
2.4	21004R21004R00049751 - DURBAN TO PONGOLA APPROVED TAXI RANKS IN DURBAN TO APPROVED TAXI RANKS IN PON					
	FROM CARTWRIGHT FLATS TAXI RANK, INTO UMGENI ROAD, INTO ARGY PONGOLA, TURNING INTO PONGOLA TAXI RANK AND RETURN.	YLE ROAD J	OIN M4 PROCEED TO N2 AT BALLITO, INTO AND ALONG N2 TO			
	RETURN					
	FROM PONGOLA TAXI RANK, INTO AND ALONG N2, JOIN M4 AT BALLITO, UMGENI ROAD, RIGHT INTO LEOPOLD STREET, RIGHT INTO WARWICK A CARTWRIGHT FLATS TAXI RANK.					
	21004R21004R00049757 - DURBAN TO FICKSBURG FROM APPROVED TAXI RANK IN DURBAN TO APPROVED TAXI RANK IN F					
12.5	FORWARD TRIP	FICKSBURG	DIRECT AND RETURN			
12.5		NI ROAD RI ESBERG, IN	GHT INTO AND ALONG LEOPOLD STREET INTO AND ALONG N3 TO			
2.5	FORWARD TRIP ROUTE: FROM CARTWRIGHT FLATS TAXI RANK INTO AND ALONG UMGE HARRISMITH INTO AND ALONG R712, INTO AND ALONG R711 VIA FOURI	NI ROAD RI ESBERG, IN	GHT INTO AND ALONG LEOPOLD STREET INTO AND ALONG N3 TO			
2.5	FORWARD TRIP ROUTE: FROM CARTWRIGHT FLATS TAXI RANK INTO AND ALONG UMGE HARRISMITH INTO AND ALONG R712, INTO AND ALONG R711 VIA FOURI AND ALONG TOORN STREET TO TAXI RANK IN FICKSBURG AND RETURN	INI ROAD RI ESBERG, IN N. T, INTO MC	GHT INTO AND ALONG LEOPOLD STREET INTO AND ALONG N3 TO ITO AND ALONG R26 TO FICKSBURG, INTO MC CABE STREET, INTO CABE STREET INTO AND ALONG R26, INTO AND ALONG R711 VIA			
2.5	FORWARD TRIP ROUTE: FROM CARTWRIGHT FLATS TAXI RANK INTO AND ALONG UMGE HARRISMITH INTO AND ALONG R712, INTO AND ALONG R711 VIA FOURI AND ALONG TOORN STREET TO TAXI RANK IN FICKSBURG AND RETURN RETURN TRIP. ROUTE: FROM FICKSBURG TAXI RANK INTO AND ALONG TOORN STREE FICKSBURG, INTO AND ALONG R712 TO HARRISMITH INTO AND ALONG I	INI ROAD RI ESBERG, IN N. T, INTO MC N3 TO DURI PASSENGE DWN INTO A	GHT INTO AND ALONG LEOPOLD STREET INTO AND ALONG N3 TO ITO AND ALONG R26 TO FICKSBURG, INTO MC CABE STREET, INTO CABE STREET INTO AND ALONG R26, INTO AND ALONG R711 VIA 3AN, INTO OLD DUTCH ROAD, ALICE STREET, LEFT INTO ALBERT ERS ONLY): ND ALONG OLD MAIN ROAD RIGHT INTO CROMPTON STREET TO			
	FORWARD TRIP ROUTE: FROM CARTWRIGHT FLATS TAXI RANK INTO AND ALONG UMGE HARRISMITH INTO AND ALONG R712, INTO AND ALONG R711 VIA FOURI AND ALONG TOORN STREET TO TAXI RANK INTO AND ALONG TOORN STREET FICKSBURG, INTO AND ALONG R712 TO HARRISMITH INTO AND ALONG I STREET, INTO CARTWRIGHT FLATS TAXI RANK. ALTERNATIVELY: VIA PINETOWN ON RETURN TRIPS TO DURBAN (DROP FROM FICKSBURG TAXI RANKTO N3 INTO AND ALONG M13 TO PINETC M13, JOIN N3 AT PARADISE VALLEY INTO AND ALONG N3 TO DURBAN, IN CARTWRIGHT FLATS TAXI RANK.	T, INTO MC ESBERG, IN N. T, INTO MC N3 TO DURI PASSENGE WN INTO A NTO OLD DL	GHT INTO AND ALONG LEOPOLD STREET INTO AND ALONG N3 TO ITO AND ALONG R26 TO FICKSBURG, INTO MC CABE STREET, INTO CABE STREET INTO AND ALONG R26, INTO AND ALONG R711 VIA 3AN, INTO OLD DUTCH ROAD, ALICE STREET, LEFT INTO ALBERT ERS ONLY): ND ALONG OLD MAIN ROAD RIGHT INTO CROMPTON STREET TO JTCH ROAD, ALICE STREET LEFT INTO ALBERT STREET TO			
12.5	FORWARD TRIP ROUTE: FROM CARTWRIGHT FLATS TAXI RANK INTO AND ALONG UMGE HARRISMITH INTO AND ALONG R712, INTO AND ALONG R711 VIA FOURI AND ALONG TOORN STREET TO TAXI RANK IN FICKSBURG AND RETURN RETURN TRIP. ROUTE: FROM FICKSBURG TAXI RANK INTO AND ALONG TOORN STREET FICKSBURG, INTO AND ALONG R712 TO HARRISMITH INTO AND ALONG I STREET, INTO CARTWRIGHT FLATS TAXI RANK. ALTERNATIVELY: VIA PINETOWN ON RETURN TRIPS TO DURBAN (DROP FROM FICKSBURG TAXI RANKTO N3 INTO AND ALONG M13 TO PINETC M13, JOIN N3 AT PARADISE VALLEY INTO AND ALONG N3 TO DURBAN, IN CARTWRIGHT FLATS TAXI RANK. NO PASSENGERS TO BE PICKED UP IN PINETOWN. 21004R21004R00049761 - CHARTER SERVICE:	INI ROAD RI ESBERG, IN V. T, INTO MC N3 TO DURI PASSENGE WINI INTO A NTO OLD DL G UP OR SET FIRST AVE!	GHT INTO AND ALONG LEOPOLD STREET INTO AND ALONG N3 TO ITO AND ALONG R26 TO FICKSBURG, INTO MC CABE STREET, INTO CABE STREET INTO AND ALONG R26, INTO AND ALONG R711 VIA 3AN, INTO OLD DUTCH ROAD, ALICE STREET, LEFT INTO ALBERT ERS ONLY): ND ALONG OLD MAIN ROAD RIGHT INTO CROMPTON STREET TO JTCH ROAD, ALICE STREET LEFT INTO ALBERT STREET TO TTING DOWN OF PASSENGERS EN ROUTE.			

		transport	GAZETTE	I.
22		Department:	LGKZNG10-2023-JU	
		Transport		
	AUR AUR	Province of KwaZulu-Nata		
12.8		0049739 - DURBAN TO LADYSMITH/ EN		
			STREET INTO FIRST AVENUE, JOIN EPSOME ROAD, UMGENI ROAD INTO LEOPO AT COLENSO JOIN N11 INTO LADYSMITH AND TURN AT QUEEN STREET TO LAD'	
			INTO N11, INTO AND ALONG R103, JOIN N3 AT COLENSO, INTO AND ALONG N3 T RT STREET, UMGENI ROAD TO CRABBE STREET TAXI RANK.	TO DURBAN, INTO
12.9			VED TAXI RANK IN MANDINI DIRECT AND RETURN	
	ALONG N2 UNTI		UMGENI ROAD TURN INTO ARGYLE ROAD AND JOIN M4 PROCEED TO N2 AT BA ARNALL TO R102, INTO AND ALONG R102 TO R258 INTO MANDINI, INTO AND ALC FAXI RANK AND RETURN.	
	RETURN TRIP.			
	ALONG R245, IN	ITO N2, JOIN M4 AT BALLITO, PROCEE	S MAIN ROAD FROM AMATIKULU, INTO R258, INTO AND ALONG R102 VIA DARNAI ED ALONG M4 TO DURBAN, RIGHT INTO ARGYLE ROAD, LEFT INTO UMGENI ROA RIGHT INTO ALICE STREET, LEFT INTO ALBERT STREET TO CARTWRIGHT FLATS	AD, RIGHT INTO
12.10	21004R2100F51	0049737 - DURBAN TO NEWCASTLE		
	ALONG N3 AND		STREET, INTO FIRST AVENUE INTO EPSOME ROAD AND TURN INTO LEOPOLD S O AND ALONG R103, INTO AND ALONG N11 TO NEWCASTLE, TURN INTO ALLEN /CASTLE TAXI RANK AND RETURN.	
			STREET, INTO KIRKLAND STREET, INTO ALLEN STREET, INTO AND ALONG N11, ) DURBAN, INTO OLD DUTCH ROAD, ALICE STREET	, INTO AND ALONG
12.11			VED TAXI RANK IN STANGER DIRECT AND RE TURN	
			UMGENI ROAD TURN INTO ARGYLE ROAD AND JOIN M4, INTO AND ALONG M4, CHIEF ALBERT LUTHULI STREET INTO BALCOMBE ROAD TO KWA DUKUZA/STAN	
	RETURN TRIP.			
	INTO R214 VIA L	JMHLALI , INTO AND ALONG M4 TO DU	NTO BALCOMBE ROAD, INTO CHIEF ALBERT LUTHULI STREET, JOIN THE R102 V JRBAN, INTO ARGYLE ROAD, LEFT INTO UMGENI ROAD, RIGHT INTO LEOPOLD S LEFT INTO ALBERT STREET, INTO CARTWRIGHT FLATS TAXI RANK.	IA SHAKASKRAAL, STREET, RIGHT
12.12		0049749 - DURBAN TO MKUZE ED TAXI RANK IN DURBAN TO APPRO\	VED TAXI RANK IN MKUZE DIRECT AND RETURN.	
			I ROAD TURN INTO ARGYLE ROAD AND JOIN M4 PROCEED TO N2 AT BALLITO, II ENUE TO MKUZE TAXI RANK AND RETURN.	NTO AND ALONG
	RETURN			
	RIGHT INTO AR		) MAIN ROAD, INTO AND ALONG N2, JOIN M4 AT BALLITO, PROCEED ALONG M4 D, RIGHT INTO LEOPOLD STREET, RIGHT INTO WARWICK AVENUE, RIGHT INTO TAXI RANK.	
12.13		0049743 - DURBAN TO MELMOTH ED TAXI RANKS IN DURBAN TO APPRO	OVED TAXI RANK IN MELMOTH DIRECT AND RETURN.	
			ORNE, INTO FIRST AVENUE / STAMFORDHILL ROAD INTO ARGYLE ROAD JOIN MA ALONG R66 TO MELMOTH, INTO AND VICTORIA STREET TO MELMOTH TAXI RAN	
	RETURN			
	DURBAN, RIGHT	INTO ARGYLE ROAD, LEFT INTO UMO	; INTO AND ALONG R66, INTO AND ALONG N2, JOIN M4 AT BALLITO; PROCEED A GENI ROAD, RIGHT INTO LEOPOLD STREET, RIGHT IN TO WARWICK AVENUE, RI ROAD TO CRABBE STREET TAXI RANK.	ALONG M4 TO IGHT INTO ALICE
12.14	21004R22071P1	0049740 - DURBAN TO GINGINDLOVU		
	FROM APPROVE	ED TAXI RANK IN DURBAN TO APPROV	VED TAXI RANK IN GINGINDLOVU DIRECT AND RETURN	
	ROAD JOIN M4 I	PROCEED TO N2 AT BALLITO, PROCE	(I RANK, INTO OSBORNE STREET, INTO FIRST AVENUE / STAMFORDHILL ROAD I ED ALONG THE N2 TO R258, INTO AND ALONG R258, INTO AND ALONG ROAD R REET TO GINGINDLOVU TAXI RANK AND RETURN.	
	BALLITO, PROC	EED ALONG M4 TO DURBAN, RIGHT IN	NK INTO MAIN STREET, INTO AND ALONG R102, INTO AND ALONG R258, INTO N2 NTO ARGYLE ROAD, LEFT INTO UMGENI ROAD, RIGHT INTO LEOPOLD STREET, T INTO ALBERT STREET, INTO UMGENI ROAD TO CRABBE STREET TAXI RANK.	2, JOIN M4 AT RIGHT INTO

		transport	GAZETTE
2		Department:	
		Transport	REGION: ALL
	AND	Province of KwaZulu-Natal	REGION: ALL
12.15			XI RANK IN MTUBATUBA DIRECT AND RETURN
	PROCEED TO N	2 AT BALLITO, INTO AND ALONG N2 TO BHOB	ORNE STREET INTO FIRST AVENUE / STAMFORDHILL ROAD INTO ARGYLE ROAD JOIN M4 IOZA ROAD (MTUBATUBA) INTO AND ALONG BHOBOZA ROAD, INTO AND ALONG O AND ALONG NYATHI ROAD TO MTUBATUBA TAXI RANK AND RETURN.
	RETURN TRIP.		
	INTO AND ALON INTO UMGENI R	IG BHOBOZA ROAD, INTO AND ALONG N2, JOI	YATHI ROAD, INTO AND ALONG JOHN ROSS ROAD, INTO AND ALONG RIVERVIEW ROAD, IN M4 AT BALLITO, PROCEED ALONG M4 TO DURBAN, RIGHT INTO ARGYLE ROAD, LEFT INTO WARWICK AVENUE, RIGHT INTO ALICE STREET, LEFT INTO ALBERT STREET,
12.16		1049752 - DURBAN TO NONGOMA ED TAXI RANK IN DURBAN TO APPROVED TAX	KI RANK IN NONGOMA .
	FORWARD TRIP	<u>.</u>	
	M4 PROCEED TO		DRNE STREET, INTO FIRST AVENUE / STAMFORDHILL ROAD INTO ARGYLE ROAD AND JOIN 36, INTO AND ALONG R66 BY PASSING ESHOWE, INTO AND ALONG R34, TURN TO R66 TO ND RETURN.
	RETURN TRIP.		
	AND ALONG N2, STREET, RIGHT	, JOIN M4 AT BALLITO, PROCEED ALONG M4 T INTO WARWICK AVENUE, RIGHT INTO ALICE	SSING ULUNDI, INTO AND ALONG R34, INTO AND ALONG R66 BY PASSING ESHOWE, INTO TO DURBAN, RIGHT INTO ARGYLE ROAD, LEFT INTO UMGENI ROAD, RIGHT INTO LEOPOLD STREET, LEFT INTO ALBERT STREET, UMGENI ROAD, TO CRABBE STREET TAXI RANK.
12.17		0049733 - DURBAN TO DUNDEE	
	N3 AND PROCE		, INTO FIRST AVENUE JOIN EPSOME ROAD, UMGENI ROAD INTO LEOPOLD STREET JOIN R103, JOIN N11 PROCEED TO R692 TO DUNDEE INTO AND ALONG R68, INTO DUNDEE ) RETURN.
			NTO AND ALONG R692, INTO AND ALONG N11, INTO AND ALONG R103, JOIN N3 AT DAD, ALICE STREET, LEFT INTO ALBERT STREET, UMGENI ROAD TO CRABBE STREET
12.18		0049745 - DURBAN TO BABANANGO ED TAXI RANK IN DURBAN TO APPROVED ΤΑλ	XI RANK IN BABANANGO DIRECT AND RETURN.
			TURN INTO ARGYLE ROAD AND JOIN M4 PROCEED TO N2 AT BALLITO, INTO AND ALONG IG R68 TO TAXI RANK AT BABANANGO AND RETURN.
	RETURN TRIP		
	INTO ARGYLE R		AND ALONG R66, INTO N2, JOIN M4 AT BALLITO; PROCEED ALONG M4 TO DURBAN, RIGHT LEOPOLD STREET, RIGHT INTO WARWICK AVENUE, RIGHT INTO ALICE STREET, LEFT
12.19		0049756 - DURBAN TO VRYHEID ED TAXI RANK IN DURBAN TO APPROVED TAX	XI RANK IN VRYHEID DIRECT AND RETURN
	BALLITO INTO A		ORNE STREET, INTO FIRST AVENUE, STAMFORDHILL ROAD JOIN M4 PROCEED TO N2 AT O AND ALONG R34 VIA MELMOTH AND CONTINUE TO VRYHEID EAST ON R34 JOIN EID TAXI RANK AND RETURN.
	RETURN TRIP.		
	ALONG R66 VIA UMGENI ROAD,	GINGINDLOVU, INTO AND ALONG N2, JOIN M4	NTO STRETCH STREET, INTO R34 WEST, INTO AND ALONG R34 VIA MELMOTH, INTO AND 4 AT BALLITO, PROCEED ALONG M4 TO DURBAN, RIGHT INTO ARGYLE ROAD, LEFT INTO WARWICK AVENUE, RIGHT INTO ALICE STREET, LEFT INTO ALBERT STREET, UMGENI
		RIP IS THE FORWARD TRIP IN REVERSE SAVE	E AND EXCEPT WHERE ONE WAY STREETS IN CITY AREAS DO NOT ALLOW THIS E TO THAT OF THE FORWARD TRIP AND AS PRESCRIBED BY THE RELEVANT LOCAL
12.20	21004R2207TM1	0049736 - DURBAN TO HLUHLUWE	
	N2 AT BALLITO,		, INTO FIRST AVENUE / STAMFORDHILL ROAD INTO ARGYLE ROAD JOIN M4 PROCEED TO INTO MAIN ROAD HLULUWE, INTO HLULUWE TAXI RANK AND RETURN.
	RIGHT INTO ARC		ONG R22, INTO AND ALONG N2, JOIN M4 AT BALLITO; PROCEED ALONG M4 TO DURBAN, T INTO LEOPOLD STREET, RIGHT INTO WARWICK AVENUE, RIGHT INTO ALICE STREET, E STREET TAXI RANK
12.21	21004R2207W31	10049734 - DURBAN TO RICHARDS BAY	
	N2 AT BALLITO,		, INTO FIRST AVENUE / STAMFORDHILL ROAD INTO ARGYLE ROAD JOIN M4 PROCEED TO NG R34 (JOHN ROSS HIGHWAY), INTO AND ALONG BULLION ROAD, INTO KRUGER RAND
	ALONG N2, JOIN	M4 AT BALLITO, PROCEED ALONG M4 TO DU	), INTO AND ALONG BULLION ROAD, ALONG R34 (JOHN ROSS HIGHWAY), INTO AND JRBAN, RIGHT INTO ARGYLE ROAD, LEFT INTO UMGENI ROAD, RIGHT INTO LEOPOLD STREET, LEFT INTO ALBERT STREET, INTO UMGENI ROAD INTO CRABBE STREET TAXI

		transport		GAZETTE
25		Department:		
		Transport		
1	AUTORIAL SALES	Province of KwaZulu-Natal		REGION: ALL
12.22		0049741 - DURBAN TO EMPANGENI ED TAXI RANK IN DURBAN TO APPROVED TA	AXI RANKS IN EMPANGENI DIRECT AND RET	URN.
	N2 AT BALLITO,		ONG R66 BY PASSING GINGINDLOVU, INTO A	DAD INTO ARGYLE ROAD JOIN M4 PROCEED TO ALONG R102 TO EMPANGENI, LEFT INTO AND
	RETURN			
	AND ALONG N2,		TO DURBAN, RIGHT INTO ARGYLE ROAD, L	D ALONG R66 BY PASSING GINGINDLOVU, INTO EFT INTO UMGENI ROAD, RIGHT INTO LEOPOLD O UMGENI ROAD TO CRABBE STREET TAXI
	N2 AT BALLITO,		ONG R66 BY PASSING GINGINDLOVU INTO A	DAD INTO ARGYLE ROAD JOIN M4 PROCEED TO IND ALONG R102, INTO AND ALONG TANNER
	RETURN			
	N2, JOIN M4 AT INTO WARWICK	BALLITO, PROCEED ALONG M4 TO DURBAN AVENUE, RIGHT INTO ALICE STREET, LEFT	, RIGHT INTO ARGYLE ROAD, INTO UMGENI	ALONG R66 BY PASSING GINGINDLOVU, INTO ROAD, RIGHT INTO LEOPOLD STREET, RIGHT ) TO CRABBE STREET TAXI RANK.
12.23		10049760 - DURBAN TO WELKOM.		
	HARRISMITH, IN		AL, INTO AND ALONG R70 VIA VENTERSBEI	DNG LEOPOLD STREET INTO AND ALONG N3 TO RG, INTO AND ALONG R73 VIA VIRGINIA INTO I.
	RETURN TRIP.			
	AND ALONG R70		VIA SENEKAL AND BETHLEHEM, INTO HARR	DAD, INTO AND ALONG R73 VIA VIRGINIA, INTO SISMITH, INTO AND ALONG N3 TO DURBAN, INTO
	ALTERNATIVEL	Y: VIA PINETOWN ON RETURN TRIPS TO DU	RBAN (DROP PASSENGERS ONLY).	
		ITO N3 INTO AND ALONG M13 TO PINETOV LEY INTO AND ALONG N3 TO DURBAN INTO (		T INTO CROMPTON STREET TO M13, JOIN N3 AT WRIGHT FLATS TAXI RANK.
	NO PASSENGER NB: RETURN JO	RS TO BE PICKED UP IN PINETOWN. DURNEY		
				S IN CITY AREAS DO NOT ALLOW THIS WHER SCRIBED BY THE RELEVANT LOCAL AUTHORITY.
12.24	21004R7203CE1 FROM APPROVE FORWARD TRIP	0049759 - DURBAN TO QWA QWA ED TAXI RANK IN DURBAN TO APPROVED TA ?.	AXI RANK IN QWAQWA DIRECT AND RETURN	N
		CARTWRIGHT FLATS TAXI RANK INTO AND A ROM HARRISMITH ALONG R712, INTO AND AI		OPOLD STREET, INTO AND ALONG N3 TO LONG MAMPOI STREET TO QWAQWA TAXI RANK
	ALTERNATIVEL	YINTO AND ALONG N3 TO R74, INTO AND T TO QWAQWA TAXI RANK AND RETURN.	ALONG R74, TO R712, INTO AND ALONG R7	12, INTO AND ALONG R57 TO PHUTHADITJABA,
	RETURN TRIP.			
	ALONG N3 TO D	OURBAN, INTO OLD DUTCH ROAD, ALICE STR	REET, LEFT INTO ALBERT STREET, INTO CAI	ND ALONG R712 TO HARRISMITH, INTO AND RTWRIGHT FLATS TAXI RANK.
		Y: VIA PINETOWN ON RETURN TRIPS TO DU	, , , , , , , , , , , , , , , , , , ,	
	M13, JOIN N3 AT CARTWRIGHT F	TA TAXI RANKTO N3 INTO AND ALONG M13 T PARADISE VALLEY INTO AND ALONG N3 TO 'LATS TAXI RANK. RS TO BE PICKED UP IN PINETOWN.		I ROAD RIGHT INTO CROMPTON STREET TO STREET LEFT INTO ALBERT STREET TO
12.25		10049731 - DURBAN TO MAHLABATHINI STREET TAXI RANK, INTO OSBORNE STREE		
	PROCEED TO N	2 AT BALLITO, INTO AND ALONG N2 TO R66, ULUNDI, INTO PRINCESS MAGOGO STREET	INTO AND ALONG R66 BY PASSING ESHOW	
	ESHOWE, INTO INTO LEOPOLD STREET TAXI R/	STREET, RIGHT INTO WARWICK AVENUE, R ANK.	EED ALONG M4 TO DURBAN, RIGHT INTO A	334, INTO AND ALONG R66 BY PASSING RGYLE ROAD, LEFT INTO UMGENI ROAD, RIGHT RT STREET, INTO UMGENI ROAD TO CRABBE
12.26		0053699 - DURBAN TO GINGINDLOVU		
		ED TAXI RANK IN DURBAN TO APPROVED TA		
	PROCEED TO N	CRABBE STREET TAXI RANK, INTO OSBORNI 12 AT BALLITO, PROCEED ALONG THE N2 TO CONTINUE ALONG MAIN STREET TO GINGIN	R258, INTO AND ALONG R258, INTO AND AL	
	RETURN TRIP.			
	DURBAN, RIGHT	GINGINDLOVU TAXI RANK INTO MAIN STREE T INTO ARGYLE ROAD, LEFT INTO UMGENI R NTO ALBERT STREET, INTO UMGENI ROAD	OAD, RIGHT INTO LEOPOLD STREET, RIGH	4 AT BALLITO; PROCEED ALONG M4 TO T INTO WARWICK AVENUE, RIGHT INTO ALICE

		transport		GAZETTE
		Department:		LGKZNG10-2023-JUN
		Transport		
	ADDIALON SALIS	Province of KwaZulu-Natal		REGION: ALL
12.27		0049748 - DURBAN TO ESHOWE ED TAXI RANK IN DURBAN TO APPROVEI	) TAXI RANK IN ESHOWE DIRECT AND RETURI	ν.
	PROCEED TO N		IE STREET INTO FIRST AVENUE / STAMFORDH R66, INTO AND ALONG R66, TO ESHOWE, INTO	
	RETURN			
	BALLITO, PROCI	EED ALONG M4 TO DURBAN, RIGHT INTO	AND ALONG JOHN ROSS HIGHWAY, INTO ANI DARGYLE ROAD, LEFT INTO UMGENI ROAD, R ITO ALBERT STREET, UMGENI ROAD TO CRAB	
12.28	KZPRERC27280	38 - DURBAN TO STANDERTON.		
	STREET), INTO I INTO LYELL STR MBEKI DRIVE, IN	N3, PASS MOOI RIVER OFF RAMP AND T REET, LYELL STREET BECOMES N11, PA		
	RETURN ROUTE	-		
	TAMBO STREET MENTIONED BE	, LEFT TO N11 OFF RAMP AND TURN LEI	TO MONANI MASIYELA STREET, LEFT TO VRY FT TO R103, PASS ROOSBOM AND COLENSO O D, INTO JOHANNES NKOSI (ALICE STREET), LE	OFF RAMP AND LEFT TO N3, PASS ALL PLACES
12.29	KZPRERC27282	83 - DURBAN TO WITBANK.		
	STREET), INTO I INTO LYELL STR	N3, PASS MOOI RIVER OFF RAMP AND T REET, LYELL STREET BECOMING N11, PA	JRN RIGHT TO R103, PASS COLENSO, PASS R SS LADYSMITH, PASS NEWCASTLE, PASS CH	IES INGUCE, RIGHT DAVID WEBSTER (LEOPOLD OOSBOM OFF RAMP AND TURN RIGHT TO N11, ARLESTOWN, PASS VOLKSRUST, PASS TO BEAUTY AVENUE, TO DUVAN TAXI RANK IN
	RETURN ROUTE	Ξ.		
	AND LEFT TO R	103, PASS ROOSBOM AND COLENSO OF	ŚTREET, LEFT TO R544, RIGHT TO M35, LEFT F RAMP AND LEFT TO N3, LEFT TO OLD DUTCI MNGENI ROAD, LEFT TO CRABBE STREET TAX	H ROAD, INTO JOHANNES NKOSI (ALICE
12.30	KZPRERC27285	77 - DURBAN TO VEREENIGING		
	STREET), INTO I	N3, PASS PIETERMARITZBURG, PASS MO	NUE, BECOMES EPSOM ROAD, WHICH BECOM DOI RIVER, PASS HARRISMITH, PASS WARDEN TO VEREENIGING TAXI RANK (RS022) AND RE	
	RETURN ROUTE			
		EFT TO OLD DUTCH ROAD, INTO JOHANI		ABOVE MENTIONED PLACES THAT ARE ON THE (ALBERT STREET), INTO UMGENI ROAD, LEFT TO

		<b>transport</b> Department: Transport Province of KwaZulu-Natal		GAZETTE LGKZNG10-2023-JUN REGION: ALL		
1)	Application Nur	nber: APP0157007	2)	Gazette Number: LGKZNG10-2023-JUN		
3)	Applicant: WL K ID NO. 86122153	OZA	4)	Applicant Address: SUITE 32 UMNGENI CENTRE 273 UMNGENI ROAD DURBAN 4001		
5)	Existing Licence ID NO. NOT APP	e Holder: NOT APPLICABLE LICABLE	6)	Existing Licence Holder Address: NOT APPLICABLE		
7) 9)	Type of applicat Vehicle Type: M	ION: NEW OPERATING LICENCE	8) 10)	<b>Operating Licence Number:</b> NOTAVAILABLE 1 X 22 (SEATED) + 0 (STANDING)		
9) 11)	Region: DURBA		10)	TX 22 (SEATED) + 0 (STANDING)		
, 12.1	21004R11008Z10 FROM APPROVE	0049758 - DURBAN TO JOHANNESBURG ED TAXI RANK IN DURBAN TO WANDERERS STREET	, JOHANNESBUR	RG TO PARK CITY TAXI RANK NO. 2 DIRECT AND RETURN.		
	ALONG N3 BY P		VEST JOHANNES	IE, EPSOME ROAD, UMGENI ROAD, LEOPOLD STREET, INTO AND SBURG, INTO AND ALONG HARROW ROAD, ANDERSON STREET, XI RANK JOHANNESBURG AND RETURN.		
RETURN TRIP.						
	AND ALONG M2		AND PIETERMA	T, ANDERSON STREET, INTO AND ALONG HARROW ROAD, INTO RITZBURG TO DURBAN, INTO OLD DUTCH ROAD, ALICE STREET, EET TAXI RANK.		
12.2	2 21004R21004R00049732 - DURBAN TO KRANSKOP FROM CARTWRIGHT FLATS TAXI RANK, INTO UMGENI ROAD TURN INTO ARGYLE ROAD AND JOIN M4 PROCEED TO N2 AT BALLITO, PROCEED ALC N2 INTO AND ALONG R74 BY PASSING STANGER TO KRANSKOP, RIGHT INTO MAIN ROAD KRANSKOP TO KRANSKOP TAXI RANK AND RETURN.					
	FROM KRANSKOP TAXI RANK, INTO MAIN ROAD, INTO AND ALONG R74 BY PASSING STANGER, INTO AND ALONG N2, JOIN M4 AT BALLITO, PROC ALONG M4 TO DURBAN, RIGHT INTO ARGYLE ROAD, LEFT INTO UMGENI ROAD, RIGHT INTO LEOPOLD STREET, RIGHT INTO WARWICK AVENUE, INTO ALICE STREET, LEFT INTO ALBERT STREET TO CARTWRIGHT FLATS TAXI RANK.					
12.3	21004R21004R00049746 - DURBAN TO MANGUZA FROM APPROVED TAXI RANKS IN DURBAN TO APPROVED TAXI RANKS IN MANGUZA DIRECT AND RETURN.					
	FROM CARTWRIGHT FLATS TAXI RANK INTO UMGENI ROAD TURN INTO ARGYLE ROAD AND JOIN M4 PROCEED TO N2 AT BALLITO, INTO AND ALONG N2, INTO AND ALONG R38, INTO AND ALONG R38 BY PASSING JOZINI INTO AND ALONG R22 TO KWANGWANASE, INTO MAIN ROAD KWANGWANASE TO KWANGWANASE TAXI RANK AND RETURN.					
	RETURN					
	BALLITO, PROC	/ANASE TAXI RANK INTO MAIN ROAD, INTO AND ALC EED ALONG M4 TO DURBAN, RIGHT INTO ARGYLE S IUE, RIGHT INTO ALICE STREET, LEFT INTO ALBERT	TREET, LEFT IN	ND ALONG R38 PASSING JOZINI, INTO AND ALONG N2, JOIN M4 A TO UMGENI ROAD, RIGHT INTO LEOPOLD STREET, RIGHT INTO .RTWRIGHT FLATS TAXI RANK.		
12.4	21004R21004R00049751 - DURBAN TO PONGOLA APPROVED TAXI RANKS IN DURBAN TO APPROVED TAXI RANKS IN PONGOLA DIRECT AND RETURN.					
		IGHT FLATS TAXI RANK, INTO UMGENI ROAD, INTO A NING INTO PONGOLA TAXI RANK AND RETURN.	ARGYLE ROAD J	OIN M4 PROCEED TO N2 AT BALLITO, INTO AND ALONG N2 TO		
	RETURN					
	UMGENI ROAD,			ALONG M4 TO DURBAN, RIGHT INTO ARGYLE ROAD, LEFT INTO SHT INTO ALICE STREET LEFT INTO ALBERT STREET, INTO		
12.5		0049757 - DURBAN TO FICKSBURG ED TAXI RANK IN DURBAN TO APPROVED TAXI RANI	K IN FICKSBURG	DIRECT AND RETURN		
	HARRISMITH IN		OURIESBERG, IN	GHT INTO AND ALONG LEOPOLD STREET INTO AND ALONG N3 TO ITO AND ALONG R26 TO FICKSBURG, INTO MC CABE STREET, INT		
	RETURN TRIP.					
	FICKSBURG, INT			CABE STREET INTO AND ALONG R26, INTO AND ALONG R711 VIA 3AN, INTO OLD DUTCH ROAD, ALICE STREET, LEFT INTO ALBERT		
	FROM FICKSBU M13, JOIN N3 AT CARTWRIGHT F		NETOWN INTO A	RS ONLY): ND ALONG OLD MAIN ROAD RIGHT INTO CROMPTON STREET TO JTCH ROAD, ALICE STREET LEFT INTO ALBERT STREET TO		
12.6		0049761 - CHARTER SERVICE: NNTS WITHIN THE PROVINCE OF KZN ONLY. NO PIC	KING UP OR SET	TING DOWN OF PASSENGERS EN ROUTE.		
12.7	FROM CRABBE			NUE / STAMFORDHILL ROAD INTO ARGYLE ROAD JOIN M4 AND ALONG R618 TO TAXI RANK AT HLABISA AND RETURN.		
		TAXI RANK INTO AND ALONG R618, INTO AND ALON				

		transport		GAZETTE
2		Department:	_	
		Transport		
	August Augus	Province of KwaZulu-Na	atal	REGION: ALL
12.8	21004R2100BF1	0049739 - DURBAN TO LADYSMITH	/ EMNAMBITHI	
			IE STREET INTO FIRST AVENUE, JOIN EPSOME RO/ 13 AT COLENSO JOIN N11 INTO LADYSMITH AND TU	
	OLD DUTCH RO	AD, ALICE STREET, LEFT INTO ALB	ET, INTO N11, INTO AND ALONG R103, JOIN N3 AT C ERT STREET, UMGENI ROAD TO CRABBE STREET	
12.9			ROVED TAXI RANK IN MANDINI DIRECT AND RETURI	N
	ALONG N2 UNTI		TO UMGENI ROAD TURN INTO ARGYLE ROAD AND . DARNALL TO R102, INTO AND ALONG R102 TO R25 NI TAXI RANK AND RETURN.	
	RETURN TRIP.			
	ALONG R245, IN	TO N2, JOIN M4 AT BALLITO, PROC	NG MAIN ROAD FROM AMATIKULU, INTO R258, INTO EED ALONG M4 TO DURBAN, RIGHT INTO ARGYLE E, RIGHT INTO ALICE STREET, LEFT INTO ALBERT S	ROAD, LEFT INTO UMGENI ROAD, RIGHT INTO
12.10	21004R2100F51	0049737 - DURBAN TO NEWCASTLE		
	ALONG N3 AND	PROCEED TO R103 AT COLENSO I	IE STREET, INTO FIRST AVENUE INTO EPSOME RO/ NTO AND ALONG R103, INTO AND ALONG N11 TO NI EWCASTLE TAXI RANK AND RETURN.	
			ER STREET, INTO KIRKLAND STREET, INTO ALLEN S TO DURBAN, INTO OLD DUTCH ROAD, ALICE STREE	
12.11			ROVED TAXI RANK IN STANGER DIRECT AND RE TU	RN
			TO UMGENI ROAD TURN INTO ARGYLE ROAD AND . O CHIEF ALBERT LUTHULI STREET INTO BALCOMBI	
	RETURN TRIP.			
	INTO R214 VIA U	JMHLALI , INTO AND ALONG M4 TO	K INTO BALCOMBE ROAD, INTO CHIEF ALBERT LUT DURBAN, INTO ARGYLE ROAD, LEFT INTO UMGENI ET LEFT INTO ALBERT STREET, INTO CARTWRIGHT	ROAD, RIGHT INTO LEOPOLD STREET, RIGHT
12.12		0049749 - DURBAN TO MKUZE ED TAXI RANK IN DURBAN TO APPF	ROVED TAXI RANK IN MKUZE DIRECT AND RETURN.	
			ENI ROAD TURN INTO ARGYLE ROAD AND JOIN M4 VENUE TO MKUZE TAXI RANK AND RETURN.	PROCEED TO N2 AT BALLITO, INTO AND ALONG
	RETURN			
	RIGHT INTO AR	AXI RANK INTO EAGLE AVENUE, IN GYLE ROAD, LEFT INTO UMGENI R ERT STREET TO CARTWRIGHT FLA	ITO MAIN ROAD, INTO AND ALONG N2, JOIN M4 AT E DAD, RIGHT INTO LEOPOLD STREET, RIGHT INTO W TS TAXI RANK.	BALLITO, PROCEED ALONG M4 TO DURBAN, VARWICK AVENUE, RIGHT INTO ALICE STREET,
12.13		0049743 - DURBAN TO MELMOTH ED TAXI RANKS IN DURBAN TO APF	PROVED TAXI RANK IN MELMOTH DIRECT AND RET	URN.
			BORNE, INTO FIRST AVENUE / STAMFORDHILL ROA ID ALONG R66 TO MELMOTH, INTO AND VICTORIA S	
	RETURN			
	DURBAN, RIGHT	INTO ARGYLE ROAD, LEFT INTO U	ET, INTO AND ALONG R66, INTO AND ALONG N2, JC JMGENI ROAD, RIGHT INTO LEOPOLD STREET, RIGI NI ROAD TO CRABBE STREET TAXI RANK.	
12.14		0049740 - DURBAN TO GINGINDLO\		
			ROVED TAXI RANK IN GINGINDLOVU DIRECT AND R	
	ROAD JOIN M4 I	PROCEED TO N2 AT BALLITO, PRO	AXI RANK, INTO OSBORNE STREET, INTO FIRST AV CEED ALONG THE N2 TO R258, INTO AND ALONG R STREET TO GINGINDLOVU TAXI RANK AND RETURN	258, INTO AND ALONG ROAD R102 TO MAIN
	BALLITO, PROC	EED ALONG M4 TO DURBAN, RIGH	RANK INTO MAIN STREET, INTO AND ALONG R102, I T INTO ARGYLE ROAD, LEFT INTO UMGENI ROAD, F EFT INTO ALBERT STREET, INTO UMGENI ROAD TO	RIGHT INTO LEOPOLD STREET, RIGHT INTO

		transport		GAZETTE
275		Department:		
1		Transport		LGKZNG10-2023-JUN
	ALTER ALTER	Province of KwaZulu-Natal		REGION: ALL
12.15			TAXI RANK IN MTUBATUBA DIRECT AND RETU	JRN
	PROCEED TO N	2 AT BALLITO, INTO AND ALONG N2 TO BH	SBORNE STREET INTO FIRST AVENUE / STAM IOBOZA ROAD (MTUBATUBA) INTO AND ALON NTO AND ALONG NYATHI ROAD TO MTUBATU	
	RETURN TRIP.			
	INTO AND ALON	IG BHOBOZA ROAD, INTO AND ALONG N2,		S ROAD, INTO AND ALONG RIVERVIEW ROAD, O DURBAN, RIGHT INTO ARGYLE ROAD, LEFT SE STREET, LEFT INTO ALBERT STREET,
12.16	FROM APPROVE	049752 - DURBAN TO NONGOMA ED TAXI RANK IN DURBAN TO APPROVED 1	TAXI RANK IN NONGOMA .	
	FORWARD TRIP			
	M4 PROCEED TO		R66, INTO AND ALONG R66 BY PASSING ESH	IFORDHILL ROAD INTO ARGYLE ROAD AND JOIN IOWE, INTO AND ALONG R34, TURN TO R66 TO
	RETURN TRIP.			
	AND ALONG N2, STREET, RIGHT	, JOIN M4 AT BALLITO, PROCEED ALONG M INTO WARWICK AVENUE, RIGHT INTO ALI		O AND ALONG R66 BY PASSING ESHOWE, INTO EFT INTO UMGENI ROAD, RIGHT INTO LEOPOLD GENI ROAD, TO CRABBE STREET TAXI RANK.
12.17		0049733 - DURBAN TO DUNDEE		
	N3 AND PROCEE		NG R103, JOIN N11 PROCEED TO R692 TO DU	D, UMGENI ROAD INTO LEOPOLD STREET JOIN INDEE INTO AND ALONG R68, INTO DUNDEE
	FROM VICTORIA COLENSO, INTO TAXI RANK.	NSTREET TAXI RANK INTO AND ALONG RE AND ALONG N3 TO DURBAN, OLD DUTCH	8, INTO AND ALONG R692, INTO AND ALONG I I ROAD, ALICE STREET, LEFT INTO ALBERT ST	N11, INTO AND ALONG R103, JOIN N3 AT TREET, UMGENI ROAD TO CRABBE STREET
12.18		0049745 - DURBAN TO BABANANGO ED TAXI RANK IN DURBAN TO APPROVED 1	TAXI RANK IN BABANANGO DIRECT AND RETU	JRN.
			AD TURN INTO ARGYLE ROAD AND JOIN M4 P ONG R68 TO TAXI RANK AT BABANANGO ANE	ROCEED TO N2 AT BALLITO, INTO AND ALONG ) RETURN.
	RETURN TRIP			
	INTO ARGYLE R		TO LEOPOLD STREET, RIGHT INTO WARWICK	LITO; PROCEED ALONG M4 TO DURBAN, RIGHT X AVENUE, RIGHT INTO ALICE STREET, LEFT
12.19			TAXI RANK IN VRYHEID DIRECT AND RETURN	
	BALLITO INTO A		INTO AND ALONG R34 VIA MELMOTH AND CO	FORDHILL ROAD JOIN M4 PROCEED TO N2 AT NTINUE TO VRYHEID EAST ON R34 JOIN
	RETURN TRIP.			
	ALONG R66 VIA UMGENI ROAD,	GINGINDLOVU, INTO AND ALONG N2, JOIN		NTO AND ALONG R34 VIA MELMOTH, INTO AND JRBAN, RIGHT INTO ARGYLE ROAD, LEFT INTO REET, LEFT INTO ALBERT STREET, UMGENI
		RIP IS THE FORWARD TRIP IN REVERSE SA	AVE AND EXCEPT WHERE ONE WAY STREETS BLE TO THAT OF THE FORWARD TRIP AND AS	
12.20	21004R2207TM1	0049736 - DURBAN TO HLUHLUWE		
	N2 AT BALLITO,		EET, INTO FIRST AVENUE / STAMFORDHILL RO VE INTO MAIN ROAD HLULUWE, INTO HLULUW	DAD INTO ARGYLE ROAD JOIN M4 PROCEED TO VE TAXI RANK AND RETURN.
	RIGHT INTO ARC		GHT INTO LEOPOLD STREET, RIGHT INTO WA	T BALLITO; PROCEED ALONG M4 TO DURBAN, RWICK AVENUE, RIGHT INTO ALICE STREET,
12.21	21004R2207W31	0049734 - DURBAN TO RICHARDS BAY		
	N2 AT BALLITO,			DAD INTO ARGYLE ROAD JOIN M4 PROCEED TO ALONG BULLION ROAD, INTO KRUGER RAND
	ALONG N2, JOIN	M4 AT BALLITO, PROCEED ALONG M4 TO	DAD, INTO AND ALONG BULLION ROAD, ALON DURBAN, RIGHT INTO ARGYLE ROAD, LEFT I CE STREET, LEFT INTO ALBERT STREET, INTO	

		transport	GAZETTE
4		Department:	LGKZNG10-2023-JUN
4	Romanie Roma	Transport <b>Province of KwaZulu-Natal</b>	REGION: ALL
12.22		0049741 - DURBAN TO EMPANGENI ED TAXI RANK IN DURBAN TO APPROVED TAX	XI RANKS IN EMPANGENI DIRECT AND RETURN.
	N2 AT BALLITO,	STREET TAXI RANK, INTO OSBORNE STREET INTO AND ALONG N2 TO R66, INTO AND ALO OSS HIGHWAY TO EMPANGENI "A" TAXI RANI	, INTO FIRST AVENUE / STAMFORDHILL ROAD INTO ARGYLE ROAD JOIN M4 PROCEED TO NG R66 BY PASSING GINGINDLOVU, INTO ALONG R102 TO EMPANGENI, LEFT INTO AND < AND RETURN.
	RETURN		
	AND ALONG N2	, JOIN M4 AT BALLITO, PROCEED ALONG M4 1	OSS HIGHWAY, RIGHT INTO R102, INTO AND ALONG R66 BY PASSING GINGINDLOVU, INTO TO DURBAN, RIGHT INTO ARGYLE ROAD, LEFT INTO UMGENI ROAD, RIGHT INTO LEOPOLD STREET, LEFT INTO ALBERT STREET, INTO UMGENI ROAD TO CRABBE STREET TAXI
	N2 AT BALLITO,		, INTO FIRST AVENUE / STAMFORDHILL ROAD INTO ARGYLE ROAD JOIN M4 PROCEED TO NG R66 BY PASSING GINGINDLOVU INTO AND ALONG R102, INTO AND ALONG TANNER D RETURN.
	RETURN		
	N2, JOIN M4 AT INTO WARWICK	BALLITO, PROCEED ALONG M4 TO DURBAN, AVENUE, RIGHT INTO ALICE STREET, LEFT I	R ROAD, INTO AND ALONG R102, INTO AND ALONG R66 BY PASSING GINGINDLOVU, INTO RIGHT INTO ARGYLE ROAD, INTO UMGENI ROAD, RIGHT INTO LEOPOLD STREET, RIGHT NTO ALBERT STREET, INTO UMGENI ROAD TO CRABBE STREET TAXI RANK.
12.23	21004R7100MF1	0049760 - DURBAN TO WELKOM.	
	HARRISMITH, IN		ONG UMGENI ROAD, RIGHT INTO AND ALONG LEOPOLD STREET INTO AND ALONG N3 TO AL, INTO AND ALONG R70 VIA VENTERSBERG, INTO AND ALONG R73 VIA VIRGINIA INTO D TO TAXI RANK IN WELKOM AND RETURN.
	RETURN TRIP.		
	AND ALONG R7		THUSI ROAD, INTO AND ALONG POWER ROAD, INTO AND ALONG R73 VIA VIRGINIA, INTO IA SENEKAL AND BETHLEHEM, INTO HARRISMITH, INTO AND ALONG N3 TO DURBAN, INTO ET, INTO CARTWRIGHT FLATS TAXI RANK.
	ALTERNATIVEL	Y: VIA PINETOWN ON RETURN TRIPS TO DUR	BAN (DROP PASSENGERS ONLY).
			N INTO AND ALONG OLD MAIN ROAD RIGHT INTO CROMPTON STREET TO M13, JOIN N3 AT LD DUTCH ROAD, ALICE STREET TO CARTWRIGHT FLATS TAXI RANK.
	NB: RETURN JO THE RETURN TH	RIP IS THE FORWARD TRIP IN REVERSE SAVE	E AND EXCEPT WHERE ONE WAY STREETS IN CITY AREAS DO NOT ALLOW THIS WHER HAT OF THE FORWARD TRIP AND AS PRESCRIBED BY THE RELEVANT LOCAL AUTHORITY.
12.24		0049759 - DURBAN TO QWA QWA ED TAXI RANK IN DURBAN TO APPROVED TAX	XI RANK IN QWAQWA DIRECT AND RETURN
			ONG UMGENI ROAD, INTO AND ALONG LEOPOLD STREET, INTO AND ALONG N3 TO ONG R57 TO PHUTHADITJABA INTO AND ALONG MAMPOI STREET TO QWAQWA TAXI RANK
	MAMPOI STREE	YINTO AND ALONG N3 TO R74, INTO AND A T TO QWAQWA TAXI RANK AND RETURN.	LONG R74, TO R712, INTO AND ALONG R712, INTO AND ALONG R57 TO PHUTHADITJABA,
	RETURN TRIP.		
	ALONG N3 TO D	DURBAN, INTO OLD DUTCH ROAD, ALICE STRI	20I STREET, INTO AND ALONG R57, INTO AND ALONG R712 TO HARRISMITH, INTO AND EET, LEFT INTO ALBERT STREET, INTO CARTWRIGHT FLATS TAXI RANK.
	ALTERNATIVEL	Y: VIA PINETOWN ON RETURN TRIPS TO DUR	BAN (DROP PASSENGERS ONLY).
	M13, JOIN N3 AT CARTWRIGHT F		TO PINETOWN INTO AND ALONG OLD MAIN ROAD RIGHT INTO CROMPTON STREET TO DURBAN INTO OLD DUTCH ROAD, ALICE STREET LEFT INTO ALBERT STREET TO
12.25	FROM CRABBE PROCEED TO N		, INTO FIRST AVENUE / STAMFORDHILL ROAD INTO ARGYLE ROAD AND JOIN M4 NTO AND ALONG R66 BY PASSING ESHOWE, INTO AND ALONG R34, RIGHT INTO AND O ULUNDI TAXI RANK AND RETURN.
	ESHOWE, INTO	AND ALONG N2, JOIN M4 AT BALLITO, PROCE STREET, RIGHT INTO WARWICK AVENUE, RIG	INTO AND ALONG R66, INTO AND ALONG R34, INTO AND ALONG R66 BY PASSING EED ALONG M4 TO DURBAN, RIGHT INTO ARGYLE ROAD, LEFT INTO UMGENI ROAD, RIGHT GHT INTO ALICE STREET, LEFT INTO ALBERT STREET, INTO UMGENI ROAD TO CRABBE
12.26	2206LS22071P1	0053699 - DURBAN TO GINGINDLOVU	
	FROM APPROVE	ED TAXI RANK IN DURBAN TO APPROVED TA	KI RANK IN GINGINDLOVU DIRECT AND RETURN.
	PROCEED TO N		STREET, INTO FIRST AVENUE/STAMFORDHILL ROAD INTO ARGYLE ROAD JOIN M4 R258, INTO AND ALONG R258, INTO AND ALONG ROAD R102 TO MAIN STREET, DLOVU TAXI RANK AND RETURN.
	RETURN TRIP.		
	DURBAN, RIGHT		, INTO AND ALONG R258, INTO N2, JOIN M4 AT BALLITO; PROCEED ALONG M4 TO )AD, RIGHT INTO LEOPOLD STREET, RIGHT INTO WARWICK AVENUE, RIGHT INTO ALICE O CRABBE STREET TAXI RANK.

		transport Department: Transport		GAZETTE LGKZNG10-2023-JUN REGION: ALL
	ANNUAR SANK	Province of KwaZulu-Natal		REGION. ALL
12.27		0049748 - DURBAN TO ESHOWE ED TAXI RANK IN DURBAN TO APPROVED TAX	I RANK IN ESHOWE DIRECT AND RETURN.	
	PROCEED TO N	STREET TAXI RANK, LEFT INTO OSBORNE ST 2 AT BALLITO, CONTINUE ALONG N2 TO R66, D TO ESHOWE TAXI RANK AND RETURN.		
	RETURN			
	BALLITO, PROCI	TAXI RANK INTO OSBORNE ROAD, INTO AND EED ALONG M4 TO DURBAN, RIGHT INTO ARC IUE, RIGHT INTO ALICE STREET, LEFT INTO A	YLE ROAD, LEFT INTO UMGENI ROAD, RIG	
12.28	KZPRERC27280	38 - DURBAN TO STANDERTON.		
	STREET), INTO I INTO LYELL STR MBEKI DRIVE, IN		RIGHT TO R103, PASS COLENSO, PASS RO WCASTLE, LEFT TO ADELADE TAMBO STR	
	RETURN ROUTE	i.		
	TAMBO STREET MENTIONED BE	RTON TAXI RANK IN BURGER STREET, INTO M , LEFT TO N11 OFF RAMP AND TURN LEFT TO FORE ON N3, LEFT TO OLD DUTCH ROAD, INT , LEFT TO CRABBE STREET TAXI RANK.	R103, PASS ROOSBOM AND COLENSO OF	F RAMP AND LEFT TO N3, PASS ALL PLACES
12.29	KZPRERC27282	83 - DURBAN TO WITBANK.		
	STREET), INTO I		RIGHT TO R103, PASS COLENSO, PASS RO ADYSMITH, PASS NEWCASTLE, PASS CHAP	
	RETURN ROUTE	E.		
	AND LEFT TO R	AXI RANK IN WITBANK, LEFT TO BEAUTY STR 103, PASS ROOSBOM AND COLENSO OFF RAI TO INGCUCE (ALBERT STREET), INTO UMNGE	IP AND LEFT TO N3, LEFT TO OLD DUTCH I	ROAD, INTO JOHANNES NKOSI (ALICE
12.30	KZPRERC27285	77 - DURBAN TO VEREENIGING		
	STREET), INTO I	E ROAD TAXI RANK, LEFT TO FIRST AVENUE, N3, PASS PIETERMARITZBURG, PASS MOOI R ZOG STREET, LEFT TO UNION STREET, TO VI	VER, PASS HARRISMITH, PASS WARDEN, I	
	RETURN ROUTE	1		
		EFT TO OLD DUTCH ROAD, INTO JOHANNES N		ABOVE MENTIONED PLACES THAT ARE ON THE LBERT STREET), INTO UMGENI ROAD, LEFT TO

9	Department: Transport		GAZETTE LGKZNG10-2023-JUN			
	Province of KwaZulu-Natal		REGION: ALL			
)	Application Number: APP0157010	2)	Gazette Number: LGKZNG10-2023-JUN			
;)	Applicant: WL KOZA ID NO. 8612215364088 Association: DURBAN LONG DISTANCE TAXI ASSOCIATION	4)	Applicant Address: SUITE 32 UMNGENI NCENTRE 273 UMNGENI ROAD DURBAN 4001			
5)	Existing Licence Holder: NOT APPLICABLE ID NO. NOT APPLICABLE	6)	Existing Licence Holder Address: NOT APPLICABLE			
7)	Type of application: NEW OPERATING LICENCE	8)	Operating Licence Number: NOTAVAILABLE			
)) )	Vehicle Type: MINIBUS	10)	1 X 15 (SEATED) + 0 (STANDING)			
11) 12.1	Region: DURBAN CENTRAL 21004R11008210049758 - DURBAN TO JOHANNESBURG					
	FROM APPROVED TAXI RANK IN DURBAN TO WANDERERS STREET, JO ROUTE: FROM CRABBE STREET / OSBORNE STREET TAXI RANK INTO					
	ALONG N3 BY PASSING PIETERMARTIZBURG, HARRISMITH TO M2 WES TROY STREET, PLAIN STREET, WANDERERS STREET, TO WANDERER	ST JOHANNES	SBURG, INTO AND ALONG HARROW ROAD, ANDERSON STREET,			
	RETURN TRIP.					
	ROUTE: FROM WANDERERS STREET TAXI RANK INTO PLAIN STREET, AND ALONG M2 EAST, INTO AND ALONG N3 PASSING HARRISMITH, AN LEFT INTO ALBERT STREET, UMGENI ROAD INTO CRABBE STREET / O	D PIETERMA	RITZBURG TO DURBAN, INTO OLD DUTCH ROAD, ALICE STREET,			
2.2	21004R21004R00049732 - DURBAN TO KRANSKOP FROM CARTWRIGHT FLATS TAXI RANK, INTO UMGENI ROAD TURN IN N2 INTO AND ALONG R74 BY PASSING STANGER TO KRANSKOP, RIGH					
	FROM KRANSKOP TAXI RANK, INTO MAIN ROAD, INTO AND ALONG R74 BY PASSING STANGER, INTO AND ALONG N2, JOIN M4 AT BALLITO, PROCEED ALONG M4 TO DURBAN, RIGHT INTO ARGYLE ROAD, LEFT INTO UMGENI ROAD, RIGHT INTO LEOPOLD STREET, RIGHT INTO WARWICK AVENUE, RIGHT INTO ALICE STREET, LEFT INTO ALBERT STREET TO CARTWRIGHT FLATS TAXI RANK.					
2.3	21004R21004R00049746 - DURBAN TO MANGUZA FROM APPROVED TAXI RANKS IN DURBAN TO APPROVED TAXI RANKS IN MANGUZA DIRECT AND RETURN.					
	FROM CARTWRIGHT FLATS TAXI RANK INTO UMGENI ROAD TURN INTO ARGYLE ROAD AND JOIN M4 PROCEED TO N2 AT BALLITO, INTO AND ALONG N2, INTO AND ALONG R38, INTO AND ALONG R38, INTO AND ALONG R38 BY PASSING JOZINI INTO AND ALONG R22 TO KWANGWANASE, INTO MAIN ROAD KWANGWANASE TO KWANGWANASE TAXI RANK AND RETURN.					
	RETURN					
	FROM KWANGWANASE TAXI RANK INTO MAIN ROAD, INTO AND ALONG BALLITO, PROCEED ALONG M4 TO DURBAN, RIGHT INTO ARGYLE STR WARWICK AVENUE, RIGHT INTO ALICE STREET, LEFT INTO ALBERT ST	EET, LEFT IN	TO UMGENI ROAD, RIGHT INTO LEOPOLD STREET, RIGHT INTO			
2.4	21004R21004R00049751 - DURBAN TO PONGOLA APPROVED TAXI RANKS IN DURBAN TO APPROVED TAXI RANKS IN PONGOLA DIRECT AND RETURN.					
	FROM CARTWRIGHT FLATS TAXI RANK, INTO UMGENI ROAD, INTO ARGYLE ROAD JOIN M4 PROCEED TO N2 AT BALLITO, INTO AND ALONG N2 TO PONGOLA, TURNING INTO PONGOLA TAXI RANK AND RETURN.					
	RETURN					
	FROM PONGOLA TAXI RANK, INTO AND ALONG N2, JOIN M4 AT BALLIT UMGENI ROAD, RIGHT INTO LEOPOLD STREET, RIGHT INTO WARWICK CARTWRIGHT FLATS TAXI RANK.					
2.5	21004R21004R00049757 - DURBAN TO FICKSBURG FROM APPROVED TAXI RANK IN DURBAN TO APPROVED TAXI RANK IN FORWARD TRIP	FROM APPROVED TAXI RANK IN DURBAN TO APPROVED TAXI RANK IN FICKSBURG DIRECT AND RETURN				
	ROUTE: FROM CARTWRIGHT FLATS TAXI RANK INTO AND ALONG UMGENI ROAD RIGHT INTO AND ALONG LEOPOLD STREET INTO AND ALONG N3 TO HARRISMITH INTO AND ALONG R712, INTO AND ALONG R711 VIA FOURIESBERG, INTO AND ALONG R26 TO FICKSBURG, INTO MC CABE STREET, INTO AND ALONG TOORN STREET TO TAXI RANK IN FICKSBURG AND RETURN.					
	RETURN TRIP.					
	ROUTE: FROM FICKSBURG TAXI RANK INTO AND ALONG TOORN STREET, INTO MCCABE STREET INTO AND ALONG R26, INTO AND ALONG R711 VIA FICKSBURG, INTO AND ALONG R712 TO HARRISMITH INTO AND ALONG N3 TO DURBAN, INTO OLD DUTCH ROAD, ALICE STREET, LEFT INTO ALBERT STREET, INTO CARTWRIGHT FLATS TAXI RANK.					
	ALTERNATIVELY: VIA PINETOWN ON RETURN TRIPS TO DURBAN (DRC FROM FICKSBURG TAXI RANKTO N3 INTO AND ALONG M13 TO PINE' M13, JOIN N3 AT PARADISE VALLEY INTO AND ALONG N3 TO DURBAN, CARTWRIGHT FLATS TAXI RANK. NO PASSENGERS TO BE PICKED UP IN PINETOWN.	TOWN INTO A	ND ALONG OLD MAIN ROAD RIGHT INTO CROMPTON STREET TO			
2.6	21004R21004R00049761 - CHARTER SERVICE: DURBAN TO POINTS WITHIN THE PROVINCE OF KZN ONLY. NO PICKIN	IG UP OR SET	TTING DOWN OF PASSENGERS EN ROUTE.			
DURBAN TO POINTS WITHIN THE PROVINCE OF KZN ONLY. NO PICKING UP OR SETTING DOWN OF PASSENGERS EN R           12.7         21004R21007X10049753 - DURBAN TO HLABISA			NUE / STAMFORDHILL ROAD INTO ARGYLE ROAD JOIN M4			
2.1	PROCEED TO N2 AT BALLITO, INTO AND ALONG N2 TO R618 AT MTUBA					

		transport	GAZETTE	I.
22		Department:	LGKZNG10-2023-JU	
		Transport		
	AUR AUR	Province of KwaZulu-Nata		
12.8		0049739 - DURBAN TO LADYSMITH/ EN		
			STREET INTO FIRST AVENUE, JOIN EPSOME ROAD, UMGENI ROAD INTO LEOPO AT COLENSO JOIN N11 INTO LADYSMITH AND TURN AT QUEEN STREET TO LAD'	
			INTO N11, INTO AND ALONG R103, JOIN N3 AT COLENSO, INTO AND ALONG N3 T RT STREET, UMGENI ROAD TO CRABBE STREET TAXI RANK.	TO DURBAN, INTO
12.9			VED TAXI RANK IN MANDINI DIRECT AND RETURN	
	ALONG N2 UNTI		UMGENI ROAD TURN INTO ARGYLE ROAD AND JOIN M4 PROCEED TO N2 AT BA ARNALL TO R102, INTO AND ALONG R102 TO R258 INTO MANDINI, INTO AND ALC FAXI RANK AND RETURN.	
	RETURN TRIP.			
	ALONG R245, IN	ITO N2, JOIN M4 AT BALLITO, PROCEE	S MAIN ROAD FROM AMATIKULU, INTO R258, INTO AND ALONG R102 VIA DARNAI ED ALONG M4 TO DURBAN, RIGHT INTO ARGYLE ROAD, LEFT INTO UMGENI ROA RIGHT INTO ALICE STREET, LEFT INTO ALBERT STREET TO CARTWRIGHT FLATS	AD, RIGHT INTO
12.10	21004R2100F51	0049737 - DURBAN TO NEWCASTLE		
	ALONG N3 AND		STREET, INTO FIRST AVENUE INTO EPSOME ROAD AND TURN INTO LEOPOLD S O AND ALONG R103, INTO AND ALONG N11 TO NEWCASTLE, TURN INTO ALLEN /CASTLE TAXI RANK AND RETURN.	
			STREET, INTO KIRKLAND STREET, INTO ALLEN STREET, INTO AND ALONG N11, ) DURBAN, INTO OLD DUTCH ROAD, ALICE STREET	, INTO AND ALONG
12.11			VED TAXI RANK IN STANGER DIRECT AND RE TURN	
			UMGENI ROAD TURN INTO ARGYLE ROAD AND JOIN M4, INTO AND ALONG M4, CHIEF ALBERT LUTHULI STREET INTO BALCOMBE ROAD TO KWA DUKUZA/STAN	
	RETURN TRIP.			
	INTO R214 VIA L	JMHLALI , INTO AND ALONG M4 TO DU	NTO BALCOMBE ROAD, INTO CHIEF ALBERT LUTHULI STREET, JOIN THE R102 V JRBAN, INTO ARGYLE ROAD, LEFT INTO UMGENI ROAD, RIGHT INTO LEOPOLD S LEFT INTO ALBERT STREET, INTO CARTWRIGHT FLATS TAXI RANK.	YIA SHAKASKRAAL, STREET, RIGHT
12.12		0049749 - DURBAN TO MKUZE ED TAXI RANK IN DURBAN TO APPRO\	VED TAXI RANK IN MKUZE DIRECT AND RETURN.	
			I ROAD TURN INTO ARGYLE ROAD AND JOIN M4 PROCEED TO N2 AT BALLITO, II ENUE TO MKUZE TAXI RANK AND RETURN.	NTO AND ALONG
	RETURN			
	RIGHT INTO AR		) MAIN ROAD, INTO AND ALONG N2, JOIN M4 AT BALLITO, PROCEED ALONG M4 D, RIGHT INTO LEOPOLD STREET, RIGHT INTO WARWICK AVENUE, RIGHT INTO TAXI RANK.	
12.13		0049743 - DURBAN TO MELMOTH ED TAXI RANKS IN DURBAN TO APPRO	OVED TAXI RANK IN MELMOTH DIRECT AND RETURN.	
			ORNE, INTO FIRST AVENUE / STAMFORDHILL ROAD INTO ARGYLE ROAD JOIN MA ALONG R66 TO MELMOTH, INTO AND VICTORIA STREET TO MELMOTH TAXI RAN	
	RETURN			
	DURBAN, RIGHT	INTO ARGYLE ROAD, LEFT INTO UMO	; INTO AND ALONG R66, INTO AND ALONG N2, JOIN M4 AT BALLITO; PROCEED A GENI ROAD, RIGHT INTO LEOPOLD STREET, RIGHT IN TO WARWICK AVENUE, RI ROAD TO CRABBE STREET TAXI RANK.	ALONG M4 TO IGHT INTO ALICE
12.14	21004R22071P1	0049740 - DURBAN TO GINGINDLOVU		
	FROM APPROVE	ED TAXI RANK IN DURBAN TO APPROV	VED TAXI RANK IN GINGINDLOVU DIRECT AND RETURN	
	ROAD JOIN M4 I	PROCEED TO N2 AT BALLITO, PROCE	(I RANK, INTO OSBORNE STREET, INTO FIRST AVENUE / STAMFORDHILL ROAD I ED ALONG THE N2 TO R258, INTO AND ALONG R258, INTO AND ALONG ROAD R REET TO GINGINDLOVU TAXI RANK AND RETURN.	
	BALLITO, PROC	EED ALONG M4 TO DURBAN, RIGHT IN	NK INTO MAIN STREET, INTO AND ALONG R102, INTO AND ALONG R258, INTO N2 NTO ARGYLE ROAD, LEFT INTO UMGENI ROAD, RIGHT INTO LEOPOLD STREET, T INTO ALBERT STREET, INTO UMGENI ROAD TO CRABBE STREET TAXI RANK.	2, JOIN M4 AT RIGHT INTO

		transport		GAZETTE
22		Department:		
		Transport		REGION: ALL
	SUSA SUSA	Province of KwaZulu-Natal		REGION. ALL
12.15			AXI RANK IN MTUBATUBA DIRECT AND RETU	IRN
	PROCEED TO N	2 AT BALLITO, INTO AND ALONG N2 TO BH	BORNE STREET INTO FIRST AVENUE / STAM DBOZA ROAD (MTUBATUBA) INTO AND ALON( ITO AND ALONG NYATHI ROAD TO MTUBATU	
	RETURN TRIP.			
	INTO AND ALON INTO UMGENI R	IG BHOBOZA ROAD, INTO AND ALONG N2, 4		S ROAD, INTO AND ALONG RIVERVIEW ROAD, D DURBAN, RIGHT INTO ARGYLE ROAD, LEFT E STREET, LEFT INTO ALBERT STREET,
12.16		049752 - DURBAN TO NONGOMA ED TAXI RANK IN DURBAN TO APPROVED T	AXI RANK IN NONGOMA .	
	FORWARD TRIP	'.		
	M4 PROCEED TO		R66, INTO AND ALONG R66 BY PASSING ESH	FORDHILL ROAD INTO ARGYLE ROAD AND JOIN OWE, INTO AND ALONG R34, TURN TO R66 TO
	RETURN TRIP.			
	AND ALONG N2,	, JOIN M4 AT BALLITO, PROCEED ALONG M		O AND ALONG R66 BY PASSING ESHOWE, INTO EFT INTO UMGENI ROAD, RIGHT INTO LEOPOLD GENI ROAD, TO CRABBE STREET TAXI RANK.
12.17	21004R2207BP10	0049733 - DURBAN TO DUNDEE		
	N3 AND PROCEE		IG R103, JOIN N11 PROCEED TO R692 TO DU	D, UMGENI ROAD INTO LEOPOLD STREET JOIN NDEE INTO AND ALONG R68, INTO DUNDEE
	FROM VICTORIA COLENSO, INTO TAXI RANK.	A STREET TAXI RANK INTO AND ALONG R6( ) AND ALONG N3 TO DURBAN, OLD DUTCH	3, INTO AND ALONG R692, INTO AND ALONG N ROAD, ALICE STREET, LEFT INTO ALBERT ST	N11, INTO AND ALONG R103, JOIN N3 AT REET, UMGENI ROAD TO CRABBE STREET
12.18		0049745 - DURBAN TO BABANANGO ED TAXI RANK IN DURBAN TO APPROVED T	AXI RANK IN BABANANGO DIRECT AND RETU	JRN.
			D TURN INTO ARGYLE ROAD AND JOIN M4 PF DNG R68 TO TAXI RANK AT BABANANGO AND	ROCEED TO N2 AT BALLITO, INTO AND ALONG RETURN.
	RETURN TRIP			
	INTO ARGYLE R		O LEOPOLD STREET, RIGHT INTO WARWICK	LITO; PROCEED ALONG M4 TO DURBAN, RIGHT AVENUE, RIGHT INTO ALICE STREET, LEFT
12.19			AXI RANK IN VRYHEID DIRECT AND RETURN	
	BALLITO INTO A		NTO AND ALONG R34 VIA MELMOTH AND CO	FORDHILL ROAD JOIN M4 PROCEED TO N2 AT NTINUE TO VRYHEID EAST ON R34 JOIN
	RETURN TRIP.			
	ALONG R66 VIA UMGENI ROAD,	GINGINDLOVU, INTO AND ALONG N2, JOIN		YTO AND ALONG R34 VIA MELMOTH, INTO AND IRBAN, RIGHT INTO ARGYLE ROAD, LEFT INTO REET, LEFT INTO ALBERT STREET, UMGENI
		RIP IS THE FORWARD TRIP IN REVERSE SA	VE AND EXCEPT WHERE ONE WAY STREETS BLE TO THAT OF THE FORWARD TRIP AND AS	
12.20	21004R2207TM1	0049736 - DURBAN TO HLUHLUWE		
	N2 AT BALLITO,		ET, INTO FIRST AVENUE / STAMFORDHILL RC E INTO MAIN ROAD HLULUWE, INTO HLULUW	DAD INTO ARGYLE ROAD JOIN M4 PROCEED TO /E TAXI RANK AND RETURN.
	RIGHT INTO ARC		GHT INTO LEOPOLD STREET, RIGHT INTO WA	F BALLITO; PROCEED ALONG M4 TO DURBAN, RWICK AVENUE, RIGHT INTO ALICE STREET,
12.21	21004R2207W31	10049734 - DURBAN TO RICHARDS BAY		
	N2 AT BALLITO,			DAD INTO ARGYLE ROAD JOIN M4 PROCEED TO ALONG BULLION ROAD, INTO KRUGER RAND
	ALONG N2, JOIN	M4 AT BALLITO, PROCEED ALONG M4 TO	AD, INTO AND ALONG BULLION ROAD, ALONG DURBAN, RIGHT INTO ARGYLE ROAD, LEFT II SE STREET, LEFT INTO ALBERT STREET, INTO	

		transport	GAZETTE
2		Department:	
		Transport	REGION: ALL
	SAUGE SAUG	Province of KwaZulu-Natal	ALGION. ALL
12.22		0049741 - DURBAN TO EMPANGENI ED TAXI RANK IN DURBAN TO APPROVE	D TAXI RANKS IN EMPANGENI DIRECT AND RETURN.
	N2 AT BALLITO,		REET, INTO FIRST AVENUE / STAMFORDHILL ROAD INTO ARGYLE ROAD JOIN M4 PROCEED TO ) ALONG R66 BY PASSING GINGINDLOVU, INTO ALONG R102 TO EMPANGENI, LEFT INTO AND RANK AND RETURN.
	RETURN		
	FROM EMPANGENI "A" TAXI RANK INTO AND ALONG JOHN ROSS HIGHWAY, RIGHT INTO R102, INTO AND ALONG R66 BY PASSING GINGINDLOVU, INTO AND ALONG N2, JOIN M4 AT BALLITO, PROCEED ALONG M4 TO DURBAN, RIGHT INTO ARGYLE ROAD, LEFT INTO UMGENI ROAD, RIGHT INTO LEOPOLD STREET, RIGHT INTO WARWICK AVENUE, RIGHT INTO ALICE STREET, LEFT INTO ALBERT STREET, INTO UMGENI ROAD TO CRABBE STREET TAXI RANK.		
	N2 AT BALLITO,		REET, INTO FIRST AVENUE / STAMFORDHILL ROAD INTO ARGYLE ROAD JOIN M4 PROCEED TO ) ALONG R66 BY PASSING GINGINDLOVU INTO AND ALONG R102, INTO AND ALONG TANNER IL AND RETURN.
	RETURN		
	N2, JOIN M4 AT INTO WARWICK	BALLITO, PROCEED ALONG M4 TO DUR AVENUE, RIGHT INTO ALICE STREET, L	NNER ROAD, INTO AND ALONG R102, INTO AND ALONG R66 BY PASSING GINGINDLOVU, INTO BAN, RIGHT INTO ARGYLE ROAD, INTO UMGENI ROAD, RIGHT INTO LEOPOLD STREET, RIGHT EFT INTO ALBERT STREET, INTO UMGENI ROAD TO CRABBE STREET TAXI RANK.
12.23		10049760 - DURBAN TO WELKOM.	
	HARRISMITH, IN	TO AND ALONG N5 VIA BETHLEHEM, SE	ND ALONG UMGENI ROAD, RIGHT INTO AND ALONG LEOPOLD STREET INTO AND ALONG N3 TO NEKAL, INTO AND ALONG R70 VIA VENTERSBERG, INTO AND ALONG R73 VIA VIRGINIA INTO I ROAD TO TAXI RANK IN WELKOM AND RETURN.
	RETURN TRIP.		
	AND ALONG R7	0 VIA VENTERSBERG, INTO AND ALONG	/ MOTHUSI ROAD, INTO AND ALONG POWER ROAD, INTO AND ALONG R73 VIA VIRGINIA, INTO N5 VIA SENEKAL AND BETHLEHEM, INTO HARRISMITH, INTO AND ALONG N3 TO DURBAN, INTO STREET, INTO CARTWRIGHT FLATS TAXI RANK.
	ALTERNATIVEL	Y: VIA PINETOWN ON RETURN TRIPS TO	DURBAN (DROP PASSENGERS ONLY).
			TOWN INTO AND ALONG OLD MAIN ROAD RIGHT INTO CROMPTON STREET TO M13, JOIN N3 AT ITO OLD DUTCH ROAD, ALICE STREET TO CARTWRIGHT FLATS TAXI RANK.
	NB: RETURN JO		SAVE AND EXCEPT WHERE ONE WAY STREETS IN CITY AREAS DO NOT ALLOW THIS WHER
12.24		UTE SHALL BE AS CLOSE AS POSSIBLE	TO THAT OF THE FORWARD TRIP AND AS PRESCRIBED BY THE RELEVANT LOCAL AUTHORITY
12.24		ED TAXI RANK IN DURBAN TO APPROVE	D TAXI RANK IN QWAQWA DIRECT AND RETURN
	HARRISMITH FF AND RETURN.	ROM HARRISMITH ALONG R712, INTO AN	ND ALONG UMGENI ROAD, INTO AND ALONG LEOPOLD STREET, INTO AND ALONG N3 TO ID ALONG R57 TO PHUTHADITJABA INTO AND ALONG MAMPOI STREET TO QWAQWA TAXI RANH
		YINTO AND ALONG N3 TO R74, INTO A T TO QWAQWA TAXI RANK AND RETUR	NND ALONG R74, TO R712, INTO AND ALONG R712, INTO AND ALONG R57 TO PHUTHADITJABA, N.
	RETURN TRIP.		
	ALONG N3 TO D	OURBAN, INTO OLD DUTCH ROAD, ALICE	MAMPOI STREET, INTO AND ALONG R57, INTO AND ALONG R712 TO HARRISMITH, INTO AND STREET, LEFT INTO ALBERT STREET, INTO CARTWRIGHT FLATS TAXI RANK.
		Y: VIA PINETOWN ON RETURN TRIPS TO	
	M13, JOIN N3 AT CARTWRIGHT F		M13 TO PINETOWN INTO AND ALONG OLD MAIN ROAD RIGHT INTO CROMPTON STREET TO 13 TO DURBAN INTO OLD DUTCH ROAD, ALICE STREET LEFT INTO ALBERT STREET TO
12.25		10049731 - DURBAN TO MAHLABATHINI	
	PROCEED TO N	2 AT BALLITO, INTO AND ALONG N2 TO	REET, INTO FIRST AVENUE / STAMFORDHILL ROAD INTO ARGYLE ROAD AND JOIN M4 R66, INTO AND ALONG R66 BY PASSING ESHOWE, INTO AND ALONG R34, RIGHT INTO AND EET TO ULUNDI TAXI RANK AND RETURN.
	ESHOWE, INTO INTO LEOPOLD STREET TAXI R	AND ALONG N2, JOIN M4 AT BALLITO, P STREET, RIGHT INTO WARWICK AVENU ANK.	REET, INTO AND ALONG R66, INTO AND ALONG R34, INTO AND ALONG R66 BY PASSING ROCEED ALONG M4 TO DURBAN, RIGHT INTO ARGYLE ROAD, LEFT INTO UMGENI ROAD, RIGHT IE, RIGHT INTO ALICE STREET, LEFT INTO ALBERT STREET, INTO UMGENI ROAD TO CRABBE
12.26		0053699 - DURBAN TO GINGINDLOVU	
			ED TAXI RANK IN GINGINDLOVU DIRECT AND RETURN.
	PROCEED TO N		DRNE STREET, INTO FIRST AVENUE/STAMFORDHILL ROAD INTO ARGYLE ROAD JOIN M4 2 TO R258, INTO AND ALONG R258, INTO AND ALONG ROAD R102 TO MAIN STREET, NGINDLOVU TAXI RANK AND RETURN.
	RETURN TRIP.		
	DURBAN, RIGHT		REET, INTO AND ALONG R258, INTO N2, JOIN M4 AT BALLITO; PROCEED ALONG M4 TO ENI ROAD, RIGHT INTO LEOPOLD STREET, RIGHT INTO WARWICK AVENUE, RIGHT INTO ALICE JAD TO CRABBE STREET TAXI RANK.

		transport		GAZETTE
		Department:		LGKZNG10-2023-JUN
		Transport		
	ADDIALON SALIS	Province of KwaZulu-Natal		REGION: ALL
12.27		0049748 - DURBAN TO ESHOWE ED TAXI RANK IN DURBAN TO APPROVEI	) TAXI RANK IN ESHOWE DIRECT AND RETURI	ν.
	PROCEED TO N		IE STREET INTO FIRST AVENUE / STAMFORDH R66, INTO AND ALONG R66, TO ESHOWE, INTO	
	RETURN			
	BALLITO, PROCI	EED ALONG M4 TO DURBAN, RIGHT INTO	AND ALONG JOHN ROSS HIGHWAY, INTO ANI DARGYLE ROAD, LEFT INTO UMGENI ROAD, R ITO ALBERT STREET, UMGENI ROAD TO CRAB	
12.28	KZPRERC27280	38 - DURBAN TO STANDERTON.		
	STREET), INTO I INTO LYELL STR MBEKI DRIVE, IN	N3, PASS MOOI RIVER OFF RAMP AND T REET, LYELL STREET BECOMES N11, PA		
	RETURN ROUTE	-		
	TAMBO STREET MENTIONED BE	, LEFT TO N11 OFF RAMP AND TURN LEI	TO MONANI MASIYELA STREET, LEFT TO VRY FT TO R103, PASS ROOSBOM AND COLENSO O D, INTO JOHANNES NKOSI (ALICE STREET), LE	OFF RAMP AND LEFT TO N3, PASS ALL PLACES
12.29	KZPRERC27282	83 - DURBAN TO WITBANK.		
	STREET), INTO I INTO LYELL STR	N3, PASS MOOI RIVER OFF RAMP AND T REET, LYELL STREET BECOMING N11, PA	JRN RIGHT TO R103, PASS COLENSO, PASS R SS LADYSMITH, PASS NEWCASTLE, PASS CH	IES INGUCE, RIGHT DAVID WEBSTER (LEOPOLD OOSBOM OFF RAMP AND TURN RIGHT TO N11, ARLESTOWN, PASS VOLKSRUST, PASS TO BEAUTY AVENUE, TO DUVAN TAXI RANK IN
	RETURN ROUTE	Ξ.		
	AND LEFT TO R	103, PASS ROOSBOM AND COLENSO OF	ŚTREET, LEFT TO R544, RIGHT TO M35, LEFT F RAMP AND LEFT TO N3, LEFT TO OLD DUTCI MNGENI ROAD, LEFT TO CRABBE STREET TAX	H ROAD, INTO JOHANNES NKOSI (ALICE
12.30	KZPRERC27285	77 - DURBAN TO VEREENIGING		
	STREET), INTO I	N3, PASS PIETERMARITZBURG, PASS MO	NUE, BECOMES EPSOM ROAD, WHICH BECOM DOI RIVER, PASS HARRISMITH, PASS WARDEN TO VEREENIGING TAXI RANK (RS022) AND RE	
	RETURN ROUTE			
		EFT TO OLD DUTCH ROAD, INTO JOHANI		ABOVE MENTIONED PLACES THAT ARE ON THE (ALBERT STREET), INTO UMGENI ROAD, LEFT TO

		<b>transport</b> Department: Transport Province of KwaZulu-Natal		GAZETTE LGKZNG10-2023-JUN REGION: ALL			
1)	Application Nur	nber: APP0157013	2)	Gazette Number: LGKZNG10-2023-JUN			
3)	Applicant: WL k ID NO. 8612215 Association: DU		4)	Applicant Address: SUITE 32 UMNGENI CENTRE 273 UMNGENI ROAD DURBAN 4001			
5)	Existing Licenc ID NO. NOT APF	e Holder: NOT APPLICABLE PLICABLE	6)	Existing Licence Holder Address: NOT APPLICABLE			
7) 9)	Type of applicative vehicle Type: N	tion: NEW OPERATING LICENCE	8) 10)	Operating Licence Number: NOTAVAILABLE 1 X 15 (SEATED) + 0 (STANDING)			
9) 11)	Region: DURBA		10)				
12.1	21004R11008Z10	0049758 - DURBAN TO JOHANNESBURG	T, JOHANNESBUF	RG TO PARK CITY TAXI RANK NO. 2 DIRECT AND RETURN.			
	ALONG N3 BY P		WEST JOHANNES	JE, EPSOME ROAD, UMGENI ROAD, LEOPOLD STREET, INTO AND SBURG, INTO AND ALONG HARROW ROAD, ANDERSON STREET, XI RANK JOHANNESBURG AND RETURN.			
	RETURN TRIP.						
	ROUTE: FROM WANDERERS STREET TAXI RANK INTO PLAIN STREET, TROY STREET, ANDERSON STREET, INTO AND ALONG HARROW ROAD, IN AND ALONG M2 EAST, INTO AND ALONG N3 PASSING HARRISMITH, AND PIETERMARITZBURG TO DURBAN, INTO OLD DUTCH ROAD, ALICE STRE LEFT INTO ALBERT STREET, UMGENI ROAD INTO CRABBE STREET / OSBORNE STREET TAXI RANK.						
12.2	21004R21004R00049732 - DURBAN TO KRANSKOP FROM CARTWRIGHT FLATS TAXI RANK, INTO UMGENI ROAD TURN INTO ARGYLE ROAD AND JOIN M4 PROCEED TO N2 AT BALLITO, PROCEED ALON N2 INTO AND ALONG R74 BY PASSING STANGER TO KRANSKOP, RIGHT INTO MAIN ROAD KRANSKOP TO KRANSKOP TAXI RANK AND RETURN.						
	ALONG M4 TO D	FROM KRANSKOP TAXI RANK, INTO MAIN ROAD, INTO AND ALONG R74 BY PASSING STANGER, INTO AND ALONG N2, JOIN M4 AT BALLITO, PROCEED ALONG M4 TO DURBAN, RIGHT INTO ARGYLE ROAD, LEFT INTO UMGENI ROAD, RIGHT INTO LEOPOLD STREET, RIGHT INTO WARWICK AVENUE, RIGHT INTO ALICE STREET, LEFT INTO ALBERT STREET TO CARTWRIGHT FLATS TAXI RANK.					
12.3	21004R21004R0 FROM APPROVI	21004R21004R00049746 - DURBAN TO MANGUZA FROM APPROVED TAXI RANKS IN DURBAN TO APPROVED TAXI RANKS IN MANGUZA DIRECT AND RETURN.					
	FROM CARTWRIGHT FLATS TAXI RANK INTO UMGENI ROAD TURN INTO ARGYLE ROAD AND JOIN M4 PROCEED TO N2 AT BALLITO, INTO AND ALONG N2, INTO AND ALONG R38, INTO AND ALONG R38						
	RETURN						
	BALLITO, PROC	/ANASE TAXI RANK INTO MAIN ROAD, INTO AND AI EED ALONG M4 TO DURBAN, RIGHT INTO ARGYLE IUE, RIGHT INTO ALICE STREET, LEFT INTO ALBER	STREET, LEFT IN	ND ALONG R38 PASSING JOZINI, INTO AND ALONG N2, JOIN M4 A TO UMGENI ROAD, RIGHT INTO LEOPOLD STREET, RIGHT INTO RTWRIGHT FLATS TAXI RANK.			
12.4		21004R21004R00049751 - DURBAN TO PONGOLA APPROVED TAXI RANKS IN DURBAN TO APPROVED TAXI RANKS IN PONGOLA DIRECT AND RETURN.					
	PONGOLA, TUR	IGHT FLATS TAXI RANK, INTO UMGENI ROAD, INTO NING INTO PONGOLA TAXI RANK AND RETURN.	) ARGYLE ROAD J	OIN M4 PROCEED TO N2 AT BALLITO, INTO AND ALONG N2 TO			
	RETURN						
	UMGENI ROAD,	DIGUT WITH LEADON D ATREET DIGUT WITH MUTH		ALONG M4 TO DURBAN, RIGHT INTO ARGYLE ROAD, LEFT INTO GHT INTO ALICE STREET LEFT INTO ALBERT STREET, INTO			
12.5		0049757 - DURBAN TO FICKSBURG ED TAXI RANK IN DURBAN TO APPROVED TAXI RAM	NK IN FICKSBURG	DIRECT AND RETURN			
	HARRISMITH IN		FOURIESBERG, IN	GHT INTO AND ALONG LEOPOLD STREET INTO AND ALONG N3 TO ITO AND ALONG R26 TO FICKSBURG, INTO MC CABE STREET, INT			
	RETURN TRIP.						
	FICKSBURG, IN			CABE STREET INTO AND ALONG R26, INTO AND ALONG R711 VIA SAN, INTO OLD DUTCH ROAD, ALICE STREET, LEFT INTO ALBERT			
	FROM FICKSBU M13, JOIN N3 AT CARTWRIGHT F		INETOWN INTO A	ERS ONLY): ND ALONG OLD MAIN ROAD RIGHT INTO CROMPTON STREET TO JTCH ROAD, ALICE STREET LEFT INTO ALBERT STREET TO			
12.6	DURBAN TO PO	0049761 - CHARTER SERVICE: INTS WITHIN THE PROVINCE OF KZN ONLY. NO PI	CKING UP OR SET	TTING DOWN OF PASSENGERS EN ROUTE.			
12.7	FROM CRABBE			NUE / STAMFORDHILL ROAD INTO ARGYLE ROAD JOIN M4 AND ALONG R618 TO TAXI RANK AT HLABISA AND RETURN.			

		transport		GAZETTE
2		Department:	_	
		Transport		
	And And	Province of KwaZulu-Na	atal	REGION: ALL
12.8	21004R2100BF1	0049739 - DURBAN TO LADYSMITH	/ EMNAMBITHI	
			IE STREET INTO FIRST AVENUE, JOIN EPSOME RO/ 13 AT COLENSO JOIN N11 INTO LADYSMITH AND TU	
	OLD DUTCH RO	AD, ALICE STREET, LEFT INTO ALB	ET, INTO N11, INTO AND ALONG R103, JOIN N3 AT C ERT STREET, UMGENI ROAD TO CRABBE STREET	
12.9			ROVED TAXI RANK IN MANDINI DIRECT AND RETURI	N
	ALONG N2 UNTI		TO UMGENI ROAD TURN INTO ARGYLE ROAD AND . DARNALL TO R102, INTO AND ALONG R102 TO R25 NI TAXI RANK AND RETURN.	
	RETURN TRIP.			
	ALONG R245, IN	TO N2, JOIN M4 AT BALLITO, PROC	NG MAIN ROAD FROM AMATIKULU, INTO R258, INTO EED ALONG M4 TO DURBAN, RIGHT INTO ARGYLE E, RIGHT INTO ALICE STREET, LEFT INTO ALBERT S	ROAD, LEFT INTO UMGENI ROAD, RIGHT INTO
12.10	21004R2100F51	0049737 - DURBAN TO NEWCASTLE		
	ALONG N3 AND	PROCEED TO R103 AT COLENSO I	IE STREET, INTO FIRST AVENUE INTO EPSOME RO/ NTO AND ALONG R103, INTO AND ALONG N11 TO NI EWCASTLE TAXI RANK AND RETURN.	
			ER STREET, INTO KIRKLAND STREET, INTO ALLEN S TO DURBAN, INTO OLD DUTCH ROAD, ALICE STREE	
12.11			ROVED TAXI RANK IN STANGER DIRECT AND RE TU	RN
			TO UMGENI ROAD TURN INTO ARGYLE ROAD AND . O CHIEF ALBERT LUTHULI STREET INTO BALCOMBI	
	RETURN TRIP.			
	INTO R214 VIA U	JMHLALI , INTO AND ALONG M4 TO	K INTO BALCOMBE ROAD, INTO CHIEF ALBERT LUT DURBAN, INTO ARGYLE ROAD, LEFT INTO UMGENI ET LEFT INTO ALBERT STREET, INTO CARTWRIGHT	ROAD, RIGHT INTO LEOPOLD STREET, RIGHT
12.12		0049749 - DURBAN TO MKUZE ED TAXI RANK IN DURBAN TO APPF	ROVED TAXI RANK IN MKUZE DIRECT AND RETURN.	
			ENI ROAD TURN INTO ARGYLE ROAD AND JOIN M4 VENUE TO MKUZE TAXI RANK AND RETURN.	PROCEED TO N2 AT BALLITO, INTO AND ALONG
	RETURN			
	RIGHT INTO AR	AXI RANK INTO EAGLE AVENUE, IN GYLE ROAD, LEFT INTO UMGENI R ERT STREET TO CARTWRIGHT FLA	ITO MAIN ROAD, INTO AND ALONG N2, JOIN M4 AT E DAD, RIGHT INTO LEOPOLD STREET, RIGHT INTO W TS TAXI RANK.	BALLITO, PROCEED ALONG M4 TO DURBAN, VARWICK AVENUE, RIGHT INTO ALICE STREET,
12.13		0049743 - DURBAN TO MELMOTH ED TAXI RANKS IN DURBAN TO APF	PROVED TAXI RANK IN MELMOTH DIRECT AND RET	URN.
			BORNE, INTO FIRST AVENUE / STAMFORDHILL ROA ID ALONG R66 TO MELMOTH, INTO AND VICTORIA S	
	RETURN			
	DURBAN, RIGHT	INTO ARGYLE ROAD, LEFT INTO U	ET, INTO AND ALONG R66, INTO AND ALONG N2, JC JMGENI ROAD, RIGHT INTO LEOPOLD STREET, RIGI NI ROAD TO CRABBE STREET TAXI RANK.	
12.14		0049740 - DURBAN TO GINGINDLO\		
			ROVED TAXI RANK IN GINGINDLOVU DIRECT AND R	
	ROAD JOIN M4 I	PROCEED TO N2 AT BALLITO, PRO	AXI RANK, INTO OSBORNE STREET, INTO FIRST AV CEED ALONG THE N2 TO R258, INTO AND ALONG R STREET TO GINGINDLOVU TAXI RANK AND RETURN	258, INTO AND ALONG ROAD R102 TO MAIN
	BALLITO, PROC	EED ALONG M4 TO DURBAN, RIGH	RANK INTO MAIN STREET, INTO AND ALONG R102, I T INTO ARGYLE ROAD, LEFT INTO UMGENI ROAD, F EFT INTO ALBERT STREET, INTO UMGENI ROAD TO	RIGHT INTO LEOPOLD STREET, RIGHT INTO

		transport		GAZETTE
235		Department:		
R		Transport		LGKZNG10-2023-JUN
	STATUTE SUIT	Province of KwaZulu-Natal		REGION: ALL
12.15		0049747 - DURBAN TO MTUBATUBA ED TAXI RANK IN DURBAN TO APPROVED TAXI RAI	NK IN MTUBATUBA DIRECT AND RETU	RN
	ROUTE: FROM CRABBE STREET TAXI RANK, LEFT INTO OSBORNE STREET INTO FIRST AVENUE / STAMFORDHILL ROAD INTO ARGYLE ROAD JOIN M4 PROCEED TO N2 AT BALLITO, INTO AND ALONG N2 TO BHOBOZA ROAD (MTUBATUBA) INTO AND ALONG BHOBOZA ROAD, INTO AND ALONG RIVERVIEW ROAD, INTO AND ALONG JOHN ROSS ROAD, INTO AND ALONG NYATHI ROAD TO MTUBATUBA TAXI RANK AND RETURN.			
	RETURN TRIP.			
	INTO AND ALON INTO UMGENI R	ITUBATUBA TAXI RANK, INTO AND ALONG NYATHI G BHOBOZA ROAD, INTO AND ALONG N2, JOIN M4 OAD, RIGHT INTO LEOPOLD STREET, RIGHT INTO TO CRABBE STREET TAXI RANK	AT BALLITO, PROCEED ALONG M4 TO	DURBAN, RIGHT INTO ARGYLE ROAD, LEFT
12.16		049752 - DURBAN TO NONGOMA ED TAXI RANK IN DURBAN TO APPROVED TAXI RAI	NK IN NONGOMA .	
	FORWARD TRIP			
	M4 PROCEED TO	CRABBE STREET TAXI RANK LEFT INTO OSBORNE O N2 AT BALLITO, INTO AND ALONG N2 TO R66, IN VASSING ULUNDI TO NONGOMA TAXI RANK AND RI	TO AND ALONG R66 BY PASSING ESH	
	RETURN TRIP.			
	AND ALONG N2,	NONGOMA TAXI RANK, TURN INTO R66 BY PASSIN JOIN M4 AT BALLITO, PROCEED ALONG M4 TO DU INTO WARWICK AVENUE, RIGHT INTO ALICE STRE	IRBAN, RIGHT INTO ARGYLE ROAD, LE	EFT INTO UMGENI ROAD, RIGHT INTO LEOPOLD
12.17	21004R2207BP10	0049733 - DURBAN TO DUNDEE		
	N3 AND PROCEE	STREET TAXI RANK, INTO OSBORNE STREET, INTO ED ALONG N3 TO R103 AT COLENSO, ALONG R103 ICTORIA STREET TAXI RANK IN DUNDEE AND RET	, JOIN N11 PROCEED TO R692 TO DU	
		A STREET TAXI RANK INTO AND ALONG R68, INTO A AND ALONG N3 TO DURBAN, OLD DUTCH ROAD, A		
12.18		0049745 - DURBAN TO BABANANGO ED TAXI RANK IN DURBAN TO APPROVED TAXI RAI	NK IN BABANANGO DIRECT AND RETU	JRN.
		IGHT FLATS TAXI RANK INTO UMGENI ROAD TURN INTO AND ALONG R66, LEFT INTO AND ALONG R6		
	RETURN TRIP			
	INTO ARGYLE R	IGO TAXI RANK INTO AND ALONG R68, INTO AND A OAD, LEFT INTO UMGENI ROAD, RIGHT INTO LEOF TREET, TO CARTWRIGHT FLATS TAXI RANK.		
12.19		0049756 - DURBAN TO VRYHEID ED TAXI RANK IN DURBAN TO APPROVED TAXI RAI	NK IN VRYHEID DIRECT AND RETURN	
	BALLITO INTO A	CRABBE STREET TAXI RANK LEFT INTO OSBORNE ND ALONG N2, TO R66 VIA GINGINDLOVU INTO AN ET AND TURN AT BOCRET STREET TO VRYHEID T.	D ALONG R34 VIA MELMOTH AND COI	
	RETURN TRIP.			
	ALONG R66 VIA UMGENI ROAD,	/RYHEID TAXI RANK INTO BOCRET STREET, INTO : GINGINDLOVU, INTO AND ALONG N2, JOIN M4 AT I RIGHT INTO LEOPOLD STREET, RIGHT INTO WARV BE STREET TAXI RANK.	BALLITO, PROCEED ALONG M4 TO DU	RBAN, RIGHT INTO ARGYLE ROAD, LEFT INTO
		URNEY RIP IS THE FORWARD TRIP IN REVERSE SAVE AND HE ROUTE SHALL BE AS CLOSE AS POSSIBLE TO "		
12.20	21004R2207TM1	0049736 - DURBAN TO HLUHLUWE		
	N2 AT BALLITO,	STREET TAXI RANK, INTO OSBORNE STREET, INTO INTO AND ALONG N2 TO R22 AT HLUHLUWE INTO		
	RIGHT INTO ARC	E TAXI RANK, INTO MAIN ROAD, INTO AND ALONG GYLE ROAD, LEFT INTO UMGENI ROAD, RIGHT INT ERT STREET, INTO UMGENI ROAD TO CRABBE STF	O LEOPOLD STREET, RIGHT INTO WA	
12.21	21004R2207W31	0049734 - DURBAN TO RICHARDS BAY		
	N2 AT BALLITO,	STREET TAXI RANK, INTO OSBORNE STREET, INT( INTO AND ALONG N2 TO R34, INTO AND ALONG R3 RDSBAY TAXI RANK AND RETURN.		
	ALONG N2, JOIN	SBAY TAXI RANK, INTO KRUGER RAND ROAD, INT I M4 AT BALLITO, PROCEED ALONG M4 TO DURBA INTO WARWICK AVENUE, RIGHT INTO ALICE STRE	N, RIGHT INTO ARGYLE ROAD, LEFT II	NTO UMGENI ROAD, RIGHT INTO LEOPOLD

		transport	GAZETTE
4		Department:	LGKZNG10-2023-JUN
4	Romanie Roma	Transport <b>Province of KwaZulu-Natal</b>	REGION: ALL
12.22		0049741 - DURBAN TO EMPANGENI ED TAXI RANK IN DURBAN TO APPROVED TAX	XI RANKS IN EMPANGENI DIRECT AND RETURN.
	N2 AT BALLITO,	STREET TAXI RANK, INTO OSBORNE STREET INTO AND ALONG N2 TO R66, INTO AND ALO OSS HIGHWAY TO EMPANGENI "A" TAXI RANI	, INTO FIRST AVENUE / STAMFORDHILL ROAD INTO ARGYLE ROAD JOIN M4 PROCEED TO NG R66 BY PASSING GINGINDLOVU, INTO ALONG R102 TO EMPANGENI, LEFT INTO AND < AND RETURN.
	RETURN		
	AND ALONG N2	, JOIN M4 AT BALLITO, PROCEED ALONG M4 1	OSS HIGHWAY, RIGHT INTO R102, INTO AND ALONG R66 BY PASSING GINGINDLOVU, INTO TO DURBAN, RIGHT INTO ARGYLE ROAD, LEFT INTO UMGENI ROAD, RIGHT INTO LEOPOLD STREET, LEFT INTO ALBERT STREET, INTO UMGENI ROAD TO CRABBE STREET TAXI
	N2 AT BALLITO,		, INTO FIRST AVENUE / STAMFORDHILL ROAD INTO ARGYLE ROAD JOIN M4 PROCEED TO NG R66 BY PASSING GINGINDLOVU INTO AND ALONG R102, INTO AND ALONG TANNER D RETURN.
	RETURN		
	N2, JOIN M4 AT INTO WARWICK	BALLITO, PROCEED ALONG M4 TO DURBAN, AVENUE, RIGHT INTO ALICE STREET, LEFT I	R ROAD, INTO AND ALONG R102, INTO AND ALONG R66 BY PASSING GINGINDLOVU, INTO RIGHT INTO ARGYLE ROAD, INTO UMGENI ROAD, RIGHT INTO LEOPOLD STREET, RIGHT NTO ALBERT STREET, INTO UMGENI ROAD TO CRABBE STREET TAXI RANK.
12.23	21004R7100MF1	0049760 - DURBAN TO WELKOM.	
	HARRISMITH, IN		ONG UMGENI ROAD, RIGHT INTO AND ALONG LEOPOLD STREET INTO AND ALONG N3 TO AL, INTO AND ALONG R70 VIA VENTERSBERG, INTO AND ALONG R73 VIA VIRGINIA INTO D TO TAXI RANK IN WELKOM AND RETURN.
	RETURN TRIP.		
	AND ALONG R7		THUSI ROAD, INTO AND ALONG POWER ROAD, INTO AND ALONG R73 VIA VIRGINIA, INTO IA SENEKAL AND BETHLEHEM, INTO HARRISMITH, INTO AND ALONG N3 TO DURBAN, INTO ET, INTO CARTWRIGHT FLATS TAXI RANK.
	ALTERNATIVEL	Y: VIA PINETOWN ON RETURN TRIPS TO DUR	BAN (DROP PASSENGERS ONLY).
			N INTO AND ALONG OLD MAIN ROAD RIGHT INTO CROMPTON STREET TO M13, JOIN N3 AT LD DUTCH ROAD, ALICE STREET TO CARTWRIGHT FLATS TAXI RANK.
	NB: RETURN JO THE RETURN TH	RIP IS THE FORWARD TRIP IN REVERSE SAVE	E AND EXCEPT WHERE ONE WAY STREETS IN CITY AREAS DO NOT ALLOW THIS WHER HAT OF THE FORWARD TRIP AND AS PRESCRIBED BY THE RELEVANT LOCAL AUTHORITY.
12.24		0049759 - DURBAN TO QWA QWA ED TAXI RANK IN DURBAN TO APPROVED TAX	XI RANK IN QWAQWA DIRECT AND RETURN
			ONG UMGENI ROAD, INTO AND ALONG LEOPOLD STREET, INTO AND ALONG N3 TO ONG R57 TO PHUTHADITJABA INTO AND ALONG MAMPOI STREET TO QWAQWA TAXI RANK
	MAMPOI STREE	YINTO AND ALONG N3 TO R74, INTO AND A T TO QWAQWA TAXI RANK AND RETURN.	LONG R74, TO R712, INTO AND ALONG R712, INTO AND ALONG R57 TO PHUTHADITJABA,
	RETURN TRIP.		
	ALONG N3 TO D	DURBAN, INTO OLD DUTCH ROAD, ALICE STRI	20I STREET, INTO AND ALONG R57, INTO AND ALONG R712 TO HARRISMITH, INTO AND EET, LEFT INTO ALBERT STREET, INTO CARTWRIGHT FLATS TAXI RANK.
	ALTERNATIVEL	Y: VIA PINETOWN ON RETURN TRIPS TO DUR	BAN (DROP PASSENGERS ONLY).
	M13, JOIN N3 AT CARTWRIGHT F		TO PINETOWN INTO AND ALONG OLD MAIN ROAD RIGHT INTO CROMPTON STREET TO DURBAN INTO OLD DUTCH ROAD, ALICE STREET LEFT INTO ALBERT STREET TO
12.25	FROM CRABBE PROCEED TO N		, INTO FIRST AVENUE / STAMFORDHILL ROAD INTO ARGYLE ROAD AND JOIN M4 NTO AND ALONG R66 BY PASSING ESHOWE, INTO AND ALONG R34, RIGHT INTO AND O ULUNDI TAXI RANK AND RETURN.
	ESHOWE, INTO	AND ALONG N2, JOIN M4 AT BALLITO, PROCE STREET, RIGHT INTO WARWICK AVENUE, RIG	INTO AND ALONG R66, INTO AND ALONG R34, INTO AND ALONG R66 BY PASSING EED ALONG M4 TO DURBAN, RIGHT INTO ARGYLE ROAD, LEFT INTO UMGENI ROAD, RIGHT GHT INTO ALICE STREET, LEFT INTO ALBERT STREET, INTO UMGENI ROAD TO CRABBE
12.26	2206LS22071P1	0053699 - DURBAN TO GINGINDLOVU	
	FROM APPROVE	ED TAXI RANK IN DURBAN TO APPROVED TA	KI RANK IN GINGINDLOVU DIRECT AND RETURN.
	PROCEED TO N		STREET, INTO FIRST AVENUE/STAMFORDHILL ROAD INTO ARGYLE ROAD JOIN M4 R258, INTO AND ALONG R258, INTO AND ALONG ROAD R102 TO MAIN STREET, DLOVU TAXI RANK AND RETURN.
	RETURN TRIP.		
	DURBAN, RIGHT		, INTO AND ALONG R258, INTO N2, JOIN M4 AT BALLITO; PROCEED ALONG M4 TO )AD, RIGHT INTO LEOPOLD STREET, RIGHT INTO WARWICK AVENUE, RIGHT INTO ALICE O CRABBE STREET TAXI RANK.

		transport Department:	GAZETTE LGKZNG10-2023-JUN
Q	Subsection of the second secon	Transport Province of KwaZulu-Natal	REGION: ALL
12.27		0049748 - DURBAN TO ESHOWE ED TAXI RANK IN DURBAN TO APPROVED TAXI RANK IN ESHOWE DIRECT AND RETI	URN.
	PROCEED TO N	STREET TAXI RANK, LEFT INTO OSBORNE STREET INTO FIRST AVENUE / STAMFOF 2 AT BALLITO, CONTINUE ALONG N2 TO R66, INTO AND ALONG R66, TO ESHOWE, II D TO ESHOWE TAXI RANK AND RETURN.	
	RETURN		
	BALLITO, PROCE	TAXI RANK INTO OSBORNE ROAD, INTO AND ALONG JOHN ROSS HIGHWAY, INTO. EED ALONG M4 TO DURBAN, RIGHT INTO ARGYLE ROAD, LEFT INTO UMGENI ROAD NUE, RIGHT INTO ALICE STREET, LEFT INTO ALBERT STREET, UMGENI ROAD TO CF	), RIGHT INTO LEOPOLD STREET, RIGHT INTO
12.28	KZPRERC272803	38 - DURBAN TO STANDERTON.	
	STREET), INTO N INTO LYELL STR MBEKI DRIVE, IN	E ROAD TAXI RANK, LEFT TO FIRST AVENUE, BECOMES EPSOM ROAD, WHICH BEC N3, PASS MOOI RIVER OFF RAMP AND TURN RIGHT TO R103, PASS COLENSO, PAS: REET, LYELL STREET BECOMES N11, PASS NEWCASTLE, LEFT TO ADELADE TAMBO VTO R23 PASS PERDEKOP, R23 BECOMES R546, RIGHT TO VRY STREET, RIGHT TO ET INTO BURGER STREET TAXI RANK.	S ROOSBOM OFF RAMP AND TURN RIGHT TO N11, STREET, PASS VOLKSRUST, RIGHT TO GOVAN
	RETURN ROUTE	Ε.	
	TAMBO STREET MENTIONED BEI	RTON TAXI RANK IN BURGER STREET, INTO MONANI MASIYELA STREET, LEFT TO V , LEFT TO N11 OFF RAMP AND TURN LEFT TO R103, PASS ROOSBOM AND COLENS FORE ON N3, LEFT TO OLD DUTCH ROAD, INTO JOHANNES NKOSI (ALICE STREET), , LEFT TO CRABBE STREET TAXI RANK.	O OFF RAMP AND LEFT TO N3, PASS ALL PLACES
12.29	KZPRERC272828	83 - DURBAN TO WITBANK.	
	STREET), INTO N INTO LYELL STR	E ROAD TAXI RANK, LEFT TO FIRST AVENUE, BECOMES EPSOM ROAD, WHICH BEC N3, PASS MOOI RIVER OFF RAMP AND TURN RIGHT TO R103, PASS COLENSO, PAS REET, LYELL STREET BECOMING N11, PASS LADYSMITH, PASS NEWCASTLE, PASS ASS ERMELO, PASS HENDRINA, LEFT TO R38, RIGHT TO R542, RIGHT TO R544, RIGI	S ROOSBOM OFF RAMP AND TURN RIGHT TO N11, CHARLESTOWN, PASS VOLKSRUST, PASS
	RETURN ROUTE	Ε.	
	AND LEFT TO R1	AXI RANK IN WITBANK, LEFT TO BEAUTY STREET, LEFT TO R544, RIGHT TO M35, LE 103, PASS ROOSBOM AND COLENSO OFF RAMP AND LEFT TO N3, LEFT TO OLD DU TO INGCUCE (ALBERT STREET), INTO UMNGENI ROAD, LEFT TO CRABBE STREET T	TCH ROAD, INTO JOHANNES NKOSI (ALICE
12.30	KZPRERC272857	77 - DURBAN TO VEREENIGING	
	STREET), INTO N	E ROAD TAXI RANK, LEFT TO FIRST AVENUE, BECOMES EPSOM ROAD, WHICH BEC N3, PASS PIETERMARITZBURG, PASS MOOI RIVER, PASS HARRISMITH, PASS WARD ZOG STREET, LEFT TO UNION STREET, TO VEREENIGING TAXI RANK (RS022) AND	DEN, LEFT TO R54, LEFT TO R42, RIGHT TO
	RETURN ROUTE	1	
		GING TAXI RANK (RS022), RIGHT TO GENERAL HERTZOG, RIGHT R54, TO N3, PASS EFT TO OLD DUTCH ROAD, INTO JOHANNES NKOSI (ALICE STREET), LEFT TO INGU IT TAXI RANK.	

	<b>transport</b> Department:         Transport         Province of KwaZulu-Natal		GAZETTE LGKZNG10-2023-JUN REGION: ALL
1)	Application Number: APP0157020	2)	Gazette Number: LGKZNG10-2023-JUN
3)	Applicant: BW SHUSHA ID NO. 8605085386082 Association: NOT AVAILABLE	4)	Applicant Address: PO BOX 14045 MARGATE 4275
5)	Existing Licence Holder: NOT APPLICABLE ID NO. NOT APPLICABLE	6)	Existing Licence Holder Address: NOT APPLICABLE
7)	Type of application: NEW OPERATING LICENCE	8)	Operating Licence Number: NOTAVAILABLE
9)	Vehicle Type: MINIBUS	10)	1 X 15 (SEATED) + 0 (STANDING)
11)	Region: UGU-OGWINI		
12.1	K2PRERC2917472 - SCHOLARS AND THEIR PERSONAL EFFECTS: SHUSHA'S RESIDENCE, GCILIMA LOCATION TO HIBISCUS PRIMARY SCH MY ROUTE STARTS FROM HOME SHUSHA'S RESIDENCE AT GCILIMA LO DIRECTION UNTIL I APPROACH GCILIMA CLINIC ALONG P732 GCILIMA M RESIDENCE BY THE GATE AND GO BACK TO MAIN ROAD P732 GOING T ALONG P732 MAIN ROAD, I PICK UP KWENAMA NGUBELANGA AT NGUBE PHILASANDE AND AKHANYA VEZI AT VEZI'S RESIDENCE BY THE GATE V NENKOSI AND QHAWE THUSHINI AT THUSHINI'S RESIDENCE BY THE GATE V NENKOSI AND QHAWE THUSHINI AT THUSHINI'S RESIDENCE BY THE GATE V NENKWE'S RESIDENCE BY THE GATE, I THEN PROCEED ALONG P732 REACH MQADI'S RESIDENCE AND PICK UP KHWEZI MQADI AT MQADI'S WHICH IS A NEIGHBOUR OF MQADI'S RESIDENCE WHERE I PICK UP OKU GATE, I THEN PROCEED ON D103 BHOKODISA ROAD UNTIL I APPROACH RESIDENCE AND MBOKAZI'S RESIDENCE, I PICK UP APHIWE NDAMSE AI PICK UP CEBDENKOSI MBOKAZI'S RESIDENCE, I THEN PROC RIGHT ON P732 GCILIMA MAIN ROAD TOWARDS MARGATE, I THEN PROC RIGHT ON P732 GCILIMA MAIN ROAD TOWARDS MARGATE, I THEN PROC RIGHT ON P732 GCILIMA MAIN ROAD TOWARDS MARGATE, I THEN PROC RIGHT ON P732 GCILIMA MAIN ROAD TOWARDS THE GAN RIGHT ON P732 GCILIMA MAIN ROAD TOWARDS THEN TURN LEFT C DRIVE THEN TURN LEFT ON ORREILLY AVENUE AND TURN RIGHT ON I MENT ON MARINE DRIVE PROCEED TOWARDS MARGATE I THEN TURN LEFT ON IAWENSKI DRM PROCEED ALONG THE ROAD THEN TURN LEFT ON I AWENSKI DRM PROCEED ALONG THE ROAD THEN TURN LEFT ON PROCEED UNTIL I REACH HIBISCUS PRIMARY SCHOOL THEN DROP OFF STREET BACK TO LOUIS BOTHA AVENUE THEN TURN LEFT ON I AWENSI MALL PARKING. IN THE AFTERNOON FROM 12:30 TO 15:00 I START AT HIBISCUS PRIMAR HUMPHRIES STREET THEN THE SAME ROUTE AS IN THE MORNING FRO 07 AND WARD 09.	ICATION WA AIN ROAD, I DWARDS M/ ELANGA'S R/ WHICH IS NE TE AND PR D NEAR TH( GCILIMA M/ RESIDENCE GCILIMA M/ RESIDENCE JHLE MSON H ZIYAWA TU ND LUKHAN ND LUKHAN THEN TURN DI WARTSK UMPHRIES : ON LILY RC OUIS BOTH AT HIBISCC KI DRIVE TH	PICK UP ZIYANDA AND SAMKELISIWE AT MUCHUCHU'S ARGATE DIRECTION UNTIL I REACH GCILIMA PRIMARY SCHOOL ESIDENCE BY THE GATE, I THEN PROCEED TO PICK UP XT TO NGUBELANGA'S RESIDENCE, I THEN GO TO PICK UP OCEED ALONG GCILIMA MAIN ROAD P732 TOWARDS MARGATE XOTHE SPORTS GROUND, I PICK UP AMANI NZIMAKWE AT INN ROAD THEN TURN RIGHT ON D203 BHOKODISA ROAD THEN BY THE GATE, I THEN PROCEED TO MTHEMBHU'S RESIDENCE GELWA AND LILITHA NDZELU AT MTHEMBHU'S RESIDENCE BY THE JCK SHOP, OPPOSITE ZIYAWA TUCK SHOP IS NDAMASE'S YO NDAMASE AT NDAMASE'S RESIDENCE BY THE GATE I THEN TURN AROUND GOING BACK TO P732 GCILIMA MAIN ROAD, I TURN 732 GCILIMA MAIN ROAD UNTIL I REACH SOUTH BROOM THEN JOIN I RIGHT AIFORD AVENUE TOWARDS RAMSGATE TOWN, TURN LEFT T DRIVE TOWARDS MARGATE EXTENSION AND JOIN IAWENSKI STREET THEN DROP FF AT MARGATE MIDDLE SCHOOL BY THE DAD THEN TURN RIGHT ON SHEPSTONE AVENUE THEN TURN LEFT A AVENUE THEN TURN RIGHT ON VAN RIEBEECK STREEI US PRIMARY SCHOOL BY THE GATE. I THEN JOIN VAR RIEBEECK IEN DRIVE TOWARDS MARGATE TOWN AND PARK AT HIBISCUS PICK UP POINT, THEN GO TO MARGATE MIDDLE SCHOOL ON

		<b>transport</b> Department: Transport Province of KwaZulu-Natal		GAZETTE LGKZNG10-2023-JUN REGION: ALL			
1)	Application Nur	nber: APP0157027	2)	Gazette Number: LGKZNG10-2023-JUN			
3)	Applicant: WL k ID NO. 8612215 Association: DL		4)	Applicant Address: SUITE 32 UMNGENI CENTRE 273 UMNGENI ROAD DURBAN 4001			
5)	Existing Licenc ID NO. NOT APP	e Holder: NOT APPLICABLE PLICABLE	6)	Existing Licence Holder Address: NOT APPLICABLE			
7)		tion: NEW OPERATING LICENCE	8)	Operating Licence Number: NOTAVAILABLE			
9) 11)	Vehicle Type: N Region: DURBA		10)	1 X 15 (SEATED) + 0 (STANDING)			
12.1	21004R11008Z10	0049758 - DURBAN TO JOHANNESBURG					
	ROUTE: FROM ( ALONG N3 BY P TROY STREET, RETURN TRIP. ROUTE: FROM N	CRABBE STREET / OSBORNE STREET TAXI RANK IN ASSING PIETERMARTIZBURG, HARRISMITH TO M2 \ PLAIN STREET, WANDERERS STREET, TO WANDER VANDERERS STREET TAXI RANK INTO PLAIN STREE	TO FIRST AVENU VEST JOHANNES ERS STREET TA ET, TROY STREE	RG TO PARK CITY TAXI RANK NO. 2 DIRECT AND RETURN. JE, EPSOME ROAD, UMGENI ROAD, LEOPOLD STREET, INTO AND SBURG, INTO AND ALONG HARROW ROAD, ANDERSON STREET, XI RANK JOHANNESBURG AND RETURN. IT, ANDERSON STREET, INTO AND ALONG HARROW ROAD, INTO RITZBURG TO DURBAN, INTO OLD DUTCH ROAD, ALICE STREET,			
	LEFT INTO ALBE	RT STREET, UMGENI ROAD INTO CRABBE STREET					
12.2	FROM CARTWR			ROAD AND JOIN M4 PROCEED TO N2 AT BALLITO, PROCEED ALON ROAD KRANSKOP TO KRANSKOP TAXI RANK AND RETURN.			
	ALONG M4 TO D		GENI ROAD, RIG	3 STANGER, INTO AND ALONG N2, JOIN M4 AT BALLITO, PROCEEL HT INTO LEOPOLD STREET, RIGHT INTO WARWICK AVENUE, RIG IK.			
12.3		21004R21004R00049746 - DURBAN TO MANGUZA FROM APPROVED TAXI RANKS IN DURBAN TO APPROVED TAXI RANKS IN MANGUZA DIRECT AND RETURN.					
	FROM CARTWRIGHT FLATS TAXI RANK INTO UMGENI ROAD TURN INTO ARGYLE ROAD AND JOIN M4 PROCEED TO N2 AT BALLITO, INTO AND ALONG N2, INTO AND ALONG R38, INTO AND ALONG R38 BY PASSING JOZINI INTO AND ALONG R22 TO KWANGWANASE, INTO MAIN ROAD KWANGWANASE TO KWANGWANASE TAXI RANK AND RETURN.						
	RETURN						
	BALLITO, PROC		TREET, LEFT IN	ND ALONG R38 PASSING JOZINI, INTO AND ALONG N2, JOIN M4 A TO UMGENI ROAD, RIGHT INTO LEOPOLD STREET, RIGHT INTO IRTWRIGHT FLATS TAXI RANK.			
12.4	21004R21004R00049751 - DURBAN TO PONGOLA APPROVED TAXI RANKS IN DURBAN TO APPROVED TAXI RANKS IN PONGOLA DIRECT AND RETURN.						
	FROM CARTWRIGHT FLATS TAXI RANK, INTO UMGENI ROAD, INTO ARGYLE ROAD JOIN M4 PROCEED TO N2 AT BALLITO, INTO AND ALONG N2 TO PONGOLA, TURNING INTO PONGOLA TAXI RANK AND RETURN.						
	RETURN						
	FROM PONGOLA TAXI RANK, INTO AND ALONG N2, JOIN M4 AT BALLITO, PROCEED ALONG M4 TO DURBAN, RIGHT INTO ARGYLE ROAD, LEFT INTO UMGENI ROAD, RIGHT INTO LEOPOLD STREET, RIGHT INTO WARWICK AVENUE, RIGHT INTO ALICE STREET LEFT INTO ALBERT STREET, INTO CARTWRIGHT FLATS TAXI RANK.						
12.5	21004R21004R0 FROM APPROVI FORWARD TRIP	0049757 - DURBAN TO FICKSBURG ED TAXI RANK IN DURBAN TO APPROVED TAXI RAN	K IN FICKSBURG	DIRECT AND RETURN			
	ROUTE: FROM CARTWRIGHT FLATS TAXI RANK INTO AND ALONG UMGENI ROAD RIGHT INTO AND ALONG LEOPOLD STREET INTO AND ALONG N3 TO HARRISMITH INTO AND ALONG R712, INTO AND ALONG R711 VIA FOURIESBERG, INTO AND ALONG R26 TO FICKSBURG, INTO MC CABE STREET, INTO AND ALONG TOORN STREET TO TAXI RANK IN FICKSBURG AND RETURN.						
	RETURN TRIP.						
	ROUTE: FROM FICKSBURG TAXI RANK INTO AND ALONG TOORN STREET, INTO MCCABE STREET INTO AND ALONG R26, INTO AND ALONG R711 VIA FICKSBURG, INTO AND ALONG R712 TO HARRISMITH INTO AND ALONG N3 TO DURBAN, INTO OLD DUTCH ROAD, ALICE STREET, LEFT INTO ALBERT STREET, INTO CARTWRIGHT FLATS TAXI RANK.						
	FROM FICKSBU M13, JOIN N3 AT CARTWRIGHT F		NETOWN INTO A	ERS ONLY): ND ALONG OLD MAIN ROAD RIGHT INTO CROMPTON STREET TO JTCH ROAD, ALICE STREET LEFT INTO ALBERT STREET TO			
12.6	Bonds an Toric	0049761 - CHARTER SERVICE: NNTS WITHIN THE PROVINCE OF KZN ONLY. NO PIC	KING UP OR SET	TTING DOWN OF PASSENGERS EN ROUTE.			
12.6 12.7	21004R21007X1 FROM CRABBE	DINTS WITHIN THE PROVINCE OF KZN ONLY. NO PIC 2049753 - DURBAN TO HLABISA STREET TAXI RANK LEFT INTO OSBORNE STREET,	INTO FIRST AVE	ITING DOWN OF PASSENGERS EN ROUTE. NUE / STAMFORDHILL ROAD INTO ARGYLE ROAD JOIN M4 AND ALONG R618 TO TAXI RANK AT HLABISA AND RETURN.			

		transport		GAZETTE		
2		Department:	_			
		Transport				
	August Augus	Province of KwaZulu-Na	atal	REGION: ALL		
12.8	21004R2100BF1	0049739 - DURBAN TO LADYSMITH	/ EMNAMBITHI			
			IE STREET INTO FIRST AVENUE, JOIN EPSOME RO/ 13 AT COLENSO JOIN N11 INTO LADYSMITH AND TU			
	OLD DUTCH RO	AD, ALICE STREET, LEFT INTO ALB	ET, INTO N11, INTO AND ALONG R103, JOIN N3 AT C ERT STREET, UMGENI ROAD TO CRABBE STREET			
12.9			ROVED TAXI RANK IN MANDINI DIRECT AND RETURI	N		
	ALONG N2 UNTI		TO UMGENI ROAD TURN INTO ARGYLE ROAD AND . DARNALL TO R102, INTO AND ALONG R102 TO R25 NI TAXI RANK AND RETURN.			
	RETURN TRIP.					
	ALONG R245, IN	TO N2, JOIN M4 AT BALLITO, PROC	NG MAIN ROAD FROM AMATIKULU, INTO R258, INTO EED ALONG M4 TO DURBAN, RIGHT INTO ARGYLE E, RIGHT INTO ALICE STREET, LEFT INTO ALBERT S	ROAD, LEFT INTO UMGENI ROAD, RIGHT INTO		
12.10	21004R2100F51	0049737 - DURBAN TO NEWCASTLE				
	ALONG N3 AND	PROCEED TO R103 AT COLENSO I	IE STREET, INTO FIRST AVENUE INTO EPSOME RO/ NTO AND ALONG R103, INTO AND ALONG N11 TO NI EWCASTLE TAXI RANK AND RETURN.			
			ER STREET, INTO KIRKLAND STREET, INTO ALLEN S TO DURBAN, INTO OLD DUTCH ROAD, ALICE STREE			
12.11			ROVED TAXI RANK IN STANGER DIRECT AND RE TU	RN		
			TO UMGENI ROAD TURN INTO ARGYLE ROAD AND . O CHIEF ALBERT LUTHULI STREET INTO BALCOMBI			
	RETURN TRIP.					
	INTO R214 VIA U	JMHLALI , INTO AND ALONG M4 TO	K INTO BALCOMBE ROAD, INTO CHIEF ALBERT LUT DURBAN, INTO ARGYLE ROAD, LEFT INTO UMGENI ET LEFT INTO ALBERT STREET, INTO CARTWRIGHT	ROAD, RIGHT INTO LEOPOLD STREET, RIGHT		
12.12		0049749 - DURBAN TO MKUZE ED TAXI RANK IN DURBAN TO APPF	ROVED TAXI RANK IN MKUZE DIRECT AND RETURN.			
			ENI ROAD TURN INTO ARGYLE ROAD AND JOIN M4 VENUE TO MKUZE TAXI RANK AND RETURN.	PROCEED TO N2 AT BALLITO, INTO AND ALONG		
	RETURN					
	RIGHT INTO AR	AXI RANK INTO EAGLE AVENUE, IN GYLE ROAD, LEFT INTO UMGENI R ERT STREET TO CARTWRIGHT FLA	ITO MAIN ROAD, INTO AND ALONG N2, JOIN M4 AT E DAD, RIGHT INTO LEOPOLD STREET, RIGHT INTO W TS TAXI RANK.	BALLITO, PROCEED ALONG M4 TO DURBAN, VARWICK AVENUE, RIGHT INTO ALICE STREET,		
12.13		0049743 - DURBAN TO MELMOTH ED TAXI RANKS IN DURBAN TO APF	PROVED TAXI RANK IN MELMOTH DIRECT AND RET	URN.		
			BORNE, INTO FIRST AVENUE / STAMFORDHILL ROA ID ALONG R66 TO MELMOTH, INTO AND VICTORIA S			
	RETURN					
	DURBAN, RIGHT	INTO ARGYLE ROAD, LEFT INTO U	ET, INTO AND ALONG R66, INTO AND ALONG N2, JC JMGENI ROAD, RIGHT INTO LEOPOLD STREET, RIGI NI ROAD TO CRABBE STREET TAXI RANK.			
12.14		0049740 - DURBAN TO GINGINDLO\				
			ROVED TAXI RANK IN GINGINDLOVU DIRECT AND R			
	ROAD JOIN M4 I	PROCEED TO N2 AT BALLITO, PRO	AXI RANK, INTO OSBORNE STREET, INTO FIRST AV CEED ALONG THE N2 TO R258, INTO AND ALONG R STREET TO GINGINDLOVU TAXI RANK AND RETURN	258, INTO AND ALONG ROAD R102 TO MAIN		
	BALLITO, PROC	EED ALONG M4 TO DURBAN, RIGH	RANK INTO MAIN STREET, INTO AND ALONG R102, I T INTO ARGYLE ROAD, LEFT INTO UMGENI ROAD, F EFT INTO ALBERT STREET, INTO UMGENI ROAD TO	RIGHT INTO LEOPOLD STREET, RIGHT INTO		

		transport		GAZETTE		
2		Department:		•••		
		Transport		LGKZNG10-2023-JUN		
100	ANNUAL CALLS	Province of KwaZulu-Natal		REGION: ALL		
12.15		0049747 - DURBAN TO MTUBATUBA ED TAXI RANK IN DURBAN TO APPROVED TAXI RAN	K IN MTUBATUBA DIRECT AND RETUR	RN		
	PROCEED TO N2	CRABBE STREET TAXI RANK, LEFT INTO OSBORNE 2 AT BALLITO, INTO AND ALONG N2 TO BHOBOZA F AD, INTO AND ALONG JOHN ROSS ROAD, INTO AND	ROAD (MTUBATUBA) INTO AND ALONG	BHOBOZA ROAD, INTO AND ALONG		
	RETURN TRIP.					
	INTO AND ALON INTO UMGENI R	ITUBATUBA TAXI RANK, INTO AND ALONG NYATHI G BHOBOZA ROAD, INTO AND ALONG N2, JOIN M4 OAD, RIGHT INTO LEOPOLD STREET, RIGHT INTO \ TO CRABBE STREET TAXI RANK	AT BALLITO, PROCEED ALONG M4 TO	DURBAN, RIGHT INTO ARGYLE ROAD, LEFT		
12.16		049752 - DURBAN TO NONGOMA ED TAXI RANK IN DURBAN TO APPROVED TAXI RAN	K IN NONGOMA .			
	FORWARD TRIP					
	M4 PROCEED TO	RABBE STREET TAXI RANK LEFT INTO OSBORNE 5 O N2 AT BALLITO, INTO AND ALONG N2 TO R66, INT ASSING ULUNDI TO NONGOMA TAXI RANK AND RE	O AND ALONG R66 BY PASSING ESHO			
	RETURN TRIP.					
	AND ALONG N2, STREET, RIGHT	IONGOMA TAXI RANK, TURN INTO R66 BY PASSING JOIN M4 AT BALLITO, PROCEED ALONG M4 TO DU INTO WARWICK AVENUE, RIGHT INTO ALICE STRE	RBAN, RIGHT INTO ARGYLE ROAD, LE	FT INTO UMGENI ROAD, RIGHT INTO LEOPOLD		
12.17		0049733 - DURBAN TO DUNDEE				
	N3 AND PROCEE	STREET TAXI RANK, INTO OSBORNE STREET, INTO ED ALONG N3 TO R103 AT COLENSO, ALONG R103, ICTORIA STREET TAXI RANK IN DUNDEE AND RETI	JOIN N11 PROCEED TO R692 TO DU	, UMGENI ROAD INTO LEOPOLD STREET JOIN NDEE INTO AND ALONG R68, INTO DUNDEE		
		A STREET TAXI RANK INTO AND ALONG R68, INTO A AND ALONG N3 TO DURBAN, OLD DUTCH ROAD, A				
12.18	8 21004R2207FP10049745 - DURBAN TO BABANANGO FROM APPROVED TAXI RANK IN DURBAN TO APPROVED TAXI RANK IN BABANANGO DIRECT AND RETURN.					
		IGHT FLATS TAXI RANK INTO UMGENI ROAD TURN INTO AND ALONG R66, LEFT INTO AND ALONG R68				
	RETURN TRIP					
	INTO ARGYLE R	IGO TAXI RANK INTO AND ALONG R68, INTO AND A OAD, LEFT INTO UMGENI ROAD, RIGHT INTO LEOP TREET, TO CARTWRIGHT FLATS TAXI RANK.				
12.19		)049756 - DURBAN TO VRYHEID ED TAXI RANK IN DURBAN TO APPROVED TAXI RAN	K IN VRYHEID DIRECT AND RETURN			
	ROUTE: FROM CRABBE STREET TAXI RANK LEFT INTO OSBORNE STREET, INTO FIRST AVENUE, STAMFORDHILL ROAD JOIN M4 PROCEED TO N2 A' BALLITO INTO AND ALONG N2, TO R66 VIA GINGINDLOVU INTO AND ALONG R34 VIA MELMOTH AND CONTINUE TO VRYHEID EAST ON R34 JOIN STRETCH STREET AND TURN AT BOCRET STREET TO VRYHEID TAXI RANK AND RETURN.					
	RETURN TRIP.					
	ALONG R66 VIA UMGENI ROAD,	RYHEID TAXI RANK INTO BOCRET STREET, INTO S GINGINDLOVU, INTO AND ALONG N2, JOIN M4 AT B RIGHT INTO LEOPOLD STREET, RIGHT INTO WARW BE STREET TAXI RANK.	ALLITO, PROCEED ALONG M4 TO DUP	RBAN, RIGHT INTO ARGYLE ROAD, LEFT INTO		
	NB: RETURN JOI THE RETURN TH WHEREUPON TH AUTHORITY.	URNEY RIP IS THE FORWARD TRIP IN REVERSE SAVE AND HE ROUTE SHALL BE AS CLOSE AS POSSIBLE TO T	EXCEPT WHERE ONE WAY STREETS HAT OF THE FORWARD TRIP AND AS	IN CITY AREAS DO NOT ALLOW THIS PRESCRIBED BY THE RELEVANT LOCAL		
12.20	21004R2207TM1	0049736 - DURBAN TO HLUHLUWE				
	N2 AT BALLITO,	STREET TAXI RANK, INTO OSBORNE STREET, INTO INTO AND ALONG N2 TO R22 AT HLUHLUWE INTO I				
	RIGHT INTO ARC	E TAXI RANK, INTO MAIN ROAD, INTO AND ALONG F GYLE ROAD, LEFT INTO UMGENI ROAD, RIGHT INTO ERT STREET, INTO UMGENI ROAD TO CRABBE STR	D LEOPOLD STREET, RIGHT INTO WAR	BALLITO; PROCEED ALONG M4 TO DURBAN, RWICK AVENUE, RIGHT INTO ALICE STREET,		
12.21	21004R2207W31	0049734 - DURBAN TO RICHARDS BAY				
	N2 AT BALLITO,	STREET TAXI RANK, INTO OSBORNE STREET, INTC INTO AND ALONG N2 TO R34, INTO AND ALONG R3 RDSBAY TAXI RANK AND RETURN.				
	ALONG N2, JOIN	SBAY TAXI RANK, INTO KRUGER RAND ROAD, INTO I M4 AT BALLITO, PROCEED ALONG M4 TO DURBAN INTO WARWICK AVENUE, RIGHT INTO ALICE STRE	I, RIGHT INTO ARGYLE ROAD, LEFT IN	ITO UMGENI ROAD, RIGHT INTO LEOPOLD		

		transport	GAZETTE
2		Department:	
		Transport Province of KwaZulu-Natal	REGION: ALL
1	SAME SAME		
12.22		0049741 - DURBAN TO EMPANGENI ED TAXI RANK IN DURBAN TO APPROVED TAX	KI RANKS IN EMPANGENI DIRECT AND RETURN.
	N2 AT BALLITO,		, INTO FIRST AVENUE / STAMFORDHILL ROAD INTO ARGYLE ROAD JOIN M4 PROCEED TO NG R66 BY PASSING GINGINDLOVU, INTO ALONG R102 TO EMPANGENI, LEFT INTO AND ( AND RETURN.
	RETURN		
	AND ALONG N2	, JOIN M4 AT BALLITO, PROCEED ALONG M4 T	DSS HIGHWAY, RIGHT INTO R102, INTO AND ALONG R66 BY PASSING GINGINDLOVU, INTO O DURBAN, RIGHT INTO ARGYLE ROAD, LEFT INTO UMGENI ROAD, RIGHT INTO LEOPOLD STREET, LEFT INTO ALBERT STREET, INTO UMGENI ROAD TO CRABBE STREET TAXI
	N2 AT BALLITO,		, INTO FIRST AVENUE / STAMFORDHILL ROAD INTO ARGYLE ROAD JOIN M4 PROCEED TO NG R66 BY PASSING GINGINDLOVU INTO AND ALONG R102, INTO AND ALONG TANNER D RETURN.
	RETURN		
	N2, JOIN M4 AT INTO WARWICK	BALLITO, PROCEED ALONG M4 TO DURBAN, F AVENUE, RIGHT INTO ALICE STREET, LEFT IN	ROAD, INTO AND ALONG R102, INTO AND ALONG R66 BY PASSING GINGINDLOVU, INTO RIGHT INTO ARGYLE ROAD, INTO UMGENI ROAD, RIGHT INTO LEOPOLD STREET, RIGHT NTO ALBERT STREET, INTO UMGENI ROAD TO CRABBE STREET TAXI RANK.
12.23		10049760 - DURBAN TO WELKOM.	
	HARRISMITH, IN		ONG UMGENI ROAD, RIGHT INTO AND ALONG LEOPOLD STREET INTO AND ALONG N3 TO LL, INTO AND ALONG R70 VIA VENTERSBERG, INTO AND ALONG R73 VIA VIRGINIA INTO D TO TAXI RANK IN WELKOM AND RETURN.
	RETURN TRIP.		
	AND ALONG R7	WELKOM TAXI RANK INTO CONSTANTIA / MOT 0 VIA VENTERSBERG, INTO AND ALONG N5 VI AD, ALICE STREET, LEFT INTO ALBERT STREI	'HUSI ROAD, INTO AND ALONG POWER ROAD, INTO AND ALONG R73 VIA VIRGINIA, INTO A SENEKAL AND BETHLEHEM, INTO HARRISMITH, INTO AND ALONG N3 TO DURBAN, INTO ET, INTO CARTWRIGHT FLATS TAXI RANK.
	ALTERNATIVEL	Y: VIA PINETOWN ON RETURN TRIPS TO DURI	BAN (DROP PASSENGERS ONLY).
			N INTO AND ALONG OLD MAIN ROAD RIGHT INTO CROMPTON STREET TO M13, JOIN N3 AT LD DUTCH ROAD, ALICE STREET TO CARTWRIGHT FLATS TAXI RANK.
	NB: RETURN JC		
			AND EXCEPT WHERE ONE WAY STREETS IN CITY AREAS DO NOT ALLOW THIS WHER HAT OF THE FORWARD TRIP AND AS PRESCRIBED BY THE RELEVANT LOCAL AUTHORITY.
12.24		10049759 - DURBAN TO QWA QWA ED TAXI RANK IN DURBAN TO APPROVED TAX 9.	(I RANK IN QWAQWA DIRECT AND RETURN
	HARRISMITH FF	CARTWRIGHT FLATS TAXI RANK INTO AND AL ROM HARRISMITH ALONG R712, INTO AND ALC	ONG UMGENI ROAD, INTO AND ALONG LEOPOLD STREET, INTO AND ALONG N3 TO ONG R57 TO PHUTHADITJABA INTO AND ALONG MAMPOI STREET TO QWAQWA TAXI RANK
		YINTO AND ALONG N3 TO R74, INTO AND AI T TO QWAQWA TAXI RANK AND RETURN.	LONG R74, TO R712, INTO AND ALONG R712, INTO AND ALONG R57 TO PHUTHADITJABA,
	RETURN TRIP.		
			OI STREET, INTO AND ALONG R57, INTO AND ALONG R712 TO HARRISMITH, INTO AND EET, LEFT INTO ALBERT STREET, INTO CARTWRIGHT FLATS TAXI RANK.
	ALTERNATIVEL	Y: VIA PINETOWN ON RETURN TRIPS TO DURI	BAN (DROP PASSENGERS ONLY).
	M13, JOIN N3 A CARTWRIGHT F		O PINETOWN INTO AND ALONG OLD MAIN ROAD RIGHT INTO CROMPTON STREET TO DURBAN INTO OLD DUTCH ROAD, ALICE STREET LEFT INTO ALBERT STREET TO
12.25	FROM CRABBE PROCEED TO N		, INTO FIRST AVENUE / STAMFORDHILL ROAD INTO ARGYLE ROAD AND JOIN M4 NTO AND ALONG R66 BY PASSING ESHOWE, INTO AND ALONG R34, RIGHT INTO AND O ULUNDI TAXI RANK AND RETURN.
	ESHOWE, INTO	AND ALONG N2, JOIN M4 AT BALLITO, PROCE STREET, RIGHT INTO WARWICK AVENUE, RIG	INTO AND ALONG R66, INTO AND ALONG R34, INTO AND ALONG R66 BY PASSING IED ALONG M4 TO DURBAN, RIGHT INTO ARGYLE ROAD, LEFT INTO UMGENI ROAD, RIGHT INTO ALICE STREET, LEFT INTO ALBERT STREET, INTO UMGENI ROAD TO CRABBE
12.26	2206LS22071P1	0053699 - DURBAN TO GINGINDLOVU	
	FROM APPROV	ED TAXI RANK IN DURBAN TO APPROVED TAX	KI RANK IN GINGINDLOVU DIRECT AND RETURN.
	PROCEED TO N		STREET, INTO FIRST AVENUE/STAMFORDHILL ROAD INTO ARGYLE ROAD JOIN M4 8258, INTO AND ALONG R258, INTO AND ALONG ROAD R102 TO MAIN STREET, JLOVU TAXI RANK AND RETURN.
	RETURN TRIP.		
	DURBAN, RIGH		, INTO AND ALONG R258, INTO N2, JOIN M4 AT BALLITO; PROCEED ALONG M4 TO DAD, RIGHT INTO LEOPOLD STREET, RIGHT INTO WARWICK AVENUE, RIGHT INTO ALICE D CRABBE STREET TAXI RANK.

		<b>transport</b> Department: Transport	GAZETTE LGKZNG10-2023-JUN	
	Sanata and Sanata	Province of KwaZulu-Natal	REGION: ALL	
12.27		049748 - DURBAN TO ESHOWE D TAXI RANK IN DURBAN TO APPROVED TAXI R	ANK IN ESHOWE DIRECT AND RETURN.	
	PROCEED TO N		ET INTO FIRST AVENUE / STAMFORDHILL ROAD INTO ARGYLE ROAD JOIN N D AND ALONG R66, TO ESHOWE, INTO AND ALONG JOHN ROSS HIGHWAY,	
	RETURN			
	BALLITO, PROCE	EED ALONG M4 TO DURBAN, RIGHT INTO ARGYL	ONG JOHN ROSS HIGHWAY, INTO AND ALONG R66, INTO AND ALONG N2, J E ROAD, LEFT INTO UMGENI ROAD, RIGHT INTO LEOPOLD STREET, RIGHT :RT STREET, UMGENI ROAD TO CRABBE STREET TAXI RANK.	
12.28	KZPRERC272803	88 - DURBAN TO STANDERTON.		
	STREET), INTO N INTO LYELL STR MBEKI DRIVE, IN	N3, PASS MOOI RIVER OFF RAMP AND TURN RIG EET, LYELL STREET BECOMES N11, PASS NEW	COMES EPSOM ROAD, WHICH BECOMES INGUCE, RIGHT DAVID WEBSTER HT TO R103, PASS COLENSO, PASS ROOSBOM OFF RAMP AND TURN RIGH CASTLE, LEFT TO ADELADE TAMBO STREET, PASS VOLKSRUST, RIGHT TO RIGHT TO VRY STREET, RIGHT TO BURGER STREET INTO BURGER STREET	IT TO N11, GOVAN
	RETURN ROUTE			
	TAMBO STREET MENTIONED BEI	LEFT TO N11 OFF RAMP AND TURN LEFT TO R	ANI MASIYELA STREET, LEFT TO VRY STREET, LEFT TO R23, RIGHT TO ADI 03, PASS ROOSBOM AND COLENSO OFF RAMP AND LEFT TO N3, PASS ALL OHANNES NKOSI (ALICE STREET), LEFT TO INGCUCE (ALBERT STREET), IN	L PLACES
12.29	KZPRERC272828	33 - DURBAN TO WITBANK.		
	STREET), INTO N INTO LYELL STR	N3, PASS MOOI RIVER OFF RAMP AND TURN RIG EET, LYELL STREET BECOMING N11, PASS LAD	COMES EPSOM ROAD, WHICH BECOMES INGUCE, RIGHT DAVID WEBSTER HT TO R103, PASS COLENSO, PASS ROOSBOM OFF RAMP AND TURN RIGH 'SMITH, PASS NEWCASTLE, PASS CHARLESTOWN, PASS VOLKSRUST, PAS 3HT TO R542, RIGHT TO R544, RIGHT TO BEAUTY AVENUE, TO DUVAN TAXI	IT TO N11, SS
	RETURN ROUTE			
	AND LEFT TO R1		T, LEFT TO R544, RIGHT TO M35, LEFT TO N17, RIGHT TO M35, INTO N11 OFI AND LEFT TO N3, LEFT TO OLD DUTCH ROAD, INTO JOHANNES NKOSI (ALIC ROAD, LEFT TO CRABBE STREET TAXI RANK.	
12.30	KZPRERC272857	77 - DURBAN TO VEREENIGING		
	STREET), INTO N	3, PASS PIETERMARITZBURG, PASS MOOI RIVE	COMES EPSOM ROAD, WHICH BECOMES INGUCE, RIGHT DAVID WEBSTER R, PASS HARRISMITH, PASS WARDEN, LEFT TO R54, LEFT TO R42, RIGHT T ENIGING TAXI RANK (RS022) AND RETURN ON THE SAME ROUTE.	
	RETURN ROUTE			
		FT TO OLD DUTCH ROAD, INTO JOHANNES NKO	ERTZOG, RIGHT R54, TO N3, PASS ALL ABOVE MENTIONED PLACES THAT A SI (ALICE STREET), LEFT TO INGUCE (ALBERT STREET), INTO UMGENI ROA	

## CONTINUES ON PAGE 514 OF BOOK 5

Printed by and obtainable from the Government Printer, Bosman Street, Private Bag X85, Pretoria, 0001. Contact Centre Tel: 012-748 6200. eMail: info.egazette@gpw.gov.za Publications: Tel: (012) 748 6053, 748 6061, 748 6065

This gazette is also available free online at www.gpwonline.co.za



KwaZulu-Natal Province KwaZulu-Natal Provinsie

ISIFUNDAZWE SAKWAZULU-NATALI

## Provincial Gazette • Provinsiale Koerant • Igazethi Yesifundazwe

(Registered at the post office as a newspaper) • (As 'n nuusblad by die poskantoor geregistreer) (Irejistiwee njengephephandaba eposihhovisi)


Vol: 17

submitted for publication purposes

PIETERMARITZBURG 6 JULY 2023 6 JULIE 2023

No: 2569

Part 5 of 6



a

		transport		GAZETTE
2		Department:		LGKZNG10-2023-JUN
4		Transport Province of KwaZulu-Natal		REGION: ALL
1)	Application Nur	nber: APP0157028	2)	Gazette Number: LGKZNG10-2023-JUN
3)	Applicant: AD G ID NO. 7603055 Association: AN		4)	Applicant Address: B2705 CLAIMCASTLE ROAD NEWLANDS WEST MARBLE RAY DURBAN 4037
5)	Existing Licenc ID NO. 66082154	e <b>Holder</b> : XW MATHOBELE 464086	6)	Existing Licence Holder Address: PO BOX 28177 AMAWOTANA KWA ZULU NATAL KWA-ZULU NATAL 4340
7)	Type of application	tion: NORMAL TRANSFER	8)	Operating Licence Number: LGKZN1403002038
9)	Vehicle Type: N	INIBUS	10)	1 X 14 (SEATED) + 0 (STANDING)
11)	Region: GREAT	ER NORTH		
12.1	FROM ANY OF 1 LEFT INTO MR9 QUEEN STREET	3, INTO KWAMASHU HIGHWAY (M25), INTO NORTH , RIGHT INTO FIELD STREET AND PROCEED TO S IUE, INTO CENTENARY ROAD AND PROCEED TO C	COAST ROAD (R1)	KA'S KRAAL), ALONG D403 PASSING LANGALIBALELE SCHOOL, 02), INTO UMGENI ROAD – (INTO SOLDIER'S WAY, RIGHT INTO (I RANK), OR RIGHT INTO LEOPOLD STREET, RIGHT INTO TAXI RANK.
	ALONG THE ABO ALONG THE N3,	OVE ROUTE INTO KWAMASHU HIGHWAY (M25), TU	Y ROAD AND PRO	IE ON-RAMP TO THE N2, LEFT INTO THE ON-RAMP TO THE N3, CEED TO CENTENARY ROAD TAXI RANK), OR (INTO ALICE STREET,
	OFF-RAMP TO II ROAD (M21), AL	(1) ABOVE, INTO KWAMASHU HIGHWAY (M25), TUF NANDA ROAD (M21), INTO SEA COW LAKE ROAD, F	RIGHT INTO NORTH	E ON-RAMP TO THE N2, ALONG THE N2 – (TURN LEFT INTO THE I COAST ROAD, OR, TURN LEFT INTO THE OFF-RAMP TO INANDA - INTO UMGENI ROAD (R102), AND PROCEED TO SOLDIER'S WAY
	THE ROAD WHI			NG TO D403, - (RIGHT ALONG AND LEFT INTO D403, OR, FOLLOW FT INTO MR93, INTO KWAMASHU HIGHWAY (M25), AND ALONG ANY
	HIGHWAY (M25) PROCEED TO A	AOTI 'S WAY TAXI RANK INTO FIELD STREET, INTO ALB , ALONG M25, INTO MAIN ROAD 93, ALONG MR93, `	TURN RIGHT INTO RANKS ON ROAD [	) UMGENI ROAD, INTO NORTH COAST ROAD, INTO KWAMASHU D403, ALONG D403 PASSING LANGALIBALELE SCHOOL, AND AV33 (MFEKA'S KRAAL), RESTRICTED FROM PICKING UP AT KWA ON THE RETURN JOURNEY.
	N3 WESTERN F	'S WAY TAXI RANK INTO FIELD STREET, LEFT INTO REEWAY, ALONG THE N3, LEFT INTO THE ON-RAM 5), INTO MR93, AND CONTINUE AS PER THE RETUI	IP TO THE N2, INTO	T, ALONG LEOPOLD STREET, INTO CANONGATE ROAD, INTO THE N2, ALONG THE N2, LEFT INTO THE OFF-RAMP TO KWAMASHU E.
				STREET, LEFT INTO ALBERT STREET, INTO UMGENI ROAD, INTO E AS PER THE RETURN ROUTE ALTERNATIVE RETURN ROUTE.
12.2	2206RT2206LS0 FROM ANY OF 1 LANGALIBALELE	0053488 - AMAOTI TO MOUNT EDGECOMBE HE INNER CIRCLE POINTS / INFORMAL RANKS (AI E SCHOOL, TURN LEFT INTO MAIN ROAD 93, INTO	MAOTI) ON ROAD E KWAMASHU HIGHV	1403 (MFEKA'S KRAAL), ALONG ROAD D403, PASSING WAY (M25), LEFT INTO THE ON-RAMP TO THE N2, LEFT ALONG THE D MOUNT EDGECOMBE, OUTSIDE THE HOTEL AND RETURN.
12.3		0053491 - AMAOTI TO VERULAM		S MOUTH EBOLOGIMBL, OUTGIDE THE HOTEL AND RETORN.
	FROM AMAOTI ( SCHOOL, LEFT R102, RIGHT IN	INNER CIRCLE POINTS) ZWELISHA INFORMAL RAI INTO MAIN ROAD 92, ALONG MR93 INTO KWAMASI	HU HIGHWAY, LEFT	L, ON ROAD D403, ALONG D403 PASSING LANGALIBALELE T INTO THE ON-TAMP TO THE PROVINCIAL ROAD (R102), ALONG LAND STREET AND PROCEED TO AN APPROVED TAXI RANK ON
12.4		0053492 - AMAOTI TO UMHLANGA ROCKS		
	DRIVE, LEFT IN THE ON-RAMP 1	O LENHAM DRIVE, RIGHT INTO NORTHERN DRIVE O M41, ALONG M41, LEFT INTO THE OFF-RAMP TO	E, LEFT INTO PHOE D UMHLANGA ROC	KA'S KRAAL), ALONG D403, TURNING LEFT JOINING WESTHAM INIX HIGHWAY, ALONG PHOENIX HIGHWAY, TURNING RIGHT INTO KS DRIVE (M12), LEFT INTO UMHLANGA ROCKS DRIVE, ALONG IED TO AN APPROVED TAXI RANK ON TANAGER WAY.
12.5	2206RT2206LS0	0053489 - 1. AMAOTI TO CROSS ROADS (KWAMASI	HU).	
	HIGHWAY (M25)	, TURN LEFT INTO THE OFF-RAMP TO MALANDELA		DL, LEFT INTO MAIN ROAD 93, ALONG MR93, INTO KWAMASHU COSS ROADS) TAXI RANK AND RETURN ALONG THE SAME ROUTE.
	RETURN ROUTE	4		
	4.2. KWAMASHU	I CROSS ROADS TO AMAOTI		
	KWAMASHU HIC		OAD 93, TURN RIG	93), INTO MALANDELA ROAD, LEFT INTO THE ON-RAMP TO HT INTO D403, ALONG D403, PASSING LANGALIBALELE SCHOOL D D403 IN AMAOTI.

	<b>transport</b> Department:         Transport         Province of KwaZulu-Natal		GAZETTE LGKZNG10-2023-JUN REGION: ALL
1)	Application Number: APP0157035	2)	Gazette Number: LGKZNG10-2023-JUN
3)	Applicant: NJ JAICHAND ID NO. 9403030102088 Association: INNERCITY CIRCLE MINIBUS ASSOCIATION	4)	Applicant Address: 600 EDEN HEIGHTS 95 SYLVESTER NTULI ROAD DURBAN 4001
5)	Existing Licence Holder: M JAICHAND ID NO. 6801195206086	6)	Existing Licence Holder Address: 600 EDEN HEIGHTS 4 MORRISON STREET DURBAN KWAZULU NATAL 4001
7)	Type of application: NORMAL TRANSFER	8)	Operating Licence Number: LGKZN1303000903
9) 11)	Vehicle Type: MINIBUS Region: DURBAN CENTRAL	10)	1 X 15 (SEATED) + 0 (STANDING)
12.1	2206LS2206LS00053080 - DURBAN ALICE STREET AND MARKET FROM RANK NO. 44B, SOUTH SIDE OF ALICE STREET AND MAR RANK 44C INTO POINT ROAD AT SOUTHAMPTON STREET.		
		TO BRICKHILL ROAD,	SER STREET, RIGHT INTO SOMTSEU ROAD, RIGHT INTO BRICKHILL INTO POINT ROAD, INTO RANK 44D ON POINT ROAD AT FISHER T.
	FROM RANK 44A, SOUTH SIDE OF LEOPOLD STREET BEFORE NINTO POINT ROAD AT SOUTHAMPTON STREET.	MARKET ROAD TO RA	NK 44D INTO POINT ROAD AT FISHER STREET OR TO RANK 44C
	INTO MARKET ROAD, LEFT INTO WEST STREET, RIGHT INTO PO 44C INTO POINT ROAD AT SOUTHAMPTON STREET.	OINT ROAD INTO RAN	IK 44D ON POINT ROAD AT FISHER STREET OR PROCEED TO RANK
	OR		
		TO BRICKHILL ROAD,	KHILL ROAD, RIGHT INTO SOMTSEU ROAD, RIGHT INTO BRICKHILL INTO POINT ROAD, INTO RANK 44D ON POINT ROAD AT FISHER
12.2	2206LS2206LS00053081 - DURBAN RANK 44D POINT ROAD TO D FROM RANK 44D IN POINT ROAD AT FISHER STREET TO RANK STREET, LEFT INTO LEOPOLD STREET, [TO RANK 44A ON, LEO	S 44A AND 44B, ALON	: 44B G POINT ROAD, LEFT INTO PINE STREET, RIGHT INTO RUSSELL
	OR		
	INTO CANONGATE ROAD, RIGHT INTO WARWICK AVENUE, INTO SOUTH EAST CORNER OF ALICE STREET AND MARKET ROAD. OR	O CENTENARY ROAD	, INTO MARKET ROAD, LEFT INTO ALICE STREET, TO RANK 44B ON
	INTO ORDINANCE ROAD INTO LEOPOLD STREET TO RANK 44A		D – STANGER STREET, INTO PRINCE ALFRED STREET, RIGHT T.
	OR FROM SOMTSUE ROAD LEFT INTO NMR AVENUE INTO WALNUT LEOPOLD STREET NEAR BEREA STATION	FROAD RIGHT INTO C	ORDINANCE ROAD – INTO LEOPOLD STREET – TO RANK 44A ON
	OR		
	LEOPOLD STREET, RIGHT INTO WARWICK AVENUE, INTO CENT INTO MARKET ROAD, LEFT INTO ALICE STREET, TO RANK 448 (	TENARY ROAD, "U" TU ON SOUTH EAST COF	IRN BEFORE SYDENHAM ROAD BACK INTO CENTENARY ROAD, INER OF ALICE STREET AND MARKET ROAD.
	FROM RANK 44C IN POINT ROAD AT SOUTHAMPTON STREET T ALONG POINT ROAD, INTO SHEPSTONE STREET, RIGHT INTO E STREET - INTO FAREWELL STREET, RIGHT INTO SMITH STREE	BELL STREET, LEFT IN	NTO PRINCE STREET, INTO GILLESPIE STREET, LEFT INTO WEST
	OR RIGHT INTO POINT ROAD, INTO BRICKHILL ROAD, LEFT INTO S	OMTSEU ROAD, LEFT	INTO - STANGER STREET, INTO PRINCE ALFRED STREET.
	OR		
	NMR AVENUE INTO WALNUT ROAD – RIGHT INTO ORDINANCE I STATION.	ROAD, INTO LEOPOLI	D STREET – TO RANK 44A ON LEOPOLD STREET NEAR BEREA
	OR RIGHT INTO WARWICK AVENUE, INTO CENTENARY ROAD, TUR ROAD, LEFT INTO ALICE STREET, TO RANK 44B ON SOUTH EAS		
	RIGHT INTO RUSSELL STREET, LEFT INTO LEOPOLD STREET T		NDER STREET, LEFT INTO POINT ROAD, LEFT INTO PINE STREET, POLD STREET NEAR BEREA STATION -
	OR RIGHT INTO WARWICK AVENUE, INTO CENTENARY ROAD, "U"T LEFT INTO ALICE STREET, TO RANK 44B ON SOUTH EAST COR NB: PASSENGERS TO BE PICKED UP/DROPPED OFF ALONG TH	NER OF ALICE STREE	

2	Department:		GAZETTE LGKZNG10-2023-JUN			
4	Transport Province of KwaZulu-Natal		REGION: ALL			
)	Application Number: APP0157037	2)	Gazette Number: LGKZNG10-2023-JUN			
3)	Applicant: WL KOZA ID NO. 8612215364088 Association: DURBAN LONG DISTANCE TAXI ASSOCIATION	4)	Applicant Address: SUITE 32 UMNGENI CENTRE 273 UMNGENI ROAD DURBAN 4001			
5)	Existing Licence Holder: NOT APPLICABLE ID NO. NOT APPLICABLE	6)	Existing Licence Holder Address: NOT APPLICABLE			
7)	Type of application: NEW OPERATING LICENCE	8)	Operating Licence Number: NOTAVAILABLE			
€) 11)	Vehicle Type: MINIBUS Region: DURBAN CENTRAL	10)	1 X 15 (SEATED) + 0 (STANDING)			
12.1	21004R11008Z10049758 - DURBAN TO JOHANNESBURG FROM APPROVED TAXI RANK IN DURBAN TO WANDERERS STREET. JO					
	ROUTE: FROM CRABBE STREET / OSBORNE STREET TAXI RANK INTO F ALONG N3 BY PASSING PIETERMARTIZBURG, HARRISMITH TO M2 WES TROY STREET, PLAIN STREET, WANDERERS STREET, TO WANDERERS RETURN TRIP.	ST JOHANNES S STREET TA	SBURG, INTO AND ALONG HARROW ROAD, ANDERSON STREET, XI RANK JOHANNESBURG AND RETURN.			
	ROUTE: FROM WANDERERS STREET TAXI RANK INTO PLAIN STREET, T AND ALONG M2 EAST, INTO AND ALONG M3 PASSING HARRISMITH, ANI LEFT INTO ALBERT STREET, UMGENI ROAD INTO CRABBE STREET / OS	D PIETERMA	RITZBURG TO DURBAN, INTO OLD DUTCH ROAD, ALICE STREET,			
12.2	21004R21004R00049732 - DURBAN TO KRANSKOP FROM CARTWRIGHT FLATS TAXI RANK, INTO UMGENI ROAD TURN INT N2 INTO AND ALONG R74 BY PASSING STANGER TO KRANSKOP, RIGHT	TO ARGYLE R T INTO MAIN	ROAD AND JOIN M4 PROCEED TO N2 AT BALLITO, PROCEED ALONG ROAD KRANSKOP TO KRANSKOP TAXI RANK AND RETURN.			
	FROM KRANSKOP TAXI RANK, INTO MAIN ROAD, INTO AND ALONG R74 ALONG M4 TO DURBAN, RIGHT INTO ARGYLE ROAD, LEFT INTO UMGEN INTO ALICE STREET, LEFT INTO ALBERT STREET TO CARTWRIGHT FLA	NI ROAD, RIG	GHT INTO LEOPOLD STREET, RIGHT INTO WARWICK AVENUE, RIGH			
2.3	21004R21004R00049746 - DURBAN TO MANGUZA FROM APPROVED TAXI RANKS IN DURBAN TO APPROVED TAXI RANKS IN MANGUZA DIRECT AND RETURN.					
	FROM CARTWRIGHT FLATS TAXI RANK INTO UMGENI ROAD TURN INTO ARGYLE ROAD AND JOIN M4 PROCEED TO N2 AT BALLITO, INTO AND ALONG N2, INTO AND ALONG R38, INTO AND ALONG R38, INTO AND ALONG R38, INTO AND ALONG R38 BY PASSING JOZINI INTO AND ALONG R22 TO KWANGWANASE, INTO MAIN ROAD KWANGWANASE TO KWANGWANASE TAXI RANK AND RETURN.					
	RETURN					
	FROM KWANGWANASE TAXI RANK INTO MAIN ROAD, INTO AND ALONG BALLITO, PROCEED ALONG M4 TO DURBAN, RIGHT INTO ARGYLE STRE WARWICK AVENUE, RIGHT INTO ALICE STREET, LEFT INTO ALBERT ST	EET, LEFT IN	TO UMGENI ROAD, RIGHT INTO LEOPOLD STREET, RIGHT INTO			
2.4	21004R21004R00049751 - DURBAN TO PONGOLA APPROVED TAXI RANKS IN DURBAN TO APPROVED TAXI RANKS IN PONGOLA DIRECT AND RETURN.					
	FROM CARTWRIGHT FLATS TAXI RANK, INTO UMGENI ROAD, INTO ARGYLE ROAD JOIN M4 PROCEED TO N2 AT BALLITO, INTO AND ALONG N2 TO PONGOLA, TURNING INTO PONGOLA TAXI RANK AND RETURN.					
	RETURN					
	FROM PONGOLA TAXI RANK, INTO AND ALONG N2, JOIN M4 AT BALLITC UMGENI ROAD, RIGHT INTO LEOPOLD STREET, RIGHT INTO WARWICK CARTWRIGHT FLATS TAXI RANK.					
12.5	21004R21004R00049757 - DURBAN TO FICKSBURG FROM APPROVED TAXI RANK IN DURBAN TO APPROVED TAXI RANK IN FICKSBURG DIRECT AND RETURN FORWARD TRIP					
	ROUTE: FROM CARTWRIGHT FLATS TAXI RANK INTO AND ALONG UMGENI ROAD RIGHT INTO AND ALONG LEOPOLD STREET INTO AND ALONG N3 TO HARRISMITH INTO AND ALONG R712, INTO AND ALONG R711 VIA FOURIESBERG, INTO AND ALONG R26 TO FICKSBURG, INTO MC CABE STREET, INTO AND ALONG TOORN STREET TO TAXI RANK IN FICKSBURG AND RETURN.					
	RETURN TRIP.					
	ROUTE: FROM FICKSBURG TAXI RANK INTO AND ALONG TOORN STREET, INTO MCCABE STREET INTO AND ALONG R26, INTO AND ALONG R711 VIA FICKSBURG, INTO AND ALONG R712 TO HARRISMITH INTO AND ALONG N3 TO DURBAN, INTO OLD DUTCH ROAD, ALICE STREET, LEFT INTO ALBERT STREET, INTO CARTWRIGHT FLATS TAXI RANK.					
	STREET, INTO CARTWRIGHT FLATS TAXI RANK.					
	STREET, INTO CARTWRIGHT FLATS TAXLRANK. ALTERNATIVELY: VIA PINETOWN ON RETURN TRIPS TO DURBAN (DROI FROM FICKSBURG TAXI RANKTO N3 INTO AND ALONG M13 TO PINET M13, JOIN N3 AT PARADISE VALLEY INTO AND ALONG N3 TO DURBAN, CARTWRIGHT FLATS TAXI RANK. NO PASSENGERS TO BE PICKED UP IN PINETOWN.	OWN INTO A	ND ALONG OLD MAIN ROAD RIGHT INTO CROMPTON STREET TO			
2.6	ALTERNATIVELY: VIA PINETOWN ON RETURN TRIPS TO DURBAN (DROI FROM FICKSBURG TAXI RANKTO N3 INTO AND ALONG M13 TO PINET M13, JOIN N3 AT PARADISE VALLEY INTO AND ALONG N3 TO DURBAN, CARTWRIGHT FLATS TAXI RANK.	OWN INTO A INTO OLD DU	ND ALONG OLD MAIN ROAD RIGHT INTO CROMPTON STREET TO JTCH ROAD, ALICE STREET LEFT INTO ALBERT STREET TO			
2.6	ALTERNATIVELY: VIA PINETOWN ON RETURN TRIPS TO DURBAN (DROJ FROM FICKSBURG TAXI RANKTO N3 INTO AND ALONG M13 TO PINET M13, JOIN N3 AT PARADISE VALLEY INTO AND ALONG N3 TO DURBAN, CARTWRIGHT FLATS TAXI RANK. NO PASSENGERS TO BE PICKED UP IN PINETOWN. 21004R21004R00049761 - CHARTER SERVICE:	OWN INTO A INTO OLD DU	IND ALONG OLD MAIN ROAD RIGHT INTO CROMPTON STREET TO JTCH ROAD, ALICE STREET LEFT INTO ALBERT STREET TO TTING DOWN OF PASSENGERS EN ROUTE.			

		transport	GAZETTE
22		Department:	LGKZNG10-2023-JUN
		Transport	
	AND AND A	Province of KwaZulu-Nata	ALCION, ALL
12.8		0049739 - DURBAN TO LADYSMITH/ EN	
			TREET INTO FIRST AVENUE, JOIN EPSOME ROAD, UMGENI ROAD INTO LEOPOLD STREET, JOIN T COLENSO JOIN N11 INTO LADYSMITH AND TURN AT QUEEN STREET TO LADYSMITH TAXI RANK
	OLD DUTCH RO	AD, ALICE STREET, LEFT INTO ALBER	NTO N11, INTO AND ALONG R103, JOIN N3 AT COLENSO, INTO AND ALONG N3 TO DURBAN, INTO I STREET, UMGENI ROAD TO CRABBE STREET TAXI RANK.
12.9			ED TAXI RANK IN MANDINI DIRECT AND RETURN
	ALONG N2 UNTI		JMGENI ROAD TURN INTO ARGYLE ROAD AND JOIN M4 PROCEED TO N2 AT BALLITO, INTO AND RNALL TO R102, INTO AND ALONG R102 TO R258 INTO MANDINI, INTO AND ALONG MAIN ROAD AXI RANK AND RETURN.
	RETURN TRIP.		
	ALONG R245, IN	ITO N2, JOIN M4 AT BALLITO, PROCEE	MAIN ROAD FROM AMATIKULU, INTO R258, INTO AND ALONG R102 VIA DARNALL INTO AND D ALONG M4 TO DURBAN, RIGHT INTO ARGYLE ROAD, LEFT INTO UMGENI ROAD, RIGHT INTO IGHT INTO ALICE STREET, LEFT INTO ALBERT STREET TO CARTWRIGHT FLATS TAXI RANK.
12.10	21004R2100F510	0049737 - DURBAN TO NEWCASTLE	
	ALONG N3 AND		TREET, INTO FIRST AVENUE INTO EPSOME ROAD AND TURN INTO LEOPOLD STREET, INTO AND AND ALONG R103, INTO AND ALONG N11 TO NEWCASTLE, TURN INTO ALLEN STREET, INTO CASTLE TAXI RANK AND RETURN.
			STREET, INTO KIRKLAND STREET, INTO ALLEN STREET, INTO AND ALONG N11, INTO AND ALONG DURBAN, INTO OLD DUTCH ROAD, ALICE STREET
12.11			ED TAXI RANK IN STANGER DIRECT AND RE TURN
	ROUTE: FROM O UMHLALI, JOIN I AND RETURN.	CARTWRIGHT FLATS TAXI RANK INTO R102 VIA SHAKASKRAAL TURN INTO C	JMGENI ROAD TURN INTO ARGYLE ROAD AND JOIN M4, INTO AND ALONG M4, INTO R214 VIA HIEF ALBERT LUTHULI STREET INTO BALCOMBE ROAD TO KWA DUKUZA/STANGER TAXI RANK
	RETURN TRIP.		
	INTO R214 VIA U	JMHLALI , INTO AND ALONG M4 TO DU	TO BALCOMBE ROAD, INTO CHIEF ALBERT LUTHULI STREET, JOIN THE R102 VIA SHAKASKRAAL, RBAN, INTO ARGYLE ROAD, LEFT INTO UMGENI ROAD, RIGHT INTO LEOPOLD STREET, RIGHT LEFT INTO ALBERT STREET, INTO CARTWRIGHT FLATS TAXI RANK.
12.12		0049749 - DURBAN TO MKUZE ED TAXI RANK IN DURBAN TO APPROV	ED TAXI RANK IN MKUZE DIRECT AND RETURN.
			ROAD TURN INTO ARGYLE ROAD AND JOIN M4 PROCEED TO N2 AT BALLITO, INTO AND ALONG NUE TO MKUZE TAXI RANK AND RETURN.
	RETURN		
	RIGHT INTO ARC		MAIN ROAD, INTO AND ALONG N2, JOIN M4 AT BALLITO, PROCEED ALONG M4 TO DURBAN, D, RIGHT INTO LEOPOLD STREET, RIGHT INTO WARWICK AVENUE, RIGHT INTO ALICE STREET, FAXI RANK.
12.13		0049743 - DURBAN TO MELMOTH ED TAXI RANKS IN DURBAN TO APPRC	VED TAXI RANK IN MELMOTH DIRECT AND RETURN.
			RNE, INTO FIRST AVENUE / STAMFORDHILL ROAD INTO ARGYLE ROAD JOIN M4 PROCEED TO N2 LONG R66 TO MELMOTH, INTO AND VICTORIA STREET TO MELMOTH TAXI RANK AND RETURN.
	RETURN		
	DURBAN, RIGHT		INTO AND ALONG R66, INTO AND ALONG N2, JOIN M4 AT BALLITO; PROCEED ALONG M4 TO ENI ROAD, RIGHT INTO LEOPOLD STREET, RIGHT IN TO WARWICK AVENUE, RIGHT INTO ALICE OAD TO CRABBE STREET TAXI RANK.
12.14	21004R22071P1	0049740 - DURBAN TO GINGINDLOVU	
	FROM APPROVE	ED TAXI RANK IN DURBAN TO APPROV	ED TAXI RANK IN GINGINDLOVU DIRECT AND RETURN
	ROAD JOIN M4 F	PROCEED TO N2 AT BALLITO, PROCEE	RANK, INTO OSBORNE STREET, INTO FIRST AVENUE / STAMFORDHILL ROAD INTO ARGYLE D ALONG THE N2 TO R258, INTO AND ALONG R258, INTO AND ALONG ROAD R102 TO MAIN EET TO GINGINDLOVU TAXI RANK AND RETURN.
	BALLITO, PROC	EED ALONG M4 TO DURBAN, RIGHT IN	K INTO MAIN STREET, INTO AND ALONG R102, INTO AND ALONG R258, INTO N2, JOIN M4 AT TO ARGYLE ROAD, LEFT INTO UMGENI ROAD, RIGHT INTO LEOPOLD STREET, RIGHT INTO INTO ALBERT STREET, INTO UMGENI ROAD TO CRABBE STREET TAXI RANK.

Image: content into and a content into a provided the into a provided the into a content into a conte	
Transport         REGION: ALL           12.15         21004R22074410049747 - DURBAN TO MTUBATUBA FROM APPROVED TAXI RANK IN DURBAN TO APPROVED TAXI RANK IN MTUBATUBA DIRECT AND RETURN FORWARD TRIP.         REGION: ALL           ROUTE: FROM CRABBE STREET TAXI RANK, LEFT INTO OSBORNE STREET INTO FIRST AVENUE / STAMFORDHILL ROAD INTO ANG PROCEED TO N2 AT BALLITO, INTO AND ALONG N2 TO BHOBOZA ROAD (MTUBATUBA) INTO AND ALONG BHOBOZA ROAD, INTO AND RIVERVIEW ROAD, INTO AND ALONG JOHN ROSS ROAD, INTO AND ALONG NYATHI ROAD TO MTUBATUBA TAXI RANK AND RETURN RETURN TRIP.           ROUTE: FROM MTUBATUBA TAXI RANK, INTO AND ALONG NYATHI ROAD, INTO AND ALONG JOHN ROSS ROAD, INTO AND ALONG RETURN RETURN TRIP.           ROUTE: FROM MTUBATUBA TAXI RANK, INTO AND ALONG NYATHI ROAD, INTO AND ALONG JOHN ROSS ROAD, INTO AND ALONG RETURN INTO AND ALONG BHOBOZA ROAD, INTO AND ALONG NYATHI ROAD, INTO AND ALONG M4 TO JURBAN, RIGHT INTO AND ALONG RIGHT INTO AND ALONG ROAD, INTO AND ALONG ROAD ALONG ROAD ROAD (ROAD BODY TAXI RANK IN DURBAN TO APPROVED TAXI RANK IN NONGOMA.           FORWARD TRIP.         ROUTE: FROM CRABBE STREET TAXI RANK LEFT INTO OSBORNE STREET, INTO FIRST AVENUE / STAMFORDHILL ROAD INTO ANG ALONG R34, NONGOMA BY PASSING ULUNDI TO NONGOMA TAXI RANK AND RETURN.           RETURN TRIP.         ROUTE: FROM NONGOMA TAXI RANK, TURN INTO R66 BY PASSING ULUNDI, INTO AND ALONG R34, INTO AND ALONG R66 BY PASSING AND ALONG N2, JOIN M4 AT BALLITO, PROCEED ALONG M4 TO DURBAN, RIGHT INTO AND ALONG R34, INTO AND ALONG R66 BY PASSING AND ALONG N2, JOIN M4 AT BALLITO, PROCEED ALONG M4 TO DURBAN, RIGHT INTO AND ALONG R34, INTO AND ALONG R66 BY PASSING AND ALONG NA APPROVICK AVENUE, RIGHT INT	
<ul> <li>12.15 21004R22074410049747 - DURBAN TO MTUBATUBA FROM APPROVED TAXI RANK IN DURBAN TO APPROVED TAXI RANK IN MTUBATUBA DIRECT AND RETURN FORWARD TRIP.</li> <li>ROUTE: FROM CRABBE STREET TAXI RANK, LEFT INTO OSBORNE STREET INTO FIRST AVENUE / STAMFORDHILL ROAD INTO ANG PROCEED TO N2 AT BALLITO, INTO AND ALONG N2 TO BHOBOZA ROAD (MTUBATUBA) INTO AND ALONG BHOBOZA ROAD, INTO AND RIVERVIEW ROAD, INTO AND ALONG JOHN ROSS ROAD, INTO AND ALONG NYATHI ROAD TO MTUBATUBA) INTO AND ALONG BHOBOZA ROAD, INTO AND RIVERVIEW ROAD, INTO AND ALONG JOHN ROSS ROAD, INTO AND ALONG NYATHI ROAD, INTO AND ALONG BHOBOZA ROAD, INTO AND ALONG RY ROUTE: FROM MTUBATUBA TAXI RANK, INTO AND ALONG NYATHI ROAD, INTO AND ALONG JOHN ROSS ROAD, INTO AND ALONG RI INTO AND ALONG BHOBOZA ROAD, INTO AND ALONG NZ, JOIN M4 AT BALLITO, PROCEED ALONG M4 TO DURBAN, RIGHT INTO AND ALONG BHOBOZA ROAD, INTO AND ALONG NZ, JOIN M4 AT BALLITO, PROCEED ALONG M4 TO DURBAN, RIGHT INTO AND ALONG BHOBOZA ROAD, INTO AND ALONG NZ, JOIN M4 AT BALLITO, PROCEED ALONG M4 TO DURBAN, RIGHT INTO AND ALONG BHOBOZA ROAD, INTO AND ALONG NZ, JOIN M4 AT BALLITO, PROCEED ALONG M4 TO DURBAN, RIGHT INTO AND ALONG BHOBOZA ROAD, INTO AND ALONG NZ, JOIN M4 AT BALLITO, PROCEED ALONG M4 TO DURBAN, RIGHT INTO AND ALONG BHOBOZA ROAD, INTO AND ALONG NZ, JOIN M4 AT BALLITO, PROCEED ALONG M4 TO DURBAN, RIGHT INTO AND ALONG ROAD T CRABBE STREET TAXI RANK LEFT INTO OSBORNE STREET, INTO FIRST AVENUE / STAMFORDHILL ROAD INTO ANG MA PROCEED TO N2 AT BALLITO, INTO AND ALONG N2 TO R66, INTO AND ALONG R66 BY PASSING ESHOWE, INTO AND ALONG R34, NONGOMA BY PASSING ULUNDI TO NONGOMA TAXI RANK AND RETURN.</li> <li>RETURN TRIP.</li> <li>ROUTE: FROM NONGOMA TAXI RANK, TURN INTO R66 BY PASSING ULUNDI, INTO AND ALONG R34, INTO AND ALONG R66 BY PASSING ULUNDI, AT DA ALONG R66 BY PASSING ESHOWE, INTO AND ALONG R66 BY PASSING AND ALONG N2, JOIN M4 AT BALLITO, PROCEED ALONG M4 TO DURBAN, RIGHT INTO ARGYLE ROAD, LEFT INTO UMGENI ROAD, TO CRABBE STREET.</li> <li>12.17 21004R2207BP100497</li></ul>	
FROM APPROVED TAXI RANK IN DURBAN TO APPROVED TAXI RANK IN MTUBATUBA DIRECT AND RETURN FORWARD TRIP. ROUTE: FROM CRABBE STREET TAXI RANK, LEFT INTO OSBORNE STREET INTO FIRST AVENUE / STAMFORDHILL ROAD INTO ANG ARGY PROCEED TO IX AT BALLITO, INTO AND ALONG N2 TO BHOBOZA ROAD (MTUBATUBA) INTO AND ALONG BHOBOZA ROAD, INTO AND RIVERVIEW ROAD, INTO AND ALONG JOHN ROSS ROAD, INTO AND ALONG NYATHI ROAD TO MTUBATUBA TAXI RANK AND RETURN. RETURN TRIP. ROUTE: FROM MTUBATUBA TAXI RANK, INTO AND ALONG NYATHI ROAD, INTO AND ALONG JOHN ROSS ROAD, INTO AND ALONG RI INTO AND ALONG BHOBOZA ROAD, INTO AND ALONG N2, JOIN M4 AT BALLITO, PROCEED ALONG M4 TO DURBAN, RIGHT INTO ANG INTO UMGENI ROAD, RIGHT INTO LEOPOLD STREET, RIGHT INTO WARWICK AVENUE, RIGHT INTO ALICE STREET, LEFT INTO ALBEF UMGENI ROAD TO CRABBE STREET TAXI RANK 12.16 21004R22076i10049752 - DURBAN TO NONGOMA FROM APPROVED TAXI RANK IN DURBAN TO APPROVED TAXI RANK IN NONGOMA . FORWARD TRIP. ROUTE: FROM CRABBE STREET TAXI RANK LEFT INTO OSBORNE STREET, INTO FIRST AVENUE / STAMFORDHILL ROAD INTO ARGY M4 PROCEED TO N2 AT BALLITO, INTO AND ALONG N2 TO R66, INTO AND ALONG R66 BY PASSING ESHOWE, INTO AND ALONG R34, NONGOMA BY PASSING ULUNDI TO NONGOMA TAXI RANK AND RETURN. RETURN TRIP. ROUTE: FROM NONGOMA TAXI RANK, TURN INTO R66 BY PASSING ULUNDI, INTO AND ALONG R34, INTO AND ALONG R66 BY PASSING NONGOMA TAXI RANK, TURN INTO R66 BY PASSING ULUNDI, INTO AND ALONG R34, INTO AND ALONG R66 BY PASSING NONGOMA TAXI RANK, TURN INTO R66 BY PASSING ULUNDI, INTO AND ALONG R34, INTO AND ALONG R66 BY PASSING STREET, RIGHT INTO WARWICK AVENUE, RIGHT INTO ALICE STREET, LEFT INTO ALBERT STREET, UMGENI ROAD, IC CRABBE STR STREET, RIGHT INTO WARWICK AVENUE, RIGHT INTO ALICE STREET, LEFT INTO ALBERT STREET, UMGENI ROAD, TO CRABBE STR STREET, RIGHT INTO WARWICK AVENUE, RIGHT INTO ALICE STREET, LEFT INTO ALBERT STREET, UMGENI ROAD, IC CRABBE STR STREET, RIGHT INTO WARWICK AVENUE, RIGHT INTO ALICE STREET, LEFT INTO ALBERT STREET, UMGENI ROAD, IC CRABBE STR STREET, RIGHT INTO WARWICK AVENUE,	1
PROCEED TO N2 AT BALLITO, INTO AND ALONG N2 TO BHOBOZA ROAD (MTUBATUBA) INTO AND ALONG BHOBOZA ROAD, INTO AND RIVERVIEW ROAD, INTO AND ALONG JOHN ROSS ROAD, INTO AND ALONG NYATHI ROAD TO MTUBATUBA TAXI RANK AND RETURN RETURN TRIP. ROUTE: FROM MTUBATUBA TAXI RANK, INTO AND ALONG NYATHI ROAD, INTO AND ALONG JOHN ROSS ROAD, INTO AND ALONG RI INTO AND ALONG BHOBOZA ROAD, INTO AND ALONG N2, JOIN M4 AT BALLITO, PROCEED ALONG M4 TO DURBAN, RIGHT INTO ARG INTO UMGENI ROAD, RIGHT INTO LEOPOLD STREET, RIGHT INTO WARWICK AVENUE, RIGHT INTO ALICE STREET, LEFT INTO ALBEF UMGENI ROAD TO CRABBE STREET TAXI RANK 12.16 21004R22076110049752 - DURBAN TO NONGOMA FROM APPROVED TAXI RANK IN DURBAN TO APPROVED TAXI RANK IN NONGOMA . FORWARD TRIP. ROUTE: FROM CRABBE STREET TAXI RANK LEFT INTO OSBORNE STREET, INTO FIRST AVENUE / STAMFORDHILL ROAD INTO ARGY M4 PROCEED TO N2 AT BALLITO, INTO AND ALONG N2 TO R66, INTO AND ALONG R66 BY PASSING ESHOWE, INTO AND ALONG R34, NONGOMA BY PASSING ULUNDI TO NONGOMA TAXI RANK AND RETURN. RETURN TRIP. ROUTE: FROM NONGOMA TAXI RANK, TURN INTO R66 BY PASSING ULUNDI, INTO AND ALONG R34, INTO AND ALONG R66 BY PASSI AND ALONG R2, JOIN M4 AT BALLITO, PROCEED ALONG M4 TO DURBAN, RIGHT INTO ARD R34, INTO AND ALONG R66 BY PASSING AND ALONG R2, JOIN M4 AT BALLITO, PROCEED ALONG M4 TO DURBAN, RIGHT INTO ARGY LEROAD, LEFT INTO UMGENI ROAD, TO CRABBE STREET, RIGHT INTO WARWICK AVENUE, RIGHT INTO ALICE STREET, LEFT INTO ALBERT STREET, UMGENI ROAD, TO CRABBE STREET 12.17 21004R2207BP10049733 - DURBAN TO DUNDEE FROM CRABBE STREET TAXI RANK, INTO OSBORNE STREET, INTO FIRST AVENUE JOIN EPSOME ROAD, UMGENI ROAD INTO LOOPO	
ROUTE: FROM MTUBATUBA TAXI RANK, INTO AND ALONG NYATHI ROAD, INTO AND ALONG JOHN ROSS ROAD, INTO AND ALONG RI INTO AND ALONG BHOBOZA ROAD, INTO AND ALONG N2, JOIN M4 AT BALLITO, PROCEED ALONG M4 TO DURBAN, RIGHT INTO ARG' INTO UMGENI ROAD, RIGHT INTO LEOPOLD STREET, RIGHT INTO WARWICK AVENUE, RIGHT INTO ALICE STREET, LEFT INTO ALBEF UMGENI ROAD TO CRABBE STREET TAXI RANK 12.16 21004R22076110049752 - DURBAN TO NONGOMA FROM APPROVED TAXI RANK IN DURBAN TO APPROVED TAXI RANK IN NONGOMA . FORWARD TRIP. ROUTE: FROM CRABBE STREET TAXI RANK LEFT INTO OSBORNE STREET, INTO FIRST AVENUE / STAMFORDHILL ROAD INTO ARGY M4 PROCEED TO N2 AT BALLITO, INTO AND ALONG N2 TO R66, INTO AND ALONG R66 BY PASSING ESHOWE, INTO AND ALONG R34, NONGOMA BY PASSING ULUNDI TO NONGOMA TAXI RANK AND RETURN. RETURN TRIP. ROUTE: FROM NONGOMA TAXI RANK, TURN INTO R66 BY PASSING ULUNDI, INTO AND ALONG R34, INTO AND ALONG R66 BY PASSING NA ALONG NA TAXI RANK, TURN INTO R66 BY PASSING ULUNDI, INTO AND ALONG R34, INTO AND ALONG R66 BY PASSING STREET, RIGHT INTO WARWICK AVENUE, RIGHT INTO ALICE STREET, LEFT INTO ABERT STREET, UMGENI ROAD, ICC STREET, RIGHT INTO WARWICK AVENUE, RIGHT INTO ALICE STREET, LEFT INTO ALBERT STREET, UMGENI ROAD, ICC STREET, RIGHT INTO WARWICK AVENUE, RIGHT INTO ALICE STREET, LEFT INTO ALBERT STREET, UMGENI ROAD, ICC ROM CRABBE STREET TAXI RANK, INTO OSBORNE STREET, INTO FIRST AVENUE JOIN EPSOME ROAD, UMGENI ROAD INTO CRABBE STR <b>12.17</b> 21004R2207BP10049733 - DURBAN TO DUNDEE	D ALONG
INTO AND ALONG BHOBOZA ROAD, INTO AND ALONG N2, JOIN M4 AT BALLITO, PROCEED ALONG M4 TO DURBAN, RIGHT INTO ARG INTO UMGENI ROAD, RIGHT INTO LEOPOLD STREET, RIGHT INTO WARWICK AVENUE, RIGHT INTO ALICE STREET, LEFT INTO ALBEF UMGENI ROAD TO CRABBE STREET TAXI RANK 12.16 21004R22076110049752 - DURBAN TO NONGOMA FROM APPROVED TAXI RANK IN DURBAN TO APPROVED TAXI RANK IN NONGOMA . FORWARD TRIP. ROUTE: FROM CRABBE STREET TAXI RANK LEFT INTO OSBORNE STREET, INTO FIRST AVENUE / STAMFORDHILL ROAD INTO ARGY M4 PROCEED TO N2 AT BALLITO, INTO AND ALONG N2 TO R66, INTO AND ALONG R66 BY PASSING ESHOWE, INTO AND ALONG R34, NONGOMA BY PASSING ULUNDI TO NONGOMA TAXI RANK AND RETURN. RETURN TRIP. ROUTE: FROM NONGOMA TAXI RANK, TURN INTO R66 BY PASSING ULUNDI, INTO AND ALONG R34, INTO AND ALONG R66 BY PASSING AND ALONG R3, JOIN M4 AT BALLITO, PROCEED ALONG M4 TO DURBAN, RIGHT INTO ARGYLE ROAD, LEFT INTO UMGENI ROAD, RIGA STREET, RIGHT INTO WARWICK AVENUE, RIGHT INTO ALICE STREET, INTO ALBERT STREET, UMGENI ROAD, TO CRABBE STR 12.17 21004R2207BP10049733 - DURBAN TO DUNDEE FROM CRABBE STREET TAXI RANK, INTO OSBORNE STREET, INTO FIRST AVENUE JOIN EPSOME ROAD, UMGENI ROAD INTO LEOPO	
FROM APPROVED TAXI RANK IN DURBAN TO APPROVED TAXI RANK IN NONGOMA . FORWARD TRIP. ROUTE: FROM CRABBE STREET TAXI RANK LEFT INTO OSBORNE STREET, INTO FIRST AVENUE / STAMFORDHILL ROAD INTO ARGY M4 PROCEED TO N2 AT BALLITO, INTO AND ALONG N2 TO R66, INTO AND ALONG R66 BY PASSING ESHOWE, INTO AND ALONG R34, NONGOMA BY PASSING ULUNDI TO NONGOMA TAXI RANK AND RETURN. RETURN TRIP. ROUTE: FROM NONGOMA TAXI RANK, TURN INTO R66 BY PASSING ULUNDI, INTO AND ALONG R34, INTO AND ALONG R66 BY PASSING AND ALONG N2, JOIN M4 AT BALLITO, PROCEED ALONG M4 TO DURBAN, RIGHT INTO ARGYLE ROAD, LEFT INTO UMGENI ROAD, R10 STREET, RIGHT INTO WARWICK AVENUE, RIGHT INTO ALICE STREET, LEFT INTO ALBERT STREET, UMGENI ROAD, TO CRABBE STR <b>12.17</b> 21004R2207BP10049733 - DURBAN TO DUNDEE FROM CRABBE STREET TAXI RANK, INTO OSBORNE STREET, INTO FIRST AVENUE JOIN EPSOME ROAD, UMGENI ROAD INTO LEOPO	YLE ROAD, LEFT
ROUTE: FROM CRABBE STREET TAXI RANK LEFT INTO OSBORNE STREET, INTO FIRST AVENUE / STAMFORDHILL ROAD INTO ARGY M4 PROCEED TO N2 AT BALLITO, INTO AND ALONG N2 TO R66, INTO AND ALONG R66 BY PASSING ESHOWE, INTO AND ALONG R34, NONGOMA BY PASSING ULUNDI TO NONGOMA TAXI RANK AND RETURN. RETURN TRIP. ROUTE: FROM NONGOMA TAXI RANK, TURN INTO R66 BY PASSING ULUNDI, INTO AND ALONG R34, INTO AND ALONG R66 BY PASSII AND ALONG N2, JOIN M4 AT BALLITO, PROCEED ALONG M4 TO DURBAN, RIGHT INTO ARGYLE ROAD, LEFT INTO UMGENI ROAD, RIG STREET, RIGHT INTO WARWICK AVENUE, RIGHT INTO ALICE STREET, LEFT INTO ALBERT STREET, UMGENI ROAD, TO CRABBE STR <b>12.17</b> 21004R2207BP10049733 - DURBAN TO DUNDEE FROM CRABBE STREET TAXI RANK, INTO OSBORNE STREET, INTO FIRST AVENUE JOIN EPSOME ROAD, UMGENI ROAD INTO LEOPO	
M4 PROCEED TO N2 AT BALLITO, INTO AND ALONG N2 TO R66, INTO AND ÁLONG R66 BY PASSING ESHOWE, INTO AND ALONG R34, NONGOMA BY PASSING ULUNDI TO NONGOMA TAXI RANK AND RETURN.         RETURN TRIP.         ROUTE: FROM NONGOMA TAXI RANK, TURN INTO R66 BY PASSING ULUNDI, INTO AND ALONG R34, INTO AND ALONG R66 BY PASSING NO ALONG R34, INTO AND ALONG R66 BY PASSING ULUNDI, INTO AND ALONG R34, INTO AND ALONG R66 BY PASSING STREET, RIGHT INTO WARWICK AVENUE, RIGHT INTO ALICE STREET, LEFT INTO ARGYLE ROAD, LEFT INTO UMGENI ROAD, RIGHT INTO ALICE STREET, UMGENI ROAD, INTO CRABBE STR         12.17       21004R2207BP10049733 - DURBAN TO DUNDEE         FROM CRABBE STREET TAXI RANK, INTO OSBORNE STREET, INTO FIRST AVENUE JOIN EPSOME ROAD, UMGENI ROAD INTO LEOPOR	
ROUTE: FROM NONGOMA TAXI RANK, TURN INTO R66 BY PASSING ULUNDI, INTO AND ALONG R34, INTO AND ALONG R66 BY PASSIN AND ALONG N2, JOIN M4 AT BALLITO, PROCEED ALONG M4 TO DURBAN, RIGHT INTO ARGYLE ROAD, LEFT INTO UMGENI ROAD, RIO STREET, RIGHT INTO WARWICK AVENUE, RIGHT INTO ALICE STREET, LEFT INTO ALBERT STREET, UMGENI ROAD, TO CRABBE STR 12.17 21004R2207BP10049733 - DURBAN TO DUNDEE FROM CRABBE STREET TAXI RANK, INTO OSBORNE STREET, INTO FIRST AVENUE JOIN EPSOME ROAD, UMGENI ROAD INTO LEOPO	
AND ALONG N2, JOIN M4 AT BALLITO, PROCEED ALONG M4 TO DURBAN, RIGHT INTO ARGYLE ROAD, LEFT INTO UMGENI ROAD, RIG STREET, RIGHT INTO WARWICK AVENUE, RIGHT INTO ALICE STREET, LEFT INTO ALBERT STREET, UMGENI ROAD, TO CRABBE STR 12.17 21004R2207BP10049733 - DURBAN TO DUNDEE FROM CRABBE STREET TAXI RANK, INTO OSBORNE STREET, INTO FIRST AVENUE JOIN EPSOME ROAD, UMGENI ROAD INTO LEOPO	
FROM CRABBE STREET TAXI RANK, INTO OSBORNE STREET, INTO FIRST AVENUE JOIN EPSOME ROAD, UMGENI ROAD INTO LEOPO	GHT INTO LEOPOLD
N3 AND PROCEED ALONG N3 TO R103 AT COLENSO, ALONG R103, JOIN N11 PROCEED TO R692 TO DUNDEE INTO AND ALONG R68, AND TURN TO VICTORIA STREET TAXI RANK IN DUNDEE AND RETURN.	
FROM VICTORIA STREET TAXI RANK INTO AND ALONG R68, INTO AND ALONG R692, INTO AND ALONG N11, INTO AND ALONG R103, COLENSO, INTO AND ALONG N3 TO DURBAN, OLD DUTCH ROAD, ALICE STREET, LEFT INTO ALBERT STREET, UMGENI ROAD TO CR TAXI RANK.	
12.18 21004R2207FP10049745 - DURBAN TO BABANANGO FROM APPROVED TAXI RANK IN DURBAN TO APPROVED TAXI RANK IN BABANANGO DIRECT AND RETURN.	
FROM CARTWRIGHT FLATS TAXI RANK INTO UMGENI ROAD TURN INTO ARGYLE ROAD AND JOIN M4 PROCEED TO N2 AT BALLITO, I THE N2 TO R66, INTO AND ALONG R66, LEFT INTO AND ALONG R68 TO TAXI RANK AT BABANANGO AND RETURN.	INTO AND ALONG
RETURN TRIP	
FROM BABANANGO TAXI RANK INTO AND ALONG R68, INTO AND ALONG R66, INTO N2, JOIN M4 AT BALLITO; PROCEED ALONG M4 T INTO ARGYLE ROAD, LEFT INTO UMGENI ROAD, RIGHT INTO LEOPOLD STREET, RIGHT INTO WARWICK AVENUE, RIGHT INTO ALICE INTO ALBERT STREET, TO CARTWRIGHT FLATS TAXI RANK.	
12.19 21004R2207J510049756 - DURBAN TO VRYHEID FROM APPROVED TAXI RANK IN DURBAN TO APPROVED TAXI RANK IN VRYHEID DIRECT AND RETURN FORWARD TRIP.	
ROUTE: FROM CRABBE STREET TAXI RANK LEFT INTO OSBORNE STREET, INTO FIRST AVENUE, STAMFORDHILL ROAD JOIN M4 PRI BALLITO INTO AND ALONG N2, TO R66 VIA GINGINDLOVU INTO AND ALONG R34 VIA MELMOTH AND CONTINUE TO VRYHEID EAST O STRETCH STREET AND TURN AT BOCRET STREET TO VRYHEID TAXI RANK AND RETURN.	
RETURN TRIP.	
ROUTE: FROM VRYHEID TAXI RANK INTO BOCRET STREET, INTO STRETCH STREET, INTO R34 WEST, INTO AND ALONG R34 VIA MEI ALONG R66 VIA GINGINDLOVU, INTO AND ALONG N2, JOIN M4 AT BALLITO, PROCEED ALONG M4 TO DURBAN, RIGHT INTO ARGYLE UMGENI ROAD, RIGHT INTO LEOPOLD STREET, RIGHT INTO WARWICK AVENUE, RIGHT INTO ALICE STREET, LEFT INTO ALBERT STI ROAD TO CRABBE STREET TAXI RANK.	ROAD, LEFT INTO
NB: RETURN JOURNEY THE RETURN TRIP IS THE FORWARD TRIP IN REVERSE SAVE AND EXCEPT WHERE ONE WAY STREETS IN CITY AREAS DO NOT ALL WHEREUPON THE ROUTE SHALL BE AS CLOSE AS POSSIBLE TO THAT OF THE FORWARD TRIP AND AS PRESCRIBED BY THE RELE' AUTHORITY.	
12.20 21004R2207TM10049736 - DURBAN TO HLUHLUWE	
FROM CRABBE STREET TAXI RANK, INTO OSBORNE STREET, INTO FIRST AVENUE / STAMFORDHILL ROAD INTO ARGYLE ROAD JOIN N2 AT BALLITO, INTO AND ALONG N2 TO R22 AT HLUHLUWE INTO MAIN ROAD HLULUWE, INTO HLULUWE TAXI RANK AND RETURN.	N M4 PROCEED TO
RETURN FROM HLULUWE TAXI RANK, INTO MAIN ROAD, INTO AND ALONG R22, INTO AND ALONG N2, JOIN M4 AT BALLITO; PROCEED ALONG RIGHT INTO ARGYLE ROAD, LEFT INTO UMGENI ROAD, RIGHT INTO LEOPOLD STREET, RIGHT INTO WARWICK AVENUE, RIGHT INTO LEFT INTO ALBERT STREET, INTO UMGENI ROAD TO CRABBE STREET TAXI RANK	
12.21 21004R2207W310049734 - DURBAN TO RICHARDS BAY	
FROM CRABBE STREET TAXI RANK, INTO OSBORNE STREET, INTO FIRST AVENUE / STAMFORDHILL ROAD INTO ARGYLE ROAD JOIN N2 AT BALLITO, INTO AND ALONG N2 TO R34, INTO AND ALONG R34 (JOHN ROSS HIGHWAY), INTO AND ALONG BULLION ROAD, INTO ROAD TO RICHARDSBAY TAXI RANK AND RETURN.	
FROM RICHARDSBAY TAXI RANK, INTO KRUGER RAND ROAD, INTO AND ALONG BULLION ROAD, ALONG R34 (JOHN ROSS HIGHWAY ALONG N2, JOIN M4 AT BALLITO, PROCEED ALONG M4 TO DURBAN, RIGHT INTO ARGYLE ROAD, LEFT INTO UMGENI ROAD, RIGHT I STREET, RIGHT INTO WARWICK AVENUE, RIGHT INTO ALICE STREET, LEFT INTO ALBERT STREET, INTO UMGENI ROAD INTO CRAB RANK.	

		transport		GAZETTE
2		Department:		
		Transport		
	Source Source	Province of KwaZulu-Natal		REGION: ALL
12.22		0049741 - DURBAN TO EMPANGENI ED TAXI RANK IN DURBAN TO APPROVED TAX	KI RANKS IN EMPANGENI DIRECT AND RETU	JRN.
	N2 AT BALLITO,	STREET TAXI RANK, INTO OSBORNE STREET INTO AND ALONG N2 TO R66, INTO AND ALO OSS HIGHWAY TO EMPANGENI "A" TAXI RANK	NG R66 BY PASSING GINGINDLOVU, INTO A	AD INTO ARGYLE ROAD JOIN M4 PROCEED TO LONG R102 TO EMPANGENI, LEFT INTO AND
	RETURN			
	AND ALONG N2	ENI "A" TAXI RANK INTO AND ALONG JOHN R , JOIN MA AT BALLITO, PROCEED ALONG MA T INTO WARWICK AVENUE, RIGHT INTO ALICE	O DURBAN, RIGHT INTO ARGYLE ROAD, LE	D ALONG R66 BY PASSING GINGINDLOVU, INTO FT INTO UMGENI ROAD, RIGHT INTO LEOPOLD D UMGENI ROAD TO CRABBE STREET TAXI
	N2 AT BALLITO,	STREET TAXI RANK, INTO OSBORNE STREET INTO AND ALONG N2 TO R66, INTO AND ALO SENI RAIL), TO "B" RANK EMPANGENI RAIL AN	NG R66 BY PASSING GINGINDLOVU INTO AN	AD INTO ARGYLE ROAD JOIN M4 PROCEED TO ND ALONG R102, INTO AND ALONG TANNER
	RETURN			
	N2, JOIN M4 AT INTO WARWICK	BALLITO, PROCEED ALONG M4 TO DURBAN, AVENUE, RIGHT INTO ALICE STREET, LEFT I	RIGHT INTO ARGYLE ROAD, INTO UMGENI I	ALONG R66 BY PASSING GINGINDLOVU, INTO ROAD, RIGHT INTO LEOPOLD STREET, RIGHT TO CRABBE STREET TAXI RANK.
12.23		10049760 - DURBAN TO WELKOM.		
	HARRISMITH, IN	CARTWRIGHT FLATS TAXI RANK INTO AND AL ITO AND ALONG N5 VIA BETHLEHEM, SENEK/ WER ROAD TO CONSTANTIA / MOTHUSI ROA	AL, INTO AND ALONG R70 VIA VENTERSBER	
	RETURN TRIP.			
	AND ALONG R7		IA SENEKAL AND BETHLEHEM, INTO HARRI	AD, INTO AND ALONG R73 VIA VIRGINIA, INTO SMITH, INTO AND ALONG N3 TO DURBAN, INTO
	ALTERNATIVEL	Y: VIA PINETOWN ON RETURN TRIPS TO DUR	BAN (DROP PASSENGERS ONLY).	
		ITO N3 INTO AND ALONG M13 TO PINETOW LEY INTO AND ALONG N3 TO DURBAN INTO O		INTO CROMPTON STREET TO M13, JOIN N3 AT WRIGHT FLATS TAXI RANK.
	NO PASSENGER NB: RETURN JO	RS TO BE PICKED UP IN PINETOWN. DURNEY		
		RIP IS THE FORWARD TRIP IN REVERSE SAVE DUTE SHALL BE AS CLOSE AS POSSIBLE TO T		IN CITY AREAS DO NOT ALLOW THIS WHER CRIBED BY THE RELEVANT LOCAL AUTHORITY.
12.24	21004R7203CE1 FROM APPROVI FORWARD TRIP	0049759 - DURBAN TO QWA QWA ED TAXI RANK IN DURBAN TO APPROVED TAX 2.	KI RANK IN QWAQWA DIRECT AND RETURN	
		CARTWRIGHT FLATS TAXI RANK INTO AND AL ROM HARRISMITH ALONG R712, INTO AND ALI		DPOLD STREET, INTO AND ALONG N3 TO ONG MAMPOI STREET TO QWAQWA TAXI RANK
	ALTERNATIVEL	YINTO AND ALONG N3 TO R74, INTO AND A T TO QWAQWA TAXI RANK AND RETURN.	LONG R74, TO R712, INTO AND ALONG R71	2, INTO AND ALONG R57 TO PHUTHADITJABA,
	RETURN TRIP.			
	ALONG N3 TO D	QWAQWA TAXI RANK INTO AND ALONG MAMP DURBAN, INTO OLD DUTCH ROAD, ALICE STRI	EET, LEFT INTO ALBERT STREET, INTO CAR	
		Y: VIA PINETOWN ON RETURN TRIPS TO DUR		
	M13, JOIN N3 AT CARTWRIGHT F	(A TAXI RANKTO N3 INTO AND ALONG M13 T F PARADISE VALLEY INTO AND ALONG N3 TO LATS TAXI RANK. RS TO BE PICKED UP IN PINETOWN.	U PINETOWN INTO AND ALONG OLD MAIN DURBAN INTO OLD DUTCH ROAD, ALICE S	TREET LEFT INTO ALBERT STREET TO
12.25		10049731 - DURBAN TO MAHLABATHINI STREET TAXI RANK, INTO OSBORNE STREET	, INTO FIRST AVENUE / STAMFORDHILL RO	AD INTO ARGYLE ROAD AND JOIN M4
	ALONG R66 TO	I2 AT BALLITO, INTO AND ALONG N2 TO R66, I ULUNDI, INTO PRINCESS MAGOGO STREET 1	O ULUNDI TAXI RANK AND RETURN.	
	ESHOWE, INTO	STREET, RIGHT INTO WARWICK AVENUE, RIG	ED ALONG M4 TO DURBAN, RIGHT INTO AF	RGYLE ROAD, LEFT INTO UMGENI ROAD, RIGHT
12.26	2206LS22071P1	0053699 - DURBAN TO GINGINDLOVU		
		ED TAXI RANK IN DURBAN TO APPROVED TA		
	PROCEED TO N	CRABBE STREET TAXI RANK, INTO OSBORNE 12 AT BALLITO, PROCEED ALONG THE N2 TO I CONTINUE ALONG MAIN STREET TO GINGINE	R258, INTO AND ALONG R258, INTO AND ALO	
	RETURN TRIP.			
	DURBAN, RIGHT	GINGINDLOVU TAXI RANK INTO MAIN STREET T INTO ARGYLE ROAD, LEFT INTO UMGENI RO NTO ALBERT STREET, INTO UMGENI ROAD T	AD, RIGHT INTO LEOPOLD STREET, RIGHT	AT BALLITO; PROCEED ALONG M4 TO INTO WARWICK AVENUE, RIGHT INTO ALICE

		transport		GAZETTE
		Department:		LGKZNG10-2023-JUN
		Transport		
	ADDIALON SALIS	Province of KwaZulu-Natal		REGION: ALL
12.27		0049748 - DURBAN TO ESHOWE ED TAXI RANK IN DURBAN TO APPROVEI	) TAXI RANK IN ESHOWE DIRECT AND RETURI	ν.
	PROCEED TO N		IE STREET INTO FIRST AVENUE / STAMFORDH R66, INTO AND ALONG R66, TO ESHOWE, INTO	
	RETURN			
	BALLITO, PROCI	EED ALONG M4 TO DURBAN, RIGHT INTO	AND ALONG JOHN ROSS HIGHWAY, INTO ANI DARGYLE ROAD, LEFT INTO UMGENI ROAD, R ITO ALBERT STREET, UMGENI ROAD TO CRAB	
12.28	KZPRERC27280	38 - DURBAN TO STANDERTON.		
	STREET), INTO I INTO LYELL STR MBEKI DRIVE, IN	N3, PASS MOOI RIVER OFF RAMP AND T REET, LYELL STREET BECOMES N11, PA		
	RETURN ROUTE	-		
	TAMBO STREET MENTIONED BE	, LEFT TO N11 OFF RAMP AND TURN LEI	TO MONANI MASIYELA STREET, LEFT TO VRY FT TO R103, PASS ROOSBOM AND COLENSO O D, INTO JOHANNES NKOSI (ALICE STREET), LE	OFF RAMP AND LEFT TO N3, PASS ALL PLACES
12.29	KZPRERC27282	83 - DURBAN TO WITBANK.		
	STREET), INTO I INTO LYELL STR	N3, PASS MOOI RIVER OFF RAMP AND T REET, LYELL STREET BECOMING N11, PA	JRN RIGHT TO R103, PASS COLENSO, PASS R SS LADYSMITH, PASS NEWCASTLE, PASS CH	IES INGUCE, RIGHT DAVID WEBSTER (LEOPOLD OOSBOM OFF RAMP AND TURN RIGHT TO N11, ARLESTOWN, PASS VOLKSRUST, PASS TO BEAUTY AVENUE, TO DUVAN TAXI RANK IN
	RETURN ROUTE	Ξ.		
	AND LEFT TO R	103, PASS ROOSBOM AND COLENSO OF	ŚTREET, LEFT TO R544, RIGHT TO M35, LEFT F RAMP AND LEFT TO N3, LEFT TO OLD DUTCI MNGENI ROAD, LEFT TO CRABBE STREET TAX	H ROAD, INTO JOHANNES NKOSI (ALICE
12.30	KZPRERC27285	77 - DURBAN TO VEREENIGING		
	STREET), INTO I	N3, PASS PIETERMARITZBURG, PASS MO	NUE, BECOMES EPSOM ROAD, WHICH BECOM DOI RIVER, PASS HARRISMITH, PASS WARDEN TO VEREENIGING TAXI RANK (RS022) AND RE	
	RETURN ROUTE			
		EFT TO OLD DUTCH ROAD, INTO JOHANI		ABOVE MENTIONED PLACES THAT ARE ON THE (ALBERT STREET), INTO UMGENI ROAD, LEFT TO

		<b>transport</b> Department: Transport Province of KwaZulu-Natal		GAZETTE LGKZNG10-2023-JUN REGION: ALL
1) 3)	Applicant: WL K ID NO. 86122153		2) 4)	Gazette Number: LGKZNG10-2023-JUN Applicant Address: SUITE 32 UMNGENI CENTRE 273 UMNGENI ROAD DURBAN
5)	Existing Licence ID NO. NOT APF	• Holder: NOT APPLICABLE LICABLE	6)	4001 Existing Licence Holder Address: NOT APPLICABLE
7) 9) 11)	Type of applicat Vehicle Type: M Region: DURBA		8) 10)	<b>Operating Licence Number:</b> NOTAVAILABLE 1 X 15 (SEATED) + 0 (STANDING)
12.1	21004R11008Z10	049758 - DURBAN TO JOHANNESBURG		RG TO PARK CITY TAXI RANK NO. 2 DIRECT AND RETURN.
	ROUTE: FROM C ALONG N3 BY P TROY STREET, F RETURN TRIP. ROUTE: FROM V	RABBE STREET / OSBORNE STREET TAXI RANK INTO ASSING PIETERMARTIZBURG, HARRISMITH TO M2 WE PLAIN STREET, WANDERERS STREET, TO WANDEREF VANDERERS STREET TAXI RANK INTO PLAIN STREET	) FIRST AVENL EST JOHANNES S STREET TA , TROY STREE	JE, EPSOME ROAD, UMGENI ROAD, LEOPOLD STREET, INTO AND SBURG, INTO AND ALONG HARROW ROAD, ANDERSON STREET,
12.2	LEFT INTO ALBE 21004R21004R00 FROM CARTWRI	RT STREET, UMGENI ROAD INTO CRABBE STREET / ( )049732 - DURBAN TO KRANSKOP GHT FLATS TAXI RANK, INTO UMGENI ROAD TURN IN	OSBORNE STR	EET TAXI RANK.
	FROM KRANSKO ALONG M4 TO D	OP TAXI RANK, INTO MAIN ROAD, INTO AND ALONG R7	4 BY PASSING ENI ROAD, RIG	ROAD KRANSKOP TO KRANSKOP TAXI RANK AND RETURN. 3 STANGER, INTO AND ALONG N2, JOIN M4 AT BALLITO, PROCEED HT INTO LEOPOLD STREET, RIGHT INTO WARWICK AVENUE, RIGHT JK
12.3         21004R21004R00049746 - DURBAN TO MANGUZA           FROM APPROVED TAXI RANKS IN DURBAN TO APPROVED TAXI RANKS IN MANGUZA DIRECT AND RETURN.				
	N2, INTO AND AI			OAD AND JOIN M4 PROCEED TO N2 AT BALLITO, INTO AND ALONG NG R22 TO KWANGWANASE, INTO MAIN ROAD KWANGWANASE
	BALLITO, PROCE		REET, LEFT IN	ND ALONG R38 PASSING JOZINI, INTO AND ALONG N2, JOIN M4 AT TO UMGENI ROAD, RIGHT INTO LEOPOLD STREET, RIGHT INTO RTWRIGHT FLATS TAXI RANK.
12.4		)049751 - DURBAN TO PONGOLA I RANKS IN DURBAN TO APPROVED TAXI RANKS IN P	ONGOLA DIRE	CT AND RETURN.
		GHT FLATS TAXI RANK, INTO UMGENI ROAD, INTO AF VING INTO PONGOLA TAXI RANK AND RETURN.	RGYLE ROAD J	OIN M4 PROCEED TO N2 AT BALLITO, INTO AND ALONG N2 TO
	RETURN			
	UMGENI ROAD,			ALONG M4 TO DURBAN, RIGHT INTO ARGYLE ROAD, LEFT INTO SHT INTO ALICE STREET LEFT INTO ALBERT STREET, INTO
12.5	21004R21004R00 FROM APPROVE FORWARD TRIP	0049757 - DURBAN TO FICKSBURG ED TAXI RANK IN DURBAN TO APPROVED TAXI RANK I	N FICKSBURG	DIRECT AND RETURN
	HARRISMITH IN	ARTWRIGHT FLATS TAXI RANK INTO AND ALONG UM O AND ALONG R712, INTO AND ALONG R711 VIA FOU DRN STREET TO TAXI RANK IN FICKSBURG AND RETU	JRIESBERG, IN	GHT INTO AND ALONG LEOPOLD STREET INTO AND ALONG N3 TO ITO AND ALONG R26 TO FICKSBURG, INTO MC CABE STREET, INTO
	RETURN TRIP.			
	FICKSBURG, INT			CABE STREET INTO AND ALONG R26, INTO AND ALONG R711 VIA 3AN, INTO OLD DUTCH ROAD, ALICE STREET, LEFT INTO ALBERT
	FROM FICKSBUI M13, JOIN N3 AT CARTWRIGHT FI		TOWN INTO A	ERS ONLY): ND ALONG OLD MAIN ROAD RIGHT INTO CROMPTON STREET TO JTCH ROAD, ALICE STREET LEFT INTO ALBERT STREET TO
12.6		0049761 - CHARTER SERVICE: INTS WITHIN THE PROVINCE OF KZN ONLY. NO PICKI	NG UP OR SET	ITING DOWN OF PASSENGERS EN ROUTE.
12.7	FROM CRABBE			NUE / STAMFORDHILL ROAD INTO ARGYLE ROAD JOIN M4 AND ALONG R618 TO TAXI RANK AT HLABISA AND RETURN.
	ROAD, LEFT INT			T BALLITO, PROCEED ALONG M4 TO DURBAN, RIGHT INTO ARGYLE WICK AVENUE, RIGHT INTO ALICE STREET, LEFT INTO ALBERT

		transport		GAZETTE
2		Department:	_	
		Transport		
	And And	Province of KwaZulu-Na	atal	REGION: ALL
12.8	21004R2100BF1	0049739 - DURBAN TO LADYSMITH	/ EMNAMBITHI	
			IE STREET INTO FIRST AVENUE, JOIN EPSOME RO/ 13 AT COLENSO JOIN N11 INTO LADYSMITH AND TU	
	OLD DUTCH RO	AD, ALICE STREET, LEFT INTO ALB	ET, INTO N11, INTO AND ALONG R103, JOIN N3 AT C ERT STREET, UMGENI ROAD TO CRABBE STREET	
12.9			ROVED TAXI RANK IN MANDINI DIRECT AND RETURI	N
	ALONG N2 UNTI		TO UMGENI ROAD TURN INTO ARGYLE ROAD AND . DARNALL TO R102, INTO AND ALONG R102 TO R25 NI TAXI RANK AND RETURN.	
	RETURN TRIP.			
	ALONG R245, IN	TO N2, JOIN M4 AT BALLITO, PROC	NG MAIN ROAD FROM AMATIKULU, INTO R258, INTO EED ALONG M4 TO DURBAN, RIGHT INTO ARGYLE E, RIGHT INTO ALICE STREET, LEFT INTO ALBERT S	ROAD, LEFT INTO UMGENI ROAD, RIGHT INTO
12.10	21004R2100F51	0049737 - DURBAN TO NEWCASTLE		
	ALONG N3 AND	PROCEED TO R103 AT COLENSO I	IE STREET, INTO FIRST AVENUE INTO EPSOME RO/ NTO AND ALONG R103, INTO AND ALONG N11 TO NI EWCASTLE TAXI RANK AND RETURN.	
			ER STREET, INTO KIRKLAND STREET, INTO ALLEN S TO DURBAN, INTO OLD DUTCH ROAD, ALICE STREE	
12.11			ROVED TAXI RANK IN STANGER DIRECT AND RE TU	RN
			TO UMGENI ROAD TURN INTO ARGYLE ROAD AND . O CHIEF ALBERT LUTHULI STREET INTO BALCOMBI	
	RETURN TRIP.			
	INTO R214 VIA U	JMHLALI , INTO AND ALONG M4 TO	K INTO BALCOMBE ROAD, INTO CHIEF ALBERT LUT DURBAN, INTO ARGYLE ROAD, LEFT INTO UMGENI ET LEFT INTO ALBERT STREET, INTO CARTWRIGHT	ROAD, RIGHT INTO LEOPOLD STREET, RIGHT
12.12		0049749 - DURBAN TO MKUZE ED TAXI RANK IN DURBAN TO APPF	ROVED TAXI RANK IN MKUZE DIRECT AND RETURN.	
			ENI ROAD TURN INTO ARGYLE ROAD AND JOIN M4 VENUE TO MKUZE TAXI RANK AND RETURN.	PROCEED TO N2 AT BALLITO, INTO AND ALONG
	RETURN			
	RIGHT INTO AR	AXI RANK INTO EAGLE AVENUE, IN GYLE ROAD, LEFT INTO UMGENI R ERT STREET TO CARTWRIGHT FLA	ITO MAIN ROAD, INTO AND ALONG N2, JOIN M4 AT E DAD, RIGHT INTO LEOPOLD STREET, RIGHT INTO W TS TAXI RANK.	BALLITO, PROCEED ALONG M4 TO DURBAN, VARWICK AVENUE, RIGHT INTO ALICE STREET,
12.13		0049743 - DURBAN TO MELMOTH ED TAXI RANKS IN DURBAN TO APF	PROVED TAXI RANK IN MELMOTH DIRECT AND RET	URN.
			BORNE, INTO FIRST AVENUE / STAMFORDHILL ROA ID ALONG R66 TO MELMOTH, INTO AND VICTORIA S	
	RETURN			
	DURBAN, RIGHT	INTO ARGYLE ROAD, LEFT INTO U	ET, INTO AND ALONG R66, INTO AND ALONG N2, JC JMGENI ROAD, RIGHT INTO LEOPOLD STREET, RIGI NI ROAD TO CRABBE STREET TAXI RANK.	
12.14		0049740 - DURBAN TO GINGINDLO\		
			ROVED TAXI RANK IN GINGINDLOVU DIRECT AND R	
	ROAD JOIN M4 I	PROCEED TO N2 AT BALLITO, PRO	AXI RANK, INTO OSBORNE STREET, INTO FIRST AV CEED ALONG THE N2 TO R258, INTO AND ALONG R STREET TO GINGINDLOVU TAXI RANK AND RETURN	258, INTO AND ALONG ROAD R102 TO MAIN
	BALLITO, PROC	EED ALONG M4 TO DURBAN, RIGH	RANK INTO MAIN STREET, INTO AND ALONG R102, I T INTO ARGYLE ROAD, LEFT INTO UMGENI ROAD, F EFT INTO ALBERT STREET, INTO UMGENI ROAD TO	RIGHT INTO LEOPOLD STREET, RIGHT INTO

		transport		GAZETTE
275		Department:		
1		Transport		LGKZNG10-2023-JUN
	ALTER ALTER	Province of KwaZulu-Natal		REGION: ALL
12.15			TAXI RANK IN MTUBATUBA DIRECT AND RETU	JRN
	PROCEED TO N	2 AT BALLITO, INTO AND ALONG N2 TO BH	SBORNE STREET INTO FIRST AVENUE / STAM IOBOZA ROAD (MTUBATUBA) INTO AND ALON NTO AND ALONG NYATHI ROAD TO MTUBATU	
	RETURN TRIP.			
	INTO AND ALON	IG BHOBOZA ROAD, INTO AND ALONG N2,		S ROAD, INTO AND ALONG RIVERVIEW ROAD, O DURBAN, RIGHT INTO ARGYLE ROAD, LEFT E STREET, LEFT INTO ALBERT STREET,
12.16	FROM APPROVE	049752 - DURBAN TO NONGOMA ED TAXI RANK IN DURBAN TO APPROVED 1	TAXI RANK IN NONGOMA .	
	FORWARD TRIP			
	M4 PROCEED TO		R66, INTO AND ALONG R66 BY PASSING ESH	IFORDHILL ROAD INTO ARGYLE ROAD AND JOIN IOWE, INTO AND ALONG R34, TURN TO R66 TO
	RETURN TRIP.			
	AND ALONG N2,	JOIN M4 AT BALLITO, PROCEED ALONG M		O AND ALONG R66 BY PASSING ESHOWE, INTO EFT INTO UMGENI ROAD, RIGHT INTO LEOPOLD GENI ROAD, TO CRABBE STREET TAXI RANK.
12.17	21004R2207BP10	0049733 - DURBAN TO DUNDEE		
	N3 AND PROCEE		NG R103, JOIN N11 PROCEED TO R692 TO DU	D, UMGENI ROAD INTO LEOPOLD STREET JOIN INDEE INTO AND ALONG R68, INTO DUNDEE
			8, INTO AND ALONG R692, INTO AND ALONG I ROAD, ALICE STREET, LEFT INTO ALBERT ST	
12.18		0049745 - DURBAN TO BABANANGO ED TAXI RANK IN DURBAN TO APPROVED 1	TAXI RANK IN BABANANGO DIRECT AND RETU	JRN.
			AD TURN INTO ARGYLE ROAD AND JOIN M4 P ONG R68 TO TAXI RANK AT BABANANGO ANE	ROCEED TO N2 AT BALLITO, INTO AND ALONG ) RETURN.
	RETURN TRIP			
	INTO ARGYLE R		TO LEOPOLD STREET, RIGHT INTO WARWICK	LITO; PROCEED ALONG M4 TO DURBAN, RIGHT AVENUE, RIGHT INTO ALICE STREET, LEFT
12.19			TAXI RANK IN VRYHEID DIRECT AND RETURN	
	BALLITO INTO A		INTO AND ALONG R34 VIA MELMOTH AND CO	FORDHILL ROAD JOIN M4 PROCEED TO N2 AT NTINUE TO VRYHEID EAST ON R34 JOIN
	RETURN TRIP.			
	ALONG R66 VIA UMGENI ROAD,	GINGINDLOVU, INTO AND ALONG N2, JOIN		NTO AND ALONG R34 VIA MELMOTH, INTO AND IRBAN, RIGHT INTO ARGYLE ROAD, LEFT INTO REET, LEFT INTO ALBERT STREET, UMGENI
		RIP IS THE FORWARD TRIP IN REVERSE SA	AVE AND EXCEPT WHERE ONE WAY STREETS BLE TO THAT OF THE FORWARD TRIP AND AS	
12.20	21004R2207TM1	0049736 - DURBAN TO HLUHLUWE		
	N2 AT BALLITO,		EET, INTO FIRST AVENUE / STAMFORDHILL RO VE INTO MAIN ROAD HLULUWE, INTO HLULUW	DAD INTO ARGYLE ROAD JOIN M4 PROCEED TO /E TAXI RANK AND RETURN.
	RIGHT INTO ARC		GHT INTO LEOPOLD STREET, RIGHT INTO WA	T BALLITO; PROCEED ALONG M4 TO DURBAN, RWICK AVENUE, RIGHT INTO ALICE STREET,
12.21	21004R2207W31	0049734 - DURBAN TO RICHARDS BAY		
	N2 AT BALLITO,			DAD INTO ARGYLE ROAD JOIN M4 PROCEED TO ALONG BULLION ROAD, INTO KRUGER RAND
	ALONG N2, JOIN	M4 AT BALLITO, PROCEED ALONG M4 TO	DAD, INTO AND ALONG BULLION ROAD, ALON DURBAN, RIGHT INTO ARGYLE ROAD, LEFT I CE STREET, LEFT INTO ALBERT STREET, INTO	NTO UMGENI ROAD, RIGHT INTO LEOPOLD

		transport	GAZETTE
2		Department:	
		Transport	REGION: ALL
	ANALKUNE ANAL	Province of KwaZulu-Natal	REGION. ALL
12.22		0049741 - DURBAN TO EMPANGENI ED TAXI RANK IN DURBAN TO APPROVED TA	XI RANKS IN EMPANGENI DIRECT AND RETURN.
	N2 AT BALLITO,	STREET TAXI RANK, INTO OSBORNE STREE INTO AND ALONG N2 TO R66, INTO AND ALO OSS HIGHWAY TO EMPANGENI "A" TAXI RAN	T, INTO FIRST AVENUE / STAMFORDHILL ROAD INTO ARGYLE ROAD JOIN M4 PROCEED TO NG R66 BY PASSING GINGINDLOVU, INTO ALONG R102 TO EMPANGENI, LEFT INTO AND K AND RETURN.
	RETURN		
	AND ALONG N2,	, JOIN M4 AT BALLITO, PROCEED ALONG M4	OSS HIGHWAY, RIGHT INTO R102, INTO AND ALONG R66 BY PASSING GINGINDLOVU, INTO TO DURBAN, RIGHT INTO ARGYLE ROAD, LEFT INTO UMGENI ROAD, RIGHT INTO LEOPOLD STREET, LEFT INTO ALBERT STREET, INTO UMGENI ROAD TO CRABBE STREET TAXI
	N2 AT BALLITO,		F, INTO FIRST AVENUE / STAMFORDHILL ROAD INTO ARGYLE ROAD JOIN M4 PROCEED TO NG R66 BY PASSING GINGINDLOVU INTO AND ALONG R102, INTO AND ALONG TANNER ID RETURN.
	RETURN		
	N2, JOIN M4 AT	BALLITO, PROCEED ALONG M4 TO DURBAN,	R ROAD, INTO AND ALONG R102, INTO AND ALONG R66 BY PASSING GINGINDLOVU, INTO RIGHT INTO ARGYLE ROAD, INTO UMGENI ROAD, RIGHT INTO LEOPOLD STREET, RIGHT NTO ALBERT STREET, INTO UMGENI ROAD TO CRABBE STREET TAXI RANK.
12.23	21004R7100MF1	0049760 - DURBAN TO WELKOM.	
	HARRISMITH, IN		LONG UMGENI ROAD, RIGHT INTO AND ALONG LEOPOLD STREET INTO AND ALONG N3 TO AL, INTO AND ALONG R70 VIA VENTERSBERG, INTO AND ALONG R73 VIA VIRGINIA INTO ID TO TAXI RANK IN WELKOM AND RETURN.
	RETURN TRIP.		
	AND ALONG R70		THUSI ROAD, INTO AND ALONG POWER ROAD, INTO AND ALONG R73 VIA VIRGINIA, INTO VIA SENEKAL AND BETHLEHEM, INTO HARRISMITH, INTO AND ALONG N3 TO DURBAN, INTO EET, INTO CARTWRIGHT FLATS TAXI RANK.
	ALTERNATIVEL	Y: VIA PINETOWN ON RETURN TRIPS TO DUF	BAN (DROP PASSENGERS ONLY).
			N INTO AND ALONG OLD MAIN ROAD RIGHT INTO CROMPTON STREET TO M13, JOIN N3 AT ILD DUTCH ROAD, ALICE STREET TO CARTWRIGHT FLATS TAXI RANK.
	NB: RETURN JO THE RETURN TH	RIP IS THE FORWARD TRIP IN REVERSE SAV	E AND EXCEPT WHERE ONE WAY STREETS IN CITY AREAS DO NOT ALLOW THIS WHER HAT OF THE FORWARD TRIP AND AS PRESCRIBED BY THE RELEVANT LOCAL AUTHORITY.
12.24		0049759 - DURBAN TO QWA QWA ED TAXI RANK IN DURBAN TO APPROVED TA 2.	XI RANK IN QWAQWA DIRECT AND RETURN
			ONG UMGENI ROAD, INTO AND ALONG LEOPOLD STREET, INTO AND ALONG N3 TO ONG R57 TO PHUTHADITJABA INTO AND ALONG MAMPOI STREET TO QWAQWA TAXI RANK
	ALTERNATIVEL	YINTO AND ALONG N3 TO R74, INTO AND A T TO QWAQWA TAXI RANK AND RETURN.	ALONG R74, TO R712, INTO AND ALONG R712, INTO AND ALONG R57 TO PHUTHADITJABA,
	RETURN TRIP.		
	ALONG N3 TO D	DURBAN, INTO OLD DUTCH ROAD, ALICE STR	POI STREET, INTO AND ALONG R57, INTO AND ALONG R712 TO HARRISMITH, INTO AND EET, LEFT INTO ALBERT STREET, INTO CARTWRIGHT FLATS TAXI RANK.
	ALTERNATIVEL	Y: VIA PINETOWN ON RETURN TRIPS TO DUF	BAN (DROP PASSENGERS ONLY).
	M13, JOIN N3 AT CARTWRIGHT F		TO PINETOWN INTO AND ALONG OLD MAIN ROAD RIGHT INTO CROMPTON STREET TO DURBAN INTO OLD DUTCH ROAD, ALICE STREET LEFT INTO ALBERT STREET TO
12.25	FROM CRABBE PROCEED TO N		T, INTO FIRST AVENUE / STAMFORDHILL ROAD INTO ARGYLE ROAD AND JOIN M4 INTO AND ALONG R66 BY PASSING ESHOWE, INTO AND ALONG R34, RIGHT INTO AND TO ULUNDI TAXI RANK AND RETURN.
	ESHOWE, INTO	AND ALONG N2, JOIN M4 AT BALLITO, PROCI STREET, RIGHT INTO WARWICK AVENUE, RI	INTO AND ALONG R66, INTO AND ALONG R34, INTO AND ALONG R66 BY PASSING EED ALONG M4 TO DURBAN, RIGHT INTO ARGYLE ROAD, LEFT INTO UMGENI ROAD, RIGHT GHT INTO ALICE STREET, LEFT INTO ALBERT STREET, INTO UMGENI ROAD TO CRABBE
12.26	2206LS22071P10	0053699 - DURBAN TO GINGINDLOVU	
	FROM APPROVE	ED TAXI RANK IN DURBAN TO APPROVED TA	XI RANK IN GINGINDLOVU DIRECT AND RETURN.
	PROCEED TO N		ESTREET, INTO FIRST AVENUE/STAMFORDHILL ROAD INTO ARGYLE ROAD JOIN M4 R258, INTO AND ALONG R258, INTO AND ALONG ROAD R102 TO MAIN STREET, DLOVU TAXI RANK AND RETURN.
	RETURN TRIP.		
	DURBAN, RIGHT		F, INTO AND ALONG R258, INTO N2, JOIN M4 AT BALLITO; PROCEED ALONG M4 TO DAD, RIGHT INTO LEOPOLD STREET, RIGHT INTO WARWICK AVENUE, RIGHT INTO ALICE O CRABBE STREET TAXI RANK.

		transport Department: Transport Province of KwaZulu-Nata	al	GAZETTE LGKZNG10-2023-JUN REGION: ALL
12.27		0049748 - DURBAN TO ESHOWE ED TAXI RANK IN DURBAN TO APPRO	VED TAXI RANK IN ESHOWE DIRECT AND RET	TURN.
	PROCEED TO N			RDHILL ROAD INTO ARGYLE ROAD JOIN M4 INTO AND ALONG JOHN ROSS HIGHWAY, INTO
	RETURN			
	BALLITO, PROCE	EED ALONG M4 TO DURBAN, RIGHT I		AND ALONG R66, INTO AND ALONG N2, JOIN M4 AT D, RIGHT INTO LEOPOLD STREET, RIGHT INTO RABBE STREET TAXI RANK.
12.28	KZPRERC27280	38 - DURBAN TO STANDERTON.		
	STREET), INTO N INTO LYELL STR MBEKI DRIVE, IN	N3, PASS MOOI RIVER OFF RAMP ANI REET, LYELL STREET BECOMES N11,	D TURN RIGHT TO R103, PASS COLENSO, PAS PASS NEWCASTLE, LEFT TO ADELADE TAMB MES R546, RIGHT TO VRY STREET, RIGHT TO	COMES INGUCE, RIGHT DAVID WEBSTER (LEOPOLD SS ROOSBOM OFF RAMP AND TURN RIGHT TO N11, O STREET, PASS VOLKSRUST, RIGHT TO GOVAN ) BURGER STREET INTO BURGER STREET INTO
	RETURN ROUTE	<u>.</u>		
	TAMBO STREET MENTIONED BEI	, LEFT TO N11 OFF RAMP AND TURN	LEFT TO R103, PASS ROOSBOM AND COLEN OAD, INTO JOHANNES NKOSI (ALICE STREET	VRY STREET, LEFT TO R23, RIGHT TO ADELADE SO OFF RAMP AND LEFT TO N3, PASS ALL PLACES ), LEFT TO INGCUCE (ALBERT STREET), INTO
12.29	KZPRERC272828	83 - DURBAN TO WITBANK.		
	STREET), INTO N INTO LYELL STR	N3, PASS MOOI RIVER OFF RAMP ANI REET, LYELL STREET BECOMING N11	D TURN RIGHT TO R103, PASS COLENSO, PAS , PASS LADYSMITH, PASS NEWCASTLE, PASS	COMES INGUCE, RIGHT DAVID WEBSTER (LEOPOLD SS ROOSBOM OFF RAMP AND TURN RIGHT TO N11, CHARLESTOWN, PASS VOLKSRUST, PASS SHT TO BEAUTY AVENUE, TO DUVAN TAXI RANK IN
	RETURN ROUTE			
	AND LEFT TO R1	103, PASS ROOSBOM AND COLENSO	JTY STREET, LEFT TO R544, RIGHT TO M35, L OFF RAMP AND LEFT TO N3, LEFT TO OLD DU ) UMNGENI ROAD, LEFT TO CRABBE STREET	
12.30	KZPRERC272857	77 - DURBAN TO VEREENIGING		
	STREET), INTO N	N3, PASS PIETERMARITZBURG, PASS	VENUE, BECOMES EPSOM ROAD, WHICH BE MOOI RIVER, PASS HARRISMITH, PASS WAR ET, TO VEREENIGING TAXI RANK (RS022) AND	
	RETURN ROUTE			
		EFT TO OLD DUTCH ROAD, INTO JOH		S ALL ABOVE MENTIONED PLACES THAT ARE ON THE JCE (ALBERT STREET), INTO UMGENI ROAD, LEFT TO

2	Department: Transport		GAZETTE LGKZNG10-2023-JUN			
4	Province of KwaZulu-Natal		REGION: ALL			
)	Application Number: APP0157046	2)	Gazette Number: LGKZNG10-2023-JUN			
5)	Applicant: WL KOZA ID NO. 8612215364088 Association: DURBAN LONG DISTANCE TAXI ASSOCIATION	4)	Applicant Address: SUITE 32 UMNGENI CENTRE 273 UMNGENI ROAD DURBAN 4001			
5)	Existing Licence Holder: NOT APPLICABLE ID NO. NOT APPLICABLE	6)	Existing Licence Holder Address: NOT APPLICABLE			
)	Type of application: NEW OPERATING LICENCE	8)	Operating Licence Number: NOTAVAILABLE			
)	Vehicle Type: MINIBUS Region: DURBAN CENTRAL	10)	1 X 15 (SEATED) + 0 (STANDING)			
1) 2.1	21004R11008Z10049758 - DURBAN TO JOHANNESBURG					
	FROM APPROVED TAXI RANK IN DURBAN TO WANDERERS STREET, JOH					
	ROUTE: FROM CRABBE STREET / OSBORNE STREET TAXI RANK INTO FI ALONG N3 BY PASSING PIETERMARTIZBURG, HARRISMITH TO M2 WEST TROY STREET, PLAIN STREET, WANDERERS STREET, TO WANDERERS	T JOHANNES	SBURG, INTO AND ALONG HARROW ROAD, ANDERSON STREET,			
	RETURN TRIP.					
	ROUTE: FROM WANDERERS STREET TAXI RANK INTO PLAIN STREET, TI AND ALONG M2 EAST, INTO AND ALONG N3 PASSING HARRISMITH, AND LEFT INTO ALBERT STREET, UMGENI ROAD INTO CRABBE STREET / OSI	PIETERMA	RITZBURG TO DURBAN, INTO OLD DUTCH ROAD, ALICE STREET,			
2.2	21004R21004R00049732 - DURBAN TO KRANSKOP FROM CARTWRIGHT FLATS TAXI RANK, INTO UMGENI ROAD TURN INTO N2 INTO AND ALONG R74 BY PASSING STANGER TO KRANSKOP, RIGHT	O ARGYLE R INTO MAIN	OAD AND JOIN M4 PROCEED TO N2 AT BALLITO, PROCEED ALONG ROAD KRANSKOP TO KRANSKOP TAXI RANK AND RETURN.			
	FROM KRANSKOP TAXI RANK, INTO MAIN ROAD, INTO AND ALONG R74 B ALONG M4 TO DURBAN, RIGHT INTO ARGYLE ROAD, LEFT INTO UMGEN INTO ALICE STREET, LEFT INTO ALBERT STREET TO CARTWRIGHT FLAT	I ROAD, RIG	HT INTO LEOPOLD STREET, RIGHT INTO WARWICK AVENUE, RIGH			
2.3	21004R21004R00049746 - DURBAN TO MANGUZA FROM APPROVED TAXI RANKS IN DURBAN TO APPROVED TAXI RANKS IN MANGUZA DIRECT AND RETURN.					
	FROM CARTWRIGHT FLATS TAXI RANK INTO UMGENI ROAD TURN INTO N2, INTO AND ALONG R38, INTO AND ALONG R38 BY PASSING JOZINI IN TO KWANGWANSE TAXI RANK AND RETURN.					
	RETURN					
	FROM KWANGWANASE TAXI RANK INTO MAIN ROAD, INTO AND ALONG BALLITO, PROCEED ALONG M4 TO DURBAN, RIGHT INTO ARGYLE STREI WARWICK AVENUE, RIGHT INTO ALICE STREET, LEFT INTO ALBERT STR	ET, LEFT IN	TO UMGENI ROAD, RIGHT INTO LEOPOLD STREET, RIGHT INTO			
2.4	21004R21004R00049751 - DURBAN TO PONGOLA APPROVED TAXI RANKS IN DURBAN TO APPROVED TAXI RANKS IN PONGOLA DIRECT AND RETURN.					
	FROM CARTWRIGHT FLATS TAXI RANK, INTO UMGENI ROAD, INTO ARG' PONGOLA, TURNING INTO PONGOLA TAXI RANK AND RETURN.	YLE ROAD J	OIN M4 PROCEED TO N2 AT BALLITO, INTO AND ALONG N2 TO			
	RETURN					
	FROM PONGOLA TAXI RANK, INTO AND ALONG N2, JOIN M4 AT BALLITO, UMGENI ROAD, RIGHT INTO LEOPOLD STREET, RIGHT INTO WARWICK A CARTWRIGHT FLATS TAXI RANK.					
2.5	21004R21004R00049757 - DURBAN TO FICKSBURG FROM APPROVED TAXI RANK IN DURBAN TO APPROVED TAXI RANK IN F FORWARD TRIP	FICKSBURG	DIRECT AND RETURN			
	ROUTE: FROM CARTWRIGHT FLATS TAXI RANK INTO AND ALONG UMGE HARRISMITH INTO AND ALONG R712, INTO AND ALONG R711 VIA FOURI					
	AND ALONG TOORN STREET TO TAXI RANK IN FICKSBURG AND RETURI	Ν.				
	AND ALONG TOORN STREET TO TAXI RANK IN FICKSBURG AND RETURI RETURN TRIP.	Ν.				
		T, INTO MC				
	RETURN TRIP. ROUTE: FROM FICKSBURG TAXI RANK INTO AND ALONG TOORN STREE FICKSBURG, INTO AND ALONG R712 TO HARRISMITH INTO AND ALONG	T, INTO MC N3 TO DURI PASSENGE DWN INTO A	3AN, INTO OLD DUTCH ROAD, ALICE STREET, LEFT INTO ALBERT ERS ONLY): ND ALONG OLD MAIN ROAD RIGHT INTO CROMPTON STREET TO			
2.6	RETURN TRIP. ROUTE: FROM FICKSBURG TAXI RANK INTO AND ALONG TOORN STREE FICKSBURG, INTO AND ALONG R712 TO HARRISMITH INTO AND ALONG STREET, INTO CARTWRIGHT FLATS TAXI RANK. ALTERNATIVELY: VIA PINETOWN ON RETURN TRIPS TO DURBAN (DROP FROM FICKSBURG TAXI RANKTO N3 INTO AND ALONG M13 TO PINETO M13, JOIN N3 AT PARADISE VALLEY INTO AND ALONG N3 TO DURBAN, IN CARTWRIGHT FLATS TAXI RANK.	ET, INTO MC N3 TO DURI P PASSENGE DWN INTO A NTO OLD DU	3AN, INTO OLD DUTCH ROAD, ALICE STREET, LEFT INTO ALBERT ERS ONLY): ND ALONG OLD MAIN ROAD RIGHT INTO CROMPTON STREET TO JTCH ROAD, ALICE STREET LEFT INTO ALBERT STREET TO			
2.6	RETURN TRIP. ROUTE: FROM FICKSBURG TAXI RANK INTO AND ALONG TOORN STREE FICKSBURG, INTO AND ALONG R712 TO HARRISMITH INTO AND ALONG I STREET, INTO CARTWRIGHT FLATS TAXI RANK. ALTERNATIVELY: VIA PINETOWN ON RETURN TRIPS TO DURBAN (DROP FROM FICKSBURG TAXI RANKTO N3 INTO AND ALONG M13 TO PINETO M13, JOIN N3 AT PARADISE VALLEY INTO AND ALONG N3 TO DURBAN, IN CARTWRIGHT FLATS TAXI RANK. NO PASSENGERS TO BE PICKED UP IN PINETOWN. 21004R21004R00049761 - CHARTER SERVICE:	ET, INTO MC N3 TO DURI PASSENGE DWN INTO A NTO OLD DU G UP OR SET	3AN, INTO OLD DUTCH ROAD, ALICE STREET, LEFT INTO ALBERT ERS ONLY): IND ALONG OLD MAIN ROAD RIGHT INTO CROMPTON STREET TO JTCH ROAD, ALICE STREET LEFT INTO ALBERT STREET TO ITING DOWN OF PASSENGERS EN ROUTE.			

		transport	GAZETTE	
22		Department:	LGKZNG10-2023-JUN	
		Transport		
	AUR AUR	Province of KwaZulu-Nata		
12.8		0049739 - DURBAN TO LADYSMITH/ EN		
			STREET INTO FIRST AVENUE, JOIN EPSOME ROAD, UMGENI ROAD INTO LEOPOLD AT COLENSO JOIN N11 INTO LADYSMITH AND TURN AT QUEEN STREET TO LADYSM	
			INTO N11, INTO AND ALONG R103, JOIN N3 AT COLENSO, INTO AND ALONG N3 TO I RT STREET, UMGENI ROAD TO CRABBE STREET TAXI RANK.	DURBAN, INTO
12.9			VED TAXI RANK IN MANDINI DIRECT AND RETURN	
	ALONG N2 UNTI		UMGENI ROAD TURN INTO ARGYLE ROAD AND JOIN M4 PROCEED TO N2 AT BALLI ARNALL TO R102, INTO AND ALONG R102 TO R258 INTO MANDINI, INTO AND ALONG FAXI RANK AND RETURN.	
	RETURN TRIP.			
	ALONG R245, IN	ITO N2, JOIN M4 AT BALLITO, PROCEE	S MAIN ROAD FROM AMATIKULU, INTO R258, INTO AND ALONG R102 VIA DARNALL II ED ALONG M4 TO DURBAN, RIGHT INTO ARGYLE ROAD, LEFT INTO UMGENI ROAD, F RIGHT INTO ALICE STREET, LEFT INTO ALBERT STREET TO CARTWRIGHT FLATS TA	RIGHT INTO
12.10	21004R2100F51	0049737 - DURBAN TO NEWCASTLE		
	ALONG N3 AND		STREET, INTO FIRST AVENUE INTO EPSOME ROAD AND TURN INTO LEOPOLD STRI O AND ALONG R103, INTO AND ALONG N11 TO NEWCASTLE, TURN INTO ALLEN STF /CASTLE TAXI RANK AND RETURN.	
			STREET, INTO KIRKLAND STREET, INTO ALLEN STREET, INTO AND ALONG N11, INI ) DURBAN, INTO OLD DUTCH ROAD, ALICE STREET	TO AND ALONG
12.11			VED TAXI RANK IN STANGER DIRECT AND RE TURN	
			UMGENI ROAD TURN INTO ARGYLE ROAD AND JOIN M4, INTO AND ALONG M4, INT CHIEF ALBERT LUTHULI STREET INTO BALCOMBE ROAD TO KWA DUKUZA/STANGEI	
	RETURN TRIP.			
	INTO R214 VIA U	JMHLALI , INTO AND ALONG M4 TO DU	NTO BALCOMBE ROAD, INTO CHIEF ALBERT LUTHULI STREET, JOIN THE R102 VIA S JRBAN, INTO ARGYLE ROAD, LEFT INTO UMGENI ROAD, RIGHT INTO LEOPOLD STR LEFT INTO ALBERT STREET, INTO CARTWRIGHT FLATS TAXI RANK.	3HAKASKRAAL, EET, RIGHT
12.12		0049749 - DURBAN TO MKUZE ED TAXI RANK IN DURBAN TO APPRO\	VED TAXI RANK IN MKUZE DIRECT AND RETURN.	
			I ROAD TURN INTO ARGYLE ROAD AND JOIN M4 PROCEED TO N2 AT BALLITO, INTO ENUE TO MKUZE TAXI RANK AND RETURN.	) and along
	RETURN			
	RIGHT INTO AR		) MAIN ROAD, INTO AND ALONG N2, JOIN M4 AT BALLITO, PROCEED ALONG M4 TO I D, RIGHT INTO LEOPOLD STREET, RIGHT INTO WARWICK AVENUE, RIGHT INTO ALI TAXI RANK.	
12.13		0049743 - DURBAN TO MELMOTH ED TAXI RANKS IN DURBAN TO APPRO	OVED TAXI RANK IN MELMOTH DIRECT AND RETURN.	
			ORNE, INTO FIRST AVENUE / STAMFORDHILL ROAD INTO ARGYLE ROAD JOIN M4 PF ALONG R66 TO MELMOTH, INTO AND VICTORIA STREET TO MELMOTH TAXI RANK A	
	RETURN			
	DURBAN, RIGHT	INTO ARGYLE ROAD, LEFT INTO UMO	; INTO AND ALONG R66, INTO AND ALONG N2, JOIN M4 AT BALLITO; PROCEED ALOI GENI ROAD, RIGHT INTO LEOPOLD STREET, RIGHT IN TO WARWICK AVENUE, RIGH ROAD TO CRABBE STREET TAXI RANK.	NG M4 TO IT INTO ALICE
12.14	21004R22071P1	0049740 - DURBAN TO GINGINDLOVU		
	FROM APPROVI	ED TAXI RANK IN DURBAN TO APPROV	VED TAXI RANK IN GINGINDLOVU DIRECT AND RETURN	
	ROAD JOIN M4 I	PROCEED TO N2 AT BALLITO, PROCE	(I RANK, INTO OSBORNE STREET, INTO FIRST AVENUE / STAMFORDHILL ROAD INT( ED ALONG THE N2 TO R258, INTO AND ALONG R258, INTO AND ALONG ROAD R102 REET TO GINGINDLOVU TAXI RANK AND RETURN.	
	BALLITO, PROC	EED ALONG M4 TO DURBAN, RIGHT IN	NK INTO MAIN STREET, INTO AND ALONG R102, INTO AND ALONG R258, INTO N2, JC NTO ARGYLE ROAD, LEFT INTO UMGENI ROAD, RIGHT INTO LEOPOLD STREET, RIG T INTO ALBERT STREET, INTO UMGENI ROAD TO CRABBE STREET TAXI RANK.	DIN M4 AT HT INTO

		transport	GAZETTE
22		Department:	
		Transport	REGION: ALL
	AND	Province of KwaZulu-Natal	REGION: ALL
12.15			KI RANK IN MTUBATUBA DIRECT AND RETURN
	PROCEED TO N	2 AT BALLITO, INTO AND ALONG N2 TO BHOB	DRNE STREET INTO FIRST AVENUE / STAMFORDHILL ROAD INTO ARGYLE ROAD JOIN M4 OZA ROAD (MTUBATUBA) INTO AND ALONG BHOBOZA ROAD, INTO AND ALONG D AND ALONG NYATHI ROAD TO MTUBATUBA TAXI RANK AND RETURN.
	RETURN TRIP.		
	INTO AND ALON INTO UMGENI R	IG BHOBOZA ROAD, INTO AND ALONG N2, JO	ATHI ROAD, INTO AND ALONG JOHN ROSS ROAD, INTO AND ALONG RIVERVIEW ROAD, N M4 AT BALLITO, PROCEED ALONG M4 TO DURBAN, RIGHT INTO ARGYLE ROAD, LEFT NTO WARWICK AVENUE, RIGHT INTO ALICE STREET, LEFT INTO ALBERT STREET,
12.16		049752 - DURBAN TO NONGOMA ED TAXI RANK IN DURBAN TO APPROVED TAX	KI RANK IN NONGOMA .
	FORWARD TRIP	<u>'</u>	
	M4 PROCEED TO		IRNE STREET, INTO FIRST AVENUE / STAMFORDHILL ROAD INTO ARGYLE ROAD AND JOIN 6, INTO AND ALONG R66 BY PASSING ESHOWE, INTO AND ALONG R34, TURN TO R66 TO ND RETURN.
	RETURN TRIP.		
	AND ALONG N2, STREET, RIGHT	JOIN M4 AT BALLITO, PROCEED ALONG M4 1 INTO WARWICK AVENUE, RIGHT INTO ALICE	SSING ULUNDI, INTO AND ALONG R34, INTO AND ALONG R66 BY PASSING ESHOWE, INTO O DURBAN, RIGHT INTO ARGYLE ROAD, LEFT INTO UMGENI ROAD, RIGHT INTO LEOPOLD STREET, LEFT INTO ALBERT STREET, UMGENI ROAD, TO CRABBE STREET TAXI RANK.
12.17		0049733 - DURBAN TO DUNDEE	
	N3 AND PROCE		, INTO FIRST AVENUE JOIN EPSOME ROAD, UMGENI ROAD INTO LEOPOLD STREET JOIN R103, JOIN N11 PROCEED TO R692 TO DUNDEE INTO AND ALONG R68, INTO DUNDEE RETURN.
			NTO AND ALONG R692, INTO AND ALONG N11, INTO AND ALONG R103, JOIN N3 AT DAD, ALICE STREET, LEFT INTO ALBERT STREET, UMGENI ROAD TO CRABBE STREET
12.18		0049745 - DURBAN TO BABANANGO ED TAXI RANK IN DURBAN TO APPROVED TAX	KI RANK IN BABANANGO DIRECT AND RETURN.
			FURN INTO ARGYLE ROAD AND JOIN M4 PROCEED TO N2 AT BALLITO, INTO AND ALONG G R68 TO TAXI RANK AT BABANANGO AND RETURN.
	RETURN TRIP		
	INTO ARGYLE R		AND ALONG R66, INTO N2, JOIN M4 AT BALLITO; PROCEED ALONG M4 TO DURBAN, RIGHT LEOPOLD STREET, RIGHT INTO WARWICK AVENUE, RIGHT INTO ALICE STREET, LEFT
12.19		0049756 - DURBAN TO VRYHEID ED TAXI RANK IN DURBAN TO APPROVED TA)	(I RANK IN VRYHEID DIRECT AND RETURN
	BALLITO INTO A		RNE STREET, INTO FIRST AVENUE, STAMFORDHILL ROAD JOIN M4 PROCEED TO N2 AT O AND ALONG R34 VIA MELMOTH AND CONTINUE TO VRYHEID EAST ON R34 JOIN EID TAXI RANK AND RETURN.
	RETURN TRIP.		
	ALONG R66 VIA UMGENI ROAD,	GINGINDLOVU, INTO AND ALONG N2, JOIN M	NTO STRETCH STREET, INTO R34 WEST, INTO AND ALONG R34 VIA MELMOTH, INTO AND 4 AT BALLITO, PROCEED ALONG M4 TO DURBAN, RIGHT INTO ARGYLE ROAD, LEFT INTO NARWICK AVENUE, RIGHT INTO ALICE STREET, LEFT INTO ALBERT STREET, UMGENI
		RIP IS THE FORWARD TRIP IN REVERSE SAVE	AND EXCEPT WHERE ONE WAY STREETS IN CITY AREAS DO NOT ALLOW THIS TO THAT OF THE FORWARD TRIP AND AS PRESCRIBED BY THE RELEVANT LOCAL
12.20	21004R2207TM1	0049736 - DURBAN TO HLUHLUWE	
	N2 AT BALLITO,		, INTO FIRST AVENUE / STAMFORDHILL ROAD INTO ARGYLE ROAD JOIN M4 PROCEED TO NTO MAIN ROAD HLULUWE, INTO HLULUWE TAXI RANK AND RETURN.
	RIGHT INTO ARC		ONG R22, INTO AND ALONG N2, JOIN M4 AT BALLITO; PROCEED ALONG M4 TO DURBAN, T INTO LEOPOLD STREET, RIGHT INTO WARWICK AVENUE, RIGHT INTO ALICE STREET, E STREET TAXI RANK
12.21	21004R2207W31	0049734 - DURBAN TO RICHARDS BAY	
	N2 AT BALLITO,		, INTO FIRST AVENUE / STAMFORDHILL ROAD INTO ARGYLE ROAD JOIN M4 PROCEED TO NG R34 (JOHN ROSS HIGHWAY), INTO AND ALONG BULLION ROAD, INTO KRUGER RAND
	ALONG N2, JOIN	M4 AT BALLITO, PROCEED ALONG M4 TO DU	), INTO AND ALONG BULLION ROAD, ALONG R34 (JOHN ROSS HIGHWAY), INTO AND JRBAN, RIGHT INTO ARGYLE ROAD, LEFT INTO UMGENI ROAD, RIGHT INTO LEOPOLD STREET, LEFT INTO ALBERT STREET, INTO UMGENI ROAD INTO CRABBE STREET TAXI

		transport	C	GAZETTE
2		Department:		GKZNG10-2023-JUN
		Transport	_	EGION: ALL
	AND AND	Province of KwaZulu-Natal	ĸ	EGION. ALL
12.22		0049741 - DURBAN TO EMPANGENI ED TAXI RANK IN DURBAN TO APPROVE	D TAXI RANKS IN EMPANGENI DIRECT AND RETURN	L
	N2 AT BALLITO,		REET, INTO FIRST AVENUE / STAMFORDHILL ROAD ALONG R66 BY PASSING GINGINDLOVU, INTO ALON RANK AND RETURN.	
	RETURN			
	AND ALONG N2	, JOIN M4 AT BALLITO, PROCEED ALONG	IN ROSS HIGHWAY, RIGHT INTO R102, INTO AND AL M4 TO DURBAN, RIGHT INTO ARGYLE ROAD, LEFT LICE STREET, LEFT INTO ALBERT STREET, INTO UN	INTO UMGENI ROAD, RIGHT INTO LEOPOLD
	N2 AT BALLITO,		REET, INTO FIRST AVENUE / STAMFORDHILL ROAD ALONG R66 BY PASSING GINGINDLOVU INTO AND / L AND RETURN.	
	RETURN			
	N2, JOIN M4 AT INTO WARWICK	BALLITO, PROCEED ALONG M4 TO DURI AVENUE, RIGHT INTO ALICE STREET, LI	NRER ROAD, INTO AND ALONG R102, INTO AND ALO 3AN, RIGHT INTO ARGYLE ROAD, INTO UMGENI ROA 5FT INTO ALBERT STREET, INTO UMGENI ROAD TO	D, RIGHT INTO LEOPOLD STREET, RIGHT
12.23		0049760 - DURBAN TO WELKOM.		
	HARRISMITH, IN	ITO AND ALONG N5 VIA BETHLEHEM, SE	ID ALONG UMGENI ROAD, RIGHT INTO AND ALONG NEKAL, INTO AND ALONG R70 VIA VENTERSBERG, I ROAD TO TAXI RANK IN WELKOM AND RETURN.	
	RETURN TRIP.			
	AND ALONG R7	0 VIA VENTERSBERG, INTO AND ALONG	' MOTHUSI ROAD, INTO AND ALONG POWER ROAD, N5 VIA SENEKAL AND BETHLEHEM, INTO HARRISMI STREET, INTO CARTWRIGHT FLATS TAXI RANK.	INTO AND ALONG R73 VIA VIRGINIA, INTO TH, INTO AND ALONG N3 TO DURBAN, INTO
	ALTERNATIVEL	Y: VIA PINETOWN ON RETURN TRIPS TO	DURBAN (DROP PASSENGERS ONLY).	
			TOWN INTO AND ALONG OLD MAIN ROAD RIGHT INT TO OLD DUTCH ROAD, ALICE STREET TO CARTWRIG	
	NB: RETURN JO THE RETURN TH	RIP IS THE FORWARD TRIP IN REVERSE	SAVE AND EXCEPT WHERE ONE WAY STREETS IN I TO THAT OF THE FORWARD TRIP AND AS PRESCRI	
12.24			D TAXI RANK IN QWAQWA DIRECT AND RETURN	
	HARRISMITH FF AND RETURN.	ROM HARRISMITH ALONG R712, INTO AN	ID ALONG UMGENI ROAD, INTO AND ALONG LEOPO D ALONG R57 TO PHUTHADITJABA INTO AND ALONG ND ALONG R57 TO PT42, INTO AND ALONG R540 N	G MAMPOI STREET TO QWAQWA TAXI RANK
		T TO QWAQWA TAXI RANK AND RETURN	ND ALONG R74, TO R712, INTO AND ALONG R712, IN I.	TO AND ALONG R57 TO PHOTHADITJABA,
	RETURN TRIP.			
	ALONG N3 TO D	URBAN, INTO OLD DUTCH ROAD, ALICE	/AMPOI STREET, INTO AND ALONG R57, INTO AND / STREET, LEFT INTO ALBERT STREET, INTO CARTW	
		Y: VIA PINETOWN ON RETURN TRIPS TO		
	M13, JOIN N3 AT CARTWRIGHT F		VI13 TO PINETOWN INTO AND ALONG OLD MAIN RO. 3 TO DURBAN INTO OLD DUTCH ROAD, ALICE STRE	
12.25		10049731 - DURBAN TO MAHLABATHINI	REET, INTO FIRST AVENUE / STAMFORDHILL ROAD	
	PROCEED TO N	2 AT BALLITO, INTO AND ALONG N2 TO F	266, INTO AND ALONG R66 BY PASSING ESHOWE, IN EET TO ULUNDI TAXI RANK AND RETURN.	
	ESHOWE, INTO INTO LEOPOLD STREET TAXI R	AND ALONG N2, JOIN M4 AT BALLITO, PI STREET, RIGHT INTO WARWICK AVENU ANK.	EET, INTO AND ALONG R66, INTO AND ALONG R34, ROCEED ALONG M4 TO DURBAN, RIGHT INTO ARGY E, RIGHT INTO ALICE STREET, LEFT INTO ALBERT S	LE ROAD, LEFT INTO UMGENI ROAD, RIGHT
12.26		0053699 - DURBAN TO GINGINDLOVU		
			D TAXI RANK IN GINGINDLOVU DIRECT AND RETUR	
	PROCEED TO N		IRNE STREET, INTO FIRST AVENUE/STAMFORDHILL TO R258, INTO AND ALONG R258, INTO AND ALONG IGINDLOVU TAXI RANK AND RETURN.	
	RETURN TRIP.			
	DURBAN, RIGHT		REET, INTO AND ALONG R258, INTO N2, JOIN M4 AT NI ROAD, RIGHT INTO LEOPOLD STREET, RIGHT INT AD TO CRABBE STREET TAXI RANK.	

		transport		GAZETTE
		Department:		LGKZNG10-2023-JUN
		Transport		
	ADDIALON SALIS	Province of KwaZulu-Natal		REGION: ALL
12.27		0049748 - DURBAN TO ESHOWE ED TAXI RANK IN DURBAN TO APPROVEI	) TAXI RANK IN ESHOWE DIRECT AND RETURI	ν.
	PROCEED TO N		IE STREET INTO FIRST AVENUE / STAMFORDH R66, INTO AND ALONG R66, TO ESHOWE, INTO	
	RETURN			
	BALLITO, PROCI	EED ALONG M4 TO DURBAN, RIGHT INTO	AND ALONG JOHN ROSS HIGHWAY, INTO ANI DARGYLE ROAD, LEFT INTO UMGENI ROAD, R ITO ALBERT STREET, UMGENI ROAD TO CRAB	
12.28	KZPRERC27280	38 - DURBAN TO STANDERTON.		
	STREET), INTO I INTO LYELL STR MBEKI DRIVE, IN	N3, PASS MOOI RIVER OFF RAMP AND T REET, LYELL STREET BECOMES N11, PA		
	RETURN ROUTE	-		
	TAMBO STREET MENTIONED BE	, LEFT TO N11 OFF RAMP AND TURN LEI	TO MONANI MASIYELA STREET, LEFT TO VRY FT TO R103, PASS ROOSBOM AND COLENSO O D, INTO JOHANNES NKOSI (ALICE STREET), LE	OFF RAMP AND LEFT TO N3, PASS ALL PLACES
12.29	KZPRERC27282	83 - DURBAN TO WITBANK.		
	STREET), INTO I INTO LYELL STR	N3, PASS MOOI RIVER OFF RAMP AND T REET, LYELL STREET BECOMING N11, PA	JRN RIGHT TO R103, PASS COLENSO, PASS R SS LADYSMITH, PASS NEWCASTLE, PASS CH	IES INGUCE, RIGHT DAVID WEBSTER (LEOPOLD OOSBOM OFF RAMP AND TURN RIGHT TO N11, ARLESTOWN, PASS VOLKSRUST, PASS TO BEAUTY AVENUE, TO DUVAN TAXI RANK IN
	RETURN ROUTE	Ξ.		
	AND LEFT TO R	103, PASS ROOSBOM AND COLENSO OF	ŚTREET, LEFT TO R544, RIGHT TO M35, LEFT F RAMP AND LEFT TO N3, LEFT TO OLD DUTCI MNGENI ROAD, LEFT TO CRABBE STREET TAX	H ROAD, INTO JOHANNES NKOSI (ALICE
12.30	KZPRERC27285	77 - DURBAN TO VEREENIGING		
	STREET), INTO I	N3, PASS PIETERMARITZBURG, PASS MO	NUE, BECOMES EPSOM ROAD, WHICH BECOM DOI RIVER, PASS HARRISMITH, PASS WARDEN TO VEREENIGING TAXI RANK (RS022) AND RE	
	RETURN ROUTE			
		EFT TO OLD DUTCH ROAD, INTO JOHANI		ABOVE MENTIONED PLACES THAT ARE ON THE (ALBERT STREET), INTO UMGENI ROAD, LEFT TO

4		<b>transport</b> Department: Transport Province of KwaZulu-Natal		GAZETTE LGKZNG10-2023-JUN REGION: ALL			
1)	Application Nu	nber: APP0157051	2)	Gazette Number: LGKZNG10-2023-JUN			
3)	Applicant: WL F ID NO. 8612215	KOZA	4)	Applicant Address: SUITE 32 UMNGENI CENTRE 273 UMNGENI ROAD DURBAN 4001			
5)	Existing Licenc ID NO. NOT API	e Holder: NOT APPLICABLE PLICABLE	6)	Existing Licence Holder Address: NOT APPLICABLE			
7)		tion: NEW OPERATING LICENCE	8)	Operating Licence Number: NOTAVAILABLE			
9) 11)	Vehicle Type: M Region: DURBA		10)	1 X 15 (SEATED) + 0 (STANDING)			
12.1	21004R11008Z1	0049758 - DURBAN TO JOHANNESBURG	DHANNESBUR	RG TO PARK CITY TAXI RANK NO. 2 DIRECT AND RETURN.			
	ALONG N3 BY P	CRABBE STREET / OSBORNE STREET TAXI RANK INTO   ASSING PIETERMARTIZBURG, HARRISMITH TO M2 WES PLAIN STREET, WANDERERS STREET, TO WANDERERS	ST JOHANNES	IE, EPSOME ROAD, UMGENI ROAD, LEOPOLD STREET, INTO AND SBURG, INTO AND ALONG HARROW ROAD, ANDERSON STREET, XI RANK JOHANNESBURG AND RETURN.			
	RETURN TRIP.						
	AND ALONG M2	WANDERERS STREET TAXI RANK INTO PLAIN STREET, ' EAST, INTO AND ALONG N3 PASSING HARRISMITH, AN ERT STREET, UMGENI ROAD INTO CRABBE STREET / 03	D PIETERMA	T, ANDERSON STREET, INTO AND ALONG HARROW ROAD, INTO RITZBURG TO DURBAN, INTO OLD DUTCH ROAD, ALICE STREET, EET TAXI RANK.			
12.2	FROM CARTWR			OAD AND JOIN M4 PROCEED TO N2 AT BALLITO, PROCEED ALONG ROAD KRANSKOP TO KRANSKOP TAXI RANK AND RETURN.			
	ALONG M4 TO D	OP TAXI RANK, INTO MAIN ROAD, INTO AND ALONG R74 JURBAN, RIGHT INTO ARGYLE ROAD, LEFT INTO UMGEI REET, LEFT INTO ALBERT STREET TO CARTWRIGHT FL/	NI ROAD, RIG	STANGER, INTO AND ALONG N2, JOIN M4 AT BALLITO, PROCEED HT INTO LEOPOLD STREET, RIGHT INTO WARWICK AVENUE, RIGH IK.			
2.3	21004R21004R00049746 - DURBAN TO MANGUZA FROM APPROVED TAXI RANKS IN DURBAN TO APPROVED TAXI RANKS IN MANGUZA DIRECT AND RETURN.						
	FROM CARTWRIGHT FLATS TAXI RANK INTO UMGENI ROAD TURN INTO ARGYLE ROAD AND JOIN M4 PROCEED TO N2 AT BALLITO, INTO AND ALONG N2, INTO AND ALONG R38, INTO AND ALONG R38 BY PASSING JOZINI INTO AND ALONG R22 TO KWANGWANASE, INTO MAIN ROAD KWANGWANASE TO KWANGWANSE TAXI RANK AND RETURN.						
	RETURN						
	BALLITO, PROC		EET, LEFT IN	ND ALONG R38 PASSING JOZINI, INTO AND ALONG N2, JOIN M4 AT TO UMGENI ROAD, RIGHT INTO LEOPOLD STREET, RIGHT INTO RTWRIGHT FLATS TAXI RANK.			
12.4	21004R21004R00049751 - DURBAN TO PONGOLA APPROVED TAXI RANKS IN DURBAN TO APPROVED TAXI RANKS IN PONGOLA DIRECT AND RETURN.						
	FROM CARTWRIGHT FLATS TAXI RANK, INTO UMGENI ROAD, INTO ARGYLE ROAD JOIN M4 PROCEED TO N2 AT BALLITO, INTO AND ALONG N2 TO PONGOLA, TURNING INTO PONGOLA TAXI RANK AND RETURN.						
	RETURN						
	FROM PONGOLA TAXI RANK, INTO AND ALONG N2, JOIN M4 AT BALLITO, PROCEED ALONG M4 TO DURBAN, RIGHT INTO ARGYLE ROAD, LEFT INTO UMGENI ROAD, RIGHT INTO LEOPOLD STREET, RIGHT INTO WARWICK AVENUE, RIGHT INTO ALICE STREET LEFT INTO ALBERT STREET, INTO CARTWRIGHT FLATS TAXI RANK.						
	UMGENI ROAD,	A TAXI RANK, INTO AND ALONG N2, JOIN M4 AT BALLITO RIGHT INTO LEOPOLD STREET, RIGHT INTO WARWICK	O, PROCEED	ALONG M4 TO DURBAN, RIGHT INTO ARGYLE ROAD, LEFT INTO			
12.5	UMGENI ROAD, CARTWRIGHT F 21004R21004R0	A TAXI RANK, INTO AND ALONG N2, JOIN M4 AT BALLITG RIGHT INTO LEOPOLD STREET, RIGHT INTO WARWICK LATS TAXI RANK. 0049757 - DURBAN TO FICKSBURG ED TAXI RANK IN DURBAN TO APPROVED TAXI RANK IN	O, PROCEED AVENUE, RIG	ALONG M4 TO DURBAN, RIGHT INTO ARGYLE ROAD, LEFT INTO GHT INTO ALICE STREET LEFT INTO ALBERT STREET, INTO			
12.5	UMGENI ROAD, CARTWRIGHT F 21004R21004R0 FROM APPROV FORWARD TRIF ROUTE: FROM ( HARRISMITH IN	A TAXI RANK, INTO AND ALONG N2, JOIN M4 AT BALLIT( RIGHT INTO LEOPOLD STREET, RIGHT INTO WARWICK LATS TAXI RANK. 0049757 - DURBAN TO FICKSBURG ED TAXI RANK IN DURBAN TO APPROVED TAXI RANK IN CARTWRIGHT FLATS TAXI RANK INTO AND ALONG UMG	O, PROCEED AVENUE, RIG I FICKSBURG SENI ROAD RI RIESBERG, IN	ALONG M4 TO DURBAN, RIGHT INTO ARGYLE ROAD, LEFT INTO GHT INTO ALICE STREET LEFT INTO ALBERT STREET, INTO			
12.5	UMGENI ROAD, CARTWRIGHT F 21004R21004R0 FROM APPROV FORWARD TRIF ROUTE: FROM ( HARRISMITH IN	A TAXI RANK, INTO AND ALONG N2, JOIN M4 AT BALLIT RIGHT INTO LEOPOLD STREET, RIGHT INTO WARWICK LATS TAXI RANK. 0049757 - DURBAN TO FICKSBURG ED TAXI RANK IN DURBAN TO APPROVED TAXI RANK IN CARTWRIGHT FLATS TAXI RANK INTO AND ALONG UMG TO AND ALONG R712, INTO AND ALONG R711 VIA FOU	O, PROCEED AVENUE, RIG I FICKSBURG SENI ROAD RI RIESBERG, IN	ALONG M4 TO DURBAN, RIGHT INTO ARGYLE ROAD, LEFT INTO GHT INTO ALICE STREET LEFT INTO ALBERT STREET, INTO DIRECT AND RETURN GHT INTO AND ALONG LEOPOLD STREET INTO AND ALONG N3 TO			
12.5	UMGENI ROAD, CARTWRIGHT F 21004R0 FROM APPROV FORWARD TRIF ROUTE: FROM I HARRISMITH IN AND ALONG TO RETURN TRIP. ROUTE: FROM I FICKSBURG, IN	A TAXI RANK, INTO AND ALONG N2, JOIN M4 AT BALLIT RIGHT INTO LEOPOLD STREET, RIGHT INTO WARWICK LATS TAXI RANK. 0049757 - DURBAN TO FICKSBURG ED TAXI RANK IN DURBAN TO APPROVED TAXI RANK IN A AND ALONG RT12, INTO AND ALONG RT11 VIA FOU ORN STREET TO TAXI RANK IN FICKSBURG AND RETUF	D, PROCEED AVENUE, RIG I FICKSBURG EENI ROAD RI RIESBERG, IN RN.	ALONG M4 TO DURBAN, RIGHT INTO ARGYLE ROAD, LEFT INTO 3HT INTO ALICE STREET LEFT INTO ALBERT STREET, INTO DIRECT AND RETURN GHT INTO AND ALONG LEOPOLD STREET INTO AND ALONG N3 TO			
12.5	UMGENI ROAD, CARTWRIGHT F 21004R21004R0 FROM APPROV FORWARD TRIF ROUTE: FROM I HARRISMITH IN AND ALONG TO RETURN TRIP. ROUTE: FROM I FICKSBURG, IN STREET, INTO ( ALTERNATIVEL FROM FICKSBU M13, JOIN N3 A CARTWRIGHT F	A TAXI RANK, INTO AND ALONG N2, JOIN M4 AT BALLITC RIGHT INTO LEOPOLD STREET, RIGHT INTO WARWICK LATS TAXI RANK. 0049757 - DURBAN TO FICKSBURG ED TAXI RANK IN DURBAN TO APPROVED TAXI RANK IN CARTWRIGHT FLATS TAXI RANK INTO AND ALONG UMG TO AND ALONG R712, INTO AND ALONG R711 VIA FOUL ORN STREET TO TAXI RANK INTO AND ALONG TOORN STRE FICKSBURG TAXI RANK INTO AND ALONG TOORN STRE TO AND ALONG R712 TO HARRISMITH INTO AND ALONG CARTWRIGHT FLATS TAXI RANK. Y: VIA PINETOWN ON RETURN TRIPS TO DURBAN (DRO RG TAXI RANKTO N3 INTO AND ALONG M13 TO PINET	D, PROCEED AVENUE, RIG I FICKSBURG BENI ROAD RI RIESBERG, IN RN. ET, INTO MC B N3 TO DURI OP PASSENGE TOWN INTO A	ALONG M4 TO DURBAN, RIGHT INTO ARGYLE ROAD, LEFT INTO SHT INTO ALICE STREET LEFT INTO ALBERT STREET, INTO DIRECT AND RETURN GHT INTO AND ALONG LEOPOLD STREET INTO AND ALONG N3 TO ITO AND ALONG R26 TO FICKSBURG, INTO MC CABE STREET, INTO CABE STREET INTO AND ALONG R26, INTO AND ALONG R711 VIA SAN, INTO OLD DUTCH ROAD, ALICE STREET, LEFT INTO ALBERT			
12.5	UMGENI ROAD, CARTWRIGHT F 21004R21004R0 FROM APPROV FORWARD TRIF ROUTE: FROM 1 HARRISMITH IN AND ALONG TO RETURN TRIP. ROUTE: FROM 1 FICKSBURG, IN STREET, INTO 0 ALTERNATIVEL FROM FICKSBU M13, JOIN N3 A CARTWRIGHT F NO PASSENGEI 21004R21004R0	A TAXI RANK, INTO AND ALONG N2, JOIN M4 AT BALLITO RIGHT INTO LEOPOLD STREET, RIGHT INTO WARWICK LATS TAXI RANK. 0049757 - DURBAN TO FICKSBURG ED TAXI RANK IN DURBAN TO APPROVED TAXI RANK IN CARTWRIGHT FLATS TAXI RANK INTO AND ALONG UMG TO AND ALONG R712, INTO AND ALONG R711 VIA FOUT ORN STREET TO TAXI RANK IN FICKSBURG AND RETUF FICKSBURG TAXI RANK INTO AND ALONG TOORN STRE TO AND ALONG R712 TO HARRISMITH INTO AND ALONG SARTWRIGHT FLATS TAXI RANK. Y: VIA PINETOWN ON RETURN TRIPS TO DURBAN (DRO RG TAXI RANKTO N3 INTO AND ALONG M13 TO PINET F PARADISE VALLEY INTO AND ALONG N3 TO DURBAN, LATS TAXI RANK.	D, PROCEED AVENUE, RIG ENI ROAD RI RIESBERG, IN RN. ET, INTO MC B N3 TO DURI P PASSENGE FOWN INTO A INTO OLD DI	ALONG M4 TO DURBAN, RIGHT INTO ARGYLE ROAD, LEFT INTO SHT INTO ALICE STREET LEFT INTO ALBERT STREET, INTO DIRECT AND RETURN GHT INTO AND ALONG LEOPOLD STREET INTO AND ALONG N3 TO ITO AND ALONG R26 TO FICKSBURG, INTO AND ALONG R711 VIA CABE STREET INTO AND ALONG R26, INTO AND ALONG R711 VIA BAN, INTO OLD DUTCH ROAD, ALICE STREET, LEFT INTO ALBERT ERS ONLY): ND ALONG OLD MAIN ROAD RIGHT INTO CROMPTON STREET TO ITCH ROAD, ALICE STREET LEFT INTO ALBERT STREET TO			
	UMGENI ROAD, CARTWRIGHT F 21004R21004R0 FROM APPROV FORWARD TRIF ROUTE: FROM 1 HARRISMITH IN AND ALONG TO RETURN TRIP. ROUTE: FROM 1 FICKSBURG, IN STREET, INTO C ALTERNATIVEL FROM FICKSBU M13, JOIN N3 A CARTWRIGHT F NO PASSENGEI 21004R21007X1 FROM CRABBE	A TAXI RANK, INTO AND ALONG N2, JOIN M4 AT BALLITO RIGHT INTO LEOPOLD STREET, RIGHT INTO WARWICK LATS TAXI RANK. 0049757 - DURBAN TO FICKSBURG ED TAXI RANK IN DURBAN TO APPROVED TAXI RANK IN CARTWRIGHT FLATS TAXI RANK INTO AND ALONG UMG TO AND ALONG R712, INTO AND ALONG R711 VIA FOUL ORN STREET TO TAXI RANK INTO AND ALONG TOORN STREET FICKSBURG TAXI RANK INTO AND ALONG TOORN STREET TO AND ALONG R712 TO HARRISMITH INTO AND ALONG CARTWRIGHT FLATS TAXI RANK. Y VIA PINETOWN ON RETURN TRIPS TO DURBAN (DRO RG TAXI RANKTO N3 INTO AND ALONG M13 TO PINET F PARADISE VALLEY INTO AND ALONG N3 TO DURBAN, LATS TAXI RANK S TO BE PICKED UP IN PINETOWN. 0049761 - CHARTER SERVICE: DINTS WITHIN THE PROVINCE OF KZN ONLY. NO PICKIN 0049753 - DURBAN TO HLABISA STREET TAXI RANK. LEFT INTO OSBORNE STREET, INT	D, PROCEED AVENUE, RIG FICKSBURG SENI ROAD RI RIESBERG, IN RN. ET, INTO MC 3 N3 TO DURI P PASSENGE INTO OLD DU INTO OLD DU INTO OLD DU	ALONG M4 TO DURBAN, RIGHT INTO ARGYLE ROAD, LEFT INTO SHT INTO ALICE STREET LEFT INTO ALBERT STREET, INTO DIRECT AND RETURN GHT INTO AND ALONG LEOPOLD STREET INTO AND ALONG N3 TO ITO AND ALONG R26 TO FICKSBURG, INTO AND ALONG R711 VIA CABE STREET INTO AND ALONG R26, INTO AND ALONG R711 VIA BAN, INTO OLD DUTCH ROAD, ALICE STREET, LEFT INTO ALBERT ERS ONLY): ND ALONG OLD MAIN ROAD RIGHT INTO CROMPTON STREET TO ITCH ROAD, ALICE STREET LEFT INTO ALBERT STREET TO			

		transport		GAZETTE
235		Department:		LGKZNG10-2023-JUN
		Transport		
	August Augus	Province of KwaZulu-Nat	al	REGION: ALL
12.8	21004R2100BF1	0049739 - DURBAN TO LADYSMITH/ E	MNAMBITHI	
			STREET INTO FIRST AVENUE, JOIN EPSOME ROAD, AT COLENSO JOIN N11 INTO LADYSMITH AND TURN	
	OLD DUTCH RO	AD, ALICE STREET, LEFT INTO ALBEI	, INTO N11, INTO AND ALONG R103, JOIN N3 AT COLE RT STREET, UMGENI ROAD TO CRABBE STREET TAX	
12.9			IVED TAXI RANK IN MANDINI DIRECT AND RETURN	
	ALONG N2 UNTI		) UMGENI ROAD TURN INTO ARGYLE ROAD AND JOI DARNALL TO R102, INTO AND ALONG R102 TO R258 II TAXI RANK AND RETURN.	
	RETURN TRIP.			
	ALONG R245, IN	ITO N2, JOIN M4 AT BALLITO, PROCEI	G MAIN ROAD FROM AMATIKULU, INTO R258, INTO A ED ALONG M4 TO DURBAN, RIGHT INTO ARGYLE RO RIGHT INTO ALICE STREET, LEFT INTO ALBERT STR	AD, LEFT INTO UMGENI ROAD, RIGHT INTO
12.10	21004R2100F51	0049737 - DURBAN TO NEWCASTLE		
	ALONG N3 AND		STREET, INTO FIRST AVENUE INTO EPSOME ROAD TO AND ALONG R103, INTO AND ALONG N11 TO NEW WCASTLE TAXI RANK AND RETURN.	
			STREET, INTO KIRKLAND STREET, INTO ALLEN STR D DURBAN, INTO OLD DUTCH ROAD, ALICE STREET	REET, INTO AND ALONG N11, INTO AND ALONG
12.11			IVED TAXI RANK IN STANGER DIRECT AND RE TURN	
			) UMGENI ROAD TURN INTO ARGYLE ROAD AND JOI CHIEF ALBERT LUTHULI STREET INTO BALCOMBE R	
	RETURN TRIP.			
	INTO R214 VIA U	JMHLALI , INTO AND ALONG M4 TO D	NTO BALCOMBE ROAD, INTO CHIEF ALBERT LUTHUI URBAN, INTO ARGYLE ROAD, LEFT INTO UMGENI RC I LEFT INTO ALBERT STREET, INTO CARTWRIGHT FL	DAD, RIGHT INTO LEOPOLD STREET, RIGHT
12.12		0049749 - DURBAN TO MKUZE ED TAXI RANK IN DURBAN TO APPRC	IVED TAXI RANK IN MKUZE DIRECT AND RETURN.	
			II ROAD TURN INTO ARGYLE ROAD AND JOIN M4 PR ENUE TO MKUZE TAXI RANK AND RETURN.	OCEED TO N2 AT BALLITO, INTO AND ALONG
	RETURN			
	RIGHT INTO AR		O MAIN ROAD, INTO AND ALONG N2, JOIN M4 AT BAL AD, RIGHT INTO LEOPOLD STREET, RIGHT INTO WAR S TAXI RANK.	
12.13		0049743 - DURBAN TO MELMOTH ED TAXI RANKS IN DURBAN TO APPR	OVED TAXI RANK IN MELMOTH DIRECT AND RETURI	N.
			ORNE, INTO FIRST AVENUE / STAMFORDHILL ROAD ALONG R66 TO MELMOTH, INTO AND VICTORIA STR	
	RETURN			
	DURBAN, RIGHT	INTO ARGYLE ROAD, LEFT INTO UN	T, INTO AND ALONG R66, INTO AND ALONG N2, JOIN IGENI ROAD, RIGHT INTO LEOPOLD STREET, RIGHT ROAD TO CRABBE STREET TAXI RANK.	
12.14	21004R22071P1	0049740 - DURBAN TO GINGINDLOVU		
	FROM APPROVI	ED TAXI RANK IN DURBAN TO APPRO	OVED TAXI RANK IN GINGINDLOVU DIRECT AND RETU	JRN
	ROAD JOIN M4 I	PROCEED TO N2 AT BALLITO, PROCE	XI RANK, INTO OSBORNE STREET, INTO FIRST AVEN EED ALONG THE N2 TO R258, INTO AND ALONG R258 REET TO GINGINDLOVU TAXI RANK AND RETURN.	
	BALLITO, PROC	EED ALONG M4 TO DURBAN, RIGHT I	NK INTO MAIN STREET, INTO AND ALONG R102, INT NTO ARGYLE ROAD, LEFT INTO UMGENI ROAD, RIGI T INTO ALBERT STREET, INTO UMGENI ROAD TO CR	HT INTO LEOPOLD STREET, RIGHT INTO

		transport		GAZETTE
275		Department:		
1		Transport		LGKZNG10-2023-JUN
	ALTER ALTER	Province of KwaZulu-Natal		REGION: ALL
12.15			TAXI RANK IN MTUBATUBA DIRECT AND RETU	JRN
	PROCEED TO N	2 AT BALLITO, INTO AND ALONG N2 TO BH	SBORNE STREET INTO FIRST AVENUE / STAM IOBOZA ROAD (MTUBATUBA) INTO AND ALON NTO AND ALONG NYATHI ROAD TO MTUBATU	
	RETURN TRIP.			
	INTO AND ALON	IG BHOBOZA ROAD, INTO AND ALONG N2,		S ROAD, INTO AND ALONG RIVERVIEW ROAD, O DURBAN, RIGHT INTO ARGYLE ROAD, LEFT SE STREET, LEFT INTO ALBERT STREET,
12.16		049752 - DURBAN TO NONGOMA ED TAXI RANK IN DURBAN TO APPROVED '	TAXI RANK IN NONGOMA .	
	FORWARD TRIP			
	M4 PROCEED TO		R66, INTO AND ALONG R66 BY PASSING ESH	IFORDHILL ROAD INTO ARGYLE ROAD AND JOIN IOWE, INTO AND ALONG R34, TURN TO R66 TO
	RETURN TRIP.			
	AND ALONG N2, STREET, RIGHT	, JOIN M4 AT BALLITO, PROCEED ALONG M INTO WARWICK AVENUE, RIGHT INTO ALI		O AND ALONG R66 BY PASSING ESHOWE, INTO EFT INTO UMGENI ROAD, RIGHT INTO LEOPOLD GENI ROAD, TO CRABBE STREET TAXI RANK.
12.17		0049733 - DURBAN TO DUNDEE		
	N3 AND PROCEE		NG R103, JOIN N11 PROCEED TO R692 TO DU	), UMGENI ROAD INTO LEOPOLD STREET JOIN INDEE INTO AND ALONG R68, INTO DUNDEE
	FROM VICTORIA COLENSO, INTO TAXI RANK.	A STREET TAXI RANK INTO AND ALONG RE AND ALONG N3 TO DURBAN, OLD DUTCH	8, INTO AND ALONG R692, INTO AND ALONG I I ROAD, ALICE STREET, LEFT INTO ALBERT ST	N11, INTO AND ALONG R103, JOIN N3 AT IREET, UMGENI ROAD TO CRABBE STREET
12.18		0049745 - DURBAN TO BABANANGO ED TAXI RANK IN DURBAN TO APPROVED 1	TAXI RANK IN BABANANGO DIRECT AND RETU	JRN.
			AD TURN INTO ARGYLE ROAD AND JOIN M4 PI ONG R68 TO TAXI RANK AT BABANANGO ANE	ROCEED TO N2 AT BALLITO, INTO AND ALONG ) RETURN.
	RETURN TRIP			
	INTO ARGYLE R		TO LEOPOLD STREET, RIGHT INTO WARWICK	LITO; PROCEED ALONG M4 TO DURBAN, RIGHT AVENUE, RIGHT INTO ALICE STREET, LEFT
12.19			TAXI RANK IN VRYHEID DIRECT AND RETURN	
	BALLITO INTO A		INTO AND ALONG R34 VIA MELMOTH AND CO	FORDHILL ROAD JOIN M4 PROCEED TO N2 AT NTINUE TO VRYHEID EAST ON R34 JOIN
	RETURN TRIP.			
	ALONG R66 VIA UMGENI ROAD,	GINGINDLOVU, INTO AND ALONG N2, JOIN		NTO AND ALONG R34 VIA MELMOTH, INTO AND IRBAN, RIGHT INTO ARGYLE ROAD, LEFT INTO REET, LEFT INTO ALBERT STREET, UMGENI
		RIP IS THE FORWARD TRIP IN REVERSE SA	AVE AND EXCEPT WHERE ONE WAY STREETS BLE TO THAT OF THE FORWARD TRIP AND AS	
12.20	21004R2207TM1	0049736 - DURBAN TO HLUHLUWE		
	N2 AT BALLITO,		EET, INTO FIRST AVENUE / STAMFORDHILL RO VE INTO MAIN ROAD HLULUWE, INTO HLULUW	DAD INTO ARGYLE ROAD JOIN M4 PROCEED TO /E TAXI RANK AND RETURN.
	RIGHT INTO ARC		GHT INTO LEOPOLD STREET, RIGHT INTO WA	T BALLITO; PROCEED ALONG M4 TO DURBAN, RWICK AVENUE, RIGHT INTO ALICE STREET,
12.21	21004R2207W31	0049734 - DURBAN TO RICHARDS BAY		
	N2 AT BALLITO,			DAD INTO ARGYLE ROAD JOIN M4 PROCEED TO ALONG BULLION ROAD, INTO KRUGER RAND
	ALONG N2, JOIN	M4 AT BALLITO, PROCEED ALONG M4 TO	DAD, INTO AND ALONG BULLION ROAD, ALON DURBAN, RIGHT INTO ARGYLE ROAD, LEFT I CE STREET, LEFT INTO ALBERT STREET, INTO	NTO UMGENI ROAD, RIGHT INTO LEOPOLD

		transport	GAZETTE					
2		Department:						
		Transport	REGION: ALL					
	SUM .	Province of KwaZulu-Natal	NEOION, ALL					
12.22		0049741 - DURBAN TO EMPANGENI ED TAXI RANK IN DURBAN TO APPROVED TAX	KI RANKS IN EMPANGENI DIRECT AND RETURN.					
	N2 AT BALLITO,	STREET TAXI RANK, INTO OSBORNE STREET INTO AND ALONG N2 TO R66, INTO AND ALON OSS HIGHWAY TO EMPANGENI "A" TAXI RANK	, INTO FIRST AVENUE / STAMFORDHILL ROAD INTO ARGYLE ROAD JOIN M4 PROCEED TO NG R66 BY PASSING GINGINDLOVU, INTO ALONG R102 TO EMPANGENI, LEFT INTO AND ( AND RETURN.					
	RETURN							
	AND ALONG N2	FROM EMPANGENI "A" TAXI RANK INTO AND ALONG JOHN ROSS HIGHWAY, RIGHT INTO R102, INTO AND ALONG R66 BY PASSING GINGINDLOVU, INTO AND ALONG N2, JOIN M4 AT BALLITO, PROCEED ALONG M4 TO DURBAN, RIGHT INTO ARGYLE ROAD, LEFT INTO UMGENI ROAD, RIGHT INTO LEOPOLD STREET, RIGHT INTO WARWICK AVENUE, RIGHT INTO ALICE STREET, LEFT INTO ALBERT STREET, INTO UMGENI ROAD TO CRABBE STREET TAXI RANK.						
	N2 AT BALLITO,		, INTO FIRST AVENUE / STAMFORDHILL ROAD INTO ARGYLE ROAD JOIN M4 PROCEED TO NG R66 BY PASSING GINGINDLOVU INTO AND ALONG R102, INTO AND ALONG TANNER D RETURN.					
	RETURN							
	N2, JOIN M4 AT INTO WARWICK	BALLITO, PROCEED ALONG M4 TO DURBAN, F AVENUE, RIGHT INTO ALICE STREET, LEFT IN	ROAD, INTO AND ALONG R102, INTO AND ALONG R66 BY PASSING GINGINDLOVU, INTO RIGHT INTO ARGYLE ROAD, INTO UMGENI ROAD, RIGHT INTO LEOPOLD STREET, RIGHT NTO ALBERT STREET, INTO UMGENI ROAD TO CRABBE STREET TAXI RANK.					
12.23		0049760 - DURBAN TO WELKOM.						
	HARRISMITH, IN		ONG UMGENI ROAD, RIGHT INTO AND ALONG LEOPOLD STREET INTO AND ALONG N3 TO LL, INTO AND ALONG R70 VIA VENTERSBERG, INTO AND ALONG R73 VIA VIRGINIA INTO D TO TAXI RANK IN WELKOM AND RETURN.					
	RETURN TRIP.							
	AND ALONG R7	ROUTE: FROM WELKOM TAXI RANK INTO CONSTANTIA / MOTHUSI ROAD, INTO AND ALONG POWER ROAD, INTO AND ALONG R73 VIA VIRGINIA, INTO AND ALONG R70 VIA VENTERSBERG, INTO AND ALONG N5 VIA SENEKAL AND BETHLEHEM, INTO HARRISMITH, INTO AND ALONG N3 TO DURBAN, INTO OLD DUTCH ROAD, ALICE STREET, LEFT INTO ALBERT STREET, INTO CARTWRIGHT FLATS TAXI RANK.						
	ALTERNATIVELY: VIA PINETOWN ON RETURN TRIPS TO DURBAN (DROP PASSENGERS ONLY).							
	FROM WELKOMTO N3 INTO AND ALONG M13 TO PINETOWN INTO AND ALONG OLD MAIN ROAD RIGHT INTO CROMPTON STREET TO M13, JOIN N3 AT PARADISE VALLEY INTO AND ALONG N3 TO DURBAN INTO OLD DUTCH ROAD, ALICE STREET TO CARTWRIGHT FLATS TAXI RANK.							
	NB: RETURN JC THE RETURN TI	RIP IS THE FORWARD TRIP IN REVERSE SAVE	AND EXCEPT WHERE ONE WAY STREETS IN CITY AREAS DO NOT ALLOW THIS WHER HAT OF THE FORWARD TRIP AND AS PRESCRIBED BY THE RELEVANT LOCAL AUTHORITY.					
12.24	21004R7203CE1	0049759 - DURBAN TO QWA QWA ED TAXI RANK IN DURBAN TO APPROVED TAX						
		ROUTE: FROM CARTWRIGHT FLATS TAXI RANK INTO AND ALONG UMGENI ROAD, INTO AND ALONG LEOPOLD STREET, INTO AND ALONG N3 TO HARRISMITH FROM HARRISMITH ALONG R712, INTO AND ALONG R57 TO PHUTHADITJABA INTO AND ALONG MAMPOI STREET TO QWAQWA TAXI RANK AND RETURN						
	ALTERNATIVELYINTO AND ALONG N3 TO R74, INTO AND ALONG R74, TO R712, INTO AND ALONG R712, INTO AND ALONG R57 TO PHUTHADITJABA, MAMPOI STREET TO QWAQWA TAXI RANK AND RETURN.							
	RETURN TRIP.							
			OI STREET, INTO AND ALONG R57, INTO AND ALONG R712 TO HARRISMITH, INTO AND EET, LEFT INTO ALBERT STREET, INTO CARTWRIGHT FLATS TAXI RANK.					
	ALTERNATIVEL	Y: VIA PINETOWN ON RETURN TRIPS TO DURI	BAN (DROP PASSENGERS ONLY).					
	M13, JOIN N3 A CARTWRIGHT F		O PINETOWN INTO AND ALONG OLD MAIN ROAD RIGHT INTO CROMPTON STREET TO DURBAN INTO OLD DUTCH ROAD, ALICE STREET LEFT INTO ALBERT STREET TO					
12.25	2206LS2206YW <sup>2</sup> FROM CRABBE PROCEED TO N	10049731 - DURBAN TO MAHLABATHINI STREET TAXI RANK, INTO OSBORNE STREET 2 AT BALLITO, INTO AND ALONG N2 TO R66, II	, INTO FIRST AVENUE / STAMFORDHILL ROAD INTO ARGYLE ROAD AND JOIN M4 NTO AND ALONG R66 BY PASSING ESHOWE, INTO AND ALONG R34, RIGHT INTO AND					
		ULUNDI, INTO PRINCESS MAGOGO STREET T FAXI RANK INTO PRINCESS MGOGO STREET,	O ULUNDI TAXI RANK AND RETURN. INTO AND ALONG R66, INTO AND ALONG R34, INTO AND ALONG R66 BY PASSING					
		STREET, RIGHT INTO WARWICK AVENUE, RIG	ED ALONG M4 TO DURBAN, RIGHT INTO ARGYLE ROAD, LEFT INTO UMGENI ROAD, RIGHT SHT INTO ALICE STREET, LEFT INTO ALBERT STREET, INTO UMGENI ROAD TO CRABBE					
12.26		0053699 - DURBAN TO GINGINDLOVU						
		FROM APPROVED TAXI RANK IN DURBAN TO APPROVED TAXI RANK IN GINGINDLOVU DIRECT AND RETURN.						
	PROCEED TO N	ROUTE: FROM CRABBE STREET TAXI RANK, INTO OSBORNE STREET, INTO FIRST AVENUE/STAMFORDHILL ROAD INTO ARGYLE ROAD JOIN M4 PROCEED TO N2 AT BALLITO, PROCEED ALONG THE N2 TO R258, INTO AND ALONG R258, INTO AND ALONG ROAD R102 TO MAIN STREET, GINGINDLOVU, CONTINUE ALONG MAIN STREET TO GINGINDLOVU TAXI RANK AND RETURN.						
	RETURN TRIP.							
	DURBAN, RIGH		, INTO AND ALONG R258, INTO N2, JOIN M4 AT BALLITO; PROCEED ALONG M4 TO )AD, RIGHT INTO LEOPOLD STREET, RIGHT INTO WARWICK AVENUE, RIGHT INTO ALICE ) CRABBE STREET TAXI RANK.					

		<b>transport</b> Department: Transport Province of KwaZulu-Natal		GAZETTE LGKZNG10-2023-JUN REGION: ALL
12.27	FROM APPROVE	STREET TAXI RANK, LEFT INTO OSBOR		-
	BALLITO, PROCI	EED ALONG M4 TO DURBAN, RIGHT INT		AND ALONG R66, INTO AND ALONG N2, JOIN M4 AT ), RIGHT INTO LEOPOLD STREET, RIGHT INTO RABBE STREET TAXI RANK.
12.28	FROM OSBORNI STREET), INTO I INTO LYELL STF MBEKI DRIVE, IN	N3, PASS MOOI RIVER OFF RAMP AND REET, LYELL STREET BECOMES N11, P ITO R23 PASS PERDEKOP, R23 BECOM IT INTO BURGER STREET TAXI RANK.	TURN RIGHT TO R103, PASS COLENSO, PASS ASS NEWCASTLE, LEFT TO ADELADE TAMBO	OMES INGUCE, RIGHT DAVID WEBSTER (LEOPOLD S ROOSBOM OFF RAMP AND TURN RIGHT TO N11, ) STREET, PASS VOLKSRUST, RIGHT TO GOVAN BURGER STREET INTO BURGER STREET INTO
	FROM STANDER TAMBO STREET MENTIONED BE	RTON TAXI RANK IN BURGER STREET, I , LEFT TO N11 OFF RAMP AND TURN L	EFT TO R103, PASS ROOSBOM AND COLENS AD, INTO JOHANNES NKOSI (ALICE STREET),	RY STREET, LEFT TO R23, RIGHT TO ADELADE O OFF RAMP AND LEFT TO N3, PASS ALL PLACES LEFT TO INGCUCE (ALBERT STREET), INTO
12.29	KZPRERC27282	83 - DURBAN TO WITBANK.		
	STREET), INTO I INTO LYELL STR	N3, PASS MOOI RIVER OFF RAMP AND REET, LYELL STREET BECOMING N11, F	TURN RIGHT TO R103, PASS COLENSO, PASS PASS LADYSMITH, PASS NEWCASTLE, PASS (	OMES INGUCE, RIGHT DAVID WEBSTER (LEOPOLD S ROOSBOM OFF RAMP AND TURN RIGHT TO N11, CHARLESTOWN, PASS VOLKSRUST, PASS HT TO BEAUTY AVENUE, TO DUVAN TAXI RANK IN
	RETURN ROUTE			
	AND LEFT TO R	103, PASS ROOSBOM AND COLENSO O	Y STREET, LEFT TO R544, RIGHT TO M35, LE FF RAMP AND LEFT TO N3, LEFT TO OLD DU JMNGENI ROAD, LEFT TO CRABBE STREET T	
12.30	KZPRERC27285	77 - DURBAN TO VEREENIGING		
	STREET), INTO I	N3, PASS PIETERMARITZBURG, PASS M	ENUE, BECOMES EPSOM ROAD, WHICH BEC 1001 RIVER, PASS HARRISMITH, PASS WARD , TO VEREENIGING TAXI RANK (RS022) AND I	
	RETURN ROUTE	<u> </u>		
		EFT TO OLD DUTCH ROAD, INTO JOHAN		ALL ABOVE MENTIONED PLACES THAT ARE ON THE CE (ALBERT STREET), INTO UMGENI ROAD, LEFT TO

		transport		GAZETTE
2		Department: Transport		LGKZNG10-2023-JUN
	AND	Province of KwaZulu-Natal		REGION: ALL
1)		nber: APP0157058	2)	Gazette Number: LGKZNG10-2023-JUN
3)	Applicant: DT M ID NO. 61051058 Association: DU		4)	Applicant Address: SUITE 32 UMNGENI ROAD 273 UMNGENI CENTRE DURBAN KWA-ZULU NATAL 4001
5)	Existing Licenc ID NO. NOT APP	e Holder: NOT APPLICABLE PLICABLE	6)	Existing Licence Holder Address: NOT APPLICABLE
7)	Type of application	tion: NEW OPERATING LICENCE	8)	Operating Licence Number: NOTAVAILABLE
9)	Vehicle Type: N		10)	1 X 15 (SEATED) + 0 (STANDING)
11)	Region: DURBA			
12.1		0049758 - DURBAN TO JOHANNESBURG ED TAXI RANK IN DURBAN TO WANDERERS STREET, JO	OHANNESBUF	RG TO PARK CITY TAXI RANK NO. 2 DIRECT AND RETURN.
	ALONG N3 BY P	CRABBE STREET / OSBORNE STREET TAXI RANK INTO ASSING PIETERMARTIZBURG, HARRISMITH TO M2 WES PLAIN STREET, WANDERERS STREET, TO WANDERERS	ST JOHANNES	JE, EPSOME ROAD, UMGENI ROAD, LEOPOLD STREET, INTO AND SBURG, INTO AND ALONG HARROW ROAD, ANDERSON STREET, XI RANK JOHANNESBURG AND RETURN.
	RETURN TRIP.			
	AND ALONG M2		ID PIETERMA	T, ANDERSON STREET, INTO AND ALONG HARROW ROAD, INTO RITZBURG TO DURBAN, INTO OLD DUTCH ROAD, ALICE STREET, EET TAXI RANK.
12.2	FROM CARTWR			OAD AND JOIN M4 PROCEED TO N2 AT BALLITO, PROCEED ALONG ROAD KRANSKOP TO KRANSKOP TAXI RANK AND RETURN.
	ALONG M4 TO D		NI ROAD, RIG	S STANGER, INTO AND ALONG N2, JOIN M4 AT BALLITO, PROCEED HT INTO LEOPOLD STREET, RIGHT INTO WARWICK AVENUE, RIGHT IK.
12.3		0049746 - DURBAN TO MANGUZA ED TAXI RANKS IN DURBAN TO APPROVED TAXI RANKS	5 IN MANGUZ	A DIRECT AND RETURN.
	N2, INTO AND A			OAD AND JOIN M4 PROCEED TO N2 AT BALLITO, INTO AND ALONG NG R22 TO KWANGWANASE, INTO MAIN ROAD KWANGWANASE
	RETURN			
	BALLITO, PROC		EET, LEFT IN	ND ALONG R38 PASSING JOZINI, INTO AND ALONG N2, JOIN M4 AT TO UMGENI ROAD, RIGHT INTO LEOPOLD STREET, RIGHT INTO RTWRIGHT FLATS TAXI RANK.
12.4		0049751 - DURBAN TO PONGOLA (I RANKS IN DURBAN TO APPROVED TAXI RANKS IN PO	NGOLA DIRE	CT AND RETURN.
		IGHT FLATS TAXI RANK, INTO UMGENI ROAD, INTO AR( NING INTO PONGOLA TAXI RANK AND RETURN.	GYLE ROAD J	OIN M4 PROCEED TO N2 AT BALLITO, INTO AND ALONG N2 TO
	RETURN			
	UMGENI ROAD,			ALONG M4 TO DURBAN, RIGHT INTO ARGYLE ROAD, LEFT INTO GHT INTO ALICE STREET LEFT INTO ALBERT STREET, INTO
12.5		0049757 - DURBAN TO FICKSBURG ED TAXI RANK IN DURBAN TO APPROVED TAXI RANK IN '	I FICKSBURG	DIRECT AND RETURN
	HARRISMITH IN		RIESBERG, IN	GHT INTO AND ALONG LEOPOLD STREET INTO AND ALONG N3 TO ITO AND ALONG R26 TO FICKSBURG, INTO MC CABE STREET, INTO
	RETURN TRIP.			
	FICKSBURG, IN			CABE STREET INTO AND ALONG R26, INTO AND ALONG R711 VIA 3AN, INTO OLD DUTCH ROAD, ALICE STREET, LEFT INTO ALBERT
	FROM FICKSBU M13, JOIN N3 AT CARTWRIGHT F	Y: VIA PINETOWN ON RETURN TRIPS TO DURBAN (DRO RG TAXI RANKTO N3 INTO AND ALONG M13 TO PINET I PARADISE VALLEY INTO AND ALONG N3 TO DURBAN, LATS TAXI RANK. RS TO BE PICKED UP IN PINETOWN.	<b>FOWN INTO A</b>	ERS ONLY): ND ALONG OLD MAIN ROAD RIGHT INTO CROMPTON STREET TO JTCH ROAD, ALICE STREET LEFT INTO ALBERT STREET TO
12.6		0049761 - CHARTER SERVICE: DINTS WITHIN THE PROVINCE OF KZN ONLY. NO PICKIN	IG UP OR SET	TTING DOWN OF PASSENGERS EN ROUTE.

<ul> <li>Province of KwaZulu-Natal</li> <li>Provi</li></ul>			<b>transport</b> Department: Transport		GAZETTE LGKZNG10-2023-JUN
FROM CRABE STREET TAX RANK LEFT INTO OSBORIE STREET, INTO PIEST AVENUE, ISTAMPORTULL RAD NOT A ARCHAUS REVUN.           FROM CRABE STREET TAX RANK LEFT INTO ADB ALONG N. TO RIS & AT MUREDIA, INTO ANA TALVESS AND PETUIN.           FROM ILLABIS TAXINGNIK INTO AND ALONG RIS, INTO ANA LONG RIS, INTO ANA LONG RIS TO TAXINGK RIS TO TAXINGK ANA THALESS AND PETUIN.           FROM ILLABIS TAXINGNIK INTO AND ALONG RIS, INTO ANA LONG RIS, INTO ANA LONG RIS, JOINT MOTO ANARYANCE STREET FLOTTO ALEST TAXING AND T		AND AND A DESCRIPTION OF A DESCRIPTION O	Province of KwaZulu-Natal		REGION: ALL
ROAD         LETT INTO MARCHINGS TO SUBJECT THOL COPOLD STREET, RIGHT INTO WARWICK AVENUE, RIGHT INTO ALICE STREET, LETT INTO ALBERT           128         21004-2100EF 1004737- DURGAN TO LADYSMITH E IMMARKITHI           179.00         21004-2100EF 1004737- DURGAN TO LADYSMITH E IMMARKITHI           170.00         21004-2100EF 1004737- DURGAN TO LADYSMITH E IMMARKITHI           170.00         21004-2100EF 1004737- DURGAN TO LADYSMITH E IMMARKITHI           170.00         21004-2100EF 1004737- DURGAN TO LADYSMITH FEIMARKITHI           170.00         21004-2100EF 1004737- DURGAN TO LADYSMITH FEIMARKITHI           170.00         21004-2100EF 1004737- DURGAN TO LADYSMITH FEIMARKITHI           170.00         21004-2100EF 1004737- DURGAN TO APPROVED TAXI RANK IN DARDNI DIGTET AND RETURN           170.00         21004-2100C 1004737- DURGAN TO APPROVED TAXI RANK IN MARDNI DIRECT AND ALONG R102 TO CASES INTO AND ALONG N3 TO DURGAN, INTO AND ALONG R265 VAD APANALL TO RTO, INTO AND ALONG R102 TO R258 INTO AND ALONG R102 NO AND ALONG R103 NO AND ALONG R103 NO ALONG R1	12.7	FROM CRABBE	STREET TAXI RANK LEFT INTO OSBORI		
<ul> <li>FOOM CHARGE STREET TWI PLANK, INTO OSGORINE STREET INTO FIRST A VENUE, JOIN PROCEED ADD, UMGENI ROAD INTO LEOPOLD STREET, JOIN AND RETURN.</li> <li>RETURN.</li> <li>RETURN.</li></ul>		ROAD, LEFT INT	O UMGENI ROAD, RIGHT INTO LEOPOL	D STREET, RIGHT INTO WARWICK AVENUE, R	
<ul> <li>NA AND PROCED ALONG NS, FROM NS ONTO R103 AT COLLENSO JOIN N11 INTO LADYSMITH AND TURN AT QUEEN STREET TO LADYSMITH TAKE FAND AND EVENS.</li> <li>RETURN.</li> <li>RETURN.</li></ul>	12.8	21004R2100BF10	0049739 - DURBAN TO LADYSMITH/ EMM	IAMBITHI	
<ul> <li>FROM LADYSMITH TAXI RANK INTO QUEEN STREET. INTO NYI. INTO AND ALONG R13. JOIN IS AT COLENSO, INTO AND ALONG N3 TO DURBAN, IS OLD RADK TO DURBAN. IS OLD RADK TO AND ALONG R742. DURBAN TO AMPROVED TAXI RANK IN MANDIN DIRECT AND RETURN</li> <li>ROUTE: FROM CARTINICIENT FLATS TAXI RANK INTO UNGENI ROAD TURN INTO ARGYLE ROAD AND JOIN M4 PROCEED TO N2 AT BALLITO, INTO A RADK INTO AND ALONG R122 NO RESENTED MANDAIN, INTO AND ALONG RMAI ROAD AND JOIN M4 PROCEED TO N2 AT BALLITO, INTO AND ALONG R122 NO RESENTED MANDAIN, INTO AND ALONG RMAI ROAD MANDIN INTO AND ALONG R122 NO RESENTED MANDAIN, INTO AND ALONG RMAI ROAD RUMA, INTO AND ALONG R122 NO RASKI, INTO AND ALONG RMAI ROAD RUMA, INTO AND ALONG RMAI ROAD RUMA, INTO AND ALONG R122 NA DARNALL INTO AND ALONG RMAI ROAD RUMA RUMA ROAD RUMA ROAD RUMA RUMA ROAD RUMA RUMA RUMA ROAD RUMA RUMA ROAD RUMA RUMA ROAD RUMA RUMA R</li></ul>		N3 AND PROCE			
<ul> <li>FROM APPROVED TAXI RANK IN DURBAN TO APPROVED TAXI RANK IN MANDINI DIRECT AND RETURN</li> <li>FROM APPROVED TAXI RANK INT DURBAN TO APPROVED TAXI RANK IN MANDINI DIRECT AND RETURN</li> <li>ROUTE: FROM CARTWRIGHT FLATS TAXI RANK INTO UNGEN ROAD TURN INTO ARGYLE ROAD AND JOIN MA PROCEED TO N2 AT BALLITO. INTO A ALONG RUS YUNT DASA. INTO AND ALONG RUS YUN DARAMI.</li> <li>RETURN TO JAMINI TAXI RANK INTO AND ALONG RAY THE MANDINI TAXI RANK AND RETURN.</li> <li>RETURN TRIP.</li> <li>ROUTE: FROM MANDINI TAXI RANK INTO AND ALONG MAIN ROAD FROM AMATIKULU, INTO R258, INTO AND ALONG RUS YUA DARNALLI INTO AND ALONG MAIN ROAD.</li> <li>RETURN TRIP.</li> <li>ROUTE: FROM MANDINI TAXI RANK INTO AND ALONG MAIN ROAD FROM AMATIKULU, INTO R258, INTO AND ALONG RUS YUA DARNALLI INTO AND ALONG RUS YUA DARNAL YUA WALANA RAK.</li> <li>12104R2100F510049737 - DURBAN TO NEWCASTLE</li> <li>PROM CARBE STREET TING UMARKICA KAVELIR, BIGHT INTO ALICE STREET, INTO ALBERT STREET TO CARTWRIGHT FLATS TAXI RANK.</li> <li>12104R2100F510049737 - DURBAN TO STREET, INTO ANLLES ATREET, INTO ALBERT STREET, INTO ALLEN STREET, INTO AND ALONG N11, INTO AND ALONG M111, INTO AND ALONG M111, INTO AND ALONG M1 TO APPROVED TAXI RANK IN DURBAN, INTO CHEER, INTO KIRLAND STREET, INTO ALLEN STREET, INTO AND ALONG M111, INTO AND ALONG M1111, INTO AND ALONG M111, INT</li></ul>		FROM LADYSMI			
<ul> <li>ALONG R2 UNTLR245, INTO AND ALONG R245 VIA DARNALL TO R102, INTO AND ALONG R102 TO R258 INTO MANDINI, INTO AND ALONG MAIN ROA MANDINI TO AMATINUU RANKINO AT THE MANDINI TAXI RANK AND RETURN.</li> <li>RETURN TRIP.</li> <li>ROUTE: FROM MANDINI TAXI RANK INTO AND ALONG MAIN ROAD FROM AMATIKULU, INTO R258, INTO AND ALONG R102 VIA DARNALL INTO AND ALONG R246, INTO AZ JUM AT BALLITO, PROCEED ALONG MA TO DURBAN, RICHT INTO RABCYLE ROAD, LEFT INTO UMBENI ROAD, RICHT INTO LEOPOLD STREET, RICHT INTO WARVICK AVENUE, RIGHT INTO ALOES STREET, LETT INTO ALBERT STREET TO CARTWRIGHT FLATS TAXI RANK.</li> <li>12.10 210047201051004737. DURBAN TO RIVER/ASTLE</li> <li>FROM CRABBE STREET TAXI RANK, INTO OSBIONE STREET, INTO FIRST AVENUE INTO EPSOME ROAD AND TURN INTO ALED STREET. INTO ALONG NAND PROCEED TO R103 AT COLEMSO INTO AND ALONG R103, INTO AND ALONG R111 TO NEWCASTLE. TURN INTO ALED STREET. INTO ALONG NAND PROCEED TO R103 AT COLEMSO INTO AND ALONG R103, INTO AND ALONG R111 INTO ALLEN STREET. INTO ALLEN STREE</li></ul>	12.9	FROM APPROVE	ED TAXI RANK IN DURBAN TO APPROVE	ED TAXI RANK IN MANDINI DIRECT AND RETUR	RN
ROUTE: FROM MANDINI TAXI RANK INTO AND ALONG MAIN ROAD FROM AMATIKULU, INTO R258, INTO AND ALONG R102 VIA DARNALL INTO AND ALONG R245, INTO N2, JOIN MA AT BALLITO, PROCEED ALONG MA TO DURBAN, RICHT INTO ARQYLE ROAD, LEFT INTO UNGENI ROAD, RICHT INTO LEOPOLD STREET, RGINT MOT WARRINGK AVENUE, RICHT INTO ALCE STREET TO CARTWRIGHT FLATS TAXI RANK. 12.10 21004R2100F30049737 - DURBAN TO NEWCASTLE FROM CRABBE STREET TAXI RANK. INTO OSGORNE STREET, INTO PRST AVENUE INTO PRSOME ROAD AND TURN INTO LEOPOLD STREET, RICHT ALONG NO AND PROCEED TO RIGG AT COLENSO INTO AND ALONG R103, INTO AND ALONG N11 TO NEWCASTLE, TURN INTO ALDEN STREET, INTO ALONG NO AND PROCEED TO RIGG AT COLENSO INTO AND ALONG R103, INTO AND ALONG N11 TO NEWCASTLE, TURN INTO ALLEN STREET, INTO KIRKLAND STREET, VOORTREKKER STREET TO NEWCASTLE TAXI RANK RANG RETURN. RETURN FROM INGASTLE TAXI RANK INTO AND ALONG NSTO DURBAN, INTO OLD DUTCH ROAD, ALICE STREET 12.11 21004R22027010049750 - DURBAN TO STRANGER FORMADO TRIP. ROUTE: FROM KONG NTO AND ALONG NSTO DURBAN, INTO AND ALONG N11, INTO AND ALON		ALONG N2 UNTI	L R245, INTO AND ALONG R245 VIA DAF	RNALL TO R102, INTO AND ALONG R102 TO R2	
<ul> <li>ALONG R245, INTO N2, JOIN M4 TEALITO, PROCEED ALONG M4 TO DURBAN, RICHT INTO ARQ'LE ROAD, LEFT INTO UNDERN ROAD, LEFT INTO ALDERT STREET TO CARTWRIGHT FLATS TAXI RANK.</li> <li>12.10 21004R2100F510049737 - DURBAN TO NEWCASTLE</li> <li>FROM CRABBE STREET TAXI RANK, INTO OSBORNE STREET, INTO FIRST AVENUE INTO EPSOME ROAD AND TURN INTO LEOPOLD STREET, INTO, ALONG R103, INTO AND ALONG R11, INTO AND ALONG</li></ul>		RETURN TRIP.			
FROM CRABBE STREET TAXI RANK, INTO OSBORNE STREET, INTO FIRST AVENUE INTO EPSOME ROAD AND TURN INTO LEOPOLD STREET, INTO ALONG NS AND PROCEED TO RIGS AT COLENSO INTO AND ALONG RIGS, INTO AND ALONG MIT O NEWCASTLE, TURN INTO ALLEN STREET, INTO KIRKLAND STREET, VOORTHEEKKER STREET TO NEVGASTLE TAXI RANK AND RETURN. RETURN FROM NEWCASTLE TAXI RANK INTO VOORTREKKER STREET, INTO KIRKLAND STREET, INTO ALLEN STREET, INTO AND ALONG N11, INTO AND ALONG N3 TO DURBAN, INTO OLD DUTCH ROAD, ALICE STREET FROM APPROVED TAXI RANK IN DURBAN TO APPROVED TAXI RANK IN STANGER DIRECT AND RE TURN FORWAPPROVED TAXI RANK IN DURBAN TO APPROVED TAXI RANK IN STANGER DIRECT AND RE TURN FORWAPPROVED TAXI RANK IN DURBAN TO APPROVED TAXI RANK IN STANGER DIRECT AND RE TURN FORWAPPROVED TAXI RANK IN DURBAN TO APPROVED TAXI RANK IN STANGER DIRECT AND RE TURN FORWAPPROVED TAXI RANK IN DURBAN TO APPROVED TAXI RANK IN STANGER DIRECT AND RE TURN ROUTE: FROM CARTWRIGHT FLATS TAXI RANK INTO UMGEN ROAD TURN INTO ARGYLE ROAD AND JOIN M4, INTO AND ALONG M4, INTO R214 VIA UMHLALI, JOIN TR02 VIA SHAKASKRAAL TURN INTO CHIEF ALBERT LUTHULI STREET LITTO BALCOMBE ROAD, RIGHT INTO END ALONG M4, INTO R214 VIA UMHLALI, JOIN TR02 VIA SHAKASKRAAL TURN INTO CHIEF ALBERT LUTHULI STREET, JOIN THE R102 VIA SHAKASKR ROUTE: FROM KWADUKUZA / STANGER TAXI RANK INTO BALCOMBE ROAD, INTO CHIEF ALBERT LUTHULI STREET, JOIN THE R102 VIA SHAKASKR INTO R214 VIA UMHLALI, INTO AND ALONG M4 TO DURBAN, INTO ARGYLE ROAD, LEFT INTO UMGENI ROAD, RIGHT INTO LEOPOLD STREET, RIGHT INTO WARWICK AVENUE, RIGHT INTO ALICE STREET LEFT INTO ARGYLE ROAD, LEFT INTO UMGENI ROAD, RIGHT INTO ALICE STREET FROM CARTWRIGHT FLATS TAXI RANK IN DURBAN TO APPROVED TAXI RANK IN MKUZE DIRECT AND RETURN. FROM CARTWRIGHT FLATS RANK INTO UMGENI ROAD, RIGHT INTO AND ALONG R0, JOIN M4 PROCEED TO N2 AT BALLITO, INTO AND ALONG M4 TO DURBAN, RIGHT INTO ANUZE ROAD, LEFT INTO UMGENI ROAD, RIGHT INTO AND ALONG R0, JOIN M4		ALONG R245, IN	TO N2, JOIN M4 AT BALLITO, PROCEED	ALONG M4 TO DURBAN, RIGHT INTO ARGYLE	ROAD, LEFT INTO UMGENI ROAD, RIGHT INTO
<ul> <li>ALONG NS AND PROCEED TO RIGS AT COLENSO INTO AND ALONG R103, INTO AND ALONG N11 TO NEWCASTLE, TURN INTO ALLEN STREET, INTO KIRKLAND STREET, VOORTREKKER STREET TO NEWCASTLE TAXI RANK AND RETURN.</li> <li>RETURN</li> <li>RETURN</li> <li>RADIN NEWCASTLE TAXI RANK INTO VOORTREKKER STREET, INTO KIRKLAND STREET, INTO ALLEN STREET, INTO AND ALONG N11, INTO AND ALING STREET, INTO ALLEN STREET, INTO AND ALONG N11, INTO AND ALING N11, INTO AND ALONG AVENUE, RIGHT INTO ALGE STREET, INTO ALBERT STREET, INTO ALBERT STAYL RANK.</li> <li>12.12</li> <li>1</li></ul>	12.10				
FROM NEWCASTLE TAXI RANK INTO VOORTREKKER STREET, INTO KIRKLAND STREET, INTO ALLEN STREET, INTO AND ALONG N11, INTO AND PPROVED TAXI RANK IN STANGER DIRECT AND RE TURN         ROUTE: FROM CARTWRIGHT FLATS TAXI RANK INTO UMGENI ROAD TURN INTO ARGYLE ROAD AND JOIN M4, INTO AND ALONG M4, INTO R214 VIA UMHLALI, JOIN RIQU VIA SHAKASKRAAL TURN INTO CHIEF ALBERT LUTHULI STREET INTO BALCOMBE ROAD TO KWA DUKUZA/STANGER TAXI RANK AND RETURN.         RETURN TRIP.       ROUTE: FROM KWADUKUZA / STANGER TAXI RANK INTO BALCOMBE ROAD, INTO CHIEF ALBERT LUTHULI STREET, JOIN THE R102 VIA SHAKASKR, INTO R214 VIA UMHLALI, JINTO AND ALONG M4 TO DURBAN, INTO ARGYLE ROAD, LEFT INTO UMGENI ROAD, RIGHT INTO LEOPOLD STREET, RIGH INTO ARGYLE ROAD, LEFT INTO UMGENI ROAD, RIGHT INTO ALCE STREET LEFT INTO ALBERT STREET, INTO CARRWRIGHT FLATS TAXI RANK.         12.12       210042206L500049749 - DURBAN TO MENDE       STREET, INTO CARRY ROAD, JOINT MA ROAD, INTO AND ALONG R01, LETTIN TAXI RANK.         12.12       21024206L500049749 - DURBAN TO APPROVED TAXI RANK IN MKUZE DIRECT AND RETURN.       FROM APPROVED TAXI RANK INTO UMGENI ROAD, TURN INTO ARGYLE ROAD AND JOIN M4 PROCEED TO N2 AT BALLITO, INTO AND APPROVED TAXI RANK AND RETURN.         FROM MARDZE TAXI RANK IND UMBAN TO APPROVED TAXI RANK IN MKUZE DIRECT AND RETURN.       FROM APPROVED TAXI RANK INTO ARGALE AVENUE / STANGAND RETURN.         FROM MKUZE TAXI RANK INTO AGLE AVENU		ALONG N3 AND	PROCEED TO R103 AT COLENSO INTO	AND ALONG R103, INTO AND ALONG N11 TO N	
FROM APPROVED TAXI RANK IN DURBAN TO APPROVED TAXI RANK IN STANGER DIRECT AND RE TURN FORWARD TRIP.           ROUTE: FROM CARTWRIGHT FLATS TAXI RANK INTO UMGENI ROAD TURN INTO ARGYLE ROAD AND JOIN M4, INTO AND ALONG M4, INTO R214 VIA UMHLALI, JOIN R102 VIA SHAKASKRAAL TURN INTO CHIEF ALBERT LUTHULI STREET INTO BALCOMBE ROAD TO KWA DUKUZA/STANGER TAXI RAN AND RETURN.           RETURN TRIP.         ROUTE: FROM KWADUKUZA / STANGER TAXI RANK INTO BALCOMBE ROAD, INTO CHIEF ALBERT LUTHULI STREET, JOIN THE R102 VIA SHAKASKRA INTO R214 VIA UMHLALI, INTO AND ALONG M4 TO DURBAN, INTO ARGYLE ROAD, LEFT INTO UMGENI ROAD, RIGHT INTO LEOPOLD STREET, RIGH INTO WARWICK AVENUE, RIGHT INTO ALICE STREET LEFT INTO ARGYLE ROAD, LEFT INTO UMGENI ROAD, RIGHT INTO ALCOLOS TREET, RIGH INTO WARWICK AVENUE, RIGHT INTO ALICE STREET LEFT INTO ALBERT STREET, INTO CARTWRIGH TEATS TAXI RANK.           12.12         21004R2206L300049749 - DURBAN TO APPROVED TAXI RANK IN MUZE DIRECT AND RETURN.           FROM APPROVED TAXI RANK INTO BABAN TO APPROVED TAXI RANK IN MUZE DIRECT AND RETURN.           RETURN           RETURN           ROM KUZZE TAXI RANK INTO EAGLE AVENUE, INTO MAIN ROAD, INTO AND ALONG N2, JOIN M4 AT BALLITO, PROCEED ALONG M4 TO DURBAN, RIGHT INTO ARGYLE ROAD, LEFT INTO UMGENI ROAD. RIGHT INTO LEOPOLD STREET, RIGHT INTO WARWICK AVENUE, RIGHT INTO ALICE STREE LEFT INTO ALBERT STREET TO CARTWRIGHT FLATS TAXI RANK.           12.13         2100472205Y10049743 - DURBAN TO MELMOTH           FROM MKUZZE TAXI RANK INTO EAGLE AVENUE, INTO MAIN ROAD, RICHT INTO ARGYLE ROAD LONG M4 TO DURBAN, RIGHT INTO ARGYLE ROAD, LEFT INTO UMGENI ROAD. RIGHT INTO LEOPOLD STREET, RIGHT INTO WARWICK AVENUE, RIGHT INTO ALCE STREE LEFT INTO ALBERT STREET TAXI RANK, INTO MAIN ROAD,		FROM NEWCAS R103, JOIN N3 A	T COLENSO, INTO AND ALONG N3 TO D		
UMHLALL, JOIN P102 VIA SHAKASKRAAL TURN INTO CHIEF ALBERT LUTHULI STREET INTO BALCOMBE ROAD TO KWA DUKUZA/STANGER TAXI RAN AND RETURN.           RETURN         RETURN           RETURN         RETURN           RETURN         RETURN           ROUTE: FROM KWADUKUZA / STANGER TAXI RANK INTO BALCOMBE ROAD, INTO CHIEF ALBERT LUTHULI STREET, JOIN THE R102 VIA SHAKASKR, INTO R214 VIA UMHLALI, INTO AND ALONG M4 TO DURBAN, INTO ARGYLE ROAD, LEFT INTO UMGENI ROAD, RIGHT INTO LEOPOLD STREET, RIGH INTO WARWICK AVENUE, RIGHT INTO ALUCE STREET LEFT INTO ALBERT STREET, INTO CARTWRIGHT FLATS TAXI RANK.           12.12         21004R2206LS00049749 - DURBAN TO MKUZE FROM APPROVED TAXI RANK IN DURBAN TO APPROVED TAXI RANK IN MKUZE DIRECT AND RETURN.           FROM CARTWRIGHT FLATS TAXI RANK INTO UMGENI ROAD TURN INTO ARGYLE ROAD AND JOIN M4 PROCEED TO N2 AT BALLITO, INTO AND ALON NZ RIGHT INTO MKUZE MAIN ROAD, INTO EAGLE AVENUE, INTO MAIN ROAD, INTO AND ALONG N2, JOIN M4 AT BALLITO, PROCEED ALONG M4 TO DURBAN, RIGHT INTO ARGYLE ROAD, LEFT INTO UMGENI ROAD, RIGHT INTO LEOPOLD STREET, RIGHT INTO WARWICK AVENUE, RIGHT INTO ALICE STREET LEFT INTO ALBERT STREET TO CARTWRIGHT FLATS TAXI RANK.           12.13         21004R2206V410049743 - DURBAN TO MELMOTH FROM CRABBE STREET TAXI RANK, IND UMGENI ROAD, RIGHT INTO LEOPOLD STREET, RIGHT INTO ARGYLE ROAD JOIN M4 PROCEED TO AT BALLITO, INTO AND ALONG N2 TO R66, INTO AND ALONG R66 TO MELMOTH, INTO AND VICTORIA STREET TO MELMOTH TAXI RANK AND RETURN.           FROM MELMOTH TAXI RANK INTO VICTORIA STREET, INTO OND ALONG R66 TO MELMOTH, INTO AND ALONG N2, JOIN M4 AT BALLITO; PROCEED ALONG M4 TO DURBAN, RIGHT INTO ARGYLE ROAD, LEFT INTO UMGENI ROAD, RIGHT INTO LEOPOLD STREET, RIGHT IN TO WARWICK AVENUE, RIGHT INTO ALI STREET	12.11	FROM APPROVE	ED TAXI RANK IN DURBAN TO APPROVE	D TAXI RANK IN STANGER DIRECT AND RE TO	JRN
ROUTE: FROM KWADUKUZA / STANGER TAXI RANK INTO BALCOMBE ROAD, INTO CHIEF ALBERT LUTHULI STREET, JOIN THE R102 VIA SHAKASKR, INTO R214 VIA UMHLALI, INTO AND ALONG M4 TO DURBAN, INTO ARGYLE ROAD, LEFT INTO UMGENI ROAD, RIGHT INTO LEOPOLD STREET, RIGH INTO WARWICK AVENUE, RIGHT INTO ALICE STREET LEFT INTO ARGYLE ROAD, LEFT INTO CARTWRIGHT FLATS TAXI RANK. 12.12 21004R2206L30049749 - DURBAN TO MKUZE FROM APPROVED TAXI RANK IN DURBAN TO APPROVED TAXI RANK IN MKUZE DIRECT AND RETURN. FROM CARTWRIGHT FLATS TAXI RANK INTO UMGENI ROAD TURN INTO ARGYLE ROAD AND JOIN M4 PROCEED TO N2 AT BALLITO, INTO AND ALON N2 RIGHT INTO MKUZE MAIN ROAD, INTO EAGLE AVENUE TO MKUZE TAXI RANK AND RETURN. RETURN RETURN RETURN FROM MKUZE TAXI RANK INTO EAGLE AVENUE, INTO MAIN ROAD, INTO AND ALONG N2, JOIN M4 AT BALLITO, PROCEED ALONG M4 TO DURBAN, RIGHT INTO ARGYLE ROAD, LEFT INTO UMGENI ROAD, RIGHT INTO LEOPOLD STREET, RIGHT INTO WARWICK AVENUE, RIGHT INTO ALICE STREET LEFT INTO ALBERT STREET TO CARDY HRIGHT FLATS TAXI RANK. 12.13 21004R2206Y10049743 - DURBAN TO MEMOTH FROM APPROVED TAXI RANK, LEFT INTO OSBORNE, INTO FIRST AVENUE / STAMFORDHILL ROAD INTO ARGYLE ROAD JOIN M4 PROCEED TO AT BALLITO, INTO AND ALONG N2 TO R66, INTO AND ALONG R66 TO MELMOTH, INTO AND VICTORIA STREET TO MELMOTH AT BALLITO, INTO AND ALONG N2 TO R66, INTO AND ALONG R66 TO MELMOTH, INTO AND VICTORIA STREET TO MELMOTH TAXI RANK AND RETUF RETURN FROM MELMOTH TAXI RANK INTO VICTORIA STREET, INTO JUNGENI ROAD, RIGHT INTO LEOPOLD STREET, RIGHT INTO ARGYLE ROAD JOIN M4 PROCEED TO AT BALLITO, INTO AND ALONG N2 TO R66, INTO AND ALONG R66 TO MELMOTH, INTO AND ALONG N2, JOIN M4 AT BALLITO; PROCEED ALONG M4 TO DURBAN, RIGHT INTO ALBERT STREET, INTO UMGENI ROAD, TO CRABBE STREET TAXI RANK. 12.14 21004R22071101049740 - DURBAN TO APPROVED TAXI RANK ING OSBORNE STREET, INTO AND ALONG RC4A EVENUE, RIGHT INTO A DI OSBORNE STREET, RIGHT INTO ALBERT STREET, RIGHT INTO ALDONG ROAD R102 TO DURBAN, RIGHT INTO ALBERT STREET, INTO UMGENI ROAD TO CRABBE STREET TAXI RANK. 12.14 21004R220711P		UMHLALI, JOIN F			
<ul> <li>INTO R214 VIA UMHLALI, INTO AND ALONG M4 TO DURBAN, INTO ARGYLE ROAD, LEFT INTO UMGENI ROAD, RIGHT INTO LEOPOLD STREET, RIGHT INTO WARWICK AVENUE, RIGHT INTO ALICE STREET LEFT INTO ALBERT STREET, INTO CARTWRIGHT FLATS TAXI RANK.</li> <li>12.12 21004R2206LS00049749 - DURBAN TO MKUZE FROM APPROVED TAXI RANK IN DURBAN TO APPROVED TAXI RANK IN MKUZE DIRECT AND RETURN.</li> <li>FROM CARTWRIGHT FLATS TAXI RANK INTO UMGENI ROAD TURN INTO ARGYLE ROAD AND JOIN M4 PROCEED TO N2 AT BALLITO, INTO AND ALON N2 RIGHT INTO MKUZE MAIN ROAD, INTO EAGLE AVENUE TO MKUZE TAXI RANK AND RETURN.</li> <li>RETURN</li> <li>FROM MKUZE TAXI RANK INTO EAGLE AVENUE, INTO MAIN ROAD, INTO AND ALONG N2, JOIN M4 AT BALLITO, PROCEED ALONG M4 TO DURBAN, RIGHT INTO ARGYLE ROAD, LEFT INTO UMGENI ROAD, RIGHT INTO LEOPOLD STREET, RIGHT INTO WARWICK AVENUE, RIGHT INTO ALICE STREET LEFT INTO ALBERT STREET TO CARTWRIGHT FLATS TAXI RANK.</li> <li>12.13 21004R2206Y410049743 - DURBAN TO MELMOTH FROM APPROVED TAXI RANKS IN DURBAN TO APPROVED TAXI RANK IN MELMOTH DIRECT AND RETURN.</li> <li>FROM CRABBE STREET TAXI RANK, LEFT INTO OSBORNE, INTO FIRST AVENUE / STAMFORDHILL ROAD INTO ARGYLE ROAD JOIN M4 PROCEED TO AT BALLITO, INTO AND ALONG N2 TO R66, INTO AND ALONG R66 TO MELMOTH, INTO AND VICTORIA STREET TO MELMOTH TAXI RANK AND RETURN</li> <li>FROM MELMOTH TAXI RANK INTO VICTORIA STREET, INTO AND ALONG R66 TO MELMOTH, INTO AND VICTORIA STREET TO MELMOTH TAXI RANK AND RETUR RETURN</li> <li>FROM MELMOTH TAXI RANK INTO VICTORIA STREET, INTO AND ALONG R66, INTO AND ALONG N2, JOIN M4 AT BALLITO; PROCEED ALONG M4 TO DURBAN, RIGHT INTO ALBERT STREET, INTO UMGENI ROAD, RIGHT INTO LEOPOLD STREET, RIGHT IN TO WARWICK AVENUE, RIGHT INTO ALI STREET, LEFT INTO ALBERT STREET, INTO UMGENI ROAD, RIGHT INTO LEOPOLD STREET, RIGHT INTO WARWICK AVENUE, RIGHT INTO ALI STREET, LEFT INTO ALBERT STREET, INTO UMGENI ROAD, RIGHT INTO LEOPOLD STREET, RIGHT INTO WARWICK AVENUE, RIGHT INTO ALI STREET, LEFT INTO ALBERT STREET TAXI RANK, INTO OS</li></ul>		RETURN TRIP.			
<ul> <li>FROM APPROVED TAXI RANK IN DURBAN TO APPROVED TAXI RANK IN MKUZE DIRECT AND RETURN.</li> <li>FROM CARTWRIGHT FLATS TAXI RANK INTO UMGENI ROAD TURN INTO ARGYLE ROAD AND JOIN M4 PROCEED TO N2 AT BALLITO, INTO AND ALON N2 RIGHT INTO MKUZE MAIN ROAD, INTO EAGLE AVENUE TO MKUZE TAXI RANK AND RETURN.</li> <li>RETURN</li> <li>FROM MKUZE TAXI RANK INTO EAGLE AVENUE, INTO MAIN ROAD, INTO AND ALONG N2, JOIN M4 AT BALLITO, PROCEED ALONG M4 TO DURBAN, RIGHT INTO ARGYLE ROAD, LEFT INTO UMGENI ROAD, RIGHT INTO LEOPOLD STREET, RIGHT INTO WARWICK AVENUE, RIGHT INTO ALICE STREET LEFT INTO ALBERT STREET TO CARTWRIGHT FLATS TAXI RANK.</li> <li>12.13 21004R22005Y410049743 - DURBAN TO MELMOTH FROM APPROVED TAXI RANK IN MELMOTH DIRECT AND RETURN.</li> <li>FROM CRABBE STREET TAXI RANK, LEFT INTO OSBORNE, INTO FIRST AVENUE / STAMFORDHILL ROAD INTO ARGYLE ROAD JOIN M4 PROCEED TO AT BALLITO, INTO AND ALONG R66, INTO AND ALONG R66 TO MELMOTH, INTO AND VICTORIA STREET TO MELMOTH TAXI RANK AND RETUR</li> <li>RETURN</li> <li>FROM MELMOTH TAXI RANK INTO VICTORIA STREET, INTO AND ALONG R66 TO MELMOTH, INTO AND ALONG N2, JOIN M4 AT BALLITO; PROCEED ALONG M4 TO DURBAN, RIGHT INTO ARGYLE ROAD, LEFT INTO UMGENI ROAD, RIGHT INTO LEOPOLD STREET, RIGHT IN TO WARWICK AVENUE, RIGHT INTO ALI STREET, LEFT INTO ARGYLE ROAD, LEFT INTO UMGENI ROAD, RIGHT INTO LEOPOLD STREET, RIGHT IN TO WARWICK AVENUE, RIGHT INTO ALI STREET, LEFT INTO ARGYLE ROAD, LEFT INTO UMGENI ROAD, RIGHT INTO LEOPOLD STREET, RIGHT IN TO WARWICK AVENUE, RIGHT INTO ALI STREET, LEFT INTO ARGYLE ROAD, LEFT INTO UMGENI ROAD, RIGHT INTO LEOPOLD STREET, RIGHT IN TO WARWICK AVENUE, RIGHT INTO ALI STREET, LEFT INTO ARGYLE ROAD, LEFT INTO UMGENI ROAD, RIGHT INTO LEOPOLD STREET, RIGHT IN TO WARWICK AVENUE, RIGHT INTO ALI STREET, LEFT INTO UMGENI ROAD, RIGHT INTO ALONG ROAD, RIGHT INTO ALGONG TAXI RANK IN DURBAN TO APPROVED TAXI RANK IN GINGINDLOVU</li> <li>FROM APPROVED TAXI RANK IN DURBAN TO APPROVED TAXI RANK IN GINGINDLOVU UIRECT AND RETURN</li></ul>		INTO R214 VIA L	IMHLALI , INTO AND ALONG M4 TO DUR	BAN, INTO ARGYLE ROAD, LEFT INTO UMGEN	II ROAD, RIGHT INTO LEOPOLD STREET, RIGHT
<ul> <li>N2 RIGHT INTO MKUZE MAIN ROAD, INTO EAGLE AVENUE TO MKUZE TAXI RANK AND RETURN.</li> <li>RETURN</li> <li>FROM MKUZE TAXI RANK INTO EAGLE AVENUE, INTO MAIN ROAD, INTO AND ALONG N2, JOIN M4 AT BALLITO, PROCEED ALONG M4 TO DURBAN, RIGHT INTO ARGYLE ROAD, LEFT INTO UMGENI ROAD, RIGHT INTO LEOPOLD STREET, RIGHT INTO WARWICK AVENUE, RIGHT INTO ALICE STREET LEFT INTO ALBERT STREET TO CARTWRIGHT FLATS TAXI RANK.</li> <li>12.13 21004R2206Y410049743 - DURBAN TO MELMOTH FROM APPROVED TAXI RANKS IN DURBAN TO APPROVED TAXI RANK IN MELMOTH DIRECT AND RETURN.</li> <li>FROM CRABBE STREET TAXI RANK, LEFT INTO OSBORNE, INTO FIRST AVENUE / STAMFORDHILL ROAD INTO ARGYLE ROAD JOIN M4 PROCEED TO AT BALLITO, INTO AND ALONG N2 TO R66, INTO AND ALONG R66 TO MELMOTH, INTO AND VICTORIA STREET TO MELMOTH TAXI RANK AND RETURN</li> <li>FROM MELMOTH TAXI RANK INTO VICTORIA STREET, INTO AND ALONG R66, INTO AND ALONG N2, JOIN M4 AT BALLITO; PROCEED ALONG M4 TO DURBAN, RIGHT INTO ARGYLE ROAD, LEFT INTO UMGENI ROAD, RIGHT INTO LEOPOLD STREET, RIGHT IN TO WARWICK AVENUE, RIGHT INTO ALI STREET, LEFT INTO ALBERT STREET, INTO UMGENI ROAD TO CRABBE STREET TAXI RANK.</li> <li>12.14 21004R22071P10049740 - DURBAN TO GINGINDLOVU</li> <li>FROM APPROVED TAXI RANK IN DURBAN TO APPROVED TAXI RANK IN GINGINDLOVU DIRECT AND RETURN</li> <li>FORWARD TRIP ROUTE: FROM CRABBE STREET TAXI RANK, INTO OSBORNE STREET, INTO FIRST AVENUE / STAMFORDHILL ROAD INTO ARGYLE ROAD JOIN M4 PROCEED TO N2 AT BALLITO, PROCEED ALONG THE N2 TO R258, INTO AND ALONG R258, INTO AND ALONG ROAD R102 TO MAIN STREET, GINGINDLOVU, CONTINUE ALONG MAIN STREET TO GINGINDLOVU DIRECT AND RETURN.</li> <li>RETURN TRIP ROUTE: FROM GRABBE STREET TAXI RANK, INTO MAIN STREET, INTO FIRST AVENUE / STAMFORDHILL ROAD INTO ARGYLE ROAD JOIN MA PROCEED TO N2 AT BALLITO, PROCEED ALONG THE N2 TO R258, INTO AND ALONG R258, INTO AND ALONG ROAD R102 TO MAIN STREET, GINGINDLOVU, CONTINUE ALONG MAIN STREET TO GINGINDLOVU TAXI RANK AND RETURN.</li> <li>RETURN TRIP</li></ul>	12.12			D TAXI RANK IN MKUZE DIRECT AND RETURN	١.
<ul> <li>FROM MKUZE TAXI RANK INTO EAGLE AVENUE, INTO MAIN ROAD, INTO AND ALONG N2, JOIN M4 AT BALLITO, PROCEED ALONG M4 TO DURBAN, RIGHT INTO ARGYLE ROAD, LEFT INTO UMGENI ROAD, RIGHT INTO LEOPOLD STREET, RIGHT INTO WARWICK AVENUE, RIGHT INTO ALICE STREET</li> <li>12.13 21004R2206Y410049743 - DURBAN TO MELMOTH</li> <li>FROM APPROVED TAXI RANKS IN DURBAN TO APPROVED TAXI RANK IN MELMOTH DIRECT AND RETURN.</li> <li>FROM CRABBE STREET TAXI RANK, LEFT INTO OSBORNE, INTO FIRST AVENUE / STAMFORDHILL ROAD INTO ARGYLE ROAD JOIN M4 PROCEED TO AT BALLITO, INTO AND ALONG N2 TO R66, INTO AND ALONG R66 TO MELMOTH, INTO AND VICTORIA STREET TO MELMOTH TAXI RANK AND RETUR</li> <li>FROM MELMOTH TAXI RANK INTO VICTORIA STREET, INTO AND ALONG R66, INTO AND ALONG N2, JOIN M4 AT BALLITO; PROCEED ALONG M4 TO DURBAN, RIGHT INTO ALBERT STREET, INTO UMGENI ROAD, RIGHT INTO LEOPOLD STREET, RIGHT IN TO WARWICK AVENUE, RIGHT INTO ALI STREET, LEFT INTO ALBERT STREET, INTO UMGENI ROAD, RIGHT INTO LEOPOLD STREET, RIGHT IN TO WARWICK AVENUE, RIGHT INTO ALI STREET, LEFT INTO ALBERT STREET, INTO UMGENI ROAD TO CRABBE STREET TAXI RANK.</li> <li>12.14 21004R22071P10049740 - DURBAN TO GINGINDLOVU</li> <li>FROM APPROVED TAXI RANK IN DURBAN TO APPROVED TAXI RANK IN GINGINDLOVU DIRECT AND RETURN</li> <li>FORWARD TRIP ROUTE: FROM CRABBE STREET TAXI RANK, INTO OSBORNE STREET, INTO AND ALONG R258, INTO AND ALONG R0AD R102 TO MAIN STREET, OING MAIN STREET, OING MAIN STREET TO GINGINDLOVU TAXI RANK AND RETURN.</li> <li>RETURN TRIP ROUTE: FROM CRABBE STREET TAXI RANK, INTO OSBORNE STREET, INTO AND ALONG R258, INTO AND ALONG R0AD R102 TO MAIN STREET TO GINGINDLOVU TAXI RANK AND RETURN.</li> <li>RETURN TRIP ROUTE: FROM CRABBE STREET TAXI RANK, INTO OSBORNE STREET, INTO AND ALONG R258, INTO AND ALONG R0AD R102 TO MAIN STREET TO GINGINDLOVU TAXI RANK AND RETURN.</li> </ul>					PROCEED TO N2 AT BALLITO, INTO AND ALONG
RIGHT INTO ARGYLE ROAD, LEFT INTO UMGENI ROAD, RIGHT INTO LEOPOLD STREET, RIGHT INTO WARWICK AVENUE, RIGHT INTO ALICE STREET         12.13       21004R2206Y410049743 - DURBAN TO MELMOTH         FROM APPROVED TAXI RANKS IN DURBAN TO APPROVED TAXI RANK IN MELMOTH DIRECT AND RETURN.         FROM CRABBE STREET TAXI RANK, LEFT INTO OSBORNE, INTO FIRST AVENUE / STAMFORDHILL ROAD INTO ARGYLE ROAD JOIN M4 PROCEED TO         AT BALLITO, INTO AND ALONG N2 TO R66, INTO AND ALONG R66 TO MELMOTH, INTO AND VICTORIA STREET TO MELMOTH TAXI RANK AND RETURN         RETURN         FROM MELMOTH TAXI RANK INTO VICTORIA STREET, INTO AND ALONG R66, INTO AND ALONG R66, INTO AND ALONG N2, JOIN M4 AT BALLITO; PROCEED ALONG M4 TO DURBAN, RIGHT INTO ALGERT STREET, INTO UMGENI ROAD, RIGHT INTO LEOPOLD STREET, RIGHT IN TO WARWICK AVENUE, RIGHT INTO ALI         STREET, LEFT INTO ALBERT STREET, INTO UMGENI ROAD, RIGHT INTO LEOPOLD STREET, RIGHT IN TO WARWICK AVENUE, RIGHT INTO ALI         STREET, LEFT INTO ALBERT STREET, INTO UMGENI ROAD TO CRABBE STREET TAXI RANK.         12.14       21004R22071P10049740 - DURBAN TO GINGINDLOVU         FROM APPROVED TAXI RANK IN DURBAN TO APPROVED TAXI RANK IN GINGINDLOVU DIRECT AND RETURN         FORWARD TRIP ROUTE: FROM CRABBE STREET TAXI RANK, INTO OSBORNE STREET, INTO AND ALONG R258, INTO AND ALONG R0AD R102 TO MAIN STREET TO GINGINDLOVU DIRECT AND RETURN.         STREET, GINGINDLOVU, CONTINUE ALONG MAIN STREET TO GINGINDLOVU DIRECT AND RETURN         FORWARD TRIP ROUTE: FROM CRABBE STREET TAXI RANK, INTO OSBORNE STREET, INTO AND ALONG R258, INTO AND ALONG R0AD R102 TO MAIN STREET TO GINGINDLOVU TAXI RANK AND RETURN.					
FROM APPROVED TAXI RANKS IN DURBAN TO APPROVED TAXI RANK IN MELMOTH DIRECT AND RETURN. FROM CRABBE STREET TAXI RANK, LEFT INTO OSBORNE, INTO FIRST AVENUE / STAMFORDHILL ROAD INTO ARGYLE ROAD JOIN M4 PROCEED TO AT BALLITO, INTO AND ALONG N2 TO R66, INTO AND ALONG R66 TO MELMOTH, INTO AND VICTORIA STREET TO MELMOTH TAXI RANK AND RETURN RETURN FROM MELMOTH TAXI RANK INTO VICTORIA STREET, INTO AND ALONG R66, INTO AND ALONG N2, JOIN M4 AT BALLITO; PROCEED ALONG M4 TO DURBAN, RIGHT INTO ARGYLE ROAD, LEFT INTO UMGENI ROAD, RIGHT INTO LEOPOLD STREET, RIGHT IN TO WARWICK AVENUE, RIGHT INTO ALI STREET, LEFT INTO ALBERT STREET, INTO UMGENI ROAD, RIGHT INTO LEOPOLD STREET, RIGHT IN TO WARWICK AVENUE, RIGHT INTO ALI STREET, LEFT INTO ALBERT STREET, INTO UMGENI ROAD TO CRABBE STREET TAXI RANK. 12.14 21004R22071P10049740 - DURBAN TO GINGINDLOVU FROM APPROVED TAXI RANK IN DURBAN TO APPROVED TAXI RANK IN GINGINDLOVU DIRECT AND RETURN FORWARD TRIP ROUTE: FROM CRABBE STREET TAXI RANK, INTO OSBORNE STREET, INTO FIRST AVENUE / STAMFORDHILL ROAD INTO ARGYLE ROAD JOIN M4 PROCEED TO N2 AT BALLITO, PROCEED ALONG THE N2 TO R258, INTO AND ALONG R258, INTO AND ALONG ROAD R102 TO MAIN STREET, GINGINDLOVU, CONTINUE ALONG MAIN STREET TO GINGINDLOVU TAXI RANK AND RETURN. RETURN TRIP ROUTE: FROM GINGINDLOVU TAXI RANK INTO MAIN STREET, INTO AND ALONG R102, INTO AND ALONG R258, INTO N2, JOIN M4 AT BALLITO, PROCEED ALONG MA TO DURBAN, RIGHT INTO ARGYLE ROAD, LEFT INTO UMGENI ROAD, RIGHT INTO LEOPOLD STREET, RIGHT INTO ARGYLE ROAD, LEFT INTO UMGENI ROAD, RIGHT INTO LEOPOLD STREET, RIGHT INTO BALLITO, PROCEED ALONG MA TO DURBAN, RIGHT INTO ARGYLE ROAD, LEFT INTO UMGENI ROAD, RIGHT INTO LEOPOLD STREET, RIGHT INTO		RIGHT INTO ARC LEFT INTO ALBE	GYLE ROAD, LEFT INTO UMGENI ROAD, RT STREET TO CARTWRIGHT FLATS T	RIGHT INTO LEOPOLD STREET, RIGHT INTO V	
AT BALLITO, INTO AND ALONG N2 TO R66, INTO AND ALONG R66 TO MELMOTH, INTO AND VICTORIA STREET TO MELMOTH TAXI RANK AND RETUR RETURN FROM MELMOTH TAXI RANK INTO VICTORIA STREET, INTO AND ALONG R66, INTO AND ALONG N2, JOIN M4 AT BALLITO; PROCEED ALONG M4 TO DURBAN, RIGHT INTO ARGYLE ROAD, LEFT INTO UMGENI ROAD, RIGHT INTO LEOPOLD STREET, RIGHT IN TO WARWICK AVENUE, RIGHT INTO ALI STREET, LEFT INTO ALBERT STREET, INTO UMGENI ROAD TO CRABBE STREET TAXI RANK. 12.14 21004R22071P10049740 - DURBAN TO GINGINDLOVU FROM APPROVED TAXI RANK IN DURBAN TO APPROVED TAXI RANK IN GINGINDLOVU DIRECT AND RETURN FORWARD TRIP ROUTE: FROM CRABBE STREET TAXI RANK, INTO OSBORNE STREET, INTO FIRST AVENUE / STAMFORDHILL ROAD INTO ARGYLE ROAD JOIN M4 PROCEED TO N2 AT BALLITO, PROCEED ALONG THE N2 TO R258, INTO AND ALONG R258, INTO AND ALONG ROAD R102 TO MAIN STREET, GINGINDLOVU, CONTINUE ALONG MAIN STREET TO GINGINDLOVU TAXI RANK AND RETURN. RETURN TRIP ROUTE: FROM GINGINDLOVU TAXI RANK INTO MAIN STREET, INTO AND ALONG R102, INTO AND ALONG R258, INTO N2, JOIN M4 AT BALLITO, PROCEED ALONG MA TO DURBAN, RIGHT INTO MAIN STREET, INTO AND ALONG R102, INTO AND ALONG R258, INTO N2, JOIN M4 AT BALLITO, PROCEED ALONG MA TO DURBAN, RIGHT INTO MAIN STREET, INTO AND ALONG R102, INTO AND ALONG R258, INTO N2, JOIN M4 AT BALLITO, PROCEED ALONG MA TO DURBAN, RIGHT INTO MAIN STREET, INTO AND ALONG R102, INTO AND ALONG R258, INTO N2, JOIN M4 AT BALLITO, PROCEED ALONG MA TO DURBAN, RIGHT INTO MAIN STREET, INTO AND ALONG R102, INTO AND ALONG R258, INTO N2, JOIN M4 AT BALLITO, PROCEED ALONG MA TO DURBAN, RIGHT INTO MAIN STREET, INTO AND ALONG R102, INTO AND ALONG R258, INTO N2, JOIN M4 AT BALLITO, PROCEED ALONG MA TO DURBAN, RIGHT INTO ANGYLE ROAD, LEFT INTO UMGENI ROAD, RIGHT INTO LEOPOLD STREET, RIGHT INTO	12.13			ED TAXI RANK IN MELMOTH DIRECT AND RET	FURN.
FROM MELMOTH TAXI RANK INTO VICTORIA STREET, INTO AND ALONG R66, INTO AND ALONG N2, JOIN M4 AT BALLITO; PROCEED ALONG M4 TO DURBAN, RIGHT INTO ARGYLE ROAD, LEFT INTO UMGENI ROAD, RIGHT INTO LEOPOLD STREET, RIGHT IN TO WARWICK AVENUE, RIGHT INTO ALI STREET, LEFT INTO ALBERT STREET, INTO UMGENI ROAD TO CRABBE STREET TAXI RANK. 12.14 21004R22071P10049740 - DURBAN TO GINGINDLOVU FROM APPROVED TAXI RANK IN DURBAN TO APPROVED TAXI RANK IN GINGINDLOVU DIRECT AND RETURN FORWARD TRIP ROUTE: FROM CRABBE STREET TAXI RANK, INTO OSBORNE STREET, INTO FIRST AVENUE / STAMFORDHILL ROAD INTO ARGYLE ROAD JOIN M4 PROCEED TO N2 AT BALLITO, PROCEED ALONG THE N2 TO R258, INTO AND ALONG R258, INTO AND ALONG R0AD R102 TO MAIN STREET, GINGINDLOVU, CONTINUE ALONG MAIN STREET TO GINGINDLOVU TAXI RANK AND RETURN. RETURN TRIP ROUTE: FROM GINGINDLOVU TAXI RANK INTO MAIN STREET, INTO AND ALONG R102, INTO AND ALONG R258, INTO N2, JOIN M4 AT BALLITO, PROCEED ALONG M4 TO DURBAN, RIGHT INTO ARGYLE ROAD, LEFT INTO UMGENI ROAD, RIGHT INTO LEOPOLD STREET, RIGHT INTO					
DURBAN, RIGHT INTO ARGYLE ROAD, LEFT INTO UMGENI ROAD, RIGHT INTO LEOPOLD STREET, RIGHT IN TO WARWICK AVENUE, RIGHT INTO ALI STREET, LEFT INTO ALBERT STREET, INTO UMGENI ROAD TO CRABBE STREET TAXI RANK. 12.14 21004R22071P10049740 - DURBAN TO GINGINDLOVU FROM APPROVED TAXI RANK IN DURBAN TO APPROVED TAXI RANK IN GINGINDLOVU DIRECT AND RETURN FORWARD TRIP ROUTE: FROM CRABBE STREET TAXI RANK, INTO OSBORNE STREET, INTO FIRST AVENUE / STAMFORDHILL ROAD INTO ARGYLE ROAD JOIN M4 PROCEED TO N2 AT BALLITO, PROCEED ALONG THE N2 TO R258, INTO AND ALONG R258, INTO AND ALONG R0AD R102 TO MAIN STREET, GINGINDLOVU, CONTINUE ALONG MAIN STREET TO GINGINDLOVU TAXI RANK AND RETURN. RETURN TRIP ROUTE: FROM GINGINDLOVU TAXI RANK INTO MAIN STREET, INTO AND ALONG R102, INTO AND ALONG R258, INTO N2, JOIN M4 AT BALLITO, PROCEED ALONG M4 TO DURBAN, RIGHT INTO ARGYLE ROAD, LEFT INTO UMGENI ROAD, RIGHT INTO LEOPOLD STREET, RIGHT INTO					
FROM APPROVED TAXI RANK IN DURBAN TO APPROVED TAXI RANK IN GINGINDLOVU DIRECT AND RETURN FORWARD TRIP ROUTE: FROM CRABBE STREET TAXI RANK, INTO OSBORNE STREET, INTO FIRST AVENUE / STAMFORDHILL ROAD INTO ARGYLE ROAD JOIN M4 PROCEED TO N2 AT BALLITO, PROCEED ALONG THE N2 TO R258, INTO AND ALONG R258, INTO AND ALONG R0AD R102 TO MAIN STREET, GINGINDLOVU, CONTINUE ALLONG MAIN STREET TO GINGINDLOVU TAXI RANK AND RETURN. RETURN TRIP ROUTE: FROM GINGINDLOVU TAXI RANK INTO MAIN STREET, INTO AND ALONG R102, INTO AND ALONG R258, INTO N2, JOIN M4 AT BALLITO, PROCEED ALONG M4 TO DURBAN, RIGHT INTO ARGYLE ROAD, LEFT INTO UMGENI ROAD, RIGHT INTO LEOPOLD STREET, RIGHT INTO		DURBAN, RIGHT STREET, LEFT I	INTO ARGYLE ROAD, LEFT INTO UMGENINTO ALBERT STREET, INTO UMGENI RO	ENI ROAD, RIGHT INTO LEOPOLD STREET, RIG	
FORWARD TRIP ROUTE: FROM CRABBE STREET TAXI RANK, INTO OSBORNE STREET, INTO FIRST AVENUE / STAMFORDHILL ROAD INTO ARGYLE ROAD JOIN M4 PROCEED TO N2 AT BALLITO, PROCEED ALONG THE N2 TO R258, INTO AND ALONG R258, INTO AND ALONG ROAD R102 TO MAIN STREET, GINGINDLOVU, CONTINUE ALONG MAIN STREET TO GINGINDLOVU TAXI RANK AND RETURN. RETURN TRIP ROUTE: FROM GINGINDLOVU TAXI RANK INTO MAIN STREET, INTO AND ALONG R102, INTO AND ALONG R258, INTO N2, JOIN M4 AT BALLITO, PROCEED ALONG M4 TO DURBAN, RIGHT INTO ARGYLE ROAD, LEFT INTO UMGENI ROAD, RIGHT INTO LEOPOLD STREET, RIGHT INTO	12.14				2ETI IDN
ROAD JOIN M4 PROCEED TO N2 AT BALLITO, PROCEED ALONG THE N2 TO R258, INTO AND ALONG R258, INTO AND ALONG R0AD R102 TO MAIN STREET, GINGINDLOVU, CONTINUE ALONG MAIN STREET TO GINGINDLOVU TAXI RANK AND RETURN. RETURN TRIP ROUTE: FROM GINGINDLOVU TAXI RANK INTO MAIN STREET, INTO AND ALONG R102, INTO AND ALONG R258, INTO N2, JOIN M4 AT BALLITO, PROCEED ALONG M4 TO DURBAN, RIGHT INTO ARGYLE ROAD, LEFT INTO UMGENI ROAD, RIGHT INTO LEOPOLD STREET, RIGHT INTO					
BALLITO, PROCEED ALONG M4 TO DURBAN, RIGHT INTO ARGYLE ROAD, LEFT INTO UMGENI ROAD, RIGHT INTO LEOPOLD STREET, RIGHT INTO		ROAD JOIN M4 F STREET, GINGIN	PROCEED TO N2 AT BALLITO, PROCEED NDLOVU, CONTINUE ALONG MAIN STRE	) ALONG THE N2 TO R258, INTO AND ALONG I ET TO GINGINDLOVU TAXI RANK AND RETUR	R258, INTO AND ALONG ROAD R102 TO MAIN N.
		BALLITO, PROCI	EED ALONG M4 TO DURBAN, RIGHT INT	O ARGYLE ROAD, LEFT INTO UMGENI ROAD,	RIGHT INTO LEOPOLD STREET, RIGHT INTO

		transport		GAZETTE
22		Department:		
		Transport		REGION: ALL
	SURVEY SAUE	Province of KwaZulu-Natal		REGION. ALL
12.15		0049747 - DURBAN TO MTUBATUBA ED TAXI RANK IN DURBAN TO APPROVED TA	XI RANK IN MTUBATUBA DIRECT AND RETU	JRN
	PROCEED TO N	CRABBE STREET TAXI RANK, LEFT INTO OSB 2 AT BALLITO, INTO AND ALONG N2 TO BHOE AD, INTO AND ALONG JOHN ROSS ROAD, INT	30ZA ROAD (MTUBATUBA) INTO AND ALON	
	RETURN TRIP.			
	INTO AND ALON INTO UMGENI R		IN M4 AT BALLITO, PROCEED ALONG M4 T	S ROAD, INTO AND ALONG RIVERVIEW ROAD, O DURBAN, RIGHT INTO ARGYLE ROAD, LEFT CE STREET, LEFT INTO ALBERT STREET,
12.16		049752 - DURBAN TO NONGOMA ED TAXI RANK IN DURBAN TO APPROVED TA	XI RANK IN NONGOMA .	
	FORWARD TRIP	'.		
	M4 PROCEED TO		66, INTO AND ALONG R66 BY PASSING ESH	IFORDHILL ROAD INTO ARGYLE ROAD AND JOIN HOWE, INTO AND ALONG R34, TURN TO R66 TO
	RETURN TRIP.			
	AND ALONG N2,	, JOIN M4 AT BALLITO, PROCEED ALONG M4	TO DURBAN, RIGHT INTO ARGYLE ROAD, L	O AND ALONG R66 BY PASSING ESHOWE, INTO LEFT INTO UMGENI ROAD, RIGHT INTO LEOPOLD GENI ROAD, TO CRABBE STREET TAXI RANK.
12.17	21004R2207BP1	0049733 - DURBAN TO DUNDEE		
	N3 AND PROCE	STREET TAXI RANK, INTO OSBORNE STREET ED ALONG N3 TO R103 AT COLENSO, ALONG /ICTORIA STREET TAXI RANK IN DUNDEE ANI	R103, JOIN N11 PROCEED TO R692 TO DL	D, UMGENI ROAD INTO LEOPOLD STREET JOIN JNDEE INTO AND ALONG R68, INTO DUNDEE
		A STREET TAXI RANK INTO AND ALONG R68, D AND ALONG N3 TO DURBAN, OLD DUTCH R		
12.18		0049745 - DURBAN TO BABANANGO ED TAXI RANK IN DURBAN TO APPROVED TA	XI RANK IN BABANANGO DIRECT AND RET	URN.
		IGHT FLATS TAXI RANK INTO UMGENI ROAD INTO AND ALONG R66, LEFT INTO AND ALON		ROCEED TO N2 AT BALLITO, INTO AND ALONG D RETURN.
	RETURN TRIP			
	INTO ARGYLE R	NGO TAXI RANK INTO AND ALONG R68, INTO ROAD, LEFT INTO UMGENI ROAD, RIGHT INTO TREET, TO CARTWRIGHT FLATS TAXI RANK.		LITO; PROCEED ALONG M4 TO DURBAN, RIGHT ( AVENUE, RIGHT INTO ALICE STREET, LEFT
12.19		0049756 - DURBAN TO VRYHEID ED TAXI RANK IN DURBAN TO APPROVED TA 9.	XI RANK IN VRYHEID DIRECT AND RETURN	I
	BALLITO INTO A	CRABBE STREET TAXI RANK LEFT INTO OSBO IND ALONG N2, TO R66 VIA GINGINDLOVU IN ET AND TURN AT BOCRET STREET TO VRYH	TO AND ALONG R34 VIA MELMOTH AND CO	FORDHILL ROAD JOIN M4 PROCEED TO N2 AT INTINUE TO VRYHEID EAST ON R34 JOIN
	RETURN TRIP.			
	ALONG R66 VIA UMGENI ROAD,		4 AT BALLITO, PROCEED ALONG M4 TO DU	NTO AND ALONG R34 VIA MELMOTH, INTO AND JRBAN, RIGHT INTO ARGYLE ROAD, LEFT INTO REET, LEFT INTO ALBERT STREET, UMGENI
		URNEY RIP IS THE FORWARD TRIP IN REVERSE SAVI HE ROUTE SHALL BE AS CLOSE AS POSSIBL		
12.20	21004R2207TM1	0049736 - DURBAN TO HLUHLUWE		
	N2 AT BALLITO,	STREET TAXI RANK, INTO OSBORNE STREET INTO AND ALONG N2 TO R22 AT HLUHLUWE		DAD INTO ARGYLE ROAD JOIN M4 PROCEED TO VE TAXI RANK AND RETURN.
	RIGHT INTO ARC		IT INTO LEOPOLD STREET, RIGHT INTO WA	T BALLITO; PROCEED ALONG M4 TO DURBAN, ARWICK AVENUE, RIGHT INTO ALICE STREET,
12.21	21004R2207W31	10049734 - DURBAN TO RICHARDS BAY		
	N2 AT BALLITO,			DAD INTO ARGYLE ROAD JOIN M4 PROCEED TO ALONG BULLION ROAD, INTO KRUGER RAND
	ALONG N2, JOIN	SBAY TAXI RANK, INTO KRUGER RAND ROA N M4 AT BALLITO, PROCEED ALONG M4 TO D INTO WARWICK AVENUE, RIGHT INTO ALICE	URBAN, RIGHT INTO ARGYLE ROAD, LEFT I	

		transport		GAZETTE
2		Department:		
		Transport		REGION: ALL
	AND AND	Province of KwaZulu-Natal		REGION. ALL
12.22		0049741 - DURBAN TO EMPANGENI ED TAXI RANK IN DURBAN TO APPROVE	D TAXI RANKS IN EMPANGENI DIRECT AND R	ETURN.
	N2 AT BALLITO,		ALONG R66 BY PASSING GINGINDLOVU, INTO	ROAD INTO ARGYLE ROAD JOIN M4 PROCEED TO D ALONG R102 TO EMPANGENI, LEFT INTO AND
	RETURN			
	AND ALONG N2,	, JOIN M4 AT BALLITO, PROCEED ALONG		AND ALONG R66 BY PASSING GINGINDLOVU, INTO , LEFT INTO UMGENI ROAD, RIGHT INTO LEOPOLD ITO UMGENI ROAD TO CRABBE STREET TAXI
	N2 AT BALLITO,		ALONG R66 BY PASSING GINGINDLOVU INTO	ROAD INTO ARGYLE ROAD JOIN M4 PROCEED TO ) AND ALONG R102, INTO AND ALONG TANNER
	RETURN			
	N2, JOIN M4 AT INTO WARWICK	BALLITO, PROCEED ALONG M4 TO DUR AVENUE, RIGHT INTO ALICE STREET, L		ID ALONG R66 BY PASSING GINGINDLOVU, INTO NI ROAD, RIGHT INTO LEOPOLD STREET, RIGHT AD TO CRABBE STREET TAXI RANK.
12.23		10049760 - DURBAN TO WELKOM.		
	HARRISMITH, IN	TO AND ALONG N5 VIA BETHLEHEM, SE		LONG LEOPOLD STREET INTO AND ALONG N3 TO SERG, INTO AND ALONG R73 VIA VIRGINIA INTO RN.
	RETURN TRIP.			
	AND ALONG R70	0 VIA VENTERSBERG, INTO AND ALONG	/ MOTHUSI ROAD, INTO AND ALONG POWER I N5 VIA SENEKAL AND BETHLEHEM, INTO HAF STREET, INTO CARTWRIGHT FLATS TAXI RAN	ROAD, INTO AND ALONG R73 VIA VIRGINIA, INTO RRISMITH, INTO AND ALONG N3 TO DURBAN, INTO IK.
	ALTERNATIVEL	Y: VIA PINETOWN ON RETURN TRIPS TO	DURBAN (DROP PASSENGERS ONLY).	
			TOWN INTO AND ALONG OLD MAIN ROAD RIG TO OLD DUTCH ROAD, ALICE STREET TO CAP	GHT INTO CROMPTON STREET TO M13, JOIN N3 AT RTWRIGHT FLATS TAXI RANK.
	NO PASSENGER NB: RETURN JO	RS TO BE PICKED UP IN PINETOWN. DURNEY		
				TS IN CITY AREAS DO NOT ALLOW THIS WHER ESCRIBED BY THE RELEVANT LOCAL AUTHORITY.
12.24			D TAXI RANK IN QWAQWA DIRECT AND RETU	RN
			ND ALONG UMGENI ROAD, INTO AND ALONG I ID ALONG R57 TO PHUTHADITJABA INTO AND	LEOPOLD STREET, INTO AND ALONG N3 TO ALONG MAMPOI STREET TO QWAQWA TAXI RANK
	ALTERNATIVEL	YINTO AND ALONG N3 TO R74, INTO A T TO QWAQWA TAXI RANK AND RETURI		R712, INTO AND ALONG R57 TO PHUTHADITJABA,
	RETURN TRIP.			
	ALONG N3 TO D	OURBAN, INTO OLD DUTCH ROAD, ALICE	STREET, LEFT INTO ALBERT STREET, INTO C	) AND ALONG R712 TO HARRISMITH, INTO AND CARTWRIGHT FLATS TAXI RANK.
		Y: VIA PINETOWN ON RETURN TRIPS TO		
	M13, JOIN N3 AT CARTWRIGHT F		M13 TO PINETOWN INTO AND ALONG OLD MA I3 TO DURBAN INTO OLD DUTCH ROAD, ALICE	IN ROAD RIGHT INTO CROMPTON STREET TO E STREET LEFT INTO ALBERT STREET TO
12.25	FROM CRABBE PROCEED TO N	2 AT BALLITO, INTO AND ALONG N2 TO I	REET, INTO FIRST AVENUE / STAMFORDHILL R66, INTO AND ALONG R66 BY PASSING ESHC EET TO ULUNDI TAXI RANK AND RETURN.	
	ESHOWE, INTO	AND ALONG N2, JOIN M4 AT BALLITO, PI STREET, RIGHT INTO WARWICK AVENU		3 R34, INTO AND ALONG R66 BY PASSING ARGYLE ROAD, LEFT INTO UMGENI ROAD, RIGHT 3ERT STREET, INTO UMGENI ROAD TO CRABBE
12.26	2206LS22071P10	0053699 - DURBAN TO GINGINDLOVU		
	FROM APPROVE	ED TAXI RANK IN DURBAN TO APPROVE	D TAXI RANK IN GINGINDLOVU DIRECT AND F	RETURN.
	PROCEED TO N		DRNE STREET, INTO FIRST AVENUE/STAMFOF 2 TO R258, INTO AND ALONG R258, INTO AND NGINDLOVU TAXI RANK AND RETURN.	
	RETURN TRIP.			
	DURBAN, RIGHT			M4 AT BALLITO; PROCEED ALONG M4 TO SHT INTO WARWICK AVENUE, RIGHT INTO ALICE

		transport		GAZETTE	
22		Department:			
		Transport			
	Statute State	Province of KwaZulu-Nata	d	REGION: ALL	
12.27		049748 - DURBAN TO ESHOWE ED TAXI RANK IN DURBAN TO APPRO\	/ED TAXI RANK IN ESHOWE DIRECT AND RETU	JRN.	
	PROCEED TO N		RNE STREET INTO FIRST AVENUE / STAMFOR TO R66, INTO AND ALONG R66, TO ESHOWE, IN RN.		
	RETURN				
	BALLITO, PROCE	EED ALONG M4 TO DURBAN, RIGHT IN	TO AND ALONG JOHN ROSS HIGHWAY, INTO A ITO ARGYLE ROAD, LEFT INTO UMGENI ROAD " INTO ALBERT STREET, UMGENI ROAD TO CR		
12.28	KZPRERC272803	38 - DURBAN TO STANDERTON.			
	FROM OSBORNE ROAD TAXI RANK, LEFT TO FIRST AVENUE, BECOMES EPSOM ROAD, WHICH BECOMES INGUCE, RIGHT DAVID WEBSTER (LEOPOL STREET), INTO N3, PASS MOOI RIVER OFF RAMP AND TURN RIGHT TO R103, PASS COLENSO, PASS ROOSBOM OFF RAMP AND TURN RIGHT TO N11 INTO LYELL STREET, LYELL STREET BECOMES N11, PASS NEWCASTLE, LEFT TO ADELADE TAMBO STREET, PASS VOLKSRUST, RIGHT TO GOVAN MBEKI DRIVE, INTO R23 PASS PERDEKOP, R23 BECOMES R546, RIGHT TO VRY STREET, RIGHT TO BURGER STREET INTO BURGER STREET INTO BURGER STREET INTO BURGER STREET TAXI RANK.				
	RETURN ROUTE				
	FROM STANDERTON TAXI RANK IN BURGER STREET, INTO MONANI MASIYELA STREET, LEFT TO VRY STREET, LEFT TO R23, RIGHT TO ADELADE TAMBO STREET, LEFT TO N11 OFF RAMP AND TURN LEFT TO R103, PASS ROOSBOM AND COLENSO OFF RAMP AND LEFT TO N3, PASS ALL PLACES MENTIONED BEFORE ON N3, LEFT TO OLD DUTCH ROAD, INTO JOHANNES NKOSI (ALICE STREET), LEFT TO INGCUCE (ALBERT STREET), INTO JUMNGENI ROAD, LEFT TO CRABBE STREET TAXI RANK.				
12.29	KZPRERC272828	83 - DURBAN TO WITBANK.			
	STREET), INTO N INTO LYELL STR	N3, PASS MOOI RIVER OFF RAMP AND REET, LYELL STREET BECOMING N11,	) TURN RIGHT TO R103, PASS COLENSO, PASS PASS LADYSMITH, PASS NEWCASTLE, PASS (	OMES INGUCE, RIGHT DAVID WEBSTER (LEOPOLD S ROOSBOM OFF RAMP AND TURN RIGHT TO N11, CHARLESTOWN, PASS VOLKSRUST, PASS HT TO BEAUTY AVENUE, TO DUVAN TAXI RANK IN	
	RETURN ROUTE				
	AND LEFT TO R1	103, PASS ROOSBOM AND COLENSO	ITY STREET, LEFT TO R544, RIGHT TO M35, LE OFF RAMP AND LEFT TO N3, LEFT TO OLD DU UMNGENI ROAD, LEFT TO CRABBE STREET T		
12.30	KZPRERC272857	77 - DURBAN TO VEREENIGING			
	STREET), INTO N	N3, PASS PIETERMARITZBURG, PASS	VENUE, BECOMES EPSOM ROAD, WHICH BEC MOOI RIVER, PASS HARRISMITH, PASS WARD T, TO VEREENIGING TAXI RANK (RS022) AND f		
	RETURN ROUTE				
		EFT TO OLD DUTCH ROAD, INTO JOHA		ALL ABOVE MENTIONED PLACES THAT ARE ON THE CE (ALBERT STREET), INTO UMGENI ROAD, LEFT TO	

		transport Department: Transport Province of KwaZulu-Natal		GAZETTE LGKZNG10-2023-JUN REGION: ALL
1)	Application Nun	nber: APP0157066	2)	Gazette Number: LGKZNG10-2023-JUN
3)	Applicant: SL L/ ID NO. 71071954 Association: DL		4)	Applicant Address: SUITE 32 UMNGENI CENTRE 273 UMNGENI ROAD DURBAN 4001
5)	Existing Licence ID NO. NOT APP	9 Holder: NOT APPLICABLE PLICABLE	6)	Existing Licence Holder Address: NOT APPLICABLE
7)	Type of applicat	ion: NEW OPERATING LICENCE	8)	Operating Licence Number: NOTAVAILABLE
9)	Vehicle Type: M	INIBUS	10)	1 X 15 (SEATED) + 0 (STANDING)
11)	Region: DURBA	N CENTRAL		
12.1	21004R11008Z10 FROM APPROVE	1049758 - DURBAN TO JOHANNESBURG ED TAXI RANK IN DURBAN TO WANDERERS STREET,	JOHANNESBUF	RG TO PARK CITY TAXI RANK NO. 2 DIRECT AND RETURN.
	ALONG N3 BY P		EST JOHANNES	JE, EPSOME ROAD, UMGENI ROAD, LEOPOLD STREET, INTO AND SBURG, INTO AND ALONG HARROW ROAD, ANDERSON STREET, XI RANK JOHANNESBURG AND RETURN.
	ROUTE: FROM V AND ALONG M2		AND PIETERMA	T, ANDERSON STREET, INTO AND ALONG HARROW ROAD, INTO RITZBURG TO DURBAN, INTO OLD DUTCH ROAD, ALICE STREET, EET TAXI RANK.
12.2	FROM CARTWR	)049732 - DURBAN TO KRANSKOP GHT FLATS TAXI RANK, INTO UMGENI ROAD TURN I ONG R74 BY PASSING STANGER TO KRANSKOP, RIG	NTO ARGYLE R GHT INTO MAIN	COAD AND JOIN M4 PROCEED TO N2 AT BALLITO, PROCEED ALONG ROAD KRANSKOP TO KRANSKOP TAXI RANK AND RETURN.
	ALONG M4 TO D		ENI ROAD, RIG	S STANGER, INTO AND ALONG N2, JOIN M4 AT BALLITO, PROCEED HT INTO LEOPOLD STREET, RIGHT INTO WARWICK AVENUE, RIGH IK.
12.3		0049746 - DURBAN TO MANGUZA ED TAXI RANKS IN DURBAN TO APPROVED TAXI RAN	KS IN MANGUZ	A DIRECT AND RETURN.
	N2, INTO AND A			)AD AND JOIN M4 PROCEED TO N2 AT BALLITO, INTO AND ALONG NG R22 TO KWANGWANASE, INTO MAIN ROAD KWANGWANASE
	BALLITO, PROCI		REET, LEFT IN	ND ALONG R38 PASSING JOZINI, INTO AND ALONG N2, JOIN M4 AT TO UMGENI ROAD, RIGHT INTO LEOPOLD STREET, RIGHT INTO
12.4	21004R21004R0	0049751 - DURBAN TO PONGOLA I RANKS IN DURBAN TO APPROVED TAXI RANKS IN F		
		GHT FLATS TAXI RANK, INTO UMGENI ROAD, INTO A NING INTO PONGOLA TAXI RANK AND RETURN.	RGYLE ROAD J	OIN M4 PROCEED TO N2 AT BALLITO, INTO AND ALONG N2 TO
	RETURN			
	UMGENI ROAD,			ALONG M4 TO DURBAN, RIGHT INTO ARGYLE ROAD, LEFT INTO 3HT INTO ALICE STREET LEFT INTO ALBERT STREET, INTO
12.5		0049757 - DURBAN TO FICKSBURG ED TAXI RANK IN DURBAN TO APPROVED TAXI RANK	IN FICKSBURG	DIRECT AND RETURN
	HARRISMITH IN		URIESBERG, IN	GHT INTO AND ALONG LEOPOLD STREET INTO AND ALONG N3 TO ITO AND ALONG R26 TO FICKSBURG, INTO MC CABE STREET, INTO
	RETURN TRIP.			
	FICKSBURG, INT			CABE STREET INTO AND ALONG R26, INTO AND ALONG R711 VIA 3AN, INTO OLD DUTCH ROAD, ALICE STREET, LEFT INTO ALBERT
	FROM FICKSBUI M13, JOIN N3 AT CARTWRIGHT F		ETOWN INTO A	ERS ONLY): ND ALONG OLD MAIN ROAD RIGHT INTO CROMPTON STREET TO JTCH ROAD, ALICE STREET LEFT INTO ALBERT STREET TO
12.6		0049761 - CHARTER SERVICE: INTS WITHIN THE PROVINCE OF KZN ONLY. NO PICK	ING UP OR SET	TTING DOWN OF PASSENGERS EN ROUTE.
12.7	FROM CRABBE			NUE / STAMFORDHILL ROAD INTO ARGYLE ROAD JOIN M4 AND ALONG R618 TO TAXI RANK AT HLABISA AND RETURN.
	FROM HLABISA ROAD, LEFT INT	TAXI RANK INTO AND ALONG R618, INTO AND ALONG	G N2. JOIN M4 A	T BALLITO, PROCEED ALONG M4 TO DURBAN, RIGHT INTO ARGYL

		transport		GAZETTE
235		Department:		LGKZNG10-2023-JUN
		Transport		
	August Augus	Province of KwaZulu-Nat	al	REGION: ALL
12.8	21004R2100BF1	0049739 - DURBAN TO LADYSMITH/ E	MNAMBITHI	
			STREET INTO FIRST AVENUE, JOIN EPSOME ROAD, AT COLENSO JOIN N11 INTO LADYSMITH AND TURN	
	OLD DUTCH RO	AD, ALICE STREET, LEFT INTO ALBEI	, INTO N11, INTO AND ALONG R103, JOIN N3 AT COLE RT STREET, UMGENI ROAD TO CRABBE STREET TAX	
12.9			IVED TAXI RANK IN MANDINI DIRECT AND RETURN	
	ALONG N2 UNTI		) UMGENI ROAD TURN INTO ARGYLE ROAD AND JOI )ARNALL TO R102, INTO AND ALONG R102 TO R258 II TAXI RANK AND RETURN.	
	RETURN TRIP.			
	ALONG R245, IN	ITO N2, JOIN M4 AT BALLITO, PROCEI	G MAIN ROAD FROM AMATIKULU, INTO R258, INTO A ED ALONG M4 TO DURBAN, RIGHT INTO ARGYLE RO RIGHT INTO ALICE STREET, LEFT INTO ALBERT STR	AD, LEFT INTO UMGENI ROAD, RIGHT INTO
12.10	21004R2100F51	0049737 - DURBAN TO NEWCASTLE		
	ALONG N3 AND		STREET, INTO FIRST AVENUE INTO EPSOME ROAD TO AND ALONG R103, INTO AND ALONG N11 TO NEW WCASTLE TAXI RANK AND RETURN.	
			R STREET, INTO KIRKLAND STREET, INTO ALLEN STF D DURBAN, INTO OLD DUTCH ROAD, ALICE STREET	REET, INTO AND ALONG N11, INTO AND ALONG
12.11			IVED TAXI RANK IN STANGER DIRECT AND RE TURN	
			) UMGENI ROAD TURN INTO ARGYLE ROAD AND JOI CHIEF ALBERT LUTHULI STREET INTO BALCOMBE R	
	RETURN TRIP.			
	INTO R214 VIA U	JMHLALI , INTO AND ALONG M4 TO D	NTO BALCOMBE ROAD, INTO CHIEF ALBERT LUTHU URBAN, INTO ARGYLE ROAD, LEFT INTO UMGENI RC I LEFT INTO ALBERT STREET, INTO CARTWRIGHT FI	DAD, RIGHT INTO LEOPOLD STREET, RIGHT
12.12		0049749 - DURBAN TO MKUZE ED TAXI RANK IN DURBAN TO APPRC	IVED TAXI RANK IN MKUZE DIRECT AND RETURN.	
			II ROAD TURN INTO ARGYLE ROAD AND JOIN M4 PR ENUE TO MKUZE TAXI RANK AND RETURN.	OCEED TO N2 AT BALLITO, INTO AND ALONG
	RETURN			
	RIGHT INTO AR		O MAIN ROAD, INTO AND ALONG N2, JOIN M4 AT BAL AD, RIGHT INTO LEOPOLD STREET, RIGHT INTO WAF S TAXI RANK.	
12.13		0049743 - DURBAN TO MELMOTH ED TAXI RANKS IN DURBAN TO APPR	OVED TAXI RANK IN MELMOTH DIRECT AND RETUR	N.
			ORNE, INTO FIRST AVENUE / STAMFORDHILL ROAD ALONG R66 TO MELMOTH, INTO AND VICTORIA STR	
	RETURN			
	DURBAN, RIGHT	INTO ARGYLE ROAD, LEFT INTO UN	Γ, INTO AND ALONG R66, INTO AND ALONG N2, JOIN IGENI ROAD, RIGHT INTO LEOPOLD STREET, RIGHT ROAD TO CRABBE STREET TAXI RANK.	
12.14	21004R22071P1	0049740 - DURBAN TO GINGINDLOVU		
	FROM APPROVI	ED TAXI RANK IN DURBAN TO APPRO	OVED TAXI RANK IN GINGINDLOVU DIRECT AND RETU	JRN
	ROAD JOIN M4 I	PROCEED TO N2 AT BALLITO, PROCE	XI RANK, INTO OSBORNE STREET, INTO FIRST AVEN EED ALONG THE N2 TO R258, INTO AND ALONG R258 REET TO GINGINDLOVU TAXI RANK AND RETURN.	
	BALLITO, PROC	EED ALONG M4 TO DURBAN, RIGHT I	NK INTO MAIN STREET, INTO AND ALONG R102, INT NTO ARGYLE ROAD, LEFT INTO UMGENI ROAD, RIG T INTO ALBERT STREET, INTO UMGENI ROAD TO CF	HT INTO LEOPOLD STREET, RIGHT INTO

		transport		GAZETTE
275		Department:		
1		Transport		LGKZNG10-2023-JUN
	ALL	Province of KwaZulu-Natal		REGION: ALL
12.15			TAXI RANK IN MTUBATUBA DIRECT AND RETU	JRN
	PROCEED TO N	2 AT BALLITO, INTO AND ALONG N2 TO BH	SBORNE STREET INTO FIRST AVENUE / STAM IOBOZA ROAD (MTUBATUBA) INTO AND ALON NTO AND ALONG NYATHI ROAD TO MTUBATU	
	RETURN TRIP.			
	INTO AND ALON	IG BHOBOZA ROAD, INTO AND ALONG N2,		S ROAD, INTO AND ALONG RIVERVIEW ROAD, O DURBAN, RIGHT INTO ARGYLE ROAD, LEFT E STREET, LEFT INTO ALBERT STREET,
12.16	FROM APPROVE	049752 - DURBAN TO NONGOMA ED TAXI RANK IN DURBAN TO APPROVED 1	TAXI RANK IN NONGOMA .	
	FORWARD TRIP			
	M4 PROCEED TO		R66, INTO AND ALONG R66 BY PASSING ESH	IFORDHILL ROAD INTO ARGYLE ROAD AND JOIN IOWE, INTO AND ALONG R34, TURN TO R66 TO
	RETURN TRIP.			
	AND ALONG N2,	JOIN M4 AT BALLITO, PROCEED ALONG M		O AND ALONG R66 BY PASSING ESHOWE, INTO EFT INTO UMGENI ROAD, RIGHT INTO LEOPOLD GENI ROAD, TO CRABBE STREET TAXI RANK.
12.17	21004R2207BP10	0049733 - DURBAN TO DUNDEE		
	N3 AND PROCEE		NG R103, JOIN N11 PROCEED TO R692 TO DU	D, UMGENI ROAD INTO LEOPOLD STREET JOIN INDEE INTO AND ALONG R68, INTO DUNDEE
			8, INTO AND ALONG R692, INTO AND ALONG I ROAD, ALICE STREET, LEFT INTO ALBERT ST	
12.18		0049745 - DURBAN TO BABANANGO ED TAXI RANK IN DURBAN TO APPROVED 1	TAXI RANK IN BABANANGO DIRECT AND RETU	JRN.
			AD TURN INTO ARGYLE ROAD AND JOIN M4 P ONG R68 TO TAXI RANK AT BABANANGO ANE	ROCEED TO N2 AT BALLITO, INTO AND ALONG ) RETURN.
	RETURN TRIP			
	INTO ARGYLE R		TO LEOPOLD STREET, RIGHT INTO WARWICK	LITO; PROCEED ALONG M4 TO DURBAN, RIGHT AVENUE, RIGHT INTO ALICE STREET, LEFT
12.19			TAXI RANK IN VRYHEID DIRECT AND RETURN	
	BALLITO INTO A		INTO AND ALONG R34 VIA MELMOTH AND CO	FORDHILL ROAD JOIN M4 PROCEED TO N2 AT NTINUE TO VRYHEID EAST ON R34 JOIN
	RETURN TRIP.			
	ALONG R66 VIA UMGENI ROAD,	GINGINDLOVU, INTO AND ALONG N2, JOIN		NTO AND ALONG R34 VIA MELMOTH, INTO AND IRBAN, RIGHT INTO ARGYLE ROAD, LEFT INTO REET, LEFT INTO ALBERT STREET, UMGENI
		RIP IS THE FORWARD TRIP IN REVERSE SA	AVE AND EXCEPT WHERE ONE WAY STREETS BLE TO THAT OF THE FORWARD TRIP AND AS	
12.20	21004R2207TM1	0049736 - DURBAN TO HLUHLUWE		
	N2 AT BALLITO,		EET, INTO FIRST AVENUE / STAMFORDHILL RO VE INTO MAIN ROAD HLULUWE, INTO HLULUW	DAD INTO ARGYLE ROAD JOIN M4 PROCEED TO /E TAXI RANK AND RETURN.
	RIGHT INTO ARC		GHT INTO LEOPOLD STREET, RIGHT INTO WA	T BALLITO; PROCEED ALONG M4 TO DURBAN, RWICK AVENUE, RIGHT INTO ALICE STREET,
12.21	21004R2207W31	0049734 - DURBAN TO RICHARDS BAY		
	N2 AT BALLITO,			DAD INTO ARGYLE ROAD JOIN M4 PROCEED TO ALONG BULLION ROAD, INTO KRUGER RAND
	ALONG N2, JOIN	M4 AT BALLITO, PROCEED ALONG M4 TO	DAD, INTO AND ALONG BULLION ROAD, ALON DURBAN, RIGHT INTO ARGYLE ROAD, LEFT I CE STREET, LEFT INTO ALBERT STREET, INTO	NTO UMGENI ROAD, RIGHT INTO LEOPOLD

		transport	GAZETTE
2		Department:	
		Transport Province of KwaZulu-Natal	REGION: ALL
	SURF.		REGION ALL
12.22		0049741 - DURBAN TO EMPANGENI ED TAXI RANK IN DURBAN TO APPROVED TA	XI RANKS IN EMPANGENI DIRECT AND RETURN.
	N2 AT BALLITO,	STREET TAXI RANK, INTO OSBORNE STREET INTO AND ALONG N2 TO R66, INTO AND ALO OSS HIGHWAY TO EMPANGENI "A" TAXI RAN	, INTO FIRST AVENUE / STAMFORDHILL ROAD INTO ARGYLE ROAD JOIN M4 PROCEED TO NG R66 BY PASSING GINGINDLOVU, INTO ALONG R102 TO EMPANGENI, LEFT INTO AND { AND RETURN.
	RETURN		
	AND ALONG N2	, JOIN M4 AT BALLITO, PROCEED ALONG M4 1	OSS HIGHWAY, RIGHT INTO R102, INTO AND ALONG R66 BY PASSING GINGINDLOVU, INTO TO DURBAN, RIGHT INTO ARGYLE ROAD, LEFT INTO UMGENI ROAD, RIGHT INTO LEOPOLD STREET, LEFT INTO ALBERT STREET, INTO UMGENI ROAD TO CRABBE STREET TAXI
	N2 AT BALLITO,		, INTO FIRST AVENUE / STAMFORDHILL ROAD INTO ARGYLE ROAD JOIN M4 PROCEED TO NG R66 BY PASSING GINGINDLOVU INTO AND ALONG R102, INTO AND ALONG TANNER D RETURN.
	RETURN		
	N2, JOIN M4 AT INTO WARWICK	BALLITO, PROCEED ALONG M4 TO DURBAN, AVENUE, RIGHT INTO ALICE STREET, LEFT I	ROAD, INTO AND ALONG R102, INTO AND ALONG R66 BY PASSING GINGINDLOVU, INTO RIGHT INTO ARGYLE ROAD, INTO UMGENI ROAD, RIGHT INTO LEOPOLD STREET, RIGHT NTO ALBERT STREET, INTO UMGENI ROAD TO CRABBE STREET TAXI RANK.
12.23		0049760 - DURBAN TO WELKOM.	
	HARRISMITH, IN		.ONG UMGENI ROAD, RIGHT INTO AND ALONG LEOPOLD STREET INTO AND ALONG N3 TO AL, INTO AND ALONG R70 VIA VENTERSBERG, INTO AND ALONG R73 VIA VIRGINIA INTO D TO TAXI RANK IN WELKOM AND RETURN.
	RETURN TRIP.		
	AND ALONG R7		IHUSI ROAD, INTO AND ALONG POWER ROAD, INTO AND ALONG R73 VIA VIRGINIA, INTO IA SENEKAL AND BETHLEHEM, INTO HARRISMITH, INTO AND ALONG N3 TO DURBAN, INTO ET, INTO CARTWRIGHT FLATS TAXI RANK.
	ALTERNATIVEL	Y: VIA PINETOWN ON RETURN TRIPS TO DUR	BAN (DROP PASSENGERS ONLY).
			N INTO AND ALONG OLD MAIN ROAD RIGHT INTO CROMPTON STREET TO M13, JOIN N3 AT LD DUTCH ROAD, ALICE STREET TO CARTWRIGHT FLATS TAXI RANK.
	NB: RETURN JO THE RETURN TH	RIP IS THE FORWARD TRIP IN REVERSE SAVE	E AND EXCEPT WHERE ONE WAY STREETS IN CITY AREAS DO NOT ALLOW THIS WHER HAT OF THE FORWARD TRIP AND AS PRESCRIBED BY THE RELEVANT LOCAL AUTHORITY.
12.24		0049759 - DURBAN TO QWA QWA ED TAXI RANK IN DURBAN TO APPROVED TAX	XI RANK IN QWAQWA DIRECT AND RETURN
	HARRISMITH FF AND RETURN.	ROM HARRISMITH ALONG R712, INTO AND AL	ONG UMGENI ROAD, INTO AND ALONG LEOPOLD STREET, INTO AND ALONG N3 TO DNG R57 TO PHUTHADITJABA INTO AND ALONG MAMPOI STREET TO QWAQWA TAXI RANK
		YINTO AND ALONG N3 TO R74, INTO AND A T TO QWAQWA TAXI RANK AND RETURN.	LONG R74, TO R712, INTO AND ALONG R712, INTO AND ALONG R57 TO PHUTHADITJABA,
	RETURN TRIP.		
			20I STREET, INTO AND ALONG R57, INTO AND ALONG R712 TO HARRISMITH, INTO AND EET, LEFT INTO ALBERT STREET, INTO CARTWRIGHT FLATS TAXI RANK.
	ALTERNATIVEL	Y: VIA PINETOWN ON RETURN TRIPS TO DUR	BAN (DROP PASSENGERS ONLY).
	M13, JOIN N3 AT CARTWRIGHT F		TO PINETOWN INTO AND ALONG OLD MAIN ROAD RIGHT INTO CROMPTON STREET TO DURBAN INTO OLD DUTCH ROAD, ALICE STREET LEFT INTO ALBERT STREET TO
12.25	FROM CRABBE PROCEED TO N		, INTO FIRST AVENUE / STAMFORDHILL ROAD INTO ARGYLE ROAD AND JOIN M4 NTO AND ALONG R66 BY PASSING ESHOWE, INTO AND ALONG R34, RIGHT INTO AND O ULUNDI TAXI RANK AND RETURN.
	ESHOWE, INTO	AND ALONG N2, JOIN M4 AT BALLITO, PROCE STREET, RIGHT INTO WARWICK AVENUE, RIG	INTO AND ALONG R66, INTO AND ALONG R34, INTO AND ALONG R66 BY PASSING EED ALONG M4 TO DURBAN, RIGHT INTO ARGYLE ROAD, LEFT INTO UMGENI ROAD, RIGHT GHT INTO ALICE STREET, LEFT INTO ALBERT STREET, INTO UMGENI ROAD TO CRABBE
12.26	2206LS22071P1	0053699 - DURBAN TO GINGINDLOVU	
			XI RANK IN GINGINDLOVU DIRECT AND RETURN.
	PROCEED TO N		STREET, INTO FIRST AVENUE/STAMFORDHILL ROAD INTO ARGYLE ROAD JOIN M4 R258, INTO AND ALONG R258, INTO AND ALONG ROAD R102 TO MAIN STREET, JLOVU TAXI RANK AND RETURN.
	RETURN TRIP.		
	DURBAN, RIGHT		, INTO AND ALONG R258, INTO N2, JOIN M4 AT BALLITO; PROCEED ALONG M4 TO DAD, RIGHT INTO LEOPOLD STREET, RIGHT INTO WARWICK AVENUE, RIGHT INTO ALICE O CRABBE STREET TAXI RANK.

		<b>transport</b> Department: Transport Province of KwaZulu-Nata	ıl	GAZETTE LGKZNG10-2023-JUN REGION: ALL
12.27	FROM APPROVE	STREET TAXI RANK, LEFT INTO OSBO	O R66, INTO AND ALONG R66, TO ESHOW	RETURN. IFORDHILL ROAD INTO ARGYLE ROAD JOIN M4 /E, INTO AND ALONG JOHN ROSS HIGHWAY, INTO
	BALLITO, PROCE	EED ALONG M4 TO DURBAN, RIGHT IN		ITO AND ALONG R66, INTO AND ALONG N2, JOIN M4 AT OAD, RIGHT INTO LEOPOLD STREET, RIGHT INTO D CRABBE STREET TAXI RANK.
12.28	FROM OSBORNI STREET), INTO I INTO LYELL STR MBEKI DRIVE, IN	N3, PASS MOOI RIVER OFF RAMP AND REET, LYELL STREET BECOMES N11, F ITO R23 PASS PERDEKOP, R23 BECOI IT INTO BURGER STREET TAXI RANK.	) TURN RIGHT TO R103, PASS COLENSO, I PASS NEWCASTLE, LEFT TO ADELADE TA MES R546, RIGHT TO VRY STREET, RIGHT	BECOMES INGUCE, RIGHT DAVID WEBSTER (LEOPOLD PASS ROOSBOM OFF RAMP AND TURN RIGHT TO N11, MBO STREET, PASS VOLKSRUST, RIGHT TO GOVAN TO BURGER STREET INTO BURGER STREET INTO
	FROM STANDER TAMBO STREET MENTIONED BEI	RTON TAXI RANK IN BURGER STREET, , LEFT TO N11 OFF RAMP AND TURN L	LEFT TO R103, PASS ROOSBOM AND COL DAD, INTO JOHANNES NKOSI (ALICE STRE	TO VRY STREET, LEFT TO R23, RIGHT TO ADELADE ENSO OFF RAMP AND LEFT TO N3, PASS ALL PLACES EET), LEFT TO INGCUCE (ALBERT STREET), INTO
12.29	KZPRERC272828	83 - DURBAN TO WITBANK.		
	STREET), INTO N INTO LYELL STR	N3, PASS MOOI RIVER OFF RAMP AND REET, LYELL STREET BECOMING N11,	TURN RIGHT TO R103, PASS COLENSO, PASS LADYSMITH, PASS NEWCASTLE, PA	BECOMES INGUCE, RIGHT DAVID WEBSTER (LEOPOLD PASS ROOSBOM OFF RAMP AND TURN RIGHT TO N11, ASS CHARLESTOWN, PASS VOLKSRUST, PASS RIGHT TO BEAUTY AVENUE, TO DUVAN TAXI RANK IN
	RETURN ROUTE	E		
	AND LEFT TO R1	103, PASS ROOSBOM AND COLENSO (		5, LEFT TO N17, RIGHT TO M35, INTO N11 OFF RAMP ) DUTCH ROAD, INTO JOHANNES NKOSI (ALICE ) ET TAXI RANK.
12.30	KZPRERC27285	77 - DURBAN TO VEREENIGING		
	STREET), INTO N	N3, PASS PIETERMARITZBURG, PASS		BECOMES INGUCE, RIGHT DAVID WEBSTER (LEOPOLD /ARDEN, LEFT TO R54, LEFT TO R42, RIGHT TO IND RETURN ON THE SAME ROUTE.
	RETURN ROUTE	1		
		EFT TO OLD DUTCH ROAD, INTO JOHA		ASS ALL ABOVE MENTIONED PLACES THAT ARE ON THE NGUCE (ALBERT STREET), INTO UMGENI ROAD, LEFT TO

1		transport		GAZETTE
5		Department:		LGKZNG10-2023-JUN
2		Transport Province of KwaZulu-Natal		REGION: ALL
1)	Application Nun	<b>iber:</b> APP0157074	2)	Gazette Number: LGKZNG10-2023-JUN
3)	Applicant: EJ M ID NO. 74020560 Association: AV		4)	Applicant Address: 308 6C THE WORLD 4 GARDEN CRESCENT NEW GERMANY 3610
5)	Existing Licence ID NO. 70010155	9 Holder: WS MBATHA 668083	6)	Existing Licence Holder Address: 20 POMER GRANITE ROAD AVOCA HILLS DURBAN 4051
7)	Type of applicat	ion: NORMAL TRANSFER	8)	Operating Licence Number: LGKZN1403002259
<b>)</b> )	Vehicle Type: M	INIBUS	10)	1 X 15 (SEATED) + 0 (STANDING)
				- ( - ) - ( - )
11)	Region: GREAT	ERNORTH		
,		ER NORTH 1054138 - AVOCA HILLS TO PHOENIX		
,	2206LS2206LS00 FROM AVOCA H	054138 - AVOCA HILLS TO PHOENIX ILLS QUARRY HEIGHTS DR. LEFT QUEEN NANDI DRIVE, F		CA HILLS DRIVE, TURN RIGHT TO P577 BECOMING R102, TURN DORA STREET, AND PROCEED TO THE PHOENIX TAXI RANK AND
, 12.1	2206LS2206LS00 FROM AVOCA H LEFT INTO PHO RETURN.	054138 - AVOCA HILLS TO PHOENIX ILLS QUARRY HEIGHTS DR. LEFT QUEEN NANDI DRIVE, F		CA HILLS DRIVE, TURN RIGHT TO P577 BECOMING R102, TURN
, 12.1	2206LS2206LS00 FROM AVOCA H LEFT INTO PHOI RETURN. 2206LS2206LS00 FROM AVOCA H TURN RIGHT TO	054138 - AVOCA HILLS TO PHOENIX ILLS QUARRY HEIGHTS DR. LEFT QUEEN NANDI DRIVE, F ENIX HIGHWAY, RIGHT INTO PARTHETON STREET, LEFT 054140 - AVOCA HILLS TO POINT ROAD ILLS DR LEFT QUEEN NANDI DRIVE RIGHT QUARRY HEIG NORTH COAST ROAD, JOIN UMGENI ROAD TURN LEFT T	INTO PAND	CA HILLS DRIVE, TURN RIGHT TO P577 BECOMING R102, TURN NORA STREET, AND PROCEED TO THE PHOENIX TAXI RANK AND
, 12.1 12.2	2206LS2206LS0 FROM AVOCA H LEFT INTO PHOI RETURN. 2206LS2206LS00 FROM AVOCA H TURN RIGHT TO RIGHT INTO FISI RETURN.	054138 - AVOCA HILLS TO PHOENIX ILLS QUARRY HEIGHTS DR. LEFT QUEEN NANDI DRIVE, F ENIX HIGHWAY, RIGHT INTO PARTHETON STREET, LEFT 054140 - AVOCA HILLS TO POINT ROAD ILLS DR LEFT QUEEN NANDI DRIVE RIGHT QUARRY HEIG NORTH COAST ROAD, JOIN UMGENI ROAD TURN LEFT T	INTO PAND GHTS DR TU TO ARGYLE E STREET,	CA HILLS DRIVE, TURN RIGHT TO P577 BECOMING R102, TURN YORA STREET, AND PROCEED TO THE PHOENIX TAXI RANK AND JRN AROUND QUARRY HEIGHTS TURN RIGHT TO QUEEN NANDI DR ROAD TURN RIGHT TO BRICKHILL ROAD JOIN POINT ROAD TURN LEFT INTO GREY STREET AND PROCEED TO THE RANK AND
, 12.1 12.2	2206LS2206LS0C FROM AVOCA H LEFT INTO PHOI RETURN. 2206LS2206LS0C FROM AVOCA H TURN RIGHT TO RIGHT INTO FISI RETURN. 2206LS2206LS0C FROM AVOCA H AROUND ON QU WAY, RIGHT INT	1054138 - AVOCA HILLS TO PHOENIX ILLS QUARRY HEIGHTS DR. LEFT QUEEN NANDI DRIVE, F ENIX HIGHWAY, RIGHT INTO PARTHETON STREET, LEFT 1054140 - AVOCA HILLS TO POINT ROAD ILLS DR LEFT QUEEN NANDI DRIVE RIGHT QUARRY HEIG NORTH COAST ROAD, JOIN UMGENI ROAD TURN LEFT 1 4ER STREET, INTO ALBERT STREET LEFT INTO CARLIST 1054141 - AVOCA HILLS - CITY MARKET VIA DUFFS ROAD, ILLS DR LEFT QUEEN NANDI DRIVE RIGHT QUARRY HEIG ARRY HEIGHTS DRIVE TURN RIGHT TO QUEEN NANDI D	INTO PAND GHTS DR TL TO ARGYLE E STREET, QUARRY H GHTS DR TL R. TURN RI ICTORIA ST	CA HILLS DRIVE, TURN RIGHT TO P577 BECOMING R102, TURN NORA STREET, AND PROCEED TO THE PHOENIX TAXI RANK AND JRN AROUND QUARRY HEIGHTS TURN RIGHT TO QUEEN NANDI DR R OAD TURN RIGHT TO BRICKHILL ROAD JOIN POINT ROAD TURN LEFT INTO GREY STREET AND PROCEED TO THE RANK AND IEIGHT. JRN GHT TO NORTH COAST ROAD, JOIN UMGENI ROAD JOIN SOLDIERS REET, LEFT INTO FIELD STREET, INTO ALBERT STREET, LEFT INTO
, 12.1 12.2 12.3	2206LS2206LS00 FROM AVOCA H LEFT INTO PHOI RETURN. 2206LS2206LS00 FROM AVOCA H TURN RIGHT TO RIGHT INTO FISI RETURN. 2206LS2206LS00 FROM AVOCA H AROUND ON QU WAY, RIGHT INT CARLISE STREE	1054138 - AVOCA HILLS TO PHOENIX ILLS QUARRY HEIGHTS DR. LEFT QUEEN NANDI DRIVE, F INIX HIGHWAY, RIGHT INTO PARTHETON STREET, LEFT 1054140 - AVOCA HILLS TO POINT ROAD ILLS DR LEFT QUEEN NANDI DRIVE RIGHT QUARRY HEIG NORTH COAST ROAD, JOIN UMGENI ROAD TURN LEFT 1ER STREET, INTO ALBERT STREET LEFT INTO CARLIST 1054141 - AVOCA HILLS - CITY MARKET VIA DUFFS ROAD, ILLS DR LEFT QUEEN NANDI DRIVE RIGHT QUARRY HEIG ARRY HEIGHTS DRIVE TURN RIGHT QUARRY HEIG ARRY HEIGHTS DRIVE TURN RIGHT TO QUEEN NANDI DI 0 QUEEN STREET INTO ALBERT STREET, RIGHT INTO VI	INTO PAND GHTS DR TU TO ARGYLE E STREET, /QUARRY H GHTS DR TU GHTS DR TU R. TURN RI ICTORIA ST IK AND RET	CA HILLS DRIVE, TURN RIGHT TO P577 BECOMING R102, TURN NORA STREET, AND PROCEED TO THE PHOENIX TAXI RANK AND JRN AROUND QUARRY HEIGHTS TURN RIGHT TO QUEEN NANDI DR ROAD TURN RIGHT TO BRICKHILL ROAD JOIN POINT ROAD TURN LEFT INTO GREY STREET AND PROCEED TO THE RANK AND IEIGHT. JRN GHT TO NORTH COAST ROAD, JOIN UMGENI ROAD JOIN SOLDIERS REET, LEFT INTO FIELD STREET, INTO ALBERT STREET, LEFT INTO FURN.
11) 12.1 12.2 12.3 12.4	2206LS2206LS00 FROM AVOCA H LEFT INTO PHOI RETURN. 2206LS2206LS00 FROM AVOCA H TURN RIGHT TO RIGHT INTO FISI RETURN. 2206LS2206LS00 FROM AVOCA H AROUND ON QU WAY, RIGHT INT CARLISE STREE 2206LS2206LS00 FROM QUARRY TURN RIGHT P5	1054138 - AVOCA HILLS TO PHOENIX ILLS QUARRY HEIGHTS DR. LEFT QUEEN NANDI DRIVE, F ENIX HIGHWAY, RIGHT INTO PARTHETON STREET, LEFT 1054140 - AVOCA HILLS TO POINT ROAD ILLS DR LEFT QUEEN NANDI DRIVE RIGHT QUARRY HEIG NORTH COAST ROAD, JOIN UMGENI ROAD TURN LEFT T 14ER STREET, INTO ALBERT STREET LEFT INTO CARLIST 1054141 - AVOCA HILLS - CITY MARKET VIA DUFFS ROAD ILLS DR LEFT QUEEN NANDI DRIVE RIGHT QUARRY HEIG ARRY HEIGHTS DRIVE TURN RIGHT TO QUEEN NANDI DI 0 QUEEN STREET INTO ALBERT STREET, RIGHT INTO VI 1, LEFT INTO GREY STREET AND PROCEED TO THE RAM 1054142 - AVOCA HILLS TO CITY MARKET VIA DUFFS / QU HEIGHTS DR LEFT QUEEN NANDI DRIVE RIGHT JOIN AVO 77 RIGHT M25/ KWAMASHU HIGHWAY JOIN NORTH COAS	INTO PANC SHTS DR TL TO ARGYLE E STREET, /QUARRY H SHTS DR TL R, TURN RI ICTORIA ST IK AND RET JARRY ROA DCA HILLS I ST ROAD JC	CA HILLS DRIVE, TURN RIGHT TO P577 BECOMING R102, TURN IORA STREET, AND PROCEED TO THE PHOENIX TAXI RANK AND JRN AROUND QUARRY HEIGHTS TURN RIGHT TO QUEEN NANDI DR. ROAD TURN RIGHT TO BRICKHILL ROAD JOIN POINT ROAD TURN LEFT INTO GREY STREET AND PROCEED TO THE RANK AND IEIGHT. JRN GHT TO NORTH COAST ROAD, JOIN UMGENI ROAD JOIN SOLDIERS REET, LEFT INTO FIELD STREET, INTO ALBERT STREET, LEFT INTO TURN. D

		<b>transport</b> Department: Transport Province of KwaZulu-Natal		GAZETTE LGKZNG10-2023-JUN REGION: ALL	
1)	Application Nun	nber: APP0157080	2)	Gazette Number: LGKZNG10-2023-JUN	
3)	Applicant: SL LA ID NO. 71071954 Association: DL		4)	Applicant Address: SUITE 32 UMNGENI CENTRE 273 UMNGENI ROAD DURBAN 4001	
5)	Existing Licence ID NO. NOT APF	Holder: NOT APPLICABLE	6)	Existing Licence Holder Address: NOT APPLICABLE	
7)	Type of applicat	ion: NEW OPERATING LICENCE	8)	Operating Licence Number: NOTAVAILABLE	
9)	Vehicle Type: M	INIBUS	10)	1 X 15 (SEATED) + 0 (STANDING)	
11)	Region: DURBA	N CENTRAL			
12.1	21004R11008Z10 FROM APPROVE	1049758 - DURBAN TO JOHANNESBURG ED TAXI RANK IN DURBAN TO WANDERERS STREET,	, JOHANNESBUF	RG TO PARK CITY TAXI RANK NO. 2 DIRECT AND RETURN.	
	ALONG N3 BY P		VEST JOHANNES	IE, EPSOME ROAD, UMGENI ROAD, LEOPOLD STREET, INTO AND SBURG, INTO AND ALONG HARROW ROAD, ANDERSON STREET, KI RANK JOHANNESBURG AND RETURN.	
	AND ALONG M2		AND PIETERMAI	T, ANDERSON STREET, INTO AND ALONG HARROW ROAD, INTO RITZBURG TO DURBAN, INTO OLD DUTCH ROAD, ALICE STREET, EET TAXI RANK.	
12.2	FROM CARTWR			OAD AND JOIN M4 PROCEED TO N2 AT BALLITO, PROCEED ALONG ROAD KRANSKOP TO KRANSKOP TAXI RANK AND RETURN.	
	ALONG M4 TO D		GENI ROAD, RIG	STANGER, INTO AND ALONG N2, JOIN M4 AT BALLITO, PROCEED HT INTO LEOPOLD STREET, RIGHT INTO WARWICK AVENUE, RIGH IK.	
12.3	21004R21004R00049746 - DURBAN TO MANGUZA FROM APPROVED TAXI RANKS IN DURBAN TO APPROVED TAXI RANKS IN MANGUZA DIRECT AND RETURN.				
	N2, INTO AND A			DAD AND JOIN M4 PROCEED TO N2 AT BALLITO, INTO AND ALONG NG R22 TO KWANGWANASE, INTO MAIN ROAD KWANGWANASE	
	RETURN				
	BALLITO, PROCI		TREET, LEFT IN	ND ALONG R38 PASSING JOZINI, INTO AND ALONG N2, JOIN M4 AT TO UMGENI ROAD, RIGHT INTO LEOPOLD STREET, RIGHT INTO RTWRIGHT FLATS TAXI RANK.	
12.4	21004R21004R00 APPROVED TAX	)049751 - DURBAN TO PONGOLA I RANKS IN DURBAN TO APPROVED TAXI RANKS IN	PONGOLA DIRE	CT AND RETURN.	
		GHT FLATS TAXI RANK, INTO UMGENI ROAD, INTO A NING INTO PONGOLA TAXI RANK AND RETURN.	ARGYLE ROAD J	OIN M4 PROCEED TO N2 AT BALLITO, INTO AND ALONG N2 TO	
	RETURN				
	UMGENI ROAD,			ALONG M4 TO DURBAN, RIGHT INTO ARGYLE ROAD, LEFT INTO SHT INTO ALICE STREET LEFT INTO ALBERT STREET, INTO	
12.5		0049757 - DURBAN TO FICKSBURG ED TAXI RANK IN DURBAN TO APPROVED TAXI RANK	( IN FICKSBURG	DIRECT AND RETURN	
	HARRISMITH IN		OURIESBERG, IN	GHT INTO AND ALONG LEOPOLD STREET INTO AND ALONG N3 TO ITO AND ALONG R26 TO FICKSBURG, INTO MC CABE STREET, INTO	
	RETURN TRIP.				
	FICKSBURG, INT			CABE STREET INTO AND ALONG R26, INTO AND ALONG R711 VIA SAN, INTO OLD DUTCH ROAD, ALICE STREET, LEFT INTO ALBERT	
	FROM FICKSBUI M13, JOIN N3 AT CARTWRIGHT F		NETOWN INTO A	RS ONLY): ND ALONG OLD MAIN ROAD RIGHT INTO CROMPTON STREET TO ITCH ROAD, ALICE STREET LEFT INTO ALBERT STREET TO	
12.6		0049761 - CHARTER SERVICE: INTS WITHIN THE PROVINCE OF KZN ONLY. NO PICI	KING UP OR SET	TING DOWN OF PASSENGERS EN ROUTE.	
12.7	FROM CRABBE			NUE / STAMFORDHILL ROAD INTO ARGYLE ROAD JOIN M4 NND ALONG R618 TO TAXI RANK AT HLABISA AND RETURN.	
	ROAD, LEFT INT			T BALLITO, PROCEED ALONG M4 TO DURBAN, RIGHT INTO ARGYLE WICK AVENUE, RIGHT INTO ALICE STREET, LEFT INTO ALBERT	

		transport		GAZETTE
2		Department:	_	
		Transport		
	August Augus	Province of KwaZulu-Na	atal	REGION: ALL
12.8	21004R2100BF1	0049739 - DURBAN TO LADYSMITH	/ EMNAMBITHI	
			IE STREET INTO FIRST AVENUE, JOIN EPSOME RO/ 13 AT COLENSO JOIN N11 INTO LADYSMITH AND TU	
	OLD DUTCH RO	AD, ALICE STREET, LEFT INTO ALB	ET, INTO N11, INTO AND ALONG R103, JOIN N3 AT C ERT STREET, UMGENI ROAD TO CRABBE STREET	
12.9			ROVED TAXI RANK IN MANDINI DIRECT AND RETURI	N
	ALONG N2 UNTI		TO UMGENI ROAD TURN INTO ARGYLE ROAD AND . DARNALL TO R102, INTO AND ALONG R102 TO R25 NI TAXI RANK AND RETURN.	
	RETURN TRIP.			
	ALONG R245, IN	TO N2, JOIN M4 AT BALLITO, PROC	NG MAIN ROAD FROM AMATIKULU, INTO R258, INTO EED ALONG M4 TO DURBAN, RIGHT INTO ARGYLE E, RIGHT INTO ALICE STREET, LEFT INTO ALBERT S	ROAD, LEFT INTO UMGENI ROAD, RIGHT INTO
12.10	21004R2100F51	0049737 - DURBAN TO NEWCASTLE		
	ALONG N3 AND	PROCEED TO R103 AT COLENSO I	IE STREET, INTO FIRST AVENUE INTO EPSOME RO/ NTO AND ALONG R103, INTO AND ALONG N11 TO NI EWCASTLE TAXI RANK AND RETURN.	
			ER STREET, INTO KIRKLAND STREET, INTO ALLEN S TO DURBAN, INTO OLD DUTCH ROAD, ALICE STREE	
12.11			ROVED TAXI RANK IN STANGER DIRECT AND RE TU	RN
			TO UMGENI ROAD TURN INTO ARGYLE ROAD AND . O CHIEF ALBERT LUTHULI STREET INTO BALCOMBI	
	RETURN TRIP.			
	INTO R214 VIA U	JMHLALI , INTO AND ALONG M4 TO	K INTO BALCOMBE ROAD, INTO CHIEF ALBERT LUT DURBAN, INTO ARGYLE ROAD, LEFT INTO UMGENI ET LEFT INTO ALBERT STREET, INTO CARTWRIGHT	ROAD, RIGHT INTO LEOPOLD STREET, RIGHT
12.12		0049749 - DURBAN TO MKUZE ED TAXI RANK IN DURBAN TO APPF	ROVED TAXI RANK IN MKUZE DIRECT AND RETURN.	
			ENI ROAD TURN INTO ARGYLE ROAD AND JOIN M4 VENUE TO MKUZE TAXI RANK AND RETURN.	PROCEED TO N2 AT BALLITO, INTO AND ALONG
	RETURN			
	RIGHT INTO AR	AXI RANK INTO EAGLE AVENUE, IN GYLE ROAD, LEFT INTO UMGENI R ERT STREET TO CARTWRIGHT FLA	ITO MAIN ROAD, INTO AND ALONG N2, JOIN M4 AT E DAD, RIGHT INTO LEOPOLD STREET, RIGHT INTO W TS TAXI RANK.	BALLITO, PROCEED ALONG M4 TO DURBAN, VARWICK AVENUE, RIGHT INTO ALICE STREET,
12.13		0049743 - DURBAN TO MELMOTH ED TAXI RANKS IN DURBAN TO APF	PROVED TAXI RANK IN MELMOTH DIRECT AND RET	URN.
			BORNE, INTO FIRST AVENUE / STAMFORDHILL ROA ID ALONG R66 TO MELMOTH, INTO AND VICTORIA S	
	RETURN			
	DURBAN, RIGHT	INTO ARGYLE ROAD, LEFT INTO U	ET, INTO AND ALONG R66, INTO AND ALONG N2, JC JMGENI ROAD, RIGHT INTO LEOPOLD STREET, RIGI NI ROAD TO CRABBE STREET TAXI RANK.	
12.14		0049740 - DURBAN TO GINGINDLO\		
			ROVED TAXI RANK IN GINGINDLOVU DIRECT AND R	
	ROAD JOIN M4 I	PROCEED TO N2 AT BALLITO, PRO	AXI RANK, INTO OSBORNE STREET, INTO FIRST AV CEED ALONG THE N2 TO R258, INTO AND ALONG R STREET TO GINGINDLOVU TAXI RANK AND RETURN	258, INTO AND ALONG ROAD R102 TO MAIN
	BALLITO, PROC	EED ALONG M4 TO DURBAN, RIGH	RANK INTO MAIN STREET, INTO AND ALONG R102, I T INTO ARGYLE ROAD, LEFT INTO UMGENI ROAD, F EFT INTO ALBERT STREET, INTO UMGENI ROAD TO	RIGHT INTO LEOPOLD STREET, RIGHT INTO

		transport		GAZETTE
275		Department:		
1		Transport		LGKZNG10-2023-JUN
	ALTER ALTER	Province of KwaZulu-Natal		REGION: ALL
12.15			TAXI RANK IN MTUBATUBA DIRECT AND RETU	JRN
	PROCEED TO N	2 AT BALLITO, INTO AND ALONG N2 TO BH	SBORNE STREET INTO FIRST AVENUE / STAM IOBOZA ROAD (MTUBATUBA) INTO AND ALON NTO AND ALONG NYATHI ROAD TO MTUBATU	
	RETURN TRIP.			
	INTO AND ALON	IG BHOBOZA ROAD, INTO AND ALONG N2,		S ROAD, INTO AND ALONG RIVERVIEW ROAD, O DURBAN, RIGHT INTO ARGYLE ROAD, LEFT E STREET, LEFT INTO ALBERT STREET,
12.16	FROM APPROVE	049752 - DURBAN TO NONGOMA ED TAXI RANK IN DURBAN TO APPROVED 1	TAXI RANK IN NONGOMA .	
	FORWARD TRIP			
	M4 PROCEED TO		R66, INTO AND ALONG R66 BY PASSING ESH	IFORDHILL ROAD INTO ARGYLE ROAD AND JOIN IOWE, INTO AND ALONG R34, TURN TO R66 TO
	RETURN TRIP.			
	AND ALONG N2,	JOIN M4 AT BALLITO, PROCEED ALONG M		O AND ALONG R66 BY PASSING ESHOWE, INTO EFT INTO UMGENI ROAD, RIGHT INTO LEOPOLD GENI ROAD, TO CRABBE STREET TAXI RANK.
12.17	21004R2207BP10	0049733 - DURBAN TO DUNDEE		
	N3 AND PROCEE		NG R103, JOIN N11 PROCEED TO R692 TO DU	D, UMGENI ROAD INTO LEOPOLD STREET JOIN INDEE INTO AND ALONG R68, INTO DUNDEE
			8, INTO AND ALONG R692, INTO AND ALONG I ROAD, ALICE STREET, LEFT INTO ALBERT ST	
12.18		0049745 - DURBAN TO BABANANGO ED TAXI RANK IN DURBAN TO APPROVED 1	TAXI RANK IN BABANANGO DIRECT AND RETU	JRN.
			AD TURN INTO ARGYLE ROAD AND JOIN M4 P ONG R68 TO TAXI RANK AT BABANANGO ANE	ROCEED TO N2 AT BALLITO, INTO AND ALONG ) RETURN.
	RETURN TRIP			
	INTO ARGYLE R		TO LEOPOLD STREET, RIGHT INTO WARWICK	LITO; PROCEED ALONG M4 TO DURBAN, RIGHT AVENUE, RIGHT INTO ALICE STREET, LEFT
12.19			TAXI RANK IN VRYHEID DIRECT AND RETURN	
	BALLITO INTO A		INTO AND ALONG R34 VIA MELMOTH AND CO	FORDHILL ROAD JOIN M4 PROCEED TO N2 AT NTINUE TO VRYHEID EAST ON R34 JOIN
	RETURN TRIP.			
	ALONG R66 VIA UMGENI ROAD,	GINGINDLOVU, INTO AND ALONG N2, JOIN		NTO AND ALONG R34 VIA MELMOTH, INTO AND IRBAN, RIGHT INTO ARGYLE ROAD, LEFT INTO REET, LEFT INTO ALBERT STREET, UMGENI
		RIP IS THE FORWARD TRIP IN REVERSE SA	AVE AND EXCEPT WHERE ONE WAY STREETS BLE TO THAT OF THE FORWARD TRIP AND AS	
12.20	21004R2207TM1	0049736 - DURBAN TO HLUHLUWE		
	N2 AT BALLITO,		EET, INTO FIRST AVENUE / STAMFORDHILL RO VE INTO MAIN ROAD HLULUWE, INTO HLULUW	DAD INTO ARGYLE ROAD JOIN M4 PROCEED TO /E TAXI RANK AND RETURN.
	RIGHT INTO ARC		GHT INTO LEOPOLD STREET, RIGHT INTO WA	T BALLITO; PROCEED ALONG M4 TO DURBAN, RWICK AVENUE, RIGHT INTO ALICE STREET,
12.21	21004R2207W31	0049734 - DURBAN TO RICHARDS BAY		
	N2 AT BALLITO,			DAD INTO ARGYLE ROAD JOIN M4 PROCEED TO ALONG BULLION ROAD, INTO KRUGER RAND
	ALONG N2, JOIN	M4 AT BALLITO, PROCEED ALONG M4 TO	DAD, INTO AND ALONG BULLION ROAD, ALON DURBAN, RIGHT INTO ARGYLE ROAD, LEFT I CE STREET, LEFT INTO ALBERT STREET, INTO	NTO UMGENI ROAD, RIGHT INTO LEOPOLD

		transport		GAZETTE
2		Department:		
		Transport		REGION: ALL
	SUR.	Province of KwaZulu-Natal		
12.22		0049741 - DURBAN TO EMPANGENI ED TAXI RANK IN DURBAN TO APPROVED T	AXI RANKS IN EMPANGENI DIRECT AND RE	TURN.
	N2 AT BALLITO,	STREET TAXI RANK, INTO OSBORNE STREI INTO AND ALONG N2 TO R66, INTO AND AL OSS HIGHWAY TO EMPANGENI "A" TAXI RAI	ONG R66 BY PASSING GINGINDLOVU, INTO	ROAD INTO ARGYLE ROAD JOIN M4 PROCEED TO ALONG R102 TO EMPANGENI, LEFT INTO AND
	RETURN			
	AND ALONG N2	, JOIN M4 AT BALLITO, PROCEED ALONG M4	TO DURBAN, RIGHT INTO ARGYLE ROAD,	ND ALONG R66 BY PASSING GINGINDLOVU, INTO LEFT INTO UMGENI ROAD, RIGHT INTO LEOPOLD TO UMGENI ROAD TO CRABBE STREET TAXI
	N2 AT BALLITO,		ONG R66 BY PASSING GINGINDLOVU INTO	ROAD INTO ARGYLE ROAD JOIN M4 PROCEED TO AND ALONG R102, INTO AND ALONG TANNER
	RETURN			
	N2, JOIN M4 AT INTO WARWICK	BALLITO, PROCEED ALONG M4 TO DURBAN AVENUE, RIGHT INTO ALICE STREET, LEFT	I, RIGHT INTO ARGYLE ROAD, INTO UMGEN	D ALONG R66 BY PASSING GINGINDLOVU, INTO II ROAD, RIGHT INTO LEOPOLD STREET, RIGHT D TO CRABBE STREET TAXI RANK.
12.23		0049760 - DURBAN TO WELKOM.		
	HARRISMITH, IN		KAL, INTO AND ALONG R70 VIA VENTERSBE	ONG LEOPOLD STREET INTO AND ALONG N3 TO ERG, INTO AND ALONG R73 VIA VIRGINIA INTO N.
	RETURN TRIP.			
	AND ALONG R7		VIA SENEKAL AND BETHLEHEM, INTO HARI	OAD, INTO AND ALONG R73 VIA VIRGINIA, INTO RISMITH, INTO AND ALONG N3 TO DURBAN, INTO (.
	ALTERNATIVEL	Y: VIA PINETOWN ON RETURN TRIPS TO DU	RBAN (DROP PASSENGERS ONLY).	
		ITO N3 INTO AND ALONG M13 TO PINETO EY INTO AND ALONG N3 TO DURBAN INTO		HT INTO CROMPTON STREET TO M13, JOIN N3 AT TWRIGHT FLATS TAXI RANK.
	NB: RETURN JO THE RETURN TH	RIP IS THE FORWARD TRIP IN REVERSE SA		IS IN CITY AREAS DO NOT ALLOW THIS WHER
12.24	21004R7203CE1	0049759 - DURBAN TO QWA QWA ED TAXI RANK IN DURBAN TO APPROVED T		ESCRIBED BY THE RELEVANT LOCAL AUTHORITY.
	ROUTE: FROM (	CARTWRIGHT FLATS TAXI RANK INTO AND		EOPOLD STREET, INTO AND ALONG N3 TO ALONG MAMPOI STREET TO QWAQWA TAXI RANK
	<b>ALTERNATIVEL</b>	YINTO AND ALONG N3 TO R74, INTO AND T TO QWAQWA TAXI RANK AND RETURN.	ALONG R74, TO R712, INTO AND ALONG R7	712, INTO AND ALONG R57 TO PHUTHADITJABA,
	RETURN TRIP.			
		QWAQWA TAXI RANK INTO AND ALONG MAI DURBAN, INTO OLD DUTCH ROAD, ALICE ST		AND ALONG R712 TO HARRISMITH, INTO AND ARTWRIGHT FLATS TAXI RANK.
	ALTERNATIVEL	Y: VIA PINETOWN ON RETURN TRIPS TO DU	RBAN (DROP PASSENGERS ONLY).	
	M13, JOIN N3 AT CARTWRIGHT F	A TAXI RANKTO N3 INTO AND ALONG M13 F PARADISE VALLEY INTO AND ALONG N3 T LATS TAXI RANK. RS TO BE PICKED UP IN PINETOWN.		N ROAD RIGHT INTO CROMPTON STREET TO STREET LEFT INTO ALBERT STREET TO
12.25	FROM CRABBE PROCEED TO N	10049731 - DURBAN TO MAHLABATHINI STREET TAXI RANK, INTO OSBORNE STREI 2 AT BALLITO, INTO AND ALONG N2 TO R66 ULUNDI, INTO PRINCESS MAGOGO STREET	, INTO AND ALONG R66 BY PASSING ESHON	ROAD INTO ARGYLE ROAD AND JOIN M4 WE, INTO AND ALONG R34, RIGHT INTO AND
	ESHOWE, INTO	STREET, RIGHT INTO WARWICK AVENUE, F	CEED ALONG M4 TO DURBAN, RIGHT INTO A	R34, INTO AND ALONG R66 BY PASSING ARGYLE ROAD, LEFT INTO UMGENI ROAD, RIGHT ERT STREET, INTO UMGENI ROAD TO CRABBE
12.26	2206LS22071P1	0053699 - DURBAN TO GINGINDLOVU		
	FROM APPROV	ED TAXI RANK IN DURBAN TO APPROVED T	AXI RANK IN GINGINDLOVU DIRECT AND RE	ETURN.
	PROCEED TO N	CRABBE STREET TAXI RANK, INTO OSBORN 2 AT BALLITO, PROCEED ALONG THE N2 TO CONTINUE ALONG MAIN STREET TO GINGII	R258, INTO AND ALONG R258, INTO AND A	
	RETURN TRIP.			
	DURBAN, RIGHT	GINGINDLOVU TAXI RANK INTO MAIN STREE FINTO ARGYLE ROAD, LEFT INTO UMGENI I NTO ALBERT STREET, INTO UMGENI ROAD	ROAD, RIGHT INTO LEOPOLD STREET, RIGH	14 AT BALLITO; PROCEED ALONG M4 TO IT INTO WARWICK AVENUE, RIGHT INTO ALICE

		transport Department: Transport		GAZETTE LGKZNG10-2023-JUN REGION: ALL
	ANNUAR SANK	Province of KwaZulu-Natal		REGION. ALL
12.27		0049748 - DURBAN TO ESHOWE ED TAXI RANK IN DURBAN TO APPROVED TAX	I RANK IN ESHOWE DIRECT AND RETURN.	
	PROCEED TO N	STREET TAXI RANK, LEFT INTO OSBORNE ST 2 AT BALLITO, CONTINUE ALONG N2 TO R66, D TO ESHOWE TAXI RANK AND RETURN.		
	RETURN			
	BALLITO, PROCI	TAXI RANK INTO OSBORNE ROAD, INTO AND EED ALONG M4 TO DURBAN, RIGHT INTO ARC IUE, RIGHT INTO ALICE STREET, LEFT INTO A	YLE ROAD, LEFT INTO UMGENI ROAD, RIG	
12.28	KZPRERC27280	38 - DURBAN TO STANDERTON.		
	STREET), INTO I INTO LYELL STR MBEKI DRIVE, IN		RIGHT TO R103, PASS COLENSO, PASS RO WCASTLE, LEFT TO ADELADE TAMBO STR	
	RETURN ROUTE	i.		
	TAMBO STREET MENTIONED BE	RTON TAXI RANK IN BURGER STREET, INTO M , LEFT TO N11 OFF RAMP AND TURN LEFT TO FORE ON N3, LEFT TO OLD DUTCH ROAD, INT , LEFT TO CRABBE STREET TAXI RANK.	R103, PASS ROOSBOM AND COLENSO OF	F RAMP AND LEFT TO N3, PASS ALL PLACES
12.29	KZPRERC27282	83 - DURBAN TO WITBANK.		
	STREET), INTO I		RIGHT TO R103, PASS COLENSO, PASS RO ADYSMITH, PASS NEWCASTLE, PASS CHAP	
	RETURN ROUTE	E.		
	AND LEFT TO R	AXI RANK IN WITBANK, LEFT TO BEAUTY STR 103, PASS ROOSBOM AND COLENSO OFF RAI TO INGCUCE (ALBERT STREET), INTO UMNGE	IP AND LEFT TO N3, LEFT TO OLD DUTCH I	ROAD, INTO JOHANNES NKOSI (ALICE
12.30	KZPRERC27285	77 - DURBAN TO VEREENIGING		
	STREET), INTO I	E ROAD TAXI RANK, LEFT TO FIRST AVENUE, N3, PASS PIETERMARITZBURG, PASS MOOI R ZOG STREET, LEFT TO UNION STREET, TO VI	VER, PASS HARRISMITH, PASS WARDEN, I	
	RETURN ROUTE	1		
		EFT TO OLD DUTCH ROAD, INTO JOHANNES N		ABOVE MENTIONED PLACES THAT ARE ON THE LBERT STREET), INTO UMGENI ROAD, LEFT TO

2	Department: Transport		GAZETTE LGKZNG10-2023-JUN
	Province of KwaZulu-Natal		REGION: ALL
)	Application Number: APP0157086	2)	Gazette Number: LGKZNG10-2023-JUN
;)	Applicant: SL LANGA ID NO. 7107195424086 Association: DURBAN LONG DISTANCE TAXI ASSOCIATION	4)	Applicant Address: SUITE 32 UMNGEIN CENTRE 273 UMNGEIN ROAD DURBAN 4001
5)	Existing Licence Holder: NOT APPLICABLE ID NO. NOT APPLICABLE	6)	Existing Licence Holder Address: NOT APPLICABLE
')	Type of application: NEW OPERATING LICENCE	8)	Operating Licence Number: NOTAVAILABLE
)) )	Vehicle Type: MIDIBUS Region: DURBAN CENTRAL	10)	1 X 22 (SEATED) + 0 (STANDING)
1) 2.1	21004R11008Z10049758 - DURBAN TO JOHANNESBURG		
	FROM APPROVED TAXI RANK IN DURBAN TO WANDERERS STREET, JOH		
	ROUTE: FROM CRABBE STREET / OSBORNE STREET TAXI RANK INTO FI ALONG N3 BY PASSING PIETERMARTIZBURG, HARRISMITH TO M2 WEST TROY STREET, PLAIN STREET, WANDERERS STREET, TO WANDERERS	JOHANNES	SBURG, INTO AND ALONG HARROW ROAD, ANDERSON STREET,
	RETURN TRIP.		
	ROUTE: FROM WANDERERS STREET TAXI RANK INTO PLAIN STREET, TF AND ALONG M2 EAST, INTO AND ALONG N3 PASSING HARRISMITH, AND LEFT INTO ALBERT STREET, UMGENI ROAD INTO CRABBE STREET / OSE	PIETERMA	RITZBURG TO DURBAN, INTO OLD DUTCH ROAD, ALICE STREET,
2.2	21004R21004R00049732 - DURBAN TO KRANSKOP FROM CARTWRIGHT FLATS TAXI RANK, INTO UMGENI ROAD TURN INTO N2 INTO AND ALONG R74 BY PASSING STANGER TO KRANSKOP, RIGHT	) ARGYLE R INTO MAIN	OAD AND JOIN M4 PROCEED TO N2 AT BALLITO, PROCEED ALONG ROAD KRANSKOP TO KRANSKOP TAXI RANK AND RETURN.
	FROM KRANSKOP TAXI RANK, INTO MAIN ROAD, INTO AND ALONG R74 E ALONG M4 TO DURBAN, RIGHT INTO ARGYLE ROAD, LEFT INTO UMGENI INTO ALICE STREET, LEFT INTO ALBERT STREET TO CARTWRIGHT FLAT	ROAD, RIG	HT INTO LEOPOLD STREET, RIGHT INTO WARWICK AVENUE, RIGH
2.3	21004R21004R00049746 - DURBAN TO MANGUZA FROM APPROVED TAXI RANKS IN DURBAN TO APPROVED TAXI RANKS II	N MANGUZ	A DIRECT AND RETURN.
	FROM CARTWRIGHT FLATS TAXI RANK INTO UMGENI ROAD TURN INTO A N2, INTO AND ALONG R38, INTO AND ALONG R38 BY PASSING JOZINI INT TO KWANGWANSE TAXI RANK AND RETURN.		
	RETURN		
	FROM KWANGWANASE TAXI RANK INTO MAIN ROAD, INTO AND ALONG F BALLITO, PROCEED ALONG M4 TO DURBAN, RIGHT INTO ARGYLE STREE WARWICK AVENUE, RIGHT INTO ALICE STREET, LEFT INTO ALBERT STR	ET, LEFT IN	TO UMGENI ROAD, RIGHT INTO LEOPOLD STREET, RIGHT INTO
2.4	21004R21004R00049751 - DURBAN TO PONGOLA APPROVED TAXI RANKS IN DURBAN TO APPROVED TAXI RANKS IN PON	GOLA DIRE	CT AND RETURN.
	FROM CARTWRIGHT FLATS TAXI RANK, INTO UMGENI ROAD, INTO ARGY PONGOLA, TURNING INTO PONGOLA TAXI RANK AND RETURN.	YLE ROAD J	OIN M4 PROCEED TO N2 AT BALLITO, INTO AND ALONG N2 TO
	RETURN		
	FROM PONGOLA TAXI RANK, INTO AND ALONG N2, JOIN M4 AT BALLITO, UMGENI ROAD, RIGHT INTO LEOPOLD STREET, RIGHT INTO WARWICK A CARTWRIGHT FLATS TAXI RANK.		
	21004R21004R00049757 - DURBAN TO FICKSBURG FROM APPROVED TAXI RANK IN DURBAN TO APPROVED TAXI RANK IN F		DIRECT AND RETURN
2.5	FORWARD TRIP		
2.5	FORWARD TRIP ROUTE: FROM CARTWRIGHT FLATS TAXI RANK INTO AND ALONG UMGE HARRISMITH INTO AND ALONG R712, INTO AND ALONG R711 VIA FOURI AND ALONG TOORN STREET TO TAXI RANK IN FICKSBURG AND RETURN	NI ROAD RI ESBERG, IN	
2.5	ROUTE: FROM CARTWRIGHT FLATS TAXI RANK INTO AND ALONG UMGE HARRISMITH INTO AND ALONG R712, INTO AND ALONG R711 VIA FOURI	NI ROAD RI ESBERG, IN	
2.5	ROUTE: FROM CARTWRIGHT FLATS TAXI RANK INTO AND ALONG UMGE HARRISMITH INTO AND ALONG R712, INTO AND ALONG R711 VIA FOURI AND ALONG TOORN STREET TO TAXI RANK IN FICKSBURG AND RETURN	INI ROAD RI ESBERG, IN N. T, INTO MC	ITO AND ALONG R26 TO FICKSBURG, INTO MC CABE STREET, INTO
2.5	ROUTE: FROM CARTWRIGHT FLATS TAXI RANK INTO AND ALONG UMGE HARRISMITH INTO AND ALONG R712, INTO AND ALONG R711 VIA FOURI AND ALONG TOORN STREET TO TAXI RANK IN FICKSBURG AND RETURN RETURN TRIP. ROUTE: FROM FICKSBURG TAXI RANK INTO AND ALONG TOORN STREE' FICKSBURG, INTO AND ALONG R712 TO HARRISMITH INTO AND ALONG 1	INI ROAD RI ESBERG, IN N. T, INTO MC N3 TO DURI PASSENGE DWN INTO A	ITO AND ALONG R26 TO FICKSBURG, INTO MC CABE STREET, INTO CABE STREET INTO AND ALONG R26, INTO AND ALONG R711 VIA 3AN, INTO OLD DUTCH ROAD, ALICE STREET, LEFT INTO ALBERT ERS ONLY): ND ALONG OLD MAIN ROAD RIGHT INTO CROMPTON STREET TO
	ROUTE: FROM CARTWRIGHT FLATS TAXI RANK INTO AND ALONG UMGE HARRISMITH INTO AND ALONG R712, INTO AND ALONG R711 VIA FOURI AND ALONG TOORN STREET TO TAXI RANK IN FICKSBURG AND RETURN RETURN TRIP. ROUTE: FROM FICKSBURG TAXI RANK INTO AND ALONG TOORN STREE' FICKSBURG, INTO AND ALONG R712 TO HARRISMITH INTO AND ALONG N STREET, INTO CARTWRIGHT FLATS TAXI RANK. ALTERNATIVELY: VIA PINETOWN ON RETURN TRIPS TO DURBAN (DROP FROM FICKSBURG TAXI RANKTO N3 INTO AND ALONG M13 TO PINETO M13, JOIN N3 AT PARADISE VALLEY INTO AND ALONG N3 TO DURBAN, IN CARTWRIGHT FLATS TAXI RANK.	T, INTO MC ESBERG, IN N. T, INTO MC N3 TO DURI PASSENGE WN INTO A NTO OLD DL	ITO AND ALONG R26 TO FICKSBURG, INTO MC CABE STREET, INTO CABE STREET INTO AND ALONG R26, INTO AND ALONG R711 VIA 3AN, INTO OLD DUTCH ROAD, ALICE STREET, LEFT INTO ALBERT ERS ONLY): ND ALONG OLD MAIN ROAD RIGHT INTO CROMPTON STREET TO JTCH ROAD, ALICE STREET LEFT INTO ALBERT STREET TO
2.5	ROUTE: FROM CARTWRIGHT FLATS TAXI RANK INTO AND ALONG UMGE HARRISMITH INTO AND ALONG R712, INTO AND ALONG R711 VIA FOURI AND ALONG TOORN STREET TO TAXI RANK IN FICKSBURG AND RETURN RETURN TRIP. ROUTE: FROM FICKSBURG TAXI RANK INTO AND ALONG TOORN STREET FICKSBURG, INTO AND ALONG R712 TO HARRISMITH INTO AND ALONG I STREET, INTO CARTWRIGHT FLATS TAXI RANK. ALTERNATIVELY: VIA PINETOWN ON RETURN TRIPS TO DURBAN (DROP FROM FICKSBURG TAXI RANKTO N3 INTO AND ALONG M13 TO PINETO M13, JOIN N3 AT PARADISE VALLEY INTO AND ALONG N3 TO DURBAN, IN CARTWRIGHT FLATS TAXI RANK. NO PASSENGERS TO BE PICKED UP IN PINETOWN. 21004R21004R00049761 - CHARTER SERVICE:	INI ROAD RI ESBERG, IN V. T, INTO MC N3 TO DURI PASSENGE WINI INTO A NTO OLD DL G UP OR SET FIRST AVE!	ITO AND ALONG R26 TO FICKSBURG, INTO MC CABE STREET, INTO CABE STREET INTO AND ALONG R26, INTO AND ALONG R711 VIA 3AN, INTO OLD DUTCH ROAD, ALICE STREET, LEFT INTO ALBERT ERS ONLY): ND ALONG OLD MAIN ROAD RIGHT INTO CROMPTON STREET TO JTCH ROAD, ALICE STREET LEFT INTO ALBERT STREET TO ITING DOWN OF PASSENGERS EN ROUTE. NUE / STAMFORDHILL ROAD INTO ARGYLE ROAD JOIN M4

		transport	GAZETTE	I.
22		Department:	LGKZNG10-2023-JU	
		Transport		
	AUR AUR	Province of KwaZulu-Nata		
12.8		0049739 - DURBAN TO LADYSMITH/ EN		
			STREET INTO FIRST AVENUE, JOIN EPSOME ROAD, UMGENI ROAD INTO LEOPO AT COLENSO JOIN N11 INTO LADYSMITH AND TURN AT QUEEN STREET TO LAD'	
			INTO N11, INTO AND ALONG R103, JOIN N3 AT COLENSO, INTO AND ALONG N3 T RT STREET, UMGENI ROAD TO CRABBE STREET TAXI RANK.	TO DURBAN, INTO
12.9			VED TAXI RANK IN MANDINI DIRECT AND RETURN	
	ALONG N2 UNTI		UMGENI ROAD TURN INTO ARGYLE ROAD AND JOIN M4 PROCEED TO N2 AT BA ARNALL TO R102, INTO AND ALONG R102 TO R258 INTO MANDINI, INTO AND ALC FAXI RANK AND RETURN.	
	RETURN TRIP.			
	ALONG R245, IN	ITO N2, JOIN M4 AT BALLITO, PROCEE	S MAIN ROAD FROM AMATIKULU, INTO R258, INTO AND ALONG R102 VIA DARNAI ED ALONG M4 TO DURBAN, RIGHT INTO ARGYLE ROAD, LEFT INTO UMGENI ROA RIGHT INTO ALICE STREET, LEFT INTO ALBERT STREET TO CARTWRIGHT FLATS	AD, RIGHT INTO
12.10	21004R2100F51	0049737 - DURBAN TO NEWCASTLE		
	ALONG N3 AND		STREET, INTO FIRST AVENUE INTO EPSOME ROAD AND TURN INTO LEOPOLD S O AND ALONG R103, INTO AND ALONG N11 TO NEWCASTLE, TURN INTO ALLEN /CASTLE TAXI RANK AND RETURN.	
			STREET, INTO KIRKLAND STREET, INTO ALLEN STREET, INTO AND ALONG N11, ) DURBAN, INTO OLD DUTCH ROAD, ALICE STREET	, INTO AND ALONG
12.11			VED TAXI RANK IN STANGER DIRECT AND RE TURN	
			UMGENI ROAD TURN INTO ARGYLE ROAD AND JOIN M4, INTO AND ALONG M4, CHIEF ALBERT LUTHULI STREET INTO BALCOMBE ROAD TO KWA DUKUZA/STAN	
	RETURN TRIP.			
	INTO R214 VIA L	JMHLALI , INTO AND ALONG M4 TO DU	NTO BALCOMBE ROAD, INTO CHIEF ALBERT LUTHULI STREET, JOIN THE R102 V JRBAN, INTO ARGYLE ROAD, LEFT INTO UMGENI ROAD, RIGHT INTO LEOPOLD S LEFT INTO ALBERT STREET, INTO CARTWRIGHT FLATS TAXI RANK.	YIA SHAKASKRAAL, STREET, RIGHT
12.12		0049749 - DURBAN TO MKUZE ED TAXI RANK IN DURBAN TO APPRO\	VED TAXI RANK IN MKUZE DIRECT AND RETURN.	
			I ROAD TURN INTO ARGYLE ROAD AND JOIN M4 PROCEED TO N2 AT BALLITO, II ENUE TO MKUZE TAXI RANK AND RETURN.	NTO AND ALONG
	RETURN			
	RIGHT INTO AR		) MAIN ROAD, INTO AND ALONG N2, JOIN M4 AT BALLITO, PROCEED ALONG M4 D, RIGHT INTO LEOPOLD STREET, RIGHT INTO WARWICK AVENUE, RIGHT INTO TAXI RANK.	
12.13		0049743 - DURBAN TO MELMOTH ED TAXI RANKS IN DURBAN TO APPRO	OVED TAXI RANK IN MELMOTH DIRECT AND RETURN.	
			ORNE, INTO FIRST AVENUE / STAMFORDHILL ROAD INTO ARGYLE ROAD JOIN MA ALONG R66 TO MELMOTH, INTO AND VICTORIA STREET TO MELMOTH TAXI RAN	
	RETURN			
	DURBAN, RIGHT	INTO ARGYLE ROAD, LEFT INTO UMO	; INTO AND ALONG R66, INTO AND ALONG N2, JOIN M4 AT BALLITO; PROCEED A GENI ROAD, RIGHT INTO LEOPOLD STREET, RIGHT IN TO WARWICK AVENUE, RI ROAD TO CRABBE STREET TAXI RANK.	ALONG M4 TO IGHT INTO ALICE
12.14	21004R22071P1	0049740 - DURBAN TO GINGINDLOVU		
	FROM APPROVE	ED TAXI RANK IN DURBAN TO APPROV	VED TAXI RANK IN GINGINDLOVU DIRECT AND RETURN	
	ROAD JOIN M4 I	PROCEED TO N2 AT BALLITO, PROCE	(I RANK, INTO OSBORNE STREET, INTO FIRST AVENUE / STAMFORDHILL ROAD I ED ALONG THE N2 TO R258, INTO AND ALONG R258, INTO AND ALONG ROAD R REET TO GINGINDLOVU TAXI RANK AND RETURN.	
	BALLITO, PROC	EED ALONG M4 TO DURBAN, RIGHT IN	NK INTO MAIN STREET, INTO AND ALONG R102, INTO AND ALONG R258, INTO N2 NTO ARGYLE ROAD, LEFT INTO UMGENI ROAD, RIGHT INTO LEOPOLD STREET, T INTO ALBERT STREET, INTO UMGENI ROAD TO CRABBE STREET TAXI RANK.	2, JOIN M4 AT RIGHT INTO

		transport	GAZETTE
2		Department:	
		Transport	REGION: ALL
	SURVEY SAUE	Province of KwaZulu-Natal	REGION. ALL
12.15			XI RANK IN MTUBATUBA DIRECT AND RETURN
	PROCEED TO N	2 AT BALLITO, INTO AND ALONG N2 TO BHOB	ORNE STREET INTO FIRST AVENUE / STAMFORDHILL ROAD INTO ARGYLE ROAD JOIN M4 30ZA ROAD (MTUBATUBA) INTO AND ALONG BHOBOZA ROAD, INTO AND ALONG O AND ALONG NYATHI ROAD TO MTUBATUBA TAXI RANK AND RETURN.
	RETURN TRIP.		
	INTO AND ALON INTO UMGENI R	IG BHOBOZA ROAD, INTO AND ALONG N2, JO	YATHI ROAD, INTO AND ALONG JOHN ROSS ROAD, INTO AND ALONG RIVERVIEW ROAD, IN M4 AT BALLITO, PROCEED ALONG M4 TO DURBAN, RIGHT INTO ARGYLE ROAD, LEFT INTO WARWICK AVENUE, RIGHT INTO ALICE STREET, LEFT INTO ALBERT STREET,
12.16		049752 - DURBAN TO NONGOMA ED TAXI RANK IN DURBAN TO APPROVED TA	XI RANK IN NONGOMA .
	FORWARD TRIP	<u>'</u>	
	M4 PROCEED TO		DRNE STREET, INTO FIRST AVENUE / STAMFORDHILL ROAD INTO ARGYLE ROAD AND JOI 66, INTO AND ALONG R66 BY PASSING ESHOWE, INTO AND ALONG R34, TURN TO R66 TO ND RETURN.
	RETURN TRIP.		
	AND ALONG N2,	, JOIN M4 AT BALLITO, PROCEED ALONG M4 1	SSING ULUNDI, INTO AND ALONG R34, INTO AND ALONG R66 BY PASSING ESHOWE, INTO TO DURBAN, RIGHT INTO ARGYLE ROAD, LEFT INTO UMGENI ROAD, RIGHT INTO LEOPOLE STREET, LEFT INTO ALBERT STREET, UMGENI ROAD, TO CRABBE STREET TAXI RANK.
12.17	21004R2207BP1	0049733 - DURBAN TO DUNDEE	
	N3 AND PROCE		r, INTO FIRST AVENUE JOIN EPSOME ROAD, UMGENI ROAD INTO LEOPOLD STREET JOIN R103, JOIN N11 PROCEED TO R692 TO DUNDEE INTO AND ALONG R68, INTO DUNDEE D RETURN.
			INTO AND ALONG R692, INTO AND ALONG N11, INTO AND ALONG R103, JOIN N3 AT DAD, ALICE STREET, LEFT INTO ALBERT STREET, UMGENI ROAD TO CRABBE STREET
12.18		0049745 - DURBAN TO BABANANGO ED TAXI RANK IN DURBAN TO APPROVED TAX	XI RANK IN BABANANGO DIRECT AND RETURN.
			TURN INTO ARGYLE ROAD AND JOIN M4 PROCEED TO N2 AT BALLITO, INTO AND ALONG IG R68 TO TAXI RANK AT BABANANGO AND RETURN.
	RETURN TRIP		
	INTO ARGYLE R		AND ALONG R66, INTO N2, JOIN M4 AT BALLITO; PROCEED ALONG M4 TO DURBAN, RIGHT LEOPOLD STREET, RIGHT INTO WARWICK AVENUE, RIGHT INTO ALICE STREET, LEFT
12.19		0049756 - DURBAN TO VRYHEID ED TAXI RANK IN DURBAN TO APPROVED TAX 9.	XI RANK IN VRYHEID DIRECT AND RETURN
	BALLITO INTO A		ORNE STREET, INTO FIRST AVENUE, STAMFORDHILL ROAD JOIN M4 PROCEED TO N2 AT TO AND ALONG R34 VIA MELMOTH AND CONTINUE TO VRYHEID EAST ON R34 JOIN EID TAXI RANK AND RETURN.
	RETURN TRIP.		
	ALONG R66 VIA UMGENI ROAD,	GINGINDLOVU, INTO AND ALONG N2, JOIN M	INTO STRETCH STREET, INTO R34 WEST, INTO AND ALONG R34 VIA MELMOTH, INTO AND 14 AT BALLITO, PROCEED ALONG M4 TO DURBAN, RIGHT INTO ARGYLE ROAD, LEFT INTO WARWICK AVENUE, RIGHT INTO ALICE STREET, LEFT INTO ALBERT STREET, UMGENI
		RIP IS THE FORWARD TRIP IN REVERSE SAVE	E AND EXCEPT WHERE ONE WAY STREETS IN CITY AREAS DO NOT ALLOW THIS E TO THAT OF THE FORWARD TRIP AND AS PRESCRIBED BY THE RELEVANT LOCAL
12.20	21004R2207TM1	0049736 - DURBAN TO HLUHLUWE	
	N2 AT BALLITO,		Γ, INTO FIRST AVENUE / STAMFORDHILL ROAD INTO ARGYLE ROAD JOIN M4 PROCEED TO INTO MAIN ROAD HLULUWE, INTO HLULUWE TAXI RANK AND RETURN.
	RIGHT INTO ARC		ONG R22, INTO AND ALONG N2, JOIN M4 AT BALLITO; PROCEED ALONG M4 TO DURBAN, IT INTO LEOPOLD STREET, RIGHT INTO WARWICK AVENUE, RIGHT INTO ALICE STREET, E STREET TAXI RANK
12.21	21004R2207W31	10049734 - DURBAN TO RICHARDS BAY	
	N2 AT BALLITO,		Γ, INTO FIRST AVENUE / STAMFORDHILL ROAD INTO ARGYLE ROAD JOIN M4 PROCEED TO NG R34 (JOHN ROSS HIGHWAY), INTO AND ALONG BULLION ROAD, INTO KRUGER RAND
	ALONG N2, JOIN	M4 AT BALLITO, PROCEED ALONG M4 TO DU	D, INTO AND ALONG BULLION ROAD, ALONG R34 (JOHN ROSS HIGHWAY), INTO AND JRBAN, RIGHT INTO ARGYLE ROAD, LEFT INTO UMGENI ROAD, RIGHT INTO LEOPOLD STREET, LEFT INTO ALBERT STREET, INTO UMGENI ROAD INTO CRABBE STREET TAXI

		transport	GAZETTE
2		Department:	
		Transport	REGION: ALL
	AND AND	Province of KwaZulu-Natal	REGION. ALL
12.22		0049741 - DURBAN TO EMPANGENI ED TAXI RANK IN DURBAN TO APPROVEI	D TAXI RANKS IN EMPANGENI DIRECT AND RETURN.
	N2 AT BALLITO,		REET, INTO FIRST AVENUE / STAMFORDHILL ROAD INTO ARGYLE ROAD JOIN M4 PROCEED TO ALONG R66 BY PASSING GINGINDLOVU, INTO ALONG R102 TO EMPANGENI, LEFT INTO AND RANK AND RETURN.
	RETURN		
	AND ALONG N2	, JOIN M4 AT BALLITO, PROCEED ALONG	HN ROSS HIGHWAY, RIGHT INTO R102, INTO AND ALONG R66 BY PASSING GINGINDLOVU, INTO M4 TO DURBAN, RIGHT INTO ARGYLE ROAD, LEFT INTO UMGENI ROAD, RIGHT INTO LEOPOL LICE STREET, LEFT INTO ALBERT STREET, INTO UMGENI ROAD TO CRABBE STREET TAXI
	N2 AT BALLITO,		REET, INTO FIRST AVENUE / STAMFORDHILL ROAD INTO ARGYLE ROAD JOIN M4 PROCEED T( ALONG R66 BY PASSING GINGINDLOVU INTO AND ALONG R102, INTO AND ALONG TANNER IL AND RETURN.
	RETURN		
	N2, JOIN M4 AT INTO WARWICK	BALLITO, PROCEED ALONG M4 TO DURE AVENUE, RIGHT INTO ALICE STREET, LE	NNER ROAD, INTO AND ALONG R102, INTO AND ALONG R66 BY PASSING GINGINDLOVU, INTO 3AN, RIGHT INTO ARGYLE ROAD, INTO UMGENI ROAD, RIGHT INTO LEOPOLD STREET, RIGHT EFT INTO ALBERT STREET, INTO UMGENI ROAD TO CRABBE STREET TAXI RANK.
12.23		10049760 - DURBAN TO WELKOM.	
	HARRISMITH, IN	TO AND ALONG N5 VIA BETHLEHEM, SE	ID ALONG UMGENI ROAD, RIGHT INTO AND ALONG LEOPOLD STREET INTO AND ALONG N3 TO NEKAL, INTO AND ALONG R70 VIA VENTERSBERG, INTO AND ALONG R73 VIA VIRGINIA INTO ROAD TO TAXI RANK IN WELKOM AND RETURN.
	RETURN TRIP.		
	AND ALONG R7	0 VIA VENTERSBERG, INTO AND ALONG	/ MOTHUSI ROAD, INTO AND ALONG POWER ROAD, INTO AND ALONG R73 VIA VIRGINIA, INTO N5 VIA SENEKAL AND BETHLEHEM, INTO HARRISMITH, INTO AND ALONG N3 TO DURBAN, INT( STREET, INTO CARTWRIGHT FLATS TAXI RANK.
	ALTERNATIVEL	Y: VIA PINETOWN ON RETURN TRIPS TO	DURBAN (DROP PASSENGERS ONLY).
			TOWN INTO AND ALONG OLD MAIN ROAD RIGHT INTO CROMPTON STREET TO M13, JOIN N3 A TO OLD DUTCH ROAD, ALICE STREET TO CARTWRIGHT FLATS TAXI RANK.
	NO PASSENGER NB: RETURN JO	RS TO BE PICKED UP IN PINETOWN.	
	THE RETURN TH	RIP IS THE FORWARD TRIP IN REVERSE	SAVE AND EXCEPT WHERE ONE WAY STREETS IN CITY AREAS DO NOT ALLOW THIS WHER TO THAT OF THE FORWARD TRIP AND AS PRESCRIBED BY THE RELEVANT LOCAL AUTHORIT'
12.24			D TAXI RANK IN QWAQWA DIRECT AND RETURN
			ID ALONG UMGENI ROAD, INTO AND ALONG LEOPOLD STREET, INTO AND ALONG N3 TO D ALONG R57 TO PHUTHADITJABA INTO AND ALONG MAMPOI STREET TO QWAQWA TAXI RAN
		YINTO AND ALONG N3 TO R74, INTO A T TO QWAQWA TAXI RANK AND RETURN	ND ALONG R74, TO R712, INTO AND ALONG R712, INTO AND ALONG R57 TO PHUTHADITJABA, J.
	RETURN TRIP.		
	ALONG N3 TO D	OURBAN, INTO OLD DUTCH ROAD, ALICE	MAMPOI STREET, INTO AND ALONG R57, INTO AND ALONG R712 TO HARRISMITH, INTO AND STREET, LEFT INTO ALBERT STREET, INTO CARTWRIGHT FLATS TAXI RANK.
		Y: VIA PINETOWN ON RETURN TRIPS TO	
	M13, JOIN N3 AT CARTWRIGHT F		M13 TO PINETOWN INTO AND ALONG OLD MAIN ROAD RIGHT INTO CROMPTON STREET TO 3 TO DURBAN INTO OLD DUTCH ROAD, ALICE STREET LEFT INTO ALBERT STREET TO
12.25	2206LS2206YW1	10049731 - DURBAN TO MAHLABATHINI	
	PROCEED TO N	2 AT BALLITO, INTO AND ALONG N2 TO F	REET, INTO FIRST AVENUE / STAMFORDHILL ROAD INTO ARGYLE ROAD AND JOIN M4 866, INTO AND ALONG R66 BY PASSING ESHOWE, INTO AND ALONG R34, RIGHT INTO AND EET TO ULUNDI TAXI RANK AND RETURN.
	ESHOWE, INTO INTO LEOPOLD STREET TAXI R	AND ALONG N2, JOIN M4 AT BALLITO, PF STREET, RIGHT INTO WARWICK AVENUE ANK.	EET, INTO AND ALONG R66, INTO AND ALONG R34, INTO AND ALONG R66 BY PASSING ROCEED ALONG M4 TO DURBAN, RIGHT INTO ARGYLE ROAD, LEFT INTO UMGENI ROAD, RIGH E, RIGHT INTO ALICE STREET, LEFT INTO ALBERT STREET, INTO UMGENI ROAD TO CRABBE
12.26		0053699 - DURBAN TO GINGINDLOVU	
	PROCEED TO N		RNE STREET, INTO FIRST AVENUE/STAMFORDHILL ROAD INTO ARGYLE ROAD JOIN M4 2 TO R258, INTO AND ALONG R258, INTO AND ALONG ROAD R102 TO MAIN STREET, IGINDLOVU TAXI RANK AND RETURN.
	RETURN TRIP.		
	DURBAN, RIGHT		REET, INTO AND ALONG R258, INTO N2, JOIN M4 AT BALLITO; PROCEED ALONG M4 TO NI ROAD, RIGHT INTO LEOPOLD STREET, RIGHT INTO WARWICK AVENUE, RIGHT INTO ALICE AD TO CRABBE STREET TAXI RANK.

		transport	GAZETTE	
235		Department:		
1		Transport	LGKZNG10-2023-JUN	
	Survey and the survey of the s	Province of KwaZulu-Natal	REGION: ALL	
12.27		)049748 - DURBAN TO ESHOWE ED TAXI RANK IN DURBAN TO APPROVED TAXI RANK IN ESHOWE DIR	ECT AND RETURN.	
	PROCEED TO N	STREET TAXI RANK, LEFT INTO OSBORNE STREET INTO FIRST AVEN 2 AT BALLITO, CONTINUE ALONG N2 TO R66, INTO AND ALONG R66, 1 D TO ESHOWE TAXI RANK AND RETURN.		
	RETURN			
	BALLITO, PROCI	TAXI RANK INTO OSBORNE ROAD, INTO AND ALONG JOHN ROSS HIG EED ALONG M4 TO DURBAN, RIGHT INTO ARGYLE ROAD, LEFT INTO IUE, RIGHT INTO ALICE STREET, LEFT INTO ALBERT STREET, UMGEN	UMGENI ROAD, RIGHT INTO LEOPOLD STREET, RIGHT INTO	
12.28	KZPRERC27280	38 - DURBAN TO STANDERTON.		
	STREET), INTO I INTO LYELL STR MBEKI DRIVE, IN	E ROAD TAXI RANK, LEFT TO FIRST AVENUE, BECOMES EPSOM ROA N3, PASS MOOI RIVER OFF RAMP AND TURN RIGHT TO R103, PASS C REET, LYELL STREET BECOMES N11, PASS NEWCASTLE, LEFT TO AD ITO R23 PASS PERDEKOP, R23 BECOMES R546, RIGHT TO VRY STRE IT INTO BURGER STREET TAXI RANK.	OLENSO, PASS ROOSBOM OFF RAMP AND TURN RIGHT TO N11, ELADE TAMBO STREET, PASS VOLKSRUST, RIGHT TO GOVAN	
	RETURN ROUTE	i.		
	FROM STANDERTON TAXI RANK IN BURGER STREET, INTO MONANI MASIYELA STREET, LEFT TO VRY STREET, LEFT TO R23, RIGHT TO ADELADE TAMBO STREET, LEFT TO N11 OFF RAMP AND TURN LEFT TO R103, PASS ROOSBOM AND COLENSO OFF RAMP AND LEFT TO N3, PASS ALL PLACES MENTIONED BEFORE ON N3, LEFT TO OLD DUTCH ROAD, INTO JOHANNES NKOSI (ALICE STREET), LEFT TO INGCUCE (ALBERT STREET), INTO UMNGENI ROAD, LEFT TO CRABBE STREET TAXI RANK.			
12.29	KZPRERC27282	83 - DURBAN TO WITBANK.		
	STREET), INTO I INTO LYELL STR	E ROAD TAXI RANK, LEFT TO FIRST AVENUE, BECOMES EPSOM ROA N3, PASS MOOI RIVER OFF RAMP AND TURN RIGHT TO R103, PASS C REET, LYELL STREET BECOMING N11, PASS LADYSMITH, PASS NEWC ASS ERMELO, PASS HENDRINA, LEFT TO R38, RIGHT TO R542, RIGHT	OLENSO, PASS ROOSBOM OFF RAMP AND TURN RIGHT TO N11, ASTLE, PASS CHARLESTOWN, PASS VOLKSRUST, PASS	
	RETURN ROUTE	<u>.</u>		
	AND LEFT TO R	AXI RANK IN WITBANK, LEFT TO BEAUTY STREET, LEFT TO R544, RIG 103, PASS ROOSBOM AND COLENSO OFF RAMP AND LEFT TO N3, LE TO INGCUCE (ALBERT STREET), INTO UMNGENI ROAD, LEFT TO CRA	FT TO OLD DUTCH ROAD, INTO JOHANNES NKOSI (ALICE	
12.30	KZPRERC27285	77 - DURBAN TO VEREENIGING		
	STREET), INTO I	E ROAD TAXI RANK, LEFT TO FIRST AVENUE, BECOMES EPSOM ROA N3, PASS PIETERMARITZBURG, PASS MOOI RIVER, PASS HARRISMITI ZOG STREET, LEFT TO UNION STREET, TO VEREENIGING TAXI RANK	H, PASS WARDEN, LEFT TO R54, LEFT TO R42, RIGHT TO	
	RETURN ROUTE	:		
		GING TAXI RANK (RS022), RIGHT TO GENERAL HERTZOG, RIGHT R54 EFT TO OLD DUTCH ROAD, INTO JOHANNES NKOSI (ALICE STREET), I T TAXI RANK.		

		<b>transport</b> Department: Transport <b>Province of KwaZulu-Natal</b>		GAZETTE LGKZNG10-2023-JUN REGION: ALL
1) 3)	Applicant: SL L/ ID NO. 71071954		2) 4)	Gazette Number: LGKZNG10-2023-JUN Applicant Address: SUITE 32 UMNGENI CENTRE 273 UMNGENI ROAD DURBAN
5)	Existing Licence ID NO. NOT APP	e Holder: NOT APPLICABLE LICABLE	6)	4001 Existing Licence Holder Address: NOT APPLICABLE
7) 9) 11)	Type of applicat Vehicle Type: M Region: DURBA		8) 10)	<b>Operating Licence Number:</b> NOTAVAILABLE 1 X 15 (SEATED) + 0 (STANDING)
, 12.1	21004R11008Z10	049758 - DURBAN TO JOHANNESBURG		RG TO PARK CITY TAXI RANK NO. 2 DIRECT AND RETURN.
	ROUTE: FROM ( ALONG N3 BY P TROY STREET, J RETURN TRIP. ROUTE: FROM V AND ALONG M2	RABBE STREET / OSBORNE STREET TAXI RANK INTO ASSING PIETERMARTIZBURG, HARRISMITH TO M2 WE PLAIN STREET, WANDERERS STREET, TO WANDERER VANDERERS STREET TAXI RANK INTO PLAIN STREET, EAST, INTO AND ALONG N3 PASSING HARRISMITH, AN	FIRST AVENL ST JOHANNES S STREET TA TROY STREE	IE, EPSOME ROAD, UMGENI ROAD, LEOPOLD STREET, INTO AND BURG, INTO AND ALONG HARROW ROAD, ANDERSON STREET, KI RANK JOHANNESBURG AND RETURN. T, ANDERSON STREET, INTO AND ALONG HARROW ROAD, INTO RITZBURG TO DURBAN, INTO OLD DUTCH ROAD, ALICE STREET,
12.2	21004R21004R0 FROM CARTWR		TO ARGYLE R	EET TAXI RANK. OAD AND JOIN M4 PROCEED TO N2 AT BALLITO, PROCEED ALONG ROAD KRANSKOP TO KRANSKOP TAXI RANK AND RETURN.
	ALONG M4 TO D		NI ROAD, RIG	I STANGER, INTO AND ALONG N2, JOIN M4 AT BALLITO, PROCEED HT INTO LEOPOLD STREET, RIGHT INTO WARWICK AVENUE, RIGHT IK.
12.3 21004R21004R00049746 - DURBAN TO MANGUZA FROM APPROVED TAXI RANKS IN DURBAN TO APPROVED TAXI RANKS IN MANGUZA DIRECT AND RETURN.		A DIRECT AND RETURN.		
	N2, INTO AND A			DAD AND JOIN M4 PROCEED TO N2 AT BALLITO, INTO AND ALONG ING R22 TO KWANGWANASE, INTO MAIN ROAD KWANGWANASE
	BALLITO, PROC		REET, LEFT IN	ND ALONG R38 PASSING JOZINI, INTO AND ALONG N2, JOIN M4 AT TO UMGENI ROAD, RIGHT INTO LEOPOLD STREET, RIGHT INTO RTWRIGHT FLATS TAXI RANK.
12.4		0049751 - DURBAN TO PONGOLA I RANKS IN DURBAN TO APPROVED TAXI RANKS IN PC	NGOLA DIRE	CT AND RETURN.
		GHT FLATS TAXI RANK, INTO UMGENI ROAD, INTO AR NING INTO PONGOLA TAXI RANK AND RETURN.	GYLE ROAD J	OIN M4 PROCEED TO N2 AT BALLITO, INTO AND ALONG N2 TO
	RETURN			
	UMGENI ROAD,			ALONG M4 TO DURBAN, RIGHT INTO ARGYLE ROAD, LEFT INTO SHT INTO ALICE STREET LEFT INTO ALBERT STREET, INTO
12.5		0049757 - DURBAN TO FICKSBURG ED TAXI RANK IN DURBAN TO APPROVED TAXI RANK IN	N FICKSBURG	DIRECT AND RETURN
	HARRISMITH IN		RIESBERG, IN	GHT INTO AND ALONG LEOPOLD STREET INTO AND ALONG N3 TO ITO AND ALONG R26 TO FICKSBURG, INTO MC CABE STREET, INTO
	RETURN TRIP.			
	FICKSBURG, INT			CABE STREET INTO AND ALONG R26, INTO AND ALONG R711 VIA 3AN, INTO OLD DUTCH ROAD, ALICE STREET, LEFT INTO ALBERT
	FROM FICKSBU M13, JOIN N3 AT CARTWRIGHT F		TOWN INTO A	RS ONLY): ND ALONG OLD MAIN ROAD RIGHT INTO CROMPTON STREET TO ITCH ROAD, ALICE STREET LEFT INTO ALBERT STREET TO
12.6		0049761 - CHARTER SERVICE: INTS WITHIN THE PROVINCE OF KZN ONLY. NO PICKIN	NG UP OR SET	TING DOWN OF PASSENGERS EN ROUTE.
12.7	FROM CRABBE			NUE / STAMFORDHILL ROAD INTO ARGYLE ROAD JOIN M4 NND ALONG R618 TO TAXI RANK AT HLABISA AND RETURN.
	ROAD, LEFT INT			T BALLITO, PROCEED ALONG M4 TO DURBAN, RIGHT INTO ARGYLE WICK AVENUE, RIGHT INTO ALICE STREET, LEFT INTO ALBERT

		transport		
		Transport		
	Autor Autor	Province of KwaZulu-Nata	I	REGION: ALL
12.8	21004R2100BF1	0049739 - DURBAN TO LADYSMITH/ EM	NAMBITHI	
				DAD, UMGENI ROAD INTO LEOPOLD STREET, JOIN JRN AT QUEEN STREET TO LADYSMITH TAXI RANK
	OLD DUTCH RO	AD, ALICE STREET, LEFT INTO ALBERT	NTO N11, INTO AND ALONG R103, JOIN N3 AT C I STREET, UMGENI ROAD TO CRABBE STREET	COLENSO, INTO AND ALONG N3 TO DURBAN, INTO TAXI RANK.
12.9			ED TAXI RANK IN MANDINI DIRECT AND RETUR	N
	ALONG N2 UNTI		RNALL TO R102, INTO AND ALONG R102 TO R2	JOIN M4 PROCEED TO N2 AT BALLITO, INTO AND 58 INTO MANDINI, INTO AND ALONG MAIN ROAD
	RETURN TRIP.			
	ALONG R245, IN	ITO N2, JOIN M4 AT BALLITO, PROCEED	MAIN ROAD FROM AMATIKULU, INTO R258, INT D ALONG M4 TO DURBAN, RIGHT INTO ARGYLE IGHT INTO ALICE STREET, LEFT INTO ALBERT :	ROAD, LEFT INTO UMGENI ROAD, RIGHT INTO
12.10	21004R2100F510	0049737 - DURBAN TO NEWCASTLE		
	ALONG N3 AND		AND ALONG R103, INTO AND ALONG N11 TO N	DAD AND TURN INTO LEOPOLD STREET, INTO AND NEWCASTLE, TURN INTO ALLEN STREET, INTO
			STREET, INTO KIRKLAND STREET, INTO ALLEN DURBAN, INTO OLD DUTCH ROAD, ALICE STRE	STREET, INTO AND ALONG N11, INTO AND ALONG ET
12.11			ED TAXI RANK IN STANGER DIRECT AND RE TU	URN
	ROUTE: FROM ( UMHLALI, JOIN I AND RETURN.	CARTWRIGHT FLATS TAXI RANK INTO U R102 VIA SHAKASKRAAL TURN INTO CI	JMGENI ROAD TURN INTO ARGYLE ROAD AND HIEF ALBERT LUTHULI STREET INTO BALCOME	JOIN M4, INTO AND ALONG M4, INTO R214 VIA 3E ROAD TO KWA DUKUZA/STANGER TAXI RANK
	RETURN TRIP.			
	INTO R214 VIA U	JMHLALI , INTO AND ALONG M4 TO DUF		THULI STREET, JOIN THE R102 VIA SHAKASKRAAL, II ROAD, RIGHT INTO LEOPOLD STREET, RIGHT IT FLATS TAXI RANK.
12.12		0049749 - DURBAN TO MKUZE ED TAXI RANK IN DURBAN TO APPROV	ED TAXI RANK IN MKUZE DIRECT AND RETURN	۹.
			ROAD TURN INTO ARGYLE ROAD AND JOIN M4 NUE TO MKUZE TAXI RANK AND RETURN.	PROCEED TO N2 AT BALLITO, INTO AND ALONG
	RETURN			
	RIGHT INTO AR			BALLITO, PROCEED ALONG M4 TO DURBAN, WARWICK AVENUE, RIGHT INTO ALICE STREET,
12.13		0049743 - DURBAN TO MELMOTH ED TAXI RANKS IN DURBAN TO APPRO	VED TAXI RANK IN MELMOTH DIRECT AND RET	TURN.
				DAD INTO ARGYLE ROAD JOIN M4 PROCEED TO N2 STREET TO MELMOTH TAXI RANK AND RETURN.
	RETURN			
	DURBAN, RIGHT			OIN M4 AT BALLITO; PROCEED ALONG M4 TO GHT IN TO WARWICK AVENUE, RIGHT INTO ALICE
12.14		0049740 - DURBAN TO GINGINDLOVU		
			ED TAXI RANK IN GINGINDLOVU DIRECT AND F	
	ROAD JOIN M4 I	PROCEED TO N2 AT BALLITO, PROCEE	RANK, INTO OSBORNE STREET, INTO FIRST A' D ALONG THE N2 TO R258, INTO AND ALONG F EET TO GINGINDLOVU TAXI RANK AND RETURI	R258, INTO AND ALONG ROAD R102 TO MAIN
	BALLITO, PROC	EED ALONG M4 TO DURBAN, RIGHT IN	K INTO MAIN STREET, INTO AND ALONG R102, TO ARGYLE ROAD, LEFT INTO UMGENI ROAD, INTO ALBERT STREET, INTO UMGENI ROAD TO	RIGHT INTO LEOPOLD STREET, RIGHT INTO

		transport		GAZETTE
235		Department:		
R		Transport		LGKZNG10-2023-JUN
	STATUTE SUIT	Province of KwaZulu-Natal		REGION: ALL
12.15		0049747 - DURBAN TO MTUBATUBA ED TAXI RANK IN DURBAN TO APPROVED TAXI RAI	NK IN MTUBATUBA DIRECT AND RETU	RN
	PROCEED TO N2	CRABBE STREET TAXI RANK, LEFT INTO OSBORNE 2 AT BALLITO, INTO AND ALONG N2 TO BHOBOZA AD, INTO AND ALONG JOHN ROSS ROAD, INTO ANI	ROAD (MTUBATUBA) INTO AND ALONG	G BHOBOZA ROAD, INTO AND ALONG
	RETURN TRIP.			
	INTO AND ALON INTO UMGENI R	ITUBATUBA TAXI RANK, INTO AND ALONG NYATHI G BHOBOZA ROAD, INTO AND ALONG N2, JOIN M4 OAD, RIGHT INTO LEOPOLD STREET, RIGHT INTO TO CRABBE STREET TAXI RANK	AT BALLITO, PROCEED ALONG M4 TO	DURBAN, RIGHT INTO ARGYLE ROAD, LEFT
12.16		049752 - DURBAN TO NONGOMA ED TAXI RANK IN DURBAN TO APPROVED TAXI RAI	NK IN NONGOMA .	
	FORWARD TRIP			
	M4 PROCEED TO	CRABBE STREET TAXI RANK LEFT INTO OSBORNE O N2 AT BALLITO, INTO AND ALONG N2 TO R66, IN VASSING ULUNDI TO NONGOMA TAXI RANK AND RI	TO AND ALONG R66 BY PASSING ESH	
	RETURN TRIP.			
	AND ALONG N2,	NONGOMA TAXI RANK, TURN INTO R66 BY PASSIN JOIN M4 AT BALLITO, PROCEED ALONG M4 TO DU INTO WARWICK AVENUE, RIGHT INTO ALICE STRE	IRBAN, RIGHT INTO ARGYLE ROAD, LE	EFT INTO UMGENI ROAD, RIGHT INTO LEOPOLD
12.17	21004R2207BP10	0049733 - DURBAN TO DUNDEE		
	N3 AND PROCEE	STREET TAXI RANK, INTO OSBORNE STREET, INTO ED ALONG N3 TO R103 AT COLENSO, ALONG R103 ICTORIA STREET TAXI RANK IN DUNDEE AND RET	, JOIN N11 PROCEED TO R692 TO DU	
		A STREET TAXI RANK INTO AND ALONG R68, INTO A AND ALONG N3 TO DURBAN, OLD DUTCH ROAD, A		
12.18		0049745 - DURBAN TO BABANANGO ED TAXI RANK IN DURBAN TO APPROVED TAXI RAI	NK IN BABANANGO DIRECT AND RETU	JRN.
		IGHT FLATS TAXI RANK INTO UMGENI ROAD TURN INTO AND ALONG R66, LEFT INTO AND ALONG R6		
	RETURN TRIP			
	INTO ARGYLE R	IGO TAXI RANK INTO AND ALONG R68, INTO AND A OAD, LEFT INTO UMGENI ROAD, RIGHT INTO LEOF TREET, TO CARTWRIGHT FLATS TAXI RANK.		
12.19		0049756 - DURBAN TO VRYHEID ED TAXI RANK IN DURBAN TO APPROVED TAXI RAI	NK IN VRYHEID DIRECT AND RETURN	
	BALLITO INTO A	CRABBE STREET TAXI RANK LEFT INTO OSBORNE ND ALONG N2, TO R66 VIA GINGINDLOVU INTO AN ET AND TURN AT BOCRET STREET TO VRYHEID T.	D ALONG R34 VIA MELMOTH AND COI	
	RETURN TRIP.			
	ALONG R66 VIA UMGENI ROAD,	/RYHEID TAXI RANK INTO BOCRET STREET, INTO : GINGINDLOVU, INTO AND ALONG N2, JOIN M4 AT I RIGHT INTO LEOPOLD STREET, RIGHT INTO WARV BE STREET TAXI RANK.	BALLITO, PROCEED ALONG M4 TO DU	RBAN, RIGHT INTO ARGYLE ROAD, LEFT INTO
		URNEY RIP IS THE FORWARD TRIP IN REVERSE SAVE AND HE ROUTE SHALL BE AS CLOSE AS POSSIBLE TO "		
12.20	21004R2207TM1	0049736 - DURBAN TO HLUHLUWE		
	N2 AT BALLITO,	STREET TAXI RANK, INTO OSBORNE STREET, INTO INTO AND ALONG N2 TO R22 AT HLUHLUWE INTO		
	RIGHT INTO ARC	E TAXI RANK, INTO MAIN ROAD, INTO AND ALONG GYLE ROAD, LEFT INTO UMGENI ROAD, RIGHT INT ERT STREET, INTO UMGENI ROAD TO CRABBE STF	O LEOPOLD STREET, RIGHT INTO WA	
12.21	21004R2207W31	0049734 - DURBAN TO RICHARDS BAY		
	N2 AT BALLITO,	STREET TAXI RANK, INTO OSBORNE STREET, INT( INTO AND ALONG N2 TO R34, INTO AND ALONG R3 RDSBAY TAXI RANK AND RETURN.		
	ALONG N2, JOIN	SBAY TAXI RANK, INTO KRUGER RAND ROAD, INT I M4 AT BALLITO, PROCEED ALONG M4 TO DURBA INTO WARWICK AVENUE, RIGHT INTO ALICE STRE	N, RIGHT INTO ARGYLE ROAD, LEFT II	NTO UMGENI ROAD, RIGHT INTO LEOPOLD

		transport		GAZETTE
2		Department:		
		Transport		REGION: ALL
	SUR.	Province of KwaZulu-Natal		
12.22		0049741 - DURBAN TO EMPANGENI ED TAXI RANK IN DURBAN TO APPROVED T	AXI RANKS IN EMPANGENI DIRECT AND RE	TURN.
	N2 AT BALLITO,	STREET TAXI RANK, INTO OSBORNE STREI INTO AND ALONG N2 TO R66, INTO AND AL OSS HIGHWAY TO EMPANGENI "A" TAXI RAI	ONG R66 BY PASSING GINGINDLOVU, INTO	ROAD INTO ARGYLE ROAD JOIN M4 PROCEED TO ALONG R102 TO EMPANGENI, LEFT INTO AND
	RETURN			
	AND ALONG N2	, JOIN M4 AT BALLITO, PROCEED ALONG M4	TO DURBAN, RIGHT INTO ARGYLE ROAD,	ND ALONG R66 BY PASSING GINGINDLOVU, INTO LEFT INTO UMGENI ROAD, RIGHT INTO LEOPOLD TO UMGENI ROAD TO CRABBE STREET TAXI
	N2 AT BALLITO,		ONG R66 BY PASSING GINGINDLOVU INTO	ROAD INTO ARGYLE ROAD JOIN M4 PROCEED TO AND ALONG R102, INTO AND ALONG TANNER
	RETURN			
	N2, JOIN M4 AT INTO WARWICK	BALLITO, PROCEED ALONG M4 TO DURBAN AVENUE, RIGHT INTO ALICE STREET, LEFT	I, RIGHT INTO ARGYLE ROAD, INTO UMGEN	D ALONG R66 BY PASSING GINGINDLOVU, INTO II ROAD, RIGHT INTO LEOPOLD STREET, RIGHT D TO CRABBE STREET TAXI RANK.
12.23		0049760 - DURBAN TO WELKOM.		
	HARRISMITH, IN		KAL, INTO AND ALONG R70 VIA VENTERSBE	ONG LEOPOLD STREET INTO AND ALONG N3 TO ERG, INTO AND ALONG R73 VIA VIRGINIA INTO N.
	RETURN TRIP.			
	AND ALONG R7		VIA SENEKAL AND BETHLEHEM, INTO HARI	OAD, INTO AND ALONG R73 VIA VIRGINIA, INTO RISMITH, INTO AND ALONG N3 TO DURBAN, INTO (.
	ALTERNATIVEL	Y: VIA PINETOWN ON RETURN TRIPS TO DU	RBAN (DROP PASSENGERS ONLY).	
		ITO N3 INTO AND ALONG M13 TO PINETO EY INTO AND ALONG N3 TO DURBAN INTO		HT INTO CROMPTON STREET TO M13, JOIN N3 AT TWRIGHT FLATS TAXI RANK.
	NB: RETURN JO THE RETURN TH	RIP IS THE FORWARD TRIP IN REVERSE SA		IS IN CITY AREAS DO NOT ALLOW THIS WHER
12.24	21004R7203CE1	0049759 - DURBAN TO QWA QWA ED TAXI RANK IN DURBAN TO APPROVED T		ESCRIBED BY THE RELEVANT LOCAL AUTHORITY.
	ROUTE: FROM (	CARTWRIGHT FLATS TAXI RANK INTO AND		EOPOLD STREET, INTO AND ALONG N3 TO ALONG MAMPOI STREET TO QWAQWA TAXI RANK
	<b>ALTERNATIVEL</b>	YINTO AND ALONG N3 TO R74, INTO AND T TO QWAQWA TAXI RANK AND RETURN.	ALONG R74, TO R712, INTO AND ALONG R7	712, INTO AND ALONG R57 TO PHUTHADITJABA,
	RETURN TRIP.			
		QWAQWA TAXI RANK INTO AND ALONG MAI DURBAN, INTO OLD DUTCH ROAD, ALICE ST		AND ALONG R712 TO HARRISMITH, INTO AND ARTWRIGHT FLATS TAXI RANK.
	ALTERNATIVEL	Y: VIA PINETOWN ON RETURN TRIPS TO DU	RBAN (DROP PASSENGERS ONLY).	
	M13, JOIN N3 AT CARTWRIGHT F	A TAXI RANKTO N3 INTO AND ALONG M13 F PARADISE VALLEY INTO AND ALONG N3 T LATS TAXI RANK. RS TO BE PICKED UP IN PINETOWN.		N ROAD RIGHT INTO CROMPTON STREET TO STREET LEFT INTO ALBERT STREET TO
12.25	FROM CRABBE PROCEED TO N	10049731 - DURBAN TO MAHLABATHINI STREET TAXI RANK, INTO OSBORNE STREI 2 AT BALLITO, INTO AND ALONG N2 TO R66 ULUNDI, INTO PRINCESS MAGOGO STREET	, INTO AND ALONG R66 BY PASSING ESHON	ROAD INTO ARGYLE ROAD AND JOIN M4 WE, INTO AND ALONG R34, RIGHT INTO AND
	ESHOWE, INTO	STREET, RIGHT INTO WARWICK AVENUE, F	CEED ALONG M4 TO DURBAN, RIGHT INTO A	R34, INTO AND ALONG R66 BY PASSING ARGYLE ROAD, LEFT INTO UMGENI ROAD, RIGHT ERT STREET, INTO UMGENI ROAD TO CRABBE
12.26	2206LS22071P1	0053699 - DURBAN TO GINGINDLOVU		
	FROM APPROV	ED TAXI RANK IN DURBAN TO APPROVED T	AXI RANK IN GINGINDLOVU DIRECT AND RE	ETURN.
	PROCEED TO N	CRABBE STREET TAXI RANK, INTO OSBORN 2 AT BALLITO, PROCEED ALONG THE N2 TO CONTINUE ALONG MAIN STREET TO GINGII	R258, INTO AND ALONG R258, INTO AND A	
	RETURN TRIP.			
	DURBAN, RIGHT	GINGINDLOVU TAXI RANK INTO MAIN STREE FINTO ARGYLE ROAD, LEFT INTO UMGENI I NTO ALBERT STREET, INTO UMGENI ROAD	ROAD, RIGHT INTO LEOPOLD STREET, RIGH	14 AT BALLITO; PROCEED ALONG M4 TO IT INTO WARWICK AVENUE, RIGHT INTO ALICE

		transport Department:	GAZETTE LGKZNG10-2023-JUN
Q	Subsection of the second secon	Transport Province of KwaZulu-Natal	REGION: ALL
12.27		0049748 - DURBAN TO ESHOWE ED TAXI RANK IN DURBAN TO APPROVED TAXI RANK IN ESHOWE DIRECT AND RETI	URN.
	PROCEED TO N	STREET TAXI RANK, LEFT INTO OSBORNE STREET INTO FIRST AVENUE / STAMFOF 2 AT BALLITO, CONTINUE ALONG N2 TO R66, INTO AND ALONG R66, TO ESHOWE, II D TO ESHOWE TAXI RANK AND RETURN.	
	RETURN		
	BALLITO, PROCE	TAXI RANK INTO OSBORNE ROAD, INTO AND ALONG JOHN ROSS HIGHWAY, INTO. EED ALONG M4 TO DURBAN, RIGHT INTO ARGYLE ROAD, LEFT INTO UMGENI ROAD NUE, RIGHT INTO ALICE STREET, LEFT INTO ALBERT STREET, UMGENI ROAD TO CF	), RIGHT INTO LEOPOLD STREET, RIGHT INTO
12.28	KZPRERC272803	38 - DURBAN TO STANDERTON.	
	STREET), INTO N INTO LYELL STR MBEKI DRIVE, IN	E ROAD TAXI RANK, LEFT TO FIRST AVENUE, BECOMES EPSOM ROAD, WHICH BEC N3, PASS MOOI RIVER OFF RAMP AND TURN RIGHT TO R103, PASS COLENSO, PAS: REET, LYELL STREET BECOMES N11, PASS NEWCASTLE, LEFT TO ADELADE TAMBO VTO R23 PASS PERDEKOP, R23 BECOMES R546, RIGHT TO VRY STREET, RIGHT TO ET INTO BURGER STREET TAXI RANK.	S ROOSBOM OFF RAMP AND TURN RIGHT TO N11, STREET, PASS VOLKSRUST, RIGHT TO GOVAN
	RETURN ROUTE	Ε.	
	TAMBO STREET MENTIONED BEI	RTON TAXI RANK IN BURGER STREET, INTO MONANI MASIYELA STREET, LEFT TO V , LEFT TO N11 OFF RAMP AND TURN LEFT TO R103, PASS ROOSBOM AND COLENS FORE ON N3, LEFT TO OLD DUTCH ROAD, INTO JOHANNES NKOSI (ALICE STREET), , LEFT TO CRABBE STREET TAXI RANK.	O OFF RAMP AND LEFT TO N3, PASS ALL PLACES
12.29	KZPRERC272828	83 - DURBAN TO WITBANK.	
	STREET), INTO N INTO LYELL STR	E ROAD TAXI RANK, LEFT TO FIRST AVENUE, BECOMES EPSOM ROAD, WHICH BEC N3, PASS MOOI RIVER OFF RAMP AND TURN RIGHT TO R103, PASS COLENSO, PAS REET, LYELL STREET BECOMING N11, PASS LADYSMITH, PASS NEWCASTLE, PASS ASS ERMELO, PASS HENDRINA, LEFT TO R38, RIGHT TO R542, RIGHT TO R544, RIGI	S ROOSBOM OFF RAMP AND TURN RIGHT TO N11, CHARLESTOWN, PASS VOLKSRUST, PASS
	RETURN ROUTE	Ε.	
	AND LEFT TO R1	AXI RANK IN WITBANK, LEFT TO BEAUTY STREET, LEFT TO R544, RIGHT TO M35, LE 103, PASS ROOSBOM AND COLENSO OFF RAMP AND LEFT TO N3, LEFT TO OLD DU TO INGCUCE (ALBERT STREET), INTO UMNGENI ROAD, LEFT TO CRABBE STREET T	TCH ROAD, INTO JOHANNES NKOSI (ALICE
12.30	KZPRERC272857	77 - DURBAN TO VEREENIGING	
	STREET), INTO N	E ROAD TAXI RANK, LEFT TO FIRST AVENUE, BECOMES EPSOM ROAD, WHICH BEC N3, PASS PIETERMARITZBURG, PASS MOOI RIVER, PASS HARRISMITH, PASS WARD ZOG STREET, LEFT TO UNION STREET, TO VEREENIGING TAXI RANK (RS022) AND	DEN, LEFT TO R54, LEFT TO R42, RIGHT TO
	RETURN ROUTE	1	
		GING TAXI RANK (RS022), RIGHT TO GENERAL HERTZOG, RIGHT R54, TO N3, PASS EFT TO OLD DUTCH ROAD, INTO JOHANNES NKOSI (ALICE STREET), LEFT TO INGU IT TAXI RANK.	

9		transport Department:		GAZETTE LGKZNG10-2023-JUN			
4		Transport <b>Province of KwaZulu-Natal</b>		REGION: ALL			
1)	Application Nur	nber: APP0157089	2)	Gazette Number: LGKZNG10-2023-JUN			
3)	Applicant: SP Z ID NO. 77121258 Association: DU		4)	Applicant Address: 32 UMGENI CENTRE, 273 UMNGENI ROAD DURBAN			
5)	Existing Licence ID NO. NOT APF	e Holder: NOT APPLICABLE <sup>2</sup> LICABLE	6)	4001 Existing Licence Holder Address: NOT APPLICABLE			
7)	Type of applicat	tion: NEW OPERATING LICENCE	8)	Operating Licence Number: NOTAVAILABLE			
9)	Vehicle Type: M		10)	1 X 15 (SEATED) + 0 (STANDING)			
11) 12.1	Region: DURBA	N CENTRAL 0049758 - DURBAN TO JOHANNESBURG					
12.1			OHANNESBUI	RG TO PARK CITY TAXI RANK NO. 2 DIRECT AND RETURN.			
	ALONG N3 BY P		ST JOHANNE	JE, EPSOME ROAD, UMGENI ROAD, LEOPOLD STREET, INTO AND SBURG, INTO AND ALONG HARROW ROAD, ANDERSON STREET, XI RANK JOHANNESBURG AND RETURN.			
	RETURN TRIP.						
	AND ALONG M2 LEFT INTO ALBE	EAST, INTO AND ALONG N3 PASSING HARRISMITH, AN RT STREET, UMGENI ROAD INTO CRABBE STREET / O	ID PIETERMA	T, ANDERSON STREET, INTO AND ALONG HARROW ROAD, INTO RITZBURG TO DURBAN, INTO OLD DUTCH ROAD, ALICE STREET, REET TAXI RANK.			
12.2	FROM CARTWR			ROAD AND JOIN M4 PROCEED TO N2 AT BALLITO, PROCEED ALONG ROAD KRANSKOP TO KRANSKOP TAXI RANK AND RETURN.			
	ALONG M4 TO D		NI ROAD, RIG	3 STANGER, INTO AND ALONG N2, JOIN M4 AT BALLITO, PROCEED 3HT INTO LEOPOLD STREET, RIGHT INTO WARWICK AVENUE, RIGH" NK.			
2.3	21004R21004R00049746 - DURBAN TO MANGUZA FROM APPROVED TAXI RANKS IN DURBAN TO APPROVED TAXI RANKS IN MANGUZA DIRECT AND RETURN.						
	N2, INTO AND A			DAD AND JOIN M4 PROCEED TO N2 AT BALLITO, INTO AND ALONG DNG R22 TO KWANGWANASE, INTO MAIN ROAD KWANGWANASE			
	RETURN						
	BALLITO, PROCI		EET, LEFT IN	ND ALONG R38 PASSING JOZINI, INTO AND ALONG N2, JOIN M4 AT TO UMGENI ROAD, RIGHT INTO LEOPOLD STREET, RIGHT INTO ARTWRIGHT FLATS TAXI RANK.			
12.4	21004R21004R00049751 - DURBAN TO PONGOLA APPROVED TAXI RANKS IN DURBAN TO APPROVED TAXI RANKS IN PONGOLA DIRECT AND RETURN.						
		IGHT FLATS TAXI RANK, INTO UMGENI ROAD, INTO AR( NING INTO PONGOLA TAXI RANK AND RETURN.	GYLE ROAD J	IOIN M4 PROCEED TO N2 AT BALLITO, INTO AND ALONG N2 TO			
	RETURN						
	UMGENI ROAD, CARTWRIGHT F	RIGHT INTO LEOPOLD STREET, RIGHT INTO WARWICK LATS TAXI RANK.		ALONG M4 TO DURBAN, RIGHT INTO ARGYLE ROAD, LEFT INTO GHT INTO ALICE STREET LEFT INTO ALBERT STREET, INTO			
12.5		0049757 - DURBAN TO FICKSBURG ED TAXI RANK IN DURBAN TO APPROVED TAXI RANK IN	I FICKSBURG	DIRECT AND RETURN			
	ROUTE: FROM CARTWRIGHT FLATS TAXI RANK INTO AND ALONG UMGENI ROAD RIGHT INTO AND ALONG LEOPOLD STREET INTO AND ALONG N3 TO HARRISMITH INTO AND ALONG R712, INTO AND ALONG R711 VIA FOURIESBERG, INTO AND ALONG R26 TO FICKSBURG, INTO MC CABE STREET, INTO AND ALONG TOORN STREET TO TAXI RANK IN FICKSBURG AND RETURN.						
	RETURN TRIP.	RETURN TRIP.					
	ROUTE: FROM FICKSBURG TAXI RANK INTO AND ALONG TOORN STREET, INTO MCCABE STREET INTO AND ALONG R26, INTO AND ALONG R711 VIA FICKSBURG, INTO AND ALONG R712 TO HARRISMITH INTO AND ALONG N3 TO DURBAN, INTO OLD DUTCH ROAD, ALICE STREET, LEFT INTO ALBERT STREET, INTO CARTWRIGHT FLATS TAXI RANK.						
	FROM FICKSBUI M13, JOIN N3 AT CARTWRIGHT F		FOWN INTO A	ERS ONLY): IND ALONG OLD MAIN ROAD RIGHT INTO CROMPTON STREET TO JTCH ROAD, ALICE STREET LEFT INTO ALBERT STREET TO			
2.6		0049761 - CHARTER SERVICE: DINTS WITHIN THE PROVINCE OF KZN ONLY. NO PICKIN	IG UP OR SE	TTING DOWN OF PASSENGERS EN ROUTE.			
12.7	21004R21007X10 FROM CRABBE	0049753 - DURBAN TO HLABISA STREET TAXI RANK LEFT INTO OSBORNE STREET, INT	O FIRST AVE	NUE / STAMFORDHILL ROAD INTO ARGYLE ROAD JOIN M4 AND ALONG R618 TO TAXI RANK AT HLABISA AND RETURN.			
	ROAD, LEFT INT	TAXI RANK INTO AND ALONG R618, INTO AND ALONG N O UMGENI ROAD, RIGHT INTO LEOPOLD STREET, RIGH NI ROAD TO CRABBE STREET TAXI RANK.	N2, JOIN M4 A HT INTO WAR	AT BALLITO, PROCEED ALONG M4 TO DURBAN, RIGHT INTO ARGYLE WICK AVENUE, RIGHT INTO ALICE STREET, LEFT INTO ALBERT			

		transport	GAZETTE	
22		Department:	LGKZNG10-2023-JUN	
		Transport		
	AUR AUR	Province of KwaZulu-Nata		
12.8		0049739 - DURBAN TO LADYSMITH/ EN		
			STREET INTO FIRST AVENUE, JOIN EPSOME ROAD, UMGENI ROAD INTO LEOPOLD AT COLENSO JOIN N11 INTO LADYSMITH AND TURN AT QUEEN STREET TO LADYSM	
			INTO N11, INTO AND ALONG R103, JOIN N3 AT COLENSO, INTO AND ALONG N3 TO I RT STREET, UMGENI ROAD TO CRABBE STREET TAXI RANK.	DURBAN, INTO
12.9			VED TAXI RANK IN MANDINI DIRECT AND RETURN	
	ALONG N2 UNTI		UMGENI ROAD TURN INTO ARGYLE ROAD AND JOIN M4 PROCEED TO N2 AT BALLI ARNALL TO R102, INTO AND ALONG R102 TO R258 INTO MANDINI, INTO AND ALONG FAXI RANK AND RETURN.	
	RETURN TRIP.			
	ALONG R245, IN	ITO N2, JOIN M4 AT BALLITO, PROCEE	S MAIN ROAD FROM AMATIKULU, INTO R258, INTO AND ALONG R102 VIA DARNALL II ED ALONG M4 TO DURBAN, RIGHT INTO ARGYLE ROAD, LEFT INTO UMGENI ROAD, F RIGHT INTO ALICE STREET, LEFT INTO ALBERT STREET TO CARTWRIGHT FLATS TA	RIGHT INTO
12.10	21004R2100F51	0049737 - DURBAN TO NEWCASTLE		
	ALONG N3 AND		STREET, INTO FIRST AVENUE INTO EPSOME ROAD AND TURN INTO LEOPOLD STRI O AND ALONG R103, INTO AND ALONG N11 TO NEWCASTLE, TURN INTO ALLEN STF /CASTLE TAXI RANK AND RETURN.	
			STREET, INTO KIRKLAND STREET, INTO ALLEN STREET, INTO AND ALONG N11, INI ) DURBAN, INTO OLD DUTCH ROAD, ALICE STREET	TO AND ALONG
12.11			VED TAXI RANK IN STANGER DIRECT AND RE TURN	
			UMGENI ROAD TURN INTO ARGYLE ROAD AND JOIN M4, INTO AND ALONG M4, INT CHIEF ALBERT LUTHULI STREET INTO BALCOMBE ROAD TO KWA DUKUZA/STANGEI	
	RETURN TRIP.			
	INTO R214 VIA U	JMHLALI , INTO AND ALONG M4 TO DU	NTO BALCOMBE ROAD, INTO CHIEF ALBERT LUTHULI STREET, JOIN THE R102 VIA S JRBAN, INTO ARGYLE ROAD, LEFT INTO UMGENI ROAD, RIGHT INTO LEOPOLD STR LEFT INTO ALBERT STREET, INTO CARTWRIGHT FLATS TAXI RANK.	3HAKASKRAAL, EET, RIGHT
12.12		0049749 - DURBAN TO MKUZE ED TAXI RANK IN DURBAN TO APPRO\	VED TAXI RANK IN MKUZE DIRECT AND RETURN.	
			I ROAD TURN INTO ARGYLE ROAD AND JOIN M4 PROCEED TO N2 AT BALLITO, INTO ENUE TO MKUZE TAXI RANK AND RETURN.	) and along
	RETURN			
	RIGHT INTO AR		) MAIN ROAD, INTO AND ALONG N2, JOIN M4 AT BALLITO, PROCEED ALONG M4 TO I D, RIGHT INTO LEOPOLD STREET, RIGHT INTO WARWICK AVENUE, RIGHT INTO ALI TAXI RANK.	
12.13		0049743 - DURBAN TO MELMOTH ED TAXI RANKS IN DURBAN TO APPRO	OVED TAXI RANK IN MELMOTH DIRECT AND RETURN.	
			ORNE, INTO FIRST AVENUE / STAMFORDHILL ROAD INTO ARGYLE ROAD JOIN M4 PF ALONG R66 TO MELMOTH, INTO AND VICTORIA STREET TO MELMOTH TAXI RANK A	
	RETURN			
	DURBAN, RIGHT	INTO ARGYLE ROAD, LEFT INTO UMO	; INTO AND ALONG R66, INTO AND ALONG N2, JOIN M4 AT BALLITO; PROCEED ALOI GENI ROAD, RIGHT INTO LEOPOLD STREET, RIGHT IN TO WARWICK AVENUE, RIGH ROAD TO CRABBE STREET TAXI RANK.	NG M4 TO IT INTO ALICE
12.14	21004R22071P1	0049740 - DURBAN TO GINGINDLOVU		
	FROM APPROVI	ED TAXI RANK IN DURBAN TO APPROV	VED TAXI RANK IN GINGINDLOVU DIRECT AND RETURN	
	ROAD JOIN M4 I	PROCEED TO N2 AT BALLITO, PROCE	(I RANK, INTO OSBORNE STREET, INTO FIRST AVENUE / STAMFORDHILL ROAD INT( ED ALONG THE N2 TO R258, INTO AND ALONG R258, INTO AND ALONG ROAD R102 REET TO GINGINDLOVU TAXI RANK AND RETURN.	
	BALLITO, PROC	EED ALONG M4 TO DURBAN, RIGHT IN	NK INTO MAIN STREET, INTO AND ALONG R102, INTO AND ALONG R258, INTO N2, JC NTO ARGYLE ROAD, LEFT INTO UMGENI ROAD, RIGHT INTO LEOPOLD STREET, RIG T INTO ALBERT STREET, INTO UMGENI ROAD TO CRABBE STREET TAXI RANK.	DIN M4 AT HT INTO

		transport	GAZETTE
22		Department:	
		Transport	REGION: ALL
	AND	Province of KwaZulu-Natal	REGION: ALL
12.15			KI RANK IN MTUBATUBA DIRECT AND RETURN
	PROCEED TO N	2 AT BALLITO, INTO AND ALONG N2 TO BHOB	DRNE STREET INTO FIRST AVENUE / STAMFORDHILL ROAD INTO ARGYLE ROAD JOIN M4 OZA ROAD (MTUBATUBA) INTO AND ALONG BHOBOZA ROAD, INTO AND ALONG D AND ALONG NYATHI ROAD TO MTUBATUBA TAXI RANK AND RETURN.
	RETURN TRIP.		
	INTO AND ALON INTO UMGENI R	IG BHOBOZA ROAD, INTO AND ALONG N2, JO	ATHI ROAD, INTO AND ALONG JOHN ROSS ROAD, INTO AND ALONG RIVERVIEW ROAD, N M4 AT BALLITO, PROCEED ALONG M4 TO DURBAN, RIGHT INTO ARGYLE ROAD, LEFT NTO WARWICK AVENUE, RIGHT INTO ALICE STREET, LEFT INTO ALBERT STREET,
12.16		049752 - DURBAN TO NONGOMA ED TAXI RANK IN DURBAN TO APPROVED TAX	KI RANK IN NONGOMA .
	FORWARD TRIP	<u>'</u>	
	M4 PROCEED TO		IRNE STREET, INTO FIRST AVENUE / STAMFORDHILL ROAD INTO ARGYLE ROAD AND JOIN 6, INTO AND ALONG R66 BY PASSING ESHOWE, INTO AND ALONG R34, TURN TO R66 TO ND RETURN.
	RETURN TRIP.		
	AND ALONG N2, STREET, RIGHT	JOIN M4 AT BALLITO, PROCEED ALONG M4 1 INTO WARWICK AVENUE, RIGHT INTO ALICE	SSING ULUNDI, INTO AND ALONG R34, INTO AND ALONG R66 BY PASSING ESHOWE, INTO O DURBAN, RIGHT INTO ARGYLE ROAD, LEFT INTO UMGENI ROAD, RIGHT INTO LEOPOLD STREET, LEFT INTO ALBERT STREET, UMGENI ROAD, TO CRABBE STREET TAXI RANK.
12.17		0049733 - DURBAN TO DUNDEE	
	N3 AND PROCE		, INTO FIRST AVENUE JOIN EPSOME ROAD, UMGENI ROAD INTO LEOPOLD STREET JOIN R103, JOIN N11 PROCEED TO R692 TO DUNDEE INTO AND ALONG R68, INTO DUNDEE RETURN.
			NTO AND ALONG R692, INTO AND ALONG N11, INTO AND ALONG R103, JOIN N3 AT DAD, ALICE STREET, LEFT INTO ALBERT STREET, UMGENI ROAD TO CRABBE STREET
12.18		0049745 - DURBAN TO BABANANGO ED TAXI RANK IN DURBAN TO APPROVED TAX	KI RANK IN BABANANGO DIRECT AND RETURN.
			FURN INTO ARGYLE ROAD AND JOIN M4 PROCEED TO N2 AT BALLITO, INTO AND ALONG G R68 TO TAXI RANK AT BABANANGO AND RETURN.
	RETURN TRIP		
	INTO ARGYLE R		AND ALONG R66, INTO N2, JOIN M4 AT BALLITO; PROCEED ALONG M4 TO DURBAN, RIGHT LEOPOLD STREET, RIGHT INTO WARWICK AVENUE, RIGHT INTO ALICE STREET, LEFT
12.19		0049756 - DURBAN TO VRYHEID ED TAXI RANK IN DURBAN TO APPROVED TA)	(I RANK IN VRYHEID DIRECT AND RETURN
	BALLITO INTO A		RNE STREET, INTO FIRST AVENUE, STAMFORDHILL ROAD JOIN M4 PROCEED TO N2 AT O AND ALONG R34 VIA MELMOTH AND CONTINUE TO VRYHEID EAST ON R34 JOIN EID TAXI RANK AND RETURN.
	RETURN TRIP.		
	ALONG R66 VIA UMGENI ROAD,	GINGINDLOVU, INTO AND ALONG N2, JOIN M	NTO STRETCH STREET, INTO R34 WEST, INTO AND ALONG R34 VIA MELMOTH, INTO AND 4 AT BALLITO, PROCEED ALONG M4 TO DURBAN, RIGHT INTO ARGYLE ROAD, LEFT INTO NARWICK AVENUE, RIGHT INTO ALICE STREET, LEFT INTO ALBERT STREET, UMGENI
		RIP IS THE FORWARD TRIP IN REVERSE SAVE	AND EXCEPT WHERE ONE WAY STREETS IN CITY AREAS DO NOT ALLOW THIS TO THAT OF THE FORWARD TRIP AND AS PRESCRIBED BY THE RELEVANT LOCAL
12.20	21004R2207TM1	0049736 - DURBAN TO HLUHLUWE	
	N2 AT BALLITO,		, INTO FIRST AVENUE / STAMFORDHILL ROAD INTO ARGYLE ROAD JOIN M4 PROCEED TO NTO MAIN ROAD HLULUWE, INTO HLULUWE TAXI RANK AND RETURN.
	RIGHT INTO ARC		ONG R22, INTO AND ALONG N2, JOIN M4 AT BALLITO; PROCEED ALONG M4 TO DURBAN, T INTO LEOPOLD STREET, RIGHT INTO WARWICK AVENUE, RIGHT INTO ALICE STREET, E STREET TAXI RANK
12.21	21004R2207W31	0049734 - DURBAN TO RICHARDS BAY	
	N2 AT BALLITO,		, INTO FIRST AVENUE / STAMFORDHILL ROAD INTO ARGYLE ROAD JOIN M4 PROCEED TO NG R34 (JOHN ROSS HIGHWAY), INTO AND ALONG BULLION ROAD, INTO KRUGER RAND
	ALONG N2, JOIN	M4 AT BALLITO, PROCEED ALONG M4 TO DU	), INTO AND ALONG BULLION ROAD, ALONG R34 (JOHN ROSS HIGHWAY), INTO AND JRBAN, RIGHT INTO ARGYLE ROAD, LEFT INTO UMGENI ROAD, RIGHT INTO LEOPOLD STREET, LEFT INTO ALBERT STREET, INTO UMGENI ROAD INTO CRABBE STREET TAXI

		transport		GAZETTE	
2		Department:			
		Transport			
	And And And	Province of KwaZulu-Nata	1	REGION: ALL	
12.22		0049741 - DURBAN TO EMPANGENI ED TAXI RANK IN DURBAN TO APPROV	ED TAXI RANKS IN EMPANGENI DIRECT AND RETU	JRN.	
	N2 AT BALLITO,		TREET, INTO FIRST AVENUE / STAMFORDHILL RO/ D ALONG R66 BY PASSING GINGINDLOVU, INTO AI (I RANK AND RETURN.		
	RETURN				
	FROM EMPANGENI "A" TAXI RANK INTO AND ALONG JOHN ROSS HIGHWAY, RIGHT INTO R102, INTO AND ALONG R66 BY PASSING GINGINDLOVU, AND ALONG N2, JOIN M4 AT BALLITO, PROCEED ALONG M4 TO DURBAN, RIGHT INTO ARGYLE ROAD, LEFT INTO UMGENI ROAD, RIGHT INTO LEOI STREET, RIGHT INTO WARWICK AVENUE, RIGHT INTO ALICE STREET, LEFT INTO ALBERT STREET, INTO UMGENI ROAD TO CRABBE STREET TAXI RANK.				
	N2 AT BALLITO,		TREET, INTO FIRST AVENUE / STAMFORDHILL RO, D ALONG R66 BY PASSING GINGINDLOVU INTO AN AIL AND RETURN.		
	RETURN				
	N2, JOIN M4 AT INTO WARWICK	BALLITO, PROCEED ALONG M4 TO DU AVENUE, RIGHT INTO ALICE STREET,	ANNER ROAD, INTO AND ALONG R102, INTO AND A RBAN, RIGHT INTO ARGYLE ROAD, INTO UMGENI F LEFT INTO ALBERT STREET, INTO UMGENI ROAD	ROAD, RIGHT INTO LEOPOLD STREET, RIGHT	
12.23		10049760 - DURBAN TO WELKOM.			
	HARRISMITH, IN	NTO AND ALONG N5 VIA BETHLEHEM, S	AND ALONG UMGENI ROAD, RIGHT INTO AND ALON SENEKAL, INTO AND ALONG R70 VIA VENTERSBER SI ROAD TO TAXI RANK IN WELKOM AND RETURN.		
	RETURN TRIP.				
	AND ALONG R7	0 VIA VENTERSBERG, INTO AND ALON	A / MOTHUSI ROAD, INTO AND ALONG POWER ROA G N5 VIA SENEKAL AND BETHLEHEM, INTO HARRIS F STREET, INTO CARTWRIGHT FLATS TAXI RANK.		
	ALTERNATIVELY: VIA PINETOWN ON RETURN TRIPS TO DURBAN (DROP PASSENGERS ONLY).				
	FROM WELKOM TO N3 INTO AND ALONG M13 TO PINETOWN INTO AND ALONG OLD MAIN ROAD RIGHT INTO CROMPTON STREET TO M1 PARADISE VALLEY INTO AND ALONG N3 TO DURBAN INTO OLD DUTCH ROAD, ALICE STREET TO CARTWRIGHT FLATS TAXI RANK.				
	NO PASSENGER NB: RETURN JO	RS TO BE PICKED UP IN PINETOWN.			
			E SAVE AND EXCEPT WHERE ONE WAY STREETS E TO THAT OF THE FORWARD TRIP AND AS PRES		
12.24			ED TAXI RANK IN QWAQWA DIRECT AND RETURN		
			AND ALONG UMGENI ROAD, INTO AND ALONG LEO ND ALONG R57 TO PHUTHADITJABA INTO AND ALO		
		YINTO AND ALONG N3 TO R74, INTO T TO QWAQWA TAXI RANK AND RETUI	AND ALONG R74, TO R712, INTO AND ALONG R712 RN.	2, INTO AND ALONG R57 TO PHUTHADITJABA,	
	RETURN TRIP.				
	ALONG N3 TO D	OURBAN, INTO OLD DUTCH ROAD, ALIC	MAMPOI STREET, INTO AND ALONG R57, INTO AN E STREET, LEFT INTO ALBERT STREET, INTO CAR		
			O DURBAN (DROP PASSENGERS ONLY).		
	M13, JOIN N3 AT CARTWRIGHT F		3 M13 TO PINETOWN INTO AND ALONG OLD MAIN I N3 TO DURBAN INTO OLD DUTCH ROAD, ALICE ST		
12.25		10049731 - DURBAN TO MAHLABATHINI			
	PROCEED TO N	I2 AT BALLITO, INTO AND ALONG N2 TO	TREET, INTO FIRST AVENUE / STAMFORDHILL RO/ PR66, INTO AND ALONG R66 BY PASSING ESHOWE REET TO ULUNDI TAXI RANK AND RETURN.		
	ESHOWE, INTO	AND ALONG N2, JOIN M4 AT BALLITO, STREET, RIGHT INTO WARWICK AVEN	REET, INTO AND ALONG R66, INTO AND ALONG R3 PROCEED ALONG M4 TO DURBAN, RIGHT INTO AR UE, RIGHT INTO ALICE STREET, LEFT INTO ALBER	GYLE ROAD, LEFT INTO UMGENI ROAD, RIGHT	
12.26		0053699 - DURBAN TO GINGINDLOVU			
			ED TAXI RANK IN GINGINDLOVU DIRECT AND RET		
	PROCEED TO N	2 AT BALLITO, PROCEED ALONG THE I	30RNE STREET, INTO FIRST AVENUE/STAMFORDH 12 TO R258, INTO AND ALONG R258, INTO AND ALO INGINDLOVU TAXI RANK AND RETURN.		
	RETURN TRIP.				
	DURBAN, RIGHT		TREET, INTO AND ALONG R258, INTO N2, JOIN M4 ENI ROAD, RIGHT INTO LEOPOLD STREET, RIGHT OAD TO CRABBE STREET TAXI RANK.		

		transport	GAZETTE
235		Department:	
1		Transport	LGKZNG10-2023-JUN
	Survey and the survey of the s	Province of KwaZulu-Natal	REGION: ALL
12.27		)049748 - DURBAN TO ESHOWE ED TAXI RANK IN DURBAN TO APPROVED TAXI RANK IN ESHOWE D	IRECT AND RETURN.
	PROCEED TO N	STREET TAXI RANK, LEFT INTO OSBORNE STREET INTO FIRST AVI 2 AT BALLITO, CONTINUE ALONG N2 TO R66, INTO AND ALONG R66 D TO ESHOWE TAXI RANK AND RETURN.	
	RETURN		
	BALLITO, PROCI	TAXI RANK INTO OSBORNE ROAD, INTO AND ALONG JOHN ROSS EED ALONG M4 TO DURBAN, RIGHT INTO ARGYLE ROAD, LEFT INT IUE, RIGHT INTO ALICE STREET, LEFT INTO ALBERT STREET, UMG	
12.28	KZPRERC27280	38 - DURBAN TO STANDERTON.	
	STREET), INTO I INTO LYELL STR MBEKI DRIVE, IN		
	RETURN ROUTE	i.	
	TAMBO STREET MENTIONED BE	RTON TAXI RANK IN BURGER STREET, INTO MONANI MASIYELA ST , LEFT TO N11 OFF RAMP AND TURN LEFT TO R103, PASS ROOSB FORE ON N3, LEFT TO OLD DUTCH ROAD, INTO JOHANNES NKOSI , LEFT TO CRABBE STREET TAXI RANK.	DM AND COLENSO OFF RAMP AND LEFT TO N3, PASS ALL PLACES
12.29	KZPRERC27282	83 - DURBAN TO WITBANK.	
	STREET), INTO I INTO LYELL STR		
	RETURN ROUTE	<u>.</u>	
	AND LEFT TO R	AXI RANK IN WITBANK, LEFT TO BEAUTY STREET, LEFT TO R544, F 103, PASS ROOSBOM AND COLENSO OFF RAMP AND LEFT TO N3, I TO INGCUCE (ALBERT STREET), INTO UMNGENI ROAD, LEFT TO CI	EFT TO OLD DUTCH ROAD, INTO JOHANNES NKOSI (ALICE
12.30	KZPRERC27285	77 - DURBAN TO VEREENIGING	
	STREET), INTO I	E ROAD TAXI RANK, LEFT TO FIRST AVENUE, BECOMES EPSOM RO N3, PASS PIETERMARITZBURG, PASS MOOI RIVER, PASS HARRISM ZOG STREET, LEFT TO UNION STREET, TO VEREENIGING TAXI RA	
	RETURN ROUTE	:	
		EFT TO OLD DUTCH ROAD, INTO JOHANNES NKOSI (ALICE STREET	54, TO N3, PASS ALL ABOVE MENTIONED PLACES THAT ARE ON THE ), LEFT TO INGUCE (ALBERT STREET), INTO UMGENI ROAD, LEFT TO

		transport		GAZETTE			
Q		Department:		LGKZNG10-2023-JUN			
4		Transport Province of KwaZulu-Natal		REGION: ALL			
	ALL						
1)		nber: APP0157090	2)	Gazette Number: LGKZNG10-2023-JUN			
3)	Applicant: JS M ID NO. 60070906 Association: SV		4)	Applicant Address: P.O. BOX 504 WARTBURG 3233			
5)	Existing Licence ID NO. NOT APP	e Holder: NOT APPLICABLE PLICABLE	6)	Existing Licence Holder Address: NOT APPLICABLE			
7)	Type of applicat	tion: NEW OPERATING LICENCE	8)	Operating Licence Number: NOTAVAILABLE			
9)	Vehicle Type: M	INIBUS	10)	1 X 15 (SEATED) + 0 (STANDING)			
11)	Region: UMGUN	IGUNDLOVU					
12.1	2100M921004R1	0049475 - SWAYIMANE TO DURBAN VIA HAMMERSDA	ALE AND PINETC	DWN.			
	APPROVED TAX AT M13 TAKE PI APPROVED TAX	OUTBOUND FROM: APPROVED TAXI RANK AT SWAYIMANE, LEFT INTO P423 LEFT INTO NAGEL DAM RD (MR1-3), RIGHT INTO R 103 INTO KELLY RD TO APPROVED TAXI RANK AT HAMMERSDALE DROP OFF PASSENGERS. NO PICKING UP AT HAMMERSDALE. RETURN TO R 103 RIGHT ONTO N3, LEFT AT M13 TAKE PINETOWN / WESTMEAD OFF RAMP, LEFT INTO OLD MAIN RD, RIGHT INTO MODILE ST, RIGHT INTO HILL ST, LEFT INTO INK RD TO APPROVED TAXI RANK AT PINETOWN. DROP OFF ONLY NO PICKING UP AT PINETOWN. INTO CHAPEL ST, RIGHT INTO COMPTON ST, LEFT INTO IN3, INTO N3, LEFT INTO M4, RIGHT INTO MARKET RD, RIGHT INTO UNIVERSITY AVE, RIGHT INTO LANCERS RD TO APPROVED RANK IN DURBAN, LANCERS RD RANK.					
	INBOUND FROM: LANCERS RD RANK DURBAN, LEFT INTO WARWICK AVE, LEFT ONTO N3 NORTHBOUND, TAKE CATO RIDGE OFF RAMP, RIGHT INTO 103, LEFT INTO NAGEL DAM RD, RIGHT INTO P423 TO APPROVED TAXI RANK IN SWAYIMANE. DROP OFF ON ROADS D1017, D457, D 1019 AND D1013 SWAYIMANE PERMITTED.						
	ALTERNATIVE I	NBOUND ROUTE:					
	FROM LANCERS R33 RIGHT INTO	S RD RANK DURBAN, LEFT INTO WARWICK AVE INTO PR614 RIGHT INTO WINDYHILL RD LEFT INTO D599 T	N3 NORTHBOU	ND, TAKE OFF RAMP AT GREYTOWN RD PIETERMARITZBURG INTO XXI RANK AT SWAYIMANE.			
12.2	2100M921006S1	0049477 - WARTBURG TO GREYTOWN.					
	OUTBOUND FRO RIGHT INTO R33	DM: APPROVED TAXI RANK IN WARTBURG INTO MILL 8, RIGHT ONTO SERGEANT ST, TO APPROVED TAXI F	RD, RIGHT INTO RANK IN GREYTO	D R614, RIGHT INTO NOODSBURG RD, LEFT INTO KHAMANZI RD, JWN.			
	R614, INTO MILL	RD TO APPROVED TAXI RANK IN WARTBURG.	EANT ST INTO R	33 INTO KHAMANZI RD, INTO NOODSBURG RD, INTO D681, INTO			
12.3	2100M92100H31	0049476 - WARTBURG TO DALTON.					
	FROM APPROVE APPROVED TAX	ED TAXI RANK IN WARTBURG INTO MILL RD, RIGHT II I RANK AT DALTON.	NTO R 614, LEFT	INTO D681 INTO NOODSBURG RD LEFT INTO DALTON TO			
	INBOUND ROUT	E.					
	FROM APPROVE	ED TAXI RANK AT DALTON, INTO NOODSBURG RD IN	TO D681INTO RE	14 INTO MILL RD TO APPROVED TAXI RANK AT WARTBURG.			
12.4	2100M92100H31	0049478 - WARTBURG TO NEW HANOVER					
		UTE: FROM APPROVED TAXI RANK AT WARTBURG IN IVED TAXI RANK AT NEW HANOVER.	NTO MILL RD, LE	FT INTO R 614, RIGHT INTO SCHROEDER'S RD, LEFT INTO R 33			
	RANK AT WART	BURG.	INTO R 33 INTO	SCHROEDER RD INTO R 614, INTO MILL RD TO APPROVED TAXI			
12.5	2100M92100H31	0049479 - WARTBURG TO PIETERMARITZBURG					
	CHURCH ST, LE TO CHURCH ST	FT INTO MARKET ST RANK DROP OFF AT MARKET R	ANK, LEFT INTO	FT INTO R614, LEFT INTO R33 INTO OLD GREYTOWN RD, INTO LONG MARKET ST, LEFT INTO RETIEF ST, RIGHT INTO BERG ST RANK NO 5 INTO EAST ST, INTO CHURCH ST, INTO GREYTOWN RD,			
12.6	2202L32100H310	0049474 - SWAYIMANE TO PIETERMARITZBURG.					
		UTE: FROM APPROVED TAXI RANK AT SWAYIMANE II RIGHT INTO RETIEF ST, RIGHT INTO BERG ST TO CH		INTO R614, LEFT INTO R33 INTO GREYTOWN RD, INTO CHURCH NO.5.			
	INBOUND ROUT	E: FROM CHURCH ST RANK NO 5 INTO EAST ST, INT I RANK AT SWAYIMANE.	O CHURCH ST, I	NTO GREYTOWN RD, INTO R33 RIGHT INTO R614 INTO P423 TO			

2		transport         Department:         Transport         Province of KwaZulu-Natal		GAZETTE LGKZNG10-2023-JUN REGION: ALL
1)	Application Nun	<b>ber:</b> APP0157091	2)	Gazette Number: LGKZNG10-2023-JUN
3)	Applicant: OS S ID NO. 50091252 Association: CH		4)	Applicant Address: 38 DENNIS SHEPSTONE RD CHESTERVILLE DURBAN 4093
5)	Existing Licence ID NO. NOT APP	9 Holder: NOT APPLICABLE LICABLE	6)	Existing Licence Holder Address: NOT APPLICABLE
7)	Type of applicat	ion: NEW OPERATING LICENCE	8)	Operating Licence Number: LGKZN1303000465
9)	Vehicle Type: M	INIBUS TAXI	10)	1 X 9-16 (SEATED) + 0 (STANDING)
11)	Region: DURBA	N CENTRAL	-	
	ROUTE IS SUBJECT TO AGREEMENT WITH AFFECTED TAXI ASSOCIATION AS CONTEMPLATED BY SECTION \$8(2) (6) OF ACT 22 OF 2000.3. ON FORWARD JOURNEY NO PASSENGERS MAY BE PICKED UP ALONG WIGGINS ROAD FROM THE CORNER OF WIGGINS AND NEW DUNBAR ROA (EGGUMENI) UNTIL REACHING BELLAIR ROAD AND ON THE RETURN JOURNEY NO PASSENGERS MAY BE SET DOWN ON THE SAME STRECH 4. PASSENGERS MAY ONLY BE PICKED OR SET DOWN AT DESIGNATED TAXI STOPS OR TAXI RANK AND BUS RANK OR BUS STOPS MAY NOT USED. 5. ENTRY OR RANKING ON PRIVATE PROPERTY IS NOT PERMITTED WITHOUT WITTEN PERMISSION OF THE LANDLORD, A COPY OF V MUST BE SUPPLIED TO THE BOARD. 6. WITHOUT HAVING ENTERED INTO AN AGREEMENT WITH OTHER OPERATORS ON A COMMON ROUTE, CONTEMPLATED BY SECTION 88(2) (B) OF ACT 22 OF 2000, THE PICKING UP OR SETTING DOWN OF PASSENGERS ON SUCH ROUTE IS NOT PERMITTED. WITTED PERMITTED WITH OTHER OPERATORS ON A COMMON ROUTE, CONTEMPLATED BY SECTION 88(2) (B) OF ACT 22 OF 2000, THE PICKING UP OR SETTING DOWN OF PASSENGERS ON SUCH ROUTE IS NOT PERMITTED. A COPY OF SUCH AGREEMENT MUST BE SUPPLIED TO THE BOARD. 7. AT RANKS, WHETHER ON STREET OR OFF STREET, ONLY TAXIS THAT CAN BE ACCOMODATED IN THE DEMARCATED AREA MAY OCCUPY THE RANK, EXCESS VEHICLES MUST HOLD ELSEWHERE AT DESIGNATED HOLDING AREAS. 8. RANK PERMITS OR LETTERS OF AUTHORITY MUST BE PRODUCED INRESPECT OF ALL RANKS IN MUNICIPA AREAS, IN PARTICULAR MAJORTOWNS AND CITIES AND IN PARTICULAR INTER-PROVINCIAL DESTINATIONS. 9. THE ALLOCATION OF ANY ROU PORTION OF A ROUTE IS SUBJECT TO THE CONDITION THAT IT HAS BEEN APPROVED AND ALLOCATED IN GOOD FAITH AND THAT SUCH ROU BE INVALID SHOULD IT TRANSPIRE THAT THE CONDITION THAT ON HEAS CAUSED CONFLICT DUE TO IN HAUS DIRE OR PRION OF A ROUTE IS SUBJECT TO THE CONDITION THAT IT HAS BEEN APPROVED AND ALLOCATED IN GOOD FAITH AND THAT SUCH ROU BE INVALID SHOULD IT TRANSPIRE THAT THE CONDITION THAT PROFILON THER OF WILL, OR NERGOR. IN SUCH INSTANCE THE OPERAT LICENCE MUST BE RETURNED TO THE BOARD FOR CORRECTION 10. THE VEHICLE MUST BE COVERED BY MOTOR VEHICLE INSURANCE ASY P			
	AREAS, IN PART PORTION OF A F BE INVALID SHO BASED ON INCO LICENCE MUST PERSONAL LIAB	DLDING AREAS. 8. RANK PERMITS OR LETTERS OF AU ICULAR MAJORTOWNS AND CITIES AND IN PARTICULA ROUTE IS SUBJECT TO THE CONDITION THAT IT HAS BI ULD IT TRANSPIRE THAT THE ROUTE OR PORTION TH RRECT OR FALSE INFORMATION SUPPLIED TO THE BO BE RETURNED TO THE BOARD FOR CORRECTION.10. 1 ILITY INSURANCE	THORITY MU AR INTER-PRO EEN APPROV ERE OF WILL DARD OR AS	IE RANK, EXCESS VEHICLES MUST HOLD ELSEWHERE AT ST BE PRODUCED INRESPECT OF ALL RANKS IN MUNICIPAL OVINCIAL DESTINATIONS. 9. THE ALLOCATION OF ANY ROUTE OR VED AND ALLOCATED IN GOOD FAITH AND THAT SUCH ROUTE WILL , OR HAS CAUSED CONFLICT DUE TO IT HAVING BEEN APPROVED ARESULT OF AN ERROR. IN SUCH INSTANCE THE OPERATING
12.2	AREAS, IN PART PORTION OF A F BE INVALID SHO BASED ON INCO LICENCE MUST PERSONAL LIAB 2206P92206P900 INWARD JOURN ROPAD, TURN R INTO N3 TURN L SRVICE ROAD B WARWICK AVEN OFF-RAMP, TUR	DLDING AREAS. 8. RANK PERMITS OR LETTERS OF AU         ICULAR MAJORTOWNS AND CITIES AND IN PARTICULA         ROUTE IS SUBJECT TO THE CONDITION THAT IT HAS BI         ULD IT TRANSPIRE THAT THE ROUTE OR PORTION TH         RRECT OR FALSE INFORMATION SUPPLIED TO THE BO         BE RETURNED TO THE BOARD FOR CORRECTION.10. TI         ILITY INSURANCE         1047454 - CHESTERVILLE TO DURBAN         EY FROM CHERVILLE EXTENSION 3 TO CHESTERVILLE         IGHT INTO WIGGINS ROAD, LEFT INTO BELLAIR ROAD,         EFT INTO BEREA ROAD NORTH, PROCEED TO OLD DU         HINTO ENGLISH MARKET) INTO TOMATO HALL TAXI RA         UE, TURN LEFT INTO CANONGATE ROAD, PROCEED TO         EN LEFT INTO BRICKFIELD, TURN RIGHT INTO JAN SMUT	THORITY MU REIN APPROL EEN APPROL ERE OF WILL DARD OR AS THE VEHICLE TOWNSHIP , INTO JAN SI TCH ROAD, I NNK AND RET HE WESTERI TS HIGHWAY	IE RANK, EXCESS VEHICLES MUST HOLD ELSEWHERE AT ST BE PRODUCED INRESPECT OF ALL RANKS IN MUNICIPAL OVINCIAL DESTINATIONS. 9. THE ALLOCATION OF ANY ROUTE OR /ED AND ALLOCATED IN GOOD FAITH AND THAT SUCH ROUTE WILL OR HAS CAUSED CONFLICT DUE TO IT HAVING BEEN APPROVED ARESULT OF AN ERROR. IN SUCH INSTANCE THE OPERATING E MUST BE COVERED BY MOTOR VEHICLE INSURANCE ASWELL AS ALONG MAHLATHI ROAD INTO NETLLETON ROAD, INTO WIGGINS MUTS HIGHWAY, TURN LEFT INTO BRICKFIELD ROAD, TURN LEFT INTO ALICE STREET (RIGHT INTO MARKET ROAD OR RIGHT INTO A TURN AS FOLLOWS: FROM TOMATO HALL TAXI RANK INTO N FREEWAY (N3), WESTBOUND, TURN LEFT INTO BRICKFIELD ROAD /, TURN LEFT INTO BRICKTIELD RICHT INTO MRICKT ROAD OR RIGHT.
	AREAS, IN PART PORTION OF A F BE INVALID SHO BASED ON INCO LICENCE MUST PERSONAL LIAB 2206P92206P900 INWARD JOURN ROPAD, TURN R INTO N3 TURN L SRVICE ROAD B WARWICK AVEN OFF-RAMP, TUR ROAD, INTOMAF	DLDING AREAS. 8. RANK PERMITS OR LETTERS OF AU         ICULAR MAJORTOWNS AND CITIES AND IN PARTICULA         ROUTE IS SUBJECT TO THE CONDITION THAT IT HAS BI         ULD IT TRANSPIRE THAT THE ROUTE OR PORTION TH         RRECT OR FALSE INFORMATION SUPPLIED TO THE BO         BE RETURNED TO THE BOARD FOR CORRECTION.10. T         ILITY INSURANCE         1047454 - CHESTERVILLE TO DURBAN         EY FROM CHERVILLE EXTENSION 3 TO CHESTERVILLE         IGHT INTO WIGGINS ROAD, LEFT INTO BELLAIR ROAD,         EFT INTO BEREA ROAD NORTH, PROCEED TO OLD DU         HINTO ENGLISH MARKET) INTO TOMATO HALL TAXI RA         UE, TURN LEFT INTO CANONGATE ROAD, PROCEED TO         EN LEFT INTO BRICKFIELD, TURN RIGHT INTO JAN SMU	THORITY MU REIN APPROL EEN APPROL ERE OF WILL DARD OR AS THE VEHICLE TOWNSHIP , INTO JAN SI TCH ROAD, I NNK AND RET HE WESTERI TS HIGHWAY	IE RANK, EXCESS VEHICLES MUST HOLD ELSEWHERE AT ST BE PRODUCED INRESPECT OF ALL RANKS IN MUNICIPAL OVINCIAL DESTINATIONS. 9. THE ALLOCATION OF ANY ROUTE OR /ED AND ALLOCATED IN GOOD FAITH AND THAT SUCH ROUTE WILL _, OR HAS CAUSED CONFLICT DUE TO IT HAVING BEEN APPROVED ARESULT OF AN ERROR. IN SUCH INSTANCE THE OPERATING E MUST BE COVERED BY MOTOR VEHICLE INSURANCE ASWELL AS ALONG MAHLATHI ROAD INTO NETLLETON ROAD, INTO WIGGINS MUTS HIGHWAY, TURN LEFT INTO BRICKFIELD ROAD, TURN LEFT NTO ALICE STREET (RIGHT INTO MARKET ROAD OR RIGHT INTO A TURN AS FOLLOWS: FROM TOMATO HALL TAXI RANK INTO N FREEWAY (N3), WESTBOUND, TURN LEFT INTO BRICKFIELD ROAD
	AREAS, IN PART PORTION OF A F BE INVALID SHO BASED ON INCO LICENCE MUST PERSONAL LIAB 2206P92206P900 INWARD JOURN ROPAD, TURN R INTO N3 TURN L SRVICE ROAD B WARWICK AVEN OFF-RAMP, TUR ROAD, INTOMAF 21004R21004R00	DLDING AREAS. 8. RANK PERMITS OR LETTERS OF AU         ICULAR MAJORTOWNS AND CITIES AND IN PARTICULA         ROUTE IS SUBJECT TO THE CONDITION THAT IT HAS BI         ULD IT TRANSPIRE THAT THE ROUTE OR PORTION TH         RRECT OR FALSE INFORMATION SUPPLIED TO THE BO         BE RETURNED TO THE BOARD FOR CORRECTION.10. TI         ILITY INSURANCE         10047454 - CHESTERVILLE TO DURBAN         EY FROM CHERVILLE EXTENSION 3 TO CHESTERVILLE         IGHT INTO WIGGINS ROAD, LEFT INTO BELLAIR ROAD,         ETT INTO BEREA ROAD NORTH, PROCEED TO OLD DU         HIND ENGLISH MARKET) INTO TOMATO HALL TAXI RA         UE, TURN LEFT INTO CANONGATE ROAD, PROCEED TO         N. LEFT INTO BRICKFIELD, TURN RIGHT INTO JAN SMU'	THORITY MU RINTER-PR EEN APPROV ERE OF WILL DARD OR AS THE VEHICLE TOWNSHIP INTO JAN SI TCH ROAD, I NNK AND RET TCH ROAD, I NNK AND RET TS HIGHWAY ESTERVILLE	IE RANK, EXCESS VEHICLES MUST HOLD ELSEWHERE AT ST BE PRODUCED INRESPECT OF ALL RANKS IN MUNICIPAL OVINCIAL DESTINATIONS. 9. THE ALLOCATION OF ANY ROUTE OR /ED AND ALLOCATED IN GOOD FAITH AND THAT SUCH ROUTE WILL _, OR HAS CAUSED CONFLICT DUE TO IT HAVING BEEN APPROVED ARESULT OF AN ERROR. IN SUCH INSTANCE THE OPERATING E MUST BE COVERED BY MOTOR VEHICLE INSURANCE ASWELL AS ALONG MAHLATHI ROAD INTO NETLLETON ROAD, INTO WIGGINS MUTS HIGHWAY, TURN LEFT INTO BRICKFIELD ROAD, TURN LEFT NTO ALICE STREET (RIGHT INTO MARKET ROAD OR RIGHT INTO A TURN AS FOLLOWS: FROM TOMATO HALL TAXI RANK INTO N FREEWAY (103), WESTBOUND, TURN LEFT INTO BRICKFIELD ROAD 7, TURN LEFT INTO BELLAIR ROAD, TURN RIGHT INTO WIGGINS TOWNSHIP AND TO CHESERVILLE EXTENSION 3 TAXI RANK.
	AREAS, IN PART PORTION OF A F BE INVALID SHO BASED ON INCO LICENCE MUST PERSONAL LIAB 2206P92206P900 INWARD JOURN ROPAD, TURN R INTO N3 TURN L SRVICE ROAD B WARWICK AVEN OFF-RAMP, TUR ROAD, INTOMAF 21004R21004R00	DLDING AREAS. 8. RANK PERMITS OR LETTERS OF AU ICULAR MAJORTOWNS AND CITLES AND IN PARTICULA ROUTE IS SUBJECT TO THE CONDITION THAT IT HAS BI ULD IT TRANSPIRE THAT THE ROUTE OR PORTION TH RECT OR FALSE INFORMATION SUPPLIED TO THE BO BE RETURNED TO THE BOARD FOR CORRECTION.10. T ILITY INSURANCE 10047454 - CHESTERVILLE TO DURBAN EY FROM CHERVILLE EXTENSION 3 TO CHESTERVILLE IGHT INTO WIGGINS ROAD, LEFT INTO BELLAIR ROAD, EFT INTO BEREA ROAD NORTH, PROCEED TO OLD DU EHIND ENGLISH MARKETJ INTO TOMATO HALL TAXI RA UE, TURN LEFT INTO CANONGATE ROAD, PROCEED TN LEFT INTO BRICKFIELD, TURN RIGHT INTO JAN SMU' ILATHI ROAD AND PROCEED ALONG MAHLATHI TO CHI 10047433 - CHESTERVILLE TO DURBAN	THORITY MU RINTER-PRI EEN APPROV ERE OF WILL DARD OR AS THE VEHICLE TOWNSHIP INTO JAN SI TCH ROAD, I NNK AND RET TCH ROAD, I NNK AND RET TS HIGHWAY ESTERVILLE	IE RANK, EXCESS VEHICLES MUST HOLD ELSEWHERE AT ST BE PRODUCED INRESPECT OF ALL RANKS IN MUNICIPAL OVINCIAL DESTINATIONS. 9. THE ALLOCATION OF ANY ROUTE OR /ED AND ALLOCATED IN GOOD FAITH AND THAT SUCH ROUTE WILL _, OR HAS CAUSED CONFLICT DUE TO IT HAVING BEEN APPROVED ARESULT OF AN ERROR. IN SUCH INSTANCE THE OPERATING E MUST BE COVERED BY MOTOR VEHICLE INSURANCE ASWELL AS ALONG MAHLATHI ROAD INTO NETLLETON ROAD, INTO WIGGINS MUTS HIGHWAY, TURN LEFT INTO BRICKFIELD ROAD, TURN LEFT NTO ALICE STREET (RIGHT INTO MARKET ROAD OR RIGHT INTO A TURN AS FOLLOWS: FROM TOMATO HALL TAXI RANK INTO N FREEWAY (103), WESTBOUND, TURN LEFT INTO BRICKFIELD ROAD ', TURN LEFT INTO BELLAIR ROAD, TURN RIGHT INTO WIGGINS TOWNSHIP AND TO CHESERVILLE EXTENSION 3 TAXI RANK.
12.2	AREAS, IN PART PORTION OF A F BE INVALID SHO BASED ON INCO LICENCE MUST PERSONAL LIAB 2206P92206P900 INWARD JOURN ROPAD, TURN R INTO N3 TURN L SRVICE ROAD B WARWICK AVEN OFF-RAMP, TUR ROAD, INTOMAF 21004R21004R00 FROM CHESTER INWARD ROUTE FROM CHESTER 1, RETURN ALON ROAD, TURN LEI SOLDIERS' WAY RIGHT INTO RUS	DLDING AREAS. 8. RANK PERMITS OR LETTERS OF AUTICULAR MAJORTOWNS AND CITIES AND IN PARTICULA         ROUTE IS SUBJECT TO THE CONDITION THAT IT HAS BIULD IT TRANSPIRE THAT THE ROUTE OR PORTION TH         RRECT OR FALSE INFORMATION SUPPLIED TO THE BOB         BERETURNED TO THE BOARD FOR CORRECTION.10. T         ILIT TRANSPIRE THAT THE ROUTE OR PORTION TH         RRECT OR FALSE INFORMATION SUPPLIED TO THE BOB         BERETURNED TO THE BOARD FOR CORRECTION.10. T         ILITY INSURANCE         10047454 - CHESTERVILLE TO DURBAN         EY FROM CHERVILLE EXTENSION 3 TO CHESTERVILLE         IGHT INTO BEREA ROAD NORTH, PROCEED TO OLD DU         HINTO BEREA ROAD NORTH, PROCEED TO OLD DU         HINTO BEREA ROAD NORTH, PROCEED TO OLD DU         HINTO BEREA ROAD NORTH, PROCEED TO OLD DU         HEFT INTO BERICKFIELD, TURN RIGHT INTO JAN SMUTATH ROAD AND PROCEED ALONG MAHLATH TO CHINGATA'A'A'A'A'A'A'A'A'A'A'A'A'A'A'A'A'A'A	THORITY MU RINTER-PR EEN APPROV ERE OF WILL DARD OR AS THE VEHICLE TOWNSHIP TCH ROAD, I INTO JAN SI TCH ROAD, I TCH ROAD, I TCH ROAD, I TCH ROAD, I TCH ROAD, I ESTERVILLE DURBAN (TC VENYA ROAD ROAD, LEFT D (LEFT INTC D (LEFT INTC)	IE RANK, EXCESS VEHICLES MUST HOLD ELSEWHERE AT ST BE PRODUCED INRESPECT OF ALL RANKS IN MUNICIPAL OVINCIAL DESTINATIONS. 9. THE ALLOCATION OF ANY ROUTE WILL , OR HAS CAUSED CONFLICT DUE TO IT HAVING BEEN APPROVED ARESULT OF AN ERROR. IN SUCH INSTANCE THE OPERATING E MUST BE COVERED BY MOTOR VEHICLE INSURANCE ASWELL AS ALONG MAHLATHI ROAD INTO NETLLETON ROAD, INTO WIGGINS MUTS HIGHWAY, TURN LEFT INTO BRICKFIELD ROAD, TURN LEFT NTO ALICE STREET (RIGHT INTO MARKET ROAD OR RIGHT INTO A TURN AS FOLLOWS: FROM TOMATO HALL TAXI RANK INTO N FREEWAY (N3), WESTBOUND, TURN LEFT INTO BRICKFIELD ROAD 7, TURN LEFT INTO BELLAIR ROAD, TURN RIGHT INTO WIGGINS TOWNSHIP AND TO CHESERVILLE EXTENSION 3 TAXI RANK.
	AREAS, IN PART PORTION OF A F BE INVALID SHO BASED ON INCO LICENCE MUST PERSONAL LIAB 2206P92206P900 INWARD JOURN ROPAD, TURN R INTO N3 TURN L SRVICE ROAD B WARWICK AVEN OFF-RAMP, TUR ROAD, INTOMAF 21004R21004R00 FROM CHESTER INWARD ROUTE FROM CHESTER 1, RETURN ALON ROAD, TURN LEI SOLDIERS' WAY RIGHT INTO RUS	DLDING AREAS. 8. RANK PERMITS OR LETTERS OF AU ICULAR MAJORTOWNS AND CITLES AND IN PARTICULA ROUTE IS SUBJECT TO THE CONDITION THAT IT HAS BI ULD IT TRANSPIRE THAT THE ROUTE OR PORTION TH RECT OR FALSE INFORMATION SUPPLIED TO THE BO BE RETURNED TO THE BOARD FOR CORRECTION.10. T ILITY INSURANCE 1047454 - CHESTERVILLE TO DURBAN EY FROM CHERVILLE EXTENSION 3 TO CHESTERVILLE IGHT INTO WIGGINS ROAD, LEFT INTO BELLAIR ROAD, EFT INTO BEREA ROAD NORTH, PROCEED TO OLD DU EHIND ENGLISH MARKET) INTO TOMATO HALL TAXI RA UE, TURN LEFT INTO CANONGATE ROAD, PROCEED TO ILETT INTO BEREA ROAD NORTH, PROCEED TO OLD DU EHIND ENGLISH MARKET) INTO TOMATO HALL TAXI RA UE, TURN LEFT INTO CANONGATE ROAD, PROCEED TO ILETT INTO BEREA ROAD NORTH, PROCEED TO OLD DU UATHIZ AND PROCEED ALONG MAHLATHI TO JAN SMU ILATHI ROAD AND PROCEED ALONG MAHLATHI TO CHI 2047433 - CHESTERVILLE TO DURBAN WILLE TOWNSHIP, CHESTERVILLE EXTENSION 1&2 TO SUMULE, CHESTERVILLE EXTENSION 2, TURN INTO INGV MG OENI SHEPTONE ROAD, TURN RIGHT INTO BOTH I FT INTO UMBILO ROAD, TURN RIGHT INTO BOTH I FT INTO UMBILO ROAD, TURN RIGHT INTO BOTH I SELL STREET, TURN LEFT INTO LEOPOLD STREET, LE	THORITY MU RINTER-PR EEN APPROV ERE OF WILL DARD OR AS THE VEHICLE TOWNSHIP TCH ROAD, I INTO JAN SI TCH ROAD, I TCH ROAD, I TCH ROAD, I TCH ROAD, I TCH ROAD, I ESTERVILLE DURBAN (TC VENYA ROAD ROAD, LEFT D (LEFT INTC D (LEFT INTC)	IE RANK, EXCESS VEHICLES MUST HOLD ELSEWHERE AT ST BE PRODUCED INRESPECT OF ALL RANKS IN MUNICIPAL OVINCIAL DESTINATIONS. 9. THE ALLOCATION OF ANY ROUTE OR /ED AND ALLOCATED IN GOOD FAITH AND THAT SUCH ROUTE WILL OR HAS CAUSED CONFLICT DUE TO IT HAVING BEEN APPROVED ARESULT OF AN ERROR. IN SUCH INSTANCE THE OPERATING E MUST BE COVERED BY MOTOR VEHICLE INSURANCE ASWELL AS ALONG MAHLATHI ROAD INTO NETLLETON ROAD, INTO WIGGINS MUTS HIGHWAY, TURN LEFT INTO BRICKFIELD ROAD, TURN LEFT INTO ALICE STREET (RIGHT INTO MARKET ROAD OR RIGHT INTO A IURN AS FOLLOWS: FROM TOMATO HALL TAXI RANK INTO N FREEWAY (N3), WESTBOUND, TURN LEFT INTO BRICKFIELD ROAD / TURN LEFT INTO BENCHT INTO MAKET ROAD OR RIGHT INTO A IDA ALO STREET (RIGHT INTO MARKET ROAD OR TIGHT INTO A IDA AND TO CHESERVILLE EXTENSION 3 TAXI RANK.
	AREAS, IN PART PORTION OF A F BE INVALID SHO BASED ON INCO LICENCE MUST I PERSONAL LIAB 2206P92206P900 INWARD JOURN ROPAD, TURN R INTO N3 TURN L SRVICE ROAD B WARWICK AVEN OFF-RAMP, TUR ROAD, INTOMAF 21004R21004R00 FROM CHESTER INWARD ROUTE FROM CHESTER 1, RETURN ALON ROAD, TURN LEI SOLDIERS' WAY RIGHT INTO RUS MARKET, TO TO RETURN. FROM WARWICK FRANCOIS ROAD RETURN ALONG	DLDING AREAS. 8. RANK PERMITS OR LETTERS OF AU ICULAR MAJORTOWNS AND CITLES AND IN PARTICULA ROUTE IS SUBJECT TO THE CONDITION THAT IT HAS BI ULD IT TRANSPIRE THAT THE ROUTE OR PORTION TH RECT OR FALSE INFORMATION SUPPLIED TO THE BO BE REFURNED TO THE BOARD FOR CORRECTION.10. T ILITY INSURANCE 10047454 - CHESTERVILLE TO DURBAN EY FROM CHERVILLE EXTENSION 3 TO CHESTERVILLE IGHT INTO WIGGINS ROAD, LEFT INTO BELLAIR ROAD, EFT INTO BEREA ROAD NORTH, PROCEED TO OLD DU EHIND ENGLISH MARKET) INTO TOMATO HALL TAXI RA UE, TURN LEFT INTO CANONGATE ROAD, PROCEED IN LEFT INTO BEREA ROAD NORTH, PROCEED TO OLD DU EHIND ENGLISH MARKET) INTO TOMATO HALL TAXI RA UE, TURN LEFT INTO CANONGATE ROAD, PROCEED IN LEFT INTO BRICKFIELD, TURN RIGHT INTO JAN SMU' LATHI ROAD AND PROCEED ALONG MAHLATHI TO CHI 10047433 - CHESTERVILLE TO DURBAN IVILLE TOWNSHIP, CHESTERVILLE EXTENSION 1&2 TO : IVILLE TOMNSHIP, CHESTERVILLE EXTENSION 1&2 TO MATO HALL TAXI RANK AND RETURN RIGHT INTO BEREA ROAD, RIGHT INTO PINE STREET) OR (LEFT INTO WEST STR SSELL STREET, TURN LEFT INTO LEOPOLD STREET, LE MATO HALL TAXI RANK AND RETURN AS FOLLOWS.	THORITY MU RINTER-PR EEN APPROV ERE OF WILL DARD OR AS THE VEHICLE TOWNSHIP INTO JAN SI TCH ROAD, I NIX AND RET TS HIGHWAY ESTERVILLE DURBAN (TC VENYA ROAD ROAD, LEFT DURBAN (TC VENYA ROAD EET, TURN L EFT INTO MAI	IE RANK, EXCESS VEHICLES MUST HOLD ELSEWHERE AT ST BE PRODUCED INRESPECT OF ALL RANKS IN MUNICIPAL OVINCIAL DESTINATIONS. 9. THE ALLOCATION OF ANY ROUTE OR /ED AND ALLOCATED IN GOOD FAITH AND THAT SUCH ROUTE WILL _, OR HAS CAUSED CONFLICT DUE TO IT HAVING BEEN APPROVED ARESULT OF AN ERROR. IN SUCH INSTANCE THE OPERATING E MUST BE COVERED BY MOTOR VEHICLE INSURANCE ASWELL AS ALONG MAHLATHI ROAD INTO NETLLETON ROAD, INTO WIGGINS MUTS HIGHWAY, TURN LEFT INTO BRICKFIELD ROAD, TURN LEFT INTO ALICE STREET (RIGHT INTO MARKET ROAD OR RIGHT INTO A TURN AS FOLLOWS: FROM TOMATO HALL TAXI RANK INTO N FREEWAY (N3), WESTBOUND, TURN LEFT INTO BRICKFIELD ROAD /, TURN LEFT INTO BRICK THOSON 3 TAXI RANK. DMATOHALL TAXI RANK).



2	Department: Transport		GAZETTE LGKZNG10-2023-JUN			
	Province of KwaZulu-Natal		REGION: ALL			
)	Application Number: APP0157099	2)	Gazette Number: LGKZNG10-2023-JUN			
3)	Applicant: MN MTHETHWA ID NO. 5901065754081 Association: DURBAN LONG DISTANCE TAXI ASSOCIATION	4)	Applicant Address: SUITE 32 UMNGENI CENTRE 273 UMNGENI ROAD DURBAN 4001			
5)	Existing Licence Holder: NOT APPLICABLE ID NO. NOT APPLICABLE	6)	Existing Licence Holder Address: NOT APPLICABLE			
7)	Type of application: NEW OPERATING LICENCE	8)	Operating Licence Number: NOTAVAILABLE			
9) 	Vehicle Type: MINIBUS	10)	1 X 14 (SEATED) + 0 (STANDING)			
11) 12.1	Region: DURBAN CENTRAL 21004R11008Z10049758 - DURBAN TO JOHANNESBURG FROM APPROVED TAXI RANK IN DURBAN TO WANDERERS STREET, J					
	ROUTE: FROM CRABBE STREET / OSBORNE STREET TAXI RANK INTO ALONG N3 BY PASSING PIETERMARTIZBURG, HARRISMITH TO M2 WE TROY STREET, PLAIN STREET, WANDERERS STREET, TO WANDERER RETURN TRIP. ROUTE: FROM WANDERERS STREET TAXI RANK INTO PLAIN STREET AND ALONG M2 EAST, INTO AND ALONG N3 PASSING HARRISMITH, AI	EST JOHANNES RS STREET TA , TROY STREE ND PIETERMA	SBURG, INTO AND ALONG HARROW ROAD, ANDERSON STREET, XI RANK JOHANNESBURG AND RETURN. T, ANDERSON STREET, INTO AND ALONG HARROW ROAD, INTO RITZBURG TO DURBAN, INTO OLD DUTCH ROAD, ALICE STREET,			
2.2	LEFT INTO ALBERT STREET, UMGENI ROAD INTO CRABBE STREET / C 21004R21004R00049732 - DURBAN TO KRANSKOP FROM CARTWRIGHT FLATS TAXI RANK, INTO UMGENI ROAD TURN IN N2 INTO AND ALONG R74 BY PASSING STANGER TO KRANSKOP, RIGI	NTO ARGYLE R	ROAD AND JOIN M4 PROCEED TO N2 AT BALLITO, PROCEED ALONG			
	FROM KRANSKOP TAXI RANK, INTO MAIN ROAD, INTO AND ALONG R7 ALONG M4 TO DURBAN, RIGHT INTO ARGYLE ROAD, LEFT INTO UMGE INTO ALICE STREET, LEFT INTO ALBERT STREET TO CARTWRIGHT FI	74 BY PASSING ENI ROAD, RIG	3 STANGER, INTO AND ALONG N2, JOIN M4 AT BALLITO, PROCEED HT INTO LEOPOLD STREET, RIGHT INTO WARWICK AVENUE, RIGH			
2.3	21004R21004R200049746 - DURBAN TO MANGUZA FROM APPROVED TAXI RANKS IN DURBAN TO APPROVED TAXI RANKS IN MANGUZA DIRECT AND RETURN.					
	FROM CARTWRIGHT FLATS TAXI RANK INTO UMGENI ROAD TURN INTO ARGYLE ROAD AND JOIN M4 PROCEED TO N2 AT BALLITO, INTO AND ALONG N2, INTO AND ALONG R38, INTO AND ALONG R38, INTO AND ALONG R38 BY PASSING JOZINI INTO AND ALONG R22 TO KWANGWANASE, INTO MAIN ROAD KWANGWANASE TAXI RANK AND RETURN.					
	RETURN					
	FROM KWANGWANASE TAXI RANK INTO MAIN ROAD, INTO AND ALON BALLITO, PROCEED ALONG M4 TO DURBAN, RIGHT INTO ARGYLE STF WARWICK AVENUE, RIGHT INTO ALICE STREET, LEFT INTO ALBERT S	REET, LEFT IN	TO UMGENI ROAD, RIGHT INTO LEOPOLD STREET, RIGHT INTO			
2.4	21004R21004R00049751 - DURBAN TO PONGOLA APPROVED TAXI RANKS IN DURBAN TO APPROVED TAXI RANKS IN PO	ONGOLA DIRE	CT AND RETURN.			
	FROM CARTWRIGHT FLATS TAXI RANK, INTO UMGENI ROAD, INTO ARGYLE ROAD JOIN M4 PROCEED TO N2 AT BALLITO, INTO AND ALONG N2 TO PONGOLA, TURNING INTO PONGOLA TAXI RANK AND RETURN.					
	RETURN					
	FROM PONGOLA TAXI RANK, INTO AND ALONG N2, JOIN M4 AT BALLIT UMGENI ROAD, RIGHT INTO LEOPOLD STREET, RIGHT INTO WARWIC CARTWRIGHT FLATS TAXI RANK.					
12.5	21004R21004R00049757 - DURBAN TO FICKSBURG FROM APPROVED TAXI RANK IN DURBAN TO APPROVED TAXI RANK I FORWARD TRIP	IN FICKSBURG	DIRECT AND RETURN			
	ROUTE: FROM CARTWRIGHT FLATS TAXI RANK INTO AND ALONG UMGENI ROAD RIGHT INTO AND ALONG LEOPOLD STREET INTO AND ALONG N3 TO HARRISMITH INTO AND ALONG R712, INTO AND ALONG R711 VIA FOURIESBERG, INTO AND ALONG R26 TO FICKSBURG, INTO MC CABE STREET, INTO AND ALONG TOORN STREET TO TAXI RANK IN FICKSBURG AND RETURN.					
	RETURN TRIP.					
	ROUTE: FROM FICKSBURG TAXI RANK INTO AND ALONG TOORN STREET, INTO MCCABE STREET INTO AND ALONG R26, INTO AND ALONG R711 VIA FICKSBURG, INTO AND ALONG R712 TO HARRISMITH INTO AND ALONG N3 TO DURBAN, INTO OLD DUTCH ROAD, ALICE STREET, LEFT INTO ALBERT STREET, INTO CARTWRIGHT FLATS TAXI RANK.					
			ERS ONLY):			
	ALTERNATIVELY: VIA PINETOWN ON RETURN TRIPS TO DURBAN (DRI FROM FICKSBURG TAXI RANKTO N3 INTO AND ALONG M13 TO PINE M13, JOIN N3 AT PARADISE VALLEY INTO AND ALONG N3 TO DURBAN CARTWRIGHT FLATS TAXI RANK. NO PASSENGERS TO BE PICKED UP IN PINETOWN.	TOWN INTO A				
2.6	FROM FICKSBURG TAXI RANKTO N3 INTO AND ALONG M13 TO PINE M13, JOIN N3 AT PARADISE VALLEY INTO AND ALONG N3 TO DURBAN CARTWRIGHT FLATS TAXI RANK.	ETOWN INTO A I, INTO OLD DU	JTCH ROAD, ALICE STREET LEFT INTO ALBERT STREET TO			
2.6	FROM FICKSBURG TAXI RANKTO N3 INTO AND ALONG M13 TO PINE M13, JOIN N3 AT PARADISE VALLEY INTO AND ALONG N3 TO DURBAN CARTWRIGHT FLATS TAXI RANK. NO PASSENGERS TO BE PICKED UP IN PINETOWN. 21004R21004R00049761 - CHARTER SERVICE:	TOWN INTO A I, INTO OLD DL NG UP OR SET TO FIRST AVE	JTCH ROAD, ALICE STREET LEFT INTO ALBERT STREET TO TTING DOWN OF PASSENGERS EN ROUTE. NUE / STAMFORDHILL ROAD INTO ARGYLE ROAD JOIN M4			

		transport		GAZETTE
Q2		Department:		LGKZNG10-2023-JUN
		Transport Province of KwaZulu-Nata	al	REGION: ALL
40.0				
12.8		0049739 - DURBAN TO LADYSMITH/ EI		AD, UMGENI ROAD INTO LEOPOLD STREET, JOIN
				IRN AT QUEEN STREET TO LADYSMITH TAXI RANK
			INTO N11, INTO AND ALONG R103, JOIN N3 AT C RT STREET, UMGENI ROAD TO CRABBE STREET	OLENSO, INTO AND ALONG N3 TO DURBAN, INTO TAXI RANK.
12.9			VED TAXI RANK IN MANDINI DIRECT AND RETUR	2N
	ALONG N2 UNTI		ARNALL TO R102, INTO AND ALONG R102 TO R2	JOIN M4 PROCEED TO N2 AT BALLITO, INTO AND 58 INTO MANDINI, INTO AND ALONG MAIN ROAD
	RETURN TRIP.			
	ALONG R245, IN	ITO N2, JOIN M4 AT BALLITO, PROCEE	S MAIN ROAD FROM AMATIKULU, INTO R258, INT ED ALONG M4 TO DURBAN, RIGHT INTO ARGYLE RIGHT INTO ALICE STREET, LEFT INTO ALBERT (	ROAD, LEFT INTO UMGENI ROAD, RIGHT INTO
12.10	21004R2100F51	0049737 - DURBAN TO NEWCASTLE		
	ALONG N3 AND		O AND ALONG R103, INTO AND ALONG N11 TO N	AD AND TURN INTO LEOPOLD STREET, INTO AND IEWCASTLE, TURN INTO ALLEN STREET, INTO
			STREET, INTO KIRKLAND STREET, INTO ALLEN DURBAN, INTO OLD DUTCH ROAD, ALICE STRE	STREET, INTO AND ALONG N11, INTO AND ALONG ET
12.11			VED TAXI RANK IN STANGER DIRECT AND RE TU	JRN
	ROUTE: FROM ( UMHLALI, JOIN I AND RETURN.	CARTWRIGHT FLATS TAXI RANK INTO R102 VIA SHAKASKRAAL TURN INTO (	UMGENI ROAD TURN INTO ARGYLE ROAD AND CHIEF ALBERT LUTHULI STREET INTO BALCOMB	JOIN M4, INTO AND ALONG M4, INTO R214 VIA E ROAD TO KWA DUKUZA/STANGER TAXI RANK
	RETURN TRIP.			
	INTO R214 VIA L	JMHLALI , INTO AND ALONG M4 TO DU	NTO BALCOMBE ROAD, INTO CHIEF ALBERT LUT JRBAN, INTO ARGYLE ROAD, LEFT INTO UMGEN LEFT INTO ALBERT STREET, INTO CARTWRIGH	
12.12		0049749 - DURBAN TO MKUZE ED TAXI RANK IN DURBAN TO APPRO'	VED TAXI RANK IN MKUZE DIRECT AND RETURN	I.
			I ROAD TURN INTO ARGYLE ROAD AND JOIN M4 ENUE TO MKUZE TAXI RANK AND RETURN.	PROCEED TO N2 AT BALLITO, INTO AND ALONG
	RETURN			
	RIGHT INTO AR		) MAIN ROAD, INTO AND ALONG N2, JOIN M4 AT D, RIGHT INTO LEOPOLD STREET, RIGHT INTO V TAXI RANK.	
12.13		0049743 - DURBAN TO MELMOTH ED TAXI RANKS IN DURBAN TO APPRO	OVED TAXI RANK IN MELMOTH DIRECT AND RET	URN.
				AD INTO ARGYLE ROAD JOIN M4 PROCEED TO N2 STREET TO MELMOTH TAXI RANK AND RETURN.
	RETURN			
	DURBAN, RIGHT	FINTO ARGYLE ROAD, LEFT INTO UM	, INTO AND ALONG R66, INTO AND ALONG N2, J0 GENI ROAD, RIGHT INTO LEOPOLD STREET, RIG ROAD TO CRABBE STREET TAXI RANK.	DIN M4 AT BALLITO; PROCEED ALONG M4 TO SHT IN TO WARWICK AVENUE, RIGHT INTO ALICE
12.14	21004R22071P1	0049740 - DURBAN TO GINGINDLOVU		
			VED TAXI RANK IN GINGINDLOVU DIRECT AND F	
	ROAD JOIN M4 I	PROCEED TO N2 AT BALLITO, PROCE	KI RANK, INTO OSBORNE STREET, INTO FIRST A ED ALONG THE N2 TO R258, INTO AND ALONG F REET TO GINGINDLOVU TAXI RANK AND RETURI	R258, INTO AND ALONG ROAD R102 TO MAIN
	BALLITO, PROC	EED ALONG M4 TO DURBAN, RIGHT IN	NK INTO MAIN STREET, INTO AND ALONG R102, NTO ARGYLE ROAD, LEFT INTO UMGENI ROAD, I T INTO ALBERT STREET, INTO UMGENI ROAD TO	RIGHT INTO LEOPOLD STREET, RIGHT INTO

		<b>transport</b> Department: Transport Province of KwaZulu-Natal		GAZETTE LGKZNG10-2023-JUN REGION: ALL
12.15			TAXI RANK IN MTUBATUBA DIRECT AND RETU	JRN
	PROCEED TO N	2 AT BALLITO, INTO AND ALONG N2 TO BE	SBORNE STREET INTO FIRST AVENUE / STAM IOBOZA ROAD (MTUBATUBA) INTO AND ALON INTO AND ALONG NYATHI ROAD TO MTUBATL	
	RETURN TRIP.			
	INTO AND ALON INTO UMGENI R	G BHOBOZA ROAD, INTO AND ALONG N2.		S ROAD, INTO AND ALONG RIVERVIEW ROAD, O DURBAN, RIGHT INTO ARGYLE ROAD, LEFT SE STREET, LEFT INTO ALBERT STREET,
12.16		049752 - DURBAN TO NONGOMA ED TAXI RANK IN DURBAN TO APPROVED	TAXI RANK IN NONGOMA .	
	FORWARD TRIP			
	M4 PROCEED TO		R66, INTO AND ALONG R66 BY PASSING ESH	IFORDHILL ROAD INTO ARGYLE ROAD AND JOIN IOWE, INTO AND ALONG R34, TURN TO R66 TO
	RETURN TRIP.			
	AND ALONG N2,	JOIN M4 AT BALLITO, PROCEED ALONG		O AND ALONG R66 BY PASSING ESHOWE, INTO EFT INTO UMGENI ROAD, RIGHT INTO LEOPOLD GENI ROAD, TO CRABBE STREET TAXI RANK.
12.17		0049733 - DURBAN TO DUNDEE		
	N3 AND PROCEE		NG R103, JOIN N11 PROCEED TO R692 TO DU	D, UMGENI ROAD INTO LEOPOLD STREET JOIN INDEE INTO AND ALONG R68, INTO DUNDEE
			58, INTO AND ALONG R692, INTO AND ALONG I I ROAD, ALICE STREET, LEFT INTO ALBERT S	
12.18		0049745 - DURBAN TO BABANANGO ED TAXI RANK IN DURBAN TO APPROVED	TAXI RANK IN BABANANGO DIRECT AND RET	URN.
			AD TURN INTO ARGYLE ROAD AND JOIN M4 PI LONG R68 TO TAXI RANK AT BABANANGO AND	ROCEED TO N2 AT BALLITO, INTO AND ALONG D RETURN.
	RETURN TRIP			
	INTO ARGYLE R INTO ALBERT ST	OAD, LEFT INTO UMGENI ROAD, RIGHT IN TREET, TO CARTWRIGHT FLATS TAXI RAM	ITO LEOPOLD STREET, RIGHT INTO WARWICK	LITO; PROCEED ALONG M4 TO DURBAN, RIGHT ( AVENUE, RIGHT INTO ALICE STREET, LEFT
12.19			TAXI RANK IN VRYHEID DIRECT AND RETURN	I
	BALLITO INTO A		INTO AND ALONG R34 VIA MELMOTH AND CO	FORDHILL ROAD JOIN M4 PROCEED TO N2 AT INTINUE TO VRYHEID EAST ON R34 JOIN
	RETURN TRIP.			
	ALONG R66 VIA UMGENI ROAD,	GINGINDLOVU, INTO AND ALONG N2, JOI		NTO AND ALONG R34 VIA MELMOTH, INTO AND JRBAN, RIGHT INTO ARGYLE ROAD, LEFT INTO REET, LEFT INTO ALBERT STREET, UMGENI
		RIP IS THE FORWARD TRIP IN REVERSE S	AVE AND EXCEPT WHERE ONE WAY STREETS IBLE TO THAT OF THE FORWARD TRIP AND AS	
12.20	21004R2207TM1	0049736 - DURBAN TO HLUHLUWE		
	N2 AT BALLITO,		EET, INTO FIRST AVENUE / STAMFORDHILL RC NE INTO MAIN ROAD HLULUWE, INTO HLULUV	DAD INTO ARGYLE ROAD JOIN M4 PROCEED TO VE TAXI RANK AND RETURN.
	RIGHT INTO ARC		IGHT INTO LEOPOLD STREET, RIGHT INTO WA	T BALLITO; PROCEED ALONG M4 TO DURBAN, RWICK AVENUE, RIGHT INTO ALICE STREET,
12.21	21004R2207W31	0049734 - DURBAN TO RICHARDS BAY		
	N2 AT BALLITO,			DAD INTO ARGYLE ROAD JOIN M4 PROCEED TO ALONG BULLION ROAD, INTO KRUGER RAND
	ALONG N2, JOIN	I M4 AT BALLITO, PROCEED ALONG M4 TO	DAD, INTO AND ALONG BULLION ROAD, ALON ) DURBAN, RIGHT INTO ARGYLE ROAD, LEFT I ICE STREET, LEFT INTO ALBERT STREET, INTO	

		transport		GAZETTE	
2		Department:			
		Transport			
	And And And	Province of KwaZulu-Nata	1	REGION: ALL	
12.22		0049741 - DURBAN TO EMPANGENI ED TAXI RANK IN DURBAN TO APPROV	ED TAXI RANKS IN EMPANGENI DIRECT AND RETU	JRN.	
	N2 AT BALLITO,		TREET, INTO FIRST AVENUE / STAMFORDHILL RO/ D ALONG R66 BY PASSING GINGINDLOVU, INTO AI (I RANK AND RETURN.		
	RETURN				
	FROM EMPANGENI "A" TAXI RANK INTO AND ALONG JOHN ROSS HIGHWAY, RIGHT INTO R102, INTO AND ALONG R66 BY PASSING GINGINDLOVU, AND ALONG N2, JOIN M4 AT BALLITO, PROCEED ALONG M4 TO DURBAN, RIGHT INTO ARGYLE ROAD, LEFT INTO UMGENI ROAD, RIGHT INTO LEOI STREET, RIGHT INTO WARWICK AVENUE, RIGHT INTO ALICE STREET, LEFT INTO ALBERT STREET, INTO UMGENI ROAD TO CRABBE STREET TAXI RANK.				
	N2 AT BALLITO,		TREET, INTO FIRST AVENUE / STAMFORDHILL RO, D ALONG R66 BY PASSING GINGINDLOVU INTO AN AIL AND RETURN.		
	RETURN				
	N2, JOIN M4 AT INTO WARWICK	BALLITO, PROCEED ALONG M4 TO DU AVENUE, RIGHT INTO ALICE STREET,	ANNER ROAD, INTO AND ALONG R102, INTO AND A RBAN, RIGHT INTO ARGYLE ROAD, INTO UMGENI F LEFT INTO ALBERT STREET, INTO UMGENI ROAD	ROAD, RIGHT INTO LEOPOLD STREET, RIGHT	
12.23		10049760 - DURBAN TO WELKOM.			
	HARRISMITH, IN	NTO AND ALONG N5 VIA BETHLEHEM, S	AND ALONG UMGENI ROAD, RIGHT INTO AND ALON SENEKAL, INTO AND ALONG R70 VIA VENTERSBER SI ROAD TO TAXI RANK IN WELKOM AND RETURN.		
	RETURN TRIP.				
	AND ALONG R7	0 VIA VENTERSBERG, INTO AND ALON	A / MOTHUSI ROAD, INTO AND ALONG POWER ROA G N5 VIA SENEKAL AND BETHLEHEM, INTO HARRIS F STREET, INTO CARTWRIGHT FLATS TAXI RANK.		
	ALTERNATIVELY: VIA PINETOWN ON RETURN TRIPS TO DURBAN (DROP PASSENGERS ONLY).				
	FROM WELKOM TO N3 INTO AND ALONG M13 TO PINETOWN INTO AND ALONG OLD MAIN ROAD RIGHT INTO CROMPTON STREET TO M1 PARADISE VALLEY INTO AND ALONG N3 TO DURBAN INTO OLD DUTCH ROAD, ALICE STREET TO CARTWRIGHT FLATS TAXI RANK.				
	NO PASSENGER NB: RETURN JO	RS TO BE PICKED UP IN PINETOWN.			
			E SAVE AND EXCEPT WHERE ONE WAY STREETS E TO THAT OF THE FORWARD TRIP AND AS PRES		
12.24			ED TAXI RANK IN QWAQWA DIRECT AND RETURN		
			AND ALONG UMGENI ROAD, INTO AND ALONG LEO ND ALONG R57 TO PHUTHADITJABA INTO AND ALO		
		YINTO AND ALONG N3 TO R74, INTO T TO QWAQWA TAXI RANK AND RETUI	AND ALONG R74, TO R712, INTO AND ALONG R712 RN.	2, INTO AND ALONG R57 TO PHUTHADITJABA,	
	RETURN TRIP.				
	ALONG N3 TO D	OURBAN, INTO OLD DUTCH ROAD, ALIC	B MAMPOI STREET, INTO AND ALONG R57, INTO AN E STREET, LEFT INTO ALBERT STREET, INTO CAR		
			O DURBAN (DROP PASSENGERS ONLY).		
	M13, JOIN N3 AT CARTWRIGHT F		3 M13 TO PINETOWN INTO AND ALONG OLD MAIN I N3 TO DURBAN INTO OLD DUTCH ROAD, ALICE ST		
12.25		10049731 - DURBAN TO MAHLABATHINI			
	PROCEED TO N	I2 AT BALLITO, INTO AND ALONG N2 TO	TREET, INTO FIRST AVENUE / STAMFORDHILL RO/ PR66, INTO AND ALONG R66 BY PASSING ESHOWE REET TO ULUNDI TAXI RANK AND RETURN.		
	ESHOWE, INTO	AND ALONG N2, JOIN M4 AT BALLITO, STREET, RIGHT INTO WARWICK AVEN	REET, INTO AND ALONG R66, INTO AND ALONG R3 PROCEED ALONG M4 TO DURBAN, RIGHT INTO AR UE, RIGHT INTO ALICE STREET, LEFT INTO ALBER	GYLE ROAD, LEFT INTO UMGENI ROAD, RIGHT	
12.26		0053699 - DURBAN TO GINGINDLOVU			
			ED TAXI RANK IN GINGINDLOVU DIRECT AND RET		
	PROCEED TO N	2 AT BALLITO, PROCEED ALONG THE I	30RNE STREET, INTO FIRST AVENUE/STAMFORDH 12 TO R258, INTO AND ALONG R258, INTO AND ALO INGINDLOVU TAXI RANK AND RETURN.		
	RETURN TRIP.				
	DURBAN, RIGHT		TREET, INTO AND ALONG R258, INTO N2, JOIN M4 ENI ROAD, RIGHT INTO LEOPOLD STREET, RIGHT OAD TO CRABBE STREET TAXI RANK.		

		transport		GAZETTE
02		Department:		LGKZNG10-2023-JUN
		Transport		
	ADDIALON SALIS	Province of KwaZulu-Natal		REGION: ALL
12.27		0049748 - DURBAN TO ESHOWE ED TAXI RANK IN DURBAN TO APPROVEI	) TAXI RANK IN ESHOWE DIRECT AND RETUR	Ν.
	PROCEED TO N		IE STREET INTO FIRST AVENUE / STAMFORDH R66, INTO AND ALONG R66, TO ESHOWE, INTO	
	RETURN			
	BALLITO, PROCI	EED ALONG M4 TO DURBAN, RIGHT INTO	AND ALONG JOHN ROSS HIGHWAY, INTO ANI DARGYLE ROAD, LEFT INTO UMGENI ROAD, R TO ALBERT STREET, UMGENI ROAD TO CRAB	
12.28	KZPRERC27280	38 - DURBAN TO STANDERTON.		
	STREET), INTO I INTO LYELL STR MBEKI DRIVE, IN	N3, PASS MOOI RIVER OFF RAMP AND TO REET, LYELL STREET BECOMES N11, PAS		
	RETURN ROUTE	<u>.</u>		
	TAMBO STREET MENTIONED BE	, LEFT TO N11 OFF RAMP AND TURN LEF	TO MONANI MASIYELA STREET, LEFT TO VRY FT TO R103, PASS ROOSBOM AND COLENSO 0 D, INTO JOHANNES NKOSI (ALICE STREET), LE	OFF RAMP AND LEFT TO N3, PASS ALL PLACES
12.29	KZPRERC27282	83 - DURBAN TO WITBANK.		
	STREET), INTO I INTO LYELL STR	N3, PASS MOOI RIVER OFF RAMP AND TH REET, LYELL STREET BECOMING N11, PA	JRN RIGHT TO R103, PASS COLENSO, PASS R SS LADYSMITH, PASS NEWCASTLE, PASS CH	IES INGUCE, RIGHT DAVID WEBSTER (LEOPOLD OOSBOM OFF RAMP AND TURN RIGHT TO N11, ARLESTOWN, PASS VOLKSRUST, PASS TO BEAUTY AVENUE, TO DUVAN TAXI RANK IN
	RETURN ROUTE	Ξ.		
	AND LEFT TO R	103, PASS ROOSBOM AND COLENSO OF	STREET, LEFT TO R544, RIGHT TO M35, LEFT F RAMP AND LEFT TO N3, LEFT TO OLD DUTCI INGENI ROAD, LEFT TO CRABBE STREET TAX	H ROAD, INTO JOHANNES NKOSI (ALICE
12.30	KZPRERC27285	77 - DURBAN TO VEREENIGING		
	STREET), INTO I	N3, PASS PIETERMARITZBURG, PASS MO	NUE, BECOMES EPSOM ROAD, WHICH BECOM DOI RIVER, PASS HARRISMITH, PASS WARDEN TO VEREENIGING TAXI RANK (RS022) AND RE	
	RETURN ROUTE			
		EFT TO OLD DUTCH ROAD, INTO JOHANI		L ABOVE MENTIONED PLACES THAT ARE ON THE (ALBERT STREET), INTO UMGENI ROAD, LEFT TO

K		tuonenout		0 A 35775
ð		transport Department:		GAZETTE
		Transport		LGKZNG10-2023-JUN REGION: ALL
	AND AND A COMPANY	Province of KwaZulu-Natal		
1)	Application Nui Applicant: MN	mber: APP0157102	2)	Gazette Number: LGKZNG10-2023-JUN Applicant Address:
3)	ID NO. 5901065		4)	SUITE 32 UMNGENI CENNTRE 273 8UMNGENI ROAD DURBAN
5)	Existing Licenc ID NO. NOT API	e Holder: NOT APPLICABLE PLICABLE	6)	4001 Existing Licence Holder Address: NOT APPLICABLE
7)	Type of applica	tion: NEW OPERATING LICENCE	8)	Operating Licence Number: NOTAVAILABLE
9)	Vehicle Type: M		10)	1 X 15 (SEATED) + 0 (STANDING)
11) 12.1	Region: DURBA	NN CENTRAL 0049758 - DURBAN TO JOHANNESBURG		
12.1			HANNESBUR	RG TO PARK CITY TAXI RANK NO. 2 DIRECT AND RETURN.
	ALONG N3 BY P	CRABBE STREET / OSBORNE STREET TAXI RANK INTO F ASSING PIETERMARTIZBURG, HARRISMITH TO M2 WES PLAIN STREET, WANDERERS STREET, TO WANDERERS	T JOHANNES	JE, EPSOME ROAD, UMGENI ROAD, LEOPOLD STREET, INTO AND SBURG, INTO AND ALONG HARROW ROAD, ANDERSON STREET, XI RANK JOHANNESBURG AND RETURN.
	RETURN TRIP.			
	AND ALONG M2		D PIETERMA	T, ANDERSON STREET, INTO AND ALONG HARROW ROAD, INTO RITZBURG TO DURBAN, INTO OLD DUTCH ROAD, ALICE STREET, IEET TAXI RANK.
12.2	FROM CARTWR			COAD AND JOIN M4 PROCEED TO N2 AT BALLITO, PROCEED ALONG ROAD KRANSKOP TO KRANSKOP TAXI RANK AND RETURN.
	ALONG M4 TO D		NI ROAD, RIG	S STANGER, INTO AND ALONG N2, JOIN M4 AT BALLITO, PROCEED HT INTO LEOPOLD STREET, RIGHT INTO WARWICK AVENUE, RIGHT IK.
12.3		10049746 - DURBAN TO MANGUZA ED TAXI RANKS IN DURBAN TO APPROVED TAXI RANKS	IN MANGUZ	A DIRECT AND RETURN.
	N2, INTO AND A			OAD AND JOIN M4 PROCEED TO N2 AT BALLITO, INTO AND ALONG NG R22 TO KWANGWANASE, INTO MAIN ROAD KWANGWANASE
	RETURN			
	BALLITO, PROC		EET, LEFT IN	ND ALONG R38 PASSING JOZINI, INTO AND ALONG N2, JOIN M4 AT TO UMGENI ROAD, RIGHT INTO LEOPOLD STREET, RIGHT INTO RTWRIGHT FLATS TAXI RANK.
12.4		10049751 - DURBAN TO PONGOLA KI RANKS IN DURBAN TO APPROVED TAXI RANKS IN POI	NGOLA DIRE	CT AND RETURN.
		RIGHT FLATS TAXI RANK, INTO UMGENI ROAD, INTO ARG NING INTO PONGOLA TAXI RANK AND RETURN.	GYLE ROAD J	OIN M4 PROCEED TO N2 AT BALLITO, INTO AND ALONG N2 TO
	RETURN			
	UMGENI ROAD,			ALONG M4 TO DURBAN, RIGHT INTO ARGYLE ROAD, LEFT INTO 3HT INTO ALICE STREET LEFT INTO ALBERT STREET, INTO
12.5		0049757 - DURBAN TO FICKSBURG ED TAXI RANK IN DURBAN TO APPROVED TAXI RANK IN	FICKSBURG	DIRECT AND RETURN
	HARRISMITH IN		RIESBERG, IN	GHT INTO AND ALONG LEOPOLD STREET INTO AND ALONG N3 TO ITO AND ALONG R26 TO FICKSBURG, INTO MC CABE STREET, INTO
	RETURN TRIP.			
	FICKSBURG, IN			CABE STREET INTO AND ALONG R26, INTO AND ALONG R711 VIA BAN, INTO OLD DUTCH ROAD, ALICE STREET, LEFT INTO ALBERT
	FROM FICKSBU M13, JOIN N3 A CARTWRIGHT F		OWN INTO A	ERS ONLY): ND ALONG OLD MAIN ROAD RIGHT INTO CROMPTON STREET TO JTCH ROAD, ALICE STREET LEFT INTO ALBERT STREET TO
12.6		10049761 - CHARTER SERVICE: DINTS WITHIN THE PROVINCE OF KZN ONLY. NO PICKIN	G UP OR SET	TTING DOWN OF PASSENGERS EN ROUTE.

		transport Department: Transport		GAZETTE LGKZNG10-2023-JUN REGION: ALL	I	
	AND	Province of KwaZ		REGION. ALL	1	
12.7	FROM CRABBE		NTO OSBORNE STREET, INTO FIRST	AVENUE / STAMFORDHILL ROAD INTO ARGYLE ROAD JO NTO AND ALONG R618 TO TAXI RANK AT HLABISA AND R		
	ROAD, LEFT INT		NTO LEOPOLD STREET, RIGHT INTO V	M4 AT BALLITO, PROCEED ALONG M4 TO DURBAN, RIGH WARWICK AVENUE, RIGHT INTO ALICE STREET, LEFT IN		
12.8	21004R2100BF1	0049739 - DURBAN TO LAD	YSMITH/ EMNAMBITHI			
				IUE, JOIN EPSOME ROAD, UMGENI ROAD INTO LEOPOLE O LADYSMITH AND TURN AT QUEEN STREET TO LADYS		
			N STREET, INTO N11, INTO AND ALON NTO ALBERT STREET, UMGENI ROAD	NG R103, JOIN N3 AT COLENSO, INTO AND ALONG N3 TO D TO CRABBE STREET TAXI RANK.	DURBAN, INTO	
12.9			NDENI TO APPROVED TAXI RANK IN MANDIN	NI DIRECT AND RETURN		
	ALONG N2 UNTI	IL R245, INTO AND ALONG F	RANK INTO UMGENI ROAD TURN INT( R245 VIA DARNALL TO R102, INTO AN E MANDINI TAXI RANK AND RETURN.	D ARGYLE ROAD AND JOIN M4 PROCEED TO N2 AT BALL ID ALONG R102 TO R258 INTO MANDINI, INTO AND ALON	LITO, INTO AND G MAIN ROAD	
	RETURN TRIP.					
	ALONG R245, IN	ITO N2, JOIN M4 AT BALLIT	O, PROCEED ALONG M4 TO DURBAN,	KULU, INTO R258, INTO AND ALONG R102 VIA DARNALL , RIGHT INTO ARGYLE ROAD, LEFT INTO UMGENI ROAD, T, LEFT INTO ALBERT STREET TO CARTWRIGHT FLATS T	RIGHT INTO	
12.10	21004R2100F510	0049737 - DURBAN TO NEW	/CASTLE			
	ALONG N3 AND	PROCEED TO R103 AT COL		NUE INTO EPSOME ROAD AND TURN INTO LEOPOLD STF AND ALONG N11 TO NEWCASTLE, TURN INTO ALLEN ST RETURN.		
			RTREKKER STREET, INTO KIRKLAND ONG N3 TO DURBAN, INTO OLD DUTO	STREET, INTO ALLEN STREET, INTO AND ALONG N11, IN CH ROAD, ALICE STREET	ITO AND ALONG	
12.11			NGER TO APPROVED TAXI RANK IN STANGI	ER DIRECT AND RE TURN		
		ROUTE: FROM CARTWRIGHT FLATS TAXI RANK INTO UMGENI ROAD TURN INTO ARGYLE ROAD AND JOIN M4, INTO AND ALONG M4, INTO R214 VIA UMHLALI, JOIN R102 VIA SHAKASKRAAL TURN INTO CHIEF ALBERT LUTHULI STREET INTO BALCOMBE ROAD TO KWA DUKUZA/STANGER TAXI RANK AND RETURN.				
	RETURN TRIP.					
	INTO R214 VIA L	JMHLALI , INTO AND ALONG	G M4 TO DURBAN, INTO ARGYLE ROA	TO CHIEF ALBERT LUTHULI STREET, JOIN THE R102 VIA ID, LEFT INTO UMGENI ROAD, RIGHT INTO LEOPOLD STI ET, INTO CARTWRIGHT FLATS TAXI RANK.		
12.12		0049749 - DURBAN TO MKU ED TAXI RANK IN DURBAN	JZE TO APPROVED TAXI RANK IN MKUZE	DIRECT AND RETURN.		
			TO UMGENI ROAD TURN INTO ARGYL EAGLE AVENUE TO MKUZE TAXI RAN	E ROAD AND JOIN M4 PROCEED TO N2 AT BALLITO, INT K AND RETURN.	O AND ALONG	
	RETURN					
	RIGHT INTO ARC		IGENI ROAD, RIGHT INTO LEOPOLD S	LONG N2, JOIN M4 AT BALLITO, PROCEED ALONG M4 TO STREET, RIGHT INTO WARWICK AVENUE, RIGHT INTO AL		
12.13		0049743 - DURBAN TO MEL	MOTH NTO APPROVED TAXI RANK IN MELM	OTH DIRECT AND RETURN		
	FROM CRABBE	STREET TAXI RANK, LEFT I	INTO OSBORNE, INTO FIRST AVENUE	E / STAMFORDHILL ROAD INTO ARGYLE ROAD JOIN M4 P , INTO AND VICTORIA STREET TO MELMOTH TAXI RANK		
	RETURN					
	DURBAN, RIGHT	T INTO ARGYLE ROAD, LEF		ITO AND ALONG N2, JOIN M4 AT BALLITO; PROCEED ALC EOPOLD STREET, RIGHT IN TO WARWICK AVENUE, RIGI T TAXI RANK.		
12.14	21004R22071P1	0049740 - DURBAN TO GINO	GINDLOVU			
	FROM APPROVE	ED TAXI RANK IN DURBAN	TO APPROVED TAXI RANK IN GINGIN	DLOVU DIRECT AND RETURN		
	ROAD JOIN M4 F	PROCEED TO N2 AT BALLIT		TREET, INTO FIRST AVENUE / STAMFORDHILL ROAD INT 8, INTO AND ALONG R258, INTO AND ALONG ROAD R10: XXI RANK AND RETURN.		
	BALLITO, PROC	EED ALONG M4 TO DURBA	N, RIGHT INTO ARGYLE ROAD, LEFT	TO AND ALONG R102, INTO AND ALONG R258, INTO N2, J INTO UMGENI ROAD, RIGHT INTO LEOPOLD STREET, RIG INTO UMGENI ROAD TO CRABBE STREET TAXI RANK.		

		transport		GAZETTE
235		Department:		
R		Transport		LGKZNG10-2023-JUN
	STATUTE SUIT	Province of KwaZulu-Natal		REGION: ALL
12.15		0049747 - DURBAN TO MTUBATUBA ED TAXI RANK IN DURBAN TO APPROVED TAXI RAI	NK IN MTUBATUBA DIRECT AND RETU	RN
	PROCEED TO N2	CRABBE STREET TAXI RANK, LEFT INTO OSBORNE 2 AT BALLITO, INTO AND ALONG N2 TO BHOBOZA AD, INTO AND ALONG JOHN ROSS ROAD, INTO ANI	ROAD (MTUBATUBA) INTO AND ALONG	G BHOBOZA ROAD, INTO AND ALONG
	RETURN TRIP.			
	INTO AND ALON INTO UMGENI R	ITUBATUBA TAXI RANK, INTO AND ALONG NYATHI G BHOBOZA ROAD, INTO AND ALONG N2, JOIN M4 OAD, RIGHT INTO LEOPOLD STREET, RIGHT INTO TO CRABBE STREET TAXI RANK	AT BALLITO, PROCEED ALONG M4 TO	DURBAN, RIGHT INTO ARGYLE ROAD, LEFT
12.16		049752 - DURBAN TO NONGOMA ED TAXI RANK IN DURBAN TO APPROVED TAXI RAI	NK IN NONGOMA .	
	FORWARD TRIP			
	M4 PROCEED TO	CRABBE STREET TAXI RANK LEFT INTO OSBORNE O N2 AT BALLITO, INTO AND ALONG N2 TO R66, IN VASSING ULUNDI TO NONGOMA TAXI RANK AND RI	TO AND ALONG R66 BY PASSING ESH	
	RETURN TRIP.			
	AND ALONG N2,	NONGOMA TAXI RANK, TURN INTO R66 BY PASSIN JOIN M4 AT BALLITO, PROCEED ALONG M4 TO DU INTO WARWICK AVENUE, RIGHT INTO ALICE STRE	IRBAN, RIGHT INTO ARGYLE ROAD, LE	EFT INTO UMGENI ROAD, RIGHT INTO LEOPOLD
12.17	21004R2207BP10	0049733 - DURBAN TO DUNDEE		
	N3 AND PROCEE	STREET TAXI RANK, INTO OSBORNE STREET, INTO ED ALONG N3 TO R103 AT COLENSO, ALONG R103 ICTORIA STREET TAXI RANK IN DUNDEE AND RET	, JOIN N11 PROCEED TO R692 TO DU	
		A STREET TAXI RANK INTO AND ALONG R68, INTO A AND ALONG N3 TO DURBAN, OLD DUTCH ROAD, A		
12.18		0049745 - DURBAN TO BABANANGO ED TAXI RANK IN DURBAN TO APPROVED TAXI RAI	NK IN BABANANGO DIRECT AND RETU	JRN.
		IGHT FLATS TAXI RANK INTO UMGENI ROAD TURN INTO AND ALONG R66, LEFT INTO AND ALONG R6		
	RETURN TRIP			
	INTO ARGYLE R	IGO TAXI RANK INTO AND ALONG R68, INTO AND A OAD, LEFT INTO UMGENI ROAD, RIGHT INTO LEOF TREET, TO CARTWRIGHT FLATS TAXI RANK.		
12.19		0049756 - DURBAN TO VRYHEID ED TAXI RANK IN DURBAN TO APPROVED TAXI RAI	NK IN VRYHEID DIRECT AND RETURN	
	BALLITO INTO A	CRABBE STREET TAXI RANK LEFT INTO OSBORNE ND ALONG N2, TO R66 VIA GINGINDLOVU INTO AN ET AND TURN AT BOCRET STREET TO VRYHEID T.	D ALONG R34 VIA MELMOTH AND COI	
	RETURN TRIP.			
	ALONG R66 VIA UMGENI ROAD,	/RYHEID TAXI RANK INTO BOCRET STREET, INTO : GINGINDLOVU, INTO AND ALONG N2, JOIN M4 AT I RIGHT INTO LEOPOLD STREET, RIGHT INTO WARV BE STREET TAXI RANK.	BALLITO, PROCEED ALONG M4 TO DU	RBAN, RIGHT INTO ARGYLE ROAD, LEFT INTO
		URNEY RIP IS THE FORWARD TRIP IN REVERSE SAVE AND HE ROUTE SHALL BE AS CLOSE AS POSSIBLE TO "		
12.20	21004R2207TM1	0049736 - DURBAN TO HLUHLUWE		
	N2 AT BALLITO,	STREET TAXI RANK, INTO OSBORNE STREET, INTO INTO AND ALONG N2 TO R22 AT HLUHLUWE INTO		
	RIGHT INTO ARC	E TAXI RANK, INTO MAIN ROAD, INTO AND ALONG GYLE ROAD, LEFT INTO UMGENI ROAD, RIGHT INT ERT STREET, INTO UMGENI ROAD TO CRABBE STF	O LEOPOLD STREET, RIGHT INTO WA	
12.21	21004R2207W31	0049734 - DURBAN TO RICHARDS BAY		
	N2 AT BALLITO,	STREET TAXI RANK, INTO OSBORNE STREET, INT( INTO AND ALONG N2 TO R34, INTO AND ALONG R3 RDSBAY TAXI RANK AND RETURN.		
	ALONG N2, JOIN	SBAY TAXI RANK, INTO KRUGER RAND ROAD, INT I M4 AT BALLITO, PROCEED ALONG M4 TO DURBA INTO WARWICK AVENUE, RIGHT INTO ALICE STRE	N, RIGHT INTO ARGYLE ROAD, LEFT II	NTO UMGENI ROAD, RIGHT INTO LEOPOLD

		transport	GAZETTE
22		Department:	LGKZNG10-2023-JUN
4		Transport Province of KwaZulu-Natal	REGION: ALL
12.22		0049741 - DURBAN TO EMPANGENI	
12.22			AXI RANKS IN EMPANGENI DIRECT AND RETURN.
	N2 AT BALLITO,	STREET TAXI RANK, INTO OSBORNE STRE INTO AND ALONG N2 TO R66, INTO AND AL OSS HIGHWAY TO EMPANGENI "A" TAXI RA	ET, INTO FIRST AVENUE / STAMFORDHILL ROAD INTO ARGYLE ROAD JOIN M4 PROCEED TO ONG R66 BY PASSING GINGINDLOVU, INTO ALONG R102 TO EMPANGENI, LEFT INTO AND NK AND RETURN.
	RETURN		
	AND ALONG N2	, JOIN M4 AT BALLITO, PROCEED ALONG M4	ROSS HIGHWAY, RIGHT INTO R102, INTO AND ALONG R66 BY PASSING GINGINDLOVU, INTO 4 TO DURBAN, RIGHT INTO ARGYLE ROAD, LEFT INTO UMGENI ROAD, RIGHT INTO LEOPOLD 25 STREET, LEFT INTO ALBERT STREET, INTO UMGENI ROAD TO CRABBE STREET TAXI
	N2 AT BALLITO,		ET, INTO FIRST AVENUE / STAMFORDHILL ROAD INTO ARGYLE ROAD JOIN M4 PROCEED TO ONG R66 BY PASSING GINGINDLOVU INTO AND ALONG R102, INTO AND ALONG TANNER IND RETURN.
	RETURN		
	N2, JOIN M4 AT INTO WARWICK	BALLITO, PROCEED ALONG M4 TO DURBAN AVENUE, RIGHT INTO ALICE STREET, LEFT	ER ROAD, INTO AND ALONG R102, INTO AND ALONG R66 BY PASSING GINGINDLOVU, INTO 4, RIGHT INTO ARGYLE ROAD, INTO UMGENI ROAD, RIGHT INTO LEOPOLD STREET, RIGHT 1 INTO ALBERT STREET, INTO UMGENI ROAD TO CRABBE STREET TAXI RANK.
12.23		0049760 - DURBAN TO WELKOM.	
	HARRISMITH, IN	ITO AND ALONG N5 VIA BETHLEHEM, SENE	ALONG UMGENI ROAD, RIGHT INTO AND ALONG LEOPOLD STREET INTO AND ALONG N3 TO KAL, INTO AND ALONG R70 VIA VENTERSBERG, INTO AND ALONG R73 VIA VIRGINIA INTO JAD TO TAXI RANK IN WELKOM AND RETURN.
	RETURN TRIP.		
	AND ALONG R7	0 VIA VENTERSBERG, INTO AND ALONG N5	OTHUSI ROAD, INTO AND ALONG POWER ROAD, INTO AND ALONG R73 VIA VIRGINIA, INTO VIA SENEKAL AND BETHLEHEM, INTO HARRISMITH, INTO AND ALONG N3 TO DURBAN, INTO REET, INTO CARTWRIGHT FLATS TAXI RANK.
	ALTERNATIVEL	Y: VIA PINETOWN ON RETURN TRIPS TO DU	IRBAN (DROP PASSENGERS ONLY).
			WN INTO AND ALONG OLD MAIN ROAD RIGHT INTO CROMPTON STREET TO M13, JOIN N3 AT OLD DUTCH ROAD, ALICE STREET TO CARTWRIGHT FLATS TAXI RANK.
	NB: RETURN JC THE RETURN TI	RIP IS THE FORWARD TRIP IN REVERSE SA	VE AND EXCEPT WHERE ONE WAY STREETS IN CITY AREAS DO NOT ALLOW THIS WHER THAT OF THE FORWARD TRIP AND AS PRESCRIBED BY THE RELEVANT LOCAL AUTHORITY.
12.24			AXI RANK IN QWAQWA DIRECT AND RETURN
			ALONG UMGENI ROAD, INTO AND ALONG LEOPOLD STREET, INTO AND ALONG N3 TO LONG R57 TO PHUTHADITJABA INTO AND ALONG MAMPOI STREET TO QWAQWA TAXI RANK
	ALTERNATIVEL MAMPOI STREE	YINTO AND ALONG N3 TO R74, INTO AND T TO QWAQWA TAXI RANK AND RETURN.	ALONG R74, TO R712, INTO AND ALONG R712, INTO AND ALONG R57 TO PHUTHADITJABA,
	RETURN TRIP.		
			VIPOI STREET, INTO AND ALONG R57, INTO AND ALONG R712 TO HARRISMITH, INTO AND REET, LEFT INTO ALBERT STREET, INTO CARTWRIGHT FLATS TAXI RANK.
	ALTERNATIVEL	Y: VIA PINETOWN ON RETURN TRIPS TO DU	JRBAN (DROP PASSENGERS ONLY).
	M13, JOIN N3 A CARTWRIGHT F	A TAXI RANKTO N3 INTO AND ALONG M1: F PARADISE VALLEY INTO AND ALONG N3 T LATS TAXI RANK. RS TO BE PICKED UP IN PINETOWN.	3 TO PINETOWN INTO AND ALONG OLD MAIN ROAD RIGHT INTO CROMPTON STREET TO O DURBAN INTO OLD DUTCH ROAD, ALICE STREET LEFT INTO ALBERT STREET TO
12.25	FROM CRABBE PROCEED TO N		ET, INTO FIRST AVENUE / STAMFORDHILL ROAD INTO ARGYLE ROAD AND JOIN M4 , INTO AND ALONG R66 BY PASSING ESHOWE, INTO AND ALONG R34, RIGHT INTO AND TO ULUNDI TAXI RANK AND RETURN.
	ESHOWE, INTO	AND ALONG N2, JOIN M4 AT BALLITO, PRO STREET, RIGHT INTO WARWICK AVENUE, F	T, INTO AND ALONG R66, INTO AND ALONG R34, INTO AND ALONG R66 BY PASSING CEED ALONG M4 TO DURBAN, RIGHT INTO ARGYLE ROAD, LEFT INTO UMGENI ROAD, RIGHT RIGHT INTO ALICE STREET, LEFT INTO ALBERT STREET, INTO UMGENI ROAD TO CRABBE
12.26	2206LS22071P1	0053699 - DURBAN TO GINGINDLOVU	
			AXI RANK IN GINGINDLOVU DIRECT AND RETURN.
	PROCEED TO N		IE STREET, INTO FIRST AVENUE/STAMFORDHILL ROAD INTO ARGYLE ROAD JOIN M4 ) R258, INTO AND ALONG R258, INTO AND ALONG ROAD R102 TO MAIN STREET, NDLOVU TAXI RANK AND RETURN.
	RETURN TRIP.		
	DURBAN, RIGH		ET, INTO AND ALONG R258, INTO N2, JOIN M4 AT BALLITO; PROCEED ALONG M4 TO ROAD, RIGHT INTO LEOPOLD STREET, RIGHT INTO WARWICK AVENUE, RIGHT INTO ALICE TO CRABBE STREET TAXI RANK.

		<b>transport</b> Department: Transport Province of KwaZulu-Natal		GAZETTE LGKZNG10-2023-JUN REGION: ALL
12.27		)049748 - DURBAN TO ESHOWE ED TAXI RANK IN DURBAN TO APPROVED "	TAXI RANK IN ESHOWE DIRECT AND RETURN	
	PROCEED TO N		STREET INTO FIRST AVENUE / STAMFORDHII 56, INTO AND ALONG R66, TO ESHOWE, INTO	
	RETURN			
	BALLITO, PROCI	EED ALONG M4 TO DURBAN, RIGHT INTO A	ND ALONG JOHN ROSS HIGHWAY, INTO AND ARGYLE ROAD, LEFT INTO UMGENI ROAD, RIC O ALBERT STREET, UMGENI ROAD TO CRABB	
12.28	KZPRERC27280	38 - DURBAN TO STANDERTON.		
	STREET), INTO I INTO LYELL STR MBEKI DRIVE, IN	N3, PASS MOOI RIVER OFF RAMP AND TUP REET, LYELL STREET BECOMES N11, PASS		
	RETURN ROUTE			
	TAMBO STREET MENTIONED BE	, LEFT TO N11 OFF RAMP AND TURN LEFT	D MONANI MASIYELA STREET, LEFT TO VRY S TO R103, PASS ROOSBOM AND COLENSO OF INTO JOHANNES NKOSI (ALICE STREET), LEF	FF RAMP AND LEFT TO N3, PASS ALL PLACES
12.29	KZPRERC27282	83 - DURBAN TO WITBANK.		
	STREET), INTO I	N3, PASS MOOI RIVER OFF RAMP AND TUR REET, LYELL STREET BECOMING N11, PAS	RN RIGHT TO R103, PASS COLENSO, PASS RC S LADYSMITH, PASS NEWCASTLE, PASS CHA	ES INGUCE, RIGHT DAVID WEBSTER (LEOPOLD JOSBOM OFF RAMP AND TURN RIGHT TO N11, RLESTOWN, PASS VOLKSRUST, PASS O BEAUTY AVENUE, TO DUVAN TAXI RANK IN
	RETURN ROUTE			
	AND LEFT TO R	103, PASS ROOSBOM AND COLENSO OFF	STREET, LEFT TO R544, RIGHT TO M35, LEFT T RAMP AND LEFT TO N3, LEFT TO OLD DUTCH IGENI ROAD, LEFT TO CRABBE STREET TAXI	ROAD, INTO JOHANNES NKOSI (ALICE
12.30	KZPRERC27285	77 - DURBAN TO VEREENIGING		
	STREET), INTO I	N3, PASS PIETERMARITZBURG, PASS MOO	JE, BECOMES EPSOM ROAD, WHICH BECOME DI RIVER, PASS HARRISMITH, PASS WARDEN, D VEREENIGING TAXI RANK (RS022) AND RETI	ES INGUCE, RIGHT DAVID WEBSTER (LEOPOLD LEFT TO R54, LEFT TO R42, RIGHT TO URN ON THE SAME ROUTE.
	RETURN ROUTE	<u>:</u>		
		EFT TO OLD DUTCH ROAD, INTO JOHANNE		ABOVE MENTIONED PLACES THAT ARE ON THE ALBERT STREET), INTO UMGENI ROAD, LEFT TO

		transport Department: Transport Province of KwaZulu-Natal			GAZETTE LGKZNG10-2023-JUN REGION: ALL
1)	Application Num	iber: APP0157103	2	)	Gazette Number: LGKZNG10-2023-JUN
3) /	Applicant: TN No ID NO. 89091556 Association: ST		4		Applicant Address: 1029 THEMBENI AREA KWADUKUZA 4450
	Existing Licence ID NO. NOT APP	Holder: NOT APPLICABLE LICABLE	6	)	Existing Licence Holder Address: NOT APPLICABLE
'		ion: NEW OPERATING LICENCE	8		Operating Licence Number: NOTAVAILABLE
.,	Vehicle Type: M Region: ILEMBE		1	0)	1 X 15 (SEATED) + 0 (STANDING)
12.1	FROM STANGER GLEDOWMILL RO PASS MTUNZINI, PROCEED AND 1	DAD, TURN LEFT INTO R102 PASSING MAN PASS EMPANGENI USING R102 JOIN N2 TO TURN RIGHT INTO P55/2 PROCEED TO OPH	IDINI ,GINGINDLOVU O MTUBATUBA PASS HONDWENI AND DRO	AND HLU P OF	EET, TURN LEFT INTO BALCOMB STREET, TURN RIGHT INTO TURN LEFT INTO R66, TURN RIGHT INTO R102 TO MTHUNZINI, HLUWE, PASS MKHUZE, TURN RIGHT INTO P522/1 PASS JOZINI F PASSENGERS PROCEED AND JOIN R22, PROCEED UNTIL ASSENGERS AND BACK TO STANGER TAXI RANK)
12.2	FROM STANGER ROAD, TURN RIC SHAKASKRAAL F SIZANI SCHOOL, PROCEED AND 1 PICK UP PASSEN CALTEX GARAGI TO STANGER TA PASS UMHLALI F	SHT INTO R102 PASS NTSHAWINI, MELLVIL XAILWAY STATION (PICK AND DROP) PRO PASS SHELL GARAGE, PASS SALT ROCK. 'URN RIGHT INTO COMPENSATION BEACH IGERS), RETURN USING COMPENSATION I E PROCEED TO A TRAFFIC CIRCLE AND TL XI RANK USING BALLITO DRIVE TURN LEF	LE, GROUTVILLE ST, CEED AND TURN LE HOTEL ,JOIN DOLPH I BOULEVARD ROAD BEACH ROAD , TURN IRN LEFT INTO BALL T TO JOIN N2 PROCE STATION JOIN ALBEI	ART F FT IN IN CR PROO I LEF I LEF I TO B ED T	RN LEFT INTO BALCOMB STREET, TURN RIGHT INTO GLEDOWMILL ICKING UP AND DROPPING OFF AT ETETE PROCEED TO TO SALT ROCK ROAD CROSS N2 FREEWAY PROCEED PASS RESCENT ROAD, JOIN OCEAN DRIVE, JOIN DOLPHIN CRESCENT CEED AND TURN INTO TAXI STOP NEXT TO SPAR (DROP OFF AND T TO JOIN HAWKINS ROAD, LEFT INTO BALLITO DRIVE PASS USINESS PARK (DROP OFF AND PICK UP PASSENGERS) RETURN URN LEFT TO JOIN SALT ROCK ROAD, TURN RIGHT TO JOIN R102 THULI STREET, TURN RIGHT INTO BALCOMB STREET AND TURN
12.3		191820 - STANGER TO PIETERMARITZBUR			
	STREET, TURN F AND PROCEED V LEFT TO BHAMB	RIGHT INTO MAHTMA GHANDI STREET WHI WITH R74 PROCEED AND TURN LEFT INTO	CH BECOMES ALBEI R33 PROCEED PASS MOTALA ROAD BEC	RT LU SING S OMIN	ET, TURN RIGHT INTO BALCOMB STREET, TURN LEFT INTO CATO ITHULI STREET, JOIN R74, PASS MAPHUMULO, PASS KRANSKOP SEVEN OAK, PASS NEW HANOVER PROCEED WITH R33 AND TURN G CHURCH STREET TURN LEFT TO PIETERMARITZBURG TAXI SAME ROUTE).
12.4		0191815 - STANGER TO DARNALL			· · · · · · · · · · · · · · · · · · ·
	GLEDOWMILL RO	DAD, TURN LEFT INTO R102 TURN LEFT IN	TO D159 CROSS RAII	WAY	EET, TURN LEFT INTO BALCOMB STREET, TURN RIGHT INTO BRIDGE (PICK AND DROP PASSENGERS) PROCEED AND TURN ASSENGERS AT THE CORNER OF NALLAH AND SAMARDEE ROAD
12.5	22027Q2209QU1	0191818 - STANGER TO MANDENI.			
	ROAD, TURN LEI PROCEED AND 1	T TO JOIN R102 PROCEED PASSING NEW	GEUDELAND, DARNA RN LEFT AT THE SET	L, ZII	RN LEFT INTO BALCOMB STREET, TURN RIGHT INTO GLEDOWMILL NKWAZI, FORT PEARSON TUGELA, TURN LEFT TO JOIN D258 ROBOTS, PROCEED AND TURN LEFT INTO MANDENI TAXI RANK, 40 THE SAME ROUTE.
12.6	22027Q220HJ001	97122 - STANGER TO BALLITO BAY.			
	ROAD, TURN RIC SHAKASKRAAL F SIZANI SCHOOL, PROCEED AND T PICK UP PASSEN CALTEX GARAGI TO STANGER TA PASS UMHLALI F	SHT INTO R102 PASS NTSHAWINI, MELLVIL XAILWAY STATION (PICK AND DROP) PRO PASS SHELL GARAGE, PASS SAIT ROCK 'URN RIGHT INTO COMPENSATION BEACH IGERS), RETURN USING COMPENSATION I E PROCEED TO A TRAFFIC CIRCLE AND TU XI RANK USING BALLITO DRIVE TURN LEF	LE, GROUTVILLE ST, CEED AND TURN LE HOTEL, JOIN DOLPH I BOULEVARD ROAD BEACH ROAD, TURN IRN LEFT INTO BALL T TO JOIN N2 PROCE STATION JOIN ALBEI	ART F FT IN IN CR PROO I LEF I LEF I TO B ED T	RN LEFT INTO BALCOMB STREET, TURN RIGHT INTO GLEDOWMILI PICKING UP AND DROPPING OFF AT ETET PROCEED TO TO SALT ROCK ROAD CROSS N2 FREEWAY PROCEED PASS RESCENT ROAD, JOIN OCEAN DRIVE, JOIN DOLPHIN CRESCENT CEED AND TURN INTO TAXI STOP NEXT TO SPAR (DROP OFF AND T TO JOIN HAWKINS ROAD, LEFT INTO BALLITO DRIVE PASS PUSINESS PARK (DROP OFF AND PICK UP PASSENGERS) RETURN URN LEFT TO JOIN SALT ROCK ROAD, TURN RIGHT TO JOIN R102 JTHULI STREET, TURN RIGHT INTO BALCOMB STREET AND TURN
12.7	FROM STANGER STATION JOIN R		AND TURN RIGHT INT		HEF ALBERT STREET PROCEED STANGER PASSING POLICE SHAWINI AREA THEN LEFT AT MAGANGA COTTAGE TO DROP AND
12.8	FROM STANGER				2, TURN LEFT BEFORE PASSING GROUTVILLE HIGH SCHOOL THEN GERS AND RETURN TO STANGER TAXI RANK ON THE SAME
12.9	FROM STANGER MILL ROAD PASS	SING GLEDOW SUGAR MILL DROP OFF PAS	SSENGERS TO GLED	OW N	EDOW MILL ROAD CROSS R102 THEN PROCEED ALONG GLEDOW MINI MARKET AND DROP OFF AND PICK UP PASSENGERS RS AND RETURN TO STANGER TAXI RANK IN THE SAME ROUTE.
	FROM STANGER PROCEED TO BL	YTHEDALE BEACH TO DROP OFF AND PIC	REET, RIGHT INTO ( K UP PASSENGERS		OW MILL ROAD TURN LEFT INTO R102 TURN RIGHT INTO R74 RETURN TO STANGER TAXI RANK ON THE SAMEROUTE.
12.10	FROM STANGER PROCEED TO BL KZNNRCBC601N FROM STANGER	TAXI RANK TURN LEFT INTO BALCOMB ST YTHEDALE BEACH TO DROP OFF AND PIC S112456 - STANGER TO NEWGEELERLAND	TREET, RIGHT INTO ( K UP PASSENGERS ) N RIGHT TO GLEDOV		RETURN TO STANGER TAXI RANK ON THE SAMERO



## transport Transport Province of KwaZulu-Natal

## GAZETTE LGKZNG10-2023-JUN

**REGION: ALL** 

12.12	KZNNRCBC601NS112487 - STANGER TO SHAKAVILLE FROM STANGER TAXI RANK TURN LEFT TO BALCOMB STREET TURN LEFT INTO GLEDOW MILL RAOD TURN RIGHT INTO KING SHAKA, TURN LEFT INTO MAHATMA GANDI ROAD TURN RIGHT INTO CATO STREET ALONG SHAKAVILLE, DROP OFF PASSENGER AND PICK UP TURN LEFT TO BAUHINIA RIGHT INTO SHAKAVILLE STREET LEFT TO SCHOOL STREET LEFT TO MDIMA RIGHT TO MAFAVUKE, RIGHT TO NOBAMBA RIGHT TO MFECANE AND DROP OFF AND PICK UP PASSENGERS AND RETURN TO STANGER TAXI RANK ON THE SAME ROUTE.
12.13	KZNNRCBC601NS112518 - STANGER TO LINDELANI FROM STANGER TAXI RANK RIGHT INTO BALCOMB STREET LEFT INTO GLEDMILL ROAD, TURN RIGHT INTO KING SHAKA PROCEED INTO DOESBURG ROAD, LEFT INTO LINDELANI ROAD DROP OFF AND PICK UP PASSENGERS AND RETURN TO STANGER TAXI RANK ON THE SAME ROUTE.
12.14	KZNNRCBC601NS112549 - STANGER TO DORINGKOP FROM STANGER TAXI RANK RIGHT INTO BALCOMB STREET LEFT INTO GLEDOMILL ROAD, TURN RIGHT INTO KING SHAKA ROAD PROCEED ALONG DOESBURGH ROAD, TURN LEFT TO P10 PASS SHAKAMBULA PASS EMPUMELELO CLINIC LEFT INTO DORINGKOP DROP AND PICK UP PASSENGERS AND RETURN ON TO STANGER TAXI RANK ON THE SAME ROUTE.
12.15	KZNNRCBC601NS112580 - STANGER TO CHARLOTEDALE FROM STANGER TAXI RANK, TURN RIGHT INTO GLEDOW MILL ROAD, TURN RIGHT INTO R102 PROCEED ALONG R102,, TURN LEFT AND PASS GROUTVILLE CLINIC PASS ALDENVILLE PRIMARY SCHOOL PASS THE CHARLOTEDALE RAILWAY STATION, TURN LEFT TO CHARLOTEDALE INFORMAL SETTELMENT, PICK UP AND DROP PASSENGERS AND RETURN TO STANGER TAXI RANK ON THE SAME ROUTE.
12.16	KZNNRCBC601NS112611 - STANGER TO CRANBROOK FROM STANGER TAXI RANK RIGHT TO BALCOMB STREET LEFT TO CHIEF ALBERT STREET PROCEED PASSING STANGER POLICE STATION, TURN RIGHT TO R102 PASSING CRANBROOK ROAD PROCEED ALONG CRANBOOK ROAD AND PASS ZILUNGISELE PRIOMARY SCHOOL AND MGIGIMBE PRIMARY SCHOOL BOTH ON THE LEFT AND AT CRANBROOK PICK AND DROP PASSENGERS AND RETURN TO STANGER TAXI RANK ON THE SAME ROUTE.
12.17	KZNNRCBC601NS112642 - STANGER TO GROUTVILLE FROM STANGER TAXI RANK TURN RIGHT TO BALCOMB STREET AND LEFT TO ALBERT LUTHULI STREET JOIN R102 PROCEED AND TURN RIGHT TO NOKUKHANYA LUTHULI STREET PASS LUTHULI MUSEUM, TURN LEFT AT THE T JUNCTION PASS THE GRAVE YARD AT MELANDA TO DROP OF AND PICK UP PASSENGERS AND RETURN TO STANGER TAXI RANK ON THE SAME ROUTE.
12.18	KZNNRCBC601NS112673 - STANGER TO ETHEMBENI TWO FROM STANGER TAXI RANK TURN LEFT TO BALCOMB TURN, RIGHT TO GLEDOW MILL ROAD, LEFT TO R102 TURN RIGHT TO JOIN R74 PROCEED STRAIGHT UNTIL YOU JOIN N2 SOUTH FREEWAY PROCEED AND TURN TO THE FIRST LEFT TURN OFF, TURN RIGHT TO D226 AND CROSS OVER N2 FREEWAY, TURN TO THE FIRST RIGHT PALM LAND PASSING B&B TO ETHEMBENI TWO DROP OFF AND PICK UP PASSENGERS AND RETURN TO STANGER TAXI RANK ON THE SAME ROUTE
12.19	KZNNRCBC601NS112704 - STANGER TO TINLEY MANOR FROM STANGER TAXI RANK LEFT INTO BALCOMB STREET TURN LEFT INTO CHIEF ALBERT LUTHULI STREET PROCEED PASSING STANGER POLICE STATION TURN RIGHT TO JOIN R102 TURN LEFT TINLEY MANOR ROAD PASS UNDERNEATH THE BRIDGE PROCEED STRAIGHT TO TINLEY MANOR PICK UP AND DROP OFF AND PICK UP PASSENGERS AND RETURN TO STANGER TAXI RANK ON THE SAME ROUTE.
12.20	KZNNRCBC601NS112735 - STANGER TO EMPANGENI FROM STANGER TAXI RANK TURN LEFT TO BALCOMB STREET TURN RIGHT TO GLEDOW MILL TURN LEFT TO R102 NORTH, PROCEED STRAIGHT UNTIL TURN LEFT TO R34 TURN RIGHT TO UNNAMED ROAD AFTER MAXWELL TURN RIGHT TO COMMERCIAL ROAD AND TURN RIGHT INTO EMPANGENI B RANK. DROP OF AND PICK UP PASSENGERS AND RETURN TO STANGER TAXI RANK ON THE SAME ROUTE.
12.21	KZNNRCBC601NS112797 - STANGER TO MTUBATUBA FROM STANGER TAXI RANK LEFT ONTO BALCOMB STREET TURN RIGHT INTO GLEDOW MILL ROAD LEFT INTO R102 RIGHT INTO R74 PROCEED TO JOIN N2 NORTH FREEWAY PASS MTHUNZINI TOLL PLAZA, PROCEED UNTIL TURN RIGHT TO JOIN TO JOIN R618 TURN LEFT TO INYATHI ROAD AND TURN RIGHT INTO MTUBATUBA TAXI RANK, DROP OFF AND PICK UP RETURN TO STANGER TAXI RANK ON THE SAME ROUTE.
12.22	KZNNRCBC601NS112828 - STANGER TO ASHVILLE / MADUNDUBE FROM STANGER TAXI RANK TURN LEFT INTO BELCOMB STREET TURN LEFT TO GLEDOW MILL TURN RIGHT INTO KING SHAKA STREET TURN LEFT INTO R74 PASS STANGER KEARSENEY, DROP OFF PASSENGERS PASS KWANYONGO SPAZA SHOP AT MADUNDUBE AND DROP OF PASSENGERS TURN LEFT TO GLENDALE ROAD PASSING NYASENI STORE TO EMKHAMBINI STOP AT MADUNDUBE, DROP OFF AND PICK UP AT RETURN TO STANGER TAXI RANK ON THE SAME ROUTE.
12.23	KZNNRCBC601NS112890 - STANGER TO SANSOSI FROM STANGER TAXI RANK LEFT TO BALCOMB STREET TURN LEFT TO GLEDOW MILL ROAD, TURN RIGHT TO KING SHAKA ROAD PROCEED ALONG DOESBURG ROAD TURN LEFT TO SANSOSI PICK UP AND DROP OFF PASSENGERS AND RETURN TO STANGER TAXI RANK ON THE SAME ROUTE.
12.24	KZNNRCBC601NS112921 - STANGER TO DRIEFONTEIN FROM STANGER TAXI RANK, RIGHT BALCOMBE STREET, TURN LEFT TO CHIEF ALBERT LUTHULI STREET PROCEED PASSING STANGER POLICE STATION, TURN RIGHT TO R102 PROCEED ALONG R102, TURN RIGHT ON COMPENSATION ROAD PROCEED TO DRIEFONTEIN TAXI RANK DROP AND PICK UP PASSENGERS AND RETURN TO STANGER TAXI RANK ON THE SAME ROUTE.
12.25	KZNNRCBC601NS112952 - STANGER TO SHEFIELD FROM STANGER TAXI RANK TURN LEFT TO BALCOMB STREET TURN RIGHT TO GLEDOW MILL ROAD PROCEED AND TURN RIGHT TO JOIN R102 ALONG R102 TURN LEFT SALT ROCK ROAD AND CROSSOVER N2 FREEWAY INTO SHEFIELD BEACH ROAD PROCEED SHEFIELD BEACH ROAD DROP OFF PASSENGERS PASSING CBD TO BP GARAGE TO SHEFIELD BEACH DROP OFF AND PICK UP PASSENGERS AND RETURN TO STANGER TAXI RANK ON THE SAME ROUTE.
12.26	KZNNRCBC601NS112983 - STANGER TO GREYTOWN FROM STANGER TAXI RANK TURN LEFT INTO BELCOMB STREET TURN LEFT INTO GLEDOW MILL ROUTE, RIGHT INTO KING SHAKA STREET LEFT INTO R74, PROCEED AND TURN LEFT INTO DURBAN STREET INTO GREYTOWN TAXI RANK DROP OFF AND PICK UP PASSENGERS RETURN TO STANGER TAXI RANK ON THE SAME ROUTE.
12.27	KZNNRCBC601NS113076 - STANGER TO TETE FROM STANGER TAXI RANK TURN INTO BALCOMB STREET TURN LEFT INTO CHIEF ALBERT LUTHULI PROCEED PASSING STANGER POLICE STATION TURN RIGHT R102 PROCEED TUR4 RIGHT TETE TOWNSHIP DROP OFF AND PICK UP PASSENGER AND RETURN TO STANGER TAXI RANK ON THE SAME ROUTE.
12.28	KZNNRCBC601NS113138 - STANGER TO SHOMBELA FROM STANGER TAXI RANK TURN INTO BALCOMB STREET TURN LEFT INTO CHIEF ALBERT STREET PASSING STANGER POLICE STATION TURN INTO R102 TURN RIGHT TO ZHILABATHINI PASSING LLOYD SCHOOL TURN LEFT PROCEED TO SHOMBELA TOWNSHIP DROP OFF AND PICK UP PASSENGER AND RETURN TO STANGER TAXI RANK ON THE SAME ROUTE.
12.29	KZNNRCBC601NS113169 - STANGER TO NKOBONGO FROM STANGER TAXI RANK TURN INTO BALCOMB STREET TURN LEFT INTO CHIEF ALBERT STREET PASSING STANGER POLICE STATION TURN INTO R102 TURN RIGHT INTO CEMETERY ROAD PROCEED TO NKOBONGO TOWNSHIP DROP OFF AND PICK UP PASSENGER AND RETURN TO STQANGER TAXI RANK ON THE SAME ROUTE.
12.30	KZNNRCBC601NS113200 - STANGER TO SHAKASKRAAL (NKOBONGO) FROM STANGER TAXI RANK TURN INTO BALCOMB STREET TURN LEFT INTO CHIEF ALBERT STREET PASSING STANGER POLICE STATION TURN INTO R102 INTO SHAKASKRAAL CBD TURN RIGHT INTO SCHOOL ROAD PROCEED TO NKOBONGO TOWNSHIP DROP OFF AND PICK UP PASSENGER AND RETURN TO STANGER TAXI RANK ON THE SAME ROUTE.

		transport Department: Transport Province of KwaZulu-Natal	GAZETTE LGKZNG10-2023-JUN REGION: ALL
12.31	FROM STANGER TO JOIN R102 PA		JRN LEFT INTO CHIEF ALBERT STREET PASSING STANGER POLICE STATIONTURN RIGHT VILLE DROP OFF AND PICK UP PASSENGER AND TURN RIGHT TO D393 AT GROUTVILLE NGER TAXI RANK ON THE SAME ROUTE.
12.32	FROM STANGER	PROCEED NYATHIKAZI PROCEED TO NYATH	JRN RIGHT GELDOW MILL ROAD, TURN LEFT INTO R102, TURN LEFT TO DARNALL ROAD, IKAZI DROP OFF AND PICK UP PASSENGER AND RETURN TO STANGER TAXI RANK ON
12.33	FROM STANGER	ROAD PASS BP GARAGE PROCEED HLOMENI	EET TURN RIGHT INTO GLEDOW MILL ROAD, TURN LEFT INTO R102 PROCEED, TURN LINI TOWNSHIP DROP OF AND PICK UP PASSENGERS AND RETURN TO STANGER TAXI

2		<b>transport</b> Department: Transport Province of KwaZulu-Natal		GAZETTE LGKZNG10-2023-JUN REGION: ALL
1)	Application Nur	nber: APP0157104	2)	Gazette Number: LGKZNG10-2023-JUN
3)	Applicant: MN N ID NO. 5901065 Association: DU		<b>4)</b> DN	Applicant Address: SUITE 32 UMNGENI CENTRE 273 UMNGENI ROAD DURBAN 4001
5)	Existing Licenc ID NO. NOT APP	e Holder: NOT APPLICABLE PLICABLE	6)	Existing Licence Holder Address: NOT APPLICABLE
7)	Type of applica	tion: NEW OPERATING LICENCE	8)	Operating Licence Number: NOTAVAILABLE
9)	Vehicle Type: N	INIBUS	10)	1 X 15 (SEATED) + 0 (STANDING)
11)	Region: DURBA	N CENTRAL		
12.1		)049758 - DURBAN TO JOHANNESBURG ED TAXI RANK IN DURBAN TO WANDERERS STR	EET, JOHANNESBUF	RG TO PARK CITY TAXI RANK NO. 2 DIRECT AND RETURN.
	ALONG N3 BY P TROY STREET, RETURN TRIP. ROUTE: FROM N AND ALONG M2	ASSING PIETERMARTIZBURG, HARRISMITH TO PLAIN STREET, WANDERERS STREET, TO WANI VANDERERS STREET TAXI RANK INTO PLAIN ST EAST, INTO AND ALONG N3 PASSING HARRISM	M2 WEST JOHANNES DERERS STREET TA REET, TROY STREE ITH, AND PIETERMAI	T, ANDERSON STREET, INTO AND ALONG HARROW ROAD, INTO RITZBURG TO DURBAN, INTO OLD DUTCH ROAD, ALICE STREET,
12.2	21004R21004R0	ERT STREET, UMGENI ROAD INTO CRABBE STRI 0049732 - DURBAN TO KRANSKOP IGHT FLATS TAXI RANK, INTO UMGENI ROAD TI		EET TAXI RANK. OAD AND JOIN M4 PROCEED TO N2 AT BALLITO, PROCEED ALONG
	FROM KRANSKO ALONG M4 TO D	DP TAXI RANK, INTO MAIN ROAD, INTO AND ALO DURBAN, RIGHT INTO ARGYLE ROAD, LEFT INTO	NG R74 BY PASSING UMGENI ROAD, RIG	ROAD KRANSKOP TO KRANSKOP TAXI RANK AND RETURN. S STANGER, INTO AND ALONG N2, JOIN M4 AT BALLITO, PROCEED HT INTO LEOPOLD STREET, RIGHT INTO WARWICK AVENUE, RIGHT
12.3	21004R21004R0	EET, LEFT INTO ALBERT STREET TO CARTWRIG 0049746 - DURBAN TO MANGUZA ED TAXI RANKS IN DURBAN TO APPROVED TAXI		
	FROM CARTWR N2, INTO AND A	IGHT FLATS TAXI RANK INTO UMGENI ROAD TU	RN INTO ARGYLE RO	DAD AND JOIN M4 PROCEED TO N2 AT BALLITO, INTO AND ALONG NG R22 TO KWANGWANASE, INTO MAIN ROAD KWANGWANASE
	RETURN			
	BALLITO, PROC		LE STREET, LEFT IN	ND ALONG R38 PASSING JOZINI, INTO AND ALONG N2, JOIN M4 AT TO UMGENI ROAD, RIGHT INTO LEOPOLD STREET, RIGHT INTO RTWRIGHT FLATS TAXI RANK.
12.4		0049751 - DURBAN TO PONGOLA II RANKS IN DURBAN TO APPROVED TAXI RANK	S IN PONGOLA DIRE	CT AND RETURN.
	FROM CARTWR PONGOLA, TUR	IGHT FLATS TAXI RANK, INTO UMGENI ROAD, IN NING INTO PONGOLA TAXI RANK AND RETURN.	ITO ARGYLE ROAD J	OIN M4 PROCEED TO N2 AT BALLITO, INTO AND ALONG N2 TO
	RETURN			
	UMGENI ROAD,			ALONG M4 TO DURBAN, RIGHT INTO ARGYLE ROAD, LEFT INTO SHT INTO ALICE STREET LEFT INTO ALBERT STREET, INTO
12.5	21004R21004R0 FROM APPROVI FORWARD TRIP	0049757 - DURBAN TO FICKSBURG ED TAXI RANK IN DURBAN TO APPROVED TAXI F	RANK IN FICKSBURG	DIRECT AND RETURN
	HARRISMITH IN		IA FOURIESBERG, IN	GHT INTO AND ALONG LEOPOLD STREET INTO AND ALONG N3 TO ITO AND ALONG R26 TO FICKSBURG, INTO MC CABE STREET, INTO
	RETURN TRIP.			
				CABE STREET INTO AND ALONG R26, INTO AND ALONG R711 VIA 3AN, INTO OLD DUTCH ROAD, ALICE STREET, LEFT INTO ALBERT
	STREET, INTO C ALTERNATIVEL FROM FICKSBU M13, JOIN N3 AT CARTWRIGHT F	TO AND ALONG R712 TO HARRISMITH INTO AND ARTWRIGHT FLATS TAXI RANK. /: VIA PINETOWN ON RETURN TRIPS TO DURBA RG TAXI RANKTO N3 INTO AND ALONG M13 T(	ALONG N3 TO DURE N (DROP PASSENGE D PINETOWN INTO A	3AN, INTO OLD DUTCH ROAD, ALICE STREET, LEFT INTO ALBERT
12.6	STREET, INTO C ALTERNATIVEL' FROM FICKSBU M13, JOIN N3 AT CARTWRIGHT F NO PASSENGEF 21004R21004R0	TO AND ALONG R712 TO HARRISMITH INTO AND ARTWRIGHT FLATS TAXI RANK. (: VIA PINETOWN ON RETURN TRIPS TO DURBA RG TAXI RANKTO N3 INTO AND ALONG M13 TU PARADISE VALLEY INTO AND ALONG N3 TO DU LATS TAXI RANK.	ALONG N3 TO DURE N (DROP PASSENGE D PINETOWN INTO A JRBAN, INTO OLD DL	3AN, INTO OLD DUTCH ROAD, ALICE STREET, LEFT INTO ALBERT ERS ONLY): IND ALONG OLD MAIN ROAD RIGHT INTO CROMPTON STREET TO ITCH ROAD, ALICE STREET LEFT INTO ALBERT STREET TO
12.6	STREET, INTO O ALTERNATIVEL' FROM FICKSBU M13, JOIN N3 AT CARTWRIGHT F NO PASSENGEF 21004R21004R0 DURBAN TO PC 21004R21007X1 FROM CRABBE	TO AND ALONG R712 TO HARRISMITH INTO AND CARTWRIGHT FLATS TAXI RANK. (? VIA PINETOWN ON RETURN TRIPS TO DURBA RG TAXI RANKTO N3 INTO AND ALONG N3 TO DU LATS TAXI RANK. 83 TO BE PICKED UP IN PINETOWN. 0049761 - CHARTER SERVICE: 0049761 - CHARTER SERVICE: 0049753 - DURBAN TO HLABISA STREET TAXI RANK LEFT INTO OSBORNE STRE	ALONG N3 TO DURE N (DROP PASSENGE D PINETOWN INTO A JRBAN, INTO OLD DL PICKING UP OR SET ET, INTO FIRST AVEI	3AN, INTO OLD DUTCH ROAD, ALICE STREET, LEFT INTO ALBERT ERS ONLY): IND ALONG OLD MAIN ROAD RIGHT INTO CROMPTON STREET TO ITCH ROAD, ALICE STREET LEFT INTO ALBERT STREET TO

		transport		GAZETTE
2		Department:	_	
		Transport		
	And And	Province of KwaZulu-Na	atal	REGION: ALL
12.8	21004R2100BF1	0049739 - DURBAN TO LADYSMITH	/ EMNAMBITHI	
			IE STREET INTO FIRST AVENUE, JOIN EPSOME RO/ 13 AT COLENSO JOIN N11 INTO LADYSMITH AND TU	
	OLD DUTCH RO	AD, ALICE STREET, LEFT INTO ALB	ET, INTO N11, INTO AND ALONG R103, JOIN N3 AT C ERT STREET, UMGENI ROAD TO CRABBE STREET	
12.9			ROVED TAXI RANK IN MANDINI DIRECT AND RETURI	N
	ALONG N2 UNTI		TO UMGENI ROAD TURN INTO ARGYLE ROAD AND . DARNALL TO R102, INTO AND ALONG R102 TO R25 NI TAXI RANK AND RETURN.	
	RETURN TRIP.			
	ALONG R245, IN	TO N2, JOIN M4 AT BALLITO, PROC	NG MAIN ROAD FROM AMATIKULU, INTO R258, INTO EED ALONG M4 TO DURBAN, RIGHT INTO ARGYLE E, RIGHT INTO ALICE STREET, LEFT INTO ALBERT S	ROAD, LEFT INTO UMGENI ROAD, RIGHT INTO
12.10	21004R2100F51	0049737 - DURBAN TO NEWCASTLE		
	ALONG N3 AND	PROCEED TO R103 AT COLENSO I	IE STREET, INTO FIRST AVENUE INTO EPSOME RO/ NTO AND ALONG R103, INTO AND ALONG N11 TO NI EWCASTLE TAXI RANK AND RETURN.	
			ER STREET, INTO KIRKLAND STREET, INTO ALLEN S TO DURBAN, INTO OLD DUTCH ROAD, ALICE STREE	
12.11			ROVED TAXI RANK IN STANGER DIRECT AND RE TU	RN
			TO UMGENI ROAD TURN INTO ARGYLE ROAD AND . O CHIEF ALBERT LUTHULI STREET INTO BALCOMBI	
	RETURN TRIP.			
	INTO R214 VIA U	JMHLALI , INTO AND ALONG M4 TO	K INTO BALCOMBE ROAD, INTO CHIEF ALBERT LUT DURBAN, INTO ARGYLE ROAD, LEFT INTO UMGENI ET LEFT INTO ALBERT STREET, INTO CARTWRIGHT	ROAD, RIGHT INTO LEOPOLD STREET, RIGHT
12.12		0049749 - DURBAN TO MKUZE ED TAXI RANK IN DURBAN TO APPF	ROVED TAXI RANK IN MKUZE DIRECT AND RETURN.	
			ENI ROAD TURN INTO ARGYLE ROAD AND JOIN M4 VENUE TO MKUZE TAXI RANK AND RETURN.	PROCEED TO N2 AT BALLITO, INTO AND ALONG
	RETURN			
	RIGHT INTO AR	AXI RANK INTO EAGLE AVENUE, IN GYLE ROAD, LEFT INTO UMGENI R ERT STREET TO CARTWRIGHT FLA	ITO MAIN ROAD, INTO AND ALONG N2, JOIN M4 AT E DAD, RIGHT INTO LEOPOLD STREET, RIGHT INTO W TS TAXI RANK.	BALLITO, PROCEED ALONG M4 TO DURBAN, VARWICK AVENUE, RIGHT INTO ALICE STREET,
12.13		0049743 - DURBAN TO MELMOTH ED TAXI RANKS IN DURBAN TO APF	PROVED TAXI RANK IN MELMOTH DIRECT AND RET	URN.
			BORNE, INTO FIRST AVENUE / STAMFORDHILL ROA ID ALONG R66 TO MELMOTH, INTO AND VICTORIA S	
	RETURN			
	DURBAN, RIGHT	INTO ARGYLE ROAD, LEFT INTO U	ET, INTO AND ALONG R66, INTO AND ALONG N2, JC JMGENI ROAD, RIGHT INTO LEOPOLD STREET, RIGI NI ROAD TO CRABBE STREET TAXI RANK.	
12.14		0049740 - DURBAN TO GINGINDLO\		
			ROVED TAXI RANK IN GINGINDLOVU DIRECT AND R	
	ROAD JOIN M4 I	PROCEED TO N2 AT BALLITO, PRO	AXI RANK, INTO OSBORNE STREET, INTO FIRST AV CEED ALONG THE N2 TO R258, INTO AND ALONG R STREET TO GINGINDLOVU TAXI RANK AND RETURN	258, INTO AND ALONG ROAD R102 TO MAIN
	BALLITO, PROC	EED ALONG M4 TO DURBAN, RIGH	RANK INTO MAIN STREET, INTO AND ALONG R102, I T INTO ARGYLE ROAD, LEFT INTO UMGENI ROAD, F EFT INTO ALBERT STREET, INTO UMGENI ROAD TO	RIGHT INTO LEOPOLD STREET, RIGHT INTO

		transport		GAZETTE
235		Department:		
R		Transport		LGKZNG10-2023-JUN
	STATUTE SUIT	Province of KwaZulu-Natal		REGION: ALL
12.15		0049747 - DURBAN TO MTUBATUBA ED TAXI RANK IN DURBAN TO APPROVED TAXI RAI	NK IN MTUBATUBA DIRECT AND RETU	RN
	PROCEED TO N2	CRABBE STREET TAXI RANK, LEFT INTO OSBORNE 2 AT BALLITO, INTO AND ALONG N2 TO BHOBOZA AD, INTO AND ALONG JOHN ROSS ROAD, INTO ANI	ROAD (MTUBATUBA) INTO AND ALONG	G BHOBOZA ROAD, INTO AND ALONG
	RETURN TRIP.			
	INTO AND ALON INTO UMGENI R	ITUBATUBA TAXI RANK, INTO AND ALONG NYATHI G BHOBOZA ROAD, INTO AND ALONG N2, JOIN M4 OAD, RIGHT INTO LEOPOLD STREET, RIGHT INTO TO CRABBE STREET TAXI RANK	AT BALLITO, PROCEED ALONG M4 TO	DURBAN, RIGHT INTO ARGYLE ROAD, LEFT
12.16		049752 - DURBAN TO NONGOMA ED TAXI RANK IN DURBAN TO APPROVED TAXI RAI	NK IN NONGOMA .	
	FORWARD TRIP			
	M4 PROCEED TO	CRABBE STREET TAXI RANK LEFT INTO OSBORNE O N2 AT BALLITO, INTO AND ALONG N2 TO R66, IN VASSING ULUNDI TO NONGOMA TAXI RANK AND RI	TO AND ALONG R66 BY PASSING ESH	
	RETURN TRIP.			
	AND ALONG N2,	NONGOMA TAXI RANK, TURN INTO R66 BY PASSIN JOIN M4 AT BALLITO, PROCEED ALONG M4 TO DU INTO WARWICK AVENUE, RIGHT INTO ALICE STRE	IRBAN, RIGHT INTO ARGYLE ROAD, LE	EFT INTO UMGENI ROAD, RIGHT INTO LEOPOLD
12.17	21004R2207BP10	0049733 - DURBAN TO DUNDEE		
	N3 AND PROCEE	STREET TAXI RANK, INTO OSBORNE STREET, INTO ED ALONG N3 TO R103 AT COLENSO, ALONG R103 ICTORIA STREET TAXI RANK IN DUNDEE AND RET	, JOIN N11 PROCEED TO R692 TO DU	
		A STREET TAXI RANK INTO AND ALONG R68, INTO A AND ALONG N3 TO DURBAN, OLD DUTCH ROAD, A		
12.18		0049745 - DURBAN TO BABANANGO ED TAXI RANK IN DURBAN TO APPROVED TAXI RAI	NK IN BABANANGO DIRECT AND RETU	JRN.
		IGHT FLATS TAXI RANK INTO UMGENI ROAD TURN INTO AND ALONG R66, LEFT INTO AND ALONG R6		
	RETURN TRIP			
	INTO ARGYLE R	IGO TAXI RANK INTO AND ALONG R68, INTO AND A OAD, LEFT INTO UMGENI ROAD, RIGHT INTO LEOF TREET, TO CARTWRIGHT FLATS TAXI RANK.		
12.19		0049756 - DURBAN TO VRYHEID ED TAXI RANK IN DURBAN TO APPROVED TAXI RAI	NK IN VRYHEID DIRECT AND RETURN	
	BALLITO INTO A	CRABBE STREET TAXI RANK LEFT INTO OSBORNE ND ALONG N2, TO R66 VIA GINGINDLOVU INTO AN ET AND TURN AT BOCRET STREET TO VRYHEID T.	D ALONG R34 VIA MELMOTH AND COI	
	RETURN TRIP.			
	ALONG R66 VIA UMGENI ROAD,	/RYHEID TAXI RANK INTO BOCRET STREET, INTO : GINGINDLOVU, INTO AND ALONG N2, JOIN M4 AT I RIGHT INTO LEOPOLD STREET, RIGHT INTO WARV BE STREET TAXI RANK.	BALLITO, PROCEED ALONG M4 TO DU	RBAN, RIGHT INTO ARGYLE ROAD, LEFT INTO
		URNEY RIP IS THE FORWARD TRIP IN REVERSE SAVE AND HE ROUTE SHALL BE AS CLOSE AS POSSIBLE TO "		
12.20	21004R2207TM1	0049736 - DURBAN TO HLUHLUWE		
	N2 AT BALLITO,	STREET TAXI RANK, INTO OSBORNE STREET, INTO INTO AND ALONG N2 TO R22 AT HLUHLUWE INTO		
	RIGHT INTO ARC	E TAXI RANK, INTO MAIN ROAD, INTO AND ALONG GYLE ROAD, LEFT INTO UMGENI ROAD, RIGHT INT ERT STREET, INTO UMGENI ROAD TO CRABBE STF	O LEOPOLD STREET, RIGHT INTO WA	
12.21	21004R2207W31	0049734 - DURBAN TO RICHARDS BAY		
	N2 AT BALLITO,	STREET TAXI RANK, INTO OSBORNE STREET, INT( INTO AND ALONG N2 TO R34, INTO AND ALONG R3 RDSBAY TAXI RANK AND RETURN.		
	ALONG N2, JOIN	SBAY TAXI RANK, INTO KRUGER RAND ROAD, INT I M4 AT BALLITO, PROCEED ALONG M4 TO DURBA INTO WARWICK AVENUE, RIGHT INTO ALICE STRE	N, RIGHT INTO ARGYLE ROAD, LEFT II	NTO UMGENI ROAD, RIGHT INTO LEOPOLD

		transport	GAZETTE
2		Department:	
		Transport Province of KwaZulu-Natal	REGION: ALL
	SURF.		REGION ALL
12.22		0049741 - DURBAN TO EMPANGENI ED TAXI RANK IN DURBAN TO APPROVED TA	XI RANKS IN EMPANGENI DIRECT AND RETURN.
	N2 AT BALLITO,	STREET TAXI RANK, INTO OSBORNE STREET INTO AND ALONG N2 TO R66, INTO AND ALO OSS HIGHWAY TO EMPANGENI "A" TAXI RAN	, INTO FIRST AVENUE / STAMFORDHILL ROAD INTO ARGYLE ROAD JOIN M4 PROCEED TO NG R66 BY PASSING GINGINDLOVU, INTO ALONG R102 TO EMPANGENI, LEFT INTO AND { AND RETURN.
	RETURN		
	AND ALONG N2	, JOIN M4 AT BALLITO, PROCEED ALONG M4 1	OSS HIGHWAY, RIGHT INTO R102, INTO AND ALONG R66 BY PASSING GINGINDLOVU, INTO TO DURBAN, RIGHT INTO ARGYLE ROAD, LEFT INTO UMGENI ROAD, RIGHT INTO LEOPOLD STREET, LEFT INTO ALBERT STREET, INTO UMGENI ROAD TO CRABBE STREET TAXI
	N2 AT BALLITO,		, INTO FIRST AVENUE / STAMFORDHILL ROAD INTO ARGYLE ROAD JOIN M4 PROCEED TO NG R66 BY PASSING GINGINDLOVU INTO AND ALONG R102, INTO AND ALONG TANNER D RETURN.
	RETURN		
	N2, JOIN M4 AT INTO WARWICK	BALLITO, PROCEED ALONG M4 TO DURBAN, AVENUE, RIGHT INTO ALICE STREET, LEFT I	ROAD, INTO AND ALONG R102, INTO AND ALONG R66 BY PASSING GINGINDLOVU, INTO RIGHT INTO ARGYLE ROAD, INTO UMGENI ROAD, RIGHT INTO LEOPOLD STREET, RIGHT NTO ALBERT STREET, INTO UMGENI ROAD TO CRABBE STREET TAXI RANK.
12.23		0049760 - DURBAN TO WELKOM.	
	HARRISMITH, IN		.ONG UMGENI ROAD, RIGHT INTO AND ALONG LEOPOLD STREET INTO AND ALONG N3 TO AL, INTO AND ALONG R70 VIA VENTERSBERG, INTO AND ALONG R73 VIA VIRGINIA INTO D TO TAXI RANK IN WELKOM AND RETURN.
	RETURN TRIP.		
	AND ALONG R7		IHUSI ROAD, INTO AND ALONG POWER ROAD, INTO AND ALONG R73 VIA VIRGINIA, INTO IA SENEKAL AND BETHLEHEM, INTO HARRISMITH, INTO AND ALONG N3 TO DURBAN, INTO ET, INTO CARTWRIGHT FLATS TAXI RANK.
	ALTERNATIVEL	Y: VIA PINETOWN ON RETURN TRIPS TO DUR	BAN (DROP PASSENGERS ONLY).
			N INTO AND ALONG OLD MAIN ROAD RIGHT INTO CROMPTON STREET TO M13, JOIN N3 AT LD DUTCH ROAD, ALICE STREET TO CARTWRIGHT FLATS TAXI RANK.
	NB: RETURN JO THE RETURN TH	RIP IS THE FORWARD TRIP IN REVERSE SAVE	E AND EXCEPT WHERE ONE WAY STREETS IN CITY AREAS DO NOT ALLOW THIS WHER HAT OF THE FORWARD TRIP AND AS PRESCRIBED BY THE RELEVANT LOCAL AUTHORITY.
12.24		0049759 - DURBAN TO QWA QWA ED TAXI RANK IN DURBAN TO APPROVED TAX	XI RANK IN QWAQWA DIRECT AND RETURN
	HARRISMITH FF AND RETURN.	ROM HARRISMITH ALONG R712, INTO AND AL	ONG UMGENI ROAD, INTO AND ALONG LEOPOLD STREET, INTO AND ALONG N3 TO ONG R57 TO PHUTHADITJABA INTO AND ALONG MAMPOI STREET TO QWAQWA TAXI RANK
		YINTO AND ALONG N3 TO R74, INTO AND A T TO QWAQWA TAXI RANK AND RETURN.	LONG R74, TO R712, INTO AND ALONG R712, INTO AND ALONG R57 TO PHUTHADITJABA,
	RETURN TRIP.		
			20I STREET, INTO AND ALONG R57, INTO AND ALONG R712 TO HARRISMITH, INTO AND EET, LEFT INTO ALBERT STREET, INTO CARTWRIGHT FLATS TAXI RANK.
	ALTERNATIVEL	Y: VIA PINETOWN ON RETURN TRIPS TO DUR	BAN (DROP PASSENGERS ONLY).
	M13, JOIN N3 AT CARTWRIGHT F		TO PINETOWN INTO AND ALONG OLD MAIN ROAD RIGHT INTO CROMPTON STREET TO DURBAN INTO OLD DUTCH ROAD, ALICE STREET LEFT INTO ALBERT STREET TO
12.25	FROM CRABBE PROCEED TO N		, INTO FIRST AVENUE / STAMFORDHILL ROAD INTO ARGYLE ROAD AND JOIN M4 NTO AND ALONG R66 BY PASSING ESHOWE, INTO AND ALONG R34, RIGHT INTO AND O ULUNDI TAXI RANK AND RETURN.
	ESHOWE, INTO	AND ALONG N2, JOIN M4 AT BALLITO, PROCE STREET, RIGHT INTO WARWICK AVENUE, RIG	INTO AND ALONG R66, INTO AND ALONG R34, INTO AND ALONG R66 BY PASSING EED ALONG M4 TO DURBAN, RIGHT INTO ARGYLE ROAD, LEFT INTO UMGENI ROAD, RIGHT GHT INTO ALICE STREET, LEFT INTO ALBERT STREET, INTO UMGENI ROAD TO CRABBE
12.26	2206LS22071P1	0053699 - DURBAN TO GINGINDLOVU	
			XI RANK IN GINGINDLOVU DIRECT AND RETURN.
	PROCEED TO N		STREET, INTO FIRST AVENUE/STAMFORDHILL ROAD INTO ARGYLE ROAD JOIN M4 R258, INTO AND ALONG R258, INTO AND ALONG ROAD R102 TO MAIN STREET, JLOVU TAXI RANK AND RETURN.
	RETURN TRIP.		
	DURBAN, RIGHT		, INTO AND ALONG R258, INTO N2, JOIN M4 AT BALLITO; PROCEED ALONG M4 TO DAD, RIGHT INTO LEOPOLD STREET, RIGHT INTO WARWICK AVENUE, RIGHT INTO ALICE O CRABBE STREET TAXI RANK.

		<b>transport</b> Department: Transport Province of KwaZulu-Natal		GAZETTE LGKZNG10-2023-JUN REGION: ALL
12.27		0049748 - DURBAN TO ESHOWE ED TAXI RANK IN DURBAN TO APPROVED TAXI RAM	IK IN ESHOWE DIRECT AND RETURN.	
	PROCEED TO N	STREET TAXI RANK, LEFT INTO OSBORNE STREET 2 AT BALLITO, CONTINUE ALONG N2 TO R66, INTO D TO ESHOWE TAXI RANK AND RETURN.		
	RETURN			
	BALLITO, PROCI	TAXI RANK INTO OSBORNE ROAD, INTO AND ALOI EED ALONG M4 TO DURBAN, RIGHT INTO ARGYLE JUE, RIGHT INTO ALICE STREET, LEFT INTO ALBER	ROAD, LEFT INTO UMGENI ROAD, RIG	HT INTO LEOPOLD STREET, RIGHT INTO
12.28	KZPRERC27280	38 - DURBAN TO STANDERTON.		
	STREET), INTO I INTO LYELL STR MBEKI DRIVE, IN	E ROAD TAXI RANK, LEFT TO FIRST AVENUE, BECC N3, PASS MOOI RIVER OFF RAMP AND TURN RIGH- REET, LYELL STREET BECOMES N11, PASS NEWCA VTO R23 PASS PERDEKOP, R23 BECOMES R546, RI ET INTO BURGER STREET TAXI RANK.	TO R103, PASS COLENSO, PASS RO STLE, LEFT TO ADELADE TAMBO STR	OSBOM OFF RAMP AND TURN RIGHT TO N11, REET, PASS VOLKSRUST, RIGHT TO GOVAN
	RETURN ROUTE	£.		
	TAMBO STREET MENTIONED BE	RTON TAXI RANK IN BURGER STREET, INTO MONAI , LEFT TO N11 OFF RAMP AND TURN LEFT TO R10: FORE ON N3, LEFT TO OLD DUTCH ROAD, INTO JO D, LEFT TO CRABBE STREET TAXI RANK.	3, PASS ROOSBOM AND COLENSO OF	F RAMP AND LEFT TO N3, PASS ALL PLACES
12.29	KZPRERC27282	83 - DURBAN TO WITBANK.		
	STREET), INTO I INTO LYELL STR	E ROAD TAXI RANK, LEFT TO FIRST AVENUE, BECC N3, PASS MOOI RIVER OFF RAMP AND TURN RIGH- REET, LYELL STREET BECOMING N11, PASS LADYS ASS ERMELO, PASS HENDRINA, LEFT TO R38, RIGH	TO R103, PASS COLENSO, PASS RO MITH, PASS NEWCASTLE, PASS CHAP	OSBOM OFF RAMP AND TURN RIGHT TO N11, RLESTOWN, PASS VOLKSRUST, PASS
	RETURN ROUTE	1.		
	AND LEFT TO R	AXI RANK IN WITBANK, LEFT TO BEAUTY STREET, 103, PASS ROOSBOM AND COLENSO OFF RAMP AI TO INGCUCE (ALBERT STREET), INTO UMNGENI R(	D LEFT TO N3, LEFT TO OLD DUTCH	ROAD, INTO JOHANNES NKOSI (ALICE
12.30	KZPRERC27285	77 - DURBAN TO VEREENIGING		
	STREET), INTO I	E ROAD TAXI RANK, LEFT TO FIRST AVENUE, BECC N3, PASS PIETERMARITZBURG, PASS MOOI RIVER, ZOG STREET, LEFT TO UNION STREET, TO VEREE	PASS HARRISMITH, PASS WARDEN,	LEFT TO R54, LEFT TO R42, RIGHT TO
	RETURN ROUTE	1		
		GING TAXI RANK (RS022), RIGHT TO GENERAL HEF EFT TO OLD DUTCH ROAD, INTO JOHANNES NKOS T TAXI RANK.		

	transport           Department:           Transport           Province of KwaZulu-Natal		GAZETTE LGKZNG10-2023-JUN REGION: ALL
1)	Application Number: APP0157108	2)	Gazette Number: LGKZNG10-2023-JUN
3)	Applicant: T DLODLO ID NO. 9003305910080 Association: OSIZWENI TAXI ASSOCIATION	4)	Applicant Address: P.O BOX 366 DANNHAUSER 3080
5)	Existing Licence Holder: LN MHLAMBI ID NO. 6601011361085	6)	Existing Licence Holder Address: P.O BOX 50266 OSIZWENI 2952
7)	Type of application: NORMAL TRANSFER	8)	Operating Licence Number: LGKZN0103000588
9)	Vehicle Type: MINIBUS	10)	1 X 15 (SEATED) + 0 (STANDING)
11)	Region: AMAJUBA		
12.1	2202BS2100F500050319 - OSIZWENI TO NEWCASTLE FROM SECTION C OSIZWENI (BOB?S SHOPPING COMPLEX). ROUTES (A) TURN LEFT TO KHUZANI SHOPPING COMPLEX ON THE INTERSEC PROCEED TILL INTERSECTION AND TURN RIGHT TO FIVE STAR SHO INTERSECTION AND TURN RIGHT TO EMPOMPINI CENTRE THEN TUI (B) TURN RIGHT TO LONG HOMES AREA, PROCEED AND TURN LEFT TO POLICE STATION ROAD AND ON THE INTERSECTION TURN LEFT TO POLICE STATION ROAD AND TURN LEFT TO EMPOMPINI, TURN LEFT (C) PROCEED TO OSIZWENI HIGH SCHOOL TURN LEFT AND TURN RI EGAGASINI GENERAL DEALER, PHUMLA MOASHI GENERAL DEALER AREA AND TURN LEFT TO (R34) NEWCASTLE ROAD. TO NEWCASTLE. A) PROCEED FROM MATHUKUSA INTERSECTION WITH (R34) NEWCA	PPING CENTRE RN LEFT TO (R3 TO TOP RANK, TO WARD SIX, T TO (R34) NEW GHT TO TOP R , MAKHASANA ( STLE ROAD TIL	E, TURN LEFT TO XOLANI HIGH SCHOOL ROAD, PROCEED TILL 34) NEWCASTLE ROAD. PROCEED UNTIL VALLEY CAFÉ INTERSECTION AND TURN RIGHT ZAMAZAMA, PROCEED TILL MAKHASANA INTERSECTION AND (CASTLE ROAD. ANK, PROCEED TILL VALLEY CAFÉ INTERSECTION, PROCEED TILL GENERAL DEALER, PROCEED AND TURN LEFT TO EMPOMPINI LL N11 (NATIONAL ROAD) TURN TO LEFT TO N11 THEN TURN RIGHT
	TO LAUYSMITH ROAD, ALLEN STREET AND TURN LEFT TO KIRKLANI AND RETURN. B) PROCEED FROM MATHUKUSA INTERSECTION WITH (R34) NEWCA PROCEED TILL THE LEFT OFF-RAMP TO ALBERT WESSEL DRIVE ANI ROAD, ALLEN STREET AND TURN LEFT TO EITHER MURCHISON OR TERMINUS AND RETURN ALONG THE REVERSE ROUTE TO OSIZWEN CONDITIONS: NO PICKING UP OR DROPPING OFF ON THE R34 AND N	STLE ROAD TIL D PROCEED TC KIRKLAND STR N.	LL INTERSECTION TURN RIGHT TO N11 (NATIONAL ROAD) AND ) THE THIRD INTERSECTION AND TURN RIGHT TO LADYSMITH

		<b>transport</b> Department: Transport <b>Province of KwaZulu-Natal</b>		GAZETTE LGKZNG10-2023-JUN REGION: ALL
1)	Application Num	ber: APP0157125	2)	Gazette Number: LGKZNG10-2023-JUN
3)	Applicant: X MAI ID NO. 88070357 Association: ISIF		4)	Applicant Address: LUVIS AREA WARD 14 NQUTHU 3135
5)	Existing Licence ID NO. 61070655	Holder: EZN DLUDLU 88086	6)	Existing Licence Holder Address: 31 DICKS AVENUE SEAVIEW
	<b>T</b>			4001
7)		On: NORMAL TRANSFER	8)	Operating Licence Number: LGKZN1103000236
9) 11)	Vehicle Type: MI Region: NINGIZM		10)	1 X 15 (SEATED) + 0 (STANDING)
12.1	FROM ISIPINGO LANE, LEFT INTC SYDNEY ROAD, I FIELD STREET, F PROCEED TO M/ MARKET ROAD, I AVENUE, LEFT IN ALTERNATE: FR	0 OLD MAIN ROAD, RIGHT INTO PROSPECTION RO, NTO WARWICK AVENUE, RIGHT WEST STREET TO (IGHT INTO COMMERCIAL ROAD. LEFT INTO ALIWA RKET ROAD: RANK 49- OFFLOAD.1.1. RETURN RO PROCEED TO JOIN M4, LEFT N2, RIGHT INTO PROS ITO ISIPINGO TAXI RANK.1.2. OM ISIPINGO TAXI RANK, ALEXANDRA AVENUE PF	AD (R102). LEFT II D THEATRE LANE AL STREET, LEFT UTEDURBAN TO SPECTON ROAD ( ROCEED AS PER F	R AVENUE TURN LEFT INTO THOMAS LANE. RIGHT INTO CHURCH NTO N2, LEFT INTO M4, LEFT INTO MOORE ROAD, RIGHT INTO TAXI RANK (Z) OR PROCEED ALONG WEST STREET, LEFT INTO INTO ORDINANCE ROAD, STRAIGHT INTO LEOPOLD STREET, SIPINGO FROM RANK 40 ON MARKET ROAD PROCEED ON R102), LEFT INTO OLD MAIN ROAD, RIGHT INTO ALEXANDRA ROUTE ONE TO TAXI RANK ON PROSPECTON ROAD OUTSIDE LEFT INTO THE EAST AVENUE ROAD, RIGHT INTO REFINERY
	DRIVE, TURN AR PROSPECTON R RANK1.3.	OUND AT SAPREF REFINERY GATES, AND PROCE OAD, RIGHT INTO N2- AND PROCEED TO RANK 49	ED ON REFINERY AS PER ROUTE 1	, LEFT INTO THE EAST AVENUE ROAD. RIGHT INTO REFINERY DRIVE, RIGHT INTO THE EAST AVENUE, RIGHT INTO AND RETURN ALONG THE SAME ROUTE TO ISIPINGO TAXI INTO WEST STREET, LEFT INTO FIELD STREET, LEFT INTO

Ŷ	<b>transport</b> Department:         Transport         Province of KwaZulu-Natal		GAZETTE LGKZNG10-2023-JUN REGION: ALL		
)	Application Number: APP0157129	2)	Gazette Number: LGKZNG10-2023-JUN		
3)	Applicant: NG SHELEMBE ID NO. 8309245705089 Association: MASIHAMBISANE BARA BUFFALO FLATS T.A	4)	Applicant Address: P.O BOX 1461 NEWCASTLE 2940		
5)	Existing Licence Holder: ZJ SHELEMBE ID NO. 5312085227084	6)	Existing Licence Holder Address: P O BOX 1461 NEWCASTLE		
			2940		
)	Type of application: NORMAL TRANSFER	8)	Operating Licence Number: LGKZN0103000497		
)	Vehicle Type: MINIBUS	10)	1 X 15 (SEATED) + 0 (STANDING)		
1)	Region: AMAJUBA           2.1         J2202BQ1203D510189204 - NEWCASTLE TO SPRINGS.				
2.2	FROM NEWCASTLE TAXI RANK LEFT VOORTREKKER STREET TURN LE STANDERTON, PROCEED TO BULFOUR TURN LEFT NIGEL TO SPRINGS 2100F57201BZ10189205 - NEWCASTLE TO BLOEMFONTEIN.				
	FROM NEWCASTLE TAXI RANK IN TERMINUS STREET LEFT VOORTREK	KER TURN L	EFT KIRKLAND STRET INTO ALLEN STREET LEFT INTO R34 TUR!		
	LEFT INTO R103 TURN RIGHT INTO R714 TURN LEFT INTO R26 CORNEF TURN TO BLOEMFONTEIN TAXI RANK AND RETURN.	OF OXFORI			
2.3		US STREET	& GOLD STREET TO BETHLEHEM PROCEED TO WELKOM AND ENTER VOORTREKKER STREET, TURN LEFT AT KIRKLAND		
	TURN TO BLOEMFONTEIN TAXI RANK AND RETURN. 2202BQ2202DH10189188 - NEWCASTLE TO LADYSMITH. FROM NEWCASTLE APPROVED TAXI RANK PROCEED ACROSS TERMIN STREET, TURN RIGHT ENTER ALLEN STREET TURN RIGHT TO N11 JOIN	US STREET I CRAWCHAN US STREET, N LEFT TO H D ROAD, RO	& GOLD STREET TO BETHLEHEM PROCEED TO WELKOM AND ENTER VOORTREKKER STREET, TURN LEFT AT KIRKLAND V STREET, TURN LEFT ENTER LADYSMITH APPROVED TAXI RAN ENTER VOORTREKKER STREET, TURN LEFT TO KIRKLAND ELPMEKKAR ROAD, TURN RIGHT TO PETERS ROAD THROUGH AD TURN RIGHT TO NAS, TURN LEFT TO EAST STREET ENTER		
12.4	TURN TO BLOEMFONTEIN TAXI RANK AND RETURN.           2202BQ2202DH10189188 - NEWCASTLE TO LADYSMITH.           FROM NEWCASTLE APPROVED TAXI RANK PROCEED ACROSS TERMIN STREET, TURN RIGHT ENTER ALLEN STREET TURN RIGHT TO N11 JOIN RETURN WITH THE SAME ROUTE TO NEWCASTLE.           2202BQ2100H310189189 - NEWCASTLE TO PIETERMARITZBURG           FROM NEWCASTLE APPROVED TAXI RANK PROCEED ACROSS TERMIN STREET, TURN RIGHT ENTER ALLEN STREET, TURN LEFT TO N11, TUR INDUSTRIAL, TURN RIGHT TO PETERS ROAD TURN RIGHT TO COLENSI	US STREET I CRAWCHAN US STREET, N LEFT TO H D ROAD, RO	& GOLD STREET TO BETHLEHEM PROCEED TO WELKOM AND ENTER VOORTREKKER STREET, TURN LEFT AT KIRKLAND V STREET, TURN LEFT ENTER LADYSMITH APPROVED TAXI RAN ENTER VOORTREKKER STREET, TURN LEFT TO KIRKLAND ELPMEKKAR ROAD, TURN RIGHT TO PETERS ROAD THROUGH AD TURN RIGHT TO NAS, TURN LEFT TO EAST STREET ENTER		
2.4	TURN TO BLOEMFONTEIN TAXI RANK AND RETURN.           2202BQ2202DH10189188 - NEWCASTLE TO LADYSMITH.           FROM NEWCASTLE APPROVED TAXI RANK PROCEED ACROSS TERMIN STREET, TURN RIGHT ENTER ALLEN STREET TURN RIGHT TO N11 JOIN RETURN WITH THE SAME ROUTE TO NEWCASTLE.           2202BQ2100H310189189 - NEWCASTLE TO PIETERMARITZBURG           FROM NEWCASTLE APPROVED TAXI RANK PROCEED ACROSS TERMIN STREET, TURN RIGHT ENTER ALLEN STREET, TURN LEFT TO N11, TUR INDUSTRIAL, TURN RIGHT TO PETERS ROAD TURN RIGHT TO COLENSI PIETERMARITZBURG APPROVED TAXI RANK. RETURN WITH THE SAME	US STREET I CRAWCHAN US STREET, N LEFT TO H D ROAD, ROJ ROUTE TO I JS STREET I TO N11 PAS	& GOLD STREET TO BETHLEHEM PROCEED TO WELKOM AND ENTER VOORTREKKER STREET, TURN LEFT AT KIRKLAND V STREET, TURN LEFT ENTER LADYSMITH APPROVED TAXI RAN ENTER VOORTREKKER STREET, TURN LEFT TO KIRKLAND ELPMEKKAR ROAD, TURN RIGHT TO PETERS ROAD THROUGH ND TURN RIGHT TO N3, TURN LEFT TO EAST STREET ENTER NEWCASTLE. NTO VOORTREKKER STREET, TURN LEFT TO KIRKLAND STREET IS LADYSMITH INTO N3 DROP OFF HARRISMITH AND STRAIGHT,		
12.3	TURN TO BLOEMFONTEIN TAXI RANK AND RETURN.           2202BQ2202DH10189188 - NEWCASTLE TO LADYSMITH.           FROM NEWCASTLE APPROVED TAXI RANK PROCEED ACROSS TERMIN STREET, TURN RIGHT ENTER ALLEN STREET TURN RIGHT TO N11 JOIN RETURN WITH THE SAME ROUTE TO NEWCASTLE.           2202BQ2100H310189189 - NEWCASTLE TO PIETERMARITZBURG           FROM NEWCASTLE APPROVED TAXI RANK PROCEED ACROSS TERMIN STREET, TURN RIGHT ENTER ALLEN STREET, TURN LEFT TO N11, TUR INDUSTRIAL, TURN RIGHT TO PETERS ROAD TURN RIGHT TO COLENSI PIETERMARITZBURG APPROVED TAXI RANK, RETURN WITH THE SAME           2202BQ71000U10189198 - NEWCASTLE TO QWAQWA.           FROM NEWCSTLE APPROVED TAXI RANK, PROCEED ACROSS TERMIN TURN RIGHT ENTER ALLEN STREET PROCEED STRAIGHT, TURN RIGHT TURN RIGHT ENTER ALLEN STREET PROCEED STRAIGHT, TURN RIGHT TURN RIGHT TO N11 PASS LADYSMITH INTO N3 DROP OFF HARRISMIT	US STREET I CRAWCHAN US STREET, N LEFT TO H D ROAD, ROJ ROUTE TO I JS STREET I TO N11 PAS	& GOLD STREET TO BETHLEHEM PROCEED TO WELKOM AND ENTER VOORTREKKER STREET, TURN LEFT AT KIRKLAND V STREET, TURN LEFT ENTER LADYSMITH APPROVED TAXI RAN ENTER VOORTREKKER STREET, TURN LEFT TO KIRKLAND ELPMEKKAR ROAD, TURN RIGHT TO PETERS ROAD THROUGH ND TURN RIGHT TO N3, TURN LEFT TO EAST STREET ENTER NEWCASTLE. NTO VOORTREKKER STREET, TURN LEFT TO KIRKLAND STREET IS LADYSMITH INTO N3 DROP OFF HARRISMITH AND STRAIGHT,		

K				0 4 7 F T F
2		transport		GAZETTE
9		Department: Transport		LGKZNG10-2023-JUN
~	Allowed Ball	Province of KwaZulu-Natal		REGION: ALL
1)	Application Nur	nber: APP0157132	2)	Gazette Number: LGKZNG10-2023-JUN
3)	Applicant: TP V ID NO. 69080900 Association: ST		4)	Applicant Address: 19105 LUGANDA ROAD MARIANHILL 3610
5)	Existing Licenc ID NO. 3701012	e Holder: P VILAKAZI 704086	6)	Existing Licence Holder Address: 19104 LUGANDA ROAD MARIANHILL 3610
7)	Type of application	tion: NORMAL TRANSFER	8)	Operating Licence Number: LGKZN1503002871
9)	Vehicle Type: N		10)	1 X 15 (SEATED) + 0 (STANDING)
11)	Region: DURBA	N WEST		
12.1	2206R62206RK0	0051171 - ST WENDOLINS TO PINETOWN		
	HOSPITAL ROAI LEFT INTO M1 (I RIGHT INTO ALE	D, LEFT INTO MARIANHILL HOSPITAL TAXI RANK AND BACK RICHMOND ROAD) TURN LEFT INTO WESTMEAD ROAD, TUF	INTO HO	D ROAD) TURN LEFT INTO ABBOT FRANCIS ROAD, TURN RIGHT INTO OSPITAL ROAD, TURN LEFT INTO ABBOT FRANCIS ROAD, TURN IT INTO CIRCUIT ROAD, TURN RIGHT INTO CLARK ROAD, TURN IG OLD MAIN ROAD, TURN RIGHT INTO ANDERSON ROAD STRAIGHT
	ROAD), TURN LI HOSPITAL ROAI INTO CIRCUIT R	EFT INTO ABBOT FRANCIS ROAD, TURN RIGHT INTO HOSPI' ), TURN LEFT INTO ABBOT FRANCIS ROAD, TURN LEFT INT OAD, TURN RIGHT INTO CLARK ROAD, TURN RIGHT INTO A NR RIGHT INTO ANDERSON ROAD STRAIGHT INTO ANDERS	TAL ROA O M1 (RI LEXAND	TURN RIGHT INTO INTAKE ROAD, TURN LEFT INTO M1 (RICHMOND AD, LEFT INTO MARIANHILL HOSPITAL TAXI RANK AND BACK INTO ICHMOND ROAD) TURN LEFT INTO WESTMEAD ROAD, TURN RIGHT JER ROAD, TURN LEFT INTO M1 (RICHMOND ROAD) BECOMING OLD XI RANK AND BACK TO KLAARWATER TAXI RANK AND ST
	INTO M1 (RICHN RANK AND BAC WESTMEAD RO (RICHMOND RO	IOND ROAD), TURN LEFT INTO ABBOT FRANCIS ROAD, TÙR K INTO HOSPITAL ROAD, TURN LEFT INTO ABBOT FRANCIS AD, TURN RIGHT INTO CIRCUIT ROAD, TURN RIGHT INTO CI	n Right Road, T Lark RC Son Ro	ROAD TO LUGANDA, TURN LEFT INTO INTAKE ROAD, TURN LEFT T INTO HOSPITAL ROAD, LEFT INTO MARIANHILL HOSPITAL TAXI TURN LEFT INTO M1 (RICHMOND ROAD) TURN LEFT INTO OAD, TURN RIGHT INTO ALEXANDER ROAD, TURN LEFT INTO M1 OAD STRAIGHT INTO ANDERSON TAXI RANK AND BACK INTO
	TURN LEFT INTO HOSPITAL TAXI INTO WESTMEA	D M1 (RICHMOND ROAD) TURN LEFT INTO ABBOT FRANCIS RANK AND BACK INTO HOSPITAL ROAD, TURN LEFT INTO A	ROAD, T ABBOT FI	JRN RIGHT TO THORNTREE AVENUE JOINING SAVANNA DRIVE, TURN RIGHT INTO HOSPITAL ROAD, LEFT INTO MARIANHILL "RANCIS ROAD, TURN LEFT INTO M1 (RICHMOND ROAD) TURN LEFT RK ROAD, TURN RIGHT INTO ALEXANDER ROAD, TURN LEFT INTO
12.2	2206R621004R0	0048151 - ST WENDOLINS - DURBAN VIA JACOBS		
	TURN RIGHT IN QUALITY STREE	TO M1 (HIGGINSON HIGHWAY), TURN LEFT INTO SOUTH CO	AST RO	JRN RIGHT INTO THORNTREE AVENUE JOINING SAVANNA DRIVE, JAD (R102) TURN LEFT INTO BARRIER LANE, TURN LEFT INTO SMITH STREET, TURN RIGHT INTO WARWICK AVENUE TAXI RANK
12.3	2206R62209WC0	00048152 - ST WENDOLINS TO ISIPINGO		
	TURN RIGHT IN		AST RO	JRN RIGHT INTO THORNTREE AVENUE JOINING SAVANNA DRIVE, )AD (R102) TURN LEFT INTO PRINCE MCWAYIZENI DRIVE, LEFT INTO ) WELBEDATCH WEST AND ST WENDOLINS TAXI RANK.
12.4	2206R621004R0	0048150 - ST WENDOLINS TO DURBAN		
				IOND ROAD) TURN RIGHT INTO N3 TURN LEFT INTO OLD DUCHT GLISH MARKET, RIGHT INTO WARWICK AVENUE RANK NO.107 AND
	TURN LEFT INT STREET, TURN	D OLD DUTCH ROAD, JOINING ALICE STREET TURN RIGHT I	INTO SOI SERVICE	ER, TURN LEFT INTO M1 (RICHMOND ROAD) TURN RIGHT INTO N3 DLDIERS WAY, RIGHT INTO PINE STREET, TURN RIGHT INTO RUSSEL Æ ROAD TO ENGLISH MARKET, RIGHT INTO WARWICK AVENUE
	RIGHT INTO N3,		), RIGHT	TO LUGANDA, TURN LEFT INTO INTAKE ROAD, TURN LEFT M1 TURN I SERVICE ROAD BEHIND ENGLISH MARKET, TURN LEFT INTO IT WENDOLINS TAXI RANK.
	SAVANNA DRIV	E, TURN RIGHT INTO M1, TURN LEFT INTO HANS DETTMAN TO STAPLETON ROAD, TURN RIGHT M13, TURN LEFT INTO I BEHIND ENGLISH MARKET, RIGHT INTO WARWICK AVENUE	HIGHWA N3, TURN	D TO LUGANDA TURN RIGHT INTO THORNTREE AVENUE JOINING AY (M34) INTO LIMPUS ROAD, LEFT INTO (M5) UNDERWOOD ROAD, N LEFT INTO OLD DUTCH ROAD, RIGHT MARKET ROAD, RIGHT YANK NO.107 AND BACK TO WELBEDATCH WEST AND ST

2	Department: Transport		GAZETTE LGKZNG10-2023-JUN		
	Province of KwaZulu-Natal		REGION: ALL		
1)	Application Number: APP0157133	2)	Gazette Number: LGKZNG10-2023-JUN		
3)	Applicant: GE SOKHELA ID NO. 6308280840084 Association: GREYS & CHASEVALLEY TAXIS ASSOCIATION	4)	Applicant Address: 5 FERNBANK ROAD PRESTBURY PIETERMARITZBURG 3201		
5)	Existing Licence Holder: NOT APPLICABLE ID NO. NOT APPLICABLE	6)	Existing Licence Holder Address: NOT APPLICABLE		
7)	Type of application: NEW OPERATING LICENCE	8)	Operating Licence Number: LGKZN0403002251		
9)	Vehicle Type: MIDIBUS	10)	1 X 22 (SEATED) + 0 (STANDING)		
11)	Region: UMGUNGUNDLOVU				
12.1	2100GG2100GG00047282 - OAK PARK TO FREEDOM SQUARE				
	LONGMARKET (KPC0007). FORWARD ROUTE: IRELAND, L.KENNETH, R.MATHEW BARON, R.IRE MCCARTHY, L.TOWN BUSH, BEOOMES CHATTERTON, L.VICTORIA, R RETURN ROUTE: LONGMARKET, L.BOSHOF, BECOMES CHATTERTO RETURN MCCARTHY, R.TOWN BUSH.	RETIEF, R.PIE	TERMARITZ, L.BOSHOF, R.CHURCH, L.OLD MARKET.		
2.2	2100GG2100GG00047283 - CHASE VALLEY TO FREEDOM SQUARE				
	CHASE VALLEY TERMINUS - OLD TOM MORRIS (KPR0046) TO FREED	OM SQUARE T	AXI TERMINUS NO.1-OFF LONGMARKET STREET.		
	FOWARD ROUTE:				
	OLD TOM MORRIS, LEFT CHASE VALLEY, RIGHT MCCARTHY (CASCADES SHOPPING CENTRE), LEFT TOWN BUSH, BECOMES CHATTERTON, LEFT VICTORIA, RIGHT RETIEF, RIGHT PIETERMARITZ, LEFT BOSHOFF, RIGHT CHURCH, LEFT OLD MARKET.				
	RETURN ROUTE: LONGMARKET, LEFT BOSHOFF, BECOMES CHATTE VALLEY, RIGHT OLD TOM MORRIS.	ERTON, RIGHT	ARMITAGE, LEFT SANCTUARY, LEFT CONNOR, RIGHT CHASE		
12.3		ERTON, RIGHT	ARMITAGE, LEFT SANCTUARY, LEFT CONNOR, RIGHT CHASE		
12.3	VALLEY, RIGHT OLD TOM MORRIS.				
12.3	VALLEY, RIGHT OLD TOM MORRIS. 2100GG2100GG00047284 - MONTROSE TO FREEDOM SQUARE MONTROSE FROM (ORIGIN): MONTROSE TERMINUS - DUNCAN MCK	ENZIE/COUNTR	Y CLUB (KPR0186). TO (DESTINATION): FREEDOM SQUARE TAXI NCES STANILAND OR BRAITHWAITE - FANCES STANILAND,		
-	VALLEY, RIGHT OLD TOM MORRIS. 2100GG2100GG00047284 - MONTROSE TO FREEDOM SQUARE MONTROSE FROM (ORIGIN): MONTROSE TERMINUS - DUNCAN MCK TERMINUS NO.1 - OFF LONGMARKET (KPC0007). FOWARD ROUTE: DUNCAN MCKENZIE, L.FRANCES STANILAND - PRO NEEDEN, TOWN BUSH, BECOMES CHATTERTON, VICTORIA, RETIEF, RETURN ROUTE: LONGMARKET, L.BOSHOFF, BECOMES CHATTERTON MCKENZIE.	ENZIE/COUNTR DCEED VIA FRA PIETERMARITZ	Y CLUB (KPR0186). TO (DESTINATION): FREEDOM SQUARE TAXI NCES STANILAND OR BRAITHWAITE - FANCES STANILAND, Z, BOSHOFF, CHURCH, OLD MARKET.		
-	VALLEY, RIGHT OLD TOM MORRIS. 2100GG2100GG00047284 - MONTROSE TO FREEDOM SQUARE MONTROSE FROM (ORIGIN): MONTROSE TERMINUS - DUNCAN MCK TERMINUS NO.1 - OFF LONGMARKET (KPC0007). FOWARD ROUTE: DUNCAN MCKENZIE, L.FRANCES STANILAND - PRON NEEDEN, TOWN BUSH, BECOMES CHATTERTON, VICTORIA, RETIEF, RETURN ROUTE: LONGMARKET, L.BOSHOFF, BECOMES CHATTERTON	ENZIE/COUNTR DCEED VIA FRA PIETERMARITZ	Y CLUB (KPR0186). TO (DESTINATION): FREEDOM SQUARE TAXI NCES STANILAND OR BRAITHWAITE - FANCES STANILAND, Z, BOSHOFF, CHURCH, OLD MARKET.		
-	VALLEY, RIGHT OLD TOM MORRIS. 2100GG2100GG00047284 - MONTROSE TO FREEDOM SQUARE MONTROSE FROM (ORIGIN): MONTROSE TERMINUS - DUNCAN MCK TERMINUS NO.1 - OFF LONGMARKET (KPC0007). FOWARD ROUTE: DUNCAN MCKENZIE, L.FRANCES STANILAND - PRO NEEDEN, TOWN BUSH, BECOMES CHATTERTON, VICTORIA, RETIEF, RETURN ROUTE: LONGMARKET, L.BOSHOFF, BECOMES CHATTERTON MCKENZIE.	ENZIE/COUNTR DCEED VIA FRA PIETERMARITZ DN, BECOMES	Y CLUB (KPR0186). TO (DESTINATION): FREEDOM SQUARE TAXI NCES STANILAND OR BRAITHWAITE - FANCES STANILAND, Z, BOSHOFF, CHURCH, OLD MARKET. TOWN BUSH, L.CRAIGIE, R.FANCES STANILAND, R.DUNCAN		
-	VALLEY, RIGHT OLD TOM MORRIS. 2100GG2100GG00047284 - MONTROSE TO FREEDOM SQUARE MONTROSE FROM (ORIGIN): MONTROSE TERMINUS - DUNCAN MCK TERMINUS NO.1 - OFF LONGMARKET (KPC0007). FOWARD ROUTE: DUNCAN MCKENZIE, L.FRANCES STANILAND - PRI NEEDEN, TOWN BUSH, BECOMES CHATTERTON, VICTORIA, RETIEF, RETURN ROUTE: LONGMARKET, L.BOSHOFF, BECOMES CHATTERTON MCKENZIE. 2100GG2100GG00047285 - ATHLONE TO FREEDOM SQUARE ATHLONE FROM (ORIGIN): TOWN BUSH ROAD - VICINITY GREYS HO	ENZIE/COUNTR PIETERMARIT DN, BECOMES SPITAL (KPR00 DOL), RETURN (	Y CLUB (KPR0186). TO (DESTINATION): FREEDOM SQUARE TAXI NCES STANILAND OR BRAITHWAITE - FANCES STANILAND, Z, BOSHOFF, CHURCH, OLD MARKET. TOWN BUSH, L.CRAIGIE, R.FANCES STANILAND, R.DUNCAN 50). TO (DESTINATION): FREEDOM SQURE TAXI TERMINAL NO.1 - CATER, LEFT MONTGOMERY (TOWN HILL POLICE STATION),		
-	VALLEY, RIGHT OLD TOM MORRIS. 2100GG2100GG00047284 - MONTROSE TO FREEDOM SQUARE MONTROSE FROM (ORIGIN): MONTROSE TO FREEDOM SQUARE MONTROSE FROM (ORIGIN): MONTROSE TERMINUS - DUNCAN MCK TERMINUS NO.1 - OFF LONGMARKET (KPC0007). FOWARD ROUTE: DUNCAN MCKENZIE, L.FRANCES STANILAND - PRO NEEDEN, TOWN BUSH, BECOMES CHATTERTON, VICTORIA, RETIEF, RETURN ROUTE: LONGMARKET, L.BOSHOFF, BECOMES CHATTERTON MCKENZIE. 2100GG2100GG00047285 - ATHLONE TO FREEDOM SQUARE ATHLONE FROM (ORIGIN): TOWN BUSH ROAD - VICINITY GREYS HO OFF LONGMARKET (KPC007) FORWARD ROUTE: TOWN BUSH, LEFT MONTGOMERY, LEFT CATER (CATER HIGH SCHO RETURN MONTGOMERY, LEFT TOWN BUSH, BECOMES CHATTERTOR	ENZIE/COUNTR PIETERMARIT; DN, BECOMES SPITAL (KPR00: SPITAL (KPR00: N, LEFT VICTO	Y CLUB (KPR0186). TO (DESTINATION): FREEDOM SQUARE TAXI NCES STANILAND OR BRAITHWAITE - FANCES STANILAND, Z, BOSHOFF, CHURCH, OLD MARKET. TOWN BUSH, L.CRAIGIE, R.FANCES STANILAND, R.DUNCAN 50). TO (DESTINATION): FREEDOM SQURE TAXI TERMINAL NO.1 - CATER, LEFT MONTGOMERY (TOWN HILL POLICE STATION),		
12.4	VALLEY, RIGHT OLD TOM MORRIS. 2100GG2100GG00047284 - MONTROSE TO FREEDOM SQUARE MONTROSE FROM (ORIGIN): MONTROSE TO FREEDOM SQUARE MONTROSE FROM (ORIGIN): MONTROSE TERMINUS - DUNCAN MCK TERMINUS NO.1 - OFF LONGMARKET (KPC0007). FOWARD ROUTE: DUNCAN MCKENZIE, L.FRANCES STANILAND - PR NEEDEN, TOWN BUSH, BECOMES CHATTERTON, VICTORIA, RETIEF, RETURN ROUTE: LONGMARKET, L.BOSHOFF, BECOMES CHATTERTON MCKENZIE. 2100GG2100GG00047285 - ATHLONE TO FREEDOM SQUARE ATHLONE FROM (ORIGIN): TOWN BUSH ROAD - VICINITY GREYS HO OFF LONGMARKET (KPC007) FORWARD ROUTE: TOWN BUSH, LEFT MONTGOMERY, LEFT CATER (CATER HIGH SCHO RETURN MONTGOMERY, LEFT TOWN BUSH, BECOMES CHATTERTO CHURCH, LEFT OLD MARKET. RETURN ROUTE:	ENZIE/COUNTR PIETERMARITZ DN, BECOMES SPITAL (KPR00: DOL), RETURN ( N, LEFT VICTOI	Y CLUB (KPR0186). TO (DESTINATION): FREEDOM SQUARE TAXI NCES STANILAND OR BRAITHWAITE - FANCES STANILAND, Z, BOSHOFF, CHURCH, OLD MARKET. TOWN BUSH, L.CRAIGIE, R.FANCES STANILAND, R.DUNCAN 50). TO (DESTINATION): FREEDOM SQURE TAXI TERMINAL NO.1 - CATER, LEFT MONTGOMERY (TOWN HILL POLICE STATION),		
12.4	VALLEY, RIGHT OLD TOM MORRIS. 2100GG2100GG00047284 - MONTROSE TO FREEDOM SQUARE MONTROSE FROM (ORIGIN): MONTROSE TO FREEDOM SQUARE MONTROSE FROM (ORIGIN): MONTROSE TERMINUS - DUNCAN MCK TERMINUS NO. 1 - OFF LONGMARKET (KPC0007). FOWARD ROUTE: DUNCAN MCKENZIE, L.FRANCES STANILAND - PR NEEDEN, TOWN BUSH, BECOMES CHATTERTON, VICTORIA, RETIEF, RETURN ROUTE: LONGMARKET, L.BOSHOFF, BECOMES CHATTERTON MCKENZIE. 2100GG2100GG00047285 - ATHLONE TO FREEDOM SQUARE ATHLONE FROM (ORIGIN): TOWN BUSH ROAD - VICINITY GREYS HO OFF LONGMARKET (KPC007) FORWARD ROUTE: TOWN BUSH, LEFT MONTGOMERY, LEFT CATER (CATER HIGH SCHO RETURN MONTGOMERY, LEFT TOWN BUSH, BECOMES CHATTERTOC CHURCH, LEFT OLD MARKET. RETURN ROUTE: LONGMARKET, LEFT BOSHOFF, BECOMES CHATTERTON, BECOMES	ENZIE/COUNTR PIETERMARITZ DN, BECOMES SPITAL (KPR00: SPITAL (KPR00: N, LEFT VICTOI N, LEFT VICTOI	Y CLUB (KPR0186). TO (DESTINATION): FREEDOM SQUARE TAXI NCES STANILAND OR BRAITHWAITE - FANCES STANILAND, Z, BOSHOFF, CHURCH, OLD MARKET. TOWN BUSH, L.CRAIGIE, R.FANCES STANILAND, R.DUNCAN 50). TO (DESTINATION): FREEDOM SQURE TAXI TERMINAL NO.1 - CATER, LEFT MONTGOMERY (TOWN HILL POLICE STATION), RIA, RIGHT RETIEF, RIGHT PIETERMARITZ, LEFT BOSHOFF, RIGHT		
12.3	VALLEY, RIGHT OLD TOM MORRIS. 2100GG2100GG00047284 - MONTROSE TO FREEDOM SQUARE MONTROSE FROM (ORIGIN): MONTROSE TO FREEDOM SQUARE MONTROSE FROM (ORIGIN): MONTROSE TERMINUS - DUNCAN MCK TERMINUS NO.1 - OFF LONGMARKET (KPC0007). FOWARD ROUTE: DUNCAN MCKENZIE, L.FRANCES STANILAND - PRO NEEDEN, TOWN BUSH, BECOMES CHATTERTON, VICTORIA, RETIEF, RETURN ROUTE: LONGMARKET, L.BOSHOFF, BECOMES CHATTERTON MCKENZIE. 2100GG2100GG00047285 - ATHLONE TO FREEDOM SQUARE ATHLONE FROM (ORIGIN): TOWN BUSH ROAD - VICINITY GREYS HO OFF LONGMARKET (KPC007) FORWARD ROUTE: TOWN BUSH, LEFT MONTGOMERY, LEFT CATER (CATER HIGH SCHO RETURN MONTGOMERY, LEFT TOWN BUSH, BECOMES CHATTERTOR CHURCH, LEFT MONTGOMERY, LEFT CATER (CATER HIGH SCHO RETURN ROUTE: LONGMARKET, LEFT BOSHOFF, BECOMES CHATTERTON, BECOMES 2100GG2100GG00047286 - TOWN HILL HOSPITAL TO FREEDOM SQU	ENZIE/COUNTR PIETERMARITZ DN, BECOMES SPITAL (KPR00: N, LEFT VICTOI STOWN BUSH. ARE M SQUARE TAX	Y CLUB (KPR0186). TO (DESTINATION): FREEDOM SQUARE TAXI NCES STANILAND OR BRAITHWAITE - FANCES STANILAND, Z, BOSHOFF, CHURCH, OLD MARKET. TOWN BUSH, L.CRAIGIE, R.FANCES STANILAND, R.DUNCAN 50). TO (DESTINATION): FREEDOM SQURE TAXI TERMINAL NO.1 - CATER, LEFT MONTGOMERY (TOWN HILL POLICE STATION), RIA, RIGHT RETIEF, RIGHT PIETERMARITZ, LEFT BOSHOFF, RIGHT TERMINAL NO.1, OFF LONGMARKET (KPC0007).		

		<b>transport</b> Department: Transport Province of KwaZulu-Natal		GAZETTE LGKZNG10-2023-JUN REGION: ALL	
1)	Application Nun	nber: APP0157141	2)	Gazette Number: LGKZNG10-2023-JUN	
3)	Applicant: XI KH ID NO. 68012056 Association: GF		4)	Applicant Address: 4999 FOXHILL ROAD FRANCE PIETERMARITZBURG	
5)	Existing Licence ID NO. NOT APF	e Holder: NOT APPLICABLE PLICABLE	6)	3201 Existing Licence Holder Address: NOT APPLICABLE	
7)	Type of applicat	ion: NEW OPERATING LICENCE	8)	Operating Licence Number: LGKZN0403000043	
9)	Vehicle Type: M		10)	1 X 15 (SEATED) + 0 (STANDING)	
11)	Region: UMGUN		,		
12.1	22069M22068T0	0049291 - GRANGE / WESTGATE TO CITY TERMINAL - PMB	;		
	JEFFRIES ROAD COLLEGE ROAD MARKET STREE FROM CITY TER	), LEFT INTO WHITE ROAD, RIGHT INTO TRELAWNEY ROAI , INTO WEST STREET, RIGHT INTO LONGMARKET STREE T TO CITY TERMINUS.	D, LEFT IN T, LEFT IN	RIGHT INTO JORDAN ROAD, RIGHT INTO CORBETT, LEFT INTO ITO RICHMOND ROAD, INTO ALEXANDRA ROAD, LEFT INTO TO RETIEF STREET, LEFT INTO CHURCH STREET, LEFT INTO OLD IT INTO WEST STREET, INTO COLLEGE, RIGHT INTO ALEXANDRA E ROAD TO GRANGE TERMINUS	
12.2		0049293 - GRANGE TERMINUS TO CITY TERMINUS (PMB)			
	INTO PENTRITC	H ROAD, LEFT INTO CAMPS DRIFT ROAD, LEFT INTO BARI	NSLEY RE	, LEFT INTO HARTFORD ROAD, RIGHT INTO SLANGSPRUIT ROAD, ITURN TO CAMPS DRIFT, RIGHT INTO EDENDALE ROAD, RIGHT INTO ET, LEFT INTO BOSHOFF STREET, RIGHT INTO CHURCH STREET,	
	FROM CITY TERMINUS INTO COMMERCIAL ROAD, RIGHT INTO LOOP STREET, LEFT INTO EDENDALE, LEFT INTO CAMPS DRIFT ROAD, RIGHT INT BARNSLEY ROAD, RETURN TO CAMPS DRIFT ROAD, RIGHT INTO PENTRITCH ROAD INTO SLANGSPRUIT, LEFT INTO HARTFORD, RIGHT INTO WH ROAD TO TERMINUS AT WHITE / TURNBULL ROAD. TO WHITE ROAD, LEFT INTO HARTFORD ROAD, RIGHT INTO SLANGSPRUIT ROAD, INTO PENTRITCH ROAD, LEFT INTO CAMPS DRIFT ROAD, LEFT BARNSLEY RETURN TO CAMPS DRIFT, RIGHT INTO EDENDALE ROAD, RIGHT INTO LONGMARKET STREET, LEFT TO RITIEF STREET, LEFT INTO PIETERMARITZ STREET, LEFT INTO BOSHOFF STREET, RIGHT INTO CHURCH STREET, LEFT INTO OLD MARKET ROAD TO CITY TERMINUS.				
	BARNSLEY ROA			I INTO EDENDALE, LEFT INTO CAMPS DRIFT ROAD, RIGHT INTO DINTO SLANGSPRUIT, LEFT INTO HARTFORD, RIGHT INTO WHITE	
12.3	22068O22068T00	0049294 - NAPIERVILLE TO CITY TERMINUS PMB (VIA EDEI	NDALE RO	DAD)	
	ARUM ROAD, RI	GHT INTO ROY CAMPBELL DR, RIGHT INTO EUGENE MAR. NDALE ROAD, RIGHT INTO LONGMARKET STREET, LEFT II	AIS ROAD	OY CAMPBELL DR, LEFT INTO LANGENHOVEN ROAD, RIGHT INTO , RIGHT INTO SHERWOOD ROAD, RIGHT INTO DEVONSHIRE ROAD, EF STREET, LEFT INTO CHURCH STREET, LEFT INTO OLD MARKET	
	MARAIS TO TER	MINUS AT NEW PRISON PMB.		TINTO EDENDALE ROAD, RIGHT INTO DEVONSHIRE, INTO EUGENE	
12.4	22069M22069M0	0052173 - NAPIERVILLE TO CITY TERMINUS (VIA MAYOR'S	WALK).		
	INBOUND ROUTE: FROM TERMINUS AT NEW PRISON PMB INTO EUGENE MARAIS ROAD, LEFT INTO ROY CAMPBELL DR, LEFT INTO LANGENHOVEN ROAD, RIGHT INTO ARUM ROAD LEFT INTO ROY CAMPBELL DR, LEFT INTO NEVILLE ROAD, RIGHT INTO NENABER ROAD, LEFT INTO REVILLE ROAD, LEFT INTO GARDENS ROAD, RIGHT INTO BEVERLEY ROAD, RIGHT INTO LAFFAN ROAD, LEFT INTO NEVILLE ROAD, RIGHT INTO MAYOR'S WALK, INTO BERG STREET, RIGHT INTO RETIEF STREET, RIGHT INTO PIETERMARITZ STREET, LEFT INTO BOSHOFF, RIGHT INTO CHURCH STREET, LEFT INTO MARKET TO CITY TERMINUS.				
		MINUS INTO COMMERCIAL ROAD, RIGHT INTO LOOP STR	EET LEFT	INTO EDENDALE ROAD, RIGHT INTO DEVONSHIRE ROAD, INTO	
12.5		S ROAD TO TERMINUS AT NEW PRISON PMB. 0052174 - 5. SLANGSPRUIT TO CITY TERMINUS (PMB).			
12.0	INBOUND ROUT ROAD, INTO WH INTO PENTRICH INTO CHURCH S OUTBOUND ROU	E:FROM SLANGSPRUIT TERMINUS AT MATHUNGA ROAD, ITE ROAD, TO GRANGE SCHOOL, RETURN TO TURNBULL ROAD LEFT INTO CAMPS DRIFT ROAD, RIGHT INTO EDEN ITREET, LEFT INTO OLD MARKET ROAD TO CITY TERMINU JTE: FROM CITY TERMINUS INTO COMMERCIAL ROAD, RI	ROAD, RI NDALE, RI JS. GHT INTO	NGSPRUIT ROAD, INTO BAKEWELL ROAD, LEFT INTO TURNBULL GHT INTO BAKEWELL ROAD, RIGHT INTO SLANGSPRUIT ROAD, GHT INTO LONGMARKET STREET, LEFT INTO RETIEF STREET, LEFT LOOP STREET, LEFT INTO EDENDALE ROAD, LEFT INTO CAMPS	
	GRANGE SCHOO	OL RETURN TO TURNBULL ROAD, INTO BAKEWELL INTO S	SLANGSPF	BAKEWELL, INTO TURNBULL ROAD, INTO WHITE ROAD, TO RUIT ROAD TO TERMINUS AT MATHUNGA ROAD.	
12.6		0052175 - 6. RICHMOND CREST TO CITY TERMINUS (PMB)			
				D ALEXANDRA ROAD, LEFT INTO COLLEGE ROAD, INTO WEST CHURCH STREET, LEFT INTO OLD MARKET ROAD TO CITY	
		XANDRA ROAD, INTO RICHMOND ROAD TO CORNER MUF		LOOP STREET LEFT INTO WEST STREET, INTO COLLEGE ROAD, ND AND RETURN TO SOUTHGATE SHOPPING CENTRE / RICHMOND	

		<b>transport</b> Department: Transport Province of KwaZulu-Nata	GAZETTE LGKZNG10-2023-JUN REGION: ALL
12.7	22068T22068T00	136928 - 7. FRANCE/NANAZANE/MPU	ELELO.
	ROUTE: WHITE, UNNAMED (MPU	TURNBULL, BAKEWELL, SIKHUMBUS MELELO AREA), ROUTE 9CREGGIE H	NBULL (KPR0160) TO CITY TERMINAL-TAXI SERVICE (KPC0003). NGWENYA (SLANGSPRUIT),UNNAMED ROAD (NANAZANE AREA),CORBETT, JORDAAN, DEBE(RICHMOND)FOXHILL, RETURN REGGIE HADEBE(RICHMOND),ALEXANDRA, COLLEGE, RMARITZ, BOSHOFF, CHURCH, OLD MARKET.
	ROOUTE: CHIE RETURN REGGI	EF ALBERT LUTHULI(COMMERCIAL),J/ E HADEBE(RICHMOND),ROUTE9C,UN	E (KPC0003) TO GRANGE TERMINUS-OFF WHITE TURNBULL (KPR0160) BU NDLOVU(LOOP),WEST, COLLEGE, ALEXANDRA, REGGIE HADEBE(RICHMOND), FOXHILL, AMED ROADS(FRANCE AREA)ROUTE9C ROUTE 7RETURN ROUTE 9C,UNNAMDE ROAD PRUIT, BAKEWELL, TURNBULL WHITE.
	ALTERNATE RO	UTINGS.	
	JORDAAN, UNN HADEBE(RICHM	AMED ROADS(MPUMELELO AREA, RC	ENYA(SIKHUMBUZO NGWENYA(SLANGSPRUIT),UNNAMED ROAD (NANAZANE AREA),CORBETT JTE 9C,ROUTE 7 RETURN ROUTE 9C,UNNAMED ROADS(FRANCE AREA),ROUTE 9C REGGIE BE(RICHMOND) ALEXANDRA, ALAN PATON (DURBAN),LANGALIBALELE(LONGMARKET) RETIEF
	(RICHMOND),RC		N (DURBAN)ALEXANDRA, REGGIE HADEBE(RICHMOND), FOXHILL, RETURN REGGIE HADEBE REA) ROUTE 9C,ROUTE 7,RETURNROUTE 9C, UNNAMED ROADS(MPUMELELO WELL, TURNBULL, WHITE.
	RESTRICTIONS NONE. SPECIAL CONDI NONE DISPUTES AGAI NONE.	TIONS NST GRANGE &WESTGATE TAXI ASS	CIATION

		transport Department: Transport Province of KwaZulu-Natal		GAZETTE LGKZNG10-2023-JUN REGION: ALL	
1)	Application Num	ber: APP0157144	2)	Gazette Number: LGKZNG10-2023-JUN	
3)	Applicant: XI KH ID NO. 68012056 Association: GR		4)	Applicant Address: 4999 FOXHILL ROAD FRANCE PIETERMARITZBURG	
5)	Existing Licence ID NO. NOT APP	Holder: NOT APPLICABLE LICABLE	6)	3201 Existing Licence Holder Address: NOT APPLICABLE	
7)	Type of applicat	on: NEW OPERATING LICENCE	8)	Operating Licence Number: LKNKZN0150535	
9)	Vehicle Type: M	NIBUS	10)	1 X 15 (SEATED) + 0 (STANDING)	
11)	Region: UMGUN	GUNDLOVU			
12.1	22069M22068T00	049291 - GRANGE / WESTGATE TO CITY TERMINAL - PMB			
	JEFFRIES ROAD COLLEGE ROAD MARKET STREE	LEFT INTO WHITE ROAD, RIGHT INTO TRELAWNEY ROAD INTO WEST STREET, RIGHT INTO LONGMARKET STREET I TO CITY TERMINUS.	D, LEFT IN T, LEFT IN	RIGHT INTO JORDAN ROAD, RIGHT INTO CORBETT, LEFT INTO ITO RICHMOND ROAD, INTO ALEXANDRA ROAD, LEFT INTO TO RETIEF STREET, LEFT INTO CHURCH STREET, LEFT INTO OLD IT INTO WEST STREET, INTO COLLEGE, RIGHT INTO ALEXANDRA	
		HMOND ROAD, RIGHT INTO TRELAWNEY ROAD, RIGHT IN			
12.2	FROM GRANGE	I ROAD, LEFT INTO CAMPS DRIFT ROAD, LEFT INTO BARI	TE ROAD NSLEY RE	S DRIF I , LEFT INTO HARTFORD ROAD, RIGHT INTO SLANGSPRUIT ROAD, TURN TO CAMPS DRIFT, RIGHT INTO EDENDALE ROAD, RIGHT INTO ET, LEFT INTO BOSHOFF STREET, RIGHT INTO CHURCH STREET,	
	FROM CITY TERMINUS INTO COMMERCIAL ROAD, RIGHT INTO LOOP STREET, LEFT INTO EDENDALE, LEFT INTO CAMPS DRIFT ROAD, RIGHT INT BARNSLEY ROAD, RETURN TO CAMPS DRIFT ROAD, RIGHT INTO PENTRITCH ROAD INTO SLANGSPRUIT, LEFT INTO HARTFORD, RIGHT INTO WH ROAD TO TERMINUS AT WHITE / TURNBULL ROAD. TO WHITE ROAD, LEFT INTO HARTFORD ROAD, RIGHT INTO SLANGSPRUIT ROAD, INTO PENTRITCH ROAD, LEFT INTO CAMPS DRIFT ROAD, RIGHT INTO BARNSLEY RETURN TO CAMPS DRIFT, RIGHT INTO EDENDALE ROAD, RIGHT INTO LONGMARKET STREET, LEFT TO RITIEF STREET, LEFT INTO PIETERMARITZ STREET, LEFT INTO BOSHOFF STREET, RIGHT INTO CHURCH STREET, LEFT INTO OLD MARKET ROAD TO CITY TERMINUS.				
	BARNSLEY ROAI ROAD TO TERMI	D, RETURN TO CAMPS DRIFT ROAD, RIGHT INTO PENTRI" NUS AT WHITE / TURNBULL ROAD.	ICH ROAL	I INTO EDENDALE, LEFT INTO CAMPS DRIFT ROAD, RIGHT INTO I INTO SLANGSPRUIT, LEFT INTO HARTFORD, RIGHT INTO WHITE	
12.3	22068O22068T00	049294 - NAPIERVILLE TO CITY TERMINUS PMB (VIA EDEI	NDALE RO	DAD)	
	ARUM ROAD, RIG	GHT INTO ROY CAMPBELL DR, RIGHT INTO EUGENE MAR. IDALE ROAD, RIGHT INTO LONGMARKET STREET, LEFT IN	AIS ROAD	OY CAMPBELL DR, LEFT INTO LANGENHOVEN ROAD, RIGHT INTO , RIGHT INTO SHERWOOD ROAD, RIGHT INTO DEVONSHIRE ROAD, EF STREET, LEFT INTO CHURCH STREET, LEFT INTO OLD MARKET	
		VINUS INTO COMMERCIAL ROAD, RIGHT INTO LOOP STR VINUS AT NEW PRISON PMB.	EET, LEF1	TINTO EDENDALE ROAD, RIGHT INTO DEVONSHIRE, INTO EUGENE	
12.4	22069M22069M00	0052173 - NAPIERVILLE TO CITY TERMINUS (VIA MAYOR'S	WALK).		
	INBOUND ROUTE: FROM TERMINUS AT NEW PRISON PMB INTO EUGENE MARAIS ROAD, LEFT INTO ROY CAMPBELL DR, LEFT INTO LANGENHOVEN ROAD, RIGHT INTO ARUM ROAD LEFT INTO ROY CAMPBELL DR, LEFT INTO NEVILLE ROAD, RIGHT INTO NIENABER ROAD, LEFT INTO REVILLE ROAD, LEFT INTO GARDENS ROAD, RIGHT INTO BEVERLEY ROAD, RIGHT INTO LAFFAN ROAD, LEFT INTO NEVILLE ROAD, RIGHT INTO MAYOR'S WALK, INTO BERG STREET, RIGHT INTO RETIEF STREET, RIGHT INTO PIETERMARITZ STREET, LEFT INTO BOSHOFF, RIGHT INTO CHURCH STREET, LEFT INTO MARKET TO CITY TERMINUS.				
		MINUS INTO COMMERCIAL ROAD, RIGHT INTO LOOP STR	EET LEFT	INTO EDENDALE ROAD, RIGHT INTO DEVONSHIRE ROAD, INTO	
12.5		© ROAD TO TERMINUS AT NEW PRISON PMB. 2052174 - 5. SLANGSPRUIT TO CITY TERMINUS (PMB).			
	INBOUND ROUTE ROAD, INTO WHI INTO PENTRICH INTO CHURCH S OUTBOUND ROL	EFROM SLANGSPRUIT TERMINUS AT MATHUNGA ROAD, TE ROAD, TO GRANGE SCHOOL, RETURN TO TURNBULL ROAD LEFT INTO CAMPS DRIFT ROAD, RIGHT INTO EDEN TREET, LEFT INTO OLD MARKET ROAD TO CITY TERMINU ITE: FROM CITY TERMINUS INTO COMMERCIAL ROAD, RI	ROAD, RI IDALE, RI IS. GHT INTO	NGSPRUIT ROAD, INTO BAKEWELL ROAD, LEFT INTO TURNBULL GHT INTO BAKEWELL ROAD, RIGHT INTO SLANGSPRUIT ROAD, GHT INTO LONGMARKET STREET, LEFT INTO RETIEF STREET, LEFT LOOP STREET, LEFT INTO EDENDALE ROAD, LEFT INTO CAMPS	
	GRANGE SCHOO	DL RETURN TO TURNBULL ROAD, INTO BAKEWELL INTO S	SLANGSPF	BAKEWELL, INTO TURNBULL ROAD, INTO WHITE ROAD, TO RUIT ROAD TO TERMINUS AT MATHUNGA ROAD.	
12.6		0052175 - 6. RICHMOND CREST TO CITY TERMINUS (PMB)			
				D ALEXANDRA ROAD, LEFT INTO COLLEGE ROAD, INTO WEST CHURCH STREET, LEFT INTO OLD MARKET ROAD TO CITY	
		XANDRA ROAD, INTO RICHMOND ROAD TO CORNER MUF		LOOP STREET LEFT INTO WEST STREET, INTO COLLEGE ROAD, ND AND RETURN TO SOUTHGATE SHOPPING CENTRE / RICHMOND	

		<b>transport</b> Department: Transport Province of KwaZulu-Nata	GAZETTE LGKZNG10-2023-JUN REGION: ALL
12.7	22068T22068T00	136928 - 7. FRANCE/NANAZANE/MPU	ELELO.
	ROUTE: WHITE, UNNAMED (MPU	TURNBULL, BAKEWELL, SIKHUMBUS MELELO AREA), ROUTE 9CREGGIE H	NBULL (KPR0160) TO CITY TERMINAL-TAXI SERVICE (KPC0003). NGWENYA (SLANGSPRUIT),UNNAMED ROAD (NANAZANE AREA),CORBETT, JORDAAN, DEBE(RICHMOND)FOXHILL, RETURN REGGIE HADEBE(RICHMOND),ALEXANDRA, COLLEGE, RMARITZ, BOSHOFF, CHURCH, OLD MARKET.
	ROOUTE: CHIE RETURN REGGI	EF ALBERT LUTHULI(COMMERCIAL),J/ E HADEBE(RICHMOND),ROUTE9C,UN	E (KPC0003) TO GRANGE TERMINUS-OFF WHITE TURNBULL (KPR0160) BU NDLOVU(LOOP),WEST, COLLEGE, ALEXANDRA, REGGIE HADEBE(RICHMOND), FOXHILL, AMED ROADS(FRANCE AREA)ROUTE9C ROUTE 7RETURN ROUTE 9C,UNNAMDE ROAD PRUIT, BAKEWELL, TURNBULL WHITE.
	ALTERNATE RO	UTINGS.	
	JORDAAN, UNN HADEBE(RICHM	AMED ROADS(MPUMELELO AREA, RC	ENYA(SIKHUMBUZO NGWENYA(SLANGSPRUIT),UNNAMED ROAD (NANAZANE AREA),CORBETT JTE 9C,ROUTE 7 RETURN ROUTE 9C,UNNAMED ROADS(FRANCE AREA),ROUTE 9C REGGIE BE(RICHMOND) ALEXANDRA, ALAN PATON (DURBAN),LANGALIBALELE(LONGMARKET) RETIEF
	(RICHMOND),RC		N (DURBAN)ALEXANDRA, REGGIE HADEBE(RICHMOND), FOXHILL, RETURN REGGIE HADEBE REA) ROUTE 9C,ROUTE 7,RETURNROUTE 9C, UNNAMED ROADS(MPUMELELO WELL, TURNBULL, WHITE.
	RESTRICTIONS NONE. SPECIAL CONDI NONE DISPUTES AGAI NONE.	TIONS NST GRANGE &WESTGATE TAXI ASS	CIATION

		<b>transport</b> Department: Transport Province of KwaZulu-Natal		GAZETTE LGKZNG10-2023-JUN REGION: ALL
1)	Application Nur	nber: APP0157146	2)	Gazette Number: LGKZNG10-2023-JUN
3)	Applicant: XI KI ID NO. 68012050 Association: GF		4)	Applicant Address: 4999 FOXHILL ROAD FRANCE PIETERMARITZBURG
5)	Existing Licenc ID NO. NOT APP	e Holder: NOT APPLICABLE PLICABLE	6)	3201 Existing Licence Holder Address: NOT APPLICABLE
7)	Type of applicat	tion: NEW OPERATING LICENCE	8)	Operating Licence Number: LGKZN0403000648
9)	Vehicle Type: N		10)	1 X 15 (SEATED) + 0 (STANDING)
11)	Region: UMGUN		,	
12.1	22069M22069L0	0049772 - CHARTER SERVICE		
	FROM GRANGE	AND WESTGATE TO POINT WITHIN PROVINCE OF KZN ONL	Y. NO P	ICKING UP OR SETTINH DOWN OF PASSENGERS EN ROUTE.
12.2	22069M22068T0	0049291 - GRANGE / WESTGATE TO CITY TERMINAL - PMB		
	JEFFRIES ROAD	), LEFT INTO WHITE ROAD, RIGHT INTO TRELAWNEY ROAD	, LEFT IN	RIGHT INTO JORDAN ROAD, RIGHT INTO CORBETT, LEFT INTO ITO RICHMOND ROAD, INTO ALEXANDRA ROAD, LEFT INTO TO RETIEF STREET, LEFT INTO CHURCH STREET, LEFT INTO OLD
		RMINUS INTO CEMMERICIAL ROAD, RIGHT INTO LOOP STRE HMOND ROAD, RIGHT INTO TRELAWNEY ROAD, RIGHT INT		FINTO WEST STREET, INTO COLLEGE, RIGHT INTO ALEXANDRA
12.3		0049293 - GRANGE TERMINUS TO CITY TERMINUS (PMB) VI	-	
	INTO PENTRITO	H ROAD, LEFT INTO CAMPS DRIFT ROAD, LEFT INTO BARN	SLEY RE	LEFT INTO HARTFORD ROAD, RIGHT INTO SLANGSPRUIT ROAD, TURN TO CAMPS DRIFT, RIGHT INTO EDENDALE ROAD, RIGHT INTO ET, LEFT INTO BOSHOFF STREET, RIGHT INTO CHURCH STREET,
	FROM CITY TERMINUS INTO COMMERCIAL ROAD, RIGHT INTO LOOP STREET, LEFT INTO EDENDALE, LEFT INTO CAMPS DRIFT ROAD, RIGHT INT BARNSLEY ROAD, RETURN TO CAMPS DRIFT ROAD, RIGHT INTO PENTRITCH ROAD INTO SLANGSPRUIT, LEFT INTO HARTFORD, RIGHT INTO WH ROAD TO TERMINUS AT WHITE / TURNBULL ROAD. TO WHITE ROAD, LEFT INTO HARTFORD ROAD, RIGHT INTO SLANGSPRUIT ROAD, INTO PENTRITCH ROAD, LEFT INTO CAMPS DRIFT ROAD, LEFT BARNSLEY RETURN TO CAMPS DRIFT, RIGHT INTO SLANGSPRUIT ROAD, RIGHT INTO LONGMARKET STREET, LEFT TO RITIEF STREET, LEFT INTO PIETERMARITZ STREET, LEFT INTO BOSHOFF STREET, RIGHT INTO CHURCH STREET, LEFT INTO OLD MARKET ROAD TO CITY TERMINUS.			
	BARNSLEY ROA			INTO EDENDALE, LEFT INTO CAMPS DRIFT ROAD, RIGHT INTO INTO SLANGSPRUIT, LEFT INTO HARTFORD, RIGHT INTO WHITE
12.4	22068O22068T0	0049294 - NAPIERVILLE TO CITY TERMINUS PMB (VIA EDEN	DALE RC	DAD)
	ARUM ROAD, RI LEFT INTO EDEI TO CITY TERMII	IGHT INTO ROY CAMPBELL DR, RIGHT INTO EUGENE MARA NDALE ROAD, RIGHT INTO LONGMARKET STREET, LEFT IN NUS.	IS ROAD TO RETIE	OY CAMPBELL DR, LEFT INTO LANGENHOVEN ROAD, RIGHT INTO , RIGHT INTO SHERWOOD ROAD, RIGHT INTO DEVONSHIRE ROAD, :F STREET, LEFT INTO CHURCH STREET, LEFT INTO OLD MARKET
		RMINUS INTO COMMERCIAL ROAD, RIGHT INTO LOOP STRE MINUS AT NEW PRISON PMB.	ET, LEFT	INTO EDENDALE ROAD, RIGHT INTO DEVONSHIRE, INTO EUGENE
12.5	22069M22069M0	00052173 - NAPIERVILLE TO CITY TERMINUS (VIA MAYOR'S )	NALK).	
	ROAD, RIGHT IN LEFT INTO GAR	ITO ARUM ROAD LEFT INTO ROY CAMPBELL DR, LEFT INTO DENS ROAD, RIGHT INTO BEVERLEY ROAD, RIGHT INTO LA RIGHT INTO RETIEF STREET, RIGHT INTO PIETERMARITZ S	NEVILLI	OAD, LEFT INTO ROY CAMPBELL DR, LEFT INTO LANGENHOVEN E ROAD, RIGHT INTO NIENABER ROAD, LEFT INTO NEVILLE ROAD, DAD, LEFT INTO NEVILLE ROAD, RIGHT INTO MAYOR'S WALK, INTO LEFT INTO BOSHOFF, RIGHT INTO CHURCH STREET, LEFT INTO
	OUTBOUND RO	UTE:		
		RMINUS INTO COMMERCIAL ROAD, RIGHT INTO LOOP STRE S ROAD TO TERMINUS AT NEW PRISON PMB.	ET LEFT	INTO EDENDALE ROAD, RIGHT INTO DEVONSHIRE ROAD, INTO
12.6	22069M22069M0	00052174 - 5. SLANGSPRUIT TO CITY TERMINUS (PMB).		
	ROAD, INTO WH	ITE ROAD, TO GRANGE SCHOOL, RETURN TO TURNBULL F	ROAD, RI DALE, RI	NGSPRUIT ROAD, INTO BAKEWELL ROAD, LEFT INTO TURNBULL GHT INTO BAKEWELL ROAD, RIGHT INTO SLANGSPRUIT ROAD, GHT INTO LONGMARKET STREET, LEFT INTO RETIEF STREET, LEFT
	DRIFT ROAD, RI		FT INTO	LOOP STREET, LEFT INTO EDENDALE ROAD, LEFT INTO CAMPS BAKEWELL, INTO TURNBULL ROAD, INTO WHITE ROAD, TO XUIT ROAD TO TERMINUS AT MATHUNGA ROAD.

		<b>transport</b> Department: Transport Province of KwaZulu-Natal	GAZETTE LGKZNG10-2023-JUN REGION: ALL
12.7	22069M22069M0	00052175 - 6. RICHMOND CREST TO CITY TERMINUS (PMB).	
		E: FROM SOUTHGATE SHOPPING CENTRE / RICHMOND ROAD, INTO ALEXA INTO LONGMARKET STREET, LEFT AT RETIEF STREET, LEFT INTO CHURCH	
		UTE: FROM CITY TERMINUS INTO COMMERCIAL ROAD, RIGHT INTO LOOP S EXANDRA ROAD, INTO RICHMOND ROAD TO CORNER MURRAY ROAD AND F IS.	
12.8	22068T22068T00	0136928 - 7. FRANCE/NANAZANE/MPUMELELO.	
	ROUTE: WHITE, UNNAMED (MPL	M GRANGE TERMINUS-OFF WHITE TURNBULL (KPR0160) TO CITY TERMINAL TURNBULL, BAKEWELL, SIKHUMBUSO NGWENYA (SLANGSPRUIT),UNNAME JMELELO AREA),ROUTE 9CREGGIE HADEBE(RICHMOND)FOXHILL, RETURN BALELE(LONGMARKET)RETIEF, PIETERMARITZ, BOSHOFF, CHURCH, OLD M	D ROAD (NANAŻANE AREA),CORBETT, JORDAAN, REGGIE HADEBE(RICHMOND),ALEXANDRA, COLLEGE,
	ROOUTE: CHIE RETURN REGGI	OM:CITY TERMINAL-BUS TAXI SERVICE (KPC0003) TO GRANGE TERMINUS- EF ALBERT LUTHULI(COMMERCIAL),JABU NDLOVU(LOOP),WEST, COLLEGE, IE HADEBE(RICHMOND),ROUTE9C,UNNAMED ROADS(FRANCE AREA)ROUTE REA)SIKHUMBUZONGWENYA (SLANGSPRUIT, BAKEWELL, TURNBULL WHITE	ALEXANDRA, REGGIE HADEBE(RICHMOND), FOXHILL, 9C ROUTE 7RETURN ROUTE 9C,UNNAMDE ROAD
	ALTERNATE RO	UTINGS.	
	JORDAAN, UNN HADEBE(RICHM	IBULL, BAKEWELL, SIKHUMBUZO NGWENYA(SIKHUMBUZO NGWENYA(SLAN AMED ROADS(MPUMELELO AREA, ROUTE 9C,ROUTE 7 RETURN ROUTE 9C,I IOND)FOXHILL, RETURN REGGIE HADEBE(RICHMOND) ALEXANDRA, ALAN P BOSHOFF, CHURCH, OLD MARKET.	JNNAMED ROADS(FRANCE AREA), ROUTE 9C REGGIE
	(RICHMOND),RC	RT LUTHULI(COMMERCIAL),ALAN PATON (DURBAN)ALEXANDRA, REGGIE HA DUTE 9C,UNNAMED ROADS(FRANCE AREA) ROUTE 9C,ROUTE 7,RETURNRC 3UZO NGWENYA(SLANGSPRUIT) BAKEWELL, TURNBULL, WHITE.	
	RESTRICTIONS NONE. SPECIAL CONDI NONE DISPUTES AGAI NONE.		

		transport		GAZETTE
2		Department:		LGKZNG10-2023-JUN
4		Transport Province of KwaZulu-Natal		REGION: ALL
1)	Application Num	<b>1ber:</b> APP0157148	2)	Gazette Number: LGKZNG10-2023-JUN
-,	Applicant: JR PA ID NO. 59100150 Association: AU		4)	Applicant Address: STREET 4D ESSEX MAJOR CALVERT STREET AUSTERVILLE 4052
	Existing Licence ID NO. NOT APP	• Holder: NOT APPLICABLE LICABLE	6)	Existing Licence Holder Address: NOT APPLICABLE
7)	Type of applicat	ion: NEW OPERATING LICENCE	8)	Operating Licence Number: LGKZN1303000628
9)	Vehicle Type: M	INIBUS	, 10)	1 X 11 (SEATED) + 0 (STANDING)
11)	Region: DURBA	N CENTRAL		
12.1	2202JE21004R00	053150 - WENTWORTH TO DURBAN METRO		
	FROM WENTWO AVENUE, LEFT II HIGHBURY ROAI ROAD, RIGHT IN RIGHT INTO AMC AUSTERVILLE DI ROAD, INTO JAC LEFT INTO THE C OR 1.1. RIGHT INTO	NTO OCEANDALE ROAD, RIGHT INTO TREASURE BEACH RO, D, INTO QUALITY STREET, LEFT INTO OGLE ROAD, RIGHT IN TO AMOORA ROAD, RIGHT INTO CYCAS ROAD, RIGHT INTO ' )ORA ROAD, INTO OLIVE GROVE, RIGHT INTO IXORA ROAD, RIVE, INTO CHAMBERLAIN ROAD, LEFT INTO BLUFF ROAD, L GOBS ROAD, INTO BLAMEY ROAD, RIGHT INTO THE ON-RAMF DFF-RAMP TO MOORE ROAD, ALONG MOORE ROAD, RIGHT	AD, RIGI TO RETI WHITEH RIGHT I EFT INT TO THE INTO W/ MERCIA	L ROAD, LEFT INTO FIELD STREET, RIGHT INTO PRINCE EDWARD
12.2	2202JE21004R00	053155 - RANK NO.53B IN WARWICK AVENUE TO ADDINGTO	N HOSP	ITAL AND RETURN.
	WEST STREET, F	RIGHT INTO POINT ROAD, LEFT INTO SOUTH BEACH AVENUE	E/BELL S	INTO MARKET LINK ROAD, RIGHT INTO MARKET ROAD, LEFT INTO STREET - LEFT INTO PRINCE STREET, INTO GILLESPIE STREET D STREET, RIGHT INTO GILLESPIE STREET - LEFT INTO WEST (ARWICK AVENUE, INTO RANK 53B IN WARWICK AVENUE.
12.3	2202JE21004R00	053153 - CITY TO WENTWORTH		
	RETURN JOURN 2.1 RETURN ROL	EY FROM EACH RANK - CITY TO WENTWORTH JTE NO.1.		
	INTO THE ON-RA STREET, RIGHT GROVE, INTO AM INTO AMOORA R QUALITY STREE	IMP TO THE SOUTHERN FREEWAY (M4), ALONG THE SOUTH INTO AUSTERVILLE DRIVE, LEFT INTO VICTOR LAWLER ROA MOORA ROAD, LEFT INTO CROTON ROAD, RIGHT INTO WIES OAD, LEFT INTO TARA ROAD, LEFT INTO ALABAMA ROAD, R T, INTO HIGHBURY ROAD, RIGHT INTO NERRISA ROAD, RIG	ERN FR D, INTO T ROAD IGHT IN T INTO	TO GARDINER STREET, RIGHT INTO VICTORIA EMBANKMENT, EEWAY, LEFT INTO JACOBS OFF-RAMP, LEFT INTO QUALITY ARALIA CRESCENT, LEFT INTO IXORA ROAD, LEFT INTO OLIVE , RIGHT INTO WHITEHEAD ROAD, LEFT INTO CYCAS ROAD, LEFT TO RETREAT STREET, LEFT INTO OGLE ROAD, RIGHT INTO MARINE DRIVE, LEFT INTO TREASURE BEACH ROAD, LEFT INTO ROAD, LEFT INTO ST. GERAN GROVE, TO THE END POINT AT
	RETURN ROUTE	NO.2.		
	MOORE ROAD, II RAMP, ALONG J/ INTO QUALITY S INTO OLIVE GRO ROAD, LEFT INTO INTO QUALITY S	NTO THE ON-RAMP TO THE SOUTHERN FREEWAY (M4), ALO ACOBS ROAD, INTO BALFOUR ROAD, LEFT INTO PHILLIP FR. TREET, RIGHT INTO AUSTERVILLE DRIVE, LEFT INTO VICTOI VVE, INTO AMOORA ROAD, LEFT INTO CROTON ROAD, RIGH O AMOORA ROAD, LEFT INTO TARA ROAD, LEFT INTO ALABÁ TREET, INTO HIGHBURY ROAD, RIGHT INTO NERRISA ROAD	NG THE AME STF R LAWLE T INTO V AMA ROJ , RIGHT	AD, RIGHT INTO MARKET ROAD, INTO WILLIAMS ROAD, LEFT INTO SOUTHERN FREEWAY, LEFT INTO CLAIRWODD/JACOBS OFF- REET, INTO HIME STREET, LEFT INTO LAWLEY STREET, RIGHT ER ROAD, INTO ARALIA CRESCENT, LEFT INTO IXORA ROAD, LEFT VIEST ROAD, RIGHT INTO WHITEHEAD ROAD, LEFT INTO CYCAS AD, RIGHT INTO RETREAT STREET, LEFT INTO OGLE ROAD, RIGHT INTO MARINE DRIVE, LEFT INTO TREASURE BEACH ROAD, LEFT EACH ROAD, LEFT INTO ST. GERAN GROVE, TO THE END POINT AT

		<b>transport</b> Department: Transport <b>Province of KwaZulu-Natal</b>		GAZETTE LGKZNG10-2023-JUN REGION: ALL
1)	Application Numb	per: APP0157156	2)	Gazette Number: LGKZNG10-2023-JUN
3)	Applicant: SMP D ID NO. 851008549 Association: OSI2		4)	Applicant Address: P.O. BOX 50487 OSIZWENI 2952
5)	Existing Licence I ID NO. 550617031		6)	Existing Licence Holder Address: P O BOX 50580 OSIZWENI KWA-ZULU NATAL 2952
7)	Type of application	n: NORMAL TRANSFER	8)	Operating Licence Number: LGKZN0103000179
9)	Vehicle Type: MIN	IIBUS	10)	1 X 13 (SEATED) + 0 (STANDING)
11)	Region: AMAJUBA	A		
12.1	2100F521005B1004	17394 - NEWCASTLE TO NONGOMA		
		E TAXI RANK, LEFT KIRKLAND, RIGHT ALLEN STREE ANK AND RETURN.	T, LEFT N11, F	RIGHT MR483, RIGHT R34 LEFT R33 ONTO R69 RIGHT INTO R618 TO
12.2	2100F52100NE100	47395 - NEWCASTLE TO EMPANGENI		
		E TAXI RANK TURN LEFT INTO KIRKLAND STREET, T HT INTO R34, INTO THE TAXI RANK IN EMPANGENI A		ITO ALLEN STREET, TURN LEFT INTO N11, TURN RIGHT INTO
12.3	2100F52100GN100	47396 - NEWCASTLE TO NQUTHU		
	FROM NEWCASTL RANK AND RETUR		LEFT N11 RIG	SHT MR483 RIGHT R34 ONTO NKANDE ROAD TO NQUTHU TAXI
12.4	_	47397 - NEWCASTLE TO DUMBE		
	FROM NEWCASTLE TAXI RANK, LEFT KIRKLAND RIGHT ALLEN LEFT N11 LEFT MR483 RIGHT R34 LEFT R33 RIGHT DUMBE TAXI RANK IN PAULPIETERSBURG AND RETURN.			
12.5		47398 - NEWCASTLE TO VRYHEID		
	FROM NEWCASTLE TAXI RANK, LEFT INTO KIRKLAND RIGHT ALLEN STREET LEFT MR483 RIGHT R34 LEFT R33 LEFT TO R33 VRYHEID TAXI RANK AND RETURN.			R483 RIGHT R34 LEFT R33 LEFT TO R33 VRYHEID TAXI RANK AND
12.6	2100F52100H3100	47399 - NEWCASTLE TO DURBAN		
		E TAXI RANK, LEFT KIRKLAND, RIGHT ALLEN STREE I ROAD DURBAN TAXI RANK AND RETURN.	T, RIGHT N11,	LEFT N3, LEFT INTO ALICE STREET LEFT INTO ALBERT STREET
12.7		89241 - NEWCASTLE TO DUNDEE		LEFT R621 LEFT R68 TO DUNDEE TAXI RANK AND RETURN
12.8		47401 - NEWCASTLE TO DUNDEE	.,,,,,,,,,,,,,,,,,,,,,,,,,,,,,,,,,,,,,,	
40.0			T RIGHT N11 L	EFT R621 LEFT R68 TO DUNDEE TAXI RANK AND RETURN.
12.9	FROM UTRECHT 1		LEN STREET,	RIGHT INTO VOORTREKKER STREET TO TERMINAS STREET TAXI
12.10	RANK IN NEWCAS	TLE. 47408 - OSIZWENI TAXI RANK TO UTRECHT TAXI RAN	NK .	
12.10				
12.11		FAXI RANK, RIGHT INTO MR483, LEFT R34, RIGHT TO 89243 - NEWCASTLE TO DURBAN	UIREUNI IA	
	FROM NEWCASTL	E TAXI RANK TURN LEFT INTO KIRKLAND THEN TUR IN TURNS LEFT INTO ALICE STREET THEN TURNS LE		O ALLEN STREET THEN TURNS RIGHT INTO N11 THEN TURNS ERT STREET THEN TURNS RIGHT INTO UMGENI ROAD DURBAN
12.12	2202BQ22076I1018	89247 - NEWCASTLE TO NONGOMA		
		3 THEN TURNS RIGHT INTO R34 THEN TURNS LEFT		O ALLEN STREET THEN TURNS LEFT INTO N11 THEN TURNS IN ONTO R69 THEN TURNS RIGHT INTO R618 TO NONGOMA TAXI
12.13		89248 - NEWCASTLE TO PAULPIETERSBURG		
				O ALLEN THEN TURNS LEFT INTO N11 THEN TURN LEFT INTO INTO DUMBE TAXI RANK IN PAUL PIETERSBURG AND RETURN.
12.14	2202BQ2202BQ00	189240 - UTRECHT TO NEWCASTLE		
		AXI RANK INTO R34 THEN INTO MR483 THEN INTO N REET TAXI RANK IN NEWCASTLE.	111 THEN INTO	ALLEN STREET THEN RIGHT INTO VOORTREKKER STREET THEN
12.15	2202BQ2207GY10	189245 - NEWCASTLE TO NQUTHU		
	RIGHT INTO MR48	3 THEN TURNS RIGHT INTO R34 ONTO NKANDE ROA		O ALLEN STREET THEN TURNS LEFT INTO N11 THEN TURNS J TAXI RANK AND RETURN.
12.16	FROM NEWCASTL			GHT INTO ALLEN STREET THEN TURN LEFT INTO N11 THEN TURN
		3 THEN TURN RIGHT INTO R34 THEN TO THE TAXI R		



	Department: Transport		GAZETTE LGKZNG10-2023-JUN			
	Province of KwaZulu-Natal		REGION: ALL			
I)	Application Number: APP0157184	2)	Gazette Number: LGKZNG10-2023-JUN			
3)	Applicant: TC ZINCUME ID NO. 4905230608081 Association: DURBAN LONG DISTANCE TAXI ASSOCIATION	4)	Applicant Address: SUITE 32 UMNGENI CENTRE 273 UMNGEINI ROAD DURBAN 4001			
5)	Existing Licence Holder: NOT APPLICABLE ID NO. NOT APPLICABLE	6)	Existing Licence Holder Address: NOT APPLICABLE			
7)	Type of application: NEW OPERATING LICENCE	8)	Operating Licence Number: NOTAVAILABLE			
9)	Vehicle Type: MINIBUS	10)	1 X 15 (SEATED) + 0 (STANDING)			
1) 2.1	Region: DURBAN CENTRAL 21004R11008Z10049758 - DURBAN TO JOHANNESBURG					
2.1	FROM APPROVED TAXI RANK IN DURBAN TO WANDERERS STREET, JOH	ANNESBUR	RG TO PARK CITY TAXI RANK NO. 2 DIRECT AND RETURN.			
	ROUTE: FROM CRABBE STREET / OSBORNE STREET TAXI RANK INTO FI ALONG N3 BY PASSING PIETERMARTIZBURG, HARRISMITH TO M2 WEST TROY STREET, PLAIN STREET, WANDERERS STREET, TO WANDERERS	JOHANNES	SBURG, INTO AND ALONG HARROW ROAD, ANDERSON STREET,			
	RETURN TRIP.					
	ROUTE: FROM WANDERERS STREET TAXI RANK INTO PLAIN STREET, TF AND ALONG M2 EAST, INTO AND ALONG N3 PASSING HARRISMITH, AND LEFT INTO ALBERT STREET, UMGENI ROAD INTO CRABBE STREET / OSE	PIETERMA	RITZBURG TO DURBAN, INTO OLD DUTCH ROAD, ALICE STREET,			
2.2	21004R21004R00049732 - DURBAN TO KRANSKOP FROM CARTWRIGHT FLATS TAXI RANK, INTO UMGENI ROAD TURN INTO N2 INTO AND ALONG R74 BY PASSING STANGER TO KRANSKOP, RIGHT					
	FROM KRANSKOP TAXI RANK, INTO MAIN ROAD, INTO AND ALONG R74 E ALONG M4 TO DURBAN, RIGHT INTO ARGYLE ROAD, LEFT INTO UMGENI INTO ALICE STREET, LEFT INTO ALBERT STREET TO CARTWRIGHT FLAT	ROAD, RIG	HT INTO LEOPOLD STREET, RIGHT INTO WARWICK AVENUE, RIGH			
2.3	21004R21004R00049746 - DURBAN TO MANGUZA FROM APPROVED TAXI RANKS IN DURBAN TO APPROVED TAXI RANKS IN MANGUZA DIRECT AND RETURN.					
	FROM CARTWRIGHT FLATS TAXI RANK INTO UMGENI ROAD TURN INTO ARGYLE ROAD AND JOIN M4 PROCEED TO N2 AT BALLITO, INTO AND ALONG N2, INTO AND ALONG R38, INTO AND ALONG R38 BY PASSING JOZINI INTO AND ALONG R22 TO KWANGWANASE, INTO MAIN ROAD KWANGWANASE TO KWANGWANASE TAXI RANK AND RETURN.					
	RETURN					
	FROM KWANGWANASE TAXI RANK INTO MAIN ROAD, INTO AND ALONG F BALLITO, PROCEED ALONG M4 TO DURBAN, RIGHT INTO ARGYLE STREE WARWICK AVENUE, RIGHT INTO ALICE STREET, LEFT INTO ALBERT STR	ET, LEFT IN	TO UMGENI ROAD, RIGHT INTO LEOPOLD STREET, RIGHT INTO			
12.4	21004R21004R00049751 - DURBAN TO PONGOLA APPROVED TAXI RANKS IN DURBAN TO APPROVED TAXI RANKS IN PONGOLA DIRECT AND RETURN.					
	FROM CARTWRIGHT FLATS TAXI RANK, INTO UMGENI ROAD, INTO ARGYLE ROAD JOIN M4 PROCEED TO N2 AT BALLITO, INTO AND ALONG N2 TO PONGOLA, TURNING INTO PONGOLA TAXI RANK AND RETURN.					
	RETURN					
	FROM PONGOLA TAXI RANK, INTO AND ALONG N2, JOIN M4 AT BALLITO,		ALONG M4 TO DURBAN, RIGHT INTO ARGYLE ROAD, LEFT INTO GHT INTO ALICE STREET LEFT INTO ALBERT STREET, INTO			
	CARTWRIGHT FLATS TAXI RANK.	VENUE, RIC				
2.5	CARTWRIGHT FLATS TAXI RANK. 21004R21004R00049757 - DURBAN TO FICKSBURG FROM APPROVED TAXI RANK IN DURBAN TO APPROVED TAXI RANK IN F FORWARD TRIP					
12.5	CARTWRIGHT FLATS TAXI RANK. 21004R21004R00049757 - DURBAN TO FICKSBURG FROM APPROVED TAXI RANK IN DURBAN TO APPROVED TAXI RANK IN F	FICKSBURG	DIRECT AND RETURN			
2.5	CARTWRIGHT FLATS TAXI RANK. 21004R21004R00049757 - DURBAN TO FICKSBURG FROM APPROVED TAXI RANK IN DURBAN TO APPROVED TAXI RANK IN F FORWARD TRIP ROUTE: FROM CARTWRIGHT FLATS TAXI RANK INTO AND ALONG UMGE HARRISMITH INTO AND ALONG R712, INTO AND ALONG R711 VIA FOURI	FICKSBURG	DIRECT AND RETURN			
12.5	CARTWRIGHT FLATS TAXI RANK. 21004R21004R00049757 - DURBAN TO FICKSBURG FROM APPROVED TAXI RANK IN DURBAN TO APPROVED TAXI RANK IN F FORWARD TRIP ROUTE: FROM CARTWRIGHT FLATS TAXI RANK INTO AND ALONG UMGE HARRISMITH INTO AND ALONG R712, INTO AND ALONG R711 VIA FOURI AND ALONG TOORN STREET TO TAXI RANK IN FICKSBURG AND RETURN	FICKSBURG INI ROAD RI ESBERG, IN N. T, INTO MC	DIRECT AND RETURN IGHT INTO AND ALONG LEOPOLD STREET INTO AND ALONG N3 TO ITO AND ALONG R26 TO FICKSBURG, INTO MC CABE STREET, INTO CABE STREET INTO AND ALONG R26, INTO AND ALONG R711 VIA			
2.5	CARTWRIGHT FLATS TAXI RANK. 21004R21004R00049757 - DURBAN TO FICKSBURG FROM APPROVED TAXI RANK IN DURBAN TO APPROVED TAXI RANK IN F FORWARD TRIP ROUTE: FROM CARTWRIGHT FLATS TAXI RANK INTO AND ALONG UMGE HARRISMITH INTO AND ALONG R712, INTO AND ALONG R711 VIA FOURI AND ALONG TOORN STREET TO TAXI RANK IN FICKSBURG AND RETURN RETURN TRIP. ROUTE: FROM FICKSBURG TAXI RANK INTO AND ALONG TOORN STREET FICKSBURG, INTO AND ALONG R712 TO HARRISMITH INTO AND ALONG 1	FICKSBURG ENI ROAD RI ESBERG, IN N. T, INTO MC N3 TO DURI PASSENGE WWN INTO A	DIRECT AND RETURN GHT INTO AND ALONG LEOPOLD STREET INTO AND ALONG N3 TO ITO AND ALONG R26 TO FICKSBURG, INTO MC CABE STREET, INTO CABE STREET INTO AND ALONG R26, INTO AND ALONG R711 VIA BAN, INTO OLD DUTCH ROAD, ALICE STREET, LEFT INTO ALBERT ERS ONLY): ND ALONG OLD MAIN ROAD RIGHT INTO CROMPTON STREET TO			
	CARTWRIGHT FLATS TAXI RANK. 21004R21004R00049757 - DURBAN TO FICKSBURG FROM APPROVED TAXI RANK IN DURBAN TO APPROVED TAXI RANK IN F FORWARD TRIP ROUTE: FROM CARTWRIGHT FLATS TAXI RANK INTO AND ALONG UMGE HARRISMITH INTO AND ALONG R712, INTO AND ALONG R711 VIA FOURI AND ALONG TOORN STREET TO TAXI RANK INTO AND ALONG TOORN STREET RETURN TRIP. ROUTE: FROM FICKSBURG TAXI RANK INTO AND ALONG TOORN STREET FICKSBURG, INTO AND ALONG R712 TO HARRISMITH INTO AND ALONG T STREET, INTO CARTWRIGHT FLATS TAXI RANK. ALTERNATIVELY: VIA PINETOWN ON RETURN TRIPS TO DURBAN (DROP FROM FICKSBURG TAXI RANKTO ANI ALONG M13 TO PINETO M13, JOIN N3 AT PARADISE VALLEY INTO AND ALONG N3 TO DURBAN, IN CARTWRIGHT FLATS TAXI RANK.	FICKSBURG ESBERG, IN N. T, INTO MC N3 TO DURI PASSENGE WIN INTO ALD DU	E DIRECT AND RETURN IGHT INTO AND ALONG LEOPOLD STREET INTO AND ALONG N3 TO ITO AND ALONG R26 TO FICKSBURG, INTO MC CABE STREET, INTO CABE STREET INTO AND ALONG R26, INTO AND ALONG R711 VIA BAN, INTO OLD DUTCH ROAD, ALICE STREET, LEFT INTO ALBERT ERS ONLY): IND ALONG OLD MAIN ROAD RIGHT INTO CROMPTON STREET TO JTCH ROAD, ALICE STREET LEFT INTO ALBERT STREET TO			
12.5	CARTWRIGHT FLATS TAXI RANK. 21004R21004R00049757 - DURBAN TO FICKSBURG FROM APPROVED TAXI RANK IN DURBAN TO APPROVED TAXI RANK IN F FORWARD TRIP ROUTE: FROM CARTWRIGHT FLATS TAXI RANK INTO AND ALONG UMGE HARRISMITH INTO AND ALONG R712, INTO AND ALONG R711 VIA FOURI AND ALONG TOORN STREET TO TAXI RANK INTO AND ALONG R711 VIA FOURI AND ALONG TOORN STREET TO TAXI RANK INTO AND ALONG TOORN STREET FICKSBURG, INTO AND ALONG R712 TO HARRISMITH INTO AND ALONG TO STREET, INTO AND ALONG R712 TO HARRISMITH INTO AND ALONG N STREET, INTO CARTWRIGHT FLATS TAXI RANK. ALTERNATIVELY: VIA PINETOWN ON RETURN TRIPS TO DURBAN (DROP FROM FICKSBURG TAXI RANKTO N3 INTO AND ALONG M13 TO PINETO M13, JOIN N3 AT PARADISE VALLEY INTO AND ALONG N3 TO DURBAN, IN CARTWRIGHT FLATS TAXI RANK. NO PASSENGERS TO BE PICKED UP IN PINETOWN. 21004R21004R00049761 - CHARTER SERVICE:	FICKSBURG INI ROAD RI ESBERG, IN N. T, INTO MC N3 TO DURI PASSENGE WYN INTO A ITO OLD DU G UP OR SET FIRST AVE	EDIRECT AND RETURN GHT INTO AND ALONG LEOPOLD STREET INTO AND ALONG N3 TO ITO AND ALONG R26 TO FICKSBURG, INTO MC CABE STREET, INTO CABE STREET INTO AND ALONG R26, INTO AND ALONG R711 VIA BAN, INTO OLD DUTCH ROAD, ALICE STREET, LEFT INTO ALBERT ERS ONLY): ND ALONG OLD MAIN ROAD RIGHT INTO CROMPTON STREET TO JTCH ROAD, ALICE STREET LEFT INTO ALBERT STREET TO ITING DOWN OF PASSENGERS EN ROUTE. NUE / STAMFORDHILL ROAD INTO ARGYLE ROAD JOIN M4			

		transport	GAZETTE	
22		Department:	LGKZNG10-2023-JUN	
		Transport		
	AUR AUR	Province of KwaZulu-Nata		
12.8		0049739 - DURBAN TO LADYSMITH/ EN		
			STREET INTO FIRST AVENUE, JOIN EPSOME ROAD, UMGENI ROAD INTO LEOPOLD STREET, JO IT COLENSO JOIN N11 INTO LADYSMITH AND TURN AT QUEEN STREET TO LADYSMITH TAXI RA	
			INTO N11, INTO AND ALONG R103, JOIN N3 AT COLENSO, INTO AND ALONG N3 TO DURBAN, INT IT STREET, UMGENI ROAD TO CRABBE STREET TAXI RANK.	го
12.9			/ED TAXI RANK IN MANDINI DIRECT AND RETURN	
	ALONG N2 UNTI		UMGENI ROAD TURN INTO ARGYLE ROAD AND JOIN M4 PROCEED TO N2 AT BALLITO, INTO AN ARNALL TO R102, INTO AND ALONG R102 TO R258 INTO MANDINI, INTO AND ALONG MAIN ROAE AXI RANK AND RETURN.	
	RETURN TRIP.			
	ALONG R245, IN	ITO N2, JOIN M4 AT BALLITO, PROCEE	MAIN ROAD FROM AMATIKULU, INTO R258, INTO AND ALONG R102 VIA DARNALL INTO AND D ALONG M4 TO DURBAN, RIGHT INTO ARGYLE ROAD, LEFT INTO UMGENI ROAD, RIGHT INTO RIGHT INTO ALICE STREET, LEFT INTO ALBERT STREET TO CARTWRIGHT FLATS TAXI RANK.	
12.10	21004R2100F51	0049737 - DURBAN TO NEWCASTLE		
	ALONG N3 AND		STREET, INTO FIRST AVENUE INTO EPSOME ROAD AND TURN INTO LEOPOLD STREET, INTO AI O AND ALONG R103, INTO AND ALONG N11 TO NEWCASTLE, TURN INTO ALLEN STREET, INTO 'CASTLE TAXI RANK AND RETURN.	ND
			STREET, INTO KIRKLAND STREET, INTO ALLEN STREET, INTO AND ALONG N11, INTO AND ALOI DURBAN, INTO OLD DUTCH ROAD, ALICE STREET	NG
12.11			/ED TAXI RANK IN STANGER DIRECT AND RE TURN	
			UMGENI ROAD TURN INTO ARGYLE ROAD AND JOIN M4, INTO AND ALONG M4, INTO R214 VIA CHIEF ALBERT LUTHULI STREET INTO BALCOMBE ROAD TO KWA DUKUZA/STANGER TAXI RANK	<
	RETURN TRIP.			
	INTO R214 VIA U	JMHLALI , INTO AND ALONG M4 TO DU	NTO BALCOMBE ROAD, INTO CHIEF ALBERT LUTHULI STREET, JOIN THE R102 VIA SHAKASKRA. IRBAN, INTO ARGYLE ROAD, LEFT INTO UMGENI ROAD, RIGHT INTO LEOPOLD STREET, RIGHT LEFT INTO ALBERT STREET, INTO CARTWRIGHT FLATS TAXI RANK.	AL,
12.12		0049749 - DURBAN TO MKUZE ED TAXI RANK IN DURBAN TO APPRO\	/ED TAXI RANK IN MKUZE DIRECT AND RETURN.	
			ROAD TURN INTO ARGYLE ROAD AND JOIN M4 PROCEED TO N2 AT BALLITO, INTO AND ALONG NUE TO MKUZE TAXI RANK AND RETURN.	G
	RETURN			
	RIGHT INTO AR		MAIN ROAD, INTO AND ALONG N2, JOIN M4 AT BALLITO, PROCEED ALONG M4 TO DURBAN, D, RIGHT INTO LEOPOLD STREET, RIGHT INTO WARWICK AVENUE, RIGHT INTO ALICE STREET, TAXI RANK.	
12.13		0049743 - DURBAN TO MELMOTH ED TAXI RANKS IN DURBAN TO APPRO	OVED TAXI RANK IN MELMOTH DIRECT AND RETURN.	
			RNE, INTO FIRST AVENUE / STAMFORDHILL ROAD INTO ARGYLE ROAD JOIN M4 PROCEED TO ALONG R66 TO MELMOTH, INTO AND VICTORIA STREET TO MELMOTH TAXI RANK AND RETURN	
	RETURN			
	DURBAN, RIGHT	T INTO ARGYLE ROAD, LEFT INTO UMO	, INTO AND ALONG R66, INTO AND ALONG N2, JOIN M4 AT BALLITO; PROCEED ALONG M4 TO SENI ROAD, RIGHT INTO LEOPOLD STREET, RIGHT IN TO WARWICK AVENUE, RIGHT INTO ALIC ROAD TO CRABBE STREET TAXI RANK.	E
12.14	21004R22071P1	0049740 - DURBAN TO GINGINDLOVU		
			/ED TAXI RANK IN GINGINDLOVU DIRECT AND RETURN	
	ROAD JOIN M4 I	PROCEED TO N2 AT BALLITO, PROCE	I RANK, INTO OSBORNE STREET, INTO FIRST AVENUE / STAMFORDHILL ROAD INTO ARGYLE ED ALONG THE N2 TO R258, INTO AND ALONG R258, INTO AND ALONG ROAD R102 TO MAIN REET TO GINGINDLOVU TAXI RANK AND RETURN.	
	BALLITO, PROC	EED ALONG M4 TO DURBAN, RIGHT IN	IK INTO MAIN STREET, INTO AND ALONG R102, INTO AND ALONG R258, INTO N2, JOIN M4 AT ITO ARGYLE ROAD, LEFT INTO UMGENI ROAD, RIGHT INTO LEOPOLD STREET, RIGHT INTO I INTO ALBERT STREET, INTO UMGENI ROAD TO CRABBE STREET TAXI RANK.	

		transport	GAZETTE
2		Department:	
		Transport	REGION: ALL
	SURVEY SAUE	Province of KwaZulu-Natal	REGION. ALL
12.15			KI RANK IN MTUBATUBA DIRECT AND RETURN
	PROCEED TO N	2 AT BALLITO, INTO AND ALONG N2 TO BHOB	ORNE STREET INTO FIRST AVENUE / STAMFORDHILL ROAD INTO ARGYLE ROAD JOIN M4 OZA ROAD (MTUBATUBA) INTO AND ALONG BHOBOZA ROAD, INTO AND ALONG O AND ALONG NYATHI ROAD TO MTUBATUBA TAXI RANK AND RETURN.
	RETURN TRIP.		
	INTO AND ALON INTO UMGENI R	IG BHOBOZA ROAD, INTO AND ALONG N2, JO	ATHI ROAD, INTO AND ALONG JOHN ROSS ROAD, INTO AND ALONG RIVERVIEW ROAD, IN M4 AT BALLITO, PROCEED ALONG M4 TO DURBAN, RIGHT INTO ARGYLE ROAD, LEFT NTO WARWICK AVENUE, RIGHT INTO ALICE STREET, LEFT INTO ALBERT STREET,
12.16		049752 - DURBAN TO NONGOMA ED TAXI RANK IN DURBAN TO APPROVED TA)	KI RANK IN NONGOMA .
	FORWARD TRIP	'.	
	M4 PROCEED TO		)RNE STREET, INTO FIRST AVENUE / STAMFORDHILL ROAD INTO ARGYLE ROAD AND JOIN :6, INTO AND ALONG R66 BY PASSING ESHOWE, INTO AND ALONG R34, TURN TO R66 TO ND RETURN.
	RETURN TRIP.		
	AND ALONG N2,	, JOIN M4 AT BALLITO, PROCEED ALONG M4 T	SSING ULUNDI, INTO AND ALONG R34, INTO AND ALONG R66 BY PASSING ESHOWE, INTO O DURBAN, RIGHT INTO ARGYLE ROAD, LEFT INTO UMGENI ROAD, RIGHT INTO LEOPOLD STREET, LEFT INTO ALBERT STREET, UMGENI ROAD, TO CRABBE STREET TAXI RANK.
12.17	21004R2207BP1	0049733 - DURBAN TO DUNDEE	
	N3 AND PROCE		, INTO FIRST AVENUE JOIN EPSOME ROAD, UMGENI ROAD INTO LEOPOLD STREET JOIN R103, JOIN N11 PROCEED TO R692 TO DUNDEE INTO AND ALONG R68, INTO DUNDEE ) RETURN.
			NTO AND ALONG R692, INTO AND ALONG N11, INTO AND ALONG R103, JOIN N3 AT DAD, ALICE STREET, LEFT INTO ALBERT STREET, UMGENI ROAD TO CRABBE STREET
12.18		0049745 - DURBAN TO BABANANGO ED TAXI RANK IN DURBAN TO APPROVED TA〉	KI RANK IN BABANANGO DIRECT AND RETURN.
			TURN INTO ARGYLE ROAD AND JOIN M4 PROCEED TO N2 AT BALLITO, INTO AND ALONG G R68 TO TAXI RANK AT BABANANGO AND RETURN.
	RETURN TRIP		
	INTO ARGYLE R		AND ALONG R66, INTO N2, JOIN M4 AT BALLITO; PROCEED ALONG M4 TO DURBAN, RIGHT LEOPOLD STREET, RIGHT INTO WARWICK AVENUE, RIGHT INTO ALICE STREET, LEFT
12.19		0049756 - DURBAN TO VRYHEID ED TAXI RANK IN DURBAN TO APPROVED TA> 9.	KI RANK IN VRYHEID DIRECT AND RETURN
	BALLITO INTO A		ORNE STREET, INTO FIRST AVENUE, STAMFORDHILL ROAD JOIN M4 PROCEED TO N2 AT O AND ALONG R34 VIA MELMOTH AND CONTINUE TO VRYHEID EAST ON R34 JOIN EID TAXI RANK AND RETURN.
	RETURN TRIP.		
	ALONG R66 VIA UMGENI ROAD,	GINGINDLOVU, INTO AND ALONG N2, JOIN M	NTO STRETCH STREET, INTO R34 WEST, INTO AND ALONG R34 VIA MELMOTH, INTO AND 4 AT BALLITO, PROCEED ALONG M4 TO DURBAN, RIGHT INTO ARGYLE ROAD, LEFT INTO WARWICK AVENUE, RIGHT INTO ALICE STREET, LEFT INTO ALBERT STREET, UMGENI
		RIP IS THE FORWARD TRIP IN REVERSE SAVE	AND EXCEPT WHERE ONE WAY STREETS IN CITY AREAS DO NOT ALLOW THIS TO THAT OF THE FORWARD TRIP AND AS PRESCRIBED BY THE RELEVANT LOCAL
12.20	21004R2207TM1	0049736 - DURBAN TO HLUHLUWE	
	N2 AT BALLITO,		, INTO FIRST AVENUE / STAMFORDHILL ROAD INTO ARGYLE ROAD JOIN M4 PROCEED TO NTO MAIN ROAD HLULUWE, INTO HLULUWE TAXI RANK AND RETURN.
	RIGHT INTO ARC		ONG R22, INTO AND ALONG N2, JOIN M4 AT BALLITO; PROCEED ALONG M4 TO DURBAN, T INTO LEOPOLD STREET, RIGHT INTO WARWICK AVENUE, RIGHT INTO ALICE STREET, E STREET TAXI RANK
12.21	21004R2207W31	10049734 - DURBAN TO RICHARDS BAY	
	N2 AT BALLITO,		, INTO FIRST AVENUE / STAMFORDHILL ROAD INTO ARGYLE ROAD JOIN M4 PROCEED TO NG R34 (JOHN ROSS HIGHWAY), INTO AND ALONG BULLION ROAD, INTO KRUGER RAND
	ALONG N2, JOIN	M4 AT BALLITO, PROCEED ALONG M4 TO DU	), INTO AND ALONG BULLION ROAD, ALONG R34 (JOHN ROSS HIGHWAY), INTO AND JRBAN, RIGHT INTO ARGYLE ROAD, LEFT INTO UMGENI ROAD, RIGHT INTO LEOPOLD STREET, LEFT INTO ALBERT STREET, INTO UMGENI ROAD INTO CRABBE STREET TAXI

		transport		GAZETTE
2		Department:		LGKZNG10-2023-JUN
		Transport		REGION: ALL
	SUSTAILUE SUS	Province of KwaZulu-Natal		REGION. ALL
12.22		0049741 - DURBAN TO EMPANGENI ED TAXI RANK IN DURBAN TO APPROVE	D TAXI RANKS IN EMPANGENI DIRECT AND RET	URN.
	N2 AT BALLITO,		ALONG R66 BY PASSING GINGINDLOVU, INTO A	DAD INTO ARGYLE ROAD JOIN M4 PROCEED TO ALONG R102 TO EMPANGENI, LEFT INTO AND
	RETURN			
	AND ALONG N2	, JOIN M4 AT BALLITO, PROCEED ALONG		D ALONG R66 BY PASSING GINGINDLOVU, INTO EFT INTO UMGENI ROAD, RIGHT INTO LEOPOLD O UMGENI ROAD TO CRABBE STREET TAXI
	N2 AT BALLITO,		ALONG R66 BY PASSING GINGINDLOVU INTO A	DAD INTO ARGYLE ROAD JOIN M4 PROCEED TO IND ALONG R102, INTO AND ALONG TANNER
	RETURN			
	N2, JOIN M4 AT INTO WARWICK	BALLITO, PROCEED ALONG M4 TO DUR AVENUE, RIGHT INTO ALICE STREET, L	NNER ROAD, INTO AND ALONG R102, INTO AND BAN, RIGHT INTO ARGYLE ROAD, INTO UMGENI EFT INTO ALBERT STREET, INTO UMGENI ROAD	ROAD, RIGHT INTO LEOPOLD STREET, RIGHT
12.23		10049760 - DURBAN TO WELKOM.		
	HARRISMITH, IN	TO AND ALONG N5 VIA BETHLEHEM, SE	ND ALONG UMGENI ROAD, RIGHT INTO AND ALC ENEKAL, INTO AND ALONG R70 VIA VENTERSBEI I ROAD TO TAXI RANK IN WELKOM AND RETURN	
	RETURN TRIP.			
	AND ALONG R7	0 VIA VENTERSBERG, INTO AND ALONG	/ MOTHUSI ROAD, INTO AND ALONG POWER RC N5 VIA SENEKAL AND BETHLEHEM, INTO HARR STREET, INTO CARTWRIGHT FLATS TAXI RANK.	RISMITH, INTO AND ALONG N3 TO DURBAN, INTO
	ALTERNATIVEL	Y: VIA PINETOWN ON RETURN TRIPS TO	DURBAN (DROP PASSENGERS ONLY).	
			TOWN INTO AND ALONG OLD MAIN ROAD RIGH ITO OLD DUTCH ROAD, ALICE STREET TO CART	T INTO CROMPTON STREET TO M13, JOIN N3 AT WRIGHT FLATS TAXI RANK.
	NO PASSENGER NB: RETURN JO	RS TO BE PICKED UP IN PINETOWN. DURNEY		
	THE RETURN TH	RIP IS THE FORWARD TRIP IN REVERSE	SAVE AND EXCEPT WHERE ONE WAY STREETS TO THAT OF THE FORWARD TRIP AND AS PRES	S IN CITY AREAS DO NOT ALLOW THIS WHER SCRIBED BY THE RELEVANT LOCAL AUTHORITY.
12.24			D TAXI RANK IN QWAQWA DIRECT AND RETURN	N
			ND ALONG UMGENI ROAD, INTO AND ALONG LE ID ALONG R57 TO PHUTHADITJABA INTO AND AI	OPOLD STREET, INTO AND ALONG N3 TO LONG MAMPOI STREET TO QWAQWA TAXI RANK
	<b>ALTERNATIVEL</b>	YINTO AND ALONG N3 TO R74, INTO A T TO QWAQWA TAXI RANK AND RETUR	AND ALONG R74, TO R712, INTO AND ALONG R7 N.	12, INTO AND ALONG R57 TO PHUTHADITJABA,
	RETURN TRIP.			
			MAMPOI STREET, INTO AND ALONG R57, INTO A STREET, LEFT INTO ALBERT STREET, INTO CAI	
		Y: VIA PINETOWN ON RETURN TRIPS TO		
	M13, JOIN N3 AT CARTWRIGHT F		M13 TO PINETOWN INTO AND ALONG OLD MAIN 33 TO DURBAN INTO OLD DUTCH ROAD, ALICE S	
12.25	FROM CRABBE		REET, INTO FIRST AVENUE / STAMFORDHILL RO	
	ALONG R66 TO	ULUNDI, INTO PRINCESS MAGOGO STR	R66, INTO AND ALONG R66 BY PASSING ESHOW EET TO ULUNDI TAXI RANK AND RETURN.	
	ESHOWE, INTO INTO LEOPOLD STREET TAXI R	AND ALONG N2, JOIN M4 AT BALLITO, P STREET, RIGHT INTO WARWICK AVENU ANK.	REET, INTO AND ALONG R66, INTO AND ALONG R ROCEED ALONG M4 TO DURBAN, RIGHT INTO A E, RIGHT INTO ALICE STREET, LEFT INTO ALBEI	RGYLE ROAD, LEFT INTO UMGENI ROAD, RIGHT
12.26		0053699 - DURBAN TO GINGINDLOVU		
			D TAXI RANK IN GINGINDLOVU DIRECT AND RE	
	PROCEED TO N		DRNE STREET, INTO FIRST AVENUE/STAMFORD 2 TO R258, INTO AND ALONG R258, INTO AND AL NGINDLOVU TAXI RANK AND RETURN.	
	RETURN TRIP.			
	DURBAN, RIGHT		REET, INTO AND ALONG R258, INTO N2, JOIN M4 NI ROAD, RIGHT INTO LEOPOLD STREET, RIGH AD TO CRABBE STREET TAXI RANK.	

		transport		GAZETTE
02		Department:		LGKZNG10-2023-JUN
		Transport		
	ADDIALON SALIS	Province of KwaZulu-Natal		REGION: ALL
12.27		0049748 - DURBAN TO ESHOWE ED TAXI RANK IN DURBAN TO APPROVE	D TAXI RANK IN ESHOWE DIRECT AND RETUR	N.
	PROCEED TO N		NE STREET INTO FIRST AVENUE / STAMFORDH R66, INTO AND ALONG R66, TO ESHOWE, INT( I.	
	RETURN			
	BALLITO, PROCI	EED ALONG M4 TO DURBAN, RIGHT INT	O AND ALONG JOHN ROSS HIGHWAY, INTO AN O ARGYLE ROAD, LEFT INTO UMGENI ROAD, R NTO ALBERT STREET, UMGENI ROAD TO CRAB	
12.28	KZPRERC27280	38 - DURBAN TO STANDERTON.		
	STREET), INTO I INTO LYELL STR MBEKI DRIVE, IN	N3, PASS MOOI RIVER OFF RAMP AND T REET, LYELL STREET BECOMES N11, PA		
	RETURN ROUTE			
	TAMBO STREET MENTIONED BE	, LEFT TO N11 OFF RAMP AND TURN LE	D, INTO JOHANNES NKOSI (ALICE STREET), LE	OFF RAMP AND LEFT TO N3, PASS ALL PLACES
12.29	KZPRERC27282	83 - DURBAN TO WITBANK.		
	STREET), INTO I INTO LYELL STR	N3, PASS MOOI RIVER OFF RAMP AND T REET, LYELL STREET BECOMING N11, PA	URN RIGHT TO R103, PASS COLENSO, PASS R ASS LADYSMITH, PASS NEWCASTLE, PASS CH	MES INGUCE, RIGHT DAVID WEBSTER (LEOPOLD ROOSBOM OFF RAMP AND TURN RIGHT TO N11, IARLESTOWN, PASS VOLKSRUST, PASS TO BEAUTY AVENUE, TO DUVAN TAXI RANK IN
	RETURN ROUTE			
	AND LEFT TO R	103, PASS ROOSBOM AND COLENSO OF	Y STREET, LEFT TO R544, RIGHT TO M35, LEFT FF RAMP AND LEFT TO N3, LEFT TO OLD DUTC MNGENI ROAD, LEFT TO CRABBE STREET TAX	H ROAD, INTO JOHANNES NKOSI (ALICE
12.30	KZPRERC27285	77 - DURBAN TO VEREENIGING		
	STREET), INTO I	N3, PASS PIETERMARITZBURG, PASS M	ENUE, BECOMES EPSOM ROAD, WHICH BECON OOI RIVER, PASS HARRISMITH, PASS WARDEN TO VEREENIGING TAXI RANK (RS022) AND RE	
	RETURN ROUTE	:		
		EFT TO OLD DUTCH ROAD, INTO JOHAN		L ABOVE MENTIONED PLACES THAT ARE ON THE (ALBERT STREET), INTO UMGENI ROAD, LEFT TO

K		transport		GAZETTE
2		Department:		•••==••=
2		Transport		LGKZNG10-2023-JUN
	AND AND A	Province of KwaZulu-Natal		REGION: ALL
1)	Application Nur	nber: APP0157186	2)	Gazette Number: LGKZNG10-2023-JUN
3)	Applicant: L CE ID NO. 78040560 Association: NE		4)	Applicant Address: 10 TRENANCE PARK DRIVE PHOENIX 4068
5)	Existing Licence ID NO. 62100458	e Holder: BEKEZELA SIMON BHENGU 867081	6)	Existing Licence Holder Address: 212 INANDA GLEBE DURBAN KWA ZULU NATAL 4032
7)	Type of applicat	tion: NORMAL TRANSFER	8)	Operating Licence Number: LGKZN1403000169
9)	Vehicle Type: M	IINIBUS	10)	1 X 15 (SEATED) + 0 (STANDING)
11)	Region: GREAT	ERNORTH		
12.1		0049225 - BESTER TO KWA-MASHU		
		THE ABOVE ROUTES TO THE FOLLWING DESTINATIONS BE		
		ZUMA ACCESS ROAD, RIGHT INTO THE ON-RAMP TO THE		, ALONG KING BHEKUZULU ROAD, LEFT INTO ITHENDELE DRIVE, HT INTO BESTER'S TAXI RANK AND RETURN ALONG THE SAME
	2.2. KWAMASHU	I CROSS ROADS		
		HT INTO MALANDELA ROAD, AND PROCEED TURNING RIG		ALONG M25 ON-RAMP, INTO M25, LEFT INTO MALANDELA ROAD KWAMASHU CROSSROADS TAXI RANK AND RETURN ALONG THE
	2.3.KWAMASHU	STATION		
	FROM ANY OF T	THE INNER CIRCLE ROUTES ABOVE INTO ITHENDELE ROAD	D INTO:	
		AD, PROCEED ALONG NYALA ROAD, RIGHT INTO BHEJANE WAMASHU TAXI RANK AND RETURN ALONG THE SAME RO		
	ROUTE IN REVE	RSE.	AND PRC	DCEED TO KWAMASHU TAXI RANK AND RETURN ALONG THE SAME
12.2		10049229 - DURBAN METRO TO INANDA		
	5.1.SOLDIER'S V			
		E M25, INTO NTUZUMA ACCESS ROAD OFF-RAMP, LEFT IN		SENI ROAD, ACROSS CONNAUGHT BRIDGE, INTO NORTH COAST ZUMA ACCESS ROAD AND PROCEED ALONG ANY OF THE INNER
	5.2. SOLDIER'S	WAY TAXI RANK		
	ONTO THE N2, A			ET, INTO CANONGATE ROAD, INTO THE WESTERN FREEWAY (N3), ROAD OFF-RAMP, LEFT INTO NTUZUMA ACCESS ROAD AND
	5.3. CENTENARY	Y ROAD TAXI RANK		
	COAST ROAD, II	ARY ROAD TAXI RANK, INTO MARKET ROAD, LEFT INTO AL NTO THE M25, INTO NTUZUMA ACCESS ROAD OFF-RAMP, I ROUTES IN REVERSE.	ICE STRE LEFT INT	EET, LEFT INTO ALBERT STREET, INTO UMGENI ROAD, INTO NORTH O NTUZUMA ACCESS ROAD, AND PROCEED ALONG ANY OF THE
	5.4. CENTENAR	Y ROAD TAXI RANK		
	INTO THE N2, AI	ARY TAXI RANK, INTO MARKET ROAD, RIGHT INTO LEOPOL LONG THE N2, INTO KWAMASHU HIGHWAY (M25), INTO NTU 4G ANY OF THE INNER ROUTES IN REVERSE.	.D STREE JZUMA A	ET, INTO CANONGATE ROAD, INTO THE WESTERN FREEWAY (N3), CCESS ROAD OFF-RAMP, LEFT INTO NTUZUMA ACCESS ROAD AND
12.3	2202HT2206OB0	0049224 - INANDA NU TO INANDA-GLEBE		
	C, SOWETO & IN BHEKUZULU RC PARALLEL TO S ROAD AND THE KING BHEKUZUI UNNAMED ROAJ SANDLWANA DF PROCEED TURN ACCESS ROAD LEFT INTO SANI RIGHT INTO SOI M25 'D. FROI INTO ACCESS R	JANDA GLEBE A. FROM A TAXI RANK CORNER OF KING BHE JAD, TURN RIGHT PROCEEDING ALONG KING BHEKUZULU OWETO, PROCEED UNTIL INTERSECTION WITH KING BHEI ROAD TO INANDA NEWTOWN "A". "B. FROM THE RANK IN (LU ROAD, RIGHT INTO KING BHEKUZULU ROAD, LEFT INTO D UNTIL INTERSECTION WITH SOWETO GROVE, LEFT INTO RIVE INTO SIYAYA ROAD, LEFT INTO KING BHEKUZULU RO NING LEFT INTO PHAPHAMA AVENUE, TURN RIGHT INTO M TO "NEWTOWN "A", TURN RIGHT INTO KING BHEKUZULU RO DLWANA DRIVE, ALONG SANDLWANA DRIVE, INTO SIYAYA MLANDELA DRIVE, RIGHT INTO AN UNNAMED ROAD, LEFT M A TAXI RANK CORNER OF KING BHEKUZULU ROAD AND	EKUZULU ROAD, T (UZULU I 1) ABOVI 0 UNNAM 0 SOWET AD, RIGH 25 "C. OAD, RIG ROAD, R ROAD, R INTO ITH ACCESS ALK, RIG	ATION ROUTE 1 1. INNER CIRCLE ROUTES WITHIN NEWTOWN A, B, & I ROAD AND AN ACCESS ROAD TO NEWTOWN "A", LEFT INTO KING URN LEFT BEFORE THE MARKET, PROCEED ALONG THIS ROAD ROAD, PROCEED TO THE RANK CORNER OF KING BHEKUZULU E, LEFT INTO KING BHEKUZULU ROAD, PROCEED TURN LEFT "INTO ED ROAD TO INANDA GLEBE. TURN LEFT AND PROCEED ALONG AN O GROVE, TURN RIGHT INTO KING BHEKUZULU DRIVE, ALONG IT INTO KHUPHUKA GROVE, LEFT INTO PHAPHAMA AVENUE, FROM THE RANK CORNER OF KING BHEKUZULU ROAD AND THE SHT INTO KING BHEKUZULU ROAD, LEFT INTO SINAMUVA DRIVE, IENDELE DRIVE, LEFT INTO NTUZUMA ACCESS ROAD, RIGHT INTO ROAD TO "NEWTOWN "A", RIGHT INTO KING BHEKUZULU ROAD, HT INTO MASICEBE WAY AND PROCEED TURNING LEFT INTO ANAD DRIVE AND PROCEED AS PER ROUTE (B) ABOVE.

		<b>transport</b> Department: Transport Province of KwaZulu-Natal	GAZETTE LGKZNG10-2023-JUN REGION: ALL
12.4	2206OA21004R0	0049226 - NEWTOWN TO DURBAN METRO	
	3. FROM ANY OF 3.1. OLD NORTH	THE INNER CIRCLE ROUTE ABOVE TO DURB	N (AND RETURN AS PER ROUTES IN 5).
		NI ROAD, ALONG UMGENI ROAD INTO SOLDIERS WAY, SOLDIERS WAY TAXI RANK INTO ENTENARY ROAD TAXI RANK.	
	3.2. VIA SPAGHE	TTI JUNCTION.	
	N2 ON RAMP TO RANK.	SPAGHETTI JUNCTION ALONG N3, INTO OLD I	DUTCH ROAD, LEFT INTO CENTENARY ROAD AND PROCEED TO CENTENARY ROAD TAXI
	3.3. VIA POINT.		
		ROAD, ARGYLE ROAD, BRICKHILL ROAD, POIN O QUEENS STREET, RIGHT INTO FIELD STREE	IT ROAD, BAY TERRACE, STANGER STREET, ORDNANCE ROAD, LEFT INTO SOLDIERS T, RIGHT INTO SOLDIER'S WAY TAXI RANK.
		ROM PICKING UP OR SETTING DOWN INTERME ANCE ROAD ON FORWARD AND RETURN JOUI	
12.5	2206OA21004R0	0049228 - INANDA NEWTOWN TO DURBAN MET	RO
	M19, INTO SHEP	STONE ROAD, OLD MAIN ROAD, ESCOM ROAD	ALONG THE M25, RIGHT INTO THE N2, INTO THE M19/ M21 OFF-RAMP, RIGHT INTO THE , SHEPSTONE ROAD, RIGHT INTO CROMPTON STREET, RIGHT INTO OLD MAIN ROAD, TAXI RANK AND RETURN ALONG THE SAME ROUTE IN REVERSE.
	OR		
	ROAD, ALEXAND	DER ROAD TO WESTMED AND RETURN ALONG	AD, HILLCLIMB ROAD, KHAYALAMI ROAD, CIRCUIT ROAD, MALCOLM ROAD, ALBERT ALEXANDER ROAD, LEFT INTO RICHMOND ROAD, INTO OLD MAIN ROAD, RIGHT INTO AND RETURN ALONG THE SAME ROUTE IN REVERSE.

		transport		GAZETTE			
Q		Department:		LGKZNG10-2023-JUN			
		Transport					
	AND	Province of KwaZulu-Natal		REGION: ALL			
1)	Application Nun	<b>iber:</b> APP0157214	2)	Gazette Number: LGKZNG10-2023-JUN			
3)	Applicant: EM X ID NO. 79111253 Association: OS		4)	Applicant Address: P.O BOX 621 NEWCASTLE 2940			
5)	Existing Licence ID NO. 56111009	e Holder: NEP NXUMALO 187089	6)	Existing Licence Holder Address: P.O BOX 13016 OSIZWENI 2952			
7)	Type of applicat	ion: NORMAL TRANSFER	8)	Operating Licence Number: LGKZN0103000375			
9)	Vehicle Type: M	INIBUS	10)	1 X 14 (SEATED) + 0 (STANDING)			
11)	Region: AMAJUI	3A					
12.1	2100F521005B10	047394 - NEWCASTLE TO NONGOMA					
		ILE TAXI RANK, LEFT KIRKLAND, RIGHT ALLEN STRE RANK AND RETURN.	ET, LEFT N11, F	RIGHT MR483, RIGHT R34 LEFT R33 ONTO R69 RIGHT INTO R618 TO			
12.2	2100F52100NE10	047395 - NEWCASTLE TO EMPANGENI					
		ILE TAXI RANK TURN LEFT INTO KIRKLAND STREET, GHT INTO R34, INTO THE TAXI RANK IN EMPANGENI		NTO ALLEN STREET, TURN LEFT INTO N11, TURN RIGHT INTO			
12.3	2100F52100GN1	0047396 - NEWCASTLE TO NQUTHU					
	FROM NEWCAS		ET LEFT N11 RIC	SHT MR483 RIGHT R34 ONTO NKANDE ROAD TO NQUTHU TAXI			
12.4	2100F52100M110	2100F52100M110047397 - NEWCASTLE TO DUMBE					
		ILE TAXI RANK, LEFT KIRKLAND RIGHT ALLEN LEFT I JRG AND RETURN.	N11 LEFT MR48	3 RIGHT R34 LEFT R33 RIGHT DUMBE TAXI RANK IN			
12.5	2100F521004R10	047398 - NEWCASTLE TO VRYHEID					
	FROM NEWCAS	LE TAXI RANK, LEFT INTO KIRKLAND RIGHT ALLEN	STREET LEFT M	IR483 RIGHT R34 LEFT R33 LEFT TO R33 VRYHEID TAXI RANK AND			
12.6	2100F52100H310	047399 - NEWCASTLE TO DURBAN					
	FROM NEWCAS	ILE TAXI RANK, LEFT KIRKLAND, RIGHT ALLEN STRE NI ROAD DURBAN TAXI RANK AND RETURN.	ET, RIGHT N11,	LEFT N3, LEFT INTO ALICE STREET LEFT INTO ALBERT STREET			
12.7	2202BQ2207BP1	0189241 - NEWCASTLE TO DUNDEE					
	FROM NEWCAS	ILE TAXI RANK, LEFT KIRKLAND, RIGHT ALLEN STRE	ET, RIGHT N11,	LEFT R621 LEFT R68 TO DUNDEE TAXI RANK AND RETURN			
12.8	2100F521003Q10	047401 - NEWCASTLE TO DUNDEE					
	FROM NEWCAS	TLE TAXI RANK, LEFT KIRKLAND RIGHT ALLEN STREE	ET RIGHT N11 L	EFT R621 LEFT R68 TO DUNDEE TAXI RANK AND RETURN.			
12.9	2202BS2100F600	047408 - OSIZWENI TAXI RANK TO UTRECHT TAXI RA	ANK				
	FROM OSIZWEN	I TAXI RANK, RIGHT INTO MR483, LEFT R34, RIGHT T	O UTRECHT TA	XI RANK AND RETURN.			
12.10	2202BS2100F600	047418 - OSIZWENI TOP RANK P209 TO KWA-MDAKA	NE TAXI RANK				
		I TOP RANK P209 ROAD TO KWA-MDAKANE TAXI RAM	NK AND RETUR	N.			
12.11	K2NPR32000882	OL98665 - OSIZWENI TO NEWCASTLE MALL.					
	PICK UP PASSEI			PICK UP PASSENGERS REACH THE PLACE CALLED NINE MILES, ROP UP PASSENGERS, RIGHT TO ALLEN STREET, LEFT TO			

		<b>transport</b> Department: Transport Province of KwaZulu-Natal		GAZETTE LGKZNG10-2023-JUN REGION: ALL
1)	Application Nur	nber: APP0157216	2)	Gazette Number: LGKZNG10-2023-JUN
3)	Applicant: PS N ID NO. 8309275 Association: UN		4)	Applicant Address: LOUROES LOCATION UMZIMKHULU 3297
5)	Existing Licenc ID NO. NOT APP	e Holder: NOT APPLICABLE PLICABLE	6)	Existing Licence Holder Address: NOT APPLICABLE
7)	Type of application	ion: NEW OPERATING LICENCE	8)	Operating Licence Number: NOTAVAILABLE
9)	Vehicle Type: N	INIBUS	10)	1 X 15 (SEATED) + 0 (STANDING)
11)	Region: HARRY	GWALA		
12.1	CLYDESDALE P RIGHT TO RIET TURN LEFT AT I	ROCEED AND PASS IBISI TOWNSHIP PROCEED AND PASS /LEI TAXI RANK AND HOSPITAL THERE ARE DROP-OFF AND	RIETVLE D PICK-UI	IMKULU TAXI RANK TURN RIGHT JOIN R56 PROCEED AND PASS I SECONDARY SENIOR SECONDARY SCHOOL PROCEED AND TURN 2'S RETURN BACK AND TURN RIGHT JOIN R56 PROCEED ABND RIGHT JOIN MARCHISON STREET AND CROSS MASGRAVE ND RETURN ON THE SAME ROUTE.
12.2	FROM UMZIMKH PICK-UPS PASS KWAZULU AND MATUGULU BRI & PICK-UPS) PF PICKUPS) PROC	STRAL HOEK BRANCH (DROP-OFF & PICK-UPS) PROCEED SLOVAS (DROP-OFFS & PICK-UPS) PROCESS TO DUZE & S DGE, TO MLOZANA (DROP-OFFS & PICK-UPS) PROCEED ANI OCCEED & CROSS ELUCINGWENI BRIDGE TO KOKSHILL ST	TO ELUT DAMOYI D CROSS OP (DRO ESS & PA	SDALE PASS MABHOLIDI BRANCH AND THERE ARE DROP-OFFS & HUMENI THERE ARE (DROP-OFFS & PICK UPS) PROCESS TO THERE ARE (DROP-OFFS & PICK-UPS) PROCEED AND CROSS IBISI LOCATION TO ESIMPINTSHWENI & ESIHLAHLENI (DROP-OFFS P-OFF & PICKUPS) PROCEED TO KWANKOSI STOP (DROP-OFF & SS GRAVE YARD TO PHOLAPAKI & MAHOBE BRANCH (DROP-OFFS

-

		<b>transport</b> Department: Transport Province of KwaZulu-Natal		GAZETTE LGKZNG10-2023-JUN REGION: ALL
1)	Application Nur	nber: APP0157243	2)	Gazette Number: LGKZNG10-2023-JUN
3)	Applicant: MF M ID NO. 75100153 Association: GF		4)	Applicant Address: P O BOX 735 GREYTOWN 3250
5)	Existing Licence ID NO. NOT APP	e Holder: NOT APPLICABLE PLICABLE	6)	Existing Licence Holder Address: NOT APPLICABLE
7)	Type of applicat	tion: NEW OPERATING LICENCE	8)	Operating Licence Number: NOTAVAILABLE
9)	Vehicle Type: M	IINIBUS	10)	1 X 15 (SEATED) + 0 (STANDING)
11)	Region: UMGUN	IGUNDLOVU		
12.1	FROM TAXI RAN	G TO MHLANGANI, OFFLOADING AND LOADING PA		ING TO R74, CONTINUE, PASS MUDEN, OFFLOADING AND RETURN TO GREYTOWN WITH SAME ROUTE TO SARGEANT

	transport		GAZETTE	
2	Department: Transport Province of KwaZulu-Natal		LGKZNG10-2023-JUN REGION: ALL	
1)	Application Number: APP0157244	2)	Gazette Number: LGKZNG10-2023-JUN	
3)	Applicant: MP KHANYILE ID NO. 7606295408089 Association: GREYTOWN TAXI ASSOCIATION	4)	Applicant Address: P O BOX 312 GREYTOWN 3250	
5)	Existing Licence Holder: NOT APPLICABLE ID NO. NOT APPLICABLE	6)	Existing Licence Holder Address: NOT APPLICABLE	
7)	Type of application: NEW OPERATING LICENCE	8)	Operating Licence Number: NOTAVAILABLE	
))	Vehicle Type: MINIBUS	10)	1 X 15 (SEATED) + 0 (STANDING)	
1)	Region: UMGUNGUNDLOVU			
2.1	2202C72202C700054533 - GREYTOWN TO MHLANGANI FROM TAXI RANK IN GREYTOWN, BELL STREET, TURN LEFT, DUR LOADING, ALONG TO MHLANGANI, OFFLOADING AND LOADING P/ STREET TAXI RANK			

		<b>transport</b> Department: Transport Province of KwaZulu-Natal		GAZETTE LGKZNG10-2023-JUN REGION: ALL
1)	Application Nur	nber: APP0157248	2)	Gazette Number: LGKZNG10-2023-JUN
3)	ID NO. 2009/213	OSPERITY TECHNICAL SERVICES 227/23 IRBAN LINER TAXI ASSOCIATION	4)	Applicant Address: GWABABA RD NGWELEZANE 3880
5)	Existing Licenc ID NO. 7810065	e Holder: SM MNGUNI 707080	6)	Existing Licence Holder Address: L121 UMLAZI P O UMLAZI T/SHIP DURBAN KWA-ZULU NATAL 4031
7)	Type of application	tion: NORMAL TRANSFER	8)	Operating Licence Number: LGKZN1303001132
9)	Vehicle Type: N	INIBUS	10)	1 X 15 (SEATED) + 0 (STANDING)
11)	Region: DURBA	N CENTRAL		
12.1		0047273 - DURBAN METRO TO REDHILL POST OFFICE DHILL VIA ALICE STREET, RUSSEL STREET, UMGENI		
12.2		0047274 - DURBAN METRO TO REDHILL POST OFFICE DHILL VIA ALICE STREET, RUSSEL STREET, UMGENI		
12.3	FROM THEATRE UMGENI ROAD, PICKING UP OF RUSSELL STRE	NO PICKING UP OF PASSENGERS, INTO NORTH COAS PASSENGERS AND RETURN ALONG NORTH COAST F	st road, righ Road, umgeni Ick avenue, r	RIGHT INTO ALICE STREET, LEFT INTO ALBERT STREET INTO T INTO OLD NORTH COAST ROAD TO RED HILL POST OFFICE, NO ROAD, SOLDIERS WAY, RIGHT INTO QUEEN STREET, RIGHT INTO IGHT INTO ALICE STREET, RIGHT INTO MARKET ROAD, LEFT INTO EED TO RANK 82.

	transport		GAZETTE
2	Department: Transport		LGKZNG10-2023-JUN
4	Province of KwaZulu-Natal		REGION: ALL
I)	Application Number: APP0157253	2)	Gazette Number: LGKZNG10-2023-JUN
3)	Applicant: MB XIMBA ID NO. 6305135356084 Association: GREYTOWN TAXI ASSOCIATION	4)	Applicant Address: MHLOPHENI AREA MUDEN 3251
5)	Existing Licence Holder: NOT APPLICABLE ID NO. NOT APPLICABLE	6)	Existing Licence Holder Address: NOT APPLICABLE
7)	Type of application: NEW OPERATING LICENCE	8)	Operating Licence Number: NOTAVAILABLE
))	Vehicle Type: MINIBUS	10)	1 X 15 (SEATED) + 0 (STANDING)
11)	Region: UMGUNGUNDLOVU		
12.1	2202C72202C700054533 - GREYTOWN TO MHLANGANI FROM TAXI RANK IN GREYTOWN, BELL STREET, TURN LEFT, DUI LOADING, ALONG TO MHLANGANI, OFFLOADING AND LOADING F STREET TAXI RANK		

	transport         Department:         Transport         Province of KwaZulu-Natal		GAZETTE LGKZNG10-2023-JUN REGION: ALL		
1) 3)	Application Number: APP0157268 Applicant: SE XOLO ID NO. 8609085358083 Association: GAMALAKHE TAXI OWNERS ASSOCIATION	2) 4)	Gazette Number: LGKZNG10-2023-JUN Applicant Address: P.O BOX X16623 GAMALAKHE MGOJO ROAD GAMALAKHE 4249		
5)	Existing Licence Holder: NOT APPLICABLE ID NO. NOT APPLICABLE	6)	Existing Licence Holder Address: NOT APPLICABLE		
7) 9) 11)	Type of application: NEW OPERATING LICENCE Vehicle Type: MINIBUS Region: UGU-OGWINI	8) 10)	<b>Operating Licence Number:</b> NOTAVAILABLE 1 X 15 (SEATED) + 0 (STANDING)		
12.1	2206EX22067A00055114 - GAMALAKHE TO PORT SHEPSTONE VIA SHELL	LY BEACH R	OUTE DESRIPTION:		
	FROM GAMALAKHE TOWNSHIP, OUR TAXIS PROCEED STRAIGHT TO ST PROCEED TO R620, TURN RIGHT ONTO R012, TURN LEFT ONTO BAZLEY SHEPSTONE STREET AND BACK, TURN LEFT ONTO RYDER STREET, TU LEFT ONTO MBANGO VALLEY AND BACK, TURN LEFT ONTO ALBERVILLI ROAD, TURN RIGHT ONTO N2 AND BACK TO R102, TURN LEFT ONTO MA STREET OR STRAIGHT TO AIKEN STREET, TURN RIGHT ONTO R102/ N2, ABOVE. STOPPING POINTS.	Y STREET, T JRN LEFT ON E ROAD, TUI JN HARDING	URN RIGHT ONTO REYNOLD STREET, TURN LEFT ONTO DENNIS ITO BAZLEY STREET, TURN LEFT ONTO REYNOLD STREET, TURN RN LEFT ONTO UMZIMKHULU SUGAR MILL ROAD /OLD DURBAN THROUGH ESCOMBE STREET, TURN RIGHT ONTO REYNOLD		
	FROM GAMALAKHE TOWNSHIP, INKULU, EMQOLOMBENI, QINABOUT, ESIGEDLENI, KWAXABA AND THEMBELIHLE PICKING AND DROPPING OFF PASSENGERS IN THE FOLLOWING AREA:- ST MICHAELS, SURF BAY, MYOLA, BEAXH TERMINUS, DAWN VIEW, OLD MAC DONALD, SHELLY BEACH, DRIVE IN NASH SERVICE STATION, ESAVIDI TECHNICAL COLLEGE, ZEBRA-MBANGO VALLEY, OGWINI REGIONAL OFFICE, PICKS PAY, PORT SHEPSTONE PROVINCIAL HOSPITAL, PORT SHEPSTONE POST OFFICE SHOPRITE CHECKERS, O.K. FURNITURE STORE, PORT SHEPSTONE HIGH SCHOOL, PORT SHEPSTONE JUNIOR PRIMARY, PORT SHEPSTONE SENIOR PRIMARY, SUD-NATAL HOERSKOOL, SUID-NATAL PRIMERE SKOOL, PORT SHEPSTONE PRIMARY, PORT SHEPSTONE SECONDARY SCHOOL, JAI HINDU PRIMARY, R.A. ENGAR PRIMARY, MARBURG PRIMARY, MERLEWOOD PRIMARY, MERLEWOOD SECONDARY, MARBURG SECONDARY, MERLEWOOD PRIMARY AND MERLEWOOD PRE-PRIMARY SCHOOL. DECISION: APPROVED.				
12.2	2206EX22067A00056412 - GAMALAKHE TO PORT SHEPSTONE ROUTE DE	ESCRIPTION	:		
	FROM GAMALAKHE TOWNSHIP, TURN LEFT ONTO IZOTSHA/ OLD MAIN BUSHVALE ROAD, TURN RIGHT ONTO R102, TURN LEFT ONTO MAIN HARDING ROAD TO ESCOMBE STREET, TURN RIGHT ONTO AIKEN STREET, TURN LEFT ONTO REYNOLD STREET, TURN LEFT ONTO BAZLEY STREET, TURN RIGHT ONTO NZ/R102, TURN LEFT ONTO REQ., TURN LEFT ONTO MAIN HARDING ROAD TO ESCOMBE STREET, TURN RIGHT ONTO AIKEN STREET, TURN LEFT ONTO REYNOLD STREET, TURN LEFT ONTO BAZLEY STREET, TURN RIGHT ONTO NZ/R102, TURN LEFT ONTO RESOND AND BACK, TURN LEFT ONTO BAZLEY STREET, TURN RIGHT ONTO NZ/R102, TURN LEFT ONTO RESOND AND BACK, TURN RIGHT ONTO ERASMUS ROAD, PROCEED ONTO WARTSKI DRIVE, PROCEED TO ROOSEVELDT ROAD, TURN LEFT TO TEDDER ROAD AND BACK, TURN RIGHT ONTO BUSHVALE ROAD OR FROM BOBBY LOCK ROAD TURN RIGHT TO LINKS ROAD, TURN LEFT TO TEDDER ROAD AND BACK, TURN RIGHT ONTO BUSHVALE ROAD OR FROM BOBBY LOCK ROAD TURN RIGHT TO LINKS ROAD, TURN LEFT TO TEDDER ROAD, PROCEED TO ALEXANDER ROAD, TURN BUSHVALE ROAD OR FROM BOBBY LOCK ROAD TURN RIGHT TO LINKS ROAD, TURN LEFT TO TEDDER ROAD, PROCEED TO ALEXANDER ROAD, TURN RIGHT ONTO BUSHVALE ROAD TO RAMALAKHE OR BACK TO PORT SHEPSTONE.STOPPING POINTS: PICK UP AND DROP OF PASSENGERS FROM THE FOLLOWING AREAS: GAMALAKHE TOWNSHIP, INKULU, QINABOUT, ESIGEDLENI, KWAXABA, EMQOLOMBENI, MARBURG, PORT SHEPSTONE TOWN, ZEBRA / MBANGO VALLEY, OGWINI REGIONAL OFFICE, NASH SERVICE STATION, PORT SHEPSTONE / ESAVIDI TECHNICAL COLLEGE, PORT SHEPSTONE HOST OFFICE, O.K. FURNITURE, SHOPRITE CHECKERS, OLD MAC DONALD, DAWN VIEW, BEACH TERMINUS, MYOLA, SURF BAY, ST MICHAE'S SHELLY BEACH, ESKOM, IVUNGU, IKOMITI EZINYONINI, MANABA FEDERATED TIMBERS, BP GARAGE, ENGINE GARAGE, SPAR SUPERMARKET, MANABA, ENKONGWENI, MARGATE FOWN, CHECKERS, SHOPRITE CHECKERS, SHOPRITE CHECKERS, MARGATE POLICE STATION, PICK 'N PAY, VILLAGE OF HAPPINESS, MARGATE SPORTS SCHOOL, MARGATE PROVINCIAL HOSPITAL, MARGATE PRE-PRIMARY, MARGATE PRIMARY, MARGATE PRE-PRIMARY, MARGATE PRE-PRIMARY, MARGATE PRE-PRIMARY, MARGATE PRE-PRIMARY, MARGATE PRE-PRIMARY, MARGATE PRE-PRIMARY, MARGATE PRE-PRI				
12.3	2206EX22067A00056413 - GAMALAKHE TO PORT SHEPSTONE VIA IZOTS	SHA			
12.1	FROM GAMALAKHE TOWNSHIP PROCEED TO LAMALIA, TURN LEFT ONTO IZOTSHA/ BUSHVALE ROAD, PROCEED TO MARBURG, TURN LEFT ONTO HARDING ROAD/ N2 AND BACK, TURN LEFT ONTO UMZIMKHULU SUGAR MILL ROAD, TURN RIGHT ONTO ALBERSVILLE ROAD, TURN RIGHT ONTO MBANGO VALLEY ROAD AND BACK, TURN RIGHT ONTO ALBERSVILLE ROAD, PROCEED ONTO REYNOLD STREET, TURN RIGHT ONTO DENNIS PORT SHEPSTONE STREET, PROCEED TO MARINE DRIVE AND BACK, TURN RIGHT ONTO REYNOLD STREET, TURN LEFT ONTO BAZLEY STREET, TURN LEFT ONTO R102, TURN LEFT ONTO R102, TURN LEFT ONTO ALKEN AND BACK, TURN RIGHT ONTO REYNOLD STREET, TURN LEFT ONTO BAZLEY STREET, TURN LEFT ONTO R102, TURN LEFT ONTO R102, TURN LEFT ONTO ALKEN STREET AND TURN LEFT ONTO ESCOMBE STREET AND BACK TO GAMALAKHE. STOPPING POINTS: GAMALAKHE - MARGATE TAXI OWNERS ASSOCIATIONS TAXIS TRANSPORT PASSENGERS FROM GAMALAKHE TOWNSHIP, IMKULU, QINABOUT, ESIGEDLENI, EMQOLOMBERJAND THEMBALIHLE FULL OF PASSENGERS PICKING AND DROPPING OF PASSENGERS IN THE FOLLOWING AREA:- IZOTSHA, EMNQAMULEZWENI, SKOGHEIM, MARBURG BATES AND PORT SHEPSTONE TOWN, PICK AND DROP OFF LEARNERS AT MARBURG SECONDARY, MELERWOOD SECONDARY, PORT SHEPSTONE SECONDARY, DRRLEYWOOD PRE-PRIMARY, MARBURG PRIMARY, R. A ENGAR PRIMARY, PORT SHEPSTONE PRIMARY, JAI HINDU PRIMARY, PORT SHEPSTONE SECONDARY, PORT SHEPSTONE JUNIOR AND ASD SENIOR PRIMARY, SUID-NATAL HOERSKOOL. PORT SHEPSTONE PROVINCIAL HOSPITAL, PORT SHEPSTONE HIGH SCHOOL, PICK 'N PAY, PORT SHEPSTONE POST OFFICE, O.K. FURNITURE, SHOPPITE CHECKERS AND BACK TO GAMALAKHE TOWNSHIP.				
12.4	2206EX22067A00056418 - GAMALAKHE VIA MARGATE TO PORT SHEPST	UNE ROUTE	DESCRIPTION		
	MARGATE - GAMALAKHE TAXI OWNERS ASSOCIATION TAXIS FROM THE MARGATE USING MARINE DRIVE, TURN RIGHT ONTO ERAMUS ROAD, PI ALEXANDER ROAD, TURN RIGHT ONTO TEDDER STREET, PROCEED TO ROAD, PROCEED TO ROOSEVELDT STREET, WARSTKI DRIVE, TURN LEI USTREET, AND BACK TO RYDER STREET, TURN RIGHT ONTO ESCOMBE STREET, TURN LEFT ONTO MBANUO VALLEY ROAD AND BACK, TURN LI ROAD, TURN RIGHT ONTO N2 AND BACK. TURN LEFT ONTO MAIN HARD THE SAME ROUTE AS MENTIONED ABOVE. STOPPING POINTS: OUR TAX PASSENGERS FROM THE FOLLOWING AREAS: CHECKERS, PRIDE AND CHECKERS, MARGATE SPORTS SCHOOL, MARGATE PRE - PRIMARY, VI MARGATE AIRPORT, EZIMSIMBINI, /LUSTRE PLATINU, KWAMALANDELA, EZINYOWINI, KOMITI, ST MICHAEL'S, SURF BAY, ESKOM, SHELLY BEACT SERVICE STATION, PORT SHEPSTONE/ESYIDI TECHNICAL COLLEGE, DI N'PAY, PORT SHEPSTONE HIGH SCHOOL, PORT SHEPSTONE PROVINCI SENIOR PRIMARY, SUID NATAL HOER SKOOL, PORT SHEPSTONE SENIO SENIOR PRIMARY, SUID NATAL HOER SKOOL, PORT SHEPSTONE SENIO BACK TO MARGATE USING THE ABOVE MENTIONED ROUTE. DECISION:	ROCEED TC 1 LOUIS BOT FT ONTO RE RN LEFT ON STREET, TU EFT ONTO A ING ROAD, I XIS FROM O PRIDE, MAR LLAGE OF H , WYOLA, B UWINI REGIONAL AND A UWINI REGIONAL AND A UWINI REGIONAL AND A AND AND A AND AND A AND AND A AND AND AND A AND AND AND AND AND AND AND AND AND AND	WARSTKI DRIVE, ROOSEVELDT STREET, TURN RIGHT ONTO HA AVENUE, LINKS ROAD, BOBBY LOCK AND BACK TO PETER 20, PROCEED TO MARINE DRIVE, TURN RIGHT ONTO R102, TURN TO REYNOLD STREET, TURN LEFT ONTO DENNIS SHEPSTONE RN LEFT ONTO ROBINSON STREET, TURN LEFT ONTO REVNOLD LBERSVILLE ROAD, TURN LEFT ONTO UMZIMKHULU/OLD DURBAN PROCEED TO ESCOMBE STREET, RETURN TO MARGATE USING UR PICK UP POINTS IN MARGATE PICK UP AND DROP OFF GATE TOWN, MARGATE POLICE STATION, PICK 'N PAY, SHOPRITE APPINESS, MARGATE POLICE STATION, PICK 'N PAY, SHOPRITE APPINES, MARGATE POLIVE HOSPITAL, EXTENSION 3&7, (A, SOUTH COAST ACADEMY, ENKONGWENI, MANABA, EACH TERMINUS, DRIVE INN, DAWN VIEWOLD MAC DONALD, NASH DNAL OFFICE, OSLO BEACH, /ZEBRAV UMBAUGO VALLEY, PICK L, PORT SHEPSTONE JUNIOR PRIMARY, PORT SHEPSTONE ', PORT SHEPSTONE PRIMARY, PORT SHEPSTONE SECONDARY, AND		

1		4	<b>•</b> • <b></b>
M		transport	GAZETTE
Sh		Department: Transport	LGKZNG10-2023-JUN
	STATE AND	Province of KwaZulu-Natal	REGION: ALL
12.5	2206EX2206EZ0	0055111 - GAMALAKHE TO MARGATE.	
	TURN LEFT ONT PASS SEASLOP MARINE DRIVE, SHEPSTONE ST ONTO MBANGO	O LOUIS BOTHA AVENUE, TURN RIGHT ES, PROCEED TO WARTSKI DRIVE, THF TURN RIGHT ONTO R102, TURN LEFT O REET AND BACK, TURN LEFT ONTO RY VALLEY ROAD AND BACK TO ALBERS\	HVALE ROAD, TURN LEFT INTO BOBBY LOCK, TURN RIGHT INTO TEDDER ROAD AND BACK, INTO BOBBY LOCK, TURN, RIGHT ONTO LINKS ROAD, TURN RIGHT ONTO ROOSEVELDT ROAD, ROUGH ERASMUS ROAD, TURN RIGHT ONTO MARINE DRIVE, PROCEED TO R620 THROUGH TO INTO BAZLEY STREET, TURN LEFT ONTO REVNOLD STREET, TURN LEFT ONTO DENNIS DER STREET, TURN RIGHT ONTO ESCOMBE STREET, TURN LEFT ONTO REVNOLD, TURN LEFT ILLE ROAD, TURN LEFT ONTO UMZIMKHULU SUGAR MILL ROAD PROCEED TO MARBURG, TURN HARDING ROAD OR PROCEED TO R102 AND BACK TO PORT SHEPSTONE.
	STOPPING POIN	ITS.	
	UP AND DROPP HOSPITAL MARG STATION, VILLA EZINYONINI, IVL SERVICE STATIO PAY, PORT SHE SHEPSTONE HI SHEPSTONE PR	ING OFF PASSENGERS IN THE FOLLOV SATE SPORT SCHOOL, MARGATE PRE- GE OF HAPPINESS, CHECKERS, PICK N UNGU, IKOMITI ST MICHAEL'S SURF BAN ON, PORT SHEPSTONE / ESAVIDI TECH PSTONE PROVINCIAL HOSPITAL, PORT SH SCHOOL, PORT SHEPSTONE JUNIO IMARY SCHOOL, PORT SHEPSTONE SE OL, R.A ENGAR PRIMARY SCHOOL, ME	SIGEDLENI, EMQOLOMBENI, ESIKHALENI, THEMBALIHLE AND KWAXABA TO MARGATE, PICKING /ING AREA: MARGATE EXTENSION 3&7, EZINSIMBI/ LUSTRE PLATING, MARGATE PRIVATE PRIMARY SCHOOL, MARGATE PRIMARY SCHOOL, SOUTH COAST ACADEMY, MARGATE POLICE IPAY, SHOPRITE CHECKERS, KWAMALANDELA, KWAGXAGXA, ENKONGWENI, MANABA, /, SHELIY BEACH, MYOLA BEACH TERMINUS, OLD MAC DONALD, DRIVE-IN, DAWN VIEW, NASH NICAL COLLEGE, OGWINI REGIONAL OFFICE, OSLO BEACH, ZEBRA/MBANGO VALLEY, PICK 'N SHEPSTONE POST OFFICE, SHOPRITE CHECKERS IN PORT SHEPSTONE TOWN, PORT R PRIMARY SCHOOL, DORT SHEPSTONE SENIOR PRIMARY, SUID-NATAL HOERSKOOL, PORT :CONDARY SCHOOL, JAIHINDU PRIMARY SCHOLL, MARBURG SECONDARY SCHOOL, MARBURG RLEWOOD SECONDARY SCHOOL, MERLEWOOD PRIMARY SCHOOL AND SUID-NATAL PRIMERE
12.6	2206EX2206EZ0	0056417 - GAMALAKHE VIA MARGATE V	IA IVUNGU/ST MICHAEL/SHELLY BEACH/IZOTSHA ROUTE DESCRIPTION:
	ESKOM, SHELLY TO WARSTKI DF LOCK AND BACI ASSOCIATION'S QIMAABOUT, ES HAPPINESS, MA	Y BEACH AND BACK STILL USING MARII RIVE ONTO ROOSEVELDT STREET PICK (, USING THE SAME ROUTE AS MENTIC TAXIS PICK UP AND DROP OFF PASSE SIGEDLENI, KWAXABA, ST MICHAELS, S RGATE PRIVATE HOSPITAL, MARGATE UI, LUSTRE PLATING OR VIA ZOTSHA U	DNTO LAMALIA STRAIGHT TO ST MICHAEL'S, TURN LEFT ONTO MARINE DRIVE, PAST SURF BAY, VE DRIVE, TURN LEFT INTO MARGATE TOWN, TURN RIGHT ONTO ERASMUS ROAD, PROCEED ING UP AND DROPPING OF PASSENGERS, PROCEED ONTO TEDDER STREET, ACROSS BOBBY VNED - ABOVE BACK TO GAMALAKHE TOWNSHIP.STOPPING POINTS: MARGATE - GAMALKHE NGERS FROM GAMALAKHE TOWNSHIP, INKULU, THEMBALIHE, EMQOLOMBENI, ENSAMUWINI, HELLY BEACH, IVUNGU EZINYONINI, MANABA, ENKONGWENI, MARGATEIN TOWN, VILLAGE OF SPORT SCHOOL, MARGATE PRE-PRIMARY, MARGATE PRIMARY, SOUTH COAST ACADEMY, SING BUSHYVALE ROAD ZOTSHA, TURN RIGHT ONTO R39, IE SHELLY BEACH, JOIN MARINE
12.7	KZPRERC27249	3/1 - 1.4 GAMALAKHE TO MARGATE	
	ALTERNATE RO	UTE 2	
	FORWARD JOUI	RNEY	
	ALONG D202, TI 5 / VIENNA DR. E UVONGO — TUF OFF EN ROUTE SEASLOPES RD TURN LEFT INT( INTO AND ALON COLLINGWOOD RETIEF ST 67 — MC CULLUM RD AND ALONG MA ALONG TEDDEF DROP OFF NEX? PUBLIC LIBRAR? NORTH DR — PI 2 — 82 AND BAC	JRN LEFT INTO AND ALONG HILLSIDE C 30ND AVE / TURN RIGHT INTO AND ALC XN RIGHT INTO AND ALONG WADEBRID RETURN TO UVONGO DR TURN RIGHT , TURN LEFT INTO AND ALONG BAUHAI D AND ALONG AZALEA ST 9, 93, TURN L G WINGATE AVE, TURN LEFT INTO AND 184 44, TURN LEFT INTO AND ALONG ROC 89 — 1, TURN LEFT INTO AND ALONG ROC 89 — 1, TURN LEFT INTO AND ALONG ROC 1000 MICHT INTO AND ALONG NORT 1000 MARTSKI DR- PICK UP AND D	/ ROUTE AS PER 1.4 ABOVE UP TO R620 AT ST MICHAEL'S — ON — SEA, TURN RIGHT INTO AND RESC., NOLANGENI RD 5 — 84, FAIRWAY 1— 17 TO VENICE DR / BERON DR / GRINDEWALD DR NM MARINE DR, TURN RIGHT INTO AND ALONG OSTEN DR 28, 32 PICK UP AND DROP OFF AT GE RD, TURN LEFT INTO AND AND GPIONER RD /UVONGO DR / D687 — PICK UP AND DROP OFF ALONG AND ALONG R620 — TURN RIGHT INTO AND ALONG PIONER RD /UVONGO DR / D687 — PICK UP AND DROP OFF ALONG AND ALONG GAUHANIA AVE 15, EFT INTO AND ALONG FLAMBOVANT AVE — PICK UP AND DROP OFF EN ROUTE TURN RIGHT INTO AND ALONG FLAMBOVANT AVE — PICK UP AND DROP OFF EN ROUTE TURN LEFT INTO AND ALONG GAUHANIA AVE 15, EFT INTO AND ALONG FLAMBOVANT AVE — PICK UP AND DROP OFF EN ROUTE TURN LEFT INTO AND ALONG PICK UP AND DROP OFF EN ROUTE — PROCEED INTO AND ALONG PIET SEVELDT ST, TURN LEFT INTO AND ALONG ONG VAN NIEKERK ST, TURN RIGHT INTO AND ALONG PIET SEVELDT ST, TURN LEFT INTO AND ALONG VAN NIEKERK ST, TURN RIGHT INTO AND ALONG PIET SEVELDT ST, TURN LEFT INTO AND ALONG VAN NIEKERK ST, TURN RIGHT INTO AND ALONG PIET SEVELDT ST, TURN LEFT INTO AND ALONG VAN NIEKERK ST, TURN RIGHT INTO AND ALONG NAND DROP OFF AN ROUTE — PICK UP AND ROP OFF A ROUTE — PICK UP AND ROP OFF A ROUTE — PICK UP AND ALONG PIET SEVELDT ST, TURN LEFT INTO AND ALONG VAN NIEKERK ST, TURN RIGHT INTO AND ALONG PIET SEVELDT ST, TURN LEFT INTO AND ALONG VAN NIEKERK ST, TURN RIGHT INTO AND ALONG PIET SEVELDT ST, TURN RIGHT INTO AND ALONG STONG WARTSKI DR.— PICK UP AND RND ROP OFF AT SEASLOPES TURN RIGHT INTO AND ALONG WARTSKI DR.— PICK UP AND RN LEFT INTO AND ALONG MUNROE AVE 2 — 28 PICKUP AND DROP OFF NEXT OT MARGATE H DR 26, TURN RIGHT INTO AND ALONG STURTGUESES DR, TURN LEFT INTO AND ALONG SE OF HAPPINESS.— OR TURN RIGHT INTO AND ALONG JENKINS, PROCEED TO CAMPBELL RD 1D R27, PROCEED TO SEAVIEW RD 67 - 24, TURN RIGHT INTO AND ALONG VAN LEFT INTO AND ALONG SHALEY RD, TURN RIGHT INTO AND ALONG R620, TURN LEFT INTO SHOPRITE — TURN RIGHT INTO AND ALONG R620, TURN LEFT INTO SHOPRITE — TURN RIGHT INTO AND ALONG R620, TURN LEFT INT
	RETURN ROUTE	E	
40.0			NG THE FORWARD ROUTE IN REVERSE.
12.8	FORWARD ROU	33 - 1.5 GAMALAKHE TO SOUTH COAST TE	WALL
	FROM APPROVE ROAD, AT THE T ALONG P200, TU PICK UP AND DE	ED TAXI RANK IN GAMALAKHE, TURN LI RAFFIC CIRCLE, YIELD LEFT, PROCEE JRN RIGHT INTO AND ALONG P55, PRO ROP OFF NEXT TO SOUTH COAST TOY O SOUTH COAST MALL PICK UP AND D	EFT INTO AND ALONG RAY NKONYENI ROAD, PROCEED INTO AND ALONG RAY NKONYENI D INTO AND ALONG D2125 WHICH BECOMES P482, PROCEED WITH P482, TURN LEFT INTO AND CEED WITH P55, TURN RIGHT ONTO ROUND ABOUT, TURN LEFT TO SOUTH COAST TOYOTA — DTA — RETURN AND TURN LEFT ONTO ROUND — ABOUT, TURN RIGHT INTO AND ALONG P55, ROP OFF ZONE — PICK UP AND DROP OFF AT SOUTH COAST MALL.
	RETURN TO GA	MALAKHE TOWNSHIP GENERALLY ALO	NG THE FORWARD ROUTE IN REVERSE.
12.9	KZPRERC27405	82 - 1.6 GAMALAKHE TO SHELLY BEACH	1
	AT TRAFFIC, CIF	ED TAXI RANK IN GAMALAKHE TOWNSH RCLE YIELD LEFT, PROCEED TO D2125	IIP, TURN LEFT INTO AND ALONG RAY NKONYENI ROAD PROCEED WITH RAY NKONYENI ROAD, WHICH BECOMES P482, PROCEED WITH P482, CROSS P200 ONTO D202, TURN LEFT INTO AND IICHAEL'S — ON — SEA, ABRIE SPIES, ESKOM AND AT SHELLY BEACH PICK UP AND DROP OFF
	ZONE.		
	RETURN JOURN		
	RETURN TO GA	WALANHE TOWNSHIP GENERALLY FOL	LOWING THE FORWARD ROUTE IN REVERSE.

		transport	CAZETTE				
235			GAZETTE				
1		Department: Transport	LGKZNG10-2023-JUN				
	And	Province of KwaZulu-Natal	REGION: ALL				
12.10	KZPRERC274063	31 - 1.7 GAMALAKHE TO EXT 3, 7 & 8					
	FORWARD JOURNEY						
	TRAFFIC CIRCLE PROCEED WITH LEFT INTO AND AVE, TURN LEFT FLAMBOYANT A	E YIELD LEFT, PROCEED INTO AND ALONG D212 P200, TURN LEFT INTO AND ALONG BOBBY LO ALONG WARTSKI DR / ROOSEVELDT ST — PICH INTO AND ALONG ALEXANDER AVENUE, TURN VE, AZALEA ST 9, 93, BAUHANIA AVE 15, TURN I	AND ALONG RAY NKONYENI ROAD, PROCEED WITH RAY NKONYENI ROAD, AT 55 WHICH BECOMES P482, PROCEED WITH P482, TURN RIGHT INTO AND ALONG P200, 5C, PROCEED TO SHEPSTONE AVENUE - PICK UP AND DROP OFF EN ROUTE — TURN UP AND DROP OFF EN ROUTE — TURN RIGHT INTO AND ALONG TEDDER / JELLICOE RIGHT INTO AND ALONG WINGATE AVENUE, TURN RIGHT INTO AND ALONG BAUHANIA AVE EFT INTO AND ALONG FIR AVE 10, TURN RIGHT INTO AND ALONG BAUHANIA AVE 45, ND DROP OFF EN ROUTE — TURN LEFT TO KWAMASINENGE / EXTENSION 8.				
	RETURN ROUTE						
		MALAKHE TOWNSHIP GENERALLY ALONG THE	ORWARD ROUTE IN REVERSE.				
12.11		29 - CHARTER SERVICE					
	FROM APPROVE	D TAXI RANK IN GAMALAKHE TOWNSHIP TO PO	DINTS WITHIN THE PROVINCE OF KWAZULU — NATAL ONLY.				
10.10		SETTING DOWN OF PASSENGERS ALONG THE	ROUTE.				
12.12		78 - 1.1 GAMALAKHE TO MARGATE					
	FORWARD ROUT	ΓE					
	FROM APPROVED TAXI RANK IN GAMALAKHE TOWNSHIP, TURN LEFT INTO AND ALONG RAY NKONYENI RD, PROCEED WITH RAY NKONYENI RD, AT THE TRAFFIC CIRCLE YIELD LEFT, PROCEED INTO AND ALONG D2125 WHICH BECOMES P482, PROCEED WITH P482, TURN RIGHT INTO AND ALONG BUSHYVALE RD, TURN LEFT INTO AND ALONG BOBBY LOCK, TURN RIGHT INTO AND ALONG TEDDER AVE AND BACK PICK UP AND DROP OFF EN ROUTE TURN LEFT INTO AND ALONG LOUIS BOTHA AVE, TURN RIGHT INTO AND ALONG BOBBY LOCK, TURN RIGHT INTO AND ALONG CONS BOTHA AVE, TURN RIGHT INTO AND ALONG BOBBY LOCK, TURN RIGHT INTO AND ALONG DIS BOTHA AVE, TURN RIGHT INTO AND ALONG BOBBY LOCK, TURN RIGHT INTO AND ALONG CONSERVED TST, PASS SEASLOPE PICK UP AND DROP OFF AT SEASLOPE PROCEED WITH WARTSKI DR PICK UP AND DROP OFF NEXT TO MARGATE HOSPITAL AND SHOPRITE CHECKERS - TURN RIGHT INTO AND ALONG R620 (MARINE DR) PICK UP AND DROP OFF NEXT TO PICK N PAY TURN LEFT INTO MARGATE / EMOYENI TAXI RANK.						
	RETURN JOURNEY						
	RETURN TO GAM	MALAKHE TOWNSHIP GENERALLY ALONG THE	FORWARD ROUTE IN REVERSE.				
12.13	KZPRERC274082	27 - 1.2 GAMALAKHE TO PORT SHEPSTONE / SH	ELLY BEACH				
	FORWARD ROUTE						
	FROM GAMALAKHE TOWNSHIP, PROCEED STRAIGHT TO ST MICHAEL'S USING KNOX GORE RD, TURN LEFT INTO AND ALONG MARINE DR, PROCEED WITH R620 PICK UP AND DROP OFF ALONG R620 TURN RIGHT INTO AND ALONG R102, TURN LEFT INTO AND ALONG BAZLEY ST PICK UP AND DROP OFF NEXT TO PORT SHEPSTONE HIGH SCHOOL, PORT SHEPSTONE HOSPITAL, HIBISCUS HOSPITAL, TURN RIGHT INTO AND ALONG CONNOR ST, TURN LEFT INTO AND ALONG REYNOLDT ST, TURN LEFT INTO AND ALONG DENNIS SHEPSTONE ST PICK UP AND DROP OFF NEXT TO PORT SHEPSTONE JUNIOR / SENIOR PRIMARY, SUID NATAL HIGH SCHOOL RETURN AND TURN LEFT INTO AND ALONG RYDER ST PICK UP AND DROP OFF NEXT TO SHOPRITE AND TOTAL GARAGE TURN LEFT INTO AND ALONG ESCOMBE ST / NELSON MANDELA DR, TURN RIGHT INTO PORT SHEPSTONE TAXI RANK.						
	RETURN JOURN	RETURN JOURNEY					
	RETURN TO GAM	MALAKHE TOWNSHIP GENERALLY ALONG THE	ORWARD ROUTE IN REVERSE.				
12.14	KZPRERC274087	76 - 1.3 GAMALAKHE TO PORT SHEPSTONE					
	FORWARD ROU	ΓE					
	EMQOLOMBENI, INTO AND ALON LEFT INTO AND	NSANGWINI, MADLALA, OKHALWENI, THAFENI, G L1025 AND BACK TO D916, AT THE TRAFFIC O	O AND ALONG RAY NKONYENI RD, ( D916) PICK UP AND DROP OFF AT LNKULU, QINABOUT, MSIKABA, RETURN AND PROCEED INTO AND ALONG D916, TURN LEFT IRCLE YIELD LEFT, PROCEED INTO AND ALONG D2125, WHICH BECOMES P482, TURN E TURN RIGHT INTO AND ALONG N2, TURN LEFT INTO AND ALONG MAIN HARDING RD				
	RETURN JOURN	RETURN JOURNEY					
	RETURN TO GAN	ALAKHE TOWNSHIP GENERALLY ALONG THE	FORWARD ROUTE IN REVERSE.				
12.15	KZPRERC274092	25 - 1.4 GAMALAKHE TO PORT SHEPSTONE					
	FORWARD ROUT	ΓE					
	PROCEED TO D2 ROUTE PROCEE HLANGANANI PF LEFT INTO AND NEXT TO JAI HIN BACK PICK UP A AND ALONG DEP	2125 WHICH BECOMES P482, PROCEED TO LAM ED WITH BUSHYVALE RD, TURN LEFT INTO AND RIMARY / MERLEWOOD PRE- PRIMARY, MARBUI ALONG UMZIMKHULU SUGAR MILL RD (P464), T ID AND PORT SHEPSTONE SECONDARY PROCI ND DROP OFF NEXT TO PORT SHEPSTONE PR	AND ALONG RAY NKONYENI RD (D916), AT THE TRAFFIC CIRCLE YIELD LEFT, ALIA, TURN LEFT INTO AND ALONG BUSHYYALE RD PICK UP AND DROP OFF EN ALONG N2 AND BACK PICK UP AND DROP OFF NEXT TO MERLEWOOD SECONDARY, 83 SECONDARY, MARBURG PRIMARY, RA ENGAR PRIMARY, JAI HIND PRIMARY TURN URN RIGHT INTO AND ALONG PELICAN / ALBERSVILLE RD PICK UP AND DROP OFF "ED WITH ALBERSVILLE RD, TURN RIGHT INTO AND ALONG MBANGO VALLEY RD AND MARY - TURN RIGHT INTO AND ALONG MEMORIAL / REYNOLDT ST, TURN RIGHT INTO NEXT TO PORT SHEPSTONE JUNIOR / SENIOR PRIMARY, SUID - NATAL HIGH SCHOOL –				
	RETURN AND TU	JRN LEFT INTO AND ALONG RYDER ST, PROCE	ED INTO PORT SHEPSTONE TAXI RANK.				
	RETURN AND TO	JRN LEFT INTO AND ALONG RYDER ST, PROCE	ED INTO PORT SHEPSTONE TAXI RANK.				

		transport Department:	GAZETTE LGKZNG10-2023-JUN
	ALLEY END	Transport Province of KwaZulu-Natal	REGION: ALL
12.16	KZPRERC274097	4 - 1, 5 GAMALAKHE TO MARGATE / IZOTSHA /	/UNGU /ST MICHAELS / SHELLY BEACH
F	FORWARD ROUT	E	
1 4 4 4 8 9 1 1 7	NSANGWINI, QIN AT MSIKABA, TUI ONTO D21251 / P ALONG R620 / M ALONG P196 PIC SHELLY BEACH I INTO AND ALONG CHECKERS, MAF TURN RIGHT ON	ABOUT, ESIGEDLENI, KWAXABA, KWAMADLAL, RN RIGHT ONTO P55, TURN RIGHT ONTO R620, 482, TURN LEFT ONTO P200 PICK UP AND DRO RRINE DR., OR ALTERNATIVELY FROM LZOTSH K UP AND DROP OFF EN ROUTE TURN RIGHT ( PICK UP AND DROP OFF OPPOSITE ESKOM, SL 3 UPLANDS / ERASMUS RD PICK UP AND DROF GAATE PRIVATE HOSPITAL - PROCEED ONTO V	D AND ALONG D916 - PICK UP COMMUTERS AT LNKULU, GUGULETHU, EMQOLOMBENI, USING D916, RETURN AND TURN LEFT INTO AND ALONG L1025 PICK UP COMMUTERS PROCEED TO MARGATE / EXT 3, 7 & 8 OR ALTERNATIVELY FROM D916 PROCEED P OFF EN ROUTE TURN RIGHT ONTO R39 / P55 / LZOTSHA RD, TURN RIGHT INTO AND NFORCEED WITH P200, TURN RIGHT INTO AND ALONG N2, TURN LEFT INTO AND NTO R102, TURN LEFT ONTO R620 – PICK UP AND DROP OFF EN ROUTE PROCEED TO XF BAY, ST MICHAEL'S, LVUNGU, MANABA TURN LEFT ONTO MARINE DR, TURN RIGHT OFF OPPOSITE OLD PRICE AND PRIDE, MARGATE POLICE STATION, PICK N PAY, ARTSKI / LAWENSKI DR - TURN LEFT ONTO ROOSEVELDT / TEDDER / JELLICOE AVE, TURN LEFT ONTO LOUIS BOTHA AVE, TURN RIGHT ONTO LAWENSKI / WARTSKI DR,
F	RETURN JOURNI	ΞY	
[	D2125 AND D916		ORWARD ROUTE IN REVERSE USING MAINLY R620, R102, P196, P200 AND P482 /
12.17	KZPRERC274136	6 - 1.1 GAMALAKHE TO PORT SHEPSTONE	
	FORWARD JOUR		
1 1 1 1 1 1 1 1 1 1 1 1 1 1 1 1 1 1 1	TRAFFIC CIRCLE TURN RIGHT INT L 1025, RETURN UP AND DROP O SKOGHEIM — TL DROP OFF NEXT TURN RIGHT INT WATTLE DR, TUF ALONG DEEP VA	, YIELD LEFT, PROCEED INTO AND ALONG D21 O AND ALONG RAY NKONYENI ROAD, TURN RI AND TURN LEFT INTO AND ALONG 02125, WHIG FF NEXT TO IZOTSHA PRIMARY — PROCEED W IRN LEFT INTO AND ALONG N2 — PICK UP AND TO HLANGANANI PRIMARY — RETURN TO N2 O AND ALONG PINE ST — PICK UP AND DROP I IN LEFT INTO AND ALONG PALM DR, N2, PROC LE RD — PICK UP AND DROP OFF NEXT TO MA PICK UP AND DROP OFF EN ROUTE — PROCE	AND ALONG RAY NKONYENI ROAD (0916 PROCEED WITH RAY NKONYENI ROAD, AT 50 RALTERNATIVELY, FROM APPROVED TAXI RANK IN GAMALAKHE TOWNSHIP, 6HT INTO AND ALONG 11025 — PICK UP AND DROP OFF EN ROUTE — PROCEED WITH H BECOMES P482, PROCEED WITH P482, TURN LEFT INTO AND ALONG P200 — PICK TH P200 — PICK UP AND DROP OFF ALONG P200 EG IZOTSHA, EMNGAMULEZWENI, DROP OFF NEXT TO MERLEWOOD SECONDARY — PROCEED WITH N2 — PICK UP AND ND TURN LEFT INTO AND ALONG PALM DR. TURN LEFT INTO AND ALONG WATTLE DR, FF NEXT TO MERLEWOOD PRIMARY AND MERLEWOOD PRE-PRIMARY — RETURN TO IED TO MARBURG — PICK UP AND DROP OFF EN ROUTE — TURN LEFT INTO AND RBURG SECONDARY — RETURN AND TURN LEFT INTO AND ALONG N2, P196 (MAIN 2D WITH P196, TURN LEFT INTO AND ALONG SLIPWAY ST, TURN RIGHT INTO PORT
F	RETURN JOURNI	ΞY	
F C A A L L	RD TURN RIGHT OFF NEXT TO HL ALONG PINE ST- ALONG WATTLE ALONG P200, TU LL 025 PICK UP A AND DROP OFF A	INTO AND ALONG N2 — PICK UP AND DROP O' ANGANANI PRIMARY — RETURN INTO AND AL – PICK UP AND DROP OFF NEXT TO MERLEWC DR, PALM DR, N2, AT MARBURG TURN RIGHT I RN RIGHT INTO AND ALONG P482, PROCEED T IND DROP OFF ALONG 1.41025 — RETURN AND	INTO AND ALONG SLIPWAY ST, TURN RIGHT INTO AND ALONG P196 (MAIN HARDING F NEXT TO MERLEWOOD SECONDARY — PROCEED WITH N2 — PICK UP AND DROP NG N2, TURN LEFT INTO AND ALONG PALM DR, WATTLE OR, TURN RIGHT INTO AND DD PRIMARY AND MERLEWOOD PRE — PRIMARY, RETURN AND TURN LEFT INTO AND DITO AND ALONG PALM DROP OFF ALONG P200 — PROCEED INTO AND D2125 / RAY NKONYENI ROAD, TURN RIGHT INTO AND ALONG LU 25, PROCEED WITH TURN RIGHT INTO AND ALONG D105, PROCEED WITH TURN RIGHT INTO AND ALONG D106, TURN LEFT INTO AND ALONG D06, A2408, A2407 AND ALONG D916, TURN RIGHT INTO AND ALONG D916, TURN ALONG A2413, A2410, A2409, A2408, A2407
12.18 H	KZPRERC274136	6/1 - 1.1 GAMALAKHE TO PORT SHEPSTONE	
A	ALTERNATE ROU	JTE 1	
C T F A S L	CRESTON COLLE TURN RIGHT INT RETURN INTO AI AND ALONG DEN SHEPSTONE ST, LEFT INTO AND /	EGE — PICK UP AND DROP OFF ALONG D440 — O AND ALONG RI 02, TURN LEFT INTO AND ALC ND ALONG BAZLEY ST — TURN RIGHT INTO AN INIS SHEPSTONE ST — PICK UP AND DROP OF TURN LEFT INTO AND ALONG VOORTREKKER	AS PER 1.1 ABOVE UP TO SKOGHEIM, TURN RIGHT INTO AND ALONG D440 TO TURN LEFT INTO AND ALONG MARINE DR PICK UP AND DROP OFF ALONG R620 — NG BAZLEY ST PICK UP AND DROP OFF NEXT TO PORT SHEPSTONE HOSPITAL — J ALONG CONNOR ST, TURN LEFT INTO AND ALONG REYNOLDT ST, TURN LEFT INTO NEXT TO PORT SHEPSTONE JUNIOR / SENIOR PRIMARY — PROCEED WITH DENNIS ST PICK UP AND DROP NEXT TO SUID NATAL HIGH SCHOOL RETURN AND TURN O AND ALONG RYDER ST PICK UP AND DROP OFF NEXT TO SHOPRITE AND TOTAL
F	RETURN JOURN	ΞY	
		ALAKHE TOWNSHIP GENERALLY ALONG THE	ORWARD ROUTE IN REVERSE.
		6/2 - 1.1 GAMALAKHE TO PORT SHEPSTONE	
F V E	WHITE CITY — P EN ROUTE — RE HIND AND PORT	D TAXI RANK IN GAMALAKHE, FOLLOW ROUTE ICK UP AND DROP OFF NEXT TO COVENANT C TURN TO WHITE CITY, CROSS P464 AND JOIN I	AS PER 1.1 ABOVE UP TO MARBURG, PROCEED INTO AND ALONG P464, PROCEED TO IURCH — PROCEED INTO AND ALONG STRELITZIARD ST — PICK UP AND DROP OFF ELICAN ST, TURN RIGHT ONTO ALBERSVILLE RD — PICK UP AND DROP OFF NEXT JAI LBERSVILLE RD, TURN LEFT INTO AND ALONG MEMORIAL / REYNOLDT ST, TURN KI RANK
C	OR		
F	PICK UP AND DR	D TAXI RANK IN GAMALAKHE FOLLOW ROUTE . OP OFF EN ROUTE — PROCEED WITH DL 014 4	S PER 1.1 ABOVE UP TO SKOGHEIM, TURN LEFT INTO AND ALONG D247, DL 014 — ND TURN RIGHT INTO AND ALONG N2 — PICK UP AND DROP OFF EN ROUTE — TURN WAY ST, TURN RIGHT INTO PORT SHEPSTONE TAXI RANK.
F	RETURN JOURNI	ΞY	
F	RETURN TO GAN	IALAKHE TOWNSHIP GENERALLY ALONG THE	ORWARD ROUTE IN REVERSE.

2		transport         Department:         Transport         Province of KwaZulu-Natal	GAZETTE LGKZNG10-2023-JUN REGION: ALL
12.	20 KZPRERC2	741366/3 - 1.1 GAMALAKHE TO PORT SHEPSTON	F
	ALTERNAT		-
	FROM APP TURN RIGH TO SOUTH LEFT INTO TURN LE NEXT TO R RD, JOIN M	ROVED TAXI RANK IN GAMALAKHE TOWNSHIP, F IT INTO AND ALONG P55, TURN RIGHT ONTO RO COAST TOYOTA — RETURN ONTO ROUND — AE AND ALONG R620, TURN LEFT INTO AND ALONG FT INTO AND ALONG ENTERPROSE / LALA RD, T ADIO SUNNY SOUTH, UGU MUNICIPALITY DISAS	COLLOW ROUTE AS PER 1.1 ABOVE UP TO IZOTSHA, UND - ABOUT, TURN LEFT ONTO SOUTH COAST TOYOTA — PICK UP AND DROP OFF NEXT SOUT, TURN RIGHT INTO AND ALONG P55 — PICK UP AND DROP OFF EN ROUTE — TURN UMDONI ST / HAAKON ST / SANDDUNE LN AND BACK — PICK UP AND DROP OFFEN ROUTE URN RIGHT INTO AND ALONG RANGE RD, LALA RD, ALESUND RD PICK UP AND DROP OFF TER MANAGEMENT CENTRE — PROCEED WITH N2, TURN LEFT INTO AND ALONG QUARRY IS SHEPSTONE ST, TURN LEFT INTO AND ALONG RYDER ST, PROCEED INTO PORT
	OR		
	ALTERNAT	VELY	
	OFF ALONG N2 — PICK INTO AND /	3 LL 025 — TURN RIGHT INTO AND ALONG P55, F UP AND DROP OFFEN ROUTE — TURN LEFT INT ALONG SLIPWAY ST, TURN RIGHT INTO PORT SH	JTE AS PER 1.1 UP TO D916, TURN RIGHT INTO AND ALONG LL 025 — PICK UP AND DROP PROCEED WITH P55 AND TURN LEFT INTO AND ALONG P200, TURN RIGHT INTO AND ALONG O AND ALONG MAIN HARDING RD — PICK UP AND DROP OFF ALONG P 196, TURN LEFT IEPSTONE TAXI RANK.
	RETURN JO	DURNEY	
	-		N TO GAMALAKHE TOWNSHIP GENERALLY ALONG THE FORWARD ROUTE IN REVERSE.
12.		741366/4 - 1.1 GAMALAKHE TO PORT SHEPSTON	E
	ALTERNAT	E ROUTE 4	
	INTO AND J AND DROP AND ALON- INTO AND J AND ALON- INTO AND J R102, TURI PICK UP AN PICK UP AN RYDER ST	ALONG ROBIN RD / STRELITZIA RD / JACARANDA OFF ALONG R620 - TURN LEFT INTO AND ALON S SEAWARD LN 57, KING HARON RD 5, R620, R11 ALONG ABINGDON ST — PICK UP AND DROP OFI ALONG OLD DURBAN RD OR MGAZI AVENUE, PR MKHUHLWA RD / MDONI RD, TURN RIGHT INTO ALONG COMMERCIAL RD, PROCEED AND TURN I RIGHT INTO AND ALONG AIKEN ST — PICK UP . ID DROP OFF ALONG P464 — PROCEED WITH P. ID DROP OFF ALONG P464 — PROCEED WITH P. ID DROP OFF STONE TAXI RANK.	UTE AS PER 1.1 ABOVE UP TO IZOTSHA, TURN RIGHT INTO AND ALONG P55, TURN LEFT RD, PROCEED INTO AND ALONG STOTT ST, TURN LEFT INTO AND ALONG R620 — PICK UP 3 LENA RD / HARRISON DR, TURN LEFT INTO AND ALONG UMDONI RD 7, TURN RIGHT INTO 12 —PICK UP AND DROP OFF NEXT TO PORT SHEPSTONE COUNTRY CLUB — TURN LEFT 5 NEXT TO SPAR SUPERMARKET AND ALONG ABINGDONS T - RETURN AND TURN RIGHT COEED TO PARK RD OR TURN LEFT INTO AND ALONG MICHWOOD RD, TURN RIGHT COEED TO PARK RD OR TURN LEFT INTO AND ALONG MICHWOOD RD, TURN RIGHT COEED TO PARK RD OR TURN LEFT INTO AND ALONG MICHWOOD RD, TURN RIGHT COEED TO PARK RD OR TURN LEFT INTO AND ALONG MICHWOOD RD, TURN RIGHT COEED TO PARK RD OR TURN LEFT INTO AND ALONG MICHWOOD RD, TURN RIGHT COEED TO PARK RD OR TURN LEFT INTO AND ALONG MICHWOOD RD, TURN RIGHT COEED TO PARK RD OR TURN LEFT INTO AND ALONG MICHWOOD RD, TURN RIGHT COEED TO PARK RD OR TURN TURN RIGHT INTO AND ALONG SHOOTER'S HILL — 440, TURN LEFT ONTO PELICAN ST, TURN RIGHT INTO AND ALONG ALBERSVILLE RD — ALONG MEMORIAL / REYNOLDT ST, TURN RIGHT INTO AND ALONG NELSON MANDELA DR /
	RETURN JO		
40			KHE TOWNSHIP GENERALLY ALONG THE FORWARD ROUTE IN REVERSE.
12.		741366/5 - 1.1 GAMALAKHE TO PORT SHEPSTON	E
	PROCEED P196, TURN TURN LEFT ALONG CR	ROVED TAXI RANK IN GAMALAKHE TOWNSHIP, F WITH P55, TURN LEFT INTO AND ALONG R61, EX I LEFT INTO AND ALONG PROTEA ST, CROSS P4 INTO AND ALONG OCEAN VIEW TO RA ENGAR I SECENT ST, CROSS P464, TURN LEFT INTO AND	OLLOW ROUTE AS PER 1.1 ABOVE UP TO IZOTSHA, TURN RIGHT INTO AND ALONG P55, IT FREEWAY AT MARBURG, TURN LEFT INTO AND ALONG N2, TURN LEFT INTO AND ALONG 64, PROCEED INTO AND ALONG DAIRY ST, TURN RIGHT INTO AND ALONG FRIESLAND DR, PRIMARY — PICK UP AND DROP OFF EN ROUTE — RETURN AND TURN LEFT INTO AND ALONG DEEP VALE RD / ANDREASON ST — PICK UP AND DROP OFF ALONG ANDREASON OLDT ST / P196 / MANDELA EXTENSION AND RYDER ST INTO PORT SHEPSTONE TAXI RANK.
	RETURN JO	URNEY	
		O GAMALAKHE TOWNSHIP GENERALLY ALONG	HE FORWARD ROUTE IN REVERSE.
12.	23 KZPRERC2	742493 - 1.4 GAMALAKHE TO MARGATE	
	ALTERNAT	E ROUTE 1	
	FORWARD	JOURNEY	
	TURN LEFT KWAMADL/ INTO AND / ALONG R62 TO PAVILLI FROM APP BUCKINGH	INTO AND ALONG D916 — PICK UP AND DROP ( NLA — TURN RIGHT INTO AND ALONG A2407, A2 ALONG L1025 — PICK UP AND DROP OFF EN ROI 20, TURN LEFT INTO AND ALONG MARINE DR — ON AND MARGATE POLICE STATION — TURN LE ROVED TAXI RANK IN GAMALAKHE, FOLLOW RO AM RD, TURN LEFT INTO AND ALONG MITCHELL	UTE AS PER 1.4 ABOVE UP TO D916, TURN LEFT INTO AND ALONG D1089, RETURN AND DFF AT GUGULETHU, SANGWENI, OKHALWENI, ENSANGWINI, EMOOLOMBENI, AND D68, A2409, A2410, AND A2413, RETURN AND PROCEED INTO AND ALONG D916, TURN LEFT JTE PROCEED AND TURN RIGHT INTO AND ALONG P55, R620 PICK UP AND DROP OFF FURN RIGHT INTO AND ALONG UPLANDS / ERASMUS ST— PICK UP AND DROP OFF NEXT IFT INTO AND ALONG R620, TURN LEFT INTO EMOYENI TAXI RANK OR ALTERNATIVELY UTE AS PER 1.4 ABOVE UP TO P55 (SOUTH COAST MALL ), TURN RIGHT INTO AND ALONG / GREY / QUEEN ST, TURN RIGHT INTO AND ALONG BUGLE RD, TURN LEFT INTO AND ALONG / CK UP AND DROP OFF ALONG R620 PROCEED WITH R620, TURN LEFT INTO EMOYENI TAXI
	RETURN JO	JURNEY	
	RETURN TO	O GAMALAKHE GENERALLY ALONG THE FORWA	RD ROUTE IN REVERSE.

		<b>transport</b> Department: Transport		GAZETTE LGKZNG10-2023-JUN REGION: ALL
	ALL STUKLING SLOPE	Province of KwaZulu-Natal		REGION: ALL
12.24	KZPRERC27424	93/2 - 1.4 GAMALAKHE TO MARGATE		
	ALTERNATE RC	DUTE 3		
	FORWARD JOU	RNEY		
	LEFT INTO AND PICK UP AND D AND ALONG BC LEFT INTO AND SEASLOPE, MA AND ALONG HA ALONG STEYNS RIGHT INTO AND ALON TURN LEFT INT 29, RIDGE RD 9	ALONG WINGATE AVE, TURN RIGHT INTO A ROP OFF EN ROUTE — TURN LEFT INTO AN INZAIER ST 20, TURN RIGHT INTO AND ALO ALONG LOUIS BOTHA 8 TO LEONARD RD 5 RGATE SPORT'S SCHOOL - TURN LEFT INT RCOURT ST, TURN LEFT INTO AND ALONG S RD, PROCEED TO MOURANTE RD, TURN F D ALONG WARTSKI / LAWENSKI DR 63, TUR IG TURNBULL RD — PICK UP AND DROP OF O AND ALONG MARINE DR OR ALTERNATIV	AND ALONG ALEXANDER AVE, TURN RIGHT I ID ALONG PETER RD, TURN RIGHT INTO ANE NG FREDERICK RD 79, 49, 26, TURN LEFT INTO 3, TURN LEFT INTO AND ALONG SHEPSTONE O AND ALONG LAWENSKI DR, TURN RIGHT I KRUGER RD, TURN LEFT INTO AND ALONG I RIGHT INTO AND ALONG HARCOURT ST, TUR IN RIGHT INTO AND ALONG WINDSOR AVE 1 FE NROUTE — CROSS R620 AND JOIN NATI ELY TURN LEFT INTO AND ALONG ERAT LI RD 60, TURN LEFT INTO AND ALONG HORESTE LL RD 60, TURN LEFT INTO AND ALONG REAT	NTO AND ALONG O'RELLY RD, TURN LEFT INTO BROWN'S RD, AND BACK TURN RIGHT INTO AND IN RIGHT INTO AND ALONG O'REILLY RD, TURN TO ELGIN PL. CARILSE CRESC, TURN RIGHT
	RETURN ROUT	Ξ		
	RETURN TO GA	MALAKHE GENERALLY ALONG THE FORWA	ARD ROUTE IN REVERSE.	
12.25	KZPRERC27424	93/3 - 1.4 GAMALAKHE TO MARGATE		
	ALTERNATE RC	DUTE 4		
	FORWARD JOU	RNEY		
	INTO AND ALON PROCEED WITH LOCK, TURN LE ONTO QUARRY R620 — PICK UI UPLANDS / ERA	IG P520, TURN RIGHT INTO AND ALONG D3 1 MZOBE RD, TURN LEFT INTO AND ALONG FT ONTO LINKS RD / TEDDER AVE, PROCEI RD — PICK UP AND DROP OFF AT EXTENS P AND DROP OFF ALONG R620 - TURN LEFT	37, PROCEED TO MZOBE RD — PICK UP AND D337 / P520, TURN RIGHT INTO AND ALONG ED AND TURN LEFT ONTO ALEXANDER AVE, ION 8 — RETURN AND TURN LEFT INTO AND "INTO AND ALONG MARINE DR— PICK UP AY TO PAVILLION AND MARGATE POLICE STAT	P200, TURN LEFT INTO AND ALONG BOBBY TURN RIGHT ONTO WINGATE AVE, TURN LEFT
	RETURN JOURN	NEY		
			NERALLY ALONG THE FORWARD ROUTE IN	REVERSE.
12.26	KZPRERC27424	93/4 - 1.4 GAMALAKHE TO MARGATE		
	ALTERNATE RC	DUTE 5		
	FORWARD JOU	RNEY		
	LUSTRE PLATIN PIONEER RD, T CRANE RD, TUF SETTLERS RD, TO CHIDDINGS	IG, EZINSIMBINI, AND CHRISTIAN COLLEGE URN LEFT INTO AND ALONG JULIA RD, TUR RN LEFT INTO AND ALONG CAPTAIN DAVIES RETURN TO CAPTAIN DAVIES RD, TURR NI TONE RD, RETURN TO PIONEER RD, TURN	TURN LEFT INTO AND ALONG PIONEER RD AND ALONG CHARLES ADAMS N RIGHT INTO AND ALONG CHARLES ADAMS RD, TURN RIGHT INTO AND ALONG HALSTE	S RD, TURN LEFT INTO AND ALONG JOHN RD RD, TURN LEFT INTO AND ALONG K UP AND DROP OFF EN ROUTE — PROCEED ROP OFF EN ROUTE- PROCEED AND TURN
	RETURN JOURN	NEY		
		MALAKHE GENERALLY ALONG THE FORWA		
12.27	KZPRERC27425	91 - 1.2 GAMALAKHE TO PORT SHEPSTONE		
	FORWARD JOU	RNEY		
	ROUTE PROCEL AND ALONG QU AND DROP OFF FREEWAY AT M TURN RIGHT IN ALONG WINGAT AND DROP OFF MIDDLE SCHOO WARTSKI DR — OFF NEXT TO S — OFF NEXT TO S — PROCEED W AND DROP OFF	ED TO MZOBE RD, TURN LEFT INTO AND AL IARRY RD (EXTENSION 8). — PICK UP AND I EN ROUTE — RETURN AND PROCEED WIT IARBURG, TURN LEFT INTO AND ALONG N2 TO PORT SHEPSTONE TAXI RANK OR ALTE FE AVENUE, TURN LEFT INTO AND ALONG A EN ROUTE — TURN LEFT INTO AND ALONG OLO U, — TURN LEFT INTO AND ALONG LOUIS B PICK UP AND DROP OFF NEXT TO SEASIO IARGATE POLICE STATION AND PAVILLION 9 RIGHT INTO AND ALONG RE20 — PICK UP OUTH COAST TOYOTA — RETURN AND TUI ITH P55, TURN LEFT INTO AND ALONG RE20 NEXT TO PICK N PAY — TURN LEFT INTO	ONG D337, P520, P200, TURN RIGHT INTO AN DROP OFF EN ROUTE — RETURN AND TURN H QUARRY RD, TURN LEFT INTO AND ALONG , P196 — PICK UP AND DROP OFF ALONG P1 RNATIVELY FOLLOW ROUTE AS PER 1.2 ABG LEXANDER AVENUE, TURN RIGHT INTO AND B ROOSEVELDT ST / CHRISTOPHER ST / LIOI OTHA AVENUE, TURN RIGHT INTO AND ALON PE, MARGATE HOSPITAL, CHECKERS — PRC - TURN LEFT INTO AND ALONG UPLANDS RI AND DROP OFF ALONG R620 — TURN LEFT RN RIGHT INTO AND ALONG P55 — PICK UP , ) — PICK UP AND DROP OFF ALONG R620 — ND ALONG AIKEN ST — PICK UP AND DROP	NG WARTSKI / LAWENSKI DR, PROCEED WITH DCEED TO ERASMUS ST — PICK UP AND DROP D, MARINE DR— PICK UP AND DROP OFF EN INTO AND ALONG P55 — PICK UP AND DROP AND DROP OFF NEXT TO SOUTH COAST MALL TURN RIGHT INTO AND ALONG R102 — PICK UP

		transnort		
25		transport     Department:		GAZETTE
1	No. A	Transport		LGKZNG10-2023-JUN
	And a sum	Province of KwaZulu-Natal		REGION: ALL
12.28	KZPRERC274268	39 - 1.2 PORT SHEPSTONE TO GAMALAKH	E	
	RETURN JOURN	EY		
	SHELLY BEACH, SLIPWAY ST, TU PICK UP AND DF RIGHT INTO AND UP AND DROP C — TURN LEFT IN POLICE STATIOI ALONG TEDDER LEFT INTO AND OR ALTERNATIV EXT 7, TURN RIC	ST MICHAEL'S, UVONGO, MANABA, MARG RN LEFT INTO AND ALONG MELSON MANE 80P OFF ALONG R102 —TURN LEFT INTO / b) ALONG P55 — PICK UP AND DROP OFF N FF NEXT TO SOUTH COAST MALL — TURN ITO AND ALONG MARINE DR, TURN RIGHT N, PAVILLION — PROCEED TO WARTSKI / / JELLICOE AVENUE, TURN LEFT INTO AN ALONG QUARRY RD PICK UP AND DROP C TELY FROM P/SHEPSTONE T/RANK TURN B GHT ONTO SEASLOPES / QUARRY RD, PICC IPROCEED INTO AND ALONG P200, TURN	ATE, MARGATE EXT 3, 7 & 8 KWANOSITHA AN VELA DR, TURN RIGHT INTO AND ALONG AIKE NUD ALONG R620, PROCEED WITH R620 — PI EXT TO SOUTH COAST TOYOTA — RETURN / I RIGHT INTO AND ALONG R620, PROCEED W INTO AND ALONG UPLANDS RD / ERASMUS 3 AWENSKI DR, TURN LEFT INTO AND ALONG I D ALONG ALEXANDER AVENUE, TURN RIGHT IF NEXT TO EXTENSION 8 RETURN AND TUP	CK UP AND DROP OFF ALONG R620 — TURN AND TURN RIGHT INTO AND ALONG P55 — PICK ITH R620 PICK UP AND DROP OFF ALONG R620 ST PICK UP AND DROP OFF NEXT TO MARGATE ROOSEVELDT ST, TURN RIGHT INTO AND INTO AND ALONG WINGATE AVENUE, TURN RN RIGHT INTO AND ALONG WINGATE AVENUE DNTO N2, TURN RIGHT ONTO R61, EXIT R61 AT IHT ONTO WINGATE RD, RETURN TO PORT
12.29	KZPRERC27427	38 - 1.3 GAMALAKHE TO PORT SHEPSTON	E	
	FORWARD JOUR	RNEY		
	PROCEED TO D: AVENUE / QUAR JOIN R61, EXIT F TURN LEFT IN GAMALAKHE, FC ALONG ALEXAN AVENUETURN /WARTSKI DR DROP OFF NEXT SHOPRITE, PRIC DR TURN RIG TRADE DEPOT, ALONG P55, TUF RETURN AND TI RETURN AND TI RETURN AND TI NTO AND ALON BAZLEY ST DENNIS SHEPST WITH RYDER ST	2125 WHICH BECOMES P482, PROCEED TC RY RD — PICK UP AND DROP OFF AT EXT REEWAY AT MARBURG, TURN LEFT INTO TO AND ALONG SLIPWAY RD TURN RIGHT JLOW ROUTE AS PER 1.3 ABOVE UP TO 0 DER AVENUE, TURN RIGHT INTO AND ALO RIGHT INTO AND ALONG LINKS RD, TURY PICK UP AND DROP OFF AT SEASLOPE / 1 TO MARGATE POLICE STATION / PAVILIO E AND PRIDE — TURN LEFT INTO AND ALONG RID PARK, UVONGO, ST MICHAEL - ON RN LEFT ONTO ROUND ABOUT, PROCEED WIN LEFT ONTO ROUND ABOUT, TURN RN LEFT ONTO ROUND ABOUT, TURN G BAZLEY ST — PICK UP AND DROP OFF 1 CK UP AND DROP OFF ALONG BAZLEY ST INTO PORT SHEPSTONE TAXI RANK.	AND ALONG N2, TURN RIGHT INTO AND ALO INTO PORT SHEPSTONE TAXI RANK OR ALTE IUARRY RD, TURN RIGHT INTO AND ALONG V NG JELLICOE / TEDDER AVENUE — PICK UP / ILEFT INTO AND ALONG BOBBY LOCK, LOUIS / ARGATE HOSPITAL / CHECKERS — PROCEE N — TURN LEFT INTO AND ALONG UPLANDS NG MARINE DR, PROCEED WITH MARINE DF H R620 PICK UP AND DROP OFF ALONG R620 SEA, ABRIE SPIES, ESKOM, SHELLY BEACH, TO SOUTH COAST TOYOTA — PICK UP AND - PICK UP AND DROP OFF ALONG R620 — TU IEXT TO PORT SHEPSTONE HOSPITAL — RE — TURN LEFT INTO AND ALONG CONNOR / M DER ST— PICK UP AND DROP OFF NEXT TO :	00, TURN LEFT INTO AND ALONG WINGATE IND ALONG WINGATE AVENUE / SEASLOPE RD, NG P196 — PICK UP AND DROP OFF EN ROUTE ERNATIVELY FROM APPROVED TAXI RANK IN VINGATE AVENUE, TURN LEFT INTO AND AND DROP OFF ALONG JELLICOE / TEDDER S BOTHA AVENUE, TURN RIGHT INTO LAWENSKI D INTO AND ALONG ERASMUS RD PICK UP AND RD — PICK UP AND DROP OFF NEXT TO R — PICK UP AND DROP OFF ALONG MARINE D E CROSSROADS, SPAR SUPERMARKET, PROCEED WITH R620, TURN LEFT INTO AND DROP OFF NEXT TO SOUTH COAST TOYTA — DROP OFF NEXT TO SOUTH COAST MALL — RN RIGHT INTO AND ALONG R102, TURN LEFT TURN AND TURN LEFT INTO AND ALONG IC ARTHUR ST, TURN RIGHT INTO AND ALONG
12.30	KZPRERC274278	37 - 1.3 PORT SHEPSTONE TO GAMALAKH		
	MICHAEL'S — OI THE FORWARD INTO AND ALON UP AND DROP C OFF ALONG R62 TOYOTA — RETI AND ALONG R62 OFF EN ROUTE STATION, PROC INTO AND ALON AVENUE, TURN QUARRY RD, TU	ED TAXI RANK IN PORT SHEPSTONE, PICK N SEA, UVONGO, MANABA, MARGATE, EXT ROUTE IN REVERSE, OR ALTERNATIVELY G DENNIS SHEPSTONE ST, TURN LEFT IN: IFF EN ROUTE TURN RIGHT INTO AND ALONG P55 URN AND TURN RIGHT ONTO P55 — PICK IVRN RIGHT INTO AND ALONG UPLAND ED TO WARTSKI / LAWENSKI DR — PICK G TEDDER / JELLICOE AVENUE, TURN LEF LEFT INTO AND ALONG WINGATE AV	TURN LEFT INTO AND ALONG P196, TURN RI O AND ALONG MC ARTHUR / CONNOR ST, TI NIG R102, TURN LEFT INTO AND ALONG R620 TURN LEFT ONTO ROUND — ABOUT-PICK U JP AND DROP OFF NEXT TO SOUTH COAST M ROP OFF ALONG R620 — TURN LEFT INTO A S / ERASMUS RD — PICK UP AND DROP OFF UP AND DROP OFF EN ROUTE TURN LEFT IN T INTO AND ALONG ALEXANDER AVENUE, T INTO AND ALONG ALEXANDER AVENUE, T	NTO SUIPWAY ST, RETURN GENERALLY ALONG GHT INTO AND ALONG RYDER ST, TURN RIGHT INR RIGHT INTO AND ALONG BAZIEY ST — PICK , PROCEED WITH R820 — PICK UP AND DROP P AND DROP OFF NEXT TO SOUTH COAST IALL — PROCEED WITH P55, TURN RIGHT INTO ND ALONG MARINE DR - PICK UP AND DROP NEXT TO PAVILLION / MARGATE POLICE TO AND ALONG SHEPSTONE AVE, TURN RIGHT JRN RIGHT INTO AND ALONG WINGATE — RETURN AND TURN RIGHT INTO AND ALONG IOCEED TO GAMALAKHE TOWNSHIP - TURN
12.31	KZPRERC274283	36 - 1.4 GAMALAKHE TO MARGATE		
	FORWARD JOUF	RNEY		
	UP AND DROP C INTO AND ALON ALONG MARINE TO PAVILLION / I TAXI RANK	IFF EN ROUTE — RETURN AND LEFT INTO G D202, TURN RIGHT INTO AND ALONG RE DR— PICK UP AND DROP OFF EN ROUTE MARGATE POLICE STATION — -PICK UP AI		ONG D2125, PROCEED TO P482, PROCEED OP OFF ALONG R620 —TURN LEFT INTO AND ERASMUS ST PICK UP AND DROP OFF NEXT
	RETURN JOURN			
	RETURN TO GAI	MALAKHE TOWNSHIP GENERALLY ALONG	THE FORWARD ROUTE IN REVERSE.	

		transport		GAZETTE			
Q.		Department:		LGKZNG10-2023-JUN			
		Transport		REGION: ALL			
	Salar Salar	Province of KwaZulu-Natal		REGION: ALL			
12.32	KZPRERC27429	34 - 1.8 GAMALAKHE TO MARGATE BY W	AY OF PORT SHEPSTONE				
	FORWARD JOURNEY						
	P200 — PICK UP ONTO MARINE [ P196/MAIN HAR ONTO RYDER S BAZLEY ST - PIC PICK UP & DROU OPPOSITE ZEBF RIGHT ONTO P5 MOTORS ETC - 1 SOUTH COAST I & DROP OFF AT ENKONGWEN]. RD, PROCEED C TO ALEX&ER RI COMMUTERS A' AVE 10 — PICK FLAMBOYANT A TURN RIGHT ON	2 & DROP OFF AT IZOTSHA, EMNQAMULE DR TO PORT SHEPSTONE) SKOGHEIM - DING RDI NELSON M&ELA DR - PICK UP TREET, TURN RIGHT ONTO DENNIS SHE XC UP & DROP OFF OPPOSITE OGWINI W P OFF OPPOSITE BATTERY CENTRE - RE RA, UGU REGIONAL OFFICE, NASH SERV 55, TURN LEFT ONTO ROUND - ABOUT, P PICK UP & DROP OFF OPPOSITE SOUTH MALL PICK UP & DROP OFF ZONE - PICK SHELLY BEACH, OPPOSITE ESKOM, SU TURN LEFT ONTO MARINE DR PICK UP & SNTO WARTSKI/ LAWENSKI DR, TURN LE D, TURN RIGHT ONTO WINGATE AVE/SE T KWAMASINENGE SETTLEMENT - RETU UP & DROP OFF COMMUTERS EN ROUT IVE 3, WATTLE RD, FIR AVE, TURN RIGHT VE 3, WATTLE RD, FIR AVE, TURN RIGHT	ZZWENI (OR ALTERNATIVELY TURN RIGHT ONT TURN RIGHT ONTO N2 AT MARBURG - PICK UP & DROP OFF OPPOSITE BATES, MARBURG CLI PSTONE/ MITCHELL DR, TURN LEFT ONTO ART VATER SUPPLY, HIBISCUS & PORT SHEPSTONE ETURN TO BAZLEY ST, TURN RIGHT ONTO R102 VICE STATION, MAC DONALD FARM, DAWN VIEV ROCEED TO SOUTH COAST TOYOTA, BMW, HIN I COAST TOYOTA - RETURN TO ROUND - ABOU' UP & DROP OFF - RETURN & TURN LEFT ONTO RF BAY, ST MICHAEL'S ON SEA, SPAR SUPPERI & DROP OFF IN MARGATE TOWN TURN RIGHT ASLOPE RD, TURN LEFT ONTO ASLOPE RD, TURN LEFT ONTO EXTENSION 8/ C IRN TO WINGATE AVE, ORSSWINGATE AVE O — TURN LEFT ONTO BAUHANIK AVE 15. TURN	& DROP OFF AT MARBURG - TURN LEFT ONTO NIC, BP GARAGE, TAJ HOTEL - TURN RIGHT HUR ST/ CONNOR ST, TURN RIGHT ONTO HURST/CONNOR ST, TURN RIGHT ONTO HOSPITAL, TURN LEFT ONTO COOLEY ST - , TURN LEFT ONTO R620 - PICK UP & DROP OFF V, BEACH TERMINUS, MYOLA, DR INN - TURN 40, PG GLASS, SIGNL&, MIDAS, GENERAL T, TURN RIGHT ONTO P55 - TURN LEFT ONTO P55, TURN RIGHT ONTO MARINE DR - PICK UP MARKET, UVONGO BIRD PARK, MANABA, ONTO UPL&S RD, TURN RIGHT ONTO ERASMUS J ELLICOET TEDDER ST, PROCEED STRAIGHT JUARRY RD - PICK UP & DROP OFF INTO BAUHANIA AVE 45, TURN LEFT ONTO FIR N LEFT ONTO AZLEA ST 9, 31, LEFT ONTO GATE AVENUE, TURN LEFT ONTO ALEX&ER RD,			
12.33	KZPRERC27429	83 - 1.8 MARGATE BY WAY OF PORT SHE	EPSTONE TO GAMALAKHE				
	RETURN JOURN	IEY					
	FROM MARGATI	E TAXI RANK RETURN TO PORT SHEPST	ONE / GAMALAKHE GENERALLY ALONG THE F	ORWARD ROUTE IN REVERSE.			
12.34	KZPRERC27430	32 - 1.6 GAMALAKHE TO PORT SHEPSTC	DNE				
	FORWARD JOUI	RNEY					
12.35	FROM MARGATI RIGHT ONTO UF WARTSKI DRIVE AVE, TURN LEFT LEFT INTO & AL QUARRY RD, TL AVE TURN RIGH DROP NEXT TO CONNOR ST, TL SHEPSTONE JU TURN LEFT INTO	E, MARGATE - GAMALAKHE TAXI ASSOC PL&S / ERASMUS RD - PICK UP COMMUT = PICK UP & DROP OFF NEXT TO PICK N T INTO & ALONG ALEX&ER AVE - PICK U ONG QUARRY RD, PROCEED TO EXT 8 F JRN RIGHT INTO & ALONG WINGATE AVE IT INTO & ALONG LOUIS BOTHA AVE, T AVE, TURN RIGHT INTO & ALONG ROO ARGATE HOSPITAL, SHOPRITE, PROCEE INTO & ALONG RE20 - PICK UP & DROP PORT SHEPSTONE HIGH SCHOOL, POR JRN LEFT INTO & ALONG REYNOLDT ST, INIOR / SENIOR PRIMARY / SUID NATAL F	IATION'S TAXIS, PICK UP PASSENGERS FROM I ERS OPPOSITE PRICE & PRIDE, SHOPRITE, MA PAY, - TURN LEFT ONTO ROOSEVELDT ST, TL P & DROP OFF EN ROUTE - TURN RIGHT INTO & ICKUP & DROP OFF BEYOND / AT OR NEAR TH E, TURN LEFT INTO & ALONG ALEX&ER AVE, TU RN RIGHT INTO & ALONG BOBBY LOCK, TURN I SEVELDT ST, PROCEED INTO & ALONG WARTSI ED TO ERASMUS ST, TURN LEFT INTO & ALONG OFF ALONG R620 TURN RIGHT ONTO R102, TU T SHEPSTONE / HIBISCUS HOSPITAL, UGU WAT TURN LEFT INTO & ALONG DENNIS SHEPSTONI IGH SCHOOL RETURN TO DENNIS SHEPSTONI IGH SCHOOL RETURN TO PORT SHEPSTONE TA DR, TURN RIGHT INTO PORT SHEPSTONE T	RGATE POLICE STATION, PROCEED TO JRN RIGHT INTO & ALONG TEDDER/ JELLICOE A LONG SEASLOPES / WINGATE AVE, TURN E TESTING GROUND, RETURN STILL USING RN RIGHT INTO & ALONG JELLICOE / TEDDER RIGHT ONTO LINKS RD, TURN LEFT INTO & KI DR PICK UP & DROP OFF NEXT TO UPL&S RD TURN LEFT INTO & ALONG MARINE RN LEFT INTO & ALONG BAZLEY ST PICK UP & TER SUPPLY - TURN RIGHT INTO & ALONG IE ST - PICK UP & DROP OFF OPPOSITE PORT E ST, TURN LEFT INTO & ALONG RYDER ST,			
12.35			SHE.				
	RETURN JOURN	IEY					
	EXTENSION 3 & ST. TURN LEFT LEFT INTO & AL RIGHT INTO & A RIGHT INTO & A ROBOT PROCES UPL&S RD PICK UP & DROP OFF AVE / SEASLOP REVERSE OR PI	7 & / OR GAMALAKHE TOWNSHIP, TÜRN INTO & ALONG DENNIS SHEPSTONE ST, ONG BAZLEY ST PICK UP & DROP OFF C LONG R102, TURN LEFT INTO & ALONG ILONG SEASLOPES RD, TURN RIGHT IN DE WITH R620 TO MARGATE TOWN / MAI UP & DROP OFF NEXT TO MARGATE PC E ROUTE TURN RIGHT INTO & ALONG ES RD TURN LEFT INTO & ALONG GUAR	I LEFT INTO & ALONG ESCOMBE ST/NELSON M TURN RIGHT INTO & ALONG REYNOLDT ST, TL PPOSITE HIBISCUS / PORT SHEPSTONE HOSP R620 / MARINE DR PICK UP & DROP OFF EN - R O & ALONG QUARY RD TO EXTENSION & LOCA RGATE EXT 3, 7 & 8 - TURN LEFT INTO & ALONG LICE STATION - PROCEED TO WARTSKI DR, TU TEDDER AVE, TURN LEFT INTO & ALONG ALEX	IRN RIGHT INTO & ALONG CONNOR ST, TURN ITAL / PORT SHEPSTONE HIGH SCHOOL TURN OUTE - AT THE 1ST MANABA ROBOT, TURN TION OR ALTERNATIVELY FROM 1ST MANABA S MARINE DR, TURN RIGHT INTO & ALONG IRN LEFT INTO & ALONG ROOSEVELDT ST PICK L&R AVE, TURN RIGHT INTO & ALONG WINGATE CATION RETURN & TURN FORWARD ROUTE IN			

	<b>transport</b> Department:         Transport         Province of KwaZulu-Natal		GAZETTE LGKZNG10-2023-JUN REGION: ALL			
1)	Application Number: APP0157269	2)	Gazette Number: LGKZNG10-2023-JUN			
3)	Applicant: SE XOLO ID NO. 8609085358083 Association: GAMALAKHE TAXI OWNERS ASSOCIATION	4)	Applicant Address: P.O BOX X16623 GAMALAKHE MGOJO ROAD GAMALAKHE 4249			
5)	Existing Licence Holder: NOT APPLICABLE ID NO. NOT APPLICABLE	6)	Existing Licence Holder Address: NOT APPLICABLE			
7)	Type of application: NEW OPERATING LICENCE	8)	Operating Licence Number: NOTAVAILABLE			
9)	Vehicle Type: MINIBUS	10)	1 X 15 (SEATED) + 0 (STANDING)			
11)	Region: UGU-OGWINI					
12.1	2206EX22067A00055114 - GAMALAKHE TO PORT SHEPSTONE VIA SHEL					
	FROM GAMALAKHE TOWNSHIP, OUR TAXIS PROCEED STRAIGHT TO ST MICHAELS USING KNOX GORE ROAD, TURN LEFT ONTO MARINE DRIVE, PROCEED TO R620, TURN RIGHT ONTO R012, TURN LEFT ONTO BAZLEY STREET, TURN RIGHT ONTO REYNOLD STREET, TURN LEFT ONTO DENNIS SHEPSTONE STREET AND BACK, TURN LEFT ONTO RYDER STREET, TURN LEFT ONTO BAZLEY STREET, TURN LEFT ONTO DESTREET, TURN LEFT ONTO MBANGO VALLEY AND BACK, TURN LEFT ONTO ALBERVILLE ROAD, TURN LEFT ONTO UMZIMKHULU SUGAR MILL ROAD /OLD DURBAN ROAD, TURN RIGHT ONTO N2 AND BACK TO R102, TURN LEFT ONTO MAIN HARDING THROUGH ESCOMBE STREET, TURN RIGHT ONTO REYNOLD STREET OR STRAIGHT TO AIKEN STREET, TURN RIGHT ONTO R102/ N2,TURN LEFT ONTO R620 BACK TO GAMALAKHE USING THE ROUTE MENTIONED ABOVE.					
	STOPPING POINTS.					
	FROM GAMALAKHE TOWNSHIP, INKULU, EMQOLOMBENI, QINABOUT, ESIGEDLENI, KWAXABA AND THEMBELIHLE PICKING AND DROPPING OFF PASSENGERS IN THE FOLLOWING AREA:- ST MICHAELS, SURF BAY, MYOLA, BEAXH TERMINUS, DAWN VIEW, OLD MAC DONALD, SHELLY BEACH, DRIVE IN NASH SERVICE STATION, ESAVIDI TECHNICAL COLLEGE, ZEBRA-MBANGO VALLEY, OGWINI REGIONAL OFFICE.PICKS PAY, PORT SHEPSTONE PROVINCIAL HOSPITAL, PORT SHEPSTONE POST OFFICE SHOPRITE CHECKERS, O.K. FURNITURE STORE, PORT SHEPSTONE HIGH SCHOOL, PORT SHEPSTONE JUNIOR PRIMARY, PORT SHEPSTONE SENIOR PRIMARY, SUID-NATAL HOERSKOOL, SUID-NATAL PRIMERE SKOOL, PORT SHEPSTONE PRIMARY, PORT SHEPSTONE SECONDARY SCHOOL, JAI HINDU PRIMARY, R.A. ENGAR PRIMARY, MARBURG PRIMARY, MERLEWOOD PRIMARY, MERLEWOOD SECONDARY, MARBURG SECONDARY, MERLEWOOD PRIMARY AND MERLEWOOD PRE-PRIMARY SCHOOL. DECISION: APPROVED.					
12.2	2206EX22067A00056412 - GAMALAKHE TO PORT SHEPSTONE ROUTE D	ESCRIPTION	:			
	FROM GAMALAKHE TOWNSHIP, TURN LEFT ONTO IZOTSHA/ OLD MAIN BUSHVALE ROAD, TURN RIGHT ONTO R102, TURN LEFT ONTO MAIN HARDING ROAD TO ESCOMBE STREET, TURN RIGHT ONTO AIKEN STREET, TURN LEFT ONTO REYNOLD STREET, TURN LEFT ONTO BAZLEY STREET, TURN RIGHT ONTO R102, TURN LEFT ONTO MAZINE DRIVE, TURN LEFT TO MARGATE TOWN, TURN RIGHT ONTO ERASMUS ROAD, PROCEED ONTO WARTSKI DRIVE, PROCEED TO ROOS VELDT ROAD, TURN LEFT TO NOTO BAZLEY STREET, TURN RIGHT ONTO ERASMUS ROAD, TURN ONTO LOUIS BOTH AVENUE, TURN LEFT ONTO LINKS ROAD, TURN LEFT TO NOTO BOBBY LOCK ROAD, AND BACK, TURN LEFT ONTO BUSHVALE ROAD ONTO WARTSKI DRIVE, TURN LEFT ONTO LINKS ROAD, TURN LEFT TO TEDDER ROAD AND BACK, TURN LEFT ONTO BUSHVALE ROAD OR FROM BOBBY LOCK ROAD TURN RIGHT ONTO LINKS ROAD, TURN LEFT TO TEDDER ROAD, AND DROAD, AND TURN RIGHT ONTO BUSHVALE ROAD TO GAMALAKHE OR BACK TO PORT SHEPSTONE. STOPPING POINTS: PICK UP AND DROP OF PASSENGERS FROM THE FOLLOWING AREAS: GAMALAKHE TOWNSHIP, INKULU, QINABOUT, ESIGEDLENI, KWAXABA, EMQOLOMBENI, MARBURG, PORT SHEPSTONE TOWN, ZEBRA / MBANGO VALLEY, OGWINI REGIONAL OFFICE, NASH SERVICE STATION, PORT SHEPSTONE / ESAVIDI TECHNICAL COLLEGE, PORT SHEPSTONE HOSPITAL, PICK 'N PAY, PORT SHEPSTONE POST OFFICE, O.K. FURNITURE, SHOPRITE CHECKERS, OLD MARD DAND VIEW, BEACH TERMINUS, MYOLA, SURF BAY, ST MICHAEL'S SHELLY BEACH, ESKOM, IVUNGU, IKOMITI EZINYONINI, MANABA FEDERATED TIMBERS, BP GARAGE, ENGINE GARAGE, SPAR SUPERMARKET, MANABA, ENKONGWENI, MARGATE FOWN, CHECKERS, SHOPRITE CHECKERS, SHOPRITE TOWN, CHECKERS, SHOPRITE OPINTES, PORTITE TOWN, CHECKERS, SHOPRITE OPINTE, PICK, SHOPRITE OPINCE, SHOPRITE CHECKERS, SHOPRITE TO TIMBERS, BP GARAGE, ENGINE GARAGE, SPAR SUPERMARKET, MANABA, ENKONGWENI, MARGATE SPORTS SCHOOL, MARGATE PROVINCIAL HOSPITAL, MARGATE POLICE STATION, PICK 'N PAY, VILLAGE OF HAPPINESS, MARGATE SPORTS SCHOOL, MARGATE PROVINCIAL HOSPITAL, MARGATE PROVINCIAL PROVINCIAL POLICE STATION, PICK 'N PAY, VILLAGE OF HAPPINESS, MARGATE SPORTS SCHOOL, MARGATE PROVINCIAL HOSPITAL, MARGATE PRIMARY, MARGATE PRIMARY					
12.3	2206EX22067A00056413 - GAMALAKHE TO PORT SHEPSTONE VIA IZOTS	SHA				
	FROM GAMALAKHE TOWNSHIP PROCEED TO LAMALIA, TURN LEFT ONTO IZOTSHA/ BUSHVALE ROAD, PROCEED TO MARBURG, TURN LEFT ONTO HARDING ROAD/ N2 AND BACK, TURN LEFT ONTO UMZIMKHULU SUGAR MILL ROAD, TURN RIGHT ONTO ALBERSVILLE ROAD, TURN RIGHT ONTO MBANGO VALLEY ROAD AND BACK, TURN RIGHT ONTO ALBERSVILLE ROAD, PROCEED ONTO REYNOLD STREET, TURN RIGHT ONTO DENNIS PORT SHEPSTONE STREET, PROCEED TO MARINE DRIVE AND BACK, TURN RIGHT ONTO REYNOLD STREET, TURN LEFT ONTO BAZLEY STREET, TURN LEFT ONTO R102, TURN LEFT ONTO R102, TURN LEFT ONTO ALBERSVILLE ROAD, PROCEED ONTO REYNOLD STREET, TURN RIGHT ONTO DENNIS PORT SHEPSTONE STREET, PROCEED TO MARINE DRIVE AND BACK, TURN RIGHT ONTO REYNOLD STREET, TURN LEFT ONTO BAZLEY STREET, TURN LEFT ONTO R102, TURN LEFT ONTO R102, TURN LEFT ONTO AIKEN STREET AND TURN LEFT ONTO RESCOMBE STREET AND BACK TO GAMALAKHE. STOPPING POINTS: GAMALAKHE - MARGATE TAXI OWNERS ASSOCIATION'S TAXIS TRANSPORT PASSENGERS FROM GAMALAKHE TOWNSHIP, IMKULU, QINABOUT, ESIGEDLENI, EMQOLOMBENIAND THEMBALIHLE FULL OF PASSENGERS PICKING AND DROPPING OF PASSENGERS IN THE FOLLOWING AREA: ZOTSHA, EMNQAMULEZWENI, SKOGHEIM, MARBURG BATES AND PORT SHEPSTONE TOWN, PICK AND DROP OFF LEARNERS AT MARBURG SECONDARY, MELERWOOD SECONDARY, MERLEYWOOD PRIMARY, MERLEWOOD PRE-PRIMARY. MARBURG PRIMARY, R.A ENGAR PRIMARY, PORT SHEPSTONE PRIMARY, JAI HINDU PRIMARY, PORT SHEPSTONE SECONDARY, PORT SHEPSTONE JUNIOR AND SENIOR PRIMARY, SUID-NATAL HOERSKOOL. PORT SHEPSTONE PROVINCIAL HOSPITAL, PORT SHEPSTONE HIGH SCHOOL, PICK 'N PAY, PORT SHEPSTONE POST OFFICE, O.K. FURNITURE, SHOPRITE CHECKERS AND BACK TO GAMALAKHE TOWNSHIP.					
12.4	2206EX22067A00056418 - GAMALAKHE VIA MARGATE TO PORT SHEPST	TONE ROUTE	DESCRIPTION			
	MARGATE - GAMALAKHE TAXI OWNERS ASSOCIATION TAXIS FROM TH MARGATE USING MARINE DRIVE, TURN RIGHT ONTO ERAMUS ROAD, F ALEXANDER ROAD, TURN RIGHT ONTO TEDER STREET, PROCEED TO ROAD, PROCEED TO ROOSEVELDT STREET, WARSTKI DRIVE, TURN LE LEFT ONTO BAZLEY STREET, TURN RIGHT ONTO CONNER STREET, TURN STREET, AND BACK TO RYDER STREET, TURN RIGHT ONTO ESCOMBE STREET, TURN LEFT ONTO MBANUO VALLEY ROAD AND BACK, TURN L ROAD, TURN RIGHT ONTO N2 AND BACK. TURN LEFT ONTO MAIN HARE THE SAME ROUTE AS MENTIONED ABOVE. STOPPING POINTS: OUR TA PASSENGERS FROM THE FOLLOWING AREAS: CHECKERS, PRIDE AND CHECKERS, MARGATE SPORTS SCHOOL, MARGATE PRI- PRIMARY, V MARGATE AIRPORT, EZIMSIMBINI, /LUSTRE PLATINU, KWAMALANDELA EZINYOWINI, KOMITI, ST MICHAEL'S, SURF BAY, ESKOM, SHELLY BEAC SERVICE STATION, PORT SHEPSTONE/ESYIDI TECHNICAL COLLEGE, D N'PAY, PORT SHEPSTONE HIGH SCHOOL, PORT SHEPSTONE PROVINC SENIOR PRIMARY, SUID NATAL HOER SKOOL, PORT SHEPSTONE SENI JAHINDU, MARBURG PRIMARY, MERLERWOOD PRIMARY, MERLERWOOD BACK TO MARGATE USING THE ABOVE MENTIONED ROUTE. DECISION	PROCEED TO D LOUIS BOT FT ONTO R6 IRN LEFT ON STREET, TU EFT ONTO A DING ROAD, F XIS FROM OI PRIDE, MAR ILLAGE OF H I, KWAGXAG) DUWINI REGIO IAL HOSPITA D PRE/PRIMA D PRE/PRIMA	WARSTKI DRIVE, ROOSEVELDT STREET, TURN RIGHT ONTO HA AVENUE, LINKS ROAD, BOBBY LOCK AND BACK TO PETER 20, PROCEED TO MARINE DRIVE, TURN RIGHT ONTO RI02, TURN TO REYNOLD STREET, TURN LEFT ONTO DENNIS SHEPSTONE RN LEFT ONTO ROBINSON STREET, TURN LEFT ONTO REYNOLD LBERSVILLE ROAD, TURN LEFT ONTO UMZIMKHULU/OLD DURBAN PROCEED TO ESCOMBE STREET, RETURN TO MARGATE USING UR PICK UP POINTS IN MARGATE PICK UP AND DROP OFF GATE TOWN, MARGATE POLICE STATION, PICK 'N PAY, SHOPRITE APPINESS, MARGATE PRIVATE HOSPITAL, EXTENSION 387, (A, SOUTH COAST ACADEMY, ENKONGWENI, MANABA, EACH TERMINUS, DRIVE INN, DAWN VIEWOLD MAC DONALD, NASH DNAL OFFICE, OSLO BEACH, IZEBRA' UMBAUGO VALLEY, PICK L, PORT SHEPSTONE JUNIOR PRIMARY, PORT SHEPSTONE ', PORT SHEPSTONE PRIMARY, PORT SHEPSTONE SECONDARY, AND			

	24	4	
		transport	GAZETTE
SAN		Department:	LGKZNG10-2023-JUN
		Transport Province of KwaZulu-Natal	REGION: ALL
<b>12.5</b> 22	206EX2206EZ00	055111 - GAMALAKHE TO MARGATE.	
TU PA MA SH ON	JRN LEFT ONT( ASS SEASLOPE ARINE DRIVE, T HEPSTONE STF NTO MBANGO \	O LOUIS BOTHA AVENUE, TURN RIGHT I (S, PROCEED TO WARTSKI DRIVE, THRO FURN RIGHT ONTO R102, TURN LEFT ON REET AND BACK, TURN LEFT ONTO RYD VALLEY ROAD AND BACK TO ALBERSVII	VALE ROAD, TURN LEFT INTO BOBBY LOCK, TURN RIGHT INTO TEDDER ROAD AND BACK, NTO BOBBY LOCK, TURN, RIGHT ONTO LINKS ROAD, TURN RIGHT ONTO ROOSEVELDT ROAD, JUGH ERASMUS ROAD, TURN RIGHT ONTO MARINE DRIVE, PROCEED TO R620 THROUGH TO ITO BAZLEY STREET, TURN LEFT ONTO REYNOLD STREET, TURN LEFT ONTO DENNIS ER STREET, TURN RIGHT ONTO ESCOMBE STREET, TURN LEFT ONTO REYNOLD, TURN LEFT LE ROAD, TURN LEFT ONTO UMZIMKHULU SUGAR MILL ROAD PROCEED TO MARBURG, TURN ARDING ROAD OR PROCEED TO R102 AND BACK TO PORT SHEPSTONE.
ST	TOPPING POINT	TS.	
UP HC ST EZ SE PA SH SH PR	P AND DROPPI OSPITAL MARG TATION, VILLAG ZINYONINI, IVUI ERVICE STATIO AY, PORT SHEF HEPSTONE HIG HEPSTONE PRI	NG OFF PASSENGERS IN THE FOLLOWIN SATE SPORT SCHOOL, MARGATE PRE-P SE OF HAPPINESS, CHECKERS, PICK N F NGU, IKOMITI ST MICHAEL'S SURF BAY, IN, PORT SHEPSTONE / ESAVIDI TECHN 'STONE PROVINCIAL HOSPITAL, PORT S HI SCHOOL, PORT SHEPSTONE JUNIOR MARY SCHOOL, PORT SHEPSTONE SEC D, R.A ENGAR PRIMARY SCHOOL, MER	IGEDLENI, EMQOLOMBENI, ESIKHALENI, THEMBALIHLE AND KWAXABA TO MARGATE, PICKING VG AREA: MARGATE EXTENSION 3&7, EZINSIMBI/ LUSTRE PLATING, MARGATE PRIVATE RIMARY SCHOOL, MARGATE PRIMARY SCHOOL, SOUTH COAST ACADEMY, MARGATE POLICE YAY, SHOPRITE CHECKERS, KWAMALANDELA, KWAGXAGXA, ENKONGWENI, MANBAA, SHELLY BEACH, MYOLA BEACH TERMINUS, OLD MAC DONALD, DRIVE-IN, DAWN VIEW, NASH ICAL COLLEGE, OGWINI REGIONAL OFFICE, OSLO BEACH, ZEBRA/MBANGO VALLEY, PICK 'N SHEPSTONE POST OFFICE, SHOPRITE CHECKERS IN PORT SHEPSTONE TOWN, PORT PRIMARY SCHOOL, JAIHINDU PRIMARY SCHOLL, MARBURG SECONDARY SCHOOL, MARBURG LEWOOD SECONDARY SCHOOL, MERLEWOOD PRIMARY, SUID-NATAL HOERSKOOL, PORT
<b>12.6</b> 22	206EX2206EZ00	056417 - GAMALAKHE VIA MARGATE VIA	IVUNGU/ST MICHAEL/SHELLY BEACH/IZOTSHA ROUTE DESCRIPTION:
ES TO LO AS QII HA AN	SKOM, SHELLY D WARSTKI DRI DCK AND BACK SSOCIATION'S IMAABOUT, ESI APPINESS, MAF	BEACH AND BACK STILL USING MARINE IVE ONTO ROOSEVELDT STREET PICKIN I, USING THE SAME ROUTE AS MENTION TAXIS PICK UP AND DROP OFF PASSEN GEDLENI, KWAXABA, ST MICHAELS, SH RGATE PRIVATE HOSPITAL, MARGATE S I, LUSTRE PLATING OR VIA ZOTSHA USI	NTO LAMALIA STRAIGHT TO ST MICHAEL'S, TURN LEFT ONTO MARINE DRIVE, PAST SURF BAY, : DRIVE, TURN LEFT INTO MARGATE TOWN, TURN RIGHT ONTO ERASMUS ROAD, PROCEED IG UP AND DROPPING OF PASSENGERS, PROCEED ONTO TEDDER STREET, ACROSS BOBBY ED - ABOVE BACK TO GAMALAKHE TOWNSHIP.STOPPING POINTS: MARGATE - GAMALKHE GERS FROM GAMALAKHE TOWNSHIP, INKULU, THEMBALIHLE, EMQOLOMBENI, ENSAMUWINI, ELLY BEACH, IVUNGU EZINYONINI, MANABA, ENKONGWENI, MARGATEIN TOWN, VILLAGE OF PORT SCHOOL, MARGATE PRE-PRIMARY, MARGATE PRIMARY, SOUTH COAST ACADEMY, NG BUSHYVALE ROAD ZOTSHA, TURN RIGHT ONTO R39, IE SHELLY BEACH, JOIN MARINE
12.7 KZ	ZPRERC272493	/1 - 1.4 GAMALAKHE TO MARGATE	
AL	LTERNATE ROL	JTE 2	
FO	ORWARD JOUR	NEY	
AL 5 / UV OFE STU INT CC RE MCC AN AL DR AL DR 2 - LE EM	_ONG D202, TU VIENNA DR, BV VONGO — TURI FF EN ROUTE F SASLOPES RD, JRN LEFT INTO ITO AND ALONC OLLINGWOOD 1 COLLINGWOOD 1 COLLING MAL ONG TEDDER C CULLUM RD & C C C CULLUM RD & C C C C C C C C C C C C C C C C C C C	RN LEFT INTO AND ALONG HILLSIDE CR OND AVE / TURN RIGHT INTO AND ALON N RIGHT INTO AND ALONG WADEBRIDG ETURN TO UVONGO DR TURN RIGHT IN TURN LEFT INTO AND ALONG BAUHANI AND ALONG AZALEA ST 9, 93, TURN LE 3 WINGATE AVE, TURN LEFT INTO AND ALONG RA 29, TURN LEFT INTO AND ALONG ROOS 89 — 1, TURN RIGHT INTO AND ALONG ROOS 89 — 1, TURN RIGHT INTO AND ALONG A AVE / SHEPSTONE AVE 10 — PICK UP A TO MARGATE PRIVATE HOSPITAL TURI 7, TURN RIGHT INTO AND ALONG NORTH 2X UP AND DROP OFF NEXT TO VILLAG (, TURN LEFT INTO AND ALONG NORTH ALONG WARTSKI DR — PICK UP AND DR	ROUTE AS PER 1.4 ABOVE UP TO R620 AT ST MICHAEL'S — ON — SEA, TURN RIGHT INTO AND LESC., NOLANGENI RD 5 — 84, FAIRWAY 1 — 17 TO VENICE DR / BERON DR / ORINDEWALD DR IG MARINE DR, TURN RIGHT INTO AND ALONG OSTEN DR 28, 32 — PICK UP AND DROP OFF AT E RD, TURN LEFT INTO AND ALONG PIONEER RD /UVONGO DR / D687 — PICK UP AND DROP TO AND ALONG R620 PICK UP AND DROP OFF ALONG R620 — TURN RIGHT INTO AND ALONG A AVE 45, TURN RIGHT ONTO FIR AVE 10, TURN LEFT INTO AND ALONG BAUHANIA AVE 15, FT INTO AND ALONG FLAMBOYANT AVE — PICK UP AND DROP OFF EN ROUTE TURN LEFT INTO AND ALONG LLY RD 30 — 42 PICK UP AND DROP OFF EN ROUTE — PROCEED INTO AND ALONG PIET EVELDT ST, TURN LEFT INTO AND ALONG VAN NIEKERK ST, TURN RIGHT INTO AND ALONG GIET EVELDT ST, TURN LEFT INTO AND ALONG VAN NIEKERK ST, TURN RIGHT INTO AND ALONG AWENSKI DR, TURN LEFT INTO AND ALONG LEONARD ST / BERMAN RD, TURN RIGHT INTO DND DROP OFF AT SEASLOPES TURN RIGHT INTO AND ALONG MARTSKI DR — PICK UP AND NL LEFT INTO AND ALONG STURTGUESSE DR, TURN LEFT INTO AND ALONG SOF AND ALONG STURTGUESSE DR, TURN LEFT INTO AND ALONG DR DROP OFF AT SEASLOPES TURN RIGHT INTO AND ALONG JENKINS, PROCEED TO CAMPBELL RD DR 26, TURN LEFT INTO AND ALONG STURTGUESSE DR, TURN LEFT INTO AND ALONG SOF HAPPINESS — OR TURN RIGHT INTO AND ALONG JENKINS, PROCEED TO CAMPBELL RD DR 27-2, PROCEED TO SEAVIEW RO 67 -24, TURN RIGHT INTO AND ALONG VALLEY RD, TURN RIGHT INTO AND ALONG SEAVIEW RO 70-24, TURN RIGHT INTO AND ALONG SEAVIEW RUR RIGHT INTO AND ALONG SEAVIEW RUR RIGHT INTO AND ALONG VALLEY RD, TURN DP OFF NEXT TO SHOPRITE — TURN RIGHT INTO AND ALONG R620, TURN LEFT INTO AND ALONG VALLEY RD, TURN DOP OFF NEXT TO SHOPRITE — TURN RIGHT INTO AND ALONG R620, TURN LEFT INTO
RE	ETURN ROUTE		
		ALAKHE TOWNSHIP GENERALLY ALON	
		3 - 1.5 GAMALAKHE TO SOUTH COAST N	IALL
FR RC AL PIC TU	OAD, AT THE TH LONG P200, TUI ICK UP AND DR	D TAXI RANK IN GAMALAKHE, TURN LEF RAFFIC CIRCLE, YIELD LEFT, PROCEED RN RIGHT INTO AND ALONG P55, PROCI OP OFF NEXT TO SOUTH COAST TOYO O SOUTH COAST MALL PICK UP AND DR	T INTO AND ALONG RAY NKONYENI ROAD, PROCEED INTO AND ALONG RAY NKONYENI INTO AND ALONG D2125 WHICH BECOMES P482, PROCEED WITH P482, TURN LEFT INTO AND EED WITH P55, TURN RIGHT ONTO ROUND ABOUT, TURN LEFT TO SOUTH COAST TOYOTA — TA — RETURN AND TURN LEFT ONTO ROUND — ABOUT, TURN RIGHT INTO AND ALONG P55, OP OFF ZONE — PICK UP AND DROP OFF AT SOUTH COAST MALL.
		ALAKHE TOWNSHIP GENERALLY ALON	G THE FORWARD ROUTE IN REVERSE.
-		2 - 1.6 GAMALAKHE TO SHELLY BEACH	
FR AT AL	T TRAFFIC, CIR	D TAXI RANK IN GAMALAKHE TOWNSHII CLE YIELD LEFT, PROCEED TO D2125 W	P, TURN LEFT INTO AND ALONG RAY NKONYENI ROAD PROCEED WITH RAY NKONYENI ROAD, HICH BECOMES P482, PROCEED WITH P482, CROSS P200 ONTO D202, TURN LEFT INTO AND CHAEL'S — ON — SEA, ABRIE SPIES, ESKOM AND AT SHELLY BEACH PICK UP AND DROP OFF
RE	ETURN JOURNE	EY	

		transport	GAZETTE	
		Department: Transport	LGKZNG10-2023-JUN	
	Southease State	Province of KwaZulu-Natal	REGION: ALL	
12.10	KZPRERC27406	31 - 1.7 GAMALAKHE TO EXT 3, 7 & 8		
	FORWARD JOUR	RNEY		
	TRAFFIC CIRCLE PROCEED WITH LEFT INTO AND AVE, TURN LEFT FLAMBOYANT A	E YIELD LEFT, PROCEED INTO AND ALO IP200, TURN LEFT INTO AND ALONG BC ALONG WARTSKI DR / ROOSEVELDT ST I INTO AND ALONG ALEXANDER AVENU VE, AZALEA ST 9, 93, BAUHANIA AVE 15	EFT INTO AND ALONG RAY NKONYENI ROAD, PROCEED WITH RAY NKONYENI ROAD, ING D2125 WHICH BECOMES P482, PROCEED WITH P482, TURN RIGHT INTO AND ALD BBY LOCK, PROCEED TO SHEPSTONE AVENUE - PICK UP AND DROP OFF EN ROUT T — PICK UP AND DROP OFF EN ROUTE — TURN RIGHT INTO AND ALONG TEDDER / IE, TURN RIGHT INTO AND ALONG WINGATE AVENUE, TURN RIGHT INTO AND ALONG DALONG , TURN LEFT INTO AND ALONG WINGATE AVENUE, TURN RIGHT INTO AND ALONG BAUHANI CK UP AND DROP OFF EN ROUTE — TURN RIGHT INTO AND ALONG BAUHANI CK UP AND DROP OFF EN ROUTE — TURN RIGHT INTO AND ALONG BAUHANI CK UP AND DROP OFF EN ROUTE — TURN LEFT TO KWAMASINENGE / EXTENSION 8	ONG P200, E — TURN JELLICOE G IA AVE 45,
	RETURN ROUTE			
			NG THE FORWARD ROUTE IN REVERSE.	
12.11	KZPRERC27407	29 - CHARTER SERVICE		
	FROM APPROVE	ED TAXI RANK IN GAMALAKHE TOWNSH	IIP TO POINTS WITHIN THE PROVINCE OF KWAZULU — NATAL ONLY.	
40.40		SETTING DOWN OF PASSENGERS ALO	NG THE ROUTE.	
12.12		78 - 1.1 GAMALAKHE TO MARGATE		
	THE TRAFFIC CI BUSHYVALE RD ROUTE TURN LE LEFT INTO AND PROCEED WITH	ED TAXI RANK IN GAMALAKHE TOWNSH IRCLE YIELD LEFT, PROCEED INTO AND , TURN LEFT INTO AND ALONG BOBBY I EFT INTO AND ALONG LOUIS BOTHA AV ALONG TEDDER AVE, TURN RIGHT INTO WARTSKI DR PICK UP AND DROP OFF	IIP, TURN LEFT INTO AND ALONG RAY NKONYENI RD, PROCEED WITH RAY NKONYEN 9 ALONG D2125 WHICH BECOMES P482, PROCEED WITH P482, TURN RIGHT INTO AN 10 CCK, TURN RIGHT INTO AND ALONG TEDDER AVE AND BACK PICK UP AND DROP C E, TURN RIGHT INTO AND ALONG BOBBY LOCK, TURN RIGHT INTO AND ALONG LINK 0 AND ALONG ROOSEVELDT ST, PASS SEASLOPE PICK UP AND DROP OFF AT SEAS NEXT TO MARGATE HOSPITAL AND SHOPRITE CHECKERS - TURN RIGHT INTO AND A. PICK N PAY TURN LEFT INTO MARGATE / EMOYENI TAXI RANK.	ID ALONG OFF EN KS RD, TURN SLOPE
	RETURN JOURN	IEY		
	RETURN TO GAI	MALAKHE TOWNSHIP GENERALLY ALO	NG THE FORWARD ROUTE IN REVERSE.	
12.13	KZPRERC27408	27 - 1.2 GAMALAKHE TO PORT SHEPSTO	DNE / SHELLY BEACH	
	FORWARD ROU	TE		
	WITH R620 PICK OFF NEXT TO PO TURN LEFT INTO SHEPSTONE JU	: UP AND DROP OFF ALONG R620 TURN ORT SHEPSTONE HIGH SCHOOL, PORT O AND ALONG REYNOLDT ST, TURN LEF NIOR / SENIOR PRIMARY, SUID NATAL H	O ST MICHAEL'S USING KNOX GORE RD, TURN LEFT INTO AND ALONG MARINE DR, I RIGHT INTO AND ALONG R102, TURN LEFT INTO AND ALONG BAZLEY ST PICK UP AI SHEPSTONE HOSPITAL, HIBISCUS HOSPITAL, TURN RIGHT INTO AND ALONG CONN FT INTO AND ALONG DENNIS SHEPSTONE ST PICK UP AND DROP OFF NEXT TO POR HIGH SCHOOL RETURN AND TURN LEFT INTO AND ALONG RYDER ST PICK UP AND D NTO AND ALONG ESCOMBE ST / NELSON MANDELA DR, TURN RIGHT INTO PORT SH	ND DROP NOR ST, RT DROP OFF
	RETURN JOURN	IEY		
	RETURN TO GAI	MALAKHE TOWNSHIP GENERALLY ALO	NG THE FORWARD ROUTE IN REVERSE.	
12.14	KZPRERC27408	76 - 1.3 GAMALAKHE TO PORT SHEPSTO	ONE	
	FORWARD ROU	TE		
	EMQOLOMBENI, INTO AND ALON LEFT INTO AND	, NSANGWINI, MADLALA, OKHALWENI, T IG L1025 AND BACK TO D916, AT THE TF	GHT INTO AND ALONG RAY NKONYENI RD, ( D916) PICK UP AND DROP OFF AT LNKU HAFENI, QINABOUT, MSIKABA, RETURN AND PROCEED INTO AND ALONG D916, TUR RAFFIC CIRCLE YIELD LEFT, PROCEED INTO AND ALONG D2125, WHICH BECOMES P ROUTE TURN RIGHT INTO AND ALONG N2, TURN LEFT INTO AND ALONG MAIN HA	RN LEFT 2482, TURN
	RETURN JOURN	IEY		
			NG THE FORWARD ROUTE IN REVERSE.	
12.15	KZPRERC27409	25 - 1.4 GAMALAKHE TO PORT SHEPSTO	DNE	
	FORWARD ROU	TE		
	PROCEED TO D ROUTE PROCEE HLANGANANI PF LEFT INTO AND NEXT TO JAI HIM BACK PICK UP A AND ALONG DEI	2125 WHICH BECOMES P482, PROCEED ED WITH BUSHYVALE RD, TURN LEFT IN RIMARY / MERLEWOOD PRE- PRIMARY, ALONG UMZIMKHULU SUGAR MILL RD ( UD AND PORT SHEPSTONE SECONDAR NND DROP OFF NEXT TO PORT SHEPST NNIS SHEPSTONE ST - PICK UP AND DR	FT INTO AND ALONG RAY NKONYENI RD ( D916), AT THE TRAFFIC CIRCLE YIELD LE D TO LAMALIA, TURN LEFT INTO AND ALONG BUSHYVALE RD PICK UP AND DROP OFF ITO AND ALONG N2 AND BACK PICK UP AND DROP OFF NEXT TO MERLEWOOD SECT MARBURG SECONDARY, MARBURG PRIMARY, RA ENGAR PRIMARY, JAI HIND PRIM/ (P464), TURN RIGHT INTO AND ALONG PELICAN / ALBERSVILLE RD PICK UP AND DR Y PROCEED WITH ALBERSVILLE RD, TURN RIGHT INTO AND ALONG MBANGO VALLE ONE PRIMARY - TURN RIGHT INTO AND ALONG MEMORIAL / REYNOLDT ST, TURN RI GOP OFF NEXT TO PORT SHEPSTONE JUNIOR / SENIOR PRIMARY, SUID - NATAL HIGI , PROCEED INTO PORT SHEPSTONE TAXI RANK.	F EN ONDARY, ARY TURN OP OFF EY RD AND NGHT INTO
	RETURN JOURN	ΙΕΥ		
	RETURN TO GAI	MALAKHE TOWNSHIP GENERALLY ALO	NG THE FORWARD ROUTE IN REVERSE.	

		transport Department:	GAZETTE
	ancung out	Transport Province of KwaZulu-Natal	REGION: ALL
12.16	KZPRERC274097	4 - 1, 5 GAMALAKHE TO MARGATE / IZOTSHA /	VUNGU /ST MICHAELS / SHELLY BEACH
	FORWARD ROUT	E	
	NSANGWINI, QIN AT MSIKABA, TU ONTO D21251 / F ALONG R620 / M ALONG R620 / M ALONG P196 PIC SHELLY BEACH INTO AND ALONI CHECKERS, MAF TURN RIGHT ON	IABOUT, ESIGEDLENI, KWAXABA, KWAMADLAL RN RIGHT ONTO P55, TURN RIGHT ONTO R620 482, TURN LEFT ONTO P200 PICK UP AND DRC ARINE DR, OR ALTERNATIVELY FROM LZOTSH K UP AND DROP OFF EN ROUTE TURN RIGHT PICK UP AND DROP OFF OPPOSITE ESKOM, SI 3 UPLANDS / ERASMUS RD PICK UP AND DROI GAATE PRIVATE HOSPITAL - PROCEED ONTO V	O AND ALONG D916 - PICK UP COMMUTERS AT LNKULU, GUGULETHU, EMQOLOMBENI, A USING D916, RETURN AND TURN LEFT INTO AND ALONG L1025 PICK UP COMMUTERS PROCEED TO MARGATE / EXT 3, 7 & 8 OR ALTERNATIVELY FROM D916 PROCEED P OFF EN ROUTE TURN RIGHT ONTO R39 / P55 / L2OTSHA RD, TURN RIGHT INTO AND A PROCEED WITH P200, TURN RIGHT INTO AND ALONG N2, TURN LEFT INTO AND DNTO R102, TURN LEFT ONTO R620 – PICK UP AND DROP OFF EN ROUTE PROCEED TO RF BAY, ST MICHAEL'S, LVUNGU, MANABA TURN LEFT ONTO MARINE DR, TURN RIGHT 'OFF OPPOSITE OLD PRICE AND PRIDE, MARGATE POLICE STATION, PICK N PAY, (ARTSKI / LAWENSKI DR. TURN LEFT ONTO ROSSEVELDT / TEDDER / JELLICOE AVE, , TURN LEFT ONTO LOUIS BOTHA AVE, TURN RIGHT ONTO LAWENSKI / WARTSKI DR,
	RETURN JOURN	EY	
	D2125 AND D916		FORWARD ROUTE IN REVERSE USING MAINLY R620, R102, P196, P200 AND P482 /
12.17		6 - 1.1 GAMALAKHE TO PORT SHEPSTONE	
	FORWARD JOUF		
	TRAFFIC CIRCLE TURN RIGHT INT L 1025, RETURN UP AND DROP O SKOGHEIM — TU DROP OFF NEXT TURN RIGHT INT WATTLE DR, TUF ALONG DEEP VA	:, YIELD LEFT, PROCEED INTO AND ALONG D2: O AND ALONG RAY NKONYENI ROAD, TURN R AND TURN LEFT INTO AND ALONG 02125, WHI FF NEXT TO IZOTSHA PRIMARY — PROCEED V IRN LEFT INTO AND ALONG N2 — PICK UP AND TO HLANGANANI PRIMARY — RETURN TO N2 O AND ALONG PINE ST — PICK UP AND DROP RN LEFT INTO AND ALONG PALM DR, N2, PROC LE RD — PICK UP AND DROP OFF NEXT TO M2 PICK UP AND DROP OFF EN ROUTE — PROCI	AND ALONG RAY NKONYENI ROAD (0916 PROCEED WITH RAY NKONYENI ROAD, AT 25 OR ALTERNATIVELY, FROM APPROVED TAXI RANK IN GAMALAKHE TOWNSHIP, 3HT INTO AND ALONG 11025 — PICK UP AND DROP OFF EN ROUTE — PROCEED WITH 3H BECOMES P482, PROCEED WITH P482, TURN LEFT INTO AND ALONG P200 — PICK 11H P200 — PICK UP AND DROP OFF ALONG P200 EG IZOTSHA, EMNOAMULEZWENI, DROP OFF NEXT TO MERLEWOOD SECONDARY — PROCEED WITH N2 — PICK UP AND AND TURN LEFT INTO AND ALONG PALIM DR. TURN LEFT INTO AND ALONG P200 T SPF NEXT TO MERLEWOOD PRIMARY AND MERLEWOOD PRE-PRIMARY — RETURN TO EED TO MARBURG — PICK UP AND DROP OFF EN ROUTE — TURN LEFT INTO AND RBURG SECONDARY — RETURN AND TURN LEFT INTO AND ALONG N2, P196 (MAIN ED WITH P196, TURN LEFT INTO AND ALONG SLIPWAY ST, TURN RIGHT INTO PORT
	RETURN JOURN	EY	
	RD TURN RIGHT OFF NEXT TO HL ALONG PINE ST- ALONG WATTLE ALONG P200, TU LL 025 PICK UP A AND DROP OFF	INTO AND ALONG N2 — PICK UP AND DROP O ANGANANI PRIMARY — RETURN INTO AND AL – PICK UP AND DROP OFF NEXT TO MERLEWO DR, PALM DR, N2, AT MARBURG TURN RIGHT RN RIGHT INTO AND ALONG P482, PROCEED T IND DROP OFF ALONG 1.41025 — RETURN ANI	F INTO AND ALONG SLIPWAY ST, TURN RIGHT INTO AND ALONG P196 (MAIN HARDING FF NEXT TO MERLEWOOD SECONDARY — PROCEED WITH N2 — PICK UP AND DROP DNG N2, TURN LEFT INTO AND ALONG PALM DR, WATTLE OR, TURN RIGHT INTO AND OD PRIMARY AND MERLEWOOD PRE — PRIMARY, RETURN AND TURN LEFT INTO AND NTO AND ALONG PALO DPROF ALONG P200 — PROCEED INTO AND D2125 (RAY NKONYENI ROAD, TURN RIGHT INTO AND ALONG LU 25, PROCEED WITH DTURN RIGHT INTO AND ALONG DL 05, PROCEED WITH DTURN RIGHT INTO AND ALONG DL 05, PROCEED WITH DTURN RIGHT INTO AND ALONG DL 05, PROCEED WITH DTURN RIGHT INTO AND ALONG DL 089 — PICK UP D AND ALONG D916, TURN RIGHT INTO AND ALONG DL 089 — PICK UP D AND ALONG D916, TURN RIGHT INTO AND ALONG A2413, A2410, A2409, A2408, A2407
12.18	KZPRERC274136	6/1 - 1.1 GAMALAKHE TO PORT SHEPSTONE	
	ALTERNATE ROU	JTE 1	
	CRESTON COLLI TURN RIGHT INT RETURN INTO AI AND ALONG DEM SHEPSTONE ST, LEFT INTO AND	EGE — PICK UP AND DROP OFF ALONG D440 – O AND ALONG RI 02, TURN LEFT INTO AND AL ND ALONG BAZLEY ST — TURN RIGHT INTO AN INIS SHEPSTONE ST — PICK UP AND DROP OF TURN LEFT INTO AND ALONG VOORTREKKER	AS PER 1.1 ABOVE UP TO SKOGHEIM, TURN RIGHT INTO AND ALONG D440 TO -TURN LEFT INTO AND ALONG MARINE DR PICK UP AND DROP OFF ALONG R620 — DNG BAZLEY ST PICK UP AND DROP OFF NEXT TO PORT SHEPSTONE HOSPITAL — D ALONG CONNOR ST, TURN LEFT INTO AND ALONG REYNOLDT ST, TURN LEFT INTO F NEXT TO PORT SHEPSTONE JUNIOR / SENIOR PRIMARY PROCEED WITH DENNIS ST PICK UP AND DROP NEXT TO SUID NATAL HIGH SCHOOL RETURN AND TURN TO AND ALONG RYDER ST PICK UP AND DROP OFF NEXT TO SHOPRITE AND TOTAL
	RETURN JOURN	EY	
		ALAKHE TOWNSHIP GENERALLY ALONG THE	FORWARD ROUTE IN REVERSE.
12.19		6/2 - 1.1 GAMALAKHE TO PORT SHEPSTONE	
	ALTERNATE ROU		
	WHITE CITY — P EN ROUTE — RE HIND AND PORT RIGHT INTO AND	ICK UP AND DROP OFF NEXT TO COVENANT C TURN TO WHITE CITY, CROSS P464 AND JOIN	AS PER 1.1 ABOVE UP TO MARBURG, PROCEED INTO AND ALONG P464, PROCEED TO HURCH — PROCEED INTO AND ALONG STRELITZIARD ST — PICK UP AND DROP OFF PELICAN ST, TURN RIGHT ONTO ALBERSVILLE RD — PICK UP AND DROP OFF NEXT JAI ALBERSVILLE RD, TURN LEFT INTO AND ALONG MEMORIAL / REYNOLDT ST, TURN XI RANK
	OR		
	PICK UP AND DR	D TAXI RANK IN GAMALAKHE FOLLOW ROUTE OP OFF EN ROUTE — PROCEED WITH DL 014.	AS PER 1.1 ABOVE UP TO SKOGHEIM, TURN LEFT INTO AND ALONG D247, DL 014 — IND TURN RIGHT INTO AND ALONG N2 — PICK UP AND DROP OFF EN ROUTE — TURN PWAY ST, TURN RIGHT INTO PORT SHEPSTONE TAXI RANK.
	RETURN JOURN	EY	
	RETURN TO GAM	ALAKHE TOWNSHIP GENERALLY ALONG THE	FORWARD ROUTE IN REVERSE.

		<b>transport</b> Department: Transport Province of KwaZulu-Natal	LGKZ	ZETTE NG10-2023-JUN ON: ALL
12.20	KZPRERC27413	66/3 - 1.1 GAMALAKHE TO PORT SHEPSTONE		
	ALTERNATE RO	UTE 3		
	TURN RIGHT IN TO SOUTH COA LEFT INTO AND TURN LEFT IN NEXT TO RADIC	ED TAXI RANK IN GAMALAKHE TOWNSHIP, FOLLOV TO AND ALONG P55, TURN RIGHT ONTO ROUND — ST TOYOTA — RETURN ONTO ROUND — ABOUT, T ALONG RÉ20, TURN LEFT INTO AND ALONG UMDO ITO AND ALONG ENTERPROSE / LALA RD, TURN RI 9 SUNNY SOUTH, UGU MUNICIPALITY DISASTER MA IELL DR, PROCEED INTO AND ALONG DENNIS SHEI XI RANK	ABOUT, TURN LEFT ONTO SOUTH COAST TO'Y URN RIGHT INTO AND ALONG F55 — PICK UP. VI ST / HAAKON ST / SANDDUNE LN AND BACK SHT INTO AND ALONG RANGE RD, LALA RD, AI NAGEMENT CENTRE PROCEED WITH N2, TI.	AND DROP OFF EN ROUTE — TURN ( PICK UP AND DROP OFFEN ROUTE LESUND RD PICK UP AND DROP OFF JRN LEFT INTO AND ALONG QUARRY
	OR			
	ALTERNATIVEL	Y		
	OFF ALONG LL N2 — PICK UP A	ED TAXI RANK IN GAMALAKHE FOLLOW ROUTE AS 025 — TURN RIGHT INTO AND ALONG P55, PROCES IND DROP OFFEN ROUTE — TURN LEFT INTO AND IG SLIPWAY ST, TURN RIGHT INTO PORT SHEPSTO	D WITH P55 AND TURN LEFT INTO AND ALONG ALONG MAIN HARDING RD — PICK UP AND DR	G P200, TURN RIGHT INTO AND ALONG
	RETURN JOURN	IEY		
	FROM APPROV	ED TAXI RANK IN PORT SHEPSTONE RETURN TO G	AMALAKHE TOWNSHIP GENERALLY ALONG TH	HE FORWARD ROUTE IN REVERSE.
12.21	KZPRERC27413	66/4 - 1.1 GAMALAKHE TO PORT SHEPSTONE		
	ALTERNATE RO	UTE 4		
	INTO AND ALON AND DROP OFF AND ALONG SE. INTO AND ALON INTO AND ALON AND ALONG MK INTO AND ALON R102, TURN RIG PICK UP AND DI PICK UP AND DI	ED TAXI RANK IN GAMALAKHE, FOLLOW ROUTE AS IG ROBIN RD / STRELITZIA RD / JACARANDA RD, PF ALONG R620 - TURN LEFT INTO AND ALONG LENA AWARD LN 57, KING HARON RD 5, R620, R102 —PIG IG ABINGDON ST — PICK UP AND DROP OFF NEXT IG OLD DURBAN RD OR MGAZI AVENUE, PROCEED HUHLWA RD / MDONI RD, TURN RIGHT INTO AND IG COMMERCIAL RD, PROCEED AND TURN LEFT IN SHT INTO AND ALONG AIKEN ST — PICK UP AND DF ROP OFF ALONG P464 — PROCEED WITH P464, TU ROP OFF ELONG P464 — PROCEED WITH P464, TU ROP OFF SHONG TURN LEFT INTO AND ALONG IPORT SHEPSTONE TAXI RANK.	OCEED INTO AND ALONG STOTT ST, TURN LE RD / HARRISON DR, TURN LEFT INTO AND ALC K UP AND DROP OFF NEXT TO PORT SHEPST TO SPAR SUPERMARKET AND ALONG ABINGE TO PARK RD OR TURN LEFT INTO AND ALONG LONG RETHIMAN DR, R102 OR FROM RETHMA TO AND ALONG R102 — PICK UP AND DROP O OP OFF ALONG AIKEN ST — TURN RIGHT INTO KN LEFT ONTO PELICAN ST, TURN RIGHT INTO	EFT INTO AND ALONG R620 — PICK UP DNG UMDONI RD 7, TURN RIGHT INTO ONE COUNTRY CLUB — TURN LEFT JON ST - RETURN AND TURN RIGHT G MICHWOOD RD, TURN RIGHT INTO N DR. PROCEED AND TURN RIGHT OFF ALONG R102 — PROCEED WITH O AND ALONG SHOOTER'S HILL — O AND ALONG ALBERSVILLE RD —
	FROM PORT SH	EPSTONE TAXI RANK RETURN TO GAMALAKHE TO	WNSHIP GENERALLY ALONG THE FORWARD	ROUTE IN REVERSE.
12.22	KZPRERC27413	66/5 - 1.1 GAMALAKHE TO PORT SHEPSTONE		
	PROCEED WITH P196, TURN LEF TURN LEFT INTO ALONG CRESCE	UTE 5 ED TAXI RANK IN GAMALAKHE TOWNSHIP, FOLLOV I P55, TURN LEFT INTO AND ALONG R61, EXIT FREI T INTO AND ALONG PROTEA ST, CROSS P464, PR O AND ALONG OCEAN VIEW TO RA ENGAR PRIMAR ENT ST, CROSS P464, TURN LEFT INTO AND ALONG IHT INTO AND ALONG MEMORIAL ST / REYNOLDT S	WAY AT MARBURG, TURN LEFT INTO AND ALC CEED INTO AND ALONG DAIRY ST, TURN RIG Y — PICK UP AND DROP OFF EN ROUTE — RE DEEP VALE RD / ANDREASON ST — PICK UP	ONG N2, TURN LEFT INTO AND ALONG HT INTO AND ALONG FRIESLAND DR, ETURN AND TURN LEFT INTO AND AND DROP OFF ALONG ANDREASON
	RETURN JOURN	1EY		
		MALAKHE TOWNSHIP GENERALLY ALONG THE FO	WARD ROUTE IN REVERSE.	
12.23	KZPRERC27424	93 - 1.4 GAMALAKHE TO MARGATE		
	ALTERNATE RO	UTE 1		
	FORWARD JOU			
	TURN LEFT INTO KWAMADLALA - INTO AND ALON ALONG R620, TU TO PAVILLION A FROM APPROVI BUCKINGHAM R	ED TAXI RANK IN GAMALAKHE, FOLLOW ROUTE AS O AND ALONG D916 — PICK UP AND DROP OFF AT - URRN RIGHT INTO AND ALONG A2407, A2408, A2- IG L1025 — PICK UP AND DROP OFF EN ROUTE PR URN LEFT INTO AND ALONG MARINE DR — TURN F ND MARGATE POLICE STATION — TURN LEFT INTI ED TAXI RANK IN GAMALAKHE, FOLLOW ROUTE AS D, TURN LEFT INTO AND ALONG RITCHELL / GREY T, TURN RIGHT INTO AND ALONG R620 — PICK UP	GUGULETHU, SANGWENI, OKHALWENI, ENSAN 09, A2410 AND A2413, RETURN AND PROCEEL OCEED AND TURN RIGHT INTO AND ALONG PE IGHT INTO AND ALONG UPLANDS / ERASMUS ) AND ALONG R620, TURN LEFT INTO EMOYEN PER 1.4 ABOVE UP TO P55 (SOUTH COAST M/ / QUEEN ST, TURN RIGHT INTO AND ALONG B	NGWINI,EMQOLOMBENI, AND ) INTO AND ALONG D916, TURN LEFT 55, R620 PICK UP AND DROP OFF ST PICK UP AND DROP OFF NEXT II TAXI RANK OR ALTERNATIVELY ALL ), TURN RIGHT INTO AND ALONG IJGLE RD, TURN LEFT INTO AND A
	RETURN JOURN	IEY		
	RETURN TO GA	MALAKHE GENERALLY ALONG THE FORWARD ROL	ITE IN REVERSE.	

		<b>transport</b> Department:		GAZETTE
		Transport		REGION: ALL
	SUIL SUIL	Province of KwaZulu-Natal		REGION. ALL
12.24	KZPRERC27424	93/2 - 1.4 GAMALAKHE TO MARGATE		
	ALTERNATE RC	UTE 3		
	FORWARD JOU	RNEY		
	LEFT INTO AND PICK UP AND DI AND ALONG BO LEFT INTO AND SEASLOPE, MAI AND ALONG HA ALONG STEYNS RIGHT INTO AND ALON TURN LEFT INTI 29, RIDGE RD 9,	ED TAXI RANK IN GAMALAKHE, FOLLOW ROUTE / ALONG WINGATE AVE, TURN RIGHT INTO AND A ROP OFF EN ROUTE — TURN LEFT INTO AND ALONG FF ALONG LOUIS BOTHA 8 TO LEONARD RD 53, TUF RGATE SPORT'S SCHOOL — TURN LEFT INTO ANI RCOURT ST, TURN LEFT INTO AND ALONG KRUG B RD, PROCEED TO MOURANTE RD, TURN RIGHT D ALONG WARTSKI / LAWENSKI DR 63, TURN RIG GI TURNBULL RD — PICK UP AND DROP OFF EN O AND ALONG MARINE DR OR ALTERNATIVELY T 1, TURN LEFT INTO AND ALONG CHURCHILL RD P AND DROP OFF NEXT TO PICK N PAY — TURN I	LONG ALEXANDER AVE, TURN RIGHT IN DNG PETER RD, TURN RIGHT INTO AND EDERICK RD 79, 49, 26, TURN LEFT INT RN LEFT INTO AND ALONG SHEPSTONE JALONG LAWENSKI DR, TURN RIGHT IN SER RD, TURN LEFT INTO AND ALONG B INTO AND ALONG HARCOURT ST, TURN HT INTO AND ALONG WINDSOR AVE 1 ROUTE — CROSS R620 AND JOIN NATIC URN LEFT INTO AND ALONG HOMESTE/ 60, TURN LEFT INTO AND ALONG HOMESTE/	ITO AND ALONG JELLICOE / TEDDER AVE — ALONG CHRISTOPHER RD, TURN RIGHT INTO O AND ALONG VAN RIEBEECK ST 51, 94, TURN AVE — PICK UP AND DROP OFF NEXT TO ITO AND ALONG O'RELLY RD, TURN LEFT INTO ROWN'S RD, AND BACK TURN RIGHT INTO AND N RIGHT INTO AND ALONG O'REILLY RD, TURN 'O ELGIN PL. CARILSE CRESC, TURN RIGHT DNAL RD 197, 185 TO MARINE DR 197, 160, A RD, TURN LEFT INTO AND ALONG ASTOR LN
	RETURN ROUTE	Ξ		
		MALAKHE GENERALLY ALONG THE FORWARD R	OUTE IN REVERSE.	
12.25	KZPRERC27424	93/3 - 1.4 GAMALAKHE TO MARGATE		
	ALTERNATE RO	UTE 4		
	FORWARD JOU	RNEY		
	FROM APPROVED TAXI RANK IN GAMALAKHE, FOLLOW ROUTE AS PER ROUTE 1.4 UP TO LAMALIA, TURN RIGHT INTO AND ALONG P200, TURN RIGHT INTO AND ALONG P520, TURN RIGHT INTO AND ALONG D337, PROCEED TO MZOBE RD — PICK UP AND DROP OFF EN ROUTE — RETURN AND PROCEED WITH MZOBE RD, TURN LEFT INTO AND ALONG D337, PROCEED TO MZOBE RD — PICK UP AND DROP OFF EN ROUTE — RETURN AND LOCK, TURN LEFT ONTO LINKS RD / TEDDER AVE, PROCEED AND TURN LEFT INTO AND ALONG P200, TURN RIGHT ONTO MINGATE AVE, TURN LEFT ONTO QUARRY RD — PICK UP AND DROP OFF AT EXTENSION 8 — RETURN AND TURN LEFT INTO AND ALONG SEASLOPE RD, TURN RIGHT ONTO R620 — PICK UP AND DROP OFF ALONG R620 - TURN LEFT INTO AND ALONG MARINE DR— PICK UP AND DROP OFF EN ROUTE — TURN RIGHT ONTO UPLANDS / ERASMUS RD — PICK UP AND DROP OFF NEXT TO PAVILLION AND MARGATE POLICE STATION — TURN LEFT INTO AND ALONG R620 — PICK UP AND DROP OFF NEXT TO PICK N PAY — TURN LEFT INTO EMOYENI TAXI RANK.			
	RETURN JOURN	1EX		
	RETURN TO EX	T 3 & 7, KWANOSITHA AND GAMALAKHE GENERA	LLY ALONG THE FORWARD ROUTE IN F	REVERSE.
12.26	KZPRERC27424	93/4 - 1.4 GAMALAKHE TO MARGATE		
	ALTERNATE RC	UTE 5		
	FORWARD JOU	RNEY		
	FROM GAMALAKHE TAXI RANK, FOLLOW ROUTE AS PER 1.4 UP TO LAMALIA, TURN RIGHT ONTO AND ALONG P200, PICK UP AND DROP OFF NEXT TU LUSTRE PLATING, EZINSIMBINI, AND CHRISTIAN COLLEGE TURN LEFT INTO AND ALONG PIONEER RD / TOMLEY RD / KEMBLE RD, PROCEED TO PIONEER RD, TURN LEFT INTO AND ALONG JULIA RD, TURN RIGHT INTO AND ALONG CHARLES ADAMS RD, TURN LEFT INTO AND ALONG GAPTAIN CRANE RD, TURN LEFT INTO AND ALONG CAPTAIN DAVIES RD, TURN RIGHT INTO AND ALONG HALSTERD RD, TURN LEFT INTO AND ALONG SETTLERS RD, RETURN TO CAPTAIN DAVIES RD, TURN RIGHT INTO AND ALONG JOHN CAVE RD — PICK UP AND DROP OFF EN ROUTE — PROCEED TO CHIDDINGSTONE RD, RETURN TO PIONEER RD, TURN RIGHT INTO AND ALONG JOHN CAVE RD — PICK UP AND DROP OFF EN ROUTE — PROCEED RIGHT INTO AND ALONG P200, TURN LEFT INTO AND ALONG R820 / MARINE DR. PROCEED TO MARGATE TAXI RANK.			
	RETURN JOURN	IEY		
		MALAKHE GENERALLY ALONG THE FORWARD R	OUTE IN REVERSE.	
12.27	KZPRERC27425	91 - 1.2 GAMALAKHE TO PORT SHEPSTONE		
	FORWARD JOU	RNEY		
	ROUTE PROCEL AND ALONG QU AND DROP OFF FREEWAY AT M TURN RIGHT IN ALONG WINGAT AND DROP OFF MIDDLE SCHOC WARTSKI DR — OFF NEXT TO N ROUTE — TURN OFF NEXT TO S — PROCEED W AND DROP OFF	ED TAXI RANK IN GAMALAKHE, TURN RIGHT INTO ED TO MZOBE RD, TURN LEFT INTO AND ALONG NARRY RD (EXTENSION 8) — PICK UP AND DROP EN ROUTE — RETURN AND PROCEED WITH QU JARBURG, TURN LEFT INTO AND ALONG N2, P196 TO PORT SHEPSTONE TAXI RANK OR ALTERNAT TE AVENUE, TURN LEFT INTO AND ALONG ALEXA EN ROUTE — TURN LEFT INTO AND ALONG ROE QL — TURN LEFT INTO AND ALONG ROE NIRGATE POLICE STATION AND PAVILLION — TUF NIRGATE POLICE STATION AND PAVILLION — TUF NIGHT INTO AND ALONG R620 — PICK UP AND I OUTH COAST TOYOTA — RETURN AND TURN RII NEXT TO PICK N PAY — TURN LEFT INTO AND A ARTIN'S, TURN LEFT INTO AND ALONG RESON M	D337, P520, P200, TURN RIGHT INTO AN OFF EN ROUTE — RETURN AND TURN. ARRY RD, TURN LEFT INTO AND ALONG MICK UP AND DROP OFF ALONG P19 VIELY FOLLOW ROUTE AS PER 1.2 ABO NDER AVENUE, TURN RIGHT INTO AND NSEVELDT ST / CHRISTOPHER ST / LION AVENUE, TURN RIGHT INTO AND ALON ARGATE HOSPITAL, CHECKERS — PRO NN LEFT INTO AND ALONG VELANDS RC NOP OFF ALONG R620 — TURN LEFT II 3HT INTO AND ALONG P55 — PICK UP A CK UP AND DROP OFF ALONG R620 — T CONG AIKEN ST — PICK UP AND DROP	D ALONG WINGATE AVENUE, TURN LEFT INTO LEFT INTO AND ALONG QUARRY RD — PICK UP SEASLOPE RD / WINGATE AVENUE / R61, EXIT 16 — TURN LEFT INTO AND ALONG SLIPWAY ST, VE UP TO QUARRY RD, TURN RIGHT INTO AND ALONG JELLICOE / TEDDER AVENUE PICK UP EL ST — PICK UP AND DROP OFF NEXT TO G WARTSKI / LAWENSKI DR, PROCEED WITH CEED TO ERASMUS ST — PICK UP AND DROP ), MARINE DR — PICK UP AND DROP PICK UP AND ALONG P55 — PICK UP AND DROP IND ADON OFF NEXT TO SOUTH COAST MALL TURN RIGHT INTO AND ALONG R102 — PICK UP DFF NEXT TO P.S. POST OFFICE, TOTAL

		transport		CAZETTE
235		Department:		GAZETTE
		Transport		LGKZNG10-2023-JUN
	State State	Province of KwaZulu-Natal		REGION: ALL
12.28	KZPRERC27426	39 - 1.2 PORT SHEPSTONE TO GAMALA	KHE	
	RETURN JOURN	EY		
	SHELLY BEACH, SLIPWAY ST, TU PICK UP AND DR RIGHT INTO AND UP AND DROP C — TURN LEFT IN POLICE STATIOI ALONG TEDDER LEFT INTO AND OR ALTERNATIV EXT 7, TURN RIC	ST MICHAEL'S, UVONGO, MANABA, IAA RN LEFT INTO AND ALONG NELSON M/ XOP OFF ALONG R102 — TURN LEFT INT ) ALONG P55 — PICK UP AND DROP OF IFF NEXT TO SOUTH COAST MALL — TI ITO AND ALONG MARINE DR, TURN RIG N, PAVILLION — PROCEED TO WARTSK / JELLICOE AVENUE, TURN LEFT INTO ALONG QUARRY RD PICK UP AND DRO FLY FROM P/SHEPSTONE T/RANK TUR SHT ONTO SEASLOPES / QUARRY RD, F PROCEED INTO AND ALONG P200, TUI	RGATE, MARGATE EXT 3, 7 & 8 KWANOSITHA A NDELA DR, TURN RIGHT INTO AND ALONG AIK O AND ALONG R620, PROCEED WITH R620 — P F NEXT TO SOUTH COAST TOYOTA — RETURN JRN RIGHT INTO AND ALONG R620, PROCEED V HT INTO AND ALONG UPLANDS RD / ERASMUS I / LAWENSKI DR, TURN LEFT INTO AND ALONG AND ALONG ALEXANDER AVENUE, TURN RIGH P OFF NEXT TO EXTENSION 8 RETURN AND TU	PICK UP AND DROP OFF ALONG R620 — TURN AND TURN RIGHT INTO AND ALONG P55 — PICK WITH R620 PICK UP AND DROP OFF ALONG R620 ST PICK UP AND DROP OFF NEXT TO MARGATE ROOSEVELDT ST, TURN RIGHT INTO AND T INTO AND ALONG WINGATE AVENUE, TURN RN RIGHT INTO AND ALONG WINGATE AVENUE ONTO N2, TURN RIGHT ONTO R61, EXIT R61 AT GHT ONTO WINGATE RD, RETURN TO PORT
12.29	KZPRERC27427	38 - 1.3 GAMALAKHE TO PORT SHEPSTO	DNE	
	FORWARD JOUR	RNEY		
	PROCEED TO D. AVENUE / QUAR JOIN R61, EXIT I —TURN LEFT IN GAMALAKHE, F( ALONG ALEXAN AVENUE — TURI / WARTSKI DR— DROP OFF NEXX SHOPRITE, PRIC DR — TURN RIG TRADE DEPOT, ALONG P55, TUI RETURN AND TI NTO AND ALON BAZLEY ST— DENNIS SHEPS WITH RYDER ST	2125 WHICH BECOMES P482, PROCEED RY RD — PICK UP AND DROP OFF AT E FREEWAY AT MARBURG, TURN LEFT IN TO AND ALONG SLIPWAY RD TURN RIG DLOW ROUTE AS PER 1.3 ABOVE UP T DER AVENUE, TURN RIGHT INTO AND A NIGHT INTO AND ALONG LINKS RD, TI PICK UP AND DROP OFF AT SEASLOPP T TO MARGATE POLICE STATION / PAVI E AND PRIDE — TURN LEFT INTO AND HT INTO AND ALONG R620, PROCEED \ BIRD PARK, UVONGO, ST MICHAEL -0 BIRD PARK, UVONGO, ST MICHAEL -0 RN LEFT ONTO ROUND ABOUT, TUP F55, TURN LEFT INTO AND ALONG R62 G BAZLEY ST — PICK UP AND DROP OF CK UP AND DROP OFF ALONG BAZLEY 'ONE ST. TURN LEFT INTO AND ALONG INTO PORT SHEPSTONE TAXI RANK.	TO AND ALONG N2, TURN RIGHT INTO AND ALC HT INTO PORT SHEPSTONE TAXI RANK OR ALT O QUARRY RD, TURN RIGHT INTO AND ALONG' LONG JELLICOE / TEDDER AVENUE — PICK UP IRN LEFT INTO AND ALONG BOBBY LOCK, LOUI E/ MARGATE HOSPITAL / CHECKERS — PROCE LION — TURN LEFT INTO AND ALONG UPLANDS ALONG MARINE DR, PROCEED WITH MARINE D WITH R620 PICK UP AND DROP OFF ALONG R62 I — SEA, ABRIE SPIES, ESKOM, SHELLY BEACH ED TO SOUTH COAST TOYOTA — PICK UP AND IN RIGHT INTO AND ALONG P55 — PICK UP AND IN RIGHT INTO AND ALONG P55 — PICK UP AND C — PICK UP AND DROP OFF ALONG R620 — TI F NEXT TO PORT SHEPSTONE HOSPITAL — RE ST — TURN LEFT INTO AND ALONG CONNOR / RYDER ST — PICK UP AND DROP OFF NEXT TO	200, TURN LEFT INTO AND ALONG WINGATE AND ALONG WINGATE AVENUE / SEASLOPE RD, NIG P196 — PICK UP AND DROP OFF EN ROUTE TERNATIVELY FROM APPROVED TAXI RANK IN WINGATE AVENUE, TURN LEFT INTO AND AND DROP OFF ALONG JELLICOE / TEDDER IS BOTHA AVENUE, TURN RIGHT INTO LAWENSKI DI INTO AND ALONG ERASMUS RD PICK UP AND 5 RD — PICK UP AND DROP OFF NEXT TO IE CROSSROADS, SPAR SUPERMARKET, PROCEED WITH R620, TURN LEFT INTO AND DROP OFF NEXT TO SOUTH COAST MALL — JRN RIGHT INTO AND ALONG R102, TURN LEFT TURN AND TURN LEFT INTO AND ALONG MC ARTHUR ST, TURN RIGHT INTO AND ALONG
12.30	KZPRERC27427	37 - 1.3 PORT SHEPSTONE TO GAMALA	KHE	
	MICHAEL'S — O THE FORWARD INTO AND ALON UP AND DROP C OFF ALONG R62 TOYOTA — RET AND ALONG R66 OFF EN ROUTE STATION, PROC INTO AND ALON AVENUE, TURN QUARRY RD, TU	ED TAXI RANK IN PORT SHEPSTONE, PI N SEA, UVONGO, MANABA, MARGATE, F ROUTE IN REVERSE, OR ALTERNATIVE G DENNIS SHEPSTONE ST, TURN LEFT IFF EN ROUTE TURN RIGHT INTO AND A 10 — TURN RIGHT INTO AND ALONG PS 100, PROCEED WITH R620 — PICK UP AN — TURN RIGHT INTO AND ALONG UPIC ED TO WARTSKI / LAWENSKI DR — PI G TEDDER / JELLICOE AVENUE, TURN I LEFT INTO AND ALONG QUARRY RD — RN RIGHT INTO AND ALONG WINGATE	LY TURN LEFT INTO AND ALONG P196, TURN RI INTO AND ALONG MC ARTHUR / CONNOR ST, T LONG R102, TURN LEFT INTO AND ALONG R62 5 — TURN LEFT ONTO ROUND — ABOUT -PICK ( X UP AND DROP OFF NEXT TO SOUTH COAST D DROP OFF ALONG R620 — TURN LEFT INTO / INDS / ERASMUS RD — PICK UP AND DROP OFF CK UP AND DROP OFF EN ROUTE TURN LEFT IN LEFT INTO AND ALONG ALEXANDER AVENUE, T	DNTO SLIPWAY ST, RETURN GENERALLY ALONG IGHT INTO AND ALONG RYDER ST, TURN RIGHT URN RIGHT INTO AND ALONG BAZIEY ST — PICK 0, PROCEED WITH R620 — PICK UP AND DROP UP AND DROP OFF NEXT TO SOUTH COAST MALL — PROCEED WITH P55, TURN RIGHT INTO AND ALONG MARINE DR - PICK UP AND DROP F NEXT TO PAVILLION / MARGATE POLICE ITO AND ALONG SHEPSTONE AVE, TURN RIGHT URN RIGHT INTO AND ALONG WINGATE & RETURN AND TURN RIGHT INTO AND ALONG ROCEED TO GAMALAKHE TOWNSHIP - TURN
12.31		36 - 1.4 GAMALAKHE TO MARGATE		
	UP AND DROP O	ED TAXI RANK IN GAMALAKHE TURN RI( DFF EN ROUTE — RETURN AND LEFT IN G D202, TURN RIGHT INTO AND ALONG	SHT INTO AND ALONG RAY NKONYENI RD, L102 TO AND ALONG D2125, TURN LEFT INTO AND A R620, PROCEED WITH R620 — PICK UP AND DF E — TURN RIGHT INTO AND ALONG UPLANDS	LONG D2125, PROCEED TO P482, PROCEED ROP OFF ALONG R620 —TURN LEFT INTO AND
			AND DROP OFF NEXT TO PICK N PAY - TURN L	
	RETURN JOURN	EY		
	RETURN TO GAI	MALAKHE TOWNSHIP GENERALLY ALO	NG THE FORWARD ROUTE IN REVERSE.	

		<b>transport</b> Department: Transport Province of KwaZulu-Natal		GAZETTE LGKZNG10-2023-JUN REGION: ALL
12.32	KZPRERC27429	34 - 1.8 GAMALAKHE TO MARGATE BY W	AY OF PORT SHEPSTONE	
	FORWARD JOU	RNEY		
	P200 — PICK UP ONTO MARINE I P196/ MAIN HAR ONTO RYDER S BAZLEY ST - PIC PICK UP & DROU OPPOSITE ZEB/ RIGHT ONTO PE MOTORS ETC - SOUTH COAST & DROP OFF AT ENKONGWENI, RD, PROCEED ( TO ALEX&ER RI COMMUTERS A AVE 10 — PICK FLAMBOYANT A PICK UP & DROU	2 & DROP OFF AT IZOTSHA, EMNOAMULE OR TO PORT SHEPSTONE) SKOGHEIM - T DDING RD/ NELSON M&ELA DR - PICK UP TREET, TURN RIGHT ONTO DENNIS SHE CK UP & DROP OFF OPPOSITE OEWINI W P OFF OPPOSITE BATTERY CENTRE - RE RA, UGU REGIONAL OFFICE, NASH SERV 55, TURN LEFT ONTO ROUND - ABOUT, P PICK UP & DROP OFF OPPOSITE SOUTH MALL PICK UP & DROP OFF ZONE - PICK SHELLY BEACH, OPPOSITE ESKOM, SU TURN LEFT ONTO MARINE DR PICK UP & BORO POFF ZONE - PICK SHELLY BEACH, OPPOSITE ESKOM, SU TURN RIGHT ONTO WINGATE AVE/ SE NTKWAMASINENGE SETTLEMENT - RETU UP & DROP OFF COMMUTERS EN ROUTI VE 3, WATTLE RD, FIR AVE, TURN LEFT TO JELLICOE / TEDDER ST, TURN LEFT P OFF OPPOSITE MARGATE MIDDLE SC <sup>1</sup>	ZWENI (OR ALTERNATIVELY TURN RIGHT ONT FURN RIGHT ONTO N2 AT MARBURG - PICK UP & DROP OFF OPPOSITE BATES, MARBURG CLI PSTONE/ MITCHELL DR, TURN LEFT ONTO ARI INTER SUPPLY, HIBISCUS & PORT SHEPSTONE FTURN TO BAZLEY ST, TURN RIGHT ONTO RIQU ICE STATION, MAC DONALD FARM, DAWN VIEW ROCEED TO SOUTH COAST TOYOTA, BMW, HII COAST TOYOTA - RETURN TO ROUND - ABOU UP & DROP OFF - RETURN & TURN LEFT ONTO RF BAY, ST MICHAEL'S ON SEA, SPAR SUPER & DROP OFF IN MARGATE TOWN TURN RIGHT STONTO ROSEVELDT ST, TURN RIGHT ONTT ASLOPE RD, TURN LEFT ONTO EXTENSION 8' ( E — TURN LEFT ONTO BAUHANIA AVE 15, TURI CONTO BAUHANIA AVE, TURN LEFT ONTO WINGATE AVE C — TURN LEFT ONTO BAUHANIA AVE 15, TURI C ONTO BAUHANIA AVE, TURN LEFT ONTO WING WING WING WING WING WING WING WING	& DROP OFF AT MARBURG - TURN LEFT ONTO INIC, BP GARAGE, TAJ HOTEL - TURN RIGHT THUR ST/ CONNOR ST, TURN RIGHT ONTO E HOSPITAL, TURN LEFT ONTO COOLEY ST - 2, TURN LEFT ONTO R620 - PICK UP & DROP OFF W, BEACH TERMINUS, MYOLA, DR INN - TURN NO, PG GLASS, SIGNL&, MIDAS, GENERAL IT, TURN RIGHT ONTO P55 - TURN LEFT ONTO D 55, TURN RIGHT ONTO MARINE DR - PICK UP MARKET, UVONGO BIRD PARK, MANABA, ONTO UPL&S RD, TURN RIGHT ONTO ERASMUS O JELLICOE/ TEDDER ST, PROCEED STRAIGHT QUARRY RD - PICK UP & DROP OFF NOTO BUHANIA AVE 45, TURN LEFT ONTO FIR
12.33	KZPRERC27429	83 - 1.8 MARGATE BY WAY OF PORT SHE	EPSTONE TO GAMALAKHE	
	RETURN JOURN	IEY		
	FROM MARGAT	E TAXI RANK RETURN TO PORT SHEPST	ONE / GAMALAKHE GENERALLY ALONG THE F	ORWARD ROUTE IN REVERSE.
12.34	KZPRERC27430	32 - 1.6 GAMALAKHE TO PORT SHEPSTO	NE	
	FROM MARGAT RIGHT ONTO UF WARTSKI DRIVE AVE, TURN LEFT LEFT INTO & AL QUARRY RD, TL AVE TURN RIGH ALONG TEDDEF SEASLOPES, M. DR TURN RIGHT DROP NEXT TO CONNOR ST, TL SHEPSTONE JU	ED TAXI RANK IN GAMALAKHE, MARGATI E, MARGATE - GAMALAKHE TAXI ASSOC PL&S / ERASMUS RD - PICK UP COMMUT E - PICK UP & DROP OFF NEXT TO PICK UF ONG QUARRY RD, PROCEED TO EXT 8 F JRN RIGHT INTO & ALONG WINGATE AVE IT INTO & ALONG LOUIS BOTHA AVE, TUI & AVE, TURN RIGHT INTO & ALONG ROOX ARGATE HOSPITAL, SHOPRITE, PROCEE INTO & ALONG RE20 - PICK UP & DROP PORT SHEPSTONE HIGH SCHOOL, POR JRN LEFT INTO & ALONG REYNOLDT ST, NIOR / SENIOR PRIMARY / SUID NATAL H	IATION'S TAXIS, PICK UP PASSENGERS FROM ERS OPPOSITE PRICE & PRIDE, SHOPRITE, MA I PAY, - TURN LEFT ONTO ROOSEVELDT ST, TL 2 & DROP OFF EN ROUTE - TURN RIGHT INTO & CICKUP & DROP OFF BEYOND / AT OR NEAR TH 5, TURN LEFT INTO & ALONG ALEX&ER AVE, TU RN RIGHT INTO & ALONG BOBBY LOCK, TURN I SEVELDT ST, PROCEED INTO & ALONG WARTS D TO ERASMUS ST, TURN LEFT INTO & ALONG OFF ALONG R620 TURN RIGHT ONTO R102, TU SHEPSTONE / HIBISCUS HOSPITAL. UGU WAY	RGATE POLICE STATION, PROCEED TO JRN RIGHT INTO & ALONG TEDDER/ JELLICOE & ALONG SEASLOPES / WINGATE AVE, TURN HE TESTING GROUND, RETURN STILL USING JRN RIGHT INTO & ALONG JELLICOE / TEDDER RIGHT ONTO LINKS RD, TURN LEFT INTO & KI DR PICK UP & DROP OFF NEXT TO & UPL&S RD TURN LEFT INTO & ALONG MARINE JRN LEFT INTO & ALONG BAZLEY ST PICK UP & TER SUPPLY - TURN RIGHT INTO & ALONG VE ST - PICK UP & DROP OFF OPPOSITE PORT E ST, TURN LEFT INTO & ALONG RYDER ST,
12.35	KZPRERC27430	81 - 1.6 PORT SHEPSTONE TO GAMALAK	HE	
	RETURN JOURN	NEY		
	EXTENSION 3 & ST. TURN LEFT LEFT INTO & AL RIGHT INTO & A RIGHT INTO & A ROBOT PROCEI UPL&S RD PICK UP & DROP OFF AVE / SEASLOP REVERSE OR P	7 & / OR GAMALAKHE TOWNSHIP, TURN INTO & ALONG DENNIS SHEPSTONE ST, ONG BAZLEY ST PICK UP & DROP OFF O LONG R102, TURN LEFT INTO & ALONG I LONG SEASLOPES RD, TURN RIGHT INT ED WITH R620 TO MARGATE TOWN / MAF UP & DROP OFF NEXT TO MARGATE PO E NROUTE TURN RIGHT INTO & ALONG ES RD TURN LEFT INTO & ALONG QUAR	LEFT INTO & ALONG ESCOMBE ST/NELSON M TURN RIGHT INTO & ALONG REYNOLDT ST, TL PPOSITE HIBISCUS / PORT SHEPSTONE HOSP 8620 / MARINE DR PICK UP & DROP OFF EN - R 0 & ALONG QUARY RD TO EXTENSION & LOCA RGATE EXT 3, 7 & 8 - TURN LEFT INTO & ALONG LICE STATION - PROCEED TO WARTSKI DR, TL TEDDER AVE, TURN LEFT INTO & ALONG ALES	ITION OR ALTERNATIVELY FROM 1ST MANABA 3 MARINE DR, TURN RIGHT INTO & ALONG JRN LEFT INTO & ALONG ROOSEVELDT ST PICK X&ER AVE, TURN RIGHT INTO & ALONG WINGATE CATION RETURN & TURN FORWARD ROUTE IN

		transport		GAZETTE
23		Department:		•••
2		Transport		LGKZNG10-2023-JUN
		Province of KwaZulu-Natal		REGION: ALL
1)	Application Nur	nber: APP0157270	2)	Gazette Number: LGKZNG10-2023-JUN
3)	Applicant: SD N		4)	Applicant Address:
	ID NO. 5208060 Association: BH	IEKITHEMBA TAXI ASSOCIATION		L 1091 UMLAZI
5)	Existing Licenc	e Holder: ME NGCONGO	6)	4031 Existing Licence Holder Address:
5)	ID NO. 5009115		6)	LOT 1091 UMLAZI TOWNSHIP
				P.O UMLAZI KWAZULU-NATAL
				4031
7)	Type of application	tion: DECEASED TRANSFER	8)	Operating Licence Number: LGKZN1203001344
9)	Vehicle Type: N		10)	1 X 15 (SEATED) + 0 (STANDING)
11) 12.1	Region: NINGIZ	MU 2 00049169 - SECTION CC TO ISIPINGO / PROSPE	CTON	
12.1	FROM CC SECT	FION TAXI RANK INTO SOUTH SPINAL ROAD, LE	FT INTO 2104, LEFT IN	NTO 2103 AND PROCEED TO M.R. 60 AND TURN LEFT INTO AND S PER ROUTES 6.1 OR 6.2 AND RETURN ALONG THE SAME ROUTE
12.2	FROM AA SECT	0049170 - UMLAZI SECTIONAA TO ISIPINGO / PI ION TAXI RANK INTO DINIZULU GROOVE, RIGH	T INTO BHUBESI LANE	, RIGHT INTO DINGANE AVENUE, RIGHT INTO NGWENYA GROOVE,
		I SIMELANE AVENUE, LEFT INTO MPONGELE LA TO MR 60 AND LEFT INTO UMBUMBULU ROAD		O SIMELANE DRIVE. ENTER SOUTH SPINAL ROAD, LEFT INTO 2104, AS PER ROUTE NO 1.
12.3	FROM M 35, LEF	00049171 - UMLAZI SECTIONAA TO ISIPINGO TINTO OLD MAIN ROAD, LEFT INTO ALEXANDF LONG THE SAME ROUTE IN REVERSE.	RA AVENUE, RIGHT IN	TO THOMAS AVENUE AND PROCEED TO ISIPINGO TAXI RANK C
12.4		00049173 - UMLAZI SECTIONZ TO PROSPECTO		EFFELS ROAD, INTO JOINER ROAD AND PROCEED INTO
	PROSPECTON F	ROAD RIGHT INTO AVENUE EAST, RETURN AND ROAD AND PROCEED INTO OLD MAIN ROAD AN	) TURN RIGHT INTO P	ROSPECTON ROAD AND PROCEED, LEFT INTO WILCOX ROAD, IZI AS PER THE FORWARD ROUTE IN REVERSE.
12.5	FROM M35, LEF	RETURN AND TURN RIGHT INTO PROSPECTON		ROAD AND PROCEED INTO PROSPECTON ROAD, RIGHT INTO D, INTO OLD MAIN ROAD AND PROCEED TO UMLAZI AS PER THE
12.6	2206QB2209WC	00049174 - UMLAZI SECTIONZ TO DURBAN.		
	ROAD CONTINU	IE TO WILCOX ROAD TURN RIGHT OF PROSPEC AD TURN RIGHT OF WARWICK AVENUE GOES T	CTION ROAD TURN LE O THE RANK AT CITY	ND M.R 60 TURN LEFT PF OLD MAIN ROAD ENTERED TO JEFFELS FT OF N2 CONTINUE TO M4 (INKOSI ALBERT LUTHULI), GOES LEFT MARKET ENTER WITH RIGHT OF WEST STREET ALIGHT ONLY, ER TO QUEEN STREET AT THE RANK (RANK 104).
				REET, LEFT OF MARKET ROAD INTO WILLIAMS/ SYDNEY ROAD, FT OF HIMALAYAS ROARD, RIGHT OF M14 INTO N2 CONTINUE
	WITH THE ABO\	/E ROUTE WHICH GOES TO UMLAZI.		SSELS STREET, TURN RIGHT TO VICTORIA STREET, AND TURN
	RIGHT WITHQU	EEN STRET AND GO TO RANK AT QUEEN STRE T, WE TURN TO LEFT CONTINUE WITH DEVIS L	ET OR GOES TO QUE	EN STREET AND TURN LEFT OF GREY STREET AND TURN RIGHT
				AD STREET TURN RIGHT OF SMITH STREET CONTINUED TO M14,
		D TO N2 AND TURN LEFT TO PROSPECTION OF AND JOIN JEFFELS ROAD ENTER TO OLD MAIN		RIGHT OF PROSPECTON ROAD, CONTINUE WITH LEFT OF
		IT OF UMBUMBULULU ROAD (M35) AND GOES T TURN RIGHT OF BROAD STREET AND WE RE		ART AT DEVIS LANE TAXI RANK WE TURN LEFT AND GOES TO ENTIONED ABOVE.
12.7	238V1A2001AE0	0049175 - CONDITIONS		
	1. PASSENGERS	S MAY BE PICKED UP AND/OR SET DOWN ONLY	AT DESIGNATED TAX	KI RANKS OR TAXI STOPS, WHICH WILL EXCLUDE BUS STOPS.
		ANKING ON PRIVATE PROPERTY IS NOT PERMI LIED TO THE BOARD.	TTED WITHOUT THE V	WRITTEN PERMISSION OF THE LANDLORD, A COPY OF WHICH
	ACT 22 OF 2000			A COMMON ROUTE, AS CONTEMPLATED IN SECTION 88(2)(B) OF ROUTE IS NOT PERMITTED. A COPY OF SUCH AN AGREEMENT
		HETHER ON STREET OR OFF STREET, ONLY T VEHICLES MUST HOLD ELSEWHERE AT DESIG		BE ACCOMODATED IN THE DEMARCATED AREA MAY OCCUPY THE AS.
		IS OR LETTERS OF AUTHORITY MUST BE PROI TIES AND IN PARTICULAR INTER-PROVINCIAL D		OF ALL RANKS IN MUNICIPAL AREAS, IN PARTICULAR MAJOR
	GOOD FAITH AN CONFLICT DUE ERROR. IN SUC	ID THAT SUCH ROUTE WILL BE INVALID SHOUL TO IT HAVING BEEN APPROVED BASED ON ING H INSTANCE THE OPERATING LICENCE MUST F	D IT TRANSPIRE THA CORRECT OR FALSE I BE RETURNED TO THI	
	7. THE VEHICLE	MUST BE COVERED BY MOTOR VEHICLE INSU	RANCE AS WELL AS F	PERSONAL LIABILITY INSURANCE

		transport Department: Transport Province of KwaZulu-Nata	GAZETTE LGKZNG10-2023-JUN REGION: ALL
12.8	2202IR2202IR00	049177 - CONDITIONS - BHEKITHEMBA	TAXI ASSOCIATION
	1.PASSENGERS	MAY BE PICKED UP AND / OR SET DO	WN ONLY AT DESIGNATED TAXI RANKS OR TAXI STOPS, WHICH WILL EXCLUDE BUS STOPS.
		NKING ON PRIVATE PROPERTY IS NO IED TO THE BOARD	T PERMITTED WITHOUT THE WRITTEN PERMISSION OF THE LANDLORD, A COPY OF WHICH
	ACT 22 OF 2000		WITH OTHER OPERATORS ON A COMMON ROUTE, AS CONTEMPLATED IN SECTION 88(2)(B) OF N DOWN OF PASSENGERS ON SUCH ROUTE IS NOT PERMITTED, A COPY OF SUCH AN
	THE RANK, EXC 5. RANK PERMIT RESPECT OF MAJOR TOWN	ESS VEHICLES MUST HOLD ELSEWHE S OR LETTERS OF AUTHORITY MUST ALL RANKS IN MUNICIPALITY ARREAR AND CITIES.	S, IN PARTICULAR
	TO THE COND GOOD FAITH A TRANSPIRE TI CONFLICT DU FALSE INFORI ERROR. IN SU	ION OF ANY ROUTE OR PORTION OF ITION THAT IT HAS BEEN APPROVED IND THAT SUCH ROUTE WILL BE INVA IAT THE ROUTE PORTION THEREOF TO IT HAVING BEEN APPROVED BA' HATION SUPPLIED TO THE BOARD OF CH INSTANCE THE OPERATING LICEN	AND ALLOCATED IN LID SHOULD IT VILL, OR HAS CAUSED ED ON INCORRECT OR AS RESULT OF AN
	7. THE VEHICLE	THE BOARD FOR CORRECTION. MUST BE COVERED BY MOTOR VEHI SONAL LIABILITY INSURANCE.	CLE INSURANCE AS

	transport Department: Transport Province of KwaZulu-Natal		GAZETTE LGKZNG10-2023-JUN REGION: ALL			
1)	Application Number: APP0157271	2)	Gazette Number: LGKZNG10-2023-JUN			
3)	Applicant: SE XOLO ID NO. 8609085358083 Association: GAMALAKHE TAXI OWNERS ASSOCIATION	4)	Applicant Address: P.O BOX X16623 GAMALAKHE MGOJO ROAD GAMALAKHE 4249			
5)	Existing Licence Holder: NOT APPLICABLE ID NO. NOT APPLICABLE	6)	Existing Licence Holder Address: NOT APPLICABLE			
7)	Type of application: NEW OPERATING LICENCE	8)	Operating Licence Number: NOTAVAILABLE			
9)	Vehicle Type: MINIBUS	10)	1 X 15 (SEATED) + 0 (STANDING)			
11)	Region: UGU-OGWINI					
12.1	2206EX22067A00055114 - GAMALAKHE TO PORT SHEPSTONE VIA SHELI					
	FROM GAMALAKHE TOWNSHIP, OUR TAXIS PROCEED STRAIGHT TO ST MICHAELS USING KNOX GORE ROAD, TURN LEFT ONTO MARINE DRIVE, PROCEED TO R620, TURN RIGHT ONTO R012, TURN LEFT ONTO BAZLEY STREET, TURN RIGHT ONTO REYNOLD STREET, TURN LEFT ONTO DENNIS SHEPSTONE STREET AND BACK, TURN LEFT ONTO RYDER STREET, TURN LEFT ONTO BAZLEY STREET, TURN LEFT ONTO BEYNOLD STREET, TURN LEFT ONTO MARINE DRIVE, PROTOME STREET AND BACK, TURN LEFT ONTO ALDER STREET, TURN LEFT ONTO BAZLEY STREET, TURN LEFT ONTO MENNIS LEFT ONTO MBANGO VALLEY AND BACK, TURN LEFT ONTO ALBERVILLE ROAD, TURN LEFT ONTO MUZIMKHULU SUGAR MILL ROAD /OLD DURBAN ROAD, TURN RIGHT ONTO N2 AND BACK TO R102, TURN LEFT ONTO MAIN HARDING THROUGH ESCOMBE STREET, TURN RIGHT ONTO REYNOLD STREET OR STRAIGHT TO AIKEN STREET, TURN RIGHT ONTO R102/ N2, TURN LEFT ONTO R620 BACK TO GAMALAKHE USING THE ROUTE MENTIONED ABOVE.					
	STOPPING POINTS.					
	FROM GAMALAKHE TOWNSHIP, INKULU, EMQOLOMBENI, QINABOUT, ESIGEDLENI, KWAXABA AND THEMBELIHLE PICKING AND DROPPING OFF PASSENGERS IN THE FOLLOWING AREA:- ST MICHAELS, SURF BAY, MYOLA, BEAXH TERMINUS, DAWN VIEW, OLD MAC DONALD, SHELLY BEACH, DRIVE IN NASH SERVICE STATION, ESAVIDI TECHNICAL COLLEGE, ZEBRA-MBANGO VALLEY, OGWINI REGIONAL OFFICE,PICKS PAY, PORT SHEPSTONE PROVINCIAL HOSPITAL, PORT SHEPSTONE POST OFFICE SHOPRITE CHECKERS, O.K. FURNITURE STORE, PORT SHEPSTONE HIGH SCHOOL, PORT SHEPSTONE JUNIOR PRIMARY, PORT SHEPSTONE SENIOR PRIMARY, SUID-NATAL HOERSKOOL, SUID-NATAL PRIMERE SKOOL, PORT SHEPSTONE PRIMARY, PORT SHEPSTONE SECONDARY SCHOOL, JAI HINDU PRIMARY, R.A. ENGAR PRIMARY, MARBURG PRIMARY, MERLEWOOD PRIMARY, MERLEWOOD SECONDARY, MARBURG SECONDARY, MERLEWOOD PRIMARY AND MERLEWOOD PRE-PRIMARY SCHOOL. DECISION: APPROVED.					
12.2	2206EX22067A00056412 - GAMALAKHE TO PORT SHEPSTONE ROUTE DE	ESCRIPTION	:			
	FROM GAMALAKHE TOWNSHIP, TURN LEFT ONTO IZOTSHA/ OLD MAIN BUSHVALE ROAD, TURN RIGHT ONTO R102, TURN LEFT ONTO MAIN HARDING ROAD TO ESCOMBE STREET, TURN RIGHT ONTO AIKEN STREET, TURN LEFT ONTO REYNOLD STREET, TURN LEFT ONTO BAZLEY STREET, TURN RIGHT ONTO N2/R102, TURN LEFT ONTO R620, TURN LEFT ONTO MARINE DRIVE, TURN LEFT TO MARGATE TOWN, TURN RIGHT ONTO ERASMUS ROAD, TO ROCEED ONTO WARTSKI DRIVE, PROCEED TO ROOSEVELDT ROAD, TURN LEFT TO NOTD BRADE ROAD AND BACK, TURN LIGHT ONTO ERASMUS ROAD, TURN ONTO LOUIS BOTH AVENUE, TURN LEFT ONTO LINKS ROAD, PROCEED TO BOBBY LOCK ROAD, AND TURN RIGHT ONTO BUSHVALE ROAD DTO GAMALAKHE OR BACK TO POTI SHEPSTONE. STOPPING POINTS: PICK UP AND DROP OF PASSENGERS FROM THE FOLLOWING AREAS: GAMALAKHE TOWNSHIP, INKULU, QINABOUT, SIGEDLENI, KWAXABA, EMQOLOMBENI, MARBURG, PORT SHEPSTONE TOWN, ZEBRA' MBANGO VALLEY, OGWINI REGIONAL OFFICE, NASH SERVICE STATION, PORT SHEPSTONE / ESAVIDI TECHNICAL COLLEGE, PORT SHEPSTONE HOSPITAL, PICK 'N PAY, PORT SHEPSTONE POST OFFICE, O.K. FURNITURE, SHOPRITE CHECKERS, OLD MAC DONALD, DAWN VIEW, BEACH TERMINUS, MYOLA, SURF BAY, ST MICHAEL'S SHELLY BEACH, ESKOM, IVUNGU, IKOMITI EZINYONINI, MANABA FEDERATED TIMBERS, BP GARAGE, ENGINE GARAGE, SPAR SUPERMARKET, MANABA, ENKONGWENI, MARGATE ONW, CHECKERS, SHOPRITE CHECKERS, SHOPRITE TOWN, CHECKERS, SHOPRITE TOWN, CHECKERS, SHOPRITE TOWN, CHECKERS, SHOPRITE POLICE STATION, PICK 'N PAY, PORT SHEPSTONE FORT SHEPSTONE FORM, CHECKERS, SHOPRITE CHECKERS, SHOPRITE TOWN, CHECKERS, SHOPRITE TOWN, CHECKERS, SHOPRITE CHECKERS, SHOPRITE TOWN, CHECKERS, S					
12.3	2206EX22067A00056413 - GAMALAKHE TO PORT SHEPSTONE VIA IZOTS	SHA				
	FROM GAMALAKHE TOWNSHIP PROCEED TO LAMALIA, TURN LEFT ONTO IZOTSHA/ BUSHVALE ROAD, PROCEED TO MARBURG, TURN LEFT ONTO HARDING ROAD/ N2 AND BACK, TURN LEFT ONTO UMZIMKHULU SUGAR MILL ROAD, TURN RIGHT ONTO ALBERSVILLE ROAD, TURN RIGHT ONTO RESPICES STREET, PROCEED TO MARINE DRIVE AND BACK, TURN RIGHT ONTO REVOLD STREET, TURN LEFT ONTO BAZLEY STREET, TURN LEFT ONTO R102, SCILATION'S TAXIS TRANSPORT PASSENGERS PICM GAMALAKHE TOWNSHIP, IMKULU, QINABOUT, ESIGEDLENI, EMOQLOMBENIAND THEMBALIHLE FULL OF PASSENGERS PICKING AND DROPPING OF PASSENGERS IN THE FOLLOWING AREA:- IZOTSHA, EMIQANULEZWENI, SKOGHEIM, MARBURG BATES AND PORT SHEPSTONE TOWN, PICK AND DROP OFF LEARNERS AT MARBURG SECONDARY, MELERWOOD SECONDARY, MERLEWOOD PRIMARY, MERLEWOOD PRE-PRIMARY, AND DROP GARDARY, PORT SHEPSTONE EJUNICA AND SENIOR PRIMARY, A ENGAR PRIMARY, PORT SHEPSTONE SECONDARY, PORT SHEPSTONE JUNICA AND SENIOR PRIMARY, SUID-NATAL HOERSKOOL. PORT SHEPSTONE PROMICAL HOSPITAL, PORT SHEPSTONE SHORD, PICK					
12.4	2206EX22067A00056418 - GAMALAKHE VIA MARGATE TO PORT SHEPST	ONE ROUTE	DESCRIPTION			
	2206EX22067A00056418 - GAMALAKHE VIA MARGATE TO PORT SHEPSTONE ROUTE DESCRIPTION MARGATE - GAMALAKHE TAXI OWNERS ASSOCIATION TAXIS FROM THEIR PICK UP POINT IN MARGATE TOWN PICK UP PASSENGERS FROM MARGATE USING MARINE DRIVE, TURN RIGHT ONTO ERAMUS ROAD, PROCEED TO WARSTKI DRIVE, ROOSEVELDT STREET, TURN RIGHT ONTO ALEXANDER ROAD, TURN RIGHT ONTO TEDDER STREET, PROCEED TO LOUIS BOTHA AVENUE, LINKS ROAD, BOBBY LOCK AND BACK TO PETER ROAD, PROCEED TO ROOSEVELDT STREET, WARSTKI DRIVE, TURN LEFT ONTO R620, PROCEED TO MARINE DRIVE, TURN RIGHT ONTO R102, TURN LEFT ONTO BAZLEY STREET, TURN RIGHT ONTO CONNER STREET, TURN LEFT ONTO REYNOLD STREET, TURN LEFT ONTO DENNIS SHEPSTONE STREET, AND BACK TO RYDER STREET, TURN RIGHT ONTO ESCOMBE STREET, TURN LEFT ONTO REYNOLD STREET, TURN LEFT ONTO DENNIS SHEPSTONE STREET, TURN LEFT ONTO MBANUO VALLEY ROAD AND BACK, TURN LEFT ONTO ALBERSVILLE ROAD, TURN LEFT ONTO DUMZIMKHULU/OLD DURBAN ROAD, TURN RIGHT ONTO N2 AND BACK. TURN LEFT ONTO ALBERSVILLE ROAD, TURN LEFT ONTO MARGATE USING THE SAME ROUTE AS MENTIONED ABOVE. STOPPING POINTS: OUR TAXIS FROM OUR PICK UP POINTS IN MARGATE PICK UP AND DROP OFF PASSENGERS FROM THE FOLLOWING AREAS: CHECKERS, PRIDE AND PRIDE, MARGATE TOWN, MARGATE POLICE STATION, PICK 'N PAY, SHOPRITE CHECKERS, MARGATE SPORTS SCHOOL, MARGATE PRE - PRIMARY, VILLAGE OF HAPPINESS, MARGATE PRIVATE HOSPITAL, EXTENSION 387, MARGATE AIRPORT, EZIMSIMBINI, LUSTRE PLATINU, IKWAMALANDELA, KWAGXAGXA, SOUTH COAST ACADEMY, ENKONGWENI, MANBAA, EZINYOWINI, KOMITI, ST MICHAEL'S, SURF BAY, ESKOM, SHELLY BEACH, MYOLA, BEACH TERMINUS, DRIVE INN, DAWN VIEWOLD MAC DONALD, NASH SERVICE STATION, PORT SHEPSTONE/ESYIDI TECHNICAL COLLEGE, DUWINI REGIONAL OFFICE, OSLO BEACH, /ZEBRAY UMBAUGO VALLEY, PICK N'PAY, PORT SHEPSTONE HIGH SCHOOL, PORT SHEPSTONE SENIOR PRIMARY, PORT SHEPSTONE SECONDARY, MARBURG SECONDARY, MERLEWOOD VALLEY, PICK N'PAY, PORT SHEPSTONE HIGH ACHOLS, SOUL, PORT SHEPSTONE SENIOR PRIMARY, PORT SHEPSTONE SENIOR PRIMARY, SUID NATAL HOER SKOOL, PORT SHEPSTONE SENIOR PRIMARY, PORT					

	24	4	
		transport	GAZETTE
SAN		Department:	LGKZNG10-2023-JUN
		Transport Province of KwaZulu-Natal	REGION: ALL
<b>12.5</b> 22	206EX2206EZ00	055111 - GAMALAKHE TO MARGATE.	
TU PA MA SH ON	JRN LEFT ONT( ASS SEASLOPE ARINE DRIVE, T HEPSTONE STF NTO MBANGO \	O LOUIS BOTHA AVENUE, TURN RIGHT I (S, PROCEED TO WARTSKI DRIVE, THRO FURN RIGHT ONTO R102, TURN LEFT ON REET AND BACK, TURN LEFT ONTO RYD VALLEY ROAD AND BACK TO ALBERSVII	VALE ROAD, TURN LEFT INTO BOBBY LOCK, TURN RIGHT INTO TEDDER ROAD AND BACK, NTO BOBBY LOCK, TURN, RIGHT ONTO LINKS ROAD, TURN RIGHT ONTO ROOSEVELDT ROAD, JUGH ERASMUS ROAD, TURN RIGHT ONTO MARINE DRIVE, PROCEED TO R620 THROUGH TO ITO BAZLEY STREET, TURN LEFT ONTO REYNOLD STREET, TURN LEFT ONTO DENNIS ER STREET, TURN RIGHT ONTO ESCOMBE STREET, TURN LEFT ONTO REYNOLD, TURN LEFT LE ROAD, TURN LEFT ONTO UMZIMKHULU SUGAR MILL ROAD PROCEED TO MARBURG, TURN ARDING ROAD OR PROCEED TO R102 AND BACK TO PORT SHEPSTONE.
ST	TOPPING POINT	TS.	
UP HC ST EZ SE PA SH SH PR	P AND DROPPI OSPITAL MARG TATION, VILLAG ZINYONINI, IVUI ERVICE STATIO AY, PORT SHEF HEPSTONE HIG HEPSTONE PRI	NG OFF PASSENGERS IN THE FOLLOWIN SATE SPORT SCHOOL, MARGATE PRE-P SE OF HAPPINESS, CHECKERS, PICK N F NGU, IKOMITI ST MICHAEL'S SURF BAY, IN, PORT SHEPSTONE / ESAVIDI TECHN 'STONE PROVINCIAL HOSPITAL, PORT S HI SCHOOL, PORT SHEPSTONE JUNIOR MARY SCHOOL, PORT SHEPSTONE SEC D., R.A ENGAR PRIMARY SCHOOL, MER	IGEDLENI, EMQOLOMBENI, ESIKHALENI, THEMBALIHLE AND KWAXABA TO MARGATE, PICKING VG AREA: MARGATE EXTENSION 3&7, EZINSIMBI/ LUSTRE PLATING, MARGATE PRIVATE RIMARY SCHOOL, MARGATE PRIMARY SCHOOL, SOUTH COAST ACADEMY, MARGATE POLICE YAY, SHOPRITE CHECKERS, KWAMALANDELA, KWAGXAGXA, ENKONGWENI, MANBAA, SHELLY BEACH, MYOLA BEACH TERMINUS, OLD MAC DONALD, DRIVE-IN, DAWN VIEW, NASH ICAL COLLEGE, OGWINI REGIONAL OFFICE, OSLO BEACH, ZEBRA/MBANGO VALLEY, PICK 'N SHEPSTONE POST OFFICE, SHOPRITE CHECKERS IN PORT SHEPSTONE TOWN, PORT PRIMARY SCHOOL, JAIHINDU PRIMARY SCHOLL, MARBURG SECONDARY SCHOOL, MARBURG LEWOOD SECONDARY SCHOOL, MERLEWOOD PRIMARY, SUID-NATAL HOERSKOOL, PORT
<b>12.6</b> 22	206EX2206EZ00	056417 - GAMALAKHE VIA MARGATE VIA	IVUNGU/ST MICHAEL/SHELLY BEACH/IZOTSHA ROUTE DESCRIPTION:
ES TO LO AS QII HA AN	SKOM, SHELLY D WARSTKI DRI DCK AND BACK SSOCIATION'S IMAABOUT, ESI APPINESS, MAF	BEACH AND BACK STILL USING MARINE IVE ONTO ROOSEVELDT STREET PICKIN I, USING THE SAME ROUTE AS MENTION TAXIS PICK UP AND DROP OFF PASSEN GEDLENI, KWAXABA, ST MICHAELS, SH RGATE PRIVATE HOSPITAL, MARGATE S I, LUSTRE PLATING OR VIA ZOTSHA USI	NTO LAMALIA STRAIGHT TO ST MICHAEL'S, TURN LEFT ONTO MARINE DRIVE, PAST SURF BAY, : DRIVE, TURN LEFT INTO MARGATE TOWN, TURN RIGHT ONTO ERASMUS ROAD, PROCEED IG UP AND DROPPING OF PASSENGERS, PROCEED ONTO TEDDER STREET, ACROSS BOBBY ED - ABOVE BACK TO GAMALAKHE TOWNSHIP.STOPPING POINTS: MARGATE - GAMALKHE GERS FROM GAMALAKHE TOWNSHIP, INKULU, THEMBALIHLE, EMQOLOMBENI, ENSAMUWINI, ELLY BEACH, IVUNGU EZINYONINI, MANABA, ENKONGWENI, MARGATEIN TOWN, VILLAGE OF PORT SCHOOL, MARGATE PRE-PRIMARY, MARGATE PRIMARY, SOUTH COAST ACADEMY, NG BUSHYVALE ROAD ZOTSHA, TURN RIGHT ONTO R39, IE SHELLY BEACH, JOIN MARINE
12.7 KZ	ZPRERC272493	/1 - 1.4 GAMALAKHE TO MARGATE	
AL	LTERNATE ROL	JTE 2	
FO	ORWARD JOUR	NEY	
AL 5 / UV OFE STU INT CC RE MCC AN AL DR AL DR 2 - LE EM	_ONG D202, TU VIENNA DR, BV VONGO — TURI FF EN ROUTE F SASLOPES RD, JRN LEFT INTO ITO AND ALONC OLLINGWOOD 1 COLLINGWOOD 1 COLLING MAL ONG TEDDER C CULLUM RD & C C C CULLUM RD & C C C C C C C C C C C C C C C C C C C	RN LEFT INTO AND ALONG HILLSIDE CR OND AVE / TURN RIGHT INTO AND ALON N RIGHT INTO AND ALONG WADEBRIDG ETURN TO UVONGO DR TURN RIGHT IN TURN LEFT INTO AND ALONG BAUHANI AND ALONG AZALEA ST 9, 93, TURN LE 3 WINGATE AVE, TURN LEFT INTO AND ALONG RA 29, TURN LEFT INTO AND ALONG ROOS 89 — 1, TURN RIGHT INTO AND ALONG ROOS 89 — 1, TURN RIGHT INTO AND ALONG A AVE / SHEPSTONE AVE 10 — PICK UP A TO MARGATE PRIVATE HOSPITAL TURI 7, TURN RIGHT INTO AND ALONG NORTH 2X UP AND DROP OFF NEXT TO VILLAG (, TURN LEFT INTO AND ALONG NORTH ALONG WARTSKI DR — PICK UP AND DR	ROUTE AS PER 1.4 ABOVE UP TO R620 AT ST MICHAEL'S — ON — SEA, TURN RIGHT INTO AND LESC., NOLANGENI RD 5 — 84, FAIRWAY 1 — 17 TO VENICE DR / BERON DR / ORINDEWALD DR IG MARINE DR, TURN RIGHT INTO AND ALONG OSTEN DR 28, 32 — PICK UP AND DROP OFF AT E RD, TURN LEFT INTO AND ALONG PIONEER RD /UVONGO DR / D687 — PICK UP AND DROP TO AND ALONG R620 PICK UP AND DROP OFF ALONG R620 — TURN RIGHT INTO AND ALONG A AVE 45, TURN RIGHT ONTO FIR AVE 10, TURN LEFT INTO AND ALONG BAUHANIA AVE 15, FT INTO AND ALONG FLAMBOYANT AVE — PICK UP AND DROP OFF EN ROUTE TURN LEFT INTO AND ALONG LLY RD 30 — 42 PICK UP AND DROP OFF EN ROUTE — PROCEED INTO AND ALONG PIET EVELDT ST, TURN LEFT INTO AND ALONG VAN NIEKERK ST, TURN RIGHT INTO AND ALONG GIET EVELDT ST, TURN LEFT INTO AND ALONG VAN NIEKERK ST, TURN RIGHT INTO AND ALONG AWENSKI DR, TURN LEFT INTO AND ALONG LEONARD ST / BERMAN RD, TURN RIGHT INTO DND DROP OFF AT SEASLOPES TURN RIGHT INTO AND ALONG MARTSKI DR — PICK UP AND NL LEFT INTO AND ALONG STURTGUESSE DR, TURN LEFT INTO AND ALONG SOF AND ALONG STURTGUESSE DR, TURN LEFT INTO AND ALONG DR DROP OFF AT SEASLOPES TURN RIGHT INTO AND ALONG JENKINS, PROCEED TO CAMPBELL RD DR 26, TURN LEFT INTO AND ALONG STURTGUESSE DR, TURN LEFT INTO AND ALONG SOF HAPPINESS — OR TURN RIGHT INTO AND ALONG JENKINS, PROCEED TO CAMPBELL RD DR 27-2, PROCEED TO SEAVIEW RO 67 -24, TURN RIGHT INTO AND ALONG VALLEY RD, TURN RIGHT INTO AND ALONG SEAVIEW RO 70-24, TURN RIGHT INTO AND ALONG SEAVIEW RUR RIGHT INTO AND ALONG SEAVIEW RUR RIGHT INTO AND ALONG VALLEY RD, TURN DP OFF NEXT TO SHOPRITE — TURN RIGHT INTO AND ALONG R620, TURN LEFT INTO AND ALONG VALLEY RD, TURN DOP OFF NEXT TO SHOPRITE — TURN RIGHT INTO AND ALONG R620, TURN LEFT INTO
RE	ETURN ROUTE		
		ALAKHE TOWNSHIP GENERALLY ALON	
		3 - 1.5 GAMALAKHE TO SOUTH COAST N	IALL
FR RC AL PIC TU	OAD, AT THE TH LONG P200, TUI ICK UP AND DR	D TAXI RANK IN GAMALAKHE, TURN LEF RAFFIC CIRCLE, YIELD LEFT, PROCEED RN RIGHT INTO AND ALONG P55, PROCI OP OFF NEXT TO SOUTH COAST TOYO O SOUTH COAST MALL PICK UP AND DR	T INTO AND ALONG RAY NKONYENI ROAD, PROCEED INTO AND ALONG RAY NKONYENI INTO AND ALONG D2125 WHICH BECOMES P482, PROCEED WITH P482, TURN LEFT INTO AND EED WITH P55, TURN RIGHT ONTO ROUND ABOUT, TURN LEFT TO SOUTH COAST TOYOTA — TA — RETURN AND TURN LEFT ONTO ROUND — ABOUT, TURN RIGHT INTO AND ALONG P55, OP OFF ZONE — PICK UP AND DROP OFF AT SOUTH COAST MALL.
		ALAKHE TOWNSHIP GENERALLY ALON	G THE FORWARD ROUTE IN REVERSE.
-		2 - 1.6 GAMALAKHE TO SHELLY BEACH	
FR AT AL	T TRAFFIC, CIR	D TAXI RANK IN GAMALAKHE TOWNSHII CLE YIELD LEFT, PROCEED TO D2125 W	P, TURN LEFT INTO AND ALONG RAY NKONYENI ROAD PROCEED WITH RAY NKONYENI ROAD, HICH BECOMES P482, PROCEED WITH P482, CROSS P200 ONTO D202, TURN LEFT INTO AND CHAEL'S — ON — SEA, ABRIE SPIES, ESKOM AND AT SHELLY BEACH PICK UP AND DROP OFF
RE	ETURN JOURNE	EY	

-	1 De 14		
		transport	GAZETTE
		Department:	LGKZNG10-2023-JUN
		Transport	REGION: ALL
	ANNU ANNU	Province of KwaZulu-Natal	REGION: ALL
12.10	KZPRERC274063	31 - 1.7 GAMALAKHE TO EXT 3, 7 & 8	
	FORWARD JOUR	RNEY	
	TRAFFIC CIRCLE PROCEED WITH LEFT INTO AND AVE, TURN LEFT FLAMBOYANT A	E YIELD LEFT, PROCEED INTO AND ALONG I P200, TURN LEFT INTO AND ALONG BOBBY ALONG WARTSKI DR / ROOSEVELDT ST — F I INTO AND ALONG ALEXANDER AVENUE, TI VE, AZALEA ST 9, 93, BAUHANIA AVE 15, TUI	NTO AND ALONG RAY NKONYENI ROAD, PROCEED WITH RAY NKONYENI ROAD, AT D2125 WHICH BECOMES P482, PROCEED WITH P482, TURN RIGHT INTO AND ALONG P200, LOCK, PROCEED TO SHEPSTONE AVENUE - PICK UP AND DROP OFF EN ROUTE — TURN PICK UP AND DROP OFF EN ROUTE — TURN RIGHT INTO AND ALONG TEDDER / JELLICOE URN RIGHT INTO AND ALONG WINGATE AVENUE, TURN RIGHT INTO AND ALONG RN LEFT INTO AND ALONG FIR AVE 10, TURN RIGHT INTO AND ALONG BAUHANIA AVE 45, JP AND DROP OFF EN ROUTE — TURN LEFT TO KWAMASINENGE / EXTENSION 8.
	RETURN ROUTE	1	
		MALAKHE TOWNSHIP GENERALLY ALONG T	HE FORWARD ROUTE IN REVERSE.
12.11	KZPRERC274072	29 - CHARTER SERVICE	
	FROM APPROVE	D TAXI RANK IN GAMALAKHE TOWNSHIP TO	O POINTS WITHIN THE PROVINCE OF KWAZULU — NATAL ONLY.
		SETTING DOWN OF PASSENGERS ALONG T	THE ROUTE.
12.12		78 - 1.1 GAMALAKHE TO MARGATE	
	FORWARD ROU		
	THE TRAFFIC CI BUSHYVALE RD ROUTE TURN LE LEFT INTO AND PROCEED WITH	RCLE YIELD LEFT, PROCEED INTO AND ALC , TURN LEFT INTO AND ALONG BOBBY LOC EFT INTO AND ALONG LOUIS BOTHA AVE, TU ALONG TEDDER AVE, TURN RIGHT INTO AN WARTSKI DR PICK UP AND DROP OFF NEX	'URN LEFT INTO AND ALONG RAY NKONYENI RD, PROCEED WITH RAY NKONYENI RD, AT ONG D2125 WHICH BECOMES P482, PROCEED WITH P482, TURN RIGHT INTO AND ALONG K, TURN RIGHT INTO AND ALONG TEDDER AVE AND BACK PICK UP AND DROP OFF EN JRN RIGHT INTO AND ALONG BOBBY LOCK, TURN RIGHT INTO AND ALONG LINKS RD, TURN ID ALONG ROOSEVELDT ST, PASS SEASLOPE PICK UP AND DROP OFF AT SEASLOPE T TO MARGATE HOSPITAL AND SHOPRITE CHECKERS - TURN RIGHT INTO AND ALONG N PAY TURN LEFT INTO MARGATE / EMOYENI TAXI RANK.
	RETURN JOURN	EY	
	RETURN TO GAM	MALAKHE TOWNSHIP GENERALLY ALONG T	HE FORWARD ROUTE IN REVERSE.
12.13	KZPRERC274082	27 - 1.2 GAMALAKHE TO PORT SHEPSTONE	/ SHELLY BEACH
	FORWARD ROUT	TE	
	WITH R620 PICK OFF NEXT TO PO TURN LEFT INTO SHEPSTONE JUI	. UP AND DROP OFF ALONG R620 TURN RIG DRT SHEPSTONE HIGH SCHOOL, PORT SHE D AND ALONG REYNOLDT ST, TURN LEFT IN NIOR / SENIOR PRIMARY, SUID NATAL HIGH	T MICHAEL'S USING KNOX GORE RD, TURN LEFT INTO AND ALONG MARINE DR, PROCEED HT INTO AND ALONG R102, TURN LEFT INTO AND ALONG BAZLEY ST PICK UP AND DROP ESTONE HOSPITAL, HIBISCUS HOSPITAL, TURN RIGHT INTO AND ALONG CONNOR ST, ITO AND ALONG DENNIS SHEPSTONE ST PICK UP AND DROP OFF NEXT TO PORT SCHOOL RETURN AND TURN LEFT INTO AND ALONG RYDER ST PICK UP AND DROP OFF AND ALONG ESCOMBE ST / NELSON MANDELA DR, TURN RIGHT INTO PORT SHEPSTONE
	RETURN JOURN	EY	
	RETURN TO GAM	MALAKHE TOWNSHIP GENERALLY ALONG T	HE FORWARD ROUTE IN REVERSE.
12.14	KZPRERC274087	76 - 1.3 GAMALAKHE TO PORT SHEPSTONE	
	FORWARD ROUT	TE	
	EMQOLOMBENI, INTO AND ALON LEFT INTO AND	NSANGWINI, MADLALA, OKHALWENI, THAF G L1025 AND BACK TO D916, AT THE TRAFF	INTO AND ALONG RAY NKONYENI RD, ( D916) PICK UP AND DROP OFF AT LNKULU, ENI, QINABOUT, MSIKABA, RETURN AND PROCEED INTO AND ALONG D916, TURN LEFT IC CIRCLE YIELD LEFT, PROCEED INTO AND ALONG D2125, WHICH BECOMES P482, TURN OUTE TURN RIGHT INTO AND ALONG N2, TURN LEFT INTO AND ALONG MAIN HARDING RD
	RETURN JOURN	EY	
	RETURN TO GAM	MALAKHE TOWNSHIP GENERALLY ALONG T	HE FORWARD ROUTE IN REVERSE.
12.15	KZPRERC274092	25 - 1.4 GAMALAKHE TO PORT SHEPSTONE	
	FORWARD ROUT	TE	
	PROCEED TO D2 ROUTE PROCEE HLANGANANI PF LEFT INTO AND NEXT TO JAI HIN BACK PICK UP A AND ALONG DEP	2125 WHICH BECOMES P482, PROCEED TO ED WITH BUSHYVALE RD, TURN LEFT INTO A RIMARY / MERLEWOOD PRE- PRIMARY, MAR ALONG UMZIMKHULU SUGAR MILL RD (P464 ID AND PORT SHEPSTONE SECONDARY PR IND DROP OFF NEXT TO PORT SHEPSTONE INIS SHEPSTONE ST - PICK UP AND DROP (	NTO AND ALONG RAY NKONYENI RD ( D916 ), AT THE TRAFFIC CIRCLE YIELD LEFT, LAMALIA, TURN LEFT INTO AND ALONG BUSHYVALE RD PICK UP AND DROP OFF EN AND ALONG N2 AND BACK PICK UP AND DROP OFF NEXT TO MERLEWOOD SECONDARY, RBURG SECONDARY, MARBURG PRIMARY, RA ENGAR PRIMARY, JAI HIND PRIMARY TURN 4, TURN RIGHT INTO AND ALONG PELICAN / ALBERSVILLE RD PICK UP AND DROP OFF IOCEED WITH ALBERSVILLE RD, TURN RIGHT INTO AND ALONG MBANGO VALLEY RD AND PRIMARY - TURN RIGHT INTO AND ALONG MEMORIAL / REYNOLDT ST, TURN RIGHT INTO OFF NEXT TO PORT SHEPSTONE JUNIOR / SENIOR PRIMARY, SUID - NATAL HIGH SCHOOL – DCEED INTO PORT SHEPSTONE TAXI RANK.
	RETURN JOURN	EY	
	RETURN TO GAM	MALAKHE TOWNSHIP GENERALLY ALONG T	HE FORWARD ROUTE IN REVERSE.

	<b>A</b> 24	4	- ·
M		transport	GAZETTE
h		Department: Transport	LGKZNG10-2023-JUN
	Statute August	Province of KwaZulu-Natal	REGION: ALL
12.16	KZPRERC274097	74 - 1, 5 GAMALAKHE TO MARGATE / IZOTSHA / IN	UNGU /ST MICHAELS / SHELLY BEACH
	FORWARD ROU	TE	
	NSANGWINI, QIN AT MSIKABA, TU ONTO D21251 / F ALONG R620 / M ALONG P196 PIC SHELLY BEACH INTO AND ALON CHECKERS, MAR TURN RIGHT ON	IABOUT, ESIGEDLENI, KWAXABA, KWAMADLALA RN RIGHT ONTO P55, TURN RIGHT ONTO R620, '482, TURN LEFT ONTO P200 PICK UP AND DROF ARINE DR, OR ALTERNATIVELY FROM LZOTSHA K: UP AND DROP OFF EN ROUTE TURN RIGHT O PICK UP AND DROP OFF OPPOSITE ESKOM, SUF G UPLANDS / ERASMUS RD PICK UP AND DROP GATE PRIVATE HOSPITAL - PROCEED ONTO W.	AND ALONG D916 - PICK UP COMMUTERS AT LNKULU, GUGULETHU, EMQOLOMBENI, USING D916, RETURN AND TURN LEFT INTO AND ALONG L1025 PICK UP COMMUTERS ROCEED TO MARGATE / EXT 3, 7 & 8 OR ALTERNATIVELY FROM D916 PROCEED OFF EN ROUTE TURN RIGHT ONTO R39 / P55 / LZOTSHA RD, TURN RIGHT INTO AND PROCEED WITH P200, TURN RIGHT INTO AND ALONG N2, TURN LEFT INTO AND PROCEED WITH P200, TURN RIGHT INTO AND ALONG N2, TURN LEFT INTO AND PROCEED TONTO R620 – PICK UP AND DROP OFF EN ROUTE PROCEED TO IF BAY, ST MICHAEL'S, LVUNGU, MANABA TURN LEFT ONTO MARINE DR, TURN RIGHT OFF OPPOSITE OLD PRICE AND PRIDE, MARGATE POLICE STATION, PICK NPAY, RITSKI / LAWENSKI DR - TURN LEFT ONTO MOSEVELDT / TEDDER / JELLICOE AVE, TURN LEFT ONTO LOUIS BOTHA AVE, TURN RIGHT ONTO LAWENSKI / WARTSKI DR,
	RETURN JOURN	EY	
	RETURN TO GAN D2125 AND D916		DRWARD ROUTE IN REVERSE USING MAINLY R620, R102, P196, P200 AND P482 /
12.17	KZPRERC274136	66 - 1.1 GAMALAKHE TO PORT SHEPSTONE	
	FORWARD JOUF	RNEY	
	TRAFFIC CIRCLE TURN RIGHT INT L 1025, RETURN UP AND DROP C SKOGHEIM — TL DROP OFF NEXT TURN RIGHT INT WATTLE DR, TUI ALONG DEEP V <sup>A</sup>	E, YIELD LEFT, PROCEED INTO AND ALONG D212 O AND ALONG RAY NKONYENI ROAD, TURN RIG AND TURN LEFT INTO AND ALONG 02125, WHIC IFF NEXT TO IZOTSHA PRIMARY — PROCEED WI IRN LEFT INTO AND ALONG N2 — PICK UP AND TO HLANGANANI PRIMARY — RETURN TO N2 A O AND ALONG PINE ST — PICK UP AND DROP C RN LEFT INTO AND ALONG PALM DR, N2, PROCE LE RD — PICK UP AND DROP OFF EN ROUTE — PROCEE LE RD — PICK UP AND DROP OFF EN ROUTE — PROCEE	NND ALONG RAY NKONYENI ROAD (916 PROCEED WITH RAY NKONYENI ROAD, AT 5 OR ALTERNATIVELY, FROM APPROVED TAXI RANK IN GAMALAKHE TOWNSHIP, HT INTO AND ALONG 11025 — PICK UP AND DROP OFF EN ROUTE — PROCEED WITH 4 BECOMES P482, PROCEED WITH P482, TURN LEFT INTO AND ALONG P200 — PICK 1H P200 — PICK UP AND DROP OFF ALONG P200 EG IZOTSHA, EMNOAMULEZWENI, DROP OFF NEXT TO MERLEWOOD SECONDARY — PROCEED WITH N2 — PICK UP AND ND TURN LEFT INTO AND ALONG PALM DR. TURN LEFT INTO AND ALONG WATTLE DR, F NEXT TO MERLEWOOD PRIMARY AND MERLEWOOD PRE-PRIMARY — RETURN TO ED TO MARBURG — PICK UP AND DROP OFF EN ROUTE — TURN LEFT INTO AND BURG SECONDARY — RETURN AND TURN LEFT INTO AND ALONG N2, P196 (MAIN D WITH P196, TURN LEFT INTO AND ALONG SLIPWAY ST, TURN RIGHT INTO PORT
	RETURN JOURN	EY	
	RD TURN RIGHT OFF NEXT TO HI ALONG PINE ST- ALONG WATTLE ALONG P200, TU LL 025 PICK UP / AND DROP OFF	INTO AND ALONG N2 — PICK UP AND DROP OF ANGANANI PRIMARY — RETURN INTO AND ALO — PICK UP AND DROP OFF NEXT TO MERLEWOO DR, PALM DR, N2, AT MARBURG TURN RIGHT IN IRN RIGHT INTO AND ALONG P482, PROCEED TO ND DROP OFF ALONG 1.41025 — RETURN AND	INTO AND ALONG SLIPWAY ST, TURN RIGHT INTO AND ALONG P196 (MAIN HARDING NEXT TO MERLEWOOD SECONDARY — PROCEED WITH N2 — PICK UP AND DROP NG N2, TURN LEFT INTO AND ALONG PALM DR, WATTLE OR, TURN RIGHT INTO AND D PRIMARY AND MERLEWOOD PRE — PRIMARY, RETURN AND TURN LEFT INTO AND TO AND ALONG P200 — PICK UP AND DROP OFF ALONG P200 — PROCEED WITH D2125 / RAY NKONYENI ROAD, TURN RIGHT INTO AND ALONG LL 025, PROCEED WITH TURN RIGHT INTO AND ALONG D916, TURN LEFT INTO AND ALONG D0 809 — PICK UP AND ALONG D916, TURN RIGHT INTO AND ALONG A2413, A2410, A2409, A2408, A2407
12.18	KZPRERC274136	66/1 - 1.1 GAMALAKHE TO PORT SHEPSTONE	
	ALTERNATE RO	JTE 1	
	CRESTON COLL TURN RIGHT INT RETURN INTO A AND ALONG DEN SHEPSTONE ST LEFT INTO AND	EGE — PICK UP AND DROP OFF ALONG D440 — O AND ALONG RI 02, TURN LEFT INTO AND ALO ND ALONG BAZLEY ST — TURN RIGHT INTO ANE INIS SHEPSTONE ST — PICK UP AND DROP OFF TURN LEFT INTO AND ALONG VOORTREKKER S	S PER 1.1 ABOVE UP TO SKOGHEIM, TURN RIGHT INTO AND ALONG D440 TO TURN LEFT INTO AND ALONG MARINE DR PICK UP AND DROP OFF ALONG R620 — IG BAZLEY ST – PICK UP AND DROP OFF NEXT TO PORT SHEPSTONE HOSPITAL — ALONG CONNOR ST, TURN LEFT INTO AND ALONG REVNOLDT ST, TURN LEFT INTO NEXT TO PORT SHEPSTONE JUNIOR / SENIOR PRIMARY — PROCEED WITH DENNIS T — PICK UP AND DROP NEXT TO SUID — NATAL HIGH SCHOOL —RETURN AND TURN D AND ALONG RYDER ST — PICK UP AND DROP OFF NEXT TO SHOPRITE AND TOTAL
	RETURN JOURN	EY	
		MALAKHE TOWNSHIP GENERALLY ALONG THE F	DRWARD ROUTE IN REVERSE.
12.19		66/2 - 1.1 GAMALAKHE TO PORT SHEPSTONE	
	ALTERNATE RO		
	WHITE CITY — P EN ROUTE — RE HIND AND PORT	ICK UP AND DROP OFF NEXT TO COVENANT CH TURN TO WHITE CITY, CROSS P464 AND JOIN P	IS PER 1.1 ABOVE UP TO MARBURG, PROCEED INTO AND ALONG P464, PROCEED TO URCH — PROCEED INTO AND ALONG STRELITZIARD ST — PICK UP AND DROP OFF ELICAN ST, TURN RIGHT ONTO ALBERSVILLE RD — PICK UP AND DROP OFF NEXT JAI BERSVILLE RD, TURN LEFT INTO AND ALONG MEMORIAL / REYNOLDT ST, TURN I RANK
	OR		
	ALTERNATIVELY	·	
	PICK UP AND DF	ROP OFF EN ROUTE - PROCEED WITH DL 014 A	S PER 1.1 ABOVE UP TO SKOGHEIM, TURN LEFT INTO AND ALONG D247, DL 014 — ID TURN RIGHT INTO AND ALONG N2 — PICK UP AND DROP OFF EN ROUTE — TURN WAY ST, TURN RIGHT INTO PORT SHEPSTONE TAXI RANK.
	RETURN JOURN	EY	
	RETURN TO GAM	MALAKHE TOWNSHIP GENERALLY ALONG THE F	DRWARD ROUTE IN REVERSE.

		<b>transport</b> Department: Transport Province of KwaZulu-Natal	GAZETTE LGKZNG10-2023-JUN REGION: ALL
12.20	KZPRERC27413	66/3 - 1.1 GAMALAKHE TO PORT SHEPSTONE	
	ALTERNATE RO	DUTE 3	
	TURN RIGHT IN TO SOUTH COA LEFT INTO AND TURN LEFT IN NEXT TO RADIO	ED TAXI RANK IN GAMALAKHE TOWNSHIP, FOLLOW ROUTE AS PER 1.1 ABOV TO AND ALONG P55, TURN RIGHT ONTO ROUND – ABOUT, TURN LEFT ONTO SST TOYOTA – RETURN ONTO ROUND – ABOUT, TURN RIGHT INTO AND ALO ALONG R620, TURN LEFT INTO AND ALONG UMDONI ST / HAAKON ST / SAND ITO AND ALONG ENTERPROSE / LALA RD, TURN RIGHT INTO AND ALONG RAI O SUNNY SOUTH, UGU MUNICIPALITY DISASTER MANAGEMENT CENTRE – PR IELL DR, PROCEED INTO AND ALONG DENNIS SHEPSTONE ST, TURN LEFT IN XI RANK	SOUTH COAST TOYOTA — PICK UP AND DROP OFF NEXT ING P55 — PICK UP AND DROP OFF EN ROUTE — TURN DUNE LN AND BACK PICK UP AND DROP OFFEN ROUTE VGE RD, LALA RD, ALESUND RD PICK UP AND DROP OFF OCCEED WITH N2, TURN LEFT INTO AND ALONG QUARRY
	OR		
	ALTERNATIVEL	Y	
	OFF ALONG LL ( N2 — PICK UP A	ED TAXI RANK IN GAMALAKHE FOLLOW ROUTE AS PER 1.1 UP TO D916, TURI 025 — TURN RIGHT INTO AND ALONG P55, PROCEED WITH P55 AND TURN LE NND DROP OFFEN ROUTE — TURN LEFT INTO AND ALONG MAIN HARDING RE IG SLIPWAY ST, TURN RIGHT INTO PORT SHEPSTONE TAXI RANK.	FT INTO AND ALONG P200, TURN RIGHT INTO AND ALONG
	RETURN JOURN	NEY	
	FROM APPROVE	ED TAXI RANK IN PORT SHEPSTONE RETURN TO GAMALAKHE TOWNSHIP GE	NERALLY ALONG THE FORWARD ROUTE IN REVERSE.
12.21	KZPRERC27413	66/4 - 1.1 GAMALAKHE TO PORT SHEPSTONE	
	ALTERNATE RO	DUTE 4	
	INTO AND ALON AND DROP OFF AND ALONG SEZ INTO AND ALON INTO AND ALON AND ALONG MK INTO AND ALON R102, TURN RIG PICK UP AND DF PICK UP AND DF	ED TAXI RANK IN GAMALAKHE, FOLLOW ROUTE AS PER 1.1 ABOVE UP TO IZC IG ROBIN RD / STRELIZIA RD / JACARANDA RD, PROCEED INTO AND ALONG ALONG R620 - TURN LEFT INTO AND ALONG LENA RD / HARRISON DR, TURN AWARD LN 57, KING HARON RD 5, R620, R102 —PICK UP AND DROP OFF NEX IG ABINGDON ST — PICK UP AND DROP OFF NEXT TO SPAR SUPERMARKET IG OLD DURBAN RD OR MGAZI AVENUE, PROCEED TO PARK RD OR TURN LE (HUHLWA RD / MDONI RD, TURN RIGHT INTO AND ALONG RETHMAN DR, R102 IG COMMERCIAL RD, PROCEED AND TURN LEFT INTO AND ALONG R102 — PI SHT INTO AND ALONG AIKEN ST — PICK UP AND DROP OFF ALONG AIKEN ST ROP OFF ALONG P464 — PROCEED WITH P464, TURN LEFT ONTO PELICAN S ROP OFF EN ROUTE TURN LEFT INTO AND ALONG MEMORIAL / REYNOLDT S' ) PORT SHEPSTONE TAXI RANK. NEY	STOTT ST, TURN LEFT INTO AND ALONG R620 — PICK UP LEFT INTO AND ALONG UMDONI RD 7, TURN RIGHT INTO TO PORT SHEPSTONE COUNTRY CLUB — TURN LEFT AND ALONG ABINGDON ST - RETURN AND TURN RIGHT FT INTO AND ALONG MICHWOOD RD, TURN RIGHT INTO : OR FROM RETHMAN DR. PROCEED AND TURN RIGHT CK UP AND DROP OFF ALONG R102 — PROCEED WITH — TURN RIGHT INTO AND ALONG ALBERSVILLE RD —
	FROM PORT SH	IEPSTONE TAXI RANK RETURN TO GAMALAKHE TOWNSHIP GENERALLY ALO	NG THE FORWARD ROUTE IN REVERSE.
12.22	KZPRERC27413	66/5 - 1.1 GAMALAKHE TO PORT SHEPSTONE	
	ALTERNATE RO	DUTE 5	
	PROCEED WITH P196, TURN LEF TURN LEFT INTO ALONG CRESCE	ED TAXI RANK IN GAMALAKHE TOWNSHIP, FOLLOW ROUTE AS PER 1.1 ABOV I P55, TURN LEFT INTO AND ALONG R61, EXIT FREEWAY AT MARBURG, TURN T INTO AND ALONG PROTEA ST. CROSS P464, PROCEED INTO AND ALONG U O AND ALONG OCEAN VIEW TO RA ENGAR PRIMARY — PICK UP AND DROP C ENT ST, CROSS P464, TURN LEFT INTO AND ALONG DEEP VALE RD / ANDREA INT O AND ALONG MEMORIAL ST / REYNOLDT ST / P196 / MANDELA EXTEM	I LEFT INTO AND ALONG N2, TURN LEFT INTO AND ALONG JAIRY ST, TURN RIGHT INTO AND ALONG FRIESLAND DR, DFF EN ROUTE — RETURN AND TURN LEFT INTO AND SON ST — PICK UP AND DROP OFF ALONG ANDREASON
	RETURN JOURN	NEY	
10		MALAKHE TOWNSHIP GENERALLY ALONG THE FORWARD ROUTE IN REVERS	SE.
12.23	KZPRERC27424	93 - 1.4 GAMALAKHE TO MARGATE	
	ALTERNATE RO	DUTE 1	
	FORWARD JOUR	RNEY	
	TURN LEFT INTO KWAMADLALA – INTO AND ALON ALONG R620, TU TO PAVILLION A FROM APPROVE BUCKINGHAM R	ED TAXI RANK IN GAMALAKHE, FOLLOW ROUTE AS PER 1.4 ABOVE UP TO D9 O AND ALONG D916 — PICK UP AND DROP OFF AT GUGULETHU, SANGWENI, – TURN RIGHT INTO AND ALONG A2407, A2408, A2409, A2410 AND A2413, REI IG L1025 — PICK UP AND DROP OFF EN ROUTE PROCEED AND TURN RIGHT IURN LEFT INTO AND ALONG MARINE DR — TURN RIGHT INTO AND ALONG UF NND MARGATE POLICE STATION — TURN LEFT INTO AND ALONG R620, TURN ED TAXI RANK IN GAMALAKHE, FOLLOW ROUTE AS PER 1.4 ABOVE UP TO P5 RD, TURN LEFT INTO AND ALONG MITCHELL (GREY / QUEEN ST, TURN RIGHT T, TURN RIGHT INTO AND ALONG R620 — PICK UP AND DROP OFF ALONG R6	OKHALWENI, ENSANGWINI, EMQOLOMBENI, AND 'URN AND PROCEED INTO AND ALONG D916, TURN LEFT INTO AND ALONG P55, R620 PICK UP AND DROP OFF PLANDS / ERASMUS ST— PICK UP AND DROP OFF NEXT LEFT INTO EMOYENI TAXI RANK OR ALTERNATIVELY 5 (SOUTH COAST MALL), TURN RIGHT INTO AND ALONG INTO AND ALONG BUGLE RD, TURN LEFT INTO AND A
	RETURN JOURN	NEY	
	RETURN TO GAI	MALAKHE GENERALLY ALONG THE FORWARD ROUTE IN REVERSE.	

		<b>transport</b> Department:		GAZETTE
		Transport		REGION: ALL
	SUIL SUIL	Province of KwaZulu-Natal		REGION. ALL
12.24	KZPRERC27424	93/2 - 1.4 GAMALAKHE TO MARGATE		
	ALTERNATE RC	UTE 3		
	FORWARD JOU	RNEY		
	LEFT INTO AND PICK UP AND DI AND ALONG BO LEFT INTO AND SEASLOPE, MAI AND ALONG HA ALONG STEYNS RIGHT INTO AND ALON TURN LEFT INTI 29, RIDGE RD 9,	ED TAXI RANK IN GAMALAKHE, FOLLOW ROUTE . ALONG WINGATE AVE, TURN RIGHT INTO AND A ROP OFF BN ROUTE — TURN LEFT INTO AND ALI NZAIER ST 20, TURN RIGHT INTO AND ALONG FF ALONG LOUIS BOTHA 8 TO LEONARD RD 53, TUI RGATE SPORT'S SCHOOL — TURN LEFT INTO AN RCOURT ST, TURN LEFT INTO AND ALONG KRUC S RD, PROCEED TO MOURANTE RD, TURN RIGHT D ALONG WARTSKI / LAWENSKI DR 63, TURN RIG IG TURNBULL RD — PICK UP AND DROP OFF EN AND ALONG MARINE DR OR ALTERNATIVELY T 1, TURN LEFT INTO AND ALONG CHURCHILL RD 2 AND DROP OFF NEXT TO PICK N PAY — TURN I	LONG ALEXANDER AVE, TURN RIGHT IN DNG PETER RD, TURN RIGHT INTO AND EDERICK RD 79, 49, 26, TURN LEFT INT RN LEFT INTO AND ALONG SHEPSTONE JALONG LAWENSKI DR, TURN RIGHT IN SER RD, TURN LEFT INTO AND ALONG B INTO AND ALONG HARCOURT ST, TURN HT INTO AND ALONG WINDSOR AVE 1 ROUTE — CROSS R620 AND JOIN NATIG URN LEFT INTO AND ALONG HOMESTA GO, TURN LEFT INTO AND ALONG HOMESTA	ITO AND ALONG JELLICOE / TEDDER AVE — ALONG CHRISTOPHER RD, TURN RIGHT INTO O AND ALONG VAN RIEBEECK ST 51, 94, TURN AVE — PICK UP AND DROP OFF NEXT TO ITO AND ALONG O'RELLY RD, TURN LEFT INTO ROWN'S RD, AND BACK TURN RIGHT INTO AND N RIGHT INTO AND ALONG O'REILLY RD, TURN 'O ELGIN PL. CARILSE CRESC, TURN RIGHT DNAL RD 197, 185 TO MARINE DR 197, 160, A RD, TURN LEFT INTO AND ALONG ASTOR LN
	RETURN ROUTE	Ξ		
		MALAKHE GENERALLY ALONG THE FORWARD R	OUTE IN REVERSE.	
12.25	KZPRERC27424	93/3 - 1.4 GAMALAKHE TO MARGATE		
	ALTERNATE RO	PUTE 4		
	FORWARD JOU	RNEY		
	INTO AND ALON PROCEED WITH LOCK, TURN LE ONTO QUARRY R620 — PICK UI UPLANDS / ERA	ED TAXI RANK IN GAMALAKHE, FOLLOW ROUTE. IG P520, TURN RIGHT INTO AND ALONG D337, PF I MZOBE RD, TURN LEFT INTO AND ALONG D337 FT ONTO LINKS RD / TEDDER AVE, PROCEED AN RD — PICK UP AND DROP OFF AT EXTENSION 8 • AND DROP OFF ALONG R620 - TURN LEFT INTO SMUS RD — PICK UP AND DROP OFF NEXT TO P ROP OFF NEXT TO PICK N PAY — TURN LEFT INT	IOCEED TO MZOBE RD — PICK UP AND / P520, TURN RIGHT INTO AND ALONG F D TURN LEFT ONTO ALEXANDER AVE, - RETURN AND TURN LEFT INTO AND. AND ALONG MARINE DR- PICK UP A VILLION AND MARGATE POLICE STATI	DROP OFF EN ROUTE — RETURN AND 2200, TURN LEFT INTO AND ALONG BOBBY FURN RIGHT ONTO WINGATE AVE, TURN LEFT ALONG SEASLOPE RD, TURN RIGHT ONTO D DROP OFF EN ROUTE — TURN RIGHT ONTO
	RETURN JOURN	IEY		
	RETURN TO EX	T 3 & 7, KWANOSITHA AND GAMALAKHE GENERA	LLY ALONG THE FORWARD ROUTE IN F	REVERSE.
12.26	KZPRERC27424	93/4 - 1.4 GAMALAKHE TO MARGATE		
	ALTERNATE RC	UTE 5		
	FORWARD JOU	RNEY		
	LUSTRE PLATIN PIONEER RD, TU CRANE RD, TUF SETTLERS RD, TO CHIDDINGS	KHE TAXI RANK, FOLLOW ROUTE AS PER 1.4 UP IG, EZINSIMBINI, AND CHRISTIAN COLLEGE TUR URN LEFT INTO AND ALONG JULIA RD, TURN RIG IN LEFT INTO AND ALONG CAPTAIN DAVIES RD, RETURN TO CAPTAIN DAVIES RD, TURN RIGHT II TONE RD, RETURN TO PIONEER RD, TURN LEFT D ALONG P200, TURN LEFT INTO AND ALONG R6	I LEFT INTO AND ALONG PIONEER RD / HT INTO AND ALONG CHARLES ADAMS FURN RIGHT INTO AND ALONG HALSTEI ITO AND ALONG JOHN CAVE RD — PICI NTO AND ALONG P35 - PICK UP AND DF	TOMLEY RD / KEMBLE RD, PROCEED TO RD, TURN LEFT INTO AND ALONG JOHN RD RD, TURN LEFT INTO AND ALONG V P AND DROP OFF EN ROUTE — PROCEED ROP OFF EN ROUTE- PROCEED AND TURN
	RETURN JOURN	IEY		
		MALAKHE GENERALLY ALONG THE FORWARD R	OUTE IN REVERSE.	
12.27	KZPRERC27425	91 - 1.2 GAMALAKHE TO PORT SHEPSTONE		
	FORWARD JOU	RNEY		
	ROUTE PROCEL AND ALONG QU AND DROP OFF FREEWAY AT M TURN RIGHT IN ALONG WINGAT AND DROP OFF MIDDLE SCHOC WARTSKI DR — OFF NEXT TO N ROUTE — TURN OFF NEXT TO S — PROCEED W AND DROP OFF	ED TAXI RANK IN GAMALAKHE, TURN RIGHT INT( ED TO MZOBE RD, TURN LEFT INTO AND ALONG ARRY RD (EXTENSION 8) — PICK UP AND DROP EN ROUTE — RETURN AND PROCEED WITH QU ARBURG, TURN LEFT INTO AND ALONG N2, P196 TO PORT SHEPSTONE TAXI RANK OR ALTERNAT TE AVENUE, TURN LEFT INTO AND ALONG ALEXA EN ROUTE — TURN LEFT INTO AND ALONG ROUTE INTO AND LONG LEXA INGATE POLICE STATION AND PAVILLION — TUF INGGATE POLICE STATION AND PAVILLION — TUF I RIGHT INTO AND ALONG R620 — PICK UP AND OUTH COAST TOYOTA — RETURN AND TURN RI INTP S5, TURN LEFT INTO AND ALONG R620 — PI NEXT TO PICK N PAY — TURN LEFT INTO AND A RITIN'S, TURN LEFT INTO AND ALONG R620 — PI	D337, P520, P200, TURN RIGHT INTO AN OFF EN ROUTE — RETURN AND TURN ARRY RD, TURN LEFT INTO AND ALONG MICK UP AND DROP OFF ALONG P10 VIELY FOLLOW ROUTE AS PER 1.2 ABO NDER AVENUE, TURN RIGHT INTO AND NSEVELDT ST / CHRISTOPHER ST / LION AVENUE, TURN RIGHT INTO AND ALON ARGATE HOSPITAL, CHECKERS — PRO NN LEFT INTO AND ALONG VELANDS RE DROP OFF ALONG R620 — TURN LEFT II 3HT INTO AND ALONG P55 — PICK UP A CK UP AND DROP OFF ALONG R620 — T CONG AIKEN ST — PICK UP AND DROP	D ALONG WINGATE AVENUE, TURN LEFT INTO LEFT INTO AND ALONG QUARRY RD — PICK UP SEASLOPE RD / WINGATE AVENUE / R61, EXIT 16 — TURN LEFT INTO AND ALONG SLIPWAY ST, VE UP TO QUARRY RD, TURN RIGHT INTO AND ALONG JELLICOE / TEDDER AVENUE PICK UP EL ST — PICK UP AND DROP OFF NEXT TO G WARTSKI / LAWENSKI DR, PROCEED WITH CEED TO ERASMUS ST — PICK UP AND DROP ), MARINE DR — PICK UP AND DROP PICK UP AND ALONG P55 — PICK UP AND DROP NTO AND ALONG P55 — PICK UP AND DROP NTO AND ALONG P55 — PICK UP AND DROP IND DROP OFF NEXT TO SOUTH COAST MALL TURN RIGHT INTO AND ALONG R102 — PICK UP DFF NEXT TO P.S. POST OFFICE, TOTAL

		transport		GAZETTE
275		Department:		
		Transport		LGKZNG10-2023-JUN
	SULLE SULLE	Province of KwaZulu-Natal		REGION: ALL
12.28	KZPRERC274268	89 - 1.2 PORT SHEPSTONE TO GAMALAKHE		
	RETURN JOURN	EY		
	SHELLY BEACH, SLIPWAY ST, TU PICK UP AND DF RIGHT INTO AND UP AND DROP C — TURN LEFT IN POLICE STATIOI ALONG TEDDER LEFT INTO AND OR ALTERNATIV EXT 7, TURN RIC	ST MICHAEL'S, UVONGO, MANABA, MARGA RN LEFT INTO AND ALONG RELSON MANDE 80P OFF ALONG R102 —TURN LEFT INTO AI ) ALONG P55 — PICK UP AND DROP OFF NE 9FF NEXT TO SOUTH COAST MALL — TURN ITO AND ALONG MARINE DR, TURN RIGHT II N, PAVILLION — PROCEED TO WARTSKI / LA / JELLICOE AVENUE, TURN LEFT INTO AND ALONG QUARRY RD PICK UP AND DROP OF FLY FROM P/SHEPSTONE T/RANK TURN RIG BHT ONTO SEASLOPES / QUARRY RD, PICK PROCEED INTO AND ALONG P200, TURN K	TE, MARGATE EXT 3, 7 & 8 KWANOSITHA AN ELA DR, TURN RIGHT INTO AND ALONG AIKE ID ALONG RE20, PROCEED WITH RE20 — PII XT TO SOUTH COAST TOYOTA — RETURN A RIGHT INTO AND ALONG R620, PROCEED W VTO AND ALONG UPLANDS RD / ERASMUS 3 WENSKI DR, TURN LEFT INTO AND ALONG F ALONG ALEXANDER AVENUE, TURN RIGHT F NEXT TO EXTENSION 8 RETURN AND TUR	INTO AND ALONG WINGATE AVENUE, TURN N RIGHT INTO AND ALONG WINGATE AVENUE DNTO N2, TURN RIGHT ONTO R61, EXIT R61 AT IHT ONTO WINGATE RD, RETURN TO PORT
12.29	KZPRERC27427	38 - 1.3 GAMALAKHE TO PORT SHEPSTONE		
	FORWARD JOUR	RNEY		
	PROCEED TO D: AVENUE / QUAR JOIN R61, EXIT F TURN LEFT IN GAMALAKHE, FC ALONG ALEXAN AVENUETURN / WARTSKI DR DROP OFF NEXT SHOPRITE, PRIC DR TURN RIG TRADE DEPOT. ALONG P55, TUF RETURN AND TI RETURN AND TI RETURN AND TI NTO AND ALON BAZLEY ST DENNIS SHEPST WITH RYDER ST	2125 WHICH BECOMES P482, PROCEED TO RY RD — PICK UP AND DROP OFF AT EXTEL PREEWAY AT MARBURG, TURN LEFT INTO A TO AND ALONG SLIPWAY RD TURN RIGHT I JULOW ROUTE AS PER 1.3 ABOVE UP TO Q DER AVENUE, TURN RIGHT INTO AND ALON RIGHT INTO AND ALONG LINKS RD, TURN PICK UP AND DROP OFF AT SEASLOPE / M. T TO MARGATE POLICE STATION / PAVILION ZE AND PRIDE — TURN LEFT INTO AND ALON HT INTO AND ALONG R620, PROCEED WITH BIRD PARK, UVONGO, ST MICHAEL - ON — S RN LEFT ONTO ROUND ABOUT, TURN RI PS5, TURN LEFT INTO AND ALONG R620 G BAZLEY ST — PICK UP AND DROP OFF ME CK UP AND DROP OFF ALONG BAZLEY ST - TONE ST. TURN LEFT INTO AND ALONG RYD INTO PORT SHEPSTONE TAXI RANK.	ND ALONG N2, TURN RIGHT INTO AND ALON NTO PORT SHEPSTONE TAXI RANK OR ALTE JARRY RD, TURN RIGHT INTO AND ALONG W G JELLICOE / TEDDER AVENUE — PICK UP / LEFT INTO AND ALONG BOBBY LOCK, LOUIS ARGATE HOSPITAL / CHECKERS — PROCEE — TURN LEFT INTO AND ALONG UPLANDS NG MARINE DR, PROCEED WITH MARINE DR R620 PICK UP AND DROP OFF ALONG R620 SEA, ABRIE SPIES, ESKOM, SHELLY BEACH, O SOUTH COAST TOYOTA — PICK UP AND GHT INTO AND ALONG P55 — PICK UP AND CHU PAND DROP OFF ALONG R620 — TUI XXT TO PORT SHEPSTONE HOSPITAL — REI MARINE AND ALONG FOS — TURK AND ALONG SHELLY BEACH	00, TURN LEFT INTO AND ALONG WINGATE IND ALONG WINGATE AVENUE / SEASLOPE RD, VG P196 — PICK UP AND DROP OFF EN ROUTE ERNATIVELY FROM APPROVED TAXI RANK IN VINGATE AVENUE, TURN RIGHT INTO LAWENSKI D DROP OFF ALONG JELLICOE / TEDDER S BOTHA AVENUE, TURN RIGHT INTO LAWENSKI D INTO AND ALONG ERASMUS RD PICK UP AND RD — PICK UP AND DROP OFF ALONG MARINE IE CROSSROADS, SPAR SUPERMARKET, PROCEED WITH R620, TURN LEFT INTO AND DROP OFF NEXT TO SOUTH COAST TWOTA — DROP OFF NEXT TO SOUTH COAST MALL — RN RIGHT INTO AND ALONG R102, TURN LEFT IURN AND TURN LEFT INTO AND ALONG IC ARTHUR ST, TURN RIGHT INTO AND ALONG
12.30	KZPRERC274278	37 - 1.3 PORT SHEPSTONE TO GAMALAKHE		
	RETURN JOURN	EY		
	MICHAEL'S — OU THE FORWARD INTO AND ALON UP AND ADOROP C OFF ALONG R62 TOYOTA — RETI AND ALONG R62 OFF EN ROUTE STATION, PROC INTO AND ALON AVENUE, TURN QUARRY RD, TU RIGHT INTO AND	N SEA, UVONGO, MANABA, MARGATE, EXTE ROUTE IN REVERSE, OR ALTERNATIVELY T G DENNIS SHEPSTONE ST, TURN LEFT INTO FF EN ROUTE TURN RIGHT INTO AND ALON 0. — TURN RIGHT INTO AND ALONG P55. — T URN AND TURN RIGHT ONTO P55. — PICK U 10, PROCEED WITH R620. — PICK UP AND DF — TURN RIGHT INTO AND ALONG UPLANDS EED TO WARTSKI / LAWENSKI DR. — PICK UG TEDDER / JELLICOE AVENUE, TURN LEFT LEFT INTO AND ALONG QUARRY RD. — PICK RN RIGHT INTO AND ALONG WINGATE AVE 0 ALONG P200, TURN LEFT INTO AND ALONG	URN LEFT INTO AND ALONG P196, TURN RIC 0 AND ALONG MC ARTHUR / CONNOR ST, TL 10 R102, TURN LEFT INTO AND ALONG R620 "URN LEFT ONTO ROUND — ABOUT -PICK U 2 AND DROP OFF NEXT TO SOUTH COAST M 100 OFF ALONG R620 — TURN LEFT INTO AND 0 POFF ALONG R620 — TURN LEFT INTO 1 ERASMUS RD — PICK UP AND DROP OFF P AND DROP OFF EN ROUTE TURN LEFT INT INTO AND ALONG ALEXANDER AVENUE, TU UP AND DROP OFF NEXT TO EXTENSION 8	NTO SLIPWAY ST, RETURN GENERALLY ALONG GHT INTO AND ALONG RYDER ST, TURN RIGHT INR RIGHT INTO AND ALONG BAZIEY ST — PICK , PROCEED WITH R620 — PICK UP AND DROP P AND DROP OFF NEXT TO SOUTH COAST IALL — PROCEED WITH P55, TURN RIGHT INTO ND ALONG MARINE DR - PICK UP AND DROP NEXT TO PAVILLION / MARGATE POLICE TO AND ALONG SHEPSTONE AVE, TURN RIGHT INR RIGHT INTO AND ALONG WINGATE — RETURN AND TURN RIGHT INTO AND ALONG OCCEED TO GAMALAKHE TOWNSHIP - TURN
12.31	KZPRERC27428	36 - 1.4 GAMALAKHE TO MARGATE		
	FORWARD JOUR	RNEY		
	UP AND DROP C INTO AND ALON ALONG MARINE	OFF EN ROUTE — RETURN AND LEFT INTO A G D202, TURN RIGHT INTO AND ALONG R62 DR— PICK UP AND DROP OFF EN ROUTE —		ONG D2125, PROCEED TO P482, PROCEED OP OFF ALONG R620 —TURN LEFT INTO AND ERASMUS ST PICK UP AND DROP OFF NEXT
	RETURN JOURN	EY		
	RETURN TO GAI	MALAKHE TOWNSHIP GENERALLY ALONG T	HE FORWARD ROUTE IN REVERSE.	

## CONTINUES ON PAGE 514 OF BOOK 5

Printed by and obtainable from the Government Printer, Bosman Street, Private Bag X85, Pretoria, 0001. Contact Centre Tel: 012-748 6200. eMail: info.egazette@gpw.gov.za Publications: Tel: (012) 748 6053, 748 6061, 748 6065

This gazette is also available free online at www.gpwonline.co.za



KwaZulu-Natal Province KwaZulu-Natal Provinsie

ISIFUNDAZWE SAKWAZULU-NATALI

## Provincial Gazette • Provinsiale Koerant • Igazethi Yesifundazwe

(Registered at the post office as a newspaper) • (As 'n nuusblad by die poskantoor geregistreer) (Irejistiwee njengephephandaba eposihhovisi)

Vol: 17

PIETERMARITZBURG 6 JULY 2023 6 JULIE 2023

No: 2569

We all have the power to prevent AIDS AIDS officients us call recursion of the cure Prevention is the cure

N.B. The Government Printing Works will not be held responsible for the quality of "Hard Copies" or "Electronic Files" submitted for publication purposes



		transport		GAZETTE
		Department:		LGKZNG10-2023-JUN
		Transport		
	ANNE ANNE	Province of KwaZulu-Natal		REGION: ALL
12.32	KZPRERC27429	34 - 1.8 GAMALAKHE TO MARGATE BY WA	OF PORT SHEPSTONE	
	FORWARD JOUR	RNEY		
	P200 — PICK UP ONTO MARINE ID P196/ MAIN HAR ONTO RYDER S BAZLEY ST - PIC PICK UP & DROU OPPOSITE ZEBF RIGHT ONTO P5 MOTORS ETC - 1 SOUTH COAST I & DROP OFF AT ENKONGWENI, RD, PROCEED C TO ALEX&ER RI COMMUTERS A' AVE 10 — PICK FLAMBOYANT A TURN RIGHT ON	28 DROP OFF AT LZOTSHA, EMNQAMULEZ DR TO PORT SHEPSTONE) SKOGHEIM - TU JING RD/ NELSON M&ELA DR - PICK UP & TREET, TURN RIGHT ONTO DENNIS SHEPS X UP & DROP OFF OPPOSITE OGWINI WA P OFF OPPOSITE BATTERY CENTRE - RETI SA, UGU REGIONAL OFFICE, NASH SERVIC 5, TURN LEFT ONTO ROUND - ABOUT, PRC PICK UP & DROP OFF OPPOSITE SOUTH C WALL PICK UP & DROP OFF ZONE - PICK U SHELLY BEACH, OPPOSITE SOUTH C VARL EFT ONTO MARINE DR PICK UP & NTOR WARTSKI/ LAWENSKI DR, TURN LEFT TURN LEFT ONTO MARINE DR PICK UP & NTURN LEFT ONTO MARINE DR PICK UP & NTURN LEFT ONTO MARINE DR PICK UP & SNTO WARTSKI/ LAWENSKI DR, TURN LEFT TURN LEFT ONTO MARINE DR PICK UP & SNTO WARTSKI/ LAWENSKI DR, TURN LEFT VWAMASINENGE SETTLEMENT - RETURI UP & DROP OFF COMMUTERS EN ROUTE - VE 3, WATTLE RD, FIR AVE, TURN RIGHT C	WENI (OR ALTERNATIVELY TURN RIGHT ONT RN RIGHT ONTO N2 AT MARBURG - PICK UP DROP OFF OPPOSITE BATES, MARBURG CLI STONE/ MITCHELL DR, TURN LEFT ONTO ARI TER SUPPLY, HIBISCUS & PORT SHEPSTONE JRN TO BAZLEY ST, TURN RIGHT ONTO RI02 E STATION, MAC DONALD FARM, DAWN VIEW JCEED TO SOUTH COAST TOYOTA, BMW, HI OAST TOYOTA - RETURN TO ROUND - ABOU' P & DROP OFF - RETURN & TURN LEFT ONTO BAY, ST MICHAEL'S ON SEA, SPAR SUPER DROP OFF IN MARGATE TOWN TURN RIGHT T ONTO ROSEVELDT ST, TURN RIGHT ONTO BX LOPE RD, TURN LEFT ONTO LOPE RD, TURN LEFT ONTO EXTENSION &/ C 4 TO WINGATE AVE, COSS WINGATE AVE C – TURN LEFT ONTO BAUHANIA AVE 15, TURN INTO BAUHANIA AVE, TURN LEFT ONTO VIO PETER ST/ CHRISTOPHER ST/ PAUL RD/	THUR ST/ CONNOR ST, TURN RIGHT ONTO HOSPITAL, TURN LEFT ONTO COOLEY ST - 2, TURN LEFT ONTO R620 - PICK UP & DROP OFF W, BEACH TERMINUS, MYOLA, DR INN - TURN NO, PG GLASS, SIGNL&, MIDAS, GENERAL T, TURN RIGHT ONTO P55 - TURN LEFT ONTO D 955, TURN RIGHT ONTO MARINE DR - PICK UP MARKET, UYONGO BIRD PARK, MANABA, ONTO UPL&S RD, TURN RIGHT ONTO ERASMUS D JELICOE/ TEDDER ST, PROCEED STRAIGHT JUARRY RD - PICK UP & DROP OFF NTO BAUHANIA AVE 45, TURN LEFT ONTO FIR
12.33	KZPRERC27429	83 - 1.8 MARGATE BY WAY OF PORT SHEP	STONE TO GAMALAKHE	
	RETURN JOURN	IEY		
	FROM MARGAT	E TAXI RANK RETURN TO PORT SHEPSTO	NE / GAMALAKHE GENERALLY ALONG THE F	ORWARD ROUTE IN REVERSE.
12.34	KZPRERC2743032 - 1.6 GAMALAKHE TO PORT SHEPSTONE			
	FORWARD JOUR	RNEY		
12.35	FROM MARGATI RIGHT ONTO UF WARTSKI DRIVE AVE, TURN LEFT LEFT INTO & AL QUARRY RD, TL AVE TURN RIGH DRO PUEXT TO CONNOR ST, TL SHEPSTONE JU TURN LEFT INTO	E, MARGATE - GAMALAKHE TÁXI ASSOCIA PL&S / ERASMUS RD - PICK UP COMMUTEF - PICK UP & DROP OFF NEXT TO PICK N F I INTO & ALONG ALEX&ER AVE - PICK UP & ONG QUARRY RD, PROCEED TO EXT & PIC IRN RIGHT INTO & ALONG WINGATE AVE, IT INTO & ALONG LOUIS BOTHA AVE, TUR AVE, TURN RIGHT INTO & ALONG ROOSE ARGATE HOSPITAL, SHOPRITE, PROCEED INTO & ALONG R620 - PICK UP & DROP O PORT SHEPSTONE HIGH SCHOOL, PORT IRN LEFT INTO & ALONG REYNOLDT ST, TI INGY / SENOR PRIMARY / SUID NATAL HIC D & ALONG ESCOMBE ST / NELSON M&ELA	TION'S TAXIS, PICK UP PASSENGERS FROM IS OPPOSITE PRICE & PRIDE, SHOPRITE, MA AY, - TURN LEFT ONTO ROOSEVELDT ST, TL & DROP OFF EN ROUTE - TURN RIGHT INTO & KUP & DROP OFF BEYOND / AT OR NEAR TH TURN LEFT INTO & ALONG ALEX&ER AVE, TU I RIGHT INTO & ALONG BOBBY LOCK, TURN I VELDT ST, PROCEED INTO & ALONG WARTS TO ERASMUS ST, TURN LEFT INTO & ALONG FF ALONG R620 TURN RIGHT ONTO R102, TU SHEPSTONE / HIBISCUS HOSPITAL, UGU WAT IRN LEFT INTO & ALONG DENNIS SHEPSTON IN SCHOOL RETURN TO DENNIS SHEPSTON IN SCHOOL RETURN TO DENNIS SHEPSTON IN CHANG RIGHT INTO PORT SHEPSTONE T	RGATE POLICE STATION, PROCEED TO JRN RIGHT INTO & ALONG TEDDER/ JELLICOE & ALONG SEASLOPES / WINGATE AVE, TURN E TESTING GROUND, RETURN STILL USING RN RIGHT INTO & ALONG JELLICOE / TEDDER RIGHT ONTO LINKS RD, TURN LEFT INTO & KI DR PICK UP & DROP OFF NEXT TO UPL&S RD TURN LEFT INTO & ALONG MARINE IRN LEFT INTO & ALONG BAZLEY ST PICK UP & TER SUPPLY - TURN RIGHT INTO & ALONG IE ST, - PICK UP & DROP OFF OPPOSITE PORT E ST, TURN LEFT INTO & ALONG RYDER ST,
12.35		81 - 1.6 PORT SHEPSTONE TO GAMALAKH	=	
	RETURN JOURN			
	EXTENSION 3 & ST. TURN LEFT LEFT INTO & AL RIGHT INTO & A RIGHT INTO & A ROBOT PROCES UPL&S RD PICK UP & DROP OFF AVE / SEASLOPP REVERSE OR PI	7 & / OR GAMALAKHE TOWNSHIP, TURN L INTO & ALONG DENNIS SHEPSTONE ST, TI ONG BAZLEY ST PICK UP & DROP OFF OPI LONG R102, TURN LEFT INTO & ALONG R6 LONG SEASLOPES RD, TURN RIGHT INTO ED WITH R620 TO MARGATE TOWN / MARG UP & DROP OFF NEXT TO MARGATE POLL : EN ROUTE TURN RIGHT INTO & ALONG TI SE RD TURN LEFT INTO & ALONG GUARY F	EFT INTO & ALONG ESCOMBE ST/ NELSON M JRN RIGHT INTO & ALONG REYNOLDT ST, TL "OSITE HIBISCUS / PORT SHEPSTONE HOSP 20 / MARINE DR PICK UP & DROP OFF EN - R & ALONG QUARY RD TO EXTENSION 8 LOCA ATE EXT 3, 7 & 8 - TURN LEFT INTO & ALONG CE STATION - PROCEED TO WARTSKI DR, TL EDDER AVE, TURN LEFT INTO & ALONG ALE> XD PICK UP & DROP OFF AT EXTENSION 8 LC	TION OR ALTERNATIVELY FROM 1ST MANABA

		transport		GAZETTE
238		Department:		-
1		Transport		LGKZNG10-2023-JUN
~	Statement State	Province of KwaZulu-Natal		REGION: ALL
1)	Application Nun	nber: APP0157274	2)	Gazette Number: LGKZNG10-2023-JUN
3)	Applicant: GZ N ID NO. 63072008 Association: KC		4)	Applicant Address: PO BOX1315 KOKSTAD 4700
5)	Existing Licence ID NO. NOT APP	e <b>Holder:</b> NOT APPLICABLE PLICABLE	6)	Existing Licence Holder Address: NOT APPLICABLE
7)	Type of applicat	ion: NEW OPERATING LICENCE	8)	Operating Licence Number: NOTAVAILABLE
9)	Vehicle Type: M	INIBUS	10)	1 X 15 (SEATED) + 0 (STANDING)
11)	Region: HARRY	GWALA		
12.1	FROM DOWER S UMZIMKULU, IXO STREET INTO BI INTO N3 AND US	DPO, RICHMOND AND THORNVILLE JOIN UMLAAS R EREA TAXI RANK IN DURBAN. ON RETURN FROM BE SE THE FORWARD ROUTE TO KOKSTAD IN REVERSI	OAD TO N3 TO G EREA TAXI RANK	STREET, AND JOIN HOPE STREET, JOIN R56 DROP AND PASS REY/ BROAD STREET TO SMITH STREET TO M4 TO BROOK TO THEATRE LANE, JOIN WEST STREET INTO RUSSEL STREET
12.2	FROM DOWER S R56 TO UMZIMK HOWICK, MOOI BREE STREET T	RIVER, HARRISMITH, WARDEN, VILLERS, HIELDELBI	RA ROAD TO COM ERG, BOKSBURG	, HOPE STREET, IMERCIAL ROAD IN PIETERMARITZBURG, JOIN N3 DROP AND PASS 3, SPRUIT AND ALBERTON STREET JOIN M2 TO RISSIK STREET TO 1 JOIN WOLMARANS STREET TO M2 HIGHWAY AND JOIN N3 AND
12.3	FROM DOWER S BULWER, BOST STREET REJOIN R546/R547/R50 GERMISTON TO	ON, MPOPHOMENI, JOIN N3 AT HOWICK THEN DROF I THE N11 THEN DROP AND PASS LADYSMITH, DANI AND ALONG R546 DROP AND PASS EMBALENHLE SE	P AND PASS MOO HAUSER, NEWCA ECUNDA TO LEA DERERS STREET	VANKLIN, TO SWARTBERG, DROP AND PASS UNDERBURG, DIRIVER, ESTCOURT, JOIN N11 TO LADYSMITH THROUGH MAIN ASTLE, VOLKRUST, JOIN R23 TO STANDERTON ALONG R23/ NDRA,JOIN N17 DROP AND PASS DEVON, SPRINGS, BRAKPAN, TO PARK STATION TAXI RANK IN JOHANNESBURG AND ON DUTE TO KOKSTAD IN REVERSE.
12.4	FROM DOWER S BOSTON, MPOP ALBERTON, JOI	HOMENI, JOIN N3 AT HOWICK DROP AND PASS MOD	OI RIVER, HARRI TO JOHANNESB	RANKLIN, SWARTBERG AND JOIN R617 TO UNDERBERG, BULWER, SMITH, WARDEN, VILLERS, HEILDBERG, BOKSBURG, SPRUIT, URG TAXI RANK AT PARK STATION IN GAUTENG, AND ON RETURN STAD IN REVERSE.
12.5	FROM DOWER S BULWER,BOSTO DEVON,SPRING JOHANNESBURG		PASSENGERS AI TO BREE STREE DALE TO CARLTO	ND PASS MOOI RIVER.ESTCOURT.PASS ET TO WANDERERS STREET TO PARK STATION TAXI RANK IN NVILLE TAXI RANK AND BACK THE SAME ROUTE TO
12.6	FROM KOKSTAD			REET REJOIN R56 TO N2 DROP AND PASS PAKADE R61 TO O PORT ST JOHNS AND ON RETURN SAME ROUTE TO KOKSTAD IN
12.7	22024E2100H310	0052944 - KOKSTAD TO PIETERMARITZBURG.		
	STREET REJOIN ALEXANDRA ST	STREET (KOKSTAD TAXI RANK) JOIN MAIN STREET, R56 DROP AND PASS UMZIMKULU, IXOPO, RICHMO REET / ROAD TO FRENCH ROAD TO EDENDALE RO/ ETERMARITZBURG AND ON RETURN SAME ROUTE	OND, THORNVILL AD/R103/M70 TO	E, JOIN STATION ROAD
12.8	22024E2100H310	0052945 - KOKSTAD TO PIETERMARITZBURG.		
	AND PASS UNDE JOIN M70/ EDEN	STREET (KOKSTAD TAXI RANK) ALONG MAIN STREE ERBERG R617 BULWER AND BOSTON IDALE ROAD TO STATION ROAD TO TAXI RANK IN PI ROUTE TO KOKSTAD		DP AND PASS R617 FRANKLIN TO SWARTBERG JOIN R617 DROP RG AND ON
12.9	FROM DOWER S	STATION N2 TURN OFF TO NTSIZWE ROAD IN MOUN	IT AYLIFF TAXI R	M STREET JOIN HOPE STREET, REJOIN R56 TO N2 DROP AND ANK, JOIN R56 TO MOUNT FRERE TAXI RANK AT MAIN ROAD, N2 TO TO MAIN RANK IN UMTATA AND RETURN ALONG THE SAME ROUTE
12.10	FROM DOWER S	6 TO MAIN STREET TAXI RANK IN MATATIELE AND C		IREET, JOIN HOPE STREET TURN TO R56 DROP AND PASS NG THE SAME ROUTE TO KOKSTAD IN REVERSE.
12.11	FROM KOKSTAD	062943 - KOKSTAD TO TABANKULU D TAXI RANK DOWER STREET JOIN MAIN STREET, T STATION TURN OFF TO NTSIZWA STREET DROP AT N SAME ROUTE TO KOKSTAD IN REVERSE.	URN TO GROOM TAXI RANK JOIN	STREET JOIN HOPE STREET R56 REJOIN R56 TO N2 DROP AND R56 TURN OFF PUTHI TO TABANKULU TAXI RANK AT MAIN STREET
12.12	22024E22024E00	0052947 - 9.KOKSTAD TO MOUNT AYLIFF		
10.12	PASSENGERS),	PASS PAKADE STATION INTO NTSIZWA ROAD, INTO	D MOUNT AYLIFF	STREET, AND JOIN HOPE STREET, JOIN R56, INTO N2 (DROP OF TAXI RANK AND RETURN SAME ROUTE TO KOKSTAD.
12.13		0052949 - 11.FROM KOKSTAD TO OTHER PROVINCE		
	RICHMOND, THO WARDEN TO R1	DRNVILLE JOIN ALEXANDRA ROAD TO COMMERCIAL	L ROAD IN PIETE HROUGH R50/R5	TREET, REJOIN R56 TO UMZIMKULU DROP AND PASS IXOPO, RMARITZBURG, JOIN N3 DROP AND PASS HOWICK, HARRISMITH, 446/R547/R25 AND ALONG R547 TO EMBALENHLE TAXI RANK IN

and the second s		<b>transport</b> Department: Transport	GAZETTE LGKZNG10-2023-JUN
~		Province of KwaZulu-Natal	REGION: ALL
2.14	FROM DOWER S		AE ROAD, INTO STEMERE STREET, INTO MATHE STREET, INTO MASINYANE ITO NKOYNA ROAD, INTO GCADINJA ROAD AND RETURN.
2.15	FROM (KOKSTA RETURN ALONG		HOPE STREET, JOIN R56 TO PAKADE STATION, JOIN R61 TO FORT DONALD AND XI RANK DOWER STREET, JOIN MAIN STREET, JOIN R394 TO FRANKLIN R617
2.16	22024E22024E0	0052957 - KOKSTAD TO GOGELA D TAXI RANK DOWER STREET JOIN MAIN STREET JOIN	I R56 PASS THE MAXIMUM PRISION TO GOGELA TAXI RANK AND ON RETURN
		D TAXI RANK DOWER STREET JOIN MAIN STREET TO STAD - NTSIKENI.	HOPE STREET TO R56 TO PAKKIES TAXI RANK AND ON RETURN SAME ROUTE TO
	FROM KOKSTAL KOKSTAD.	D TAXI RANK DOWER STREET JOIN HOPE STREET TO	R56 TO NTSIKENI TAXI RANK AND RETURN ALONG THE SAME ROUTE TO
2.17		0052958 - KOKSTAD TO PAKKIES ) TAXI RANK DOWER STREET JOIN MAIN STREET TO H	10PE STREET TO R56 TO PAKKIES TAXI RANK AND ON RETURN SAME ROUTE TO
2.18	22024E22024E0	0052960 - KOKSTAD TO NTSIKENI.	
2.19		D TAXI RANK DOWER STREET JOIN HOPE STREET TO 0052962 - KOKSTAD TO UMZIMKULU	R56 TO NTSIKENI TAXI RANK RETURN ALONG THE SAME ROUTE TO KOKSTAD.
2.19		STREET (KOKSTAD TAXI RANK)MAIN STREET, GROOM	STREET HOPE STREET JOIN R56 TO UMZIMKULU TAXI RANK AND BACK SAME
2.20	FROM DOWER S R56 TO MAIN ST		OPE STREET, TURN TO R56, DROP OFF PASSWNGERS AND PASS CERDAVILLE ROAD IN MATATIELE, JOIN MAIN STREET TO R56 TO MAIN STREET IN MOUNT
2.21	FROM DOWER S	0127317 - KOKSTAD TO CEDARVILLE STREET, JOIN MAIN STREET, JOIN BARKER STREET, J E ROUTE TO KOKSTAD.	DIN HOPE STREET, TURN TO R56 TO CEDARVILLE R56 TO MAIN STREET TAXI
2.22	FROM DOWER S	0127322 - KOKSTAD TO MT FRERE STREET, MAIN STREET, TURN TO GROOM STREET, JO MT AYLIFF, JOIN R56 TO MT FRERE TAXI RANK AND B	IN HOPE STREET.REJOIN R56 TO N2, DROP PASSENGERS AND PASS PAKADE ACK SAME ROUTE TO KOKSTAD.
2.23	FROM DOWER	0127427 - KOKSTAD TO SWARTBERG STREET, MAIN STREET, JOIN R394, DROP OFF PASSEN AXI RANK AND BACK SAME ROUTE TO KOKSTAD.	IGERS AND PASS R617, DROP OFF PASSENGERS AND PASS FRANKLIN TO
2.24	FROM DOWER S	0127428 - KOKSTAD TO TIGER HOEK STREET, MAIN STREET JOIN GROOM STREET, JOIN HO II TO TIGERHOEK TAXI RANK AND BACK SAME ROUTE	OPE STREET TO R56 TURN LEFT TO SINGISI ROAD, DROP OFF PASSENGERS AND TO KOKSTAD.
2.25			;, TURN LEFT TO SINGISI ROAD TO NGWINJINI TAXI RANK AND BACK SAME
2.26	FROM DOWER S	0127323 - 26. KOKSTAD TO HARDING STREET, MAIN STREET, TURN TO GROOM STREET, JO STREET AND ON RETURN SAME ROUTE TO KOKSTAD.	IN HOPE STREET, REJOIN R56 PASS STAFFORD'S POST, JOIN N2 TO HARDING
2.27	22024E22065P10	0052946 - 8.KOKSTAD TO HAMMERSDALE.	
	HOPE STREET F	STREET (KOKSTAD TAXI RANK) ALONG MAIN STREET . REJOIN R56 TO UMZIMKULU DROP AND PASS IXOPO, I TO N3 JOIN R103 TO NTSIMBINI ROAD TO GEORGEDA I RANK IN MPUMALANGA IN HAMMARSDALE AND ON I	RICHMOND, THORNVILLE, JOIN LE/ OLD MAIN ROAD MEYIWA
2.28	FROM DOWER S		IN HOPE STREET, REJOIN R56, PASS STAFFORD'S POST, JOIN N2, DROP OFF 3 TO POST SHEPSTONE AND BACK SAME ROUTE TO KOKSTAD.
2.29	FROM DOWER S		IRN TO GROOM STREET, JOIN HOPE STREET, REJOIN R56 TO N2 DROP AND RANK IN MAIN STREET AND ON RETURN SAME ROUTE TO KOKSTAD.
2.30	FROM DOWER S	127314 - KOKSTAD TO FLAGSTAFF STREET, MAIN STREET,TO GROOM STREET JOIN HOP 861, PASS MAGUSHENI TO FLAGSTAFF TAXI RANK ANI	E STREET, REJOIN R56 TO N2, DROP OFF PASSENGERS AND PASS R61 PAKADE D BACK SAME ROUTE TO KOKSTAD.
2.31	FROM DOWER S UNDERBURG, B BETHLEHEM,SE	ULWER, BISTON, MPOPHOMENI JOIN N3 AT HOWICK [	IN R394 DROP AND PASS FRANKLIN TO SWARTBURG, JOIN R617 VIA DROP AND MOOI RIVER, ESTCOURT TO HARRISMITH JOIN N5 DROP AND PASS VEMMAN TO THABONG MOTHUSI TAXI RANK IN WELKOM IN THE FREE STATE REVERSE.
2.32	FROM THEMBER NSIMBINI, TSHE AND FOLLOW TI AT NSIMBINI, NO	NI, SINETHEMBA, MAPHATHA STORE, EZIHLABATHINI, HE SAME AS ON ROUTE NO.3, DROP-OFF PASSENGEF	O GRAVEL ROAD PICKING UP AND DROPPING PASSENGERS AT NGUBANDE, MBOKAZI AND EPOSINI, TURN LEFT INTO NEMBE ROAD AND KWA-MANQELE 85 AT ISITHEBE DIRECT AND RETURN, ALTERNATIVELY, PICK UP PASSENGERS 10 TURN RIGHT TO NDULINDE GRAVEL ROAD AND RIGHT ON MAIN ROAD P459 TURN
2.33	FROM KOKSTAL LEFT INTO WYL LEFT INTO ELLIO	DE ROAD INTO ELLIOT STREET TO THE HOSPITAL, TU	IN STREET, LEFT INTO BARKER STREET, TURN RIGHT INTO HOPE STREET, TURN RN LEFT TO R56 TOWARDS BONGWENI CMAX PRISON, BACK IN TO R56 TURN FT TO JOIN HOPE STREET, TURN LEFT TO EXTENSION 7 AND JOIN MT CURRIE



transport Transport Province of KwaZulu-Natal

## GAZETTE LGKZNG10-2023-JUN

**REGION: ALL** 

12.34	KZPRERC2770717 - KOKSTAD TO SHAYAMOYA FROM KOKSTAD TAXI RANK IN DOWER STREET, TURN LEFT INTO MAIN STREET TURN LEFT TO BARKER STREET, JOIN HOPE STREET, TURN LEFT INTO AVENUE STREET TURN LEFT TO MURRAY STREET INTO MT CURRIE ROAD TURN LEFT TO NKOSI ALBERT LUTHULI ROAD JOIN JOE SLOVO, TURN RIGHT TO ROBERT SOBUKWE ROAD TURN RIGHT TO SOLOMON MAHLANGU ROAD TURN LEFT TO STEVE BIKO ROAD, TURN RIGHT TO CHNIS HANI JOIN THABO MBEKI ROAD, TURN RIGHT JOIN CHRIS HANI STREET AND TURN LEFT JOIN R617, JOIN HOPE STREET BACK TO KOKSTAD TAXI RANK.
12.35	KZPRERC2770766 - KOKSTAD TO KRANSDRAAI FROM KOKSTAD TAXI RANK IN DOWER STREET, MAIN STREET, JOIN HOPE STREET, R617 PROCEED AND TURN RIGHT INTO D609, TURN LEFT INTO D631, TURN RIGHT INTO D644 (KRANSDRAAI) AND RETURN TO KOKSTAD TAXI RANK.
12.36	KZPRERC2770815 - KOKSTAD TO WYNSBURG FROM KOKSTAD TAXI RANK IN DOWER STREET, MAIN STREET, JOIN HOPE STREET, R617 PROCEED AND TURN RIGHT TO D609 TURN RIGHT INTO D662 TO WYNSBURG AND RETURN TO KOKSTAD TAXI RANK.
12.37	KZPRERC2770864 - KOKSTAD TO MAKHOBA FROM KOKSTAD TAXI RANK IN DOWER STREET, MAIN STREET JOIN HOPE STREET, R617 PROCEED AND TURN LEFT INTO P604 TO MAKHOBA AND RETURN TO KOKSTAD TAXI RANK.
12.38	KZPRERC2770913 - KOKSTAD TO MARAISKOP FROM KOKSTAD TAXI RANK IN DOWER STREET, MAIN STREET JOIN HOPE STREET, R617 PROCEED AND TURN LEFT INTO P604 TO MARIASKOP AND RETURN TO KOKSTAD TAXI RANK.
12.39	KZPRERC2770962 - KOKSTAD TO HORSE-SHOE LOCATION FROM DOWER TAXI RANK, TURN RIGHT INTO NQUBELA ROAD AND PROCEED TO HORSE-SHOE TAXI RANK AND RETURN.

		<b>transport</b> Department: Transport		GAZETTE LGKZNG10-2023-JUN		
	AND THE REAL PROPERTY OF	Province of KwaZulu-Natal		REGION: ALL		
1)	Application Nur	nber: APP0157280	2)	Gazette Number: LGKZNG10-2023-JUN		
3)	Applicant: BW H ID NO. 0303115 Association: N		4)	Applicant Address: P.O BOX 2287 PORT SHEPSTONE 4240		
5)	Existing Licenc ID NO. 6504145	e Holder: S HLOPHE 303082	6)	Existing Licence Holder Address: P O BOX 2287 PORT SHEPSTONE		
	-			4240		
7)			8)	Operating Licence Number: LGKZN1003001312		
9) 11)	Vehicle Type: M Region: UGU-O		10)	1 X 15 (SEATED) + 0 (STANDING)		
11)		0054998 - GUGULETHU TO PORT SHEPSTONE				
	CHURCH, FAITH SETTLEMENT S MANDELA DRIV	I CHURCH, KWATATA, NQOKO BOTTLE STORE, M TORE, TURN LEFT IZOTSHA ROBOTS, ZEST, APC	IDLUNGWANA, SAN DSTODEN, MEMEZI,	) P55 NORTON FARM. NYANDEZULU RANK, KWANTAKA, BOMELA GWENI RANK, BETENIA, SPORT GROUND, FLUSNER FARM NORWEGIAN CHURCH, KZT, JOIN N2 MARBURG AND TURN RIGHT I INTO PORT SHEPSTONE RANK DIRECT AND RETURN.		
		,				
	ALTERNATIVE 1					
	GUGULETHU D916 OKHALWENI, MADLALA, RAILWAY TRACKING, TURN LEFT ON P55 PADDOCK ROAD, TURN LEFT AT PLANGWENI, MATHANGE, MADLALA, MANSFIELD FARM, LAYNETTE ROAD, D178 MCHUNU STORE, MBUMBAZI, TURN OFF NORTON FARM, NYANDEZULU TAXI RANK, PROCEED WITH PICKUPS AND DROPS ON PARAGRAPH 01 TURN LEFT AT ROBOT T O RIDER STREET TO PORT SHEPSTONE TAXI RANK DIRECT AND RETURN.					
	ALTERNATIVE 2	ALTERNATIVE 2.				
	GUGULETHU D916 OKHALWENI SPORT GROUNDS, COMMUNITY HALL ESIKHALENI, MZINDLE, KWA MAFU, NO1. THINGWANA BRIDGE, MADWALENI, MZINDLE, KWA MAFU, NO. 1 THINGWANA BRIDGE, MADWALENI, KWAMAFU NO.2, RAILWAY TRACKING TURN RIGHT P55 USING ROUTE STATE ON PARAGRAPH 02.					
	ALTERNATIVE 3	ALTERNATIVE 3.				
	OF GOD, SANG OSLO BEACH 0	WENI, BUYANI, CROSS IZOTSHA ROBOTS P55, FC 1, OLSO BEACH 02, DAWN VIEW, SHIP WRECK, H	OSI, TURN LEFT MY OSPITAL, CORNER	P55 NYANDEZULU, KWANTAKA, BOMELA, KWATATA, ASSEMBLIES DLA, DRIVE INN, MC DONALD FARM, NASH GARAGE, BOBOYI RIVER STREET, MCARTHUR STREET REYNOLD STREET, DENNIS INTO RIDER STREET INTO PORT SHEPSTONE TAXI RANK DIRECT		
12.2	22067A22067A0	0054999 - NYANDEZULU TO PORT SHEPSTONE				
	NDUMENI FARM PROCEED TO P	1 TURN OFF DIP TANK, WESELI, BHULUNGA, THA ORT SHEPSTONE USING PARAGRAPH 01 DIREC	FENI KWAHLONGW	TORE ROAD A442, MAPHUMULO, NKOMO, DLANGENI ESIKHALENI, A, BHEQU, BRIDGE, INSINGIZI SCHOOL D1055 BACK TO P55 INDEZULU P55 PROCEED TO PORT SHEPSTONE TURN RIGHT TO 'URN AROUND PROCEED AND JOIN P55 TO PORT SHEPSTONE TAX		
12.3	2206F42206EZ0	0055000 - NYANDEZULU TO MARGATE				
	TAXI RANK, BET	HANI SPORT GROUND, BUYANI, CROSS ROBOTS	S P55, FOSI, SHELL' P, DOUGLAS MITCH	LEMBE FLUSNERS FARM, STAND PIPE, MSIKABA A2410, SANGWENI Y BEACH BUS STOP, TURN RIGHT AND JOIN R620. PICK & PAY, EL BIRD PARK DROP OFF, FEDERATED TIMBERS, MANABA, LUCKYS		
12.4	2206EZ2206EZ0	0055001 - SANGWENI TO MARGATE				
	BOUNDARY TUP	RN AROUND TO P55 TOWARDS, MARGATE DIREC	CT AND RETURN.	GUMBI, MTOLO PICK UP, NKOSI NDWALANE, IZOTSHA RIVER		
12.5	22067A22067A0	0055002 - ESIGQONGWENI TO PORT SHEPSTONE	=			
	STORE, MDLUN	GWANA, SANGWENI, RANK, BETINIA, SPORT GRO MEMEZI, NORWEGIAN CHURCH, KZT JOIN N2 MA	OUND, KLUSNER FÅ	BOMELA CHURCH, FAITH MISSION, KWATATA, NQOKO BOTTLE RM SETTLEMENT STORE, TURN LEFT IZOTSHA ROBOTS, ZEST, RIGHT INTO MANDELA DRIVE, BATES, PORT SHEPSTONE TAXI		
12.6	22067A2206EZ0	0055003 - ESIGQONGWENI TO MARGATE				
	BOTTLE STORE KWAFOSI, SOU PARK DROP OF SANDS, TURN F	, MDLUNGWANA, SANGWENI RANK, BETINA SPO TH COAST MALL, JOIN R620. SHELLY BEACH BUS F, FEDERATED TIMBERS, MANABA, LUCKY LOMA	RT GROUND, KLUS S STOP, UNION MOT ATI, MIDAS, TURN LE	ITAKA, BOMELA CHURCH, FAITH MISSION, KWATATA, NQOKO NER FARM SETTLEMENT STORE, GO THROUGH IZOTSHA ROBOTS, I'ORS, ST MITCHEL, UVONGO BUS STOP, DOUGLAS MITCHEL, BIRD ST AT ROBOT INTO MARINE DRIVE, MARGATE HOTEL, MARGATE SAPS, AND TURN LEFT INTO R620 TO MARGATE TAXI RANK		

		<b>transport</b> Department: Transport Province of KwaZulu-Natal		GAZETTE LGKZNG10-2023-JUN REGION: ALL
1)	Application Nun	nber: APP0157284	2)	Gazette Number: LGKZNG10-2023-JUN
3)	Applicant: HN M ID NO. 78080607 Association: IMI		4)	Applicant Address: P O BOX 1819 PIETERMARITZBURG 3200
5)	Existing Licence ID NO. 76101256	e <b>Holder:</b> EN MAKHATHINI \$28080	6)	Existing Licence Holder Address: P O BOX 1819 FJ SITHOLE ROAD PIETERMARITZBURG KWA-ZULU NATAL 3201
7)	Type of applicat	ion: DECEASED TRANSFER AND NEW OPERATING	8)	Operating Licence Number: LGKZN0403000755
9)	Vehicle Type: M	INIBUS TAXI	10)	1 X 9-16 (SEATED) + 0 (STANDING)
11)	Region: UMGUN	IGUNDLOVU		
12.1	22069J238QHB0	0049432 - IMBALI UNIT BB TO SLATTER STREET PMB		
	ROAD, RIGHT IN	K AT UNIT BB ALONG N1 ROAD, INTO N10 ROAD, INTO WILL TO EDENDALE ROAD, RIGHT INTO LONGMARKET STREET, STREET TO DESTINATION AT SLATTER STREET TAXI RANK	(JABU N	
	RETURN.			
		STREET TAXI RANK INTO PIETERMARITZ STREET TO WEST IERLAND, RIGHT INTO FJ SITHOLE INTO WILLOWFONTEIN F		T TAXI RANK, RIGHT INTO LOOP STREET, INTO EDENDALE ROAD, N10 INTO TAXI RANK AT UNIT BB.
	RESTRICTION NO PICKING UP	AND DROPPING OFF ON ROUTE BETWEEN UNIT BB AND RA	ANK IN P	IETERMARITZBURG CENTRAL.
12.2	22069J238QHB0	0049433 - IMBALI UNIT 18 TO SLATTER STREET PMB		
	ALONG N1 ROAD ROAD, RIGHT IN	D, INTO N10 ROAD, INTO WILLOWFONTEIN ROAD, INTO FJ SI	THOLE F	M HERE SAME ROUTE AS ROUTE 1: FROM TAXI RANK AT UNIT BB ROAD, LEFT INTO SUTHERLAND ROAD, RIGHT INTO EDENDALE TIEF STREET, LEFT INTO PIETERMARITZ STREET TO SLATTER
	RETURN			
		STREET RANK INTO PIETERMARITZ STREET TO WEST STR D LEFT INTO SUTHERLAND , RIGHT INTO FJ SITHOLE INTO		
	RESTRICTION SAME RESTRICT	FION AS IN ROUTE 1.		

	<b>transport</b> Department:         Transport         Province of KwaZulu-Natal		GAZETTE LGKZNG10-2023-JUN REGION: ALL	
1)	Application Number: APP0157292	2)	Gazette Number: LGKZNG10-2023-JUN	
3)	Applicant: TS MNGADI ID NO. 7102035486080 Association: HIGHFLATS TAXI ASSOCIATION	4)	Applicant Address: P O BOX 242 HIGHFLATS 3306	
5)	Existing Licence Holder: NOT APPLICABLE ID NO. NOT APPLICABLE	6)	Existing Licence Holder Address: NOT APPLICABLE	
7)	Type of application: NEW OPERATING LICENCE	8)	Operating Licence Number: NOTAVAILABLE	
9)	Vehicle Type: MINIBUS	10)	1 X 15 (SEATED) + 0 (STANDING)	
11)	Region: HARRY GWALA			
12.1	ALONG THE (M4) SOUTHERN FREEWAY, TURN LEFT INTO MOOI TAXI RANK AS FOLLOWS: FROM SYDNEY ROAD TAXI RANK, RIGHT INTO CANBERRA ROA	RE ROAD AND PROC	IE, LEFT INTO N2 AND PROCEED TO DURBAN, ENTERING DURBAN EED TO RANK 100A IN SYDNEY ROAD AND RETURN TO HIGHFLATS OAD, RIGHT INTO GALE STREET AND PROCEED AS PER ROUTE 1	
	AND PROCEED TO ETNA ROAD TAXI RANK, AND RETURN SUBS		RE ROAD, RIGHT INTO WARWICK AVENUE, LEFT INTO ETNA LANE THE SAME ROUTES TO HIGHFLATS.	
12.2	ROAD, LEFT INTO COMMERCIAL ROAD, RIGHT INTO LONGMAR	RITZBURG, ENTERIN KET STREET, LEFT IN	56 AND PROCEED TO PORT SHEPSTONE ROAD TAXI RANK IN IG PIETERMARITZBURG ALONG RICHMOND ROAD, ALEXANDRA ITO OLD MARKET TAXI RANK AND RETURN ALONG LONGMARKET IOMMERCIAL ROAD AND RETURN TO HIGHFLATS ALONG THE SAME	
12.3	2100HE2100HE00048954 - PASSENGERS MAY BE PICKED UP AND / OR SET DOWN ONLY AT DESIGNATED TAXI RANKS OR TAXI STOPS, WHICH EXCLUDE BUS STOPS.			
	ON INBOUND TRIP TO DURBAN, NO PASSENGERS MAYBE PICK LANE.	ED UP EN ROUTE FF	ROM ENTERING N2, UNTIL REACHING 100A IN SYDNEY ROAD/ETNA	
	ON THE RETURN TRIP TO HIGHFLATS, NO PASSENGERS MAY E	E SET DOWN UNTIL	REACHING R612.	
	ENTRY OR RANKING ON PRIVATE PROPERTY IS NOT PERMITTE BE SUPPLIED TO THE BOARD.	ED WITHOUT THE WE	RITTEN PERMISSION OF THE LANDLORD, A COPY OF WHICH MUST	
			COMMON ROUTE AS CONTEMPLATED BY SECTION 88(2)(B)OF ACT TE IS NOT PERMITTED. A COPY OF SUCH AGREEMENT MUST BE	
	RANK PERMITS ISSUED BY THE RESPECTIVE MUNICIPALITIES I DESTINATIONS SUCH AS DURBAN AND PIETERMARITZBURG.	MUST BE OBTAINED	AND PRODUCED IN RESPECT OF ALL LONG DISTANCE	
		THAT CAN BE ACCC	MODATED IN THE DERMACATED AREA MAY OCCUPY THE RANK.	
12.4	AT RANKS, WHETHER ON STREET OR OFF STREET, ONLY TAXI EXCESS VEHICLES MUST HOLD ELSEWHERE. 2100HE22066O10048951 - HIGHFLATS TO UMZINTO	THAT CAN BE ACCC	MODATED IN THE DERMACATED AREA MAY OCCUPY THE RANK.	
12.4	EXCESS VEHICLES MUST HOLD ELSEWHERE.			
12.4	EXCESS VEHICLES MUST HOLD ELSEWHERE. 2100HE22066O10048951 - HIGHFLATS TO UMZINTO	DCEED TO UMZINTO	TAXI RANK AND RETURN ALONG THE SAME ROUTE.	
12.5	EXCESS VEHICLES MUST HOLD ELSEWHERE. 2100HE22066O10048951 - HIGHFLATS TO UMZINTO FROM HIGHFLATS TAXI RANK, TURNS LEFT INTO R612 AND PRO 2100HE22066O10048952 - HIGHFLATS TO HLOKOZI	DCEED TO UMZINTO	TAXI RANK AND RETURN ALONG THE SAME ROUTE.	
12.5	EXCESS VEHICLES MUST HOLD ELSEWHERE. 2100HE22066O10048951 - HIGHFLATS TO UMZINTO FROM HIGHFLATS TAXI RANK, TURNS LEFT INTO R612 AND PRO 2100HE22066O10048952 - HIGHFLATS TO HLOKOZI FROM HIGHFLATS TAXI RANK INTO R612, TURN INTO AND ALON	DCEED TO UMZINTO NG P73 TO HLOKOZI	TAXI RANK AND RETURN ALONG THE SAME ROUTE.	
12.5 12.6	EXCESS VEHICLES MUST HOLD ELSEWHERE. 2100HE22066O10048951 - HIGHFLATS TO UMZINTO FROM HIGHFLATS TAXI RANK, TURNS LEFT INTO R612 AND PRO 2100HE22066O10048952 - HIGHFLATS TO HLOKOZI FROM HIGHFLATS TAXI RANK INTO R612, TURN INTO AND ALON 2100HE22066V10048953 - HIGHFLATS TO ST FAITHS.	DCEED TO UMZINTO NG P73 TO HLOKOZI P68 AND RETURN.	TAXI RANK AND RETURN ALONG THE SAME ROUTE. TAXI RANK AND RETURN ALONG THE SAME ROUTE.	
12.4 12.5 12.6 12.7 12.8	EXCESS VEHICLES MUST HOLD ELSEWHERE. 2100HE22066O10048951 - HIGHFLATS TO UMZINTO FROM HIGHFLATS TAXI RANK, TURNS LEFT INTO R612 AND PRO 2100HE22066O10048952 - HIGHFLATS TO HLOKOZI FROM HIGHFLATS TAXI RANK INTO R612, TURN INTO AND ALON 2100HE22066V10048953 - HIGHFLATS TO ST FAITHS. FROM HIGHFLATS TAXI RANK TO ST FAITHS TAXI RANK ALONG 2100HE22069U10048950 - HIGHFLATS TO IXOPO FROM HIGHFLATS TAXI RANK INTO ALONG R612 TO IXOPO, LEF	DCEED TO UMZINTO NG P73 TO HLOKOZI P68 AND RETURN.	TAXI RANK AND RETURN ALONG THE SAME ROUTE. TAXI RANK AND RETURN ALONG THE SAME ROUTE.	

		transport		GAZETTE
2		Department:		LGKZNG10-2023-JUN
3		Transport		
		Province of KwaZulu-Natal		REGION: ALL
1)	Application Nur	nber: APP0157294	2)	Gazette Number: LGKZNG10-2023-JUN
3)	Applicant: ML N ID NO. 53060756 Association: TS		4)	Applicant Address: 488 NKAZIMULO ROAD TSHELIMNYAMA PINETOWN 3610
5)	Existing Licence ID NO. NOT APP	e Holder: NOT APPLICABLE PLICABLE	6)	Existing Licence Holder Address: NOT APPLICABLE
7)	Type of applicat	tion: NEW OPERATING LICENCE	8)	Operating Licence Number: NOTAVAILABLE
9)	Vehicle Type: M	INIBUS	10)	1 X 13 (SEATED) + 0 (STANDING)
11)	Region: DURBA	N WEST		
12.1	2.1 2206R121004R00049304 - TSHELIMNYAMA TO DURBAN, RANK NO. 107: USING THE SAME ROUTE TURN LEFT INTO ABBOT FRANCIS ROAD THEN LEFT AGAIN INTO RICHMOND ROAD (M1), RIGHT TURN INTO AN ON RAMP N3 FREEWAY TOWARDS DURBAN, DRIVE ALONG N3 AND TURN LEFT INTO BEREA ROAD NORTH, RIGHT INTO BOTANIC GARDENS, LEFT INTO BERE ROAD AND TURN LEFT INTO LANCERS ROAD THEN RIGHT INTO WILLS ROAD AND LEFT INTO WARWICK AVENUE AND PARK IN RANK NO.107. RETURN FROM RANK 107 ALONG WARWICK AVENUE AND TURN LEFT INTO CANNONGATE ROAD, RIGHT JOINING AN ON RAMP INTO N3 FREEWAY. PROCEED ALONG AND TURN LEFT ON AN OFF RAMP INTO RICHMOND ROAD (M1) AND DRIVE BACK TO THE STARTING POINT USING THE SAME FORWARD ROUTE IN REVERSE.			ROAD NORTH, RIGHT INTO BOTANIC GARDENS, LEFT INTO BEREA LEFT INTO WARWICK AVENUE AND PARK IN RANK NO.107. NIGATE ROAD, RIGHT JOINING AN ON RAMP INTO N3 FREEWAY.
12.2		0049305 - CHARTER SERVICE	-	
12.3		ERVICES FROM TSHELIMNYAMA TAXI RANK TO POINTS WI 0049306 - CONDITIONS:	I HIN KW	AZULU-NATAL AND RETURN.
	1.NB. ALL PASSI 2.NO PICK UP O PASSENGERS V 3).PASSENGERS V 4).ENTRY OR R MUST BE SUPPI 5).WITHOUT HA' ACT 22 0F 2000, SUPPLIED TO TI 6).AT RANKS, W RANK. EXCESS 7.RANK PERMIT PRODUCED IN PARTI PARTICU 8.THE ALLOCAT GOOD FAITH AN CONFLICT DUE ERROR. IN SUC	ENGERS WILL BE PICKED UP AND DROPPED OF IN AREAS I F PASSENGERS WILL BE EFFECTED IN AREAS WHICH DO N HO ARE BEING CONVEYED DIRECTLY TO THE STARTING F S MAY BE PICK UP AND SET DOWN ONLY AT DESIGANTED T INKING ON PRIVATE PROPERTY IS NOT PERMITTED WITHO LED TO THE BOARD. VING ENTERED INTO AN AGREEMENT WITH OTHER OPERA' THE PICKING UP OR SETTING OF PASSENGERS ON SUCH I de BOARD. HETHER ON-STREET OR OFF-STREET, ONLY THE TAXIS TH VEHICLES MUST HOLD ELSEWHERE. S OR LETTERS OF AUTHORITY MUST BE IN RESPECT OF ALL RANKS IN MUNICIPAL AREAS, CULAR MAJOR TOWNS AND CITIES AND IN LAR INTER-PROVINCIAL DESTINATIONS. ION OF ANY ROUTE OR PORTION OF A ROUTE IS SUBJECT ID THAT SUCH ROUTE WILL BE INVALID SHOULD IT TRANSF	IOT FALL POINT. FAXI RAN DUT THE TORS O ROUTE I IAT CAN IAT CAN	VK OR TAXI STOPS, WHICH SHALL EXCLUDE BUS STOPS. WRITTEN PERMISSION OF THE LANDLORD, A COPY OF WHICH N A COMMON ROUTE, AS CONTEMPLATED BY SECTION 88(2) (B) OF IS NOT PERMITTED. A COPY OF SUCH AGREMNET MUST BE BE ACCOMODATED IN THE DEMARCATED AREA MAY OCCUPY THE CONDITION THAT IT HAS BEEN APPROVED AND ALLOCATED IN AT THE ROUTE OR PORTION THEREOF WILL, OR HAS CAUSED INFORMATION SUPPLIED TO THE BOARD OR AS A RESULT OF AN IE BOARD FOR CORRECTION.
12.4		0049303 - TSHELIMNYAMA TO WESTMEAD		
	LEFT AGAIN INT	O AUBREY ROAD. LEFT INTO GILLITS ROAD AND THEN LEF ANFIELD ROAD AND RIGHT AGAIN INTO RICHMOND ROAD (	T INTO \	ALONG RICHMOND ROAD M1 TURN LEFT INTO SWANFIELD ROAD, WESTMEAD TAXI STOP AND RETURN ALONG GILLITS ROAD, TURN IVE BACKWARDS TO THE STARTING POINT USING THE FORWARD
12.5	2206R12206RK0	0049302 - TSHELIMNYAMA TO PINETOWN		
	AND THEN TURI DRIVE ALONG T TURN RIGHT IN AND PROCEED RETURN ROUTE	N LEFT INTO ALEXANDER ROAD AND LEFT INTO ALBERT RO HE RESIDENTIAL AREA AT EMMAUS TO A DESIGNATED PIO TO WESTMEAD ROAD, THEN LEFT INTO RICHMOND ROAD E TO ANDERSON TAXI RANK IN PINETOWN E BACK TO THE STARTING POINT AT TSHELIMNYAMA: FROM	DAD. RIG X-UP PC BECOMIN	NCIS ROAD, THEN LEFT INTO RICHMOND ROAD (M1). DRIVE ALONG SHT TURN INTO WESTMEAD ROAD AND LEFT INTO EMMAUS ROAD. DINT/ DROP-OFF POINT AND PROCEED ALONG EMMAUS ROAD, NG OLD MAIN ROAD (M31). TURN RIGHT INTO ANDERSON STREET RSON TAXI RANK TURN LEFT INTO ANDERSON STREET AND LEFT ALL DROP-OFF POINTS USING THE FORWARD ROUTE IN REVERSE.

2	Image: style="text-align: center;">transport         Department:         Transport         Province of KwaZulu-Natal		GAZETTE LGKZNG10-2023-JUN REGION: ALL
1)	Application Number: APP0157295	2)	Gazette Number: LGKZNG10-2023-JUN
3)	Applicant: TS MNGADI ID NO. 7102035486080 Association: HIGHFLATS TAXI ASSOCIATION	4)	Applicant Address: P O BOX 242 HIGHFLATS 3306
5)	Existing Licence Holder: NOT APPLICABLE ID NO. NOT APPLICABLE	6)	Existing Licence Holder Address: NOT APPLICABLE
7)	Type of application: NEW OPERATING LICENCE	8)	Operating Licence Number: NOTAVAILABLE
9)	Vehicle Type: MINIBUS	10)	1 X 15 (SEATED) + 0 (STANDING)
11)	Region: HARRY GWALA		
12.1	ALONG THE (M4) SOUTHERN FREEWAY, TURN LEFT INTO MOOR TAXI RANK AS FOLLOWS: FROM SYDNEY ROAD TAXI RANK, RIGHT INTO CANBERRA ROAD	E ROAD AND PROC	IE, LEFT INTO N2 AND PROCEED TO DURBAN, ENTERING DURBAN EED TO RANK 100A IN SYDNEY ROAD AND RETURN TO HIGHFLATS OAD, RIGHT INTO GALE STREET AND PROCEED AS PER ROUTE 1
	AND PROCEED TO ETNA ROAD TAXI RANK, AND RETURN SUBST		RE ROAD, RIGHT INTO WARWICK AVENUE, LEFT INTO ETNA LANE THE SAME ROUTES TO HIGHFLATS.
12.2	2100HE2100H310048949 - HIGHFLATS TO PIETERMARITZBURG FROM HIGH FLATS TAXI RANK, RIGHT INTO AND ALONG R612, TI RICHMOND AND RETURN TO R56 AND PROCEED TO PIETERMAR ROAD, LEFT INTO COMMERCIAL ROAD, RIGHT INTO LONGMARK STREET, RIGHT INTO BOSCHOFF STREET, RIGHT INTO LOOP ST ROUTE IN THE OPPOSITE DIRECTION.	RITZBURG, ENTERIN ET STREET, LEFT IN	
12.3	2100HE2100HE00048954 - PASSENGERS MAY BE PICKED UP AND EXCLUDE BUS STOPS.	) / OR SET DOWN O	NLY AT DESIGNATED TAXI RANKS OR TAXI STOPS, WHICH
	ON INBOUND TRIP TO DURBAN, NO PASSENGERS MAYBE PICKE LANE.	ED UP EN ROUTE FF	ROM ENTERING N2, UNTIL REACHING 100A IN SYDNEY ROAD/ETNA
	ON THE RETURN TRIP TO HIGHFLATS, NO PASSENGERS MAY BE	E SET DOWN UNTIL	REACHING R612.
	ENTRY OR RANKING ON PRIVATE PROPERTY IS NOT PERMITTED BE SUPPLIED TO THE BOARD.	D WITHOUT THE WE	RITTEN PERMISSION OF THE LANDLORD, A COPY OF WHICH MUST
			A COMMON ROUTE AS CONTEMPLATED BY SECTION 88(2)(B)OF ACT TE IS NOT PERMITTED. A COPY OF SUCH AGREEMENT MUST BE
	RANK PERMITS ISSUED BY THE RESPECTIVE MUNICIPALITIES M DESTINATIONS SUCH AS DURBAN AND PIETERMARITZBURG.	IUST BE OBTAINED	AND PRODUCED IN RESPECT OF ALL LONG DISTANCE
		THAT CAN BE ACCC	MODATED IN THE DERMACATED AREA MAY OCCUPY THE RANK.
12.4	AT RANKS, WHETHER ON STREET OR OFF STREET, ONLY TAXI EXCESS VEHICLES MUST HOLD ELSEWHERE. 2100HE22066O10048951 - HIGHFLATS TO UMZINTO	THAT CAN BE ACCC	MODATED IN THE DERMACATED AREA MAY OCCUPY THE RANK.
12.4	EXCESS VEHICLES MUST HOLD ELSEWHERE.		
12.4	EXCESS VEHICLES MUST HOLD ELSEWHERE. 2100HE22066O10048951 - HIGHFLATS TO UMZINTO	CEED TO UMZINTO	TAXI RANK AND RETURN ALONG THE SAME ROUTE.
12.5	EXCESS VEHICLES MUST HOLD ELSEWHERE. 2100HE22066010048951 - HIGHFLATS TO UMZINTO FROM HIGHFLATS TAXI RANK, TURNS LEFT INTO R612 AND PRO 2100HE22066010048952 - HIGHFLATS TO HLOKOZI	CEED TO UMZINTO	TAXI RANK AND RETURN ALONG THE SAME ROUTE.
12.5	EXCESS VEHICLES MUST HOLD ELSEWHERE. 2100HE22066010048951 - HIGHFLATS TO UMZINTO FROM HIGHFLATS TAXI RANK, TURNS LEFT INTO R612 AND PRO 2100HE22066010048952 - HIGHFLATS TO HLOKOZI FROM HIGHFLATS TAXI RANK INTO R612, TURN INTO AND ALON	CEED TO UMZINTO G P73 TO HLOKOZI	TAXI RANK AND RETURN ALONG THE SAME ROUTE.
12.5 12.6	EXCESS VEHICLES MUST HOLD ELSEWHERE. 2100HE22066010048951 - HIGHFLATS TO UMZINTO FROM HIGHFLATS TAXI RANK, TURNS LEFT INTO R612 AND PRO 2100HE22066010048952 - HIGHFLATS TO HLOKOZI FROM HIGHFLATS TAXI RANK INTO R612, TURN INTO AND ALON 2100HE22066V10048953 - HIGHFLATS TO ST FAITHS.	CEED TO UMZINTO G P73 TO HLOKOZI P68 AND RETURN.	TAXI RANK AND RETURN ALONG THE SAME ROUTE. TAXI RANK AND RETURN ALONG THE SAME ROUTE.
12.4 12.5 12.6 12.7 12.8	EXCESS VEHICLES MUST HOLD ELSEWHERE. 2100HE22066010048951 - HIGHFLATS TO UMZINTO FROM HIGHFLATS TAXI RANK, TURNS LEFT INTO R612 AND PRO 2100HE22066010048952 - HIGHFLATS TO HLOKOZI FROM HIGHFLATS TAXI RANK INTO R612, TURN INTO AND ALON 2100HE22066V10048953 - HIGHFLATS TO ST FAITHS. FROM HIGHFLATS TAXI RANK TO ST FAITHS TAXI RANK ALONG I 2100HE22069U10048950 - HIGHFLATS TO IXOPO FROM HIGHFLATS TAXI RANK INTO ALONG R612 TO IXOPO, LEF	CEED TO UMZINTO G P73 TO HLOKOZI P68 AND RETURN.	TAXI RANK AND RETURN ALONG THE SAME ROUTE. TAXI RANK AND RETURN ALONG THE SAME ROUTE.

		transport Department:		GAZETTE LGKZNG10-2023-JUN
4	ALCOLOGY BUT	Transport <b>Province of KwaZulu-Natal</b>		REGION: ALL
1)	Application Nur	nber: APP0157300	2)	Gazette Number: LGKZNG10-2023-JUN
3)	Applicant: LS B ID NO. 0101255 Association: HI		4)	Applicant Address: HLOKOZI LOCATION HIGHFLATS 3306
5)	Existing Licence ID NO. 40051303	e Holder: ND BIYASE 326080	6)	Existing Licence Holder Address: P O BOX 70 HIGHFLATS 3306
7)	Type of applicat	tion: NORMAL TRANSFER	8)	Operating Licence Number: LGKZN0503000394
9)	Vehicle Type: M	IINIBUS	10)	1 X 15 (SEATED) + 0 (STANDING)
11)	Region: HARRY	GWALA		
12.1		0048952 - HIGHFLATS TO HLOKOZI TS TAXI RANK INTO R612, TURN INTO AND ALON	NG P73 TO HLOKOZI	TAXI RANK AND RETURN ALONG THE SAME ROUTE.
12.2	FROM HIGHFLA	SOUTHERN FREEWAY, TURN LEFT INTO MOOI	CEED TO PARK RYN RE ROAD AND PROC	E, LEFT INTO N2 AND PROCEED TO DURBAN, ENTERING DURBAN EED TO RANK 100A IN SYDNEY ROAD AND RETURN TO HIGHFLATS
		ROAD TAXI RANK, RIGHT INTO CANBERRA ROA IE DIRECTION TO HIGHFLATS TAXI RANK.	D OR MC DONALD R	OAD, RIGHT INTO GALE STREET AND PROCEED AS PER ROUTE 1
				RE ROAD, RIGHT INTO WARWICK AVENUE, LEFT INTO ETNA LANE HE SAME ROUTES TO HIGHFLATS.
12.3	FROM HIGH FLA RICHMOND AND ROAD, LEFT INT STREET, RIGHT	) RETURN TO R56 AND PROCEED TO PIETERMA O COMMERCIAL ROAD, RIGHT INTO LONGMAR	RITZBURG, ENTERIN KET STREET, LEFT IN	66 AND PROCEED TO PORT SHEPSTONE ROAD TAXI RANK IN IG PIETERMARITZBURG ALONG RICHMOND ROAD, ALEXANDRA ITO OLD MARKET TAXI RANK AND RETURN ALONG LONGMARKET OMMERCIAL ROAD AND RETURN TO HIGHFLATS ALONG THE SAME
12.4	FROM HIGHFLA	0048950 - HIGHFLATS TO IXOPO TS TAXI RANK INTO ALONG R612 TO IXOPO, LEF (I RANK ALONG THE SAME ROUTE.	T INTO MAIN STREE	T TO THE IXOPO TAXI RANK IN MAIN STREET AND RETURN TO
12.5	2100HE22066O1	0048951 - HIGHFLATS TO UMZINTO		
	FROM HIGHFLA	TS TAXI RANK, TURNS LEFT INTO R612 AND PRO	DCEED TO UMZINTO	TAXI RANK AND RETURN ALONG THE SAME ROUTE.
12.6		0048953 - HIGHFLATS TO ST FAITHS. TS TAXI RANK TO ST FAITHS TAXI RANK ALONG	P68 AND RETURN.	

2		transport		GAZETTE
Z		Transport Province of KwaZulu-Natal		REGION: ALL
I)	Application Num	<b>ber:</b> APP0157303	2)	Gazette Number: LGKZNG10-2023-JUN
3)	Applicant: LS BI ID NO. 01012557 Association: HIG		4)	Applicant Address: HLOKOZI LOCATION HIGHFLATS 3306
)	Existing Licence ID NO. 40051303	9 Holder: ND BIYASE 26080	6)	Existing Licence Holder Address: P O BOX 70 HIGHFLATS 3306
7)	Type of applicat	ion: NORMAL TRANSFER	8)	Operating Licence Number: LGKZN0503000268
)	Vehicle Type: M	INIBUS	10)	1 X 14 (SEATED) + 0 (STANDING)
1)	Region: HARRY	GWALA		
12.1		0048952 - HIGHFLATS TO HLOKOZI 'S TAXI RANK INTO R612, TURN INTO AND ALONO		TAYLENAND DETURN ALONG THE GAME DOUTE
12.2	04001150400454			TAXI RANK AND RETURN ALONG THE SAME ROUTE.
	FROM HIGHFLA	SOUTHERN FREEWAY, TURN LEFT INTO MOORI	EED TO PARK RYN	TAXI RANK AND RETURN ALONG THE SAME ROUTE. IIE, LEFT INTO N2 AND PROCEED TO DURBAN, ENTERING DURBAN CEED TO RANK 100A IN SYDNEY ROAD AND RETURN TO HIGHFLATS
	FROM HIGHFLA ALONG THE (M4 TAXI RANK AS F FROM SYDNEY	'S TAXI RANK, TURN LEFT INTO R612 AND PROCI SOUTHERN FREEWAY, TURN LEFT INTO MOORI OLLOWS:	EED TO PARK RYN E ROAD AND PROC	IIE, LEFT INTO N2 AND PROCEED TO DURBAN, ENTERING DURBAN
	FROM HIGHFLA ALONG THE (M4 TAXI RANK AS F FROM SYDNEY IN THE OPPOSIT INBOUND ROUT SAME AS ROUTI	'S TAXI RANK, TURN LEFT INTO R612 AND PROCI ) SOUTHERN FREEWAY, TURN LEFT INTO MOORI OLLOWS: ROAD TAXI RANK, RIGHT INTO CANBERRA ROAD E DIRECTION TO HIGHFLATS TAXI RANK.	EED TO PARK RYN E ROAD AND PROC OR MC DONALD R R LEFT INTO MOOI	IIE, LEFT INTO N2 AND PROCEED TO DURBAN, ENTERING DURBAN SEED TO RANK 100A IN SYDNEY ROAD AND RETURN TO HIGHFLATS ROAD, RIGHT INTO GALE STREET AND PROCEED AS PER ROUTE 1 RE ROAD, RIGHT INTO WARWICK AVENUE, LEFT INTO ETNA LANE
12.3	FROM HIGHELA: ALONG THE (M4 TAXI RANK AS F FROM SYDNEY I IN THE OPPOSIT INBOUND ROUT SAME AS ROUTI AND PROCEED 2100HE2100H31 FROM HIGH FLA RICHMOND AND ROAD, LEFT INT STREET, RIGHT	'S TAXI RANK, TURN LEFT INTO R612 AND PROCI ) SOUTHERN FREEWAY, TURN LEFT INTO MOORI OLLOWS: ROAD TAXI RANK, RIGHT INTO CANBERRA ROAD E DIRECTION TO HIGHFLATS TAXI RANK. E 1 UP TO M4 THEN: LEFT INTO SMITH STREET O TO ETNA ROAD TAXI RANK, AND RETURN SUBST. JO48949 - HIGHFLATS TO PIETERMARITZBURG TS TAXI RANK, RIGHT INTO AND ALONG R612, TU RETURN TO R66 AND PROCEED TO PIETERMAR B COMMERCIAL ROAD, RIGHT INTO LONGMARKE	EED TO PARK RYN E ROAD AND PROC OR MC DONALD R R LEFT INTO MOOI ANTIALLY ALONG IRN RIGHT INTO RI ITZBURG, ENTERI ITZBURG, ENTERI T STREET, LEFT II	IIE, LEFT INTO N2 AND PROCEED TO DURBAN, ENTERING DURBAN SEED TO RANK 100A IN SYDNEY ROAD AND RETURN TO HIGHFLATS ROAD, RIGHT INTO GALE STREET AND PROCEED AS PER ROUTE 1 RE ROAD, RIGHT INTO WARWICK AVENUE, LEFT INTO ETNA LANE
-	FROM HIGHELA: ALONG THE (M4 TAXI RANK AS F FROM SYDNEY) IN THE OPPOSIT INBOUND ROUT SAME AS ROUTT AND PROCEED 2100HE2100H31 FROM HIGH FLA RICHMOND AND ROAD, LEFT INT STREET, RIGHT ROUTE IN THE C 2100HE22069U1 FROM HIGHELA	S TAXI RANK, TURN LEFT INTO R612 AND PROCI SOUTHERN FREEWAY, TURN LEFT INTO MOORI OLLOWS: ROAD TAXI RANK, RIGHT INTO CANBERRA ROAD E DIRECTION TO HIGHFLATS TAXI RANK. E 1 UP TO M4 THEN: LEFT INTO SMITH STREET O TO ETNA ROAD TAXI RANK, AND RETURN SUBST. 2048949 - HIGHFLATS TO PIETERMARITZBURG TS TAXI RANK, RIGHT INTO AND ALONG R612, TL RETURN TO R56 AND PROCEED TO PIETERMAR D COMMERCIAL ROAD, RIGHT INTO LONGMARKE INTO BOSCHOFF STREET, RIGHT INTO LONGMARKE INTO BOSCHOFF STREET, RIGHT INTO LONGMARKE INTO BOSCHOFF STREET, RIGHT INTO LOOP STI PPOSITE DIRECTION. 2048950 - HIGHFLATS TO IXOPO	EED TO PARK RYN E ROAD AND PROC OR MC DONALD R R LEFT INTO MOOI ANTIALLY ALONG JRN RIGHT INTO R JRN RIGHT INTO R TIZBURG, ENTERIN ET STREET, LEFT INTO C	IIE, LEFT INTO N2 AND PROCEED TO DURBAN, ENTERING DURBAN CEED TO RANK 100A IN SYDNEY ROAD AND RETURN TO HIGHFLATS ROAD, RIGHT INTO GALE STREET AND PROCEED AS PER ROUTE 1 RE ROAD, RIGHT INTO WARWICK AVENUE, LEFT INTO ETNA LANE THE SAME ROUTES TO HIGHFLATS. 56 AND PROCEED TO PORT SHEPSTONE ROAD TAXI RANK IN NG PIETERMARITZBURG ALONG RICHMOND ROAD, ALEXANDRA NTO OLD MARKET TAXI RANK AND RETURN ALONG LONGMARKET
2.4	FROM HIGHELA: ALONG THE (M4 TAXI RANK AS F FROM SYDNEY) IN THE OPPOSIT INBOUND ROUT SAME AS ROUTT AND PROCEED 2100HE2100H31 FROM HIGH FLA RICHMOND AND ROAD, LEFT INT STREET, RIGHT ROAT, LEFT INT STREET, RIGHT ROUTE IN THE C 2100HE22069U1 FROM HIGHELA' HIGHFLATS TAX	IS TAXI RANK, TURN LEFT INTO R612 AND PROCI SOUTHERN FREEWAY, TURN LEFT INTO MOORI OLLOWS: ROAD TAXI RANK, RIGHT INTO CANBERRA ROAD E DIRECTION TO HIGHFLATS TAXI RANK. E 1 UP TO M4 THEN: LEFT INTO SMITH STREET O TO ETNA ROAD TAXI RANK, AND RETURN SUBST. J048949 - HIGHFLATS TO PIETERMARITZBURG TS TAXI RANK, RIGHT INTO AND ALONG R612, TL RETURN TO R56 AND PROCEED TO PIETERMAR INTO BOSCHOFF STREET, RIGHT INTO LONGMARKE INTO BOSCHOFF STREET, RIGHT INTO LONOP STI J0489540 - HIGHFLATS TO IXOPO S TAXI RANK, INTO ALONG R612 TO IXOPO, LEFT	EED TO PARK RYN E ROAD AND PROC OR MC DONALD R R LEFT INTO MOOI ANTIALLY ALONG JRN RIGHT INTO R JRN RIGHT INTO R TIZBURG, ENTERIN ET STREET, LEFT INTO C	IIE, LEFT INTO N2 AND PROCEED TO DURBAN, ENTERING DURBAN CEED TO RANK 100A IN SYDNEY ROAD AND RETURN TO HIGHFLATS ROAD, RIGHT INTO GALE STREET AND PROCEED AS PER ROUTE 1 RE ROAD, RIGHT INTO WARWICK AVENUE, LEFT INTO ETNA LANE THE SAME ROUTES TO HIGHFLATS. 56 AND PROCEED TO PORT SHEPSTONE ROAD TAXI RANK IN NG PIETERMARITZBURG ALONG RICHMOND ROAD, ALEXANDRA NTO OLD MARKET TAXI RANK AND RETURN ALONG LONGMARKET COMMERCIAL ROAD AND RETURN TO HIGHFLATS ALONG THE SAME
2.4	FROM HIGHELA: ALONG THE (M4 TAXI RANK AS F FROM SYDNEY) IN THE OPPOSIT INBOUND ROUT SAME AS ROUT AND PROCEED 2100HE2100H31 FROM HIGH FLA RICHMOND AND ROAD, LEFT INT STREET, RIGHT ROUTE IN THE C 2100HE22069U1 FROM HIGHELA HIGHELATS TAX 2100HE2206601	STAXI RANK, TURN LEFT INTO R612 AND PROCI ) SOUTHERN FREEWAY, TURN LEFT INTO MOORI OLLOWS: ROAD TAXI RANK, RIGHT INTO CANBERRA ROAD E DIRECTION TO HIGHFLATS TAXI RANK. E 1 UP TO M4 THEN: LEFT INTO SMITH STREET O TO ETNA ROAD TAXI RANK, AND RETURN SUBST. JO48949 - HIGHFLATS TO PIETERMARITZBURG TS TAXI RANK, RIGHT INTO AND ALONG R612, TL RETURN TO R66 AND PROCEED TO PIETERMARI COMMERCIAL ROAD, RIGHT INTO LONGMARKE INTO BOSCHOFF STREET, RIGHT INTO LONGMARKE INTO ALONG THE SAME ROUTE. INTAKI RANK INTO ALONG R612 TO IXOPO, LEFT I RANK ALONG THE SAME ROUTE. INTO BOSCHOFF STREET TO UMZINTO	EED TO PARK RYN E ROAD AND PROC OR MC DONALD R R LEFT INTO MOOI ANTIALLY ALONG <sup>•</sup> JRN RIGHT INTO R JRN RIGHT INTO R ITZBURG, ENTERI T STREET, LEFT INTO C	IIE, LEFT INTO N2 AND PROCEED TO DURBAN, ENTERING DURBAN CEED TO RANK 100A IN SYDNEY ROAD AND RETURN TO HIGHFLATS ROAD, RIGHT INTO GALE STREET AND PROCEED AS PER ROUTE 1 RE ROAD, RIGHT INTO WARWICK AVENUE, LEFT INTO ETNA LANE THE SAME ROUTES TO HIGHFLATS. 56 AND PROCEED TO PORT SHEPSTONE ROAD TAXI RANK IN NG PIETERMARITZBURG ALONG RICHMOND ROAD, ALEXANDRA NTO OLD MARKET TAXI RANK AND RETURN ALONG LONGMARKET COMMERCIAL ROAD AND RETURN TO HIGHFLATS ALONG THE SAME
12.3 12.4 12.5 12.6	FROM HIGHFLA' ALONG THE (M4 TAXI RANK AS F FROM SYDNEY) IN THE OPPOSIT INBOUND ROUT SAME AS ROUT! AND PROCEED 2100HE2100H31 FROM HIGH FLA RICHMOND AND ROAD, LETT INT STREET, RIGHT ROUTE IN THE C 2100HE22069U1 FROM HIGHFLA' HIGHFLATS TAX 2100HE2206601 FROM HIGHFLA'	STAXI RANK, TURN LEFT INTO R612 AND PROCI ) SOUTHERN FREEWAY, TURN LEFT INTO MOORI OLLOWS: ROAD TAXI RANK, RIGHT INTO CANBERRA ROAD E DIRECTION TO HIGHFLATS TAXI RANK. E 1 UP TO M4 THEN: LEFT INTO SMITH STREET O TO ETNA ROAD TAXI RANK, AND RETURN SUBST. JO48949 - HIGHFLATS TO PIETERMARITZBURG TS TAXI RANK, RIGHT INTO AND ALONG R612, TL RETURN TO R66 AND PROCEED TO PIETERMARI COMMERCIAL ROAD, RIGHT INTO LONGMARKE INTO BOSCHOFF STREET, RIGHT INTO LONGMARKE INTO ALONG THE SAME ROUTE. INTAKI RANK INTO ALONG R612 TO IXOPO, LEFT I RANK ALONG THE SAME ROUTE. INTO BOSCHOFF STREET TO UMZINTO	EED TO PARK RYN E ROAD AND PROC OR MC DONALD R R LEFT INTO MOOI ANTIALLY ALONG <sup>•</sup> JRN RIGHT INTO R JRN RIGHT INTO R ITZBURG, ENTERI T STREET, LEFT INTO C	IIE, LEFT INTO N2 AND PROCEED TO DURBAN, ENTERING DURBAN CEED TO RANK 100A IN SYDNEY ROAD AND RETURN TO HIGHFLATS ROAD, RIGHT INTO GALE STREET AND PROCEED AS PER ROUTE 1 RE ROAD, RIGHT INTO WARWICK AVENUE, LEFT INTO ETNA LANE THE SAME ROUTES TO HIGHFLATS. 56 AND PROCEED TO PORT SHEPSTONE ROAD TAXI RANK IN NG PIETERMARITZBURG ALONG RICHMOND ROAD, ALEXANDRA NTO OLD MARKET TAXI RANK AND RETURN ALONG LONGMARKET COMMERCIAL ROAD AND RETURN TO HIGHFLATS ALONG THE SAME ET TO THE IXOPO TAXI RANK IN MAIN STREET AND RETURN TO

		<b>transport</b> Department: Transport Province of KwaZulu-Natal		GAZETTE LGKZNG10-2023-JUN REGION: ALL
1) 3)	Applicant: MP N ID NO. 44070554		2) 4)	Gazette Number: LGKZNG10-2023-JUN Applicant Address: P O BOX 1968 NEWCASTLE KWA-ZULU NATAL
5)	Existing Licence ID NO. NOT APP	e Holder: NOT APPLICABLE °LICABLE	6)	2940 Existing Licence Holder Address: NOT APPLICABLE
7) 9) 11)	Type of applicat Vehicle Type: M Region: AMAJU		8) 10)	Operating Licence Number: LGKZN0103000122 1 X 15 (SEATED) + 0 (STANDING)
12.1	FROM KWAHOF RIVERSIDE HOL SECTION 1 RAN PROCEED STRA STATION MADAI NEW TOWNSHII AND TURN RIGH LEFT AT KIRKLA SAME ROUTE TI TEXTILE INDUS' RIGHT AT ROBC PROCEED STRA STREET. TURN F	ISING AT FOUR WAY STOP PROCEED STRAIGHT VIA K PROCEED STRAIGHT TURN LEFT AT KWAMAVUSO NGHT TURN RIGHT AT EMBONGOLWENI CHURCH,VIA DENI AT ROBOT TURN RIGHT TO INGAGANE INTERSI 4 T KEYWAY MOTORS (MASTUKUSA) ROBOT PROCI IT INTO ALLEN STREET TO NEWCASTLE,VIA ARBOR ND STREET,TURN RIGHT AT VOORTREKKER STREE 0 MADADENI TOWNSHIP.TURN RIGHT AT KEYWAY M TRIES AND HEAVY ENGINEERING INDUSTRY),PROCE 17 VIA KARDBRO TESTING STATION,TURN RIGHT EN GHT,TURN RIGHT AT BP GARAGE AND BRADROWS	ND THE RIVERS METHODIST CH CORNER HOUS A BP GARAGE VI ECTION, TURN R EED STRAIGHT ' PARK TOWN HO T PROCEED STF IOTORS ROBOT IED STRAIGHT E TER HARDWICK FURTHERS, INTI	IDE PROCEED STRAIGHT ON ROAD BETWEEN SECTION 3 AND UIRCH VIA SECTION 1 CLINIC AND TAXI RANK, TURN RIGHT AT E PROCEED STRAIGHT TURN LEFT AT LUTHERAN CHURCH A AMAJUBA DISTRICT OFFICE IKHWEZI SECTION AND VIA SAPS IGHT AT THE ROBOT CROSSING INGAGANE RIVER VIA MATUKUSA VIA RAILWAY STATION KARBOCHEM, TURN LEFT ENTER ROAD N11 USES, PROCEED ON ALLEN STREET ENTER NEWCASTLE, TURN RAIGHT ACROSS TERMINUS STREET TAXI RANK RETURN WITH INTO ALBERT WESSWLS ROAD VIA EMABHODINI(NEWCASLE INGEN GARAGE VIA FOUR WAY STOP PROCEED STRAIGHT, TURN STREET, TURN LEFT AT KINGS HOTEL INTO HARDING STREET O ALLEN STREET PROCEED STRAIGHT, TURN LEFT AT KIRKLANDS ERMINUS STREET ENTER NEWCASTLE APPROVED TAXI RANK
12.2	FROM KWABES: AND 5), VIA WAI MAGISTRATES ( RAILWAY STATI STATION/NEWC STREET ENTER (ISCOR PTY LIT TURN RIGHT AT RIGHT PROCEE TURN RIGHT AT ENTER NEWCAS	L TO WALL SHOP, VIA SURGERY, VIA EZINCWADINI, DFFICE, VIA POLICE STATION, TURN RIGHT AT INGAG ON, VIA KABOCHEM, TURN LEFT OR ENTER N11 RC ASTLE HIGH SCHOOL, TURN LEFT AT KIRKLAND STR APPROVED NEWCASTLE TAXI RANK. RETURN WITH D, TURN OFF. TURN LEFT AT EMATSHENI AMHLOPHE T-JUNCTION, TURN LEFT AT ROBOT BEER WHOLES D ON ROAD, VIA SECTION 5, AMAJUBA COLLEGE, M I NGAGANE INTERSECTION. AT KEWWAY MOTORS ( ER ROAD 11 AND TURN RIGHT INTO ALLEN STREET	II, RIGHT AT RO. VIA MAZIBUYE T GANE INTERSEC DAD, TURN RIGH SAME ROUTE T E PROCEED STR ALE, ENTER RO. GISTRATES OF MATUKUSA) RO TO NEWCASTLE T AT VOORTREF	HT AT VOORTREKKER STREET PROCEED ACROSS TERMINUS O MADADENI TOWNSHIP OR FROM BESTER STOP T-DISJUNCTION VAIGHT VIA OLD KZT DEPOT, VIA WORLD OF PRAISE CHURCH, AD BETWEEN SECTION 2 EAST AND SECTION 5 WEST, TURN FICE AND POLICE STATION PROCEED TO INGAGANE T-JUNCTION, BOT PROCEED STRAIGHT VIA RAILWAY STATION KARBOCHEM, VIA ARBOR PARK TOWN HOUSES, PROCEED ON ALLEN STREET KREN STREET PROCEED ACROSS TERMINUS STREET ENTER
12.3	FROM N SECTIC CLINIC OR RIGH MUZIKAYISE JU BREWERY VIA V CENTRE. AT RO INGAGANE ROB ROAD. VIA LIGH LEFT AT KIRKLA	IT. TURN RIGHT ENTER M SECTION, TURN RIGHT AT NIOR PRIMARY, TURN RIGHT ENTER L SECTION STR TIRGINIA SUPERMARKET, VIA MADADENI LIGHT INDU BOT TURN RIGHT ENTER MAIN ROAD P483 FROM NO OT CROSS-OVER INGAGANE RIVER TURN LEFT AT K T AND TEXTILE INDUSTRIES EMABHODINI TO NEWC.	ECTION ENTER ROAD INTERSE AIGHT TURN LE ISTRIES, VIA BIN EWCASTLE TO O KEYWAY MOTOR ASTLE VIA PROT	ROAD FROM P1 STOP, VIA POST BOX, TURN LEFT AT STAFFORD CTION VIA DEDANGIFUNDE HIGH SCHOOL, TURN LEFT FT ON ROAD BETWEEN SECTION 7 AND SECTION 6 TO MADADENI DA HARDWARE MOYOMUHLE TAXI RANK AND COMMUNITY SIZWENI, BUFFALO FLATS AND UTRECHT TO NEWCASTLE AT S ROBOT INTO ASIPHEPHE ROAD ENTER ALBERT WESSELS TECTION SERVICE TURN RIGHT ALLEN STREET PROCEED TURN ROSS TERMINUS STREET, ENTER APPROVED NEWCASTLE TAXI
12.4	FROM R-SECTIC VIA ZENZELE SI AMAJUBA TECH SERVICE, TURN ASIPHEPHE RO, ALTERNATIVE F FROM EGESINI SCHOOL, TURN SUPERMARKET AMAJUBA TECH STRAIGHT, VIA PROTECTION SI	10PPING COMPLEX, VIA MADADENI HOSPITAL, TURN NOLOGY CENTRE, TURN LEFT ENTER SECTION 2, VI LEFT AT INGAGANE INTERSECTION ROBOT ROAD 4 4D, PROCEED STRAIGHT ENTER ALBERT WESSELS I SOUTE SECTION 7 R VIA KHULAKAHLE CRÈCHE, VIA MCEBO LEFT AT L POST OFFICE BOX, TURN LEFT AT HOUSS , VIA MADADENI HOSPITAL, TURN RIGHT AT ROAD IN NOLOGY, TURN LEFT, ENTER SECTION 2 ROAD, VIA KHWEZI STATION, TURN RIGHT AT ASIPHEPHE ROA ERVICES, TURN RIGHT, ENTER ALLEN STREET, PRO STREET, PROCEED ACROSS TERMINAL STREET, EN	N RIGHT AT INTE A AMAJUBA COI 83, VIA MATUKU ROAD, VIA EMAE WOLWAZI PRIM E L597, TURN RIG ITERSECTION, V AMAJUBA COLL D, ENTER ALBEF CEED STRAIGHT	ON AND SECTION 6, TURN LEFT RASTA PAZZA SHOP, STRAIGHT, IRSECTION, VIA CRIPPLE CENTRE AND VIA CIRCUIT OFFICE, VIA LECGE, VIA MAGISTRATES OFFICES AND MADADENI POLICE ISA NEW SETTLEMENT, AT AMATUKUSA ROBOT, TURN RIGHT INTO SHODINI TEXTILE AND LIGHT INDUSTRIES. ARY SCHOOL, TURN RIGHT AT MCEBOWOLWAZI PRIMARY GHT AT MAZULU HIGH SCHOOL, TURN LEFT AT ZENZELE TA CRIPPLE CENTRE, VIA EDUCATION CIRCUIT OFFICE, VIA EGE, VIA MAGISTRATES OFFICE AND SAPS STATION, PROCEED TT WESSELS ROAD, VIA AMABHODINI PROCEED STRAIGHT, VIA T, TURN LEFT AT KIRKLAND STREET, TURN RIGHT AT LE APPROVED TAXI RANK AND RETURN WITH SAME ROUTE TO
12.5	2202BR2100F50 LISTER FARWS THEKU RIVER/B AT MKHULUKHL TURN LEFT AT L ENTERPRISE, T MATERIAL SUPP NEWCASTLE TO ALBERT WESSE RIGHT INTO ALL	0057619 - MADADENI (LISTER FARM) TO NEWCASTLE IZANANI SCHOOL GRAVEL ROAD, VIA SIZAMOKUHLE UTHELEZI SHOP 1087, VIA HLONIPHANI REST ON THI ILU STORE, TURN RIGHT AT KUSAKUSA/SOMETHING OKOTHWAYO BRICK BLOCKS, TURN RIGHT AT EKH/ URR RIGHT AT MADADENI BREWERY VIA VIRGINIA S PLY STORE, STRAIGHT MOYOMUHLE TAXI RANK VIA I OSIZWENI UTRECHT- STRAIGHT ACROSS INGAGAN I SDRIVE OR STRAIGHT, VIA RAILWAY STATION KAR	PRIMARY, VIA F E RIGHT, ENTER XM SECTION, V AMDUZE LIQUOF UPERMARKET, V COMMUNITY CE IE RIVER ROBOT RBOCHEM OFF-F	AMILY PACK STORE, TURN RIGHT STRAIGHT, ACROSS THE P 1 SECTION (MTN ARIAL) BUHLEBOMSHADO SHOP, TURN LEFT 'IA EYAKHO COMPLEX GO STRAIGHT VIA EKUPHAKAMENI STORE, STORE L SECTION, VIA MADODA BUTCHERY AND CAFÉ VIA MADADENI LIGHT TEXTILE INDUSTRIES, VIA BINDA BUILDING 'NTRE. AT ROBOT TURN RIGHT ENTER MAIN ROAD FROM TO THE NEXT ROBOT VIA KEYWAY MOTORS, RETURN RIGHT TO TAMP, TURN LEFT ENTER N11 ABOUT 1 KILOMETER DRIVE TURN ET) TURN LEFT AT KIRKLAND STREET, TURN RIGHT AND DRIVE
12.6	2100F52207J510 FROM NEWCAS ACROSS TERMI PROCEED STRA TURN LEFT AT (	057625 - NEWCASTLE (MADADENI 6) TO VRYHEID TLE TAXI RANK AND FROM MADADENI SECTION 6 TC NUS STREET, INTO VOORTREKKER STREET, TURN L IGHT VIA ARBOR PARK SUBURBS, TURN LEFT ENTE	EFT AT KIRKLAN R N11 ROAD PR URN THE SAME	M NEWCASTLE TAXI RANK IN NEWCASTLE PROCEED STRAIGHT ND STREET, TURN RIGHT AT ALLAN STREET (MAIN STREET) OCEED STRAIGHT, TURN RIGHT INTO P483 PROCEED STRAIGHT ROAD TO CAVERN ROBOT, TURN LEFT AT ROBOT, ENTER P483 N ENTER R34 ROAD PROCEED.

2	Department: Transport	GAZETTE LGKZNG10-2023-JUN REGION: ALL
12.7	Province of KwaZulu-Natal 2100F52100BF10057627 - NEWCASTLE TO LADYSMITH. FROM NEWCASTLE APPROVED TAXI RANK PROCEED ACROSS TERMINUS STREET E TURN RIGHT ENTER ALLEN STREET, TURN RIGHT TO N11 JOIN CRAWCHAW STREET	ENTER VOORTREKKER STREET TURN LEFT AT KIRKLAND STREET,
12.8	WITH THE SAME ROUTE TO NEWCASTLE. 2100F522068T10057628 - NEWCASTLE TO PITERMARITZBURG. FROM NEWCASTLE APPROVED TAXI RANK PROCEED ACROSS TERMINUS STREET. STREET, TURN RIGHT ENTER ALLEN STREET, TURN LEFT TO N11, TURN LEFT TO HE INDUSTRIAL, TURN RIGHT TO COLENSO ROAD, TURN RIGHT TON3, TURN LEFT TO C PIETERMARITZBURG APPROVED TAXI RANK. RETURN WITH THE SAME ROUTE TO N	ENTER VOORTREKKER STREET, TURN LEFT TO KIRKLAND ELPMEKKAR ROAD, TURN RIGHT TO PETERS ROAD THROUGH HURCH STREET, TURN LEFT TO EAST STREET ENTER
12.9	2202BQ2100F500057632 - NEWCASTLE TAXI RANK. REI URN WITH THE SAME ROUTE TON 2202BQ2100F500057632 - NEWCASTLE TAXI RANK TO NEWCASTLE TOWNLANDS FROM TAXI RANK INTO TERMINUS STREET TURN LEFT AT VOORTREKKER STREET STREET, PROCEED STRAIGHT TURN RIGHT AT DRAKENSBURG DRIVE PROCEED ST TURN RIGHT INTO AMETHYST ROAD PROCEED STRAIGHT TURN RIGHT AT DRAKENS STRAIGHT VIA AMAJUBA LODGE, CHECKERS SHOPPING CENTRE, TURN RIGHT AT R RETURN WITH SAME ROUTE TO NEWCASTLE TAXI RANK.	TURN LEFT INTO KIRKLAND STREET, TURN LEFT INTO ALLEN RAIGHT, VIA MONTE VISTA, TURN LEFT INTO AQUAMARINE DRIVE, SBURG DRIVE, TURN LEFT INTO VICTORIA ROAD PROCEED
12.10	2100F522076i10057639 - NEWCASTLE TO NONGOMA MADADENI TO SECTION 6 IN NEWCASTLE TO NONGOMA. FROM MADADENI SECTION 6 PROCEED STRAIGHT TO CAVAN FARM ROBOT, TURN L UTRECHT, TURN RIGHT AT UTRECHT ROAD INTERSECTION ENTER R34 ROAD PROC RIVER ENTER R33 AND R34 TO VRYHEID PROCEED STRAIGHT AT CROSS ROADS BE STRAIGHT VIA BHEKUZULU TOWNSHIP ENTER R60 ROAD LOUWSBURG, PROCEED S ENTER R618 ROAD VIA NGOME FOREST, VIA BENEDICT HOSPITAL TO NONGOMA TO SAME ROUTE TO MADADENI SECTION 6 AND NEWCASTLE.	EED STRAIGHT VIA NHLAZADELO SCHOOL, TURN LEFT AT BLOOD FORE REACHING VRYHEID ON REACHING R34 ROAD PROCEED STRAIGHT VIA DRIEFONTEIN, VIA CORONATION, TURN RIGHT
12.11	2100F521005B10057640 - NEWCASTLE TO EMPANGENI. FROM MADADENI SECTION 6 AND NEWCASTLE TAXI RANK. FROM NEWCASTLE TAXI VOORTREKKER STREET, TURN LEFT AT KIRKLAND STREET, TURN RIGHT AT ALLEN LEFT INTO N11 ROAD PROCEED STRAIGHT TURN RIGHT TO P483 ROAD VIA BLAAUB INTERSECTION ENTER R34 ROAD PROCEED STRAIGHT TURN LEFT AT BLOODRIVEF BP GARAGE ON ROAD TO VRYHEID, TURN RIGHT AT CROSS ROADS BEFORE ENTEF STRAIGHT VIA MELMOTH, TURN LEFT AT ENKWALINI NDUNDULU AREA PROCEED S' BOXER SHOPPING CENTER RNTER 'AA' TAXI RANK EMPANGENI, RETURN SAME ROI	STREET PROCEED STRAIGHT VIA ARBOR PARK SUBURB, TURN OSCH OSIZWENI TO UTRECHT, TURN RIGHT AT UTRECHT ROAD & ENTER R33 ROAD AND R34 PROCEED STRAIGHT VIA STILWATER RING VRYHEID PROCEED ON R34 ROAD VIA VRYHEID PROCEED TRAIGHT ON R34 ENTER EMPANGENI MAIN ROAD TURN RIGHT AT
12.12	2100F52202BQ00057662 - NEWCASTLE TO NORMANDEEN	
	FROM NEWCASTLE TAXI RANK EXIT WITH TERMINUS STREET TURN LEFT WITH SUT LENNOXTON WITH ROAD P39 TO NORMANDIEN PICK AND DROP RETURNING USING	
12.13	2202BQ2207B500057663 - NEWCASTLE TO UTRECHT FROM NEWCASTLE TAXI RANK WITH VOORTREKKER STREET TURN LEFT TO 34 KIR LEFT TO JOIN N11 ROAD TURN RIGHT TO UTRECHT ROAD AND TURN LEFT TO UTRE SAME ROUTE.	
12.14	2100F521004P10057664 - NEWCASTLE TO DUNDEE.	
	FROM NEWCASTLE APPROVED TAXI RANK PROCEED ACROSS TERMINUS STREET, STREET, TURN RIGHT ENTER ALLEN STREET, PROCEED TURN LEFT TO N11 PROCE STRAIGHT VIA HUTTERNSPRUT TURN LEFT TO DUNDEE ENTER LANDMAN STREET SAME ROUTE TO NEWCASTLE.	ED STRAIGHT TURN LEFT TO R621 VIA NDH ENTER PROCEED
12.15	2202BR2100F500057612 - MADADENI (LIBRARY) TO NEWCASTLE FROM MADADENI LIBRARY AND COMMUNITY HALL, TURN LEFT INTO BEER WHOLES COLLEGE, MAGISTRATE OFFICE. OR FROM MADADENI LIBRARY, TURN RIGHT TO RC KWASBALI TAVERN (BETWEEN 2 AND 3), TURN LEFT METHODIST CHURCH, PROCEE STRAIGHT TO BP GARAGE, AMAJUBA DISTRICT MUNICIPALITY OFFICE, IKHWEZI SE INGAGANE ROAD INTERSECTION. TURN RIGHT AT THE ROBOT CROSSING INGAGAN (MATUKUSA) ROBOT PROCEED STRAIGHT TO RAILWAY STATION KARBOCHEM. TUR NEWCASTLE INTO ARBOR PARK TOWN HOUSES, PROCEED ON ALLEN STREET ENT AT VOORTREKKER STREET PROCEED ACROSS TERMINUS STREET ENTER APPROV MADADENI TOWNSHIP	AD INTERSECTION BETWEEN SECTION 2 AND 3, TURN LEFT TO D TO SECTION 1 CLINIC, KHUZANI SHOPPING CENTRE, PROCEED CTION/POLICE STATION, TURN RIGHT AT ROBOT, TURN RIGHT TO LE RIVER TO MATUKUSA NEW TOWNSHIP AT KEYWAY MOTORS IN LEFT ENTER ROAD N11 AND RIGHT INTO ALLEN STREET TO ER NEWCASTLE. TURN LEFT AT KIRKLAND STREET, TURN RIGHT
12.16	2202BR2100F500057613 - MADADENI (HIGH SCHOOL) TO NEWCASTLE FROM MADADENI HIGH SCHOOL, TURN RIGHT AT EMATSHENI AMHLOPHE TO ENYO BHEKUKUPHIWA RESTAURANT, LEFT AT EHASHINI STOP TO ST JOHN CHURCH, TUF TO KWASBALI TAVERN, TURN LEFT AT METHODIST CHURCH, TO CLINIC NO.1 AT SEI MUNICIPALITY OFFICE, INTO IKHWEZI SECTION, TO MADADENI POLICE STATION, TU ROBOT, ENTER ROAD 0483 FROM UTRECHT, OSIZWENI TO NEWCASTLE, TURN RIGH TURN ENTER RIGHT ALLEN STREET AT KEYWAY MOTORS PROCEED STRAIGHT, INT N11, TURN RIGHT AT ALLEN STREET TO NEWCASTLE, PROCEED ON ALLEN STREET VOORTREKKER STREET, PROCEED ACROSS TERMINUS STREET ENTER APPROVED MADADENI TOWNSHIP	IN RIGHT TOWARDS SHOPRITE CENTRE, RIGHT AT CLINIC NO.7, CTION 1 TO SECTION1, TURN LEFT AT BP GARAGE, TO AMAJUBA IRN RIGHT AT ROBOT, RIGHT AT INGAGANE INTERSECTION HT AT KEYWAY MOTORS TO EMABHODI, PROTECTION SERVICE 'O RAILWAY STATION, KARBOCHEM OFF-RAMP TURN LEFT ENTER , TURN LEFT AT KIRKLAND STREET, TURN RIGHT AT
	ALTERNATE: ROUTE STARTING POINT SAME AS ABOVE BUT AT KEYWAY MOTORS PROCEED STRAIGHT, ENTER N1, TURN RIGHT AT ALLEN STREET TO NEWCASTLE, PROCEED STRAIGHT STREET ENTER NEWCASTLE APPROVED TAXI RANK. RETURN SAME ROUTE TO MAD	INTO ARBOR PARK SUBURBS PROCEED ALONG TERMINUS
12.17	2202BR2100F500057615 - MADADENI TO NEWCASTLE (TEXTILE INDUSTRY) FROM ZENZELE SHOPPING CENTRE, TURN RIGHT AT MADADENI HOSPITAL, TURN L FOR DEAF, TURN LEFT CLINIC NO.5, SECTION5, VIA NTOBEKO L. P. SCHOOL, TURN I POLICE STATION, TURN RIGHT TO INGAGANE INTERSECTION, TURN RIGHT AT THE I TOWNSHIP, AT KEWAY MOTORS (MATUKUSA) ROBOT TURN RIGHT AT INTERSECTIC AT ROBOT, PROCEED. TURN LEFT AT CLINIC 3 SECTION 3 VIA KWASIBALI TAVERN, 1 OFFICE, VIA KHUZANI SHOPPING CENTER, LEFT AT BP GARAGE, VIA MAGISTRATE V MADADENI POLICE STATION ROBOT, PROCEED STRAIGHT TURN RIGHT INTO P483 F PROCEED STRAIGHT, TURN AT KEWAY MOTORS INTO ASIPHEPHE ROAD PROCEED TEXTILE INDUSTRIES OFFLOAD AND LOAD ALL AROUND TEXTILE INDUSTRIES OR R PROCEED TURN LEFT AT CLINIC 3 SECTION 3 VIA KWASBALI TAVERN, LEFT AT MET KHUZANI SHOPPING CENTER, LEFT AT BP GARAGE VIA MAGISTRATES OFFLOAD AND LOAD ALL AROUND TEXTILE INDUSTRIES OR R PROCEED TURN LEFT AT CLINIC 3 SECTION 3 VIA KWASBALI TAVERN, LEFT AT MET KHUZANI SHOPPING CENTER, LEFT AT BP GARAGE VIA MAGISTRATES OFFLOE VIA A	LEFT OR RIGHT AMAJUBA COLLEGE, VIA MAGISTRATE OFFICE, VIA ROBOT CROSSING INGAGANE RIVER, VIA MATUKUSA NEW ND BETWEEN 5 AND 2 TOWARDS BEER WHOLESALE, TURN LEFT FURN LEFT AT METHODIST, VIA SECTION I, VIA AMAJUBA DISTRICT 1/A AMAJUBA DISTRICT, VIA IKHWEZI SECTION, TURN RIGHT AT ROAD TO MATUKUSA NEW SETTLEMENT (PICK AND DROP) STRAIGHT ENTER ALBERT WESSELS DRIVE TO NEWCASTLE ETURN WITH SAME ROUTE TO MADADENI APPROVED TAXI RANK. HODIST, VIA SECTION 1, VIA AMAJUBA DISTRICT OFFICE, VIA MAJUBA DISTRICT VIA IKHWEZI SECTION, RIGHT AT MADADENI

		transport		GAZETTE
22		Department:		LGKZNG10-2023-JUN
		Transport <b>Province of KwaZulu-Natal</b>		REGION: ALL
	AND AND			
12.18	FROM BREWER TURN RIGHT AC STRAIGHT, TUR ROAD INTERSE VIA AMAJUBA TI OFFICE PROCEI VIA RAILWAY SI TOWN HOUSES	ROSS ROAD MOYOMUHLE TAXI RANK, TUR N LEFT ZENZELE SHOPPING CENTER AT SI CTION SHORT HOMES. VIA CRIPPLE CENTE ECHNOLOGY CENTRE, LEFT ENTER ROAD ED STRAIGHT TO INGAGANE RIVER, VIA MA TATION, KARBOCHEM, TURN LEFT ENTER R	(KWAMSIMANGO), TURN LEFT AT BREWER RN RIGHT AT KWADLAMINI CORNER HOUSE ECTION 5, PROCEED BETWEEN SECTIONS. EVIA EDUCATION (OFFICE CIRCUIT OFFIC FROM OLD KZT DEPOT, BEER WHOLESALE ,TUKUSA NEW TOWNSHIP. AT KEWAY MOT (OAS N11 AND RETURN RIGHT INTO ALLEN (CASTLE, TURN LEFT AT KIRKLAND STREE	RY, VIA ITHALA INDUSTRIAL SITE AT SECTION 6, E BETWEEN HOSPITAL AND SECTION 6, PROCEED AND MADADENI HOSPITAL. TURN RIGHT AT EP ROAD BETWEEN SECTION 5 OPENING VELD, IR, VIA AMAJUBA COLLEGE, VIA MAGISTRATE ORS (MATUKUSA) ROBOT PROCEED STRAIGHT ISTREET TO NEWCASTLE, VIA ARBOR PARK T, TURN RIGHT AT VOORTREKKER STREET, JTE TO MADADENI TOWNSHIP.
12.19	2202BR2202BR0	0057620 - MADADENI (JOBSTOWN / EMASC	ONDEZA) TO MADADENI	
	PRIMARY SCHO VIA ISCOR HOS PROCEED STRA MASONDEZA. A CLINIC, TURN R SECTION 1 TAX	OL, PROCEED ACROSS THEKU RIVIA MASK TEL (INGQAYI HOSTEL) PROCEED STRAIGH NIGHT TURN LEFT SHOPRITE CHECKERS EN LTERNAIVE ROUTE FROM KWAMDLALOSE ( IGHT AT ROAD INTERSECTION PROCEED S RANK VIA EKHUZANI, VIA EMBONGOLWEN ICEED STRAIGHT ENTER MAGISTRATE AND	RAAL PROCEED STRAIGHT, ENTER SECTI T TURN LEFT AT EMATSHENI AMHLOPHE, ITER CHECKERS APPROVED TAXI RANK O CORNER HOUSE PROCEED STRAIGHT VIA TRAIGHT VIA KWASIBALI TURN LEFT AT ME I, VIA BP GARAGE, VIA IKHWEZI SECTION, '	EFT JOBSTOWN SCHOOL AND ISIKHALISEZWE S. ON MADADENI, TURN RIGHT AT ISCOR HOSTEL, TURN RIGHT AT CORNER HOUSE KWAMDLALOSE FF-LOAD AND RETURN WITH SAME ROUTE TO CHECKERS SHOPPING CENTER, VIA SECTION 3 ETHODIST CHURCH PROCEED STRAIGHT VIA VIA MADADENI POLICE STATION AT THE ROBOT DFFLOAD. RETURN THE SAME ROUTE TO
12.20	FROM MADADE MUNICIPALITY ( METHODIST CH AT KWAMABOY) CLINIC, AND PR ZENZELE SHOP LEFT AT AMAZU ENTERPRISE, T UTRECHT VIA N STRAIGHT VIA ( RESTAURANT A POST OFFICE (( VIA LONG HOM DEPOT. ON THE VILAKAZI CORN	DFFICES. TURN RIGHT AT BP GARAGE PRO URCH. SECTIONS 1 PROCEED STRAIGHT A A. VIA EHASHINI STOP. VIA ST HOHN CHUR OPING CENTER, TURN RIGHT AND TURN LEF ILU HIGH SCHOOL, TURN RIGHT AT ROAD II URN RIGHT AT MADADENI BREWERY VIA M INE MILE STOP, VIA BLAAUBOSCH AREA, TI SHUBINFUNDO S. P. SCHOOL AND VIA XOL/ ND HLANGANANI SHOPPING CENTRE, PRO DSIZWENI) AND S.A.P.S. STATION, TURN LEI S: HOUSING, TURN RIGHT AT MATSHIEKETS THIRD ROAD FROM KHUZANI SHOPPING CENTRE, PRO	CEED STRAIGHT VIA IMBONGOLWENI CHU T FOUR WAY STOP ON ROAD BETWEEN RI CH, TURN RIGHT AT CHECKERS SHOPPING WHOLESALE DEPORT, VIA MAZIBUYE TES' T VIA MADADENI HOSPITAL ROAD BETWEEN NTERSECTION (ROAD BETWEEN SECTION OYOMUHLE TAXI RANK, TURN LEFT AT THI JURN RIGHT AT EMPANGENI, TURN LEFT EN NII HIGH SCHOOL. TURN RIGHT AT ROAD IN FT PROCEED STRAIGHT TO TOP TANK, TU SHENI SECTION, VIA KWA BOB SHOPPING ( SHENI SECTION, VIA KWA BOB SHOPPING ( ENTRE, TURN RIGHT VAN DTURN RIGHT ATNANYA STATION OSIZWENI, VAN TURN RIGHT AT ROAD	EN SECTION 6 AND MADADENI HOSPITAL, TURN 6 AND SECTION7), VIA MADDA SHOPPING E ROBOT ENTER ROAD TO OSIZWENI AND VITER OSIZWENI TOWNSHIP (SOUTH), PROCEED SSHU STOP. TURN LET AT MPHAZIMA ITERSECTION VIA OSIZWENI BUSINESS ARE, VIA RN LEFT KWAMBHOKO (SAND SUPLY DEPORT) CENTRE, AND MASKOPHASINI, TURN LEFT AT SHOPPING CENTER, TURN RIGHT AT KWA Y.V. LIQUOR STORE. PROCEED STRAIGHT VIA
12.21		0057623 - NEWCASTLE TO NEWCASTLE (IM		
	STREET, VIA PIO PROCEED VIA C CHEMSFORD R CHEMPSFORD F SAME ROAD R6	CK N PAY SHOPPING CENTRE, PROCEED S CALTEX GARAGE (PETROL), VIA RICHVIEW ( DAD, VIA FARMERS ASSOCIATION AUCTION ROAD, PROCEED STRAIGHT. AT CHEMPSFC	IRAIGHT VIA CAPRICORNA HOTEL, ENTER IVIC HALL, VIA BABS SCRAP YARD, VIA NC I SALE, TURN RIGHT TO ROAD D502 TO EK IND DAM, TURN RIGHT INTO ROAD R621 TC WATER WORKS. RETURN WITH THE SAME	THERLAND STREET, TURN RIGHT AT SCOTTS BOUNDARY STREET AT LENOXTON TOWNSHIP, CANDU COMBINED SCHOOL, TURN LEFT AT USENI YOUTH DEVELOPMENT CENTRE, ENTER D BAHLOKAZI HIGH SCHOOL. RETURN WITH THE ROUTE FROM GIJIMA SCHOOL R621, TURN NK.
12.22	FROM APPROVE KIRKLAND STRE INTO P483 ROAI BLOOD RIVER P	D VIA OSIZWENI TO UTRECHT, TURN RIGHT	EED STRAIGHT, VIA ARBOR PARK SUBURB. AT UTRECHT ROAD INTERSECTION ENTEI ITER P54 ROAD TO NQUTHU, TURN LEFT A	. TURN LEFT ENTER N11 ROAD, TURN RIGHT R ROAD R34 ROAD. PROCEED STRAIGHT AT T KWAGRACE SHOPPING CENTRE PROCEED
12.23	FROM APPROVE KIRKLAND STRE RIGHT INTO P48	3 ROAD VIA OSIZWENI ROAD TO UTRECHT R CROSSROAD PROCEED ACROSS R33 RC	EED STRAIGHT, VIA ARBOR PARK SUBURB, , TURN RIGHT AT UTRECHT ROAD INTERSE	D VOORTREKKER STREET, TURN LEFT AT , TURN LEFT ENTER N11 ROAD THEN TURN ECTION ENTER R34 ROAD. PROCEED STRAIGHT VED TAXI RANK DESTINATION, RETURN SAME
12.24	FROM NEWCAS KIRKLAND STRE STRAIGHT, TUR STRAIGHT, TUR PROCEED STRA	EET, TURN RIGHT AT ALLEN STREET PROCI N RIGHT INTO P483 VIA OSIZWENI TO UTRE N LEFT AT BLOOD RIVER ENTER R33 ROAD	DSS TERMINUS STREET INTO VOORTREKK EED STRAIGHT VIA ARBOR PARK SUBURB, ECHT, TURN RIGHT AT UTRECHT ROAD INT AND R34 PROCEED STRAIGHT TO VRYHE!	ERSECTION ENTER R34 ROAD PROCEED
12.25	FROM NEWCAS (MAIN STREET) OSIZWENI, UTRI INTERSECTION PROCEED ON R	PROCEED STRAIGHT TO ARBOR PARK SUE ECHT TURN RIGHT AT UTRECHT ROAD INTI ENTER R33 AND R34 PROCEED STRAIGHT	IURB TURN LEFT ENTER N11 ROAD, PROCI ERSECTION ENTER R34 ROAD PROCEED S TO STILWATER BP GARAGE TURN RIGHT A OAD TO LOUWSBURG TURN LEFT AT ROA	TRAIGHT TURN LEFT AT BLOODRIVER ROAD AT CROSS ROAD BEFORE REACHING VRYHEID D INTERSECTION ENTER R66 ROAD TO MAGUDU,
12.26	FROM NEWCAS ALLEN STREET R621 ROAD TO S	PROCEED STRAIGHT TO ARBOR PARK SUI	BURB, TURN RIGHT INTO N11 ROAD PROCE	URN LEFT KIRKLAND STREET, TURN RIGHT INTO EED STRAIGHT TO BALLENGICH TURN LEFT INTO WN TURN LEFT TO DANNHAUSER APPROVED

		transport Department: Transport Province of KwaZulu-Nat	al	GAZETTE LGKZNG10-2023-JUN REGION: ALL
12.27	FROM KWAHOFI RIVERSIDE HOU SECTION 1 RANN PROCEED STRA STATION MADAI STATION MATUH LEFT ENTER RO ENTER NEWCAS	SING AT FOUR WAY STOP PROCEEL K PROCEED STRAIGHT, TURN LEFT J IGHT, TURN RIGHT EMBONGOLWEN DENI AT ROBOT, TURN RIGHT TO IN KUSA NEW TOWNSHIP AT KEYWAY M AD N11 AND TURN RIGHT INTO ALLE	MENT HOUSING AND THE RIVERSIDE PROCEED STI D STRAIGHT VIA METHODIST CHURCH VIA SECTION AT KWAMAVUSO CORNER HOUSE PROCEED STRAI II CHURCH, VIA BP GARAGE, VIA AMAJUBA DISTRIC JAGANE INTERSECTION, TURN RIGHT AT THE ROB MOTORS (MATUKUSA) ROBOT PROCEED STRAIGHT EN STREET TO NEWCASTLE, VIA ARBOR PARK TOW EET, TURN RIGHT AT VOORTREKKER STREET PROC	I 1 CLINIC AND TAXI RANK, TURN RIGHT AT GHT, TURN LEFT AT LUTHERAN CHURCH T OFFICE IKHWEZI SECTION AND VIA SAPS OT CROSSING INGAGANE RIVER VIA RAILWAY VIA RAILWAY STATION KARBOCHEM, TURN NI HOUSES, PROCEED ON ALLEN STREET
	ENGINEERING II KARDBRO TEST TURN RIGHT AT RIGHT INTO VOO	NDUSTRY. PROCEED STRAIGHT VIA ING STATION, TURN RIGHT ENTER H BP GARAGE AND BRAD LOWS FURN	BERT WESSELS ROAD VIA EMABHODINI NEWCASTL ENGINE GARAGE. VIA FOUR WAY STOP PROCEED HARDWICK STREET, TURN LEFT AT KINGS HOTEL IN HISHERS, INTO ALLEN STREET PROCEED STRAIGHT ANGHT ACROSS TERMINUS STREET ENTER NEWCA	STRAIGHT, TURN RIGHT AT ROBOT VIA ITO HARDING STREET PROCEED STRAIGHT, I, TURN LEFT AT KIRKLAND STREET, TURN
12.28	FROM MADADEN STREET, RIGHT MM1 STREET, PI PASSENGERS, F MANGOSUTHU E MDLALOSE STR MANDELA ROAD	TO MP 1, PICK AND DROP, RIGHT TO ICK UP PASSENGERS, RIGHT TO MA RIGHT TO UNNAMED STREET, PICK L 3UTHELEZI ROAD, LEFT TO PRINCE S EET, LEFT TO AMAJUBA ROAD, PASS	BHUNGANE ROAD PROCEED TO MBALENHLE TRAD D MP1 STREET, PICK AND DROP, LEFT TO UNNAMED D 9(NKOSI MMJ NGUBANE), PICK UP PASSENGERS PASSENGERS, LEFT TO MR15 STREET, PICK UP SHINGANGE ROAD, PICK UP PASSENGERS, RIGHT S BP PETROL STATION, PASS AMAJUBA DISTRICT M KUZA, PICK AND DROP, LEFT TO N11, RIGHT TO ALI	D STREET, PICK UP PASSENGERS, RIGHT TO , RIGHT TO UNNAMED STREET PICK UP PASSENGERS, RIGHT TO APARINCE TO NKOSI BHAMBATHA ROAD, LEFT TO DR. F /UNICIPALITY OFFICES, RIGHT TO DR.

		<b>transport</b> Department: Transport Province of KwaZulu-Natal		GAZETTE LGKZNG10-2023-JUN REGION: ALL
1)	Application Nun	<b>iber:</b> APP0157307	2)	Gazette Number: LGKZNG10-2023-JUN
3)	Applicant: SE N. ID NO. 65120500 Association: UM		4)	Applicant Address: P O BOX 290 CREIGHTON 3263
5)	Existing Licence ID NO. 60022158	e Holder: VM NJILO 75089	6)	Existing Licence Holder Address: P O BOX 290 CREIGHTON KWAZULU NATAL 3263
7)	Type of applicat	ion: RENEWAL AND DECEASED TRANSFER	8)	Operating Licence Number: LGKZN0503000292
9)	Vehicle Type: M	INIBUS	10)	1 X 15 (SEATED) + 0 (STANDING)
11)	Region: HARRY	GWALA		
12.1	PROCEED AND F	PASS MALENE SAW MILL PROCEED AND CROSS NGWANG CROSS UMZIMKULU BRIDGE PROCEED PASS MONDI, CREIC CEED AND PASS NCOMANI HIGH SCHOOL PROCEED AND T	WANE BR GHTON PF	XI RANK FROM UMZIMKULU RIVERSIDE TAXI RANK JOIN T& ROAD IDGE PROCEED AND PASS SANYONGWANA HIGH SCHOOL ROCEED TURN RIGHT JOIN T52 PROCEED AND PASS MAHEHLE HT TO JOIN R56 AND TURN RIGHT TO UMZIMKULU TAXI RANK AND
12.2	MALENGE SAW UMZIMKULU BRI AND PASS TREA	MILL PROCEED AND CROSS NGWANGWANE BRIDGE PROC DGE PROCEED AND PASS MONDI PROCEED AND PASS CR	CEED AND REIGHTON	MZIMKULU RIVERS TAXI RANK JOIN T8 ROAD PROCEED AND PASS PASS SONYONGWANA HIGH SCHOOL PROCEED AND CROSS I PROCEED AND PASS MEALIES FACTORY JOIN R612 PROCEED ROCEED AND TURN RIGHT JOIN MARGARET ROAD AND TURN K-UPS AND DROP-OFFS ALONG THE WAY.
12.3	ROAD PROCEED	AND PASS CREIGHTON PROCEED AND JOIN R612 PROCE	ED AND J	RITZBURG FROM UMZIMKULU RIVERSIDE TAXI RANK JOIN T8 IOIN R56 PROCEED AND PASS RICHMOND PROCEED AND JOIN T TURN RIGHT JOIN LANGALIBALELE STREET TURN LEFT JOIN N THE SAME ROUTE.
12.4	FROM UMZIMKH PROCEED TURN VILLIERS PLAZA THERE ARE DRO JOIN HARROW F STREET, TRUMF PILISO STREET	LEFT JOIN N3 PASS MOOI RIVER PASS TUGELA TOLL PLA PROCEED AND PASS GROOTVLEI PROCEED AND PASS DE DP-OFFS PROCEED AND JOIN N3 PROCEED AND TURN LEF COAD THROUGH COMMISSIONER STREET PROCEED AND STREET TURN RIGHT TO (WEST GATE) SELBY, MARTIN ST	ZA PROCI E HOEK T T JOIN M TURN RIG TREET. TH FS PROCE	T PROCEED DONNYBROOK TURN RIGHT JOIN R617 PASS BULWER EED PASS VAN RENEEN, MONTROSE HARRISMITH, WARDEN, OLL PLAZA HEIDELBERG TURN LEFT TO VOLSOORUS TAXI RANK. 2 TURN LEFT TO CITY DEEP. THERE ARE DROP-OFFS PROCEED HT JOIN RISSIK STREET PROCEED TURN RIGHT JOIN DE VILLIERS IERE ARE DROP-OFFS PROCEED AND TURN LEFT JOIN MTEMI EED TURN LEFT JOIN RISSIK STREET PROCEED TURN RIGHT JOIN LEFT TO JOHANNESBURG PARK CITY RANK.

3	bepartment: Transport		GAZETTE LGKZNG10-2023-JUN
	Province of KwaZulu-Natal		REGION: ALL
1)	Application Number: APP0157335	2)	Gazette Number: LGKZNG10-2023-JUN
3)	Applicant: FL BUTHELEZI ID NO. 5311250380082 Association: VRYHEID TAXI ASSOCIATION	4)	Applicant Address: P.O BOX 1548 VRYHEID
5)	Existing Licence Holder: NOT APPLICABLE ID NO. NOT APPLICABLE	6)	3310 Existing Licence Holder Address: NOT APPLICABLE
7)	Type of application: NEW OPERATING LICENCE	8)	Operating Licence Number: LGKZN0803001144
<b>)</b> )	Vehicle Type: MINIBUS	10)	1 X 15 (SEATED) + 0 (STANDING)
11)	Region: ZULULAND		
12.1	2207J52100FK10047693 - VRYHEID PLAZA TAXI RANK TO NONGOMA		
	FROM VRYHEID PLAZA TAXI RANK INTO STRETCH CRESCENT ROAD R618, PASS NGOME POLICE STATION THEN TURN RIGHT INTO R66, ROUTE		
2.2	2100M12206YW10047695 - VRYHEID PLAZA TAXI RANK TO MAHLABA	THINI	
	FROM PLAZA TAXI RANK INTO CHURCH STREET, INTO R34 CONTINU TURN RIGHT INTO MAHLABATHINI THEN PROCEED TO MASHONA TA		
2.3	2100M121005B10047696 - VRYHEID PLAZA TAXI RANK TO EMPANGEN		
	FROM VRYHEID PLAZA TAXI RANK IN VRYHEID INTO STRETCH CRES ROAD, PASS MELMOTH TURN LEFT TO NKWALINI, CONTINUE THE SA RETURN JOURNEY: SAME AS FORWARD JOURNEY.		
12.4	2100M12206LS10047697 - VRYHEID PLAZA TAXI RANK TO DURBAN		
	FROM VRYHEID PLAZA TAXI RANK LEFT INTO EAST STREET INTO R PASS GINGINDLOVU TILL JOIN N2 PROCEED ALONG N2, PASS BALLI AND TURN RIGHT INTO LEOPARD STREET THEN JOIN BEREA ROAD, INTO UMGENI ROAD AGAIN INTO NEW DURBAN STATION TAXI RANK RETURN JOURNEY: SAME AS FORWARD JOURNEY	TO THEN CONT CONTINUE INT	TINUE ALONG THE COAST THEN TURN LEFT INTO UMGENI ROAD
2.5	2100M12100HB10047698 - VRYHEID PLAZA TO PONGOLA		
	FROM VRYHEID PLAZA TAXI RANK INTO STRETCH CRESCENT, TURN R69 THEN TURN LEFT INTO N2 AND PROCEED UNTIL REACHING POI		
	RETURN JOURNEY: SAME AS FORWARD.		
12.6	2100M12207J810047699 - VRYHEID PLAZA TO PAULPIETTERSBURG.		
	FROM VRYHEID PLAZA TAXI RANK INTO STRETCH CRESCENT ROAD AND TURN RIGHT INTO PAULPIETTERSBURG TAXI RANK.	), TURN LEFT IN	ITO R69, TURN LEFT INTO P34/4, CONTINUE WITH THE SAME ROAD
	RETURN.		
	FROM VRYHEID PLAZA TAXI RANK, INTO CHURCH STREET, TURN RI TURN RIGHT INTO PAULPIETTERSBURG TAXI RANK AND RETURN. RETURN JOURNEY: SAME AS FORWARD JOURNEY.	GHT INTO EMM	ET STREET, JOIN R33, CONTINUE WITH THE SAME ROAD AND
12.7	2100M121004P10047700 - VRYHEID PLAZA TAXI RANK TO DUNDEE.		
	FROM VRYHEID PLAZA TAXI RANK, TURN RIGHT INTO CHURCH STRI ALONG R33, TURN RIGHT INTO DUNDEE TAXI RANK AND RETURN.	EET, CONTINUE	E ALONG CHURCH STREET, JOIN R34 BECOMING R33, INTO AND
	RETURN JOURNEY: SAME AS FORWARD JOURNEY.		
12.8	2100M12100F510047694 - VRYHEID PLAZA TAXI RANK TO NEWCASTL		
	FROM VRYHEID TAXI RANK INTO CHURCH STREET, INTO R33 TURN F RIGHT AND JOINING ALLEN STREET, PROCEED INTO NEWCASTLE T		
2.9	RETURN JOURNEY: SAME AS FORWARD JOURNEY. 2207J52207J500048193 - CONDITIONS:		
12.9	2207/3522073500048193 - CONDITIONS: 1. PASSENGERS MAY BE PICKED UP AND / OR SET DOWN ONLY AT I 2.ON THE IN BOUND TRIP DURBAN, NO PASSENGERS MAY BE PICKE STATION TAXI RANK.		
	3.0N THE RETURN TRIP TO VRYHEID, NO PASSENGERS MAY BE SE 4.ENTRY OR RANKING ON PRIVATE PROPERTY IS NOT PERMITTED V SUPPLIED TO THE BOARD.	WITHOUT WRIT	TEN PERMISSION OF THE LANDLORD, A COPY OF WHICH MUST BE
	5.WITHOUT HAVING ENTERED INTO AN AGREEMENT WITH OTHER C ACT 22 OF 2000, THE PICKING UP OR SETTING DOWN OF PASSENGE BE SUPPLIED TO THE BOARD.	ERS ON SUCH F	ROUTE IS NOT PERMITTED. A COPY OF SUCH AGREEMENT MUST
	<ol> <li>RANK PERMITS ARE REQUIRED FOR ALL RANKS, IN PARTICULAR</li> <li>PICKING UP OR SETTING DOWN OF PASSENGERS ONLY PERMITTI</li> </ol>		

		<b>transport</b> Department: Transport Province of KwaZulu-Natal		GAZETTE LGKZNG10-2023-JUN REGION: ALL
1)	Application Nur	nber: APP0157362	2)	Gazette Number: LGKZNG10-2023-JUN
3)	Applicant: NW N ID NO. 52022602 Association: IN		4)	Applicant Address: P.O BOX 1459 DUNDEE 3000
5)	Existing Licence ID NO. 46092252	e Holder: BH MSIBI 211089	6)	Existing Licence Holder Address: P O BOX 1459 DUNDEE KWAZULU-NATAL
				3000
7)		tion: RENEWAL AND DECEASED TRANSFER	8)	Operating Licence Number: LGKZN0103001030
9)	Vehicle Type: M		10)	1 X 13 (SEATED) + 0 (STANDING)
11) 12.1	Region: AMAJU			
12.1		0054548 - DANNHAUSER TO DUNDEE JSER TAXI RANK PASS STEELDRIFT ROAD PASS HATTIN	IGSPRUIT E	ENTER DUNDEE ON KARELS ROAD TO DUNDEE TAXI RANK AND
12.2			N LEFT PAS	SS HILLTOP FARM TURN LEFT PASS ANNIEVILLE T-JUNCTION
12.3	FROM DANNHA	0054551 - DANNHAUSER TO NEWCASTLE JSER TAXI PROCEED ENTER N11, TURN RIGHT PASS BA I RANK AND RETURN.	LLENGEICH	H PASS KILBARCHEN TURN LEFT, PROCEED ENTER ON ALLEN
12.4	FROM DANNHA	10054553 - DANNHAUSER TO LADYSMITH JSER TAXI RANK PROCEED ON MARIE STREET TO N11 T RN LEFT TO TAXI RANK AND RETURN.	URN LEFT	PASS SUNSET HOTEL PASS BLATBACK ENTER LADYSMITH ON
12.5	FROM DANNHAI	TER N11, TURN LEFT PASS COLENSO PASS ESTCOURT	ON ULTRA	ASS BLATBACK LUFORE ENTER LADYSMITH TURN LEFT PROCEED CITY PASS MOOIRIVER PASS TOLLGATE PASS ALBERT STREET TO WORBAN STATION TAXI RANK AND RETURN.
12.6		0054556 - NYANYADU TO DUNDEE DU TAXI RANK TO DUNDEE PASS SHONGWE NEW MINE I	ENTERS DU	INDEE WILSONS STREET TO TAXI RANK.
12.7		0054580 - DANNHAUSER TO VRYHEID JSER PASSES DUNDEE, PASS TAY SIDE, STRAIGHT TO \	/RYHEID TA	AXI RANK AND RETURN.
12.8	FROM KILKILLIE	)0054582 - KILKILLIE TO DANNHAUSER PASS ANNIVILLE, PASS HILLTOP, TURN RIGHT TO ENTE D RETURN ALONG THE SAME ROUTE.	R MAIN RA	OD TO DANNHAUSER, TURN LEFT TO DANNHAUSER STRAIGHT TO
12.9	2202BQ2202BQ0	00054585 - CHARTER SERVICE.		
				PICKING UP OR SETTING DOWN OF PASSENGERS EN ROUTE.

		<b>transport</b> Department: Transport Province of KwaZulu-Natal		GAZETTE LGKZNG10-2023-JUN REGION: ALL
1)	Application Nun	nber: APP0157365	2)	Gazette Number: LGKZNG10-2023-JUN
3)	Applicant: NW M ID NO. 52022602 Association: INT		4)	Applicant Address: P.O BOX 1459 DUNDEE 3000
5)	Existing Licence ID NO. 46092252	e <b>Holder:</b> BH MSIBI 211089	6)	Existing Licence Holder Address: P O BOX 1459 DUNDEE KWAZULU-NATAL
7)	Type of applicat	ion: DECEASED TRANSFER AND NEW OPERATING	8)	3000 Operating Licence Number: LGKZN0103000999
9)	Vehicle Type: M	INIBUS	10)	1 X 15 (SEATED) + 0 (STANDING)
11)	Region: AMAJU	BA	,	
12.1		0054548 - DANNHAUSER TO DUNDEE JSER TAXI RANK PASS STEELDRIFT ROAD PASS HATTINGS	PRUIT E	ENTER DUNDEE ON KARELS ROAD TO DUNDEE TAXI RANK AND
12.2			EFT PAS	SS HILLTOP FARM TURN LEFT PASS ANNIEVILLE T-JUNCTION
12.3	FROM DANNHAU	0054551 - DANNHAUSER TO NEWCASTLE JSER TAXI PROCEED ENTER N11, TURN RIGHT PASS BALLE I RANK AND RETURN.	NGEICH	H PASS KILBARCHEN TURN LEFT, PROCEED ENTER ON ALLEN
12.4	FROM DANNHAU	0054553 - DANNHAUSER TO LADYSMITH JSER TAXI RANK PROCEED ON MARIE STREET TO N11 TUR RN LEFT TO TAXI RANK AND RETURN.	N LEFT	PASS SUNSET HOTEL PASS BLATBACK ENTER LADYSMITH ON
12.5	FROM DANNHAU TO PIETERS EN	TER N11, TURN LEFT PASS COLENSO PASS ESTCOURT ON	ULTRA	ASS BLATBACK LUFORE ENTER LADYSMITH TURN LEFT PROCEED CITY PASS MOOIRIVER PASS TOLLGATE PASS ALBERT STREET TO WORBAN STATION TAXI RANK AND RETURN.
12.6		0054556 - NYANYADU TO DUNDEE DU TAXI RANK TO DUNDEE PASS SHONGWE NEW MINE ENT	ERS DU	INDEE WILSONS STREET TO TAXI RANK.
12.7		)054580 - DANNHAUSER TO VRYHEID JSER PASSES DUNDEE, PASS TAY SIDE, STRAIGHT TO VRY	HEID TA	AXI RANK AND RETURN.
12.8	FROM KILKILLIE	0054582 - KILKILLIE TO DANNHAUSER PASS ANNIVILLE, PASS HILLTOP, TURN RIGHT TO ENTER N ) RETURN ALONG THE SAME ROUTE.	1AIN RA	OD TO DANNHAUSER, TURN LEFT TO DANNHAUSER STRAIGHT TO

		<b>transport</b> Department: Transport		GAZETTE LGKZNG10-2023-JUN REGION: ALL	
	1999.00.002 SNOT	Province of KwaZulu-Natal			
1)		ber: APP0157366	2)	Gazette Number: LGKZNG10-2023-JUN	
3)	Applicant: LN ZA ID NO. 88122556 Association: GR		4)	Applicant Address: P O BOX 1276 GREYTOWN 3250	
5)	Existing Licence ID NO. NOT APPI	Holder: NOT APPLICABLE LICABLE	6)	Existing Licence Holder Address: NOT APPLICABLE	
7)	Type of applicati	on: NEW OPERATING LICENCE	8)	Operating Licence Number: NOTAVAILABLE	
9) 11)	Vehicle Type: MI Region: UMGUN		10)	1 X 15 (SEATED) + 0 (STANDING)	
12.1	21006S21004R10	054506 - GREYTOWN TO DURBAN			
	JUMP THE ROBO ALICE RANK NO.2 SERGEANT STRE	IT, OFFLOADING PASSENGERS, CONTINUE, TU 22, OFFLOADING AND LOADING PASSENGERS EET RANK.	JRN RIGHT TO LEOPO	ARITZBURG, TURN LEFT TO M13A TO PINETOWN, JOIN CITY M.31, JLD STREET, TURN LEFT M.13, JOIN N3, PROCEED ALONG TO STREET, TURN RIGHT AGAIN TO JOIN N3 TO GREYTOWN,	
12.2		054527 - GREYTOWN TO STANGER			
	AND LOADING PA	ASSENGERS IN STANGER TAXI RANK, RETURN	NTO DURBAN STREE	T, PROCEED ALONG TO R74, DIRECT TO STANGER, OFFLOADING (I RANK, WITH SAME ROUTE	
12.3	2202C72202C700054521 - APPROVED TAXI RANK IN GREYTOWN TO APPROVED TAXI RANK IN DALTON DESCRIPTION: FROM TAXI RANK IN GREYTOWN, PROCEED ALONG SARGEANT STREET, TURN LEFT INTO SHEPSTONE STREET, PROCEED ALONG THE ROUTE, JOIN R33, PASS SEVEN OAKS, ALONG R33, TURN LEFT INTO DALTON 63, JOIN R614, TURN RIGHT TO R614 TO DALTON TAXI RANK, OFFLOADING AND LOADING PASSENGERS, RETURN TO R614 TO NEW HANOVER, OFFLOADING PASSENGERS ONLY, RETURN TO R33 TO GREYTOWN, SARGEANT STREET TAXI RANK.				
12.4	2202C72202C700	054523 - GREYTOWN TO SHANE			
	FROM TAXI RANK IN GREYTOWN, BELL STREET, TURN RIGHT TO DURBAN STREET, CONTINUE ALONG TO R74, PROCEED ALONG R74, TURN RIGHT TO D518, PASS AHRENS, OFFLOADING AND LOADING PASSENGERS, TURN RIGHT TO D518, CONTINUE TO D518, TURN LEFT D518, OFFLOADING PASSENGERS, RETURN TO GREYTOWN, SARGEANT STREET TAXI RANK WITH SAME ROUTE				
12.5	2202C72202C700	054524 - GREYTOWN TO UPPER MVOTI			
		33, TURN RIGHT TO UPPER MVOTI WITH R33,		TO SHEPSTONE STREET, ALONG THE ROUTE, JOIN R33, ALONG DADING TO RETURN TO SARGEANT STREET TAXI RANK IN	
12.6	2202C72202C700	054526 - GREYTOWN TO WEENEN			
12.7	FROM TAXI RANK IN GREYTOWN, BELL STREET, TURN LEFT INTO DURBAN STREET, PROCEED ALONG TO R74, PASS MUDEN, CONTINUE R74 TO WEENEN TAXI RANK, OFFLOADING AND LOADING PASSENGERS, RETURN TO SARGEANT STREET, GREYTOWN TAXI RANK WITH SAME ROUTE 2202C72202C700054529 - GREYTOWN TO MATIMATOLO				
	FROM TAXI RANK	( IN GREYTOWN, BELL STREET, TURN RIGHT		ALONG TO R74 ALONG TO TURN RIGHT D518, JOIN AND TURN URN TO GREYTOWN, SARGEANT STREET TAXI RANK WITH SAME	
12.8	2202C72202EN10054514 - GREYTOWN TO ESTCOURT FROM APPROVED TAXI RANK IN GREYTOWN TO APPROVED TAXI RANK IN ESTCOURT DESCRIPTION: FROM TAXI RANK IN GREYTOWN, BELL STREET, TURN LEFT INTO DURBAN STREET, PROCEED ALONG, OFFLOADING AND LOADING PASSENGERS ALONG THE ROUTE, TURN RIGHT INTO R103 ROAD, PASS MOOLRIVER, OFFLOADING AND LOADING ALONG TO R103, CONTINUE TO ESTCOURT, JOIN LORM STREET, TURN RIGHT TO DRUMMON STREET, TURN RIGHT TO CONNOR STREET, TURN LEFT INTO ALEXANDRA STREET, INTO RANK, OFFLOADING AND LOADING PASSENGERS. RETURN THE SAME ROUTE TO GREYTOWN. SARGEANT STREET TAXI RANK.				
12.9	2202C722068T100 PIETERMARITZB		APPROVED TAXI RAI	NK IN GREYTOWN TO APPROVED TAXI RANK IN	
	OAKS, LOADING	AND OFFLOADING PASSENGERS ONLY, CONT URG, JOIN CHURCH STREET TO MARKET SQU	INUE TO MPOLWENI, ARE, OFFLOADING P	STRET, PROCEED ALONG THE ROUTE TO JOIN R33, PASS SEVEN OFFLOADING ONLY, CONTINUE ALONG THE R33 TO ASSENGERS, RETURN TO MASUKWANA TAXI RANK, DORPSPRUIT ADING PASSENGERS TO GREYTOWN, SARGEANT STREET TAXI	
12.10	2202C722071T100	054528 - GREYTOWN TO ESHOWE			
		( IN GREYTOWN, BELL STREET, TURN LEFT IN ONG R74 TO ESHOWE TAXI RANK AND RETUR		, PROCEED ALONG TO R74, CONTINUE TO R74, PASS XI RANK ALONG THE SAME ROUTE.	
12.11	2202C72207KA00	054525 - GREYTOWN TO KRANSKOP			
	LOADING PASSE	K IN GREYTOWN, BELL STREET, TURN RIGHT I NGERS, CONTINUE ALONG WITH R74, TURN L HE SAME ROUTE TO SERGEANT STREET TAXI	EFT AGAIN TO KRAN	T, PROCEED ALONG TO R74, PASS AHRENS, OFFLOADING AND SKOP TAXI RANK, OFFLOADING AND LOADING PASSENGERS,	

		<b>transport</b> Department: Transport Province of KwaZulu-Natal		GAZETTE LGKZNG10-2023-JUN REGION: ALL			
1)	Application Nur	nber: APP0157378	2)	Gazette Number: LGKZNG10-2023-JUN			
3)	Applicant: NT N ID NO. 69010900 Association: NC		4)	Applicant Address: P O BOX 436 NQUTHU			
5)	Existing Licenc ID NO. NOT APP	e <b>Holder:</b> NOT APPLICABLE PLICABLE	6)	3135 Existing Licence Holder Address: NOT APPLICABLE			
7)	•• ••	tion: NEW OPERATING LICENCE	8)	Operating Licence Number: LGKZN0203000015			
9) 	Vehicle Type: N Region: UMZIN		10)	1 X 15 (SEATED) + 0 (STANDING)			
11) 12.1		0050412 - GRACE SUB TO NZIMANDE					
	FROM GRACE S	UB RANK, INTO AND ALONG P54, INTO R34, RIG	HT INTO P251 AND P	ROCEED TO NZIMANDE MINE AND RETURN.			
12.2		10050413 - GRACE SUB TO NZIMANDE UB RANK, INTO AND ALONG P54, INTO R34, RIG	HT INTO P251 AND P	ROCEED TO NZIMANDE MINE AND RETURN.			
12.3	FROM NQUTHU THROUGH ESH STANGER AND STATION AND P SMITH STREET, STREET, LEFT I	DWE, PROCEED ALONG R66,RIGHT INTO R102 T TO N2,RIGHT INTO R1020/N2 AND PROCEED DIF ROCEED ALONG UMNGENI ROAD INTO SOLDIEI RIGHT INTO WARWICK AVENUE, INTO UNIVERS NTO ALBERT STREET,RIGHT INTO UMNGENI RC	O NGINGINDLOVU A RECT TO DURBAN IN RS WAY, RIGHT INTO ITY AVENUE TAXI RA	, PASSING THROUGH MELMOTH, RIGHT INTO R66 PASSING ND PROCEED TO STANGER ALONG R102, PASSING THROUGH TO R102 INTO UMNGENI ROAD (R102) SETTING DOWN AT DURBAN D LEOPOLD STREET, LEFT INTO MARKET STREET, RIGHT INTO NK AND RETURN ALONG WARWICK AVENUE, RIGHT INTO ALICE NQUTHU ALONG THE FORWARD ROUTE IN REVERSE.			
12.4	FROM NQUTHU NEWCASTLE,IN	0047668 - NQUTU TO NEWCASTLE TAXI RANK INTO AND ALONG INTO AND ALONG TO ALLEN STREET AT THE LAST ROBOT TURN L TE IN REVERSE.	P54 TO BLOOD RIVE EFT AND RIGHT TO	R,INTO R34(P41),INTO R37,LEFT INTO N11 AND PROCEED TO NEWCASTLE TAXI RANK RETURN TO NQUTHU ALONG THE			
2.5	2207GY2207J510047669 - NQUTHU TO EMONDLO FROM NQUTHU TO EMONDLO TAXI RANK ALONG P54,TURN OFF AT MASONDO CROSSING WHICH BECOMES R9 PICKING UP AND DROPPING OFF EN ROUTE AND RETURN ALONG THE FORWARD ROUTE IN REVERSE.						
12.6	2207GY2207J510047671 - NQUTHU TO VRYHEID						
	BECOMES R14	AND PROCEED TO JUNCTION OF VRYHEID AND	MELMOTH ROADS W	BECOMES R9,PROCEED ALONG MONDLO/GOBINSIMBI WHICH /HICH BECOMES R43 AND PROCEED TO UTRECHT STREET IN K AND RETURN ALONG THE FORWARD ROUTE IN REVERSE.			
2.7	2207GY2207EP10047677 - NQUTHU TO NKANDLA						
	FROM NQUTHU TAXI RANK INTO AND ALONG R68 TO FORT LOUIS, INTO AND ALONG P50-3 STRAIGHT TO NKANDLA TAXI RANK AND RETURN ALONG THE FORWARD ROUTE IN REVERSE.						
12.8	22070Y1205GJ10047654 - NQUTU TO JOHANNESBURG FROM NQUTHU TAXI RANK R66 PROCEED TO MNYANDU CROSSING TURN LEFT TO R33/R68 BYPASS DUNDEE ALONG VICTORIA STREET, INTO KAREL LANDMAN, JOINING R68, RIGHT INTO AND LONG N11, BY PASS NEWCASTLE AND PROCEEDING THROUGH VOLKRUST ALONG JOUBERT STREET INTO DAN PIENARA STREET (R543) INTO AND ALONG R23 TO STANDERTON PASSING THROUGH STANDERTON, ALONG BOTHA STREET, LOMBARD STREET, KROG STREET INTO R23 BY PASSING GREYLINGSTAD AND BALFOUR TOWARDS HEIDELBERG, TURN RIGHT INTO N3, PROCEED DIRECT TO M2 INTO VOSLOORUS TAXI RANK AND PROCEED INTO AND ALONG R17 TO GERMISTON TAXI RANK, OFF LOADING ONLY AND PROCEED DIRECT TO M2 INTO AND ALONG M12, PASSE ROAD INTO BARA CITY TAXI RANK AND RETURN INTO NOUTHU ALONG THE FORWARD ROUTE IN REVERSE.						
12.9		0047655 - NQUTU TO JOHANNESBURG CBD AXI RANK INTO R34 TO BLOODRIVER, BYPASSII	NG UTRECHT,RIGHT	INTO N11 AND PROCEED AS IN ROUTE (JOHANNESBURG)			
12.10	FROM NQUTHU			NI ALONG R66 AT KWALINI TURN LEFT INTO AND ALONG NK AND RETURN THE FORWARD ROUTE IN REVERSE.			
12.11	FROM NQUTHU	0047659 - NQUTU TO NONDWENI TAXI RANK TO NONDWENI TAXI RANK ALONG N G DOWN PASSENGERS EN ROUTE.	IAIN ROAD (P36-2 AN	ID RETURN ALONG THE FORWARD ROUTE IN REVERSE.(PICKING			
2.12	2207.J52207.J500047660 - NONDWENI TO VRYHEID FROM NONDWENI INTO ALONG P63-2,LEFT INTO R48(P59-4) AND PROCEED TO MONDLO - VRYHEID ROAD CROSSING WHICH IS R17, TURN LEFT INTO R34 AND PROCEED INTO AND ALONG EAST STREET,LEFT INTO CHURCH STREET AND TURN LEFT INTO VRYHEID TAXI RANK AND RETURN ALONG FORWARD ROUTE IN RESERVE.						
2.13	2207GY2206YH10047661 - NQUTHU TO ULUNDI						
	T-JUNCTION FR			IANGO ALONG R68, TURN LEFT TO GRAVEL ROAD P432 DOWN TO IND ALONG R66 INTO ULUNDI TAXI RANK AND RETURN WITH SOME			
2.14	2207GY22068T10047663 - NQUTHU TO PIETERMARITZBURG						
	FROM NQUTHU TAXI RANK PROCEED AS PER ROUTE 31 TO LADYSMITH. UPON ENTERING LAD TO PIETERMARITZBURG VIA DUNDEE VIA WHICH BECOMES R33/R68 VIA GLENCOE R1YSMITH TURN LEFT AT THE FIRST TRAFFIC LIGHT INTO AND ALONG R44 INTO P325 BECOMING P544,INTO R103 BYPASSING COLENSO INTO N3 AND PROCEED DIRECT TO PIETERMARITZBURG. ENTERING PIETERMARITZBURG LEFT INTO THE CHURCH STREET OFF-RAMP, RIGHT INTO CHURCH STREET AND PROCEEDS INTO THE APPROVED TAXI RANK OFF CHURCH STREET AND RETURN ALONG THE FORWARD ROUTE IN REVERSE.						
2.15	FROM NQUTHU ALONG THE FO	WARD ROUTE IN REVERSE.	RN RIGHT INTO P16/	3 TO P32 KWABALOYI QHUDENI AND RETURN TO NQUTHU WITH			
2.16	2207GY2207GY00047665 - SIBONGILE TO NQUTU FROM SIBONGILE ALONG L1993 INTO R68 AND PROCEED INTO NQUTHU TAXI RANK AND RETURN.						
	111011101201101	2207GY2207GY00047666 - MABULULWANE TO NQUTU					

		transport Department:	GAZETTE LGKZNG10-2023-JUN	
4		Transport <b>Province of KwaZulu-Natal</b>	REGION: ALL	
12.18			7,RIGHT INTO P54 AND PROCEED TO NQUTHU TAXI RANK AND RETURN ALONG THE	
12.19			INTO R68 AND PROCEED TO NQUTHU TAXI RANK AND RETURN ALONG THE FORWARD	
12.20		0047674 - SILUTSHANA TO NQUTU NNA SUB RANK INTO AND ALONG R68 TO NQL	THU TAXI RANK AND RETURN ALONG THE FORWARD ROUTE IN RESERVE	
12.21		0047675 - HLATHI DAM TO NQUTU AM SUB RANK INTO AND ALONG R68 TO NQU	THU TAXI RANK AND RETURN ALONG THE FORWARD ROUTE IN RESERVE.	
12.22	2207GY2207GY00047676 - ISANDLWANA TO NQUTHU FROM ISANDLWANA SUB RANK INTO AND ALONG P58, TURN LEFT INTO R68 AND PROCEED TO NQUTHU TAXI RANK AND RETURN ALONG THE FORWARD ROUTE IN REVERSE.			
12.23	2207GY2207GY00047678 - NCEPHENI TO NQUTU FROM NCEPHENI SUB TAXI RANK INTO AND ALONG P58,TURN INTO R68 AND PROCEED TO NQUTHU TAXI RANK AND RETURN ALONG THE FORWARD ROUTE IN RESERVE.			
12.24	2207GY2207GY00050375 - MABULULWANE TO NQUTU FROM MABULULWANE SUB TAXI RANK INTO AND ALONG D1297 INTO R68 AND PROCEED TO NQUTHU TAXI RANK AND RETURN.			
12.25	2207GY2207GY00550409 - HLAZAKAZI TO NQUTHO FROM HLAZAKAZI SUB TAXI RANK INTO AND ALONG D1362, INTO R68 AND PROCEED TO NQUTHU TAXI RANK AND RETURN.			
12.26		0050410 - MBOKODWENI TO NQUTU WE TO NQUTHU INTO AND ALONG L1992, INTO	D R68 PROCEED TO NQUTHU TAXI RANK AND RETURN.	
12.27	2207GY2207GY00050411 - GRACE SUB TO NQUTU FROM GRACE SUB RANK INTO AND ALONG P53 TO NQUTHU TAXI RANK AND RETURN.			
12.28	2207GY2207GY00050414 - GRACE SUB TO MONDLO FROM GRACE SUB RANK TO MONDLO ALONG P411 AND RETURN.			
12.29	2207GY2207GY00050415 - GRACE SUB TO DUNDEE FROM GRACE SUB RANK TO DUNDEE, INTO AND ALONG P54, LEFT INTO AND ALONG P34-2, INTO P33 INTO VICTORIA STREET, RIGHT INTO SMITH STREET, INTO THE DUNDEE TAXI RANK AND RETURN.			
12.30			RIGHT INTO AND ALONG P34-2, INTO KERK -CHURCH STREET, TO THE VRYHEID TAXI	
12.31	FROM GRACE S	0050417 - GRACE SUB TO KINGSLEY UB RANK TO KINGSLEY, INTO AND ALONG P5 I RANK AND RETURN.	4 TO BLOODRIVER, LEFT INTO P34-2, INTO P33, LEFT INTO KINGSLEY, INTO AN	
12.32	2207GY2207GY0	0050418 - GRACE SUB TO UTRECHT		

12.32 2207GY2207GY00050418 - GRACE SUB TO UTRECHT FROM GRACE SUB TAXI RANK, INTO AND ALONG P54, INTO R34 (P41), AND PROCEED TO UTRECHT, LEFT INTO UTRECHT TAXI RANK AND RETURN.

		<b>transport</b> Department: Transport Province of KwaZulu-Natal		GAZETTE LGKZNG10-2023-JUN REGION: ALL
1)	Application Nun	nber: APP0157387	2)	Gazette Number: LGKZNG10-2023-JUN
3)	Applicant: AK X ID NO. 75052554 Association: AM		4)	Applicant Address: P.O BOX 71 LOSKOP
				3330
5)	Existing Licence ID NO. NOT APP	e Holder: NOT APPLICABLE PLICABLE	6)	Existing Licence Holder Address: NOT APPLICABLE
7)	Type of applicat	ion: NEW OPERATING LICENCE	8)	Operating Licence Number: NOTAVAILABLE
9)	Vehicle Type: M	INIBUS	10)	1 X 15 (SEATED) + 0 (STANDING)
11)	Region: UTHUK	ELA		
12.1	2001A12202EF00053914 - LOSKOP TO WINTERTON FROM AMANGWE TRIBAL COURT (TAXI RANK), TAKE LEFT JOIN P10, LOADING AND OFF LOADING, TURN RIGHT TO R600, STRAIGHT TO WINTERTON, LOADING AND OFFLOADING, LOADING AT WINTERTON AND RETURN ALONG THE SAME ROUTE.			
12.2	2001A12202EN1	0053927 - LOSKOP TO ESTCOURT		
	LOADING, BATA LEFT JOIN BROO	SHOE CO. KWAMDAKANE, LOSKOP POLICE STATION, DMCLIFF ROAD, TONGAAT, MASONITE TURN RIGHT JO	LINDOKUHLE	
			N RIGHT TO	LOSKOP ROAD P10 TO AMANGWE TAXI RANK AND RETURN.
12.3	FROM APPROVE MJUREYELI PRI			GHT TO CHURIC, SAVEMORE, BONKHULE HIGH SCHOOL, ADING AND OFF LOADING AT NESS HOTEL, CHAMPAGNE SPORT,

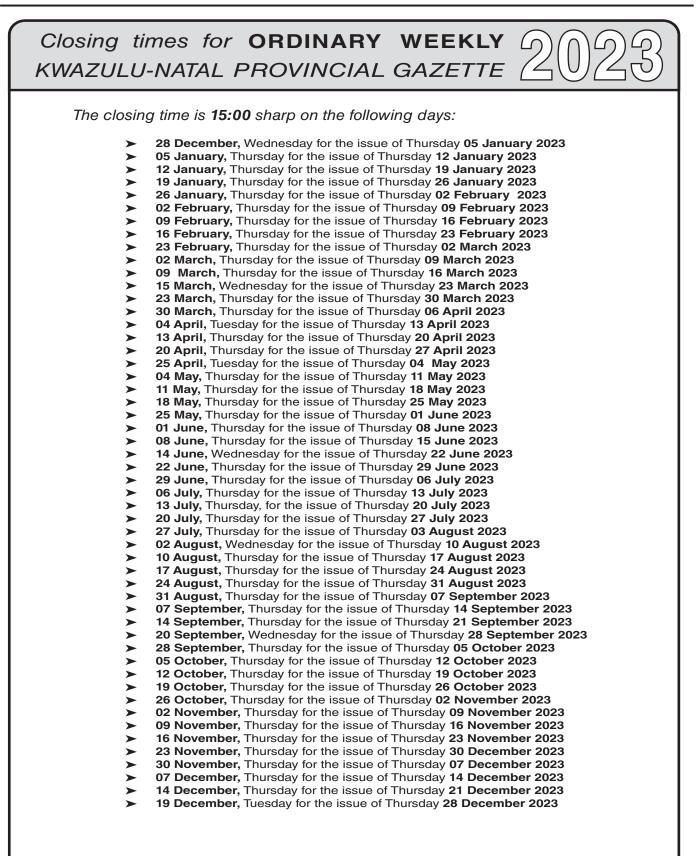
		<b>transport</b> Department: Transport Province of KwaZulu-Natal		GAZETTE LGKZNG10-2023-JUN REGION: ALL	
1)	Application Nun	<b>iber:</b> APP0157388	2)	Gazette Number: LGKZNG10-2023-JUN	
3)	Applicant: DE H ID NO. 71030365 Association: AM		4)	Applicant Address: P.O BOX 362 LOSKOP 3330	
5)	Existing Licence ID NO. NOT APF	• Holder: NOT APPLICABLE LICABLE	6)	Existing Licence Holder Address: NOT APPLICABLE	
7)	Type of applicat	ion: NEW OPERATING LICENCE	8)	Operating Licence Number: NOTAVAILABLE	
9)	Vehicle Type: M	INIBUS	10)	1 X 15 (SEATED) + 0 (STANDING)	
11)	Region: UTHUK	ELA			
12.1	2001A12202EF00053914 - LOSKOP TO WINTERTON FROM AMANGWE TRIBAL COURT (TAXI RANK), TAKE LEFT JOIN P10, LOADING AND OFF LOADING, TURN RIGHT TO R600, STRAIGHT TO WINTERTON, LOADING AND OFFLOADING, LOADING AT WINTERTON AND RETURN ALONG THE SAME ROUTE.				
12.2	2001A12202EN10053927 - LOSKOP TO ESTCOURT FROM DLANGALALA STORE LOSKOP MDUTSHINI JOIN D214 MJWAYELI PRIMARY SCHOOL BHENGU STORE. SAVE MOR STORE, CLINIC JOIN P10 LOADING, BATA SHOE CO. KWAMDAKANE, LOSKOP POLICE STATION, LINDOKUHLE DRYCOTT STORE OFF – LOADING TENISIN MOONILIEGH TURN LEFT JOIN BROOMCLIFF ROAD, TONGAAT, MASONITE TURN RIGHT JOIN ALEXANDRA STREET TURN RIGHT COME TO ESTCOURT. FROM ESTCOURT TAXI RANK TURN LEFT TO PHILIP STREET AND TURN RIGHT TO LOSKOP ROAD P10 TO AMANGWE TAXI RANK AND RETURN.				
12.3	FROM APPROVE MJUREYELI PRI			GHT TO CHURIC, SAVEMORE, BONKHULE HIGH SCHOOL, ADING AND OFF LOADING AT NESS HOTEL, CHAMPAGNE SPORT,	

2		<b>transport</b> Department: Transport		GAZETTE LGKZNG10-2023-JUN
	ALASSALANDE SALASS	Province of KwaZulu-Natal		REGION: ALL
)	Application Nur	nber: APP0157391	2)	Gazette Number: LGKZNG10-2023-JUN
3)	Applicant: SS B ID NO. 53122900 Association: NO		4)	Applicant Address: P.O BOX 436 NQUTHU 3135
5)	Existing Licenc ID NO. NOT APP	e Holder: NOT APPLICABLE PLICABLE	6)	Existing Licence Holder Address: NOT APPLICABLE
7)	Type of applica	tion: NEW OPERATING LICENCE	8)	Operating Licence Number: NOTAVAILABLE
)	Vehicle Type: N	IINIBUS	10)	1 X 15 (SEATED) + 0 (STANDING)
1)	Region: UMZIN	YATHI		
2.1	2207GY2207BP1	0047658 - NQUTHU TO DUNDEE		
		TAXI RANK, INTO P36/2 INTO R68, LEFT INTO R33 INTO UTHU ALONG THE FORWARD ROUTE IN REVERSE.	VICTORIA ST	REET, RIGHT INTO SMITH STREET INTO DUNDEE TAXI RANK AND
2.2	FROM NQUTHU	)0047664 - NQUTU TO QHUDENI TAXI RANK INTO AND ALONG R68 AND AND TURN RIG WARD ROUTE IN REVERSE.	HT INTO P16/	3 TO P32 KWABALOYI QHUDENI AND RETURN TO NQUTHU WITH
2.3		)0047665 - SIBONGILE TO NQUTU LE ALONG L1993 INTO R68 AND PROCEED INTO NQUTH	ΙΙ ΤΔΧΙ ΒΔΝΚ	
2.4	2207GY2207GY	)0047666 - MABULULWANE TO NQUTU LWANE SUB TAXI RANK INTO AND ALONG D1297 INTO F		
2.5	2207GY2207GY20047672 - ZICOLE TO NQUTU FROM KWAMBATHA TRADING STORE INTO AND ALONG D1347,RIGHT INTO P54 AND PROCEED TO NQUTHU TAXI RANK AND RETURN ALONG THE FORWARD ROUTE IN REVERSE.			
12.6	2207GY2207GY200047673 - ST. AUGUSTINE TO NQUTU FROM AUGUSTINE'S SCHOOL INTO AND ALONG D1361,RIGHT INTO R68 AND PROCEED TO NQUTHU TAXI RANK AND RETURN ALONG THE FORWARD ROUTE IN RESERVE.			
12.7		)0047674 - SILUTSHANA TO NQUTU ANA SUB RANK INTO AND ALONG R68 TO NQUTHU TAX	I RANK AND F	RETURN ALONG THE FORWARD ROUTE IN RESERVE
2.8	2207GY2207GY00047675 - HLATHI DAM TO NQUTU FROM HLATHI DAM SUB RANK INTO AND ALONG R68 TO NQUTHU TAXI RANK AND RETURN ALONG THE FORWARD ROUTE IN RESERVE.			
2.9	2207GY2207GY00047676 - ISANDLWANA TO NQUTHU FROM ISANDLWANA SUB RANK INTO AND ALONG P58, TURN LEFT INTO R68 AND PROCEED TO NQUTHU TAXI RANK AND RETURN ALONG THE FORWARD ROUTE IN REVERSE.			
12.10	2207GY2207GY00047678 - NCEPHENI TO NQUTU FROM NCEPHENI SUB TAXI RANK INTO AND ALONG P58,TURN INTO R68 AND PROCEED TO NQUTHU TAXI RANK AND RETURN ALONG THE FORWARD ROUTE IN RESERVE.			
12.11	2207GY2207GY0 FROM MABULU	2207GY2007GY00050375 - MABULULWANE TO NQUTU FROM MABULULWANE SUB TAXI RANK INTO AND ALONG D1297 INTO R68 AND PROCEED TO NQUTHU TAXI RANK AND RETURN.		
12.12		)0050409 - HLAZAKAZI TO NQUTHO IZI SUB TAXI RANK INTO AND ALONG D1362, INTO R68 A	ND PROCEE	D TO NQUTHU TAXI RANK AND RETURN.
12.13	FROM MBOKOD	00050410 - MBOKODWENI TO NQUTU WE TO NQUTHU INTO AND ALONG L1992, INTO R68 PRO	DCEED TO NO	QUTHU TAXI RANK AND RETURN.
12.14	FROM GRACE S	)0050411 - GRACE SUB TO NQUTU SUB RANK INTO AND ALONG P53 TO NQUTHU TAXI RANI	K AND RETU	RN.
2.15	FROM GRACE S	)0050413 - GRACE SUB TO NZIMANDE SUB RANK, INTO AND ALONG P54, INTO R34, RIGHT INTO	) P251 AND P	ROCEED TO NZIMANDE MINE AND RETURN.
12.16	2207GY2207GY00050414 - GRACE SUB TO MONDLO FROM GRACE SUB RANK TO MONDLO ALONG P411 AND RETURN.			
2.17	FROM GRACE S STREET, INTO T	HE DUNDEE TAXI RANK AND RETURN.	O AND ALON	G P34-2, INTO P33 INTO VICTORIA STREET, RIGHT INTO SMITH
12.18			NTO AND ALC	ING P34-2, INTO KERK –CHURCH STREET, TO THE VRYHEID TAXI
12.19		00050418 - GRACE SUB TO UTRECHT I'UB TAXI RANK, INTO AND ALONG P54, INTO R34 (P41), /	AND PROCEE	D TO UTRECHT, LEFT INTO UTRECHT TAXI RANK AND RETURN.
12.20	FROM NQUTHU	0047669 - NQUTHU TO EMONDLO TO EMONDLO TAXI RANK ALONG P54,TURN OFF AT MA TURN ALONG THE FORWARD ROUTE IN REVERSE.	SONDO CRC	SSING WHICH BECOMES R9 PICKING UP AND DROPPING OFF EN

		<b>transport</b> Department: Transport Province of KwaZulu-Natal		GAZETTE LGKZNG10-2023-JUN REGION: ALL
1)	Application Nur	nber: APP0157398	2)	Gazette Number: LGKZNG10-2023-JUN
3)	Applicant: EJ N ID NO. 65080857 Association: AZ		4)	Applicant Address: PO BOX 3355 PIETERMARITZBURG KWA-ZULU NATAL 3219
5)	Existing Licence ID NO. NOT APP	e Holder: NOT APPLICABLE PLICABLE	6)	Existing Licence Holder Address: NOT APPLICABLE
7)	Type of applicat	tion: NEW OPERATING LICENCE	8)	Operating Licence Number: LGKZN0403001528
9)	Vehicle Type: M	INIBUS	10)	1 X 9 (SEATED) + 0 (STANDING)
11)	Region: UMGUN	IGUNDLOVU		
12.1	AZALEA TO PIET			POST OFFICE. RESTRICTED FROM PICKING UP ON FORWARD LEG
	BETWEEN 30 AM	ND PIETERMARITZBURG, RESTRICTED FROM SET	TING DOWN ON RE	TURN LEG BETWEEN 30 AND PIETERMARITZBURG.

	transport           Department:           Transport           Province of KwaZulu-Natal		GAZETTE LGKZNG10-2023-JUN REGION: ALL
1)	Application Number: APP0157419	2)	Gazette Number: LGKZNG10-2023-JUN
3)	Applicant: XA ZAKWE ID NO. 6703085226085 Association: AZALEA TAXI ASSOCIATION	4)	Applicant Address: 1036 AZALEA UNIT 4 3201
5)	Existing Licence Holder: NOT APPLICABLE ID NO. NOT APPLICABLE	6)	Existing Licence Holder Address: NOT APPLICABLE
7)	Type of application: NEW OPERATING LICENCE	8)	Operating Licence Number: LGKZN0403000508
9)	Vehicle Type: MINIBUS TAXI	10)	1 X 9-16 (SEATED) + 0 (STANDING)
11)	Region: UMGUNGUNDLOVU		
12.1	2100GG2A6ERH00047289 - AZALEA TO SLATTER STREET AZALEA TO PIETERMARITZBURG VIA UNIT 18, FEZOKUHLE SCHOO BETWEEN 30 AND PIETERMARITZBURG, RESTRICTED FROM SETT		POST OFFICE. RESTRICTED FROM PICKING UP ON FORWARD LEG TURN LEG BETWEEN 30 AND PIETERMARITZBURG.

This gazette is also available free online at www.gpwonline.co.za



Printed by and obtainable from the Government Printer, Bosman Street, Private Bag X85, Pretoria, 0001. Contact Centre Tel: 012-748 6200. eMail: info.egazette@gpw.gov.za Publications: Tel: (012) 748 6053, 748 6061, 748 6065